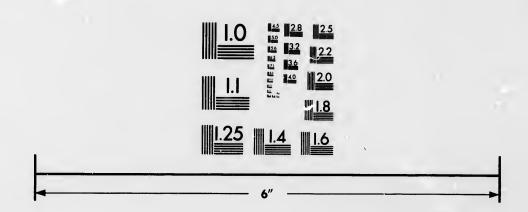


# **IMAGE EVALUATION TEST TARGET** (MT-3)



Photographic Sciences Corporation

23 WEST MAIN STREET WEBSTER, N.Y. 14580 (716) 872-4503 SIM STATE OF THE S

CIHM/ICMH Microfiche Series. CIHM/ICMH Collection de microfiches.



Canadian Institute for Historical Microreproductions / Institut canadian de microreproductions historiques

# C) 1981

### Technical and Bibliographic Notes/Notes techniques et bibliographiques

L'Institut a microfilmé le meilleur exemplaire

copy which may be bibliographically unique, which may alter any of the images in the reproduction, or which may significantly change the usual method of filming, are checked below.	de cet exemplaire qui sont peut-être uniques du point de vue bibliographique, qui peuvent modifier une image reproduite, ou qui peuvent exiger une modification dans la méthode normale de filmage sont indiqués ci-dessous.
Coloured covers/ Couverture de couleur	Coloured pages/ Pages de couleur
Covers damaged/ Couverture endommagée	Pages damaged/ Pages endommagées
Covers restored and/or laminated/ Couverture restaurée et/ou pelliculée	Pages restored and/or laminated/ Pages restaurées et/ou pelliculées
Cover title missing/ Le titre de couverture manque	Pages discoloured, stained or foxed/ Pages décolorées, tachetées ou piquées
Coloured maps/ Cartes géographiques en couleur	Pages detachéd/ Pages détachées
Coloured ink (i.e. other than blue or black)/ Encre de couleur (i.e. autre que bleue ou noire)	Showthrough/ Transparence
Coloured plates and/or illustrations/ Planches et/ou illustrations en couleur	Quality of print varies/ Qualité inégale de l'impression
Bound with other material/ Relié avec d'autres documents	Includes supplementary material/ Comprend du matériel supplémentaire
Tight binding may cause shadows or distortion along interior margin/ La reliure serrée pout causer de l'ombre ou de la	Only edition available/ Seule édition disponible
distortion le long de la marge intérieure  Blank leaves added during restoration may	Pages wholly or partially obscured by errata slips, tissues, etc., have been refilmed to ensure the best possible image/
appear within the text. Whenever possible, these have been omitted from filming/ Il se peut que certaines pages blanches ajoutées lors d'une restauration apparaissent dans le texte, mais, lorsque cela était possible, ces pages n'ont	Les pages totalement ou partiellement obscurcies par un feuillet d'errata, une pelure, etc., ont été filmées à nouveau de façon à obtenir la meilleure image possible.
pas été filmées.  Additional comments:/	

This item is filmed at the reduction ratio checked below/ Ce document est filmé au taux de réduction indiqué ci-dessous.

26X

Commentaires supplémentaires;

The Institute has attempted to obtain the best

The copy filmed here has been reproduced thanks to the generosity of:

Library, Geological Survey of Canada

The images appearing here are the best quality possible considering the condition and legibility of the original copy and in keeping with the filming contract specifications.

Original copies in printed paper covers are filmed beginning with the front cover and ending on the last page with a printed or illustrated impression, or the back cover when appropriate. All other original copies are filmed beginning on the first page with a printed or Illustrated impression, and ending on the last page with a printed or illustrated impression.

The last recorded frame on each microfiche shall contain the symbol → (meaning "CONTINUED"), or the symbol ▼ (meaning "END"), whichever applies.

Mans, plates, charts, etc., may be filmed at diff to t reduction ratios. Those too large to be entirely included in one exposure are filmed beginning in the upper left hand corner, left to right and top to bottom, as many frames as required. The following diagrams illustrate the method:

L'exemplaire filmé fut reproduit grâce à la générosité de:

Bibliothèque, Commission Géologique du Canada


Les images suivantes ont été reproduites avec le plus grand soin, compte tenu de la condition et de la netteté de l'exemplaire filmé, et en conformité avec les conditions du contrat de filmage.

Les exemplaires originaux dont la couverture en papier est imprimée sont filmés en commençant par le premier plat et en terminant solt par la dernière page qui comporte une empreinte d'impression ou d'illustration, soit par le second plat, selon le cas. Tous les autres exemplaires originaux sont filmés en commençant par la première page qui comporte une empreinte d'impression ou d'illustration et en terminant par la dernièro page qui comporte une telle empreinte.

Un des symboles suivants apparaîtra sur la dernière image de chaque microfiche, seion le cas: le symbole → signifie "A SUIVRE", le symbole ▼ signifie "FIN".

Les cartes, planches, tableaux, etc., peuvent être filmés à des taux de réduction différents. Lorsque le document est trop grand pour être reproduit en un seul cliché, il est filmé à partir de l'angle supérieur gauche, de gauche à droite, et de haut en bas, en prenant le nombre d'images nécessaire. Les diagremmes suivants illustrent la méthode.

1	2		3		1
			*	7.5	2
					3
		1	2	3	
		4	5	6	



# HAND-BOOK

FOR THE

# CITY OF MONTREAL

# AND ITS ENVIRONS,

PREPARED FOR THE MEETING OF THE AMERICAN ASSOCIATION FOR THE ADVANCEMENT OF SCIENCE, AT MONTREAL, AUGUST, 1882.

BY

A MEMBER OF THE LOCAL COMMITTEE.

MONTREAL: PUBLISHED FOR THE LOCAL COMMITTEE.

1882.

Entered according to Act of Parliament by S. E. Dawson in the Office of the Minister of Agriculture in the year 1882.

# CONTENTS.

THE PROVINCE OF QUEBEC-	<b>-</b> G	ENEF	RAL	Ski	ETC	R				PAGE
THE CITY OF MONTREAL							· ·		•	15
Hotels										25
Conveyances			i		·		•		•	27
RESTAURANTS				•		•		•		
READING ROOMS	Ů	`	•		٠		•		•	28
Money		•		•		•		•		29
POST OFFICE	•				•		٠		•	29
COMMERCE—FOREIGN TRADE		•		•		•		•		29
LACHINE CANAL—INLAND TI		10	•		•		•		•	30
RAILWAYS .	KAD	E		•		•		•		35
VICTORIA BRIDGE	•		•		٠		•		•	38
MANUFACTURES .		•		•		٠		٠		41
	٠		•		٠		•		•	44
WATER WORKS		•				•		•		45
PARKS AND SQUARES .							•			46
Public Buildings .		•								53
CHURCHES	. "									57
BENEVOLENT INSTITUTIONS								./		77
EDUCATIONAL INSTITUTIONS										86
8239	7-									

## CONTENTS.

LIBRARIES .											PAGE.
Music			·		•		•		•		110
PAINTING		•		•		•		•		•	111
SCIENCE	•		•		•	_	•		•		114
AMUSEMENTS .		•		٠		•		•		•	116 117
1	EX	CU	RS	101	NS,						
MOUNT ROYAL CEMETER	N.										
CATHOLIC CEMETERY	X	•		٠		٠		•		•	126
	•		•		•		•				126
MOUNTAIN DRIVE .											126
SAULT-AU-RECOLLET											127
LACHINE							`		•		
LACHINE RAPIDS				•				•		•	127
Belæil	•		•		•		•		•		127
•		•		•		٠		•			129
To QUEBEC BY STEAMER											129
TO OTTAWA BY RAILWAY	Y										133
To Lake Memphremago	G							·		•	
			-		•		•		•		136

### MAPS.

GEOLOGICAL MAP OF THE VICINITY OF MONTREAL.

MAP OF THE CITY.

# THE PROVINCE OF QUEBEC.

The province of Quebec is the oldest by far of all the provinces of the Confederation. It has always had for strangers a singular charm, and the history of its early days surpasses in interest that of any other colony or province in America. Many historians, native and foreign, have endeavoured to do justice to the romantic incidents of those early times, and the traveller who may be curious to learn further of them would do well to consult the histories of Miles, Ferland, Garneau, and especially the glowing pages of Francis Parkman. Our task is upon the lower levels of geography and statistics, and we can do little more than indicate the authorities which lie ready to the hand of any inquirer.

The northern boundary of the province of Quebec is the height of land which divides the waters flowing northwards into Hudson's Bay from those which flow into the St. Lawrence. This line continues westwards until it reaches a point forty-five miles due north of Lake Temiscaming, on the Ottawa. Thence the western boundary starts, and, proceeding due southwards, it passes through the lake and

follows the mid-channel of the Ottawa river until it reaches the village of Point Fortune, upon the western bank. There leaving the Ottawa, the western boundary strikes through the country to the St. Lawrence, at River Beaudette. This corner, which would seem properly to belong to Ontario, was reserved to the ancient province of Quebec, because, when Ontario, or Upper Canada, was separated in 1791 as a distinct province, the Seigniories of Vaudreuil, Nouvelle Longueuil, Soulanges, and Rigaud had been erected by the King of France, and were settled by Frenchmen, whose existing laws and customs the English Government, as bound by the Act of 1774, respected. In the comparatively unsettled country to the west, the province of Ontario was created under English laws, and colonized by English-speaking settlers.

Upon the south, Quebec is bounded by the line of 45° north latitude, until it reaches New Hampshire, when, turning to the north-east, the boundary line follows a meandering course until it reaches the province of New Brunswick. This part of the boundary is indescribable by the pen, and the principles by which it was traced are unknown to colonists. It disfigures the map upon which it remains, a continual witness to the imbecility of Lord Ashburton, and the most serious of the many Imperial capitulations in North America. A glance at the map will satisfy the intelligent tourist as to the profound incapacity of the Imperial negotiators.

Upon the east, the Islands of Anticosti and the Magdalen Group are within the Government of Quebec. A line drawn due north from Anse au Sablon, near the Straits of Belleisle, on the Labrador coast, until it intersects the northern boundary, marks the eastern limit of the province. The remaining portion of Labrador belongs to Newfoundland.

The physical features of Quebec which strike the tourist are those of an alluvial plain stretching upon both sides of the River St. Lawrence, at varying distances, to the Laurentian Mountains on the north, and the Notre Dame, and Green Mountains, and the Adirondacks on the south. The first named range approach the shores of the Lower St. Lawrence very closely, and add a solemn and impressive grandeur to the scenery. Near Quebec they recede, and the rich and fertile valley continuously opens out, widening to the westward to the broad level country of Ontario. From the Montreal Mountain, on a clear day, these opposing ranges can be seen in the blue distance on the north and south, separated by the wide stretch of alluvial soil below. The Laurentian chain of mountains nowhere attains to a very great height. Mont Eboulemens, on the St. Lawrence, is 2,547 feet high. Some of the ridges farther in the interior, are stated to be 4,000 feet. Trembling Mountain, in the county of Argenteuil, is given by the officers of the Geological Survey as 2,060 feet, but generally the height does not exceed 1,500 feet. The wi ole of the Laurentian country,

as far as the watershed of Hudson's Bay, consists geologically of early crystalline rocks. The hills are all worn into rounded forms; for this is the most ancient part of the continent of America. The waves of the Silurian sea washed against these hills when but two small islands represented the remaining part of the present continent. crystalline limestones of this region lived the Eozoon Canadense, earliest of all known forms of animal life. In the same limestones graphite frequently occurs, and the whole Laurentian formation abounds in iron ores of great purity. The country is studded with innumerable lakes, tempting the sportsman with their abundance of fish. Over a thousand lakes are laid down in the published maps of this region, and these are the never-failing sources of many large rivers; for all the largest tributaries of the St. Lawrence are from the north. In the valleys of these countless streams and lakes are tracts of fertile land, while the dense forest which covers it supplies the timber which is the chief export of Quebec.

South of the St. Lawrence the Notre Dame Mountains follow the shore of the river nearly as far as Father Point, whence, turning to the south-west, they at last mingle with the Green Mountains of Vermont. They attain in some places a height of 3,000 to 4,000 feet. The highest points are near the Lower St. Lawrence, and are sure to attract the attention of a stranger entering by the river. The bold bluffs of Cape Chatte and St. Anne are very

striking objects from the deck of a steamer, for the usual course of the mail ships is close to this most rugged shore. The geological structure of those hills is later than that of the Laurentides, and has been considered, together with the country between them and the St. Lawrence, to belong to the base of the Silurian system. The Chaudière river, in whose stream gold is found in paying quantities, takes its rise in these hills; and in this formation the copper mines of Quebec are chiefly found. The character of the country from the river to their base is level and fertile, but as the hills are approached the scenery becomes very varied and rugged.

The province of Quebec is a land abounding in large rivers. The great St. Lawrence flows through it with a breadth varying from one mile, a little above Montreal, to twenty miles at Cacouna, and forty miles near Point des Monts, which may be considered as the entrance to the Gulf. Flowing into it from the north, we have space to particularise only the larger streams. The gloomy Saguenay, from 300 to 400 miles long; the St. Maurice, which has a still longer course; the Ottawa, nearly 600 miles, with its tributaries—the Gatineau, the Lièvre and the Rouge—all three very large streams. From the south, the Richelieu, a large and beautiful river, bringing the waters of Lakes George and Champlain; the Chaudière, and the St. Francis. Besides these there are numberless streams of minor importance in a river system such as this, but which

would rank in volume with many of the more celebrated streams of the old world. The Assumption, the Loup rivers, upper and lower, the Chateauguay, the North river, and the Etchemin, are all rivers of importance. Quebec can boast of none of those great inland seas which are the chief features of the western provinces. Some of the lakes are, however, of considerable size. Lake St. John has an area of 360 square miles, and Lake Temiscaming 126 miles; but in the immense number of its lakes and their great natural beauty, Quebec is unsurpassed.

Tourists, who arrive for the most part in the summer months, will probably be surprised to encounter an almost tropical heat in those "few square miles of snow" so carelessly ceded to the British crown by a frivolous French monarch. A few words will, therefore, be appropriate concerning the climate. The isothermal line of mean annual temperature at Montreal passes also through Leipzic in Saxony. The mean temperature in summer is the same as that of Orleans in France, and the mean winter temperature resembles that of Moscow in Russia.

The heat is sufficient in summer to bring wheat, Indian corn, tomatos, and the hardier kinds of grapes, to perfection; and the cold in winter sometimes reaches 20° below zero. Then, however, the soil is covered with a thick mantle of snow; the frost does not penetrate deeply, and the roots of plants are secure from injury until the heats of

spring return with their sudden and magical power. An Englishman accustomed to the lingering and reluctant spring of Great Britain, is astonished at the swiftness of the change. It can scarcely be said that there is a spring season in Quebec, the fields put off their white livery and don the tender green hues of early summer so quickly under the powerful sun and clear skies of our northern latitude. Vegetation advances with great rapidity, for the melting of the frost and snow pulverises the soil and prepares it for the seed. One simple fact will, however, give a more certain indication of climate, and that is that maize is a regular and certain crop in nearly the whole province of Quebec, a plant which will not ripen in England, and will barely ripen in the north of France

The winters have, therefore, no detrimental effect upon vegetation, nor are they considered unpleasant by strangers visiting the country at that season. The air is dry and the skies clear. There are no fogs, no raw damp winds, so wearing to invalids. Many from the seaboard with pulmonary complaints have come to reside during the winter at Quebec or Montreal, for here, as at Minnesota in the west, the clear and steady weather is beneficial in such complaints. The sleighs, which make their appearance usually about the first week in December, are not put away until the following April, and the steady cold seldom relaxes during the whole season. The people still enjoy many out-door amusements, and curling, snow-shoeing, sleigh-driving, toboganning,

and skating, are the pastimes of winter. The mighty St. Lawrence is bound fast under the potent spell of frost from the lakes to below Quebec city. Roads are everywhere made upon the ice, and the farmers bring in their teams, in long lines across the frozen waters, heavily laden with their autumn treasures of hay and corn. The ice roads are always marked out by spruce trees stuck in the snow. A visitor in winter is sure to be impressed with the weird scene in early morning or evening, when, from a sky as warm with rosy tints as in midsummer, the level beams of sunlight, glancing and brightening over the sea of quiet snowy furrows, and glittering icy crests, strike along the line of evergreens, marking the ice roads, upon the train of sleighs, and light up the tinned roofs and steeples of the distant city with brilliant splendour.

Our province, though shorn of its ancient dimensions by the Act of 1791, which constituted Upper Canada, and by the lamentable weakness of the Imperial Government in its various capitulations to the United States, still contains 210,020 square miles, and is barely exceeded by British Columbia, which, with Vancouver Island, contains 10,000 square miles more. The province of Ontario is less in area by 90,000 square miles, and the other provinces are yet much smaller.

In regard to population, Quebec is, however, excelled by the sister province of Ontario; the figures being 1,359,027 in Quebec, to 1,923,228 in

Ontario. Of this number 1,073,820 are of French origin, in the province of Quebec alone.

These figures showing the preponderance of the French race in Quebec lead naturally to a short sketch of the history of the province, a consideration of which can alone explain our present institutions. Although discovered by Jacques Cartier in 1535, and visited again by him in 1536, it was not until 1608 that the arst settlement was made. This was at the present city of Quebec. The true father of Canada was Samuel de Champlain, a man of rare practical talent, of great constancy and courage, and of lofty moral character. He was sent out by a company of associated noblemen of France, primarily for the purpose of opening up a trade with the Indians for peltries, and secondly for the purpose of opening up a new field for the Christian religion. It is necessary to dwell specially upon the religious side of the foundation of the colony in order to understand its history. The Roman Catholic religion was then in the full tide of that enthusiasm which caused the counter reformation, and devoted men and women poured out their lives and treasure with cheerfulness in the effort to spread its doctrines upon distant shores. Hence it was that for many years the colony of France took feeble hold upon the soil of Canada. It was more a trading and a missionary station than a plantation. The Recollet Fathers in 1615, and the Jesuits in 1625, threw themselves into the missionary work, encouraged by Champlain, who,

being a very earnest Catholic, concerned himself deeply in their efforts. Des Monts, Chauvin, and many of the early patrons of the colony were Huguenots; but from the very first it was stipulated that although the Huguenots might share in the profits of trade, the conversion of the Indians was to be left entirely with the Roman Catholics. Later in 1627, when the company of one hundred associates was formed, Montmorenci sold his rights to his nephew deLevis, duc de Ventadour, a devout member of a monastic order. Then it was stipulated that none of the settlers which the associates engaged to carry out to Canada should be other than Catholic, and the religious zeal of the devout Catholics of old France was more earnestly directed to Canada. Noblemen and ladies, as well as priests, threw themselves into the effort, and the foundations of institutions were laid which exist to the present day almost unchanged. Then followed in quick succession the educational establishments of the Ursulines, of the Recollets, of the Jesuits, of the Congregation of Ladies of Notre Dame, for the religious training of the savage tribes. The French colonists identified their fortunes with the Huron and Algonquin tribes, which they found in the country, and thus imperilled for many years their existence in a long and deadly struggle with the rising power of the Iroquois confederation. A remnant of the Huron tribe still remains at Old Lorette, near Quebec, while the Pequods, the Narragansetts, and other aboriginal tribes of New England have been utterly exterminated.

The colony of New France then was founded upon a religious basis, in the same manner as were the colonies of New England. It is, however, a matter of pride to the Canadian that the soil of New France was never polluted by the footsteps of the familiars of the inquisition, who loaded with infamy the annals of New Spain. Nor have our historians ever to blush for deeds such as the fathers of New England perpetrated towards those who differed from them in religious belief. While in the colony of Plymouth men and women were hung for being Quakers, while others were imprisoned and pilloried for suspicion of Anabaptism, Prelacy, or Romanism, while the gloomy superstition of Salem witchcraft swept off its victims by dozens, the only blood shed in Canada for the Christian faith was the blood of its martyr missionaries. They were ready to shed blood for their belief, but it was their own blood; they were ready to pour out life, but it was their own lives. These are matters of history; to touch on questions of religion is not the province of the writer of a guide book. In the pages of Parkman the deeds and the taith of these men are recounted with a vigour and impartiality which does him honour, and with an eloquence worthy of his theme. If at this present time the French race manifests a vitality in Canada as mysterious to its enemies as to the Frenchman of the France of to-day, it is because of the imperishable power of the sc'f-sacrifice and heroism of so many of those men, laymen as well as clerics, who planted the standard of France on the shores of the River St. Lawrence.

Passing, as not essential to our present purpose, the history of the next hundred years, the struggles with the Iroquois, and the wars with the British colonies to the south, in which were achieved many gallant enterprises and were perpetrated many cruel deeds of blood upon both sides; passing over also the adventurous establishment of trading posts in the far west and north-west, and the bold voyages of La Salle and Hennepin, we come to the period when France and England prepared to fight the battle à l'outrance upon the shores and in the forests of the new world. The thirteen colonies then numbered three millions, backed by large bodies of troops from England. Canada barely numbered 60,000 souls, and was very fitfully supported by the French monarchy, then in the last days of its decadence. Yet, great as the odds appeared to be against the Canadians, the vigour and consummate ability of the men who ruled were more than equal to the emergency, until the last crowning effort of the English. In 1750 the war commenced. Braddock was disgracefully beaten by a handful of men, Abercrombie was defeated by one fifth of his number, Oswego surrendered with disgrace, the horrid tragedy of Fort William Henry was enacted, and the year 1757 saw the French victorious along the whole line of their border. With 1708 the tide of war turned. Louisbourg on the east, and Frontenac on the west, fell into English hands; but although the genius of Wolfe and Amherst wielded the British power, resistance was obstinate. The struggle was long and doubtful at Quebec. The defeat of Montcalm did not necessitate, however, the surrender of the city, for in a very few weeks the approaching winter would have compelled the British to re-embark. Montcalm's trusted officers, deLevis and Bougainville, were absent, and in the dismay which followed on his death Quebec was surrendered.

Scarcely had the British fleet left when the English garrison found itself besieged by deLevis with the troops from Mcntreal and new militia levies. The siege lasted all winter. In early spring the British General Murray marched out to give deLevis battle, but was defeated at St. Foy, and confined within the walls of Quebec. The knell of French dominion had, however, been struck. The opening of navigation brought the English fleet once more, and Murray was succoured. DeLevis retired to make a last stand at Montreal, which, slowly, the three English armies under Amherst, Murray and Haviland, advanced to besiege. On September 8th, 1760, the capitulation was signed, by which Canada passed over to the British Crown. It is upon the conditions of this capitulation and of the treaty of peace which followed in 1763, and upon the celebrated Quebec Act of 1774, that the laws, language, and religion of France are still established

so firmly in this province. It is around these brillient records of their history that the national feeling of the French Canadian loves to linger, and the devoted lives of the early missionaries still feed the flame of devotion in the Lower Canadian heart.

We have no space to sketch even an outline of the remaining history. How for fifteen years the sceptre of universal empire paused within reach of England's grasp, and how she failed to seize it, the histories of the loyalists of New Brunswick and Ontario will abundantly relate. The story of their history is full of interest, and the reader may consult the larger works for the details.



Scale 12 miles to 1 inch.

STATE OF NEWYORK

No Bures Lies Camerone

VERMONT

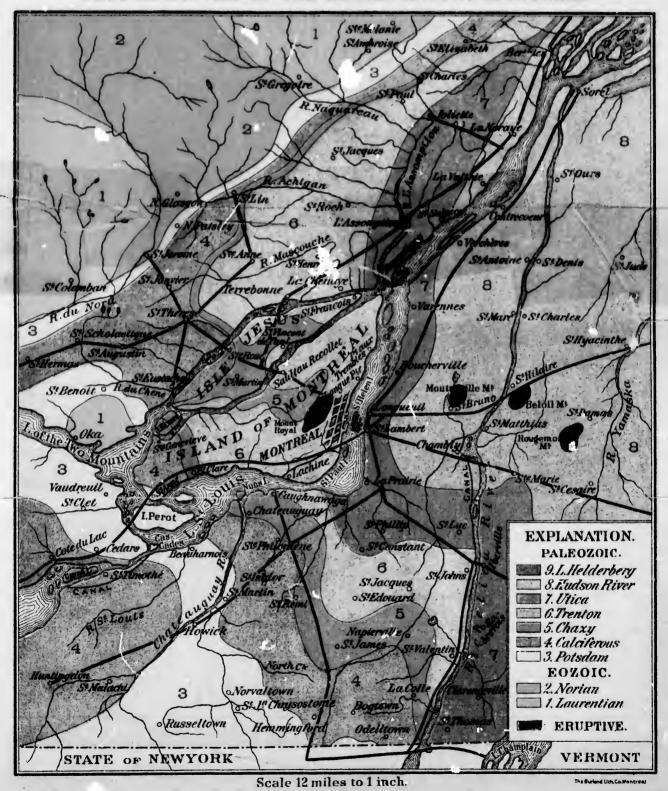
### THE CITY OF MONTREAL.

The city of Montreal, the chief city of Canada, although not the seat of Government even of its own province of Quebec, is situated upon the southeast side of a triangular island formed by the mouths of the Ottawa, where, after a course of 600 miles, it debouches into the St. Lawrence. The city is built upon the left or northern bank of the St. Lawrence. The clear blue water of that river and the more turbid stream of the Ottawa meet near Montreal at so acute an angle that their waters do not mingle, but the line of junction may be traced for many miles below, the St. Lawrence water washing the right hand and the Ottawa the left hand bank.

The population of the city is 140,747 of whom 78,684 are of French and 28,995 of Irish origin. As to religion 103,579 are Roman Catholics. The last census which was taken in 1881 shows an increase of 33,522 in the preceding ten years. The total population of the Island is 193,171.

The estimated value of the real estate is 65,978,930 dollars, and the present municipal taxes amount to \$7.50 per head of the population. The length of the city is three and a half miles, and its breadth is two miles. It is narrowed, however, by Mount Royal, which, forming its chief ornament, rises boldly in rear of the city. Suburban towns and

# GEOLOGICAL MAP OF THE REGION AROUND MONTREAL.



villages, such as St. Cunegonde, St. Jean-Baptiste, St. Henri and Hochelaga, are spreading out fast, and the mountain will shortly be surrounded by contiguous buildings.

Every visitor arriving by the river must notice the Custom House, a handsome triangular building of gray stone, upon the river front, with its apex pointing eastwards, and a clock upon the east-This marks a triangular piece of ern tower. ground which, in old days, was formed by a little stream falling there into the main river. Upon this spot, on the 18th of May, 1642, Paul de Chomedey, Sieur de Maisonneuve, laid the foundations of Ville-Marie de Montréal, and here was planted that grain of mustard seed which, in the words of the enthusiastic Viment, would soon grow and overshadow the land. The story of the founding of Montreal is well told by Parkman, but we have space for only a short extract:-

"Maisonneuve sprang ashore, and fell on his knees. His followers imitated his example; and all joined their voices in enthusiastic songs of thanksgiving. Tents, baggage, arms and stores, were landed. An altar was raised on a pleasant spot near at hand; and Mademoiselle Mance, with Madame de la Peltrie, aided by her servant Charlotte Barré, decorated it with a taste which was the admiration of the beholders. Now all the company gathered before the shrine. Here stood Vimont in the rich vestments of his office. Here were the two ladies with their servant, Montmagny, no very willing spectator; and Maisonneuve, a warlike figure, erect and tall, his men clustering around

him. They kneeled in reverent silence as the Host was raised aloft; and when the rite was over, the priest turned and addressed them—'You are a grain of mustard seed, that shall rise and grow till its branches overshadow the earth. You are few, but your work is the work of God. His smile is on you, and your children shall fill the land.'"

The main point to be remembered in connection with the early settlement of Montreal is, that it was the result of religious enthusiasm. That is shown by the name Ville-Marie, the original name of the city. It was an attempt to found in America a veritable "Kingdom of God," as understood by devout Roman Catholics. The expedition was fitted out in France solely for that purpose, and the inception of the enterprise has many romantic particulars of "voices and revelations" and "providential occurrences" by which the zeal of its founders was supported and stimulated. They had need for all their enthusiasm, and opportunity for its exercise against the powerful Iroquois tribes, who determined to extinguish the infant settlement in the blood of the settlers. The character of Maisonneuve was a nable one. The people of Montreal have not, however, commemorated him as he deserves. Many of their streets and squares are named after obscure saints and obscurer sinners; or after people whose merits will be undiscoverable by the future historian. Politicians in abundance are commemorated who are now in their graves, where it is to be hoped their works do not follow them; but there are no worthy mementos of Champlain, Maisonneuve, or deTracy; of Vimont, Lallemand, or Brebeuf; of La Salle, of Hennepin, of Marquette; or of hundreds of other brave and devoted men who trod the streets of the old city. We have entered into their labours, and their memories ought to be perpetuated in the names of our prominent streets and squares.

The city of Montreal is built upon a series of terraces which mark the former levels of the river, or of the ancient sea which washed the bases of the Laurentian hills to the north. The geological formation is Silurian, the surface rock being Trenton limestone. In rear of the mountain the Trenton limestone comes to the surface, and it is from these beds that the grey stone is procured of which the city is chiefly built. Along the margin of the river black shales of a higher formation, the Utica, appear. The Island of Montreal exhibits no less than six different formations in the Lower Silurian. At St. Anne's, the western extremity, is the Potsdam sandstone. In that locality those curious perforations may be seen supposed to be worm burrows. Close to the Potsdam, near the railway station, the Calciferous formation comes up in a good locality for fossils. At the next station, Point Claire, the Chazy has a very extensive exposure; the stone for the Victoria Bridge was quarried there. A short distance further east the Black River limestone comes up, and at Montreal the Trenton limestone and Utica shales appear. The mountain which rises up behind the city consists of trap rock, which has forced its way through the limestone lying against it.

Mount Royal, from which the city derives its name, rises 700 feet above the river level. From its summit the whole Silurian plain spreads out in a panorama, broken only by the trap mountains, which suggest former volcanic disturbance. These hills lie in a line from N. W. to S. E., and mark a continuous dislocation in the rocks. Looking southwards, upon the left is Montarville, next is the Belœil Mountain with the ruins of a chapel upon the summit. A depression in the midst of this mountain is occupied by a lake of singular clearness and depth. The purity of the water has caused it to be a favourite source for the holy water in the Catholic churches, and hence its name, Lac du Saint Sacrament. Next, the Rougemont Mountain rises from the plain almost concealing the Yamaska mountain behind it, and to the right the conical shape of Mount Johnson or Monnoir sharply breaks the level surface. Sixty years ago this prairie between the St. Lawrence and the Richelieu was very productive wheat land, but continual crops have run it out, and it now awaits the steam plough, the high farming, and the capital, which alone can draw out its capabilities. The surface only of the ground has as yet been worked; abundant fortility still remains.

At the time of the first arrival of the French, in 1535, a large Indian town existed on the site of the present city, probably near the English Cathedral.

The skeleton of an Indian, who had been buried in a sitting posture, was found recently near Mansfield street, together with various objects of Indian pottery. Jacques Cartier, who was guided then by the chief to the top of the mountain, describes the town as being fortified with palisades, and built in the form of a circle. It was surrounded by fields of grain which gave evidence of the settled character of the population and their comparative civilization. He learned that the name of the town was Hochelaga. The eastern suburb of the present city, where Jacques Cartier probably landed, still retains that name, and it has also been retained as the name of the county. Jacques Cartier made no settlement in Canada, and Hochelaga was not again visited by Europeans until sixty years later. Champlain, the first colonizer of Canada, made an expedition up the St. Lawrence after founding Quebec. But the populous town described by Jacques Cartier had disappeared. Two aged Indians alone were found to conduct him to the summit of Mount Royal, and relate the story of the ruin of their people. Many traditions survive of the fratricidal war which broke out after Cartier's departure. If we are to believe the historian of the Wyandotts-Peter Dooyentate Clarke-himself a descendant of the tribe-the Senecas and Wyandotts, or Hurons, lived side by side at Hochelaga, in peace and amity until, in an evil moment, a stern chief of the Senecas refused to permit his son to marry a Seneca maiden. The indignant damsel rejected all

suitors, and promised to marry that man only who should kill the chief who had offended her. A young Huron fulfilled the condition and won the lady. But the Senecas adopted the cause of their chief and attacked the Hurons. At first they were unsuccessful, but the other tribes of the Iroquois assisted them, and the Hurons were driven westward, and were eventually almost exterminated by the implacable Iroquois. This romance of Hochelaga has found no poet or novelist to embellish and immortalize it. Our dark-skinned Canadian Helen brought "unnumbered woes" upon her people, but until some Homer arises to narrate the particulars, we shall never know what tragic fate befell her. Some vestiges of Ilion even still survive, but Champlain saw no trace of the triple palisaded town elaborately described by his predecessor.

The early history of Ville Marie is full of romance. Champlain, very unwisely, sided with the Hurons in the bitter war which was raging at the time of his arrival, and the French for fifty years struggled with difficulty against the enterprises of their implacable enemies. Montreal being nearer to the Iroquois cantons chiefly felt their fury, and in 1660, the whole island up to the palisades of the town was swept by Indian war-parties. A deed of heroism by which Dollard and 17 other Frenchmen devoted themselves to death alone saved the town. In 1665 the Marquis deTracy arrived from France with the Carignan regiment. He defeated and punished the Iroquois and established forts at St. Therèse, Sorel

and Chambly, to check their incursions. The two latter places still retain the names of the captains of his regiment who built the forts. Then Montreal rapidly grew into importance, and became the centre of the fur trade with the west, and of the expeditions to retaliate upon the English colonies, to the south, the atrocities which the Iroquois, the allies of the English, had inflicted upon Canada. From Montreal also started Joliette, Hennepin and La Salle on their adventurous careers of western exploration.

In 1722 Montreal was regularly fortified, with a bastioned wall and ditch, after plans by deLery. The lane in rear of St. James street, now called Fortification Lane, marks the line of the old walls demolished in 1808.

Upon Dalhousie Square stood the citadel. It had been the site of one of the Seigniorial windmills, and was a high hill overlooking the town. When Earl Dalhousie was Governor-General, the site was granted to the city and the land levelled.

The station of the Q. M. O. & O. Railway stands upon the site of the barracks occupied until 1870 by the English troops. They were called the Quebec Gate Barracks, and there a portion of the old deLery walls remained standing until 1881, when the ground was entirely cleared to make room for the depot. Then disappeared the last vestige and visible sign in Montreal of the French military power of former years. In an angle of the wall to the north the French Gevernors placed the Champ-de-Mars, still used as a parade ground, much extended

and surrounded by trees in later times. The powder magazine stood as a detached building, in St. James street; and the Recollet Gate in Notre Dame street, very near it, marked the western limits of the town.

Wolfe's victory, on the plains of Abraham, resulted in the surrender of Quebec, but it was not until September of the following year, 1760, that the French. power in Canada was finally broken by the surrender of Montreal. On the same day the army of General Amherst from the English Colonies, and of General Murray from Quebec, arrived before the walls. The city was not prepared for defence and deVaudreuil had no adequate force for resistance. The long struggle was over, and the white flag of France went down before the fortune of the English race. It was a dear conquest for England, because the colonists, freed from all apprehension, became restive, and the English, proud of their victories, became more arrogant; so it happened that only sixteen years later British troops were, in their turn, surrendered at Chambly and St. John. The British Governor escaped down the river to Quebec, and the Montrealers once more surrendered their city, but this time to Montgomery, commanding the army of the revolted colonists. During the winter of 1776-7 the city was occupied by the troops of the Continental Congress, and the astute and plausible Franklin practised his persuasive powers in vain to induce the Canadians to join the revolt. In the spring of 1777 the advance of the British troops

trom Quebec compelled the invaders to evacuate Canada, and the British flag once more floated over the walls of Montreal.

The history of our city from thenceforth becomes dull and uninteresting. It is the ordinary history of a mercantile town. Growing trade, extending buildings, material progress, in all directions. A slight glow of romantic adventure still clung to it during the contest for the fur trade between the North-West and the Hudson's Bay Companies. The head-quarters of the former were at Montreal, and here the fur-kings of the North-West lived and spent their profits in generous hospitality. When the fleets of canoes went out with supplies or returned with peltries, the narrow streets of the old town were crowded with adventurous voyageurs, and picturesque with savage and semi-savage costumes. But all that passed away with the fusion of the two companies, and Montreal settled down to the humdrum life of ordinary trade. Still the mingling of different creeds, languages and races at Montreal adds even yet a charm of variety to the city which none who have lived there ever forget.

With this rapid sketch of old Montreal, we now pass on to the Montreal of to-day, and a weary tourist will naturally ask first for information about

### HOTELS.

The Windsor Hotel, on Dominion Square is one of the finest hotels in America, whether for style of architecture, commodiousness, comfort or completeness. It is one of the chief of those palatial hotels peculiar to America, in which under one roof every comfort and convenience of life can be found. The main entrance is from the Square and opens into the grand rotunda where are situated the hotel office, the waiting-room, the telegraph and ticketoffice, the news-stand, coat-rooms. Closely connected by passages are the wash-rooms, the billiard room, the bar, the barber's shop, a haberdasher's shop and a chemist's shop. The rotunda has a domed roof handsomely frescoed, and is lit from the top by large sky-lights. A handsome marble staircase leads to the grand corridor 180 feet long by 30 wide, out of which opens a suite of handsome drawing rooms. On the same flat is the main dining-room, 112 feet long by 52 feet wide, marblefloored, and beautifully frescoed. A smaller diningroom, 60 feet by 40, opens out of this. The bedrooms are all supplied with hot and cold water, and are roomy and well warmed and ventilated. The hotel is handsomely and luxuriously furnished throughout, and its situation is healthy and airy.

The St. Lawrence Hall, on St. James street, ranks next to the Windsor and is the most centrally situated hotel in the city. It is opposite the post office and close to all the banks and business offices. Until the Windsor was built it was the most fashionable hotel and the one patronised by the Governors when they visited Montreal. It is now being enlarged and improved to meet every want of the travelling public.

The Richelieu Hotel, on St. Vincent street, is a very large hotel frequented chiefly by the French portion of the population. It is comfortable and well kept.

The Albion Hotel, on McGill street, is a large and comfortable hotel frequented by country merchants—a good commercial hotel.

Other hotels are the American, on St. Joseph street—very much resorted to by dealers in horses and cattle; the Canada Hotel, on St. Gabriel street, —a French Canadian hotel.

Omnibuses attached to the chief hotels await the arrival of all trains and steamers, and the visitor would do well to take his seat at once in the omnibus bearing the name of the hotel where he wishes to put up. Checks for baggage may safely be entrusted to the porter who bears the badge of the hotel he represents.

Cabs and carriages in great number await all arrivals of trains or boats.

#### CONVEYANCES.

Tariff of Cab Fares.

One-Horse Vehicles.—From any place to any other, (provided the time occupied does not exceed twenty minutes) for one or two persons, 25 cents; three or four persons, 50 cents. From any place to any other, (provided the time occupied does not exceed half an hour) for one or two persons, 40 cents; three or four persons, 60 cents. When the drive exceeds the time limited as aforesaid hour rates to be charged.

By the Hour.—For the first hour, one or two persons, 75 cents; three or four persons, \$1. For every spice equent hour: one or two persons, 60 cents; three or four persons, 75 cents.

Two-Horse Vehicles. — From any place to any other, (provided the time occupied does not exceed half an hour) one or two persons, 65 cents; three or four persons, 75 cents. When the drive exceeds the time limited as aforesaid, hour rates to be charged.

By the Hour.—One or two persons, \$1; three or four persons, \$1.25.

Fractions of hours to be charged at pro rata hour rates, but no less than one-quarter of an hour shall be charged when the time exceeds the hour.

Fifty per cent. to be added to the tariff rates for rides from 12 midnight to 4 a.m.

The tariff by the hour shall apply to all rides extending beyond the city limits when the engagement is made within the city.

Baggage.—For each trunk or box carried in any vehicle, 10 cents; but no charge shall be made for travelling bags, values, boxes or parcels, which passengers can carry by the hand.

Carriages are very numerous in Montreal. For excursions, or for a drive round the mountain, or a

visit to the cemetery a special bargain should be made. The best plan is to order a carriage at the office of the hotel, and thus prevent a wrangle. Strangers should avoid drinking largely of water on their first arrival. It is apt to cause diarrhoa when copiously drank in hot weather.

Horse Cars of the Montreal City Passenger Railway run as follows:

From Mile End to Dorchester Avenue, by St. Lawrence, Craig, Bleury and St. Catherine streets West, every 8 minutes, from 7 a.m. to 7 p.m., and every 16 minutes from 6.15 to 7 a.m. and 7 to 10 p.m.; last car leaves Mile End Depot at about 9.30, and Dorchester Avenue at about 10.15 p.m.

Between Hochelaga and Atwater Avenue, St. Cunegonde, cars every 11 minutes, from 6.10 a.m. to 9.30 p.m., by way of St. Mary, Notre-Dame and St Joseph streets.

Papineau Square to the West end of St. Antoine street, every 15 minutes, from 7 a.m. to 10 p.m.

St. Denis Street Line from Craig street to Mount Royal Avenue, from 7 a.m. to 9.30 p.m., every 15 minutes.

Omnibuses—Leave Post Office for Point St. Charles every 20 minutes, from 6.30 a.m. to 9.30 p.m.

Fare on all Lines 5 cents.

### RESTAURANTS.

These abound in the central part of the city, especially in St. James Street and Notre Dame Street. The chief are:—

Freeman's, No. 231 St. James Street; Alexander's, No. 391 Notre Dame Street; Compain's, No. 116 St. François-Xavier Street; The Bodega, No. 366 Notre Dame Street; Victor's, No. 145 St. James Street; Walker's No. 372 Notre Dame Street.

A stranger, having letters, would do well to obtain an introduction at the St. James' Club, in Dorchester Street, or at the Metropolitan Club on Beaver Hall.

### READING ROOMS

are at the Merchants' Exchange in St. Sacrament Street—the Mechanics' Institute in St. James' Street—the Young Men's Christian Association on Victoria Square.

### MONEY.

English gold is a legal tender at the rate of 4.863 dollars to the pound, but silver money is not a legal tender, and passes under its proportionate value. United States' money is taken at par when in gold or paper, but silver coins are at a discount. There are many brokers' offices where money may be exchanged. Weir's and Picken's, near the Post-office, are good places, but the Hotels all take foreign money at its proper value. The money in use in Canada consists of bank notes of \$5 and upwards, and Government notes of \$1.00 and upwards, all redeemable in gold on demand. The latter are a legal tender. The Canadian coinage is silver only, consisting of pieces of 5, 10, 20, 25 and 50 cents. Fractional paper currency was at one time issued, but it has nearly all disappeared.

### THE POST OFFICE

is on St. James Street at the corner of St. François Xavier Street, and almost facing the Place d'Armes. It is a large and handsome building of grey limestone with mansard roof.

Mails for England close three times a week, for the United States twice daily. Canada is a member of the Postal Union, and the postage to all countries in the Union is  $2\frac{1}{2}$  pence stg. or 5 cents per half ounce. For all parts of Canada and the United States the rate is 3 cents. City or drop letters are one cent. Postal cards at two cents are provided for England and the Postal Union, and at one cent for Canada and the United States. Transient Newspapers are one cent. All postage must be prepaid. The regulations for Book and Parcels Post and for other mailable matter as well as the hours of departure can best be learned on inquiring at the Hotel office as they vary from time to time.

### COMMERCE OF MONTREAL

The River St. Lawrence is 1,500 miles long and drains an area of 330,000 square miles. From Montreal to Quebec, a distance of 160 miles, its width varies from one to two miles. From a short distance below Quebec to the Gua of St. Lawrence it varies from 10 to 35 miles in width. Half way between Montreal and Quebec it widens out into Lake St. Peter which is 20 miles long and 9 miles wide.

At Quebec the tide rises 14 feet, but it ceases to be observed at the lower end of Lake St. Peter. The depth of the river is so great that Quebec is one Eastern was able to visit. From Quebec to Montreal the depth, excepting for a distance of 30 miles, mostly in Lake St. Peter, is never less than 30 feet. The work of deepening the channel on the flats of that Lake was commenced in 1851 by the Harbour Commissioners of Montreal, and has been steadily continued so that this year a depth of 25 feet at low water will be attained. Owing to these great efforts, the largest ocean vessels are able to reach our port. In carrying on these works 8,500,000 cubic yards had to be removed. The ship channel so deepened is 300 feet wide at its narrowest point.

The distance from Montreal to the Atlantic Ocean is a little under 1000 miles or to be precise, it is 986 miles from Montreal to the straits of Belleisle. The city is 250 miles above salt-water, and it is 315 miles nearer to Liverpool than is the City of New York. One third of the whole distance to Europe by way of the St. Lawrence is in comparatively smooth wa er. Westwardly the distance from Montreal to Chicago by the St. Lawrence system is 1,261 miles or 158 miles less than the distance from New York to the same city, while the canals of the St. Lawrence system aggregate only 70 miles against 350 miles of artificial navigation by the Erie Canal to Buffalo. From these few facts the importance of Montreal as a centre of commerce can be estimated.

The Harbour.—No visitor to Montreal should fail to walk along the river front, and inspect the wharves and quay. These were designed during the vigorous administration of Lord Sydenham. A solid revetement wall runs along the whole river front of the city, commencing at the Lachine canal, and continuing to the Current St. Mary; a distance of .one and a half miles. As the wall forms the outer edge of the river-street, that street is open to view from the river for its whole length. The wharves at which the ships discharge are ten feet below the level, so that the pedestrian, standing upon the wall and leaning against the protecting rail, may see at a glance the whole business of the port spread out below him. Close to the canal are the basins for the Allan line of steamers from Glasgow and Liverpool; then follow steamers from the Maritime Provinces and different European ports. then sailing ships, then the sheds of the London line of steamers and the Dominion line from Liverpool; then follow the splendid river boats plying between Quebec and Montreal; then succeed a crowd of smaller river steamers, wood barges, and, finally, sailing ships and steamers as far as Hochelaga. Here lie, at a distance of 900 miles from the occan, vessels from all the ports of the world, from England, with iron, dry goods, and general goods; from France and the Mediterranean with wines and groceries; from Germany, with glass and general goods; from China, with tea-alongside of vessels loading with return cargoes of grain, cattle, lumber, mineral phosphates and other productions of Canada. The wharves are not disfigured by unsightly warehouses, but the river street is as clear as a Parisian

quay.

The Maritime importance of Montreal will perhaps best be illustrated by an enumeration of the regular lines of ocean steamships which trade to the port, they are:-

Allan Mail Line, weekly to Liverpool.

Allan Line, weekly to Glasgow.

Dominion Line, weekly to Liverpool.

Beaver Line, weekly to Liverpool.

Donal son Line, weekly to Glasgow. Temperley Line, fortnightly to London.

Ross Line, fortuightly to London.

Great Western Line, fortnightly to Bristol.

Thomson Line, fortnightly to Newcastle-on-Tyne via London.

Canadian and Brazilian Mail Line, monthly to West Indies and Brazil.

White Cross Line, fortnightly to Antwerp.

Quebec Steamship Line, fortnightly for ports on the Gulf and Prince Edward Island.

Montreal and Acadian Line, fortnightly to St. John's Newfoundland.

Besides these, there are numerous steamers trading to the port which do not belong to any regular line. The fleet of river steamers plying to the different towns on the St. Lawrence and its tributaries adds to the busy appearance of the harbour.

The statistics of the business of the port for the year 1880, are:—

> Total value of exports..... \$30,224,904 value of imports...... 37.103,869 customs duties collected.... 5,232,783 tennage. ..... 628,271 sea going vessels.....

Of these 354 were steamships.

The quay or revêtement wall extends down to the Current St. Mary, but the wharves are continued much further down the river, past Hochelaga, to the Hudon Cotton Factory. The total length of wharf accommodation is 4.57 miles, of which two thirds is for ships drawing 25 feet of water. The port possesses every convenience for loading and despatching ships, such as steam elevators for grain and appliances for shipping cattle. Of late years shipments of cattle and of mineral phosphates have formed a large portion of the export business. In the year 1881 were shipped 32,602 head of cattle, and 45,175 sheep and pigs. The phosphates are shipped in the crude form of apatite of which there are enormous deposits in the Ottawa valley. In the year 1881, the export of this mineral amounted to 10,307 tons. The main items of export to Europe are wheat, corn, peas, oats, barley, flour, meal, potash, cheese, butter, lard, beef, petroleum and meats. The trade in cheese has developed rapidly. Last year the export of this article reached 623,437 boxes. In order to give greater despatch the harbour is lighted by the electric light under the Brush system, so that ships are loaded or discharged at night as well as during the day.

On a market day, that portion of the harbour allotted to river craft assumes a very lively appearance. Much of this business is in the hands of the Richelieu and Ontario Navigation Company, but there are many independent boats. That Company has a line of magnificent steamers to Quebec, leaving

Montreal every evening upon the arrival of the daily steamer from the Lake Ontario ports. It has a direct boat for Three Rivers twice a week, a daily boat for Terrebonne, and a boat twice a week for Sorel and the Richelieu river. Thes \_\_ver boats, with the ferry steamers, and steam tugs, fully occupy the wharves near the Bonsecours market. A railway track runs along the whole length of the river front upon the level of the wharves, and connects the different railways with the river and ocean craft.

Lachine Canal.—The St. Lawrence, upon whose abundant waters this fleet rests, becomes, a few miles west of the city, completely unnavigable owing to the Lachine rapids or Sault St. Louis. The Lachine Canal, which debouches into the harbour of Montreal, is the first of a series of magnificent works by which the trade of the west is brought to our doors. It is eight and a half miles long, and overcomes a total rise of 45 feet, its width is 120 feet and it has five locks, 200 feet long and 45 feet wide, with nine feet of water on the sills. The original scheme comprised a branch through the present Craig Street (then a small stream) to Hochelaga, below the Current St. Mary, thus opening up the deep and quiet bay at the foot of the current. This will, no doubt, be undertaken at some future day at a cost which now would seem fabulous. the meantime the Government is deepening the Canal to fifteen feet, and lengthening the locks to 270 feet.

In the spacious basins of the Lachine Canal, gather the steamers, schooners, barges and propellers which carry on the traffic with the upper river and lakes. While the wharves of the harbour proper are shore wharves and piers, the wharves of the Canal are all inclosed basins or docks. These last afford a total wharf frontage of 3.30 miles, of which one third of a mile is for eighteen feet of water and the remainder for twelve feet, in addition to the wharfage of the harbour as previously given. The total number of inland vessels which arrived in 1880 was 6,489, and the total inland tonnage was 1,044,380.

The waters of Lake Champlain drain into the St. Lawrence by the Richelieu, but there are rapids on that river which are overcome by a canal. Lumber is exported to, and coal imported from the United States by that route. The extent of the commerce carried on by means of the western canals, may be seen by a glance at the map. It reaches through all the great lakes-to Duluth and Fort William on Lake Superior, Chicago and Milwaukee on Lake Michigan, Collingwood and Goderich on Lake Huron, Buffalo and Cleveland on Lake Erie, Hamilton, Toronto, Kingston and Oswego on Lake Ontario. Then the Ottawa river 600 miles long flows into the St. Lawrence at Montreal and brings the trade of all its vast valley. The rafts of timber from the Ottawa and its tributaries for shipment at Quebec, are not seen at Montreal. They always pass down behind the island by the Rivière-des-Prairies, which falls into the St. Lawrence below the city. The rapids of the Sault-au-Recollet on that branch of the Ottawa are not so formidable as the Lachine rapids or Sault St. Louis.

Leaving the Lachine Canal for the upper waters are many independent steamers, besides steam tugs for the barges and returning lake craft. A weekly line of steamers runs to Duluth at the head of Lake Superior. Another weekly line runs to Chicago at the head of Lake Michigan. A daily line leaves for Hamilton at the western end of Lake Ontario, and another daily line for Ottawa on the Ottawa river. All these call at the intermediate ports. The grain exported from Montreal is for the most part transhipped into barges by steam elevators at Kingston. It arrives there from Chicago, Milwaukee, Toledo, Detroit, and other western ports in lake craft—usually schooners. Some of it comes by rail from Goderich, Collingwood, or Midland City, on Lake Huron, and this route is gaining upon the former; but, in any case, at Kingston the grain is loaded upon canal barges, each carrying 18,000 to 20,000 bushels, which are towed down the canals by propellers and put alongside the ocean ships at Montreal. There is an economy in the transhipment, because each kind of craft is constructed fully to comply with all the varied conditions on the long inland route, such as different depths of water. Besides, in the summer months, the handling of the grain keeps it in good condition.

Tourists who wish to go westward by the ex-

cellent boats of the Richelieu and Ontario Company, can avoid the delay of the canals by taking the Grand Trunk Railway to Prescott or Brockville. They can leave six hours later and catch the steamboats at these ports, by this means passing through the Thousand Islands and Lake Ontario, and avoiding the heat and dust of the railway cars. It does not answer, however, to take the boats when close connections have to be made and time is limited.

### THE RAILWAYS OF MONTREAL.

It is not sufficient in these days that a city should be situated at the intersection of great water ways, it is also necessary that it should be the centre of converging railways. During the past few years Montreal has made great advances in this respect, and in a very short time the city will possess the same relative position of importance in winter by railway, as it does in summer by steamships.

The Grand Trunk Railway is of first importance. By it Montreal is connected with the western provinces, and with Chicago and the Western States. On the south it connects at Rouse's Point with the railways for New York city, for Ogdensburg, and the whole system of roads in western and southern New York. On the east it reaches the seaboard at Portland, and at Quebec it connects with the Intercolonial Railway, and thus with the Maritime Provinces. It passes through Sherbrooke, the chief city of the Eastern Townships. It is in

reality, as well as in name, the Grand Trunk Railway of Canada, for with it is now amalgamated the Great Western Railway to Detroit, and its total length is 2,200 miles. At Montreal the workshops and the head offices are located, and here the railway crosses the river by a bridge which is one of the great engineering works of the world. A hand-some and commodious building has been erected for the chief offices of this company at Point St. Charles.

The Quebec, Montreal, Ottawa, and Occidental Railway is a road which is of great importance to the city, although comparatively recently opened. It extends to Quebec along the north shore of the river, and passes through the city of Three Rivers and the oldest settlements in the country. Westward it reaches to Ottawa, but this part of the road has recently been acquired by the Canadian Pacific Company. The terminal stations at Montreal are, for the present, at Hochelaga and Mile-end, but, on Dalhousie Square, on the site of the Quebec Gate Barracks, a handsome and commodious depot will be completed this year. The approach to this from Hochelaga along the river bank is an engineering work of great magnitude.

The Central Vermont Railway.—This is a very favourite route, either to New York or Boston. It crosses the Richelieu river at St. Johns, and runs down on the eastern side of Lake Champlain to Troy, where it connects with the Hudson River

Railway. For Boston it connects at White River Junction with the New England roads.

The South Eastern Railway is another most important road. By this, Montreal is connected with the whole system of New England roads, with the seaboard at Boston, and with many beautiful routes through the White Mountains—the Switzerland of North America.

The Canadian Pacific Railway.—The head quarters of this gigantic undertaking are at Montreal. The company have purchased the Q. M. O. & O. road to Ottawa, and from that point Montreal will be able to reach out along the upper Ottawa valley to Lake Nipissing, Lake Huron, Sault St. Marie, Manitoba, and the Pacific Ocean, and also by means of the Toronto and Ottawa railway, now in progress, it will possess an alternative route to western Canada and all its railway system. Another bridge is to be built a little above the Victoria bridge to accommodate the traffic which this road will bring, and transfer it to the system of roads or the south side of the river. Large portions of this railway are ready, and before long the branch to the Sault St. Marie will be completed.

Besides these greater systems of railway there are several minor roads from Montreal, such as that to Sorel on the Richelieu, to Huntingdon at the south-west corner of the province, and to St. Jerome on the north.

The road to Sorel forms part of a system called

the Great Eastern, intended to extend to Quebec on the east, and to Dundee on the west. At Dundee it will be connected with the Ogdensburg Railway, and thus open out a route to the west, south of Lake Ontario.

A company has been formed to tunnel the riverbed opposite Hochelaga, and thus connect with the south shore at the east end of the town. All the railways are connected with the shipping by a line of rails upon the wharves the whole length of the city, which is worked by the Grand Trunk Railway under the supervision of the Harbour Commissioners for the convenience of all the companies and in the interests of the trade of the port.

The Victoria Bridge.—This wonderful triumph of engineering skill was completed in 1859, from the designs of Robert Stephenson and A. M. Ross, ably carried out by the energy of James Hodges. The bold idea of a bridge to span the St. Lawrence did not, however, originate with them, as, in fact, the Honourable John Young in 1847, and Mr. T. C. Keefer in 1851, had, long before the English engineers rame out, demonstrated its feasibility and pointed out the location which was afterwards, with slight modifications, adopted. The engineers skilfully availed themselves of a ledge of rock, which crosses the river from Point St. Charles to St. Lambert's, upon which to found their superstructure.

The bridge is 9,184 feet in length. There are 25

tubes, which are supported by 24 piers and the two terminal abutments, or, to be more precise, there is a centre tube, and on either side six pairs of double tubes. The centre tube is detached at both ends; and the double tubes are bolted together and to the piers at their inner junction, and free at their outer ends. These free ends rest upon rollers, and, as openings are left between each set of double tubes, the expansion and contraction caused by the extremes of Canadian climate are amply The tubes are of wrought boiler provided for. plate iron, built up with most careful calculation of varying thicknesses of plate, and stiffened with angle-iron. They are of the uniform breadth of 16 feet, and are arranged for a single track within. Their height varies from 18 feet 6 in. at the terminal tubes to 22 feet for the centre tube. The centre tube is 60 feet above the summer level of the river. Besides the openings for expansion, windows are placed in the tubes to afford light. All the spans are uniformly of 242 feet, excepting the 330 feet. centre, w1

The are built of limestone of the same formation, the Chazy, but taken from two localities, one at Point Claire, on the Island of Montreal, and the other at Isle Lamotte, in Lake Champlain.

The dimensions of the piers at the summit are 33 feet in the line of the river by 16 feet in the line of the bridge. They descend to a point 30 feet above summer level, very gradually increasing in size. At this point the masonry is extended hori-

zontally 10 feet on the up-stream side, from whence it descends, at an angle of 45 degrees, to a point 6 feet below summer level, and thence perpendicularly to the bed of the river. The main increase in the size of the piers is thus upon the up-stream side; the other sides, however, increase slightly as they descend. The current runs at the bridge at the rate of seven miles an hour, and the pressure of the ice when piling and shoving in the spring and fall is enormous. The horizontal gain of 10 feet in the up-stream dimension of the piers prevents the ice from reaching the shaft, and the sharp edges to which the piers are brought upon that side form saddles upon which the ice cannot rest, but must break asunder or glide aside. The dimensions of the piers at their foundations are 92 feet by 221 feet. The abutments are 242 feet by 34 feet at the top, and 290 feet by 92 feet at the foundation. The entrance to this wonderful structure is between high parapets of massive masonry, hewn in Egyptian style. Over the entrance, cut into the lintel, is the inscription:-

ERECTED A.D. MDCCCLIX.

ROBERT STEPHENSON AND ALEXANDER M. ROSS ENGINEERS.

Over the lintel, just in front of the first tube, is inscribed
BUILT BY JAMES HODGES

FOR SIR SAMUEL MORTON PETO, BART.
THOMAS BRASSEY AND EDWARD LADD BETTS
CONTRACTORS.

The iron for the superstructure was all prepared at Birkenhead and sent out, each piece so marked as to go readily into its place. The first stone was laid on July 20th, 1854, and the first passenger train crossed December 19th, 1859.

The following data, from Mr. Legge's excellent little book about the bridge, are given for the benefit of visitors who may be fond of figures:—

Cubic feet of masonry, 3,000,000 feet; tons of iron in tubes, 8,250; number of rivets, 2,500,000; painting on tubes, 30 acres, four coats, equal to 120 acres; force employed, 3,040 men, 142 horses, 4 locomotives. Total cost 6,300,000 dollars.

Strangers desiring to visit the bridge will require to obtain a pass from the Grand Trunk Railway office at Point St. Charles.

Manufactures of Montreal.—Montreal is not only a centre of commerce, but the most important manufacturing city in the Dominion. The manufacture of boots and shoes employs about 3,000 hands, and the product of the numerous factories is enormous. The largest sugar refineries in Canada are at Montreal. The largest cotton mill in the country is that of the Hudon Company, at Hochelaga. There are two silk factories, a large rubber factory, many large clothing factories employing in the aggregate 2,500 hands; factories of cards, boxes, paints, soaps, cements, drugs. On the canal are saw-mills, sash factories, rolling mills, nail works, engine and machine works.

There are five establishments for making sewing machines. The edge tools—axes, augers, &c., of Montreal make are celebrated for excellence. At the machine shops of the Grand Trunk Railway everything connected with railway machinery is manufactured. There are carpet factories, rope factories, large binderies, large printing offices. Over 2,500 hands are employed in the tobacco factories; over 300 in the breweries. To give an account of the various manufacturing industries of the city would require more space than can be afforded in a guide book.

## WATER WORKS.

The water supply of the city is taken from the St. Lawrence, about one mile above the head of the Lachine rapids, at a point 37 feet above the summer level of the harbour of Montreal. One branch or the aqueduct starts at that point, and another branch starts from a point 3,000 feet above. Both unite and form a canal, 26,200 feet long, to the Wheel House at the west end of the city where there is a large settling pond. The Wheel House is a substantial stone building, containing waterwheels and steam engines, by which the water is pumped either directly into the city mains or into the large reservoir. The water from the wheels after it has done its work of pumping is carried away into the river by a tail-race 3,500 feet long. There are two reservoirs; the larger is at the head of MacTavish street on the side of the mountain.

It is 810 feet long, 377 feet wide, and 24 feet deep. It is dug out of the solid rock, and contains 36½ millions of gallons. From it the water is pumped by a steam engine to the small reservoir, 200 feet long by 80 feet wide, situated 218 feet further up on the mountain side. This has a capacity of two millions of gallons, and supplies all the city above the level of Sherbrooke street. All the work has been constructed in the most substantial manner, and is worth the inspection of all interested in engineering matters. It cost the city six million dollars, which amount was raised by bonds secured by the water-rates.

# PARKS AND SQUARES.

Mount Royal Park.—Kind friends from the upper provinces sometimes ask, in the conclusive manner generated by the free air of the west, "What would your town be without the mountain?" To which the Montrealer is constrained meekly to reply, "not very much, for if the mountain were levelled our city would look as dull as any of the flat western towns." But then Montrealers have no intention of flattening cut their mountain, for although they are often reminded by strangers from the east that it is a very small mountain-nothing but a hill in fact—they are proud of it such as it is, and do not wish it to be higher. They feel that it is a great ornament to their city, and it answers their purpose much better than Mont Blanc or Mount Washington would, because, being the height it is,

they have been enabled to turn it into a park, which is their delight, and will be that of their children.

The Mountain Park covers 430 acres. It was acquired by the city in 1874. It is under the control of three commissioners, members of the City Council, who have secured the professional assistance of Mr. Frederick Law Olmstead, of New York, a gentleman of great artistic taste and wide experience in landscape gardening. Under his advice the park has, for the most part, been laid out, as far as it has been laid out at all. In reality very little has been done excepting the construction of roads, for the work of laying out such a park as this is not one which can be hurried. Indeed, any "laying out" in the strict sense of the word is very earnestly to be deprecated, for the mountain already possesses so many natural advantages that it is far easier to spoil it than to improve it by a lavish expenditure of money. In an admirable little book written by Mr. Olmstead upon the subject of the artistic development of this property, he shows that it is only by following in the lines which nature has already laid down, and by bringing these half hidden, but characteristic beauties fully to light by the resources of art, that the most can be made of the wonderful possibilities of the place.

In preparing his plans, Mr. Olmstead has adopted names expressive of the characters of different parts of the park. He calls the highest part of the mountain where the soil is thin and rocky, and the aspect is arctic, the Upperfell. Lower, on the southern spur, near the spot known to natives as "the Pines," is what he calls the Brackenfell, from the abundance of ferns found there. Opposite the Brackenfell, to the west, lies an expanse of rolling, grassy, park-like turf, this he calls the Glades. The steep declivities around which winds the ascending road he calls the Cliffs. The forest land through which this road passes is the Underfell. The bare land towards the north, near the upper reservoir, he calls Cragsfoot. At the north end of the mountain is Piedmont, and the level plain which stretches out towards St. Jean Baptiste village, known vulgarly as Fletcher's Field, he designates Côte Placide. Following out the indications expressed by these happily-chosen names, we may grasp the whole idea of the artist in designing the plan, and understand what he means by following in the lines which nature has traced. The vistas of the Glades must not be obscured, nor the Fells deforested, nor the wildness of the Crags moderated, nor the breezy uplands of Piedmont obstructed, nor the grassy expanse of Côte Placide cut up and disfigured, but whatever is done must be subordinate to the genius of the place. The approaches to the park are from Bleury street and from Peel street. Description of scenery is more the province of the poet than of the writer of guide books. Those who visit it will see for themselves, and those who do not can obtain no adequate idea from a verbal description. One peculiar feature is described by Mr. Olmstead in the following words:—

"Among properties of its class your mountain possesses one marked advantage over all others. I mean that of noble landscapes extending far beyond its borders. These are of such extent and so composed, and their foregrounds, within the property, are to be so easily adapted to increase their value; their interest is so varied according to the direction of the outlook, and the passing effects of clouds and atmospheric conditions, that it is not only impossible to speak of them in adequate terms of admiration, but, trying to take a business estimate of them, and seeking standard of comparison for the purpose, it will be found that the best that other communities have been able to obtain by expenditures counting in millions of dollars, is really too insignificant to be available for the purpose."

The views over the surrounding country are indeed exceedingly fine. On the south is the level prairie dotted with villages, from Laprairie, in the distant bay on the right, to Varennes. The mountains rising abruptly from the plain are, commencing from the west, Monnoir, or Mount Johnson, Shefford, Rougemont with the Yamaska Mountain behind it, Belæil and Montarville. In the remote distances are the Adirondacks in New York, and the Green Mountains in Vermont. From the east end the spectator looks down the valley of the St. Lawrence, and may see to the left the course of Rivière-des-Prairies to its junction below the island; far off on the left are the Laurentian Hills. But thoroughly to enjoy the beauties of

the Mountain Park the tourist should follow the road across the Glades westwards and cross the Protestant Cemetery to the Belvedere conspicuous on the western summit. From that point the lower valley of the Ottawa opens out. The Lake of Two Mountains, Lake St. Louis, the two northern mouths of the Ottawa, and the fertile island of Montreal are spread out as on a map, while on one hand the Protestant Cemetery, and on the other the Catholic Cemetery glisten with monuments shining through the foliage.

Omnibuses leave the post office for the Mountain Park at short intervals in fine weather. Refreshments can be had during the season at the restaurant on the summit, near the Peel street steps. Pedestrians can reach the top of the mountain by steps above Peel Street or above University street. There are also many paths of easy grade.

St. Helen's Island.—This island was a few years ago opened to the public for a park. It commands an excellent view of the city, and, being beautifully wooded, is a pleasant place for a ramble. Access is obtained by the steamer Filgate, which plies regularly to it from the wharf opposite the Bonsecours market. Refreshments can be had on the island, and swings and other amusements are provided for children. There is a swimming bath at the lower end. The island is named after Helen Bouillé, the wife of Champlain. She was the first

European lady who visited Canada. It belonged at one time to the Barons of Longueuil, but was sold to the British Government who used it for many years as a depôt for military stores and a station for troops. The fort and barracks still remain. When the British troops were withdrawn from the country it passed to the Canadian Government.

Viger Square, in St. Denis street, has been very prettily laid out with gardens and conservatory for the accommodation of the eastern part of the city.

The Champ de Mars, upon Craig street, in rear of the Court House, is a fine exercise ground for troops, 240 yards long by 120 wide. It is surrounded by a line of Lombardy poplars. It belonged to the Imperial Government, and in former years, when British troops were stationed in Canada they were paraded here, and the place was a favourite resort of strangers. The City Hall and the Court House occupy the south side. An open square with a fountain in the centre leads to

Jacques Cartier Square, which has a fine outlook upon the river. This square is ornamented by two Russian guns, trophies from Sebastopol, and presented to the city by the Imperial Government. A column surmounted by a statue of Lord Nelson is placed at the head of the square. This column was erected in 1808, by the merchants of Montreal, shortly after the death of the Admiral at Trafalgar. It has recently been partially repaired, and the bas-

reliefs represent passages in the life of the hero. Nelson was on the Quebec station in command of the "Albemarle" in 1782, and had a narrow escape of becoming a Canadian; for being violently enamoured of a fair Quebecer, he was with difficulty torn away by his fellow-officers and prevented from marrying her.

Victoria Square, at the western end of St. James' street, is upon the site of the old hay-market. Upon it is a colossal statue of the Queen in bronze, by Marshall Wood, an English sculptor.

Dominion Square is upon the rising ground more to the west. It is the finest square in Montreal as to site. The Windsor Hotel, the new Cathedral of St. Peter, St. George's Church and Rectory, and the many other churches close to it give it importance architecturally. It also commands a fine view of the mountain.

Place d'Armes, which for stately buildings is worthy of attention. The Church of Notre Dame forms one side, and the other three sides are occupied by fine buildings. The Bank of Montreal is conspicuous with its Grecian front. Next is the Canada Pacific Railway Office. Upon the eastern side with ornamental front and mansard roof, is the Jacques Cartier Bank. The Ontario Bank is opposite. At the corner, in Ohio stone, is a building now occupied as the Royal Insurance Office. The Seminary of St. Sulpice, adjoining the Church, with

its mixture of architecture, half of the present day and half of the Norman French style of two centuries ago, is a fit emblem of old Montreal, now fast changing into a new city.

Dufferin Square is a small square on Dorchester street, occupying the site of the old Protestant Burying Ground. The monuments and remains were removed to Mount Royal Cemetery.

### PUBLIC BUILDINGS.

The Court House, situated in Notre Dame street, between the Champ de Mars and Jacques Cartier Square, is a handsome building of grey Montreal limestone, in the Grecian style, 300 feet long, 125 feet wide, and 76 feet high. All the courts have their sittings here, and offices are provided for all the departments of the administration of justice. The building is divided by iron sliding doors into fire-proof compartments. The Advocates' Library, which occupies a portion of it, is very complete in the subject of old French civil law. The usual appendage to a Court House

The Gaol is two miles farther east, very solid and substantial and ugly, with its surrounding wall, but not interesting.

Victoria Armory, facing the Champ de Mars an immense building, in the side chambers of which were stored all the arms and matériel of the city militia, and in the capacious hall are, or were, drilled the city battalions. It is a building worthy of notice from its carefully-planned unsuitability to its intended use. The windows are low down, and unguarded by any flanking towers, and the arms would require as many men within to defend them as there might be in an attacking crowd without. The enormous stretch of roof was erected without reference to the weight of snow it would have to sustain, and so it fell in one winter's day before it could be shovelled clear. The city saved money, however, in the first instance by adopting the cheapest plan. The state of the building speaks well for the state of the country, and gives promise of the time "when swords shall be turned into ploughshares."

Bonsecours Market, on St. Paul street, near Jacques Cartier Square, is a very large and substantial building, which the tourist who wishes to see the Lower Canadian peasantry would do well to visit on a Tuesday or a Friday. Under this one roof, and from the market carts and booths around, every sort of eatable can be purchased, from maple sugar to mutton and fish. Vegetables of all sorts testify to the fruitfulness of the surrounding country. All sorts of cheap clothing, baskets, little shrines, images, and wooden shoes, are displayed to tempt the rustic purse, and restaurants of primitive style to tempt the rustic stomach. A poor man of simple taste finds here everything he may require for horse or person. There are six other markets in the city, but this is the one best worth a visit. The length of this building is nearly 500 feet, and its appearance when crowded on a market day is very lively.

The Custom House is a handsome triangular building with a tower, situated on the river-front on a lot of land formerly called Pointe-à-Callières, because in old French days, when the little stream, now covered in, was visible, it separated this point from the city, and Monsieur de Callières' house was built there, outside of the walls, which then followed the line of the north side of the present street.

The Examining Warehouse is further westward on the river-front, near the entrance to the Lachine Canal. It is a very commodious stone building, with every appliance for storing and handling goods.

The City Hall.—This is a very imposing and handsome building close to the Court House. It is 485 feet in length, and is built in a adaptation of modern French style with lofty mansard roofs and central pavilion. All the municipal offices are in this building, including the water-works and fire-alarm offices. The Recorder's Court and Police office are in the basement. The city is governed by a Mayor, elected annually, and twenty-seven aldermen. Three aldermen, one of whom retires every year, are elected by each of the nine wards of the city.

The Harbour Commissioners' Building. - This commission consists of members nominated partly by the Montreal Board of Trade, the Corn Exchange and the City Council, and partly by the Dominion Government. Its duties are to watch over the harbour to keep up the standard depth of water, to keep the wharves and quays in good repair, to extend them when required, to allot places to incoming vessels, and generally to supervise all n aters connected with the commerce of the city other than the collection of custom duties. The Board has also care of the channel of the river as far as Quebec. Under its direction all the operations of dredging and removing shoals have been carried on for a long series of years, and to its enlightened views of the destiny and capabilities of the city are due the present commodiousness and efficiency of the port. The plant engaged in this work consists of eight steam dredges, two stone-lifting barges, and eight tugboats.

The commission occupies a large cut-stone building adjoining the Examining Warehouse. In the basement of the building the engines for the electric lamps which light the harbour will be placed.

The Inland Revenue Office is a building on Custom House Square and is now undergoing extension. This square was in old times the market place of the town. The present building was erected in 1836 tor a Custom House.

The Board of Arts and Manufactures is a commission nominated by the Government of the Province of Quebec for holding industrial exhibitions, carrying on schools of technical art, and generally watching over the industrial interests of the province. It occupies the large building at the east end of the Champ-de-Mars, formerly occupied by the Geological Survey Museum.

The Board of Agriculture is similarly constituted to the preceding, and has care of all public interests relating to agriculture. It holds exhibitions annually in conjunction with the former Board. Its offices are in St. Gabriel street.

### THE CHURCHES OF MONTREAL.

From what has been said at page 17 concerning the early settlement of Montreal, a stranger will be prepared to find a large number of churches. Tourists are always struck with this peculiarity, and Mark Twain in a speech at a public dinner at the Windsor Hotel said that he "never was in a city before where one could not throw a brick-bat without breaking a church window." The action and reaction constantly going on in a community containing an unusual number of earnest men of all conceivable shades of ecclesiastical opinion naturally excites a corresponding amount of zeal which has crystalised into stone and mortar. There is, however, a vast amount of tolerant feeling in religious matters which quietly tides over disputes

when they threaten to be dangerous, and demonstrates alike in Protestant and Catholic the falseness of Rousseau's maxim that "it is impossible to live at peace with people whom one believes to be eternally lost." In the old times, just after the conquest, the Protestants used one of the Roman churches for worship after the morning mass. For twenty years after 1766 the Church of England people occupied the Church of the Recollets every Sunday afternoon. The Presbyterians used the same church before 1792, and when the congregation moved to their first church in St. Gabriel street they presented to the priests of the Recollet church a gift of candles for the high altar and of wine for the mass, as a token of good-will and thanks for the gratuitous use of the church. These days have passed away, and every congregation now has its own church. Many of the buildings are very handsome. Commencing with the Roman communion there are the

Cathedral of St. Peter. — This building, which is now in course of construction, occupies one of the finest sites in the city, at the corner of Dominion Square and Dorchester street. It is designed to reproduce, on a smaller scale, all those features of St. Peter's at Rome which are suited to the climate. It will have the same façade, in classic style of architecture, and be surmounted by a similar dome. The ground plan is cruciform, like its prototype, and the arms of the cross are rounded

both at the tribune and at the ends of the transept-It is to have a grand portico surmounted by statues, and smaller domes are to light the side chapels and The roof will, however, be sloping in order to throw off the snow. With this alteration the church will be a reproduction of the grand Basilica. The dimensions are as follows: -Length of main building 300 feet, portico 30 feet, total length 330 feet; breadth at transept 225 feet; height from pavement to ridge of roof 80 feet; height of dome with lantern ball and cross 250 feet; diameter of dome upon the inside 70 feet; width of nave 40 feet. These dimensions are as near as possible one-half those of the great Roman church, and still the building will surpass all other churches in America as to size. The exterior is plain, but the intention is to make the interior as magnificent as possible, after the manner of Italian churches. The present humble cathedral in brick will no doubt be swept away on the completion of this. The large building in the rear, facing towards the river, is the Bishop's palace. The whole design originated with Monseigneur Bourget, the former Bishop, now Archbishop in partibus, after his church and palace in St. Denis street were destroyed in the great fire of 1852. Like its great prototype it was commenced before the money to finish it was all in hand, and the work is stopped awaiting further contributions, which will no doubt come in due time.

The Parish Church of Notre-Dame, erroneously called by many the Cathedral, stands upon the Place d'Armes. It is built of cut limestone, in the Gothic style, and is much admired for its plain and simple stateliness. The length of the church is 255 feet, and its breadth 134 feet. It will accommodate 10,000 people. The two principal towers are 220 feet high, and afford from their summit a broad panorama of the country around. The interior has been recently decorated in a somewhat florid manner. The carved woodwork of the choir is especially fine. At high mass when crowded with worshippers, and when the choir is filled with robed ecclesiastics, officiating at the stately ceremonies of the Roman church, the effect is very imposing. The south-west tower is opened in summer, and visitors may ascend to the top on payment of twenty-five cents. In ascending, the great bell, the largest in America, weighing 29,400 lbs., can be seen. There are ten bells in the towers. The name of the large one "Le Gros Bourdon" is Jean Baptiste. He is only heard on great occasions. The two largest of the other bells are christened Maria-Victoria and Edouard-Albert-Louis. They weigh respectively 6041 and 3633 pounds. As for the view from the summit, Mr. W. D. Howells thus describes it:

"So far as the eye reaches it dwells only upon what is magnificent. All the features of that landscape are grand. Below you spreads the city, which has less that is merely mean in it than any other city of our continent, and which is everywhere ennobled by stately civic edifices, adorned by tasteful churches, and skirted by full-foliaged avenues of mansions and villas. Behind it rises the beautiful mountain, green with woods and gardens to its crest, and flanked on the east by an endless fertile plain, and on the west by another expanse, through which the Ottawa rushes, turbid and dark, to its confluence with the St. Lawrence. Then those two mighty streams commingled flow past the city, lighting up the vast champaign country to the south, while upon the utmost southern verge, as on the northern, rise the cloudy summits of far-off mountains."

This is a pleasing tribute, coming from the author of such books of travel as "Venetian Life" and "Italian Journeys." Mr. Howells continues:

"As our travellers gazed upon all this grandeur their hearts were humbled to the tacit admission that the colonial metropolis was not only worthy of its seat, but had traits of a solid prosperity not excelled by any of the abounding and boastful cities of the Republic. Long before they quitted Montreal they had rallied from this weakness, but they delighted still to honor her superb-beauty."

The present church occupies almost the same site as one built in 1672; it was a long low structure with a high pitched roof and stood out across Notre Dame street. It was pulled down in 1824 to make room for the present building, which is one of the largest churches on the continent.

Notre Dame de Bonsecours.—Sister Marguerito-Bourgeois founded this church in 1673. It was.

built for the reception of a miraculous statue of the Virgin, which was entrusted to her by the Baron de Fancamp, a priest, and one of the original proprietors of the island. Sister Bourgeois' church was burned in 1754, and in 1771 the present church was erected. It is a quaint old church, in a style scarcely met with out of Normandy, and should be visited in connection with the Bonsecours market, which stands close to it. Shops are built up against it after the manner common in old European cities.

St. Patrick's Church, in Lagauchetiere street, is well worth a visit. It is built in the Gothic style. of cut stone, and is very beautifully finished and decorated in the interior. It will seat 5,000 people, It is 240 feet long and 90 feet broad. It is the church of the Irish Catholics, and the preaching there is in the English language.

The Jesuit's Church.—At the conquest the British Government confiscated all the Jesuits' estates, and their revenue to this day is devoted to educational purposes. In 1848 the Jesuits were invited by the late Bishop to settle again at Montreal, and in 1865 they completed the present church. It is beautifully frescoed within, and decorated in Roman style. The singing at the evening service is particularly good. There is a sermon in English every Sunday evening. The church is 194 feet long and 96 feet wide; the transept is 144

feet; height of nave, 75 feet. The college of St. Mary adjoins the church.

Two churches deserve especial notice, as being a new departure in Canadian art. These are the churches of Notre Dame de Nazareth and Notre Dame de Lourdes. Both of them were designed and painted in fresco by M. Napoleon Bourassa, and a school of young men under his direction. They mark the rise of a native school of art applied to church decoration, which we may well hope will achieve great things. In these, and more especially in the latter of the two, the attempt is made to take one subject and illustrate it thoroughly, making all the details subordinate to the expression of one idea. The church of Notre Dame de Lourdes is to Montreal what Santa Maria Novella was to Florence, it marks a point in the art history of the city. Although in after years many finer paintings than these of Cimabue and Ghirlandaio were produced by the Florentine school, those at Santa Maria Novella will always be doubly interesting, not only for their intrinsic merits, but because they were the precursors of greater works. It is not that we wish to institute comparisons between the work of M. Bourassa and of Ghirlandaio, but to give him the credit of being the first in Canada, and probably in America, who has applied the art of painting to the adornment of Christian churches in the broad and thorough manner so common at one period in central Italy.

Notre Dame de Nazareth. - This church is in St. Catherine street, near St. George street. It is placed between the Asylum for Blind Children and the Orphan Asylum. These institutions are built of brick, but the façade of the church is of limestone, and its style is Norman. The interior consists of a nave with a flat ceiling, on each side of which is a row of columns supporting a gallery, or rather an arcade. These arcades have smaller columns in front, and were probably suggested by the closed galleries for women, which were common in early Christian churches, and of which one specimen still remains at St. Agnese in Rome. The paintings commemorate incidents in the early life of our Lord, his birth, his flight into Egypt, his poverty and labour at Nazareth. Over the altar he is painted as the Good Shepherd, and around him are the four Evangelists. The architecture of the interior is light and graceful, the colours are harmonious, and the effect is very pleasing.

Notre Dame de Lourdes.—This church has been built and adorned with one idea—that of expressing in visible form the dogma of the immaculate conception of the Virgin Mary. A dogma which was declared to be "of faith" first by Pope Pius IX in 1854, although it had been held for many hundred years by numbers in the Roman church as a pious and permissable opinion.

The architecture of the church is Byzantine and Renaissance, such as may be seen at Venice. It consists of a nave with narrow aisles, a transept and a choir. The choir and the transept are terminated by circular and domed apses, and a large central dome rises at the intersection of the transept. The facade is of white marble. The portico is surmounted by a rose window and by two galleries of round-headed arches. Projecting wings on either side are intended to be completed with domes. It is a small church, but the proportions are just and harmonious. The nave is 50 feet long, 50 feet high, and 25 feet wide. The dimensions of the transept are precisely the same. The choir is 26 feet long and 26 feet wide. The large dome is 26 feet wide and 90 feet high. The total length of the church is then 102 feet, and total length of the transept is 76 feet, including the dome.

The idea of the architect and painter, M. Bourassa, includes not only the dogma of the immaculate conception proper, but the kindred mystical idea of the predestination of Mary. The first picture on the roof of the nave represents the promise of the redemption made to Adam and Eve. They are prostrated before the Lord, who addresses the serpent. The text illustrated is Gen. iii, 15, as in the Vulgate, "She shall bruise thy head." The second panel is the sacrifice of Abraham, the text is the covenant made with Noah, Gen. ix, 11, 16. The third represents the arrival of Rebecca before Isaac, the text is the promise made to Abraham. The fourth, which is over the choir, is Jacob blessing his children, and uttering the

promise that "the sceptre shall not depart from Judah until Shiloh come." On the right side of the nave are the prophets who have prophesied of the Virgin. Isaiah, the text, chapter vii, "Behold a virgin shall conceive: Jeremiah, the text, chapter xxxi, "A woman shall compass a man;" David, the text, Psalm cxl, 12, "Thou upholdest me in my innocence." In the choir, Micah, the text, chapter v., "Out of thee shall come forth a ruler." On the left side are types of the Virgin, first Sarah, then Rebecca, then Rachel, and in the choir, Ruth.

The artist then proceeds to show the Roman view of the realization of these promises. First, on the right transept is painted the Salutation of Elizabeth, Luke i, 42, on the left transept the Nativity. The figures around the transept are those of doctors and saints who have magnified the glory of Mary, or advocated the dogma illustrated. The Greek fathers on the left, the Latin on the right.

In the choir M. Bourassa portrays the four great events in the life of St. Mary. The previous pictures represent the "predestination of Mary." The choir contains the exposition of the dogma proper. The statue which is over the altar and strikes the eye immediately on entering the church is symbolic of the doctrine. It represents the Virgin in the attitude usually attributed to this subject by the Spanish painters—the hands crossed on the breast—but here she is altogether in white, while the garment in their pictures is usually blue. She is stand-

ing on the clouds, and the text illustrated is Rev. xii 1, "A woman clothed with the sun, and the moon under her feet." The light thrown down from an unseen lamp is to represent the clothing with the sun. As the Roman idea is to present St. Mary in her personal character as the purest of created beings the mystical light upon the white garment conveys it better than do Murillo's paintings, in which the dress is blue. On this cupola above is the Annunciation; on the right is the Assumption, and on the left is the Coronation of the Virgin.

Whatever opinion may be held by the spectator upon the dogma, the artist must have the credit of working out the exposition of it with force and unity. Some of the painting is exceedingly good. The decoration of the church in gold and colours, arabesque and fifteenth century ornament is very beautiful and harmonious. The lower panels of the nave are reserved blank probably for representations of the appearance at Lourdes and similar occurrences elsewhere. The sub-chapel, which is reached by stairways from the portico, contains a representation of the apparition of the Virgin in the grotto at Lourdes, and the kneeling figure is that of the peasant girl Bernadette who saw the visions.

The texts are, of course, in Latin from the Vulgate Bible, and the application of them is the one adopted by the Roman Church. We have dwelt at length upon this building because it is the only one

of its kind in America. It is like an illuminated Missal, which to a Protestant has interest as a work of art, and to a Catholic has the superadded interest of a work of devotion.

Church of St. James.—This is erected upon the site of the former Bishop's Church and Palace which were burned in the great fire of 1852. The tower is especially lofty and graceful. The interior is light and pleasing. The slender columns, pointed arches, and the triforium round the nave and transept remind the visitor of some of the larger Gothic churches of Europe. The pulpit is a very fine work in wood-carving.

There are, of course, as the tourist cannot help seeing, many other Roman Catholic churches in Montreal; but these described are best worth a visit.

## PROTESTANT' CHURCHES.

It follows in the nature of things that Protestant churches in America cannot have the artistic interest which Roman churches possess, because the former depend upon the art of architecture alone, while the latter invoke the aid of the sister arts of painting and sculpture. In exterior beauty the Protestant churches surpass the Roman Catholic. Notre Dame de Lourdes is perfect in its style, but there is no church which in perfection of proportion, symmetry, and adherence to the type chosen equals the Anglican Cathedral. In the Roman

churches of Montreal there is no stained glass worth speaking of. The Protestant churches, and especially the Cathedral, contains much good work of that kind. The Romans seem to have as great a dislike to paintings upon windows as the Anglicans have to paintings upon walls.

Christ Church Cathedral, reminding the traveller of the beautiful Cathedral at Salisbury, and commemorating the taste and energy of the first resident Anglican Bishop of Montreal, Dr. Fulford, whose memorial stands close by on its eastern side. This group of buildings, though in point of size not so imposing as some of the Roman Catholic churches, far surpasses them in unity and beauty of architectural style and in strict correctness of proportion. The Fulford Memorial resembles the much-admired Martyrs' Memorial at Oxford, and was erected by public subscription in honour of a man much beloved. The church is built of Montreal limestone, faced with white sandstone brought from Caen in Normandy. Its dimensions are: total length 212 feet, length of transept 100 feet, height of spire 224 feet. The church is built in the form of a Latin cross in the early English style of architecture. The height of the nave is 67 feet. In point of interior decoration the church is cold, but this effect is relieved by the colours in the stained windows. The western window is very beautiful, as also are those in the transept and some of those in the nave. The capitals of the columns are carved

in imitation of different Canadian plants, and the seats in the choir are very handsome. A passage leads to the Chapter house, an octagonal building harmonious in style, and aiding the general effect with its broken outlines. Noticeable in the church is the font, a very beautiful work presented by a parishioner. The bust of Bishop Fulford is near it. In rear of the Cathedral and facing the same way are

Bishopscourt, the residence of the Bishop, and the Rectory, the residence of the Dean and Rector of the church.

St. George's Church.—This church is admirably situated at the south-west corner of Dominion square, at the junction of Osborne and Windsor streets, and is one of the largest Protestant Episcopal churches of the city. The architecture is an adaptation of thirteenth century Gothic. Its material is native limestone, with the decorative parts in sandstone from Ohio. It has a handsome stone porch, the nave is unobstructed with piers, and the roof, with its wide span, has been much admired. The tower and spire which is wanted to complete the design will be shortly built, and is to be 230 feet high from ground to apex. The schools in connection with the church meet in a separate building adjoining the church, which is used for public parochial schools as well as Sunduy schools. The present edifice was completed in 1870; the building in rear of the church facing on Windsor street is the Rectory.

St. Stephen's Church.—This church at present is only partly finished, and divine service is at present conducted in the basement. It stands between Chaboillez Square and the Hay-market. It is an early English structure specially adapted to the requirements of our Canadian climate, and to the needs of a poor congregation. Thus the schoolroom, which is in the basement, is warmed by the same apparatus as the church, but is, unlike most other basements, entirely above ground, and so protected against damp. It is illuminated by the lower parts of main windows, the upper parts of which, and the clerestory, afford light to the church. The basement is a marvel of economy of space. The congregation, which is the parent of that of St. James the Apostle, and has only lately moved into the present building, dates from the year 1834.

Church of St. James the Apostle.—This church is pleasantly situated upon St. Catherine street west. It is a solid, but unpretending early English structure. The tower and spire are well placed at the entrance of the church, which contains some good stained glass memorial windows. The stalls and reredos are of butterwood and are much admired. The pulpit is a very handsome work in Caen stone and Egyptian marble. The congregation, which is one of the latest, if not the

least of our Protestant Episcopal societies, is an offshoot of the earlier St. Stephen's Church. The great attraction of the church of St. James the Apostle is the Sunday afternoon litany service, discontinued during the summor months. The musical part of the services receive special attention at all times.

Other Anglican churches are St. John the Evangelist's, on St. Urbain street; St. Martin's, on Upper St. Urbain street; Trinity, on St. Denis street; St. Thomas', on St. Mary street; St. Luke's, on Dorchester street east; St. Jude's, on Coursol street; Grace Church, Point St. Charles; St. Mary's, at Hochelaga; and L'Eglise du Redempteur (French), on St. Joseph street.

Presbyterian Churches.—The different Presbyterian bodies of Canada were united a few years ago into one, under the name of The Presbyterian Church of Canada The union was objected to by a few of the ministers of the "Old Kirk," and one important congregation in Montreal, that of St. Andrew's, still holds out against it.

Crescent Street Church.—This imposing edifice is built of Montreal limestone, and is situated on the corner of Dorchester and Crescent street. It is a Gothic church of the 13th century French style, specially adapted to the modern requirements of congregational worship. The seats are arranged in curves round the pulpit at the end of

the church, and the spectator, judging from the interior, would pronounce the building to be circular or octagonal. It possesses a dignified front with three portals, deeply recessed and moulded. The tower and spire are of graceful design, and are together 217 feet high. At the back of the church is a spacious lecture hall and Sunday school room forming a two story building. This congregation was founded in 1844 after the disruption of the Church of Scotland as a Free Church. The first church was in Cotté street. The congregation removed to the present one in 1878.

St. Paul's Church, at the corner of St. Monique street is andoubtedly one of the most striking edifices on Dorchester street. The tower has been added during the present year. The church is built in the early English style, of Montreal limestone with Ohio stone dressings. The interior, which is well laid out, is spanned by a hammer-beamed open-timbered roof. The congregation dates from 1832, and adhered to the Church of Scotland until the union of all the Presbyterian bodies above referred to. The original church was in St. Helen street. The present one was opened in 1868.

St. Andrew's Church is built upon a very imposing sate on Beaver Hall Hill, and cannot fail to arrest the attention of a stranger. It is in Gothic style, built of cut limestone. The steps and portico

are especially fine, and the stained glass window adds much to the effect of the interior. The congregation was founded in 1804. The first church was on St. Peter street, near St. Sacrament street. In 1851 the present building was opened for worship. This church did not consent to the union and belongs, not to the "Presbyterian Church of Canada," but to the "Presbyterian Church of Canada in connection with the Church of Scotland." The spire is 180 feet high, and is of very graceful proportions.

Erskine Church, corner of Peel and St. Catherine street, is a very handsome church, built of rough limestone, faced with dressed stone. The difference of colour between the dressed and uncut, Montreal limestone, makes a very pleasing relief in buildings composed of both. The church is Gothic in style, and of good proportions. The congregation was originally founded in 1830 as a United Presbyterian Secession Church.

Knox Church, upon Dorchester street, is also a fine church. It is an offshoot of the first Presbyterian congregation of Montreal in St. Gabriel street.

The American Presbyterian Church will attract the attention of strangers from the United States, being planned after American models. It is built of cut limestone, and has two towers of unequal height and differing styles. The fittings

of the church are handsome and comfortable, and it is well laid out for hearing. The organ is the largest and most costly in the city. This church is in connection with the Presbyterian Church of the United States.

The St. Gabriel Street Church. — This is the most interesting church historically of all the Protestant churches of Montreal, for it was the first one built. It was erected in 1792, and its bell is the oldest Protestant bell in Canada. Here the Scotch regiments used to assemble for worship in the days when British troops were stationed in Canada. In outward appearance it is not beautiful, but it has a quaint appearance of antiquity which attracts attention.

There are many other Presbyterian churches in Montreal, St. Matthew's, at Point St. Charles; St. Joseph street Church; Chalmers' Church, St. Lawrence street; Church of the Saviour (French), Canning street; St. Mark's Church, William street; Stanley Street Church, &c., &c.

The Methodist Church.—This is a veryinfluential body, and possesses eleven churches in Montreal. The chief are

The St. James Street Church, which is very large, and will seat about 2,500 people. The interior arrangements are admirable, and the fittings and stained glass are good. When this church is filled, as it often is, on some anniversary service, it

presents a very striking appearance on account of the amphitheatre-like arrangement of the seats.

The Dorchester Street Church is a handsome church of Gothic style.

The French Methodist Church is in Craig street. Services are conducted in the French language.

Other Protestant Churches.—The First Baptist church is a handsome cut stone building at the corner of St. Catherine and City Councillors' street. This body has three churches in Montreal.

The Church of the Messiah is a fine church within and without. It belongs to the Unitarian body, and is situated on Beaver Hall Hill.

Emmanuel Church.—Close to Drummond street, upon the north side of St. Catherine street, stands the Congregational Church of Emmanuel, in the early English style with basement. The interior is well lighted and spacious. The Congregational body have four churches in Montreal.

There are in Montreal 74 church edifices, many of them very large and costly, being more than one to every 2,000 of the total population. There are also congregations which have no church building proper. Besides these mentioned above there are two synagogues, one German Protestant church, one Reformed Episcopal, one Swedenborgian, one Advent Church. There are five Protestant churches in which the services are conducted in the French language.

## BENEVOLENT INSTITUTIONS.

Montreal is as remarkable for the number and variety of its philanthropic institutions as it is for the number of its churches. This results naturally from the circumstances attending its foundation, and from the mixture of religions, languages, and races which followed. We have space for notice of a very few of these institutions. There are a vast number of smaller ones which cannot even be enumerated. Every congregation has its own congregational charities. Every national society has its "home" for those of its own nationality. The St. George's Society for English, St. Andrew's for Scotch, St. Patrick's for Catholic Irish, the Irish Benevolent Society for Protestant Irish, the German Society for Germans, and, strangely enough, the French Canadians, who might naturally be supposed to be at home here, have a National Society-St. John the Baptist's. Then there are many working-mens' benefit societies-French, Irish, and English. There are colonization societies. Societies for prayer and good works generally, for the reformation of outcast women, for the training of outcast children, for widows and orphans, &c. It would be difficult to mention any philanthropic object which is not covered by some institution. The social organization of Montreal is so composite, that in order to work well many institutions require to be in triplicate at least. Race and language divide the French from the English and Irish, and religion

divides the English from the French and Irish. These last are sub-divided by religion, so that they require two separate national benevolent societies. It is this which makes variety in Montreal life and emulation in its institutions. The French and English races flow on side by side like the two great rivers opposite the city, which do not commingle until they reach the tide, and thus feel the influence of the great ocean into which all streams must eventually flow.

Montreal General Hospital.—This building was founded in 1822 by public subscription, and has been greatly enlarged in succeeding years by the liberality of a few wealthy citizens. There are a large number of wards for poor patients, and advice and medicine are given to a great number of outdoor patients. There are private wards for those who, having means, may not have a home nor friends to attend them. Here they will receive the best medical advice and the most careful nursing. A special building is set apart for contagious diseases. The total number of in-door patients treated in the year 1880-1 was 2001. The average daily number of patients in the wards was 133. In the out-door department there were 19,540 consultations with, or prescriptions for, patients. It is estimated that 3500 was the gross number of out-door patients during the year.

Protestant House of Industry and Refuge.— A large brick building on Dorchester street, near Bleury, for a refuge for the homeless and friendless poor. During the year 1880 the number of night lodgings given were—men, 13,291, women, 1982. The average number of inmates was 117. A soup kitchen is attached, and there is also a board of out-door relief. Such of the inmates as are able to work, earn a small revenue for the house by hiring out for light jobs and by preparing kindling wood. The institution is supported by voluntary contributions, and carried on by a committee of citizens elected by the contributors annually.

A country house for the accommodation of the aged and helpless inmates is in process of election on a farm a few miles from the city, bequeathed for that purpose by the late Thomas Molson. One wing of this building will be paid for by a bequest of \$16,000, left by the late President, William Workman. The main building will cost about \$24,000, and is being built by the contributions of citizens.

The Mackay Institution for Protestant Deafmutes.—The building and grounds of this useful institution were given by the late Joseph Mackay. The number of pupils is twenty-three, of which thirteen are girls. It is a boarding school for the education and moral and industrial training of Protestant deaf-mutes. The rate for paying pupils is \$120 per annum. Free admission is granted in certain cases to the children of poor Protestants residing in the province of Quebec. The building

is a very handsome one, built of Montreal limestone, and is situated on the Côte St. Luc road, about two miles westward from the city.

The Young Men's Christian Association Building. -The handsome building of this institution is situated at the corner of Craig and Radegonde streets. It is well built of rough limestone, faced with white stone, and is conspicuous by its pointed tower. A young man arriving in Montreal without friends would do well at once to visit the rooms of this association and enroll his name, if he is seeking employment. A good reading-room is opened for gratuitous use. The association does not interfere with the work of any of the churches, but seeks to aid them all by caring for friendless young men, referring them to the pastors of the churches towhich they may belong, aiding them to procure situations, and affording all information requisite to strangers.

The Montreal Dispensary, founded in 1843. This is situated on St. Antoine street, No. 135. It is supported by voluntary contributions, and affords medical aid to the sick and poor of every nationality and religion. The attending physicians visit at their homes those who are too poor to pay and cannot go out. The total number of patients attended in 1881 was 7143.

The Ladies Benevolent Institution, No. 31,. Berthelot street, founded in 1832 for orphans or

fatherless children. The children are cared for and educated until a suitable age, when they are placed in situations where they can earn their own living. It is supported by voluntary contributions. A large building and extensive grounds are devoted to this charity.

Protestant Infant's Home, No. 508, Guy street. Founded in 1870 as a foundling asylum and an orphan asylum.

Protestant Orphan Asylum, No. 1445, St. Catherine street. This institution was founded in 1822 for the care of orphan children, who are trained and educated, and put into situations when they reach a suitable age. There are forty-one children now in the asylum. It is supported by voluntary contributions, and carried on by a committee of ladies.

The Hervey Institution, founded in 1847 under the name of the Home and School of Industry. This institution is for the training of children who have lost one or both parents. It is managed by a committee of ladies, and supported by voluntary contributions.

The University Lying-in Hospital, 93, St. Urbain street, and

The Women's Hospital, Dorchester street, west, are supported by voluntary contributions, and at-

tended gratis by the leading medical men of the city.

Hospital of the Grey Nuns.—This great charity was founded in the year 1755. The antique and venerable pile of buildings which was at first erected on the river-side near the office of the Ocean Steam Ship Company have been pulled down to make room for warehouses, and the nuns have removed to their new hospital in Guy street, more commodious and more airy, though decidedly wanting in that air of antiquity which used to be so pleasing to strangers.

The order of the Grey Sisters, which now numbers 310 professed sisters, was founded in 1737 by a Canadian lady, the widow of M. de Youville. She took up a work which, commenced in 1692 by M. Charron, had languished after his death, and, forming a religious community, established this hospital for the reception of aged and infirm people. name of Foundling street (near St. Ann's market) commemorates the spot where, in 1755, the body of a murdered infant was discovered by this pious and benevolent lady, in the little river now covered by the street. One arm of the child projected above the ice, and a poniard in its throat proclaimed the horrible crime which had been perpetrated. Stirred with compassion at the pitiful sight, she extended the objects of her institution so as to embrace orphans and foundlings. The work grew upon her hands, and here, in this enormous mass of buildings,

are gathered many hundreds, helpless through extreme age or extreme youth, or incapacitated by incurable diseases from taking care of themselves. The daughter of the famous Col. Ethan Allan, of Vermont, died in 1819 a nun of this order.

These Sisters have nine establishments in the North-west, in the Red River, Saskatchewan, and Mackenzie River districts, thirty in the Province of Quebec, and three in the United States.

In the city they have a number of detached institutions under their care, viz.:—

St. Joseph's Asylum—Cemetery street; for orphan girls.

Dispensary—For giving medicine to the poor.

St. Patrick's Asylum—Near St. Patrick's Church; for Irish orphans ans aged persons.

St. Bridget's Asylum—For aged and infirm persons, servant girls out of place, and as a night refuge.

St. Joseph's Infant School—St. Bonaventure street.

Nazareth Infant School and Institution for Blind Children—St. Catherine street.

Bethlehem Asylum—St. Antoine Street; for orphan girls and for an infant school.

Hospice St. Charles—Notre Dame street; for the aged and infirm.

Hopital Notre Dame—Notre Dame Street; as a hospital for the sick.

The Hotel Dieu.—This institution is the oldest in Montreal, having been founded in 1644 by

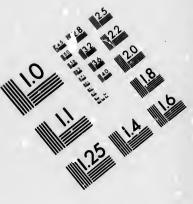
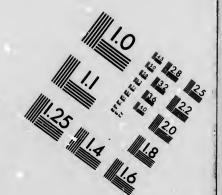
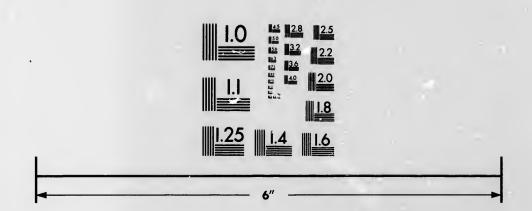


IMAGE EVALUATION TEST TARGET (MT-3)







Photographic Sciences Corporation

23 WEST MAIN STREE WEBSTER, N.Y. 14580 (716) \$72-4503

STATE OF THE PARTY OF THE PARTY



Madame de Bouillon, a French lady of very high rank, who sent out 42,000 livres by the hands of Mons. and Madame d'Ailleboust to build a hospital at Montreal. As there was not room in the little fort for such a building, a site was chosen near at hand (now covered by a block of warehouses in St. Paul's street, called Nun's buildings), and a building erected, which was surrounded by palisades and garrisoned against the Iroquois, who prowled incessantly round the infant colony. There Mademoiselle Mance took up her abode. Obedient to a supernatural call, she had left an honoured and peaceful home to serve God in this beautiful wilderness infested by cruel savages, and, with three women, the only companions of her sex, she fear lessly commenced the work of which the results have been so great.

The present buildings were completed in 1861, and are situated at the head of St. Famille street. Over 3,000 sick persons are annually received, and the number of professed sisters and novices in attendance is about eighty. This establishment is carried on at an annual expenditure of \$32,000.

Convent of the Good Shepherd, Sherbrooke street.—This is an institution for the reformation of women and children, carried on by the Sisters of Charity of the Good Shepherd. There are 59 nuns besides novices and postulants. It was founded in 1844.

Roman Catholic Orphan Asylum—1135 St. Catherine street. Founded in 1832.

The Deaf and Dumb Institution.— This was founded in 1848 for the instruction of deaf and dumb boys. It is carried on by the Clerks of St. Viator, a Roman Catholic religious order. Instruction is in French mainly, but there are two English classes.

Asile de la Providence, founded in 1828, and carried on by the Sisters of Providence on St. Catherine street, for aged and infirm persons, orphans, &c. These sisters number over 80. They have schools with 600 pupils, an asylum for deaf mutes, two hospitals, a dispensary, and they make visits of relief, and go out nursing the sick and poor. These nuns have the following institutions under their care:—

Dispensary, founded in 1863.

Institution for Deaf Mutes, in St. Denis Street, founded in 1851, for deaf and dumb girls, containing 32 nuns and 215 pupils.

St. Jacques' School, St. Denis Street; 10 nuns and 392 pupils.

Hospice St. Alexis, for orphans; 4 nuns and 135 orphans.

Hospice St. Joseph de la Providence, Mignonne street, for lady boarders.

St. Vincent de Paul Infant School, Visitation street; 14 nuns and 696 pupils.

Asile du St. Enfant Jesus, Coteau St. Louis, for visiting the sick and poor; 9 nuns and 201 pupils.

Sacred Heart Infant School, Fullum street; 6 nuns and 226 pupils. Visits are made also to the sick, and to the prisoners in the jail.

Besides the preceding institutions there are Temperance Societies, Bands of Hope, Odd Fellows Societies, Burial Societies, and numberless others. For the protection of dumb animals there is a very active and efficient

Society for the Prevention of Cruelty to Animals; office, No. 199 St. James' screet. During the past year forty convictions were obtained by the efforts of this society.

## EDUCATIONAL INSTITUTIONS.

The question of public instruction which so profoundly agitates all mixed communities has long been settled in Lower Canada. There is a Superintendent of Education for the whole province, assisted by a Roman Catholic Board for Roman Catholic schools, and a Protestant Board with a Secretary for Protestant schools. Upon the Roman Catholic Board all the Bishops of that communion sit personally or by procuration. The Protestant Board is nominated so as to represent the various Protestant bodies. The school law for Montreal is in some respects peculiar. An assessment of one-fifth of one per cent. is levied annually upon all the real

estate in the city, collected by the City Treasurer with the other taxes, and handed over to the two city boards of Protestant and Catholic School Commissioners. The tax on the property of Protestants goes to the Protestant Board, and that on the property of Catholics to the Catholic Board.

McGill University.—McGill University owes its origin to the wealthy and patriotic citizen of Montreal, whose name it bears; and its subsequent progress has been due to the liberality of other citizens of Montreal who have added to the original foundation endowments of chairs and scholarships, and gifts in buildings, books, specimens and apparatus.

James McGill was born on the 6th October, 1744, in Glasgow, Scotland. He received his early training and education in that country, but of these little is known. He arrived in Canada before the American revolution, and appears, in the first place, to have engaged in the North-west fur trade, then one of the leading branches of business in Canada. Subsequently he settled in Montreal, and, in partnership with his brother Andrew, became one of the leading merchants in the little town of about nine thousand inhabitants which then represented our commercial metropolis. He died in 1813, leaving hi property for the foundation of a college, to be called by his name, and under the management of an educational body then recently established by law, though not actually instituted, and entitled the "Royal Institution for the Advancement of Learning." Owing to litigation as to the will, the property did not become immediately available, and it was not till 1821 that the institution was granted University

powers by Royal charter.

The value of the property bequeathed by Mr. McGill was estimated, at the time of his death, at £30,000: it has since become much more valuable, owing to the growth of the city. The sum was not large in comparison with many other educational bequests; but it would be difficult to estimate its value to Canada in general, and to Montreal in par-Gathering around it the gifts of other liberal men, it has sustained the McGill University, and carried it on to its present point of usefulness and success as a source of literary and scientific culture. Indirectly, it has benefited the cause of common and grammar-school education, through the action of the Royal Institution, through the services of students and graduates as teachers, and through the McGill Normal School, which, though supported by Government, would scarcely have been established but for the influence of the college. Those who have in these ways received its educational benefits are to be found in all parts of the country, contributing by superior skill and intelligence to the common good. An endowment of this kind is, probably, of all investments of money, that which yields the richest returns. The experience of older nations has shown that such endowments survive changes of religion, of dynasty, of social and political systems, and go on bearing fruit from age to age. It will, doubtless, be so here also, and the time will come when the original endowment of McGill will appear but as the little germ from which a great tree has sprung—the spring which gives birth to a mighty river.

Already, through Mr. McGill and those who have followed his example, as benefactors to this University, the English of Montreal may boast of having created a collegiate institution, second to none in

the country.

At the present time the property of McGill university may be estimated at more than half a million of dollars. It has forty professors and lecturers, embracing some of the most eminent men in their departments in the Dominion, and its students may be stated in round numbers as about 500. The latest large benefaction which it has received is the Peter Redpath Museum, which is valued at more than \$100,000, and is to be opened at the approaching meeting of the American Association. It has four Faculties-of Arts, Applied Science, Medicine, and Law. Being non-denominational it has no Theological Faculty, but it offers advantageous terms of affiliation to Theological Colleges, whereby their students can have the benefit of its classes and degrees, and it has already four such colleges, representing four of the leading Protestant denominations. It has also two affiliated colleges in Arts-Morrin College, Quebec,

and St. Francis College, Richmond. The McGill Normal School for training teachers for the Protestant population of the Province of Quebec is an affiliated school.

Its buildings are pleasantly situated in grounds laid out in walks and ornamented with trees, at the foot of the Montreal mountain, and, though most of them are unpretending in exterior, they are substantially built of stone, and are well adapted for the purposes of education. The collections in geology and natural history are extensive and valuable. It has an excellent philosophical apparatus and collections of models in mining and engineering and also good chemical and physiological laboratories. It has a library of 20,000 volumes in addition to its medical library, and though these libraries are not large, they include an unusually choice and valuable selection of books.

Though the university has existed since 1821, and its endowment since 1813, its actual history as an important educational institution dates from the amendments of its charter and the re-organization of its general body in 1852. It is thus a comparatively new institution, and is perhaps to be judged rather by the indications of vitality and growth which it presents than by its past results. It has, however, already more than 1200 graduates, many of them occupying important public positions in Canada and elsewhere.

## FACULTIES OF McGILL COLLEGE.

The Faculty of Arts.—The complete course of study extends over four sessions, of eight months each, and includes Classics and Mathematics, Experimental Physics, English Literature, Logic, Mental and Moral Science, Natural Science, and one modern language, or Hebrew. The course of study leads to the degree of B.A., M.A., and LL. D.

The Faculty of Applied Science provides a thorough professional training, extending over three or for years, in Civil Engineering, Mechanical Engineering, Mining Engineering and Assaying, and Practical Chemistry, leading to the degrees of Bachelor of Applied Science, Master of Engineering, and Master of Applied Science.

The Faculty of Medicine.—The complete course of study in medicine extends over four sessions, of six months each, and leads to the degree of M.D., C.M. There is also a summer course, which is optional.

The Faculty occupies a separate building to the north of the grounds. It is the most important Medical School in Canada and draws its students from all parts of the Dominion. The class tickets of the Faculty are recognised in all the great Medical Schools in England. The University Lying-in Institution and the Montreal General Hospital afford great facilities for hospital practice. The library contains 7,000 volumes.

The Faculty of Law.—The complete course in law extends over three sessions, of six months each, and leads to the degrees of B.C.L., and D.C.L.

Presbyterian College of Montreal.—This institution is affiliated with McGill University on terms set forth in the calendar of the University. It is devoted entirely to the training of missionaries and ministers speaking English, French, and Gaelic in connection with the Presbyterian Church in Canada. It is under the control of the general assembly of said church.

The first meeting to take steps to establish it was held on January 9th, 1864. Its charter was obtained in 1865, and the Rev. Dr. D. H. MacVicar was appointed Professor of Theology by the Synod in 1868, when the work of the college was commenced in the lecture room of Erskine church. From so small a beginning the college has grown until it has now eighty graduates and seventy-two students, a library of over 10,000 volumes, buildings and endowments which exceed a quarter of a million dollars in value. This amount has been drawn chiefly from Montreal and the immediate neighbourhood. It offers numerous prizes for competition, besides twenty Scholarships of from \$100 to \$40 each, a gold medal, and a fellowship of \$500.

During the past year the college has received from Mrs. Redpath, of Terrace Bank, Montreal, \$20,000 for the endowment of the "John Redpath Chair," and from Mr. Edward Mackay \$40,000, and from the estate of the late Mr. Joseph Mackay a bequest of \$10,000, both amounts being designated for the endowment of the "Joseph Mackay Chair."

The original college building is a stone edifice, elegant and commodious, pleasantly situated on the rising ground above the city, commanding a view of the University grounds, the city, and the scenery of the St. Lawrence. To this has been added during the present year by the large-hearted generosity of the Chairman of the College Board, Mr. David Morrice, an elegant and much more extensive series of stone buildings, designated by the Board as the Morrice Hall, including convocation hall and library, dining hall, dormitories and offices, forming with the original building three sides of a large quadrangle. In external equipment the college is thus inferior to no Theological institution on the continent.

In addition to its halls, library, lecture rooms and offices, it contains numerous studies and dormitories for resident students, together with bath rooms and other modern conveniences. The rooms are comfortably furnished, and the whole building, including the individual rooms, is well ventilated, heated with hot-water pipes, and lighted with gas. Resident students are furnished with rooms,

Resident students are furnished with rooms, heating and light, free of expense; but the refectory and attendance of servants are in the hands of the steward, whose fee will in no case exceed \$12 per month, and who is responsible to the board of management for the efficiency of his service.

The Wesleyan Theological College. — This college was founded in 1873, and incorporated and

affiliated to McGill University in 1879. It is devoted to the instruction and training of ministers for the Wesleyan church. It is under the care of a Principal, who, with the other professors, gives instruction upon all the subjects required for a complete Theological course. For mental philosophy, ethics, logic, and the natural sciences, the students attend lectures at McGill College. Suitable and commodious buildings are now being erected on University street, at the northern entrance to the McGill College grounds. The number of students is twenty, of whom eight are French.

The Congregational College.—This institution has as yet no building of its own. A fund of a considerable amount is, however, in hand and before long will be applied to the erection of a college building. There are four professors and ten students. Students are trained up here for the ministry in the congregational churches of Canada-The college is affiliated to McGill University.

The Anglican Diocesan College. — This is the training college of students for the ministry of the Church of England in the Diocese of Montreal. It was founded by Bishop Oxenden, and this year has been removed from the Synod building into a hand-some and commodious building opposite the Windsor Hotel in Dorchester street. It is under the care of a Principal and five professors. Number of students twenty. The college is affiliated to McGill

University from whence the students derive their degrees in Arts.

University of Bishop's College.- The Theological and Arts Faculties of this University are at Lennoxville. The Medical Faculty is at Montreal. It occupies a large and suitable building on Ontario street, and has a staff of seventeen professors, and the number of students is fifty-five. The course of instruction is complete, and the class tickets for the various departments are accepted by the Royal College of Surgeons, the Royal College of Physicians, London, and the Royal College of Physicians, Edinburgh. The students have access to the Montreal General Hospital (220 beds), the Western Hospital (50 beds), and the Hotel Dieu Hospital (175 beds). The college has every facility for teaching in the way of museum and laboratories. The physiological and histological laboratories are very complete.

The McGill Normal School—situated on Belmont street, is an institution under the Government school law for training teachers for the Protestant schools. There are nine professors and 126 students. The school is affiliated to the McGill University, and six members of the corporation of that institution assist the Superintendent of Education in its direction. The complete course of study is very thorough, extending over three years. Students are graded into three classes, those studying for an Elementary school diploma, for a Model

school diploma, and for an Academy diploma. The training and instruction in the Normal school is supplemented by practice in the two Model schools which are attached. These contain 300 pupils. The education in the Normal school is gratis, but those who are admitted must sign an obligation to teach for at least three years, and must have passed an examination.

The Protestant Board of School Commissioners. ---This is a Board of six members, three of whom appointed by the Quebec Government, and three by the Corporation of the city. It is constituted for administering funds raised for the public city schools. The gross income of the board is \$94,400, raised as follows: From the city tax of one-fifth of one per cent. on the real estate of Protestants, \$64,400, from the Government of the province, \$5000, from school fees, \$25,000. The amount required for building school houses was raised by debentures bearing interest at six per cent., with a sinking fund of two per cent. The amount of interest and sinking fund is deducted by the City Treasurer before handing over the assessments. The schools under the care of the board are the following:-

High School for Boys.—A classical school leading up to the University, 18 teachers, 333 pupils.

High School for Girls.—15 teachers, 182 pupils.

Senior School.—A commercial school to complete the education of those from the common schools who do not wish

to go to college or be taught the classical languages, seven teachers, 119 pupils.

Point St. Charles	Elementary Sc.	hool 2	91 pupils
Mill Street	u		38 ,,
Royal Arthur	"		05 ,,
Ann Street	46	4	- 77
Ontario Street	66	1	- //
British and Canadi	an "	40	20
Sherbrooke Street	"	5	- 11
Dorchester Street	46	1	- H
Panet Street	и	30	) E
		••••	JO 11

Besides these the board subsidises three schools with 343 pupils, taught by seven teachers. The total number of scholars in the Commissioner's Schools is 4685, and of teachers 121.

The Seminary of St. Sulpice.—In the year 1636 the Abbé Olier, a zealous priest, while praying in the Church of St. Germain des Prés, in Paris, received, or thought he received, a divine revelation to found upon the island of Montreal a society of priests for the propagation of the true faith in the new world. Led by various mystical guidings, he formed the acquaintance of Dauversiere, a receiver of taxes in Anjou, whose mind had been prepared in a similar manner. These two men resolved to found upon this island three religious orders-one of priests, to preach the true faith; another of nuns, to nurse the sick; and a third also of nuns, to educate the youth. The dream of these enthusiasts is to-day realised in the Seminary of St. Sulpice, the hospital of the Hotel Dieu, and the schools of the Congregation of Notre Dame.

Olier and Dauversiere had very little money, but they found the Baron de Fancamp, who was rich, and, with the aid of three others, they purchased, in the year 1640, the seigniory of the island of Montreal from the company to whom it had been granted by the King of France. Then, finding in Maisonneuve a suitable leader, they sent out, in 1641, the colony which in May, 1642, founded the city of Montreal.

In 1647 the Abbé de Quèlus, with three other priests, came to Montreal to carry out Olier's views. He founded in 1657 the antique looking edifice adjoining the church of Notre Dame; and its solid walls still testify to the thoroughness of the artizans of that day.

The objects of the Order of Sulpicians, the "Gentlemen of the seminary," as they are called in Montreal, are, first, to carry on a theological training college for priests, and, secondly, to teach the secular youth. The larger portion of the Roman Catholic clergy in the province have been trained by them, and the building in Notre Dame street is the home of all the members of their order when they visit Montreal. The business of the seminary is carried on in the offices of this building, for the Gentlemen of the seminary, being the successors of the original grantees of the island, have much secular business to transact with the citizens.

The educational establishment of the seminary has for years been at the western limit of the city, upon extensive grounds, formerly called the "Priests' Farm." The old manor house stands yet, and close to it, in Sherbrooke street, stand the two remaining towers of the mountain fort. In these, after they had served to protect the youthful colony, schools were opened for the instruction of the Indians, by the priests of the seminary and the ladies of the Congregation de Notre Dame.

The imposing mass of buildings which has been erected her must at once attract inquiry. It consists of a main building, 530 feet long, flanked by two transverse wings, one of which is 252 feet long and crossed in the centre by the chapel. The chapel is 113 feet in length, very tastefully finished, and the paintings on the walls are good. The architecture is in Roman style, and the glass being stained in light colours, the whole effect is pleasing.

The number of pupils and the staff of professors is very large. Costly physical apparatus has been provided for the classes in science, and the library is very extensive. The staff of Professors of Theology is of course very full. Many of the Roman clergy of the United States have been trained here, the present Bishops of Boston and of Portland among the number. Education is provided for those who do not intend to enter the church; the late Sir George Cartier, Hon. Mr. Ouimet, Superintendent of Schools, and many others who have risen to power in the province, were educated at this seminary. A large number of youths from the United States have also been educated here.

The site of these buildings is one of the most beautiful near Montreal. It is upon the slope of the little mountain, and the ground has been terraced and planted with trees. Every appliance for teaching, and convenience for the health and recreation of pupils, has been provided out of the ample revenues of the seminary.

The older portion of the building in Notre Dame street is worth a visit, if only to see what substantial work was done by Montreal masons two hundred years ago. In the very heart of the busy city one step will bring the tourist into a quiet garden surrounded by ecclesiastical buildings and pervaded by an air of antiquity which is not met with in America outside of this Province.

Laval University.—What McGill University is to the English and Protestants of the Province, the University of Laval is to the French and Roman Catholic. The chief seat of this institution is at Quebec city, and it is under the auspices and management of the Seminary of Quebec, who provided the funds for its erection. The branch college at Montreal is not a separate college, but an integral part of the University, the professors of both ranking indifferently according to seniority. The Vice-rector of the University resides at Montreal, and there is a resident Dean of each faculty.

The Faculty of Arts is not yet organised. The Faculty of Theology is held in the building of the Seminary of St. Sulpice, in Sherbrooke street.

There is a large staff of professors, and over two hundred students, most of whom are from the United States and the neighbouring provinces of the Dominion. The Faculty of Law meets in the Cabinet de Lecture opposite the Seminary building, in Notre Dame street. It has eighty students and a large staff of professors, among whom are the Hon. P. J. O. Chauveau, formerly Premier and Minister of Public Instruction, Hon. Mr. Chapleau, the present Premier, and Justices Jetté and Loranger. The Dean is Mr. C. S. Cherrier, the oldest barrister in Montreal. The Faculty of Medicine is in the old Government House, on Notre Dame street, where resides also the Vice-rector. There are 18 professors and 80 students in this faculty.

The establishment of Laval University at Montreal profoundly agitated the French community. It was opposed with great vehemence and pertinacity by the late Bishop of Montreal, now an Archbishop in partibus, and by the Bishop of Three Rivers, and supported by the Archbishop of the Province, the Bishop of Montreal, and all the other Bishops. The matter was repeatedly referred to Rome, and a Bull was finally issued by the present Pope in favour of the University. An Act was also passed by the Legislature to confirm the rights of the college, but its constitutionality is opposed before the Privy Council at Ottawa. As soon as the question is absolutely settled, land will be purchased and suitable buildings erected. In the

meantime the discussion goes on with great viva-

city.

The building in which the Medical Faculty holds its sessions is one of the old landmarks of the city. It was built in the year 1704 by the Chevalier de Ramesay, father of the officer who surrendered Quebec after Wolfe's victory. DeRamesay was Governor of Montreal, and this Chateau was in the most fashionable part of the city, close to the residences of the Marquis de Vaudreuil, the Count de Contrecœur, the Count d'Eschambault, the Count de Beaujeu, and other roblemen of the French period. When the revolutionary army occupied Montreal General Wooster's headquarters were in this building; General Benedict Arnold afterwards occupied it, and here resided, in the winter of 1775-76, Benjamin Franklin, Samuel Chase, and Charles Carroll of Carrolltown, who were sent by Congress to win the Canadians over to the revolutionary side. Their errand was abortive, for the French elergy and noblesse produced some campaign documents of Congress printed for distribution in other places than Canada, and which even the ingenious Franklin was unable to explain away. Charles Carroll's brother, a Catholic priest, afterwards first Bishop of Baltimore, came on to assist, but without success. The British Governors continued to use the building as the Government House until Lord Elgin's time, when the seat of government was moved from Montreal after the Governor was stoned and the Parliament House burned. Subsequently it was occupied by the Quebec Government for the Jacques Cartier Normal School. It is a long low building with thick walls, and very substantially built. It is as strong now as it was 178 years ago when it was erected.

St. Mary's College. - This institution is carried on by the Jesuit fathers. It adjoins the church of the Gesu, and occupies a very conspicuous site on Bleury street. It was founded in the year 1848, and removed to the present building in 1855. The design comprises a portico and colonnade on the southern façade, which are still required to give completeness to the architectural effect. The building is 225 feet long by 59 wide. The pupils number 340, many of whom are from the United States. The course of study is divided into two departments, classical and commercial. The classical side comprises Greek, Latin, Mathematics, Philosophy, and such other subjects as are requisite for a profession. The commercial side is taught for the most part in English, and comprises the modern languages and literature, mathematics, book-keeping, and such other subjects as are required for business men.

The college possesses a museum, containing a rich collection of mineral specimens mostly from British America. It possesses also a good collection of apparatus for scientific research, and a well furnished laboratory for applied science. The sciences of physiology, botany and zoology are illustrated by

an extensive collection of elastic models. There are three libraries connected with the college, and a good collection of coins and medals. The academic hall is under the church. It is built in the style of an amphitheatre, and holds 1200 people. It is furnished with a stage, scenery, and costumes, and here during the winter the students give dramatic, literary and musical entertainments.

The Jacques-Cartier Normal School.—This is an establishment of the Provincial Government for the training of teachers for the Catholic public schools of the province. The Abbé Verreau is the Principal, assisted by nine professors and a librarian. It is provided with model schools to afford practical training for teachers. The course of study covers three years. The school has lately removed to a very handsome and commodious new building in modern French style on Sherbrooke street east, on the locality known as Logan's farm. The building is of Montreal limestone, and the site is very commanding. Every facility for thorough teaching is provided. The number of pupils in training is seventy-six.

The Roman Catholic School Commission.—This board corresponds to the English board described on page 96. It is constituted in the same manner for carrying on the public schools for Roman Catholic children, Irish as well as French. The gross income of the board is \$87,794, of which \$62,906 was received from the city school tax,

\$15,122 from the Government education grant, and \$9766 from pupils' fees. From this the interest and sinking fund on the debentures sold to build school houses has to be deducted. The board has 25 schools, 144 teachers, and 7,005 pupils under its care. It carries on also a polytechnic school, divided into four courses-Civil Engineering, Mining and Metallurgy, Machinery and working in Metals, Technology. There are seven professors, and a good laboratory and apparatus is provided. The building in which the school is held contains also accommodation for the Commercial Academy. It is situated in extensive grounds between St. Catherine and Ontario streets, and is a remarkably fine and solid edifice in handsome architectural style, and is well suited to its purpose. The following schools are carried on by the board:

	No. of Pupils.	
1 Plateau Commercial Academy	336 Boys.	
2 Montcalm School	370 do	
3 Champlain "	374 do	
4 Sarsfield "	273 do	
9 Dermont	375 do	
o Uller	387 do	
Tressis	338 do	
5 St. Bridget	473 do	
9 School 256 Notre Dame street	163 Girls.	
10 do Mullins street	281 do	
11 do St. Catherine street	301 do	
12 do corner Maisonneuve and Ontario street		
13 do "Visitation and Craig "	743 do	
14 do Mignonne and St. Denis	109 _ do	
15 do for the blind	34 Boys and Girls.	
16 do 7 St. Elizabeth street	341 do	
1/ 00 100	78 do	
18 do 526 St. Mary "	154 do	
19 do 59 St. Antoine	138 do	
20 do corner Cadieux and Roy streets	223 Girls.	
21 do 312 Logan street	161 Boys and Girls.	
22 do 250 Panet "	<u>96</u> do	
23 do 474 St. Catherine street	87 do	
24 do 199 Camning " 25 do 624 St. Catherine " Evening School	267 do	
25_ do 624 St. Catherine "	187 _ do_	
Evening School	12 Young Men.	

The Christian Brothers' Schools.—The head quarters in America of this celebrated teaching order is at Montreal, and the chief establishment is in Cotté street. They have on the island of Montreal eleven schools, all for boys, with an average attendance of 4,378 pupils.

The schools for Roman Catholic girls are chiefly carried on by religious orders. Their establishments are very numerous. The chief are the following:—

The Sisters of the Congregation of Notre-Dame. -This body of religious ladies have a very large number of establishments for the education of girls, all of which are managed from the mother house in St. Jean Baptiste street. This religious community was founded by Marguerite Bourgeois, a lady who, in the year 1653, gave all her property to the poor, and came out to Canada with Maisonneuve or his second voyage, to establish an institution for the education of the female children of the French settlers and of the savage nations of Canada. She was not born of a noble family, but she had in an eminent degree that nobility which no written parchments can bestow, flowing from a heart humble, and yet brave, earnestly religious, and yet with a quiet enthusiasm. "To this day," says Parkman, "in crowded schoolrooms of Montreal and Quebec, fit monuments of her unobtrusive virtue, her successors instruct the children of the poor and embalm the pleasant memory of Marguerite Bourgeois. In the martial figure of Maisonneuve and the fair form of this gentle nun we find the two heroes of Montreal."

As before stated, the mother house of this community is in St. Jean Baptiste Street. The chapel is entered by an archway from Notre Dame street. It was built in 1856 and dedicated to Notre Dame de Pitié, upon the site of a church erected in 1693 by Marguerite Bourgeois. The buildings around in the court and those in St. Jean Baptiste street have a very venerable air. From this house the movements of the whole community are directed. The sisters have a very large establishment at Villa Maria, formerly the residence of the Governor-General, about three miles from the city, and another, Mount St. Mary, in Guy street, both for boarding pupils. In the city of Montreal they have seventeen establishments and 5,117 pupils.

Some idea of the extent of the operations of these ladies may be given when we say that, besides their establishments in Canada proper, they have houses in Nova Scotia, Cape-Breton, and Prince Edward Island; in Connecticut, in Massachusetts, in Maine, in Vermont, and in Illinois. They number 500 professed sisters and 100 novices, and have at the present time between 16,000 and 17,000 pupils under their care.

The Religious of the Sacred Heart. These ladies have three establishments on the island. The chief one is at Sault-au-Recollet, upon a beautiful site on

the Kivière-des-Prairies, about nine miles from the city, and contains 148 boarders. A secondary school is attached with 40 pupils. In the city they have a select school for young ladies with 75 pupils at No. 1166, St. Catherine street.

The Hochelaga Convent.—This institution is carried on by the sisters of the Holy Names of Jesus and Mary, a religious order which has thirty-four branch establishments in the United States and Canada, and teaches between eight and nine thousand children. This is the mother house of the order. It is beautifully situated on the river St. Lawrence about one mile below the city, and is a very large and commodious building, with a handsome cut stone façade. The number of young lady boarders is over 200, from all parts of the United States and Canada. In a branch establishment at St. Jean Baptiste village the sisters have 400 pupils in a parochial and select school.

All branches of education are taught in English and French. Special facilities for learning French are provided, and the departments of needle work and domestic training receive special attention. A museum with a good ornithological collection is attached to the convent.

In the preceding notices, reference is made only to the chief public educational institutions. There are many excellent proprietary schools both for dayscholars and boarders to the latter of which pupils from all parts of the Dominion and from the United States are sent.

Veterinary College.—Montreal possesses a very important school of Veterinary Science, under the care of Principal McEachran. Students from a great distance come to attend this college. It has six professors besides the Principal.

Board of Arts Schools.—In addition to the educational institutions already alluded to, the Free Evening Drawing Classes conducted under the direction of the Council of Arts and Manufactures of the Province of Quebec, are worthy of note. These classes are entirely free and are intended chiefly for artisans and apprentices. Instruction is given in free-hand and object drawing and designing, and also in mechanical ard architectural drawing and modelling. The classes are open during the winter months; they are well attended and are doing a good work, a medal and diploma having been awarded to a collection of drawings sent to the Paris Exhibition of 1878.

## SCIENCE, LITERATURE AND ARTS.

Libraries.—The population of Montreal is not sufficiently homogenous to make a large general library possible. McGill College possesses 20,000 volumes in general literature. The best feature in this library is the English historical section, which is mainly the gift of Mr. Peter Redpath. The Medical Faculty has a separate library of 7'000 volumes.

In Law, the Advocates' Library in the Court House has about 10,000 volumes, and is specially full in the department of French Civil Law. In Theology, the Presbyterian College has 10,000 volumes of well selected and useful works for the training of students and the use of the professors. The complete Patrology of the Abbé Migne is in this collection. The Jesuits have three libraries in St. Mary's College. One of 10,000 volumes is the private library of the Jesuit fathers. It consists of books upon biblical, theological, patristic, and classical subjects. The works of the Bollandists can be found there. The library for the use of the students contains 3,000 volumes. In the hall of the Union Catholique, below the Jesuits' church, there is a public library and reading room, containing 20,000 volumes in French and English, and a selection of periodical literature.

The Seminary of St. Sulpice has a large library in the old building on Notre Dame street. This also contains a set of the Bollandists. At the college in Sherbrooke street is the Theological library of the Grand Seminary, and the more general library of the Little Seminary.

The Mechanics' Institute has a lending library of popular books. A complete set of the drawings and specifications of the British Patent Office may be consulted at the Board of Arts and Manufactures.

A public library of reference is much wanted in Montreal. A student in Roman Catholic Theology and kindred subjects can find all he requires. In Protestant Theology the Presbyterian College affords very good material. In civil law the Advocates' Library is a useful one. In some departments the McGill library is pretty full, but if any one in Montreal wishes to carry on researches requiring works of reference of a more general nature he must go to some other city. There is not in Montreal a complete set even of the blue books of the country, and it requires a distressing amount of labour to carry on the most ordinary inquiries in histor, politics, sociology, art, or general literature.

## THE FINE ARTS.

Music.—The musical taste of Montreal has developed rapidly during the past ten years, although, perhaps, manifesting itself less in a public than in a private way. Numerous amateur and profes-

sional concerts of good quality and enjoyable character are given every winter. The private cultivation of the art has created a community capable of appreciating the best music, and of criticising intelligently performances of a high order, and it invariably lends its hearty support to all musical efforts worthy of encouragement.

Good choirs are maintained by nearly all the churches, both Roman Catholic and Protestant. Prominent among the former are those of Notre Dame, St. Patrick, the Gesu, and St. James, where the Masses of Mozart and Haydn may frequently be heard. In the Protestant churches particular attention is given to music at St. James the Apostle's, St. John the Evangelist's, Christ Church Cathedral, and at the St. James street Wesleyan Methodist, the American Presbyterian, Zion, and St. Andrew's Churches.

Music is also taught at the public schools, and special care is bestowed upon it at all the private schools and seminaries.

There are several musical societies in the city, but only two, the Mendelssohn Choir and Philharmonic Society, are regularly organized, and give public performances at stated times. The former of these, although the smaller society, has precedence from age, it having been in existence over sixeen years. It is a private organization, composed entirely of amateurs, and has a membership roll of about seventy selected voices. Its perform-

ances consist chiefly of lighter choral works and unaccompanied part-songs, in which latter style of singing the choir has attained to a high degree of excellence.

The Philharmonic Society was established four years ago. During that time it has met and overcome many difficulties (mostly financial), and is now in a position where its ultimate success can hardly be doubted. The chorus numbers 150, and three concerts are given every winter. Since its formation the society has performed in a satisfactory and artistic manner several of the great choral works of Handel, Haydn, and Mendelssohn, and lighter works by less noted composers. It is assisted by La Société des Symphonistes, an orchestral association of forty pieces organized some three years since, but now disbanded, although capable of being called together at short notice when required.

The church organs of Montreal are worthy of special mention, several fine instruments having been placed in different churches in the city. The best are that in the English Cathedral, built by Hill, of London, England, and those by Warren & Sons, of Toronto (formerly of this city), in the American Presbyterian church, in £t. Andrew's, St. George's, St. James the Apostle's, Trinity, Emmanuel, Erskine, and St. Paul's.

Painting and Sculpture.—Good works in these arts are not plentiful in this city. The Board of Arts and Manufactures carry on a number of schools for Technical Art, and progress is being made in that direction, but the citizens so far have not expended much upon really first-class works for the adornment of their houses. Still there are a few fine paintings in private hands. The paintings in the Roman Catholic churches are for the most part singularly poor, and the stranger will look in vain for any treasure of art corresponding to the importance of the buildings. Notre Dame de Lourdes (see page 64) is the exception to this general rule. Much more attention has of late been drawn in this direction by the efforts of

The Art Association.—This institution was incorporated in the year 1860 under the presidency of the late Bishop Fulford, who, during his lifetime, took a deep interest in its proceedings. Its operations were carried on by a council of gentlemen interested in art matters, and for many years, under their auspices, exhibitions were held with much success. The late Mr. Benaiah Gibb, a member of the council, died in 1877, and bequeathed to the Association the lot of land at the corner of St. Catherine street and Phillips' Square, upon which the gallery is erected, and 8,000 dollars in money. He left also his own collection of ninety paintings and some bronzes as a nucleus for a gallery. To these, some works of art have been added by the

liberality of citizens. The gallery is open every week day from ten until four on payment of 25 cents. Members paying an annual subscription of five dollars, and their families are admitted free. Besides the permanent exhibition, special exhibitions of paintings, engravings, ceramics, and other works of art are periodically held. Lectures on kindred subjects are provided, and art classes are carried on under competent teachers. An Art Reading Room to form the nucleus of an art library has been recently started in this building.

The Decorative Art Society.—The rooms of this Society are on Phillips Square. They are conducted on the same principle as the well known institutions of the same name in New York and London. They afford a means of interchange and disposal of objects of Art in Needle-work, Ceramics, Painting on satin, and objects of vertù generally. They are conducted by a committee of ladies.

The Numismatic and Antiquarian Society.— This society has a collection of coins, but no permanent abode. It publishes a quarterly magazine, edited by a committee of the society, under the title of "The Canadian Antiquarian and Numismatic Journal." Many good papers have appeared here. The magazine has reached its tenth volume. Terms, \$1.50 a year.

Science.—The scientific interest of Montreal centres round two institutions—the McGill College and the Natural History Society. We have already referred to the former under the head of Education, page 87, and can only repeat here that the Faculty of Applied Science has 10 professors and 44 students, and is well provided with laboratories and models. The degree of Bachelor of Science is granted in this Faculty.

The Natural History Society occupies a building of its own in University street. It dates from the year 1827, when it was first organized. The Museum was commenced in 1832 in a building in Little St. James street, and the Society removed in 1858 to its present building. The ground flat is occupied by the lecture room and library. On the second flat is an excellent and extensive natural history collection and a collection of interesting objects connected with Canadian history and the native races of Canada. Besides the regular meetings of the society, courses of lectures are given during the winter on scientific subjects. The transactions of the society are published in the Canadian Naturalist, a quarterly magazine established in 1852 by the late E. Billings. In it all the papers of interest which are read at the monthly meetings appear, and the bound volumes of back years contain a mass of interesting and valuable information relating to the natural history of Canada which cannot be found elsewhere.

Medical Science.—Of this department of science, Montreal is the centre, in the Dominion. As has been shown on pp. 91, 95 and 101, there are in the city three important schools of medicine, and abundant facilities for hospital practice. The Veterinary College has won a very wide reputation for its thorough and complete course. There is also an excelle... College of Pharmacy.

## AMUSEMENTS.

The young people of Montreal have many amusements, mostly of an out-door character, both in summer and winter. Middle-aged and elderly people are not amused any more in Montreal than elsewhere. They are occupied generally in active business cares, lively political discussions, or in carrying on the numerous churches and benevolent institutions previously described. Some wise ones, however, practise golf in summer and curling in winter, as distractions.

Lacrosse.—This is the national game of Canada, practised by the Indians long previous to the arrival of Europeans. It was by means of a match beween the Sacs and Ojibways that the savages obtained possession of Fort Michilimakinac, at the outbreak of Pontiac's war in 1763. There are nine lacrosse clubs iu Montreal. Ne regular times are set apart for games, but the clubs usually practise early in the morning on the grounds of the Mon-

treal Lacrosse Club in Sherbrooke street west, or in those of the Shamrock Club on St. Catherine street west. Matches are frequently played on Saturday afternoons.

Cricket.—The Montreal Cricket Club is the only one in the city. Its grounds are on St. Catherine street west.

Base-Ball.—The St. Lawrence Base-Ball Club is the only one. This game is not much played.

Foot-Ball.—This is a very popular game. There are three very large clubs. One of them is formed of University students.

Boating.—This amusement cannot be carried on opposite the city on account of the rapidity of the current. The young men of Montreal who indulge in it resort to Lachine or Longueur. There are several clubs — the Longueuil Boating Club, the Lachine Boating Club, and the Grand Trunk Boating Club, all composed of Montrealers.

The Bicycle Club.—One club of about seventy members have devoted themselves to this amusement, and occasionally make processions through the streets and excursions in the country.

Golf.—There is a very large Golf Club, which meets at the grounds and club house on Fletcher's field.

Hunting.—Montreal can boast of the largest and best conducted hunting establishment on this con-The kennels of the Montreal Hunt Club are situated on Colborne Avenue, near Sherbrooke street, and cover three and a half acres of land. They well deserve a visit because they contain the very latest and most complete conveniences for the lodging, feeding, and general comfort and happiness of horses and hounds. The establishment consists of one huntsman, two whippers, a kennel huntsman and an earth-stopper. Stables are provided for the servants' horses and for the horses of members of the club who may come to Montreal during the hunting season. There are forty couples of dogs in the kennels, including the pack which the club purchased this year from the Earl of Huntingdon. Very comfortable and convenient club-rooms are erected for the use of the members, who now number over eighty, and among whom are very many of the élite of Montreal society. The regular hunting season commences in September when the hounds meet on Tuesdays, Thursdays and Saturdays at 11 o'clock, until December. Only the wild fox is hunted by the club. Drags and bagmen have no place in its arrangements. The club is the oldest in America. The present chief huntsman has been for 26 years in charge of the pack. The meets are attended by a brilliant assemblage of well mounted ladies and gentlemen. scarlet coats and trim appointments of the members on a field day, and the excitement of a burst across the country make a "meet" one of the sights of Montreal.

Racket.—This game is carried on by a club of forty members. The Court is in St. George street, near Vitré street.

Lawn Tennis is becoming very popular. There is one club of about 60 members (ladies and gentlemen) which meets in summer at the grounds of the Montreal Lacrosse Club every week day except Saturday at 3 P.M. In winter the meetings are at the Racket Court.

Racing.—A turf club, under the name of "The Province of Quebec Turf Club," has recently been organised at Montreal. At present it consists of 63 members, and has leased the race-course at Blue-bonnets for its meetings; but the club hopes by next year to have a better track and to erect suitable buildings. Upon days of meetings, the Grand Trunk Railway trains stop at the foot of the hill near the course. Many of the members of the club are leading citizens of Montreal, and they hope to improve the breed of horses in the country, as well as to amuse themselves, by carrying on this sport in a fair and honest way. At Lepine Park, below Hochelaga, is a course for trotting of a rougher sort.

Gymnasium, on Mansfield street. This was built originally for a Gymnasium alone, but it was not

very successful. A few years ago the Mercantile Library Association, then in a moribund state, was incorporated with the Gymnasium Association. Afterwards the Montreal Lacrosse Club, the Montreal Snowshoe Club, and the Bicycle Club were successively absorbed into a larger body called the "Montreal Amateur Athletic Association" which has its head-quarters in this building. It is an excelleut institution and very useful to young men. There is a good gymnasium, provided with a competent teacher, a bowling-alley, billard-tables, a shooting-gallery, a library (the old one of the Mercantile Library), baths and a reading-room. There is no bar, nor any thing of the sort under a more euphonious name, so that parents are quite satisfied to have their sons frequent the building.

The Victoria Skating Rink.—Montreal possesses the largest and best skating rink in Europe or America. The Grand-Duke Alexis, who skated there during his visit to Canada, pronounced it better than anything of the kind in Russia. The club consists of over 2,000 members. The rink is a brick building with a roof of one semi-circular span 50 feet high at the centre. It is 260 feet long and 100 feet wide. A promenade extends around the ice, and in the front of the building are dressing and cloak rooms, and offices. Besides the music stand, there is a gallery for spectators, for here on a gala night may be seen the youth and beauty of both sexes. Fancy dress balls are held on the ice,

and one of the most brilliant sights which the city affords is presented on such an occasion. The rink is brightly lit, a band plays in the orchestra, and the gay dresses and swift movements of the skaters combine to make a scene like a peep into fairyland. During the winter, rinks are improvised elsewhere, upon smooth places on the river or canal, and upon vacant lots throughout the city.

Curling.—A very favourite amusement in winter among the middle-aged men of the city. The climate of Montreal is favourable to the production of very excellent ice for this purpose, and the Scotchmen who settled here instituted their national game in Montreal as early as 1807. In that year the Montreal Curling Club was founded. The Marquis of Lorne is Patron of this club. The Rink is at No. 1450 St. Catherine street. The Thistle Club was founded in 1842. Its rink is in St. Monique street. The Caledonia Curling Club was founded in 1850; and its rink is at the corner of St. Catherine and Mountain streets.

Tctogganing.—The toboggan is a long sled, without runners, which lies flat upon the snow. It is made of thin ash, and is usually 8 feet long by 18 inches wide, and curled up at the prow. Being made to glide upon the surface of light snow, it was used in winter time and is still used by the Indians, for transporting their effects; for a man upon snow-shoes dragging a toboggan can go across

country and take with him an astonishing quantity of stuff. Upon this primitive conveyance it is the delight of youthful Montrealers of both sexes to slide down hills. The lady sits in front and the gentleman sits or kneels behind and steers. The course is soon over, but the process of dragging the vehicle up-hill is enlivened by conversation, and is seldom tedious. There is one club devoted to this amusement. It rents a slide near the "Priest's Farm." Another favourite sliding ground is on Fletcher's field. Bright moonlight nights are chosen for this recreation, and it is a very pretty sight to see the figures of the sliders against the white snow gliding swiftly down the hill or sociably trudging up again, dragging their toboggans.

Snow-shoeing.—A number of clubs are devoted to this amusement. They are distinguished by the colours of their blanket coats. Long tramps are organised during the season and a strong turn out of snow-shoers making a bee line across the country is a very picturesque sight. It is quite usual in Montreal for young ladies to walk on snow-shoes in company with friends; but they do not of course belong to clubs; some of them can walk long distances. When the former Governor-General (Lord Dufferin) was the guest of the city, a general turnout of all the clubs was organised. About 2,000 men assembled in Sherbrooke street one fine winter night, and went, carrying torches, upon a tramp

over the mountain. The sight was one to be remembered, as the long procession of brilliant lights moved up the steep declivity and along the summit of the mountain.

Chess.—There is one Chess club which meets at the Montreal Gymnasium in Mansfield street.

The National Amateur Association.—This crganization consists of deputies from the different athletic clubs for the purpose of organising matches and promoting out-door recreations.

Militia.—Volunteering is a favourite occupation of the young men of the city. There are six regiments of infantry, one troop of cavalry, one company of engineers, and one battery of horse artillery raised in the city.

Theatres.—The history of the Drama in Montreal is a very chequered one. The clergy, both Catholic and Protestant, have at all times discountenanced it, and the theatre-going class has also been limited by the difference of language. The first theatre was built in 1825 in St. Paul street. There are two at present, viz:

The Academy of Music, on Victoria street, which is the best house in Montreal, and one where there is generally very good acting and singing. It was here that Sara Bernhardt played when she visited Montreal. It is closed in the summer.

Theatre Royal, in Cotté Street.—This theatre is kept open in summer as well as in winter. It is a small house, but very good companies often perform there.

The Social and Dramatic Club is a society of lady and gentlemen amateurs, which three or four times during the winter gives an entertainment for some charitable object, usually at Nordheimers Hall. The acting is far better than amateur performances usually are.

There is a French Dramatic Society also, which sometimes has entertainments at the Theatre Royal.

The Queen's Hall is a handsome and commodious hall where concerts and lectures are frequently given. There is a fine organ in it, and on Sundays it is used by the congregation of Zion church as a temporary place of worship.

## EXCURSIONS.

Montreal is situated within easy reach of many charming places, and to describe them all would be to write a guide-book for the Province. Around the city there are some very interesting drives.

The Mount-Royal Cemetery.—A very beautiful spot in the heart of the mountain, about two miles from the city, unsurpassed for the advantages of its situation, and adorned with many beautiful monuments.

The Catholic Cemetery adjoins the preceding. It contains many fine monuments, but the grounds are not so beautiful nor the site so advantageous as the former. The cemeteries can both be visited during the

Drive around the Mountain, which is usually taken by tourists. The extensive grounds of the Board of Agriculture and the Exhibition building of the Board of Arts and Manufactures (see page 57) may be seen on this drive upon the right, not far from the entrance to the Protestant cemetery. The Grounds occupy a space of about 50 acres; a portion being in the Mount-Royal Park and connected by means of a substantial bridge with the Exhibition Grounds proper. The stalls for cattle and horses surround the grounds and are constructed in such a manner as to ensure the greatest comfort for the animals exhibited. Among the principal buildings on the grounds may be mentioned the Crystal Palace, for the display of manufactured articles; the Carriage Building; the Root and Grain Building: the Manitoba Building, and the Machinery Hall provided with a stationary engine and shafting, for the display of machinery in motion.

The Agricultural Implement Building (for the display of agricultural machinery in motion) is situated on the Park

side; it consists of four buildings with extensive connecting corridors, and is admirably adapted for the purpose intended. Taken altogether the buildings and grounds are remarkably well situated and conveniently arranged, and are inferior to but few, if any, on the continent. The Exhibitions for the past two or three years (since which time the buildings have been completed) have been remarkably successful and have attracted immense crowds. An Exhibition has now come to be regarded as an annual institution, the date fixed is usually towards the end of September in each year.

The road passes through the village of Côte-des-Neiges, and on the left upon the south west slope of the little mountain the Convent of Villa Maria (see page 107) is passed. Just at the turn of the road past the Convent is perhaps the most beautiful prospect around Montreal.

Sault-au-Recollet.—There is an interesting drive to what is called the "back river," or the Riviere-des-Prairies at Sault-au-Recollet—a rapid so called after a Recollet priest who was drowned here in early colonial days. The timber rafts for Quebec pass down this river, and here is situated the Convent of the Sacred Heart (see p. 107).

Lachine.—A drive to this village, going out by the upper road and returning by the lower one, will amply repay a visitor. The scenery is beautiful, and all along the road the rapids (Sault St. Louis) are seen to great advantage. The aqueduct and wheel-house (see p. 45) can be visited en rou'e.

The Lachine Rapids.—Tourists who have not come down the St. Lawrence by steamer, may see one of the most important rapids on the river by taking a train at the Bonaventure depot for Lachine, and there embarking upon one of the small steamers to Montreal. A train leaves about 7 a.m. which connects with the steamer Beauharnois, and one at 5 p.m. to connect with the steamer Prince of Wales. Opposite

Lachine is the village of Caughnawaga, more picturesque at a distance than upon near approach. Here are settled, upon a reservation, a remnant of the once powerful Mohawk tribe of Iroquois, which for so many years was the terror of the French colonists. This settlement was commenced under the French régime by those Indians of the Iroquois tribes who fell under the influence of the French missionaries. They espoused the French cause in the colonial wars, but their aid was always distrusted when they were acting against their own countrymen. It was here that those horrible raids upon Deerfield, Haverhill, and Schenectady were planned, which were palliated but not justified by the conduct of Massachusetts towards the Abenakis. The Indians do not take kindly to agriculture, but prefer the free and roving life of voyageurs and guides.

The village of Lower Lachine is seen on the left, as the steamer enters the long and dangerous rapids of the Sault St. Louis. The river is contracted and obstructed by islands, and trap dykes crossing, cause, by their uneven wear with the softer limestone rocks, a very broken bottom. The fall of the river is also considerable and the channel tortuous, all which circumstances combined cause this rapid to be more feared than any of the others. Formerly the insurance companies compelled the steamers to stop at Caughnawaga for a pilot, but now that is not considered necessary. As the steamer enters the rapids the engines are slowed; retaining a sufficient speed to give steerage way, and, rushing along with the added speed of the swift current, the boat soon begins to labour among the breakers and eddies. The passengers grow excited at the apparently narrow escapes, as the steamer seems almost to touch rock after rock, and dips her prow into the eddies, while the turbulent waters throw their spray over the deck. On the right, as the tourist passes through the whirl of waters, the appropriately named Devil's Island is passed, and upon the left is Isle-au-Heron.

The aqueduct of the Montreal Water Works may be seen on the main land on the left. On the right the rocky shelving shore of the Indian reserve runs far into the river. But at such a pace the course is soon run. The boat, gliding into quieter water, opens up the shallow and still bay of Laprairie, and the long and stately front the city of Montreal, the grey limestone, and the bright tinned roofs of the buildings relieved with the beautiful back-ground of the green Mount eir Royal. Over head is the Victoria Bridge, and down the river on the clustered foliage of the groves on the Island of St. Helen ich charms the eye with its rounded outlines. After a long ucircuit to avoid a shoal in the centre of the river, the boat stops at the mouth of the Lachine canal.

> Belœil.—There is no prettier spot in the province of Quebec than the Iroquois House, a hotel built half-way up the side of Belæil mountain. The tourist may take any early train on the Grand Trunk Railway, and must stop at the St. Hilaire (not Belæil) station. On getting out he will find conveyances to take him up to the hotel, which is situated high up in the shady recesses of Mont Belœil. After resting at the hotel he can visit the beautiful lake close at hand, and proceed to the summit of the mountain, where he will obtain such an extended view of beautiful scenery as would repay a walk ten times as long. Returning, any evening train is available, but the better plan is to stay over night at the hotel, which is very comfortable.

> Montreal to Quebec by Steamer.—This is by far the most pleasant mode of making the journey. The steamers, which leave the Richelieu Company's wharf at 7 p.m., are among the finest and most comfortable boats to be found on American waters. There is no day line, and shortly after his departure the tourist will hear the call for supper, which is provided in a most satisfactory manner. He will, if disposed for sleep, then be able to retire to a clean and comfort-

e at pon ribe the der vho hey aid

adof

he

ult ds. th all 18, be ce ga 10

a h to rs 10

18 W able state-room, where quiet repose is sure to all who do not mind the steam-whistle at the landing places. As the summer nights of these northern latitudes are short, the traveller will see by daylight some of the best parts of the river if he will rise early enough.

A good view of the city can be had when leaving, from the steamer's deck. Mr. Howells thus describes it :- "For miles the water front of Montreal is superbly faced with quays and locks of solid stone masonry, and thus she is clean and beautiful to the very feet. Stately piles of architecture, instead of the old tumble-down warehouses that dishonor the waterside in most cities, rise from the broad wharves; behind these spring the twin towers of Notre Dame, and the steeples of the other churches above the roofs." The steamer glides swiftly down the current St. Mary, leaving St. Helen's Island on the right, a beautifully wooded spot, worthily named after Helen Boullé, the youthful and lovely lady, wife of Champlain, who charmed the wild Huron savages in 1611 with her gentle manners. Still farther to the right opens out Longueuil Bay, with the village of Longueuil in the distance, the setting sun brightening the tinned steeple and steep roof of the parish church. This is the characteristic picture of the Lower St. Lawrence, Parish after parish on both shores, at intervals of about nine miles, each with its church and presbytère substantially built after a fashion seen still in Normandy, with steep pitched roof and narrow windows, but all covered with the bright tinned plates which only the dry climate of Canada can preserve from rust.

The river flows through a wide alluvial plain. Far on the north are the Laurentian Mountains, and on the south the Green Mountains. At Quebec they approach the river, giving boldness to the scenery, but all our present course is quiet and monotonous—the river banks worn steep by the washing of the current on one side, while long points of alluvial matter are deposited on the other by eddies and pools of

o not sum. Teller if he

a the niles s and beauad of rside chese f the riftly

the selen who entle set-

the the es, at pres-Nort all dry

the the give is the allu-

quiet water, the churches and the clustered villages around them on the level plateau above the stream, and the long stretches of arable land, scarcely broken by trees, save where the Lombardy poplar rears its stiff and formal shape against the sky.

After passing Longueuil; Boucherville, Varennes, and Vercheres, follow in quick succession on the right; and Longue Pointe, Point-aux Trembles, and Bout-de-l'Isle on the left. Here the remaining waters of the Ottawa join their flood to the St. Lawrence, hiding their union among a maze of low-wooded islands. Still on the left follow L'Assumption, at the mouth of the Achigan and Assumption rivers, Lavaltrie and Berthier. Opposite Berthier, on the right bank, the Richelieu falls into the St. Lawrence, draining lakes Champlain and George, and all the country north of the Hudson valley. On the eastern bank of the Richelieu, the old Riviere des-Iroquois, stands Sorel. Vain attempts have been made to call this place William-Henry, but the name of the Captain of the Carignan regiment, who built the old Fort St. Louis here as a check to Iroquois incursions in 1663, yet clings to the spot.

Sorel is a place of considerable trade. Most of the numerous steamboats plying on the river have been built here, and large numbers of river craft in the Whitehall trade are owned here.

Shortly after leaving Sorel the river opens out to a width of nine miles, and for twenty-five miles the boat passes through Lake St. Peter. The St. Francis river falls in on the right, and the Maskinongé on the left. The former is a large and important stream, which does much useful manufacturing work in the mills of the Eastern Townships before it gives up its individual existence. There is nothing to be seen upon Lake St. Peter. In spreading out to such an expanse the water becomes very shallow, save in the channel. The tourist may perhaps overtake some timber-raft, covering acres

in extent, lighted up by fires, and navigated by men with bronzed faces and red shirts, whose forms, as they flit across the unearthly glare, remind one of Dante's great poem; or perhaps he may meet some ocean steamer, her black bulk dimly discerned in the darkness, far astray in these fresh waters from her home on the blue Atlantic. The most indefatigable sight-seer would, however, do well to retire to his state-room immediately after leaving Sorel, and rise the earlier in the morning.

Three Rivers is the next stopping place. The traveller will surely know when he arrives by the unearthly din of the steam-whistle, and the stamping over deck and shouting which seems so utterly unnecessary to any one who does not intend to stop there, but is merely anxious for a little sleep. It is the third city of importance on the river, and was the second founded by the early colonists. The River St. Maurice falls in here from the north, and, being divided at its mouth by two islands, the three channels give the town its name. The St. Maurice is one of the most important tributaries of the St. Lawrence; running a course of about 300 miles, and receiving many large tributaries before joining its waters with the St. Lawrence. It is a very important lumbering stream because of the immense area it drains. twenty-one miles distance from Three Rivers are the Falls of Shawanegan. There are many falls and rapids on the lower St. Maurice, but none to compare in grandeur with Shawanegan. Here the river, suddenly bending and divided by a rocky island into two channels, falls nearly 150 feet perpendicularly, and dashes violently against a wall of opposing rock, where the united stream forces its way through a channel not more than thirty yards wide. There can be no more striking scene in its savage grandeur than this fall, and a visit will repay the enterprising tourist. Above the falls at Grand Piles a tug steamer runs as far as La Tuque, an old fur-trading post. In the old French days, before Montreal with across n; or bulk fresh indeo his

uting s not sleep. s the Mauit its its ribu-

300

g its

reller

of the

At Falls the with rided feet f op-

and

falls 1 old

treal

was strong enough to keep the Iroquois at a distance, Three Rivers was the most important post on the river for traders; but it declined in importance as Montreal grew. There is a very large export of lumber from this point. The iron of the St. Maurice forges is made from the very large deposits of bog iron ore found here; they are not yet exhausted, although they have been worked for over 150 years.

After leaving Three Rivers the steamer stops but once more before arriving at Quebec, and that is at Batiscan, a village near the mouth of a river of the same name; then is passed, from the north, the River St. Anne. About twenty miles from St. Anne occur rapids and obstructions in the St. Lawrence, called the Richelieu Rapids. Large ships usually have to wait for high tide before passing here, as the rocks are dangerous. A few miles from these rapids the Jacques Cartier falls in, still from the north, for the St. Lawrence is a northern river, and draws its unfailing waters mostly from the north. From this point the scenery loses its flatness, and the traveller will be repaid for an early morning start. The steamer swiftly passes village after village, and in the distance the mountains round Quebec can be seen, blue and dim, the sun rising behind them. On the right, as we near the city, is the mouth of the Chaudière River, on the left is Cap Rouge, and a little farther on is Sillery, close under which is Wolfe's Cove, where the landing was effected in 1759 which changed the destinies of Canada. Gliding on past the interminable maze of ships, and rafts, and booms, and deals, the steamer sweeps close under Cape Diamond, into the matchless basin shadowed by precipitous cliffs, from which Quebec, the Queen of the St. Lawrence, looks down in all her quaint beauty upon a scene unequalled in the new world.

To Ottawa by Railway.—The Pacific Railway has purchased the portion of the Q. M. O. & O. Railway between

Montreal and Ottawa as the first link in the great system which will unite the St. Lawrence with the Pacific Ocean. Travellers starting from the western part of the city usually drive to the Mile-End Station. From the cab may be seen quarries and exposures of the Trenton limestone of which the city has been built. The first stop is at

Sault-au-Recollet where the train crosses the Rivière-des-Prairies or Back River. The Convent of the Sacred Heart is on the right before passing the bridge. A fine view of the rapids may be had from both sides of the cars. The road now crosses Isle Jesus, a very fertile island 21 miles long and 6 miles wide. After passing St. Martin Station it arrives at

St. Martin Junction.—Here the road to Quebec which will in future be called the North Shore Railway, diverges. The next station is

Ste. Rose.—At this point the train crosses the nothernmost mouth of the Ottawa river and passes on to the main land. A very beautiful view may be had from the cars up and down the river, which seems to have no special name, and is called the Rivière St. Jean, or Jesus, or Terrebonne river, and sometimes simply the Ottawa. The road now lies across a level uninteresting, plain underlaid by the Potsdam sandstone and the Calciferous formation. At

Ste. Therese, a road branches off for St. Jerome, another for St. Lin, and another for St. Eustache. A very large Roman Catholic College is placed here and may be seen from the train. The following stations are St. Augustin, St. Scholastique (which is the county town), St. Hermas and

Lachute, a large town upon the falls of Rivière du Nord containing a number of manufactories. It is the county town of Argenteuil. The river skirts the Laurentian hills and the course of the train, after crossing it, lies between the Ottawa and the base of the range. The next station is St.

Phillippe; then leaving all the saints behind the train strikes for the main Ottawa river which is reached at

m

n.

n

h

d

0

8

Grenville.—This is a very good point from which to examine the Laurentian country. The mountains abound in minerals such as mica, graphite and apatite, and the bands of crystalline limestone near here are favourite fields for obtaining specimens of the rarer minerals. At Grenville the Long Sault rapid commences which interrupts the navigation of the Ottawa; and here is also the upper end of the Carillon and Grenville canal. At the foot of the rapid Dollard and his companions in the year 1660 saved Canada by the sacrifice of their lives. See p. 21.

"Eight days of varied horror passed; what boots it now to tell How the pale tenants of the fort heroically fell?

Hunger, and thirst, and sieeplessness, Death's ghastly aids at length.

Marred and defaced their comely forms, and quelled their giant strength.

The end draws nigh—they yearn to die—one glorious rally more, For the dear sake of Ville-Marie and all will soon be o'er; Sure of the martyrs golden Crown, they shrink not from the Cross, Life yielded for the land they love, they scorn to reckon loss."

Close to Carillon, at the foot of the canal, is this Thermopylæ of French Canada, and yet Dollard's name is commemorated in Ville-Marie only by a contemptible little lane. After leaving Grenville the Calumet Station is passed, where refreshments are provided, and the train stops 10 minutes. Passengers for Caledonia Springs get out here. The Calumet river, a small stream, is crossed next, and, a mile and a half further on, the River Rouge, a turbulent stream down which a good deal of lumber is floated. The train arrives next at Montebello—the residence of the late Hon. Louis Joseph Papineau, the O'Connell of Canada, from whom the next station, Papineauville, derives its inharmonious name. The road runs through a rough and uninteresting country for the rest of the distance. To the scientific tourist, however, the

ground is classic, for it is at Côte St. Pierre, in the Seigniory of Petite Nation, 20 miles from Montebello, where the Eozoon Canadense is found in its least altered and most characteristic condition. At North Nation Mills the North Nation river, a lumbering stream, is crossed. Then follow the stations of Thurso and Rockland—next follows

Buckingham upon the Rivière aux Lièvres a singularly rapid and turbulent stream which rushes, rather than flows, through a good hunting country but a bad one for settling in. The river falls 70 feet in a very few n'les, and consequently there are several large lumber establishments here. Buckingham is the centre of the apatite and the plumbago mining country. The next stations are L'Ange Gardien and Templeton, then the Gatineau river is crossed at the station of the same name. This is a very large and important lumbering river 300 miles in length, and a chief tributary of the Ottawa. The next station is

Hull, opposite Ottawa. A fine view of the Parliament buildings can be had from the station. After leaving Hull the Ottawa river is crossed upon a bridge remarkable for its solid construction, for here the Ottawa flows in a wide and full stream just above the Falls of the Chaudière. From the train a view of the rapids may be had The river is 500 yards wide and the principal fall is 60 feet high. The tourist will find much to interest him in a visit to this fall. The next station is

Ottawa, the Capital of the Dominion.

Excursion to Lake Memphremagog.—The South Eastern Railway is the Canadian name of that portion of the Montreal and Boston Air Line which extends from Montreal to Newport in Vermont. There it connects with the Passumpsic Valley line, leading to Boston by a direct route through the very heart of the finest scenery of the White

Mountains. Trains Isave the Bonaventure Station for Boston at 8.30 a.m. and 6.30 p.m. In running down to the river the Lachine Canal (p. 35) is crossed, and the tourist may obtain a good view of it from the cars. The train crosses the river St. Lawrence on the Victoria Bridge (see p. 41) and, at St. Lambert Station, the South Eastern track diverges. Four railways start from this point. The Central Vermont is on the right hand, for the South, via St. Johns and St. Albans; the track of the South Eastern is the next. On the left are the main lines of the Grand Trunk for Portland, Quebec and Rouse's Point, and last to the left is the railway to Sorel. also leave for Huntingdon, but they diverge from the main line of the Grand Trunk Railway at a point a few miles From the embankments on approaching or further on. leaving the Bridge a view of the rapids of Sault St. Louis and the bay of Laprairie may be seen on the right, and of St. Helen's Island and the city of Montreal on the left. leaving St. Lambert the train strikes across the level country to the valley of the Richelieu which is reached at the Station of

Chambly Basin. Here the Richelieu opens out into a wide and tranquil expanse after a turbulent and rapid course of 16 miles from St. Johns, and into this basin the Chambly Canal debouches. An important trade with the United States is carried on by this canal. The Richelieu river was, before railway times, the chief route between Canada and the United States. It drains Lake Champlain and, by the canal from Whitehall at the head of the lake, the waters of the St. Lawrence are connected with the Hudson river. The Richelieu was called the Riviere aux Iroquois in French times, for down it used to come the canoes of the hostile Mohawks from their homes on the head waters of the Hudson. The Marquis de Tracy in 1665, seeing the importance of securing control of this river, ordered the erection of three forts. One, at the mouth of the river, was erected by M. de Sorel, one at this point was erected by M. de Chambly, and the third-Fort St

iory coon eristion sta-

in.
itly
cking
olethe
ing
wa.

ent ull its and om is the

th he al isite Therèse—a few miles further up, at the head of the portage, was erected by Colonel de Salieres the Colonel of the Carignan regiment in which the two former were captains. These forts were of wood, but in 1709 Captain Berthelot, Sieur de Beaucourt erected a stone fort at Chambly upon the site of Fort St. Louis, of which the ruins can be seen upon the left as the train approaches the station.

As the French power strengthened, Fort Chambly, or Fort St. Louis as it was then called, became less important, and the interest of the struggle with the English centres round Crown Point and Ticondercga; but Chambly was always occupied by a strong French garrison. When Canada was ceded to the English, a British garrison replaced the French troops, but the fort at St. John's was considered by far the most important on the river, and, when the revolutionary war broke out in 1775, it was the garrison at St. Johns which arrested for two months the advance of Montgomery into Canada. While he was thus delayed Majors Brown and Livingston raised about 300 Canadians, and with these and 50 men of the Continental Army invested Chambly, which surrendered apparently without firing a shot. Certainly nobody was hurt on either side and the whole matter was settled in 48 hours. The garrison was commanded by Major Stopford and consisted of 83 men of the 7th Royal Fusileers. Montgomery was running short of powder, and the capture of the military stores at Chambly contributed largely to the fall of St. John's. The prisoners were very useful as a means of securing consideration for Ethan Allen and his men who had been captured a short time before in a quixotic attack on Montreal. The colours of the 7th Fusileers which were taken at the same time were the first trophies of the war. It was a strange garrison. There were in the fort 83 soldiers and 90 women and children. They were all sent into the revolted colonies. The commandant at St. John's permitted the batteaux to pass southward unmolested. "Their number of women and ge,

ar-

ns.

aur

ite

he

ort

 $\mathbf{nd}$ 

nd

ys

as

ch

he

ry

ch

to

g-

of

 $\mathbf{ed}$ 

as

48

 $^{2}$ d

ry

ry

'в.

n-

p-

ıl.

ae

ge .

n

88

id:

quantity of baggage" writes Montgomery "is astonishing." The whole affair is still a puzzle to the historian. The fort was a square enclosure with flanking towers unprotected by earthworks of any kind. Barracks and store houses were built round the court. The site was admirably chosen at the foot of the portage, commanding effectually the whole breath of the river.

During the succeeding period while English troops were stationed in Canada, Chambly was continuously occupied by The fort was abandoned about the year 1838 and began to fall into decay. Large barracks and officers' quarters were built near it. The number of troops gradually decreased, but, until the evacuation of the country, detachments from Montreal used to go every summer to Chambly for target practice. After the British troops finally departed, the inhabitants began to use the timber of the fort for fire-wood, until the river face fell down and the whole wall threatened to tumble in. Then arose an indefatigable local antiquary, M. Dion who gave the Quebec Government n rest until the modest sum of \$1000 was granted to keep the walls from further decay, and with this inadequate sum he is now engaged in rescuing this interesting relic of former days from utter ruin.

Chambly owes also to M. Dion's enthusiasm a statue in bronze of Col. De Salaberry, who won a victory over the Americans at Chateauguay in the war of 1812, while in command of a detachment of Canadian Voltigeurs. The statue is of bronze, cast at Montreal by L. P. Hebert. It is not much above natural size, but it is a decidedly better work of art than the colossal statue of the Queen on Victoria Square in Montreal. There is a very pretty little English Church at Chambly. After leaving Chambly Basin the train next stops at

Chambly Canton. Here are woollen and cotton mills and a paper mill. Several other factories cluster here on

the shore of the St. Louis rapids, for the water power is very From Chambly, upon the left, Montarville, extensive. Belœil, and Rougemont mountains are seen to great advantage rising up out of the level and fertile country. The train now crosses the river, and, from the cars, a good view of the rapids may be obtained. Then follows Marieville, which is the sta tion for Rougemont. On approaching St. Angele, the next station, Monnoir or Mount Johnson is seen plainly on the right, and, on the left, the Yamaska Mountain emerges from the shadow of Rougemont. The Shefford Mountain becomes clearly visible also on the left, and, as the train proceeds. Brome and Sutton Mountains appear, after which the mountains around Lake Memphremagog are seen in a continuous chain also on the left. After St. Brigide the next station is

West Farnham, an important manufacturing village upon the Yamaska river. A large cotton factory and a beet-root sugar factory are among the industries established here. The Vermont Central Railway intersects the South Eastern at this point. The Yamaska is a very tortuous river. It is seen intermittently upon the left, winding through the level plain. After passing through Farnden, Brigham and East Farnham the train stops at

Cowansville, the county town. The neighbouring village of Sweetsburg is seen upon the rising ground. They are pretty places and at this point the scenery begins to lose its flat character and gains rapidly in interest. The land is also very good for agricultural purposes. The river is the south branch of the Yamaska. After West Brome follows

Sutton Junction, where the Railway from Sorel connects with the South Eastern. The Bolton Mountains round the lake are seen upon the left, the Pinnacle Mountain opens to the right. The train, after stopping at Sutton Flats and Abercorn, crosses the border and arrives at Richford in the State of Vermont, an important manufacturing town and one of the oldest in the State. The direct course of the road

is now barred by Jay's Peak the most northern spur of the Green Mountains, 4018 feet high. The train now follows along the valley of the Missiquoi River which it crosses, and, after stopping at East Richford, turns back into Canada, keeping the river on the left continuously visible winding among the bottom meadows at the foot of the mountains. Glen Sutton and Mansonville the next stations are in Canada. Then the border is again crossed. North Troy by its name gives evidence of the classic culture in the United States which replaces the saintly tendencies of the Lower Canadians. The Missiquoi river is finally crossed and after passing Newport Centre, Lake Memphremagog opens out and Newport at the head of the lake is reached.

ze

is

a

rt

10

m

es

ls,

n.

is

ze

t-

e.

'n

is

el

st

re

re

ts

0

h

эl

18

n

n

.d

d

Newport is a pleasant little town in the State of Vermont, important chiefly because it is the terminus of the Passumpsic Railway and the point where travellers from Quebec and Montreal meet on the road to Boston. It is beautifully situated at the head of Lake Memphremagog, one of the most beautiful lakes in North America. The western shore of the lake is skirted by lofty mountains while the eastern shore slopes gradually down to the water. Upon the eastern shore are many beautiful villas and productive farms, while the opposite side retains all its primitive wildness. There is a continual contrast between these opposing styles of landscape beauty which adds variety to the scenery of the lake, for the eye wanders with pleasure from the quiet and fertile slopes, adorned with villas and laid out by art, to the rugged grandeur of Orford Mountain, the Owl's Head and Mount Elephantis which, as the sun declines, cast their sombre shadows far over the bright sheet of water. The outlet of the lake is the Magog river which falls into the St. Francis at Sherbrooke. It is a turbulant stream and, as it has a considerable fall in a short distance, it does much work for manufacturers before it is allowed to join the placid St. Francis. On Mondays the Steamer Lady of the Lake leaves Newport at 8 a.m. and goes to the town of Magog at the outlet, a distance of 30 miles, returning at 4.30. On other days the steamer goes only as far as Georgeville, but makes two trips, one at 8.30 a.m. and a second at 1.30 p.m. The prettiest scenery is on the lower part of the lake, so the tourist will not miss much by turning back at Georgeville.

The most remarkable peak in the chain of mountains on the western shore is the Owl's head. It rises from the very water's edge to a height of 2,743 feet. Snugly esconced at its base is the Mountain House, a capital hotel, which has recently been refitted throughout. Those who are fond of climbing can sily make the ascent of the mountain by a foot-path to its very summit. On a clear day the view is marvellously extensive. Lake Memphremagog in its whole extent—with every island and creek—is manifest at the foot Far off the St. Francis can be seen in its of the mountain. whole course to the St. Lawrence and even the white towers of Notre-Dame de Montréal can be discerned. On the east is lake Massawippi—on the west is lake Champlain with the Adirondacks behind it. On the south are the White Mountains and the Green Mountains. The vallies of the Yamaska and the Richelieu—a level plain with isolated peaks lie spread out as on a map. It is a panorama worthy to reward the tourist for a two hours climb, because, owing to the comparatively isolated position of the mountain, there is no intervening summit to obstruct the view. Let the enterprising traveller ascend, provided with a field glass and a good map and he will not regret his labour, if only the weather be clear.

A little further down the lake is Mount Elephantis and on the opposite shore is Bay View Park a great resort for picnics. Then follow a number of handsome villas and fine farms. Halfway down the lake is Georgeville—a village with a good hotel and a pleasant summer resort. Opposite on the west side is Knowlton's Landing. Here the stage for Knowlton

far da wer

on ery at as of

is ole oot its ers

he nka lie rd n-

erod er

or h h can be taken traversing the Bolton pass through mountain scenery of Alpine wildness and beauty. At last Magog is reached at the extreme northern end of the lake. The Vermont Central Railway has a branch line fron St. John's to this point which will shortly be extended to meet the Grand Trunk Railway at Sherbrooke. From Magog the steamer returns to Newport where the tourist may resume his journey to New York, Boston, Montreal or Quebec. Newport is a good holiday resort. It is a centre from whence many interesting excursions can be made and is within easy reach of all the chief cities of the North and East.

## MEMORA, DA.

## MEMORANDA.

MEMORANDA.					
		*			

MEMORANDA.					
- 6					
	7	•			
10					
			,		
		-			

## MEMORANDA.





