NEW CANADIAN **GEOGRAPHY**

SPECIALLY ADAPTED FOR USE IN

PUBLIC AND HIGH SCHOOLS.

Authorized by the Board of Education for use in the Schools of New Brunswick. Authorized by the Board of Education for use in the Schools of Prince Edward Island. Authorized by the Board of Education for use in the Schools of Quebee. Authorized by the Board of Education for use in the Schools of Manitoba. Authorized by the Board of Education for use in the Schools of North-West Territories. Authorized by the Board of Education for use in the Schools of British Columbia.

EIGHTY-FIFTH THOUSAND.

C. FLOOD & SONS ST. JOHN, N.B. Entered according to Act of Parliament of Canada, in the office of the Minister of Agriculture, by W. J. GAGE & COMPANY (Limited), in the year one thousand eight hundred and ninety-nine.

PREFACE.



Vorweglan.

GEOGRAPHY is in reality one of the most important subjects taught in school, but it has been degraded in the past to the memorizing of lists of names of places, coupled with their location. This exercise was the most utterly barren of all the processes of bad teaching.

Humboldt, Gayot, Geikie, Huxley, Harris, and Parker have placed Geography on a higher plane, and have made it the true basis of the sciences most intimately related to man's physical existence.

Physically, the earth is studied in this Geography in such a way as to show why some parts of the earth are fertile and some barren. The student will learn not merely that large portions of Northern Africa and

Central Asia are deserts, but why they are deserts. He will find not only that there are great salt lakes or marshes in a large portion of Australia, in the mountain plateaus of Asia and North America, and between Europe and Asia, but he will learn the causes of these conditions.

Structural geography is made the basis of the book, but political geography receives very full attention.

The height and shape of the World Ridge and the direction of the winds determine to a large extent the rainfall in different places, and civilization absolutely depends for the location of its centres of effort and population on rainfall. The very shape of the land, its fertility, and its continual transformations depend most largely on rainfall.



Feilah.



All the causes that affect the earth as man's home are presented briefly and in logical order; the influences that break down the highlands and carry them often thousands of miles to form level countries—those simple processes that have been going on for thousands of years and are still actively going on—the methods by which barren lands are made productive; the many circumstances that affect climate; the influence of the ocean and its currents, of the winds and the mountains; the seasons and their causes; are discussed and illustrated so clearly that the child cannot fail to understand them.

Esquimau.

Special attention is paid to the vegetation and to the animals of all parts of the world.

PREFACE.



On the Tiber.

tions, commerce, etc., follow in logical order.

Then, when the child has been logically prepared for the study of man himself, the different races of men are presented, not in the old formal, lifeless way, but in such a way as to make the child see the men, women and children of different races and countries as they really appear in their every-day life and occupations. Governments, religions, produc-

The maps, relief and political, are brought down to date, and are produced in the most perfect style of modern art.

The illustrations are the finest ever used in any Canadian school book, and they cannot fail to give clear and definite conceptions in regard to the most important elements of true geographical study.

The Map Studies form a very important feature of the book. Instead of giving large amounts of printed information about boundaries, rivers, capes, islands, peninsulas, etc., to be committed to memory or studied from the letter-press, the student is guided in the independent study of maps by carefully chosen questions. The difference between the old plan and the new is based on the central principles of the new education.

The Review Questions at the end of the book will guide both teachers and pupils in the intelligent and related study of the information contained in the letter-press.

The short section relating to the British Empire is of special value since the closer unity of the motherland and the colonies has become a vital question.

Much of the merely reference matter usually found in the body of a geography, has been placed at the end of the book.

This book is based on the excellent Geographies written by Alex. Everett Frye. The maps have been prepared under the supervision of G. M. Dawson, C.M.G., LL.D., F.R.S., Head of the Geological Survey of Canada.

For many of the illustrations on Canadian subjects the publishers are indebted to Messrs. Notman & Son, the wellknown photographers; Canadian Pacific Railway, and others.



Arab House.

TABLE OF CONTENTS.

_						PA	GE.
IN'	TRODUCTION	•		•		•	1
	THE EARTH.						
	ITS PRODUCTS AND INHABITA	NT	s.				
1.	Form and Size of the Earth .						3
2.	The Land and the Sea	•				•	4
3.	The World Ridge		•				4
4.	Continents or Grand Divisions	•		•		•	5
5.	The Oceans						6
6.	Shore Forms	•		•		•	7
7.	Mountains		•		•		9
8.	Volcanoes	•		•		•	9
9.	Valleys		•		•		10
10.	Springs and Streams	•		•		•	10
11.	Rivers and River Systems		•		•		11
12.	River Basins and Divides .	•		•		•	12
13.	Plains and Deltas				•		12
14.	The Waste of the Land	•		•		•	14
15.	Land Waste on the Way to the Sea	8.					15
16.	Winds and Rainfall	•		•			15
17.	Work of the Winds				•		17
18.	Snow and Ice	•	•	•			18
19.	Ocean Currents		•				19
20.	The Moon and the Tides .	•				•	20
21.	The Motions of the Earth		•		•		21
22.	Results of the Earth's Annual Mot	ior	ı			•	22
23.	The Zones and Climate		•				23
24.	Belts of Heat	•		•		•	25
25.	Latitude and Longitude		•				25
26.	Phases of the Moon	•		•		•	27
	PLANTS.						

1.	Soil, Water and Heat	•		•		•		•		28	-29
2.	Plants of the Hot Belt		•		•		••		•		20
3.	Plants of the Warm Be	lt		•		•		•			30
4.	Plants of the Cool Belt										31
5.	Flants of the Northern	\mathbf{Col}	d	Bel	lt						31

ANIMALS,

							P.	AGE.	
1.	Animals and their Homes .		•		•			32	
2.	South American Realm .	•		•		•		33	
3.	Northern Realm		•		•		•	33	
4.	African Realm	•		•		•		34	
5.	Oriental Realm		•		•			35	
6.	Australian Realm	•		•		•		36	
7.	The Bottom of the Sea		•		•			37	
8.	Coral Islands	•		•		•		37	
	RACES OF MEN								
1.	The Negro or Black Race	•		•		•	3 8-	-39	
2.	The American or Red Race .				•			40	
3.	The Malay or Brown Race			•		•		42	
4.	The Mongolian or Yellow Race		•					43	
5.	The Caucasian or White Race	•		•		•		47	
6.	Religions		•		•		•	50	
7.	Governments	•		•		•		51	
	DOMESTIC AND FOREIGN	С	ЭM	M	EI	RC	E.		
	Routes of Trade			•		•	52	-53	
	NORTH AMERIC	A.							
1.	Map Studies						54	-55	
	Shape and Surface							56	
3.	Climate					,		56	
4.	Rocky Mountain Highlands .							58	
	The Appalachian Highland							59	
6.	The Laurentian Highland .							61	
. 7.	The St. Lawrence Basin .							61	
8.	The Great Central Plain .							63	
9.	The Atlantic Coastal Plain	•						64	
10.	The Bahamas and West Indies		•		•		•	65	
	DOMINION OF CAN	A	DA	ι.					
	M 0, 11								

1.	map St	uales	•	•	٠	•	•	•		00
2.	Canada	Past and	l Pi	resent				•	•	67
3.	Area				•	•	•	•		67

TABLE OF CONTENTS.

DAGE

DOMINION OF CANADA.-Continued.

4.	Climato .							•					70
5.	Government										•		71
6.	Canada Comme	ercia	lly	a	nd	In	du	stri	iall	y.			76
7.	Agriculture												76
8.	The Lumber T	rado	,										78
9.	Coal .												79
10.	Gold									•			80
11.	Other Mineral	8					•						81
12.	The Fur Trade	, .											83
13.	Fisheries						•		•		•		83
14.	Manufactures												84
15.	Railways												86
16.	Canals .									•			86
17.	The Waterway	s of	C	ans	da								87

ONTARIO.

Map Stu	dies			•								•		•	90
Physical	Featu	ires,	Cl	ima	ite,	G	ove	ern	me	ent,	, A	١gr	icu	ıl-	
tu	re, L	umb	erin	g					•		•		•		91
Manufact	tures,	Mi	ning	, F	ish	ing		•				•		•	92
C*+iez											•				92
Cnief To	wns		•									•			94
Ports															94

QUEBEC.

Map Studies	•	•		•	•	95
Physical Features, Governm	ent					98
Industries and Manufacture	8				•	98
Cities and Chief Towns .						99

NEW BRUNSWICK.

Map Studies .			•		•				•	•	•	100
Physical Features								•				102
Chief Towns .									•	•		103
Soil and Products												104
Industries, Govern	ım	en	t :	ane	d I	lis	tor	У				105

NOVA SCOTIA.

Map Studies		•	•		•		•		•		•	107
Population and	l Gov	ernn	ent	•		•		•		•		108
Industries		••	•		•		•		•			108
Cities and Chie	of To	wns		•		•		•		•		108

PRINCE EDWARD ISLAND.

PAGE

Mup Studies	. 109
History, Physical Features, Soil and Climate,	
Peoplo and Government	109
Industries and Manufactures	109
Chief Towns	109

MANITOBA.

Мар	Studi	es										•		•	110
Hist	ory												•		110
Size		Positi													
	Soi	l, Peoj	ple,	Ge	ove	rnme	ent,	8.1	nd	Oc	cup	ati	ior	18	
	of	he Pe	opl	6				•				•		•	112
Citie	s and	Chief	To	wn	ıs										112

BRITISH COLUMBIA

Map Studies			•					113
Position and	Size,	Phys	ical	Fea	tures,	Cli	mate,	
Govern	ment		•			•		113
Resources .	•							115
Cities and Chi	ief To	wns		•	•			115

THE NORTH-WEST TERRITORIES.

Position and Area				•				•				•	116
Physical Features					•		•		•		•		116
Soil and Climate				•		•		•		•		•	118
Productions and Occupations											•		118

NEWFOUNDLAND.

Size,	Soil	and	Climate,	Gov	ernme	nt—	-the	Pe	ople	
	anc	l the	ir Industr	ies	•		•		•	119
Citie	s and	Chie	f Towns							119

THE UNITED STATES.

	Map Studies .				•			•		•		•	120
1.	Government of a	he	Ur	nite	ed	State	s				•		122
2.	Chief Products				•					۰.		•	124
3.	Principal Cities	•	~	•		•	•		•		•		125

MEXICO, CENTRAL AMERICA AND THE WE

ST INDIES

TABLE OF CONTENTS.

SOUTH AMERICA.

2. Map Studies	PAGE
3. The Andes Highland	13:
4. The Highland of Brazil	. 134
5. The Guiana Highland	. 134
6. The Selvas	. 136
7. The Valley of the La Plata	138
8. The Llanos	
9. Countries of South America	139
EUROPE.	
2. Map Studies	141
3. Region of the Alps	143
4. The Spanish Peninsula	146
5. The Po and the Apennines	147
6. The Balkan Peninsula	148
7. The Plain of Hungary	148
8. The Scandinavian Peninsula	149
9. The British Isles	151
10. Low Europe-Western Part	157
11. Countries of Low Europo-Western Part .	158
12. Low Europe-Eastern Part .	160
13. Mediterranean Countries	161
14. Other Countries of Europe	162
ASIA.	
2. The Highland of Tibet	164
3. Map Studies	167
4. The Altai Highland	168
5. Central Basin Region	168
6. Highlands of South-West Asia	170
7. The Arctic and Caspian Slopes	171
8. The Pacific Slope	172
9. India	174
10. Asiatic Islands	175
11. Countries of Asia	177
AFRICA.	
1. Map Studies	181
2. General View of Africa Physically	182
3. Egypt and the Nile	184
4. Northern Africa and the Sahara Desert	184
5. Sudan	185
6. The Congo Basin	186

7. Southern Africa	. 187
8. Countries of Africa	188
AUSTRALIA	
	. 189
1. Map Studies .	. 105
3 New Zeeland Dama and 11 Th	
 New Zesiand, Fapua and other Islands Polynesia Micronesia 	193
5. Micronesia	. 194
	. 195
REVIEW QUESTIONS	200
SUPPLEMENT	. 206
MAPS.	
NORTH AMERICA-Physical	
DOMINION OF CANADA—Physical	57 68–69
" " —Political	$\frac{03-09}{72-73}$
Overance	12-13 88-89
Quebec	00-09 96-97
New BRUNSWICK	101
Nova Scotia	101
Манітова	111
BRITISH COLUMBIA	114
NORTH-WEST TERRITORIES	117
UNITED STATES	121
MEXICO, CENTRAL AMERICA AND THE WROTT INTER	
South America-Physical	132
" " — Political .	135
" " —Political EUROPE —Physical " —Political	142
" — Political	145
ENGLAND AND WALES	152
Scotland	154
IRELAND	156
CENTRAL EUROPE	159
AsiaPhysical	166
" — Political	169
AFRICA — Physical	180
" — Political	183
AUSTRALIA-Physical	189
" — Political	191
BRITISH EMPIRE	106



THE EARTH.

INTRODUCTION.

Geography treats of the earth as the home of man. This book describes the earth as our home.

We ought to know a great deal about the earth, because we live on it and use many of its products.

The earth supplies us with food, clothing and all other useful things. Lo you not wish to know where wheat and corn grow ?—where grassy plains are covered with cattle, horses and sheep ?—where trees are cut down, floated to the mills and sawed into lumber ?— where coal, iron ore and granite are taken out of the earth ?

All these products, and many more, are found in various parts of the Dominion of Canada, our own country, but some of the things which we use are raised by people in other lands.

From this book we are to learn what kinds of countries those people live in, how they dress, what work they do, what they buy of us, and what they sell to us.

We shall also learn why the same kinds of products are not found in all parts of the earth.

Our study will lead us to the cold land of the Lapps, where the sun shines low in the sky for several weeks each summer without setting. In that region, the warm season is too short to ripen much grain, but the flesh, milk and skins of reindeer supply food and clothing.

In other cold parts of the earth, there are vast fields of ice an' snow, upon which Eskimos hunt the seal or the polar bear. How different is their life from ours! They see no grain ripening in fields, no cattle grazing in pastures, no fruit hanging on trees.

This book describes wide regions of shifting sand, where no rain falls and no plants grow, except near a few springs. There the people travel mostly on the backs of camels.



Do you know how tea leaves are dried and how silk is woven into fine cloth? You will learn how, when you read about the yellow people in Japan and China.

There are warm lands where coffee berries and many kinds of spices grow. Do you not wish to learn about the people who send us coffee, cloves and nutmegs ? Every day, as we study this book and look at its pictures, we shall learn something about the earth,--its forms of land and water, its plants, its animals, or its people.

There are no studies that you will find more interesting than the study of the wonderful changes that are constantly taking place in the conditions around us. You will learn in this book why the seasons change as they do, and why day and night follow each other regularly.

You will understand, after reading this book, why, in some parts of the earth, it is always extremely hot, while in other parts there are always snow and ice.

You will find, too, the causes of winds, and rain, and why, in some parts of the

earth, winds blow regularly in the same directions, and how it is that some places have a great deal of rain, while in other places very little rain ever falls.

The tides, and the great currents or streams in the oceans are explained; and the kinds of animals and plants that are found in different countries, are described.

You will see, in the many beautiful pictures, how people dress in different countries, how they travel, and what kind of houses they live in.



THE EARTH, ITS PRODUCTS, AND INHABITANTS.

1. Form and Size of the Earth.

The earth is a great ball of land and water, surrounded by air.

We see so small a part of the earth at a time that it does not look like a ball, but there are many proofs that the earth is round. Here are a few of them:

1. Many persons have gone around the earth.

2. As ships sail out to sea, their hulls are first lost to sight, and last of all their highest sails.

3. When travellers go day after day towards the north or the south, new stars rise over the horizon before them, while the stars behind sink beneath the horizon.

4. Sometimes the earth moves between the sun and the moon and casts a shadow on the moon. The edge of this shadow always looks like part of a eircle.

The great body of salt water which surrounds the land is called the *sca*. Various parts of the sea are known as *occans*. The oceans lie in broad hollows on the earth.

The earth is so large that the distance from side to side, through the centre, is nearly 8,000 miles. The greatest distance around the earth is about 25,000 miles. Many millions of people live on the earth, and yet a large part of the land is not used.

If a train of cars were to travel day and night at the rate of thirty miles an hour, how long would it take to go 25,000 miles ?

"he best globe to use in school is an 8-inch globe, because on this globe an inch in any direction will approximately represent 1,000 miles.

The observer, in this cut, is supposed to be elevated over the British Isles. Part of South America and the whole of Australia are shown beyoud the hemisphere.

reaches the deep parts of the sea. The deep water is always cold and dark.

The land has many valleys and mountains, but a large part of the sea-bottom is a great smooth plain.

3. The World Ridge.

The land is not evenly distributed over the earth. Most of it is north of the equator, and therefore much nearer the north pole than the south pole.

About one fourth of the earth's surface is land,—the rest is water. Only a small part of the surface, south of the equator, is land. The sea is not wholly cut into separate oceans by the land, but it spreads in one large body around them.

Through the great bodies of land, we can trace a long chain of highlands, somewhat in the shape of a horseshoe. We will call this chain of highlands the *world ridge*, or the *primary highland of the world*. The greater part of the world ridge consists of long and wide plateaus, broken by mountains and val-

Map showing the World Ridge.

2. The Land and the Sea.

The greater part of the earth is a mass of rock. On the land most of the rock is covered with soil. Fine mud or *ooze*, covers the rock under the sea.

Many parts of the land do not rise very high above the sea, but other parts are lofty and rugged. Some mountains rise higher than most of the clouds which we see,—even four or five miles into the air.

Most parts of the sea *near the land* are shallev. Far from the shores the sea is in many places two miles deep, and in some places the bottom is four or five miles below the surface.

The land and the surface of the sea have light by day and darkness by night. They have also warm and cold seasons. No sunshine



Key to Map of World Bidge.

leys. In many places it is hundreds of miles in width.

On both sides of the primary highland, the land slopes away to the shores and there dips beneath the sea. Most of the longer slopes are on the inner side of the horseshoe-shaped highland.

These slopes make wide plains between the primary highland and the sea. There are few large rivers on the outside of the world ridge. Why?

On which side of the equator are the ends of the primary highlands?

4. Continents or Grand Divisions.

Each of the great highlands in the world ridge forms the backbone of a large body of land. These lands are North America, South America, Eurasia and Africa. Southeast of Eurasia lies a great body of land called Australia.

Which of these bodies of land are north of the equator? Which are crossed by the equator?

There are two parts of Eurasia,—Asia on the east, and Europe on the west. Which part is the larger i

North America, South America, Europe, Asia, Africa and Australia are called *continents*, or *grand divisions*.

Which of these continents is wholly south of the equator?

Behring (Bering) strait cuts through the primary highland and separates the Old World from America, or the New World.

Which continents are in America? Which are in the Old World?

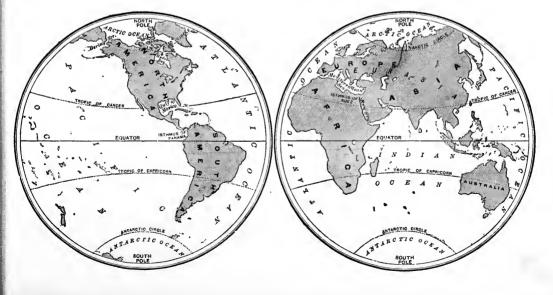
What is thmus connects the two parts of America?

Where is the isthmus of Suez $\ensuremath{\!\!\!\!\!\!\!\!\!\!\!}$ What seas does it separate ?

Which is the larger,—Africa or Eurasia? Africa or North America? Australia or North America?

Which continent is farthest from your home?

Write as many facts as you can about the continents and oceans, using the map on this page.





5. The Oceans.

The oceans cover about three fourths of the earth's surface and wholly or partly separate the continents from one another.

What three oceans extend northward from the Antarctic ocean?

Which ocean is east of America? Which is west of America? Which of these two oceans is the larger?

On which side of the Old World is the Atlantic ocean?

On which side is the Pacific ocean ?



What small ocean adjoins the Atlantic on the north? Which pole is near the middle of that ocean?

What ocean is south of Asia? What lands partly surround that ocean?

Name the continents which border on the Pacific ocean; on the Atlantic ocean; on the Aretic ocean.

What occans border on North America? On Asia? Australia? Africa? South America?

What continents border on the Atlantic ocean?

What is the chief difference between the boundaries of the Arctic Ocean and the boundaries of the Antarctic ocean?







6. Shore Forms.

These pictures represent a part of the ocean and the land bordering on it. Twice each day the water of the ocean slowly rises along the shore, and twice it slowly falls and leaves the beach bare. It takes about six hours for the water to rise and about six hours for it to fall. This rise and fall of the water is called *the tide*.

These pictures show the same shore at different tide stages.

When the water goes all around a portion of land, the land is called

an *island*. When a portion of land is almost an island it is called a *peninsula*.

A point of land ex-





tending into the water is a *cape*. A narrow neck of land connecting two larger portions of land is called an *isthmus*.

A *strait* is a body of water connecting two larger bodies of water.


A long shallow strait is sometimes called a




sound. The name sound is also given to shallow bodies of water lying between islands and the main-

land. Some straits are many miles wide, but they are narrower than the bodies of water they connect. Wide straits are sometimes called *channels*.

In many places, arms of the ocean reach into the land. Some of these are called *bays*, some *gulfs* and others *scas*.





7. Mountains.

Mountains are rugged parts of the earth's surface that rise high above the surrounding country. They are generally formed by the wearing of deep valleys in regions that have been greatly uplifted. The mountains are the high parts not yet worn away.

Some mountain regions are worn away to sharp rocky peaks. The mountains of other regions are rounded like domes. Still others have flat tops and steep sides.

A high and rugged ridge, or several such ridges near one another, may be called a *mountain range*. Some ranges are hundreds of miles long.

A number of ranges having the same general direction in one great highland forms a *mountain system*.

All the ranges in the western part of North America belong to the *Rocky Mountain System*. This mountain region was very unevenly lifted, and is now so greatly worn away that its surface has gone down to beds of rock that were once deeply buried. It is in such deep layers of rock that veins yielding gold and silver ore are found. When the surface is worn down near them they can be mined.

High mountains reach into the upper air, which is cold, even when the air in low valleys, not many miles away, is very warm. On the lofty peaks, three miles or more above sea level, the air is so light or thin that persons find it difficult to breather there. The lower air, near the level of the sea, is dense because it is pressed down by all the air above or upon it.

Great snowslides or landslides sometimes rush from the mountain sides into the valleys, uprooting trees and burying houses. A slide of snow or of rock waste is called an *avalanche*.

8. Volcanoes.

In some parts of the world melted rock, or *lava*, has been pushed up from beneath the surface through breaks in the surface rocks,





Lava Field.



and has cooled in great cone-shaped heaps or in broad sheets. In some places this processstill goes

on. Each of these cone-shaped masses is called a *volcano*. It may be no larger than a hill, or it may be two or three miles in height.

The bursting forth of lava from a volcano or a fissure is called an *eruption*. Many eruptions must take place to build up a great volcanic cone.

The molten rock from volcances sometimes spreads out in wide plains. In some places lava has poured from long fissures in the earth's surface, and has formed plains that cover many thousand square miles. In India there was a lava flow which spread over an area of about 200,000 square miles.

Most volcanoes are found not many miles from the coasts of the continents, or on islands not far off shore. Many more volcanoes are found near the Pacific coast than near the Atlantic.

A large number of small islands have been wholly built by volcanic action, sometimes even growing from the deep floor of mid-ocean.

9. Valleys.

Valleys are low lands between mountains or hills. Some valleys are very narrow, some are wide. Some have gently sloping sides, and others have steep rocky sides. In some places deep valleys with steep rocky sides are called cañons. In other places they are called gorges. Nearly all valleys have streams or rivers flowing through them.

In some narrow mountain valleys there are ice rivers that move only a few inches each day. These ice rivers are called *glaciers*.


10. Springs and Streams.

Water that soaks into the ground is called ground water. It sometimes travels under ground for many miles.

Water may often be seen co ing out of the ground through little crevices, thus forming *springs*. Many springs are found at the foot of hill-slopes. Others appear along borders of brooks or rivers. In many places the ground water is found rising in the beds of streams or lakes.

The spring which is farthest up the valley trough is called the *source*, or *head* of the stream that it feeds.

Surface water is often muddy, but nearly all ground water is clear, because it moves too slowly to carry waste. Spring water is



therefore much better than surface water for drinking. Wells also are supplied by ground water.


Most springs flow so slowly that the supply of ground water from one rain lasts till rain again falls. Such springs flow in both rainy and fair weather. In long, dry spells, or droughts, springs yield less and less water, or they may even cense to flow.

Jn winter, when the ground is frozen, the rain water and melting snow



From Source to Mouth.

run quickly to the streams and often flood them. They then cut away their banks and wash the rock waste down their valleys, spreading it over the flooded



lands or even carrying it t, the sea, where in time it forms new land.

The Mississippi river carries down vast quantities of mud, and makes new land at its mouth. Part of this mud is carried away by the Gulf stream, and is then washed in by the waves towards the United States. The great plains of the east of Florida, Georgia, South and North Carolina have been formed in this way, and new land is constantly forming under the ocean east of these states. Thus the Rocky Mountains are being transformed into plains on the Atlantic coast.

11. Rivers and River Systems.

Some rivers start from springs. Others flow from lakes, swamps, or melting ice and snow.

The beginning of a river is called its *head* or *source*.

While on its way to the sea, a river becomes larger and larger as it is joined by other streams from side valleys.

Large cities are often built near rivers. If the water flows swiftly, it may be used to turn mill wheels. If the rivers are deep enough, steamers and other vessels may go from place to place, carrying passengers and freight.

The lower end of a river, where it flows into the sea, or into some other body of water, is known as the *mouth* of the river.

Many of the largest cities in the world are built near the mouths of rivers.

Rivers often wear steep places in their beds. The water leaps down, forming *waterfalls*. A great fall of water over a steep bank is called



a cataract. A little fall is a cascade.

12. River Basins and Divides.

All the land which sheds water into a single river system forms a river basin. The basin generally takes the same name as the main river in the system.

Niagara Falls.

A river system drains

all the land which forms its basin. From the slopes of the basin, the streams earry the land waste towards their mouths. The longer the streams continue to flow, the lower the slopes of their basins are worn.

Find the line which bounds the basin of the river marked C in the picture, in the opposite column. This runs along the top, or crest of the ridges, and separates the slopes in basin C from those in the other basins. Such a line is called a divide or water parting. It divides the slopes of the basins.

Some of the most important divides on the earth cross wide plains whose slopes are too gentle for the eye to detect.

The Amazon basin in South America is the largest in the world. Its main river pours into the ocean more water than any other stream. This basin is crossed by the equator, and covers more than two million square miles. Steamers can go for thousands of miles up and down the many branches of the Amazon system.

The Mississippi basin is the largest in North America. but is only about one half as large as the Amazon basin. The map on this page shows where these great basins are.

13. Plains and Deltas.

After heavy mins, or after much snow has quickly melted, great volumes of water run down the brooks and into the rivers. Then the rivers often overflow their banks and spread over the flat meadows, called flood plains, on either side.

Flooded rivers are very muddy, for they not only cut their own banks, but their swollen branches also bring them a great deal of land waste from the sides of their valleys. The water moves slowly on the flood plains and deposits thin layers of mud, called silt. When the flood is over, this silt gives fresh food to plants. After a heavy rain-storm, you may find silt in the hollows by the readside, where the water has evaporated, or has soaked into the ground.

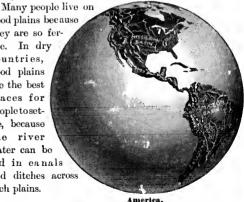
In narrow valleys the flood plains extend for only a



Mountainous Regions and River Divides.

short distance on either side of the river. In broad valleys the flood plains may be several miles wide,

flood plains because they are so fertile. In dry countries, flood plains are the best places for people to settle, because the river water can be led in canals and ditches across such plains.



PLAINS AND DELTAS,

Most of the silt borne along by rivers is slowly washed down to the sea. A large part of the silt settles near the river months, where the water flows more slowly. The settlings, called *sediment*, form lob and flat plains.



In the far east, about half-way round the earth from us, there is a large delta plain on which millions of Chineso people live. Most of this delta was made by the Yellow river.

This river sometimes takes a new course across its delta plain.

Fields, villages and cities are sometimes flooded or swept away, and many people are drowned.

Lowlands thus formed at the mouths of rivers are known as *deltas*. Most deltas are the lower ends of flood plains

Prairie or Plain Scene in Manitoba.

Plains are formed in various ways. In Canada, there are thou-

built out into the sea. The soil of delta plains is generally fine and fertile.

Deltas gradually become flood plains and new deltas form farther out in the sea.





Delta in Alaska.

sands of square miles of plains, from the Rocky Mountains to the eastern part of Manitoba, like the grain field in the picture on this page where the men are at work. Long ages ago this plain was under water.

The rocky plain upon which bushes are growing is a lava plain. Melted rock or lava came up from the inside of the earth and formed



Weathered Rock.


this plain. The lava spread out and cooled and hardened. Soil forms on it by the action of the weather. High plains are sometimes called *plateaus*.

Most fertile land is on plains, and therefore most people make their homes on plains.

The Mississippi river, in America, has made a flood plain several miles wide and hundreds of miles long. Its lower part is a very large delta plain. These lowlands built by the great river are very fertile. the rain slowly decay, but many years may be needed to loosen only a few grains. As rocks decay or erumble the y are said to weather. The loosened parts weather finer and finer, forming rock waste or land waste. In some places the rock waste is thirty or forty feet in depth, but in most places it is thinner. Finely erumbled rock mixed with plant and animal matter is called *soil*. Year after year plants grow and decay, while myriads of insects and worms live and die in

14. The Waste of the Land. As the weather changes from warm to cold, or from wet to dry, all rocks exposed to the air and

> year plants grow and decay, while myriads of insects and worms live and die in the fine rock waste. The remains of the plants, the insects, the worms and other creatures mingle with the fine rock waste



Sieep Alluvial Fan.

Rock Waste at Foot of Cliff (Spitzbergen).

to form the dark rich topsoil. The roots of most plants grow in the topsoil. When it is moist, the plants take from it part of the food needed for their growth. In lands that have but little rain and frost, rocks weather very slowly. In our own country, where rains are common and where winters ⁻ "ing frosts and thaws, the decay of rocks is more rapid.

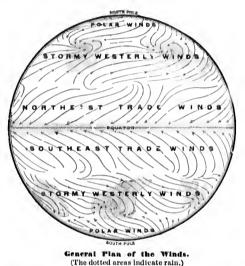
The monument shown in the picture on the opposite page, stood for thousands of years in Egypt, where rain seldom falls. There its surface showed but few signs of decay.

Not many years ago, this monument, Cleopatra's Needle, was brought to New York. The rock then crumbled so fast that it became necessary to protect the surface from the weather.

15. Land Waste on the Way to the Sea.

In rainy weather the surface waste is washed down the slopes, but in both wet and dry weather the whole sheet or layer of soil and coarser rock waste is very, very blowly creeping down hill. With every change from wet to dry, from warm to cold, or from frost to thaw, the rock waste is weathering finer and finer as it moves down the slopes.

The coarse rock waste rolls down, making steep slopes at the Lot of the crags. The finer waste is washed into the lowlands.



these reasons many of the best farms are in lowland valleys.

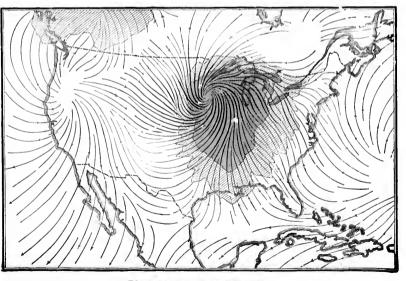
16. Winds and Rainfall.

Winds.—Cold air, being heavier than hot air, flows towards and creeps under the hot air, which rises upwards.

As all parts of the earth are not 'heated alike,

When waste is washed down from valleys on mountain slopes, it sometimes forms great fan-shaped heaps. These heaps of waste are called *alluvial fans*. They often become very large in dry countries where the streams are not strong enough to wash the waste down the valleys.

The topsoil in valleys consists mainly of fine waste that has been washed from the higher land. Most of the ground water flows into the valleys and helps to keep the soil moist. For



Eddying Storm moving Eastward.

WINDS AND RAINFALL.

the air is kept in motion. Some of the curnents of air move along the earth's surface, and others fice for a above it. The *winds*, or surface currents, are the more important to know, as they gather moisture for the lands and do many other kinds of useful work.

Wide currents of air flow into the hot belt

from the regions on both sides. If the earth did not rotate, each of these currents would flow due couth or north, to-



wards the heat equator. The turning of the earth on its axis turns these winds westward, so that they flow into the hot belt from the north-east and the south-east.

These winds are called the *trade winds*. On the oceans they are very steady, and blow with little change by day or by night. The trade winds are seldom interrupted by bad weather or storms.

Outside the trade wind path, the winds of the warm and cool belts vary in direction from time to time, and are often stormy, but they blow mostly from the west, and are therefore called the *westerly winds*.

The *westerly* winds blowing inland from over the oceans are neither hot in summer nor cold in winter. The great bodies of water over which they blow, and from which they get their moisture and warmth, have nearly the same temperature both in winter and in summer. The westerly winds, therefore, give an even temperature to the western coasts of the continents in the warm and cool belts.

The western coast of Canada owes the mildness of its elimate to the westerly winds from over the Pacific cean. Western Europe also has a more even temperature than the inland regions farther east.

The westerly winds, north and south of the trade winds, as shown in the diagram, are sometimes called "*return trade winds*," or "*anti-trade winds*."

As the trade winds blow constant's from the east, why do they not cause the earth to stop rotating?



Rainy Weather.

In the cold belts the winds are variable and often stormy. They generally blow in about the same direction as the trade winds,—most frequently from the north-east in the north polar region, and from the south-east in the south polar region. These are called *polar winds*.

Rainfall.—Vapor rises from the ocean, and the winds carry it about in the form of clouds. When the air is cool it cannot hold so much vapor as when warmer. When cooled

enough, the vapor in it forms clouds, often with rain or snow.



16

When the air grows warmer it can hold more vapor, and no clouds then form in it.

The trade winds blow towards the heat equator, and therefore do not give out rainfall unless they are chilled on the way. Lowlands in the path of these winds are generally dry, but the windward sides of highlands in the trade wind belts receive abundant rainfall.

When air rises to cross highlands, it expands and cools. Some of its vapor may then be condensed into clouds which may

yield rainfall on the slopes of the highlands.

Some of the great deserts in the world are lowlands in the path of the trade winds.

On highlands and on windward coasts the rainfall from the storms of the westerly winds is very heavy. Far inland the rainfall is much lighter.



Desert Dunes,



Waves on the Seashore.

17. Work of the Winds.

Strong winds cannot reach soil that is covered with grass or trees, but in dry lands where there are but few plants, the winds sweep over the

ground and seatter fine rock waste far and wide. Coarse sand is drifted along like dry snow in winter.

The particles of sand are blown against one another and against bare rocks. Thus both the sand and the rocks are ground to dust. In deserts, where the drifting sand is plentiful, it gathers in hills called *duncs*. Some of these sandy hills are from three hundred to six hundred feet high. Dunes are also found on sandy shores. Waves throw sand upon the beaches, and the winds may then blow it inland. Fields, forests and villages are sometimes buried by drifting sand. The "Sand Banks" of Prince Edward County, Ontario, were formed in this way.

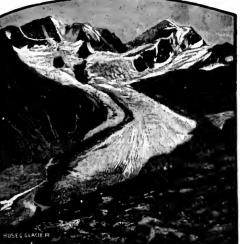
Desert whirlwinds take up fine dust, which may then be blown many miles away. Some of the dust falls into the sea, and the winds thus help along the work of rivers.

Sails of ships on the ocean west of the desert of Sahara are often covered with reddish dust from that barren region. Locate this desert on the map of Africa.

Whirlwinds at sea are generally formed under heavy clouds, from which whirling funnel-shaped spouts seem to descend and join the spray raised from the waves. The long whirling funnels are called *waterspouts*. Winds form waves and the waves which roll against the land wash stones and sand back and forth on the seashore, grinding them very fine.

Winds mix the different parts of the atmosphere and keep it fresh and pure. They carry





water vapor from the sea to the land, and thus help to determine which parts of the land shall yield grain and fruits, and which parts shall remain barren.

Winds scatter the seeds of some kinds of plants,



Water spouts occur most frequently over the ocean near the equator.



18. Snow and Ice.

On some mountains, snow lies all the year and becomes very deep in the high valleys. Rain soaks into the snow, making it more compact. The heavy mass

and also aid in the flight of birds by lifting them, somewhat as kites are lifted. If it were not for currents of air there

would be no sailing vessels nor windmills.

Winds are sometimes so violent that they wreck vessels and blow ' . trees and buildings.

slowly changes into ice. As the layers of ice on a mountain grow thicker they creep down the slopes. When the ice enters the lower and warmer valleys, it gradually melts and forms brooks or rivers. Such a body of ice slowly moving down a slope is called a *glacier*.

Glaciers carry along rock waste, stones, gravel, sand and clay. The ice sometimes hollows out basins in the bottoms of valleys,

The heap of waste at the end of a glavier is a *terminal* moraine.

In former times there were glaciers in some parts of the world, where none are now found. Lakes abound in such regions. The water lies in the basins



Rock Waste at the End of a Glacier.

scraped out by the icc, or behind the barriers which the rock waste formed across old river valleys.

A large portion of Canada was at one time covered by glaciers that slowly moved southward till they melted. The formation of the lake district between Canada and the United States was changed by glacial action. The boulders found in Canada and the northern United States were deposited by the melting of the ice of the glacial period. One of the pictures on page 18 shows a rocky ledge, smoothed and rounded by the action of ice. Another picture shows a long, low hill built of coarse rock waste

> that was left in this form by an ancient ice-sheet. Such a hill is called a *drum*. *lin*. There are many old glacial lakes, smoothed rocks and drumlins in the eastern portion of Canada.

When glaciers push their way into the ocean, huge blocks of ico break off and float avay. These floating masses are called *icebergs*.

Far away in the north is a land called Greenland. The interior of that land is covered with a thick sheet of ice and snow that moves very slowly towards the ocean on either side. Wide and deep glaciers from this ice-sheet ereep into the sea, where huge blocks of ice break off and become icebergs.

19. Ocean Currents.

Winds blowing day after day for a long time against waves in the sea cause the surface water to drift slowly along, and thus form *ocean*

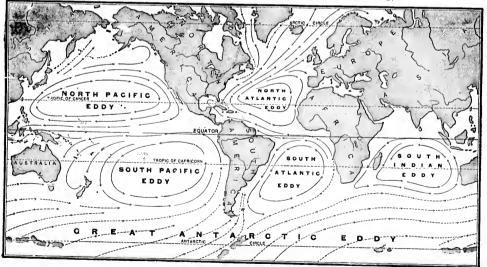


Chart of the Ocean Currents.

currents. These currents move much more slowly than the winds or waves.

In each ocean the currents move in the general direction of the winds over them. The trade winds blow the ocean currents westward, and the westerly winds blow them eastward. The land prevents the currents from moving round and round the earth, and compels them to circle around, or eddy, in each ocean.

The Atlantic and Pacific oceans have eddies both north and south of the equator. The Indian ocean has a large eddy south of the equator, but the ocean currents north of the equator flow back and forth with the season winds, or monsoons, which prevail over that ocean.

The occan eddies north of the equator move slowly in the direction in which the hands of a clock turn. The ocean eddies south of the equator move in the opposite direction, or against the hands of a clock.

In the southern cool belt the oceans spread all the way around the earth. There the drifting waters on the





southern sides of the Pacific, Atlantic and Indian eddies unite to form a great current, sweeping slowly towards the east. The current flows entirely around the Antarctic ocean, and may be called the *Antarctic eddy*. It receives cold water from the south polar ocean.

Part of the water of the North Atlantic eddy flows between the island of Cuba and the mainland of North America. The current issuing from this passage is called the *Gulf stream*. Joining the rest of the eddy, the Gulf stream spreads as a broad drift far to the northeast. Part of this drift turns back southward into the hot belt, and part branches towards the Arctic ocean.

The large 'branch of the North Atlantic eddy which runs north-eastward into the Arctic ocean bears much warmth to it. A cold current from the Arctic ocean flows southward along the north-east coast of North America. This is called the Polar current. It carries icebergs and fields of ice southward to the banks of Newfoundland.

20. The Moon and the Tides.

Twice each day the ocean slowly rises and falls on its shores. For about six hours the water creeps up the beaches and against the foot of cliffs. During the next six hours it slowly settles back. The rise and fall of the

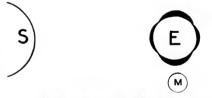


Sun and Moon in opposition-High Tides.

water is called the *tide*. The tide is not felt on the ocean, and is seldom very strong on headlands, but in narrowing bays the water rises ten, twenty, or thirty feet. In the Bay of Fundy the tide sometimes rises even to the height of fifty or sixty feet, when the wind blows strongly up the bay.

There is a tide on the side of the earth towards the moon, and another on the opposite side at the same time.

Tides are chiefly caused by the attraction of the moon, but partly by the attraction of the sun.



Sun and Moon at right angles-Low Tides.

When the moon and sun are forming tides together, at the same two places, that is at *new* and *full* moon, we have high or *spring* tides. When the moon is at her *quarters*, the sun and moon attract the earth at right angles to each other, and not in the same line, and we therefore have small or *neap* tides.

The flowing in of the tide is called its *flood*; the flowing out is called its *ebb*.

21. The Motions of the Earth.

The Earth has three motions: one through space as a part of the great Solar system of which it forms a part; one around the Sun; and one on its own axis.

1. The sun and the planets that revolve around it form the Solar System. The solar system as a whole moves through space at the

orbit of the earth nearest the sun is called perihelion: the part farthest from the sun is called aphelion. By examining the illustration on this page it will be seen that the Earth is nearest the sun in December.

We know that the Earth moves around the sun because :

(1) On September 23rd the sun rises due east at the

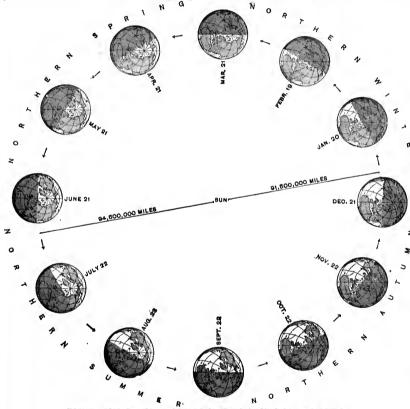


Diagram showing the position of the Earth in its Orbit each Month.

rate of 150,000,000 miles a year. The Earth, as one of the planets, moves with the rest of the solar system.

2. The Earth's annual motion is its motion around the sun as a planet in 365¹ days.

Its path is called its orbit. The Earth's orbit is not a circle, but an ellipse. The part of the

As the Earth is about 25,000 miles in circumference it turns around more than 1,000 miles in an hour at the equator. The rate decreases towards the poles, because the circumference grows less towards the poles.

The diurnal motion of the earth causes day and night. The half of the earth turned towards the sun has day; the other half has night. As the earth turns, it makes the sun

21

equator, then till December 21st it rises farther and farther south, when it again begins to rise farther north until March 21st. when it is again due From March

21st to June 21st it rises farther and farther north, and then goes back so that on September 23rd it is

again over the equa-

tor. The sun would

rise in the same place every day in the year, if the Earth kept the same position. (2) The stars gradually pass out of sight and reappear at the same period each year. This proves that the earth is changing its place in the heavens.

3. The daily or diurnal motion of the earth is its motion on its axis

once in 24 hours.

east.

Ancrio Cincia

TTOPIC OF CANCER

ROBIC OF CAPRICOR

ACTIC CIRCLE

appear to go round in the opposite direction.

The sun could cause day and night by moving round the earth, but as the sun is about 93,000,000 miles away from the earth, on an average, it would have to travel an enormous distance every day in order to do so.

Draw a diagram to illustrate the distance the sun would have to travel daily to cause day and night, and find the distance. (The distance from the sun is the radius of the circle; eircumference is 3.1416 times the diameter).

22. Result of the Earth's Annual Motion.

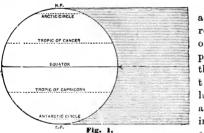
The annual motion of the

earth around the sun causes the seasons, and the changes in the length of day and night.

The earth might move around the sun every year without causing any change in the seasons, if the axis of the earth stood perpendicular to its orbit. The axis is inclined $23\frac{1}{2}$ degrees (23°, 28') from the vertical, and as it always points north and south the sun does not always shine over the equator, but shines directly overhead as far north as the tropic of Cancer, $23\frac{1}{2}$ degrees north of the equator, and as far south as the tropic of Capricorn, $23\frac{1}{2}$ degrees south of the equator.

EXPERIMENTS AND PROBLEMS:

1. Carry a globe around an object to represent the sun (a child may stand to represent the sun), with the axis vertical, and let the pupils decide whether any change will take place in the season or in the length of day and night. See Fig. 1. The parallel lines represent the sun's rays.



2. Carry a globe around an object representing the sun with the axis horizontal and pointing north and south

all the time. Let the pupils write down the conditions regarding light and heav as they observe them at four points; when the globe is south, west, north, and east of the object representing the sun. 3. Carry a globe around with its axis inclined 231 degrees from the vertical, and let the pupils write down the conditions as they observe them at the four points named in experiment 2.

4. Carry a globe around with its axis still inclined

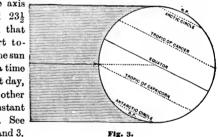
 $23\frac{1}{3}$ degrees, but keep the northern part of the globe turned towards the sun all the time. Let pupils write down the result as they observe it.

5. Perform No. 3 again, and draw lines to show how far north and south of the equator the sun shines directly overhead, and also to mark the limit of illumination north and south, when it is in its most

northerly and most southerly positions. This will show the reason why the tropics and polar circles are marked $23\frac{1}{2}$ degrees from the equator and the poles respectively. A black globe is best for these experiments.

6. Let the pupils see clearly when the northern or southern part of the globe is turned towards the sun,

and the axis inclined $23\frac{1}{2}$ degrees, that the part towards the sun has for a time constant day, and the other part constant night. See Figs. 2 and 3.



Let pupils solve the following problems. Explain that only one half the globe can be illuminated at the same time:—

1. Carry the globe around the object representing the sun, in as many different positions as possible without changing the season, or the length of day and night.

2. Carry the globe around with axis inclined $23\frac{1}{2}$ degrees from the vertical, and yet cause no change in season or in length of day or night.

3. Carry the globe with the axis horizontal, and yet cause no change in season or in length of day or night.

4. Carry the globe around with the axis so inclined as to place the tropics ten degrees from the equator. Vary this question by substituting other numbers for ten.

Fig. 2.

5. If the tropics are ten degrees north and south of the equator, where will the polar circles be placed?

6. If the axis were horizontal, and always pointed north and south, where would the tropics be placed, and where would the polar circles be placed?



Map of the Zones.

Note.—In order to get a correct idea of the relative size of the zones from this illustration, it is necessary to remember that the point of vision is over the equator, so that the north and south appear diminished.

If these experiments and problems be performed and solved, the pupils will learn that the changes in seasons, and

in the length of day and night, are caused by :---

1. The revolution of the earth around the sun.

2. The inclination of the earth's axis from the vertical.

3. The fact that the axis points always in the same direction.

23. The Zones and Climate.

The two *tropics* and the two *polar* eircles divide the earth into five belts or *Zones*.

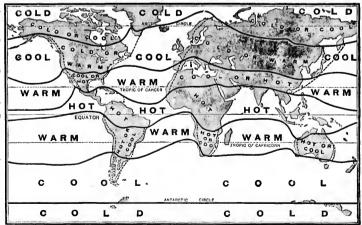
Between the tropics is the *Torrid Zone*.

Between the Tropic of Cancer and the Arctic Circle is the *North Temperate Zone*. Between the Tropic of Capricorn and the Antarctic Circle is the *South Temperate Zone*.

Between the Arctic Circle and the North Pole is the North Frigid Zone. Between the Antarctic Circle and the South Pole is the South Frigid Zone.

Speaking generally, the Zones have climates eorresponding with their names. The temperature is very warm in the Torrid Zone, and very cold in the Frigid Zones. In the Temperate Zones the climate is more moderate; warm towards the Torrid Zone and cold towards the Frigid Zones. The people who have had most to do with the progress of civilization have lived in the Temperate Zones, chiefly in the North Temperate Zone.

While temperature and climate d pend chiefly on the distance of a place from the equator, there are several other conditions that modify them. The height of a place has a great influence on its temperature Even in the hottest countries the weather is delightful at a height of from three to four thousand feet, and thin ice forms at from seven to eight thousand feet above the sea, at night, in the hottest season.



Heat Belts and their Seusons.

Ocean eurrents modify the climate very much. The warm currents from the torrid zone flow towards the western side of the continents in the northern hemisphere. (See map of the currents, page 19).

The western part of Canada is much warmer than the eastern part at the same distance from the equator, because the west is warmed by the Paeific current from the torrid zone, and the east is cooled by the ice-laden current from the north.

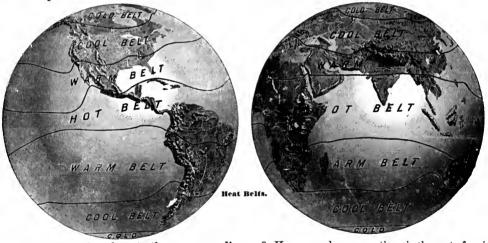
Winds affect climate. Those blowing steadily from the direction of the equator make the temperature warmer, and those from the direction of the poles make it colder. The nature of the soil has some influence upon climate.

PROBLEMS.

1. Make a large circle and divide it into Zones of proper relative width. Draw or paste on this circle the chief animals that are found in each Zone.

2. Make a circle as in question 1, and draw or paste on it the leading plants produced in each Zone.

The animals and plants may be cut from magazines, illustrated papers, or old toy books. It is interesting to have a large map of the Zones and their chief products made by the class as a whole. The Zones may be made in paper of different colors, or drawn on an unused blackboard, and the animals ad plants pasted or drawn on them.



The proximity of a place to the ocean modifies its climate. The ocean does not change its temperature so rapidly as the land does, so that in summer the ocean lowers the temperature of places near it, and in winter it makes them warmer than they would be without it.

Land and sea breezes occur because the land gets warm more quickly than the ocean during the day, and cools more quickly during the night, so that the air over the ocean is cooler than the air over the land during the day, and warmer during the night. The cool air always causes a breeze in the direction of the warmer air.

Mountain ranges affect climate by interfering with the wind currents, and by preventing the free distribution of rain. 3. How many degrees are there in the part of a circle running from the North to the South Pole?

4. If the circumference of a circle contains 360 degrees, how many degrees are there between the equator and the North or South Pole? The *Equator* is an imaginary line drawn around the earth east and west midway between the two Poles.

5. What is the width of the Torrid Zone in degrees?

6. What is the width of each Temperate Zono in degrees?

7. What is the width of each Frigid Zone in degrees?

8. State the width in degrees, of the Earth's surface in the Torrid Zone, in the two Temperate Zones together, and in the two Frigid Zones.

24 Belts of Heat.

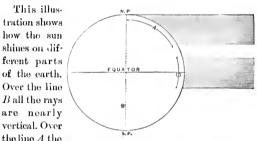
The sun is a hot globe more than a million times as large as the earth. This globe is very far away, yet it keeps the earth warm enough to support life.

If when Columbus set sail on his first voyage to America, some object could have left the sun and travelled at the rate of twenty-five miles an hour towards the earth, that object would still be several million miles away from the earth. The average distance of the earth from the sun is about 93,000,000 miles.

The sun's rays shine through clear air withont warming it very much, but they warm the clouds and the dust in the air, and also the surface of the land and the sea. All these help to warm the air about them, but the land and the sea warm the air much more than the clouds and the dust do.

Near the equator the sun's rays are vertical, or nearly so, at noon every day. There the air is hot all the year, except high above the sea level. The region of hot air is called the hot belt.

This illustration shows how the sun shines on different parts of the earth. Over the line B all the rays are nearly vertical. Over



rays strike the earth with greater slant. As many rays shine on B as on A, but the slanting rays spread over the greater surface, and therefore cannot heat it so much. The more nearly vertical the rays are the greater their heating power.

Between the warm belt and the cold belt, on each side of the equator, lies another belt on which the rays fall with a great deal of slant. These two belts are the cool belts.

25. Latitude and Longitude.

In order to be able to locate places accurately on maps and globes it is necessary

> to fix their distance north or south of some line and also their distance east or west of some line.

> This may be shown by ruling a large square on the blackboard and asking the pupils to locate a spot in it of which you

> > are thinking. They will realize that they cannot do so until you define the spot in some way.

Around the poles the raysarevery slanting, and the air is always cold or cool. The polar regions are knownasthe cold belts.

Between the hot belt and the cold belts, there are other

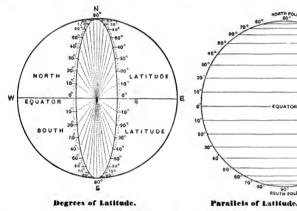


Near the Equator.

belts neither so hot nor so cold. On either side of the hot belt lies a belt of land and sea on which the sun's rays fall with but little slant. We call these two belts the warm belts.

Caught in an Ice Floo-Raffin Ray.

90°



Draw the vertical diameter of the square and tell them the spot is six inches to the right of that line. Some may attempt to fix the exact spot now, but again they will fail, because it might be anywhere on a line six inches to the right of the diameter. Draw the other diameter and fix the point at, say, six inches to the right of the first diameter, and eight inches above the second diameter. They will then be able to locate the exact spot. In this way they will learn the necessity for two base lines to count distances from on maps and globes. They should then be trained to use the numbers at the sides and top and bottom of the maps in finding the location of places indicated by specifying their latitude and longitude.

The line from which distance north or south is measured is the Equator. The distance of any place north or south of the equator, is called its Latitude.

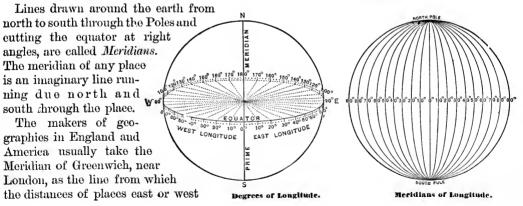
of it shall be measured. German geographers take the meridian of Ferro, one of the Canary Islands, as their first meridian. and French geographers run their first meridian through Paris.

Longitude is the distance in degrees of any place east or west of the first meridian.

Longitude is measured half way around the earth, so that a place may be in 180 degrees east or west longitude.

No place can be more than 90 degrees north or south of the equator, and, therefore, latitude is measured only one quarter of the distance around the earth. If we were at the North Pole we should get nearer the equator, if we moved in any direction. Similarly, if we moved in any direction from the South Pole, we must be going northward, and therefore nearer the equator.

We might know that a place is situated 50 degrees north of the equator without being able to fix its location accurately. It may be anywhere on the line running around the earth 50 degrees north of the equator. But if we know that a place is 50 degrees north of the equator, and 120 degrees west of the first mer-



idian, we know exactly *where* to find it. This is the use of *Latitude* and *Longitude*.

PROBLEMS.

1. If one man is 180 degrees east longitude, and another is 180 degrees west longitude, how many degrees are they apart, if they are both on the equator?



2. In 1, how far would they be apart if one was on the equator and the other on the tropic of Cancer ?

3. How many degrees aro two men apart, who are on the same

The Crescent Moon.

meridian, if one is 30 degrees north latitude, and the other 40 degrees south latitude?

4. Where would a man be if he had no latitude or longitude?

5. Where would you be if your latitude should grow less in whatever direction you walked?

6. Find the latitude and longitude of the place where you live.

7. If it takes 24 hours for the sun to pass around the whole earth, it takes it one hour to go 15 degrees, or 4 minutes to go one degree. Find the difference in time between places having 45 degrees difference in longitude.

8. What is the difference between the time of two places, one of which is in 25 degrees west longitude, and the other in 32 degrees west longitude?

9. What is the difference between the time of two places, both 50 degrees west longitude, if one is 20 degrees north latitude, and the other 22 degrees south latitude?

10. What is the longitude of a place whose time is $3\frac{1}{2}$ hours slower than the time of a place in 25 degrees east longitude ?

When we stand at the equator, the North Star is in our horizon. When we go north the North Star ascends degree by degree, as we get away from the equator. The height of the North Star in degrees tells us our latitude.

11. Why is there is a difference between sun-time and standard time in most places ?

12. Some children have to go to school earlier and some later than formerly, on account of the use of standard time. Explain this,

Phases of the Moon.

The moon is a dark body. The light that shines from it is reflected light that comes from the sun. When the moon is directly between the earth and the sun the bright side of the moon is turned away from us, so that we say there is "no moon." When it moves on a little we can see the edge of the bright half of the moon and we say there is a "new moon." When it has moved to the side of the earth away from the sun, we can see the whole of the bright half of the moon, and we call this "full moon."

The moon moves around the earth in a little loss than a month, and so we have "new" and "full" moon thirteen times a year.

The earth and moon may be drawn on the blackboard in the four positions, as at new moon, full moon, and the quarters. Assuming that the sunlight comes from the right or left the proper half of the moon may be drawn in white, and with the earth in the centre the pupils can see the portion of the bright side that is visible from the earth in each case.


Experiment: Take a small black globe and make one half of it white with chalk. Carry it around the class keeping the white side always in the same direction, towards the place where the sun is supposed to be. Let the pupils write down the conditions they observe at the four leading points in the moon's orbit.

Note: A football, or a pumpkin, may be used instead of a globe. Pupils may be trained to make globes by pasting paper properly cut. These are very useful, if one half is made of white paper and the other half of black paper.

1. At what time of the day does the moon rise, at "full" moon ?

2. In what part of the heavens is the "new" moon always seen?

3. Do the horns of the "new" moon point in the same direction as the horns of the "old" moon.



Map of the Moon.

PLANTS.

1. Can you name two plants that thrive in wet soil? Two that thrive in sandy soil?

2. Where do water lilies grow? Do you know where pussy willows are found?

3. What flowers have you seen growing in the woods ?

4. What flowers grow best in the open fields?

5. Compare the growth of the same flowers in the woods and in open places.

6. Of what use are long roots to trees ? Would short roots be as useful ?

7. Try to find a plant growing on the bark of some tree; on stones; on fences; on the roofs of old houses.

8. Name two trees that drop their leaves in autumn. Name two that hold their leaves all winter. When do eone-bearing trees drop their leaves?

9. Of what use is the tuft on the thistle seed?

10. Name as many plants as you can that have winged seeds, and others that have hooked seeds. Which of these kinds of seeds grow on trees? Why?

11. Do you know of any seeds that are blown about because they are so light ?

How 12. Try to find a seed that will float on the water. night that seed be carried from one place to another?

13. Name some birds that feed on seeds; on fruits.

14. In what ways may seeds scatter over level land? may they be carried over high land ? Across rivers?

15. Name two plants that yield fibres from which eloth is made. Name three plants that are used in making medicine.

16. Name an enemy of each of these plants : potato, tomato, wheat, apple.

How

17. What is tar ? What is India rubber ?

NOTE.-Study the maps of the Heat Belts and their Seasons on pages 23 and 24, and learn what countries are in the Hot belt, the Warm belts, the Cool belts, and the Cold belts.

1. Soil, Water and Heat.

Plants cannot live in every place where their seeds may fall, but only where the soil, heat and moisture are suited to their growth.

> Some plants need a longer hot senson than others in order to ripen their seeds.

Plants are not found in all places where the soil, heat, and moisture are suited to their growth. If the plant is not native to the place, its seeds or the plant itself must first be taken there.

When white people first settled in America they found here neither wheat nor cotton. After a time the seeds were brought across the ocean, and now these plants are among the most valuable in the New World. Most of our grains and fruits are natives of other lands.

2. Plants of the Hot Belt.

The torrid belt is often called the *belt of palms*, because so many palm trees thrive in it. Among these is the useful cocoa palm.

Some palm trees produce dates. These are the chief article of food of many desert tribes. Other palms yield wax, oil, sage and wine.

India rubber is made from the sap of many kinds of trees and vines that grow in the hot belt. Many dye-woods are also found there. Among the trees of the hot belt yielding valuable wood are ebeny, rosewood and mahogany Another useful product of the hot belt is bamboo. This is a very strong, coarse, grasslike plant, growing to the height of sixty or seventy feet.

In India, China and the East Indies entire huts with their furniture are made of bamboo. Its seeds and tender shoots are served as food, on dishes cut from its tough joints. Other parts of this plant are used in making baskets, paper, ropes, boats, cloth and weapons.

Among the chief articles of food of people in the hot belt are penanas, plantains and breadfruit. Bananas and plantains are very much alike, - -the latter being slightly the coarser.

Breadfruit grows to about the size of a child's head. The fruit is often baked, and sometimes it is ground to flour after being baked. On many islands in the Pacific, bananas and breadfruit are almost the only food cf the natives.

The East Indies and many other parts of the hot belt are very rich in spices. There are

found the sweet-scented kernels of nutmeg, the biting flower-buds of the clove, the fragrant bark of the cinnamon, the hot root-stock of the ginger, and the stinging, dried berries of the pepper.

This belt supplies the world with coffee. Among the other chief products are cotton, sugarcane, rice, and the opium poppy.

The vegetation of the hot belt surpasses in variety and density that of any other belt. In places the trees grow in dense masses, with long vines weaving networks among the branches. Many orchids of rich color and beautiful shape grow in the forests. There are also tree ferns, huge lilies and countless other plants which we see only in hothouses.

3. Plants of the Warm Belts.

The plants of the warm belts resemble those

in the hot belt. Most of the trecs are evergreens,-that is, they do not shed their leaves in winter. Figs, dates, olives and grapes abound, and large groves of oranges and lemons are a source of wealth in many parts of these Cotton also is belts. one of the leading products.

The most productive cotton regions in the world are the warm plains of the United

lants of the Heat Belts.

States, India and Egypt. Nearly all kinds of grain thrive in parts of the warm belts. Among the other valuable plants are tea, sugar-cane, sweet-potato, and tobacco. Most of the tea comes from south-east Asia. There is also found the teak tree, which supplies valuable lumber, and the mulberry, upon whose leaves silkworms feed.

of Norway and in the valley of the upper Nile, not far from the equator.

Flax and hemp thrive in the cool belts. Next to cotton, flax is the most valuable of the fibre plants.

Many hard-wood trees, such as the oak, maple and walnut, grow in the warmer parts of the cool belts. Forests of cone-bearing

trees, called evergreens, thrive in the

colder parts of these belts, both on plains and highlands. Trees of this kind

Plants of the Warm Belts.

4. Plants of the Cool Belts.

The cool belts are often called the *belts of* grains. Indian corn, wheat, rye, oats and barley are raised in nearly all parts of these belts.

Among the leading nations, wheat is the grain most widely used for food. The crops that supply the markets of the world are raised chiefly in the prairies and other plains of the cool belts.

Corn is another valuable grain. It was raised by the Indians long before the white man came to this country. Corn is a rapid grower and is wide-spread over the cool belts and the lands still nearer the equator. This grain is better suited to the prairies having hot summers, than to the Britis'a Isles with their mild weather lasting nearly all the year.

Rye, oats and barley are hardy grains and thrive in most parts of the cool belts.

Barley is perhaps the most wide-spread of grains. It grows both upon the Arctic shore

abound corr also on cool mountain sides in the warm and the hot belts.

Orchard-fruits, hay and vegetables thrive in many parts of these belts.

5. Plants of the Northern Cold Belt.

Some kinds of pine, spruce, birch, willow and other hardy trees grow in the warmer parts of the northern cold belt. Northward the trees become fewer and smaller, ending with dwarf birches and willows, only a few inches in height, on the dreary plains near the Arctic shore. There in the cold, marshy *tundras*, are also found mosses, lichens and stunted shrubs.

Very little is known about the islands in the icy sea around the South Pole.

The cold belts have very short summers.

Ducks take their food largely from ponds and streams. These fowl have webbed feet, and can swim easily and swiftly. The oily bodies of ducks grow very wide, and are thus suited to float. Along the inner edges of a duck's bill are many bristles that form a kind of strainer. When the duck swims with her open bill in the water, insects and small plants are caught in this strainer.

Every kind of creature has a covering that suits its native home.

Whales that live in polar seas have thick layers of fat, or *blubber*, to keep the icy water from chilling their muscles.

Animals make their homes in or near the places that supply their food.

Moths of many kinds lay eggs on the leaves which will form the food of

the larvæ, when the eggs hatch. Spiders weave webs in places where flies and other insects flit about.

Among wild animals there is always a struggle for food and for life.

Tigers pounce upon deer and cattle ; many birds feed on worms and insects ; owls destroy field mice ; polar bears catch seals and fish. Each creature may be the prey of some other.

Every animal has some means of defense or escape.

The chamois leaps from crag to crag; the rattlesnake strikes with poison fangs; the deer runs swiftly; the frog dives into water; the ostrich kicks and runs.

Nearly all animals have power to move about and seek new homes. There are places that animals cannot cross. They may be swift and

ANIMALS.

1. Animals and their Homes.

Every kind of creature grows to suit its native haunts. By its teeth, feet, and other parts of its body, every animal is fitted to seize and devour its proper food. strong, but they cannot live in regions that do not supply their food.

Many animals have been taken by man to new homes.

Cattle, sheep, hogs and horses have been shipped from Europe across the ocean, and now thrive in many parts of America. Countless birds have been carried to places far from their native haunts.

Most animals have a much wider range than plants. The former are always free to move from place to place as the seasons change or as periods of drouth come on. The chief barriers to their travel are oceans, deserts and highlands. These features divide the earth into great *realms*, each having some groups of animals that differ from those of the other realms. Many kinds of animals in each realm are also found in other realms, for some can cross places that are barriers to others.

2. South American Realm.

This realm includes South America, Central America, and the West Indies. It reaches from the plateau of Mexico to Cape Horn.

> Among the animals of the Andes highland are the llama and alpaca.

Two other kinds of animals in South Amcrica resemble the llama. One of these, the vicuíia, has fine wool and is kept in flocks. The other, called the guanaco, is hunted by Indians on the plains southward from the pampas.

The large running bird known as the *rhea*, or American ostrich, is found in the same region.

Two large cat-like animals, the jaguar and the puma or panther, are also found here. So are the shy tapirs, the sharp-clawed ant-eaters, armadillos with bony armor, shaggy sloths, harmless iguanas or lizards, huge boas and fierce peccaries.


The condor, largest of flying birds, may often be seen on the high peaks of the Andes.

In the forest and along the streams may be seen alligators, monkeys, parrots, toucans and other creatures without number. Brazil is the home of swarms of bright-colored insects.

3. Northern Realin.

The Northern realm embraces all the lands extending northward from the plateau of Mexico, from the desert of Sahara and from the Himalaya mountains.

The grizzly bear of the Rocky mountains, the black bear of the forest regions, and the polar or white bear of the Arctic regions are found in many parts of the Northern realm.





Among the animals which make their home in the highlands of this realm are the bighorn, or Rocky mountain sheep, the chamois and the ibex of the Alps, the Kashmir goat and the yak of Tibet.

Millions of fur-bearing animals live in the great pineforest belt of the north, both in America and Eurasia.

The forest belt of the north is the home of the elk. This animal is noted for its speed and for its broad flat antlers. The American elk is called the *moose*. It is the largest of the deer family.

The reindeer also belongs in the cold regions both of America and the Old World.

The Americ.n reindeer on the mainland is called the *caribou*. Reindeer range northward to with 'ess than a thousand miles of the pole.

The milk and the flesh of reindeer are used for food. Warm clothing is made from the skins. On the bleak slopes of the Old World many a man's wealth is counted in reindeer.

The walrus is a large animal of the seal family, and lives along the Arctic coasts. The walrus has strong ivory tusks that it uses to defend itself and to dig shellfish from the bottoms of bays. It is killed for its oil, ivory, hide and coarse flesh. Seals feed chiefly on fish that they catch with their sharp claws. They swim with great speed but are clumsy on the land. Some scals are valued for their fine fur. Many of these are killed on the Pribilof islands in Behring sea. Seals form a large part of the food of the Eskimos. Among the sea fowl which visit the Arctic shores in summer, to feed and to hatch their young, are eider ducks, geese and auks.


4. African Realm.

The African realm includes the peninsula of Arabia, and all Africa, except the region north of the Sahara desert.

This realm is the home of many man-like apes.

Among these the fierce gorilla holds first place for size and strength.

This species of ape is found near the west coast of Africa, not far from the equator.



ANIMALS AND THEIR HOMES.

The chimpanzee lives in about the same region as the gorilla and also far inland near the upper Nile. Many other apes and monkeys are found in nearly all parts of Africa.

The vast barren tracts in this realm are the home of the camel.

One species of elephant is found in Africa. Each year thousands of these beasts are killed for their ivory tusks.

The lion and the leopard live in many parts of this realm. They prowl about the places in which they can pounce upon deer and other animals. Among the huge creatures that abound in this realm are the thick-skinned rhinoceros with horned nose, the tall giraffe with long neck, the giant ostrich with fine plumes, and the dreaded crocodile with scaly armor.

The tsetse fly is about as large as the house fly and has almost the same colors as the honey bee. The home of this insect is in parts of central and south Africa. The sting of the tsetse fly is fatal to cattle, horses and dogs, but harmless to man.

The Cape buffalo is found in the southern half of Africa.

In south and east Africa there are two kinds of animals related to the common horse. These are the zebra and the quagga. They are hard to tame and are of but little use to man.

5. Oriental Realm.


The Oriental realm lies southward from the Himalaya and Nanling ranges. See map of Asia. This realm extends almost to Papua and Australia.

The orang-outan, one of the great man-like apes, is a native of Borneo and Sumatra.

The most useful animals in this realm are the zebu and the buffalo. These are found in nearly all parts of southeast Asia and have spread westward into Africa. Zebus are a kind of cattle with a hump upon their shoulders, used for riding, ploughing, drawing carts and doing other kinds of work.

The true buffalo of India is often found wild. Tame buffaloes are useful beasts of burden.

There are both wild and tame elephants in this realm. Many of



these huge beasts are trained to work, but the cost of feeding them is very great, and their places are to a large extent being taken by horses.

Large crocodiles, called *gavials*, infest the Ganges delta and the lower parts of many streams in this realm. Gavials are of service to man, for they devour the bodies of animals which float down the streams.

6. Australian Realm.

The Australian realm includes Australia, Papua, New Zealand, and many groups of small islands in the Pacific ocean.

APTERYX

Most of the animals in this realm differ widely from those in other parts of the world. Many have pouches for carrying their helpless young.

These pouches are made by folds in the skin on the under side of the body.

The name kangaroo is given to several species of pouched animals.



The Australian realm abounds in black swans, lyre birds, parrots, brush turkeys, pigeons, ducks, geese and other kinds of birds.

Sheep and cattle are not native to Australia, but are now counted there in millions.

The chief grazing regions are near the eastern ranges of the continent.

The emu is related to the ostrich.

The apteryx of New Zealand belongs to the same order of birds as the emu, the ostrich and the rhea.

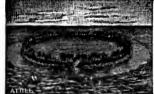
7. The Bottom of the Sea.

In some places there are very long and wide banks under the sea. The tops of many ranges and ridges also rise above the water and form islands.

Many volcances rest upon the bottom of the deep sea. Their peaks form hundreds of lonely islands, far out in the ocean. Most of these volcanic islands are in the Pacific ocean.

By far the greater part of the bottom of the sea is a vast smooth plain.

Sunlight does not go very far down in the sea. If we were to sink in this great body of water, we should find the light growing fainter as we went deeper. At less than one fourth of



Coral Island.

than one fourth of a mile below the surface, the ocean is always in darkness. In some places the water is five miles in depth.

Near the sur-

face of the sea, and on the bottom, there are many kinds of fish and other creatures. At times the shalle *x* water near the shores of the continents seems to be alive with fishes.

The pictures on this page show a coral island and also some of the forms of life found on the

bottom of the sea, — such as sponges, corals and fish.

8. Coral Islands.

Many pretty islands grow in the sea, especially in the warm portion of the Pacific ocean. They are called coral islands. When they are growing they look like branches of trees. There are tiny soft spots on the sides and ends of the branches.

This is one of the wonders of the sea. Each soft spot is a living body. It has a mouth and a stomach, and takes its food from the water.

This tiny creature is called a *polyp*, and the hard part is *coral*. The coral is part of the body

of the polyp. Some polyps grow like trees, and send out buds that



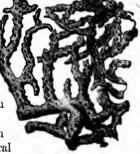
form branches. The polyps on the branches bud again, and thus a dense coral forest grows.

Polyps lay tiny eggs in the water, and the eggs float about. If they reach a rocky bank or a hard bottom where the water is shallow, clear and warm, they start another forest of coral.

When the coral has grown nearly to the sur-

face of the sea, waves break off many branches and wash them on to the top of the coral mass. Each storm sends up more, till the bank rises above the water and forms an island.

The waves soon grind some of the coral to powder. Sea-plants



Branching Coral.

drift to the new shore and mix with the coral dust. Soil is thus formed on the island.

Fine seeds are carried many miles by winds

in storms. Other seeds drift with the sea from shore to shore. In some such ways seeds reach the new island, and grow to trees or smaller plants. In time the coral island is ready for man to come and make it his home.

There are many kinds of coral, forming many pretty shapes.





RACES OF MEN.

The people in various parts of the earth do not all look alike, do not eat the same kinds of food, do not wear the same styles of clothing, nor live in the same kinds of houses.

The people of the earth are divided into five groups, or *races*. The people of one race differ from those of the other races in color, in size, in the shape of their skulls, in kinds of hair, in language, and in other respects.

It will be very interesting to see the different homes, and the varied kinds of costumes worn by people in different parts of the world.

In some places we shall find that people of two or more races live side by side, but certain lands are known as the home of each race. Thus, America is the home of the Indian, or red-brown race. Most of the brown people are found on islands southeast of Asia. The north and east slopes from the Asian Highland are the home of the yellow race.

The home of each race is bounded on nearly all sides by oceans, deserts or lofty highlands. The desert of Sahara lies between lands of the black and the white races. The Himalaya mountains separate homes of yellow and of white people. The land of the Indian is bounded on all sides by the sea.

No race is now limited to its original home, for the people of each race have spread more or less into the lands of other races. Thus, white people are now found in nearly all settled parts of the earth.

There are about 1,500,000,000 people in the world.



1. The Negro or Black Race,

The natives of middle and southern Africa vary in color from black to brown. Most of them have broad flat noses; thick, protruding lips,

and short, black, frizzly hair.

The true negroes are found in nearly all parts of Sudan, but the people in the tribes southward from Sudan to the Cape of Good Hope also belong to the Negro race.

Many of the people of Brazil, the West Indies, and the southern plains of the United States, are freed descendants of African slaves.

The black natives of Australia are classed with the negro race. Their color is dusky brown, and their hair is curly.

The number of Australians is small, compared with the number of white people who now live in that continent. There are only about thirty thousand in all the tribes. These are thinly scattered around the continent, chiefly within about two hundred miles of the coast. The Australians are savages of a very low grade.

The savages of Papua or New Guinea belong to the black race.

Millions of black people have been taken

from their homes in Africa and sold as slaves, but the slave trade has now been almost stopped. The climate of their native land fitted the Negroes to work in the low and hot regions of the earth.

The number of people in the black race is about 150,000,000,—onetenth of the people on the earth.

The picture on this page shows a company of people in Africa near the great river Kongo, south of the desert of Sahara. Ivory is one of the chief products of this country.

Look earefully at the tall house. This is the kind of a house the boys and girls of the Kongo country live in. When a man builds a house, he first breaks off many strong reeds and sets them in the ground in a circle. Then he ties them together with long grasses, and fastens bunches of grass all over them for a roof. He leaves a doorway, but no windows. He makes no chimney because the fires are always built out of doors.

Little boys in Kongo have to watch the corn fields to keep away baboons and other animals, with little bows and arrows.

When they come home they get a good supper of eggs, fish, and corn porridge. The girls help their mothers to pound corn between stones for the porridge, and assist in making cloth from long strips of bark soaked in the water and then pounded till they are very soft.

Everybodyge to bed at dark, for there are no lamps.

Negro children are very fond of music.



Buffalo of Egypt.

Many tribes

called Kaffirs

live in South-

ern Africa.

They all be-

long to the

black race, al-



Kaffir Girl and Baby.

though their color varies from red-brown to black. They make garden tools and weapons of copper and iron. They have herds of cattle and raise large crops of corn. Milk and corn are their chief articles of food.

The Hottentots too live in Southern Africa. They are usually very small men. They move about from place to place in search of grass for their cattle and sheep. This is the reason they have huts like the one in the picture. The Hottentot women do all the hard work about home. The people uso sheepskins wrapped about the body for clothes.

2. The American or Red Race.

Formerly, the Indians lived in every part of America. Now the white man has taken their hunting grounds and there are not many Indians left. In North America they live chiefly in Mexico, Central America, the western part of the United States, and the north western portion of Canada. Most of them live in tents, although in Ontario many of the Six Nation Indians have fine farms and live in good houses.

Br Hats

In Canada nearly all the Indians are upon *reservations*. These are large tracts of land set apart as homes for the tribes.

Most of the Indians have high cheek-bones and straight, black hair. Their skin is reddishbrown or copper color.

Some tribes of Indians still live in tents. Others build *pueblos*—houses or villages made of sun-dried

bricks or of stone.

The native weapons are the bow and arrow and the tomahawk, or hatchet. The Indians shoot the arrow and throw the tomahawk with great skill. Many are now skilful with rifles.



Young Indian Chief.

The Indians had no horses before the Europeans came to America, but most of the savages are now excellent riders.

In all the countries of Sonth America the races are greatly mixed. Most of the white people live near the coasts, but there, as well as farther inland, are found several million Indians. Those of the interior are

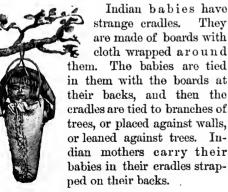


savages of very low grade.

When the first white settlers came to America. the Indians of Peru and Mexico had

Thev

They made temples and other buildings of stone. cloth, and worked in copper and gold, but the use of iron was not known to them. They built good roads and bridges. These people had made more progress than any others in the red race.



India or the Hindus. The American or red race includes only about one-twelfth as many people as the black race. Most of the Indians live in the torrid zone. They are gradually dying off.

connection with



Fill Islanders.



and work in the garden. They take down the tents and put them up again when their camps are moved.

Indians live in tribes, and obey the chief or head of their tribe. They are fond of dancing and other amusements. Some of their dances are religious ceremonies. They used to have strange, wild dances before they went to war. You may see a picture of their sun dance on page 67.

The game of lacrosse was first played by the Indians. They played it with a stick with a bag at the end of it.

The term Indian is a mistake, as the "Red

Men" have no

3. The Malay or Brown Race.

The Brown people live mostly on islands, but their home includes also the Malay peninsula. Borneo, Sumatra, Madagascar and Java are

the most important Islands peopled by the brown race. but the region includes countless islands that extend for thousands of miles out into the Pacific.

Java is a land of flowers and fruit.



As Java is very near the equator, it is so hot by ten o'clock that all work in the fields has to be stopped. During the middle of the day the people sit in the shado and weave baskets. By four o'clock, the air is cooler and the father goes back to the rice field.

The people of the brown race have coarse black hair, flat faces, and short skulls. Many of them have strong and well-built bodies. They have some marks of the three chief races: the skull and eyes of the Caucasian, the long coarse black hair of the Mongolian, and the flattened features of the Negro.

The fruit-cating bats nibble the corn and tender shoots

of the palms. The boys set snares to catch them.

Many people of the Malay race are yet savages. Others are traders or sailors. Many thousand people of this race inhabit the north-



It is so beautiful that it is called the "Pearl of the East." The house in the pic-



A Java Girl.

ture is made of bamboo.

The little girl helps her mother in the house. She makes pillows with soft white down that grows on a tree near by, a...d weaves dry grass into mats that are used as beds.

Her brother pounds the rice for breakfast to take off the yellow hulls, and gathers a few cocoanuts and ripe bananas. The fruit is eaten raw, but the rice is cooked. Their only table is a mat, and all sit on the ground while eating.

A Malay Home.

ern part of New Zealand. These are known as *Maoris*. They are brave and war-like, and have fought hard to prevent the white man from seizing their island home, but they have lost the largest and best



A Malay Boy.

parts of their islands. At the present time the white man rules over most of the brown race.

The brown people raise a very large portion of the spices used in the whole world.

The brown or Malay race includes only about one-fourth as many people as the black race.



Fiji Hat.

Malay Hut.

and gun-

4. The Mongolian or Yellow Race.

The people of the yellow and the brown races resemble one another. Most of them have coarse black hair, flat faces, and short skulls; small, oblique, and narrow eyes; long, thick and lank hair, and little or no beard.

The races differ slightly in color, in the slant of their eyes and in some other respects. The brown race is perhaps a branch of the yellow race. The American Indians also resemble somewhat the people of these two groups.

The Yellow race is found in nearly all parts of Asia, on the north and east of the great central highland. The home of this race reaches from the Himalaya mountains to the Arctic coast, and also includes every river asin sloping to the Pacific coast of Asia.

The Japanese and the Chinese are famcu. for the weaving of silk and the making of porcelain. Centuries ago, the Chinese invented printing



A Japanese Village.

Maori Chief, New Zealand.

powder, but for many years this nation has made little progress. The Japanese have made more progress than any other people of the yellow race. They have good schools, and have been wise enough to adopt many of the customs of the leading white nations.

Many tribes of Yellow people are found on theⁱ long Arctic slope of Eurasia.

The Lapps and Finns of Northwest Europe and the Eskimos of America belong to the yellow race.

The yellow race includes more than one-third of the people on the earth. About one-fourth of the human race is found in China.



Japan and its People.

The girls and boys of Japan have round faces, bright black eyes, and pearly teeth. They often have ruddy cheeks, though their skin is brownish yellow. The boys dress nearly like the girls, but the boys have their hair shaved very close, while the girls' hair is twisted into many odd shapes.

They wear very large sleeves which serve as pockets. Their shoes are simply wooden soles tied on with strings. They are not worn in the house. The girls and boys in Japan have a good time playing. Their fathers and mothers like to see their children playing. (Firls often go out to play with their baby brothers and sisters tied on their backs, as you see them in the picture.

The Japanese houses are made of bamboo, with paper windows and doors. Many things are made of paper in Japan: fans, lanterns, hats, eloaks, caps, napkins and

many other things.

The Japanese sit on mats of wadded cloth, or straw. They do not use chairs. They sleep on a padded quilt, and rest their heads on a wooden pillow.

The Japanese workmen make many very artistic things, and weave very beautiful cloth.

There are ponies in Japan, but most people prefer to be drawn by men, in the way you may see in the picture.

The Chinese.

The Chinese people look like the Japanese, but their eyes are set aslant. They belong to a very ancient race. They do

> Japanese Raincoats.

not like to let strangers into their country. They form about on efourth of all the people in the world. They

Woman or Burma.

Chinese

Street Scene in China.

grow a great deal of tea, and are noted for their fine silks. They live chiefly on rice. You may see how they dress, and what kind ot houses they live in, by examining the pictures.


The Eskimos.

The Eskimos live along the north coast of North America and the islands near by. They live also on the south-west coast of Greenland.

Eskimo babies sleep in bags of feathers and sometimes in large hoods in the skin wats worn by their mothers. When they are old enough they wear pretty suits of sealskin. The Eskimo homes are huts made of stone or ice and they are partly under ground. The doors are Inside is a large lamp made from a hollow stone. The oil is got from the wholes

A Chinese Village.

from the whales, and the wick is made of moss. The lamp makes the air of the hut smell close,



people have to creep in on their hands and knees. and fills the hut with smoke, but it keeps the children warm, and you may see how the cooking is done over the lamp, if you look at the picture on the next page.



Inside an Eskimo Hut.

An Eskimo boy gets a great many splendid rides on his sled, drawn by his dogs. They run very fast over ice and snow.

The Eskimos hunt seals for food and cloth-

ing, and whales for their blubber, from which oil is made to burn. They hunt in a narrow canoe called a kayak. The kayak is covered with seal skins so that water cannot get into it.

The Eskimos eat fish, seals, bears, and parts of the whale. They have no bread because they can grow no grain.

A Lapland Home.

Here is a Lapland home. It has to be very warm because the weather in Lapland is very cold. The Lapps live in Lapland in the North of Europe. They belong to the Yellow race.

Inside the hut you would find strips of meat hanging from the walls. This meat is the flesh of the reindeer. The reindeer gives the Lapps skins for clothing, meat, milk and cheese for eating, and does the work that horses do for us. They can run one hundred miles in a day. The people sleep between deer-skins, so that the reindeer is of great service to them. The babies sleep in skin hammocks.



A Lapland Home.

5. The Caucasian or White Race.

The Caucasian or White Race is distinguished by a white or fair skin, oval face, straight eyebrows, prominent, regular features and straight or curly hair.

The home of the White race in the Old World lies between the lands of the black and the yellow races.

It is thought by many persons that ages ago there lived in central Asia a race of people now called *Aryans*.

Many of the Aryans, with droves of cattle, went into India.

The descendants of this branch of the Aryans are now called Hindus.

Many tribes of Aryans fought their way across the plains of *Low Europe*. These have grown into the leading nations of the world. They include nearly all the people living on the north of the Alpine system, and most of the white people in Canada, the United States, Southern Africa and Australia.

The people in the peninsula of Arabia and in the countries on the north of the Sahara desert, as well as in parts of the desert itself, are very dark, but most of them belong to the White race.

The White race outnumbers even the Yellow race. These two great races together include all but about one seventh of the people in the world. There are nearly 700,000,000 people in the Caucasian race.

It will be interesting to learn about the white children of some other countries; how they live, how they dress, how they work, and what their countries are like.



Children of Holland.

Holland is a low country. It is cross and by a network of canals and ditches. Its wide meadows look as level as a floor. No fences are needed, for canals separate the fields.



A Glacier.

Boats with white sails seem to skim over the meadows, but of course they are in the canals. The girls are often more skilful

than the boys in handling the boats. In winter the girls and boys skate on the canals, and drive loads to market before them on the ice.

Some of the children in Holland are born in boats, and spend their lives floating about on canals.

Banks or dykes are built to keep out the sea from the low land, and many windmills are used to pump the water from the fields into the canals.

The people burn dry sods, or peat for fuel.

In many parts of Holland the horses have to wear broad boards under their feet to keep them from sinking in the soft ground.

Children of Switzerland.

The children of Switzerland live in a land entirely different from Holland. There are high mountains which are always covered with ice and snow. Sometimes great masses of ice and snow crack and break away from the sides of the mountains and slide down into the valleys, destroying houses and carrying away trees and rocks. These crashing, rushing

> masses are called snow-slides or avalanches.

In the spring time the men and boys take their cattle and sheep higher up the mountain sides for pasture. They are to be away all summer. so the day of their departure is a day of great excite-As the ment. snow melts they climb higher till in the Autumn

A Swiss Cottage.

time when the snow storms threaten they drive their flocks home again. The day of their return is a day of rejoicing. Bells are rung, flags fly, and all the people who remained at home

go out to meet those who have been away.

The girls helped their mothers while their fathers and brothers were up the mountains.

They mowed the grass, plaited straw hats, milked the cows and



Remains of a Snowslide.

goats that were not sent to the mountains, and made butter and cheese for market.

The Arabs.

The Arabs may be divided into the settled population of the towns and villages and the wandering Bedouins of the desert. The former live in houses made of stone or wood, or in huts of sun-dried bricks; the latter live in tents. The people are kind, polite and hospitable. "The guest is sacrod in his camping-ground, and the foe himself is welcome once he has touched the tent-rope." They do not use chairs and tables like ours but take their meals seated on the floor, with the food in a dish on the floor or on a low table in the centre of their circle. The little boys go to school and sit around



Inside of an Arab House.

their schoolmaster, within reach of his rod. They all study the Koran, which is their Bible.

In Arabia the date takes the place of wheat as used in our own land, of rice in Japan and of fruit in Java. It grows on a beautiful palm tree, called the date palm. These date trees wave in the fertile valleys as far as the eye can reach. The Arabs also eat butter and cheese made of goat's milk; drink the milk of the camel, and eat its boiled flesh.

Coffee is the chief drink of the Arabs. The coffee berries grow on the hilly lands near the strait that forms the outlet of the Red sea.



The camel is the most useful animal in Arabia. They travel rapidly, carry large burdens, and can go for days over the deserts without drinking. The camel is sometimes called "The Ship of the Desert." Its hair is soft and fine. It is used in making cloth. The tents of the Arab tribes that live in the desert are made of this kind of cloth.

The Arabs are very fond of their horses. They have the most beautiful horses in the world. An Arab loves his horse so much that he does not use a bit in its mouth, but guides it by pressing his knees against its sides.



Arab Family.

about

6. Religions.

People who worship idols, or objects such as the sun, fire, animals or images, are called pagans. As a rule, they believe that there are spirits having magical power to do good or evil.

Nearly all savages are pagans. Most of them belong to the Black and the Red races, but

Buddha, a great sage and native philosopher of the fifth century B.C., taught that caste had nothing to do with religion. His followers are called Buddhists. The Buddhist religion in India soon passed away, but it spread over central and eastern Asia.

Most of the people of the yellow race, or



vides its followers into classes called castes. The four principal castes



are the priests, the soldiers and rulers, the merchants, the servants. Below these are the outcasts.

Brahma is one of the chief gods in this religion. The priests are called Brahmans, and all the believers are Brahmanists.

About one-half of the people in India, or one-tenth of mankind, are Brahmanists.

lieve in one God but not in the New Testament : the Mohammedans believe in one God. but their sacred book is the Koran.

believe in one God

and the Bible; the

Jewish people be-

Mohammed, the founder of the religion which bears his name, lived in Arabia about a thousand years before the first English colony settled in America.

7. Governments.

A number of savages living under one ruler, or *chief*, form a *tribe*. A chief generally has absolute power over the lives and property of his subjects, but as the tribes become more eivilized the people secure more rights.

The *tribal* government is the common form of rule among pagans.

Among some nations the rulers have absolute power. They make the laws and enforce them, and also hold office for life by right of birth. A nation thus ruled is an *absolute monarchy*. The rulers, or *monarchs*, take such names as *czar*, *shah*, *sultan*, *ameer*. The Mohammedan and Buddhist nations, except Japan, are absolute monarchies.

A government in which the ruler holds office by right of birth, but is limited in power, is called a *limited monarchy*. Such a ruler is commonly called a *king*, *queen*, *emperor*, or *empress*.

A government in which the people elect their own ruler is a *republic*.

The Christian nations, except Russia, are either limited monarchies or republics. Russia and Turkey are absolute monarchies. France



and Switzerland are republics. The other nations of Europe are limited monarchies.

All the countries in America are republics, except the colonies of the nations of Europe.

All the nations of yellow people, except Japan, have absolute monarchies. Japan has a limited monarchy. All the white nations of Asia and



Studying the Koran.

Africa, which have their own rulers, are absolute monarchies.

Review of the Races.

What races are separated by the Pacific ocean ? By the Atlantic ocean ? By the Indian ocean ? By the desert of Sahara ? By the Himalaya mountains ?

Where is the home of the brown race ? Of the black race ? Of the white race ?

Tell what race or races are found in each of these river basins : Amazon, Kongo, Mississippi, Nile, Gauges, Lena, Niger, La Plata, Mackenzie, St. Lawrence, Volga, Yang-tse, Amur.

To which race or races do the people in each of these lands belong ?—China, British Isles, Brazil, Arabia, Germany, United States, India, Greenland, Borneo, Russia, Japan, Congo State, Egypt, Peru, Mexico, Sudan, Java, Australia.

TOTAL POPULA	TI	УN	OF	TH	εV	Voi	RD	٠	•	1,500,000,000
Caucasian .								•		690,000,000
Mongolian .	•									600,000,000
Negro	•	•	•	•	•	•	•	•	•	150,000,000
Malay	•	•	•	•	•		•	•	•	35,000,000
American .	•	•	•	•	•	•	•	•	•	12,000,000
Mixed Races	•	•	•	•	•	•	•	•	•	13,000,000
Christians .	•		•	•	•			•		400,000,000
Buddhists .	•				•		•	•		500,000,000
Mohammedans	١.	•	•	•	•	•	•	•	•	200,000,000
Brahmanists	•	•	•	•	•	•	•	•	•	150,000,000
Jews	•	•	•	•	•	•	•	•	•	8,000,000
Pagans and ot	hei	8	•	•	•	•	•	•	•	242,000,000



DOMESTIC AND FOREIGN COMMERCE.

No state nor country produces all the things which its people need, but each has a surplus of some products.

The buying and selling, or the exchange of goods, is called *trade*. Trade on a large scale may be called *commerce*. *Domestic* commerce is that carried on between various parts of one country. *Foreign* commerce is that carried on between one country and another.

regions. No other river surpasses the St. Lawrence for trade purposes.

Lakes and inland seas that lead in the direction of trade centres are often of greater service than rivers.

The water way along the Great Lakes between Canada and the United States is of more importance than any other lake or river route in the world.

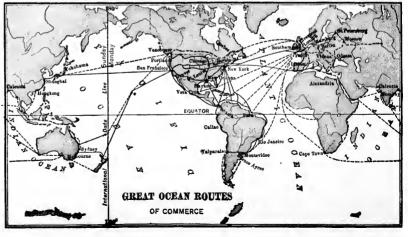
The oceans form the main highway of trade between distant nations. The sea spreads in one vast body around the continents, so that a ship can sail from any one of the oceans to all the others.

Many large seaports, such as London, New York, Liverpool, Boston, San Francisco and Montreal, are on deep harbors formed by the slight drowning of river valleys. The harbors are in many cases some distance inland, at the head of the drowned part of the valleys. Tidal currents flowing in and out of the rivers help vessels to enter and clear from the ports.

Thus, London is seventy miles from the mouth of the Thames,—70 miles inland towards the farms and work shops of busy England. Montreal is about 1000 miles up the drowned valley of the St. Lawrence. Philadelphia and Baltimore are near the heads of two bays in slightly-drowned valleys.

England, with her extensive manufactures and her numerous colonies, has grown to be the centre of the world's ocean commerce.

By examining the chart of great ocean routes it will be seen that the world's commerce centres in London. It can also be seen that Canada occupies a central position in carrying on the trade of the British Empire.



Great Britain leads in foreign commerce. Germany ranks second; France third; the United States fourth; and Canada fifth.

The rivers which are of greatest use as routes of trade are those which are deep and slow, and which flow through the most productive

ROUTES OF TRADE.

Routes of Trade.

We have seen that the same products are not found in all parts of the



earth. The rich prairies are best suited to farming, and the higher plains to grazing. The southern plains yield large harvests of cotton, while the highland of the west produces gold and silver.

If we look into the stores a moment we find tea from China, and coffee from Brazil; spice from Java, and fruit from the groves of California; rubber from a tree in the selvas, and knives that came from the workshops of England.

Rivers, milroads and oceans are the chief highways of trade. Much has been done to improve many of these highways. Rocks have been taken out of rivers and harbors, and sandbars have been dredged away. Canals have been made round rapids and waterfalls, as well as from river to river and from sea to sea.

It is far cheaper to carry goods by water than by land. On the sea there are no costly roads nor tracks to build and to keep in repair.

Every producing region needs one or more shipping points. These become centres of trade. They should be within easy reach of all parts of the region, and should connect by water, rail or other route, with the markets of the world.

Railroads cross the continent of North America from ocean to ocean, by half a dozen routes. They run along every seacoast. They wind with great rivers. They climb mountains and cross cañons.

Years ago rivers were the chief highways of inland trade, but now railroads have taken first place. To-day cities and towns are dotted all along the lines where freight trains gather up the products of farm, forest and mine. 53

GHT TRAIN

AL BOAT



RELIEF MAP OF NORTH AMERICA.

NORTH AMERICA.

1. Map Studies.

On the relief map of North America locate the place where you live.

What oceans border on North America? What continent adjoins it on the south? In what direction is Europe from North America? Which part of our continent lics nearest Asia?

Turn to the map of the heat belts and tell what you can about the seasons in North America? See pages 23 and 24.

Which part of North America is in the path of the westerly winds? Of the trade winds? See page 15.

In what direction does the Rocky Mountain highland extend? Along which side of the continent does it lie?

Which part of this highland looks the highest ? The widest ?

Into what gulf does the Colorado river flow? Name a large river flowing into Behring sea.

Where is the Appalachian highland? In what direction does it extend? Is it higher or lower than the Rocky Mountain highland? Is it longer or shorter? Wider or narrower?

On which side of the Rocky Mountains are there vast plains? Name the largest river flowing into the gulf of Mexico. What highlands are on the cast, and west sides of the Mississippi basin? Which part of the central plain is drained by the Mississippi river and its branches?

What river forms the outlet of the Great Lakes? What highlands are separated by the valley of this river?

Which portion of the central plain is in the basin of the Nelson river? Into what bay does this river flow?

Describe the course of the Mackenzie river. Which part of the central plain does it drain ?

What are the names of the longest two rivers that flow into the Pacific ocean ? What bodies of water partly surround the peninsula of Florida ? The peninsula of Labrador ? The peninsula of Alaska ? The peninsula of Lower California ?

Name the largest river that flows into the gulf of California. Into the Arctic ocean.

Compare the size of the basins of the St. Lawrence, Mackenzie, Nelson and Mississippi rivers.

In what direction does the St. Lawrence river flow ? The Missouri ? The Yukon ? The Rio Grande ? The Colorado ? The Ohio ? The Nelson ? The Mississippi ?

Sketch the general outline of North America, using only three straight lines. In what general direction does the east coast extend? The west coast? The north coast? Which coast is the longest?

Draw the north coast of this continent; the west coast; the east coast. Which is the most irregular?



2. Shape and Surface.

North America is broad in the north, but it tapers towards the south. This continent covers nearly one-twentieth of the earth's surface.

North America consists mainly of a great western highland, a lesser eastern highland, and a central plain. It is a large triangle in shape, and the Rocky Mountains divide it into two slopes; a short slope to-



wards the west, and a long slope towards the east. The eastern slope is broken by the Appalachian or Alleghany Mountains, and by the Laurentian Highlands. The Appalachian Mountains are near the eastern coast of the United States. The Laurentian Highlands extend from the Gulf of St. Lawrence, the River St. Lawrence, and the Great Lakes towards the Arctic Ocean west of Hudson Bay.

3. Climate.

This continent crosses the warm and the cool belts, and also enters the cold belt on the north and the hot belt on the south. Only a small part of the continent is in the hot or the cold regions. Far the greater part is in the belts having cold or cool winters and warm or hot summers. In the warm belt the winter is short and mild, but northward the cold season lengthens, till near the Arctic coast there are only a few weeks of mild weather each summer. The extreme north of the continent is cold and dreary.

Only the southernmost part of North America is reached in summer by the equatorial rains. The highland of Mexico receives rains from the trade winds on its eastern slopes, but the western slopes are not well watered. The wide middle portion of the continent is in the path of the eddying storms of the westerly winds.

The westerly winds from over the North-Pacific eddy give a mild and even climate to the greater part of the west coast of North America, for the seasons over the broad ocean do not change so much as over the land.

In the interior of the continent, far from the sea, the summers are very warm and the winters very cold. There, the change of seasons is much greater than near the coast.

On the east coast the winter weather is mild when the southeast wind blows from over the Gulf stream, but is very chilling when the northeast wind from over the Arctic current reaches the land, or when cold air flows out from the interior of the continent.

When the cold heavy air of winter covers the interior of North America, not much moist air can flow in, and the inland rainfall is therefore not very heavy. When



•

the warm light air of summer spreads over the interior, the moist winds from the sea flow inland and give plentiful rains, except on the lowlands among the western mountains and on the plains along the eastern base of the Rocky mountains.

4. Rocky Mountain Highlands.

The plateau of Mexico is about a mile and a half above the sea level. High ranges of mountains lie along its borders, and steep slopes descend from them to the shores on the east and west coasts. The highest range, named 'he Sierra Madre, runs along the west coast.

The widest part of the Rocky Mountain highland is about midway between the isthmus of Panama and Behring strait.

In this broad portion, lofty ranges almost inclose a vast plateau, about a mile above the sea level and several hundred miles wide. The various ranges lying along the eastern side of this plateau are known as the *Rocky mountains*. This chain extends far northward into the basin of the Yukon river, and southward to the Rio

Grande, at the place where that river forms the boundary between the United States and Mexico.

Crossing the Rockles.

The Great Basin north of Mexico consists of a number of plateaus and valleys framed in by several mountain ranges. The most important of these ranges are the Rocky mountains on the east, the Sierra Nevada and Cascade ranges on the west, and the Wasatch range, running between the Rocky and Sierra Nevada ranges.

West of the Sierra Nevada and Cascade mountains lie several mountain ridges forming a low *Coast range*. Being near the ocean, and in the path of the westerly winds, this range has a milder and more uniform climate than the regions in the interior of the continent. Most parts of the range are wooded.

The Cascade range and the Rocky mountains continue through British Columbia. Towards the north the ranges become generally lower, but just before the Rocky mountains enter Alaska there are two peaks, Mount St. Elias and Mount Logan, which are the highest

Canon of Colorado.



peaks in the entire Rocky Mountain range. They are in Canada, a short distance east of Alaska. Mount Logan. recently discovered. is about a guarter of a mile higher than Mount St. Elias. Mount Logan is 19,500 ft. in height, and Mount St. Elias 18,010.

In the far northwest, the ranges of the Rocky mountain highland spread apart in the great peninsula of Alaska. The main range bends westward along the coast, to the end of the Alaskan peninsula.

The western coast of British America and the southwest shore of Alaska have a mild climate, although so far from the equator. The ocean winds are there warmed by the drift



Water Carrier Mexico.

from the Japan current. Warm moist winds from the sea are chilled in rising over the mountain slopes in Alaska, and therefore yield very heavy snowfall.

5. The Appalachian Highland.

The portion of the Old Appalachian range known as the New England highland stretches from the Gulf of St. Lawrence to the Hudson river. This highland consists of a broad and rolling upland.

above which rise hills and mountains. The surface is also broken by many valleys, in which lakes abound.

59

The highest group of peaks in this highland is known as the White Mountains. The Connecticut valley, with its fine farming lands, lies between this group and the Green Mountains.

Mount Washington, one of the White Mountains, is the highest peak in the northeast part of the United States.

The rolling or hilly slope of the New England highland reaches to

the sea. The cities and towns of this region are nearly all on the sea coast or near the falls




Mexican Village.

in the rivers. Boston is the greatest seaport in this region.

The surface of the New England highland was heavily secured by the ancient ice-sheet from the Laurentian

The weaker rocks werewora away, and rock wast) was lefi unevenly spread over the region. When the



NORTH AMERICA.

Erie Canal.

ice melted, the streams were held back in the secured basins and behind the barriers of drift, or rock waste, thus forming numerous lakes. Many of the streams were pushed aside from their old valleys, and were made to flow over ledges from which they now fall in rapids and cascades. Since the ico

melted, there has not been time for the streams to cut down the ledges and drain the lakes. Towns and cities have grown up at the falls and rapids where water power is supplied to many mills and factories.

For some distance south-west of the Hudson river, the Old Appalachian range is neither so high nor so wide as in the New

England highland. This lower part looks like a long and narrow plateau. Still farther southwest, the old range becomes higher and wider, and is there called the Blue ridge.



Monntain Formed of Folded Rocks.

Note.-The picture of a mountain fold should be carefully examined by the pupils in order that they may learn how mountain ranges were really formed. In the gradual cooling of the earth the outer crust became too large, and in shrinking, certain parts folded outwards and formed the world's highlands.



On the south the Blue ridge runs into the Carolina highland which contains the highest peaks in the whole range.

Mt. Mitchell is about a mile

and a quarter high and overtops all other peaks in the Appalaehian highland.

The slope east of the Blue ridge and Carolina highland is a hilly region, gradually descending to the wide coastal plain with its farm lands, its pine forests, and its cypress swamps.

The Great Valley in the Appala-

chian highland is a long lowland, with mountains on the east and the west. At the north, the Great Valley opens into the St. Lawrence basin; and at the south, into the Gulf coastal plain. The greater part of the long valley is covered with farms.

The largest rivers rising in the Appalachian region do not run along the Great Valley but across it, and escape by deep and narrow gorges worn through the inclosing highland. The Hudson, Delaware, Susquehanna, Potomac, and James rivers

rise in the highland west of the Great Valley, and flow across the valley and the Old Appalachian range. The Tennessee river rises in the old range east of the long valley, but flows westward across the valley and reaches the Ohio river.

The most important of these cross-gorges in

the Appalachian range is that of the Hudson Northwest of the St. Lawrence gulf and river river, for it unites with other valleys to make

an open highway northward to the St. Lawrence basin, and westward up the Mohawk river towards the Great Lakes.



boulders and broken by valleys. Bare rocky hills rise in some places, but no part deserves the name of mountain range.

This region was once more mountainous than it now is, but ages ago it was worn down.

The northeast part of Canada has sunk partly beneath the sea, making the coast line very irregu-

Northward the valley route leads through

Lake George and Lake Champlain.

Nearly three-fourths of a century ago, the long Erie canal was built along the Mohawk branch of the Great Valley, from Lake Erie to the Hudson river. This canal furnishes a cheap route of trade between the great lakes and the Atlantic sea coast. Railroads now follow closely along the same route.

6. The Laurentian Highland.

The St. Lawrence river flows in a valley that separates the Laurentian highland from the Appalachian.

The Laurentian highland extends from the Labrador peninsula southwest towards the Great Lakes; thence running north of these bodies of water, the highland bends to the northwest and approaches the Arctic coast not far from the west shore of Hudson bay.

Work of Beavers.

lar. The St. Lawrence valley was thus partly drowned, forming a broad gulf and carrying the navigable water far inland.

In the valleys of the low plateau are many lakes and swamps through which streams flow. Near these grow thick forests that make travelling very difficult.

Many fur-bearing animals are found in this region. Among these are beavers, foxes, martens and muskrats. Two species of large deer, the moose and the caribou, graze on mosses and tender shoots of trees in this cold country. Ducks, geese and other sea-fowl abound along the rocky shores.

Far to the north and northeast of the Laurentian highland are many large islands. Ages ago these were probably part of the continent, and were afterwards separated from it by the sinking of the land. largest of these islands is Greenland.

7. The St. Lawrence Basin.

The Great Lakes between Canada and the United States fill hollows on the southward slope of the Laurentian highland. These lakes and the St. Lawrence river with the streams



61

and rivers flowing into them, form the St. Lawrenee system.

Thebasins of the Great Lakes were deepened,



surface of Lake Superior is about an eighth of a mile higher than the month of the St. Lawrence. The outlet of this lake is known as St. Mary's strait. It is not navigable, because it entian highland. descends in rapids to the level of Lake Huron.

> The so-called St. Mary's strait is a river about sixty miles long. Which picture shows the rapids in this river? Vessels avoid these rapids by going through the "Soo" canal. One of the pictures shows a steamer ready to come from the canal lock.

> There are no rapids to prevent vessels from sailing between lakes Michigan, Huron and Erie, but between lakes Erie and Ontario there is an abrupt descent of the upland country, in a low bluff.

> Niagara river, the outlet of Lake Erie, originally fell over the northern edge of this upland, thus forming the falls of Niagara. Since then the river has slowly cut a deep gorge back into the bluff,---the falls always keeping at the head of the gorge. They are now about six miles back from the edge of the bluff.

> The falls of Niagara are about three-fourths of a mile wide and one hundred and f.fty feet high. Below the falls, the river rushes through its long gorge, making rapids of great size and grandeur.

> The cliffs at Niagara consist of layers of limestone on softer rock. From time to time, as the lower rock is worn away, huge masses of limestone break off and fall into the gorge, The stream must have worked thousands of years to cut this great valley, yet that time is short compared with the period during which the Hudson river was cutting its long gorge.

> A large water-way, known as the Welland canal, has been made to join lakes Erie and Ontario.

> From Lake Ontario the St. Lawrence river forms a water-way to the sea. The river has rapids, but canals have been built past them.

Lock in the Soo Canal.

though not wholly formed, by the scouring of the ancient icesheet that moved across them from the Laur-

No long slopes send large OFINDER MDSS rivers to the Great Lakes. LICHENS Much of their water supply comes directly from rain and snow. The bot-Arctic Shore toms of all the lakes, The St. Lawrenee system is the best inland water-way in the world. Hundreds of large steamers and other vessels help to carry on trade between the lake ports of Canada and the United States and the rest of the world, and bear away the products of the mines, the farms, the forests and the workshops.



Several large lakes extend north estward in the basins of the Nelson and Mackenzie rivers. These bodies of water, together with the Great Lakes, form a remarkable chain stretching along the south and southwest borders of the old Laurentian highland.

8. The Great Central Plain.

The main portion of North America is a great plain extending from the Gulf of Mexico to the Arctic Ocean, between the Rocky mountains on the west, and the Appalachian and Laurentian highlands on the east. This plain is drained by three great river systems; the Mississippi system, the St. Lawrence system, and the northern system, the chief rivers of which are the Mackenzie and Nelson. The height of land dividing these river systems is near the boundary between the United States and Canada.

The northern slope is chiefly in Canada and contains the great wheat belt, and the best grazing lands of North America. Along the western part of this slope the climate is influenced by the warm winds that come from the Pacific Ocean.

Along the Arctic shore there are low level plains from seventy to one hundred miles wide. South of these plains a large part of the country is covered with forests, till the immense tracts of level land forming Manitoba, Assiniboia, Saskatchewan, Alberta and Athabasca are reached. In these provinces the wooded districts lie chiefly near the rivers. The basin of the Nelson river is mostly in the cool belt. The southern part of that basin includes the wide fertile prairies of the Red River valley—famous for their crops of wheat; for although the winters are very cold, the summers have long days of strong sunshine, and plants grow there very rapidly.

Ages ago a great lake covered the region now known as the Red River prairies. Muddy streams flowed into the lake, and fine soil settled evenly over the bottom. When the lake was drained, the smooth bottom became a level plain. The water flowed off long ago, and yet the plain is so young that streams have hardly cut its surface.

The lowlands in the upper Mississippi valley



Going to Market, New Orleans.



consist of level or rolling grassy plains, called prairies. They merge into the forest lands on the east and south, into dry plains on the west, and into colder plains on the

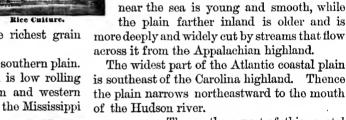


They form one of the richest grain north. regions of the world.

South of the prairies lies the southern plain. The greater part of this plain is low rolling upland. It is cut into eastern and western parts by the wide flood plain of the Mississippi river.

The part near the shore is young, but farther inland the plain is older and much worn by streams that have extended their courses across it from the higher and older interior.

A large part of the Gulf coast is low, randy and barren. Nearly all parts of the Southern plain were at one time wooded, and for-



duct of these forests.

The southern part of this coastal plain is in the warm belt and

of the region. Pine lumber is a valuable pro-

leading crop on these cleared lands.

coastal sand bars.

Large districts in the South have been cleared of trees, and now rank among the most productive parts of the country. Cotton is the

> 9. The Atlantic Coastal Plain. East of the Appalachian highlands lies


the Atlantic coastal plain. This plain has

been formed from soil carried down by the

rivers from the Appalachian range, and by the Mississippi river and Gulf stream.

As in the Gulf coastal plain, the region

Rice thrives on low flood plains and on the swampy borders of lagoons behind



has seasons like those of the Gulf coastal plain. The northern part of the Atlantic coastal plain has the seasons of the cool belt. South-east

winds from over the warm Gulf stream help to make the winters of this coastal plain milder than those of the inland regions in the same latitude.

The long Atlantic coastal plain has plenty of rainfall. It is brought by winds from over the Gulf of Mexico and the Atlantic Ocean.

In the southern part of the plain, the land slopes so gently under the sea that good harbors are found

only in the river mouths. Sand bars, built by waves, lie along the coast and partly inclose many sounds. Inlets through the sand bars are kept open by tidal currents.

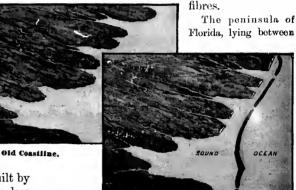
Large quantities of rice are raised in the wet lands in the warmer parts of the Atlantic coastal plain, as well as in the Gulf coastal plain. This grain thrives in lagoon swamps inside the sand bars, and in river swamps which at certain times can be flooded or drained.

The best cotton in the world grows on some



Orange Grove.

of these border islands and on the shores of the mainland near by. The soil is sandy, but the plants which grow on it produce long and fine



New Coastline showing Bars.

the gulf and the ocean, is chiefly a coastal plain formed by the uplifting of the sea-bottom, but partly also the work of coral polyps. Tiny creatures of this kind, in countless numbers, are still very active in building the southern portion of the peninsula farther out into the warm Gulf stream.

10. The West Indies.

South-east of Florida lie several groups of islands, known as the West Indies. These consist mainly of


huge banks of shell and coral limestone. Only small parts of the great banks rise above the water.

The larger islands of the West Indies are mostly the upper portions of mountainous country that has been partly drowned. The flooded valleys in this region form many large and deep harbors. Many of the small islands stretching in a chain to the northern coast of South America are almost wholly volcanic.

The large islands, Cuba, Hayti, Jamaica and Porto Rico, are called the Greater Antilles, the smaller West India islands are called the Lesser Antilles.

Note.— The West Indies are not really parts of the coastal plain, but owing to their position, they may be studied here.

DOMINION OF CANADA.



Dominion Parilament Buildings, Ottawa.

DOMINION OF CANADA.

NOTE .- The physical description of Canada has been given under "North America."

1. Map Studies,

Write in detail the southern boundaries of Canada. What parallel of latitude forms this boundary for a considerable distance?

Name the three oceans that bound Canada. Name two oceans between Canada and Russia. See map page 4. On which coast are there the fewest large bays? Why?

Name the Great Lakes between Canada and the United States. Which of the Great Lakes is wholly in the United States? What river is the outlet of the Great Lakes?

What does the relief map of Canada show about the surface of Canada ? Find the names of the two great mountain chains of British Columbia.

Which country has the greater number of lakes, United States or Canada ? Why are there so many small lakes in one country and so few in the other ?

What is the greatest Canadian river west of the Rocky mountains? Locate the Mackenzie and Saskatchewan rivers. What three large lakes are drained by the Mackenzie river? What two great rivers flow into Lake Winnipeg? What river connects Lake Winnipeg with Hudson Bay? Which are the three largest rivers that flow into Hudson Bay? Into what does the Peace river flow? In what district is the Mackenzie Basin?

In what belts of temperature is Canada? See pages 23 and 24. Why is the western coast much warmer than the eastern coast?

What large bay runs into the north-eastern part of Canada? Why are there no great ocean routes through Hudson Straits? See page 52.

On what river is Montreal situated ? Quebec ? Ottawa? Fredericton ? On what two rivers is Winnipeg situated ?

What provinces of Canada lie wholly or partially farther south than a considerable part of the United States ?

What large island is in the mouth of the St. Lawrence river? At the mouth of the Gulf of St. Lawrence?

What island forms a whole province of Canada? What is the most important Canadian island in the Pacific? Name the chief Canadian islands north of Vancouver Island.

What part of the United States lies north-west of Canada? What large island is separated from Canada by Baffin Bay? Draw a relief map of Canada showing its highlands and slopes. Draw a map of Canada and place on it: Lakes—Superior, Huron, Erie, Ontario, Winnipeg, Athabasca, Great Slave, Great Bear, Reindeer and Woods; Rivers—St. Lawrence, Mackenzie, Saskatchewan, Red, Assiniboine, Fraser, Yukon, Churchill, Nelson, Peace, Albany, Ottawa and East Main; Straits—Davis, Hudson, Belle Isle, Canso, and Juan de Fuca.

Draw a map of Canada showing the provinces, territories and districts, with their capitals.

2. Canada Past and Present.

A little more than four hundred years ago there was not a white man in the two continents of America. Canada was then a vast solitude of untilled plains, unbroken forests and lonely mountains. Here and there, by lake or stream,

or on the inaccessible brow of a wooded hill, stood a little stockaded town of well-built "lodges," surrounded by a strip of tilled land growing



Indian Totem Poles.



and a sepect

pumpkins and corn; for, someof the forest Indians, such as the Iroquois, Hurons, and certain tribes of the great Algonquin family, had made some

Blackfeet Indian Sun Dance.


progress towards a rude civilization of their own. The rest of the tribes dwelt in wigwams of bark beside their favorite streams. The

present Indian population of Canada is about one hundred thousand.

To-day Canada is occupied from ocean to ocean by more than five millions of people. The camping grounds of the Indian by lake or portage trail, have become the sites of populous cities, loud with the hum of factories and the bustle of trade. The lakes and rivers are thronged with the ships of a busy and growing commerce. Large districts which once seemed only a wilderness of rock and scrub, are yielding vast treasures of gold, silver, iron, coal, copper, nickel, plumbago, and other riches of the mine. Canada has become the richest and most powerful of the great colonies of the British Empire.

3. Area.

Canada forms about one-third of the whole British Empire, and is only a little less in size than the whole continent of Europe. The continental portion of the United States, without the territory of Alaska, is





smaller than Canada by about four hundred thousand square miles. In other words, if the United States, without Alaska, were placed upon Canada, British Columbia and half of Alberta would be left uncovered. The one Canadian Province of British Columbia is larger than the European countries of France, Italy, Portugal and Switzerland, taken together. Germany and Switzerland taken together are smaller than

Ontario. Nova Scotia is the smallest but one of the provinces of Canada, but it is larger than Switzerland, Holland, Greece, or Denmark. 'The rivers and lakes of Canada cover so vast an area that if the whole of Great Britain and Ireland were sunk in them there would be nineteen thousand

4. Climate.

Canada lies chiefly in the cool belt, extending on the north into the cold belt. See maps on pages 23 and 24.

We may roughly divide Canada, in respect to climate, into three general sections: (1) an eastern region extending almost as far west as Manitoba, and including all the older provinces; (2) an inland region from east of Mani-

> toba westward to within a short disance of the Pacific coast, embracing Manitoba, the North-West Territories, and the greater part of British Columbia; (3) the Pacific Coast region.

The first division is characterized by ample rainfall, and by a great range of temperature. Its summers are hot; its winters severe.

Some of the central and southern

The second division is characterized by a

The third includes a narrow belt along the

Pacific Ocean. Here the climate is not subject

to so much change, and the rainfall is abundant.

Even in winter, the temperature is moderate,

wide range of temperature, as in the eastern

region, but the rainfall here is somewhat re-

sections are apt to suffer from drought.


stricted.

square miles of water left unfilled. If Canada were in the form of a square, a man walking twenty miles a day could not travel once around it in a year.

There are large tracts of Canada which, owing to the climatic and other conditions, can never be available for agricultural purposes, but some of them, such as the Klondike, are rich in minerals.







along the coast as far north as Alaska, on account of the currents from the equatorial part of the Pacific Ocean, and the warm westerly winds.

The District of Alberta has a more equable elimate than any other part of Canada east of the Rocky Mountains. Cattle can live here on the great plains in winter. The warm Chinook winds from the Pacific find their way over the mountains, and modify the temperature of this District.

Canada is a land of sunshine, as the following statement shows:—

Annual percentage of sunshine at Fredericton, 44; at Montreal, 46; at Toronto, 44; at Winnipeg, 46. In England the percentage ranges between 25 and 36.

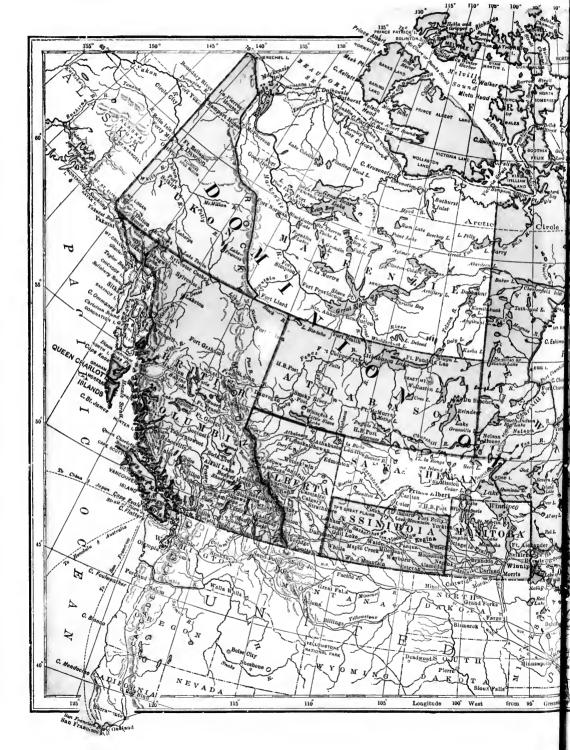
5. Government.

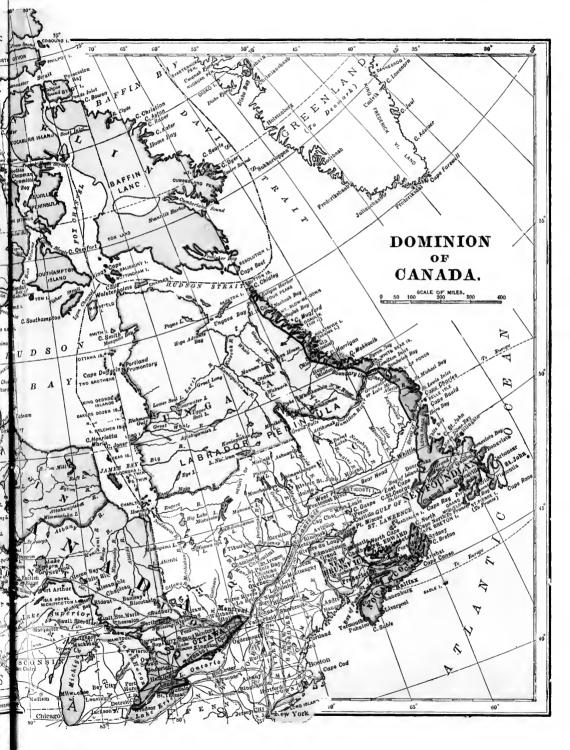
It is important for every one who will some day become a Canadian citizen to know something of the Government of the country in which he lives. At the head of our affairs, as well as of the whole British Empire, is the Sovereign—now King Edward VII. He wears his crown by right of inheritance and is not ruler of a republic like the United States. As Canada is a colony of Great Britain, the chief executive of Canada is the representative of the British Sovereign. He is called the Governor-General. Imperial control over Canada is limited to the settling of International affairs, disputed cases of law, and matters involving the relation of Canada to other parts of the Empire.

In all matters relating to local affairs Canadians enjoy full powers of self-government, and are not subject to any interference from the Mother Country. In everything pertaining to taxation and expenditure we are independent.



Canadian Pacific Steamer.





Canada is governed or what is known as the Federal System. It is made up of a number of provinces, which have federated, that is, entered into a kind of close partnership for mutual

advantage, while retaining their own individual independence in local, provincial affairs. When the old provinces —Upper Canada, Lower Canada, Nova Scotia, and New Brunswick decided on Confederation, they freely gave up some of their own

powers into the hands of a central government in which they were all represented. But they retained other powers in their own hands; so that Canada is in reality governed by a number of what are known as Provincial Governments, dealing with the local affairs of the several provinces, and a central or Dominion Government at Ottawa, which deals with the affairs of the Dominion as a whole.

It is, of course, this mu

A Shot Well.

OII Fump. Dominion Government that is known as the Government of Canada.

The Government is

made up of four factors:--(1) The Governor-General, (2) The Executive Council or Cabinet, (3) The Senate, (4) The House of Commons.

The Governor-General, the Senate and the House of Com-

mons together constitute the Parliament of Canada. The Senate is not elected but is made up of

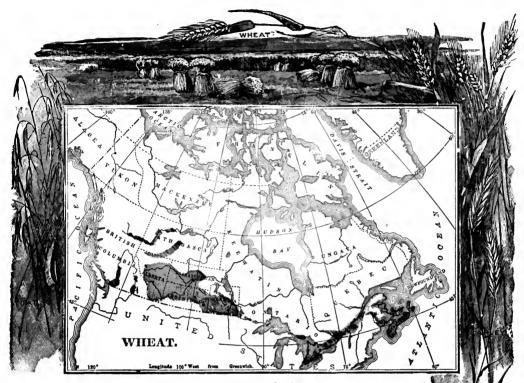


members appointed by the Governor-General, acting on the advice of his Cabinet. They hold their positions for life, unless they resign, or in some way become disqualified. Each Senator must be a British subject, must live in the province he represents, and must own property to the value of at least _____\$4,000.

> The House of Commons directly represents the people. Its members are elected by the people. They serve for a term of five years, unless the House is dissolved by the Governor-in-Council in the meantime. Each member must be a British subject. The various provinces of the Dominion are represented in proportion to their population. The representation of Quebec is fixed at sixty-five and after each decennial census the representation of the other provinces is changed, if

necessary, so that the number of their members of parliament shall bear the same ratio to their population as sixty-five to the population of Quebec.

The Cabinet, or Executive Council, which has



the actual control of the country in its hands, consists usually of thirteen members. These are the leaders of the party which has the majority in the House of Commons. Most of them are chosen from the House of Commons. and upon appointment, must go back for reelection, that the people may have a chance to say whether they approve of the appointments or not. The other members of the Cabinet are chosen from the Senate. The head of the Cabinet is called the Premier or Prime Minister. and he is for the time practically the ruler of Canada. He is the leader of his party in Parliament, and almost always is a member of the House of Commons. He may, however, be a member of the Senate instead; just as the Prime Minister of Great Britain may belong either to the House of Lords or the House of Commons. The members of the Cabinet are the heads of the departments of public service, and are known as the Ministers of Justice, Public Works, Finance, Militia, Railways and Canals, Agriculture, Trade and Commerce, Marine and

Fisheries, Interior, Customs, Inland Revenue, the Secretary of State, and the Postmaster-General. Sometimes the Premier holds no other office but that of President of the Council. In addition to the members named, there are sometimes members of the Government without portfolios.

When a government no longer commands the confidence of a majority of the House of Commons, it goes out of power, and a new government is formed from the members of the opposing party. The Governor-General may,

West Territories.

if he thinks fit, first order the election of a new House.

6. Canada Commercially and Industrially.

Canada is rapidly taking its place as one of

the nations in the number of its commer-

cial vessels, these vessels are not able to

vessels are engaged in carrying Canadian pro-

ducts to the United Kingdom and bringing

culture, including grain production, fruit grow-

The principal industries of Canada are Agri-

carry all the Canadian trade.

back foreign goods to Canada.

the great producing countries of the world. Although Canada ranksfifth a mong



Many British

In almost every other inhabited part of the Dominion, however, wheat is grown in large quantities. It is a staple farm product of

Nova Scotia, Quebec, and Prince Edward Island. In New Brunswick it is grown for home consumption. Wheat farming in Manitoba and the North-West Territories is conducted on an immense scale, sometimes by the aid of steam ploughs, and usually with the inest agricultural machinery, which reduces the cost of production, and makes up for the cost of getting the wheat to far markets.

Among the chief wheat regions in Canada are the

following :--- Ontario between Lake Huron and Lakes

Erie and Ontario, and eastward to the Ottawa, the Prov-

ince of Manitoba, and the southern part of the North-

The bulk of the wheat trade of Canada is conducted by a few large firms, whose warchouses or elevators are built at many stations in Manitoba and the North-West Territories, and in the railway towns and lake ports of Ontario.

Wheat-flour milling is an important Canadian industry, and the product finds a ready market not only throughout the Dominion, but in Great Britain, China, Japan and Australia.

> Stock and Dairy Products.—Cattle are not native to any part of America, but they now thrive in almost every part of Canada where there is good grass land. In

ing, stock raising, dairying, and other work connected with the cultivation of the soil, Lumbering, Mining, Fishing, the Fur Trade, and Manufacturing.



Threshing in Manifoba.

7. Agriculture.

Agriculture holds the first place among Canadian industries.

Grain-growing is the chief department of agricultural

work. All the most useful grains can be grown in Canada, but certain parts of our country are especially suited to the growth of wheat. The wheat of Manitcha and the North-West takes a leading place in the British market. Wheat grown at Fort Chipewyan, in latitude 58, took a prize at the Centennial Exhibition.



Plowing in Manitoba.

76

UDS

every province of the Dominion there are great numbers of cattle, while in the western territories are to be found immense cattle ranches, where thousands of them are owned by one "rancher," as the big cattle farmers are called. Every year great numbers of these cattle are sent to eastern cities, or exported to supply the markets of Great Britain and other countries. region. The area in orchards is not less than 320,000 acres. The number of apple-trees of bearing age, if planted in a row twenty-five feet apart, would reach around the world. In the Niagara peninsula, and along the shores of the western part of Lake Erie, peaches are grown very successfully. Grapes are also grown in large quantities, the number of bearing vines being estimated

Horses, sheep, and pigs are among the leading products of Canada, and the exports of these are yearly increasing. Oving to the care exercised by our farmers in breeding and faitening their hogs, Canadian bacon has a high reputation all the world over. The shipping of poultry and eggs forms an important branch of our

agricultural industries.

Butter, cheese, and milk are known as dairy products. Ontario ranks first among dairy provinces; but milk, butter and cheese are valuable products in almost every part of the Dominion.

Nothing shows more clearly the growth of Canadian trade in recent years than the rapid increase in the exports of butter and cheese. The high excellence of Canadian cheese is winning it a world-wide reputation. Canada took nearly all the prizes for cheese at the World's Fair in Chicago, 1893.

FORESTS

Fruit-Growing.—Small fruits are grown in abundance in nearly every province in Canada. Though the winter in some parts is too severe for the successful growth of the larger kinds, yet the fruit industry, as a whole, has become an important department of agriculture.

The Province of Ontario is an excellent fruit-growing

at three millions, with an annual product of about fifteen million pounds.

Nova Scotia also has important fruit industries. The Annapolis and Cornwallis

valleys are especially adapted by climate and situation for the growth of large fruits. Here the choicest varieties of apples, pears, plums, and cherries are produced in abundance. The quantity of apples exported from Nova Scotia, in 1896, was about 500,000 barrels.

During 1896 more than two million barrels of apples were exported from Montreal. Most of them were sent to Great Britain. None of the other provinces compete with Ontario and Nova Scotia in the fruit trade. New Brunswick, however, produces excellent small fruits. British Columbia grows good fruits, and will doubtless become a fruit exporter, and the Island of Montreal is famous for its apples, pears, and plums.

8. The Lumber Trade.

Canada is one of the chief lumber producing countries of the world. Wo produce in vast quantities all the varieties used in the building of houses, railroads, ships, and bridges, as well as those needed for carriagebuilding, tool handles,

carving, and decorative work.

Lumbering, or the production of timber of all kinds, is carried on chiefly in British Columbia, Ontario, Quebec, and New Brunswick. In Nova Scotia also it is an industry of some importance. The coniferous or conebearing trees, of which the white pine, spruce, larch, Douglas fir, cedar and hemlock, may be specially men-



Giant Cedar, B.C.

tioned, yield the greater part of the timber. Maple, beech, birch. walnut, butternut, hickory, ash, basswood, oak, elm, and other deciduous trees add their share. A large proportion of all the himber cut is exported as logs, or in some partially manufactured form, such as squared timber,

Saw Mill.

Circular Saw.


deals, boards, and Gang Saws. laths.

The chief forest regions of Canada are three in number:

(1) the western region extending from the Rocky Mountains to the Pacific Ocean; (2) the eastern region reaching from Ontario to the Atlantic, and (3) a sub-arctic tract situated north of the prairie lands of Manitoba and the North-West Territories. The forests of these districts are almost inexhaustible, under judicious forestry laws. Timber in its various forms makes up the greater part of the exports of New Brunswick, most of the output going to Great Britain. Spruce is the most important product of the New Brunswick forests, but white pine, birch, larch, maple, and cedar are abundant, and the gathering of hemlock bark for tanning purposes is a considerable industry.

Spruee logging, as it is called, is carried on chiefly in winter in New Brunswick. The inhabitants of the back settlements are occupied with farming in the aummer, but in winter they go to the woods. Through December, January, February, and March their axes are busy felling the spruce trees, and cutting them into logs, which their teams of horses drag to the banks of the nearest streams. In spring, when the melting snows turn these streams into torrents, the logs are carried down to the saw mills about the mouths of the chief rivers.

In Quebec the lumber trade stands next to agricul-



ture in importance. White and red pine, chiefly obtained on the tributaries of the Ottawa, are the most important woods, followed hy spruce, larch,

cedar, birch, maple and other woods. The lumbering operations are carried on as in New Brunswick.

In Ontario, as in Quebec, the lumbering industry stands next to agriculture in importance, and the forests are similar to those of Quebec.

In British Columbia lumbering is carried on for local purposes in the interior, but much more extensively on the coast, where there are large saw-mills cutting for

export. The most important tree is the Douglas fir, which frequently attains a height of from two to three hundred feet, with a diameter of from eight to ten feet. The western cedar is another valuable timber tree of British Columbia. Most of the lumber is exported to various places on the coast of the Pacific Ocean.

In cutting these huge trees of the Pacific Coast, the axe of the Eastern lumber woods proves insufficient, and the great cross-cut saw largely takes its place.

The export lumber and timber trade of Canada is about equally divided between shipments to Great Britain and the United States. The figures for the year ending June 30th, 1896, are :—

Exports to Great Britain.....\$12,187,000 Exports to United States.....\$13,528,000

A considerable part of the lumber reported as shipped to the United States is really sent through the United States to the countries of South America.

The Canadian forests yield many other trees of commercial importance. A valuable tauning substance is obtained from hem-

lock onk and other trees; and tar and resin, turpentine and other

oils, are produced from pine trees. Large quantities of timber are made into wood pulp for the manufacture of paper.

9. Coal.

Coal is dug from layers in the earth. These are called seams and have a wonderful history. Each of them is made up of the remains of a vast number of plants chiefly ferns and mosses. Coal beds are from a few inches to several feet in thickness.

Coal is used chiefly for fuel. It has several other uses, however. From coal we get coal-tar, paraflino oil, and many of our most beautiful dyes—such as mauve, magenta, violet, a number of useful drugs and chemieals, and what is still more curious, many of the finest essences used in flavoring sweets and making perfumes. Thus coal is seen to be a mineral of widely varied utility.



Coal Breaker,

DOMINION OF CANADA.

In Canada there are numerous coal-fields, some of them of very great importance. The most productive mines are found in Nova Scotia and British Columbia.

> In the latter the chief mines are in the south-eastern part and on Vancouver Island. Most of the coal is exported to California. In Nova Sectia

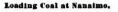
so they are crushed between neavy steel rollers in great buildings constructed for the purpose. Suc. a building is called a breaker. In the illustration on page 79 you will notice a number of boys seated at work. They are picking pieces of slate from the coal as it slides down a long trough or chute from the rollers.

10. Gold.

Gold and silver are called precious metals. Gold is one of the most valuable minerals found in the world, and the search for it has always called forth the spirit of adventure. It is found in a pure state, either distributed in veins of quartz rock, or in gravel beds formed by the action of water in slowly wearing down the quartz. It is also found

united with other metals.

When gold is found in veins, the quartz is crushed by heavy machinery called stamping mills, and the gold separated by a chemical process. When it is found in river-beds, it is usually in the form cf gold dust, and is separated from the sand and gravel by washing. The latter method



the principal coal-fields are those of Pictou and Cumberland counties and the eastern part of Cape Breton. The coal from these mines is shipped to the neighboring parts of the Dominion, and also to the New England States. In New Brunswick the coal seams are thin, and are worked only on a small scale for local purposes.

Quebee is at a disadvantage in containing no coal-fields, the coal required for manufacturing purposes being brought chiefly from Nova Scotia. The absence of coal-

fields in Ontario is compensated to some extent by the existence of petroleum, which is obtained in large quantities in the southwestern part of the Province,

The coal area of the North-West Territories is extensive, though the mines are as yet but little worked. Much of the North-West coal is of an inferior quality called lignite, which is useful for local purposes, but does not bear transportation well.

When hard coal or anthracite is taken from the mines much of it is in large lumps. These could not well be used in that shape,

No. 1 Shaft, Nanaimo Colliery.


is called "placer" mining.

In Canada there are numerous gold-fields. The most important of these are found in Nova Scotia, Ontario,



Hydraulic Mining.





A Smeltery.

and British Columbia. The most valuable district of all, commonly known as the Klondike, has been recently discovered in the Yukon district even within the Arctic circle.

In Nova Seotia the gold mines are in a bed of old slaty or quartzite rocks, situated on the Atlantic slope of the peninsula—the gold being obtained from quartz

which has to be mined and crushed. In this province the annual product since 1861 has averaged about \$350,000; and the whole amount of gold produced up to 1898 is over \$12,000,000.

What gold there is in Quebec is found on the Chaudiere river and its tributaries. But comparatively little work has been done on these mines—the whole product amounting to about \$2,000,000.

Gold was first found in Ontario about 1866, but up to 1896 the mines were little worked. The chief gold region is a strip of land about two hundred and fifty miles long, and about half as broad, lying to the west and north-west of Lake Superior. Gold has also been found in Hastings the year 1860 the output was over \$2,000,000. In 1863 it reached a little less than four million dollars. Within the past few years gold-bearing quartz has been discovered and mined in other sections of the province. Now the mines of the Kootenay, Boundary Creek and Cariboo districts are among the most valuable in the world.

The mines of the Yukon district are very vich. They are situated on the Klondiko stream and other tributaries of the Yukon river, some distance east of the boundary line between Canada and Alaska.

Dawson city, at the junction of the Klondike river with the Yukon, is the centre of the Yukon gold region. It has grown rapidly, and is a prosperous mining town. The climate is somewhat severo in winter, but warm in summer.

11. Other Minerals.

The mineral productions of Canada are of so varied a eharacter that it is impossible to deal with each one separately. Nearly all the minerals of value, and

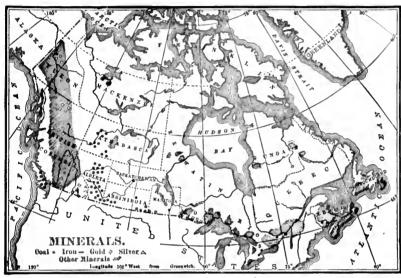


Nickel Mines, Sudbury, Ont.

county. In 1895 the output in Ontario was va!ued at \$50,000. In 1898 it was over

Gold mining on an extensive scale began in British Columbia in 1857. For a long time the chief source of gold was the Fraser river and its tributaries. In

\$400,000.



utility in manufactures, are found in Canada. In coal gold, silver and lead, as we have seen, and in nickel, iron, lime, petroleum, salt, copper and asbestos, the resources of Canada are all but inexhaustible. There are also deposits of platinum, manganese, phosphates, gypsum, antimony and plumbago, and of almost all the other important minerals.

Silver is found chiefly in the Provinces of Ontario and British Columbia. In Ontario the richest silver district is along the shore of Lake Superior. In British Columbia the Slocan district of West Kootenay has recently come into great prominence as a producer of silver and lead.

Nickel is found in the province of Ontario in the vicinity of Sudbury, Algoma district, in larger quantities than in any other part of the world. With the growing use of this metal in combination with steel as a protective armor for battle-ships, the Canadian mines must become very valuable. Canada can supply all the nickel used in the world.

Copper occurs in Canada in two forms, as the native metal, and in combination with sulphur. The latter variety, called copper pyrites, is found in many places. Of the former, the richest veins are found along the north-eastern shore of Lake Hur n, in the Sudbury district. The metal exists in large quantities along the shore of Lake Superior, as well as in various parts of British Columbia.

Petroleum is found in Ontario, Quebec, Nova Scotia, New Brunswick, and especially in the North - West Territories. where there are very large oil regions comparatively unexplored. In the Arctic wilderness of the Mackenzie Basin there are vast petroleum fields. The best known oil wells in Canada are in the county of Lambton. Ontario. The oil wells in

Lambton are from 350 to 500 feet deep. The quantity of refined oil produced in Canada in 1896 was about ten and a hulf million gallons.

The chief iron mines are in Nova Scotia, at Londonderry and Torbrook. There are large quantities of iron in Ontario in Hastings, Haliburton and Victoria counties. In Quebec the iron mines of Three Rivers



Phosphate and Mica Mining, Sliver Lake, Ont.



Fur Seals.

were discovered

and worked when New France was an infant colony.

There are rich and valuable deposits of antimony in New Brunswick, and the gypsum industry of Nova Seotia is of well-established importance.

12. The Fur Trade.

The fur trade has always occupied a prominent place

in Canadian history. In the early days of French rule in Canada the business was of great importance, and directly or indirectly furnished occupation to nearly all the inhabitants of New

France. Much of the exploration of the country wasdone by the adventurous and hardy fur-traders; and to them has always occupied a prominent place ory. In French the busit imporly or ind to bester Construction of the place to bester Construction of the place to be the placet to be the p

chiefly belongs the honor of opening up those great inland waterways, which have had so much to do with the later development of Canada. In Canada the fur trade is inseparably associated with the history of the Hudson's Bay Company. This great Company had its forts established all over the North-West up to the Arctic Circle, and on the Pacific const as well as in the Eastern

centres of population. For nearly two hundred years it practically ruled the north-western part of Canada. Soon after Confederation its hands and special powers were purchased by the Canadian Government,

and now it is simply a great trading corporation without political authority. It still holds posts in the North-West, and its ships come over every summer from London to gather the year's harvest of furs. The skins of chief commercial importance are those of the bear, badger, beaver, fox, mink, marten, muskrat, otter, raccoon, rabbit, wolf, and

wolverine. The annual sales of Cauadian furs in London amount to more than a million dollars.

13. Fisheries.

Of the world's great fisheries, those of Canada are the greatest and the most varied. The salt waters on the Pacific and Atlantic coasts, the vast and



DOMINION OF CANADA.



Fishing Fleet at the Month of the Fraser River, B.C.

countless fresh water lakes, and the many rivers which make Canada a network of waterways, all teem with fish of commercial value. The importance of the inland and sea fisheries has rapidly increased during the last half century. In 1850 their annual value did not exceed \$150,000. In 1859 the value had risen to \$1,407,000 --over nine times as much as in 1850. Ten years later it amounted to nearly \$5,000,000. This rapid increase has continued until now the annual value of the fisheries amounts to about \$21,000,000. An army of fishermen over 70,000 in number, possessing boats, nets and fishing gear, valued at \$10,000,000, is now engaged in this trade.

Of the many fishing enterprises earried on in Canada, the salmon, lobster, and oyster industries are perhaps the most remarkable and interesting. Nine or ten million salmon are annually canned in British Columbia; while every year from eighty to one hundred

million lobsters are packed in the factories of the Eastern Provinces. Of oysters, from 50,000 to 70,000 barrels are taken each year along the Atlantic coast. The cod, mackerel, white fish, lake trout, and herring fisheries are hardly less important. There are fourteen governmental fish-breeding establishments in Canada, devoted to the hatching of fish-spawn and the stocking of waters with young fish.

The fisheries are an object of incessant care to the Government, which protects them by armed cruisers and strict laws. weighted at the bottom by lead. The fish in their enforts to pass through are caught by the gills and held 'fast.

14. Manufactures.

Canada has made rapid development as a manufac turing country. Most of the common articles and .nachines we use, from matches, pins, boots, and clothing to agricultural implements, engines, and mill-machinery, are now made in our own country. The money invested in manufacturing in Canada amounts to about four hundred million dollars, and more than one hundred million dollars are paid every year in wages to those who work in Canadian factories and workshops.

Canada has such vast resources of raw material that she has already begun to export largely not only the natural products of the farm, the forest, and the mine, but manufactured goods also.



Rat Portage, Ont.

Very many different methods are employed for the capture of fish. The most common are the "pound - nets," otherwise known as weirs or fish-traps, and the "drift nets." The former are constructed with what is called a "leader," which turns the fish from their course and heads them into a staked enclosure. or trap, out of which they are unable to find their way. The driftnets hang like a long wall in the water, suspended by floats and

DOMINION OF CANADA.

One of the most interesting and distinctive manufactures carried on in Canada is the preparation of woodpulp, used in the making of paper. When we think of all the books in the world, of the millions of newspapers printed every day, and of the thousands of tons of wrapping paper used every year by merchants, we shall readily understand that the making of paper must be an industry of immense importance.

To obtain this the wood is cut into small chips, then boiled with lime and acid, and afterwards pressed like the ground pulp. The chemical pulp is much the more valuable, and is used in the manufacture of paper of superior quality, such as you find in the better class of books. There were upwards of forty pulp mills in Canada in 1898.

The output of Canadian pulp-mills is about 200,000

tons per year. The value of the material ranges from about \$15 a ton for the ground-pulp to two or three times that sum for the chemical pulp. On account of the superior qualities of the Canadian spruce,—the best for the purpose in the world,—there is no reason why, with the employment of ample capital and the introduction of the most modern machinery, Canada should not lead the world in the wood-pulp industry.

> At present the greatest producer of wood-pulp is Norway. It supplies over sixty per cent. of the amount shipped into the United Kingdom.

> Besides its use in the manufacture of paper, wood-pulp is capable

Sault Ste. Marie Pulp and Puper Co.

In times past rags, which were bleached, soaked, and ground into pulp, were the chief material used in the manufacture of paper. It would be quite impossible now-




a-days to get enough rags for this purpose Paper-makers are therefore compelled to seek other materials, actiong which are straw, the fibre of various plants, and vood-pulp. Of these, by far the most widely used, is wood-pulp.

In the northern part of Ontario, in Quebec, and in the Maritime Provinces there are vast areas of spruce forest. This wood makes excellent pulp for the manufacture of paper. Most

of the paper used in the United Kingdom is made of the wood of the spruce tree.

Wood-pulp is of two varieties. One is called the "mechanical" or "ground-pulp," and is obtained by simply grinding up the spruce logs in water to a pulpy mass, and afterwards pressing this mass till it is dry enough to handle conveniently for shipment to the paper mills. The other variety is called the "chemical pulp."



Grinder Room.

of being employed for a great variety of purposes. Already it is manufactured into pails, tubs, barrels, doors and sashes, and it is thought that before long it will be used in producing imitations of rosewood and mahogany, in making car wheels, and even in constructing railway carriages and steamships.

Canada exports large quantities of agricultural machinery to Europe, Australia, and South America.

1

15. Railways.

The growth and development of Canadian railways has been most rapid. The first Canadian railway was begun in 1832, and ran from La Prairie on the St. Lawrence to St. Johns on the Richelieu. In 1897 Canada had one hundred and thirty railroads, with over sixteen thousand miles of railway in operation, and this mileage is yearly increasing. In the matter of railway mileage this young country already ranks seventh among the nations of the world. Thirty years ago there was not a mile of railroad in Canada, west of the Province of Ontario. Now the great railway systems form a net-

7

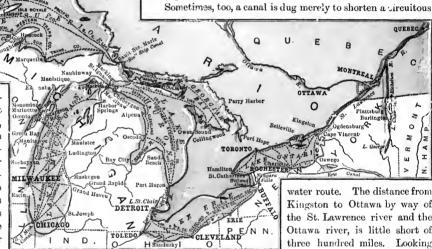
between East and West. At both terminals it is strongly fortified.

16. Canals.

Look at a map of Ontario and you will find that Lake Eric is connected with Lake Ontario by the Niagara river. But this river is barred by the great cataract of Niagara, rendering it useless for navigation. To overcome this difficulty, and to open an unbroken waterway, the Welland canal was dug between these two lakes. The St. Lawrence river also, the great waterway of Canada, is obstructed at certain points by rapids up which boats or vessels cannot pass. These barriers are overcome by canals at Lachine, Beauharnois,

and Cornwall, deep enough to admit vessels of fourteen feet draught.

work of lines touching every important commercial centre, and reaching from Balifax on the Atfantic to Vancouver and New Westmiuster on the Pacific. As soon as any tract of land is discovered to be rich in minerals, or well fitted to agriculture, steps are



Waterways of the Great Lakes.

Kingston to Ottawa by way of the St. Lawrence river and the Ottawa river, is little short of three hundred miles. Looking again at the map of Ontario you will notice a canal which, begin-

taken to provide it with railway facilities. In this way the growth of railways has gone on hand in hand with the general development of the country.

Of the numerous railway systems in Canada, the three most important are the Canadian Pacific railway, the Grand Trunk railway, and the Intercolonial railway.

By the building of the Canadian Pacific railway, finished in 1885, a trans-continental route has been established, and the vast fertile and mineral regions of Manitoba, the North-West Territories, and British Columbia, have been thrown open to settlers. This railway is of incalculable importance not only to Canada but to the Empire, forming as it does the great imperial highway

ning at Kingston, passes through the Counties of Frontenac, Leeds, and Grenville, and finally joins the Rideau river. This is the Rideau canal. By this route the distance from Kingston to Ottawa is shortened to one hundred and twenty-six miles, of which only twenty-nine miles had to be artificially constructed. The remaining ninety-seven miles are made up by the Rideau river, Rideau lake, and other connecting bodies of water.

The first Canadian canal built was that at Lachine. begun in 1821, to surmount the famous Lachine rapids. The largest Canadian canal,-that is the one giving passage to the largest ships, is the Sault Ste. Marie canal, between Lake Superior and Lake Huron. This has a depth of two sty-two feet, and a lock nine hundred feet long by sixty feet wide.

17. The Waterways of Canada

Canada contains the finest waterways in the world. The larger portion of fresh water on the globe is in our country. With only one trans-shipment freight may be carried more than two thousand miles from the Atlantic. Lakes and large rivers abound everywhere. The great lakes between Canada and the United States form by far the best inland system of water transportation to be found anywhere. The lakes of this system alone contain more than half the fresh water of the world.


Area and Population.

PROVINCES.	Area in 5q. Millet.	Population (1901).	CAPITAL.	Popiat'n (1901).
Ontario	220,000	2,167,978	Toronto	208,041
Quebec	344,000	1,620,974	Quebec	68,840
Brit. Columbia.	382,000	190,000	Victoria	20,816
New Brunswick	28,000	831,093	Fredericton	7,117
Nova Scotia	20,000	459,116	Halifax	40,832
Manitoba	74,600	246,464	Winnipeg	42,340
P. E. Island	2,000	103,258	Charlottetown	12,080
Territories and				
Districts2	.255.000	220.000		

Athabasca, 103,000 sq. mis.; Alberta, 105,000 sq. mis.; Saskatchewan, 107,000 sq. miles; Assinibola, 90,009 sq. mis., are under one government. Total population about 145,000; capital, Regina, population 2,616.

Analytical Review of Canada.

How long is it since Canada was discovered? Who inhabited Canada when it was discovered? How many Indians are now in Canada?



Mountain Creek Bridge, C.P.R., 1,500,000 ft. of Timber (as originally built).



"Kicking Horse" Canyon, C.P.R.

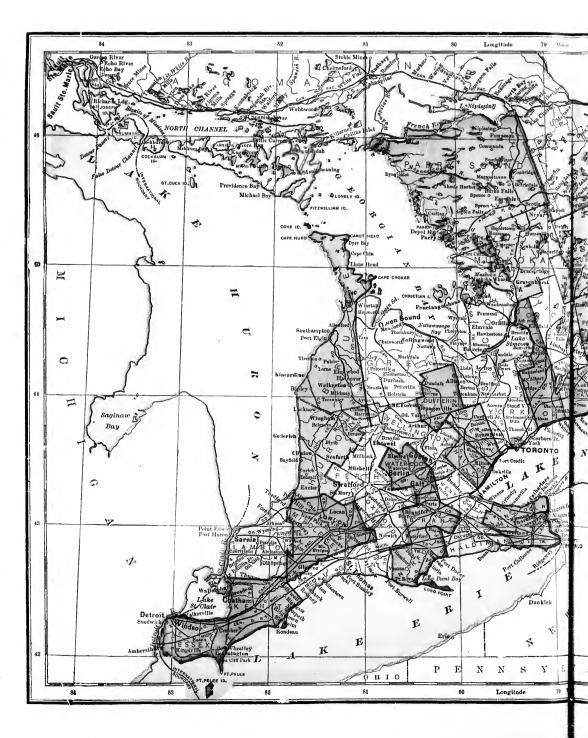
Compare the area of Canada and Europe; Canada and the United States. What European countries are smaller than Nova Scotia?

Draw a map of Canada with lines indicating the pelts of temperature in Canada. (*Payes 23 and 24.*) Why is the heat line so far north on the west coast? How does Canada compare with England in sunshiny days?

Who is at the head of the Government of Canada? What is meant by the Cabinet? Name the four factors in the Government of Canada. Who appoints the Governor-General? How is the Cabinet chosen? How is the Senate appointed? How are members of the House of Commons chosen? How does Canada rank compared with the rest of the world in number of her commercial vessels? What are the principal industries of Canada? Where is wheat chiefly grown in Canada? What other important departments of agriculture does Canada excel in ? Which are the leading fruit-growing provinces? What is the chief fruit exported? What country uses most of the Canadian fruit exported?

What are the leading kinds of wood produced in Canada? What is the largest Canadian tree? In what province does it grow? Describe the chief forest regions of Canada. What countries receive most Canadian lumber? What are the chief uses to which Canadian woods are applied?

Name the leading minerals found in Canada. In what prov ees is co: found in paying quantities? In which provinces are the largest coal mines? Which province produces most gold?





PROVINCE OF ONTARIO.

ONTARIO.

Map Studies.

Name the boundary lakes and rivers of Ontario. Of the rivers, which two are the largest? Where do they rise? Where do they empty? Name the Great Lakes. Which is



What islands in the Ottawa river belong to Quebec? With what lakes is Georgian Bay connected? Is it salt or fresh water? Name five of the largest inland lakes of Ontario.

What are the two

lowing places? (Take

each place separately.)


Toronto, Hamilton,

Ottawa, London,

Kingston, Guelph,

Belleville, Peterboro',

St. Catharines. Brant-



Parliament Buildings, Toronto.

the largest? Describe an all-water route from Lake Superior to Montreal. Describe two all-water routes from Kingston to Ottawa.

How is Lake Erie connected with Lake

Ontario? Is Niagara river suitable for navigation? Why? How is the difficulty overcome?

What is the largest island in lake Huron? Name three others in this lake. Name two islands in Lake Superior. ford, St. Thomas, Stratford, Chatham, Sarnia. Name the chief rivers of Ontario that flow into Georgian Bay; Lake Huron; Lake Erie; LakeOntario; the Ottawa River.

Draw a map of Ontario with the leading rivers, and

90



Niagara Falls,

mark the highest parts of the province after studying its watersheds.

What counties are drained by the Severn? The Maitland? The Thames? The Grand? The Trent?

In what latitude is the most southern part of Ontario?

What is the longitude of the most easterly part of Ontario? Of the most westerly?

Name the counties, with their county towns, bordering on Lake Ontario; on Ceorgian Bay; on Lake Erie; on the Ottawa River; on Lake Huron; on the St. Lawrence River; on the Bay of Quinte; on Lake Simcoe; in the interior of Ontario.

Where is Manitoulir Island?

What waters are connected by the Rideau canal? By the Welland canal? What cities or towns at the ends of these canals?

Physical Features.—The northern and northwestern part of Ontario is hilly and rocky, with many lakes, formed by the ice-flow during the glacial period. The southern portion, near the great lakes, is chiefly level and very fertile. Climate.—The climate of Ontario varies greatly in the different localities. Along the shore of Lake Erie and in the Niagara district, on account of the modifying influence of the Great Lakes, neither the heat of summer nor the cold of winter is excessive. Here peaches, grapes, and many other varieties of fruit grow in abundance. In the central district greater extremes in temperature are observed; while in the northern sections of the province, though the summers are warm and bright, the winter seasons are long and severe. Everywhere, however, the elimate is healthy and invigorating.

Government.—The government of Ontaric consists of a Lieutenant-Governor appointed by the Dominion Government, an Executive Council, and a Legislative Assembly elected by the people.

Agriculture.—Of the various industries carried on in the Province of Ontario, agriculture is the most important. The soil, the elimate, and the splendid means of transportation both by rail and water largely account for this. Wheat, barley, oats, peas, hay and potatoes are grown in large quantities. Stockraising and dairy-farming are leading de-

partments of agricultural work. Fruits of many varievies are produced in abundance, especially in the Erie and Niagara districts.


Lumbering.— The lumber industry is very important. Ontario has millions of acres of unsurpassed timber lands. These lands are, for the most part, confined to the northern districts, and are among the most valuable resources of the province. White pine and spruce are the trees of greatest value.



Niagara Gorge.

Manufactures.—Among the important products of Ontario's factories are machinery of all kinds, cotton and woollen goods, furniture, musical instruments, boots

and shoes, to bacco, wood-pulp, and paper. Much of this output is consumed in Canada, but there are very important exports of manufactured products to



Cotton Mills, Cornwall.

other countries. Agricultured machinery, musical instruments, and furniture, are sent to Europe, South America, South Africa, and Australia.

Mining.—The mineral areas of Ontario are widely seattered throughout the province. Gold is found in con-

siderable quantities near the Lake of the Woods and in the Rainy River district, and to a lesser extent in Hastings county and other places. Copper and nickel are found in abundance in Sudbury district; valuable iron ores to the north of Lake Huron, and in Victoria, Hastings, and Lanark counties; salt and petroleum in the western peninsula; and natural gas in the Lake Erie region.

F thing.—Though Ontario is an inland province, she has a great fishing industry. Her fresh-water fisheries are the greatest of their kind in the world, and give annual employment to over three thousand men. The most important fish in her waters are white fish, salmon trout, bass, pickerel, and sturgeon.

Cities in Ontario.

⁺ Toronto is the capital of the Province, and is the second city in size in the Dominion. It has a good harbor,

behind the shelter of a low is 'und. It possesses fine parks and many handsome public buildings. The manufactured products of Toronto are of a most varied character. Agricultural implements, engines, mill machinery of all kinds, bicycles, furniture, musical instruments, and carpets, are 'the leading manufactures.

Ottawa is the se-

cond largest of the cities of Ontario, and the seat of the Domin.on Government. The Parlia.rent buildings, superbly situated on a high bluff overlooking the Ottawa river, are noted for their architectural beauty. The saw-mills and pulp mills along the river,—from which they derive their power,—provide work for a great number of men.

Hamilton is beautifully situated on a bay at the head of Lake Ontario. It is the third city in the Province. It is a progressive city, and has manufactures of considerable value, among which machinery, farm implements, stoves, boots and shoes, cotton and woollen goods, and pig iron are the most important.



Petrolea, Ont.

PROVINCE OF ONTARIO.



Ollawa.

London is the chief city of the western peniusula of the Province. It is surrounded by a splendid farming district from which it derives much of its importance. It is in the centre of a very large district, and does a wholesale trade with the

surrounding towns. It manufactures agricultural implements, machinery, boots and shoes, furniture, and railway cars and engines, and has large oil refinerics.

Kingston is the oldest city in the province, and was originally a fortified post established as a defence against the Iroquois. It ranks next to Quebee and Halifax for military strength, and is the seat of Queen's University and the Royal Military College. The chief manufactures are railway locomotives and cars.

Brantford is an important railway centre. Its manufactures consist chiefly of agricultural implements,

machinery, and cloth, both woollen and cotton.

Stratford is a railway centre, and is in the best dairy district of Ontario. It manufactures agricultural implements and furniture.

Windsor is an important railway terminus, and is the centre of a fertile district, noted for its fruit.

St. Thomas is a busy railway centre. The Michigan Central railway has large shops here.

Guelph is in the heart of a fine agri-

cultural district. Besides doing a large trade in farm produce, it is also noted as a cattle market. Pianos and organs, engines, and agricultural implements are some of the most important manufactured products.

Belleville is a charming city, and manufactures harge quantities of lumber and agricultural implements. It is a distributing centre for the large farming and

mining country north of it.

St. Catharines is near the entrance to the Welland canal from Lako Ontario. It has large nurseries,

flour mills, and paper mills. It manufactures

edge tools, and is sur-

rounded by a fine fruit

Chatham is both

a railway and shipping

centre. It manufac-

tures engines and agri-

cultural implements.

district.



Ridcau Falls.

HOME EXERCISES—Make a list of the cities of Ontario, with the names of the rivers or other waters on which they are situated, and the leading railroads that run through or into them.

Draw a map of Ontario and mark on it only the cities and railways running into them. Draw a map of Ontario with its chief rivers. Draw a map of Ontario showing the counties and county towns.

Examine the locations of the cities of Ontario on the map and write the reasons you can give to prove that they are situated where large cities should be found.



C. P. R. Grala Elevators at Fort William.

PROVINCE OF ONTARIO.

17,963

16.618

12,153

11.496

11,485 9,959

9,946


9.117

9,068

Cities of Ontario.

Population, 1901. on

Terento	208,041	Kingston
Ottawa	59,928	Brantford
Hamilton	\$2,634	Windsor
London	37,983	Guelph
		St. Thomas



Normal College, Hamilton.

Chief Towns of Ontario.

Primitation 1901.

repuasi	
Peterborough . 11,239	Fort William 3,633
Berlin 9,747	Perth 3,588
Brockville 8,940	Waterloo, 3,537
Woodstock 3,833	Gananoque 3,526
Owen Sound 3,776	St. Mary's 3,384
Sarnia 3,176	Paris 3,229
Gult 7,866	Port Arthur 8,214
Sault Ste. Marie 7,169	Midland 3,171
Lindsay 7,003	Dundas 3.173
Cornwall 6,704	Renfrew 3,153
Toronto Junet'n 6,091	Napanee 3,143
Barrie 5,949	Almonte 3,023
Collingwood 5,755	Prescott 3,019
Rat Portage 5,202	Walkerton 2,971
Pembroke 5,156	Strathroy 2,933
Smith's Falls 5,155	Parry Sound 2,884
Orillin 4,907	Wallaceburg 2,763
Ingersoll 4,573	Brampton 2,748
Oshawa 4,394	Bowmanville 2,731
Niagara Falls 4,244	Listowel 2,693
Cobourg 4,239	Simeoe 2.627
Trenton 4,217	Clinton 2,517
Port Hope 4,188	North Bay 2,531
Goderich 1 158	Orangeville 2,511
Hawkesbury 4,150	Lenmington 2,451
Amprior 4,152	Penetanguishene 2,422
Petrolea 4,139	Seaforth 2,247
Carleton Place. 4,059	Whitby 2,110
Picton 3,698	Kincardine 2,077

Locate the above towns that are not county towns. Note,-There are in Ontario 13 cities, and 100 towns.




The St. Clair Tunnel.

Ports of Ontario.

- LAKE SUPERIOR :- Michipicoton, Nipigon, Fort William, Port Arthur.
- GEORGIAN BAY :- Parry Sound, Maganetawan, Midland, Penetanguishene, Collingwood, Meaford, Owen Sound, Wiarton (Col, by Bay).


LAKE HURON :- Sarnia, Bayfield, Goderich, Kincardine, Elgin, Southampton, Bruce Mines, Little Current, Manitowaning.

- LAKE ERIE :-- Rondeau, Stanley, Burwell, Ryerse, Rowan, Dover, Maitland, Port Colborne,
- LAKE ONTARIO AND BAY OF QUINTE :--- Niagara, Dalhousie, Hamilton, Oakville, Credit, Toronto, Liverpool, Whitby, Oshawa, Bowmanville (Darlington), Port Hope, Presqu'Isle (Brighton), Trenton, Belleville, Deseronto (Mill Point), Napanee, Picton, Kingston.
- ST. LAWRENCE :- Gananoque, Brockville, Preseott, Dickinson's Landing, Cornwall.



Kingston.

QUEBEC.



Map Studies.

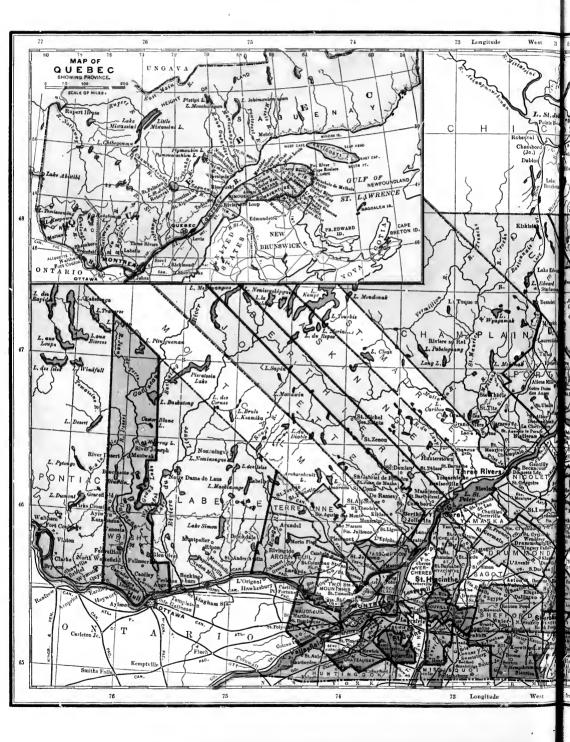
What rivers form the northern boundary of Quebec? What is the western boundary? The eastern boundary? The southern?

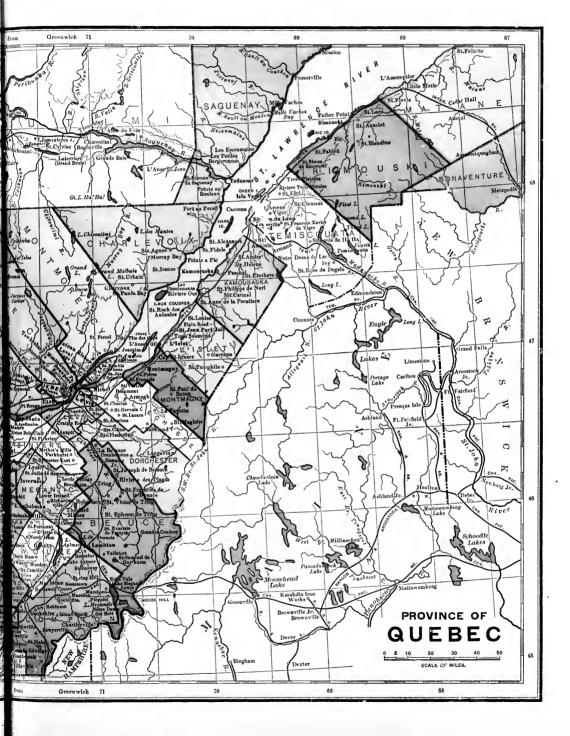
What river separates Quebec into two divisions? Where does it rise? Into what gulf does it empty?

St. Louis Gate.

Name six tributaries flowing into it from the north and four from the south. What is the largest island in this river? What island is at its mouth?

What large lake is there north of the St. Lawrence River? How is it drained? Name three lake expan-





sions of the St. Lawrence. Name three lakes south of the St. Lawrence. How are they drained ?

What mountain range traverses the northern section of Quebee? In what direction does it run? How does it compare in extent and average height with the Rocky Mountain Highland of British Colambia?

Give the exact location of Quebec, Three Rivers, and Montreal. What other cities are there in Quebec?

Trace the Grand Trunk, Intereolonial, and Canadian Pacific railways in Quebee. What railways run into Quebec City? Name those that run into Montreal ..

What is the most easterly county in Quebee?

Which of the United States lie immediately to the south of Quebec ?

What bay lies between Quebec and New Brunswick? What large river flows into this bay at its head-waters?

Physical Features.—Between the St. Lawrence and the range of the Laurentides, in the north, the surface is level and fairly fertile. Beyond the Laurentides there are many unsettled tracts of undulating lands. These are all well watered. There are also several extensive plateaus to the east of the Saguenay, extending as far as Labrador. In the south-west the surface is for the most part level and comprises many fine farming tracts. In the east and south-east the country is rugged and hilly. The Notre Dame Mountains in the Gaspé Peninsula form the eastern end of the Appalachian range.

> Government.-The Legislature of Quebec consists of the Lieutenant-Governor of the Province, who is appointed by the Dominion Government; a Legislative Assembly chosen by popular election ; and a Legislative Council chosen by the Lieutenant-Governor-in-Council, that is, by the Provincial Government. Quebec and Nova Scotia are the only provinces that have two chambers



Maisonnenve's Monument.

.coast?

What provinces of Canada border on Quebec? What gulf washes its

uated?

What counties of Quebec lie west of the Ottawa River? What counties border on New Brunswick? What counties border on the St. Lawrence on its north side? On its south side? On the east side of the Ottawa?

What difference do you find between the counties north of the St. Lawrence and those south of it in regard to size ? Why is there a great difference in size ?

in the Legislature, an Assembly and a Legislative Council. Where are they sit-

Industries and Manufactures.

Agriculture .- Much the greater portion of the population of Quebec is engaged in agriculture, or in pursuits directly resulting from it. Oate and hay are the two most valuable crops, followed in order by potatoes, peas and beans, wheat, barley and buckwheat. Stock-raising and the production of butter and cheese are of increasing importance. Beet-raising is carried on in some parts for the manufacture of sugar. Large quantities of apples are raised, and nearly every farm has its own maple grove, for sugaring in springtime.

PROVINCE OF QUEBEC.

Lumbering.—The timber trade stands next to agriculture, and furnishes a large part of the exports of the province. White and red pine, spruce, larch, cedar, birch and maple are the most important woods. The regions of the St. Maurice, and the tributaries of the Ottawa are the chief lumbering centres. The export of pulpwood is largely increasing every year.

Fishing is carried on to a considerable extent along the shores of the Gulf of St. Lawrence. There are

famous fishing establishments on the Gaspé coast. Cod, salmon, mackerel, herring, halibut, and lobsters, are the chief varieties of fish that are caught. The river and inland fisheries are among tho finest in the world.

Minerals.—Quebec is at a serious disadvantage in having no coal fields. Of the minerals obtained the chief are asbestos, an incombustible fibrous substance

ible fibrous substance McGIII College, Montreal. used in making lampwicks and fire-proof fabries of various kinds; apatite or phosphate of lime, used as a fertilizer; and copper. Gold and silver are found in limited quantities. Slate, building stone, and marble of various kinds, are becoming important products. Thetford is the centre of the asbestos mining. Iron is manufactured in considerable quantities at Radnor and Drummondville.

Manufactures.—The manufacturing industries of Quebee are steadily increasing in importance, water-power being much used in the absence of cheap coal for steam purposes. The chief branches of manufacture engaged in are tanning leather, boot and shoe making, sugar refining, manufactures of iron, furs, hats, cottons, woollens and india rubber. Most of the products are for the Canadian market.

Cities and Chief Towns.

Quebec, a strongly fortified city, is the capital of the province. It stands on the lake-like expansion of the St. Lawrence at the confluence of the St. Charles with that river. It consists of a *lower town*, where the more important trading houses and factories are to be found; and an *upper town*, built on the intersecting plateau above. In population the city is the second in the province. Besides having important commercial interests as a shipping port, it is the leading centre of the Canadian boot and shoe trade. The attractive scenery in its vicinity and its historic associations make it a favorite resect for tourists.

Montreal has a splendid location on an island of the

same name, situated in the St. Lawrence river where the Ottawa flows into it. It is the largest city in the Dominion. In wealth and commercial importance, as well as in size, it takes first rank among Canadian

Interior of Notre Dame Cathedral, Montreal,

cities. The manufactures of Montreal are varied and extensive. Hardware, boots and shoes, clothing, cottons, woollens, fur goods and sugar are the most important. It is here also that the principal car shops of both the Canadian Pacific and Grand Trunk railways are located. In the early days of Canada's history



Montreal, founded by Maisonneuve as an outpost against the Iroquois, wielded a vast influence because of its favorable position for the control of the fur trade. Its commercial supremacy is largely due to its unrivalled situation at the head of deep water navigation on Canada's great waterway. Its registered tonnage in 1898 was 88,976. The suburbs of Montreal, including St. Henri and Westmount, are becoming populous adjuncts to the city.

Hull, opposite the city of Ottawa, on the Ottawa

River, is noted for its timber trade and extensive manufacture of matches, paper and woodenware.

Sherbrooke, situated on the St. Francis River, has large manufacturing industries, chiefly in the making of woollen goods and machinery.

Three Rivers, situated a little to the west of the triple mouths of the St. Maurice, has an important timber trade.

St. Hyacinthe is a busy manufacturing city south of Montreal, on the Yamaska.


POPULATION OF CITIES AND TOWNS.

		Population, 19	01.		
Moutrea,	Three Rivers 10 St. Hyacinthe 9	0.73) Lachine 0.210 St. Johns	5.561 Chieoutimi 4.030 Magog	3,826 Coaticook	2,936 2,880 2,835 2,291
	Le	ecate the above cities	and towns.		

NEW BRUNSWICK.

Map Studies.

What province on the north of New Brunswick? Name the waters between this province and Quebec. What large body of water on the east? What large island on the east? Between it and New Brunswick what water? Name



City Square and Normal School, Fredericton.

the province south of New Brunswick. Between these two provinces what large body of water ? How is New Brunswick bounded on the west? What joins New Bronswick and Nova Scotia? Name the counties of this province that have coast line. Name those counties that have no coast line. How many counties has New

Brunswick? What natural outlet during summer for the products of the inland counties? Name the chief river basin in each of the counties having coast line. Name the principal tributaries of the St.

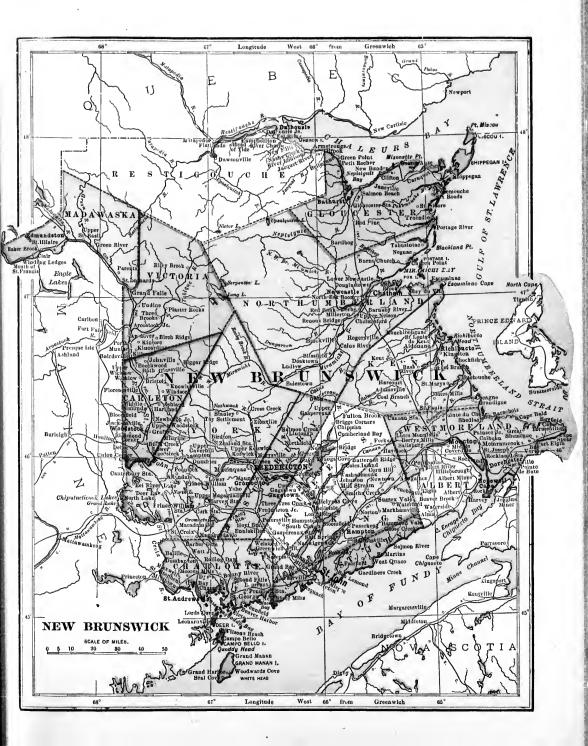


John. What is a river hasin? Name and locate the capital of New Brunswick. Locate the seat of Municipal Government for each county. What is meant by Municipal Government? Name and locate three of the largest lakes of New Brunswick. Locate the important islands of New Brunswick, also the

Sathedral, Fredericton.

Between what parallels of latitude is New capes. Brunswick? Between what meridians of longitude? What is the area and population of New Brunswick?

Trace the course of the Canadian Pacific railway and its branches in the province, also Intercolonial railway, the Canada Eastern railway, the Central railway, the Shore line, the New Brunswick and P.E. Island railway.





General View of St. John, N.B.

Surface.

The surface of New Brunswick is gently undulating and covered with valuable forests. No part of its surface rises to any very great height.

In the north-western sections are several ranges of hills from 1,000 to 2,000 feet in height, being an extension of the Appalachian system. In the southwest are similar ranges.

The rivers are numerous and afford excellent inland communication. No other country possesses, within the same area, so many beautiful lakes.

Rivers.

The St. John River rises in Maine, flows towards the north-east, then to the south-east, and after a course of 450 miles, empties its waters into the Bay of Fundy. It is navigable for, large steamers to Fredericton, and for smaller ones to Woodstock, and during high water to Grand Falls, nearly 225 miles from the sea.

The St. John receives on the left bank, St. Francis, Madawaska, Grand, Tobique, Nashwaak, Jomseg, Washademoak, Belleisle, and the Kennebecasis; on the right, the Aroostook and Oromocto.

The upper parts of the St. John Basin are heavily wooded, and vast quantities of lumber are floated down its waters. In spring part of the valley is overflowed, covering its far-reaching meadows with a rich sediment. About 225 miles from its mouth are the Grand Falls, where the waters rush down into P. rocky gorge from a height of 74 feet. These falls rank with the finest on the continent, attracting visitors from all parts. The river owes its name to Champlain and De Monts, who first visited it on the day of St. John the Baptist, June 24th, 1604.

The Miramichi rises in two main branches, the northwest and southwest, which unite a few miles above Newcastle, and after a course of about 220 miles, empties into the Gulf of S2. Lawrence.

It is navigable for large vessels to Newcastle. Much of the basin of the Miramichi is still

unexplored; but the lumbermen are yearly penetrating further into its valuable forests. It is one of the far-famed salmon rivers of New Brunswick.

The Restigouche River forms part of the boundary between Quebec and New Brunswick, From Dalhousie to

Metapedia it is noted for its beautiful scenery, and measures about four miles across. It is the most noted trout and salmon stream in the world, its salmon averaging about twenty-two pounds.

The other important river basins are the Petitcodiac, noted for its great tides and "Tidal Bore," and the St. Croix, forming the boundary between New Brunswick and Maine.

Islands.

1

The largest islands belonging to New Brunswick are Miscou and Shippegan in Gloucester County, Grand Manan at the mouth of the Bay of Fundy, and Deer Island and Campo-Bello in Passamaquoddy Bay. The last named island attracts large numbers of summer visitors, and is well provided with hotel accommodation.

Coast Waters.

The Bay of Chaleur on the north, the Gulf of St. Lawrence, Northumberland Strait and Bay Verte on the east, the Bay of Fundy and Passamaquoddy Bay on the south, abound in fish of almost every kind.

Towns.

St. John, the largest city, and the commercial centre of New Brunswick, is situated at the mouth of the St. John river. It has a population of about 41,000. The city lies on both sides of the harbor. Adjoining St. John, on the west, is the pretty suburb of Fairville. A suspension bridge connects Fairville with St. John East. Just north is a fine cantilever railway brid ,o, and immediately beneath these bridges are the celebrated "Reversible Falls" of the St. John river.

St. John contains numerous saw-mills and factories, large pulp mills and foundries. [¬]ts chief buildings are its schools, custom house, post-office, hospital, Provincial lunatic asylum and grain elevators.

St. John has a fine harbor, open for navigation all the year round, and is the only harbor on the Atlantic coast north of Baltimore that is never obstructed by ice. This city is rapidly becoming the winter port of Canada, because through it is the shortest available route between Montreal and Liverpool.

In tonnage, St. John ranks fourth in the British empire. It is finely situated as a distributing centre, having quick rail and steamship communication with all the Maritime Provinces. St. John was nearly destroyed by fire June 20th, 1877, but quickly recovered from the disaster.

The real founders of this city were the United Empire Loyalists, who landed May 18th, 1783. The following year New Brunswick was made a separate province, and the first legislature met at St. John, then Parr Town, Jan. 3rd, 1786. Sc. John was incorporated May 18th, 1785, the oldest incorporated city in Canada.

Fredericton, situated on the right bank of the St. John, about eighty-four miles from its mouth, is the capital of New Brunswick. Its streets are broad, and shaded by beautiful elms. Here are the Parliament Buildings, Provincial University, Normal School, and Infantry School.

Fredericton is not only a beautiful city, but a stirring business centre of about 7,000. It possesses first-class railway and steamship communication with all parts of the Province.

This city, formerly St. Anne's Point, was founded about 1740, and received its present name about 1785, becoming the capital of the Province 1/38.

Moncton, situated on the Petitcodiac, is an important railway centre, with manufactures of iron castings, leather, cotton, woollen goods, sugar and flour. One of its most interesting features is the "Bore," or "Tidal Wave," of the Petitcodiac river, which empties into the Bay of Fundy. The difference between high and low tide at this point, is from thirty to forty feet.

Moncton is growing rapidly, having at present a population of about 10,000.

St. Stephen, one of the prettiest towns of New Brunswick, is situated at the head of navigation on the St. Croix.

It is the centre of important lumber interests and has a population of about 3,000. Joining it on the north is Milltown, with over 2,000 inhabitants.

These twin towns are important centres of candy, cotton and soap manufactures.

St. Andrews, beautifully situated on a small peninsula between the St. Croix and Passamaquoddy Bay, is a popular summer resort.

Woodstock, having a population of about 3,000, is situated on the right bank of the St. John, in the centre of a fine agricultural district. It has important wool, grain and lumber mills.

Newcastle, population 2,500, six miles fart' r up the Miramichi, on the left bank, is at the head if deep water navigation. It carries on a large lumber trade.

Chatham, population about 2,000, situated on the right bank of the Miramichi, has an excellent harbor, a large lumber trade, and several important manufactories.

Sackville, is the home of Mount Allison University and Colleges. Near it are the Tantramar marshes.

Memramcook is the seat of a Roman Catholic University. The Penitentiary for the Maritime Provinces is at Dorchester. Marysville, on the Nashwaak, about two miles from Fredericton, is a centre of the lumber industry, and contains the largest cotton factory in





Dalhousie, Camp-

bellton, Bathurst, Richibueto,

Shediae, Sussex, Hillsboro',

and Gagetown, are important towns, in the midst of magni-

ficent natural seenery, and

rapidly becoming favorite

resorts for tourists.

four and a half million dollars, while the boats, vessels, and nets employed in the fisheries are valued at ϵ^{1} , 700,000. Cod, mackerel, shad, lobsters, herring, and haddock, form the chief part of the catch. The salmon and oysters of the Gulf Coast, and smelts of the Miramiehi, have a wide reputation. Extensive oyster beds are found on the eastern coast. Lobsters are plentiful.

Laws for the protection of fish and game are rigidly enforced.



Logging Scenes on the Miramichi.

Edmunston, in the County of Madawaska, about 265 miles from the mouth of the St. John river, is a town of considerable importance.

Soil and Products.—The soil, especially along the courses of the rivers, is very fertile. The uplands are a light loam, generally free from stone, and under good cultivation yield bountiful crops. Westmoreland, Kings, Queens, Sunbury and Carleton counties contain some of the finest agricultural tracts in the world.

All kinds of vegetables may be grown in great abundance. The hardier fruits, as apples, plums, cherries, currants, strawberries, etc., under intelligent and well-directed labor, yiel. highly profitable returns.

In many sections the uplands are well adapted for sheep-raising.

Few countries in the world are so well wooded as New Brunswick. Her forests of hard and soft woods are exceedingly valuable.

Animals.—Moose, caribou and deer roam through the forests. Wild ducks, geese and partridge are abundant. The streams abound in smelt, trout, salmon and other fish. The fox, bear, mink and musk-rat are found in great numbers.

The fisheries of New Brunswick are of great value. The annual value of these fisheries is about Minerals.—The mineral resources of New Brunswick are very important, and the Government is taking active steps for their development. At the head of Grand Lake is a valuable coal deposit. Graphite has been found to some extent in St. John County. In Albert are very extensive beds of pure white gypsum. Bituminous shale and Albertite are also found. On the Tobique are profitable deposits of gypsum, of reddish and chocolate colors. The granite quarries of

this province are of great value. The product of the red granite quarries of St. George has a rich, reddish color when polished. Limestone of most excellent quality is abundant in New Brunswick, and is largely quarried at St. John. Antimony is found at Lake George, in York County. Manganese is found in large quantities in Kings. New Brunswick is rich in quarries of freestone. Salt, iron and sulphur springs are found in different parts of the province.



Grindstones, French Fort Quarries, Newcastle, N.B.

Canada.

Climeto.—The climate of New Brunswick is healthful. It is less endicet to extremes than that of Ontario or Quebec. In ter, the atmosphere is not as dry as it is farther north.

Summer and autumn are exceedingly pleasant, and vegetation is very rapid.

Industries.—The chief industries are farm...ig, fishing, lumbering, mining and manufacturing.

The people of New Brunswick are making rapid advancement in agriculture through the adoption of schools for dairying, poultry and stock-raising.

The great lumber trade is still one of the first industries, giving constant employment to great numbers of men. Many are engaged in fishing. The Government keeps the lakes and streams well stocked with the best varieties. An ever-increasing number of the people find employment in the cotton and woollen mills, the boot and shoe factories, the foundries, sugar refinories, pulp mills and tanneries. Shipping and commerce engage the attention of a large portion of the population.

Communications.—New Brunswick is well supplied with first-class communication with all parts of Canada, the United States, and the great trading centres of the world.

Subsidized lines of steamers run from St. John to Liverpool, London, Manchester, Glasgow, Belfast and Dublin.

The chief railways are the following: The Intercolonial, belonging to the Federal Government, runs from St. John northerly through the entire length of the province, and connects it with all parts of Nova Scotia, Prince Edward Island, Quebec, Ontario and the West; the Canada Eastern, running in a north-casterly direction, connects Fredericton with Miramichi Bay; the Canadian Pacific, extending west from St. John, gives communication with Northern and Western Canada, and all parts of the United States.

There are several minor lines of railways.

Fine steamers ply upon all the chief rivers, as well as between St. John and Nova Scotia, and Shediae and Prince Edward Island.

Education.—New Brunswick has a nine system of free, non-sectarian public schools, consisting of primary, intermediate and secondary schools.

At Fredericton are the Normal School and Provincial University, supported by the Government. The chief denominational schools are Mount Allison University, maintained by the Methodists, and St. Joseph's College, belonging to the Roman Catholics.

Government.—The government of New Brunswick consists of the Lieutenant-Governor, appointed by the Federal Government, and a House of Assembly of 46 members, elected for four years. The Legislative Council was abolished in 1892.

History.—New Brunswick was first settled by the French, about the year 1605. Along with Nova Scotia and Prince Edward Island, it was included in the grant made to De Monts in 1603, under the name of Acadia, a name supposed by some to have been derived from a Miemac word, "ā k ă d ë," indicating "abundance." In 1713, however, the French tried to restrict this name to Nova Scotia, and New Brunswick did not become an undisputed part of the British Empire until the conclusion of the Treaty of Paris, in 1763.

The first permanent European settlement in New Brunswick was made between the years 1632-35. At this date, Charles La Tour, having received a grant of this part of Acadia, had built a fort on what is now the harbor of St. John, probably on the west side, opposite N :vy Island.

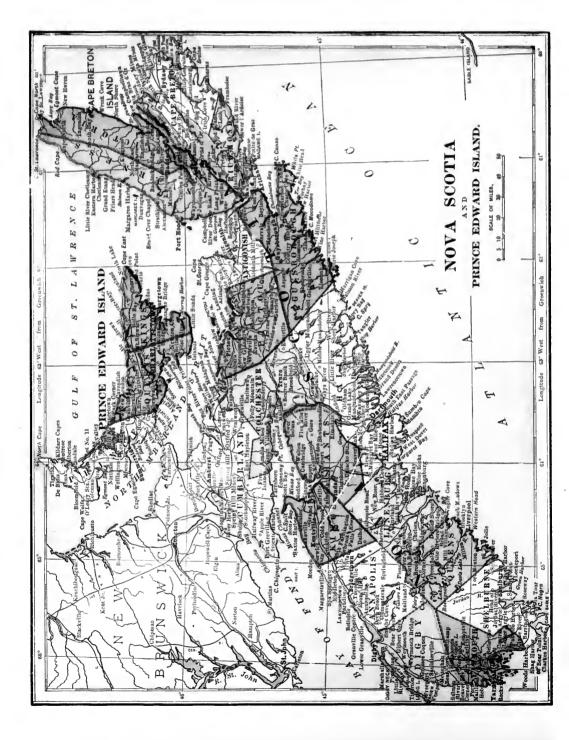
The first settlement attempted by the English was in 1763, when a few families from New England took possession of the country, about seventy miles from the mouth of the St. John. To this colony the name Maugerville was given.

A second English settlement was made in 1764, by a body of Scotch farmers and laborers. These made a home for themselves in the Miramichi and adjoining districts. On May 18th, 1783, a large body of United Empire Loyalists landed in the harbor of St. John, and formed a settlement known at first as Parr Town, from the name of the Governor of Nova Scotia at that time. In the following year, 1784, New Brunswick, which up to this time had formed part of Nova Scotia, was made a separate province, and placed under the administration of Governor Carlton. The first Legislature met at St. John, Jan. 3rd, 1786, but the seat of government was removed to Fredericton in 1788. New Brunswick remained a distinct province until 1867, when it united with Nova Scotia, Quebec and Ontario to form the Dominion of Canada.

CITIES AND CHIEF TOWNS OF NEW BRUNSWICK.

Population, 1901.

St. John	Newcastlo Sussex	2,652 2,507 2,289	Chatham Sackville	1,679 1,679	Shedlac	1.174	Shippegan	912 760 436
Locate the above cities and towns.								



NOVA SCOTIA.

Map Studies.

What name do you apply to a body of land as nearly surrounded by water as Nova Scotia? What island forms part of the province? How is it separated from the mainland?

What separates Nova Scotia from Prince Edward Island? Give all the boundaries of Nova Scotia.

Fundy; on Northumberland Strait; on the Atlantic. In what county is Halifax?

What railways do you find in Nova Scotia? What places does each railway connect ?

Are there any large rivers in Nova Scotia ? Why ?

Physical Features .- The west and north-west are

mountainous. The rest of the province is hilly, with very fertile valleys. The north end of Cape Breton is high and bold. The long coast-line is one of the most remarkable features of Nova Scotia. The coast is generally rocky.

Climate.-The climate is mild and healthful. The excellence of the climate is due to its being nearly surrounded by the ocean, and to the influence of the Gulf Stream,

Docks at Hallfax.

What mountains do you find in the province? Where are they located? What lake in the western part of Nova Scotia? What lake in Cape Breton?

What bay lies to the north-west of the province? Name the other bays along the

coast. Which are the two largest bays in the province ?


What cape is at the southern point of Nova Scotia? At the north-east corner of the mainland? At the northern point of Cape Breton?

What is the capital of the province? Where is it situated? What town is nearly opposite it? Locate the cities and towns in the list on page 108.

Name the counties in Cape Breton; on the Bay of



Public Gardens. Hallfax.



Population and Government.

The present province of Nova Scotia, called Acadia in early times, was the scene of the first permanent French settlement in North America. In 1713 Nova Scotia passed into the hands of the English.

Of the present population of the province, some trace their descent from the early French settlers, some are European immigrants of a later date, but many are. descendants of the old New England colonists and of the Jnited Empire Loyalists. The Government is the same in form as that of Quebec.

Industries.

Mining .- The mineral wealth of Nova Scotia is vast and varied. Coal is the most important product. It is found principally in Pictou and Cumberland counties,

and in the eastern part of Cape Breton. The Pictou coalfields are characterized by seams of great thickness, and have been worked for many years. The gold mines are situated chiefly along the Atlantic slope of the peninsula, the gold being obtained from quartz ore of a comparatively low grade.

Gypsum, iron, manganese, copper, building stone, and other minerals, are found in considerable quantities.

× Fishing-The fisheries of Nova Scotia are of very great importance. They afford occupation to nearly thirty thousand men, employing over 14,000 boats and vessels. The value of the fish obtained is about one-third of that of the whole Canadian product. The chief varieties are cod, mackerel, lobsters, herring, and haddock. Nova Scotia has a remarkably extensive coast-line, and fine harbors. These advantages account for her prominence in the fishing and shipping industries.

Agriculture.-The soil, especially in the valleys, is very productive, except near the coast. Hay, oats, and potatoes are the largest crops. Nova Scotia exports more apples than any other province, except Ontario. Many cattle are raised.

Chief Towns and Cities.

Halifax, the capital of the province, is its only c¹.v. It was founded in 1749, by the English government, as a means of securing the hold of England upon Acadia, It has a splendid harbor, open all the year round, and possesses one of the finest dry-docks in the world. It has an important shipping trade, doing a large business with the West Indies. It is one . " 'he most effectively fortified cities in Canada, and is occupied by a strong garrison of Imperial troops. It is also the chief station of the British North Atlantic Squadron. Halifax is the eastern terminus of the Intercolonial Railway.

Yarmouth, situated at the south-western extremity of the province, has a large shipping trade. Its registered tonnage in 1898 was 39,882. Its lumbering and

fishing industries are very extensive. Important steamship lines ply between Yarmouth and Bos-

Truto is the seat of the Provincial Normal School.

Windsor had a registered tonnage of 83,547 in 1898 ranking next to Montreal.

Pictou and New Glasgow. on

Grand Pré, N.S.

Northumberland strait, are very busy con..nercial towns. They are in the heart of the coal regions, and besides their mining industries they have large shipping interests and are rapidly developing their manufactures.

Sydney is the chief town of Cape Breton. It is noted for its coal trade.


Annapolis, on Annapolis basin, is the oldest town in Nova Scotia, and is full of historic interest. It was the Port Royal founded by Champlain ; but its name was changed when the English finally took possession of Acadia.

Liverpool and Lunenburg, situated on the Atlantic coast between Halifax and Yarmouth, are of importance as lumbering and fishing centres. They carry on a large trade with the West Indies.

Cities and Chief Towns of Nova Scotia.

Population, 1991.							
		Windsor 3,398					
Sydney 9,909	Dartmouth 4,806	Pictou 3,235					
Yarmouth 6,430	New Glasgow 4,447	Lunchburg 2.916					
Truro 5,993	Springhill 3,430	Livorpool 1,937					





PRINCE EDWARD ISLAND.

Map Studies.

What separates Prince Edward Island from New Brunswick ? What body of water lies to the north of the island ?

What bay is north of Princo Edward Island? What one on the east? Name three on the south-west.

What is the capital of the province? Where is it situated? Name three other important towns.

Name the counties of Prince Edward Island. In which county is the capital?

Draw a map of the island, and mark on it the railway and the most important towns on its route.

Fifteen of these named councillors are elected by property voters, and the other fifteen by the franchise voters.

Industries and Manufactures.

Agriculture, in its different branches, furnishes the chief occupation of the people. Wheat, oats, barley, potatoes and turnips are the principal crops. Much attention is paid to the raising of superlor breeds of horses, cattle, sheep and pigs.

Prince Edward Island fisheries are the hest in the Gulf of St. Lawrence. The total number of men engaged in the trade is about four thousand. Mackerel, cod,

> oysters and lobsters form the bulk of the product.

Manufactures are carried on only to a small extent for the supply of local markets.

Chief Towns.

Charlottetown, the capital and largest town, is situated on the south side of the island, at the

History .--Prince Edward Island was originally part of the French territories known as Acadia, and then bore the name of Isle St. Jean. It was given its present name about a hundred years ago in compliment to Prince Edward, Duke of Kent. father of Queen Victoria, who was at

mander of the forces at Halifax.

that time com-

Physical Features .- The province is undulating, but has only slight elevations. The long coast-line is its most striking feature.

Soil and Climate.-The soil is light but kindly, and the climate moderate and healthful.

People,---Most of the people are native born, the majority of them being of Scottish descent. Of the remainder, some are English, some are Irish, and still others descendants of the original French settlers.

Government,-There is but one "house," consisting of thirty members, styled "The Legislative Assembly."

Parliament Buildings, P.E.I.

mouth of a long inlet known as Hillsborough River. It has a splendid harbor, and does a thriving trade. It is the chief distributing centre for the whole province.

Summerside, on Bedeque bay, has an excellent harbor, and carries on a large trade with New Brunswick, just across the strait. The province is famous for its oysters, and Summerside is the centre of the oyster industry.

Cities and Towns of Prince Edward Island.

Population, 1901.

12,080 Summerside.... Charlottetown... 2.875Georgetown..... 1,123.



MANITOBA.



What is the name of he largest lake in Manitohy

the largest lake in Manitoba?

Parliament Buildings, Winnipeg. it from the south? What important tributa

What large river flows into it from the south? What important tributaries has this river? What river flows into the same lake from the worth-west? What other lakes are there in Manitoba?

Where is Winnipeg situated ? Portage la Prairie ? Brandon ?

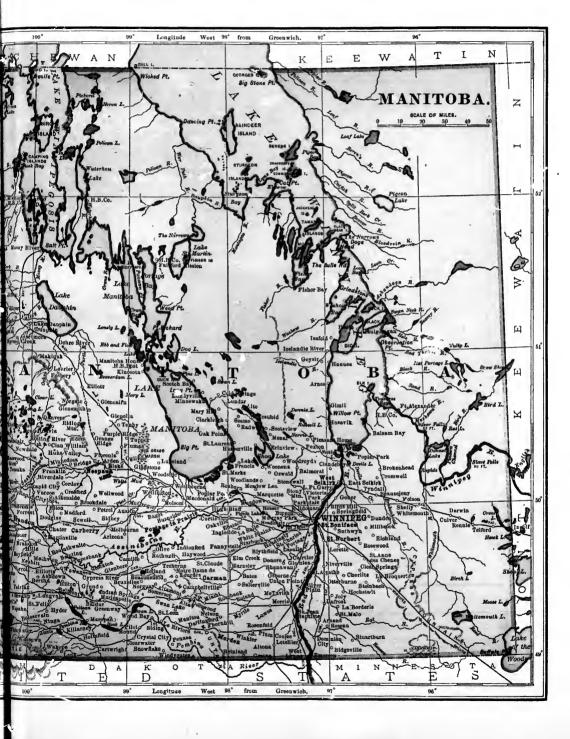
Locate on the map-Emerson, Rapid City, Minnedosa, Morris, Birtle, Carman, Deloraine, Stonewall, Carberry, Virden, Morden, Manitou.

Trace the railways in Manitoba and mark the most important towns on them. Name the railways that enter Winnipeg.

Why is the site of Winnipeg a good place for a great city ?

History.—In 1812 Lord Selkirk purchased from the Hudson's Bay Company a vast tract of land on the Red River, and settled thereon a band of Scotch and Irish pioneers. It was called Assiniboia, and was governed by the Hudson's Bay Company, from Fort Garry. When, after Confederation, the Dominion Government purchased the Nor-hwest from the Hudson's Bay Company, this district was erected into a new province





PROVINCE OF MANITOBA.

under the name of Manitoba (1870). Under the care of the Canadian government immigration flowed in rapidly, the city of Winnipeg rose suddenly at the junction of the Assiniboine with the Red River, and Manitoba grew in a few years to be an influential and prosperous province.

Size and Position.—Manitoba is the central one of the seven provinces of the Dominion of Canada. It is situated near the centre of the North American continent, being midway between the Atlantic and the Pacific oceans. It is called the "prairie province." It is larger than Wales, Ireland and Scotland combined, having an area of about 74,000 square miles.

Physical Features.—Manitoba consists chiefy of rich, level prairie land. There are elevated districts in the south-west, the west, the north, and especially the Occupations of the People.—The wealth of Manitoba lies in its fertile and easily tilled soil, so that agriculture is now, and always will be, the most important industry. In addition to wheat, oats, barley and potatoes, which are the principal field crops, the soil and climatic conditions are very favorable for the growth of flax and hemp. Much attention is given to stock-raising and dairy-farming.

The lakes of the province abound in fish, and the annual product of the fisheries is already considerable. The people give little thought, as yet, to manufactures. Lumbering is carried on to some extent in the northern and eastern sections, for the supply of local needs. The chief export of Manitoba is wheat.

Cities and Chief Towns. Winnipeg, situated at the junction of the Assini-

> boine and the Red River, is the capital of Manitoba, and the chief centre of distribution for all north-western Canada. It is the largest city in the province, and the most important as regards its literary, educational, and manufacturing interests. It is a great railway centre, and has fine means of communication by water.

north-eastern portion of the province. The northern and north-eastern parts have many lakes. The north-east is well supplied with timber.

Climate.—The summers are warm and very pleasant; the winters are severe. Owing to the dryness of the air, the low temperature in winter is not so severe inits



Winnipeg.

effects as in places where there is more moisture. The climate is healthful and invigorating.

Soil.—The soil of Manitoba is for the most part a rich deep mould or loam, especially adapted to wheatgrowing. Manitoba wheat is of the finest quality. Other grain, and root-crops, give astonishing yields on this inexhaustible soil, growing with wonderful luxuriance through the hot summer.

← People.—The population of the province came chiefly from Great Britain and eastern Canada. The French element is also strong. The remainder of the population is m de up of immigrants from various countries of northern and central Europe. There are interesting colonies from Russia and Iceland.

Government.—The Government is similar to that of Ontario, there being only one Chamber in the Legislature. From its situation it bids fair to be to the north-west what Montreal is to the east.

Brandon, on the main line of the C. P. R., one hundred and thirty-three miles west of Winnipeg, has great grain elevators, and does a large export trade in wheat.

Portage la Prairie is on the main line of the Canadian Pacific Railway, fifty-six miles west of Winnipeg. It is the centre of an important agricultural district and has fine flour mills.

Cities and Towns of Manitoba.

Population, 1901.

		Selkirk	
		St. Boniface	
Portage la Prairi-	3,901	Morden	1,522

112

BRITISH COLUMBIA.

Map Studies.

What mountain range separates British Columbia from Alberta? Name some of the highest peaks in this range. Name the mountain passes in the Rockies. What other mountain ranges are in the Province?

What large island form ; part of the Province? How is it separated from the mainland of the Province? How

Physical Features. - The province is chiefly mountainous. Between the great ranges are elevated table-lands. These table-lands are cut into narrow valleys by rapid rivers. The coast has many bays, somewhat like the fiords of Norway. The scenery of British Columbia is magnificent.

Climate. - The climate of British Columbia, as is

natural in so immense a territory, varies a great deal in the different districts. The mild winds from the Pacific moderate the climate along the coast, where all the crops of temperate countries may be grown. The southern part of the interior is dry, with very hot summers. Farther to the northwest, in the same region, between the Rocky Mountains and the Coast Range, the rainfall is

Victoria, B.G.

from the United States? What other islands lie along the Pacific Coast?

In what direction do the rivers of British Columbia flow ? Why ? Name three of the largest rivers. Are there any lakes ? Name them.

Draw a map and locate on it the chief rivers, and the leading cities and towns.

How do you account for the fact that these cities and towns are placed in their present positions?


Trace the railways of the Province.

Position and Size .- British Columbia is the most westerly province of Canada. It is about seven hundred miles long, extending from the 49th to the 60th parallel of latitude, and has an average width of about four hundred miles. It is the largest province of Canada.

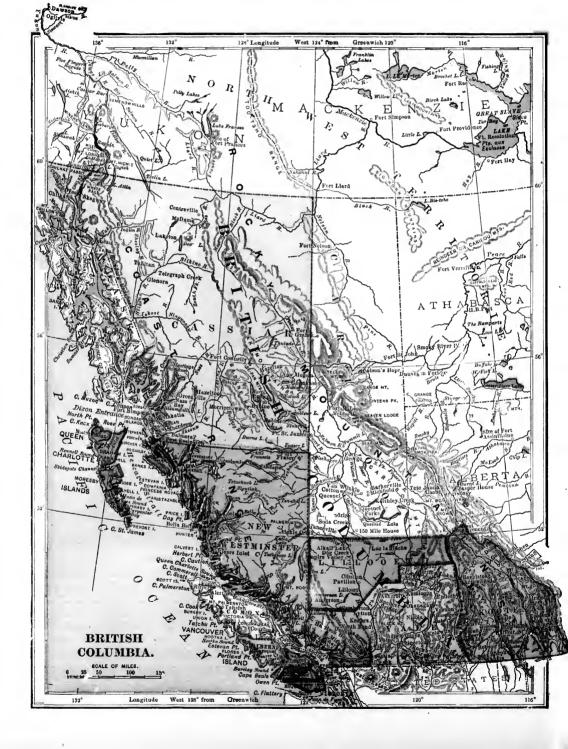
Parliament Buildings, Victoria.

much greater and the heat less excessive. Everywhere the western slopes of the mountain ranges are moist, the eastern ones dry. This is caused by the eastward flow of the air currents, which deposit their moisture in ascending the western sides of the mountains, and then descend on the opposite sides as dry winds. In the extreme north the climate is of sub-Arctic severity.

Government. - The Government consists of a Lieutenant-Governor and one Legislative Assembly, as in Ontario.







PROVINCE OF BRITISH COLUMBIA.

Vanconver. B.C.



herring, trout, and cod. Throughout the province there are numerous canneries, which annually ship millions of cans of salmon. The coast Indians are largely engaged in this industry.

Agriculture. - In the southern parts and along the Pacific are situated the most important

> agricultural districts, but there are large areas in the more northerly interior which will support a farming population. Agriculture is yearly engaging more and more attention throughout the province. Wheat, barley, oats and peas are the principal grain crops. Fruit is also grown to some extent, and is cer-

Water-front, Vancouver, B.C.

Resources.—In regard to both variety and volume, the resources of British Columbia are among the richest in Canada. The province has immense areas

of mineral wealth, forests of great extent and value, coast waters and streams abounding in fish, and many large districts well adapted for agriculture and grazing.

Mines.—The minerals of most importance are gold and coal. The gold mines are among the most valuable in the world. Immense quantities of gold have been obtained by washing gravel from the beds of the Fraser and its tributaries. Very rich mines are operated in the Kootenay, the largest of which are at Rossland, and in Cariboo, Omineca, and the Boundary Country. Very rich coal mines are found in the south-eastern part of the province, and at Vancouver. Valuable deposits of silver,

lead, and copper are also located in different parts of the province.

Lumber.—The most important forest tree is the Douglas fir, which on the coast frequently attains a height of from two to three hundred feet, with a diameter of from eight to ten feet. It is only one, however, of the many splendid trees which make the forests of British Columbia famous throughout the world. Lumbering is a great and growing industry along the coast.

Fisheries.—The abundance of fish in the waters of her rivers and coast supplies a large part of British Columbia's trade. Of these fish, the most valuable is the Salmon, which frequents the waters of the Fraser and Columbia in astonishing numbers. Other important varieties are halibut, sturgeon, tain to become an important crop owing to the suitability of the climate.

Cities and Chief Towns.

Victoria, the capital of British Columbia, has a situation of great beauty on a small but excellent harbor, at the south-eastern extremity of Vancouver Island. In early times it was a post of the Hudson's Bay Company, and was then called Fort Victoria. This city is one of the largest in the province, has numerous fine buildings, parks, and gardens, and is the centre of important business and shipping interests.



Ressland, B.C.

THE NORTH-WEST TERRITORIES.



"The Loop," in the Seikirks, B.C.

Vancouver, on Burrard Inlet, is the western terminus of the Canadian Pacific Railway. It is surrounded by a fertile country, and enjoys an exceptionally mild climate. It is the centre of the lumber trade of the province. Extensive iron, soap, and cement works are located here, in addition to a sugar refinery, and numerous factories for canning fish.

New Westminster was founded in 1858, during the Fraser river gold excitement. It is situated on the north bank of the river about fifteen miles from the mouth. The salmon trade and lumber business are its chief industries.

Nanaimo.—North of Victoria, and on the east coast of Vancouver Island, is situated the thriving town of Nanaimo, which dependlargely on its coal mines for its support.

Kamloops and Revelstoke are mining towns on the main line of the Canadian Pacific Railway, and Nelson, Rossland, Kaslo and Sandon are mining towns in Kootenay.

Cities and Chief Towns of British Columbia.

		Population, 190	L.		
Vaneouver	26,133	Nanaimo	6,130	Revelstoke	1,600
Victoria	20.816	Nelson	4,610	Kamloops	1,594
New Westminster.					
Rossland	6,164	Fernie	1,640	Greenwood	1,359

THE NORTH-WEST TERRITORIES.

The North-West Territories include all those parts of the Dominion, formerly included within Rupert's Land and the North-West Territory, known as the Provisional Districts of Ungava, Franklin, Mackenzie, Athabasca, Alberta, Saskatchewan and Assiniboia.

These North-West Territories are administered by a Lieutenant-Governor, aided and advised by an Executive Council. The Legislative Assembly for these Territories is composed of members elected from the Provisional Districts of Assiniboia, Saskatchewan and Alberta, representation therein not having been granted as yet to the remaining Districts. Regina is the capital.

Assiniboia, Alberta and Saskatchewan.

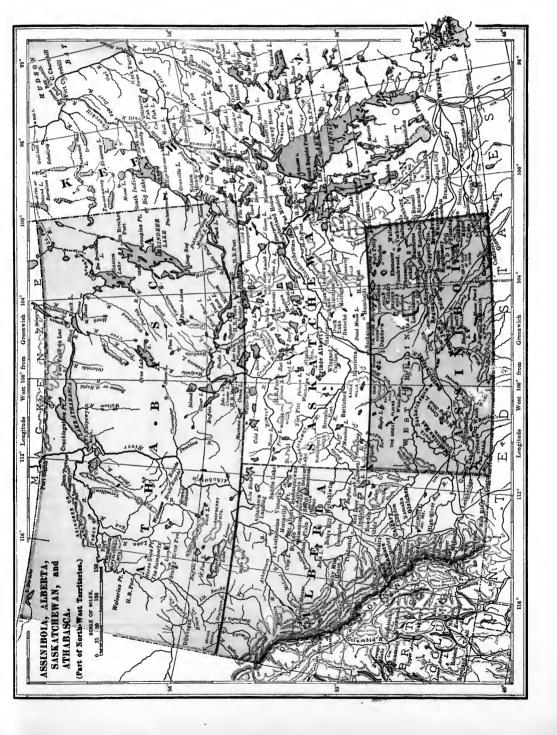
Position and Area.—These three Provisional Districts form part of the Great Central Plain of North America. They extend eastward from the summit of the Rocky Mountains to the western boundary of Manitoba and the Nelson River. From north to south they lie between the forty-ninth and fifty-fifth parallels of latitude.

The area of this region is about 303,000 square miles, made up as follows: Assiniboia, 90,000; Alberta, 106,-000; and Saskatchewan, 107,000 square miles. These Provisional Districts are, in area, about six times that of the Maritime provinces, two and a half times that of the British Isles, and one and two-fifths times that of Ontario.

Physical Features.—The greater portion of these Provisional Districts is a comparatively level plain lying on the eastern slope of the primary axis of the continent. This plain is divided into two distinct levels or *steppes*. Here and there low ranges of hills rise above the level of the prairie. Chief among the e are the Moose Mountains, Touchwood Hills, Cypress Hills, and Eagle Hills. Numerous shallow lakes are found in each of the Districts, but chiefly in Saskatchewan.

The prairie level nearest the Rocky Mountains extends eastward to the Missouri Côteau, an escarpment which runs in a north-westerly direction through Assiniboia, near Moose Jaw. It comprises the whole of Alberta and the western portions of Saskatchewan and Assiniboia. Near the mountains it is very diversified, being broken by the foot-hills, and by numerous deep ravines or *couldes*, which wind their way out into the open plain.

The other prairie level occupies the remaining portion of these Provisional Districts, and extend into Manitoba to the Riding, Pembina, and other ranges of hills. Its area is less extensive than that of the higher steppe, but its surface features are more uniform in character.





Banff National Park, N.W.T.

Drainage.—Their general slope from the summit of the Rocky Mountains is towards the head of Lake Winnipeg. The greater portion of the immense area of land lying within this region is drained by the Saskatchewan River and its many branches. In Northern Alberta a height of land separates the North Saskatchewan and Athabasca basins, and in Southern Alberta the Milk River Ridge divides the head waters of the Missouri from those of the South Saskatchewan. The eastern part of Assiniboia is drained by the Assiniboine River, which flows eastward through Manitoba to join the Red River on its way north to Lake Winnipeg. The surplus waters of this lake find an outlet to Hudson Bay through the Nelson River.

Soil and Climate.—The soil varies in character. In most localities it is a rich loam or clay loam, and where the climate is suitable, is especially adapted for agriculture. In southern Alberta and western Assiniboia, where the rainfall is occasionally insufficient, large areas are being brought under cultivation through the construction of irrigation ditches.

The climate is subject to extremes. In summer the days are long and warm, but the nights are cool. The rainfall, although not abundant, is usually sufficient. In winter, snow falls to a depth of from eighteen to twenty-four inches. In the eastern and northern portions it usually remains until the approach of spring. In Alberta and western Assiniboia the winter temperature is moderated by the warm Chinook winds. Throughout the whole year there is an abundance of sunshine and the air is always dry and healthful.

Productions and Occupations.—Assiniboia is adapted to grain growing in the eastern half, and to cattle raising in the west. Northern Alberta is a good country for mixed farming and dairying. Southern Alberta is one of the finest ranching countries in the world. The snow fall is light and the temperature is such that cattle and horses can live out of doors on the naturally dried hay all winter. The greater part of Saskatchewan is fertile and is suitable for mixed farm ing and ranching.

Coal is found in southern Assiniboia and in nearly all parts of Alberta, although in most places the beds are not very thick. Indications of the presence of petroleum are seen in many places in northern Alberta and Athabasca.

Lumbering on a limited scale is carried on in the valley of the North Saskatchewan and along several of the streams that issue from the mountains in Alberta.

Gold is found in the bed of the upper course of the Saskatchewan and neighboring streams, and has been successfully mined for years.

Imports and Exports.—The chief imports are farm machinery, clothing, groceries, fruits and lumber. The chief exports are grain, cattle, horses, hogs, sheep, coal and but⁴er.

The chief towns are Regina (the capital), Calgary, Edmonton, Lethbridge, Prince Albert, Moose Jaw, Medicine Hat, Moosomin, Macleod and Battleford.

NEWFOUNDLAND

Size.—Newfoundland is about twice as large as Nova Scotia, having an area of 42,000 square miles. Its greatest length is about four hundred miles, and its greatest width three hundred and twenty miles. It is shaped like a triangle, and has a very irregular coast line, with many harbors.

Soil and Climate.—The soil of the island, at least in the inhabited districts, is not very well adapted for agriculture, to which little attention has as yet been given. But long some of the rivers, and at the heads of bays and inlets, the hardier crops are successfully cultivated. On account of the Arctic current which brings down icebergs along the eastern coast, spring

is often delayed, and the change from winter to summer is very sudden. The climate of the western shore is much milder than that of the Atlantic coast.

Government.—The Governor is appointed by the King, and, like other provincial governors, he is assisted in his office by an Executive Council.

The Legislature is like that of Nova Scotia.

The People and their Industries.—The population of Newfoundland in 1898, including that of Labrador, was estimated to be 206,862. Around the chief towns farming is carried on for the local market. Barley, oats, potatoes and garden vegetables are the chief crops.

Though the island possesses some fine forest areas, lumbering is not yet largely developed. Of minerals, the most important is copper, and within the last few years Newfoundland has taken rank as the fifth in the list of copper-exporting countries. There are also silver and lead mines. Large quantities of iron are exported annually, and coal mines and oil wells are being developed. At present, however, the people of Newfoundland live mainly by the fisheries. By the census of 1891 there were 1,681 fishing vessels engaged in this industry, and 21,052 fishing boats. The principal varieties of fish caught are eod, herring, lobster and salmon. The cod fisheries are the most important in the world, and are carried on partly around the shores and partly on what are called the Grand Banks. These lie to the south and east of the island, and are in all over six hundred miles long by about two hundred in breadth. They form a wide submarine plateau, covered by a depth of water averaging about forty fathoms. Upon these banks fish of all kinds, and particularly cod, abound.

Next to the cod fisheries the seal fisheries are the most important. In the spring large fields of Arctic ice are brought down to the shores of Newfoundland

> by the Arctic current. To these floating ice - fields the scals resort in herds. The scaling ships push their way into these icefields and slaughter the scals. The annual capture reaches nearly half a million.

> The herring, lobster and salmon fisheries rank next in importance. A great part of the product of the large herring fish-

ery is sent to the United States in a frozen condition.

Cities and Chief Towns.

St. John's is the capital of the island and the seat of the Government of Newfoundland. It is situated on one of the best harbors in the world. This harbor is said to have been named by John Cabot. St. John's is the commercial centre of the island, and the chief place of export for the product of the fisheries.

Earbor Grace is the second town of Newfoundland, and is situated some distance north of St. John's, on the same peninsula. It has an extensive shipping and mercantile trade, and is the chief outfitting post for the Labrador fishery.

Hearts' Content is a town in Trinity Ba_j, and is the landing place of the Atlantic cable between Newfoundland and Ireland.



St. John's Harbor, Nfd.

UNITED STATES.



Coast near San Francist 9.

Coast of Maine.

THE UNITED STATES.

Norg.-The relief map of North America on page 54, and the key on page 55, should be consulted for answers to some of the following questions. Most of them may be answered from the map on page 121.

Map Studies.

What states are separated by the Delaware river? By Delaware bay? By Chesapeake bay? By the Potomae river? By the Savannah river?

Name the states along the gulf of Mexico. In which state is the delta of the Mississippi ? What two gulf states are separated by the Mississippi river ? What river flows between Texas and Mexico ?

Which states border on Lake Erie? On Lake Michigan? On Lake Superior?

Name the states along the north bank of the Ohio. On what lake does each of these states border? What states are on the south bank of the Ohio?

In what state does the Mississippi river rise i Name in order the states along the *left* bank of this river, Name those that lie along the *right* bank.

What states are crossed by the Missouri river? Between which does it flow? Across what states does the Arkansas river flow?

What states are crossed by the Rocky mountains? What states border on the Colorado river? Which are separated by the Columbia river? In what state is the Great Salt lake?

What states border on Mexico? On the Pacific ocean? On Canada?

Name the six New England states.

Write out a list of the United States, with their capitals. Bound the United States.

Which states border on the Atlantic ocean? Which of these states contain no part of the coastal plain?

What state in the New England highland has no seacoast? Where are the White mountains? The Green mountains?

Which of the Great Lakes border on New York? What lake is between that state and Vermont?

Name the river between Pennsylvania and New Jersey. Which states are on Delaware bay? On Chesapeake bay? The city of Washington is in the District of Columbia; on what river is it built?

Between what states does the Savannah river flow?

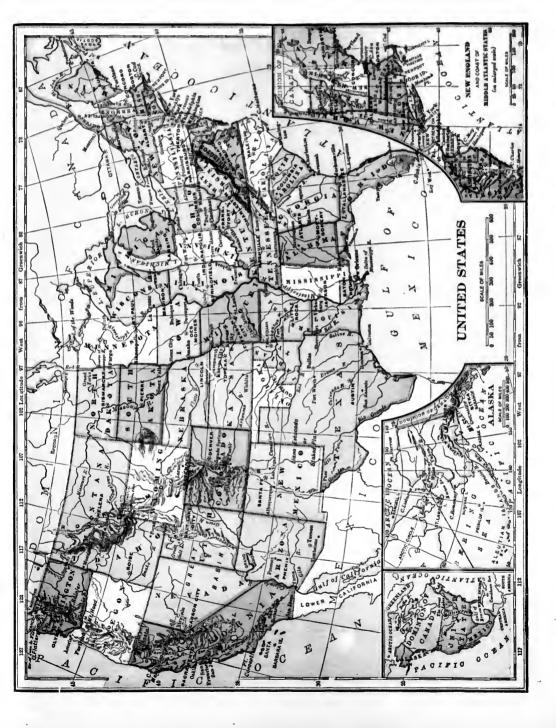
What states are crossed by the divide between the Atlantic and the Gulf coastal plains?

Between what states does the Ohio



Coast of Southern California.

Coast of Florida.



river flow? Which of these states are wholly or in part in the Alleghany plateau?

Which of the Great Lakes partly surround Michigan? Which states

are partly in the St. Lawrence basin and partly in the Mississippi basin?

Which states are partly in the prairies and partly in the Western plains?

Locate the following cities in the United States and try to decide from their location why they became great cities. Make a list of them with the

of them, with the states in which they are situated :

Cities	Population (1:00).	Citles.	Population (1900).
New York	3,437,202	Washington	278,718
Chicago	1,698,575	Newark	246,070
Philadelphia	1,293,697	Jersey City	206,433
St. Louis	575,238	Louisville	204,731
Boston	560,892	Minneapolis	202,718
Baltimore	508,957	Providence	175,597
Cleveland	381,768	Indianapolis	169,164
Buffalo	352,387	KansasCity, Mo	. 163,752
San Francisco.	342,782	St. Paul	163,065
Cincinnati	325,902	Rochester	162,608
Pittsburg	321,616	Denver	133,859
New Orleans	287,104	Allegheny	129,896
Detroit	285,704	Omaha	102,555
Milwaukee	285,315	Albany	. 94,151

Name the two states that are almost wholly in the great Basin region. What three states include the Columbia river region?

What states are crossed by the Cascade range? In which state is the Sierra Nevada?

Name two territories crossed by the Arkansas river? Which is the largest state in the United States ?

'What bodies of water partly surround Alaska? What country is on the east of that territory? Where are the Pribilof islands?

Name the leading cities of the United States on the Great Lakes.



1. Government of the United States.

The law-making, or *legisla*tive, department of the United

> States is known as Congress. It consists of two b o d i e s—th e Senate and the House of Representatives.

The representatives are chosen by the people. The senators are chosen by the law-making bodies, or *legadatures*, in the various

states. There are two senators from each state, but the representatives are chosen according to the number of people in each state. Senators are elected to serv ______, six years; representatives, for two years.

The head of the nation is called the *President*. He is elected to serve for four years, and his chief duty is to enforce or execute the laws. He is Commander-in-chief of the army and navy of the United States.

To aid in conducting the government, the President (with the approval of the Senate) appoints eight men who are known as members of the *Cabinet*. These officers superintend the foreign affairs, the money, the army, the navy, the home affairs, the law cases, the post offices, and the agricultural interests, of the nation.



Cotton Field.

The Supreme Court of the United States consists of a *Chief Justice* and eight Associate Justices appointed by the President, with the consent of the Senate, and holding office for life or during good behaviour.



Public Gardens, Boston.

The chief duty of the Supreme Court is to protect the rights of the people, according to the Constitution.

All powers that the states did not give to the nation under the Constitution, they reserved for them-

selves. There are now forty-five states, and each resembles a republic. Each has its constitution, its Senate and House of Representatives, its Supreme Court, its chief executive officer, called a *Governor*- as well as other officers. Some portions of the country do not belong to any state, but are known as *territorics*. Their governors and judges are appointed by the President, with the consent of the Senate, but the people of each territory elect their other

> officers. The Territories have also their own legislative bodies.

> There are now five territories, as follows:—Alaska, Arizona, Indian Territory, New Mexico, Oklahoma. From time to time, as the territories increase in

Water Front, New York.

population, they are admitted into the Union as states.

The city of Washington, with its suburb Georgetown, is on a tract of land set apart for the use of the government. This tract is known as the *District of Columbia*. It is neither a



A Scene in New Orleans.

state nor a territory, but is under the control of Congress.

2. Chief Products.

Cotton is the chief product of the states on the Gulf of Mexico, with Arkansas, South Carolina, and North Carolina. Some cotton is grown in Missouri and Tennessee. Fall River and Lowell make more cotton cloth than any other American cities.

Draw a small map of the United States, and color the states that produce cotton.

Wheat is grown in the states north of the cotton states in the eastern half of the United States, and small quantities are also grown on the Pacific Slope.


Indian Corn is grown in every state in the eastern half of the United States south of parallel 45, especially Kansas, Iowa, Illinois, Indiana, and Ohio.

Oats are grown in the corn states, omitting the cotton states.

Tobacco is grown largely in Tennessee, Kentucky,

New Jersey are the chief centres of the fruit trade of the United States. Apples are grown largely in the northern states from New England to Nebraska, as far north as Wisconsin, and in Kansas, Missouri, and northern Kentucky. Grapes are grown around Lake Erie, and the valleys of New York, and largely in California.

Animals-Hogs are raised in large numbers in all the corn-growing states west and south of New York, and beef-cattle in all the states east of the Rocky mourtains, between the cotton states and the 45th parallel. Washington, California, and the Rocky mountain valleys are good districts for cattle-raising. The best district



North Carolina, and Virginia. It is grown to a considerable extent in Missouri,

Maryland, Pennsylvania, New York, and southwestern New England.

Forests-The central portion of the United States is prairie land, on which there is very little timber. The states along the Great Lakes, all the Southern States east of Kansas, Oklahama Territory, and Texas, and all the Northern States east of Indiana, are well wooded. The Northern States on the Pacific, and the northern part of the Rocky Mountain Highlands have large forests. The best lumber regions are along Lake Superior, in the Southern States bordering on the Mississippi, in the Appalachian Highlands, and in northern New England.

Fruit-California, Florida, Maryland, Delaware, and

for dairy products in the United States is the portion of the northern states east of Nebraska. Sheep are raised in the dairying districts, California, Montana, New Mexico, and Texas. Fish are caught in nearly all waters around the United States, especially along the Northern coasts of the Atlantic and the Pacific.

Minorals-COAL is found in many states, especially in the Appalachian Highland, Illinois, Iowa, Missouri, Kansas and the Rocky Mountain States.

IRON is found in a range of states following the general direction of the Appalachian Highlands from Alabama to Vermont, and in some mines in Texas, Missouri, Minnesota, Colorado, Utah and Montana.

Petroleum is found in large quantities in Pennsylvania, West Virginia, and Ohio.

Gold and Silver are found in all the States of the Rocky Mountain Highland and the Pacific slope, especially in California, Colorado and Montana.

3. Principal Cities.


Washington is the Capital of the United States. It is noted for its beautiful private residences, and its magnificent national public buildings.

New York-In amount of foreign trade, London alone surpasses the port of New York. The great seaport at the mouth of the Hudson river carries on more than half the foreign trade of the United States.

The chief exports from New York are meats, cotton,

petroleum, wheat, and flour. Most of these are sent to Great Britain and other countries of western Europe.

New York's principal imports areeloth from England, Germany, and France ; coffee from Brazil and other parts of tropical America; cane sugar from the West Indies, and beet sugar from Germany; tin plate from England; rubber from Para : tea from China and



river. This

Japan. New York is the greatest manufacturing centre in America. The total value of the manufactures of this city is greater than that of all the articles of import into the United States.

Brooklyn, Long Island City, and many towns and villages have been annexed to New York, making the total number of people in the city about 3,500,000. The refining of sugar, and the roasting and grinding of coffee and spices are important industries in Brooklyn. It contains a United States navy yard and has dry docks and other facilities for ship-building. New York and Brooklyn are joined by the largest suspension bridge in the world.

Chicago is the greatest railroad centre and lake

port in the world. The city ranks first also as a meat. grain, and lumber market. No other city in the union makes as much furniture or as many farming implements. In the manufacture of iron, only Pittsburg surpasses Chicago.

In the value of its manufactures, Chicago ranks second among American cities. The various articles made or prepared for market in a single year in this great city are worth nearly as much as all the goods imported into the United States during the same length of time.

Philadelphia has a fine harbor on the tidal portion of the Delaware

> city is not far from rich mines of coal and iron ore. Philadelphia, therefore, exports coal, and manufactures great quantities of iron and steel goods.

Philadelphia now leads the world in making woollen carpets. Nearly all the new iron ships of the United States navy are built there.

The foreign trade of Philadelphia is about one-tenth as great as that of New York.

Boston, the chief trade centre of New England, now has a population of more than half a million,-about one-tenth of the people in this group of states. Boston owes its growth largely to the fact that here the railroads from the west reach the chief harbor on the New England coast. Among American cities Boston ranks second in foreign commerce. It has also a large domestic commerce.

St. Louis has a population about equal to that of Boston. The former city is the principal trade centre of the middle Mississippi valley, and is reached by railroads and rivers from nearly all parts. Many of the products of this fertile valley find a market in St. Louis; and this city sends out groceries, clothing, and agricultural implements.

No American city, except Minneapolis, surpasses St.

Louis in the production of flour. This great river port is near the Kentucky tobacco district, and ranks next to New York in the manufacture of tobacco goods.

Acat-packing is an important industry in St Louis.

San Francisco is the natural outlet for the products of the valley of California. More wheat is exported from this sea-port than from any other American city. It leads also in the refining of sigar.

San Francisco has a large inland trade in wheat, flour and fruits. The principal manufactures of the city are clothing, boots and shoes.

Among the imports are silk and tea from China and Japan, and sugar from Honolulu.

New Orleans has an excellent harbor on



the Mississippi river, and has grown to be the largest city in the Southern States. Though its important trade in foreign goods is not large, yet its foreign *export* trade surpasses that of every other city in the Union except New York. New Orleans sends yearly to Europe cotton valued at nearly \$100,000,000. This city has also a very large trade in sugar, rice and corn. New Orleans has had rapid growth in manufactures.

Cincinnati has about ten miles of waterfront on

the Ohio river, and fully a score of railroad lines enter this city. The chief manufactures of Cincinnati are clothing and liquors. Meat-packing is an important industry. Many kinds of iron goods are also made here.

Cleveland is within easy reach of the coalfields of Ohio and Pennsylvania; and the oil districts in the same states; of the iron mines of the Lake Superior region; of the soft-wood forests of Michigan, and the



hard-wood forests of Ohio.

With these advantages, Cleveland has become a leading city in iron and steel manufactures, in oil refining, in ship-building, and in other great industries. More petroleum is refined in Cleveland than in any other city of the Union.

Minneapolis.—The flour made yearly in Minneapolis could not be purchased by all the gold mined in the United States during the same length of time. No other city in the Union produces one-half as much flour.

More than one-fourth of Minnesota is covered with forests of white pine. 'The Mississippi river, above Minneapolis, is fed by many streams from the forest area, and this city has therefore become the leading lumber market in the Northwest.

St. Paul is a great railroad centre, and is at the head of steamboat navigation on the Mississippi. The principal industry of this city consists in gathering the products of the surrounding region, and in shipping supplies to the farming and lumbering districts.

Baltimore is on a fine harbor not far from the head of Chesapeake bay. The foreign commerce of this city is about equal to that of Philadelphia. Its bay supplies more oysters than are taken from any other equal area in the world.

Providence, the second city in size in New England, is at the head of Narragansett bay,—a partly drowned valley. This city has great woollen mills, and the largest jewellery factories in the United States.

Buffalo is a great railroad centre, and is the western terminus of the Erie Canal.

Kansas City, Mo., is one of the leading railroad cen

Denver is a supply city for mining districts in the Rocky mountains, and for cattle ranches on the Western plains. Few cities in the United States have had a more rapid growth than this state capital of Colorado.

Milwaukee is the second city in size on Lake Michigan. This port has an excellent harbor, and carries on an extensive lake commerce similar to that of Chicago.

Detroit has a fine harbor on the Detroit river. This city, like Chicago and Clevcland, is within easy reach of the lumber and iron regions. Detroit is noted for the manufacture of cars and iron goods.

New Haven is the largest railroad centre and port in Connecticut, and is the seat of Yale University. This

> city manufactures hardware and firearms.

Duluth is the eastern terminus of the Northern Pacific railroad, and is at the south-western end of Lake Superior. This city is the outlet of the wheat district in the Red River prairies.



tres in the Mississippi basin. This city, therefore, has an extensive trade with the surrounding agricultural districts. It is one of the greatest markets for farming implements in the country.

SHIPPING

Pittsburg's leading industry is the manufacture of iron and steel goods. Among these are locomotives, steel rails, car wheels, and armor plate for ships of war.

Excellent sand for glass-making is found in the upper Ohio valley, and Pittsburg is ramous for glassware.

This city has a large trade in soft coal and petroleum.

Indianapolis is the centre of trade of the rich farming and grazing districts of middle Indiana. Several lines of railroad meet in this city. They bring in grain and cattle, and carry back the various kinds of goods which are needed on the great farms. Meat-packing and flour-milling are leading industries in Indianapolis. Fall River and Lowell manufacture more cotton cloth than any other two cities in America. It would take three-fourths of all the gold mined yearly in the United States to pay for cotton goods made in Fall River alone.


Portland, the largest city in Maine, is on a fine harbor, and has a large coasting trade. In winter, when the St. Lawrence river is frozen over, Portland serves as a port for some of Canada's foreign trade.

Omaha is a large railroad centre and a shipping point for cattle and grain.

Charleston is the chief seaport of South Carolina. This city and Wilmington export more resin and turpentine than any other two ports in the world.

Salt Lake City is an important ran. rad centre.

MEXICO, CENTRAL AMERICA, AND THE WEST INDIES.



Central America. The small republics in Central America do not form a Union like

the states in

the United States or in Mexico. A large part of the foreign trade of Central America consists of coffee, bananas, rubber, and indigo.

British Honduras is a

British Crown Colony, and consists of a coast strip about one-fourth the size of New Brunswick. It is very valuable on account of the forests of mahogany and dyewoods, which are largely exported. The chief town, Belize, has a good harbor.

West Indies—The name West Indies is given to the group of islands which partly enclose the Gulf of Mexico and the Carribean sea. The products of these islands are similar to those of Mexico and Central America, but the most valuable are fruits, sugar, tobacco, and coffee. Cuba is a republic; Jamaica and the Bahama islands belong to Great Britain and Puerto Rico to the

4. Mexico, Central America, and the West Indies.

Mexico—About nine-tenths of the people of Mexico live in the uplands, where there is good farming and grazing land. Cattle-raising is a leading industry. Among the agricultural products are coffee, cotton, sugar cane, and tobacco.

Mexico has rich mines of silver and other minerals. The most valuable mines are in the region of the Sierra Madre. This country has few mills or factories. The chief manufacture is cotton cloth.

The leading exports from Mexico are silver, coffee, and cattle. The trade is carried on largely through the ports of Vera Cruz on the east, and Acapulco on the south.

Mexico, the capital and principal city of

United States. The island of Hayti comprises the two small republics of Hayti and Santo Domingo.

Two-thirds of the population of Cuba

the republic, has a population one and a half times that of Montreal.

MEXICO, CENTRAL AMERICA, AND THE WEST INDIES.



are of Spanish descent, but there are many Negroes. Havana, the capital and chief seaport, is one of the greatest sugar markets in the world.

The western half of the island of Hayti is settled chiefly by Negroes; the eastern half has a mixed population of Negroes and people of Spanish descent. The latter outnumber the former.

The island is divided into two states. The negro republic of Hayti occupies the western part. Port au Prince is the Capital. The Dominican republic occupies the eastern part. Its capital is Santo Domingo.

The British West Indies.—The British West Indian Islands are Jamaica, the Bahamas, and most of the Lesser Antilles. Jamaica is next in size to Cuba and Hayti. The scenery here almost equals that of the Rocky mountains at Banff. The climate in the mountains is healthy. Sugar, coffee, fruits and spice are the chief exports. Kingston is the chief commercial city. It has a fine harbor.

The Bahamas consist of about 20 inhabited islands and several thousand rocks. These are of coral formation. The trade in sponges is large. Coral, green turtles and salt are also exported. Nassau, the capital, is an important health resort.


The Leeward Islands are a group of nine princi-

pal islands under one government. St, John, the capital, is on Antigua.

The Windward Islands do not all belong to the British. The southern islands are grouped under a British govenor. Bridgetown, the capital, is on the island of Barbadoes.



129



SOUTH AMERICA.

South America is not so large as North America. Both these continents have the same general outline, narrowing towards the south.

The two lands resemble each other in their relief or surface forms. Each has a long western highland and also a great central plain, with lower eastern highlands.

The isthmus of Panama joins the two parts of America. Along this neck of land, the primary highland consists of a hilly ridge. Passes among the hills are only about three hundred feet above sea level.

This is thmus is only about thirty miles wide, and a man can walk across it in a day. A railway crosses from shore to shore. An attempt is being made to dig a ship canal through the is thmus.

East of the Andes, South America consists

chiefly of great plains covered with forests or grass.

The great plains are broken on the northeast by the highland of Guiana, and on the south-east by the highland of Brazil. These are much lower than the Andes.

The north and middle parts of South America are in the trade wind belts and therefore have frequent rains wherever these winds rise over the mountains. The equatorial rain belt also shifts north and south across the northern half of the continent.

The southern part of the continent reaches far into the cool belt, in the path of the stormy westerly winds.

The warm equatorial currents of the Atlantic, moving westward under the trade winds, divide on the eastern point of South America and sweep along the north-east and south-east coasts.

2. Map Studies.

What oceans border on South America ? Which part of the world ridge is in this continent ? Along which coast does it extend ?

In what direction is South America from North America? What isthmus unites these continents? What oceans lie east and west of both?

On which side of the equator is the greater part of South America? Over which part of this continent does the belt of equatorial rains shift north and south? Which part is in the belt of westerly winds?

In what direction does the Andes highland extend? Which coast does it follow? Which part of the highland looks the highest? The widest?

Compare the Andes highland and the Rocky Mountain highland as follows: Which is the higher? The longer? The wider? In what respects are they alike?

Where is the plateau of Bolivia? What lake is on this plateau?

Where is the highland of Brazil? Compare it with the Andes highland, in length; in width; in shape. Compare the Brazilian and Appalachian highlands in width and shape.

Where is the Guiana highland ? Is it larger or smaller than the highland of Brazil ?

On which side of the Andes is the great plain of South America? What highlands are on the northeast and the southeast?

Describe the course of the Amazon river. In which heat belt does the greater part of the Amazon basin lie?

Where is the La Plata river? Which river system drains the larger basin, the Amazon or the La Plata? To which river basin does the northwest slope of the Brazilian highland belong? The southwest slope? Which part of the central plain is drained by the Orinoco river? What highland partly separates the basin of the Orinoco from that of the Amazon?

Compare the central plains of North America and South America as follows: What large river system drains the southern part of each? The northern part? The north-central part?



Draw the general outline of South America,—using only three straight lines. State the general direction of each coast. Which is the longest?

Sketch the Pacific coast of all America. Which is the more regular, the west coast of North America or that of South America ?

Sketch the north coasts of both continents. Which of these coasts is the more irregular? Which is in the colder belt? Sketch the cast coast of all America. Compare the two parts.

Where is the Caribbean sea? Name a river flowing northward into the sea. Where is the San Francisco river?

Make a list of the countries of South America with their capitals.

Why is the climate of Quito pleasant, although it is at the equator?



3. The Andes Highland.

The Andes highland consists of a great mountain system, with many long and high valleys between its ranges. This highland extends about one-fifth of the way around the earth.

The west slope of the Andes is short and in most parts steep. East of this highland lie broad plains. In the valley of the Amazon are the *selvas*, or *forest* plains. Other parts of the plains are grass lands.

The southern portion of the

Andes has partly sunk beneath the sea. Many fine fiords now occupy deep valleys worn in the western slope. Ridges and peaks that the sea did not entirely cover, form a fringe of islands.

About half way between Cape Horn and the



Chimborazo.


sharp bend in the Pacific coast, the Andes chain is very high. Some of the peaks are more than four miles above the sea level, and are white with snow all the year.

West of this part of the Andes lies the long and narrow plain of middle Chile. The land near the sea is rugged but not very high. The plain is between this rough coast land and the Andes.

The plateau of Bolivia lies in the widest part of the Andes. It is the highest plateau in America, and is shut in both on the east and west by lofty ranges. The plateau of Bolivia averages about 12,000 feet in height.

On the plateau of Bolivia there is a large sheet of water, known as Lake Titicaca.

Titicaca is the largest lake in South America, and is the loftiest large body of water in the New World.



City of Panama.

Although high, the plateau of Bolivia is too near the equator to be very cold. Corn and potatoes grow around the lake, and cattle, alpacas, and llamas graze there. The mountains yield much silver ore.

North-west of Bolivia the plateau is neither so wide nor quite so high. In the Andes of Peru, the ranges on the east are separated by long and deep valleys in which many rivers flow to the lowlands. The rains of the trade winds are very heavy on this eastern mountain slope, which is therefore covered with dense forests.

For more than a thousand miles along the west slope of the middle Andes, there is a region known as the *rainless coast*. The desert of *Atacama*, at the southern end of the rainless coast, merges into the fertile plain of middle Chile. This desert is at the northern end of the country of Chile.



In the northern part of the Andes are many high and wide valleys, walled in by mountain ranges. Some of these valleys are covered with coarse wash from the mountains and are dry and barren. Others are coated with fine soil, largely made of weathered volcanic ash. One of the most noted of these high valleys is that of Quito, a little less than two miles above sea level.

The valley of Quito is in the midst of the most noted group of volcanos in the world. There may be seen cones so old that their sides are cut by streams, and cones smooth with recent flows of lava and showers of ashes.

Some of the volcances are very active. Cotopaxi, about twice as high as the plain of Quito, is the loftiest *active* volcano known. The summit of this great conc is buried in snow, and is often hidden by clouds. Another famous peak is Chimborazo. This giant cone is higher than Cotopaxi, but is not active.

Many earthquakes occur in this volcanic region. For this reason most of the houses are built low and flat. They are made chiefly of sun-dried bricks. During one



earth quake, about a century ago, forty thousand people are said to have been killed in Quito.

In the extreme north the Andes divide into three main ranges. The western range is not



The Condor.

very high, and it ends near the isthmus of Panama. The middle chain runs almost due north. The eastern range curves for some distance , along the northern coast.

The long valleys east and west of the middle chain are drained by the Magdalena river and its branches. The Magdalena river is the chief waterway in Columbia, and is navigable for many miles from the sea.

4. The Highland of Brazil.

The highland of Brazil is shaped like a tri-

angle, with one side lying along the east coast. The coastal part is the highest. As a whole, the highland of Brazil is only about one-sixth as high as that of the Andes, or about equal to the Appalachian highland.

> Long rivers flow northward and southward from about the middle of the highland of Brazil. This part of the highland is a plateau, not yet deeply cut by streams. Farther north and south, deep and wide

134



SOUTH AMERICA.

valleys have been worn in the plateau, leaving long ridges between them. Rapids and falls abound in most of the streams and make them unfit for waterways.

The coast of this highland region is not broken by long bays. The best harbor is that of Rio Janiero. It is deep and broad, and ranks among the finest in the world. Rocky reefs help to form harbors in some places along the coast of Brazil.

Towards the coast dense forests cover large areas in this highland. In the inland region, where the rainfall is lighter than it is near the coast, there are wide grassy plains known as the *campos*. Herds of cattle graze on the campos.

Many useful plants are raised on the highland,—chiefly in the rainy eastern part. Among these are coffee, sugar cane, cotton and cassava.

Rio Janiero is the greatest coffee market in the world-

5. The Guiana Highland.

On the northeast the great plain of South America is broken by the Guiana highland.



tains rising in high cliffs from wide valleys. One of these table mountains, near the central part of the highland, rises about a mile and a half above sea level, but most of the peaks are not half so high. This highland is reached by the equatorial rains and therefore has its wettest season during the hot months. In all seasons the highest portions are well watered, for the trade winds give out rain as they rise over the highland.

On the north of the Guiana highland lies a wooded coastal plain. Large swamps that extend along the

shore are the home of many alligators. The slope passes so gently under the sea that at low tide wide tracts of sand and mud are laid bare.

Much of the south slope, of the highland consists of rough hills and bare rocky val-



leys, for the winds from the sea give their rains mostly to the northern slopes.

6. The Selvas.

The slopes east of the crest of the Andes are mainly in three great river basins. The divides between these basins cross the highlands of Brazil and Guiana, and the lowlands farther inland.

The Amazon basin is between the other two. The highest parts of its

long slope are in the Andes. The lowest part are coastal swamps, more than two thousand miles east of the snowy peaks. The side slopes descend from the highland of Brazil on the south, and that of Guiana on the north.

The Amazon basin is the largest in the world. It comprises about one-th^{:-}d of the continent.

This basin is in the equatorial rain belt, and its rainfall is very heavy. The Amazon river carries more water to the ocean than any other river in the world. Its muddy water is seen



at sea for a great distance from land. Some branches of the Amazon rise in the Andes, and the water which follows the winding bank down from these sources to the mouth flows about four thousand miles.

The main branches of the Amazon are the Madeira river on the south and the Negro



Scene on the Amazon.

river on the north. Large steamers go up the Amazon from the sea to the foothills of the Andes. For great distances many of the tributaries are deep, wide, and free from rapids. The length of navigable streams in the Amazon system is greater than the distance round the earth.

Par' of the wide mouth of the Amazon has so strong a tidal wave or bore, that small boats cannot outride it.

> Dense forests, called *sclvas*, cover the lowlands of the Arnazon basin. Long vines hang from the trees, and reeds and rushes grow in the wet soil,

forming a network so thick in some places that one cannot pass through without first cutting a path.

Tree ferns and palms in great variety grow in the selvas. Many beautiful birds live among the high tree tops.

Many small tribes of Indians live near the banks of the streams. These natives catch fish in the rivers, and animals in the forest.

Large rubber trees grow on the hot and



damp banks of the Amazon. Deep cuts are made in the bark, and cups are placed beneath them to catch the milky juice which oozes When out. heated in certain kinds of smoke. this juice dries, thickens, and forms rubber of a fine quality.

The most splendid forests of rosewood, mahogany, and

other expensive woods found in the world, are in the valleys of the Orinoco and the Amazon.

7. The Valley of the La Plata.

South of the Amazon basin lies the La Plata basin. It reaches from the crest of the Andes on the west to the crest of the coast range on the east.

This basin is about one-half as large as that of the Amazon. The main stream is the Parana river which flows into the broad La Plata river.

The lowland of the La Plata basin is a young plain in which the rivers have cut only narrow and shallow valleys. The northern part of this plain is called the gran chaco, or great hunting ground. South of the chaco the lain takes the name of pampas, meaning juelds. The pampas extend also far south of the La Plata basin.

Deep rich soil covers large portions of the La Plata plain, and its grass feeds millions of cattle, sheep and horses. Much grain also is raised in this region. In some places there are clumps of tall coarse grass covered with soft plumes. This is known as *pampas grass*.

8. The Llanos.

The third large river basin in South America is that of the Orinoco. On the south it adjoins the basin of the Amazon. On the west and north the Andes form the boundary.

The lowland of this basin is a very young coastal plain. Its rivers flow in narrow valleys worn only a little below the level of the plain. The main river has made a large delta that is low and swampy.

The plains of the Orinoco are called the *llanos*. When the sun is north of the equator they are visited by the equatorial rain belt. The rivers are then swollen by heavy rains, and spread far and wide over their flood plains. Immense herds of cattle and droves of sheep feed on the rich grass which springs up all over the wet plains. The region then teems with life.

As the sun's rays become more and more slanting the rains leave the llanos and move south towards the campos. The overflow in the lowland is slowly drained off. The rivers then grow smaller and shrink away from their banks. Turtles and snakes bury themselves

in the mud. The smaller streams dry away, leaving only parched beds, with hereand there muddy pools. During the dry season a great change takes place in the life on the plains. Hot trade winds scorch Tree Dweilers of the Orinoco. the grass

and other plants. They die down to the roots



and thus await the return of the rains. The cattle and sheep move into the flood plains, or are driven to the grass lands along the border foothills. The plain becomes almost a desert.

In some places it is difficult to trace the divides between the three great river

basins of South America. The Orinoco river and Rio Negro tributary of the Amazon are connected by the Cassiquiari river. Tributaries of the Amazon and Paraguay rivers, navigable by canoes, are separated by only three miles of plain.

With the exception of a few rapids and the portage of three miles, a person might journey in a cance from the delta of the Orinoco to the broad mouth of the La Plata.

9. Countries of South America.

The countries of South America are republics, except Guiana.

Brazil—This country is nearly as large as Europe. The selvas give many kinds of wood useful for dyeing, for cabinet work, and for ship-building. Coffee, cotton, tobacco, and India-rubber are the chief agricultural products; About half of all the coffee produced in the world is grown in Brazil. The country is also very rich in minerals. Quicksilver, copper, and diamonds are the principal minerals.

RIO JANIERO, the capital of this republic, is on a deep and spacious harbor sheltered by hills on all sides. This port is near the richest coffee districts in Brazil, and is the largest coffee market in the world. Other exports from Rio Janiero are sugar, hidos, tobacco, and diamonds.

The principal imports into Brazil, are cotton cloth and machinery.

BAHIA, a large port north-eastward from Rio Janiero, resembles the latter in its foreign trade.

PERNAMBUCO is the leading sugar port of Brazil.

PARA is on one of the wide distributaries of the

Amazon. This city has a large rubber trade.

Other exports from the Amazon basin, mostly through Para, are cocca, Brazil nuts, hides and Peruvian bark.

Argentine Republic— Five-sixti of Argentina consist of plains. The people of this republic are engaged chiefly in raising cattle, sheep, wheat, and Indian corn. In the production of wool, Argentina is second only to Australia.


BUENOS AYRES, one of the principal ports of the continent, has a large foreign trade in hides, wool, mutton and wheat. The leading imports are cloth and railway materials.

CORDOVA and LA PLATA are important trade centres. The former has a university and an academy of sciences.

Uruguay—This is the smallest country in South America. The people are mostly natives of mixed races. Wool and hides are the principal exports.

MONTEVIDEO is the capital and the largest port.

Paraguay-In this small republic the most valu-



Square in Montevideo.



able product is Paraguay tea, or *yerba maté*. There are good grazing lands in this country. Ascuncion, the capital, is the commercial centre.

Chile is a long, narrow country west of the Andes extending from the southern point of South America to Peru. The country is mountainous, with fertile valleys between the mountains. The people are enterprising. Their export trade is chiefly with Great Britain. This republic has great mineral wealth. Copper, silver and nitre are abundant in the northern half of Chile. Rich mines of coal are being worked in the southern half.

The principal farming products of Chile are wheat and wine grapes.

VALPARAISO is the chief pert. Most of the imports, such as cloth, cattleand sugar,—are received into this city.

SANTIAGO is the capital and largest city of Chile. Santiago is in a wide valley on the western slope of the Andes, more than one-third of a mile above sea level.

Bolivia—West of the Andes this country is chiefly desert. East of the Andes it is a great plain covered with trees. This inland country has rich mines of silver. Its rubber product is of the 'inest quality. It also produces sugar, spices, quinine, and alpaca wool.

Bolivia has no seaport, but many of its products are exported through Buenos Ayres, Arica (Chile), and other ports.

LA PAZ and SUCRE are the principal cities. Sucre is the capital. POTOSI is noted for its silver mines.

Peru—Sugar and cotton are raised in the flood plains of the small rivers of western Peru. Sheep and alpacas are reared in the highlands. Sugar, cotton and wool are the leading exports. Silver, Peruvian bark, nitre and guano are also exported. Cloth is the most valuable article of import.

LIMA is the largest city and capital of this country.

CALLAO is one of the principal seaports of western South America.

Ecuador—The western part of Ecuador is mountainous. The eastern part is flat and very hot. Sugar, cotton, coffee and tropical fruits are produced in considerable quantities. The staple product of Ecuador is cocoa. This country, like all the others crossed by the Andes, has rich mineral deposits.

Ecuador is crossed by the equator. The lower part of the country is very hot. The high western part is pleasant and healthful.

QUITO is the capital. GUAYAQUIL is the largest city.

Colombia—The leading exports of this country are coffee, cocoa, mahogany, rubber and sugar.

BOGOTA, the capital, is over a mile and a half above the sea level.

PANAMA, at the Facific end of the Panama railroad, is an important port. A large portion of the freight which passes between the Atlantic and the Pacific goes through Panam⁹.


Venezuela—Coffee, cocoa, sugar, cotton, mahogany and rubber are the most valuable exports from Venezuela. Many hides are shipped from the Orinoco basin.

CARACAS and VALENCIA are the most important cities of this country.

Guiana—This country is owned by three European countries, England, France, and Holland. The climate is pleasant, owing to the trade winds, and strong land and sea breezes. Sugar, Cayenne pepper, coffee, rice, medicinal plants and spices are the chief productions.

BRITISH GUIANA is the largest division. GEORGE-TOWN is the capital. DUTCH GUIANA is the central part. PARAMARIBO is its capital.

FRENCH GUIANA is the eastern part of the country. Its capital is CAY-ENNE, after which Cayenne pepper is named. It is situated on an island with the same The name. French use this colony as a penal settlement.



1. Europe is a little larger in size than the Dominion of Canada. This continent forms the western part of Eurasia.

Europe may be divided into three regions,-

mountainous highlands in the southwest, lower highlands in the northwest, with lowlands between the highEurope is in the path of the westerly winds. The west coast, therefore, receives the heaviest rainfall, but a fair amount of rain falls in the interior, though becoming less and less as the farther inland regions are reached. The rainfall around the Caspian sea is light.

Owing largely to the winds from over the

drift of the Gulf stream, the western part of Europe has a much milder climate than the Atlantic and Arctic coasts of America at the same distancefrom the equator.

The many seas which border on Europe help to give much of it an even climate; but the

land regions, and also spreading far

to the north-east. Many peninsulas and seas make the coast of Europe more irregular than that of any other continent.

Almost the whole of this continent is in the cool belt. Only the southern peninsulas project into the warm belt. great plain in eastern Europe is far away from the Atlantic ocean, and therefore has hot summers and cold winters.

2. Map Studies.

Which is the larger,—North America or Europe? What oceans lie between these continents?

What seas and mountains bound Europe on the south? What mountains, river, and sea, separate the





RELIEP MAP OF EUROPE.

northern plain of Eurasia into two parts, —one in Asia and the other in Europe ? Which of these parts is the larger ?

Which half of Europe consists largely of highlands? Of plains? What countries are partly bounded by the Pyrenees? By the Caucasus and Ural mountains? By the Alps? By the Kiolen mountains? By the Carpathian mountains?

What countries border on the North sea? Baltio sea? Gulf of Bothnia? Bay of Biscay? Adriatio sea? Ægean sea? What great seas partly bound Russia? Where is the Irish sea? The strait of Dover? The strait of Gibraltar?

Where does the Volga river rise? Describe its course. Into what sea does it flow? In what general direction does the Danube river flow and into what sca? Where is the Seine river? The Thames? The Po? The Dnieper? The Rhine? The Rhone? The Elbe. See map of Central Europe, page 159.

Which heat belts cross Europe? In which of these belts is the broad middle part of the continent? What portion of Europe is in the warm belt? In which belt of winds does Europe lie? See maps on pages 15, 23 and 24.

Where are the Alps? In what general direction does the highland of south-western Europe extend? Compare it with the Rocky Mountain highland,—in trend,—in length,—in breadth. See globe map, page 4.

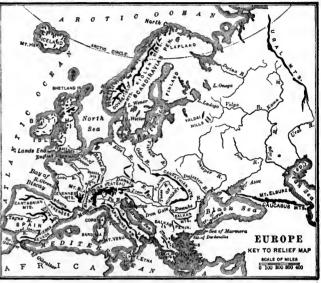
Where are the Valdai hills? Name two rivers flowing into the Caspian see. Describe the course of the



Dwina river. Which one of these rivers flows in the coldest region ?

Draw the general shape of Europe, —using three or four straight lines. Sketch each coast. Which has the more regular coast line,—North America or Europe ?

Make a list of the countries and capitals.



Name five large bodies of water that partly surround the Scandinavian peninsula.

What sea is east of England and Scotland ? What three continents surround the Mediterranean sea?

3. Region of the Alps.

The outlet of the Black sea separates the plateau region of southwest Asia from a chain of highlands stretching westward to the Atlantic coast. The Alps, which form the mountain centre of south-west Europe, are about as high as the Rocky mountains in the park region.

The Alps have many sharp peaks, for they are too young to be greatly worn down. They are not nearly so old as the Appalachian highland. Slight earthquake shocks are frequent in the Alps, and are taken to mean that the mountains are still growing higher.

Among the Alps are great snow-capped peaks, down whose sides long glaciers slowly wind, melting in the valleys.

The Alps are pierced by several railroad tunnels. The St. Gothard tunnel is nearly ten miles long,—the longest in the world. It connects the Swiss plateau with the basin of the Po river. Mount Cenis tunnel is near the western end of the Po basin.

Thousands of cattle graze in the valleys among the Alps. As the warm season ap-

proaches and the winter snow melts away, the cattle are driven to the grassy slopes high up the mountain sides. The cold season finds the herds again in the lower valleys. Cheese is a valuable product in this highland region, and is a leading article of export.

There is very little coal in the Swiss plateau, but swift streams supply plenty of power for They consist chiefly of low arches or folds, so young that they have not yet been greatly worn. See page 146.

The mulberry tree, upon whose leaves the silkworm feeds, is common in southern Europe. The city of Lyons, at the junction of the Rhone and Saone rivers, has the largest silk manufactories in the world.

The Rhone, like all other rivers flowing into

the mills and factories. The Swiss people weave large quantities of silk and cotton goods, and make many fine watches.

The western part of the Alps bends southward between the valleys of the Po and the Rhone. This part of the mountainchain extends to the shore of the Mediterranean sea.

A long branch called the Apennines runs the entire length of the peninsula of Italy.





On the western side of the Rhone valley rises the broad range known as the *Cevennes*. These mountains are much older and lower than the Alps, and contain the sources of many streams flowing westward to the Atlantic.

The Jura mountains extend from the Rhine river southwest into the valley of the Rhone. seas having only faint currents, is making a delta. This river is so rapid that only steamers can stem its current above the delta plain, and thus reach Lyons.

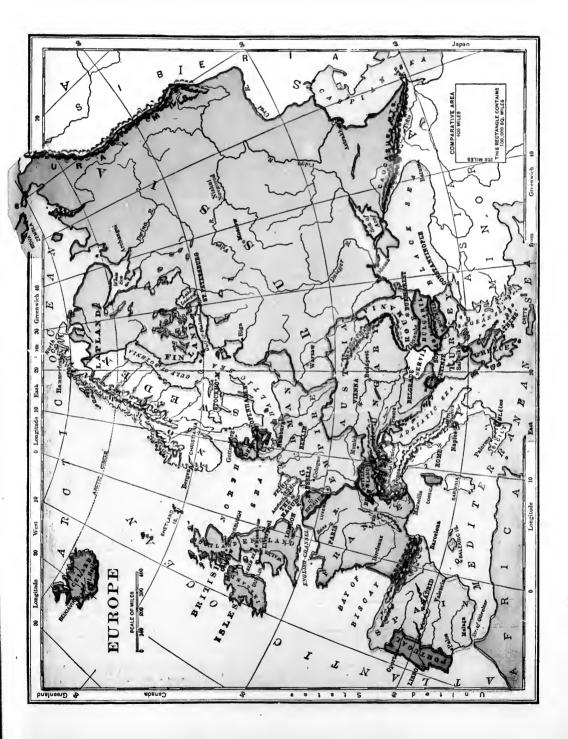
On the north of the Swiss plateau, many old and low mountains extend far into Germany. The surface of these mountains has been worn down to layers of rock that were once deep in the

earth. They are rich in iron ore and other minerals.

There are so many mines in these old mountains that the Germans speak of all mining as mountain work.

On the east the Alpine highland reaches out to the Carpathian range. On the southeast the highland sends out branch ranges into the Balkan peninsula. These are mostly low, like the mountains shown in the picture of *Marathon*, on page 146.

144



4. The Spanish Peninsula.

The great peninsula in southwest Europe is known as the Spanis h peninsula. The lofty Pyrenees mountains extend across its isthmus. This great peninsula is shared by two countries,—Spain and Portugal.

Among the mountains of south-west Europe, the Pyrenees are next in height to

the Alps, and form a lofty barrier between France and Spain.

The Spanish peninsula consists mainly of broad table-lands, with a border of narrow coastal plains on

coastal plain the east and the west. Mountain ranges almost

inclose the upland region, and oth-

er ranges



Ridges and Troughs of the Jura Region.

extend across it. The general level is about half a mile above the sea. This broad upland surface is swept by chilly winter winds, and is parched by summer sunshine. Only the spring and autumn months are mild. The rainfall is so light that the plateaus are almost treeless.

The river valleys in this peninsula are fertile. Those of the Ebro and Guadalquivir rivers form the broadest lowlands, but even these are not very broad. The narrow coastal plains also are fertile. Those on the west and south-west coasts receive heavy rainfall; those on the east are well irrigated from immense reservoirs in the uplands. Wheat and barley are the chief grain crops, but the pen-

> insula is noted for its vineyards and orange groves. Wine is the chief article of export.

On the southern coast of Spain, near the strait of Gibraltar, a small but famous peninsula extends into the sea. The body of the peninsula consists of a mass of rock, about two miles and a half long, known as the *Rock of Gibraltar*. This Rock was once an island, but sandy waste filled in the strait at its northern end, and now a flat neck unites the Rock with the mainland. Gibraltar is the strongest fortress in the world. It belongs to the British nation.

146

5. The Po and the Apennines.

The Po river flows through a plain that is not many feet above the sea level. This plain is made of waste worn from the Alps and the Apennines. The lowland consists of flood and delta plains. No other region in Europe rivals

the valley of the Po in the grandeur of its magnificent landscapes.



The melting snow and ice in the high Alps feed many of the Po branches. One

Rock of Gibraltar.

of these flows from a glacier on Mount Blanc.

Along the northern border of the plain, near the foot of the Alps, are some of the Alpine Lakes that are famous for their beauty. Among these are Como, Garda and Maggiore.

The Adige river drains part of this lowland but does not join the Po. The floods of these rivers are so dangerous that long banks, or dykes, have been built to confine the water. As the streams continue to fill their channels with waste from the mountains, the dykes are built higher. In some places the surfaces of the rivers are now higher than the plain.

The marshy deltas of the Po and the Adige are rapidly growing into the Adriatic sea. Some places that were once seaports are now several miles inland. Along the coast, sandy islands almost inclose lagoons.

The city of Venice is built on islands in one of these lagoons. In this city, canals partly take the place of streets. Boats called *gondolas* are seen everywhere on the canals.

Irrigating canals reach almost every part of the valley of the Po and the Adige, making it one large garden. Grains of all kinds thrive there, and the foot hills are covered with vineyards. The meadows are mowed five or six times a year,—yielding fine grass for dairy cattle. Mulberry trees abound.

The St. Bernard pass is one of the most famous passes in the routes over the Alps from the Po valley. Since the building of the railroads these lofty passes have been little used by travellers. See page 148.

From the fertile plains in the north, the Apennines extend towards the south-east through the entire length of the peninsula of Italy. This celebrated range is older than the Alps, and

has no such lofty peaks as those rising on the northwest of the Po basin, but the upper parts of the Apennines are buried in snow all winter.

The foothills and coastal plains southwest of the range are sheltered, and produce many kinds of fruit. Among these are oranges, lemons, olives, and grapes. This region is also fa-

mous for mulberry trees. Silk is the most valuable export from Italy.

The leaning tower, shown on page 148, is in *Pisa*, a city on the Arno river, Italy. Two thousand years ago Pisa was only two miles from the mouth of the Arno; now it is six miles, for the river has meanwhile built its delta out into the sea.

The famous leaning tower is 183 feet high, and it leans 13 feet from an upright position. The walls of the tower are very thick, and are made of marble.



Gondoller.



Pass of St. Bernard.

6. The Balkan Peninsula.

Many ranges branch from the eastern end of the Alps. Some of these turn towards the south-east and divide into smaller ranges, forming the highland in the Balkan peninsula. This broad peninsula stretches from the Black sea to the Adriatic.

The Balkan range is the highest in the peninsula. These mountains extend east and west along the southern border of the Danube basin.

Forests of pine and oak grow on the Balkan slopes, and in other parts of the rugged highland of this peninsula. Thousands of swine feed on the acorns.

The roses which thrive near the Balkan range yield a perfume known as attar of roses.

The lowlands in the Balkan peninsula are very fertile. The hilly portions afford good pastures.

The middle belt of the Balkan peninsula is occupied by Turkey. Owing to the poor way in which the country is governed, the people are shiftless, and do not make good use of their land. Wheat, raisins, and tobacco are valuable products. Constantinople, on the strait called the *Bosphorus*, is the chief port of Turkey.



Italian Piper.

The Pindus mountains are low, but they run like a backbone through the southern part of the peninsula. There, in the small country of Greece, many deep and broad valleys lie between the branches of this range.

On the plain of Marathon, shown in the picture on page 146, the ancient Greeks won a great victory over a large army of Persians. This plain lies between the mountains and the sea. Most of the mountains in Greece are small and greatly worn, like those which overlook the plain of Marathon.

The southern part of Greece is a peninsula having a very narrow neck known as the *isthmus of Corinth.* A ship canal has been cut through this isthmus. The small raisins of Greece are called *currants*,—a corruption of the word *Corinth*. Currants are the most valuable product which Greece sends to other countries.

Many years ago the Greeks were famous for their learning and their works of art. They built grand temples in which they placed beautiful statues made of marble, or of ivory and gold. Many of the marble statués, and the ruins of some of their temples, still exist. The most famous temples were built on a fortified hill, known as the *Acropolis*, in Athens.



On the highest part of this hill stood the *Parthenon*,—the grandest of all the temples. Within and without the Parthenon were statues and friezes which rank foremost among ancient sculptures. Many of these are now preserved in the British Museum, in London.

7. The Plain of Hungary.

The Carpathian mountains partly divide *High Europe* from *Low Europe*.

The lowland part of the

Leaning Tower of Fise. Danube basin which lies southwest of the Carpathian mountains, is known as the *plain of Hungary*. This is a young plain which was formerly the bed of a lake. The leading products are sugar beets and grain. The plain of Hungary supports nearly three and a half times as many people as there are in Canada. The Danube and its branches form a waterway to almost every part of the plain. The main river affords an outlet eastward.

Far the greater part of the Danube basin, is in the country of Austria-Hungary, which includes the plain of Hungary. The leading articles of export from this country are beet sugar, grain, and lumber. Vienna, the largest city, is built near the place where the Danuberiver leaves the Along the west coast of the great peninsula extends a series of banks over which the water is shallow. Beyond them the water is very deep. These banks, like sheals along many other shores, abound in fish.



vesuvius. mountain districton the west and enters the plain of Hungary.



8. The Scandinavian Peninsula.

The Scandinavian peninsula is the largest peninsula in Europe,—being more than a thousand miles long. The highland in this great tongue of land is very old, like the Laurentian highland.

The Scandinavian highland was once worn low, then raised again, cut by deep valleys, and at length partly drowned.

The western slopes of this highland are steep and rugged. They descend to many long and deep fiords. Along the coast are countless islands formed by the partial drowning of the highland.

The western slopes of the Scandinavian highland

resemble the sides of the Alps in having glaciers, torrents, falls, lakes and forests; but, unlike the Alps, the old Scandinavian mountains are often flat-topped, and together they form a rugged plateau.



North Cape, Norway,

The Lofoden islands form a group off the north-west coast of the peninsula. The tide rushes with great force between two of these islands. Boats are sometimes lost in this strong tide, known as the maelstrom.

The eastern slope of the Seandinavian highland is more gentle than the western, and descends to a rolling lowland. Many rivers cross this lowland, and flow into the gulf and sea on the east and south.

Although the northern part of this peninsula lies within the Arctic circle, no portion is in the cold belt. The mildness of the climate along the coast of this northern land is largely



A Fiord, Norway.

due to the drift from the Gulf stream, part of the North Atlantic current.

In winter the sea and gulf on the east of the peninsula, as well as the wide straits leading into them, are frozen over, for here the mild winds from the ocean do not enter. At the same time, the ocean around North cape is free from ice. Thus the heat given to ocean currents in the torrid zone proves a great blessing to people in this far-away land.

The North cape is so far away from the equator that in the warm season the sun for more than two months does not sink below the horizon. During the cold season there is a night of equal length. The other days and nights vary in length from a few minutes to twenty-four hours. Two countries comprise the greater part of the Scandinavian peninsula. They are Norway on the west, and Sweden on the east. Nearly all the people in these countries belong

to the white race, but the Lapps, in the north, are a branch of the yellow race.

Some of the Lapps keep herds of reindeer. Others catch fish in the lakes, streams and sea. In winter their land is buried in snow and ice.

Large crops of grain are raised in the southern lowland of the Scandinavian peninsula, and there most of the people live. This peninsula is in the great forest belt The people in these countries carry on trade chiefly through the two large cities of Stockholm and Christiania.

The peninsula and islands of Denmark form a part of

Scandinavia. The surface, climate and products of Denmark are similar to those of the lowlands in southern Sweden and Norway. The people of these three countries, except the Lapps, are called Norsemen, meaning northmen.

Iceland and the southern part of Greenland belong to Denmark. Ice-

land is a volcanic island about 300 miles long. Its middle region is a table-land less than half a mile above sea level and covered with lava and sand.

which extends from the Atlantic ocean to the Pa-

cific. Norway pine and fir are leading exports. There are also rich mines of iron ore in the old rocks of the peninsula. Parts of the island are perpetually buried in ice.

Most of the people in Iceland live near the coasts. The chief exports are codfish, wool and eider-down. No grains and only a few vegetables are raised on the island.



The best-known of the Iceland volcances is Mt. Hecla. Iceland is remarkable for its geysers, one of which throws a column of water about one hundred feet into the air.

9. The British Isles.

Two large islands and many smaller ones



Hastings, England.

form the group known as the British Isles. The largest of these is Great Britain, the most important island in the world; yet it is only one-fortieth as large as Canada. Ireland is second in size among the British Isles.

These famous Isles are at about the same distance as the Labrador peninsula from the equator, but the islands enjoy a mild climate and even seasons, while the peninsula has low temperature with severe seasons. A great branch of the North Atlantic current drifts past the coast of the British Isles, and tempers the westerly winds which provail there.

The slopes of the British Isles which face



Fingal's Cave, Isle of Staffa.

the Atlantic receive of course the heaviest rain - fall from the westerly winds, but all parts of the islends are well watered.

> Most of the high land in Great Bri

tain is in the north and west parts. There the rocky coast, like that of western Scandinavia, is broken by many flords and fringed with small islands. The sonth and east parts of the island are mostly lowland, with clayey or sandy shores. The northern portion of Scotland is very

rugged, but it contains no lofty chain like the Alps. Ben Nevis is the highest point of land in the British Isles.

Many of the streams in the highland glens spread into beautiful lakes or *lochs*. These may be counted by hundreds. They are formed by glacial action, like the lakes in the northern part of North America.

Southward from the Scottish highlands spread the colling or hilly lowlands of a fine farming district. Under many of the farms are



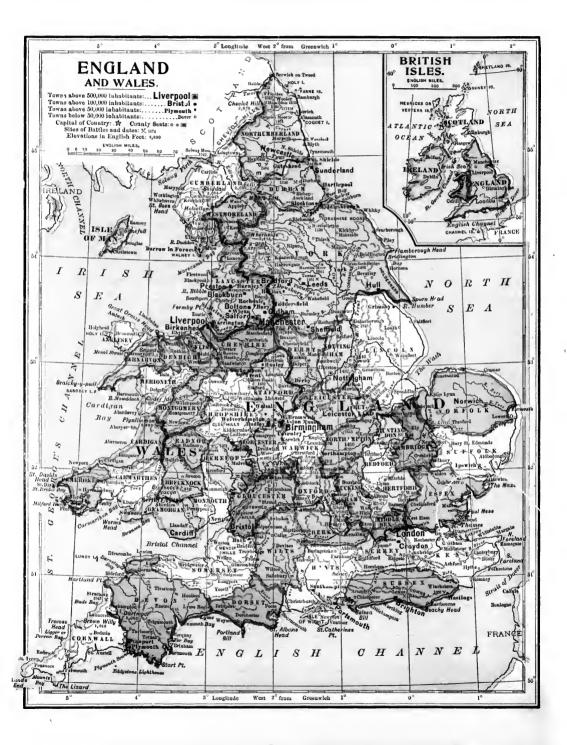
Glant's Causeway, Irelaud.

mines of iron ore and of coal.

Where is the Clyde river? A rich farming and mining belt crosses the Clyde basin, and extends to the coast both on the east and on the west.

Owing to the nearness of iron and coal, the city of Glasgow, on the Clyde river, has become a great manufacturing centre. Iron steamships built on the banks of the Clyde may be seen in all the large ports in the world.

The mountains in England and Wales are little more than high hills. Southward from the Cheviot hills, the highland gradnally becomes so low that it merges into the lowland. In Wales the ranges are higher than in Eng-



land. This highland district in England and Wales is good grazing land. It is also one of the richest coal and iron regions in the world. Many large manufacturing cities are therefore



Lakes of Killarney, Ireland.

located in this part of Great Britain. Their foreign trade is carried on chiefly through the great ports of Liverpool on the Mersey river, and London on the Thames.

The middle and southeast parts of England form a rich farming and grazing lowland, but it cannot raise enough grain and cattle to feed the millions of people who live in that country. Shiploads of wheat, corn, beef, and apples, are sent from Canada to England. Shiploads of cotton from the Southern States are sent to the English mills. In return, many kinds of cloth and manufactured goods are sent from England.

The groups of low mountains or hills in Ireland are mostly near the coast. The inland district is a wide plain.



Land's End, England.

Ireland, in the _rath of the westerly winds, lies to windward of Great Britain, and therefore receives the heavier rainfall. Ireland is often called the "Emerald Isle," because

the grass there is green all the year. The inland district has fine grazing lands, and the country is noted for



Scene on the Coast of Ireland.

its dairy products.

The soil in many parts of Ireland is suited to the growth of flax. Among fibre plants flax ranks next in value to cotton for cloth-making. The flax grown in Ireland is made into the fine linen for which the city of Belfast has long been noted.

The British Islands are the centre of the trade and commerce of the world.

THE GOVERNMENT of the British Isles is a limited monarchy. The ruler holds office by claim of birth, but the authority is limited. The law-making power is given to Parliament.

Parliament consists of two bodies,—the House of Commons and the House of Lords. The members of the former are elected by the people; the members of the latter are nobles and bishops.

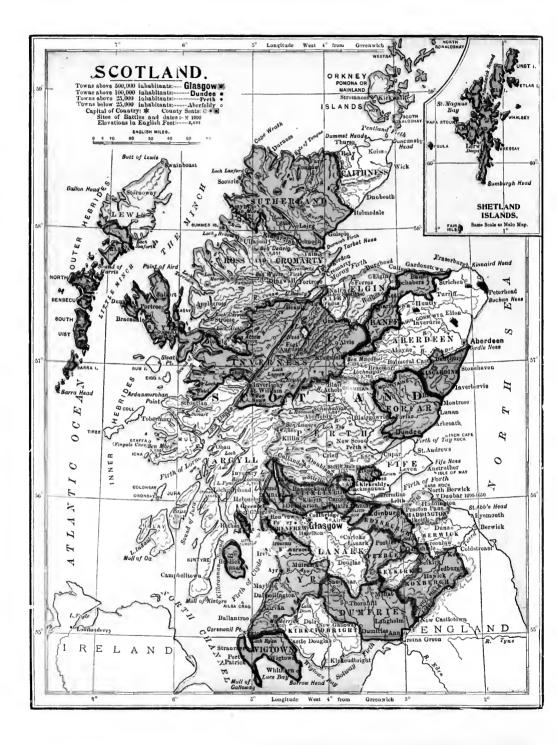
The execution of the laws is in the hands of a Prime Minister who is assisted by a *Cabinet*. The members of the Cabinet supervise the foreign affairs, the treasury, the army and other departments.

The British Isles

constitute the United Kingdom of Great Britain and Ireland. The United Kingdom with all British colonies and other possessions, forms the British Empire. The ruler of this empire



Chaik Cliffs, Dover, England,



appoints a *Governor* or a *Governor-General* for each colony. Some of the colonies take no part in governing themselves. Others elect their own officers, except Governors; but the British ruler retains authority to veto any bill passed by a colonial government.

The large British possessions,—such as the provinces of Canada, and the colonies of Australia,—have Parliaments of their own.

The foreign commerce of the British Isles is carried




ing district of northwest England. This port receives the raw materials from abroad, and ships away the manufactured products.

Canada and the United States send more products to Liverpool than to any other port in the world. Most valuable among these are cotton, grain and meats. Large quantities of wool are sent from the Argentine Republic and from Australia to Liverpool.

The exports of Liverpool are mostly cotton, woolen

and silk cloth; cutlery and other kinds of hardware; heavy iron goods, such as engines, rails and armor-plates.

The rise and fall of the tide in the Mersey at Liverpool is so great that many steamers enter inclosed docks to land and unload. In these docks the water can always be kept at the same level. Other steamers use great landing stages that float, —rising and falling with the tide.



on mostly through the great ports of London, Liverpool and Glasgow

London controls most of the British trade with India, Australia and the mainland of Europe; also a large part of the trade with tropical America.

From China and India, this great port receives tea, silk, sugar, coffee, spices, indigo and other products of southeast Asia. Greece sends currants; Italy and Spain send olive oil and wine.

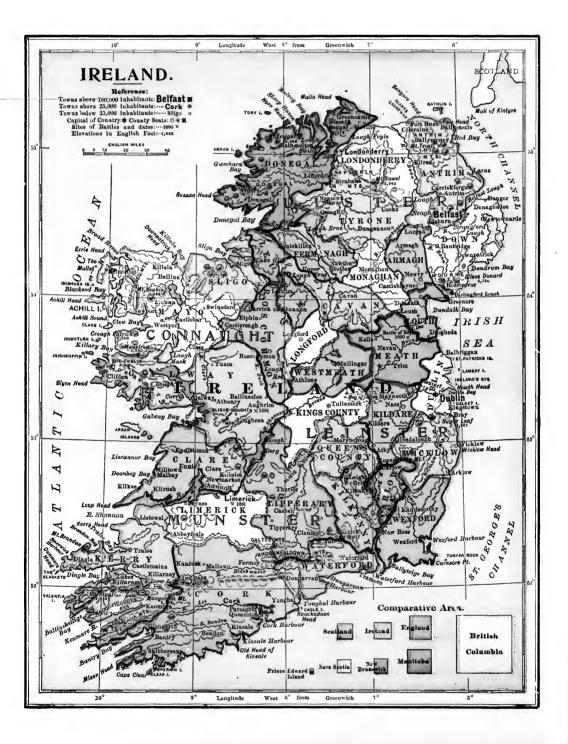
From the Baltic ports, shiploads of lumber, wheat, cattle and wool reach London. Steamers from

tropical America bring sugar, coffee, hides, rubber and cocoa. Australia ships chiefly wool and gold. Canada ships live-stock, grain and dairy products.

London, with its great trade, has grown to be the largest city and one of the chief scaports in the world.

Liverpool is the principal port for the manufactur-

Glasgow leads all other cities in the world in shipbuilding. The success of this city in making iron steamships is due chiefly to its excellent harbor, its nearness to mines of coal and iron ore, as well as to its skilled workmen. Glasgow carries on a large foreign trade for the manufacturing district of southern Scotland.



Manchester is one of the cities which owe their growth to the nearness of coal and iron. This city has the largest cotton mills in the world. Great quantities of woolen cloth also are made here.

A ship canal has lately been built from Manchester to the tidal portion of the Mersey river. Ocean

steamers laden with cotton or wool can now reach this city, and thus save the cost of transfer by railroad from Liverpool.

Birmingham is famous for its work in metals,—iron, copper and brass. Among its best-known products are screws, nails, pens and fire-arms. Sheffield manufactures heavy iron goods and cutlery. Bradford is noted for its woolen manufactures.

Cambridge and Oxford have famous universities. Dublin is the centre of trade for middle Ireland. Belfast manufactures fine Irish linens.

Cardiff is the seat of the coal and the iron trade of southern Wales.

Edinburgh, he capital of Scotland, is a great educational centre. Dundee has the largest linen mills in Great Britain.

10. Low Europe-Western Part.

West of the Alpine highland lies the lowland of France.

In what general direction do the rivers of this lowland flow? Name two of them.



Shannon River, Ireland.

Between the Pyrenees and the wide mouth of the Gironde river extends a young coastal plain, low and flat. This region is known as the *Lancs*, and consists of wide marshes and sandy tracts. Northward from the Gironde river the central part of France is rolling and hilly.

Very low plains lie along the southern shore of the North sea. Part of this lowland is a young coastal plain, and part is the delta plain



of the Rhine river. In some places the land surface has sunk below the level of the sea, and dykes



have been built to keep out the salt water. Portions of the plain have been reclaimed from the sea. Lagoons were surrounded by dykes to prevent more water flowing into them, and were then pumped dry.

Canals form a network over these lowlands and afford cheap water ways to all parts of the low country. Thousands of windmills are kept busy pumping water from the fields into the canals. A man's wealth may here be counted in windmills and cattle. One portion of these flat plains is known as *Holland*, or the *Netherlands*, meaning *lowlands*. On the south-west is Belgium.

The Rhine river, above its delta plain, has cut a deep valley through a broad rolling upland. Many of the Rhine branches also have worn valleys in this upland.

The battle-scarred house shown in the picture is near the village of Waterloo, about nine miles south-westward from Brussels, in Belgium. The house was torn by shot and shell in the great battle of Waterloo, in which the power of Napoleon was broken. This famous French general was banished to the lonely island of St. Helena, where he died. See picture on page 158.

North-eastward from the Netherlands, low swampy or sandy coastal plains border on the North and Baltic sea-coasts. The lowlands are crossed by the Elbe, the Oder and the Vistula rivers, flowing from the border of the highland region.

The regions on the west and north of the Alpine highland are in the path of the westerly winds of the cool belt, and are therefore well supplied with rainfall. Cereals are plendiful in the rolling uplands, and many of the sunny slopes of the river valleys are covered with vineyards. Most of the grapes are used in making wine, some of which is sent to our country.


A large and thriving industry, on the plains reaching from France through Germany and into the valley of the Danube, consists in raising sugar beets and making sugar from their juice.

We have learned that iron ore, coal and other minerals abound in the old mountain uplands. These products have led to the building of mills and factories of almost every kind. Cloth and iron goods are leading manufactures.

Excellent clay for making pottery, and sand for making glass, are found in many parts of the region west and north of the Swiss highland.

The western part of Low Europe is thickly settled, because the climate is good, the country is suited to easy travel, and products are plentiful. Among the great centres of trade are Paris, Antwerp, Amsterdam, Hamburg and Berlin.

11. Countries of Low Europe-Western Part.



Castle on the Rhine.

for making porcelain, and sand for making glass. The river valleys of this country are famous for their wine grapes. Large areas are planted with sugar-beets and with cereals.

The principal manufactures of Germany are cloth, iron articles, beet sugar, glass and porcelain.

Germany ranks second among commercial countries.

Berlin, the capital, is the third city in size in Europe. This city is a great trade centre, and is the seat of a famous university.



Leipsic has a large university,

Battle-scarred House, Waterloo, Belgium.

and is noted for book-publishing. Munich and Dresden have great galleries of painting and sculpture.

Hamburg, on the tide water of the Elbe, is the leading port on the mainland of Europe.

FRANCE. The products and the industries of France resemble those of Germany, but the former country extends southward into the belt where the mulberry tree thrives.

Paris, the capital, is the second largest city in the world. It is situated on the Seine river, and is noted for its art galleries and fine buildings. This city is the railroad centre of France.

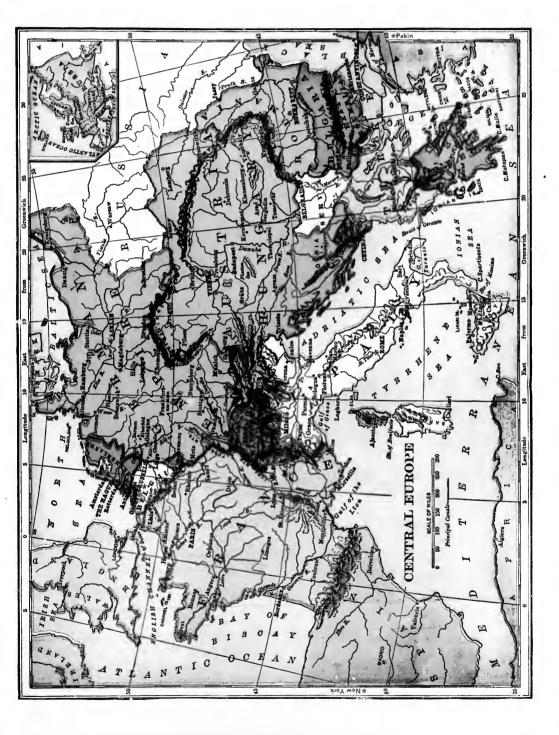
Havre, at the mouth of the Seine, is the port of Paris. Steamers from Havre reach nearly all great seaports. Among the French exports to our country are silks, woolens and millinery goods.

Lyons, the centre of the silk manufactures, is not far from the coal region of the Cevennes, nor from the silk-worm district of southern France.

Marseilles is the largest port of this country. A canal from the Rhone river to this city makes it the chien port on the Rhone valley.

The Garonne basin produces great quantities of grapes. Toulouse is in the vineyard district. This city and Bordeaux are famous for red wines.

Lille is in the flax-growing region of northern France, and is near coal mines. This city has large mills for the manufacture of linen cloth and thread.



BELGIUM. Belgium has valuable coal mines, and is in the flax district. Laces and linen are important manufactures in this country.

Sugar beets are a leading crop in Belgium. Here are also beds of excellent sand for glassmaking.

Antwerp, the chief port, is the centre of the rail-

colonies, among which are Java, Sumatra and Dutch Guiana. These colonies send tobacco, tea, coffee, sugar and spices to Holland.

Amsterdam and Rotterdam are important ports. Many skillful diamond-cutt live in these cities.

DENMARK. This country resembles Holland in its products.

Copenhagen is the capital and principal city.

12. Low Europe—Eastern Part.

The great lowland of eastern Europe is known as the *plain of Russia.* It forms with the Siberian plain the northern lowland of Eurasia. The plain of Russia stretches from the Black sea and the Caucasus mountains to the Arctic coast, and includes one half of the continent.

One of the richest petroleum fields known in the world is in the Caucasus mountains.

The northern portion of the plain of Russia consists of frozen treeless tundras like those along the Arctic coasts of America and Asia. South of the tundras lies

the forest belt, which crosses the northern plain of all Eurasia.

The portion of the Russian plain known as *Finland* is very flat and contains thousands of lakes. The southern half of Finland is in the forest belt, but the northern part merges into the desolate tundras.

road and canal systems which reach nearly all parts of Belgium.

Brussels is noted for carpets and laces. Liege is well known for its fire-arms.

THE NETHERLANDS OR HOLLAND. The people of this country are largely engaged in dairying and in raising cereals. Holland has many



On the south of the forest belt are fertile treeless plains extending to the Black sea and to the salty steppes around the Caspian sea. The plains, except in the drier salty portion, yield immense crops of grain, and afford pasturage to large numbers of cattle, horses and sheep.

Through the forest belt and across the plains flows the Volga, the largest river in Europe. The Volga basin comprises about one fifth of the plain of Russia. The main river in this basin rises in marshes near the Valdai hills. These hills are only a few hundred feet above sea level, but many large hills rise in or near them. Madrid, the capital and largest city of Spain, is in the central plateau.

Barcelona is the chief city of eastern Spain. This city exports fruits, olive oil, silk and wine. Valencia is noted for its fine silk manufactures. Malaga is a wine and fruit port.

PORTUGAL.—The climate of Portugal is very delightful, and the soil in the river valleys is very productive. The exports are quites imilar to those of Spain, especially wines, figs, olives, oranges, and lemons.

Lisbon is the principal trade centre of Portugal. This city, as well as **Oporto** farther north, has a large trade in wine and in olive oil.

ITALY. The valley of the Po is very fertile;

The Volga river, with its net-work of canals, forms the main water way through the Russian plains. It reaches almostall parts of the forest and grain



grain grows abundantly, and there is excellent pasturage. Vast quantities of wine are produced on the foothills of the Apennines. The slopes on the west-

districts, the mining region in the Ural mountains, the fur belt in the Dwina basin, the oil wells near the Caucasus range, and the salt beds around the Caspian sea. These water routes lead to all the border seas of the plain of Russia.

13. Mediterranean Countries.

SPAIN. The soil of Spain is rich in the valleys, olives, figs, lemons, and grapes grow abundantly. There are fine pasture lands on the higher lands, and sheep raising is a large industry. The mines produce iron, lead, and quicksilver. The quicksilver mines are the richest in the world. A great deal of cork is exported from Spain. The climate is very hot in the valleys.



ern side of this range have a warm climate, and are suited to the growth of oranges, lemons, grapes and other fruits. Italy is noted for its marbles and silks. The leading exports of this country are silks, wine, oil and fruits. The imports are raw cotton, sugar, coffee and other food supplies.

Naples, on the beautiful bay of the same name, is the largest city in Italy.

Rome, the capital, contains the Vatican, or residence of the Pope; and St. Peter's, the largest cathedral in the world. This city is famous for its historic ruins.

Milan is the most important city in the Po valley. Genoa is the chief port of northwest Italy. Florence and Venice have famous art galleries.

The Turks

TURKEY is a mountainous country,

with wide valleys and rich plains be-

tween the mountains.

gypt and Tripoli. The chief ruler, or sultan, is the head of the Mohammedan religion.

GREECE, once the leading country in the

world in power, in literature and in art, is now comparatively unimportant. It is chiefly of interest on account of its past. It has a fine climate, and its soil is very productive. Grapes, oranges, lemons, and especially currants are

Athens, the capital of Greece,

Constantinople, on the Bosporus.

have not been a very progressive people, and have not much foreign trade.

Constantinople is the capital of the Ottoman Empire, including Turkey in Europe, Turkey in Asia,

the ruins of its ancient temples.

Europe.

SWITZERLAND, The swift streams of this country supply good water power. Here are also mines of brown coal, or lignite, Raw silk

is brought from Italy; cotton from the United States; flax from the countries of Low Europe. Switzerland manufactures laces, silks and eotton cloth.



Zurich is the principal manufacturing city.

Geneva is noted for its watches, clocks and music boxes.

AUSTRIA-HUNGARY. The fertile plain of Hungary yields grain, sugar, beets and grapes. Cattle and sheep here find good pasturage.

The surrounding highlands are rich in minerals. The higher slopes are forested.

Vienna is the railroad centre of the empire, and is also a river port. This city has one of the largest and best universities in the world.

Budapest, on the Danube, is the second city in importance in this country.

pire. Railroads and canals connect this city with the productive parts of the great plain of Russia. The leading exports are wheat, flax, lumber and wool.

Moscow is the railroad centre of the empire. This city has an immense trade, not only with other parts of European Russia, but also with Siberia.



It is the trade centre of the plain of Hungary. Trieste is the principal port of the empire.

Russia.—This is the largest country in Europe. It is a vast plain, well watered by large slowflowing rivers. It has a great range of temperature, as it extends through twenty-

tends through twentythree degrees of latitude. The rainfall is small. The chief productions of Russia are—iron, coal, wheat and other grains, flax, hemp, and leather. Many horses and cattle are exported.

St. Petersburg is the capital of the Russian Em-

Kremilin, Moscow.

Odessa and Riga are important ports. The former is the largest city on the Black sea and is a famous wheat port.

NCRWAY AND SWEDEN.—These countries are united under one king. They form the longest peninsula in Europe. The west coast has a warmer climate than any other country in the world in so high a climate. Wheat grows as far north as 63°, oats in 68°,

and barley in 70°.


Fish, lumber, minerals, and woodpulp for the manufacture of paper, are the chief exports.

Christiania, the capital, is the chief port of Norway. It has a large trade in lumber.

Bergen is the second port of this country.

Stockholm is the principal city of Sweden. It stands on nine islands, and is noted for its beauty.

Gothenburg is the leading port. It is noted for its botanic gardens.



with broad plains on the north, and narrower plains on the east and south. The great Asian highland extends north-cast and south-west.

The central part of Asia is an interior basin at a long distance from the sea. This great basin is inclosed by lofty ranges and therefore has but little rain. The northern slope is in the path of the westerly winds but is far from the Atlantic ocean. The rainfall on that slope is therefore light. Summer monsoons yield heavy rains to the south and south-east slopes of Asia.

2. The Highland of Tibet.

South of the Basin region rises the great highland of Tibet.

The rainfall of the inner part of the highland of Tibet is very light, owing to high ranges on its southern or windward border. Many of the valleys of Tibet are like those in the Great Basin of North America, but the former are much the higher. They are covered with waste from the inclosing ranges. Streams from the mountains run into the valleys, but there is not enough water to overflow and reach the sea. The lakes and marshes in these inclosed valleys are therefore salt.

Several of the lakes in the western part of the highland of Tibet are the highest in the world, being about 17,000 feet above sea level.

In some places, where the salt lakes or marshes dry away, the surface is covered with layers of white salt.

The inner part of Tibet is almost a desert. Owing to

UMAL AVAS

its great height it is very cold, except during the days of a short summer season. The soil is poor, and there are long periods of drought. Large herds of wild yaks and musk deer search out grassy places near the streams and on the mountain sides. Few people live in the inner part of Tibet.

Three huge mountain ranges rise above the

plateau of Tibet. These are the Knen-Lun on the north, the Karakorum on the northwest, and the Himalaya on the south.


Mt. Everest is thought to be the highest peak on the earth. It rises more than five miles and a half above sea level.

The Himalayas are so lofty that they form a barrier to about onehalf of the air and three-fourths of the moisture moving towards them. for a long time their rivers have had outlets to the sea, and have carried away a great quantity of waste from the valleys. These valleys are drained by two large rivers, the Indus and the

Brahmaputra,—the one flowing westward and the other eastward behind the range, and then escaping by deep gorges that they have cut through the mountains.

The effect of such a barrier is very marked. Fow of the kinds of plants which thrive south of the Himalayas are found north of the great chain.

Just north of the Himalaya chain, the valleys in the plateau of Tibet are deep, because The upper parts of the Indus and Brahmaputra rivers are fed chiefly by snow melting on the lofty mountains. Along the sides of these streams are found most of the people who live in the highland of Tibet.





RELIEF MAP OF AFIA.

3. Map Studies.

Which is the larger,—North America or Asia? What strait separates these continents? Name the smallest ocean lying between them? What other oceans border on Asia?

What occans lie between North America and Asia? What sea and strait separate Alaska from Asia?

What continents lie on the west and south-west of Asia? What name is given to Europe and Asia together?

What heat belts cross Asia? Over what continent must the westerly winds blow before reaching central Asia?

Which is the coldest coast of Asia? In what direction does the main portion of the Asian highland extend? Which part of the highland looks the highest? Compare the Asian and Rocky Mountain highlands as follows: Which looks the higher?—The wider?—The longer? page 4.

On which side of the Asian highland is the plain of Siberia? Name three rivers which cross this plain. In what direction is the central plain of North America longest? In what direction is the northern plain of Eurasia longest? Which of these vast plains is the larger? In which heat belts does the northern plain of Eurasia lie?





See globe map,

Into what sea does the Amur river flow ?—The Yang-tse river ? Name two streams that cross the plain of China ?

What river runs eastward in the plain of Irdia?

Draw the general shape of Asia, by using three or four straight lines. What is the trend of the Arctic coast² -Of the Pacific coast²-Of the Indian coast²

Sketch each of these coasts. Which is the most irregular? Which is bordered by the greatest number of islands?

What seas partly surround the peninsula of Kamchatka?—The peninsula of Korea (Corea)?—The peninsula of the Deccan?—The Arabian peninsula?

What seas or bays are separated by the peninsula of Kamchatka? Of Korea? Of Indo-China? Of Deccan? Of Arabia? Which of these peninsulas are in southern Asia?

What continents are on the west and south-west of Asia? Name two seas between Europe and Asia; a river and two mountain ranges between the same continents; a sea between Asia and Africa. What gulf is on the east of Arabia?

On which side of Tibet are the Himalaya mountains? What range is on the east of the desert of Gobi? What mountains are north-west of this desert?

Which part of Asia lies nearest the equator ? In which heat belts are the three great peninsulas of southern Asia?

Locate the following islands : Borneo, Sumatra, Ceylon, the Phillipine and the Japanese groups.

4. The Altai Highland.

From the rocky shore of Behring strait the world ridge turns to the south-west in Asia. For a long distance low ranges of mountains follow the Pacific coast.

The Yablonoi range runs into the Altai highland which extends inland towards the middle of the contitinent. The Altai plateau is about as high as the Great Basin in the United States.

land, and a large part of the great plain on the north are forested with conebearing trees.

In the broad valleys among the ranges, grain thrives and cattle find good grass land. Most of the towns in this region are built near the foot of the moun-

tains, where the streams can be used to irrighte the land.

5. Central Basin Region.

The dry Basin region of central Asia is south and south-east of the Altai highland. The eastern part of this almost rainless basin is called the *desert of Gobi*. The western part is the *Middle Basin*.

The Basin regions of Asia and North America are

alike in many respects. They are about the same distance from the equator,—nearly half way to the north pole. Their surfaces are broken by low ranges, between which lie long troughs. None of their streams reach the sea, but all waste away, or flow into salt lakes or marshes.

In both basins, the sides of the trough-like valleys are covered with coarse waste from the ranges, while the middle parts of the valleys receive the finer waste carried by the few streams. Strong winds that sweep over portions of the surface lay bare the rocky ledges, and drift the sand into duncs. Most of the towns are built near the mountains where the streams flow out into the open valleys. These streams are fed mostly by rain or by snow melting on the high border ranges.

Less than half the region marked *Gobi* on the maps is really a barren waste.

In castern Gobi, summer rains sometimes last for two or three days. Grass then springs up and provides food for the camels and horses in the caravans which carry tea from China to Siberia, whence it is taken to Russia. Over a large part of the socalled *desert of Gobi*, camels and sheep eke out a


living on grass and bushes.

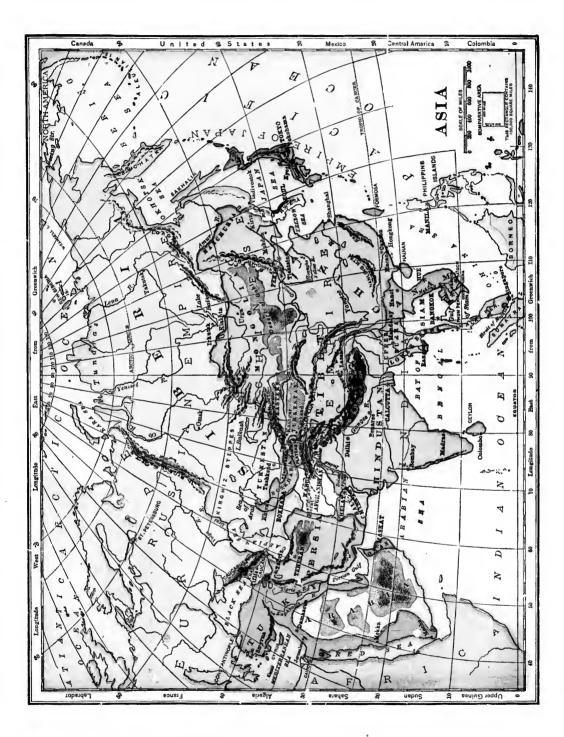
The southern slopes of the Himalayas face moist monsoons from over the Ind.an occan, and have very heavy rainfall when the southwest trade winds of summer blow.

On the east, the highland of Tibet sends long streams down the slopes of China. Several large rivers from the highland bend also to the south-east. These rivers flow in long valleys









between lofty ranges which extend into the peninsulas of southeast Asia. The mountains are heavily forested.

At the western end of the highland of Tibet stand the Pamir plateaus. We may think of this region as the mountain centre of Asia. Almost all the loftiest ranges of the continent radiate from the Pamirs.

Eastward stretch the three huge ranges of Tibet. Towards the northeast run the Thian-Shan mountains along the border of the Middle Basin. The Suliman range extends southward to the coast, and cuts off India from south-west Asia. The high Hundu-Kush chain stretches westward along the northern border of the plateau of Iran.

6. Highlands of South-west Asia.

The south-west portion of Asia is mostly a plateau region, forming part of the great Asian nighland.

The plateau of Iran is about one-third as high as the plateau of Tibet. The former is almost inclosed by mountains, and is too far west to receive the rainy, summer monsoon which blows from the south-west towards the

Himalayas.

The plateau of Iran resembles the Great Basin of North America. Both have small streams, salt lakes and salt swamps. \cdot

Persia occupies the greater part of the plateau of Iran, and extends from the Caspian sea to the Arabian sea.

On the plateau of Iran is a region known as the Persian salt desert. This covers a large area, and consists of solid salt several feet thick in most places. In some parts it is of unknown depth. Centuries must have passed while the water which has now evaporated was depositing this great bed of salt.



Khyber Pass.

South-west of the plateau of Iran lies a small river valley sloping to the Persian gulf. The greater part of this valley consists of the flood plains of two rivers,—the Tigris and the Euphrates. Canals have been made to lead water over the plains, and some parts of them are very productive. Wheat is the leading erop. Figs and dates also thrive here.

> There are many old lake basins in the region south of the Black Sea. These contain small lakes most of which have no outlets, for there is not now enough rainfall to supply more water than evaporates. Several small rivers flow down the north slope of the ylateau. Mt. Ararat, in this plateau region, is a famous volcanic cone, a little more than three miles and a quarter high.

Many small but fertile slopes descend from western Asia to the Mediterranean coast. They receive light rainfall from the westerly winds. Figs, olives and grapes in large quantities are raised in this district.

The *Dead sea* is in one of the most famous valleys on the earth. The water of this sea is about ten times as salt as that in the ocean, and is also very bitter. The

Fig Tree and Figs.

sea is not quite fifty miles long. Its surface is about one-fourth of a mile below the level of the ocean.

North of the Dead sea is a beautiful lake known as

the sea of Galilee. This lake also is below the sea level, but its water is fresh because the river Jordan forms its outlet. This river also feeds it.

The Jordan and the two lakes are in one long valley. It is shut in by high land on both sides. One low range near the south-west shore of the Dead sea contains a deposit of rock salt about six miles in length.

The peninsula of Arabia is mostly a desert plateau. In

many respects it resembles the Great Basir, but is much drier. Dates and wheat are raised in some of the narrow valleys near mountain ranges. Camels and horses also graze there.

The hilly slopes near the southern end of the ed sea are famous for their coffee crops.

7. The Arctic and Caspian Slopes.

The northern part of Eurasia consists mainly of a broad low coastal plain. The Ural mountains run north and south across the plain and



Cedar of Lebanon.

form a part of the boundary between Asia and Europe. The Arctic lowland in Asia is known as the *plain of Siberia*. Nearly all of this plain is in the basins of three large river systems. Lake Baikal is the largest body of fresh water in Asia, but it is not quite half so large as Lake Superior. The water of this lake is very deep, and it abounds in sal-



mon. In summer many seals are caught along its shores.

A large part of the plain of Siberia lies within the Arctic circle. For two m on t hs or more in

winter, the greater portion of the Arctic coast of this plain is in darkness. The longest period of summer daylight lasts for an equal

length of time. South of the Arctic circle, in all parts of the Siberian lowland, the summer days are long and the winter days are short.

Being far from the equator and far inland from the warmer oceans, the plain of Siberia has long and very cold winters. The summers are short. They are cool in the northern part of the plain, but warm in the southern part.

The map of the heat belt³, pages 23 and 24, shows how far south the cold belt extends in Siberia. There, in the lower part of the Lena basin, is the coldest winter region known in the world. The extreme cold is due to the fact that the region is far inland from the warmer occans, that the winter nights are long, and that warm winds from the far south cannot cross the great central highland.

Along the Arctic coast of Siberia are mossy, marshy plains called *tundras*. They resemble the marshy plains along the Arctic coast of North America.

In summer large herds of reindeer visit the tundras to feed on reindeer moss. White bears and seals are seen along the Arctic shore, but


plains.

seas.

treeless.

both the plant and the animal life are scanty. The region is dreary and desolate, except for a few weeks in summer.

South of the tundras, as in North America. lie the forest plains. Most of the trees are cone-bearers,-larch, fir and pine. The forest belt crosses northern Eurasia, from the Pacific ocean to the Atlantic. In Asia the forests extend southward to the border of the desert of Gobi, the Middle Basin, and the dry plains around the Caspian sea.



the mountains are led aside in eanals to irrigate the land.

The surface of the Caspian sea is lower than the level of the ocean, but the surface of the Aral sea is higher. Both

the Ural Mountains, the growth of trees is

very dense. Here the forested swamps cover many thousand square miles.

The forest belt is broken in many places by wide open plains. In the warmer parts of the Siberian river basins, the plains yield harvests of wheat, rye, and oats.

Along the southern border of the forest belt, the open plains, or steppes, are covered with fine, fertile soil. Large crops of grain are raised,

these seas are salt.

The Caspian sea is more than four times as large as Lake Superior.

and many cattle, sheep and horses graze on the

has only light rainfall, and is therefore almost

The grass in any one part of this region is not plentiful enough to support the cattle and sheep. The people

therefore wander with their herds from place to place,

living in tents and carrying all their possessions with

them. Such wandering people are called nomads.

The south-west part of the northern plain of Asia is drained towards the Caspian and Aral

As the region is low and far inland, it

8. The Pacific Slope.

From Behring strait to the Amur basin, the east slope of Asia is very narrow, and therefore has no large streams.

The Amur river is the natural highway from the Altai plateau to the Pacific coast. The basin of this stream is so far from the equator that the winters are long and severe. The region is thinly settled and is largely overgrown with forests.

The south-east slopes of Asia, including the basins of the Yellow and Yang-tse rivers, are watered partly by rains from the summer monsoon, and partly from winter storms. The summer rains are much the more abundant.

The great delta plain of China is made of soil carried down by the Yellow and Yang-tse rivers,—mostly by the former. This delta plain contains many thousand square miles, and is one of the most thickly settled regions in the world. The Yang-tse river has built the southern part of the great delta plain of China. This stream forms the best waterway on the eastern slope of Asia, and is open to large steamers for more than a thousand miles from the ocean. Many of the greatest cities in China have grown



Loess Beds, Yellow River Basin, China.

Above the delta plain, the Yellow river flows through a district covered with deep, yellowish soil. This was brought as dust by the winds from the dry inland Basin region. The area covered by this soil is far greater than than that of the lava plains of the Columbia plateau region.

In some places the yellowish soil, called *locss*, is hundreds of feet in depth. It fills valleys, buries hills, and rises far up the slopes of the mountain ranges. Rivers have cut dcep valleys in it, and in the sides of the valleys, at points which the streams no longer reach, millions of Chinese people have dug caves for homes. This soil is very fertile, and gardens cover a large part of the region.

The Yellow river has carried down countless tons of the yellowish soil, and has made of it the larger part of the great delta plain of China. Each year the plain grows farther into the sea, for no ocean current strong enough to carry away the silt sweeps past the mouth of the river. Cities in China that were once seaports are now far inland.

The Yellow river takes its name from the yellowish soil which discolors the water. This river performs its chief work in making delta lands, for it is of little use to steamers entering from the sea. The current in some places is very swift, and numerous bars form not only at the mouth of the river, but also far upstream.

As the river has changed its course, and as it is hardly navigable, only a few large cities have grown up along its banks. regions of Tibet.

up on the banks of the Yang-tse river. Above the delta plain, for a long distance inland, the basins of the Yellow and Yang-tse rivers are rolling or hilly. The western portions of the great basins are in the mountainous

The leading exports from China are tea and silk. Rice and a grain called *millet* are among the chief food products.

Canals extend almost the whole width of the great delta plain of China, and form fine waterways. They supply water also for large tracts of land on which rice



Chiuese Tea House.

and other products are raised. A large inland trade is carried on by way of these eanals and rivers.

More than two thousand years ago, a high and wide wall was built along the former boundary of China, to shut out fierce Tartar tribes on the north. The wall runs for more than a thousand miles over mountains and through wide valleys. Many parts of the great wall are now crumbling to ruins.

China contains about one-fourth of the people in the world. The Chinese belong to the yellow race.

From the Tibetan highland long mountain ranges extend into the great peninsula of Indo-China. Swift streams flow in the valleys between these ranges. The longest of the streams is the Mekong river.

The course of the Mekong is in many places broken by rapids. The river is therefore not open to navigation, except for about three hundred mile from its mouth. The Mekong is building a delta plain, but it is not nearly so large as the delta plain of the Yellow river.

9. India.

The great country of India is bordered on the north by the Himalayas. In the south it contains the plateau of the Decean in the large V-shaped peninsula. Between the Himalayas and the Decean are broad river plains.

India is in the path of the monsoons. In the hot season these winds blow from the sea to the land; in the colder season they blow from the land to the sea.

The Himalaya mountains form the greatest rain and snow producer in the path of the summer monsoons from over the Indian Ocean. Both the northern and the southern slopes of this range are drained by rivers that flow into the low plains of India.

The largest annual rainfall in any part of the world is supposed to be at the town of Cherra-



punji, in the mountains, about two hundred miles north of the bay of Bengal. This town is a little more than 4,000 feet above sea level, and is walled in on the north by steep ranges rising 2,000 feet higher. Most of the rivers of the plain of India are included in three systems,—the Indus on the west, the Brahmaputra on the east, and the Ganges in the middle part.

These three river basins are in the warm belt and also in the path of the

Tea Farm.

moist south-west monsoons. The climate is therefore hot or warm most of the year. The heavy rains fall while the summer monsoon lasts. The dry season occurs when the winds blow from the land to the sea.

The upper portion of the Indus lowland, near the foot of the Himalayas, is well watered, and is the richest wheat region in India. The lower part of this river basin is a desert.

The plain of northern India, like that of the valley of California, is formed of land waste brought by the rivers from the mountains. Many branches of the Ganges rise in the southern slope of the Himalayas.

The Ganges system has built very large flood plains, sloping only a few inches to the mile. In the rainy season these plains are flooded far and wide, thus receiving fresh soil from the highland slopes. The Ganges and Brahmaputra rivers unite in making a large delta plain crossed by a great network of distributaries.

Bamboo.

The plains of the Ganges basin are carefully irrigated by means of canals and ditches learning from the rivers. The rainfall of the summer season is thus made to serve through the entire year, often through long periods of drought.

Rice is the leading crop in the delta lands and in the lower parts of the flood plains. Farther inland, *millet* is the chief product and is the staple food in nearly all parts of India. Cotton is the most valuable article of export from the Ganges plain.

The Ganges river is navigable for more than a thousand miles through its great flood plains, and is alive with boats carrying products from place to place.

The Brahmaputra river, like the Indus, flows in a deep inland valley on the north flank of the Himalaya range. Cutting through the eastern part of the range, the Brahmaputra crosses the low plain of northeast India, and joins its delta with that of the Ganges river. This great double delta is slowly growing southward into the bay of Bengal.

The lowlands of northern India, except the desert



Working Elephant.

region of the lower Indus, are densely peopled. These lowlands, together with 1.3 V-shaped peninsula on the south, support about one-fifth of the people in the world.

Most of the natives are called *Hindus*. They belong to the white race.

Southward from the Gauges basin extends



the great V-shaped peninsula of the Deccan. This is mostly a low plateau region, about equal in height to the Appalachian highland. The

peninsula has low ranges facing the sea on both sides, and is partly separated from the rest of India by a hilly range on the north. Within the triangle thus formed, about 100,000,000 people now have their homes,—many more than dwell in North America.

The lava-flows of the Deccan peninsula have been fully as great as those in and around the Columbia plateau. In each ease the molten rock covered many thousand square miles. The Deccan lava-flows are much the older and the more deeply cut by valleys. The surface is finely weathered, making dark soil that is very fertile.

10. Asiatic Islands.

Long curving chains of islands lie east and southeast of Asia, and partly inclose large border seas. These islands contain hundreds of volcances, many of which are now active.

The large islands in the Japan group consist mainly of old volcanic hilly country, but there are also many wide plains. Tea, grain, and the mulberry tree are raised in the uplands, A Mindu.

while nearly all the lowlands are used for rice fields. Two crops of rice are taken from the fields each year.

A coarse grass-like plant called bamboo grows in Japan, as well as in most parts of south-east Asia and the border islands. Bamboo is also found in other warm hands. The hollow-jointed stems grow to the height of forty or fifty feet, but some stems are more than seventy feet high.

Houses and boats are made of bamboo stems. The seeds and tender shoots are served as food, on dishes formed from the joints

of the stalks. The softer parts of the stalks are beaten into pulp, and are used in making paper. Strips of bamboo are made into baskets, chairs, beds and various other articles.

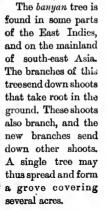
Java, Sumatra, Borneo, Celebes, the Philippines and many other islands south-east of Asia are often called the *East Indies*.

Thousands of years ago these islands were probably connected with Asia. The seas around them are mostly shallow, and the broken coastlines formed by the drowning of valleys show that the land has settled.

The groups of Islands in the East Indies have a hot climate and abundant rainfail. Their soil is therefore very productive. Sugar, offee, tea, spices and rice in large quantities are raised on these islands, but chiefly in Java.



State Elophant, India.



Java is the most productive and the most densely populated island of the East Indies. This one small island supports a population equal to about four times that of Canada.

Most of the people in the East Indies belong to the brown race. Many white people from Europe have settled along the coasts of the islands, especially in the seaports. Nearly all the islands are claimed by nations in Europe.

Sumatra consists mainly of a mountain region along its south-

west coast, and broad lowlands stretching from this highland to the north-east coast. The rivers which cross this lowland are building great deltas. Coffee and sugar are valuable exports.

Borneo is one of the largest islands in the world. Its area is equal to nearly one-tenth that of Canada. This great island has a central plateau from which several ranges branch into the coastal lowland.

The Philippine group consists of more than 1,000 islands. In the more rugged portions of these islands are found thousands of dwarf people called *Negritos*. The more fertile lands are held by Malay people who have driven off the Negritos. There are also many Chinese and some white settlers,—the latter being chiefly Spaniards. Rice is the staple food of the people.

Large quantities of sugar, hemp, and tobacco are raised on these islands, and are the most valuable exports from Manilla, the chief seaport.



Cart drawn by Zebus, In it.


11. Countries of Asia.

INDIA.—The Empire of India consists of twelve Provinces directly governed by the British, and about one hundred and fifty States under native rulers who acknowledge the sovereignty of the British Crown. It is one of the most interesting countries in the world. Its civilization is one of the oldest, and its literature is one of the most ancient.

This country trades chiefly with Great Britain, China, Italy, France, and the United States. The most valuable exports from India are cotton and cotton seed, wheat, rice, opium, jute, tea and indigo. The principal imports are cotton cloth and hardware. The yearly exports amount to \$425,000,000 and the imports to about \$310,-000,000. There are more than 5,000 vessels engaged in the Indian trade.

Bombay and Calcutta are the greatest seaports of India. Calcutta, the capital of India, is on the Hoogly river, in the Ganges delta. The city is the principal shipping-point for the produce of the Ganges and the Brahmaputra basins. Railroads, rivers and canals form the inland

highways of trade to and from this great port. No large rivers carry products to Bombay, but the city is reached by railroads from nearly all parts of India. This port owes its rapid growth largely to its situation on the west coast, much nearer than Calcutta to the Suez canal and the British Isles.



Madras is the largest sea-port of southern India.

Benares is the chief seat of the Hindu religion, and is one of the oldest cities in the world. In this holy city of the Hindus, the north bank of the Ganges is lined with great temples.

Rangun is the chief port of Burmese India. This city has a large trade in rice.

Delhi and Mandalay are large centres of trade in India.

FRENCH INDO-CHINA. French Indo-China includes Anam, Cochin-China, Cambodia, and other provinces. All these are under the control of France.

The products of French Indo-China are similar to those of British India. Hanoi, Hué, Saigon and Pnompenh are the chief centres of trade.

SIAM. This country is ruled by a native king,—an absolute monarch. The resources of the country are poorly developed. Teak and rice are the principal products. Bangkok is the chief city.

EAST INDIES. Sumatra, Java, Celebes, and middle and southern Borneo are possessions of Holland. They are called the *Dutch East Indies*. North-west Borneo is under the control of Great Britain. The United States controls the Philippine islands. C_{HINA} .—This great country is larger than the whole of Europe. The people have lived apart from other nations, and have preserved distinct manners and customs. Recently, England, Russia, France and Germany have obtained enlarged treaties with China, so that

the country is being opened up rapidly to foreign trade. The British nation controls the greater part of China's foreign trade. The island of Hongkong, on the coast of China, is a British colony. It exports Chinese tea and silk; and imports opium, cotton cloth, sugar and flour for the great em-

pire near by. Canada imports tea and silk from China, chiefly from the ports of Shanghai, Canton and Fucha...

Peking, the capital, and Canton are the largest citics in the Chinese Empire.

Yarkand is in the principal oasis of the province of Eastern Turkestan. Lassa is the chief city of Tibet.

JAPAN.—Japan is the only limited monarchy in Asia, having its own ruler. All the other independent countries are absolute monarchies.

Japan is often called the "Great Britain of the Pacific."

It resembles Great Britain in many respects, chiefly in its insular position and its naval power.

The exports of Japan are taken from its

rice swamps, its silk-worm nurseries, and its tea farms. The imports are mostly cloth, metal goods, and petroleum. Japanese trade is carried on chiefly with Great Britain and the United States.

Japan is the most progressive of Asiatic countries.

The Japaneso have good schools, railway and telegraph lines, and large manufactorics. Among the latter are iron foundries, glass-works, paper mills, cotton and silk mills. The people of Japan are noted for the weaving of silk and the carving of ivory.

Tokyo is the capital and the commercial centre of Japan. Only two eities in America are larger than Tokyo.

> Yokohrma, on the bay of Tokyo, is the chief sca-port.

> Osaka is an important manufacturing city. Kioto is surrounded by a great number of Buddhist temples.

KOREA.—The Japanese have recently won for Korea its freedom from Chinese authority. The foreign trade of this

country is small, and is mostly in the hands of the Japanese. Seoul is the chief city of Korea.

By the terms of the China-Japanese treaty of 1895, Korea was made an independent kingdom,—an absolute monarchy.

RUSSIA IN ASIA.—Siberia

and Trans-Caucasia* are parts of the great Russian Empire, which comprises about one-



^{*} NOTE.-Trans-Cancasia is the name of the Asiatic portion of the iarge Russian province of Cancasus, lying on both sides of the Cancasus mountains.

seventh of the land surface of the earth. Bokhara and Khiva also are under the control of Russia.

Tashkent, the largest city in Asiatic Russia, is in a district made fertile by irrigation. **Tiflis** is a city through which Russia conducts a large part of its trade

with Persia and other countries of south-west Asia. The railroad which carries great quantities of petroleum from **Baku** to the port of **Batum** passes through Tiflis.

Irkutsk and Vladivostok are centres of Siberian trade. The latter city is the Pacific port of Siberia. The Russians have recently got permis-



sion to cross the north-east part of China to secure a winter port for the terminus of the Siberian railroad, one of the greatest railroads in the world, which has recently been constructed by Russia.

PERSIA.—This country occupies the western part of the plateau of Iran, and is about 5,000 feet above the sea. Cercals and the opiumpoppy grow in the fertile portions of Persia, chiefly in the districts near the Caspian sea. Many sheep are reared in the highland regions. Dates thrive along the coast, and pearls are obtained from the border waters on the south. The Persians are famous for their hand-made carpets and rugs.



Mikado's Palace, Japan,

Teherân and Tabriz are the principal cities.

AFGHANISTAN is a very mountainous country. The people are divided into about 400 tribes. The country is important to the British because it controls the passes that are the gateways to India from the north-west. This country is crossed by the caravan routes that lead into India. Kabul is the chief city.

BALUCHISTAN is little more than a province of India. It is a rough plateau, with little fertile soil. The people

of this rugged country are mostly shepherds. Khelat is the largest city.

ASIATIC TURKEY. Turkey now controls the portion of Arabia lying along the Red Sea, and must of the Arabian territory on the Persian Gulf.

Smyrna is the largest city and port of Asiatic Turkey. Damascus has an extensive caravan trade with the

Arabs. The products of this country are similar to those of Persia, but the Red sea coast is famous for its coffee. **Mocha** is the chief port for the shipment of this coffee. Mohammed was born in **Mecca** (Mekka).

Jerusalem is famous for its religious history.

ARABIA.—This country is the largest peninsula in the world. It is nearly one-third as large as Canada. Its population is about the same as that of Canada. The Turks control the chief coasts on the Red Sea and Persian Gulf ; the English own the island of Perim and Aden, controlling the entrance to the Red Sea. Aden is a very important city. It has a strong fort and does a large trade.

Arabia, like Persia and Turkey, is a Mohammedan country.

OMAN is an independent Arabian State.

Maskat, the capital, exports dates, and imports rice.



Fusiyama, Japan,



1. Map Studies.

Note: Now that we have studied four continents, we should be able to read maps, without the aid of many questions.

Describe the position of Africa with regard to the other continents and the oceans.

Sketch the map of Africa. Which of the continents that we have studied does it most closely resemble?

How does Africa compare in size with North America? With Asia? Compare maps on pages 4 and 5.

What, does the relief map show about the surface of Africa? Describe the course of five large rivers in this continent.

Refer to the maps on pages 15, 19, 23 and 24, and tell what you can about the heat belts and seasons in Africa,-the winds which carry moisture to it,-and the ocean currents which reach its shores.

In what respects is Africa like any other continent? In what respects does Africa differ from each of the other continents?

What seas almost sever Africa from Eurasia? What isthmus connects the two land masses ?

Name two Nile branches that rise on the highland of Abyssinia.

Where is Lake Victoria (Victoria Nyanza)? On which side of the equator does the greater part of this lake lie?

Describe the Nile basin. What part of this basin is in Egypt?-In Nubia? What European nation claims the region about the high...nd of Abyssinia?

Where is Tripoli? Where is Morocco? Describe the Sahara. In what respect does the Sudar differ from the Sahara ?

Locate Liberia and Sierra Leone. What nation claims the region stretching north-eastward from Liberia to the Mediterranean sea?

What state or country comprises the greater part of the Congo basin ? Between what two European claims is Lake Victoria? What lake partly separates Congo State from German East Africa? Where is the territory knov . as the French Congo ?

What European nation claims a broad coastal belt on both sides of the lower Zambezi? What name is European nation controls Zambezia and Cape Colony ?

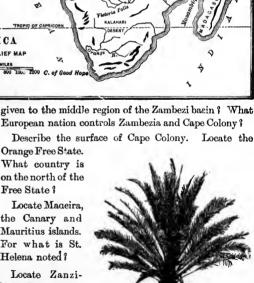
Orange Free State.

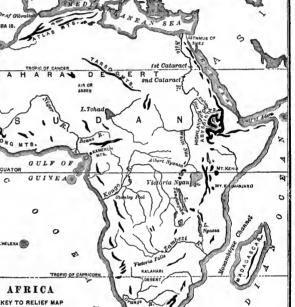
What country is on the north of the Free State ?


Locate Mageira. the Canary and Mauritius islands. For what is St. Helena noted?

Locate Zanzibar, Tananarivo, Mozambique.

Locate the parts of Africa claimed by Italy, Germany, Spain, and Portugal.







AFRICA.

2. General View of Africa Physically.

A deep and wide canal, about one hundred miles long, has been dug across the isthmus of Suez. The canal has no locks, for the two seas which it connects are on about the same level.

Before the Suez canal was made, the water route from all ports in Europe to India led around the Cape of Good Hope. Vessels can now go through the canal and thus save about 4,000 miles in the voyage. Port Said is at the Mediterranean end of the canal.

Africa has a rounded outline, broken by very few bays. Almost the entire continent is a highland. Its average height above sea level is double that of Europe. The southern half is higher than the northern, and the eastern part is higher than the western. The coastal plains are very narrow, because the border ranges of the highland lie near the sea. Almost all parts of the continent inland from the coast ranges consist of plateaus.

All the great rivers of this continent have falls or rapids, and not a stream is open very far inland to large vessels from the sea. Great areas in Africa are deserts. The coastal regions near the equator are very unhealthy. For



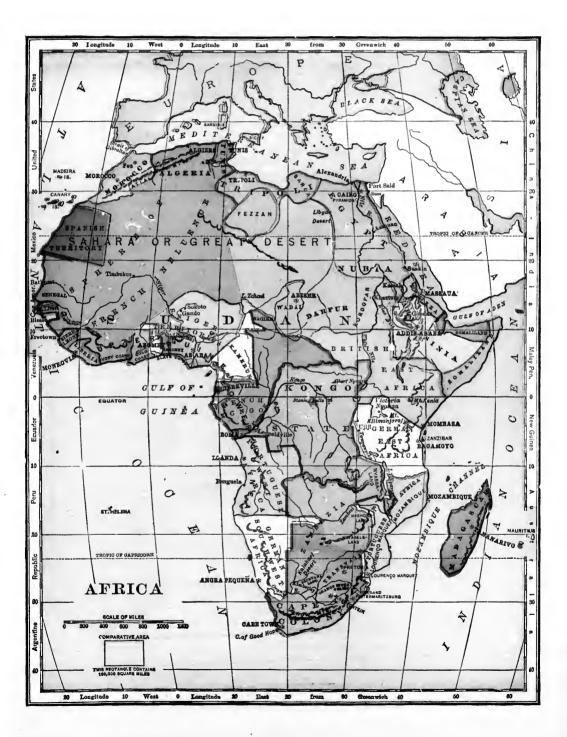
these and other reasons, large parts of Africa are still little known.

Africa is the hottest of the continents. Only the extreme southern part of this great land mass is in the cool belt.


The Sahara desert is swept by the north-east trade winds. Their effect is very drying, because they blow mostly from over wide land areas, and gradually become warmer as they approach the heat equator.

At the north and south ends of the continent, the highland slopes facing the sea receive winter rains when the trade winds shift towards the equator, and the storms of the westprly winds reach those parts of the continent. The summers are dry.

Because of this arrangement of winds and rains, Africa has a wide forest belt across its equatorial region, where the rains are frequent and heavy. On both sides of this belt, the



forests merge into open grassy plains, where the rains are lighter,—falling when the equatorial rain belt moves over them. Beyond these grassy plains lie desert regions,—the Sahara in the north and the Kalahari in the south.



Entrance to Suez Canal

3. Egypt and the Nile.

The highest plateau in Africa is that of Abyssinia. Its east slope, facing the Red sea, is steep, and is not broken by large river valleys. The west slope is more gentle, and is drained by branches of the Nile river.

The main river of the Nile system rises in the lake region of middle Africa, and is the only large river flowing northward to the Mediterranean sea. The basin of the Nile is thought to be about as large as that of the Mississippi.

For hundreds of miles this great river flows through the desert and does not receive a single tributary. There the river has cut a long and broad valley, and has made a flood plain several miles in width. Every summer, after the equatorial rains have fallen in the highland of Abyssinia, and in the lake region of middle Africa, the Nile overflows its flood plain, and deposits a thin coating of new soil. Most of this sediment is given by the Atbara to the Nile.

In the harvest time on the fortile delta and flood plains of the Nile may be seen cotton, sugar-cane, rice, wheat, corn and other products like those raised on the southern plains of North America. Cattle and sheep also graze in the pastures of the Nile valley.

The flood plains of the lower Nile form one of

the most thickly settled parts of the world. Most of the people belong to the white race, although their skin is very dark. Millions of Negroes dwell in the basiu of the Upper Nile.

4. Northern Africa and the Sahara Desert.

The highland which includes the Atlas mountains consists of long and narrow plateaus with border ranges. These plateaus, like other high plains between ranges, receive but little rainfall, and are suitable only for pasture land.

The northern slopes of this highland receive rains from the westerly winds in winter. These slopes are fertile, and produce cereals and fruits like those of southern Europe. The slopes of the highland which face inland are almost barren, because they are on the lee side of the mountains.

Most of the people in the lands on the north of the Sahara desert have dark or swarthy skin, but they belong to the white race.

The desert of Sahara, though about as large as Canada, supports only about one-third as many people. Most of these live near the fertile places, or *oases*, where there are wells or natural springs. The desert tribes are mostly wandering Arabs, or *Bedouins*, and Berbers.

Although their skin is swarthy they belong to the white race.

In the middle and eastern parts of the desert, the surface consists largely of stony table-lands. Some of these are a mile high. They are swept by hot dry



winds which blow away the dust from their stony or gravelly surfaces.

Near the desert mountains and table-lands are many springs around which date trees grow. Some grain also is raised there.

AFRICA.

The western part of the desert of Sahara is mainly a great sand" region in which countless dunes form. Some of these are more than six hundred feet in height. Much less than half the great desert of Sahara is a sandy waste.

Violent winds, like the squalls of our thunder storms, but without rain or clouds, often raiso great quantities of dust in the Sahara. These hot winds, called the simoom, sometimes darken the sky with dust. Caravans hardly survive the stifling heat and dust of the simoom. The camels erouch to the ground, and the men wrap their heads in their cloaks.

The Sahara is the largest desert on the earth.

Gobi region. A wide branch of this barren belt spreads northward around the Aral and Caspian seas.

5. Sudan.

A wide belt of country south of the Sahara desert is known as Sudan. It extends from the Atlantic coast to the highland of Abyssinia.

Sudan is wholly north of the equator, but is within the range of the equatorial rains. They are heaviest, however, in the southern part, and decrease towards the border of the Sahara desert. Southern Sudan, therefore, is

Bedouin Camp in the Sahara Desert.

This desolate region is too far south to receive rains from the westerly winds, and too far north to be reached by the equatorial rain belt. Even along the Atlantic coast of the desert there is no rain.

The Sahara desert is part of P great belt of arid regions, whose rainfall is so light that they have no overflow to the sea. The desert belt crosses Arabia, Iran, the Middle Basin and the

Rugged Land in the Sahara.

heavily forested, but northward the trees give place to open grassy plains, which still farther north merge into the desert. The greater

part of the country is fertile.

The greater part of central Sudan is in the basin of lake Chad,-the largest basin of interior drainage in Africa.

There are many large towns and villages in the park-like district south of Lake Chad, and the region is thickly settled. Most of the people are Negroes.



These people are well advanced in many respects beyond the savage state, for they carry on an extensive trade, and have some manufactures.

The towns near Lake Chad are trade centres where caravans meet. The ivory tusks

> of elephants form a leading article of export. Camels and horses in large numbers are reared for market. Grain and cotton are important products.

The Niger basin is thought to be about three - fourths as large as that of the Mississippi. The Niger river rises in the hilly district near the south-Algerian west end of the old plateau region. After making bend northward, and a great flowing for several hundred miles in the Sahara desert, the river turns southward and enters the sea through the largest delta in Africa.

The greater part of this delta is covered with forests and coarse grass. Small steamers from the sea can go a few hundred miles up the Niger, before their progress is stopped by rapids; but the steamers can ascend the Benue branch to a point about 600 miles from the river mouth. No other river in tropical Africa is navigable for so great a distance inland from the sea.

The coastal regions south and south-west of the Niger basin are reached by the equatorial rain, and most parts of them are forested. White people from Europe have many trading stations along this coast. The products are like those of the Niger basin.

6. The Congo Basin.

The Congo basin occupies the greater part of middle Africa and lies west and south-west of the upper Nile basin. Almost all the Congo basin is a plateau with a general slope westward. The average height of the region is about half a mile above sea level.

The Congo basin is mainly in the southern portion of the equatorial rain belt, and parts are heavily wooded. This basin is thought to be the second largest in the world.

The Congo, like the Nile, rises in the lake region of middle Africa. One branch of the Congo is the outlet of Lake Tanganyika. Other branches flow from smaller lakes farther south.

The vegetation of the Congo basin is very luxuriant. Among the useful food plants are the eassava, the yam, the plantain, corn and sugar-cane. Palm oil and cotton are other important products.

The basin of the Congo is the home of many large and fierce animals. Among these are the chimpanzee, the crocodile and the rhinoceros. Every year thousands of elephants are killed for their tusks.

The natives of the Congo basin belong to the black race. Their

number runs far into the millions. They live mostly in small towns and villages. Many of the huts of these black people are made of grass, woven into mats and fastened to poles.

White people have established many trading stations along the coast on the upper Congo and its tributaries. These traders purchase ivory, palm oil and other products.

Why has the Amazon about 25,000 miles of streams navigable from the ocean, and the Congo only about 90 miles?





7. Southern Africa.

In the Zambezi basin are found the same changes, from forest to grass land and then to desert, as in Sudan. The forests of the Zambezi basin are densest in the northern part, where the equatorial rains fall in summer. The southern part of the basin reaches the Kalahari desert.

The Zambezi is the largest African river flowing into This stream is thought to

drain an area equal to about two-thirds that of the Mississippi basin.

The Zambezi has built a large delta. The distributaries which cross it are generally barred with sand, but vessels that can float over the bars may ascend for about three hundred miles.

The natives of the Zambezi basin are savages of the black race. They raise grain and have herds of cattle.

The southern part of Africa, including nearly all the region south of the Orange river, and a small area north of that river, is known as *Cape Colony*. It is crossed from east to west by a rugged plateau that forms the southern end of the great African highland.

The seaward slopes of this plateau, like those of the Atlas highland, have winter rainfall and summer drought.

Wheat and other kinds of grain are raised on the seaward slopes of Cape Colony, and many cattle, sheep and ostriches are reared there. Wool, ostrich feathers and hides are valuable exports.

The richest diamond mines in the world are at Kimberly. The value of the diamonds is greater than that of all the other exports of Cape Colony.

The native people of this country belong to the negro race, but white people from the British Isles control the land, and form about onefourth of the population. Cape Town is the chief port in Sonth Africa.

> Madagascar, the largest island off the coast of South Africa, is about two and one-half times as large as Great Britain. Its coastal region is mostly low and unhealthy, but tho interior consists largely



of grassy and wooded plateaus. The leading exports are cattle, hides, coffee, and Indiarubber.

8. Countries in Africa.

EGYPT.—This country is nominally part of the Ottoman Empire, though the Sultan of Turkey has very little control over the affairs The Khedive, or ruler, of Egypt of Egypt resides in Cairo, the capital. This is one of the oldest cities in the world.

The principal exports of Egypt are cotton and cotton seed. The most valuable imports here, as in all other African countries, are various kinds of cloth. Great Britain controls the greater part of the foreign trade of Egypt.

Alexandria, in the Nile delta, is the largest seaport of this country.

the British nation. Freetown exports palm oil.

LIBERIA.—This is a negro republic settled largely by freed slaves from the United States.


Monrovia, the capital, is named after a former president of the United States. The chief exports from Mourovia are coffee and palm oil.

CONGO STATE .- The King of Belgium is the ruler of the Congo State. Boma is the local enpital.

The most valuable exports of the Congo State are coffee, rubber, ivory and palm oil.

TEIPOLL-This portion of the Ottoman Empire is thinly settled. The capital is the only important city.

TUNIS AND ALGERIA. These countries have been added to the possessions of



Cape Colony is a large and valuable British possession. Cape Town is the chief city.

TRANSVAAL. The Transvaal gold minos are among the richest in the world. The native black people

France. They form part of the French territory which now extends across the Sahara and Sudan.

The coastal districts of Tunis and Algeria have many fertile valleys that produce wheat. Olives grow here in abundance, and cattle and sheep find good grazing land. The eities of Tunis and Algiers export wheat, olive oil, wool and hides to France.

MOROCCO.—The products of this country are similar to those in Algeria.

Fez and Morocco are the principal eities of Moroeco.

SIERRA LEONE.—This small colony belongs to

are called Kaffirs. The early white settlers in this state were Dutch, here known as Boers. There are also many settlers from other white nations. Pretoria is the capital.

Johannesburg, the principal city near the gold region, has had very rapid growth.

European nations have seized nearly all parts of Africa. Italy is trying to control the territory in the region of the highland of Abyssinia; France not only claims large areas on the mainland, but is also seeking to control Madagascar; Great Britain, Germany and Portugal possess the greater portion of middle and southern Africa. Spain has a footing in the Sahare, and also directs the affairs of the Canary Islands,

188



Relief Ma, of Australia.

1. Map Studies.

Describe Australia,—its size, its place among the oceans, its direction from the other continents, its position in the heat and wind belts, its highlands and lowlands, its rivers, its coastlines.

In what respect is Australia like Africa? In what respect does Australia differ from North America? Locate



Papua; Tasmania; New Zcaland; the Fiji and Samoa Islands.

What parts of America, North and South, should have about the same climate as Australia?

Make a relief map of Australia and mark the location on it of the chief cities.



189

AUSTRALIA.

AUSTRALIA.

1. Australia, the suballest of the continents, is about equal in area to Canada.

This small continent consists mainly of a half circle of low plateaus and ranges, around a wide central desert plain. Except in the fed chiefly by rains in the highland on the south-east.

The basin of the Murray river is thought to be about one-third as large as that of the Mississippi. The Murray river and its branches form the only large river system in Australia, and yet even the main stream of this system is not deep enough to float large sea-going vessels. After heavy rainfall in the mountains, small vessels can ascend the Murray and some of its branches; but in seasons of drought the rivers become too shallow for

> shipping, and some of them are little more than chains of ponds or shallow pools.

Inland Australia has a number of large lakes with no outlet to the sea. These lakes are fed by long shal-

Australia.

Hot Springs, New Zealand.

south-east, the ranges are little more than hills. The Australian Alps are about equal in height to the ranges of the Appalachian highland.

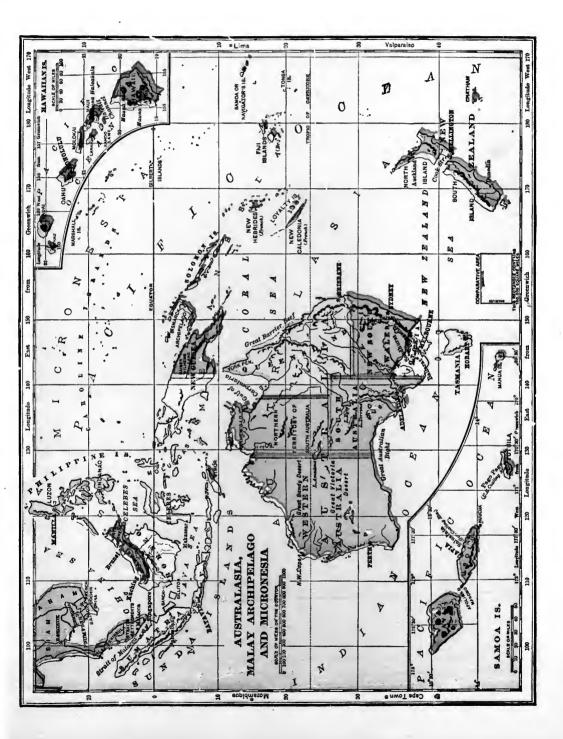
The Pacific slope of Australia is in the path of the trade winds. The sea-

ward slopes of the Australian Alps and the Blue mountains are therefore well watered. After crossing the mountains, these winds can give very little moisture to the basin of the Murray river. The strams of this basin are low streams from the border ranges. During the dry seasons, many of the lakes dwindle away to salt marshes.

The largest forests in Australia are in the eastern highland region, where the rainfall is

e of the mensate

Tree Ferns.



heaviest. Wide areas of the inland plain are covered with coarse scrubby bushes. The wild animals of this continent differ widely from those in other continents. Noue of the kinds of large animals in the other continents which we have studied are native to Australia.

The natives of Australia belong to the black

race. They are savages and live wrotched lives. The total number in all the tribes is only about thirty thousand.

The fertile portions of the continent are inhabited by white people, mostly from the British Isles. The white men have driven the savages from

2. Colonies of Australia.

The colonies in the south-eastern part of this eontinent are the most thriving. Here are the vast grazing districts that support millions of sheep and cattle. Large areas are planted with wheat, Indian corn, and other ecreals. Great quantities of gold and tin are mined. Middle and western Australia are thinly settled.



Natives and Temple, Solomon Islands.

Melbourne, the chief seaport of Victoria, is the largest city of Australia. Its population is larger than that of M n-treal and Toronto combined. Melbourne has extensive manufactures.

Sydney, the principal port of New South Wales, is on a long and deep landlocked bay. This is the oldest and the second largest city in Australia.

Adelaide is the commercial centre of South Australia. Brisbane, on the

river of the same name, is the capital and leading port of Queensland.

3. New Zealand, Papua and Other Islands.

A little more than a thousand miles southeast of Australia lie two large islands and

Natives of Australla.

these fertile plains. Neither sheep, cattle, wheat nor eorn are native to Australia, yet they now form the chief sources of wealth there. The continent is famous for its gold mines,—mostly situated in the hilly belt along the Pacific margin.

AUSTRALIA.



several small ones, forming the group known as New Zealand.

The mountains of southern New Zezland, rivaling in height the Rocky mountains, receive heavy rainfall from the westerly winds. Great glaciers de-

Fijl Warrior.

scend the slopes of the New Zealand mountains.

Many parts of these islands are forest-clad. Among the trees are lofty pines and large treeferns.

The natives of New Zealand belong to the brown race. Their number is small compared with that of the white people who have in recent years chosen those islands for their home.

Sheep-raising is the chief industry in New Zealand, although there were no sheep on the islands when the white man first settled there.

Dunedin is the chief port of the South island; Auckland, of the North island. Wellington is the capital.

Tasmania lies south of Australia. It was


formerly called Van Dieman's Land, and was used by the British Government as a penal colony. Hobart is the capital. Agriculture, mining and whale fishing are leading occupations. There are large coal beds on the island.

Papua is the largest island in the world. It is about as large as Ontario and Manitoba combined. Except along some parts of the coast, Papua is in the possession of black people who do very little to develop its resources, although the lowlands of the island are fertile.

Coral and Volcanic Islands.--Many of the low islands in the Pacific are of coral origin. Some are in the form of long bars, or *reefs*; others take the shape of rings, or *atolls*, inclosing lagoons. These coral deposits are constantly wasting away in the still water of the lagoons, and increasing outwards towards the open sea.

The higher islands far out in the Pacific are volcanoes. Many of these are still active, but others are extinct. Coral reefs, called *barrier reefs*, surround most of the lofty islands.

Polynesia.- Several groups of small islands lying eastward from Papua and Australia are included in the term



AUSTRALIA.

There are about 300 islands in the Fiji group, but only two of these are of fair size. The most important is Viti-Levu. These islands are chiefly of volcanic origin. They are rugged and moun-



Honolulu, Hawaiian Islands.

capital. It is on the south shore of Viti-Levu.

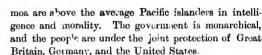
The Fijians have strong and wellbuilt bodies, as shown in the picture on page 193. As a race they are fierce and warlike.

South-east of the Fiji group are the Friendly islands, of which Tonga is the largest. Since white people first went to these islands to teach the natives, most of them have learned to read. Christianity prevails on these islands.

The Samoa islands are north-east of the Fiji group. Apia is the chief town. The Samoans are very skilful in using canoes, and for this reason

their islands are often called the Navigator's islands.

The people of Sa-




Micronesia.—North-eastward from Papua are several groups of islands which together take the name

> of Micronesia, meaning small islands. Among these groups, the Jadrones are mostly of volcanic origin; but the Caroline, Marshall and Gilbert islands are chiefly the work of coral polyps.

> The savages who dwell in these islands may be grouped with the people of the brown race; but in language and customs, the Micronesians differ from the natives of the large islands of the East Indies.

> The Hawaiian is ands form part of the United States. They are near the tropic of Cancer, about 2,000 miles south - westward from San Francisco. These islands were built up by volcanic action, from the deep

bottom of the middle Pacific. They form the most important group among the many islands which rise far out in that ocean. The lowlands of the islands are fertile. Among the products are sugar-cane and rice. Hawaii is the largest of the group of eight islands. Honolulu, the chief city, is on the island of Oahu.



BRUSH TI



Houses of Parliament, London, England,

THE BRITISH EMPIRE.

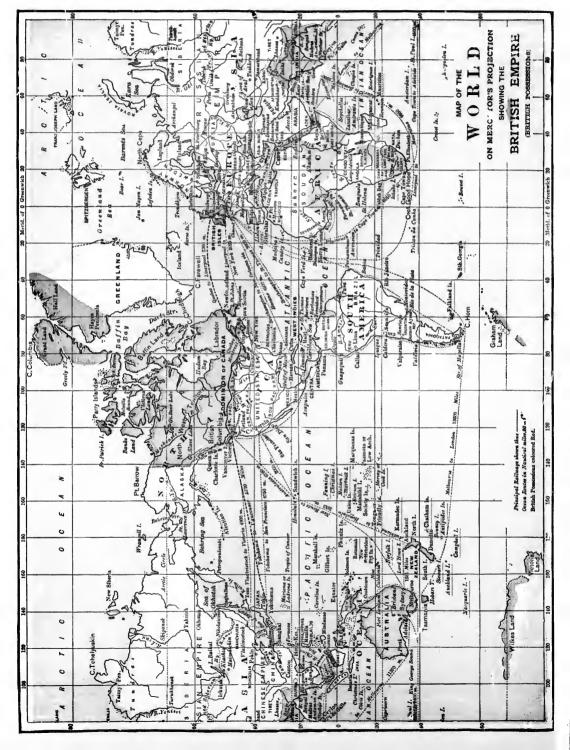
Extent.—The British Empire, of which Canada forms so large a part, is the largest empire that has ever existed. It contains about onefifth of all the land in the world. The British Islands, which form the head of the empire and are the source from which its chief power comes, are really very small compared with the rest of the great empire which they have formed. The British Empire consists of the United Kingdom of Great Britain and Ireland, together with colonies in every quarter of the world. The following table gives the area of the principal parts of the empire:

Canada	3,470,257	square	miles.
Australia	3,171,978	"	"
India	1,378,044	"	"
South Africa .	250,000	"	"
British Guiana .	110,000	"	"
New Zealand .	104,032	"	45

England	51,000 s	quare	miles.
Newfoundland .	42,000	"	66
Ireland	31,759	"	"
Borneo (part) .	31,000	"	"
Scotland	30,000	"	*6
Honduras (part)	7,562	"	"
Jamaica	4,193	"	"

QUESTIONS: Omitting Australia, how does Canada compare in size with the vhole of the rest of the empire? How many times is the whole empire as large as the United Kingdom? How many times is Canada as large as the United Kingdom? How many times is Australia as large as the United Kingdom? How many times is British India as large as the United Kingdom? With Canada as the base, draw on the blackboard a series of squares in colors, representing the relative size of the chief parts of the British Empire.

Note.—An approximate idea of the relative sizes of the different portions of the empire may be given to junior classes by lines.




THE BRITISH EMPIRE.

Population.—The population of the British Empire is a little more than one-fifth of all the people in the world.

Commerce.—The British Empire is vastly superior to any other empire in the extent of her commerce. The total number of merchant vessels belonging to the British Empire, in 1896, was

35,735. The tonnage was 10,503,307 tons net.

The British Empire has been appropriately called "The Ocean Empire." Dr. G. R. Parkin says "All the great oceans wash its shores. Water, more than land, forms its boundaries, and the sea is the chief means of connection between its different



parts. The ocean trade of its people is greater than that of any nation of present or past times. British ships not only carry British commerce, but also a large part of the merchandise exchanged between other countries."

The ocean really does not keep the different parts of the empire apart as in former times. So far as trade is concerned it brings the em-



Westminster Abbey.

pire into closer unity. Wheat or cattle or apples can be carried from Montreal to England as cheaply as from one end of England to the other. The same is true of the cost of bringing wool from Australia. The cost of taking a bale of wool from

Australia to London is about the same as from London to Leeds. The great manufacturers of iron in England pay as much to send their goods to Liverpool as its costs to send them from Liverpool to the colonies.

The different parts of the empire are connected, not only by swift steamships, but by telegraph lines, so that events occurring in any part of the empire may be known in a few minutes in all the other parts. Of 125,000 miles of ocean cables the British Empire owns about 90,000 miles.

Canada's place in the Empire.—If we examine the map of the British Empire, we may note three important facts: Canada is the largest part of the empire; it is nearer the "mother land" than any other large part of the empire; and it lies about in the centre of the empire, between the British Isles and India and Australia. The quickest route from England to India or Australia is by steamship from England to Canada, by rail across Canada, and by steamer from Vancouver. These facts make Canada a very important part of the empire. Trade Routes of the Empire.—The leading trade routes between different parts of the empire are:

1. From the British Isles to the East by way of the Straits of Gibraltar, Mediterranean Sea, Suez Canal, Red Sca, into the Indian Ocean, thence to India or Australia and New Zealand.

2. From the British Isles to the East down the Atlantic Ocean and round the Cape of Good Hope, thence to India or Australia and New Zealand.

3. From the British Isles across the Atlantic Ocean to Canada.

4. From the British Isles to the West Indies, Guiana and Honduras. When a canal is cut across the Isthmus of Panama this will make a new route to Australia.

5. From Canada to Hong-Kong, taking Chinese and Japanese trade and connecting with India.

6. From Canada across the Pacific Ocean to New Zealand and Australia. This route with the Canadian Pacific Railway and the route to England from Canada makes the

most rapid route from England to the East.

7. From Canada to the West Indies.

These routes are defended by the best fortresses and supplied with many of the finest harbors in the world.

EXERCISE : Draw a map of the world and mark the position of the following fortresses and harbors belonging to the British Empire : Gibraltar, Malta, Perim, Aden, Bombay, Colombo, Trincomalee, Singapore, Hong-Kong, Sierra-Leone, Ascension, St. Helena, Table Bay, Simon's Bay, Mauritius, Melbourne, Sydney, Brisbane, Port Darwin, Hobart, Auckland, Wellington, Lyttleton, Duncdin, Quebec, Halifax, Bermuda, Kingston and Esquimalt.

Great dock. for the repairing of ships have been constructed at Gibraltar, Malta, Bombay, Hong-Kong, Sydney, Auckland, Lyttleton, Halifax, Esquimalt and Bermuda.

For the purposes of commerce or defence coal is of great importance. The British Empire keeps abundant supplies of coal for coaling her merchant vessels and her great battleships in the harbors named and in other convenient places along the great trade routes of the world.

A great deal of this coal comes from Great Britain, but there are inexhaustible supplies for this purpose in Nova Scotia and British

> Columbia, New Zealand, Australia.

India and South Africa.

Government of the Colonies. —There are three classes of

British colonies: Selfgoverning Colonies, Crown Colonies, and colonies with Representative Institutions. Self-governing Colonies

eleci the members of their pa:liaments or legislatures to make their own laws, arrange their own taxes and customs rates, and conduct their own public works. Canada, Australia, Tasmania, Newfoundland, and parts of South Africa belong to this class of colonies.

Crown Colonies are governed directly by officers appointed by the British Government.



THE BRITISH EMPIRE.



Esquimait Dry Docks.

India, Hong-Kong, Gibraltar and Sierra Leone are Crown Colonies.

In the third class of colonies, the government is a kind of unity of the plans adopted in the other two. The parliaments that make the laws in these colonies are partly elected by the people of the colonies and partly appointed by the British Government. Jamaica and most of the West Indies, Malta and Guiana are colonies with Representative Institutions. In all British colonies the ruler of the empire is represented by a Governor appointed by the British Government.

The Self-governing Colonies are represented in London by agents appointed by the governments of the respective colonies. The representative of Canada is called "The High Commissioner for the Dominion of Canada."

British Strongholds.—British statesmen have shown wisdom in securing control of the leading strategic points of the world:

GIBRALTAR, at the entrance to the Mediterranean Sea, is the strongest fortress in the world.

MALTA, near the centre of the Mediterranean, controls the commerce of that great sea.

ADEN controls the mouth of the Red Sea, as Gibraltar guards the entrance to the Mediterranean. Both are practically impregnable. By these forts Britain controls the trade of the Indies, which is of very great importance.

Importance of the British Empire.- Lord Rosebery has said:—"A collection of states spread over every region of the earth, but owning one head and one flag, is even more important as an influence than as an Empire. From either point of view it is a world-wide fact of supreme significance; but in the one capacity it affects only its own subjects, and in the other all mankind. With the E.npire statesmen are mainly concerned; in the influence every individual can and must have a part. Influence is based on character, and it is on the character of each child that grows into manhood within British

limits that the future of our Empire rests.

"If we and they are narrow and selfish, averse to labor, impatient of necessary burdens, factious and self-indulgent; if we see in public affairs not our Empire, but our country, not our country but our parish, and in our parish

our house, the Empire is doomed. For its maintenance requires work, and sacrifice, and intelligence. The time cannot be far remote

when the British Empire must, if it remain united, by the growth of its populationandits ubiguitous dominion. exercise a controlling authority in the world. To that trust our sons are born."



Jaunting Car, Ireland.

REVIEW QUESTIONS.

1. Of what does geography treat? What is the shape of the earth? Give as many reasons as you can for your answer.

How far is it around the centre of the earth? 'Iow far is it through the centre?

2. Of what is the greater part of the earth composed ? How high are the highest mountains? How deep are the deepest parts of the sea? What is the general character of the bottom of the sea?

3. Is there more land north or south of the equator? Is there more land or more water on the surface of the earth? Describe the world ridge or primary highland. On which side of the primary highland are the longer land slopes? What is the general shape of the world ridge? Why are there no long rivers on the outside of the world ridge?

4. Name the four large bodies of land of which the world ridge forms the backbone. Name the six continents or grand divisions. Which continent lies wholly south of the equator? What strait cuts the world ridge in two? Draw an outline of the world ridge.

5. How much of the earth's surface is covered with water? How much with land? What continents are washed by the Arctic Ocean? By the Antarctic Ocean? By the Pacific Ocean? By the Atlantic Ocean? By the Indian Ocean?

6. What changes take place in the height of the water along the shores of the great oceans twice each day? What are tides? Describe an island, a peninsula, a cape, an isthmus, a strait, a sound, a channel, a bay, a gulf, a sea. Make the land forms with sand, or draw them on your books or slates. Make or draw the water forms.

7. What are mountains? How are they generally formed? Draw the shapes of different kinds of mountains, or make them with rock and sand? What is a mountain range? What is a mountain system? What two changes take place in the air as we ascend high mountains? Why is it hard to breathe on high mountains? Is it easier or more difficult to run as we go higher up? Why? Why is the air heavier at the foot of the mountain than at its top? What is an avclanche?

8. What is lava? In what two forms does lava usually cool? How are volcanoes formed? How many

acres are covered by a lava flow in India? Where are most volcances found? Near what ocean are most volcances found? How are volcanic islands formed?

9. What are valleys? Describe as many kinds of valleys as you can. What is a gorge or canon? What is a glacier? What is usually found at the bottom of a valley?

10. What is meant by surface water? By ground water? What is a spring? Where are springs usually found? Are all springs on land? Why is ground water usually clear? Why do springs sometimes dry up? Why do rivers often have floods in the spring time? How were the great plains of Florida, Georgia, North and South Carolina formed? What change in the bed of the ocean is still taking place east of these States?

11. How does a river grow larger as it goes towards the sea? Why are large cities often built near rivers? What is the source or head of a river? What is the mouth of a river? How are water-falls caused? What is a cataract? A cascade?

12. What is a river basin? What is a river system? What is the effect of a river on the land over which it flows? What is a divide? What is the largest river in the world? What is the largest river in North America? Compare the size of the basins of the largest rivers in North America and in South America.

13. What are flood plains? What is silt? How is silt deposited? Why are flood plains fertile? Do many people live on flood plains? Why? What are deltas? How are they formed? What kind of soil is usually found on deltas? What do deltas become when they are old? Where is the largest delta plain in the world? Why are some cities that were once on the sea shore now far inland? Describe as many ways of forming plains as you can. How was the great Canadian plain formed? What are high plains called? Why do most of the people in the world live on plains?

14. What effect have weather changes on rocks exposed to air? What is land waste? How is it formed? How is soil formed from rock waste? In what countries do rocks weather most slowly? Why did Cleopatra's needle begin to crumble rapidly when it was brought to New York?

15. How does rock waste reach the valleys? What is an alluvial fan?

16. How are winds caused ? Why are winds so important in deciding what parts of the earth are most fertile? What are trade winds? How are they caused? In what direction do they blow north of the equator? South of the equator? In what direction do the winds north and south of the trade winds generally blow? What is the effect of the westerly winds on the climate of the continents over which they blow? To what does Western Canada owe its mild climate? To what Western Europe? Do the Rocky Mountains make Canada warmer or colder by stopping the progress of the westerly winds from the Pacific Ocean? What other names are given to the westerly winds? Where does rain come from? Why does vapor form into rain? What are clouds? What carries the clouds across the land? Why do the trade winds give out little moisture? Why do mountain ranges have more rain on one side than on the other? On which side do they recei the larger rainfall? How are deserts formed? How might they be made fertile? Why is there so much rain in Ireland? In the western part of British Columbia?

17. What effect have strong winds on soil not covered with grass or trees? What are sand hills called? How were the "sand banks" of Prince Edward County formed? What are whirlwinds? How are waterspouts formed? What effect has wind on the ocean? What effect has wind on the air? What other advantages have winds in making the earth fit for man to live on? In what part of the earth are waterspouts most common?

18. What is a glacier? How are glaciers formed? What is a moraine? Why are there so many lakes in Canada and so few in the United States? Why are there so many boulders in Canada and so few in the United States? Why are there no boulders in the Southern States? What is a drumlin? How are icebergs formed?

19. How are ocean currents formed? Why do not currents move in direct lines around the earth? Where are the Atlantic and Pacific eddies? In what direction do the ocean eddies north of the equator turn? In what direction do those south of the equator turn? In what direction does the Antarctic eddy flow? What causes the Gulf stream? Trace its course. What is its influence on the British Isles and Norway? What current flows southward along the north-east coast of North America? What effect thas this current on Labrador and Newfoundland?

20. What causes the tides? In what places do tides rise highest? Is the tide high in mid-ocean? Why is it higher at the shore? In what parts of the earth are there high tides at the same time? What are the highest tides called? The smallest tides? When are the highest tides formed? When the lowest? What is meant by flood tide? What by ebb tide?

21. What is the Solar system? How many motions has the earth? How long does it take the earth to go around the sun? What is the earth's orbit? What is the shape of the earth's orbit? What is perihelion? What is aphelion? How do we know that the earth moves around the sun? What is the diurnal motion of the earth? What is the result of the diurnal motion of the earth? How could day and night be caused, if the earth did not revolve on its axis?

22. What is the result of the annual motion of the earth? Could the earth go around the sun without causing a change of seasons? How is the earth's axis inclined? How often is the sun vertical over the squator each year? On what dates? When is the sun lire "ty over the tropic of Cancer? Over the tropic of Capricorn? What are the conditions necessary to cause the change of seasons?

23. How many zones are there? Name them. Where are they located? In what zone do most civilized people live? State as many conditions as you can that influence climate.

24. How many times is the sun as large as the earth? How would the absence of clouds or dust from the air affect the temperature? Where is the hot belt? Where are the cold belts? Where are the cool belts? Where are the warm belts? Why have the sun's rays more influence at the equator than near the poles?

25. What is meant by latitude? By longitude? Why are latitude and longitude necessary? What are meridians? Where is the equator? What are the poles? Where is the first meridian? Why is this meridian chosen by English geographers? What is the highest longitude possible? The highest latitude? Why have not all places the same time? Why is there a difference between sun time and standard time in most places?

27. Is the moon a light or a dark body? Where does its light come from? When do we have new moon? When do we have full moon? How many times does the moon go around the earth in a year? Why does the moon rise later each day?

Plants.

Are all the grains and fruits grown in Canada native to the country?

What are the most important trees that grow in the hot belt? Which is the most useful of these trees?

State as many products of these trees as you can. What uses are made of bamboo? What are the chief articles of food in the hot belt? What are the chief imports from the hot belt to Canada?

What is the chief distinction between the trees of the warm belt and those of the cool beit? What are the great cotton producing countries of the world? Name the leading fruits γ' the warm belt. Where does most of the tea used in our country come from? What belt produces most sugar?

What is the most distinctive product of the cool belts of the world? Which is the most useful grain? Which grain grows in the widest range of temperature? In what belt does most timber grow? What trees grow farthest into the cold belts, and highest on mountain ranges?

Note.—One of the best maps in a schoolroom may be made by making a circle and dividing it into the belts of different temperatures, and pasting or drawing on it the characteristic plant products of each belt.

Animals.

Give some illustration of the adaptability of animals to their native homes. Give some illustrations to show how animals are constructed to suit their modes of living. Name as many animals as you can that are now common in America which were not natives of America. Which have a wider range of temperature adaptation— plants or animals?

Name the leading animals of the South American realm. Which are the most useful of these? Which is the largest bird that flies? What very large bird of South America does not fly?

What are the general characteristics of the animals of the northern realm? What are the most useful product of animals in the northern realm? Where is the moose found? The reindeer? The walrus? The seal? The chamois? Of what use is each of these animals?

Name the leading animals of the African realm. What are the two largest kinds of monkeys called? Which is most like man? What is the largest bird in Africa? What is the largest quadruped? What is the fiercest animal?

What are the two most useful animals of the Oriental realm? Of what use are elephants in India?

Which realm has the strangest animals? What is the chief difference between kangaroos and other animals? Are there many species of animals called kangaroos? What are the most useful domestic animals in Australia? What countries produce most wool? Name some strange birds of Australia.

Norz.—A very interesting and useful map may be made by outlining the continents on stretched canvas or on a large sheet of manilla paper, and pasting on or drawing the animals that live a the different continents. Pupils may make enlarged pi 'ures from those given in this book. Each pupil may make a smaller animal map for himself.

The best way to learn the production of a continent is to draw or fasten on a map the chief products of each country in it.

The Bottom of the Sea.

Describe the bottom of the sea. Are there any mountain ranges under the sea? What do the tops of the paaks form? Are there any volcances under the sea? What do they form "when they reach the surface? How fur down in the ocean does light penetrate? What is the greatest depth of the ocean? How do coral islands grow?

Races of Mon.

How many races of men are there? In what respects do they differ? Where are the red men found? The black men? The yellow men? The brown men? The white men? How many people are there in the world?

Which race includes nearly one-half of the people of the world? Which race includes more than one-third the people of the world? What portion of the people of the world belong to the Black race? To the Brown race? To the Red race?

What are pagans? To what races do the pagans belong? About how many pagans are there in the world? What is the religion of the natives of India? What is the religion of the Yellow rsce? What part of the race belongs to the Buddhist religion? In what part of the world did the worship of God begin? What three great religions took the worship of one God? What are the chief distinctions between these three religions?

What is the prevailing form of government among savage people? 'What is an absolute trans chy? What nations or races have absolute monarchie? What is a limited monarchy? What countries have limited monarchies? What is a republic? What European countries are republics? In what continents are there most republics?

What is meant by trade? What is domestic commerce? What is foreign commerce? Name in order the five countries that have the largest foreign trade? Why is England the greatest commercial country in the world?

202

What commercial advantages has Canada? Name four ways by which goods are transported from one place to another.

North America.

What is the general shape of North America? How much of the earth's surface is in North America? What divides the continent into two great slopes? Which slope is larger? How is the eastern slope sub-divided? What belts of temperature cross North America? Why is the western slope of Mexico dry and the eastern slope well watered? Why is it that north of Mexico, through the United States and Canada the western slope of the highland is well watered, and the eastern slope dry? Explain the rainfall in the central and eastern parts of North America.

Describe the Rocky Mountain highlands. What part of these highlands is called the Rocky Mountains? How far do the Rocky Mountains extend? Through what countries do they run? What mountains run between the Rocky Mountains and the Pacific, in the United States? In Canada? What are the highest peaks of the Rocky Mountains? In what country are they? Why is the climate of Canada west of the Rocky Mountains so mild? What are the chief rivers of the Rocky Mountain highland?

Def. ibe the Appalachian Highland. Through what parts of Canada does it run? What are the chief rivers of the Appalachian Highland? How was New England affected by the glacial ice-sheet? What is the highest peak of the Appalachian range? Explain the general formation of mountains after studying the illustration on page 60. What are the most important valleys in the Appalachian Highland? What great canal runs through the Mohawk valley?

Between what highlands does the St. Lawrence river run? Trace the course of the Laurentian Highland. What is the general character of the Laurentian Highland east of Hudson Bay? How was this highland worn down? How do you account for the irregular coast-line of the north-east part of North America, and for the many large islands to be found north and north-east of this continent?

Name the great lakes of the St. Lawrence basin. How were the basins of these lakes deepened? What is the difference between the height of the surface of Lake Superior and the mouth of the St. Lawrence? What obstructions are there to the passage of boats from Lake Superior to the ocean? How are these obstructions overcome? What is the character of the great central portion of North America? What three great river systems drain the great central plain of North America? Where is the watershed dividing these three-river systems? What is the character of the northern or Canadian alope of this central plain? Describe the Arctis slope of this plain: The forest tract: The wheat belt How were the rich plains of the Red River district formed? Describe the prairies of the United States. What is the character of the Gulf coast? What are the chief products of the so thern plain? How was the eastern plain of the United States formed? How was Florida formed?

United States.

What is meant by Congress? How many bodies are included in Congress? How are the members of the House of Representatives chosen? How are Senators chosen? For how many years are Senators chosen? For how long are Representatives chosen? How is the President elected? For how long is he elected? What is meant by the Cabinet? How many States are there in the Union? How are the individual States governed? What are the Territories? How is Washington controlled? Make a map of the United States and mark on it the cities described on pages 125, 126, 127.

Mexico.

Where do most of the people of Mexico live? What are the chief agricultural products of Mexico? The chief minerals? What is the capital? The chief port? Compare the cities of Mexico and Montreal.

Central America.

Name the States of Central America. Are they united into one country? What are the chief exports from Central America? What colony has Great Britain in Central America? How large is it? What is its chief town?

West Indies.

What are the chief products of the West Indies? Which is the largest island in the West Indies? What is the form of government? What is the capital? Name the leading islands in the West Indies that belong to Great Britain. Which is the largest of the British possessions in the West Indies? What country owns Puerto Bico? What form of government has Hayti? What is the capital of Hayti? What is the capital of Jamaica?

South America.

What is the general shape of South America? Is it larger or smaller than North America? In what respect are the two continents alike? What isthmus connects them? How wide is this isthmus? What mountain range divides South America into two slopes? Which slope is longer? Why do no large rivers run into the Pacific?

Which parts of South America are in the trade wind belts? What is the chief advantage of being in this belt?

What are Selvas? What is the highest plateau in America? How high is it? What great lake is on this plateau? Why is the plateau of Bolivia not very hot? Why is it not very cold? Which side of the Andes has most rain? Why? Where is the region known as the rainless coast? Why is there no rain in this district? What causes the desert of Atacama? What is the highest city in South America? How far is it from the equator? What is the nature of its climate? What is the name of the highest active volcano in the world? To what dangen is Quito exposed? Into how many ranges do the Andes divide in the northern part of South America?

What is the shape of the Brazilian highland? How does the Brazilian highland compare with the Andes highland? With the Appalachian highland? What large rivers flow from the Brazilian highland? What are Campos?

Describe the Guiana highland. When does most rain fall on these highlands? Why?

Name the three great river basins of South America, Which is the largest river basin in the world? What are the chief branches of the Amazon? How far can steamers ascend the Amazon? Describe the Selvas. How is rubber obtained? What are the chief products of the Selvas?

Where is the valley of the La Plata? Compare its size with that of the Amazon. What are Pampas? What is the chief use of the Pampas?

What are Llanos? How were they formed? Why have they wet and dry seasons? Describe the changes on the Llanos in the wet and dry seasons. What are the differences between the three great South American plains; the Selvas, the Pampas, and the Llanos?

Which is the largest country in South America? Which the smallest? What part of South America is owned by Great Britain ? Draw Liaps of South America for the following purposes: -(1) Draw the three great highlands. (2) Draw the river basins. (3) Mark the position of the Llanos, the Selvas, and the Pampas. (4) Locate the countries and the capitals.

Europe.

Compare Europe and Canada in regard to size. What is the general character of the south-west part of Europe? Of the north-west of Europe? Of the central and eastern part of Europe? What is the peculiarity of the coastline of Europe compared with that of other confinents? In what heat-belt does the chief part of Europe lie? Which part of Europe receives most rain? Why? Which part receives least rain? Why? Why is the western part of Europe much warmer than the eastern parts of America, in the same latitude? What is the influence of the bodies of water around Europe on its climate? What part of Europe has warmest summers and coldest winters?

What is the chief difference between the Alps and the Appalachian Mountains? How do you account for this difference? Name the most important tunnels through the Alps. Which is the largest tunnel in the world? What branch of the Alps runs through Italy? What great rivers rise in the Alps? Where we the largest silk manufactories in the world? Why are they in this district?

What is the general character of the mountains that run from Switzerland into Germany? What branches of the Alpine range run to the east and south-east?

What is the character of the mountains in the Balkan peninsula and in Greece?

Which are the highest mountains of Europe? Which are next in height? Give a general description of Spain. How high is the chief portion of Spain? Describe the climate of Spain. Why are the Spanish plateaus almost treeless? What are the most fertile parts of Spain? What are the chief products of Spain? What very important rock at the south-west of Spain? Why is it so important? Who owns it?

What is the most important river of Italy? What is the chief mountain range of Italy? What lakes in the northern part of Italy? In what way does Venice differ from other cities? How is Italy made fertile? What are the chief productions of Italy?

What mountains divide High Europe from Low Europe? Describe the Plain of Hungary. Why are so many harvesting machines sent to the Hungarian Plain from Canada? What are the leading products of Austria-Hungary?

REVIEW QUESTIONS.

How long is the Scandinavian Peninsula? Describe the western coast of Norway. Why are so many fish found near Norway? What celebrated whirlpool is on the west coast of Norway? Explain why the part of Norway within the Arctic Circle has such pleasant weather. How long is the day in summer at North Cape? What two races inhabit the peninsula of Scandinavia? What Yellow race lives in the northern part of Scandinavia? What are the chief exports of Norway and Sweden? How was Iceland formed? What two large islands form the leading portions of the Eritish Isles? Why is there so great a rainfall in the British Isles? Which is the most mountainous part of the British Isles? What are the chief natural productions of Great Britain and Ireland? What is the leading ship-building district in the world? Why is this district suitable for shipbuilding? Describe the government of the British Isles. Explain what is meant by the United Kingdom: By the British Empire. How are governors of British Colonies appointed ?

Describe the physical condition of France. What is the nature of the country in Holland and Belgium? What is the greatest difference between the appearance of these countries and of Canada? What celebrated battle was fought in Belgium? Are the regions of Europe north and west of the Alps well or poorly supplied with rain? Why is this so?

What are the chief productions of France, of Belginm, of Holland, of Germany?

What country ranks next to England in trade?

What is the general character of the surface of Russia? Why are there such large rivers in Russia? What is the nature of the climate of Russia? Why is there such a wide range of temperature in Russia? Why is there not enough rain in all parts of Russia? Why is the district around the Caspian Sea a salt marsh?

Asia.

What proportion of the earth's surface is covered by Asia? How much of the land surface is in Asia?

Why is the rainfall on the inner part of Tibet so light? Why are the lakes of Tibet salt? Where are the highest lakes in the world? What is the name of the highest mountain in the world? What is the highest mountain range in the world? Why do the rivers of India overflow their banks?

Why is the Desert of Gobi barren? Which is more barren-Gobi or Sahara?

What are monsoons? What influence do they have on the climate of Southern Asia? On the productiveness of the country? Where is the Dead Sea? Why is it so salt? Describe Arabia. What is the most noted production of Arabia?

What mountains run between Europe and Asia? What great plain in the north of Asia? What is the largest lake in the world? What three great rivers in the northern plain of Asia? What are tundras? What are steppes? What part of Asia has the largest forests? Where are the greatest grain fields of Asia?

What two great rivers have made a large part of the eastern part of Asia? Describe the delta plains of the Yellow River. What fractional part of the human race lives in China? To what race do the Chinese belong?

What part of the world has the largest rainfall? What are the three great river systems of India? How was the great plain of Northern India formed? What is the leading crop of the flood plain of India? What fractional part of the human race lives in India? Name the chief island: east and north-east of Asia. Make a list of the countries of Asia and their chief products.

Africa.

Why are the rivers of Africa not navigable far from the coast? What is notable in regard to the coast line of Africa. Why is the Sahara a desert? What is the general shape of a vertical section of Africa? What race inhabits most of Africa? Where is the Sudan? Why is it an important country? What European country controls the Sudan?

Where are the richest iron mines in the world? How does the Nile compare in length with the Amazon and the Mississippi? What large island is south-east of Africa?

Australia.

How does Australia compare with Canada in size? What is the nature of Australia near the coast? What is the nature of the central portion of Australia? Why are the lakes and marshes salt in the interior of Australia? Why are the largest of the Australian forests in the eastern part of the continent? Where are the great Australian gold mines found? To what race do the natives of Australia belong? Where are the most thriving Australian colonies? Name the most important islands and groups of islands north and east of Australia. Where are the Hawaiian Islands? To what country do they belong?

SUPPLEMENT.

0

Population of the Principal Cities of the World.

NORTH AMERICA.	Chile-	Deumark-	Norway and Sweden-
Bittish America-	Year. Population.	Year. Population.	Year. Population.
Year. Population.	1899 Santiago 320,000	1890 Copenhagen 875,000	1900 Stockholm 802,000
1901 Montreal 267,730	1899 Valparaiso 143,000	England and Wales-	1900 Christiania 226,000
1901 Toronto 208,041	Colombia-	1899 Greater London	1900 Gottenborg 126,000
1901 Quebec 68,840	1886 Bogotá 120,000	6,291,000	1900 Bergen 68,000
1901 Ottawa 59,928	1886 Panama 80,000	1901 Liverpool 684,000	Portugal-
1901 Hamilton 52,634	1000 1000000	1901 Manchester 544,000	1900 Lisbon 801,000
1901 Winnipeg 42,840	Ecuador—	1901 Birmingham 522,000	1900 Oporto 188,000
1901 Halifax 40,832	1897 Quito 80,000	1901 Leeds 428,000	
1901 St. John 40,711	1897 Guayaquil 51,000	1901 Sheffield 881,000	Rassia-
1901 London 37,983	Guiona-	1901 Bristol 829,000	1897 St.Petersburg 1,267,000
1898 St. John's 29,000		1901 Bradford 279,000	1897 Moscow .: 989,000
1901 Vancouver 26,183		1901 Cardiff 164,000	1897 Warsaw 638,000
1901 Victoria 20,816	1900 Paramaribo 80,000		1897 Odessa 405,000
1901 VIGLOTIA 20,010	1900 Cayenne 12,000	France-	1897 Riga 283,000
Central America-	Paraguay-	1896 Paris2,537,000	Scotland—
1895 Guatemala 65,000	1895 Asuncion 70,000	1896 Lyon 466,000	1898 Glasgow 760,000
1897 San Salvador 50,000		1896 Marseille 442,000	1898 Edinburgh 816,000
1900 Leon 45,000	Pern-	1896 Bordeaux 257,000	1898 Dundee 160,000
1900 Managua 80,000	1895 Lima 162,000	1896 Lisle 216.00	
1900 San José 25,000	1896 Callao 48,000	1896 Toulouse 150,000	Spala-
	1896 Arequipa 85,000	1896 Havre 120,000	1897 Madrid 512,000
Mexico-	1896 Cuzco 80,000	Germany-	1897 Barcelona 509,000
1895 Mexico 344,000	Uruguay-	1895 Berlin	1897 Valencia 204,000
1895 Guadalajara 84,000	1900 Montevideo 253,000	1895 Hamburg 625,000	1897 Malaga 125,000
United States-	1900 110108/1080 203,000	1895 Munich 411,000	Switzerland-
See page 208.	Venezuela-	1895 Leipzig 400,000	1900 Zurich 165,000
West Indies-	1891 Caracas 73,000	1895 Breslau 878,000	1893 Basel . 106,000
1899 Havana 236,000	1891 Vale. ia 89,000	1895 Dresden 836,000	1900 Geneva 93,000
1894 Port au Prince 50,000	1891 Maracaibo 34,000		1900 Bern 56,000
			1000 Dern 00,000
	EUROPE.	Ireland—	107.1
1899 Santiago 43,000	Austria-Hungary-	1891 Belfast 849,000	· ASIA.
1899 Matanzas 86,000	1890 Vienna1,364,000	1891 Dublin 286,000	Asiatic Russia-
1899 Cienfuegos 80,000	1896 Budapest 617,000	1891 Cork 99,000	1897 Tiflis 160,000
	1890 Prague 184,000	1891 Limerick 45,000	1897 Tashkend 156,000
SOUTH AMERICA.	1890 Trieste 158,000	Italy	1897 Baku 112,000
Argentiun-		1900 Naples 544,000	1897 Irkutsk 51,000
1898 Buenos Ayres 758,000	Belgium-	1900 Rome 512,000	China-
1895 Cordoba 47,000	1899 Brussels 561,000	1900 Milan 492,000	1899 Canton2,500,000
1895 La Plata 45,000	1900 Antwerp 282,000	1900 Turin 359,000	1899 Pekin1,500,000
Bolívia-	1900 Liege 171,000	1900 Palermo 292,000	1899 Tientsin
1896 La Paz 62.000	1900 Ghent 165,000		1899 Hankau 850,000
	Balkan States-		1899 Fuchau 650,000
1898 Sucre 27,000	1895 Constantinople	1900 Florence 216,000	
Brazil-	900,000	1900 Venice 157,000	1899 Shanghai 615,000
1892 Rio de Janeiro 522,000	1900 Bukharest 282,000	Netherlands-	British India-
1892 Bahia 200,000	1895 Saloniki 150,00	1900 Amsterdam 528,000	1891 Calcutta 862,000
1892 Pe- mbuco 190,000	1896 Athens 111,000	1900 Rotterdam 819,000	1891 Bombay 822,000
1892 40,000	1893 Sofia 47,000	1900 The Hague 205,000	1891 Madras 458,000
		ng ·····	

SUPPLEMENT.

Population of the Principal Cities of the World-CONTINUED.

			a opene											
Ba Year.	ritish India-		nt'd. opulation.	Ja Year.	pan-	Р	opulation.	Year. 1895	Mecca	60.000	Year. 1897	Port Said	P0	pulation. 42,000
1891 1891	Hyderabac Lucknow		415,000 278,000	1899 1899 1899	Tokyo Osaka Kyoto	••	1,440,000 821,000 858,000	1895 1895	Kandahár Jerusalem	50,000 41,000	1895 1895	Zanzibar Freetown	•••	80,000 30,000
1891 1891	Benares Delhi	•••	193,000	1899	Yokohama prea-		-	1895	Herát	80,000	1895 1895		•••	80,000 80,000
1891 1891 1891	Mandalay Rangoon Singapore			1900 St	Seoul m—		201,000	1897	AFRICA. Cairo	570,000	1890 1895		•••	29,000 5,000
	ench Indo-	hin	a		Bangkok nthwest Asi	8-	250,000	1897 1900	Alexandria		1898	OCEANI. Melbourne	•••	469,000
1895 1895	Hanoi Hué	••		1899 1895 1895	Teheran Smyria Damascus	•••	000 000	1895 1895 1895	Fez Morocco Johannesburg	140,000 140,000	1898 1898 1898	Sydney Adelaide Brisbane	•••	427,000 147,000 107,000
1895 E	Saïgon Ist India Isla			1895 1900	Tabriz Bagdad	••	100 000	1895 1896	Tananarivo Algiers	100,000 92,000	1898 1899	Auckland	•••	60,000 49,000
1900 1896	Manilla Surabaya	•••	350,000 125,000	1900 1895	Aleppo Ispahán	••	127,000 80,000	1890 1896	Cape Town Oran	83,000 81,000	1898 1899	Wellington Hobart	•••	47,000 40,000
1896	Batavia	••	115,000	1895	Kåbul	••	60,000	1835	Kuka	60,000	1900	Honolulu	••	89,000

Countries and Colonies.

	TH AMERICA.	8,	,000,000.	102,000,000.	Year. 1896	Greece		Area.	Population.	
Year. 1898	Belize		Area.	Population.	1901		••	25,000	2,433,000	
	Canada	••	7,500	34,000		Ireland	••	32,000	4,456,000	
1901	Costa Rica	••	3,450,000	5,338,883	1900	Italy	••	110,000	31,856,000	
1899 1899	Cuba	••	23,000	310,000	1894	Montenegro	••	3,300	227,000	
		••	43,000	1,572,000	1900	Netherlands	••	12,600	5,139,000	
1900	Guatemala	••	63,000	1,547,000	1898	Norway	••	125,000	2,122,000	
1894	Haiti	••	28,000	1,580,000	1894	Portugal	••	34,000	5,300,000	8
1897	Honduras	••	43,000	398,000	1900	Roumania	••	48,300	5,912,000	
1895	Mexico	••	767,000	12,631,000	1897	Russia	••	2,100,000	129,000,000	1
1898	Newfoundland	••	42,000	208,000	1901	Scotland	••	80,400	4,472,000	
1900	Nicaragua	••	49,500	500,000	1900	Servia	••	19,000	2,452,000	
1894		••	7,200	803,000	1898	Spain	••	198,000	18,226,000	
1900	United States	••	3,622,930	76,215,129	1900	Sweden	••	173,000	5,097,000	
0.017				40.000.000	1898	Switzerland	••	16,000	3,119,000	
	TH AMFRICA.		7,000,000.	40,000,000.	1895	European Turkey		61,000	6,086,000	
1899	Argentina	••	1,778,000	4,569,000	1901	Wales	••	7,400	1,720,000	
1895	Brazil	••	3,210,000	16,000,000						
1898	British Guiana	••	110,000	286,000	ASIA		17	,000,000.	876,000,000).
1894		••	567,000	2,300,000	1895	Afghanistan		212,000	5,000,000	
1900		••	294,000	3,110,000	1895	Arabia		1,000,000	1,050,000	
1895		••	514,000	4,000,000	1895	Asiatic Turkey		687,000	21,000,000	
1892	Dutch Guiana	••	46,000	72,000	1900	Baluchistan		130,000	500,000	
1890		••	120,000	1,275,000	1897	Borneo		290,000	1,750,000	
1895	French Guiana	••	47,000	30,000	1897	Celebes		71,000	2,000,000	
1897	Paraguay	••	98,000	556,000	1900	Chinese Empire	••	4,218,000	402,680,000	
1896		••	464,000	4,559,000	1891	India (British)	•••	1,560,000	300,000,000	
1900		••	72,000	882,000	1895	Indo-China (French)	••	138,000	17,000,000	
1894	Venezuela	••	594,000	2,444,000	1896	Java	••	51,000	26,125,000	
TRITE	OPE.		3,000,000.	400.000.000.	1899	Japan	••	148,000	46,542,000	
			265,000		1895	Korea	•••	82,000	10,000,000	
1898		••		44,744,000	1895		••	54,000	3,000,000	
1899	9	••	11,400	6,744,000		Nepal	••			
1893		••	38,000	3,310,000	1899	Persia	••	628,000	9,000,000	
1890		••	15,300	2,185,000	1900	Philippines	••	143,000	8,000,000	
1901		••	50,800	80,805,000	1897	Russia in Asie	••	6,560,000	22,697,000	
1896		••	204,000	38,518,000	1895	Siam	••	300,000	6,320,000	
1895	Germany		208,700	52,279,000	1900	Sumatra	••	161,000	3,209,000	

Europe 433, 743,000

207

Countries and Colonies.

(CONTINUED.)

AFRI	CA.	11,	500,000.	180,000,000.
Year.			Area.	Population.
1895	Abyssinia		194,000	5,000,000
1896	Algeria		185,000	4,429,000
1898	Cape Colony	• ••	221,000	2,202,000
1897	Egypt		400,000	9,811,000
1900	Kongo State		900,000	30,000,000
1894	Liberia		14,400	,068,000
1896	Madagascar	••	228,500	3,500,000
1895	Morocco		220,000	5,000,000
1895	Orange Free State		48,000	208,000
1900	Sahara		2,000,000	2,550,000
1895	Sudan		2,000,000	50,000,000
1898	Transvaal		119,000	691,000
1895	Tripoli		340,000	1,000,000
1896	Tunis	· • •	45,000	1,906,000
OCE/	ANIA.		8,500,00	0. 6,000,000.
1900	Hawaii		6,500	154,000
1895	New Guinea		811,000	971,000
1898	New South Wales		310,700	1,846,000
1898	New Zealand	·	104,500	748,000
1898	Queensland		668,500	494,000
1898	South Australia		904,000	867,000
1898	Victoria		88,000	1,175,000
1898	West Australia		1.060,000	168,000

Rivers and River Basins.

RIVER.	AREA OF BASIN, SQUARE MILES.	LENGTH IN MILES.
Amazon	 2,500,000	4,000
Kongo	 1,500,000	8,300
Nile	 1,400,000	. 4,000
Mississippi (Missouri)	 1,250,000	4,200
Plata	 1,250,000	2,800
Vangtze	 500,000	8,800
Volga	 500,000	2,300
Ganges	 450,000	. 1,80
St. Lawrence	 850,000	2,000
Danube	 800,000	2,000
Orinoco	 800,000	1,500
Columbia	 250,000	1,400
Colorado	 210,00	1,100

Area of Oceans.

	Square Mis.		Square Mis.
Pacific	Square Mis.	Indian	 23,000,000
Atlantic	85,000,000	Antartic	 7,000,000
	Arctic	4,000,000	

100

Average Height of Plateaus.

		Feet.			Feet.
Tibet		14,000	Groat Basin		4,000
Bolivia		12,000	Gobi	• •	4,000
Mexico	••	8,000	Brazil	••	2,000
Abyssinia		7,000	Switzerland		2,000

Leading Cities of the United States.

POPULATION, 1900 (over 100,000).

New York, N.Y	8,487,202]	Louisville, Ky	204,781
Chicago, Ill 1	1,698,575	Minneapolis, Minn	202,718
Philadelphia, Pa	1,293,697	Providence, R.I	175,597
St. Louis, Mo	575,288	Indianapolis, Ind.	169,164
Boston, Mass	560,892	St. Paul, Minn	168,065
Baltimore, Md	508,957	Kansas City, Mo	163,752
Cleveland, Ohio	881,768	Rochester, N.Y	162,608
Buffalo, N.Y	852,387	Denver, Colo	133,859
San Francisco, Cal.	842,782	Toledo, Ohio	181,822
Cincinnati, Ohio	825,902	Allegheny, Pa	129,896
Pittsburg, Pa	321,616	Omaha, Nob	102,555
New Orleans, La	287,104	Worcester, Mass	118,421
Detroit, Mich	285,704	Syracuse, N.Y	108,374
Milwaukee, Wis	285,815	New Haven, Conn .	108,027
Washington, D.C	278,718	Paterson, N.J	105,171
Newark, N.J	246,070	Fall River, Mass	104,863
Jersey City, N.J	206,493	Los Angeles, Cal	102,479

Height of Noted Mountains.

NAME.	Location.		Height in Feet
Aconcagua	Chile	••	22,422
Ararat	Turkey	••	17,260
Chimborazo	Ecuador	••	21,420
Dapsang	Tibet	••	28,278
Elburz	Russia	••	18,526
Everest	India	••	29,002
Кс з	East Africa	••	18,045
Sin dea	Hawaiian Islands	• •	4,040
Kilimanjaro	East Africa	••	19,600
Kanchanjanga	India		28,156
Logan	Canada	••	19,500
Mauna Loa	Hawaiian Islands	••	18,600
Mitchell	North Carolina		6,711
Mt. Blanc	France	••	15,810
Orizaba	Mexico	••	17,880
Pike's Peak	Colorado		14,147
Popocatepetl	Mexico	••	1.,784
St. Elias	Canada	••	18,010
Shasta	California	••	14,440
Vesuvius	Italy	••	8,948
Washington	New Hampshire	••	6,288
Whitney	California	••	14,898

AGCREGATE TRADE OF CANADA (IMPORTS AND EXPORTS) BY COUNTRIES, 1900.

Great Britain \$158,208,662	West Indies \$4,819,762
United States 185,591,577	France 5,889,708
Germany 10,422,544	China and Japan 2,755,582
Total Exports.	Total Imports.
Great Britain\$107,786,868	Great Britain\$ 45,472,294
United States 68,619 028	United States 116,972,554

TOTAL IMPORTS AND EXPORTS BY PROVINCES, 1900.

Exports.	Imports.
Ontario\$56,116,756	Ontario\$71,258,544
Quebeo 76,791,668	Quebec 79,508,622
Nova Scotia 12,608,973	Nova Scotia 10,646,716
New Brunswick. 14,165,506	New Brunswick. 6,673,709
Manitoba 3,568,675	Manitoba 6,691,864
British Columbia 17,851,812	British Columbia 10,560,532
P. E. Island 1,849,529	P. E. Island 502,565
N. W. Territories 9,441,804	N. W. Territories 1,101,840

PRODUCE OF MINES, 1900.

					Value Exported in 1898.
Coal	••	••		\$12,668,475	\$ 4,599,602
Gold	••	••	••	27,916,752	14,148,543
Silver	••	••	••	2,780,598	1,854,053
Nickel	••	••	•••	8,227,707	1,040,498
Lead	••	••	••	2,760,521	688,691
Copper	••	••	••	8,068,119	1,387,388
Gypsum	••	••	••	259,009	236,065
Iron	••	••	••	583,158	24,034

PRODUCE OF FISHERIES, 1899.

					Value Exported in 1900.
Codfish	••	••	••	\$3,738,223	\$2,294,688
Salmon	••	••		4,584,020	3,057,608
Lobsters	••		• •.	2,872,052	2,678,353
Herring	••	••	••	2,164,050	842,644

AGRICULTURAL PRODUCTS, 1900.

Exports			orts of 1898.
	\$11,995,488	Barley	\$1,010,425
Apples (green)	2,578,283	Peas	2,145,471
Maize	1,183	Flour	2,791,885
Hay	1,414,109	Oats	2,143,179

PRODUCE OF FOREST.

Value of Exports	Value of Exports
iu 1900.	in 1900,
Lumber\$23,746,761 Square Timber 2,018,746	Bark and Logs \$840,581

ANIMALS AND THEIR PRODUCTS, 1900.

1.1	Exports of 1900,		orts of 1900.
Cheese	\$19,856,824	Horses	\$1,166,981
Butter	5,122,156	Furs	1,806,966
Cattle	9,080,776	Wool	418,119
Bacon	12,471,509	Eggs	1,451,902

FOREST PRODUCTS OF THE DOMINION.

]	Per Cent.
Ontario	••	••				40.22
Quebec	••			••		82.92
Nova Scotia	••	••	••	••		8.40
New Brunswi	lok		••			7.75
British Colum	nbia	••	••	••		4.57
Prince Edwar	rd Island	••	••	••		2.35
Manitoba		••	••	••		2.12
Territories	••	••	••	••		1.67
						100.00

LONGEST CANADIAN RAILWAYS.

-					MILLES.
Canadian Pacific	••		••	••	6,874
Grand Trunk	••		••	••	8,158
Intercolonial and Pr	ince Edu	ward Isla	nd	••	1,585

CANALS.

RIVER ST. LAWRENCE AND LAKES-

			Length in Milos.	No. of Locks.	Rise in feet.
Lachine	••		81	5	45
Soulanges	••	••	14	5	84
Cornwall		••	11	6	48
Farran's Point	••		1	1	31
Rapide Plat		••	83	2	111
Galops		••	71	8	151
Murray	••	••	51		_
Welland	••	••	262	26	8262
Sault Ste. Marie	••	••	118	1	18
OTTAWA AND RID	EAU RI	VERS-			
Ste. Anne's Locks			1	1	8
Carillon		••		2	16
Chute à Blondeau			84 18	-	_
Grenville			51	5	438
Rideau	••		161	49	2821
Perth Branch	••	••	6	2	26
RICHELIEU AND	LAKE C	HAMPL	AIN-		
St. Ours Lock and	Dam		1 -	1	5

Chambly 12 9 74 NOTE.-The Soulanges Canal takes the place of the Beauharnois Canal.

NOTE 2.-Total length of navigable waters on the Rideau Canal is 1261 miles.

\$517--