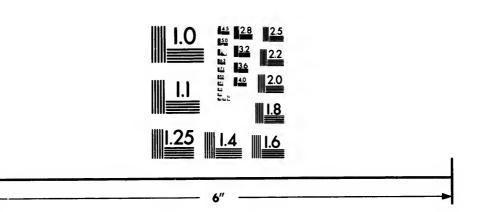


IMAGE EVALUATION TEST TARGET (MT-3)



Photographic Sciences Corporation

23 WEST MAIN STREET WEBSTER, N.Y. 14580 (716) 872-4503

SIM STATE OF THE S



CIHM/ICMH Microfiche Series. CIHM/ICMH Collection de microfiches.



Canadian Institute for Historical Microreproductions / Institut canadien de microreproductions historiques



(C) 1982

Technical and Bibliographic Notes/Notes techniques et bibliographiques

The to the

The poss of the filmination

Orig begi the

sion othe first

sion or ill

The shall TINU

Map diffe entir

begi right requ meti

The Institute has attempted to obtain the best original copy available for filming. Features of this copy which may be bibliographically unique, which may alter any of the images in the reproduction, or which may significantly change the usual method of filming, are checked below.				L'Institut a microfilmé le meilleur exemplaire qu'il lui a été possible de se procurer. Les détails de cet exemplaire qui sont peut-être uniques du point de vue bibliographique, qui peuvent modifier une image reproduite, ou qui peuvent exiger une modification dans la méthode normale de filmage sont indiqués ci-dessous.					
	Coloured covers/ Couverture de cou	leur			Coloured Pages de				
	Covers damaged/ Couverture endom	magée			Pages da Pages en	maged/ dommage	Ses		
	Covers restored an		e	V	Pages res		d/or lamii t/ou pelli		
	Cover title missing Le titre de couvert			V			, stained (tachetée:		
V	Coloured maps/ Cartes géographiq	ues en couleur			Pages de Pages dé				
	Coloured ink (i.e. c Encre de couleur (V	Showthre Transpare				
	Coloured plates an Planches et/ou illu				Quality o Qualité in	f print va négale de	ries/ l'impress	ion	
	Bound with other Relié avec d'autres						ntary ma ériel supp		re
	Tight binding may along interior mar La re liure serrée po distortion le long d	gin/ eut causer de l'on de la marge intérie	nbre ou de la eure		Seule édi Pages wi				
	Blank leaves adde appear within the have been omitted il se peut que cert lors d'une restaura mais, lorsque cela pas été filmées.	text. Whenever p I from filming/ aines pages bland ition apparaissent	ches ajoutées dans le texte,		Les pages obscurcie etc., ont	s totelem es par un été filmé	feuillet d'	rtielleme errata, u eau de fa	ne pelure,
V	Additional comme Commentaires sup	V	arious pagings.						
	item is filmed at th ocument est filmé a								
10X	14X	10	BX	22X	- T - T	26X		30X	
	12X	16X	20X		24X		28X		32X

The copy filmed here has been reproduced thanks to the generosity of:

National Library of Canada

The images appearing here are the best quality possible considering the condition and legibility of the original copy and in keeping with the filming contract specifications.

Original copies in printed paper covers are filmed beginning with the front cover and ending on the last page with a printed or illustrated impression, or the back cover when appropriate. All other original copies are filmed beginning on the first page with a printed or illustrated impression, and ending on the last page with a printed or illustrated impression.

The last recorded frame on each microfiche shall contain the symbol - (meaning "CON-TINUED"), or the symbol ▼ (meaning "END"), whichever applies.

Maps, plates, charts, etc., may be filmed at different reduction ratios. Those too large to be entirely included in one exposure are filmed beginning in the upper left hand corner, left to right and top to bottom, as many frames as required. The following diagrams illustrate the method:

L'exemplaire filmé fut reproduit grâce à la générosité de:

Bibliothèque nationale du Canada

Les images suivantes ont été reproduites avec le plus grand soin, compte tenu de la condition et de la netteté de l'exemplaire filmé, et en conformité avec les conditions du contrat de filmage.

Les exemplaires originaux dont la couverture en papier est imprimée sont filmés en commençant par le premier plat et en terminant soit par la dernière page qui comporte une empreinte d'impression ou d'illustration, soit par le second plat, selon le cas. Tous les autres exemplaires originaux sont filmés en commençant par la première page qui comporte une empreinte d'impression ou d'illustration et en terminant par la dernière page qui comporte une telle empreinte.

Un des symboles suivants apparaîtra sur la dernière image de chaque microfiche, selon le cas: le symbole -- signifie "A SUIVRE", le symbole ▼ signifie "FIN".

Les cartes, planches, tableaux, etc., peuvent être filmés à des taux de réduction différents. Lorsque le document est trop grand pour être reproduit en un seul cliché, il est filmé à partir de l'angle supérieur gauche, de gauche à droite, et de haut en bas, en prenant le nombre d'images nécessaire. Les diagrammes suivants illustrent la méthode.

1	2	3

1	
2	
3	

1	2	3		
4	5	6		

١t e pelure, çon à

errata d to


létails es du modifier

er une

ilmage

es

32X



UJ

A Stephinister

HISTORY

01

UPPER AND LOWER CANADA:

Tane Vilaheant

R. MONTGOMERY MARTIN. F.S.S.

UPPER



CANADA.

LONDON:
JOHN MORTIMER,
2, WIGMORE STREET, CAVENDISH SQUARE.

MDCCCXXXVI.

145216

F5072 M37

MARtin, R.M

LONDON:

PRINTED BY W. NICOL, 51, PALL MALL.

CONTENTS.

CONTENTS.

CHAPTER VI.

The C	commerce,	Shipping,	Impor	ts and	Exports	of Q	uebec
and	Montreal	-Value o	of the	Trade,-	-Weights	and	Mea-
sure	s,-Monet	ary System	Ban	ks. &c.		17	. 262

CHAPTER VII.

The	Government,	Laws,	Military	Defence,	and	Finan	ces	of
th	Canadas						p. 2	75

CHAPTER VIII.

Religion-Education and the Press-Social State-	Emi	gra-
tion—Wages, &c		
CONCLUSION	p.	333

ILLUSTRATIONS.

View of Quebec	To face Title.
Great Seal of Upper Canada	Title-page.
Lower Do	Last page.
Large Map	To face 1st Chapter.
Map of Lower Canada	4th Do.
—— Upper Do	

p. 262

TO THE

KING'S MOST EXCELLENT MAJESTY.

SIRE,

In placing before Your Majesty the present Edition of my Work on the Colonies, I avail myself of the opportunity to express my deep sense of gratitude for the patronage which Your Majesty was graciously pleased to bestow, in permitting me the distinguished honour of dedicating the first History of the British Colonies to the Sovereign of the greatest Colonial Empire in the World; and for the favour with which Your Majesty, and every branch of the Royal Family, have uniformly regarded forts, which had for their sole object the promotion of the public good.

Conceiving, SIRE, that my duty towards Your Majesty may be most gratefully manifested by a perseverance in my efforts to awaken the attention of the public to the importance of our Colonial Possessions, I have prepared the present Edition,

Emigrap. 304

nces of p. 275

Quebec d Mea-

р. 333

hapter. o.

0.

with a view principally to the instruction of the rising generation, and also, to convey information to those whose attention to the Colonies would not be attracted by an elaborate Statistical Work.

With truth may it be affirmed, SIRE, that the transmarine dominions of your insular Kingdom offer to the Agriculturist, measureless fields for pasture and tillage;-to the Manufacturer, an incalculable extension of the home market for the disposal of his wares;-to the Merchant and Mariner, vast marts for profitable traffic in every product with which Nature has bounteously enriched the Earth;—to the Capitalist, an almost interminable extent for the profitable investment of his funds; -and to the industrious, skilful, and intelligent Emigrant, an area of upwards two million square miles, where every species of mental ingenuity, and manual labour may be developed and brought into action, with advantage to the whole family of man. England has no need to manufacture beet-root sugar (as France) -her West and East India possessions yield an inexhaustible profusion of the cane; -grain (whether wheat, barley, oats, maize or rice,) every where abounds; -her American, Asiatic and African possessions contain boundless supplies of timber, corn, coal, iron, copper, gold, hemp, wax, tar, tallow, &c.; -the finest wools are the product of her South Asian regions; --cotton, opium, silk, coffee, eocoa, tobacco,

vai Ea

an sig an

of

we

ho lar In orl

he sh bu K

go eli to

fa

gr

to of

of the mation ld not

transffer to re and le exof his marts which to the e pro ndusea of every may dvanl has ance) d an whevhere

poscorn, &c. ; sian acco,

saltpetre, spices, spirits, wines and fruits, of every variety and to any extent, may be procured in the East and in the West, in the North and in the South of the Empire: - on the icy coast of Labrador as well as at the opposite Pole, her adventurous hunters and fishers pursue their gigantic game, almost within sight of their protecting flag; and on every soil, and under every habitable clime, Britons desirous of change, or who cannot obtain occupation at home, may be found implanting, or extending the language, laws and liberties of their Father-land. In fine, Sire, on this wondrous Empire the solar orb never sets,—while the hardy woodsman and heroic hunter, on the St. Lawrence and Ottawa, are shivering beneath a wintry solstice, the peaceful, but no less meritorious farmer and shepherd on the Kysna and Hawkesbury, are rejoicing over the golden grain and fleece of the Autumnal Southern clime; and every breeze that blows from the Arctic to the Antarctic circles is wafting over the unfathomable ocean myriads-

> ' Whose march is on the mountain wave, Whose home is on the deep.'

That an Empire, Sire, so extraordinary in its growth, and so exquisitely varied in its structure, is the result of blind chance, it would be impious to assert. Few will be found, with the hardihood of atheism, to deny that an overruling Providence guides the actions of men in their individual capacity; and it must be evident on the slightest reflection, that the same Power is exercised more apparently over man in his collective state,—over principalities, kingdoms, and empires. If, then, Sire, it be our duty in private life not to neglect, much less spurn, the blessings provided by an unseen but ever-present Being, how much more imperative is it to attend to those social duties, which our peculiar situation, as citizens of an almost illimitable empire, require to be performed?

It is grievous, however, Sire, to think how lamentably these duties have heretofore been neglected. Our Colonies, which, owing to their youth and distance from the parent state, ought to have excited and called into operation a larger share of maternal interest, have been sadly misused. The incalculable riches which, from the lap of abundance, they have ever offered to pour forth on the shores of Albion, have been fatuitously, in many instances, rejected; and the golden opportunity of binding with a silken chain of Commerce, the East, and the West, the North and the South of the Empire, too often sacrificed for the sake of private gain and the promotion of selfish interests. But, Sire, it is to be hoped that the progress of knowledge-the extension of colonial commerce—and the light of the Gospel, with which the ministers of our religion are illumining every land, will awaken attention to the Sta ma Me vili

in a with creather the

the bra un

hu pos rul and

ha

col

ho

Jar

ial capathe transmarine dominions of England; where the st reflec-Statesman, guided by the precepts of Christianity. nore apmay fortify our empire for ages; - where the state,-Merchant may in activity follow his peaceful and cies. If, vilizing pursuits; -where the Naturalist may delight e not to in scenes of exquisite and endless beauty, adorned vided by with every variety of the animal and vegetable ch more creation; -where the Philanthropist may exult in l duties, the progressive improvement of his fellow-creatures; n almost -and above all, where the Christian may rejoice in the anticipation of that prophesied kingdom, whose ink how branches and rootsare to extend throughout the been neuniverse.

In conclusion, Sire, I beg to express an humble but fervent hope, that the Supreme Disposer of events may long spare Your Majesty to rule over our vast Empire, whose extent, wealth and Power, may I trust, be made conducive to the happiness of our fellow creatures of every creed, colour and clime,—and I have the distinguished honour and gratification to subscribe myself,

SIRE,

YOUR MAJESTY'S

dutiful subject,
ROBERT MONTGOMERY MARTIN.

London Jan. 1836.

eir youth

have ex-

e of ma-

The in-

undance.

e shores

nstances.

binding

and the


pire, too

and the

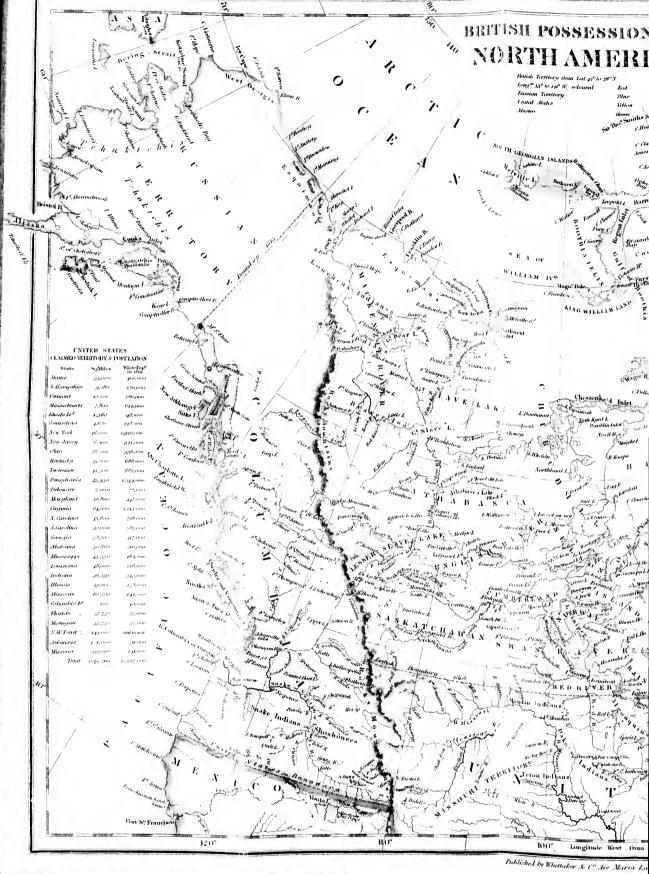
t is to be

e exten-

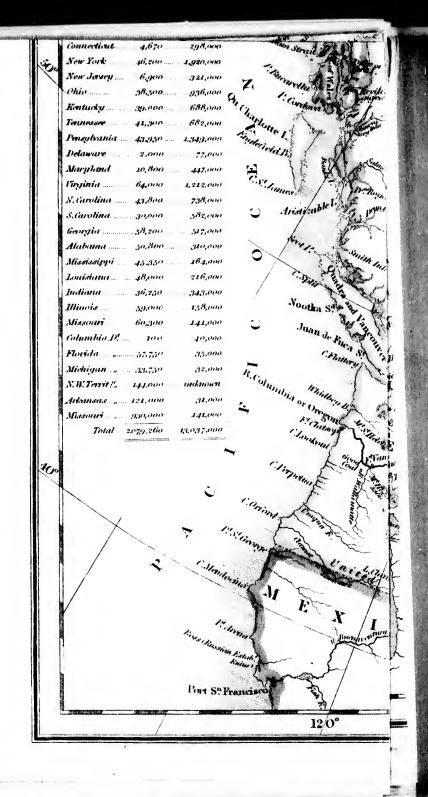
t of the gion are



SELECO MA LENOT ETOSE · purppunctust. 1.Erz Prince Educated 1897 ofthe mornet odes ovegr mint. mol. अनामा to2'25 Now Mannad 3 Mehille Sil 000'055 oponie ameri 000'001 openier sold, 1 mintime!! 000125 tolik op niviteri ind nochill seriotired dairied to next. VITTIM id though the And Substitutes of the Substitute of the Substit Land House of the Land of the WHILE vande bonn's Marie Tomestal to of Se in Bury Particul Travelory रजीति वेटांद्रियते od HSI 1193 S HT TO YHOTZI







13

I M

THE

COLONIES

OF THE

BRITISH EMPIRE.

CHAPTER I.

ISTORY OF CANADA—ITS DISCOVERY, COLONIZATION BY THE FRENCH, AND CAPTURE BY THE BRITISH, &c.

CANADA, so called from the Iroquois word Kanata, signifying a collection of huts, and which the early European discoverers mistook for the name of the country, embraces that portion of the American Continent which is bounded on the E. by the Atlantic Ocean and the Gulf of St. Lawrence; on the W. by the Pacific Ocean; on the N. by the Hudson Bay erritory; and on the S. by the United States, and by a part of New Brunswick. It contains, so far as an yet be estimated, an area of 350,000 square miles, and is now divided into two Provinces, called Upper and Lower Canada,—the boundary lines of which will be seen on the map.*

* In the large Edition of this Work the complex question of the boundaries of the British Possessions in N. America is fully iscussed.

VOL. I.

ti

0

P

CC

O

ai

th

fo

th

lo

ve

tic

th

W

CO

8

F

CO

the

No

in

ch

sai

ins

cat

wh Th

the

Pa

Several individuals claim the honour of having been the discoverers of this portion of the New World; but in a work, whose main object is to place before the British public, a faithful though succinct view of the actual state of the Colonies, a brief description of the early events relating solely to the Canadian Coast, is all that will be requisite.

The celebrated Italian adventurers, John, and his sons Sebastian, Louis, and Sanchez Cabot, who received a commission on the 5th of March, 1495, from Henry VII. of England to discover what Columbus was in search of-a North-west passage to the East Indies or China, or as the latter named country was then called, Cathay,* claim the honour of being the first discoverers of Canada. adventurers sailed in 1497 with six ships, and, early in June of the same year, discovered Newfoundland; whence continuing a westerly course, they reached the Continent of N. America, which the Cabots coasted (after exploring the Gulf of St. Lawrence) as far N. as 67.50 N. Lat. They returned to England in August, 1497; but although Sebastian subsequently performed three voyages to the New World, no settlement was effected on its shores. In 1500, Gaspar Cortereal, a Portuguese gentleman, visited the coast, and pursued the track of Sir John Cabot (who was knighted by our sovereign), but Cortereal and his brothers accomplished nothing

[•] We know nothing certain of the Spaniards having previously visited this part of America. The discovery of Columbus was in 1492, only five years previous to Cabot's voyage.

f having
the New
tives, whom they employed and sold as slaves. In
to 1502 Hugh Elliot and Thomas Ashurst, merchants
though
Colonies,
and solely
the requito the permission granted is not known. In 1527
an expedition was fitted out by Henry VII. by
the advice of Robert Thorne, a merchant of Bristol,
who reth, 1495,
the E. Indies, one of the ships attempting which was

lost.

Francis the First of France, piqued at the discoveries of Spain and Portugal, and having his ambition roused by the monopolizing pretensions of these two powers to the possessions in the New World, authorized the fitting out of an expedition, the command of which he gave to Giovanni Verrazano, a Florentine, who, on his second voyage, discovered Florida, and thence sailing back along the American coast to the 50° of lat., took formal possession of the country for his royal master, and called it 'La Nouvelle France.' On Verrazano's return to Europe, in 1525, without gold or silver or valuable merchandize, he was at first coldly received, but, it is said, subsequently sent out with more particular instructions, and directions to open a communication with the natives; in endeavouring to fulfil which he lost his life in a fray with the Indians. This however is denied; and it is asserted, that the capture of Francis the First at the battle of Pavia in 1525, prevented him from further explor-

colonies, and solely be requi, and his who reh, 1495, what Coassage to a ramed the hoda. The and, early bundland; y reached

Lawrence)
I to EngSebastian
the New
ts shores.

e Cabots

se gentletrack of overeign),

ed nothing

having preof Columbus yage. ing the coast, and that he returned to his native country, and died in obscurity. When the Government, however, ceased to follow up the result of Verrazano's formal acquisition of Canada, the Frenchmen of St. Maloes commenced a successful fishery at Newfoundland, which, so early as 1517, had 50 ships belonging to the English, Spanish, French, and Portuguese, engaged in the cod fishery on its banks. Jacques Cartier, a native of St. Maloes, engaged in the Newfoundland fishery, took the lead in exploring, at his own risk, the N. coasts of the new hemisphere. This bold and experienced navigator at last received a commission from his sovereign, Francis the First, and left St. Maloes 20th April, 1534, with two vessels of 60 tons each; arrived at Newfoundland on the 10th May; remained there 10 days, and then sailed to the northward; passed through the straits of Bellisle, changed his course somewhat to the southward, traversed the great Gulf of St. Lawrence (already known to Europeans), and, on the 9th July arrived in the Bay of Chaleurs, which he so termed on account of its heat. On the 24th July, Cartier was at Gaspé, where he erected a cross, surmounted by a fleur-de-lys, and on the 25th July, sailed for France with two native Indians. The enterprizing character of his royal master induced him to despatch Cartier in the following year with three larger vessels, and a number of young gentlemen as volunteers. The ships rendezvoused at-Newfoundland, and in August sailed up the St. Lawrence, so called from its being discovered on the 10th day of that month, being the festival of the

native Governesult of Frenchlfishery had 50 French, y on its loes, ene lead in the new navigator overeign, ril, 1534, at Newe 10 days, rough the hat to the Lawrence 9th July so termed y, Cartier rmounted lly, sailed he enterluced him year with oung genvoused at e St. Lawed on the

val of the

Saint of that name. Cartier anchored off Quebec, then called Stadacona, and the abode of an Indian chief, named Donnaconna. After leaving his ships secure, he pursued his route in the pinnace and two boats, until (on the 3rd October) he reached an island in the river, with a lofty mountain, which he named Mont-Royal, now called Montreal. losing many of his followers from scurvy, during his wintering at Stadaconna, which he named St. Croix, Cartier returned to France in 1536, carrying off by force Donnaconna, two other chiefs, and eight natives. The French court finding that no gold or silver was to be had, paid no further attention to La Nouvelle France or Canada, until the year 1540, when Cartier, after much exertion, succeeded in getting a royal expedition fitted out under the command of François de la Roque, Seigneur de Roberval, who was commissioned by Francis the First as Viceroy and Lieut.-General in Canada, Hochelaga (or Montreal), &c. Roberval despatched Cartier to form a settlement, which he did at St. Croix's Harbour on the 23rd August, 1541, but suddenly left it in the early part of the ensuing year. The Viceroy himself arrived in Canada in July, 1542, where he built a fort, and wintered, about four leagues above the isle of Orleans (first called the Isle of Bacchus); but for want of any settled plans, in consequence of the scurvy, and the insurrections and deadly hostility of the Indians, owing to Cartier's having in 1535 carried off the Indian Chief Donnaconna, and his attendants, (who had all perished in France), little

was accomplished.* Roberval's attention was called from Canada, to serve his sovereign in the struggle for power, so long waged with Charles V. of Spain; and Jacques Cartier, ruined in health and fortune, died in France soon after his arrival there. Roberval, on the death of Francis I. embarked again for Canada in 1549, with his gallant brother, Achille, and a numerous train of enterprizing young men; but having never afterwards been heard of, they are supposed to have perished at sea.

In 1576, Martin Frobisher was sent out by Queen Elizabeth, with three ships on discovery, when Elizabeth's Foreland, and the straights which bear his own name, were discovered. Frobisher mistaking mundic, mica or tale, for gold ore, brought large quantities of it to England, and was despatched by some merchants, with three ships in the following year, to seek for gold, and to explore the coast of Labrador and Greenland, with the view of discovering a N. W. passage to India. He returned without any other success than 200 tons of the supposed gold ore, and an Indian man, woman and child. In 1578, Martin Frobisher again sailed for the American continent, with no fewer than 15 ships, in search of gold, to the ruin of many adventurers, who received nothing but mica instead of gold ore; the

n

^{*} The narrative of these proceedings must be received with due allowance, as there is considerable discrepancy in the different historians; the statements of Hakluyt are here generally followed.

as called struggle f Spain; fortune, toberval, for Ca-Achille, ng men;

of, they y Queen en Elizar his own r mundic, uantities me merr, to seek ador and a N. W. ny other gold ore, In 1578, can conearch of who reore; the

eived with in the dife generally fact, however, shews the speculative avidity of mercantile adventure at that period.

For 50 years France paid no attention to Canada, and the few settlers or their descendants left by Cartier or Roberval, were unheeded and unsuccoured; but in 1598 the taste for colonial adventure revived, and Henry IV. appointed the Marquis de la Roche his lieutenant-general in Canada, with power to partition discovered lands into seigniories and fiefs, to be held under feudal tenure, and as a compensation for military service when required. Roche fitted out but one vessel, and unfortunately reinforced his crew with 40 malefactors from the prisons. It is sufficient here to state, that Sable island, a barren sand bank, and a rude part of Acadia (now called Nova Scotia), were first settled on, and afterwards abandoned; and that to private enterprize, rather than to royal decrees, the French nation were at last indebted for a permanent and profitable colonization in Canada. M. Pontgrave, a merchant of St. Malo, who had distinguished himself by making several profitable fur voyages to Tadoussac, at the mouth of the Saguenay river, engaged as an associate M. Chauvin, a naval officer, who obtained from Henry IV. in 1600, a commission, granting him an exclusive trade with Canada, and other privileges. Chauvin associated other persons with him in his enterprize, and made two successful trading voyages to Tadoussac, where the Indians gave the most valuable furs in exchange for mere trifles. Chauvin died in 1603, but commander De Chatte, or De Chaste, governor of Dieppe,

founded a company of merchants at Rouen, to carry on the fur trade on an extensive scale; an armament was equipped under Pontgrave and a distinguished naval officer named Samuel Champlain, who sailed up the St. Lawrence, as far as Sault St. Louis in 1603. On the death of Chauvin, which happened in the ensuing year, Pierre Dugast, Sieur de Monts, a calvinist, and gentleman of the bedchamber to Henry IV., received a patent, conferring on him the exclusive trade and government of the territory, situate between the 40° and 54° of lat.; and, although of the reformed religion, the Sieur was enjoined to convert the native Indians to the Roman Catholic tenets. De Monts continued the company founded by his predecessors, and fitted out an expedition in 1604 of four vessels, two of which were destined for Acadia, then an object of attraction. Suffice it to say, that trading posts were established at several places; the fur trade prosperously carried on; the Acadian colony neglected; and Quebec, the capital of the future New France, founded by Samuel Champlain on the 3rd July, 1608. The various Indian tribes contiguous to the new settlement, namely, the Algonquins, the Hurons, &c. who were at war with the Iroquois. or Five Nations, solicited and obtained the aid of the French; Champlain taught them the use of fire-arms, which the Iroquois also acquired from their English friends in the adjacent territory; and hence began the rainous wars, which have ended in the nearly total extermination of the Indians of the North American Continent, wherever

to carry n armadistinmplain, sault St. , which t. Sieur the bednferring t of the of lat.: e Sieur to the ued the tted out of which attracere estaperously d; and France. d July, uous to ins, the roquois, e aid of use of ed from rritory; ch have

the In-

herever

they have come in contact with the Europeans and their descendants. But little success attended the first colonization on the banks of the St. Lawrence; in 1622, 14 years after its establishment, Quebec had not a population exceeding 50 souls.* mischievous policy of making religion (and that of the Jesuit caste) a part of the colonial policy, long hampered the French settlers; and to remedy the distressed condition of the colony, the commerce of Canada, heretofore vested in the hands of one or two individuals, was transferred in 1627, to a powerful association called the Company of a hundred partners, composed of clergy and laity, under the special management of the celebrated Cardinal The primary object of the Company was the conversion of the Indians to the Catholic faith, by means of zealous Jesuits; the secondary, an extension of the fur trade, of commerce generally, and the discovery of a route to the Pacific Ocean and to China, through the great rivers and lakes of New France.

This company held Canada, or New France, with the extensive privileges of a feudal seigniory under the King, to whom were owing fealty and homage, and the presentation of a crown of gold at every new accession to the throne; with the right of soil, a monopoly of trade was granted, the King reserving for the benefit of all his subjects, only the cod and whale fisheries in the gulf and coasts of St. Law-

^{*} The first child born in Quebec of French parents was the son of Abraham Martin and Margaret L'Anglois; it was christened Eustache on the 24th October, 1621.

rence; and to such colonists as might not be servants of the company, was secured the right of trading with the Indians for peltries (skins), it being understood that, on pain of confiscation, they should bring all their beaver skins to the factors of the company, who were bound to purchase them at 40 sous a piece. Under the new system, "Protestants and other Heretics," as well as Jews, were entirely excluded from the colony, and a Jesuit corps was to be supported by the Company. Thus monopoly and bigotry went hand-in-hand, and no auspicious Providence attended the efforts of such a selfish and fanatic project.

The very first vessels despatched by the new religio-commercial-company for Quebec, were captured by the English. In 1628 a squadron of English vessels, under the command of Sir David Kertk, a French refugee, visited Tadoussac, and destroyed the houses and cattle about Cape Tourmente; Kertk and his little band next proceeded to Gaspé bay, where he met M. De Roquemont, one of the hundred partners, commanding a squadron of vessels, freighted with emigrant families, and all kinds of provisions; Roquemont was provoked to a battle, and lost the whole of his fleet, provisions, &c.; and the last hope of the colony of Quebec was blasted by the shipwreck of two Jesuit missionaries, on the coast of Nova Scotia, in a vessel laden with provisions for the starving colonists, who were now reduced to an allowance of five oz. of bread per day. Kertk, reinforced by some more English vessels, commanded by his two brothers, sent them up the St.

ins), it
on, they
factors
ourchase
system,
as Jews,
a Jesuit
Thus
and no
f such a

new reere capdron of
ir David

be ser-

right of

and dermente;
c Gaspé
e of the
of vesall kinds
o a batns, &c.;
bec was
ionaries,
len with
ere now
per day.
vessels,
p the St.

Lawrence, when they easily captured Quebec, on the 20th July, 1629: and, on the 20th October, Champlain arrived at Plymouth, on his return to France, most of his countrymen having however remained in Canada. While Quebec was being captured by Kertk and his English squadron, peace was under ratification between England and France; and in 1632, (the latter power having previously opened a negotiation with England), Quebec, Acadia (Nova Scotia), and Isle Royal (Cape Breton), were ceded to France, and Champlain resumed the government of Canada. The Jesuits, with their accustomed zeal, commenced anew their efforts; and from this period to the final British conquest in 1760, a rivalship and growing hostility, partly religious and partly commercial, took place between the French and English settlers in North America, which were evinced by mutual aggressions, while profound peace existed between their respective sovereigns in Europe.

In 1644 Montreal was ceded to the religious order of Sulpicians of Paris, whose property it became, and the gradual breaking down of the monopoly of the 100 partners, encouraged the spread of colonization and an attention to agriculture, instead of an exclusive consideration for the precarious traffic in furs. In 1663 the proceedings of the company became so obnoxious, that the King of France decided upon the immediate resumption of his rights, and the erecting of Canada into a royal government: Monsieur de Mesy was appointed governor, and proceeded from France to Queber with 400 regular

troops; and 100 families as settlers, with cattle, horses, and implements of agriculture.

Under the Royal jurisdiction, the Governor, a King's Commissioner, an Apostolical Vicar, and four other Gentlemen, were formed into a Sovereign Council, to whom were confided the powers of cognizance in all causes, civil and criminal, to judge in the last resort according to the laws and ordinances of France, and the practice of the Parliament of Paris, reserving the general legislative powers of the Crown, to be applied according to circumstances. This Council was further invested with the regulation of commerce, the expenditure of the public monies, and the establishment of inferior Courts at Three Rivers and Montreal.

This change of Canada, from an ecclesiastical mission to a secular government, was owing to the great Colbert, who was animated by the example of Great Britain, to improve the navigation and commerce of his country by colonial establishments. The enlightened policy of this renowned financial Minister of Louis XIV. was followed by the success which it deserved. To a regulated civil government was added increased military protection against the Iroquois Indians; the emigration of French settlers to New France was promoted by every possible means; and a martial spirit was imparted to the population, by the location in the colony of the disbanded soldiers of the Carignan regiment (consisting of 1000 foot,) and other troops, whose officers became the principal seigneurs of the car, and covereign s of cogjudge in rdinances of Paris, e Crown, s. This allation of monies, at Three

h cattle,

esiastical wing to example tion and shments. d finand by the civil gorotection ation of noted by was imn in the Carignan r troops, rs of the

colony, on condition of making cessions of land under the feudal tenure, as it still exists, to the soldiers and other inhabitants. The ambitious projects of Louis XIV. require no comment. They were not confined to Europe, but embraced every part of the globe, wherever the wily monarch or politic Colbert thought it practicable for Frenchmen to find a footing. With this view, the French West India Company was re-modelled, and Canada added to their possessions, subordinate to the crown of France, with powers controlled by His Majesty's Governors and Intendants in the different Colonies. The royal edict, conferring civil and military powers on the West India Company, similar to those granted to our East India Company, after stating the motives of the sovereign, thus proceeds:-

'We hereby establish a West India Company, to be composed of persons already interested in the Continent of America, and others of our subjects who may wish to become stockholders, for the purpose of carrying on the commerce of that country, from the river Amazon to the Oronoco; likewise the islands Antilles (possessed by Frenchmen), Canada, L'Acadie, both continent and islands, from the North of Canada to Virginia and Florida; also the coast of Africa, from Cape Verd to the Cape of Good Hope, so far as the said Company may be able to penetrate, whether the said countries may now appertain to us, as being, or having been, occupied by Frenchmen, or in so far as the said Company shall establish itself by exterminating or conquering the natives or colonists of such European nations as are not our allies.'

The following curious particulars shew more clearly the object and intentions of the founders of this once celebrated Company:—

1. 'The Company is bound to carry out a sufficient number of priests, and to build churches and houses for their accommodation, and for the performance of their holy functions. 2. An interest in the Company should not derogate from the privileges of the nobility of the kingdom. 3. The stock or shares were made transferable, and the revenue or profits of them alone could be attached for debts owing by the holders, even to the King himself. 4. The Company was to enjoy a monopoly of the territories and the trade of the colonies thus conceded for 40 years: it was not only to enjoy the exclusive navigation, but his Majesty conferred a bounty of 30 livres on every ton of goods exported to France; and such imported colonial merchandize as had paid the custom and other duties on consumption, could be re-exported by the Company, without any charge of export duty. 5. The company was not only endowed as seigneur with all the unconceded lands, but invested with the right of extinguishing the titles of seigniories granted or sold by previous companies, on condition of reimbursing the grantees and purchasers for their costs and improvements. 6. The King assumed all claims of previous companies established in the colonies by himself or his predecessors; and the new Company was invested with all the seigniorial rights and dues already borne by the inhabitants as seigniorial vassals, with power to commute or modify them, as well as to make new grants or sales. 7. The Company was to have a right to all mines and minerals, the power of levying and recruiting soldiers within the kingdom, manufacturing arms and ammunition for the defence of their possessions, building forts, and even declaring and carrying on war by sea and land against the native Indians or neighbouring foreign colonies, in case of insult. 8. To add to the splendour of the Company, a coat of arms was also granted; but it was ordered that when those arms should be affixed to warlike instruments and equipments, they should be surmounted by the royal arms of France. 9. The administration of justice was to be according to the laws and ordinances of the kingdom and the custom of Paris, and no other custom was to be introduced into the colonies. 10. To encourage emigration, as well as to gratify the present in-

1

nt number habitants, all colonists and converts professing the Romish eir accomfaith, were declared capable of enjoying the same rights in ctions. 2. France and in the Colonies as if they had been born and refrom the sided within the kingdom. 11. Lastly, in this munificent e stock or edict, his Majesty agrees to advance one-tenth of the whole r profits of stock, without interest, for four years, subject to a proportion ne holders, of all losses which might be incurred during that period by the to enjoy a Company.' lonies thus exclusive 0 livres on imported

ther duties

any, with-

is not only ut invested

es granted

imbursing

rovements.

nies estab-

s; and the

rights and al vassals,

s to make

a right to

recruiting

nd ammuforts, and

against the

in case of

, a coat of

hen those

uipments,

ance. 9.

Paris, and

nies. 10.

resent in-

As might have been expected, the proceedings of this Company soon excited general murmurs in Canada; and, in two years, namely on the 8th April, 1666, the Royal Arrêt of the Council of State granted to the Canadians (as the French colonists are termed), the trade in furs, subject to an allowance of one-fourth of all beaver skins, and one-tenth of all buffalo skins, and the total reservation to the Company of the trade of Tadoussac, situate about 75 miles below Quebec, at the mouth of the Saguenay river. This arrangement, although intended to diminish the temptation to smuggling, which exclusive privileges and high duties engender, failed to produce the expected result; and the records of the colony present the usual routine of contraband artifices for evading the payment of heavy duties on merchandize. War was continued to be waged by the French colonists against the Iroquois, or Mohawk Indians (who were in alliance with the English colonists, then occupying the territories around New York); and a French army, consisting of 28 companies of regular troops, and the whole militia of the colony, marched 700 miles from Quebec into the Mohawk territory, during the depth of winter, for the purpose of utterly extirpating the Indians,

who, however, retired, leaving only a few women, children, and sachems (old men), who were mercilessly slain by the disappointed Frenchmen. For purposes of military defence, forts were constructed at the mouths of the river Sorel and Chambly; and, by a royal edict, the Canadians were directed to concentrate their settlements, no lands being permitted to be cleared or cultivated but such as were contiguous to each other.* This circumstance accounts for the peculiar military style of the French Canadian townships, and is one of the causes of the S. E. frontier having been nearly deserted, and exposed to the territorial pretensions of the United States.

Unhappily for the colonists, the Governor General (then more than 70 years of age) confirmed, in 1667, to the West India Company within Canada, the same rights, privileges, and authorities, as had been enjoyed by the unfortunate company of 100 partners before mentioned; but Monsieur De Talon, the Intendant, a man of profound views, soon perceived that it was the natural interest of the Company to discourage colonization. He represented to the minister Colbert the absolute necessity of the total

There was good cause for this edict, by reason of the retaliation of the Iroquois for the murder of their wives and children, and the transportation of their warriors in chains to the galleys in France, whenever the French colonists could come upon their villages by surprize. The Marquis de Tracy made one incursion into an Iroquois settlement. The Indians saved themselves by flight; but a few old men, women, and children, were slaughtered by the French, and the massacre was celebrated by a *Te Deum*, in the cathedral of Quebec, by order of the Governor General!

resumption of the rights of the crown; drew his attention to the means of obtaining abundance of warlike instruments and naval stores within the colony, pointed out the iron mines of St. Maurice, the oak and pine masts on the borders of the St. Lawrence for ship building, the capabilities of the coil for growing abundance of hemp, &c., and, in fact, at last prevailed; so that, in 1674, the King of France resumed his rights to all the territories conceded to the West India Company, assumed their debts and the current value of their stock, and appointed a Governor, Council, and Judges, for the direction of the Canadian colonies.

A minute detail of local occurrences would be out of place in a work of this nature;* it may be sufficient to say, that from this period (1674), when the population, embracing converted Indians, did not exceed 8,000, the French settlement in Canada rapidly progressed, and as it rose in power, and assumed offensive operations on the New England frontier, the jealousy of the British colonists became roused, and both parties, aided alternately by the Indians, carried on a destructive and harassing border warfare. And here it may not be amiss to observe, how much the progress of the British colonists in New York, New England, &c., and the

VOL. I.

women,

re merci-

en. For

nstructed

bly; and,

d to con-

permitted

ere conti-

accounts

Canadian

the S.E.

cposed to

r General

, in 1667,

the same

been en-

partners

alon, the

perceived

npany to

o the mi-

the total

of the re-

wives and

n chains to nists could

s de Tracy

he Indians

omen, and

massacre

luebec, by

ates.

^{*} In 1682, the Mississipi (which the Canadian Indians had previously discovered to the French) was descended to the sea by M. de la Sules, and all the country watered by that mighty river taken nominal possession of in the name of Louis XIV., in honour of whom it was called Louisiana,

prosperity of the French in Canada, were influenced during successive years by the strength and moral character of their respective sovereigns. I may allude, for instance, to the licentious reign of Louis XV., and the vigorous administration of William III., during whose governments the progress of their respective colonies was retarded or advanced by the example or stimulus afforded by the mother country; thus demonstrating how much, under a monarchy, the character and happiness of nations are influenced by the principles and habits of their rulers.

For many years, the French in Canada made head against the assaults of their less skilful; but more persevering neighbours, owing to the active cooperation and support which they received from their Indian allies, whom the British were by nature less adapted for conciliating; but at length the latter, seeing the necessity of native co-operation, conciliated the favour of the aborigines, and turned the tide of success in their own favour. lities waged by the Indians were dreadful. little value on life, they fought with desperation, and gave no quarter; protected by the natural fastnesses of their country, they chose in security, their own time for action, and when they had enclosed their enemies in a defile, or amidst the intricacies of the forest, the war whoop of the victor and the death shriek of the vanquished were almost simulteneously heard; and while the bodies of the slain served for food* to the savage, the scalped head of

^{*} According to the French historians of the day.

ere influenced h and moral rns. I may ign of Louis of William progress of or advanced y the mother ich, under a of nations are f their rulers. a made head il; but more e active coceived from ere by nature t length the co-operation, , and turned The hostiul. Setting desperation. natural fastcurity, their ad enclosed e intricacies tor and the most simulof the slain ped head of

he day.

the white man was a trophy of glory, and a booty of no inconsiderable value to its possessor.* The Canadians themselves sometimes experienced the semorseless fury of their Indian forces. 36th of July, 1688, Le Rat, a chief of the Huron ribe, mortified by the attempt of the French commanders to negotiate a peace with the Iroquois or Five Nations, without consulting the wishes of their Huron allies, urged his countrymen, and even stimulated the Iroquois, to aid him in an attack on Montreal. The colonists were taken by surprize, a thousend of them slain, and the houses, crops, and cattle on the island destroyed. Charlevoix, in his history of La Nouvelle France, says of the Indians, Ils ouvrirent le sein des femmes enceintes pour en arracher le fruit qu' elles portoient, ils mirent des enfans tout vivant a la broche, et contraignirent les meres de les tourner pour les faire rôtir!' The French, reinforced from Europe, sent a strong force in February, 1690, who massacred the greater part of the unresisting inhabitants of Shenectaday. According to Colden, p. 78, the Indians whom the French took prisoners in the battle at Shenectaday, were cut into pieces and boiled to make soups for the Indian allies who accompanied the French! Such were the desolating effects of European colonization on the continent of America, equalling, in fact, as regards the destruction of human life, the miseries

^{*} For every human scalp delivered into the Canadian War Department, a sum of 40 livres was paid; to our credit be it said, such barbarism was not pursued by the New England Colonies.

inflicted by the Spaniards on the more peaceful and feeble Indians of the West India islands.

The massacre of the Indians at Shenectaday by the French, had the effect of inducing the Iroquois and other nations to become more closely attached to the English; and the French were compelled to act on the defensive, and keep within their own territory. Our countrymen at Albany were at first so much alarmed at the determined hostility of the French, that they prepared to abandon the territory; but, at this crisis, the New England colonies came to an understanding, and formed a coalition for their mutual defence. Commissioners were sent to New York, and a mission despatched to London, explaining their views, and soliciting aid towards the successful completion of the naval and military expedition which was planned against the French settlements in Canada, in 1690.

fe

us

of

18

si

In

What a signal change had taken place in the views and relative position of the parties, when, but a few years after, those very colonists sent to France—whose dominion in Canada they had been the chief instruments in annihilating—for succour and support in their war of independence against Great Britain!

The plan of attack on Canada by the New England colonists, which they fitted out at an expence of £150,000 (a heavy one to them at that period), was twofold—1st, by land and inland navigation on the southern frontier of the French; and, 2nd, by a fleet, under Sir W. Phipps, with a small army on board, which was sent round by sea from Boston to attack Quebec. The force of the English

ctaday by a Iroquois y attached npelled to rown terat first so ity of the territory; onies came on for their nt to New n, explainwards the d military

he French

when, but
to France
in the chief
ind support
it Britain!
New Engint an exim at that
land naviinch; and,
th a small
y sea from
ine English

was undisciplined; it consisted of colonists who were stimulated by deadly resentment to avenue the murder of their numerous relatives and friends who had been slain by the French and their Indian arlies. Quebec was formally summoned by Sir W. Phipps to surrender, and bravely defended by the Sieur de Frontenac, who compelled his foes to return to Boston with considerable loss in ships and men, owing to the delay and bad management of the commander, who, had he persevered in his efforts, would undoubtedly have starved out the garrison. The attack on Quebec by land, had, without waiting for co-operating with the fleet, previously failed; so that the French were thus enabled to meet and defeat their enemies in detail, a policy which a good general, when assailed by superior numbers, will usually adopt.

The French, feeling secure in their dominions, pushed forward their out-posts with vigour by means of the fur traders,* and more than ever alarmed

* The fur trade, which so long excited the cupidity and hostility of the English and French in their early intercourse with the American continent, is thus described by the intelligent writer of a pamphlet printed and published in Canada, in 1828, relating to the political annals of the colony.—It consisted of two parts: 1st. The trade carried on at the great annual fairs in the cities, particularly in Montreal, where the Indians themselves brought their furs to market. This local trade was open to all the colonists, subject to a contribution of one fourth of the beaver, and one tenth of the buffalo skins, to the French King, which right his Majesty farmed out to certain patentees, or farmers general. These farmers general, by an abuse common in French finances, contrived to purchase most of the furs, but more particularly the beaver and buffalo,

the contiguous English colonists, who now became daily convinced of the impossibility of both nations

from the merchants, blending together into one transaction the receipt of the contribution, and the purchase of the remainder; and this species of monopoly continued till the year 1701, when the merchants obtained a royal edict for the establishment of a company, to consist of all persons willing to become associates, for shares of 50 livres each. Holders of 20 shares were entitled to deliberate in all meetings, and might be chosen Directors of the Company. The whole of the beaver trade, and the claims of the Crown upon it, were granted for the consideration of an annual contribution to the Colonial Treasury of 60,000 livres. With the combined views of checking the contraband trade to New York, and encouraging the exertions of the inland traders, a liberal minim m price in money was fixed by this edict for beaver skins, distinguished into three qualities, averaging 2 livres 13 sous, or about 2s. 3d. sterling, per pound. 2nd. The second part of this trade extended to the distant posts and places, whence the Indians could not be expected to bring their furs to the Montreal fair. Licenses were granted to carry on this trade, as a royal bounty to old officers, or to the poor gentry of the colony, which they sold to the inland traders. The extent of trade allowed to each license was merchandize to the amount of one thousand crowns, to carry which, and to convey the returns, the purchaser of the license was bound to employ two canoes, with crews of six men in each. The seller of the license had also the right of furnishing merchandize suitable for this trade, to the amount before mentioned, at an advance of 15 per cent. upon the market price, making, with the annual price of the license, namely, six hundred crowns, a handsome income, in those times of comparative economy. A successful adventure, under such a license, generally gave to the merchant a profit of 400 per cent. on the merchandize, and 600 crowns to each of the canoe-men. But an essential part of this regulated trade should be more particularly alluded to: the canoe-men were not only entitled to provisions and clothing, but interested in the result of the adventure, by having a legal right to divide

remaining as rivals on the same continent; the French seeking dominion by military power and conquest—the English by an extension of the arts of peace, aided by a liberal spirit. The latter, therefore, resolved on using every possible means for the total expulsion of their Gallic neighbours from Canada, who refused the offer made to them to remain pacific while the mother countries were at war. The main object of Frontenac was to take possession of every point calculated to extend the dominion of France; to cut off the English from

the surplus of the returns, after the cost of license, merchandize, and 400 per cent. profit to the merchant, had been reimbursed. Those privileges excited a spirit of enterprise among the young colonists; and almost every father of a family looked to the inland fur trade as a means of regular employment to part of his children. This employment had also peculiar attractions; and the canoe-man, though originally intending merely to obtain a little money to be employed in clearing and stocking a farm, frequently dissipated his share of the returns, and undertook another voyage. In this manner, the avails of the fur trade were not so subservient to colonization as the King expected; but they must have contributed something towards the improvement of the country; and, in a political point of view, the effects of this trade upon the colonial population were important, in breeding up a class of men familiarised with the dangers and privations of a long inland navigation, and fitting them to co-operate with the Indian allies of France in harrassing the British colonies. The brilliant accounts given by the canoe-men of the scenes which they had visited, combined with the military spirit diffused among the settlers by the disbanded soldiers, rendered the Canadian militia ambitious to accompany the regular forces in desultory warfare; and, for many years before the conquest, it was the common boast of a Canadian, that he had been employed in an expedition against the English on the Belle Rivière or Ohio.

w became h nations transaction of the retill the year

for the ess willing to
Holders of
s, and might
f the beaver
granted for
the Colonial
ws of checkouraging the
m price in
listinguished
about 2s. 3d.

the Indians he Montreal e, as a royal the colony, ent of trade nount of one

two canoes, license had or this trade, 15 per cent. price of the income, in

the returns,

ll adventure, hant a profit wns to each is regulated

e canoe-men it interested tht to divide

the fur trade; and, finally, to hem them in between the Highlands of Nova Scotia and the Alleghany Mountains. He began by checking the incursions of the Iroquois, whom he weakened so much by destructive warfare, and hemmed so closely in by a judicious distribution of military stations or forts, as to prevent them ever after from making an impression on Canada, such as they had been wont to produce. Frontenac's next step was the preparation, in 1697, of a large armament to co-operate with a strong force from France, which was destined for the conquest of New York; but while the brave and active Canadian Governor was preparing to take the field, the news arrived of the treaty of peace between France and England, concluded at Ryswick, 11th Sept. 1697, much to the dissatisfaction of Frontenac, who died in the following year.

The renewal of the war between Great Britain and France in May, 1702, soon led to acrimony and hostility in America; and the cruel persecutions of the Protestants in France caused a religious animosity to be superadded to the hatred entertained by the New Englanders towards their neighbours, whose numbers had now increased to about 15,000. In 1708 the Marquis de Vaudreuil carried his operations into the British frontier settlements, having previously negociated for the neutrality of the Iroquois, who were flattered by being treated as an independent power; but the destruction of the village of Haverhill, and the massacre of some of its inhabitants, compelled the Canadians again to assume a defensive position. The New Englanders made every preparation for an attack on Montreal by land; but the English forces

t.l

ng an imen wont to e preparaco-operate as destined the brave ng to take of peace Ryswick, faction of at Britain mony and cutions of us animoned by the rs, whose In 1708 tions into oreviously who were

it power;

erhill, and

compelled

position.

ion for an

ish forces

in between

Alleghany

incursions

much by

ely in by a

s:or forts,

destined for the co-operation by the St. Lawrence river were required for Portugal; and thus the Marquis de Vaudreui! had time to make better preparations for defence. The ensuing year (1709) was spent by the English in reducing Acadia, now Nova Scotia; and when the combined land and sea expedition against Canada took place in 1711, it was so ill-managed, and the British fleet, owing to tempestuous weather and ignorance of the coast, met with so many disasters, losing by shipwreck in one day (the 22nd of August), 8 transports, 884 officers, soldiers, and seamen, that the expedition returned to Boston, and the restoration of peace between France and England by the treaty of Utrecht in 1713, left the former yet a little longer to harrass and molest the British colonists along the Canadian frontier.* The Marquis de Vaudreuil availed himself of the peace to strengthen the fortifications of Quebec and Montreal; the training of the military—amounting to 5,000 in a population of 25,000†—was carefully attended to-barracks were constructed-and a direct assessment levied on the inhabitants for the support of the troops and the erection of fortifications. During ten years of foreign and internal tranquillity, the trade and property of Canada made rapid progress; in 1723, 19 vessels cleared from Quebec, laden with peltries, lumber, stones, tar, tobacco,

† Quebec in 1720 had a population of 7,000, and Montreal of 3,000.

^{*} So impregnable was Quebec then considered, that the Wisigs of that day made its attempted capture one of the articles of impeachment against Harley, Earl of Oxford.

flour, pease, pork, &c.; and six merchant ships and two men of war were built in the colony.

The death of the Marquis de Vaudreuil in October, 1725, was deservedly lamented by the Canadians. He was succeeded in 1726 by the Marquis de Beauharnois, (a natural son of Louis XIV.) whose ambitious administration excited yet more the alarm and jealousy of the English colonists of New York and New England, while the intrigues of the Jesuits with the Indians, contributed not a little to bring about the final struggle for dominion on the American Continent, between the two most powerful nations of Europe.

The war between Great Britain and France in 1745, led to the reduction in that year of Cape Breton, by a British naval and military force, combined with the provincial troops of the New England Colonies; but the successful battle of Fontenoy roused the martial spirit of the Canadians to attempt the re-conquest of Nova Scotia, in 1746 and 1747, in which they failed, and the treaty of Aix-La-Chapelle in 1748 suspended further hostilities. Commissioners were then appointed to settle a boundary line between the British and French territories in North America.

it

W

W

C

co tl

t

The object of the French was to confine the English within the boundary of the Alleghany mountains, and prevent their approach to the Lakes, the St. Lawrence, the Mississippi, (where the former were now establishing themselves), and their tributary streams. The Canadian Government, without any authority from home, and accompanied by a

n October, Canadians. s de Beaunose ambialarm and York and esuits with oring about American

ful nations

ships and

France in Cape Brecombined ngland Conoy roused ttempt the d 1747, in a-Chapelle mmissionindary line in North

e the Enginy moun-Lakes, the the former heir tribunt, without inied by a display of military pomp, calculated to impress on the minds of the Indians the idea that France would assert her territorial right to the limits marked, proceeded to survey the projected line of demarcation between the possessions of France and those which the Canadian Governor was pleased, in his liberality, to assign to England; leaden plates, bearing the royal arms of France, were sunk at proper distances, and the whole ceremony was concluded with much formality. Such an imprudent step, it may be imagined, seriously alarmed the Indians, as well as the English, and terminated in their active co-operation for the utter expulsion of the French from North America.

In pursuance of the line of policy marked out by the French counsels at home and in Canada, the Jesuits were employed to intrigue with the Acadians or descendants of the early French inhabitants, with the view of prevailing on them to quit Nova Scotia, and resort to a military post now established beyond its frontier, on the Canada side, where a new colony was to be formed, in aid of which the royal sanction was granted for an appropriation of 800,000 livres. Cornwallis, the Governor of Nova Scotia, soon convinced the French that he was aware of their proceedings; he caused a fort to be erected opposite the French, near the Bay of Fundy, on the side of the river Beaubassin; placed it under the command of Major Laurence, and caused to be captured at the mouth of the St. John river, a vessel laden with supplies for the French. While these measures were in progress, the French commenced enforcing their

power along the line of demarcation they had marked out; three individuals who had licenses to trade from their respective English Governors with the Indians on the Ohio were seized by the French, and carried prisoners to Montreal, whence, after severe treatment and strict examination, they were at length liberated, with injunctions not to trespass on the French territories.

The intrigues of the Jesuits with the Iroquois to detach them from the English, were so far successful that the Indians permitted the French to erect the fort La Presentation, near their border; and, but for the perseverance and wonderful influence of Sir William Johnston, the wily character of the Canadians, would have gone far to frustrate the confederacy forming between the English and Indians for the expulsion of the French; whose downfall was ultimately occasioned by the corruption that prevailed within the colony, and the scandalous jobs that the very highest authorities not only winked at but profited by. The arrival of the Marquis du Quesne de Menneville, in 1752, as Governor of Canada, Louisiana, Cape Breton, St. John's and their Dependencies, gave indications that hostilities might soon be expected in Europe; and the activity of the Marquis was displayed* in training and organizing the militia for internal defence; detachments of regulars,

te

b

N

E

S

u

h

N

h

go F

fe

^{*} In this year a 74 gun-ship was built for the government in Canada, but owing to some mismanagement she was hogged in launching near Cape Diamond. Two cargoes of Canadian wheat were shipped at the same period for Marseilles; the arrival of which was very justly hailed with great satisfaction in France.

at length s on the oquois to uccessful erect the and, but ice of Sir he Canahe confendians for infall was that prejobs that ed at but u Quesne ada, Lou-Dependent soon be

l marked

to trade

with the

ench, and

er severe

ernment in s hogged in idian wheat e arrival of in France.

Marquis

regulars,

militia, and Indians, were despatched to the Ohio; fort Du Quesne (actually within the Virginia territory,) and other posts were erected, with a view of keeping the English within the Apalachian or Alleghany Mountains; and from Ticonderago, Crown Point, and Fort Niagara, the most feroeious attacks were made on the peaceable English settlers,* notwithstanding the treaty of Aix-La-Chapelle in 1748. The British, though still acting on the defensive, were not idle; a fort was built in the vicinity of Du Quesne, quaintly termed Necessity, and a garrison was despatched from Virginia, under the command of George Washington, whose name has since become so illustrious, and who then held a Lieut .-Colonel's commission. Washington on his march to assume the command of Fort Necessity, was met by a reconnoitring party from Du Quesne fort, under M. de Jumonville, who peremptorily forbad the English to proceed further. The mandate was answered by a burst of indignation, and a volley of musquetry, which killed Jumonville and several of his men. The French commandant at Du Quesne, Monsieur Contrecœur, quickly commenced offensive hostilities; invested Necessity, and obliged Washing-

^{*} It was at this period that the remarkable convention of the British colonists (then vulnerable, owing to their separate local governments) was held at Albany in July, 1754, when Benjamin Franklin produced a plan for the union of the States, establishing a quota, and levying men and money, throughout the different Colonies to resist the French; indeed, though not then acted on, this document was the basis of the federal union subsequently formed for the overthrow of the British dominion.

ton to capitulate. England at that time was preparing for an open war with France, which the ambition of Frederick of Prussia and the state of Europe soon rendered general. A strong fleet, with troops and warlike munition, was despatched to reinforce Quebec; an English fleet pursued it, but succeeded in capturing only two frigates, with the engineers and troops on board, on the banks of Newfoundland.

fe

si

F

in

th

ga Cı

tai

of Ma

the

na

Ge

pri

of

on

of

tha

Dac

hor

In 1755, the Marquis Du Quesne having resigned, he was succeeded, in July, by the last French governor in Canada, the Marquis de Vaudreuil de Cavagnal, whose administration was auspiciously opened by the defeat of the brave but rash General Braddock, on the 9th July, 1755, in one of the defiles of the Alleghany Mountains. Braddock, accustomed to European, rather than to Indian warfare, neglected every precaution of scouts and advance posts; and refused to make any preparations against the French and their Indian allies, who, when the enemy had entered a gorge, where retreat was almost impossible, poured from their ambuscades on the devoted British a deadly fire, under which the soldiers of the unfortunate Braddock fell rapidly, without even the satisfaction of seeing or meeting their foes. The death of their leader was the signal that further advance was hopeless; and, to the credit of George Washington, the second in command, he succeeded in rescuing the remainder of the British army, who were afterwards joined by 6,000 provincial troops, under General Johnston and Governor Shirley. Johnston, with the intention of investing Crown Point, joined General Lyman near Lake

preparing mbition of trope soon croops and force Quecceeded in gineers and andland.

g resigned, French goudreuil de uspiciously sh General one of the addock, ac-Indian waruts and adpreparations , who, when retreat was ambuscades inder which fell rapidly, or meeting s the signal to the credit ommand, he the British 000 provind Governor of investing

near Lake

George, where they were attacked by 3,000 French, ecommanded by the Baron Deiskau. After a battle of four hours' duration, the French retreated to Crown Point, with a loss of 1,000 men, and the capture of their leader, who was severely wounded. This success restored the drooping spirits of the British army, and helped to train the provincials, (who were brigaded along with the regular troops) for those contests which they were soon to wage for their independence with the very men by whose side they now fought hand to hand against the French—their subsequent allies. Little did Washington then contemplate the destiny that awaited him.

The campaign of 1755 was closed in October by the British retiring to Albany, after reinforcing the garrison of Oswego, but without any attack on Crown Point. France, fully aware of the importance of Canada, sent out early in the ensuing year a large body of chosen troops under the command of the gallant and experienced Major-General the Marquis de Montcalm, who soon invested Fort Oswego and compelled the garrison to surrender. In the next year's campaign (1757), success still signalized the progress of the French arms: Fort George was invested and captured; and the English prisoners, amounting to nearly 2,000 regular troops of H. M.'s service, were brutally massacred while on their march to Fort Edward, by the Indian allies of the French—the latter asserting or pretending that they were, through inability or neglect, incapacitated from preventing the perpetration of this horrid slaughter. The feelings with which the news

of this monstrous deed were received in England and throughout British America may well be conceived; it helped to hasten the downfall of the French dominion in Canada, the deepest abhorrence being excited against those who permitted or sanctioned such a diabolical act. The elder Pitt (afterwards Earl of Chatham), then at the head of affairs, and in the full blaze of his eloquence, infused a fine spirit into His Majesty's counsels, and so wielded the resources and energies of the nation, that the effects were speedily felt in America.

France reinforced her Canadian garrisons: and England opened the campaign of 1759 with a plan of combined operations by sea and land, somewhat, if not mainly, formed on the plan adopted in 1690, and already detailed. The invasion of Canada was to take place at three different points under three generals of high talent; that destined for Quebec being considered the chief. The forces for the latter place were under the command of the heroic General Wolfe, and amounted to about 8,000 men, chiefly drawn from the army which, under the same commander, had taken Fort Louisburg in Cape Breton, and subdued the whole island in the preceding year. Wolfe's army was conveyed to the vicinity of Quebee by a fleet of vessels of war and transports, commanded by Admiral Saunders,* and was landed in two divisions on the island of Orleans, 27th June, 1759. The Marquis de Montealm made vigorous prepara-

Q

Ca

DO

^{*} The naval forces for the service of N. America consisted of 20 sail of the line, 2 ships of 50 guns, 12 frigates, and 14 smaller vessels.

in England tions for defending Quebec-his armed force conwell be consisted of about 13,000 men, of whom six battalions afall of the were regulars, and the remainder well disciplined t abhorrence Canadian militia, with some cavalry and Indians; ted or sancand his army was ranged from the river St. Lawr Pitt (afterrence to the falls of Montmorenci, with the view of ad of affairs, opposing the landing of the British forces. nfused a fine ships of war, including fire-ships, assisted De Montd so wielded The skilful disposition of the French comon, that the mander was shewn in the failure of the British attack on the intrenchments at Montmorenci, where risons: and the British lost 182 killed and 450 wounded, includwith a plan ing 11 officers killed and 46 wounded. In consequence d, somewhat, of this repulse, Wolfe sent despatches to England oted in 1690, stating that he had doubts of being able to reduce

Quebec during that campaign.

Prudence and foresight are the characteristics of a good general as well as of an able statesman—Wolfe called a council of war—he shewed that the fire of his ships of war had done little damage to the citadel, though the lower town had been nearly destroyed—that further attacks on the Montmorenci entrenchments were useless; it was therefore proposed, as the only hope of success, to gain the heights of Abraham behind and above the city, commanding the weakest point of the fortress.* The council, composed of the principal naval and military commanders, acceded to this daring proposal; and their heroic leader commenced his operations on the memorable morning of the 13th September, 1759, with an ad-

VOL. I.

Canada was

under three

l for Quebec

for the latter

eroic General

men, chiefly

e same com-

Cape Breton,

eceding year.

inity of Que-

sports, com-

landed in two

June, 1759.

ous prepara-

nerica consisted

rigates, and 14

The honour of this suggestion is claimed by General Townshend's family for their distinguished ancestor.

dress, secresy and silence that have perhaps never been equalled; * De Montcalm found all his vigilance unavailing to guard this important pass—he lost his usual prudence and forbearance, and finding his opponent had gained so much by hazarding all, he, with an infatuation for which it is impossible to account, resolved to meet the British in battle array on the plains of Abraham. The French sallied forth from a strong fortress without field artillery-without even waiting for the return of a large force of 2,000 men detached as a corps of observation under de Bougainville—and with a heat and precipitation as remarkable as were the coolness and precision of the British. The eagle eye of Wolfe saw that to him retreat was almost impossible; but, while directing his main attention to the steady advance of his right division, he skilfully covered his flanks, and endeavoured to preserve their communication with the shore. Both armies may be said to have been without artillery, the French having only two guns, and the English a light cannon, which the sailors dragged up the heights with ropes; the sabre and the bayonet accordingly decided the day, and never was the nervous strength of the British arm better wielded.† The agile Scotch Highlanders, with their stout claymores, served the purposes of cavalry, and

h

tl

W

h

W

sł

of

be

he

Tu

ru

tu

th

40

tit

WT

fel

^{*} So difficult was the ascent that the soldiers had to climb the precipice by the aid of the branches of shrubs, and roots of trees growing among the rocks.

[†] The British regiments employed were the 15th, 22nd, 28th, 35th, 40th, 43rd, 45th, 47th, 48th, 58th, 60th, (2nd and 3rd battalions), and 78th, and a corps of rangers.

e lost his ng his opg all, he, ible to acle array on llied forth erv-withge force of ttion under ecipitation and preci-Wolfe saw sible; but, steady adcovered his communiv be said to naving only , which the ; the sabre y, and never arm better , with their avalry, and

never been

ilance un-

had to climb

n, 22nd, 28th, (2nd **an**d 3rd

the steady fire of the English fusileers compensated in some degree for the want of artillery. French fought with a desperation heightened by the fanaticism to which their priests had excited them against the English heretics, while the heroism of De Montcalm was as conspicuous as that of his illustrious opponent; both headed their men-both rushed with eagerness wherever the battle raged most fiercely, and often by their personal prowess and example changed the fortune of the moment; - both were repeatedly wounded,* but still fought with an enthusiasm which those only who have mixed in the heady current of battle can conceive,—in fine, both those gallant commanders fell mortally wounded, while advancing on the last deadly charge, at the head of their respective columns.-Wolfe, faint with the loss of blood, reeled, and leant against the shoulder of one of his officers—the purple stream of life was ebbing—the eye that but a few moments before beamed bright with glory, waxed dim, and he was sinking to the earth when the cry of 'they run!-they run!' arrested his fleeting spirit.- 'Who run?' exclaimed the dying hero-' The French,' returned his supporter—' Then I die contented!' were the last words of a Briton who expired in the arms

^{*} Wolfe charged at the head of the grenadiers of the 22nd, 40th and 45th regiments, who had acquired the honourable title of Louisburgh grenadiers: he was first wounded in the wrist—the second ball struck him in the groin—but though suffering from fever and dysentery, he still pressed on until he fell mortally wounded from a ball in the breast.

of victory. The chivalrous Montcalm also perished—rejoicing in his last moments that he should not live to witness the surrender of Quebec—and both the conquerors and the conquered joined in deploring their respective national loss.*

The capture of Quebec may be said to have decided the fate of the French dominion in Canada;† the comtemplated junction of the invading British forces took place at Montreal in September, 1760; the garrison of Quebec capitulated on the 18th of that month, and by the treaty between France and England in 1763, the former resigned all further pretensions to Canada and Nova Scotia, thus losing at one blow every acre of her North American dominions.

The population of Canada, on its conquest by the

^{*} The loss on our side was in killed—1 general, 1 captain, 6 lieutenants, 1 ensign, 3 serjeants, and 45 rank and file; in wounded—1 brigadier-general, 4 staff officers, 12 captains, 26 lieutenants, 10 engineers, 25 serjeants, 4 drummers, and 506 rank and file. The French loss was about 1,500.

[†] A battle took place in the vicinity of Quebec 28th April, 1760, between General Murray, who had been left with a garrison of 5,000 men, and who quitted his fortress with 3,000 troops to give battle to the Chevalier De Levi, who had collected an army of regulars and militia amounting to 12,000 men; the battle was furiously fought for two hours, but overpowered by numbers, the English were compelled to return to Quebec, with the loss of 1,000 men and all their field artillery. The French, however, lost 2,500 men. De Levi besieged Quebec, but the arrival of a small squadron with troops relieved the siege, and compelled the precipitate retreat of De Levi. Montreal capitulated to General Amherst on the 8th Sept. 1760.

deploring
ve decided
the comorces took
e garrison
nonth, and
d in 1763,
to Canada
every acre

erished--

d not live

both the

lest by the

al, 1 captain, and file; in captains, 26 ers, and 506

c 28th April,
t with a garwith 3,000
vi, who had
ng to 12,000
hours, but
belied to reall their field
n. De Levi
uadron with
pitate retreat
Amherst on

British, was about 65,000, inhabiting a narrow strip of land on the banks of the St. Lawrence, and chiefly employed in agriculture; no people ever had juster cause of gratitude for the cession of the country to Great Britain than the Canadians. Bigot, the intendant, or king's financier, and his creatures, plundered the colonists in every direction; a paper currency termed card-money, founded on the responsibility of the King of France, for the general support of the civil and military establishments of the colony, and which, from having been faithfully redeemed during a period of thirty years, enjoyed unlimited credit, enabled Bigot to conceal for a long time his waste and peculations; and while the British were capturing Canada by force of arms, the French monarch was destroying the commerce and prospects of his subjects by dishonouring the bills of exchange of the intendant, to whom he had granted absolute power; thus involving in ruin not only the holders of 12,000,000 livres (£500,000 sterling), but also those who possessed any paper currency, which at the conquest amounted to £4,000,000 sterling, the only compensation received for which, was four per cent. on the original value.

Civil and religious liberty was granted to the Canadians; and in the words of the writer of the Political Annals of Canada, 'previous history affords no example of such forbearance and generosity on the part of the conquerors towards the conquered,—forming such a new era in civilized warfare that an admiring world admitted the claim of Great Britain to the glory of conquering a people,

less from views of ambition and the security of her other colonies, than from the hope of improving their situation and endowing them with the privileges of freemen."

Although the English had obtained possession of Canada from the French, they were soon obliged to contend for its preservation with those who had assisted them to capture it—I allude to the British colonists who had now, (1775) cast off their allegiance to the mother country, rather than submit to be taxed* without being represented in the Imperial Senate.

I am forbidden by the nature of my work to detail the operations of the war between England and the revolted colonists of New England, &c. but the general reader will probably desire to peruse briefly the operations that took place in Canada during this eventful period.

The New Englanders and their fellow-colonists, now separated from Great Britain, and hereafter to be styled Americans, had no sooner established their independence, than they attempted to seize on Canada, which but a few years before they had aided England in conquering from the French. About the close of the summer of 1775, the American forces invaded Canada by Lake Champlain, and from the sources of the Kennebec river. The first division of the American army, under the command of Brigadier-General Montgoinery, was remarkably success-

^{*} The money which it was endeavoured to levy was to assist in defraying the great expense incurred in the capture of Canada.—What a strange concatenation of events!

rity of her improving privileges

obliged to who had the British their allea submit to the Imperial

work to deen England nd, &c. but to peruse in Canada

w-colonists,
hereafter to
lished their
ize on Cay had aided
About the
rican forces
d from the
division of
d of Brigably success-

was to assist e capture of s! ful; Montreal, Chambly, St. John's, Longueuil, and other posts of importance at that time, fell into their hands, and all the military stores and provisions at Montreal and on the rivers were captured by the Americans.

The second division of the American army under Colonel Arnold, traversing with dreadful fatigue the forests and swamps in the district of Maine, arrived at Satagan on the 4th November, and on the 8th reached Point Levi, opposite Quebec, on the south shore of the St. Lawrence. Quebec was at this moment almost defenceless, and had General Arnold been able to cross the river, the capital and with it the territory of the Canadas must have passed into the hands of the Americans. General Carleton, the British Governor, was at this time occupied with his troops near Montreal, in endeavouring to repulse the attacks of Gereral Montgomery, who had made himself master of that city, and was also endeavouring to effect a junction with the second division of the army under Arnold. The British General perceiving that the safety of the province depended on the possession of Quebec, effected a masterly movement, and arrived at the citadel on the 19th November without interruption from Arnold's army, which had crossed the St. Lawrence a short distance above Quebec, taken possession of the environs, and finally encamped at Pointe Aux Trembles, 21 miles from Quebec, awaiting the arrival of Montgomery from Montreal before he attacked the fortress.

General Carleton's arrival in Quebec was hailed with great joy; the Canadians vied with the oldest

British soldiers in preparations for defence; and his little garrison of 1,800 men (of whom only 350 were regulars, 450 seamen, and the remainder a gallant band of Canadian militia and armed artificers), awaited with calm confidence the attack of the combined American forces. The siege, or rather blockade, continued throughout the month of December. Montgomery then called a council of war, and it was resolved to attempt to carry Quebec by assault, during the night of the 31st December. The besiegers approached the citadel with the most careful silence, aided by the raging of a furious snow storm; as they approached Prescot gate by the road, which winds round the face of the rock leading from the lower to the upper town, the army became crowded into the long narrow pass which led to the gate of the fortress, and the confused noise of the American troops, notwithstanding every precaution, rose above the conflict of the elements, and struck the watchful ear of the outer sentinel, who, receiving no answer to his challenge, roused the British guard. General Montgomery* formed his men for the attack, and advanced with vigour to the assault; -with a quickness and precision deserving of the highest praise, the English

^{*} Brig. Gen. R. Montgomery was a gentleman of good family in the North of Ireland, and connected by marriage with Viscount Ranelagh. He served under Wolfe as captain in the 17th on the heights of Abraham, and on his marriage with the daughter of Judge Livingstone, joined the cause of the colonists, and perished in attacking the fortress which he had aided the British in acquiring.

troops and Canadian militia opened a tremendous and his fire on the enemy from the artillery which comonly 350 manded the path—the groans which succeeded ainder a plainly revealed the enemy, and when every sound in ned artianswer to their fire had died away, then only did the ttack of or rather besieged cease their cannonade; the morning dawned on no enemy, no trace of one was to be seen, for the of Dethickly falling snow had covered the dead bodies l of war, of the brave but unfortunate Montgomery, and his uebec by daring band, whose bold attempt was thus so terribly ber. The checked. After a few other unsuccessful attacks, he most the American army, although re-inforced with 2,000 *furious* fresh troops, raised the siege on the 6th of May, and cot gate drew off towards their own country. e of the er town, narrow

At the time of the invasion there were not more than 900 regular troops in the British colony, and the greater part of these surrendered in Forts Chambly and St. John, or were taken in the craft retiring from Montreal, while there was no militia in existence. Such however were the feelings of the Canadians, on account of the honourable treatment experienced from the English government, after the conquest of the colony from the French, that they cheerfully and nobly exerted themselves to preserve Canada for England, thus affording another illustration of the wisdom of humane and generous policy. The American force amounted to about 4,000 men; but Arnold and Montgomery calculated on being joined by the great mass of the Canadian population, amongst whom partizans and emissaries from New England and New York had been actively disseminating circulars from Congress for the purpose

English
od family in
the Viscount
of the on the
daughter
onists, and
aided the

s, and the

vithstand-

ct of the

the outer

hallenge,

gomery*

nced with

and pre-

of acting on their prejudices. These expedients not only failed but recoiled on the heads of their fabricators. It was only on the 7th September that the Canadian officers of militia received their commissions; but their activity and zeal made amends for the tardiness with which confidence was reposed in them, and of 1,500 defenders of Quebec, 800 were militia men. When the Americans evacuated the province, they had about 8,000 men, but the Canadian militia and regulars presented to them an organised force of 13,000, and thus compelled their retreat across the frontier.

From this period (1776), to 1812, Canada remained free from foreign aggression, and rapidly rose in population and prosperity.* In 1812, however, the Americans, thinking the period propitious for capturing Canada (a favourite scheme not yet abandoned) by reason of the sway which the inveterate enemy of England exercised throughout Europe, resolved to declare war against England, and invade Canada, where it was supposed the mass of the people would be disposed to receive the Americans with open arms.

On the 24th June, it was known at Quebec that war was declared between England and America; and the Canadians rose with a noble spirit, in defence of England and of their country. They might have availed themselves of the distracted state of Great Britain—they might have joined, on their own

^{*} The division of Canada into provinces upper and lower, took place in 1791, but the general history of both is thus given connectedly.

terms, the United States, and formed a portion of the Congress,-but no, although smarting under the indignities heaped on them, their efforts were those of a generous nature, which forgetting the injuries, remembered only the benefits received from England. Four battalions of militia were instantly raised,—the Canadian Voltigeurs (a fine corps especially suited to the country) were organized and equipped in the short space of six weeks, by the liberality of the younger part of the Canadian gentry, from among whom they were gallantly officered; and a spirit of military enthusiasm was infused into the whole population, as well as an example set to the settlers in Upper Canada, highly important at a crisis, when the regular troops of England were drained from the colonies for the purpose of combating with Na-

Sir George Prevost, the new Governor, summoned the Canadian Parliament, appealed to its honourable spirit, to the attachment of the people to the religion of their forefathers, and their ardent love for the true interests of their country. The Canadians responded to the appeal, and were expressly thanked by His Royal Highness the Prince Regent for their support and attachment—His Royal Highness declaring, that 'relying with confidence on the courage and loyalty of His Majesty's Canadian subjects, he was equally fearless of the result of any attack upon them, or of any insidious attempt to alienate their affections from the mother country.'

On the breaking out of the war, Upper Canada was partly peopled by emigrants from the United

ber that ber that leir come amends is reposed 800 were lated the he Canathem an elled their

ients not

anada red rapidly
312, howpropitious
e not yet
h the inroughout
gland, and
e mass of
he Ameri-

poleon.

ebec that erica; and defence of ight have of Great heir own

and lower, oth is thus

States, who might be supposed unwilling to shed the blood of their kindred; the people of Lower Canada had but recently been represented by authority as seditious, or so easily turned away from their allegiance as to endanger the government. There were but about 4,000 British troops in both provinces, scattered along a frontier of 1,300 miles; and the St. Lawrence, an immense military highway, open to the United States, and leading into the heart of Canada, was undefended, thus endangering the safety of the British forces stationed on its borders. With the view of keeping up the price of bills of exchange, of which the military government was the chief vender, the specie of the country had been suffered to be carried into the United Since the war of 1775 there had existed in the Canadas a militia merely in name, serving chiefly to drain, annually, a few thousand dollars from the public coffers. Accordingly, on the arrival of the news of the declaration of war at Montreal and Quebec, the first thought of many individuals in those cities was that of packing up. The governor, Sir George Prevost, and the people at large, thought differently. It was determined to defend both provinces; the Legislature was assembled; and government paper, bearing interest, and payable in bills of exchange on England, was substituted for specie.

The arrival of two battalions, for the purpose of relieving two others under orders for their departure, added to the regular force. At the instance of the government, a law had passed during the preceding o shed Lower authom their There th proes; and ighway, into the angering its borprice of governcountry e United d existed serving d dollars e arrival treal and iduals in overnor, thought oth proand goyable in uted for

rpose of eparture, e of the receding

winter, for drafting the militia for actual service, and four weak battalions had been assembled before the war. Every description of force was now put in activity; the citadel of Quebec was guarded by the inhabitants of the town, proud of the duty and of the confidence of the government, and propagating the same feelings throughout the country. In a month after the declaration of war, the lower province seemed prepared to become the assailant. The Americans had collected, in the summer of 1811, their principal regular force on their north-western frontier against the Indians, whom they attacked. This force, joined by militia and volunteers, had set out on its march for Upper Canada, long before the declaration of war. It made roads through immense forests, depending on these roads for its communications and supplies, and arrived at Detroit, on the 5th July, about 2,500 strong. The British force on the frontier was nearly nominal. On the 12th July, the enemy passed over into Upper Canada, and issued a proclamation to the apparently defenceless inhabitants, inviting them to join his standard, or at least to remain inactive, assuring them of the protection of the United States. After some trilling skirmishes with the handful of British troops stationed at Amherstburg, and upon hearing of the surrender of Michilimacinack, on the 17th of July, to a few soldiers, voyageurs, and Indians, he became alarmed for his own safety, and returned to Detroit on the 7th of August. Sir George Prevost had entrusted the government and command of Upper Canada to General Brock, a straight-forward politician, and a

able, active, and spirited soldier, who infused an excellent spirit into the loyal inhabitants. The command of Lake Erie still remained with the British. On the 5th August, Brock prorogued the parliament at York; on the 12th, he was at Amherstburg; and on the 16th, the American General, Hull, and his whole army, surrendered to a force of 330 regulars, 400 militia, and 600 Indians. People were utterly amazed when they saw so considerable a part of the American forces marched captive into Montreal and Quebec, within two months after the commencement of hostilities. Two months after the surrender of Hull, the enemy had collected a large force on the Niagara frontier. On the 13th of October, this force crossed over into Upper Canada, at Queenston, overpowering the small detachment stationed there. Brock was stationed at Fort George. Such was his ardour that he hastened to the spot before his army. He put himself at the head of a small party, which was still resisting the enemy, and the country was, by his fall, too early deprived of his talents and his services. The enemy obtained possession of the heights, but was soon dislodged, and in great part made prisoners by General Sheaffe, on whom the command had devolved. A temporary truce ensued in this quarter, till it was interrupted by a ridiculous gasconade and impudent attempt at invasion, on the 20th and 28th of November, near Fort Erie, by the American General Smith. equally absurd attempt was made, about the same time, by the British naval force on Lake Ontario, against Sacket's Harbour. The rest of the winter

0

ti

le

U

passed away without any military event, except the capture, on the 22nd January, by General Proctor, after a smart action, of 49 prisoners, amongst whom was the American General Winchester, on the Detroit frontier; and an attack on Ogdensburg, which, in reality, meant nothing, unless it had been a prelude to an attack on Sacket's Harbour. From the tim of the surrender of Hull, the Americans, however much they blamed that officer, seem to have been fully aware of the true cause of his disaster; they, therefore, strained every nerve to casain the mastery of the lakes.

The ice no sooner disappeared on Lake Ontario, than they were out with a superior naval force from Sacket's Harbour.

On the 27th April, they landed and took possession of York, the capital of Upper Canada, destroyed the public buildings, wreaked their vengeance on a printing-press, and destroyed the frame of a ship, building for the British service, on the Lake; General Sheaffe retiring, after some resistance, towards Kingston. The enemy's fleet proceeded to Niagara, where it landed troops, and then returned to Sacket's Harbour, from whence it conveyed additional forces to the same quarter. On the 28th May, General Vincent was driven from the position of Fort George, and the place was captured; the British retiring along the Lake, towards Burlington Bay, leaving the whole Niagara frontier, containing a very large proportion of the whole population of Upper Canada, in the power of the enemy. General Proctor had at this time returned from the rapids of

ed an exthe com-British. Irliament erstburg;

regulars, e utterly art of the itreal and encement

render of e on the this force ton, over-

ed there.
ch was his
his army.
ty, which

country
is talents
ossession
d in great

on whom ary truce oted by a

pt at innear Fort Another

the same Ontario, he winter

the Miami, where he had captured 467 American soldiers, and killed or wounded as many more; but the enemy was still collecting, and Proctor's communications were threatened. From Fort George, the American army proceeded in pursuit of General Vincent, depending on the Lake for its supplies, and determined to take possession of Burlington heights, which would have left no common communication for General Proctor. General Vincent was at Burlington heights. The enemy had advanced to Stoney Creek, relying on his superiority and his distance Lieut. Col. Harvey, Dep. Adjt, from the British. Gen., conceived and chiefly executed the plan of surprising the enemy in the night. Before day on the 6th June, he entered the enemy's camp, consisting of about 3,000 men, with 704 bayonets, killing and wounding a great number of the enemy, and retired, carrying off 2 generals and 120 prisoners. This affair so effectually disconcerted the Americans, that they returned hastily to Fort George, opening to the British the communication with part of the Niagara frontier, and, in fact, saving for the time the whole upper part of the province.

The surrender of 341 of the enemy, under Boerstler, to the Indians and a few British soldiers, confined the enemy to Fort George. While the American troops and their naval force were absent at the head of the Lake, an attempt was made on Sacket's Harbour. Col. Baynes, Adjt. Gen., had nominally the command, but Sir George Prevost, the Commander-in-Chief, was present; and when the Ame-

nerican solricans were retreating, as was said, the latter called e: but the off the troops after they had reached the defences of ommunicathe place, and had sustained considerable loss. This the Ameriaffair, by the opportunity which it afforded to Sir incent, de-George's political enemies to lessen the estimation determined in which he was held, and by the misunderstanding, hts, which of which it laid the foundation, between him and the naval service, proved very unfortunate to the ication for British interest in the Canadas during the remainder at Burlingto Stoney of the war. The campaign continued for some time is distance without any event of much moment. On the 3rd Dep. Adit. of June, two American armed vessels, carrying 22 guns, were gallantly captured by the British troops, he plan of at Isle aux Noix, under the command of Lieut. Col. Before day George Taylor, Major 105th Regt., after a wellcamp, concontested action of three hours, which almost annihibayonets, lated the enemy's naval power on Lake Champlain. the enemy, d 120 princerted the

On the 11th July, there was an attack on Black Rock; and on the 30th of that month, Colonel Murray destroyed the American barracks at Plattsburg. On the 10th of September, Commodore Perry, with a naval force, long blockaded at Erie, captured the whole of the British force on Lake Erie. General Proctor could no longer be supplied on the Detroit frontier: his only communication was by land, several hundred miles through forests.

His situation had now become that of Hull, at Detroit; he had one advantage, however, which Hull had not—the friendship of the Indians. He unaccountably delayed his retreat for a fortnight after the loss of his fleet, and till the near approach of a superior force of the enemy. On the 5th of

VOL. I.

v to Fort

munication

l, in fact, part of the

r Boerstler,

s, confined

American

it the head

Sacket's

nominally

the Com-

the Ame-

October, he was only three days' march (56 miles) from Detroit, pursuing his retreat along the Trenche. His force consisted of less than 1,000 British and militia, and about 1,200 Indians; the Americans were upwards of 3,000. A sudden charge of mounted riflemen broke the British line; the whole was thrown into confusion, and the greater part of the British were made prisoners. The Indians, in another part of the field, fought bravely; but the Americans finally prevailed. They returned immediately after the action to Detroit with their prisoners; and Proctor, with a few stragglers, and a number of Indians, assembled at Ancaster, on the 17th October. A large proportion of the American forces, on the Niagara frontier, proceeded down the lake early in October, and were followed by land by part of the British forces. The diminished numbers of the remaining part of the British army, the disaster on Lake Erie, and the state of affairs on the Detroit frontier, again compelled its commander to fall back on Burlington heights. The American forces were gradually collected at the lower ends of Lakes Ontario and Champlain, under Generals Wilkinson and Hampton, with the intention of making a combined attack on Montreal, while the chief part of the British regular force was in Upper Canada. It was evident that, if this attack succeeded, and the command of that city and the surrounding country should be retained by the Americans, Upper Canada was conquered, and every British soldier in it a prisoner, or forced to fight his way to Quebec. There was nothing to prevent Wilkinson, with suit(56 miles) e Trenche. British and Americans of mounted whole was part of the , in another **Americans** intely after ners; and nber of Inh October. ces, on the ke early in part of the of the redisaster on the Detroit to fall back orces were Lakes Onkinson and combined art of the la. It was I the comg country Upper Casoldier in o Quebec.

with suit-

able boats, and able pilots for the rapids, to land on the Island of Montreal, with an army completely equipped, in three or four days after his leaving Lake Ontario. Hampton was only a couple of days' march from the St. Lawrence. Sir George Prevost called upon the people of Lower Canada to defend their country; and never was the call, under similar circumstances, more cheerfully obeyed. The fighting, however, fell to the lot of the embodied militia and regular forces. There seems to have been some misunderstanding, with respect to time, between the enemy's commanders. Hampton appears to have employed himself from the 20th of September to the 20th of October, in calling out and collecting the forces of Lower Canada, by the time of General Wilkinson's arrival. On the 21st of October, the former entered the province, with a force variously stated at from 3,000 to 7,000 men, apparently with the intention of penetrating to the St. Lawrence, by the River Chateauguay. On the 26th, he came upon Colonel De Salaberry's position on that river, about 30 miles from the frontier. This officer, a native of Canada, belonging to one of its old and most distinguished families, had served with the British army in various parts of the world. To great activity and personal intrepidity, he united military science and experience, and possessed the entire confidence of his little force, forming the advance of the army, consisting of about 300 men, almost entirely natives of Lower Canada, and composed of fencibles, voltigeurs, militia, and Indians. The enemy,

consisting chiefly of new levies, seemed to think that the battle was to be won by field manœuvres, and platoon-firing. Colonel De Salaberry took advantage of all the protection for his men, that time and the facilities afforded by a woody country permit, and poured in a deadly fire, every man making sure of his object; the Colonel setting the example. The enemy's loss was considerable, but has never been correctly ascertained; that of Colonel De Salaberry's force was, 2 killed and 16 wounded. Hampton retired to the frontier, and thence to Plattsburg, where he remained in a state of inactivity, his army dwindling away by sickness and desertion. General Wilkinson, with his army, left Grenadier Island on the 5th November, in boats and other crafts. It consisted of between 8,000 and 9,000 men, completely equipped and provided. He passed the British fort, at Prescott, on the night of the 6th. It was a beautiful moonlight: he might have been, the next evening, at the Island of Montreal as soon as General Prevost could receive the account of his approach. The militia called to oppose Hampton, had just been sent to their homes. Wilkinson, however, landed part of his troops to pass Prescott; he again landed the greatest part of them on the British side, above the Long Sault, in quest of obstacles which did not exist. These delays gave time to detachments from the garrisons of Kingston and Prescott to overtake him, and to Sir George Prevost again to call out the militia, about 20,000 of whom were assembling from various parts of the country. On the 11th of November,

to think nœuvres. rry took nen, that v country erv man el setting siderable, ; that of d and 16 atier, and in a state sickness his army, in boats en 8,000 provided. the night he might of Moneccive the called to ir homes. troops to st part of Sault, in These derrisons of nd to Sir ia, about various

ovember,

the American General Boyd, with about 2,000 men, the élite of the American army, marched against Colonel Morrison, who commanded the British forces from Kingston and Prescott, amounting to 800 men, which hung on Boyd's rear. The Americans were beaten, and retired to their boats; and after embarking a force of 2,500 men, under General Brown, which had proceeded to Cornwall, opposed only by the inhabitants of the country, the whole army crossed to Salmon River, and took up a position at the French mills; from which, after destroying their boats, they ultimately proceeded to Plattsburg, on Lake Champlain, sending 2,000 men to Sacket's Harbour. The American forces having been chiefly withdrawn from the Niagara frontier, the British in that quarter prepared to act on the offensive. On the 12th December, the enemy evacuated Fort George, and burnt the town of Newark, leaving the inhabitants ruined and houseless, in the midst of winter, to all of whom they had promised protection, many of them being friendly to the Americans. On the 19th, Colonel Murray took Fort Niagara by surprise. On the 30th, General Riall retaliated on the enemy, by destroying Black Rock and Buffalo. Although many projects of hostilities were entertained on both sides, during the remainder of the winter, nothing was done of any importance till the 30th of March, when Wilkinson, at the head of upwards of 3,000 men, entered Lower Canada, on the western shore of Lake Champlain, and attacked, unsuccessfully, La Colle Mill, defended by Major Handcock, of the 13th regiment, and about 180

men. The General then retired unmolested to the United States, and closed his military career. The failure of the enemy's attempts against Lower Canada, and the course of events in Europe, began to give a new character to the war. Instead of having for its object the wresting of Canada from Great Britain, it became, on the part of the United States, a war more of a defensive nature, or, at least, the offensive measures were confined to a part of the Upper Province.

Although the British naval force on Lake Ontario had ventured out of port during the preceding campaign, all the advantages of naval superiority were on the side of the Americans.* Early in the season of 1814, Sir James Yeo, who, with naval officers, seamen, and shipwrights, had arrived from England early in 1813, laid claim to the command of the Lake. Sir Gordon Drummond, with troops from Kingston, accordingly embarked in the fleet, and captured Oswego, on the 6th of May. American fleet, however, soon seemed to have regained its former superiority. The American army assembled on the Niagara frontier, under the command of General Brown, well known in Lower Canada, before the war, as a plain farmer and dealer in lumber and potash, and who commanded at Sacket's Harbour, when attacked by Sir George On the 3rd July, this officer, at the head of Prevost.

^{*} The Americans ran their ships up in a few weeks, and had all their supplies on the spot; we built our ships as slowly and regularly as if they were intended for the ocean, and had to send the greater part of the material from England.

between 3,000 and 4,000 mcn, crossed over into Upper Canada, at Black Rock, and obtained possession of Fort Erie by capitulation. On the 5th, he was met by General Riall, with about 2,000 regulars, militia, and Indians, at Chippawa. The British loss, in killed, wounded, and missing, was 515; that of the Americans, 322. On the 18th, General Riall fell back on Fort George; and on the 9th, to the Twenty-mile Creek, where he received reinforcements. The enemy proceeded to invest Fort George, and committed indiscriminate plunder on the inhabitants of the frontier. The thriving village of St. David's was entirely destroyed. On the 23rd, General Brown fell back to Queenston, and General On the 25th, in the afternoon, Riall advanced. the two armies again met, near the Falls. General Riall, after sustaining a severe loss, ordered a re-General Drummond, who arrived at Fort George that morning from York, with reinforcements, ordered an advance. The field was gallantly contested till midnight, when the enemy retired to his camp, and thence towards Fort Erie.

The American force in this action was about 4,000; that of the British, as stated by General Drummond, 2,800. The total loss of the latter was 878; of the Americans, 854. The British army arrived before Fort Erie on the 3rd of August, and invested the place. On the 11th, the American armed schooners Ohio and Somers, aiding in the defence of the place, were carried by 75 British seamen, under Captain Dobbs, in boats, some of

ed to the er. The ower Cabegan to f having m Great d States, east, the et of the

ake Onreceding periority y in the th naval red from ommand h troops he fleet, y. The have rein army he com-Lower d dealer

, and had as slowly and had

nded at

George

head of

which had been carried on men's shoulders from Queenston.

On the night of the 15th, the British assaulted the fort, and were repulsed with heavy loss; the gallant and amiable Colonel Scott, of the 103rd, and the intrepid Colonel Drummond, of the 104th, The total loss was 905; being among the killed. that of the enemy only 84. After this unfortunate affair, General Drummond converted the siege into On the 26th of June, transports ara blockade. rived at Quebec from Bordeaux with the 6th and 82nd regiments. They were ordered to the Niagara frontier, where they arrived late in August, having had to march round Lake Ontario. principal part of the remainder of the troops which arrived from France, were assembled on the Richelieu River, where they were brigaded with the forces already in that quarter, under General de Rottenburg, for the purpose of carrying into effect instructions from England for offensive operations against the United States. Great exertions had for some time previous been making on both sides, to ensure a superiority on Lake Champlain. On the 3rd of September, the British army, amounting to 11,000 men, under Sir George Prevost, passed the frontier by Odell Town, and reached Plattsburg on the 6th. with trifling opposition, where the American General Macomb occupied a fortified position with 1,500 regulars, and as many of the inhabitants, all trained to arms, as could be collected from both sides of the Lake. From the 6th to the 11th, battering ers from

assaulted oss; the e 103rd, e 104th, as 905; ortunate ege into orts ar-6th and he Nia-August,

o. The os which e Richee forces

Rotteninstrucagainst or some

ensure 3rd of 11,000

frontier the 6th, General

1,500 trained

sides of attering cannon were brought up from the rear, and batteries erected by the British.

On the 11th, the British flotilla from Isle aux Noix came up and attacked the American naval force in the bay; the land batteries opened at the same time, and the troops moved to the assault. When they had reached the heights on which the American works were situated, victory declared itself in favour of the American naval force. Sir George Prevost countermanded the orders for the attack; the next morning the whole army retreated, and on the 13th re-entered the province, with a total loss of 235 men, exclusive of deserters, which on this, as on every occasion when the British soldiers entered the enemy's country, was considerable.

On the 17th September, the American forces made a sortie from Fort Erie, which was repulsed, but with severe loss. On the 21st, the British broke up, and retired upon Chippawa, Fort George, and Burlington Heights. On the 17th October, Sir James Yeo appeared on the Lake, and brought reinforcements and supplies to General Drummond, the American squadron under Chauncey remaining in Sacket's Harbour. On the 5th November, the Americans evacuated Fort Erie, the only military fort which they held in the Canadas; a predatory party which proceeded from Detroit, and penetrated more than a hundred miles into Upper Canada, plundering the property, and destroying the dwellings of the loyal inhabitants, having also retired on the approach of a British detachment from Burlington Heights. Michilimacinack, which the American superiority on Lake Erie and Lake Huron, enabled them to attack, had been gallantly defended by Colonel M'Donall. The enemy burnt the establishment of the North West Company at Sault St. The Colonel, however, managed to send parties of voyageurs and Indians to the head of the Mississippi, and captured the post of Prairie du Chien. British naval officers and seamen, sent overland from York, had also captured in open boats two American armed schooners on Lake Huron, and preparations were making to secure the command of that Lake, and even recover that of Lake Erie, with which the former communicates by Detroit. On the 24th December, 1814, a treaty of peace between the United States and Great Britain was signed at Ghent; on the 18th February, 1815, it was ratified and proclaimed at Washington, and on the 9th of March made known at Quebec by Sir George Prevost. Neither the close of the war, nor the treaty, was considered in Canada as befitting the character of Great Britain, a nation which had so recently acted the principal part in reducing the most formidable power that had been known in modern Europe. Men who had beaten the most celebrated troops in the world, in a series of battles from Gibraltar to Bordeaux, were restrained from acting against an inferior force at Plattsburg, and defeated and destroyed in an attack on mud breast works at New Orleans, defended by peasantry and raw levies. The whole conduct of the war on the part of Great Britain was considered

he Ame-Huron, defended ne estab-Sault St. to send head of Prairie ien, sent in open n Lake cure the r that of unicates a treaty eat Briebruary, hington, Quebec e of the nada as nation part in ad been beaten a series ere reorce at attack ded by

luct of

sidered

as extraordinary. When Canada was to be defended, there was a deficiency of the force in which England abounded, ships and seamen, jeopardizing the whole country, notwithstanding the zeal and loyalty of the people, the many instances of distinguished military skill, and the general gallantry and persevering endurance of the army. When Britain was in circumstances to dispose of a force to act offensively against the United States, only a few thousand soldiers were sent to an open and populous country, where an European army could have operated to advantage; and a large force was sent against distant frontiers, where a regular force could neither act nor subsist itself, where, in fact, it was inferior to an equal number of n:ilitia-men and sharp-shooters, of which description of troops all the inhabitants of these frontiers consisted. On the ocean, Great Britain exposed the bravest of her sons to be butchered, or disgraced, from an unpardonable ignorance of the superiority of the enemy's ships over those which were sent to contend against them; and to complete the whole, the officer who had been chiefly instrumental in preserving two of her finest provinces, was disgraced, and only a scanty reparation offered to his memory after he had died broken-hearted.

These are lessons for the future, and with that view deserve to be placed on record; for which reason I have been induced to give the foregoing chronicle of Upper Canada, the further history of either province being of no especial moment. The following is a list of the Governors of the Lower Province under the French and English government:—

Sieur de Mésy, May, 1663. Sieur de Courcelles,

23 Sept. 1665. Sieur de Frontenac, 12 Do. 1672. Sieur de la Barre, 9 Oct. 1682. Sieur Marquis de Nonville, 3 Aug. 1685. Sieur de Frontenac, 28 Nov. 1689. Sieur Chevalier de Callieres, 14 Sept. 1699. Le Sieur Marquis de Vaudreuil, 17 Do. 1703. Le Sieur Marquis de Beauharnois, 2 Do. 1726. Sieur Conte de la Galissoniere, 25 Do. 1747. Sieur de la Jonquière, 16 Aug. 1749. Sieur Marquis du Guesne de Meneville, 7 Do. 1752. Sieur de Vaudreuil de Cavagnal, 10 July, 1755. **James** Murray, 21 Nov. 1765. Paulus Emilius Irving, (President) 30 June, 1766. Guy Carleton, Lt. Gov. &c. Com. in Chief, 24 Sept. 1766. Do. Do. 26 Oct. 1774. Hector J. Cramahé, (President) 9 Aug. 1770. Guy Carleton, 11 Oct. 1774. Frederick Haldimand, Henry Hamilton, Lt. Gov. and Com. in 1778. Chief, 1774. Henry Hope, Lt. Gov. and Com. in Chief, 1775. Lord Dorchester, Gov. General, 1776. Colonel Clarke, Lt. Gov. Com. in Chief, 1791. Lord Dorchester, 24 Sept. 1793. Robert Prescott, 1796. Sir Robert S. Milnes, Bart. Lt. Gov. 31 July, 1799. Hon. Thomas Dunn, (President) 31 Do. 1805. J. H. Craig, K. B. Gov. Gen. 24 Oct. 1807. Hon. Thomas Dunn, (President) 19 June, 1911. Sir George Prevost, Bart. Gov. Gen. 14 Sept. 1811. Sir G. Drummond, G. C. B. Ad. in Chief, 14 April, 1815. John Wilson, Administrator, 22 May, 1816. Sir J. C. C. Sherbrooke, G. C. B. Gov. Gen. 12 July, 1816. Duke of Richmond, K. C. B. Gov. Gen. 30 Do. 1818. Hon. James, Monk, (President) 20 Sept. 1819. Sir Peregrine Maitland, Do. 1820. Earl of Dalhousie, G. C. B. Gov. Gen. 18 June, 1820. Frs. Matt. Burton, K. C. G. Lt. Gov. 7 June, 1824.

Earl of Dalhousie, G. C. B. Gov. Gen. 23 Sept. 1825. Sir James Kemp, G. C. B. 8 Do. 1828. Lord Aylmer, July, 1830. Lord Gosford, July, 1835.

0. 1672.

quis de

nac, 28 4 Sept.

17 Do.

, 2 Do.

o. 1747.

ur Mar-

Sieur

James

Irving,

Lt. Gov.

. 26 Oct.

g. 1770.

ldimand,

Com. in

Com. in

al, 1776.

1. Lord

tt, 1796.

y, 1799.

7. Hon.

11. Sir

811. Sir

il, 1815.

y, 1816.

30 Do.

o Sept.

20.

Earl of

Sir e, 1824.

Sir J.

05.

A List of the Lieutenant-Governors, Presidents, and Administrators of Upper Canada, from the division of the province 1791 to 1834.

Colonel John Graves Simcoe, Lieutenant-Governor, July 8th, 1792; the Honourable Peter Russel, President, July 21st, 1796; Lieutenant-General Peter Hunter, Lieutenant-Governor, August 17th, 1799; the Honourable A. Grant, President, September 11th, 1805; His Excellency Francis Gore, Lieutenant-Governor, August 25th, 1806; Major-General Sir Isaac Brock, President, September 30th, 1811; Major-General Sir R. H. Sheaffe, Bart., President, October 20th, 1812; Major-General F. Baron de Rottenburg, President, June 19th, 1813; Lieutenant-General Sir Gordon Drummond, K. C. B., Provincial Lieutenant-Governor, December 13th, 1813; Lieutenant-General Sir George Murray, Bart., Provincial Lieutenant-Governor, April 25th, 1815; Major-General Sir F. P. Robinson, K. C. B., Provincial Lieutenant-Governor, July 1st, 1815: His Excellency Francis Gore, Lieutenant Governor, September 25th, 1815; the Honourable Samuel Smith, Administrator, June 11th, 1817; Major-General Sir P. Maitland, K.C.B. Lieutenant-Governor, August 13th, 1818; the Honourable Samuel Smith, Administrator, March 8th, 1820; Major-General Sir P. Maitland, K. C. B., Lieutenant-Governor, June 30th, 1820; Major-General Sir John Colborne, Lieutenant-Governor, November 5th, 1828.

CHAPTER II.

GEOGRAPHY, PHYSICAL ASPECT, MOUNTAINS, LAKES, CATA-RACTS, AND RIVERS—ISLANDS, CANALS, CHIEF CITIES AND TOWNS, &c.

In 1791, Canada was, by His Majesty's Order in terms of Council,* divided into two provinces, called the Upper and Lower, each with a distinct government; and as their physical features are some-

* The words of the Order in Council are—' to commence at a stone boundary on the N. bank of the lake of St. Francis at the Cove W. of Point au Baudet, in the limit between the township of Lancaster and the seigniory of New Longueuil, running along the said limit in the direction of N. 34 W. to the westernmost angle of the said seigniory of New Longueuil; then along the N. W. boundary of the seniority of Vaudreuil, running N. 25 E. until it strikes the Ottawa river; to ascend the said river into the lake Temiscaming, and from the head of the said lake by a line drawn due N. until it strikes the boundary of Hudson's Bay, including all the territory to the westward and southward of the said line to the utmost extent of the country commonly called or known by the name of Canada.' The want of clearness in the above delineation, added to the imperfectness of the map on which it was drawn, particularly as regarded the westwardly angle of the seigniory of New Longueuil, and the S. W. angle of Vaudreuil, which are represented as coincident, when, according to the intelligent and patriotic Col. Bouchette, they are nine miles distant from each other-has naturally caused disputes as to the boundaries between Upper and Lower Canada.

what different, it will be advisable for the sake of perspicuity to examine them separately.

Lower Canada is comprised within the parallels of 45° and 52°. No. Lat., and the meridians of 57.50 to 80.6. W. of Greenwich; embracing, so far as its boundaries will admit of estimation, an area of 205,863 square miles, including a superficies of 3200 miles, covered by the numerous lakes and rivers of the Province, and excluding the surface occupied by the St. Lawrence river and part of the gulf, which cover 52,000 square miles; the entire Province, land and water, being about a quarter of a million square miles, or 160,000,000 of acres.

Upper Canada is comprised within the parallels of 41° to 49° N., and the meridians of 74° to 117° W. of Greenwich, embracing an area of about 100,000 square miles, or 64,000,000 of acres. The general boundaries of this vast country have been stated in the preceding chapter; and it will be seen that the great lakes are divided between Great Britain and the United States, an arrangement which the French, while in possession of Canada, sedulously avoided conceding to the English.

The natural features of Lower Canada partake of the most romantic sublimities and picturesque beauties; indeed the least imaginative beholder cannot fail to be struck with the alternations and vast ranges of mountains, magnificent rivers, immense lakes, boundless forests, extensive prairies, and foaming cataracts.

Beginning with the bold sea coast and ocean-like river St Lawrence, it may be observed that the eastern parts are high, mountainous, and covered with

ES, CATA-ITIES AND

Order in es, called govern-es some-

nmence at Francis at tween the ongueuil, 34 W. to ongueuil; Vaudreuil, ascend the ead of the boundary ward and e country The want mperfectregarded reuil, and as coinotic Col. her-has

en Upper

forests on both sides of St. Lawrence to the very banks of the river; on the northern side the mountains run parallel with the river as far up as Quebec, when they take a course to the W. and S. W. as far as the extremity of the west limits: on the south side the mountainous range does not reach within 60 miles of Quebec, when it quits the parallel of the river and runs in a S. W. and S. direction into The latter mountains (on the S. the United States. of the St. Lawrence) are known by the name of the Alleghanies, and rise abruptly out of the Gulf of St. Lawrence at Percé, between the Bay of Chaleur and Gaspé Cape: they follow the course of the river at a greater distance from its banks than those on the north side, and also when opposite Quebec bend yet further to the southward; entering the United States the Alleghanies divide the Atlantic coast from the basin of the Ohio, their loftiest elevation being from 3,000 to 4,000 feet above the level of the sea. The country between the two ranges of mountains just mentioned, and the S. boundary line of Lower Canada in 45° of N. lat. is marked by numerous risings and depressions into hill and dale, with many rivers running from the N. and S. into the great valley of the St. Lawrence. In order to give a clear view of this valley, it will be well to divide it into sections, and then treat briefly of the rivers and lakes throughout the province-beginning with the seacoast :--

NORTH SIDE OF THE ST. LAWRENCE.—I. The most northerly and easterly section of the province of Lower Canada, extending from Ance au Sablon on

the very he mouns Quebec, W. as far the south ach withe parallel ction into (on the S. me of the ulf of St. naleur and ne river at se on the e bend yet e United oast from ion being of the sea. nountains of Lower numerous vith many the great ve a elear e it into

-I. The province Sablon on

and lakes

the sea-

the Labrador coast to the Saguenay river, lat. 48.5, long. 69.37, occupies a front of 650 miles, of which we know little more than the appearance of the coast, as explored from time to time by fishers and hunters. A bold mountainous country in general characterises the coast line; in some places the range recedes from the shores of the Gulf and river St. Lawrence to the extent of 12 or 15 miles, leaving a deep swampy flat or moss-bed nearly three feet in depth,—in other parts (as at Portneuf, 40 miles E. of the Saguenay) the shores are of moderate elevation, composed of alternate cliffs of light coloured sand, and tufts or clumps of evergreens.

The country between the two points just stated, is well watered by numerous rivers, among which may be mentioned the Grande and Petite Bergeronnes, the Portneuf, Missisiquinak, Betsiamites, Bustard, Manicougan, Ichimanipistic (or seven islands), St. John, St. Austins and Esquimaux. We can scarcely be said to know any thing more of these rivers than their embouchures. There are no roads along the coast, and the only settlement of any consequence is at Portneuf, a trading mart belonging to the King's Post Company, who possess, under lease from the crown, the exclusive right of bartering, hunting and fishing over this vast territory, and even to the westward of the Saguenay. The tract is termed the King's domain, and formed part of the 'United farms of France,' according to the Ordonnance of 1733.

II. The second geographical division of the province N. of the river St. Lawrence, is that comprised VOL. 1.

within the mouths of the Saguenay and St. Maurice rivers, which form the great highways to the northern territories, and ramify in various directions with numerous lesser streams and lakes. The distance between the Saguenay and St. Maurice is about 200 miles;—Quebec being nearly equidistant from each river. From Quebec to the Saguenay there is a bold and strongly defined range of mountains; from Cape Torment, the ridge is unbroken (save where rivers find their exits to the St. Lawrence) to 15 miles below the Saguenay. Beyond this coast border, the country is in some places flat, in others undulating with chains of hills of moderate height, well watered by numerous lakes and rivers; among the latter are the St. Charles, the Montmorenci, the Great River, or St. Ann's, the du Gouffre, Black River, &c.

The country N. W. of Quebec, between that city and the St. Maurice, is not so bold as it is to the S. E. towards the S guenay; the land rises in a gentle ascent from the St. Lawrence banks, presenting an extremely picturesque prospect, with alternations of water, wood, and rich cultivation, bounded in the distance by remote and lofty mountains. The rivers Jacques Cartier, Portneuf, St. Ann's and Batiscan with their numerous tributaries, add fertility and beauty to the landscape.

III. The third territorial section N. of St. Lawvence, embraces the country lying between the St. Maurice river and the junction of the Ottawa and ST Lawrence, where Upper and Lower Canada meet. The aspect of the country from five to fifteen miles from the river's bank is slightly elevated into table ridges, with occasional abrupt acclivities and plains of moderate extent.

The islands of Montreal, Jesus and Perrot, situate in the river St. Lawrence, come within this section. Montreal, the largest of the three, is a lovely isle of a triangular shape, 32 miles long by 10 broad, lying at the confluence of the Ottawa and St. Lawrence, and separated on the N. W. from isle Jesus, by the rivière des Prairies. Montreal exhibits a surface nearly level with the exception of a mountain, (Coteau St. Pierre) and one or two hills of slight elevation, from which flow numerous streams and rivulets. The island is richly cultivated, and tastefully adorned. Isle Jesus, N. W. of Montreal, 21 miles long by 6 broad, is every where level, fertile, and admirably tilled; off its S.W. end is Isle Bizard, about four miles in length and nearly oval, well cleared and tenanted. Isle Perrot lies off the S. W. end of Montreal, seven miles long by three broad; level, sandy and not well cleared; the small islets de la Paix are annexed to the seigniory of Isle Perrot, and serve for pasturages.

Before proceeding to describe the physical aspect of the S. side of the St. Lawrence, it may be proper to observe that but little is known of the interior of the portion of the province bounded by the Ottawa or Grand River; so far as it has been explored, it is not distinguished by the boldness which characterizes the E. section of Lower Canada; now and then small ridges and extensive plains are met with, receding from the bed of the Ottawa, whose margin

Maurice ne northions with a distance is about ant from there is ins; from two where is ins coast in others te height,

; among

renci, the

re, Black

is to the rises in a , present-h alterna-bounded ins. The and Balfertility

St. Lawn the St. tawa and ada meet. een miles is an alluvial flat, flooded often by the spring freshes and autumnal rains, to the extent of a mile from the river's bed. Beyond the first ridge that skirts these flats the country is little known.

IV. South side of the St. Lawrence.—Let us now view the province on the S. of the Lawrence, beginning as before at the sea coast—on which the large county and district of Gaspé is situate. peninsulated tract, more properly belonging to New Brunswick than to Lower Canada, lies between the parallel of 47.18 to 49.12 N. lat. and 64.12 to 67.53 W. long. bounded on the N. by the river St. Lawrence, on the E. by the Gulf of the same name, on the S. by the Bay of Chaleurs adjoining New Brunswick, and on the W. by the lower Canada territory; having its greatest width from N. to S. about 90 miles, and with a sea coast extending 350 miles from Cape Chat round to the head of Ristigouche Bay. This large track of territory has been as yet but very imperfectly explored; so far as we know, the face of the country is uneven, with a range of mountains skirting the St. Lawrence to the N., and another at no remote distance from the shores of Ristigouche river and Bay of Chaleurs;—between these ridges is an elevated and broken valley, occasionally intersected by deep ravines. The district is well wooded, and watered by numerous rivers and lakes, the soil rich and yielding abundantly when tilled. beach is low (with the exception of Cape Gaspé, which is high with perpendicular cliffs) and frequently used as the highway of the territory; behind it, the land rises into high round hills, well wooded. The reshes om the these

Let us vrence, ch the This o New een the o 67.53 . Lawme, on Brunsritory; out 90

es from
the Bay.
the tace
the tace
ther at

gouche ridges intervooded,

the soil he sea Gaspé, quently

it, the

chief rivers are the Ristigouche, into which fall the Pseudy, Goummitz, Guadamgonichone, Mistoue and Metapediac; the grand and little Nouvelle, grand and little Cascapediac, Caplin, Bonaventure, East Nouvelle, and Port Daniel, which discharge themselves into the Bay of Chaleurs;—grand and little Pabos, grand and little River, and Mal Bay river, flowing into the Gulf of St. Lawrence:—the river St. John, and N. E. and S. W. branches, fall into Gaspé Bay. There are also many lakes.

V. The country comprized between the western boundary of Gaspé and the E. of the Chaudiere river, has a front along the St. Lawrence river to the N. W. of 257 miles, and is bounded to the S. E. by the high lands dividing the British from the United States territories. These high lands are 62 miles from the St. Lawrence at their nearest point, but on approaching the Chaudiere river, they diverge southwardly. The physical aspect of this territory, embracing about 19,000 square miles (of which the United States claim about 10,000 square miles), is not so mountainous as the opposite bank of the St. Lawrence; it may more properly be characterized as a hilly region, abounding in extensive vallies. The immediate border of the St. Lawrence is flat, soon however rising into irregular ridges, and attaining an elevated and extensive tableau: at the distance of 15 to 20 miles from the shores of the St. Lawrence, the tableau gently descends towards the River St. John, beyond which it again re-ascends, acquiring a greater degree of altitude towards the sources of the Allegash—finally merging in the Connecticut range of mountains.

VI.—The last section of Lower Canada, S. of the St. Lawrence, is that highly valuable tract W. of the river Chaudiere, fronting the St. Lawrence, and having in the rear the high lands of Connecticut and the parallel of the 45° of N. lat., which constitutes the S. and S. E. boundary of Lower Canada, where the latter is divided from the American States of New Hampshire, Vermont and New York. The superficial extent of this tract is 18,864 miles, containing 17 counties and a population of 200,000. The physical aspect varies, throughout this extensive section; at the mouth of the Chaudiere the banks of the St. Lawrence still retain the boldness for which they are remarkable at Quebec and Point Levi, but proceeding westward, they gradually subside to a moderate elevation, till they sink into the flats of Baie du Febre, and form the marshy shores of Lake St. Peter, whence the country becomes a richly luxuriant plain. Proceeding from Lake St. Peter towards Montreal, the boldness and grandeur of the country about Quebec may be contrasted with the picturesque champagne beauties of Richelieu, Vercheres, Chambly and La Prairie districts. In the former especially, the eye of the spectator is delighted with a succession of rich and fruitful fields, luxuriant meadows, flourishing settlements, neat homesteads, gay villages, and even delightful villas, adorning the banks of the Richelieu, the Yamaska and the St. Lawrence, whilst

n the S. of ct W. rence. ecticut eonstianada, States York. miles, 0,000. is exudiere n the Queward. ration, e, and hence Prod, the uebec pagne d La e eye on of ırishand

the

vhilst

in the distance are seen the towering mountains of Rouville and Chambly, Rougemont, Mount Johnson and Boucherville, soaring majestically above the common level. As the country recedes from the St. Lawrence banks to the E. and S. E., it gradually swells into ridges, becomes progressively more hilly, and finally assumes a mountainous character towards lakes Memphramagog and St. Francis, beyond which it continues to preserve more or less that boldness of aspect, to the borders of the Chaudiere, and the height of land at the Connecticut's sources.* Colonel Bouchette, the Surveyor-general of Lower Canada, to whose valuable observations I am so much indebted in this volume, is of opinion that the range of hills traversing Bolton, Orford, &c. are a continuation of the Green mountains, which form a conspicuous ridge running from S. to W. through the State of Vermont. Several bold and conspicuous mountains rise isolated from the valleys or plains of Yamaska and Chambly, adding a delightful interest to the scenery. This territory is profusely watered by numerous rivers and lakes and rivulets, winding in every direction. The chief rivers are the Chaudiere (forming the boundary to the eastward) the Becancour, Nicolet (two branches), St. Francis, Yamaska, Richelieu (or Chambly), Chateauguay and Salmon: all but the three last having their sources within the province. The chief lakes are the Memphramagog (part in Canada, part in

^{*} This is the section of the fine country known by the name of the Eastern Townships, in which the possessions of the British American Land Company are situate,—(see large Edition.)

the United States), Seaswaninipus, Tomefobi, St. Francis, Nicolet, Pitt, William, Trout, and many smaller ones.*

Having now shewn the natural divisions of the Province, we may proceed to investigate its greater water courses, treating of the appearances visible on the face of each as we go along, and beginning with the—

GULF OF ST. LAWRENCE—which receives the waters of the numerous lakes and rivers of the Canadian portion of the American continent, and is formed by the western coast of Newfoundland, the eastern shores of Labrador, the eastern extremity of the province of New Brunswick, and by part of Nova Scotia and the island of Cape Breton-communicating with the Atlantic by three different channels, namely, by the Gut of Canso (a narrow passage dividing Cape Breton from Nova Scotia), a wider and main channel between Cape North in Cape Breton isle, and Cape Ray in Newfoundland-and the narrow straits of Belleisle separating the Labrador coast from Newfoundland. The distance from Cape Rosier, Gaspé Bay, lat. 48.50.41, long. 64.15.24, to Cape Ray in Newfoundland, lat. 47.36.49, long. 59.21, is 79 leagues; and from Nova Scotia to Labrador the distance is 106 leagues. There are several islands in the Gulf,—the one most dangerous to navigators is in the principal entrance just described - between Newfoundland and Cape Breton -it is named St. Paul (lat. 47.12.38, long. 60.11.24,

^{*} For a further account of rivers, lakes, falls, &c., see the respective sections under these heads.

Compass variation 23.45 W.) Owing to its position, the steepness of its shores, and the dense fogs frequent on this coast, St. Paul's is much in want of a light-house: the isle is small and barren. S. side of the bay is Prince Edward's or St. John's island, extending in a crescent-like form 123 miles, and at its narrowest part 12; to the northward are the small Magdalen islands, 11 in number, between the parallels of 47.30 and 47.38 N. lat., and 61.27 and 62 W. long. They were granted to Sir Isaac Coffin as a reward for his naval services, and five or six are inhabited by French, Canadians, and English and Irish settlers, altogether numbering 1,000, who carry on a profitable fishery. Magdalen isle, the largest, is 17 leagues in length, but very narrow, being in some places not more than a mile wide.*

THE RIVER ST. LAWRENCE, arising from the great and magnificent basin of Lake Superior (more than 1,500 miles in circumference) in Upper Canada, has a course to the sea of nearly 3,000 miles (varying from one to 90 miles broad), of which distance, including the lakes Ontario, Erie and Huron, it is navigable for ships of a large class very nearly 2,000 miles, and the remainder of the distance for barges, batteaux, and vessels drawing little water, of from 10 to 15 and even 60 tons burthen. The remotest spring of the St. Lawrence, if we consider the Canadian lakes as merely extensive widenings of

oi, St. many

of the reater visible nning

e Caand is
d, the
emity
art of
-com-

chanpasia), a
Cape
—and

e Lastance long. , lat.

Nova There t dan-

e just Breton

l 1.24, lee the

^{*} North of the Magdalens is Brion's Island, and beyond this are the Bird isles or rocks; the north of which is in latitude 47.50.28, longitude 61.12.53. On this it is proposed to erect a light-house.

the river, is the stream called St. Lewis in lat. 48.30 N., long. about 93 W. From its source, the general direction through lakes Superior and Huron is S. E. to Lake Erie—nearly due E. from that lake, and then N. E. to the Gulf of St. Lawrence, receiving in its vast course almost all the rivers that have their sources in the extensive range of mountains to the northward called the Land's Height, that separates the waters falling into Hudson's Bay from those that descend into the Atlantic; together with all those rivers that rise in the ridge which commences on its S. bank, running nearly S. W. to where the ridge falls on Lake Champlain. From the sea to Montreal, this superb river is called the St. Lawrence, from thence to Kingston in Upper Canada, the Cataraqui or Iroquois; between Lake Ontario and Erie the Niagara; between lakes Erie and St. Clair the *Detroit*; between lakes St. Clair and Huron the St. Clair; and between lakes Huron and Superior the distance is called the Narrows or Falls of St. Mary. The St. Lawrence discharges * to the ocean annually about 4,277,880 millions of tons of fresh water, of which 2,112,120 millions of tons may be reckoned melted snow; the quantity discharged before the thaw comes on, being 4,512

^{*} According to Mr. M'Taggart, a shrewd and humourous writer, to whom I am indebted for several valuable facts, the solid contents in cubic feet of the St. Lawrence, embracing lakes Superior, Huron, Michigan, Erie and Ontario, is estimated at 1,547,792,360,000 cubic feet, and the superficial area being 72,930 square miles, the water therein would form a cubic column of nearly 22 miles on each side!

millions of tons per day for 240 days, and the quantity after the thaw begins, being 25,560 millions per day for 125 days, the depths and velocity when in and out of flood duly considered: hence a ton of water being nearly equal to 55 cubic yards of pure snow, the St. Lawrence frees a country of more than 2,000 miles square, covered to the depth of three feet. The embouchure of this first class stream is that part of the Gulf of St. Lawrence where the island of Anticosti divides the mouth of the river into two branches.

This island,* 130 miles long and 30 broad, has neither bay nor harbour sufficient to afford shelter for shipping in bad weather. The aspect is generally low, but on the N. of the island the shore is more elevated, and three lofty mountain peaks, with high table land, break the monotonous appearance of so great an extent of flat country. The rivers are of no great magnitude, and we know too little of the soil and nature of the interior, to pronounce a decided opinion on its quality; from the position of the island it may be supposed to be alluvial: it is as yet uninhabited,† but as land becomes more valuable, it will doubtless be colonized. The Cana-

* E. point lat. 49.8.30, long. 61.44.59. W. point, lat. 49.52.29, long. 64.36.54. Variation, 22.55. S.W. point, lat. 49.23, long. 63.44.

† In 1828 the shipwrecked mariners of the *Granicus* were forced to cannabalism, until the last wretched being perished for want of any more of his unfortunate companions to prey on. The bones and mangled remains of the slain were found scattered about on the wild shores of Anticosti, as if a struggle had taken place in the last extremity.

48.30 meral S. E.

, and iving have ns to sepa-

from with com-

7. to From d the pper Lake Erie

Clair uron s or ges * s of

s of ntity 512

the acing estiarea

ma ;

dian Parliament has recently caused two light-houses to be erected on the island, one at the E. point, the other at the S.W. The ship channel between Anticosti and the main land of Lower Canada is about 40 miles broad.*

On passing this island, the river St. Lawrence expands to a breadth of 90 miles; and in mid-channel both coasts can be seen, the mountains on the N. shore having their snow capt crests elevated to a vast height, and appearing more continuous in their outline than the Pyrenean range.

At the Bay of Seven Islands, which derives its name from the high and rugged islands which lie at its entrance, the St. Lawrence is 70 miles broad. There is deep water close to the islands, which appear to rise abruptly out of the sea; the bay forms within a large round basin, with from 10 to 50 fathoms soundings; at its head, the land appears to sink low in the horizon, while that on each side is high and rugged.

From Seven Islands Bay to Pointe aux Pères there is little to attract attention, except two very extraordinary mountains, close to each other, called the Paps of Matana, nearly opposite to which is the bold and lofty promontory of Mont Pélée, where the river is little more than 25 miles wide. After passing St. Barnabe Isle the voyager arrives at Bic island, (153 miles from Quebec), which is three miles

^{*} Sailing directions for navigators, lat. and long. of headlands, bearings of light-houses, distances, variations of the compass, and every point a knowledge of which is essential to the mariner in the gulf and river of St. Lawrence will be found in the large Edition.

houses nt, the Antiabout

wrence
-chanon the
ited to
ous in

ves its lie at broad. ch apforms to 50 opears h side


Pères
very
called
is the
re the
r past Bic
miles
headof the
ntial to

found

in length, and nearly one in breadth. Good anchorage is found here. The adjoining Seigniory of *Bic* on the main land is very uneven, and mountainous.

Proceeding onwards, several beautiful islands are passed in succession; Green and Red islands; Hare ditto; Kamouraska isles, the Pilgrims, Brandy Pots, and a variety of others, all clothed with wood, and some of them inhabited and cultivated. The Brandy Pots eluster is about 103 miles from Quebec. Abreast of Red islands, on the N. shore, is situate the mouth of the Saguenay river. The St. Lawrence is here twenty miles wide, with an average depth of twelve fathoms; and the village of Kamouraska in the county and seigniory of the same name, is the watering place, or Brighton of the Canadians. The mountains on both sides are very high, often terminating in capes or bold headlands. which have a very fine effect; in general, and particularly on the S. side, a low and level tract of land, varying in breadth, intervenes between the river and the mountain range; this tract is cultivated, and the delicious verdure of the corn fields is in strong contrast with the sombre hue of the pine forests in the elevated and over shadowing back ground. The well cultivated isle aux Condres is next visible, and then a very delightful prospect of the settlement of the Bay of St. Paul, enclosed within an amphitheatre of very high hills.

The Isle Aux Coudres just mentioned, is five miles in length and fifteen in circumference, about two miles from the N. shore of the St. Lawrence river, nearly opposite the Bay of St. Paul: compared with



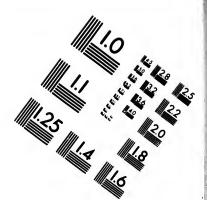
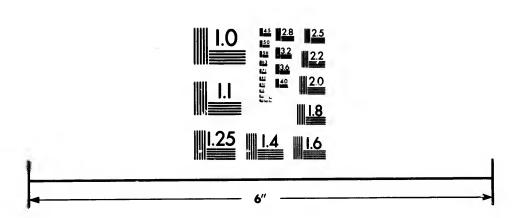


IMAGE EVALUATION TEST TARGET (MT-3)



Photographic Sciences Corporation

23 WEST MAIN STREET WEBSTER, N.Y. 14580 (716) 872-4503

STATE OF THE STATE



the neighbouring main it is low, but rises towards the centre. The shore in a few places rises abruptly from the water, covered with a thick creeping shrubbery; in general, however, it is, of easy ascent, and extremely picturesque, owing to the number of farms (400) on it. The island was granted in 1687, to the occlesiastics of the seminary of Quebec, to whom it still belongs. The navigation of the river now becomes difficult, although the breadth is 13 miles, owing to the narrowness of the main ship channel called the Traverse, which is contracted to 1320 yards, by the isle Aux Coudres, the shoal of St. Roch and English bank. There are two other channels, but the rapidity of the current is much greater in them than in the Traverse, and the holding ground bad; however, with a good pilot and a fair wind, there is little or no risk. At the river du Sud, which forms a large basin before it disembogues itself into the St. Lawrence, the latter is 11 miles in breadth, and the country assumes a charming aspect, with a succession of villages, churches. telegraph stations, and farm-houses, all coloured white and producing a dazzling effect, in contrast with the dark woods which clothe the rising grounds in the distance to their very summits; the coup d'ail presenting a landscape of interesting variety and beauty. Before arriving at the island of Orleans (four miles N.E. of Quebec), Goose and Crane islands, and many smaller ones (almost all inhabited), are passed. Orleans, or isle St. Laurent, 19 miles long, five and a half broad, and containing 69 square miles, divides the river into two channels. The shores incline

gradually to the beach, but the land rises to some elevation towards the W. extremity of the isle, which is richly tilled by a population numbering 5,000, who derive much advantage from the rapid sale of their horticultural and agricultural productions, in the contiguous Quebec markets. The S. channel is always used by ships; the mainland opposite is lofty; in some places mountainous, but so well cultivated that a large tract in the vicinity of Riviere du Sud, which flows from the S. through a picturesque, extensive, fertile and thickly settled country, has long been familiarly called the granary of the Province.

Mr. M'Gregor truly observes that the river St. Lawrence and the whole country, from the lowest parishes to Quebec, unfold scenery, the magnificence of which in combination with the most delightful physical beauty, is unequalled in America, and, probably, in the world. As the eminence is ascended, over which the post road passes, or in sailing up or down the St. Lawrence, there are frequently prospects which open a view of from 50 to 100 miles, of a river from 10 to 20 miles in breadth. posing features of these vast landscapes consist of lofty mountains, wide vallies, bold headlands, luxuriant forests, cultivated fields, pretty villages and settlements, some of them stretching up along the mountains:-fertile islands, with neat white cottages, rich pastures and well tended flocks;rocky islets, and tributary rivers, some rolling over precipices, and one of them, the Saguenay, like an inland mountain lake, bursting through a perpendi-

wards ruptly shrubt, and ber of 1687.

ec, to e river i is 13 n ship

eted to loal of other much

e holdand a ver du disemr is 11

harm rches, lwhite th the in the

l preeauty. miles many assed.

e and ivides ncline cular chasm in the granite chain; while on the bosom of the St. Lawrence, majestic ships, large brigs, and schooners, either under sail or at anchor, with innumerable pilot boats and river craft, in active motion, charm the mind of the immigrant or traveller.

We now approach the noble-looking capital of Lower Canada, Quebec; where the St. Lawrence is only 1314 yards wide, but with a basin formed by the St. Charles river, below the city, of three and three quarters of a mile long, and two broad, with the greatest depth of water at 28 fathoms, and a tide rising 18 feet at neaps, and 24 at spring tides. The scenery, on approaching Quebec, is truly magnificent; on the left, point Levi, with its romantic church and cottages; on the right, the western part of Orleans isle, so much resembling our own sweet Devonshire coast; beyond, the lofty mainland opens to view, and the spectator's attention is rivetted by the magnificent falls of Montmorenci, a river as large as the Thames at Richmond, and which precipitates its volume of constantly flowing waters over a perpendicular precipice 250 feet in height: the eye then runs along a richly cultivated country for miles, terminating in a ridge of mountains, with the city and battlements of Quebec, rising amphitheatrically, cresting, as it were, the ridge of Cape Diamond, and majestically towering above the surrounding country, as if destined to be the capital of an empire; the whole panorama being one of the most striking views in the Old or New World.

Before proceeding with the description of the St.

n the boge brigs,
or, with
in active
t or tra-

apital of rence is rmed by ind three with the id a tide es. The magnifiromantic ern part n sweet nd opens etted by river as h preciers over ht: the ntry for with the itheatripe Diahe surpital of

ld. the St.

of the

Lawrence, we must stop to give a brief notice of this far-famed city.

QUEBEC,* in lat. 46.48, long. 70.72, is situated upon the N.E. extremity of a rocky ridge or promontory, called Cape Diamond (350 feet above the water's edge), which runs for seven or eight miles to the westward, connected with another Cape called Cape Rouge, forming the lofty and left bank of the river St. Lawrence, which is but for a short space interrupted by a low and flat valley to the N.E. adjoining the level in which the river St. Charles now runs to the N. of the city.† The N. of the promontory has apparently been chosen as the site of the town, from its more gradual slope on this side than to

* Etymologists have exercised their ingenuity in tracing the origin of this word; some suppose it an Indian word signifying a strait: others are of opinion that it arose from the Normans exclaiming when they first beheld the lofty promontory—' Quel-Bec!'—It is even said that the city owes its name to a place on the Seine, probably Caudebec, but Hawkins in his "Picture of Quebec," shews the word to be of Norman origin, and gives an engraving of a seal belonging to William de la Pole, Earl of Suffolk, dated in the seventh of Henry V., or A.D. 1420. The legend or motto is, "Sigillum Willielmi de la Pole, Comitis Suffolchia, Domini de Hamburg et de Quebec." Suffolk was impeached by the Commons of England in 1450, and one of the charges against him was his unbounded influence in Normandy, where he lived and ruled like an independent prince; it is not therefore improbable that he enjoyed the French title of Quebec in addition to his English honours.

† This flat channel is supposed by Dr. Wright, Inspector of Hospitals, to have been at some distant period a second channel to the St. Lawrence, which must have insulated the whole of the space, on the N.E. extremity of which the city of Quebec now stands.

the southward, which is precipitous. To the N. and W. of the city the ground slopes more gradually, and terminates in the St. Charles valley. The St. Lawrence flows to the southward of the city, washes the base of the steep promontory of Cape Diamond, and unites its waters with the small river St. Charles, flowing along the N. side of the city, the junction being in front of the town, where they expand into a considerable basin forming the harbour of Quebec.* On sailing up the river, nothing of the city is seen until the spectator is nearly in a line between the W. point of Orleans isle and Point Levi, when (as eloquently expressed by an intelligent and delightful traveller), + Quebec and its surrounding sublimities burst suddenly into view, the grand and vastlandscape being so irresistibly striking, that few ever forget the majestically impressive picture it presents. An abrupt promontory 350 feet high, crowned with an impregnable citadel, (the Gibraltar of the New World), surrounded by strong battlements, on which the British banners proudly wave; the bright tinned steeples of the cathedrals and churches; the huge vice regal chateau of St. Louis, supported by piers, and overhanging the precipice; ‡ the denseness of the houses, and hangards (warehouses) of the lower town; the fleet of ships at Wolf's Cove, and others at the wharfs; steamers plying in every direction; multitudes of boats of

^{*} The distance from one river to another across the ridge is rather more than a mile.

[†] John M'Gregor, Esq.

¹ This old baronial pile was burnt in 1834.

the N. every shape; ships on the stocks, or launching; the re grawhite sheets of the cataract of Montmorenci tumvalley. bling into the St. Lawrence over a 220 feet ledge; l of the the churches, houses, fields and woods of Beauport ntory of and Charlesbourg, with mountains in the distance; he small the high grounds, spire, &c. of St. Joseph; some e of the Indian wigwams and canoes near Point Levi, and , where vast rafts or masses of timber descending on the ning the noble river from the forests of the Ottawa, may conver, novey some idea of the view unfolded to the traveller is nearly who sails up the St. Lawrence, when he first espies isle and the metropolis of the British Empire in North by an in-America. and its view, the

The city is nominally divided into two, called the Upper and Lower towns: the latter being built at the base of the promontory, level with high water, where the rock has been removed to make room for the houses, which are generally constructed in the old style, of stone, two or three stories high. The streets are narrow and ill ventilated. From the Lower to the Upper Town there is a winding street (Mountain-street), extremely steep, which is commanded by judiciously planted cannon, and terminates at an elevation of 200 feet above the river, at the city walls, or 'Break Neck Stairs,' where the Upper Town commences, extending its limits considerably to the westward, along the slope of the ridge, and up the promontory towards the Cape, within 50 or 60 yards of its summit. The aspect is N. and advantageously placed for ventilation, although the streets are narrow and irregular. There are sub-

striking, sive piccet high, sibraltar battley wave; rals and t. Louis,

cipice;;
s (wareships at

steamers boats of he ridge is urbs to each town; in the Upper, they extend along the slope of the ridge called St. John's; in the Lower, they extend along the valley from the St. Charles called the Rocks. The influence of the tides, which extend several leagues beyond Quebec, raise the waters at the confluence of the two rivers many feet above their ordinary level, and overflow the St. Charles valley, which rises gradually from the river to the northward, in a gentle slope for a few miles, until it reaches the mountains. This valley and slope is wholly under cultivation, and extremely rich and picturesque. The ridge on which Quebec stands is also cultivated as far as Cape Rouge to the westward.

In 1662 Quebec did not contain more than 50 inhabitants; in 1759 the population was estimated at between 8 and 9,000; in 1825 and 1831 the census gave as follows:—

	1825.		1831.
	Houses.	Population.	Population
Upper Town Quebec.	480	4,163	4,498
Upper Town Lower Town Quebec.	549	3,935	4,933
Suburbs of St. Roch .	1,128	6,273	7,983
St. John . St. Lewis .	$\left.\begin{array}{c} 843 \\ 120 \end{array}\right\}$	6,025	6,918 1,583
Total* .	3,120	20,396	25,916

As a fortress Quebec may be now ranked in the first class, the citadel on the highest point of Cape

^{*} Exclusive of the Banlieue of St. John and St. Lewis.

Diamond, together with a formidable combination of strongly constructed works, extending over an area of 40 acres: small batteries connected by ramparts are continued from the edge of the precipice to the gateway leading to the lower town, which is defended by cannon of a large calibre, and the approach to it up Mountain Street enfiladed and flanked by many large guns: a line of defence connects with the grand battery a redoubt of great strength armed with 24 pounders, entirely commanding the basin and passage of the river. Other lines add to the impregnability of Quebec if properly defended, Quebec the possession of which may be said to give the ge to the mastery of Upper as well as of Lower Canada.*

> A great number of commodious and elegant public buildings adorn Quebec-such as the Hotel Dieu, the Ursuline Convent, the Jesuit's Monastery (now a barrack), the Protestant and Catholic Cathedrals, the Scotch Church, Lower Town Church, Trinity and Wesleyan Chapels, Exchange, Bank, Court

> * On the W., and in front of the citadel, are the celebrated plains of Abraham, on which Wolfe and Montcalm fought and perished, and to whose united memories the chivalry of our own times (under the auspices of the gallant Earl of Dalhousie), has erected an appropriate obelisk with the following inscription:— Mortem virtus communem fama a astoria monumentum posteritas dedit. Hanc columnam in virorum illustrium memoriam Wolfe et Montcalm, P. C. Georgius Comes De Dalhousie in Septentrionalis Americæ partibus ad Britannos pertinentibus summam rerum administrans; opus per multos annos prætermissum, quid duci egregio convenientius? Auctoritate promovens, exemplo stimulans, munificentia fovens. A. S. MDCCCXXVII.—Georgio IV. Britanniarum Rege.'

end along ; in the the St. the tides. ec, raise ers many w the St. the river ew miles, alley and mely rich

than 50 estimated 1831 the

1831.

opulation.

4,498 4,933 7,983

6,918 1,583

25,916

d in the of Cape

Lewis.

House, Hospitals, Barracks, Gaol, Seminary, &c. &c. The town in general is pretty much like an English or rather a French city, except that the houses are mostly roofed with shingles (small pieces of thin wood); many of the best houses, public buildings and great warehouses, are, however, covered with tin or iron plates, which, owing to the dryness of the climate, retain their brightness for many years. There are several distilleries, breweries, tobacco, soap, candle and other manufactories; excellent ships are built here,* and every variety of tradesmen may be found in the Upper or Lower town. Many of the shops, or as they are called in America, stores, are stylishly fitted up, and in most of them every variety of goods, from a needle to an anchor, or a ribbon to a cable, is to be found.

We may now proceed onwards up the St. Lawrence, which widens again after having passed Quebec, while the banks gradually lose the elevation observed at Cape Diamond, but are sloping and ex-

^{*} On the W. point of Orleans were built the Columbus and the Baron of Renfrew, those vast leviathans of the deep which human ingenuity contrived to float on its bosom. These ocean castles were strongly framed, timbered and planked as lesser sized vessels, and not put together like rafts as generally supposed. The length of the Columbus on deck was 320 feet, breadth 50, extreme depth 40 feet, and she had four gigantic masts, with every appurtenance in proportion; 3,000 tons weight were put on board of her before launching. It will be remembered that she reached England safely, and was waterlogged on her return; the equally huge Baron of Renfrew reached the Thames, and was wrecked off Gravelines.

iarv, &c. h like an that the all pieces s, public ever, cong to the tness for reweries, ries; exariety of r Lower called in in most needle to s to be

St. Lawsed Queelevation and ex-

umbus and eep which m. These d planked e rafts as a deck was had four on; 3,000 ag. It will was water-

quisitely varied with groves, churches, white cottages, orchards and corn-fields, until arriving at Richelieu Rapid, 45 miles above Quebec; thence to Three Rivers (52 miles) there is little variation in the general aspect of the St. Lawrence, the high lands receding to the N. and S. with a low but cultivated country. About six miles above Three Rivers, the St. Lawrence expands itself over a level country, and forms Lake St. Peter, extending in length about 20 miles by 15 in breadth, but very At the head of the delta of the lake, the St. Lawrence receives the comparatively small but beautiful river Richclieu, sometimes called Chambly—at others, Sorell. To Montreal (90 miles from Three Rivers) the scenery is varied rather by the hand of man than by nature; with the exception of numerous alluvial and richly tilled islets, many parts are extremely picturesque and highly cultivated, there being a succession of parishes mostly consecrated to the memory of some saint, and so thickly peopled as to assume the appearance of one continued village, the N. shore, through which the post road passes, being the most populous. The tributary rivers which empty themselves into the St. Lawrence, and which are also settled on, require some notice; before, however, adverting to them, a brief description of Montreal, the second city in the province, may be acceptable.

MONTREAL, in 45.46. N. Lat., is situate upon the N. or left bank of the St. Lawrence (160 miles S. W. from Quebec), upon the Southernmost point of an island bearing the same name, and which is formed by the river St. Lawrence on the S., and a branch of the Ottawa, or grand river, on the N. The island is in length from E. to W. 30 miles, and from N. to S. eight miles: its surface is an almost uniform flat, with the exception of an isolated hill or mountain on its W. extremity, which rises from 500 to 800 feet higher than the river Along its base, and particularly up its sides, are thickly interspersed corn fields, orchards and villas, above which, to the very summit of the mountain, trees grow in luxuriant variety. The view from the top, though wanting in the sublime grandeur of Cape Diamond at Quebec, is romantically picturesque: on the S. the blue hills of Vermont, and around a vast extent of thickly inhabited, cultivated and fertile country, embellished with woods, waters, churches, cottages and farms,-beneath the placid city of Montreal—its shipping and river craft, and the fortified island of St. Helena, altogether exhibiting a scene of softly luxuriant beauty. Within a mile to the N. W. of the town the range of the mountain gradually declines for a few miles to the W. and N. to the level of the surrounding country. The bank of the river upon which Montreal is built, has a gradual elevation of 20 to 30 feet, sloping again in the rear of the town, where there is a canal to carry off any accumulated water: the land then again undulates to the N. to a higher range. The streets are parallel with the river, and intersect each other at right angles; the houses are for the most part of a greyish stone, covered with sheet iron or tin: many of them are

ence on

d river,

W. 30

rface is

of an

, which

e river

s sides,

rds and

of the

. The

sublime

omanti-

of Ver-

nabited,

d with

s,—be-

ing and

Helena,

xuriant

e town

s for a

he sur-

upon

tion of

e town,

nulated

N. to

ith the

s; the

stone,

em are

handsome structures, and would be considered as such even in London. Among the principal edifices. are the Hotel Dieu, the Convent of Notre Dame, the General Hospital, the New College, Hôpital général des Sœurs grises, the French Cathedral, English and Scotch Churches, Court House, Government House, Nelson's Monument, Barracks, Gaol, &c. The new Roman Catholic Cathedral is the most splendid temple in the new world, and only surpassed in the old by interior grandeur. It was commenced in 1824, finished in 1829, and dedicated to the Virgin Mary. In length it is 225 feet, breadth 234, and the height of the walls is 112 feet. The architecture is of the rich Gothic of the 13th century. It has six massive towers, between which is a promenade along the roof 25 feet wide, elevated 112 feet. There are seven altars, and the E. window behind the grand altar is 70 feet high by 33 feet broad; the other windows 36 feet by 10. It is surrounded by a fine terrace, and the chime of bells, the clocks, altars, &c. correspond with the magnificent exterior. This splendid structure will accommodate 12,000 persons, who may disperse in six minutes by five public and three private entrances.

In the extent and importance of her trade—in the beauty of her public and private buildings—in the gay appearance of her shops, and in all the external signs of wealth, Montreal far surpasses the metropolitan city of the province. Its population in 1825 was 22,357; and in 1831, 27,297; at present it is about 35,000. The whole island is

comprised in one seigniory, and belongs to the priests who are consequently wealthy, but by no means rigorous in exacting the *lods et ventes* due to them on the mutation of land,—they usually compound for these fines.

The islands contiguous to Montreal have been already described; and being compelled to a rigid economy of space, I proceed to notice the Ottawa or Grand River, which falls into the St. Lawrence above Montreal, and forms the north-western boundary of Lower Canada.

THE OTTAWA OF GRAND RIVER—has its origin in Lake Temiscaming, upwards of 350 miles N.W. of its junction with the St. Lawrence—reckoning however Lake Temiscaming, as but an extension of the Ottawa, in the same manner as we have done Ontario, Erie, Huron, Superior, &c. with regard to the source of the St. Lawrence, the remotest spot whence the Ottawa issues is more than 100 miles beyond Lake Temiscaming, giving it therefore a course of nearly 500 miles. As before observed, little is known of the country generally, beyond the Falls and Portage des Allumettes, distant 110 miles above Hull. At the Allumettes. the Ottawa is divided into two channels, the one to the N. E., the other to the S. W. of a large island, fifteen miles long by four broad: the southerly channel expands below the falls and rapids of the grand Allumettes to the width of three or four miles, at the head of which an arm of the river opens an entrance to the Mud and Musk Rat Lakes. Twelve miles further S. the river again forms into two

een alid ecoawa or wrence

boun-

to the

by no

due to

origin N.W. koning tension e have ith remotest n 100 thereore obnerally, es, dismettes, one to island, utherly of the

miles,

ens an

welve

o two

channels, being separated by an island twenty miles in length by seven in breadth; owing to the numerous cascades and falls, the seenery on the Ottawa is here extremely wild and romantic. For ten miles, from the Cascades to the foot of the Chenaux, the Ottawa is singularly diversified by numerous beautiful islands, richly clad with trees of luxuriant foliage. Clustered in various parts of the river, these islands divide the stream into as many channels, through which the waters are impelled with a degree of violence proportioned to the narrowness of their beds, and contribute to heighten the beauty of the landscape, the effect of which is not a little enhanced by the banks of the Ottawa being here composed of white marble, which can be traced for two or three miles along the margin of the This delightful district is now being colonized, and the grateful soil repays with abundance the toil of the cultivators.

The Gatineau rises in some large lakes far in the interior, traverses Hull, and falls into the Ottawa about half a mile farther down. It is navigable for steam-boats five miles from its mouth—it then becomes rapid for fifteen miles, and is used for turning several mills; then it is navigable for 300 miles for canoes, &c. traversing an immense and interesting vale, full of natural riches, and abounding in views of the wildest and most romantic interest.

At the foot of the Chenaux the magnificent Lake des Chats opens to view,—in its extreme length fifteen miles and in mean breadth one, but with its N. shore so deeply indented by several sweeping

bays, as to extend the Chats at times to three miles in width. The richly wooded islets which stud the lake, add to the natural beauties of the sweetly soft scenery of the peculiarly glassy and beautiful Ot-Kinnel lodge, the hospitable residence of the celebrated Highland chieftain Mac Nab, is romantically situated on the S. bank of the lake, about five miles above the head of the Chat rapids, which are three miles long, and pass amidst a labyrinth of varied islands, until the waters of the Ottawa are suddenly precipitated over the falls of the Chats, which to the number of fifteen or sixteen form a curved line across the river regularly divided by woody islands, the falls being in depth from sixteen to twenty feet. From the Chats to Lake Chaudiere (six miles) the Ottawa contracts its channel, but expands again to form this beautiful basin, which is eighteen miles long by five broad; the southern shores (forming a part of Upper Canada) are more bold, elevated and better settled than the northern, which are within the province of Lower Canada.

At the S. E. end of the lake, rapids again impede the navigation, and continue successively from the head of Rapides des Chénes to the Chaudiere falls at Hull township. Above the falls, the Ottawa is 500 yards wide, and its scenery agreeably embellished by numerous small grove clad islets, rising here and there amidst the waters as they gently ripple by, or rush on with more or less violence to the vortex of those broken, irregular, and extraordinary chasms, the Great and Little Kettle or Chaudière.

e miles

tud the

tly soft

ul Ot-

of the

oman-

about

which

inth of

wa are

Chats.

form a

led by

sixteen

udiere

el, but

which

uthern

i) are

in the

Lower

mpedc

m the

alls at

s 500

lished

here

ripple

o the linary

dière.

are not expected by a some or how we have been also been about the second of the second fill of the second of

The principal falls are sixty feet in height by 212 feet in width,-they are situate near the centre of the river, and attract by their forcible indraught a considerable proportion of the Ottawa's waters, which are strongly compressed by the circular shape of the rock that forms the boiling recipient;—beneath, the foaming heavy torrents struggle violently to escape, rising into clouds of spray, and ascending at intervals in revolving columns of mist high above the cataract's surface. In the great Chaudiere or Kettle, the sounding line has not found bottom at 300 feet deep, and it is supposed that there are subterraneous passages to convey the immense mass of water beneath the river; in fact half a mile down it comes boiling up again from the Kettles*

It is across these singular falls that the celebrated *Union* bridges which connect Upper and Lower Canada have been thrown, and they certainly combine with the greatest possible effect, ingenious works of art with objects of natural grandeur and sublimity. The chain consists of four principal parts, two of which are truss bridges, overhanging the channels, and unsupported by piers; a third is a straight wooden bridge, and a fourth is built partly of dry stone (with two cut lime-stone arches) and partly of wood.

The truss bridge over the broadest channel is 212 feet long, thirty feet wide, and forty above

^{*} It has been said that a Cow one morning was carried over the fall, tumbled with the Cataract into the *Little Kettle*, and came up hale and well at Fox point, ten miles down the river!

the surface of the Ottawa. The construction of these bridges was, as may well be supposed, attended with considerable difficulty.

Below the Chaudiere-falls and Union bridges, the Ottawa has an uninterrupted navigation for steam boats to Grenville, sixty miles distant. rent is gentle, the river banks low and generally flooded in spring to a considerable distance, especially on the N. or Lower Canada side; but though the scenery is tame, it is always pleasing, and as described by Colonel Bouchette, (to whom I repeat I am indebted for much valuable and interesting information) the frequently varying width of the riverits numerous islands—the luxuriant foliage of its banks; objects ever changing their perspective combinations as the steamer moves along—and an infant settlement appearing here and there on the skirts of the forest, and the margin of the stream, are all in themselves possessed of sufficient interest to destroy the monotonous flatness upon this part of ' Ottawa's tide.'

At Grenville, commences the impetuous rapid termed the Long Sault, which is only stemmed or descended by voyageurs, or raftsmen of experienced skill and energy. Below Long Sault the Ottawa continues at intervals, rapid and unnavigable as far as Point Fortune, (immediately opposite the E. outline of Chatham) where it expands into the lake of the Two Mountains, and finally forms a junction with the St. Lawrence river below the cascades, where the black hue of the waters of the Ottawa strongly contrasts with the blueish green of those of St. Lawrence and the strongly contrasts with the strongly green of those of St. Lawrence and the strongly contrasts with the strongly contrasts with the strongly contrasts with the strongly green of those of St. Lawrence and the strongly contrasts with the strongly contras

rence, and renders the line of confluence distinctly visible.

A few other rivers of Lower Canada which empty themselves into the St. Lawrence, require to be briefly noticed.

Proceeding from the Ottawa down the St. Lawrence on the northern shore, we arrive at the large

ST. MAURICE OF THREE RIVERS, which although of inconsiderable depth, is inferior in size only to the Ottawa and Saguenay. The St. Maurice drains an extent of country more than 140 miles in length, and 20 to 100 in breath, equivalent to 8,400 square miles. The source of the stream is a large lake called Oskelanaio, near the skirts of the N. W. ridge of mountains. The course is generally from N. to S. inclining a little to the eastward, and receiving many tributary rivers and lakes in its progress.

Among the former are the Kasikan, Pisnay, Ribbon, Windigo, Vermillion, Bastonais, Aux Rats, Mattouin and Shawanegan. After passing the falls of the latter river, the St. Maurice turns again to the south, and falls into the St. Lawrence below the town of Three Rivers, forming several islands at its mouth. The banks of the St. Maurice are generally high, and covered with large groups of fine majestic trees; navigation for boats is practicable for thirty-eight leagues to La Tuque, with the exception of the portages. At Wemontichinque in 47 N. the St. Maurice is divided into three branches, and up the W. branch is a most extraordinary chain of lakes and navigable waters, the

1 1 1 1 1 1 1 1 1 1

res, the steam are currentally, espethough I as depend I ginfor-river—of its ecoman in-

tream, aterest part of

rapid

on the

ned or ienced ttawa as far . outike of

n with where ongly

Law-

number of which is estimated at twenty-three, varying in size and depth, the latter being in many places forty fathoms. There are about fourteen small islands of different sizes in various parts of the St. Maurice, and there are a variety of falls and cascades of greater Those of Grand Mère, about four or less extent. miles above the Hêtres fall or cascade, are extremely beautiful and have a perpendicular descent of 30 feet. The stupendous falls of the Shawanegan, six and a half miles lower than the Hêtres, are magnificent, the fall being 150 feet perpendicular, and the river rushing with terrific violence in two channels against the face of the cliff below, the channels are again united, and the vast and foaming torrent forces its way through a narrow passage not more than thirty yards wide. Before quitting the St. Maurice, it may be proper to observe, that the large river Aux Lievres, which has a course of upwards of 150 miles to the Ottawa. anastamoses with the St. Maurice, by means of the extraordinary chain of lakes (of which Lake Kempt is the principal) above described.

CHAMPLAIN RIVER deserves a separate notice, owing to a particular event. It rises in the Scigniory of Cap de la Magdelaine, running N. E. it traverses the country to Champlain, enters Batiscan where it turns S., and forming the boundary between the latter seigniory and Champlain, it falls into the St. Lawrence. An extraordinary circumstance is stated to have occurred on this river's banks a few years ago, which reminds us of the moving bogs in Ireland. A large tract of land containing a superficies of 207 arpents was instantaneously moved 360

e, varying
ny places
all islands
Maurice,
of greater
bout four
extremely
of 30 feet.
six and a
ficent, the
ver rushgainst the
in united,
its way
irty yards

he SeigE. it traBatiscan
between
into the
tance is
cs a few
bogs in
a superved 360

y be pro-

es, which

Ottawa,

ns of the

e Kempt

yards, from the edge of the water and precipitated into the river, which it dammed up to a distance of twenty-six arpents, and by obstructing the waters, caused them to swell to an extraordinary height: this singular event was accompanied by an appalling sound; a dense vapour, as of pitch and sulphur, filled the atmosphere, oppressing the neighbouring inhabitants almost to suffocation. My authority for this statement is Col. Bouchette; it appears to be a corroborating proof of the truth of the great earthquake in 1663, as detailed under the Historical Section.

CHAUDIERE river rising from Lake Megantic, waters a country of 100 miles in length, and about 30 in breadth, thus clearing nearly 3,000 square miles of territory of its redundant waters: in breadth it varies from 400 to 600 yards; the stream is frequently divided by islands, some of them containing many acres, and covered with timber trees. The banks of the Chaudiere are in general high, rocky, and steep, thickly clothed with wood; the bed of the river is rugged, and often much contracted by rocks, jutting out from the sides, which occasion violent rapids; one of the most celebrated of these is about four miles from its mouth. Narrowed by salient points, extending from each side, the precipice over which the waters rush is scarcely more than 130 yards in breadth, and the height from which the water descends as many feet; huge masses of rock, rising above the surface of the current at the break of the fall, divide the stream into three portions, forming partial cataracts that unite before they reach the basin which receives them below. The continual action of the water has worn the rock into deep excavations, which give a globular figure to the revolving bodies of brilliant white foam; the spray, quickly spread by the wind, produces in the sunshine a splendid variety of prismatic colours, while the darkhued foliage on either side, pressing close on the margin of the river, forms a striking contrast with the snow-like effulgence of the falling torrent; indeed, few falls can be compared with those of Chaudiere for picturesque beauty, and they are frequently visited by the colonists or passing strangers.

RICHELIEU River, called also Chambly, Sorel, St. Louis and St. John, deserves consideration, as affording a quick and easy water communication from the United States territory (via Lake Champlain) into the heart of Canada. Its principal origin is in the United States, and estimating its length from the south point of Lake George to the termination at Sorel or William Henry Town, on the banks of the St. Lawrence, it cannot be less than 160 miles—the medium extent of tract watered being thirty miles, thus draining a surface of 4,800 square miles; only a portion of which lies within the province of British America, the distance from the boundary line to the mouth of the river being about seventy miles out of the 160.

The banks of the river are generally from eight to twelve feet high, diversified on each side by many farms and extensive settlements, in a high state of improvement; on or near it are neat, populous and flourishing villages, handsome churches, numerous

mills of various kinds, good roads in all directions, revolving and every characteristic of a prosperous country. , quickly From its junction with the St. Lawrence, decked nshine a vessels of 150 tons may ascend from twelve to fifteen the darkmiles, then the navigation is carried on by boats, e on the canoes, rafts, and craft of large dimensions. The rast with breadth of the bed at its mouth is 250 yards, which rent; init preserves with a few exceptions, occasioned by of Chausome small and beautiful islands, up to Chambly equently basin, which is an expansion of the river nearly cir-S. cular, about a mile and a half in diameter, embel-Sorel, St. lished by several little islands, and covered with fine n, as afverdure and natural wood, as ornamentally disposed ion from as if regulated by the hand of art. From the basin ain) into of Chambly to the Isle du Portage the breadth is is in the 500 yards—beyond this it spreads to double that distance, and continues to widen still more or less to

> towns on Lake Champlain.* Montmorence river and falls cannot be passed over without notice. The river rises in Lac des

> St. John's, where there is a ship navigation to the

* Lake Champlain, so called from the distinguished Frenchman who discovered it in 1609, lies between Vermont and New York; its whole length from Whitehall at its S. extremity to its termination, 24 miles N. of the Canada line, is 128 miles, with a breadth varying from one to sixteen miles, (mean width five miles,) and covering a surface of about 600 square miles. The outlet of the lake is the Richelieu River above described. There are above sixty islands of different sizes in the lake, the principal of which are N. and S. Hero and Isle Lamotte. N. Hero, or Grand Island, is twenty-four miles long and from two to four wide. Lake Champlain has a depth sufficient for the

al action excava-

rom the nation at s of the les—the y miles, s; only f British

eight to y many state of ous and

e to the

s out of

Neiges: its earlier course is small, but from its origin to its embouchure it is little better than a continued current, until it forms the celebrated cataract of Montmorenci, where its breadth is from sixteen to twenty yards, and the height of the fall 250 feet, being 100 more than the Niagara. A little declination of the bed of the river before it reaches the fall, gives a great velocity to the stream, which is precipitated over the brink of the perpendicular rock in an extended sheet of a fleecy appearance resembling snow. An immense spray rises from the bottom in curling vapours, displaying, as observed with reference to the Chaudiere falls, an inconceivably beautiful variety of prismatic colours.

I will not detain the reader by any more details respecting the numerous rivers that empty themselves into the St. Lawrence, after noticing the SAGUENAY, which is a very remarkable river, and deserving the attention of the tourist or scientific traveller. It rises in Lake St. John,* and flows 108 miles before its junction with the St. Lawrence, which takes place 100 miles below Quebec. The course of the Saguenay is interrupted by foaming torrents, and its width, though always considerable, varies much like the other N. Ame-

largest vessels; half the rivers and streams which rise in Vermont fall into it, and it receives at Ticonderago the waters of Lake St. George from the S. S. W. which is said to be 100 feet higher than the waters of Lake Champlain. It is well stored with fish.

* Situate between the parallels 48.27. to 48.51. N. Lat. and 71.35. to 72.10. W. Long.; about 100 miles in circumference and nearly circular.

rican rivers; the depth at its mouth in mid-channel has not been ascertained; Captain Martin could not find bottom with 330 fathoms of line *; two miles higher, soundings 140 fathoms, and at seventy miles from the St. Lawrence, soundings of from fifty to sixty fathoms. Thirty rivers pour their tributary waters into the Saguenay, many of them navigable for large boats. The banks of this noble stream vary from 200 to 2000 feet in height, rising in some r rock places vertically from the river's side; the scenery esemthroughout being wildly magnificent. As far up as Chicoutimi, (75 miles from its mouth), the bases of the lofty and sometimes scantily wooded mountains of granite laved on both sides by its waters. The Point Aux Bouleaux and the land for some distance on the W. side of its mouth, are alluvial deposits, containing probably the richest soil in the world, being composed of a species of soapy-grey marl, from thirty to forty feet deep. Sixty miles from the mouth of the Saguenay, (where the port of Tadoussac is situate in Lat. 48. 5, Long. 69.37.) is a very remarkable harbour, called Bay de Has, or Ha-Ha-Bay, capable of affording shelter to the largest ships of the line, which may sail directly into the bay with the same wind that brought them within its entrance.

This remarkable bay is from seven to nine miles in

m its than a d catam sixall 250 \ little eaches hich is

m the served incon-S.

ils reselves ENAY, ng the t rises june-

miles intergh al-Ame-

n Verters of 00 feet stored

at. and erence

^{*} It has been stated since that a ridge of rocks below the surface of the water, lies across the Saguenay's mouth, through which there is a channel 120 feet deep, within this the depth increases to 840 feet, so that the bed of the Saguenay is absolutely 600 feet below that of the St. Lawrence, into which it falls. Its reported terrific whirlpools are fabulous.

length, and two and a half in width, with good anchorage varying from fifteen to thirty-five fathoms. Bay de Has opens into another bay or basin. Vast tracts of arable land, with a rich soil of blue and grey marl, surround these singular bays, extending to Lake Kiguagomi and Chicoutimi, with which a water communication may readily be opened, avoiding the circuitous route by the Chicoutimi river.

As the great Canadian lakes* will come under the topographical description of Upper Canada, I close this section with the following enumeration of the chief rivers and lakes on either side of the St. Lawrence, which will demonstrate how well irrigated this fine country is; but in order that this division of the rivers and lakes may be better understood, I give here the divisions of the province, reserving for the chapter on population a more minute subdivision of the territory into counties, &c.

The district of Quebec (including Anticosti and

^{*} I may here allude to two lakes in Lower Canada, Matapediac and Memphramagog. The former is about sixteen miles long, and three broad in its greatest breadth; about twenty-one miles distant from the St. Lawrence river in the co. of Rimouski, amidst the islands that separate the waters running into the St. Lawrence, from those that run to the Bay of Chaleurs, it is navigable for rafts of all kinds of timber, with which the banks of the noble river Matapediac are thickly covered. Memphramagog Lake, in the co. of Stanstead, stretching its S. extremity into the state of Vermont, is of a semi-circular shape, thirty miles long and very narrow. It empties itself into the fine river St. Francis, by means of the river Magog, which runs through Lake Scaswaninepus. The Memphramagog Lake is said to be navigable for ships of 500 tons burthen.

Vast
Ind grey
ing to
hich a

od an-

er. der the I close

avoid-

of the . Law-ed this

of the
I give
for the
sion of

sti and

Matapeen miles
nty-one
of Rirunning
of Chaer, with
ckly coetching
circular

self into

, which

og Lake

other islands) extends along the St. Lawrence 826 miles, is in depth inland 360, and contains 127,949 superficial square miles. Montreal (including islands) 110 along the St. Lawrence, 310 inland, and 54,802 superficial square miles. Three Rivers (including St. Francis and islands) 52 along the St. Lawrence, 320 inland, and 15,823 superficial square miles. Gaspé peninsula (including islands) 80 along the St. Lawrence, 200 inland, and 7,269 superficial square miles. Total superficies in square miles, 205,863.

Quebec District —Rivers. N. of St. Lawrence: St. Anne, Jaques Cartier, Batiscan, St. Charles, Montmorenci, Gouffre, Mal Bay, Black River, Saguenay, Belsianite, St. John, St. Anne, L., Portneuf. S. of St. Lawrence: Chaudiere, part of, Etchemin, Du Sud, Du Loup, Greenriver, Rimouski, Trois Pistoles, Mitis, Tartigo, Matane, Madawaska, St. Francis, part of, St. John, part of. Lakes. N. of St. Lawrence: St. John's, Commissioners, Quaquagamack, Wayagamac, Bouchette, Kajoulwang, Ontaratri, St. Charles, Chawgis, Assuapmoussin, Shecoubish. S. of St. Lawrence: Temiscouata, Matapediac, Mitis, Abawsisquash, Longlake, Pitt, Trout, William, St. Francis, McTavish, Macanamack.

Montreal District.—N. of St. Lawrence: Gateneau, Lievres, Petite Nation, Rivière Blanche, Rivière Du Nord, Mascouche, Achigan, L'Assomption, Lachenaye, Berthier, Chaloupe, Du Chêne. S. of St. Lawrence: Richelieu, Sorel, Yamaska and branches, Pike, Montreal L., Chateauguay and branches, Lacolle, Magog, Coaticook, Missiskoni.

Lakes. N. of St. Lawrence: White Fish, Sabb's, Killarney, Temiscaming, Lievres, Le Roque, Rocheblanc, Pothier, Nimicachinigue, Papineau, Maskinongé. S. of St. Lawrence: Memphramagog, Tomefobi, Missiskoui Bay, Scaswaninepus pt., Yamaska Bay, St. Louis, Two Mountains, St. Francis, Chaudiere, Chats, Allumets.

THREE RIVERS DISTRICT.—N. of St. Lawrence: St. Maurice and Branches, Baticcan pt., Champlain, Du Loup G. and L., Maskinonge, Machiches. S. of St. Lawrence: St. Francis and branches, Nicolet and do. Becancour, Gentilly, Yamaska, part of. Lakes. N. of St. Lawrence: O'Cananshing, Matawin, Goldfinch, Shasawataiata, Montalagoose, Oskelanaio, Crossways, Perchaudes, Blackbeaver, Bewildered. S. of St. Lawrence: Nicolet, St. Francis, point of, Megautie, St. Paul, Outardes, Blacklake, Connecticut, Weedon, Scaswanincpus pt. St. Peter.

The vast territory embraced in the province of Upper Canada, as regards the *inhabited* parts, is in general, a level, champaign country; for, from the division line on Lake St. Francis to Sandwich, a distance of nearly 600 miles westerly, nothing like a mountain occurs, although the greater part of the country is gently undulated into pleasing hills, fine slopes, and fertile vallies: but a ridge of rocky country runs north-east and south-westerly through the Newcastle and Midland districts, towards the Ottawa or Grand River, at the distance of from fifty to one hundred miles from the north shore of Lake Ontario and the course of the River St. Lawrence.

Passing this ridge to the north, the explorer descends into a wide and rich valley of great extent, which is again bounded on the north by a rocky and mountainous country, of still higher elevation.

Farther to the north, beyond the French river which falls into Lake Huron, are immense mountains, some of them of great but unknown elevation.

The country on the north and west side of Lake Ontario, and of Lake Erie which is still further west, continues flat as far as Lake Huron, with only occasional moderate elevations of the surface of easy ascent. In the whole extent of this tract of country, there is but a small portion of it under cultivation, the remainder being in its primitive state of forests, lakes, and rivers; the latter for the most part falling into the great lakes, or into larger rivers, which again empty themselves into the great artery of the country, the St. Lawrence. The settlements are chiefly confined to the borders, or within a few miles of the borders of the great lake and rivers. In order to convey a clear idea of the physical aspect of the province, it will be necessary to proceed at once to a description of its vast inland seas.

LAKES OF UPPER CANADA.—Superior, called also Keetcheegahmi and Missisawgaiegon, the largest and most elevated of those singular seas,* which in Canada seem to occupy or supply the place that great mountains do in other countries, is situate between the meridians of 92.19 and 84.18 west longi-

vrence:
aplain,
. S. of
let and

Sabbls,

Roche-

Maski-

Tome-

maska

Chau-

Lakes. Goldlanaio, ldered.

int of, nnecti-

ince of s, is in om the , a dislike a of the

s, fine rocky rough ls the

n fifty Lake rence.

^{*} The lakes of Upper Canada are innumerable, a few of those

tude, and the parallels of 49.1 and 46.26 north latitude, * and in the form of an irregular oblong basin, about 1,255 geographical miles in circumference, in length from east to west on a curved line through its centre 541 miles,† in its extreme breadth (opposite Peak Island) 140 geographical miles with

best known are as follow—(Superior and Ontario are unfathomable in the centre.)

Names.	Length.	Breadth.	Circum- ference.	Average depth.
	Miles.	Miles.	Miles	Feet.
Superior	541	140	1225	1000
Huron	250	190	1100	860
Michigan	260	90	1000	
Erie	280	63	700	250
Ontario	180	80	500	500
Simcoe	40	30	120	
St. Clair	35	30	100	20
George	25		58	
Rice Lake	24	2 to 5	58	

* The variation of the magnetic needle is from 2.42. to 12. 18. east; the dip at Fort William is 77.58, and the variation there 9. 5. east, the latter increasing gradually from the east to the west extremity of the lake, being greatest near the grand portage and Isle Royale, but the needle, (according to the scientific Captain Bayfield, R. N. who has written a valuable paper on the geology of this lake,) is very much disturbed in many places by the magnetic nature of the oxides of iron which enter into the composition of many of the rocks.

† This measurement commences from Point Iroquois, at the mouth of the River St, Mary, (communicating with Lake Huron), passes on the outskirts of all bays, (except their breadth rendered the crossing dangerous,) and circumnavigating Point Keewanoonan, terminates at the mouth of the river St. Louis at the Fond du Lac.

a depth actually measured of from 80 to 150 fathoms and without soundings in its centre; the waters always extremely cold, as pure and clear as any in the world, and devoid of tides, or any other kind of periodical rise and fall. During heavy gales of wind, the waters of this, and the other great lakes, are raised into ocean-like waves,* with currents in various directions: on the breaking up of the winter snows and ice, the waters of the lakes are higher than at any other times, while it is a prevalent opinion that there is a gradual diminution of the waters of Superior, Huron, Ontario, &c. as shewn by their banks. [See Geology.]

This monarch of the lakes in the Old or New World, is placed to the south of, and near to the ridge of high lands, which stretching from the rocky mountains to Lake Superior, in broad diluvial plains and undulations, divides the waters, flowing into the Mexican gulf, from those of Hudson's Bay; and proceeding from Lake Superior eastward to the Coast of Labrador, in a continuous range of hills, constitutes the north dividing range of the valley of the St. Lawrence, as described under Lower Canada. From near the west-end of the lake, this ridge is lost to the south, and in the elevations of the United

are unfa-

6 north

oblong

circum-

ved line

breadth

les with

ge h.

2. to 12. variation le east to he grand

g to the valuable urbed in on which

s, at the ake Hubreadth ng Point t. Louis

^{*} The sea (if it may be so termed,) on Lake Ontario, is so high during a sharp gale, that it was at first thought the smaller class steam boats could not live it; and on Lake Superior, the waves almost rival those of the far-famed cape of storms, while the ground swell, owing to the comparative shallowness, or little specific gravity of the fresh water, is such as to make the oldest sailor sick.

States, still affording a connected series of successively descending levels for the St. Lawrence, its Lakes, and vast tributaries, the Ottawa, Saguenay, &c.

The surface of Superior is 617 feet above—and the bottom of its basin (so far as we can estimate its sounding) upwards of 500 feet below the level of the Atlantic ocean, and $52\frac{1}{2}$ feet above Lake Erie: it receives 220 tributary rivers and streams, which pour into the lake a greater volume of water than makes its exit at the only outlet (the falls of St. Mary, which connects Superior with Lake Huron); the water discharged into Huron, being far less in quantity than that poured into Superior from numerous rivers, in order to supply the immense evaporation continually going on.

The length of the American shore of Lake Superior from the mouth of the Ontonagon is 500 miles; the Canadian coast is estimated at 1200 miles in length. Some of the rivers on the S. coast are 153 miles long; the principal of these the Ontonagon, or Coppermine, Montreal, Mauvaise, Boisbrule, and St. Louis, communicate with the Mississippi.

Numerous islands exist in various parts of the lake, some of considerable size; Isle Royale is 45 miles long by 7 or 8 broad, lying in north-east and southwest direction; Caribou is about 6 miles in circumference, and the Islands of the Twelve Apostles are 23 in number, with perpendicular cliffs of sandstone on the north and south-east, 60 feet in height. At Les Portailles and Grand Island, there are perpendicular cliffs broken into the most beautiful and picturesque arches, under some of which a boat can

of the White pollections make rectioned we and the one

pass, porticos, columns, and caverns of immense dimensions.

The shores of Lake Superior (whose direction is east and west) are in several places rocky, considerably elevated, with occasional large sandy bays,* and jetting bold promontories: the great promontory or peninsula of Keewanonan, dividing it into two equal sections, is very high at its central part, consisting of steep conical granite hills, 1000 feet above the lake. Of the country around Lake Superior, whether on the American or on the British territory, we have but an imperfect knowledge; there is a great extent of hill and dale, and in some places, what in Upper Canada may be termed mountains, ranges of 1,500 feet above the level of the lake, and consequently 2,100 feet above the ocean.†

At Gros-Cap (where Lake Superior is entered, from the River St. Mary, which connects it with Lake Huron) the prospect is not only beautiful but magnificent, when aided by considerations of the remoteness, magnitude, and celebrity of this vast body of water; the spectator standing beneath the shattered crags 300 feet high, has before him an almost boundless flood, which, if it burst its barriers, would overwhelm a continent: in the front a low island, on the south, Point Iroquois declining from a high tabular hill, and on the N.W. a picturesque and elevated country is dimly seen in the distance.

s of St.
Iuron);
r less in
numeevapoake Suis 500
00 miles

succes-

nce, its

nay,&c.

ve—and

stimate

level of

e Erie:

, which

ter than

ule, and he lake, 5 miles l south-

are 153

onagon,

circumtles are ndstone

ht. At perpenful and

oat can

^{*} It is sandy from Point Iroquois to the pictured rocks, then rocky to the foot of the Fond du Lac, with occasional plains of sand.

[†] The Porcupine mountains, 200 feet high, approach the Lake on the south-shore in Long. 90.

The line of rocky hills constituting the north shore of Lake Superior consists of rocks and crags, piled upon each other to the height of 150 or 200 feet at the north end, and about 400 to 450 feet at the south end, where they dip into the lake, from an elevation of 300 feet, in advanced broken scraps, lowering, successively on each other. Along the east shore of the lake from Gros Cap to the River Michipicoton (125 miles) are several promontories, and beautiful bays and rivers; among these are Batchewine and Huggewong Bays, off the mouth of which latter is the island termed Montreal, or Hogguart. The west end of Lake Superior termed Fond du Lac, is a slowly contracting Cul de sac commencing in Long. 91. at the promontory opposite the Twelve Apostles Isles, running 80 miles in length, with a breadth of eight to ten miles at the bottom.

There are 139 rivers* and creeks on the whole of the south shore, but fewer in the east than in the western division. Some of the mountains near the lake, such as *Thunder* Mountain rise to the height of 1,400 feet: this latter is of considerable breadth, several miles long, and almost tabular at the west, with the east or other half irregular and hummocky. In general, the hills have flat pine clad summits, giving variety to the prospect. The *pictured* rocks (so called from their appearance) are situate on the south side of the lake, towards the east end, and are really quite a natural curiosity; they form a perpendicular wall, 300 feet high, extending about 12 miles, with

^{*} The river St. Louis is 150 yards broad at its mouth, but expands immediately into a sheet of water five or six miles wide, extending inland 23 miles of varying breadth.

to delin and like it to sail delic he to the sail to the to the delination on and and a median de a new

e north shore crags, piled 200 feet at at the south an elevation , lowering, ast shore of ichipicoton d beautiful hewine and ch latter is The west Lac, is a g in Long. e Apostles breadth of

e whole of an in the s near the height of breadth, the west, mmocky. summits, rocks (so the south re really endicular les, with

outh, but six miles numerous projections and indentations in every variety of form, and vast caverns, in which the entering waves make a jarring and tremendous sound. Mr. Schoolcraft describes the pictured rocks of Lake Superior as "surprising groups of overhanging precipices, towering walls, caverns, waterfalls, and prostrate ruins, which are mingled in the most wonderful disorder, and burst upon the view in ever varying and pleasing succession." Among the more remarkable objects are the Cascade La Portaille and the Doric Arch; the cascade consists of a considerable stream, precipitated from a height of 70 feet by a single leap into the lake, and projected to such a distance that a boat may pass beneath the fall and the rock, perfectly dry.

The Doric Arch has all the appearance of a work of art, and consists of an isolated mass of sandstone, with four pillars supporting an entablature of stone, covered with soil, and a beautiful grove of pine and spruce trees, some of which are 60 feet in height.

The lake is subject to storms, sudden transitions of temperature, and dense fogs and mists. The main heat for June is 66° and for July 64°, and of the lake 61°; but the winter is terribly severe and long. The usual forest trees are white and yellow pine, oak, hemlock, spruce, birch, poplar, with a mixture of elm, maple, and ash, upon some of the rivers' banks.

It remains only to be added that, the waters of Lake Superior are very transparent, that their lower strata never gain the temperature of summer, for a bottle sunk to the depth of 100 feet in July, and there filled, is, when brought to the surface like ice water. It abounds with trout (weighing from 12lbs. to 50lbs. weight) sturgeon, and white fish large in proportion, together with pike, pickerel, carp, bass, herring, and numerous other species.

The St. Mary's River or Strait, which connects Lake Superior with Lake Huron, is about 60 miles long.*

The great rapids, by which travellers usually enter Lake Superior, are termed the falls of St. Mary, in length about three quarters of a mile by half a mile in breadth, the river being here narrowed by a broad tongue of land, protruding from the north shore, and affording a site for the store houses of the Hudson Bay Company; they are fifteen miles from Lake Superior, in 46.31 north latitude, with a descent of twenty-two feet ten inches in 900 yards. rapids are swift flowing billows and broken whitened waters, hurried with velocity over a slope of ledges and huge boulder stones, through a thickly wooded country, whose want of elevation, on either shore, has permitted the formation on each side of a number of islets, divided by channels, which are narrow on the left but much wider on the right bank; the beds and their sides are lined with large rolled masses, similar to those found in Superior and Huron. right bank of the rapid varies from 10 to 50 feet in height, composed of light alluvial earth; this accli-

^{*} Some persons think a subterraneous communication exists between all the great lakes, as is surmised to be the case between the Mediterranean and Euxine.

. to 50lbs. n propors, herring,

water. It

connects 60 miles

ually enter

St. Mary, by half a rrowed by the north ises of the niles from ı a descent rds. The whitened of ledges ly wooded ier shore, a number arrow on the beds masses, on. The 60 feet in

tion exists

his acch-

vity is more distant on the Canadian shore. The St. Mary extends above the rapids about fifteen miles through a low well-wooded country, and its bed is from one mile to one mile and a half wide. The current ceases to be felt by boats, two miles above the rapids. Immediately below the rapids, the St. Mary widens to upwards of a mile.

Lake Huron, the third from the Atlantic ocean* of the great chain of lakes which occupy the four plateaux of the upper part of the valley of St. Lawrence, is of a very irregular shape; in length 250 miles, by 190 miles in breadth, with a depth of 860 feet, a height, on its surface above the ocean level, of 590 feet; and covering an area of 5,000,000 acres. Along the north shores of this beautiful inland sea, stretch a chain of islands (the Manitoulin,

* Lakes Huron and Michigan are parts of the same body of water, separated only by the strait of Michilimacinak, but as Michigan is entirely claimed by the United States, it does not come within my notice. I may, however, observe, that it is 160 miles long, by 55 broad, and 800 miles in circumference, covering an area of 16,200 square miles, or 10,368,000 acres, and navigable for ships of the largest burthen. Green Bay extends from the N. end of the lake 90 miles in a S. W. direction, with a width of from 15 to 20 miles. Across its entrance is a chain of islands, called the Grand Traverse, the channels between which admit vessels of 200 tons burthen, and sloops of this size can ascend to the head of this extensive bay. From the bottom of Green Bay, boats can ascend the Ontagamis or Fox River, to within two miles of the Oniscousin, to the head of which a portage is made, and a descent can thence be made to the Mississippi. The tributaries of Michigan are extremely numerous, some of them full flowing rivers, but, so far as we know, none are of any great length.

or Sacred Isles) from east to west the distance, curved, of 125 miles, (direct distance between the extremes 97 miles); many of them from 25 to 30 miles long, by 10, 12, and even 55 broad.

Drummond Island (one of the Manitoulins) is 24 miles long, and from 2 to 12 broad, ranging nearly east, and at the west end approaching the main land of the United States, where it forms the strait of the True Detour, the principal commercial route to Lake Superior; the strait is scarcely a mile wide, and bounded by two promontories; the coast of the United States is here flat and woody, with morasses, -that of the island is irregular, and covered with large masses of rock. In the higher and middle parts of Drummond Isle, the elevation is from 200 to 250 feet, inclining on either side to the water, often presenting low white precipices, in broken lines, on the summit or sides of the slopes; the south coast of the island is broken into small but deep bays, with shoal points; and those on the west containing many islets,—one of which (according to the intelligent gentleman to whom I am indebted for many observations on Lake Huron*) has an immense deposit of iron pyrites: the north coast is distinguished by the magnitude of its bays, and the groups of islands which cover the contiguous waters. This coast is terminated on the east, in the strait called False Detour, by a calcareous precipice of considerable beauty, 500 yards long, and 250 feet high; at the top it is a terrace of rock, below it is separated from the lake by a narrow and high beach.

^{*} Dr. Bigsby.

distance, ween the 25 to 30

ns) is 24 ig nearly nain land ait of the to Lake ide, and t of the norasses. red with dle parts O to 250 ften prelines, on th coast ep bays, ntaining he intelor many ense deinguishroups of . This it called onsider-

igh; at

parated
. This

singular island produces very fine maple, of the bird's eye and curled kinds, pines, cedar, hemlock, poplar, and birch.

The False Detour, which separates Drummond Island from the little Manitoulin (or Cockburn Island), is from 8 to 10 miles long, and from 3 to 6 miles wide, with a middle depth seldom less than 40 fathoms; the opening from the south is spacious and bold, with three fine capes on the west, and one on the east. At the north outlet, the shores are very much rounded, with precipices on the west, and woody steeps to the east: in front, is that part of Lake Huron termed the North Channel, studded with a few islets in pairs, and terminated in the distance by the misshapen hills of the north main; on the northwest is a blue waving line of the heights of St. Joseph, and on the north-east the looming of the isles at the foot of the La Cloche is just visible.

Little Manitoulin observes an east course, is of a rounded form, with a diameter of seven or eight miles, and with features somewhat similar, though more elevated, than Drummond Isle: the shores are loaded with successive banks or stairs of small debris, with here and there terraces of limestone, in situ; inland, the surface ascends rugged, with protruding strata rolled in primitive masses, and not unfrequently intersected by short ledges, which often crown the greatest heights, affording a table land of small extent, and well wooded.

Between the Little and Grand Manitoulin is the third Detour, eight miles long by four broad, with high shores, and clear at both outlets.

The Grand Manitoutin, or "Sacred"* Isle, is 75 miles long, and, in some places, 25 miles broad, but deeply indented by bays, which nearly divide the island; its general features are similar to those of the two prece ling named islands, only it is higher, abounds more in precipices, and is rugged throughout. At the west, its features are more majestic than is observable in any other part of Lake Huron. At the north end of the third detour, its shores are lined with ranges of shingle, supported behind by an ascending country of woods: towards the centre of this strait, ledges and low precipices begin to appear along the beach, soon rising to the height of 250 feet, crowned with cedars and pines: these ledges either rise perpendicularly, or are formed of enormous piles of displaced masses, from seven to ten yards in diameter, sloping at a high angle, sometimes advancing into the waters of the lake, and affording a hazardons passage over their slippery sides, under arches and through winding passages. Near the south-east angle of the Detour, a bluff precipice, 40 feet high, protrudes into the water, skirted by very large cubic masses of rock, —of which masses the bluff is composed. Out of these natural precipices arise clumps of beautiful trees, and knolls of flowering shrubs, shadowed in the back ground by the dense gloom of impenetrable forests.

The other islands in the Manitoulin chain require

^{*} The Indian appellation of "sacred isles" first occurs at Lake Huron, and thence westward is met with Superior, Michigan, and the vast and numerous lakes of the interior Those who have been in Asia, and have turned their attention to the subject, will recognise the resemblance in sound between the N.A. Indian and Tartar names.

le, is 75 no separate notice, if we except those singularly oad, but shaped insulated rocks called the Flower Pots, 6 vide the miles S.S.E. of the fourth Manitoulin, one of which se of the rises 47 feet high, and consists of large tabular abounds masses placed horizontally one upon the other, nar-. At the row below, but broad as they ascend to the summit, servable —the whole standing on a floor of rock projecting orth end into the lake from the lofty island which bears their ranges Cabot's Head is a singular looking headcountry land, in Michipocoton, or Georgiana Bay, consisting , ledges of indented limestone bluffs, rising to the height of e beach, 300 feet, and skirted by numerous reefs and islets, ned with and to the south-west presenting a continued range erpendiof calcareous precipices. lisplaced , sloping e waters age over

Before proceeding further south on this beautiful and extraordinary lake, we must observe the shores of the Huron, between the Manitoulins and the Chippawa hunting country. From the French River (which connects Lake Nipissing with Lake Huron) westwards to the Islands of La Cloche, about 50 miles distant, the lake near the shore is studded with innumerable islands; some near the main, barren, composed of gneis, and like heaps of ruins; others, farther out in the lake, loftier, and girded with a belt of flat ground, consisting of shelly limestone, richly wooded. Further west the Islands of La Cloche* form a charming contrast to the bleak hills on the main, which rise 1000 feet above the level of the lake; and with their dark green forests diversified

ch winde of the des into of rock, of these ees, and he back forests. require

occurs at

Superior, interior

attention

d between

^{*} The name is derived from the belief that some of the islands are composed of dark rocks, which, when struck, sound like a bell.

by grassy vales and clumps of trees, appear like an artificial English park. Groups of islands occupy the lake from La Cloche to Missalaga River, 60 miles distant; some near the main low and barren, others, elevated and woody; beyond the Missalaga, is a low rocky shore. The north-west arm of Lake Huron, which communicates with Lake Superior, is of an oblong shape, the two longer sides at their western extremities converging towards the north; it contains about 400 square miles, and is crowded with islands of all sizes; the principal, St. Joseph,* is 65 miles in circumference, through which runs an undulating ridge, called the Highlands of St. Joseph, 500 feet high: the north-west point of St. Joseph is in longitude 84, and latitude 46.18. Pelletan's Channel, dividing St. Joseph from the main, is remarkable for fine scenery. Portlock Harbour, a British military position, 1100 miles from Quebec, is an extensive haven, interspersed with rocky islets, and girt by woody hills starting forth in a series of verdant or rocky capes. Muddy Lake, bounding the south-west side of St. Joseph's Isle, is a noble sheet of water 17 miles long, and varying from two to seven in breadth; its shores are deep embayments, ending in grassy marshes, especially on the south-east side.

The Michilimackinac, or south-west arm of Lake Huron, leading into Lake Michigan, has only been

^{*} This island belongs to the English, and its neighbour, Drummond Isle, to the United States, and on each are small military detachments belonging to their respective governments.

examined by the engineers of the United States, and their report has not been published. On the side of Michilimackinac (which is eleven miles wide) is the peninsula called False Presquisle. The view into Lake Michigan, from Michilimackinac Isle, which lies in the strait of that name, midway from either main, is particularly pleasing; the land, which at first closes on the water, at once dilates into a spacious sound, with curving shores and woody capes, interspersed in the distance with clusters of islands. The pretty hamlet of St. Ignace, the high white cliffs of Michilimackinac, contrasted with the dark foliage around, and the blue light streaming through the sound from the vast lake beyond, offer a rich field for the lovers of natural scenery. Nothing is worthy of remark down the south-east shore, as far as Thunder Bay and Middle Islands, which are flat, ortlock. calcareous, and well covered with timber of various miles The Gulf of Saguina the English know little about; from Pont aux Barques to the River St. Clair, is a straight line of beach, with now and then a stiff clay, and, about midway, a large block of white of St. limestone rises from the waters of the lake.

On the elevated south east shore of the lake, in the London district, between 43.10 and 43.53 of north latitude, about 40 miles at its nearest point from the head of Lake Ontario, and 30 miles from the north border of Lake Erie, is situate the fine tract termed the Huron territory, and belonging to the Upper Canada Company. It is of a triangular shape, the base 60 miles in length, resting on Lake

r like an occupy iver, 60 l barren, issalaga, of Lake perior, is at their north; crowded St. Jothrough ghlands st point 46.18. om the

spersed ls startcapes.

miles eadth:

grassy f Lake

y been

ghbour. re small governHuron, and comprising 1,100,000 acres. At the confluence of the River Maitland with the lake, forming an excellent harbour capable of sheltering vessels of 200 tons burthen, the Company have laid out the neat and flourishing town of Goderich. The general surface of the Huron territory is level, frequently presenting rich natural meadows. The Rivers Maitland, aux Sables, a large branch of the Thames, and other rivers and streams, water this fine district.*

Georgiana Bay, a vast arm of Lake Huron on the north-east side, is studded with fine harbours.

The principal British naval station, in Lake Huron, is Penetanguishine (latitude 44.57, longitude 79.35), in the south-east bight of Georgiana Bay, within Gloucester harbour; it is sheltered by hills of sand and rolled blocks.

The lake we are now treating of, may be considered the centre of the great chain of waters round it, as it has a direct communication with all. It communicates with Superior by St. Mary's River; with Michigan and through it with the Illinois River) by the Straits of Michilimackinae; with Erie by the River and Lake of St. Clair; and with Ontario by the Severn River; Lake Simcoe, a chain of lakes, and the Trent River. It has also two known communications with the Ottawa,—one through Lake Simcoe, and a chain of lakes to the source of

^{*} A steam-vessel was built last year at Goderich, to ply between that town and Sandwich, on the Detroit, a distance of 150 miles.

forming essels of out the general equently es Maitmes, and crict.*

ke Hungitude na Bay, by hills

on the

sidered d it, as ommu-; with ver) by by the trio by lakes, known brough

ply beance of the Madawasca, which falls into the Lake of Chats; the other, up French River, through Lake Nipissing, and down a rapid river to the Ottawa, near Mataouin.

The principal rivers emptying themselves into Lake Huron are, the Thessalon, Missassaga, French, Severn, St. Clair, Maitland, and Saguina. The two former, situate in the north-east corner of the lake, are small. French River, which connects Lake Huron with Lake Nipissing, is 75 miles in length, and less resembles one stream than a confusion of rivers, flowing, with frequent inosculations, among lengthened ridges of rock: its shores seldom present continuous lines, but are excavated with deep and narrow bays, obscured by high walls, rock, and dwarf pines. Its breadth varies, sometimes extending more than one league, and occupied by islands of every possible shape. Dr. Bigsby says, that few American prospects exceed in singularity and grandeur those which are here afforded, by groups of long and lofty islets extending in giant rays from a centre in some dark bay,-the clear water reflecting their rugged outlines and wild foliage, amid the solemn stillness perv ding these solitudes.

Two cataracts occur in French River,—by one it leaves Lake Nipissing; the other is twenty miles below, called the *Recollet*, where the black crags in the midst of the foaming waters, beset with dead and living pine, impart great beauty to the scene.

There are also several rapids; one, Brisson, commemorates, by thirteen wooden crosses, an equal number of fatal accidents which occurred in crossing the foaming torrent; the average strength of which, along the whole course of the river, is about two miles per hour.

The Saguina River, flowing through a fine and level country, is 180 yards broad for 24 miles, when it divides into three small and very circuitous branches, one of which is called Flint River. The Saguina is 120 miles from Detroit, through the woods, and about 220 by water. The United States are selling the land in its neighbourhood.

The Severn River, connecting Lakes Simcoe and Huron, is about 30 miles in length; and at its mouth, near Penetanguishine, it is one and a quarter mile broad: it has two falls, and undergoes a descent of 80 feet from Lake Simcoe.

The St. Clair, which (according to Dr. Bigsby*) is the only river of discharge for Lakes Superior, Michigan, and Huron, which cover a surface of thirty-eight and a half million of acres, and are fed by numerous large rivers, is 300 yards broad at its commencement, and flows for twenty-six miles, to its entrance into Lake St. Clair, through a luxuriant alluvial country, with a straight course, and a smooth and equable current of two miles an hour. At its head, there is a rapid, for three quarters of a mile, at five miles per hour; and it enters Lake St. Clair by a multitude of shallow changeable mouths, but navigable for schooners.

LAKE ST. CLAIR—is scarcely more than an inter-

^{*} I differ from this able observer, and am of opinion that the Missouri and Mississippi receive some of the waters of Superior and Michigan.

ine and s, when s branThe Sawoods, ates are

which,

coe and mouth, er mile scent of

gsby *)

perior,

thirtynumemencentrance
alluvial
oth and
s head,
at five
ir by a
t navi-

interthat the

mediate link between Huron lake and the noble basin of Erie, being connected with the latter by the Detroit River; it is of an irregular oval shape, about thirty miles in diameter, and generally shoal, but with a depth of water sufficient for steam-boats and schooners. The shores are low and level, and a group of flat islands, formed by the constant alluvial accumulations carried from Lake Huron by the St. Clair River, contracts its surface to the northward. This lake receives two large rivers; 1st, the Thames River, (formerly Rivière à la Tranche), which rises north of the township of Blandford, has a serpentine course of 150 miles nearly south-west, and discharges itself into Lake St. Clair. It is navigable for large vessels to Chatham (fifteen miles from its embouchure), and for boats nearly to its source: the bar however at its entrance is some obstacle to navigation. The Thames winds through a level and highly fertile country, the banks presenting many fine plains and natural meadows. The soil is principally a sandy earth, intermixed with large quantities of loam, and sometimes marl, under which is a substratum of clay; and the river flats are exceedingly rich, from the alluvial deposits left after the overflowing of the banks. The oak, maple, pine, beech, and walnut, growing in the vicinity, are of superior quality.

London is situate on the banks of the main branch of the Thames, about ninety miles from its mouth, and in a tolerably central position with regard to the surrounding lakes. Chatham, as already observed, is fifteen miles from its mouth.

The Big Bear River, or "Creek," rises near the

limits of the Huron tract, and after running a course of about one hundred miles generally parallel to the Thames (in one place approaching it within five miles), it falls into Lake St. Clair at the mouth of one of its north-east channels.

The Detroit River, or rather strait, connects Lake St. Clair with Lake Erie,—flowing, after a westerly bend, nearly due S. from the former, broad and deep, for 29 miles; for the greater part of its course the channel is divided by long narrow islands: the largest (Gros Isle, eight miles long) is within the American boundary; the second (Turkey Island, five miles long) is within the British territory. Isle au Bois Blanc, one and a half mile long, belonging to Upper Canada, is of great importance from its situation, as it divides the channel between Gros Isle and the east bank of the river, leaving the deepest channel to the east, and commands the entrance of the Detroit, which is navigable for vessels of any size employed upon the lakes; it affords besides, at the British settlement of Amherstburgh, an excellent harbour. Sandwich, another delightful British town, is situate 14 miles from Amherstburgh. The country around is extremely picturesque; the banks high and richly cultivated, the eye everywhere resting on fertile fields, well stocked gardens, and orchards, extensive barns and neat farm-houses. The most important American town, on the opposite bank, is Detroit, which is a strong military station. During winter the river is completely frozen over.

We now arrive at that splendid sheet of water called—

ning a parallel within mouth

ts Lake vesterly nd deep, arse the ds: the thin the Island, y. Isle longing from its ros Isle deepest rance of of any sides, at xcellent h town, country iigh ard

f water

on fer-

rds, ex-

ost im-

bank, is

During

LAKE ERIE, which receives the Detroit river, about 30 miles from its north-west extremity. This magnificent lake, unlike Huron or Superior (which lie generally north and south), runs nearly east and west, between 41.20. and 42.50. north latitude, 78.35. and 83.10. west longitude, being 280 miles long, and 63 miles and a half broad at its centre, 658 miles in circumference, and covering an area of about 12,000 square miles. In extreme depth it varies from 40 to 45 fathoms, with a rocky bottom,* the average being from 15 to 18 fathoms over its whole extent; hence when the wind blows strong, the lake becomes exceedingly rough and boisterous, and a very high and dangerous surf breaks upon the shore, which in many places resembles the sea beach, being strewed with dead fish and shells, and frequented by various species of aquatic birds.

The surface of Erie is 334 feet above that of Lake Ontario, with which it is connected by the Welland Canal, and 565 feet above the tide water at Albany, with which it is connected by the great Erie Canal.

The southern shore of the lake (which is exclusively within the territory of the United States, as the north is within the British), is generally low, from the American town of Buffalo at its eastern extremity, to Detroit at its western, except near the portage of Chataughue, where, for a short distance, it is rocky and bold, and between Cleveland and the

^{*} Lake Superior and Huron have a stiff clayey bottom mixed with shells.

Reneshowa river, where the cliffs rise 20 yards perpendicularly above the waters' level, and continue so to the River Huren. Erie, an American town of some extent, with a strong battery, dock-yard, &c. is to the south-eastward of the lake. About 20 miles along the mouth of the lake, is a tract called the Sugar-loaf Country, from its being diversified with numerous conical hills, which average from 20 to 30 feet high composed of sand and clay, and extending several miles. The beach at this part of the lake is covered with huge black rocks, against which the lake beats with incessant roar, and during spring and autumn thick mists often obscure the sky for days.

The north shore of Lake Erie, entering on the British territory, is bolder and more elevated than the American shore, of an irregular form, by reason of several capes or points of land. The banks of the lake sometimes rise to the height of 100 feet perpendicular, consisting of clay and sand, broken and excavated in a thousand different ways by the action of the lake; in some places, large bodies of clay project 20 or 30 feet beyond the main bank, and lofty trees, from the roots of which the soil has been swept away, appear suspended by a few fibres. During tempests the waters suddenly rise, and beat with great violence against these sand cliffs, covering the beach, and overwholming boats, &c. The first cape is Point Pele, or South Foreland, on the north-west shore, near Lake St. Clair, the southernmost point of Canada, and indeed of the British dominions in North America. The next prominence

ds perinue so own of rd, &c. out 20 t called ersified rom 20 and exagainst during are the

on the nan the son of the et peren and action y proll lofty been fibres. d beat cover-

The n the hern-h do-

is Point aux Pins (Landguard) whence there is a short westerly route to Chatham, on the Thames. Further east is Long Point, or the North Foreland, a narrow peninsula, stretching eastward into the lake for about 20 miles, forming a bay on its northeast shore. The fine river Ouse, which rises near Lake Huron, in latitude 43. north, and passes by the waters of the Thames, falls into the Lake Erie, after a course of 100 miles, still further east, where the Welland Canal, (see canals) which joins Erie and Ontario commences.

Compared with the other great lakes, Erie, as before observed, is shallow, of rather dangerous navigation, on account of the great number of rocks which project for many miles together, from the north shore, with little shelter from storms.

A constant current sets down Lake Erie, with the prevalence of N.W. and S.W. winds. The principal harbours on the south shore are Buffalo and Dunkirk (New York); Erie (Pensylvania); Sandusky (Ohio); besides the harbour at Put-in-Bay Island.

The promontories on the north (British) side afford several good harbours and anchorage, during the heavy gales which blow on this lake.* During the

^{*} The Kingston Herald notices a most extraordinary occur rence on Lake Eric during a late storm. A channel was made by the violence of the tempest through Long Point, N. Foreland, 300 yards wide, and from 11 to 15 feet deep. It had been in contemplation to cut a canal at this very spot, the expenses of which were estimated at £12,000. The York Courier confirms this extraordinary intelligence, stating that the storm made a

American war, the belligerents maintained each a large naval force on this lake: on the 13th September a battle was fought between the English squadron, carrying 63 guns, and the American carrying 54 guns, aided, however, by a number of gunboats, which terminated in the capture of the English fleet. Several other hard fought contests took place on this lake, which I pass over as incompatible with the brevity necessary to this work, and proceed to notice the Niagara River, whose frontiers* on the American and Canada shores are, perhaps, the most populous, and best settled of any locations in either country; a circumstance which accounts for the larger number of vessels (nearly 300), and steam-boats (about 30, besides a number of others connected with them, and running on Detroit river and Lake Michigan), which find a profitable employment on Lake Eric. This Lake may be regarded as a central reservoir, from which open in all directions the most extensive channels of inland

breach through the point near the main land, converted the peninsula into an island, and actually made a canal 400 yards wide and eight or ten feet deep, almost at the very point where the proposed canal was to have been cut; and rendered nothing else now necessary in order to secure a safe channel for vessels and a good harbour on both sides, than the construction of a pier on the west side to prevent the channel from being filled up with sand. This information had recently been communicated by John Harris, Esq. of Long Point, to Sir John Colborne, and sent down to the House of Assembly by His Excellency.

* I omitted to state in the proper place, that the British side of Lake Erie is thickly settled throughout the fine counties of Oxford and Middlesex.—See the section on Population.

navigation to be found in the world; enabling vesied each a sels of the lake to traverse the whole interior of the 13th Sepcountry, to visit the Atlantic at the north or in the ie English south, and collect the products and luxuries of every American clime.* Indeed, as expressed in the Buffalo Journumber of nal, the map of the entire globe does not present of the Enganother sheet of water so strikingly peculiar as itests took Lake Erie, commanding, as it does, the navigable incompawaters of North America. From the south a steamwork, and boat has ascended the Alleghany to Warren, and a hose frontriffing improvement will enable steam-boats from s are, per-New Orleans to approach within three miles of led of any Portland harbour. nce which els (nearly a number

From the north, the vessels of Ontario visit Erie,

* I may here advert to that justly celebrated American work, the Erie canal, which commencing at the city of Albany, and terminating at Buffalo in the county of Erie, connects the waters of the Hudson river with those of Lake Erie. It is 363 miles in length, has 83 locks, (each 90 feet long in the clear, and 15 wide,) of 689 feet rise and fall, and 18 aqueducts; the longest at Rochester 804 feet across the Gennessee river; the canal is 40 feet wide at the surface, 28 at the bottom, and 4 deep. It was commenced in 1817, and finished in 1825. Together with the Champlain canal, (which extends 64 miles, with 188 feet of lockage country, connecting the Erie canal waters with those of Lake Champlain, its cost was upwards of 11,000,000 dollars, and the tolls thereon now produce an annual income of upwards of one million dollars.

The Oswego canal, commencing at Syracuse in Onondaga, and terminating at Oswego, connects the Erie canal with the waters of Lake Ontario. It is 38 miles long, has 123 feet lockages, was completed in 1828, and cost 565,437 Spanish dollars. There are several other canals all branching in different directions, and connecting almost every lake and river, no matter how distant.

VOL. I.

ing on De-

d a profit-

ke may be

ch open in

of inland

erted the pe-

0 yards wide

t where the

nothing else

vessels and a

of a pier on

lled up with

unicated by

lborne, and

the British

fine coun-

Population,

ency.

through the Welland Canal and River,* and efforts are now in progress to make the St. Lawrence a ship channel from Ontario to Montreal, where vessels from England may pass from Quebec into Erie, through Ontario. The Ohio and Pennsylvania canals will open a communication, through the Ohio river, to the Mississippi,† and another channel between Lake Erie and the Gulf of Mexico, presents itself by the way of Lakes Huron and Michigan. No country offers, in fact, greater facilities for inland navigation; and as on the Grison Alps, where a person may drink, without changing place, of water which flows into the Mediterranean, the Rhine, and German Ocean, so it is not improbable that we may find a point of junction of the waters of the St. Lawrence, the Mississippi and Red River of Hadson's Bay, and the River of the West, which are embosomed in the ocean at the extreme east, west, north, and south shores of the North American continent.

The Niagara River, which connects Erie and Ontario Lakes, commences at the north-cast extremity of the former, and is the outlet not only of the waters of Erie, but also of those vast basins of Huron,

^{*} Following its windings, this river is about 150 miles long, 1,000 feet wide, and navigable for 30 miles. On one of its branches called the *Speed*, 100 miles from its mouth, lies the thriving town of Guelph.

[†] Lake Erie is 560 feet above the tide waters of the Hudson, St. Clair 10 feet higher, Huron 19, and Superior 53, making the last 642 feet above the ocean level. The sources of the Mississippi, which runs 3,038 miles, are 1,330 feet above the level of the sea.

nd efforts wrence a here vesinto Erie, nia canals hio river, between nts itself gan. No nland naa person ter which and Gerwe may f the St. of Hadvhich are ast, west. American

and Onextremity f the waof Huron,

miles long, one of its th, lies the

ne Hudson, 53, making rees of the above the

Michigan, Superior, and their thousand tributaries. The river is thirty-three miles and a half long in its bends (twenty-eight direct), and traverses a country unrivalled for its richness and fertility, on the American, as well as on the British side. When first assuming the character of a river at Fort Erie, it is one mile wide, but soon contracts its bed, at Black Rock to half a mile, and becomes rapid; but again expanding to its original dimensions, it flows on with more gentleness, its general course being from south to north. A ferry at Black Rock, when the current is seven miles an hour, offers a sublime prospect of the mighty mass of waters rushing from the inland seas, to join their parent ocean. Beyond Black Rock, the river widens to embrace Grand Isle, twelve miles long, and two to seven miles broad, with Square Isle at its head, and Navy Isle* at its foot; below this, the river resembles a bay, more than two miles in breadth, and then narrow down the rapids to the far famed Falls of Niagara, which are twenty miles from Lake Erie, the whole of which is navigable, except below Chippewa, where the indraught of the cataract begins to be felt.

Niagara Falls.—This celebrated cataract has been so often described, as scarcely to admit of repetition; a few words must, however, be devoted to the subject.

The River Niagara, previous to arriving at the ledge of limestone rocks (see geological section),

* All the islands in the Niagara river have been ceded to the United States, (except Navy Island), by the decision of the commissioners, under the 6th article of the treaty of Ghent.

over which it is so tremendously precipitated, takes a sudden turn or bend to the north-north-east, its previous course being mostly due west, forming what is termed the "Horseshoe Fall," which bend accelerates the velocity of the rapid. On the New York side of the river, a small islet, termed Goat Island, divides off a portion of the immense stream, and beyond the island the cataracts on the British American side may be said to commence.

The Horseshoe Cataract, on the British side, is the largest; the curvatures of the fall have been geometrically computed at 700 yards, and its altitude, taken with a plumb line from the surface of the Table Rock, 149 feet; the American fall, narrowed by Goat Island,* does not exceed 375 yards in curvilinear length, (the whole irregular semicircle is nearly three quarters of a mile), its perpendicular height being 162 feet, or 13 feet higher than the top of the Great Fall; adding 57 feet for the fall, the rapids thus give only a total of 219 feet, which is less than many other falls; † but their magnificence consists

^{*} An enterprising American has constructed a wooden bridge 600 feet in length, from the main bank of the Niagara to Goat Island. The difficulty in constructing this bridge by piles driven in the river, may be estimated from the fact of the flood of waters rushing seven miles an hour over a bed of broken rocks.

[†] The following estimate, by an American writer, shews the height of various falls in different parts of the globe:—Falls of Niagara, width of river three-quarters of a mile; fall of the rapid 57 feet, grand falls 164, total 221 feet.—The Montmorency river, 9 miles below Quebec, 50 feet in breadth, fall 250 feet.—Chaudiere, near the Montmorency, 100 feet.—Mississippi, above its junction with the Ohio, 700 feet wide, falls 40

ted, takes h-east, its ning what accele-New York at Island, n, and be-sh Ameri-

side, is the been geos altitude, of the Tarrowed by in curvilice is nearly lar height top of the the rapids less than

e consists

oden bridge ara to Goat piles driven te flood of oken rocks. , shews the :—Falls of fall of the Montmoh, fall 250 :—Missisle, falls 40 in the volume of water precipitated over them, which has been computed at 2,400 millions of tons per day, 102 millions per hour! A calculation made at Queenstown, below the falls, is as follows:—the river is here half a mile broad, it averages twenty-five feet deep, current three miles an hour; in one hour it will discharge a column of water three miles long, half a mile wide, and twenty-five feet deep, containing 1,111,440,000 cubic feet, being 18,524,000 cubic feet, or 113,510,000 gallons of water each minute.

The island which divides, and perhaps adds to the sublimity of the falls, is 330 yards wide, and covered with vegetation; the eastern or American bank of the river, and the islands thereon, are also low and

feet.-Missaurie, 500 miles from its sources, descent in 18 miles 360 feet; the river is 1000 feet broad; one cataract is 87 feet, another 47, and another 26; the other 200 feet are rapids; 360 feet .- Passaic, N. Jersey, stream 150 feet wide, falls into a chasm only 12 feet broad, 70 feet. - Mohawk, at Cahoes, near its junction with the Hudson, 60.-Tuccoa, Ga stream 20 feet wide, 187 feet.—Ache, in Bavaria; river falls, in 5 steps, 200 feet.—Tequendama, S. America; the river Bogota, rises in the mountains 9000 feet above the level of the sea, and is precipitated through various gorges, chasms, and precipices, until it plunges into an immense chasm, 600 feet. - Nile, at Syene, 40 feet .- Gothea, in Sweden, fall at Trolhatta 100 feet .- Lattin, in Swedish Lapland, half a mile wide, falls 400 feet.-Maamelven, in Norway, as related by Mr. Esmark, falls in three places.—Schaffhaussen, 400 feet wide, falls 70 feet.—Oreo. from Rosa, in Italy, descends in one continued cascade 1200 feet .- Staubbach, in Switzerland, a small stream, falls 1400 feet. -Terni, 45 miles north of Rome, the river Velino falls over marble rocks 300 feet.—At Tivoli, 18 miles north-east of Rome the Anio, a branch of the Tiber, falls 100 feet.

covered with vegetation, which, with its soft beauty, is in strong contrast to the awful scene beneath; the west, or British bank, is more bold and lofty, consisting of a horizontal ridge of rocky table land along the margin of the rapids, and gradually increasing in elevation from ten to one hundred feet; at the foot of this ridge, on a level with the summit of the Horseshoe Fall, is the Table Rock, so famous as the spot where a very near view of the cataract may be seen; indeed it forms a section of the ledge over which part of the torrent is precipitated, its flat surface jutting out horizontally about fifty feet, and overhanging the terrific gulf.

At the foot of the cataract it is possible but perilous to penetrate thirty yards behind the gigantic concave sheet of the headlong flood, where a cavern is formed about 150 feet in height, 50 in breadth, and 300 in length, fit only for the habitation of its present tenants—the eel and the water snake. This dangerous chasm* below the falls is considered the best place for estimating the height of Niagara—that vast volume of water which four great lakes,*

^{*} The perilous path lies along the slippery margin of storming eddies, beneath impending rocks, and amidst the jarring elements; thus requiring great self-possession in making the attempt, for one false step, or the least giddiness, may plunge the adventurer into the whirling and boiling vortex of the falls; a danger the more imminent because the path leads over sharp, broken, and excessively slippery rocks, on which it is extremely difficult to retain a footing, owing to the perpetual mossy moisture they imbibe from the oozing crevices of the superincumbent cliffs.

oft beauty,
neath; the
lofty, conland along
increasing
it; at the
mit of the
ous as the
et may be
edge over
s flat surand over-

but perilgigantic a cavern breadth, ion of its ke. This dered the liagara t lakes,*

of stormhe jarring naking the lay plunge the falls; ver sharp, extremely pssy moiserincumthe least of which is 1,200 miles in compass, pour forth to the ocean,—and the irresistible force with which this mighty mass foams and boils when rushing from the precipice. Here also may best be witnessed the beautiful play of the prismatic colours, as they form with the clouds of rising spray,—and the snow-white billows as they are rolled out by the meeting of the waters. This is also the most advantageous situation for listening to the awful roar sent up from the deep abyss, when even the solid rocks have imparted to them an apparent trembling and quivering motion.

But from the Table rock above, is the most sublime and beautiful spectacle; † here may be viewed the first ripple that marks the increasing rapidity of the

* The total area of the four lakes is 100,000 square miles!

† The spectator may here approach so near that, if he possesses nerve enough, he may, by lying prostrate on the rock, and stretching forth his arm, move his hand in the dread torrent; but it is a fearful experiment, owing to the bewildering noise and view of the cataract. Some persons have described the effect of such situations to be in many cases a desire to precipitate oneself from the height. The statement is correct. I myself felt this sensation when crossing the mountain torrents in India, on the slender rope or vine bridges which the natives construct; and on ascending to the narrow height of La Pouse, in the Isle of France, (a less hazardous experiment than Lieutenant Taylor and others lately performed,) with Lieutenants Fetherston, Clarke, &c., I should most probably have precipitated myself from this vast height, but for the exertions of my brother officers. Subsequently again I felt this horrid inclination when I rode to the top of Table Mountain, at the Cape of Good Hope, and sitting on horseback, looked down from a height of 4,000 feet on the apparently mimic capital of Southern Africa.

Niagara, the eye of the spectator following it downwards as its impetuosity increases, and its waves roll on their crested curls; then again when they no longer roll but rush in a loud roar of broken wild confusion, and next unite in a sheet of transparent emerald green, plunging into the gulf and rising again in infinitely divided spray, floating gossamer like in mid air. How beautifully does Byron depict such a scene when adverting to the far lesser fall of Velino.*

The roar of waters!—from the headlong height Velino cleaves the wave-worn precipice;
The fall of waters! rapid as the light,
The flashing mass foams shaking the abyss;
The hell of waters! where they howl and hiss,
And boil in endless torture; while the sweat
Of their great agony, wrung out from this
Their Phlegethon, curls round the rocks of jet
That gird the gulf around, in pitiless horror set,

And mounts in spray the skies, and thence again Returns in an unceasing shower, which round, With its unemptied cloud of gentle rain, Is an eternal April to the ground, Making it all one emerald: how profound The gulf! and how the giant element From rock to rock leaps with delirious bound, Crushing the cliffs, which, downward worn and rent With his fierce footsteps, yield in chasms a fearful vent

To the broad column which rolls on, and shows More like the fountain of an infant sea Torn from the womb of mountains by the throes Of a new world, than only thus to be

^{*} Childe Harold, canto iv. stanzas 69, 70, 71, and 72.

it downaves roll they no ken wild insparent ad rising gossamer on depict

er fall of

72.

Parent of rivers, which flow gushingly,
With many windings, through the vale:—Look back!
Lo! where it comes like an eternity,
As if to sweep down all things in its track,
Charming the eye with dread,—a matchless cataract,

Horribly beautiful! but on the verge
From side to side, beneath the glittering morn,
An Iris sits,* amidst the infernal surge,
Like Hope upon a death-bed, and, unworn
Its steady dyes, while all around is torn
By the distracted waters, bears screne
Its brilliant hues with all their beams unshorn:
Resembling, 'mid the torture of the scene,
Love watching Madness with unalterable mien.

The splendour of this extraordinary scene is enhanced by the simple view of the wild duck, and other water fowl, swimming down the rapids to the brink of the precipice, then flying out and repeating the descent with apparent delight,—while above, the blue bird and the wren, in their annual visit to Niagara, take pleasure in flying within one or two feet of the brink, and sport over the frightful fall with evident happiness; now verging on the crystal stream that flows over the precipice, then dipping a wing in the bright green

* Colonel Bouchette (who wrote after Lord Byron) observes that, according to the altitude of the sun, and the situation of the spectator, a distinct and bright Iris is seen amidst the revolving columns of mist that soar from the foaming chasm and shroud the broad front of the gigantic flood; both arches of the bow are seldom entirely elicited, but the interior segment is perfect, and its prismatic hues are extremely glowing and vivid; the fragments of a plurality of rainbows are sometimes to be seen in various parts of the misty curtain.

wave, and then skimming swiftly along its surface:who would not wish at such a moment for the wings of a bird? The sound of the falls is audible at various distances according to the state of the air, and the wind; it has been clearly discernible at Buffalo, eighteen miles distant, and some say the noise has been distinctly heard at Toronto, on the opposite shore of Lake Ontario, a distance of forty-six miles. It is difficult to convey an idea of the extraordinary roar of the Niagara, it being an alternation of open and muffled sounds, likened by some to the hoarse voice of ocean surges heavily lashing the shore, by others to the plunging dash of huge spherical rocks hurled in quick and ceaseless succession from a precipice of great altitude into profound waters and among many other similitudes, its roaring, rumbling, thundering noise is thought to approximate most to the pealing artillery of two large squadrons at sea in thick weather, the auditor being about five miles distant, such as may have been heard on the heights of Aboukir, when the fleets of Nelson and Brueys sent the reverberating echo of their dread hostilities along the Nile.

But it is time to proceed towards the Lake of a thousand isles;*—a little below the falls, the Niagara resumes its wonted soft beauty, and the spectator crossing the ferry has, on looking upwards, a splendid view of the semi-circle cataracts to the extent of

^{*} A city is projected to be built adjoining the Niagara cataract on the British side; and the plan in shares is laid down for the purpose.

3000 feet, whence the vast floods of the great American lakes burst with a stupendous force, as if the floodgates of heaven were opening to deluge the earth, while onward flows the calm Niagara to Ontario, a distance of 13 miles. On reaching Queenston,* seven miles from the falls (Upper Canada side) the face of the country suddenly alters, and riscs into abrupt and elevated ridges, supposed to have been the banks of the river in former ages.†

* It was here the gallant and much beloved General Brock was killed in the campaign of 1812, when nobly leading a few troops against a much superior force up the Queenston heights.

+ About four miles above Queenston, is a singular part of the Niagara river called the whirlpool, the mouth of which is more than 1,000 feet wide, and in length about 2,000. Mr. Howison, in his interesting sketches of Upper Canada, says, that the current of the river has formed a circular excavation in the high and perpendicular banks, resembling a bay. The current, which is extremely rapid, whenever it reaches the upper point of this bay, forsakes the direct channel, and sweeps wildly round the sides of it; when, having made this extraordinary circuit, it regains its proper course, and rushes with perturbed velocity between two perpendicular precipices, which are not more than 400 feet asunder. The surface of the whirlpool is in a state of continual agitation. The water boils, mantles up, and wreathes, in a manner that proves its fearful depth and the confinement it suffers; the trees that come within the sphere of the current, are swept along with a quivering zig-zag motion which it is difficult to describe. This singular body of water must be several hundred feet deep, and has not hitherto been frozen over, although in spring the broken ice that descends from Lake Erie collects in such quantities upon its surface, and becomes so closely wedged together, that it resists the current, and remains till warm weather breaks it up. The whirlpool is one of the greatest natural curiosities in the Upper Province, and is the more interesting to the mind, as its formation cannot be rationally accounted for.

opposite
six miles.
aordinary
n of open
ne hoarse
shore,—
spherical
sion from
waters—
ing, rumroximate
quadrons
about five
rd on the
lson and

urface :--

the wings

ble at va-

e air, and

t Buffalo.

noise has

ake of a
Niagara
spectator
a splenextent of

eir dread

gara catalaid down Fort George, or Niagara, or Newark, formerly the seat of Government, (distant from Toronto, round the head of Lake Ontario, about 40 miles) is situate upon a rising ground on the west bank of the River Niagara, within a mile of the angle formed by the river and the lake, protecting on our side the western boundary of the Niagara frontier; * it was the scene of a severe contest in 1813, in which the Americans, with a superior and well combined naval and land armament, were victorious.

The Niagara River enters Lake Ontario in latitude north 43.15.30, longitude 79.00.40; the difference of height between its efflux and afflux being 334 feet† on a distance of thirty-six and a half miles.

LAKE ONTARIO—the last in chain, and the most easterly of the great inland American seas (which may well be considered the wonder and admiration of the world), lying east and west, and nearly half of which is in the state of New York, is situate between the parallels 43.10 and 44.11 north latitude, and the meridans of 76.25 and 79.56 west longitude; in form

* From Fort George along the Niagara river to Queenston, a distance of eight miles, there is a considerable elevation of the land on either side of the river, extending both E. and W. about fourteen miles. The land rises for ten miles further to Chippewa, but the river is only navigable for large vessels as far as Queenston, where it is about 200 yards broad; from thence to the falls it seldom exceeds fifty or sixty yards in width.

† Thus—difference of elevation between Lake Erie and the head of the rapids (distance 23 miles) 15 feet; thence to the foot of the rapids (half a mile), 51 feet; height of the great fall on the American side 162 feet from the base of the falls to Queenston (distance 13 miles), 104 feet; and from Queenston to Lake Ontario, 2 feet—total, 334 feet.

merly the to, round is situate the River ed by the e western the scene enericans, and land

he differpeing 334 miles. the most s (which iration of y half of between and the in form

) in lati-

ueenston, ion of the W. about to Chips as far as thence to 1.

e and the ce to the the great e falls to seenston elliptical, and measuring 172 miles on a central line drawn from its south-west to its north-east extremity; in its greatest breadth 59 miles,* medial 40, and about 467 miles in circumference; the average depth is about 500 feet, consequently considerably below the level of the Atlantic Ocean, its surface being only 231 feet above the tide waters at Three Rivers, on the St. Lawrence, and at Albany, on the Hudson. cording to some examinations, the depth varies very much, there being seldom less than three or more than fifty fathoms, except in the middle, where there have been no soundings at a depth of 300 fathoms. The shores of Ontario are generally covered with gravel, consisting principally of small thin pieces of limestone, worn round and smooth by the motion of the water; this gravel is washed on the beach in long ridges, sometimes several miles in extent, and when consolidated with the clayey soil which generally abounds along the shore, it is not moveable under the feet,—hence it becomes an excellent material for the formation of roads. In some places, the beach of Ontario appears to be a horizontal stratum of limestone; but it consists of this gravel when level, having its interstices filled with the finer particles of the limestone washed off by friction, which thus connects the whole, occasionally enclosing muscle-shells and decayed substances. The water of Ontario, like that

^{*} The breadth, as will be observed by the map, varies,—from Toronto (York) to Niagara, it is 35 miles, from Presque Isle to Genesse River, 60 miles,—from Ernest town to Oswego, 55 miles; and from Kingston to Sacket's Harbour, round the head of Wolf or Grand Island, 36 miles.

of the other lakes, and of the St. Lawrence River, is limpid and pure, except when mixed with particles of earth from the shores, by the agitation of the winds, (those of the Ohio and Mississippi are turbid, like the Ganges and Orinoco); the water of Ontario is used for drink, and also for washing, though it is not so suitable for the solution of soap as rain water. For a few days in June, the water near the shores is annually covered with a yellowish scum, rendering it unfit for culinary or other purposes: the cause of this phenomenon is unknown. During the height of summer, the shore-water is too warm for pleasant drinking, unless kept some hours in a cool cellar. Gales of wind, on this lake, are frequent, and attended with an unpleasant 'sea.' Every seven years the waters of the lake rise to an unusual height, of which phenomenon no satisfactory account has as yet been given. The refractions which take place on Ontario, in calm weather, are exceedingly beautiful—islands and trees appear turned upside down—the white surf of the beach is translated aloft, and seems like the smoke of artillery blazing away from a fort—large fountains of water seem to swell upon the horizon, and at times the spectator appears in the midst of a splendid ewer, which pours water around to the depth of 20 feet.

The physical aspect of the shores of Ontario exhibits great diversity,—towards the north-east they are low, with swampy marshes,—to the north and north-west, the banks assume a bold appearance,—which again subside to almost a plain on the southern or American shore; but well relieved, in the back

ground, by a ridge of hills, that, after forming the precipice for the Niagara Cataract, stretches away to the eastward. The country bordering the lake is well wooded, and through the numerous openings, the prospect is enlivened by flourishing settlements; the view being extremely picturesque along the white cliffs of Toronto, heightened by the remarkable high land over Presqu'ile, called the Devil's nose, on the north.

A ridge of high land runs from the Bay of Quinté, on the north-west of the lake, along the northern shores of Ontario to the westward, at a distance, in some places, of not more than nine miles (as at Hamilton), and dividing the numerous streams and head waters falling into that lake from those descending north into the River Trent, Rice Lake, Otanabee River, and the contiguous chain of lakes. At Toronto (York) this ridge recedes north-east from the lake to the distance of 24 miles, separating the waters of Holland River, and other streams falling into Lake Huron and Simcoe, from those discharging themselves into the Ontario. The ridge thence bending round the heads of the Toronto River, and its tributary streams, dividing them from those of the Grand or Ouse River, pursues a southeastwardly direction towards the head of the lake, merges in the Burlington Heights, and runs along the shores of Burlington Bay, and the south-west side of Lake Ontario (at a distance of from four to eight miles), to Queenston Heights; the direction is still eastward until it stretches into the territory of the United States, to Lockport on Erie Canal (twelve miles from Lake Ontario), which it crosses

igh it is n water. e shores endering cause of e height pleasant l cellar. attended ears the of which yet been Ontario, -islands ite surf like the -large orizon, lst of a e depth

River,

h parti-

n of the

e turbid.

Ontario

trio exst they th and nee, uthern and with which it runs parallel, until it arrives at Rochester, on the Genesse banks, where it subsides;* thus, as it were, forming the shores of the original basin of the lake, as far as regards the greater part of its northern and southern boundary.

Many tributaries† flow into Lake Ontario,—which receives, from the state of New York, the Rivers Niagara, Genesse, Oswego, and Black River, besides many smaller streams. Among its bays, on the same side, are, Chaumont, Sodees (Great and Little), Toronto, and Braddocks.

The principal river on the North British shore is the Trent, which issuing out of Rice Lake,‡ after a very winding course of 100 miles, falls into the Bay

- * The ridge on the American side of Lake Ontario is called the Ridge Road, or Alluvial Way; it extends 87 miles from Rochester, on the Genesse, to Lewiston, on the Niagara, and is composed of common beach sand and gravel stones, worn smooth, intermixed with small shells; its general width is from four to eight rods, and it is raised in the middle with a handsome crowning arch, from six to ten feet. At the Rivers Genesse and Niagara its elevation is about 130 feet, which is the elevation above Lake Ontario, from which it is distant from six to ten miles; there is a regular and gradual descent from the road to the lake. The only way of accounting for the ridge is by supposing Lake Ontario to have been 130 feet higher than it is at present; if this be the fact, Ontario and Erie must have formed one lake, -but then, as the Americans observe, a similar ridge exists on the south side of Lake Erie for 120 miles. The natural "Ridge Road" of New York is the best in the state.
 - † Almost every river has a sand bar across its entrance.
- ‡ Rice Lake, in the district of Newcastle, about 15 miles from Lake Ontario, and lying nearly S.W. and N.E., is 25 miles long by 5 wide. Its name is derived from the wild rice growing on its margin and surrounding marshes.

arrives at re it subres of the gards the boundary. Ontario,— York, the ack River, is bays, on Great and

h shore is e,‡ after a to the Bay

ario is called les from Roagara, and is tones, worn al width is iddle with a t the Rivers eet, which is distant from lescent from ing for the en 130 fect Ontario and e Americans f Lake Eric York is the

ntrance. ut 15 miles , is 25 miles I rice growof Quinté, near the village of Sidney. The Otanabee, which falls into the north shore of Rice Lake, may be considered a continuation of the Trent River; of which the Rice Lake is merely an expansion, as is so often the ease in the American rivers. The Otanabee, like the Trent, is a broad and full river,—and, both are navigable for boats. From its source in Trout Lake, it communicates by a chain of lakes with Lake Simcoe,* through which it is proposed to open a canal communication between Lakes Huron and Ontario.

Several navigable† bays occur on both sides of the

- * Simcoe Lake—in Home district, between Lakes Huron and Ontario, with an area of 300 square miles, is the most extensive interior lake of Upper Canada; the elevation of its surface (estimated by the height of the frequent falls and cascades by which its outlet is broken) is 100 feet above the level of Lake Huron, and, therefore, much higher than either Eric or Ontario. It is proposed to connect Simcoe with Huron and Ontario Lakes by canals; which, however, would require frequent lockage, though the distance is comparatively small. The lands in the vicinity of Lake Simcoe are remarkably fine; and from the depth of soil, and equality of the surface, peculiarly easy of cultivation.
- † The canoes which navigate the Canadian lakes have been thus described by Mr. Gould, in a paper with which he has favoured me:—
- "The canoes are among the most ingenious and most useful of the Indian manufactures; and nothing that European ingenuity has devised, is so well adapted to the habits and the necessities of their mode of life; they are made of the bark of the birch tree,—and of all the various contrivances for transporting burthens by water, these vessels are the most extraordinary. From the slightness of their construction, they would appear to be totally inadequate to contend against the rapids

Lake, particularly on the British shore, where Quinté and Burlington bays stand conspicuous; the commodiousness of the latter (in the S.W. angle of the Lake) was impaired by a sand bank—but this disadvantage is now remedied by a canal, which renders this safe and capacious bay highly valuable; the former is secure, but its navigation rather intricate, owing to the windings and indentations of the shore of Prince Edward Peninsula, by which it is fronted, together with many islands which are clustered at the end of the lake, dividing its extremity into several channels.*

they are continually exposed to; they are of various lengths, from 12 to 30 feet, (the latter used only by the Hudson Bay Company) their breadth from four to six feet, diminishing to a point at each end, without distinction. The exterior is the bark of the birch tree, scarcely the eighth part of an inch in thickness; it is kept distended by thin hoops of white cedar, or other light elastic wood, and very thin shingles, as an inside lining, are placed between the hoops and the bark; the gunwale is a narrow lathe, to which the hoop and the bark are sewed with narrow strips of the roots of the white cedar tree; and the joinings in the bark are rendered waterproof by a species of gum, said to be collected from the wild cherry tree, which soon becomes perfectly hard; no iron work or nails are employed in their construction, and they are so light that the common sized ones are easily carried, for several miles, by a man of moderate strength; they are worked by paddles over the sides, and the dexterity of the Indians, in working them, is surprising: they, of course, push them forward, and not backward, as in the operation of rowing. The largest description will carry about five tons of merchandize, besides eight or ten men."

* Stoney and Grenadier islands are at the east end of Ontario; Wolfe, or Grand Island, is at the entrance of the St. Lawrence; and the celebrated Thousand Islands are just below

ere Quinté
the comgle of the
it this disich renders
nable; the
r intricate,
the shore
is fronted,
ered at the
to several

ous lengths, Hudson Bay inishing to a terior is the f an inch in ite cedar, or is an inside k; the gunhe bark are cedar tree; proof by a cherry tree, or nails are ght that the miles, by a addles over ng them, is l, and not iargest deze, besides

end of Onof the St. just below Of the harbours, the most considerable, on the American side, is Sackets Harbour on the S.E. shore, which is an excellent haven, well fortified, with extensive arsenals and excellent docks for the construction of the largest sized ships of war.* On the English side, Toronto (until lately called York) and Kingston are the principal; of these it will be necessary, before proceeding farther, to offer a brief description; † the, rather, as the former is the metropolitan city of Upper Canada.

TORONTO,‡ (Latitude 43.39 N. Longitude 79.36 W.) the infant capital of Upper Canada, is delightfully situate in the township of York, near the head

Wolfe, or Grand Island,—which, by being placed at the commencement of the Cataraqui (Iroquois, or St. Lawrence) River, forms two channels leading into Kingston Harbour, bearing the names of the North, or Kingston Channel, and the South, or Carleton Island Channel.

* One of the three-decker ships of war, built here by the Americans during the war, was 182 feet 8 inches keel, 212 feet on the lower gun deck, and 52 feet beam; thus the largest vessel of war was constructed on a fresh water lake: 800 ship-wrights were employed 42 days in running up this immense vessel. At Ernest Town a steam-boat of 150 feet keel, and, of course, about 170 feet deck, was built some years ago.

† Presque Isle or Newcastle Harbour, in the township of Grahame, is situate somewhat more than half way from Toronto to Kingston; it is well protected from winds, and almost encircled by a peninsula, which projects in a curve into the lake, forming a basin of sufficient depth for shipping, and affording good landing. The harbour is somewhat difficult of entrance. From Newcastle, eastward, the shore of Ontario is indented with bays and points of various sizes.

? York the former name, was recently changed to the original Indian name of the place, Toronto.

of Lake Ontario, on the north side of an excellent harbour or elliptical basin of an area of eight or nine miles, formed by a long, low sandy peninsula or island, stretching from the land east of the town to Gibraltar Point, abreast of a good fort.* The town is laid out at right angles, with long and spacious streets, (King Street, the great thoroughfare is half a mile long), the side paths well flagged, and some of the streets macadamised. It contains the principal buildings and public offices of the province, viz.: the Parliament House and Government offices, Government House, the College of Upper Canada, the Hospital, Court House, Gaol, Episcopalian, Presbyterian and Roman places of worship, and several Meeting Houses, the Upper Canada Bank, Law Society Hall, the Barracks, &c. The population is now about 11,000,† composed of English, Irish, Scotch, native Upper Canadians, and a very few French Canadians. Little more than thirty years

^{*} The formation of the peninsula is extraordinary, which indeed would appear to have been a spot left dry at no distant date. In some places it is not more than 60 yards in breadth, but widening at the extremity to nearly a mile wide, and may be said to be a sand-bank slightly overgrown with grass,—the largest part intersected with extensive ponds, the constant resort of wild fowl. The east part of the harbour is bounded by an extensive marsh, through the north part of which the River Don runs. The soundings, in Toronto Harbour, are from two to four fathoms, mud and clay: it is secure in all storms, and a good light-house, 70 feet in elevation, at the western extremity of the beach, renders it a welcome haven to the midnight mariner.

[†] Official return of the population of the City and Liber-

excellent
eight or
peninsula
the town
t.* The
long and
horoughl flagged,
contains
f the provernment
of Upper
Episcopaship, and
ida Bank,

English,
nd a very
irty years

which inistant date. readth, but nd may be grass,—the instant resounded by which the r, are from all storms, ie western en to the

nd Liber-

ago, the site, whereon Toronto now stands, and the whole country to the north and west of it, was a perfect wilderness—the land is now fast clearing—thickly settled by a robust and industrious European and European descended population, blessed with health and competence, and on all sides indicating the rapid progress of civilization.* The other British town of importance on this shore is—

Kingston, (distant from Toronto, 184 and from Montreal 180 miles) in Lat. 44.8. Long. 76.40. W. is advantageously situate on the north bank of Lake Ontario at the head of the river St. Lawrence, and is separated from Points Frederick and Henry, by a

ties of Toronto, taken by the assessors in May and June, 1834.

Wards.	Males under 16.	Females under 16.	Males over 16.	Females over 16.	Grand Total.
St. David's .	722	680	1033	959	3394
St. Lawrence's	412	290	666	554	1922
St. Andrew's .	348	383	532	485	1748
St. Patrick's .	328	317	426	397	1462
St. George's .	125	123	240	228	716
Total .	1935	1793	2897	2623	9248

To these numbers may be added strangers, emigrants, omissions, casual residents, tenants of the prison, and the soldiers in garrison, in all upwards of 1800 persons, giving an actual population of 11,000 souls within the city and liberties.

* Toronto, at that period York, was twice captured by the Americans, in April and August, 1813, owing to its defenceless state,—and a large ship of war, on the stocks, burnt. The Americans would not now find its capture such an easy task.

bay which extends a considerable distance to the N. W. beyond the town, where it receives the waters of a river flowing from the interior. Point Frederick is a long narrow peninsula, extending about half a mile into the lake in a S. E. direction, distant from Kingston about three quarters of a mile on the opposite side of its bay. This peninsula forms the west side of a narrow and deep inlet called Navy Bay, from its being our chief naval depôt on Lake Ontario. The extremity of the point is surmounted by a strong battery, and there is a dockyard with store-houses, &c.

Point Henry, forming the east side of Navy Bay, is a high narrow rocky ridge, extending into the lake in the same direction as Point Frederick. It is crowned by a fort, built on the extremity of the ridge, and occupying the highest point of ground in this part of Canada. The dock-yard, storehouses, slips for building ships of war, naval barracks, wharfs, &c. are on an extensive scale; during the war, a first rate (the St. Lawrence) carrying 102 guns was built here, and in a case of emergency, a formidable fleet could in a very short time be equipped at Kingston in defence of British interests or honour.

Kingston, next to Quebec and Halifax, the strongest British post in America, and next to Quebec and Montreal, the first in commercial importance, has rapidly risen of late years, by becoming, through the means of the Rideau Canal, the main entrepot between the trade of the lower Province and all the settlements on the great lakes to the

ec to the eives the or. Point extending direction, ters of a peninsula nlet called depôt on at is sur-

s a dock-

avy Bay, into the ek. It is ty of the f ground rehouses, barracks, tring the ring 102 gency, a time be interests

ax, the to Queimporcoming, he main Province to the westward; and with the measures now in progress to render the St. Lawrence navigable between Montreal and Lake Ontario,* it may be expected to increase yet more rapidly: in 1828 its population amounted to 3,528—in 1834 to near 6,000.

The appearance of the north-east extremity of Ontario, at its junction with the St. Lawrence river at Kingston, is exceedingly beautiful, and it has obtained the poetical appellation of the 'Lake of the Thousand Isles.' As the St. Lawrence issues from

* The number of steam-bonts, on the Ontario Lake, is considerable; there are eight American, and twelve British steam-vessels employed on it in traffic and for passengers. During the winter the N.E. part of Ontario, from the Bay of Quinté to Sackets Harbour, is frozen across; but the wider part of the lake is frozen only to a short distance from the shore. Lake Erie is frozen still less; the northern parts of Huron and Michigan more; and Superior is said to be frozen to a distance of 70 miles from its coasts. The navigation of Ontario closes in October; ice-boats are sometimes used when the ice is glare (smooth). One mentioned by Lt. De Roos, was 23 feet in length, resting on three skates of iron, one attached to each end of a strong crossbar, fixed under the fore part,—the remaining one to the stern, from the bottom of the rudder,—the mast and sail those of a common boat: when brought into play on the ice, she could sail (if it may be so termed), with fearful rapidity, nearly 23 miles an hour. One has been known to cross from Toronto to Fort George, or Niagara, a distance of 40 miles, in little more than three-quarters of an hour; but, in addition to her speed before the wind, she is also capable of beating well up to windward, -requiring, however, an experienced hand to manage her, in consequence of the extreme sensibility of the rudder during her quick motion.

Ontario, it is twelve miles wide, divided into two channels by Wolfe or Grand, or Long Island, which is seven miles broad, and the widest channel on the north side three miles and a half across.

The second British township is Leeds, 32 miles below Kingston (at the mouth of the Gannano-qui river) which has an excellent harbour: the river continues narrowing down to Prescott, distant 62 miles from Kingston, 243 from Toronto, and 385 from Quebec. Prescott is well defined by its strong hold, Fort Wellington, which commands the river's navigation.

A few miles below Prescott the rapids of the St. Lawrence commence; and from thence to Montreal the river is navigable only for boats, rafts, &c. and even then with no inconsiderable danger: the most difficult to pass is the Long Sault, in front of Osnaburgh above Cornwall (46 miles from Montreal); it is about nine miles long, and intersected by several islands, through whose channels the water rushes with great velocity, so that boats are carried through it, or on it, at the rate of 27 miles an hour: at the foot of the Rapid, the water takes a sudden leap over a slight precipice, whence its name.

The rapids at the Cedars at La Chine, on approaching Montreal are not less dangerous, but the skill of the Canadian boatmen enables them in general to pass these formidable torrents with safety.*

^{*} The statements laid before Parliament thus enumerate and describe the five rapids of the St. Lawrence, which are impass-

which on the

2 miles nnano-:: the distant o, and by its

the St.
ontreal
cc. and
e most
of OsMonrsected
els the
ats are
of 27
water

on aput the in geifety.*

vhence

ate and mpassHaving now given the reader a connected description of the principal physical features of Upper Canada, I mean its great lakes and rivers,* I shall, before passing to another section, allude briefly to its canals, which have given rise to so much conversation and debate in the Old World.

The RIDEAU CANAL.—This far-famed undertaking, which is not, properly speaking, a canal, but rather a succession of raised waters by means of dams,

able by steam, and occur between Montreal and Kingston, a distance, by the St. Lawrence River, of 171 miles, and by the Rideau Canal (via St. Ann's) 267 miles. The rapids vary in rapidity, intricacy, depth, and width of channel, -and in extent from half a mile to nine miles. The Cedar Rapid, 24 miles from La Chine, is nine miles long, very intricate, running from nine to twelve miles an hour, and in some places only from nine to ten feet The Coteau du Lac Rapid six miles water in the channel. above the former, is two miles long, equally intricate in the channel, and in some places only sixteen feet wide. Long Sault, 45 miles above the preceding, is nine or ten miles long, with generally the same depth of water throughout. From thence to Prescott is 41 miles of shoal water running from six to eight miles an hour, and impassable by steam-boats. Then the Rapid Du Plas, half a mile long, and Rapid Galoose, one and half a mile long, intervene. It has been suggested, that a navigable channel should be made through these rapids, between Montreal and Prescott, so as to admit all those ships which now discharge their cargoes at Quebec and Montreal; the difficulties would be great, but they are not insurmountable; and the estimated cost is £1,500,000, which it is thought a private company would undertake, with the prospect of repayment from tolls. The Erie Canal cost about 9,000,000 dollars, and it now yields an annual income of more than 1,000,000 dollars.

* I do not here allude to the Ottawa, which has been given under the description of the Lower Province.

with natural lakes intervening, commences at Entrance Bay, a small bay in the Ottawa, 128 miles from Montreal, and 150 from Kingston, in latitude north 45.30, longitude west 76.50,—about a mile below the Falls of Chaudiere, and one mile and a half above the point where the Rideau River falls into the Ottawa. From Entrance Bay the canal is entered by eight locks; it then passes through a natural gully, crosses Dow's Swampwhich is flooded by means of a mound-crosses Peter's gully by means of an aqueduct, and joins the Rideau River at the Hog's Back, about six miles from Entrance Bay. At the Hog's back there is a dam 45 feet high, and 400 long, which, by throwing back the river, converts about seven miles of rapids into still, navigable water. The canal rises into the river by means of a lock. A series of locks and dams now commences, with occasional embankments.

There are a dam and lock at the Black Rapids, 138 miles from Montreal; a dam, three locks, and two embankments, at Long Island Rapids, which render the river navigable for twenty-four miles, to Barret's Rapids, 167 miles from Montreal; eight dams and fourteen locks bring the canal to Olive's Ferry, 210 miles from Montreal, where the Rideau Lake contracts to 463 feet wide, and a ferry connects the road between Perth and Brockvike. At the Upper Narrows, 16 miles further, the Rideau Lake contracts again to about 30 feet across, over which a dam is thrown, with a lock of four feet lift, forming the Upper Rideau Lake into

a summit pond of 291 feet above Entrance Bay, in the Ottawa; six miles further is the isthmus, which separates the Upper Rideau Lake from Mud Lake, the source of the River Cataraqui. The canal is cut through this isthmus, which is one mile and a half wide; five miles lower down, is the Isthmus Clear Lake, 330 feet wide, through which a cut is made, to avoid the rapids of the natural channel.

To Cranberry Marsh, 17 miles from Isthmus Clear Lake, 255 miles from Montreal, and 23 from Kingston, there are three dams and six locks. Marsh is about 78 feet above the level of Kingston Harbour, and about eight miles long. Besides flowing into the Cataraqui River, the waters of this marsh or lake burst out at White Fish Fall, and flow into the Gananoqui River, which is the waste weir for regulating the level of the water in the Rideau Lake (the summit pond); thus the water in the whole line of canal, whether in times of flood or drought, is kept at a steady height. Brewer's Upper and Lower Mills, 18 and 17 miles from Kingston, there are three dams and three locks; and at Kingston Mills, five miles from Kingston, one dam and four locks. The Canal, or Cataraqui River, falls into Kingston Bay at these mills, at a distance from Montreal of 273 miles.

The canal now described opens, it will be perceived, a water communication between Kingston and the Ottawa, a distance of 132 miles, by connecting together several pieces of water lying in that direction, viz., Kingston Mill-stream, Cranberry

t a mile nile and a River Bay the passes wamp---crosses nd joins out six ck there hich, by en miles nal rises of locks nal em-Rapids,

at En-

8 miles

latitude

Rapids,
eks, and
, which
niles, to
; eight
Olive's
Rideau
rry conie. At
he Riacross,
of four

ke into

Lake, Mud Lake, Rideau Lake and River, the length of the cuts not exceeding 20 miles. The difference of level is 445 feet; about 20 miles are excavated, some through rocks. There are 47 locks, which are in length 142 feet, in breadth 33, and with a water depth of five feet, which admit vessels under 125 tons. There was either sad blundering in the estimate, or gross mismanagement in the expenditure on this canal, the original estimate for which was but £169,000,—the next estimate, before the plan of enlarging the locks was adopted,* amounted to £486,000, the addition of the locks raised the estimate to £762,673; but it may now be stated, that the total expenditure will not be short of one million sterling.

The canal is certainly a noble piece of work, though completed at a heavy cost, which I fear there is little probability of its repaying, unless in the event of a war with the United States; a contingency which suggested the propriety of cutting, or rather making, the Rideau, in order that the water communication between Upper and Lower Canada might be beyond the controul of the Americans, who possess half the River St. Lawrence, down to the parallel of 45., as well as half of the Great Lakes, and by the possession of Barnhart's Island, in the St. Lawrence, com-

^{*} The locks were originally planned upon a scale to correspond with those on La Chine Canal, i.e.~100 feet by 20; these dimensions were subsequently increased to 142 feet in length by 33 in width, with a depth of five feet water; hence a considerable augmentation of expense.

pletely command the navigation of the river between the two provinces.* Should the project now on foot of improving the navigation over the rapids between Montreal and Kingston, before adverted to, be carried into full effect, the tolls on the Rideau Canal will be diminished.

Some good, however, has resulted, both in a political and social point of view, from opening the Rideau:—1st. the Americans can no longer hold out to us the threat of intercepting our water communication between Upper and Lower Canada; and whatever adds to the independence of a nation, is of the utmost importance:†—2ndly, when the Rideau Canal was commenced, in 1816, there was a population of 1,900 in the country; now the canal drains 3000 square miles,—and the settlements, in the vicinity of the canal, have a population of upwards of 20,000.

The Welland Canal, connects Lake Erie with Lake Ontario. It was not undertaken by government, but by a company incorporated by the Legislature in 1825. The canal communicates with Lake Ontario by the Twelve-mile Creek, and is conducted over the range of hills forming the barrier of Lake Erie, at the Falls of Niagara, by means of locks, until it meets the Chippawa at eight miles and a half from its mouth; it ascends the Chippawa about eleven miles, joins the Ouse upon Lake Erie at

er, the
The
miles
ere are
breadth
admit
d blunment in
stimate
timate,

y now be short work,

opted,*

e locks

e event y which naking, lication beyond

nalf the 45., as posses-

e, com-

o corres-0; these

e a con-

^{*} The tolls on the Rideau and Ottawa belong to Government.

[†] The Americans have set up a claim to the free navigation of the St. Lawrence, from the lakes to the ocean.

about one mile and a half from its mouth: the shifting bar at the entrance of the Ouse being remedied by extending piers into deep water beyond the bar. The length of the canal is 41 miles, its width 56 feet, and its depth $8\frac{1}{2}$: the summit level is 330 feet, the ascending locks are 37 in number, (made of wood) 22 feet wide, and 100 feet long. The cost of this canal has been, so far as we can yet estimate, upwards of £500,000; but I should think on Lake Erie and Huron shores, there is little doubt that as the population encreases a fair return will be yielded for the capital expended.

The GRENVILLE CANAL consists of three sections, one at the Long Sault on the Ottawa—another at the fall called the Chûte à Blondeau, 60 miles from Montreal and 218 from Kingston—and a third at the Carillon Rapids, 56 miles from Montreal and 222 from Kingston, opening into the Lake of the Two Mountains, through which an uninterrupted navigation is maintained by steam boats to La Chine, nine miles above the City of Montreal. This canal renders the navigation of the Ottawa, between the Rideau and Montreal, complete. All the locks on the Carillon, and on the Chûte à Blondeau are of the same size as on the Rideau; but on a part of the Grenville Canal, which was commenced before the large scale was adopted, some locks, and a part of the cuttings will only admit boats twenty feet wide; the locks on La Chine also are calculated for boats only twenty feet wide; the navigation for boats above twenty feet wide is interrupted at the Grenville Canal, and if large boats be used on the Rideau,

being reer beyond
miles, its
mit level
n number,
ong. The
n yet estithink on
tle doubt

eturn will

sections, nother at iles from ird at the and 222 the Two l navigaine, nine nal renthe Ris on the e of the t of the fore the part of t wide; r boats r boats e Gren-

Rideau,

and on the higher part of the Ottawa, all goods must be unshipped on arriving at the Grenville Canal, and be either conveyed by portage, or removed to smaller boats.

The distance from Kingston, on Lake Ontario, to By Town, where the Rideau River joins the Ottawa, is about 150 miles; from By Town to the Grenville Canal, 64 miles—total 214 miles, through the whole of which line, the locks and cuttings are of a size to admit steam boats 134 feet long and 33 feet wide, and drawing five feet of water.

The Montreal communication with the Ottawa, by the canal between the former place and Lake St. Louis, at La Chine, near Montreal,* is termed

LA CHINE CANAL;—it is 28 feet wide at the bottom, 48 at the water line, has five feet depth of water, and a towing path; the whole fall is 42 feet, with the locks: the length is about seven miles. It is the property of a company; was begun in 1821, completed in three years, at a cost of £137,000, which was defrayed by the company, slightly assisted by government, in return for which aid the public service is exempt from toll. (See Commerce.)

By means of the great and useful works just mentioned, a large extent of country is opened up to the industry of the British settlers: there is continuous steam-boat communication in Upper Canada for about 460 miles, viz. from the Grenville Canal

^{*} St. Anne's,—A canal is proposed across the west extremity of the Island of Montreal, near the town of St. Anne's, to surmount the rapids.

を含むかけることは、これであるとは、これでは、これではないとれば、これには、これにはないはないとないないできませんだけに、

the present of the to a new one of the angle of

大學工作者 中國 医人物 经有效 医生物性 医人名 人名英格兰人名

on the Ottawa, to Niagara * Many other canals are now in contemplation, such as that projected between the Bay of Quinté and Lake Huron, through Lake Simcoe, which will render us quite independent of the Americans on the Detroit River. The Thames is also to be made navigable for steam-boats, from Chatham up to the Port of London: and if railroads do not take the place of canals, I have no doubt the greater part of Upper Canada will, in a few years, be intersected by them. I recommend the latter to the Canadians in preference to railroads, as by their means the country will be drained, and thus rendered more fertile, and more healthy.

* The value of canals and steam navigation may be judged of from the fact, that, in 1812, the news of the declaration of war against Great Britain, by the United States, did not reach the post of Michilimackinac (1107 miles from Quebec) in a shorter time than two months; the same place is now within the distance of ten days' journey from the Atlantic.

projected n, through adependent he Thames oats, from nd if rail-I have no a will, in a ecommend ce to railbe drained,

ay be judged declaration of did not reach Quebec) in a s now within ic.

healthy.

CHAPTER III.

GEOLOGY AND MINERALOGY OF THE CANADAS, SOIL, CLIMATE, &c.

In giving the geological features of our colonies, I beg to be understood as doing no more than registering such facts and observations as have yet been proved or made, in order that general views may be substantiated or refuted by a more extended knowledge of the surface of our globe. I would further beg to direct the attention of my readers to the circumstance, that the geology of a country not only indicates the fertility of the soil, but also materially influences the climate in regard to the health of our species.

Following the arrangement adopted in the preceding chapter, I begin with the geology, mineralogy, and soil, of Lower Canada.

There are in America as manifest traces of an universal deluge as on the lofty Himalaya chain: boulder-stones are common all over the country in vast quantities; sometimes they are found rounded, and piled in heaps to an immense height, on extensive horizontal beds of limestone, as if swept there by the action of water; shells of various kinds are met with, in particular fresh-water clams, cockles, and periwinkles especially are in abundance; masses of the latter have been found several hundred feet above

the level of Lake Ontario. In the vicinity of large rivers, and in many instances remote from them, undulations of rocks are seen, exactly similar to what are found in the beds of rapids were the channels are waved.* On the shores of the Gulph of St. Lawrence, detached boulder stones, different from those found inland, of an enormous size (20 tons weight) are met with; they are very hard, of a blackish grey colour, without veins, but with pointed particles of a brilliant nature: how they came there it is difficult to say, the rocks of the gulf shore being of a slaty limestone.

The fossil organic remains are numerous, and consist of productæ, terebratulæ, orthoceratites, trilobites, and eneminites,—these are found in the surface or upper strata, but rarely below. These records of a former animal existence distinct from any known in the present day, are intimately blended with the limestone in which they are entombed.†

That the whole country has been subjected to some violent convulsion, subsequent to the Deluge, would appear from the singular contortions of the rivers, and the immense chasms found in mountains, from the indications of volcanic eruptions at St. Paul's Bay and north of Quebec, as also from the vast masses of alluvial rocks met with on the surface of the earth, having the appearance of vitrifaction. I think however it may be fairly assumed that the American Continent is of more recent for-

^{*} The wavy rocks are termed provincially ice shoves.

[†] Lieut. Baddeley, Royal Engineers, remarks this in reference to *Upper* Canada, but it is equally applicable to the Lower Province.

mation than that of Europe or Asia, or that it was covered for unknown ages by the waters of the great deep.

So far as we know, the geological structure of Canada exhibits a granite country, accompanied with calcareous rocks of a soft texture, and in horizontal strata. The prevailing rocks in the Alleghany mountains are granite in vast strata, but sometimes in boulders between the mountains and the shore; greywacke and clay slate also occur with limestone occasionally; various other rocks, usually detached, present themselves. The lower islands of the St. Lawrence are mere inequalities of the vast granite strata which occasionally emerge above the level of the river; the Kamouraska islands, and the Penguins in particular, exhibit this appearance; and in Kamouraska and St. Anne's parishes, large masses of primitive granite rise in sharp conical hills (one is 500 feet high) in some places with smooth sides and scarcely a fissure, in others full of fissures and clothed with pine trees which have taken root in these—the whole country appearing as if the St. Lawrence had at a former period entirely covered the land. At St. Roche, the post road leads for more than a mile under a perpendicular ridge of granite 300 feet high. The banks of the St. Lawrence are in many places composed of a schistus substance in a decaying or mouldering condition, but still in every quarter, granite is found in strata more or less inclined to the horizon, but never parallel to it. In the Gaspé district there have been obtained numerous and beautiful specimens of the quartz family,

nountains, ns at St. from the n the surf vitrifac-

y of large

om them.

ar to what

: channels

ph of St. rent from

(20 tons

ard, of a

th pointed

ame there

culf shore

, and con-

ites, trilo-

he surface

cords of a

known in

with the

bjected to

e Deluge,

ons of the

assumed ecent for-

in reference Lower Pro-

es.

including a great variety of cornelians, agates, opals, and jaspers: coal indications have also been traced.

The whole north shore of the St. Lawrence from Quebec to its mouth, and round the coast of Labrador, offers a rich field for the mineralogist; much of the coast bordering on the gulph being primitive, or of the earlier formations. According to some observers, the north coast below the St. Lawrence exhibits trap rocks, clay slate, various detached rocks, and granite occasionally; the latter being supposed to prevail in the interior of the country, forming the base of the Labrador mountains and the coast of Quebec. Cape Tourment (30 miles from Quebec) is a round massive granite mountain about 1000 feet high, being a ramification of the rugged interior chain of highlands. The immediate bed of the fall of Montmorenci is a horizontal shelf of dark grey limestone, of the kind called primitive or crystallized. Except in the bogs or marshes, rocks obtrude on the surface in all quarters, and in many parts there exist deep fissures from six inches to two feet wide, as if they had been split by the action of fire, or some volcanic shock. The Indians say some of these rents extend several miles in length, about a foot broad, and from forty to fifty feet deep: they are not unfrequently hidden from view by various creeping shrubs, and form dangerous pitfalls

This would seem to confirm the following account of a terrific earthquake, which appears in a manuscript in the Jesuits College at Quebec:—'On the 5th of February, 1663, about half-past five o'clock in the evening, a great rushing noise was heard

s, opals, traced. ce from f Labramuch of itive, or ome obence exd rocks, upposed ning the coast of Quebec) it 1000 ed inted of the of dark or cryss, rocks n many ches to e action ans sav length, et deep: by vaoitfalls account manu-'On the o'clock

s heard

throughout the whole extent of Canada. This noise caused the people to run out of their houses into the streets, as if their habitations had been on fire; but instead of flames or smoke, they were surprised to see the walls reeling backwards and forwards, and the stones moving, as if they were detached from each other. The bells sounded by the repeated shocks. The roofs of the buildings bent down, first on one side and then on the other. The timbers, rafters, and planks, cracked. The earth trembled violently, and caused the stakes of the palisades and palings to dance, in a manner that would have been incredible had we not actually seen it in many places. It was at this moment every one ran out of doors. Then were to be seen animals flying in every direction; children crying and screaming in the streets; men and women, seized with affright, stood horrorstruck with the dreadful scene before them, unable to move, and ignorant where to fly for refuge from the tottering walls and trembling earth, which threat ened every instant to crush them to death, or sink them into a profound and immeasurable abyss. Some threw themselves on their knees in the snow, crossing their breasts and calling on their saints to relieve them from the dangers with which they were surrounded. Others passed the rest of this dreadful night in prayer; for the earthquake ceased not, but continued at short intervals, with a certain undulating impulse, resembling the waves of the ocean; and the same qualmish sensations, or sickness at the stomach was felt during the shocks as is experienced in a vessel at sea.

'The violence of the earthquake was greatest in the forests, where it appeared as if there was a battle raging between the trees; for not only their branches were destroyed, but even their trunks are said to have been detached from their places, and dashed against each other with inconceivable violence and confusion—so much so, that the Indians, in their figurative manner of speaking, declared that all the forests were drunk. The war also seemed to be carried on between the mountains, some of which were torn from their beds and thrown upon others, leaving immense chasms in the places from whence they had issued, and the very trees with which they were covered sunk down, leaving only their tops above the surface of the earth; others were completely overturned, their branches buried in the earth, and the roots only remained above ground. During this general wreck of nature, the ice, upwards of six feet thick, was rent and thrown up in large pieces, and from the openings, in many parts, there issued thick clouds of smoke, or fountains of dirt and sand, which spouted up to a very considerable height. The springs were either choaked up, or impregnated with sulphur—many rivers were totally lost; others were diverted from their course, and their waters entirely corrupted. Some of them became yellow, others red, and the great river of St. Lawrence appeared entirely white, as far down as Tadoussac. This extraordinary phenomenon must astonish those who know the size of the river, and the immense body of water in various parts, which must have required such an abundance of matter to whiten it. They write from Montreal that during the earthquake, they plainly saw the stakes of the picketing or palisades jump up as if they had been dancing; and that of two doors in the same room, one opened and the other shut of their own accord; that the chimneys and tops of the houses bent like branches of trees agitated with the wind; that when they went to walk they felt the earth following them, and rising at every step they took, sometimes sticking against the soles of their feet and other things in a very forcible and surprising manner.

'From Three Rivers they write, that the first shock was the most violent, and commenced with a noise resembling thunder. The houses were agitated in the same manner as the tops of trees during a tempest, with a noise as if fire was crackling in the garrets. The shock lasted half an hour or rather better, though its greatest force was properly not more than a quarter of an hour; and we believe there was not a single shock which did not cause the earth to open either more or less.

'As for the rest, we have remarked, that though this earthquake continued almost without intermission, yet it was not always of an equalviolence. Some times it was like the pitching of a large vessel which dragged heavily at her anchors; and it was this motion which occasioned many to have a giddiness in their heads, and qualmishness at their stomachs. At other times the motion was hurried and irregular, creating sudden jerks, some of which were extremely violent; but the most common was a slight tremulous motion, which occurred frequently with

eatest in a battle branches said to dashed in their t all the d to be f which others.

ch they eir tops e come earth,

whence

During
of six
pieces,
issued

l sand,

height. gnated others waters

vellow, ce apoussac. those

mense ve reten it.

little noise. Many of the French inhabitants and Indians, who were eye witnesses to the scene, state, that a great way up the river of Trois Rivieres, about eighteen miles below Quebec, the hills which bordered the river on either side, and which were of a prodigious height, were torn from their foundations, and plunged into the river, causing it to change its course, and spread itself over a large tract of land recently cleared; the broken earth mixed with the waters, and for several months changed the colour of the great river St. Lawrence, into which that of Trois Rivieres disembogues itself. In the course of this violent convulsion of nature, lakes appeared where none ever existed before: mountains were overthrown, swallowed up by the gaping, or precipitated into adjacent rivers, leaving in their places frightful chasms or level plains; falls and rapids were changed into gentle streams, and gentle streams into falls and rapids. Rivers in many parts of the country sought other beds, or totally disappeared. The earth and the mountains were entirely split and rent in innumerable places, creating chasms and precipices whose depths have never yet been ascertained. Such devastation was also occasioned in the woods. that more than a thousand acres in our neighbourhood were completely overturned; and where but a short time before nothing met the eye but one immense forest of trees, now were to be seen extensive cleared lands, apparently cut up by the plough.

'At Tadoussac (about 150 miles below Quebec on the north side) the effect of the earthquake was not less violent than in other places; and such a heavy

shower of volcanic ashes fell in that neighbourhood, its and particularly in the river St. Lawrence, that the waters , state, were as violently agitated as during a tempest. (The ivieres, Indians say that a vast volcano exists in Labrador.) Near St. Paul's Bay, (about 50 miles below Quebec were of on the north side) a mountain, about a quarter of a league in circumference, situated on the shore of the change St. Lawrence, was precipitated into the river, but as ract of if it had only made a plunge, it rose from the botd with tom, and became a small island, forming with the shore a convenient harbour, well sheltered from all ch that winds. Lower down the river, towards Point Aloutcourse tes, an entire forest of considerable extent was peared loosened from the main bank, and slid into the river were St. Lawrence, where the trees took fresh root. preci-There are three circumstances, however, which have places rendered this extraordinary earthquake particularly remarkable: the first is its duration, it having conreams tinued from February to August, that is to say, more than Jax months almost without intermission! It is true, the shocks were not always equally violent. In several places, as towards the mountains behind Quebec, the thundering noise and trembling motion continued successively for a considerable time. In others, as towards Tadoussac, the shock continued generally for two or three days at a time but a with much violence.

> 'The second circumstance relates to the extent of this earthquake, which we believe was universal throughout the whole of New France, for we learn that it was felt from I' Isle Persée and Gaspé, which are situated at the mouth of the St. Lawrence to beyond Montreal, as also in New England, Acadia,

which ounda-

the co-

rapids

of the eared. it and d pre-

ained. oods, bour-

e imnsive

ec on s not ieavy and other places more remote. As far as it has come to our knowledge, this earthquake extended more than 600 miles in length, and about 300 in breadth. Hence 180,000 square miles of land were convulsed in the same day, and at the same moment.

'The third circumstance, which appears the most remarkable of all, regards the extraordinary protection of Divine Providence, which has been extended to us and our habitations; for we have seen near us the large openings and chasms which the earthquake occasioned, and the prodigious extent of country which has been either totally lost or hide ously convulsed, without our losing either man, wo man, or child, or even having a hair of their heads touched.'

As Quebec is approached, a reddish or dark clay slate appears as the prevailing rock, and this forms the bed of the St. Lawrence, to Kingston and Niagara: boulders of granite, limestone, sandstone, sienite trap, and marble occur as detached rocks in the same extensive region. Montreal mountain is of the trap family, accompanied by limestone.

The ridge of rocky country running N.E. and S.W. through the Newcastle and Midland districts towards Ottawa, at a distance of from 50 to 100 miles from the north shore of Lake Ontario, and the course of the St. Lawrence, is rich in silver, lead, copper and iron. The rocks composing the hills on the north shore of the Saguenay river are in some places so strongly impregnated with iron, as to render a compass extremely deceptive from its frequent variations.

Among the mountains to the N.W. of the St.

Lawrence, have been obtained iron felspar, horn-blende, native iron ore, granite, (white, grey and red) and a kind of stone very common in Canada, called *Limestone Granite*, it being limestone that calcines to powder, yet by fracture apparently granite: marble is in abundance and plumbago of the finest quality. The iron mines of St. Maurice have long been celebrated, and the metal prepared with wood is considered equal if not superior to Swedish. There is no doubt that Canada is rich in copper, lead, tin and other mineral productions.

The beautiful spar, peculiar to Labrador, whence it derives its name, has long been celebrated; some specimens are of an ultra marine, or brilliant sky-blue colour—others of a greenish yellow—of a red—and of a fine pearly grey tint. Marble of excellent quality and of different hues, white, green and variegated, is found in several parts of the country; and limestone, so useful to the agriculturist, almost everywhere abounds.

The quantity of good soil in Canada, compared with the extent of country, is equal to that of any part of the globe; and there yet remains location for many millions of the human race. The best lands are those on which the hardest timber is found—such as oak, maple, beech, elm, black-walnut, &c. though bass-wood when of luxuriant growth, and pine when large, clean and tall, also indicate good land. Many of the cedar swamps, where the cedars are not stunted, and mingled with ash of a large growth, contain a very rich soil, and are calculated to form the finest hemp grounds in the world. So great

earthent of hide n, wo

heads

it has

tended

300 in

d were

ment.

most

rotec-

tended

ear us


k clay forms l Niastone,

cks in n is of

2. and stricts of 100 and the lead, the hills

re in on, as from

ie St.



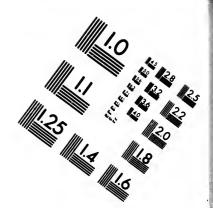



IMAGE EVALUATION TEST TARGET (MT-3)



Photographic Sciences Corporation

23 WEST MAIN STREET WEBSTER, N.Y. 14580 (716) 872-4503



is the fertility of the soil in Canada, that fifty bushels of wheat per acre are frequently produced on a farm, where the stumps of trees, which probably occupy an eighth of the surface, have not been eradicated—some instances of sixty bushels per acre occur, and near York in Upper Canada, 100 bushels of wheat were obtained from a single acre! In some districts, wheat has been raised successively on the same ground for 20 years without manure.

The soil on the promontory where Quebec stands, is light and sandy in some parts, in others it is a mixture of loam and clay;—beneath the soil a black, silicious slaty rock is everywhere met with, resting generally on a bed of granite. Above Richelieu Rapids, where the mountains commence retreating to the south and north, the greater part of the soil of the low lands is apparently of alluvial formation, consisting of a light and loose blackish earth, ten or twelve inches in depth, lying on a stratum of cold clay.

The soil of Montreal island is generally alluvial, consisting in many places of light sand and loam, and in others, of a stiff clay, on a horizontal stratum of limestone with animal remains: the substratum granite being intersected by black slaty rock, similar to that of Quebec.

Along the Ottawa there is a great extent of alluvial soil, and many districts of fertile land are daily brought into view, which were before unknown.

UPPER CANADA.—Our knowledge of the geological structure of the country bordering on the great lakes, is more minute than has been detailed under Lower

Canada. Beyond Lake Superior—or as La Hontan called it—"the fag end of the world," we know little or nothing; the country is exceedingly dreary—miles of ponds and marshes, where the mud is knee-deep, are succeeded by open, dry sandy deserts, terminating in forests of hemlock and spruce, and then again a regular alternation of swamps, mud, bog, windfalls, and stagnant water; and in the course of many miles, there is seldom a dry spot to be found for a resting place: in winter strong whiskey is frozen to the consistence of honey, and in the height of summer, the mercury is down to 36° F. at sunrise. To begin therefore with—

Lake Superior.—The whole south coast of this vast inland sea is stated by Mr. Schooleraft, an American gentleman, who formed part of a Government Expedition from New York, to be a secondary sandstone, through which the granite on which it rests, occasionally appears; chalcedony, cornelian, jaspar, opal, agate, sardonyx, zeolith, and serpentine (all silicious except the last two), with iron, lead and copper are found imbedded in it. The sand hills west of the Grand Marais, present to the lake, for nine miles, a steep acclivity 300 feet high, composed of light yellow silicious sand, in three layers 150, 80 and 70 feet thick; the last mentioned uppermost, and like the lowest, pure, while the middle bed has many pebbles of granite, limestone, hornblende and quartz. By the subsidence of the waters of Lakes Superior and Huron, occasioned, Mr. Lyell thinks, by the partial destruction of their barriers at some unknown period, beds of sand, 150 feet thick,

bushels
a farm,
occupy
dicated
occur,
f wheat
stricts,
e same

black, resting chelieu reating the soil nation, ten or of cold

stands,

it is a

lluvial, loam, tratum tratum similar

f allue daily wn. logical

logical lakes, Lower are exposed; below which are seen beds of clay, enclosing shells of the very species which now inhabit the lakes.

in

fa

al

th

of

 $\epsilon\iota$

th

ir

in

al

te

of

be

m

tŀ

O

tł

u

tı

ta

tl

W

O

tl

tl

S

Dr. Bigsby, who minutely examined Lake Superior, observed, that a red sandstone for the most part horizontal, predominates on the south shore, resting in places on granite. Amygdaloid occupies a very large tract in the north, stretching from Cape Verd to the Grand Portage, profusely intermingled with argillaceous and other porphyries, sienite, trap pose-greenstone, sandstone, and conglomerates. Trappose-greenstone is the prevailing rock from Thunder Mountain westward, and gives rise to the pilastered precipices in the vicinity of Fort William. Part of the north and east shore is the seat of older formations, viz. sienite, stratified greenstone, more or less chloritic, and alternating five times with vast beds of granite, the general direction east, with a north or perpendicular dip.

Great quantities of the older shell limestone are found strewn in rolled masses on the beach, from Point Marmoaze to Grand Portage; its organic remains are trilobites, orthoceratites, enerinites, productæ, madrepores, terebratulæ, &c. At Michipicoton Bay was found a loose mass of pitchstone porphyry, the opposite angle being trappose.

Copper abounds in various parts of the country; in particular, some large and brilliant specimens have been found in the angle between Lake Superior and Michigan. At the Coppermine River, (Ontanagon 300 miles from the Sault de St. Marie), the copper, which is in a pure and malleable state, lies

e Supehe most
h shore,
occupies
om Cape
mingled
te, trap
merates.
ek from
e to the
William.

clay, en-

one are
h, from
anic rees, prolichipichstone

of older

e, more

ith vast

with a

cimens uperior (Ontaie), the te, lies

in connexion with a body of serpentine rock, the face of which it almost completely overlays; it is also disseminated in masses and grains throughout the substance of the rock. Henry and others speak of a rock of pure copper, from which the former cut off an 100lbs, weight. Mr. Schoolcraft examined the remainder of the mass in 1820, and found it of irregular shape,—in its greatest length 3 feet 8 inches, greatest breadth 3 feet 4 inches, making about 11 cubic feet, and containing, of metallic matter, about 2,200 lbs.; but there were many marks of chisels and axes upon it, as if a great deal had been carried off. The surface of the block, unlike most metals which have suffered a long exposure to the atmosphere, presents a metallic brilliancy.

Lake Huron.—The almost uniformly level shores of Lake Huron present few objects of interest to the geologist: secondary limestone, filled with the usual reliquiæ, constitutes the great mass of structure along the coast. Here and there are found detached blocks of granite, and other primitive rocks; the only simple minerals found by Mr. Schoolcraft were pieces of chalcedony in one place, and in another, crystals of staurolite. Around Saganaw Bay, the primitive formation appears to approach nearer the surface; the secondary limestone then gives place to sandstone, which disintegrates, and forms sand banks and beaches as on the sea shore.

With the exception of spots of sand opposite the mouth of Spanish* and other rivers, the shore north

^{*} This river, the second in size that falls into Lake Huron, was discovered so recently as 1820, by Captain Bayfield.

of Lake Huron is composed of naked rocks; but on the south-east, and at the naval station of Penetanaguishine, there are several undulating alluvial platforms several hundred feet high, rounded into knolls, intersected by water courses, and extending to the north-west shores of Lake Simcoe, and in fact, to Lakes Erie and Ontario.

ro

W

ba

R

th

th

be

ar

qu

di

sla

lo

tic

th

M

ar

w

of

th

st

as

th

to

tŀ

K

51

0

ti

Lakes Huron, Michigan and Superior have evidently been at one time considerably higher than they are at the present day, and it would appear that the subsidence of their waters has not been effected by slow drainage, but by the repeated destruction of their barriers: indeed these three lakes have evidently at some remote period formed a single body of water, as is evinced by their comparatively low dividing ridge, by the existence, in Batchewine Bay, of numerous rolled masses which are in situ in the north-west parts of Lake Huron, and, among many other indications, by the very large boulders of the Huggewong granite, and the greenstone of Michipicoton, strewn in company with rocks of Lake Huron, over the Portage of St. Mary's; their original situation being at least 100 miles north from where they are found at present. Great alluvial beds of fresh water she"; are found in the east of Lake Huron, whose appearance argues them to be of post-diluvian formation, effected while the waters were still of immense height and extent.

Lake St. Clair.—The entrance of the Lake of St. Clair affords the first indication of the change in the geological formation, observed as we proceed through the lakes; pebbles of granite, hornblende

cks; but rock, and silicious sand are seen on the edge of the f Penetawater, washed out from below the alluvion of the ivial platbanks. According to the Editor of an able American ded into Review, this is probably very near the limits where extending the materials of the primitive formation show e, and in themselves beneath the secondary, nothing of them being seen on the American side of Lake Erie; but have eviaround St. Clair, masses of granite, mica slate, and ther than quartz, are found in abundance.

d appear

not been

eated de-

ree lakes

d a single

paratively

tchewine

re in situ

d, among

boulders

istone of

rocks of

's; their

les north

reat allu-

the east

em to be

e waters

Lake of

hange in

proceed

rnblende

Lake Erie.—The chasm, at Niagara Falls, affords a clear indication of the geology of the country. The different strata are—first, limestone,—next, fragile slate,—and lastly, sandstone. The uppermost and lowest of these compose the great secondary formation of a part of Canada, and nearly the whole of the United States, occupying the whole basin of the Mississippi, and extending from it between the lakes and the Alleghany ridge of mountains, as far eastward as the Mohawk, between which the slate is often interposed, as at Niagara, and throughout the the State of New York generally. At Niagara, the stratum of slate is nearly forty feet thick, and almost as fragile as shale, crumbling so much as to sink the superincumbent limestone; and thus verifying to some extent, the opinion that a retrocession of the falls has been going on for ages.

Lake Ontario.—The subsoil around Lake Ontario is limestone, resting on granite. The rocks about Kingston are usually a limestone of very compact structure, and light blueish grey colour,—a fracture often approaching the conchoidal, a slight degree of translucency on a thin edge; and after percussion.

VOL. I.

the odour of flint is perceived rather than that of bitumen. The lowermost limestones are in general more silicious than those above them; and so much is this the case, that, in some 'places, a conglome-rated character is given to the rock by the intrusion of pieces of quartz or hornstone. It is worthy of remark, that both angular and rounded masses of felspar rock, which usually underlies limestone, (or, if absent, is supplied by a substratum in which hornblende predominates) are imbedded and isolated in the limestone, demonstrating the latter to have been at one time in a state of fluidity.

The limestone formation is stratified horizontally, its dip being greatest when nearest to the elder rock on which it reposes, and by which it would appear to have been upraised, subsequently to the solidification of its strata; the thickness of which, like the depth of the soil, varies from a few feet to a few inches. Shale occurs as amongst most limestones; and, in some places so intimately blended with the latter, as to cause it to fall to pieces on exposure to the atmosphere. The minerals as yet noticed, in this formation, are chert or hornstone, basanite, chlorite, calcareous spar, barytes, sulphate of strontian, sulphuret of iron, and sulphuret of zinc. Genuine granite is seldom or never found.

p

r

C

p

d

a

The soils of Upper Canada are various; that which predominates, is composed of brown clay and loam, with different proportions of marl intermixed; this compound soil prevails principally in the fertile country, between the St. Lawrence and Ottawa; towards the north shore of Lake Ontario it is more

han that of in general d so much conglomee intrusion worthy of masses of limestone, i in which ind isolated r to have

rizontally, elder rock ald appear to solidifihich, like t to a few mestones; with the posure to oticed, in basanite, of stronnec. Ge-

clay and ermixed; the fer-Ottawa; is more

clayey, and extremely productive. The substratum throughout these districts is a bed of horizontal limestone, which in some places rises to the surface. The colour is of different shades of blue, interspersed with grains of white quartz. It is used for building, and is manufactured into excellent lime by an easy process of calcination; and it enriches and invigorates the soil when sprinkled over it. The limestone of Niagara differs from the foregoing in colour and quality, being grey, and not so easily ealcined into lime. The Newcastle district lying between the upper section of the Ottawa and the St. Lawrence, is a rich black mould; which also prevails throughout the East Riding of York, and on the banks of the Ouse or Grand River, and the Thames.

At Toronto the soil is fertile; but stones are scarce for common use, which is also the case in some townships bordering Lakes Erie, St. Clair, and the Detroit, thus demonstrating the alluvial nature of the territory. A light sandy soil predominates round the head of Lake Ontario.

Mineralogy.—I have already adverted to the native copper found on the banks of Lake Superior, on the Coppermine River; iron is abundant in various parts of the province, particularly at Characteville, about eight miles from Lake Erie; it is of that description which is denominated shot ore, a medium between what is called mountain and bog ore, and the metal made is of a superior quality. At the Marmora Iron Works, about thirty-two miles north of the Bay of Quinté, on the River Trent, and

which are situate on an extensive white rocky flat, bare of stones, and apparently in former times the bottom of a river, exhibiting, like many other parts of Canada, different ridges and water courses; the iron ore is rich to an excess, some specimens yielding ninety-two per cent.; it is found on the surface, requiring only to be raised up: there is abundance of the requisite materials of limestone and pine fuel in the vicinity. Magnetic oxyde, red oxyde, mountain, or lake ore, and other varieties are met with at this place. Black lead is found also at Marmora, on the shores of the Gannanoqui Lake, and in the eastern division of the colony, where it is said some silver mines are known to the Indians; small specimens of a metal like silver have been found at Marmora.

Two mineral springs flow at Scarborough, fifteen miles east of Toronto. Above the Niagara Falls is a phenomenon, termed the Burning Spring, the water of which is in a constant state of ebullition, black, warm, and emitting so large a portion of sulphuretted hydrogen gas as to light a mill, which stood at the place, the gas yielding, when concentrated in a tube, a light and beautiful flame; in winter the water loses its burning properties. At the head of Lake Ontario there are several fountains, strongly impregnated with sulphur; the latter found in substance collected into solid lumps of brimstone. The Indians speak of volcanoes in several parts of the province, particularly towards the Chippewa hunting-grounds. So far as we hear, however, they would appear to be in an incipient state; indeed the ocky flat, times the her parts rses; the ens yielde surface, bundance pine fuel te, mounet with at Marmora, and in the said some all speci-

h, fifteen a Falls is ring, the bullition, ortion of ll, which concen-; in win-

found at

At the ountains, ter found imstone. I parts of Chippewa ver, they

physical configuration and geology of Upper Canada lead to the belief that it is but of recent formation, or rather emersion from the ocean, and that at no very distant period of time, instead of a continent, there was only a succession of islands and rocks. Whether the water in the lowest depths of Lakes Superior and Ontario be salt or fresh, we cannot ascertain; for the greater density of the former may keep it always below, or there may be a communication with the fathomless abysses of the ocean.

Salt "licks" (springs) are numerous; one at Salt Fleet yielded a barrel of salt a day. Near the Moravian villages, on the River Thames, there are springs of petroleum, and a bituminous substance appears on several of the waters in the north west country: on the above named river there is a quarry of soft free stone, of a dark colour, which the Indians hew out with their axes: it will not endure the heat of fire, but is useful for building. Near the Gannano-qui lake is found a soft-soap stone, with a smooth oily surface. Gypsum is obtained in large quantities and of excellent quality on the Grand, or Ouse river. Potter's and Pipe Clay are frequent, and Yellow Ochre is occasionally met with.

CLIMATE OF THE CANADAS.—The temperature of this extensive country varies of course with the distance from the equator,—the contiguity to ranges of uncultivated mountains, &c., but as a whole, the clear blue sky, the absence of fogs, and the consequent peculiar elasticity of animal fibre, indicate the salubriousness of British North America. In the Eastern provinces or Lower Canada, the greater

severity of the winter, is owing partly to its N.E. position, and partly to the N. E. range of lofty mountains. In the more N. part of the province, the snow commences in November, but seldom continues many days on the ground before December, when the whole country is covered for several feet deep, and it does not entirely disappear before the beginning of May. The frost during this period is generally intense, with N. W. winds and clear atmosphere, during the greater part of the winter; but on a change of wind to the southward and eastward, the weather is overcast, the atmosphere becomes damp, sometimes accompanied with thick fog and snow falls, with a considerable rise in the thermometer,—which usually ranges, during the months of December, January, February, March, from 32 to 25 below zero—Fahrenheit. 1790, Mercury froze at Quebec. It is often 60 Fahrenheit below the freezing point-20. is the average. As an experiment, bomb-shells were nearly filled with water of the temperature of 51 degrees below the freezing point; an iron plug was then driven into the fuse-hole by a sledge-hammer; when the water froze, the plug was forced out with a loud report, and with great velocity, to a considerable extent; a plug $2\frac{1}{2}$ oz. weight was thrown 415 yards, the elevation of the fuse axis being at 45. a plug with notched springs, permitting its expansion within the shell, was used, the shell always Rocks, particularly those of the calcareous, schistous, and sand-stone order, are often rent as if with gunpowder, by the expansive force of intense

its N.E. from the state of lofty concerning the state of lofty con

efore the period is clear atwinter;

ind easthere beth thick e in the

ring the ry, and leit. In

often 60 is the e nearly grees be-

n driven then the a loud

iderable 5 yards,

When expanalways careous,

ent as if intense

frost. During the cold frosty nights, the woods creak, as if 10,000 bucherons were at them with their hatchets.

As the winter comes on, one snow storm succeeds another till the face of the whole country is changed, — every particle of ground is covered, the trees alone remaining visible,—and even the mighty river St. Lawrence is arrested in its course; everywhere, in fact, the chilling influence of winter is felt, and every precaution is taken by man, to resist its benumbing effects. All the feathered tribes take the alarm—even the hardy crow retreats—and few quadrupeds are to be seen: some, like the bear, remaining in a torpid state; and others, like the bare, changing their colour to pure white, and thus with difficulty to be discerned amid the snow.

 From Quebec to Montreal, the St. Lawrence ceases to be navigable, and serves as a road for the sleighs and carrioles. The carriole varies in shape according to the fancy of the owner; sometimes like that of a phaeton, or gig, or a chariot, or family coach: the body is placed on what are called runners, which resemble in form the irons of a pair of skaits, rising up in front in the same manner and for the same purposes. The high runners are about eighteen inches; but generally the carriole is about twelve inches above the snow, over which it glides with great ease, on a level surface, without sinking deep: but when cahots (from cahoter, to jolt), a word which denotes narrow ridges with deep furrows, are formed in the snow, the motion is like rowing in a boat against a head sea, producing a sensation, until one

is accustomed to it, somewhat like sea-sickness. The carriole is often mounted with silver, and ornamented with expensive furs. The traineaux, burline, cutter and sleigh are all varieties of the carriole. Instead of the variety which a Canadian summer presents, by enabling the traveller to trace the course of noble rivers—to contemplate the fall of mighty cataracts —the gaiety and liveliness of the busy hum of .ommerce in the passing vessels on the moving waters —the fine tints of the forests, and the auburn tinge of the ripening corn—the whistle of the ploughboy, and the lowing of the tended kine-nothing is now to be seen but one continued solid plain; no rivers, no ships, no animals—all one uniform, unbroken plain of snow, the average depth of which, unless where accumulated by snow-storms or drifts, is about 30 inches.

The dress of the Canadian now undergoes a complete change; the hat and bonnet rouge are thrown aside, and fur caps, fur cloaks, fur gloves, are put in requisition, with worsted hose over as well as under his boots: those who take exercise on foot use snow shoes, or mocassins, which are made of a kind of network, fixed on a frame, and shaped like a boy's paper kite, about two feet long, and 18 inches broad; these cover so much of the surface of the snow that the wearer sinks but a very few inches, even when the snow is softest.

While the severity of the season is thus guarded against by the Canadians when out of doors, their habitations are also secured against the destructive power of intense cold. The walls of the houses

are usually plastered* on the outside, to preserve the stones from moisture, which, if acted on by the frost, is liable to split them; and the apartments are heated with stoves, which keep the temperature at a higher and more uniform rate than our English fire-places do.

And here it may be observed, that the result of intense cold (such as is felt in Canada) is, if not guarded against, similar to that of intense heat; with this difference, that it is easier to guard against the effects of the one in N. America than of the other in India. A cold iron during a Canadian winter, when tightly grasped, blisters and burns with nearly equal facility as a hot iron. The principle, in both instances, is alike—in the former, the caloric or vital heat of the body passes so rapidly from the hand into the cold iron, as to destroy the continuous and organic structure of the part; in the latter, the caloric passes so rapidly from the hot iron into the hand, as to produce the same effect: heat, in both cases, being the cause; its passing into the body from the iron, or into the iron from the body, being equally injurious to vitality. From a similar cause the incautious traveller, in Canada, is burnt in the face by a very cold wind, with the same sensations as when he is exposed to the blast of an eastern sirocco. Milton thus alludes to the effects of cold in his description of the abode of Satan

ess. The amented e, cutter istead of ents, by of noble attracts of om-

ploughnothing un; no m, unwhich.

r drifts,

waters

rn tinge

a comthrown are put well as on foot de of a ed like

and 18 surface ry few

uarded , their ructive houses

^{*} It has been found difficult to get plaster to adhere, particularly if exposed to the casterly wind; but by mixing a couple of pounds of Muscovado sugar with a bushel of lime, a hard and durable rough casting is produced.

and his compeers: after adverting to Styx he says-

"Beyond this flood, a frozen continent
Lies, dark and wild, beat with perpetual storms
Of whirlwind and dire hail, which, on firm land
Thaws not, but gathers heap, and ruin seems
Of ancient pile: all else deep snow and ice;
A gulf profound as that Serbonian bog
Betwixt Damiata and Mount Casius old,
Where armies whole have sunk: the parching air
Burns frore, (frozen) and cold performs the effect of fire."*
PARADISE LOST, Pook ii.

We also find in Virgil Georg. I. 93-

Boreæ penetrabile frigus adurat.

The term frost-bitten denotes the effect produced by extreme cold, accompanied by a sharp biting wind. In such weather, persons are liable to have the nose, toes, fingers, ears, or those parts where the circulation of the blood is scanty and slow, frost-bitten, without being made aware of the change by their own sensations; and it not unfrequently happens that they are first informed of their misfortune by a passing stranger, who observes the nose for instance, becoming quite white, while the rest of the face is very red. In such a predicament, it is at first startling to see an utter stranger running up to you with a handful of snow, calling out "your nose, sir: your nose is frost-bitten;" and, without further

^{*} Dogs become mad at Quebec in December and January when the cold is greatest. Extreme cold and extreme heat being equally favourable to the propagation of hydrophobia.

f fire.''*

Book ii.

he

wind.
nose,
rculabitten,
their
ppens
by a
or inof the
is at
up to
nose,
arther

inuary

e heat

bia.

ceremony, rubs without mercy at your proboscis—it being the first time, perhaps, that any one has ever dared to tweak and twinge that exquisitely sensitive organ—which some have considered the seat of honour. If snow be well rubbed in in due time, there is a chance of saving the most prominent feature of the face; if not, or if heat be applied, not only is the skin destroyed, but the nose, and a great part of the adjacent surface, are irrecoverably lost.

The result of the long-continued action of snow or cold on the animal frame is inevitable death, and that of the most pleasing kind;—at first a degree of languor is felt,—to this succeeds an oppressive drowsiness, which, if indulged in, is surely fatalthe sufferer passing, without motion or pain, from the slumber of life into the cold sleep of death, leaving the countenance as calm and placid as if the pulse of existence still vibrated through the frame, while voluntary muscular power was suspended, under the delightful enjoyment of sound repose. Those who feel the pleasurable moments which intervene between the states of consciousness and unconsciousness on approaching sleep,—when indistinct visions and indescribable emotions are experienced by the guileless, may readily conceive the exquisite mode in which the soporific influence of frost softens the iron grasp of the grim tyrant. It is probable that the death from inhaling the vapour of burning charcoal, is somewhat similar to this. It must not, however, be supposed that the severity of the winter is any obstacle to out-door amusements,

though it stops the navigation of the rivers and the cultivation of the soil; on the contrary, winter in Canada is the season of joy and pleasure: the cares of business are laid aside, and all classes and ranks indulge in a general carnival, as some amends for the toil undergone during the summer months. The sleigh or carriole of the humble habitan, or proud seigneur, is got ready all over the country—riding abroad on business or pleasure commences—visiting is in active play between friends, neighbours, and relatives—regular city and town balls, and irregular pic-nic country parties, where each guest brings his dish, are quite the rage; and, after dining, dancing, and supping, and dancing again, the wintry morning dawn is ushered in, while the festive glee is yet at its height, and a violent snow-storm often blockades the picnickers, until broad daylight enables them to carriole towards home—over the ice-bound rivers and waves of snow, in all the enjoyments of which the lightest hearted beings can be susceptible-considering the hardships and inconveniencies of the moment, as a zest to the more staid and fashionable routes of Quebec or Montreal.

Travelling over frozen rivers or lakes is, however, not unattended with real danger; the sleigh, its horses and passengers, being not unfrequently instantly engulphed, and sucked beneath the ice; there being no warning of the danger until the horses sink, dragging the carriole and its inmates after them. Fortunately, the weak or thin places are in general of no great extent; and when the horses are found to be sinking, the passengers in-

nd the ter in cares ranks or the The proud riding siting , and gular gs his icing, rning at its kades em to s and h the -conf the nable ever,), its ly inice;

the nates blaces in the rs in-

stantly leap out on the strong ice, seize the ropes, which, with a running noose, are placed ready for such an emergency on every sleigh horse's neck, and, by sheer pulling, the animal is strangled in order to save his life! This is absolutely a fact. If the horse be allowed to kick and struggle, it only serves to injure and sink him: as soon, however, as the noose is drawn tight, his breathing is momentarily ehecked, strangulation takes place, the animal becomes motionless, rises to the surface, floats on one side, and is then drawn out on the strong ice, when the noose being loosened, respiration re-commences. and the horse is on his feet carrioling away again in a few minutes as briskly as ever. This singular and almost incredible operation has been known to be performed two or three times a day on the same horse; and the Americans say, that like Irishmen, the animals are so used to being hanged that they think nothing of it. Often, however, horses, sleigh or carriole, and passengers, are in a moment sunk, and swept beneath the ice. 'The traveller on the frozen rivers, but more especially on the frozen lakes, incurs also great danger from the large rifts or openings which run from one side of the lake to the other, from one to six feet broad, causing, at some distance from the erack, a shelving up of the ice to the height of several feet, in proportion to the breadth of the fissure. The sleigh drivers, when they see no other mode of passing, or of escape, make the horses endeavour to leap the chink at full gallop, with the sleigh behind them, at the imminent risk of being engulphed in the lake.

A snow-storm is another source of danger to the American traveller; and there is, indeed, something truly awful and terrific in a snow-storm on land, as well in as a hurricane at sea, with this disadvantage attending the traveller on terra firma, that he has no land-marks, supplying the place of the mariner's compass, to guide him in his trackless path, while the intellects become rapidly bewildered, memory fails, and a road often travelled, and formerly well known, is utterly lost in the remembrance of the unfortunate traveller. While the heavy fall of snow is taking place, it is accompanied by a violent gale of wind, which drifts the light snow along with great velocity, forming in its progress innumerable eddies and turnings according to the inequalities of the surface, and raising as it were light clouds from the earth, which obscure and confuse every thing. This drift, which the Canadians call La Poudre, consists of minute but intensely frozen particles of snow, which, whirled by the impetuosity of the hurricane, force their way through the smallest window or door chink, leaving large heaps of snow on the floor in a few hours, as we sometimes experience on a small scale in England. I cannot here forbear giving the following picturesque Canadian song, by Mrs. Moodie, which, while it depicts the danger of the traveller over the snow, cheers us with the feelings which welcome the parent and the husband at the cottage door, when the perils of the ice-bound flood are past:-

b

0

a

b

'Tis merry to hear at evening time,
By the blazing hearth, the sleigh-bell's chime;
And to know each bound of the steed brings nigher.
The friend for whom we have heaped the fire.
Light leap our hearts, while the listening hound
Springs forth to hail him with bark and bound.

'Tis he! and blithly the gay bells sound,
As his sleigh glides over the frozen ground;
Hark! he has passed the dark pine-wood,
And skims like a bird o'er the ice-bound flood;
Now he catches the gleam from the cabin door,
Which tells that his toilsome journey's o'er.

Our cabin is small, and coarse our cheer, But love has spread the banquet here; And childhood springs to be caressed By our well-beloved and welcome guest; With a smiling brow his tale he tells, While the urchins ring the merry sleigh-bells.

From the cedar-swamp the gaunt wolves howl, From the hollow oak loud whoops the owl, Scared by the crash of the falling tree:
But these sounds bring terror no more to me; No longer I listen with boding fear,
The sleigh-bell's distant chime to hear.

Below Quebec the St. Lawrence is not frozen over, but the navigation is impeded by the large masses of ice which are floated down the river from the upper districts, and kept in motion by the combined action of the current at the narrows opposite Quebec, and the diurnal influence of the ocean tides.

* The horses in the sleighs or carrioles have small bells hung on the harness, the sound of which is cheering to the animal as well as to his master: in a frosty night, sound is rapidly and extensively conveyed to an anxious and listening ear, and the tinkle of the distant sleigh bell may well be thought musical.

to the ething nd, as intage ias no

riner's while emory y well

snow t gale with

of the

erable alities clouds

every Il La rozen

uosity h the heaps

some-

id. I esque it de-

snow, e the when To cross the river at these times, though a dangerous enterprise, is one that is constantly performed. The period chosen is high water when the large masses of ice are almost stationary; the canoe is then launched, the people being provided with ropes, boat-hooks and paddles; when a sheet of ice is reached the passengers jump out on it, drawing the canoe after them, until they come to another opening, when they again launch their fragile conveyance, which is pushed towards another sheet of ice, and so on, the greatest dexterity being necessary to avoid being erushed to pieces, canoe and all, between two of the huge masses of ice when coming together with a violent crash.

At distant intervals, about once in ten years, the St. Lawrence is frozen across completely at Quebec, when a grand rejoicing takes place, a kind of jubilee in fact; booths are erected on the ice, sleigh races are enacted, skating, driving, &c. occur on a smooth sheet of ice, which for eight miles appears like a mirror, and the pont (as it is termed) enables the country people on the opposite side from Quebec to bring their frozen provisions &c. to market in their carrioles without the difficulty and danger of crossing the half-frozen river in their slight canoes.

As soon as the winter sets in, the farmer is obliged to house all his cattle sheep and poultry, when those destined for winter use are killed before they lose any of the fat acquired during the summer and autumn. No salt is necessary to preserve them—they are exposed to the frost for a short time, when they become as hard as ice, and in this state, after being

a dangeerformed. the large canoe is ith ropes, of ice is wing the ner openconveyet of ice, essary to between

ing togeears, the at Quekind of e, sleigh cur on a appears enables m Quemarket langer of t canoes. s obliged en those lose anv autumn. they are they be-

er being

packed in casks or boxes with snow, are preserved from the external air. At the end of four or five months they are still perfectly good, and thawed for use with cold water—warm fluid would render the provisions quite useless. Fish is also preserved in a similar manner, and it is stated may be restored to life four or five days after being immediately frozen when taken out of water. From these circumstances, housekeeping is less expensive in winter than in summer.

During the month of April, the influence of the sun on the ice and snow begins to be felt, and about the first week in May, the snow has all disappeared in the neighbourhood of Quebec; * and the ice which had been accumulating in the great lakes and rivers that pay tribute to the St. Lawrence, rushes down in vast masses and almost incredible quantities towards the ocean, which again dashes it inland with the impetuosity of the gulf tides, presenting an extraordinary and almost terrific scene: sometimes the St. Lawrence is choked up from bank to bank with masses of ice from 4 to 500 yards in diameter,—the sea-tide and land current force these on one another, and break them into small pieces, forming fantastic groups of figures, high above the surface of the river,—the effect of the wind and water on these masses may easily be imagined. The navigation of the river is not said to be completely open until they have all disappeared, which is about the second week in May; vessels attempting to get out of, or to enter

VOL. I.

^{*} The spring is three weeks earlier at Montreal, distant on the St. Lawrence about 130 miles.

the St. Lawrence while the ice is forming or disappearing, are frequently lost, by being embayed, and crushed to pieces during a severe storm, when the running rigging, and even the rudder become immoveable. It is worthy of notice, that so large a river as the St. Lawrence, in lat. 47, should be shut up with ice as early, and remain as long closed (five months) as the comparatively small river Neva, in lat. 60.

A singular meteorological phenomenon occurs in the midst of a Canadian winter, when the mercury F. is 60° below the freezing point; suddenly, in the course of a day (in January generally) it ascends 2° or 3° above the point of congelation, the weather instantly changing from the greatest degree of cold The streets are inundated to a complete thaw. with the melted snow, the roads become soft, and carrioling on the river dangerous; the thaw sometimes lasts for ten days, when intense frost again commences, producing a beautiful effect on the trees, namely, an incrustation of ice, from the smallest branch to the trunk, and which, if the sun shines upon them, produces the appearance of fairy work or enchantment.

The severest winters are generally accompanied by N. E. winds, which convey from Labrador and by the icy Pole, new supplies of snow and frost; but the prevailing winds throughout the year are westerly; in the winter, cold sharp and dry airs blow from the N. and N. W. and in the summer genial breezes come from the W. and S. W. The E. wind blows for a few days in each month, and in the spring, during April and May, for a longer period. The Aurora

Borealis, or northern lights, are extremely brilliant, andassume various forms—at one time, like gorgeous floating standards—at another as a vast crescent, changing into magnificent columns or pillars of resplendent light, which move in majestic grandeur from the horizon towards the zenith, until the whole firmament becomes splendidly irradiated—suddenly vanishing, and as suddenly reappearing under new forms and colours, and with varied brilliancy, until they entirely disappear. It is said by some, that a rustling like that of silk is heard during a fine Aurora. Mr. McGregor never heard it in Labrador. weather e of cold

But it is time to leave the consideration of hoary winter, and hasten, with the husbandman and lover of nature, to experience the delight of again beholding green sods, verdant groves, and flowing rivers. The summer commences about the middle of May, and is usually ushered in by moderate rains, and a rapid rise in the meridian heat, though the nights are still cool; but in June, July and August, the heat becomes great, and for a few days oppressive, the thermometer ranging from 80° to 95° in the shade; but the average heat during the summer seldom exceeds 75°.

A good idea of the spring of the year may be formed from the following Agricultural report for April and May, 1834—the intending emigrant will doubtless be gratified with the perusal :-

LOWER CANADA AGRICULTURAL REPORT, FOR APRIL AND MAY, 1834.

Early in April well prepared soils were in good order to receive the seed, and about the 10th or 12th wheat sowing was

or disapyed, and when the ome imce a river up with months) t. 60. occurs in mercury y, in the cends 2º

undated oft, and w some-

st again he trees. smallest

ı shines y work

npanied dor and st; but esterly: rom the es come

vs for a during Aurora

very generally commenced. The weather continuing fine to the 21st, afforded opportunity to those farmers who had done their ploughing last fall, to get in their seed in good season. From the 21st, the month of April was distinguished, as it often is, by the rapidity of its changes, from heat to cold, wet, and severe night frosts. The change was so great as to stop vegetation almost entirely. Cold changeable weather continued to the middle of May—on the night of the 14th ice was formed, and on the 15th mere was a considerable fall of snow. From the 16th to the end of the month, the weather was exceedingly favourable, and vegetation has got on with great vigour.

Farmers have not met with much interruption this spring from wet days, and consequently should now have their work in a state of great forwardness; sowing and planting ought to be completed by the 10th of June, and thus give a month's interval to having time, to prepare summer fallow on lands that require it, and always in preference to sowing oats, after the 1st of June.

The pastures should now be good, and will soon improve the condition of the cattle. Dairy produce appears to be abundant in the market, and the prices moderate.

Notwithstanding the shortness of the seasons that farmers have here to work in the fields, Canada is by no means unfavourable for farming, and in ordinary seasons, with the seed got in early, on soils well prepared, a good crop of all kinds of grain, wheat particularly, may generally be obtained. With command of labour, which continued emigration will give, the farmer has only to employ double the number of hands for the working season, while the days are long and fine, that he would have required in England for the whole year, and he may get all his work done, perhaps at not a greater expense, and the labourer will have his summer's earnings to take to the woods, (if he has a family), to commence farming on his own account, which should be the ultimate aim of all the labouring class of emigrants, if they expect to secure future independence for themselves and their families.

At this moment the country is charming; after a long and gloomy winter, the earth is again renovated—new life restored to plants—the trees dressed in leaves and blossoms—the fields

g fine to had done d season. us it often wet, and stop vegetinued to s formed, w. From ceedingly

ur.
is spring
heir work
ought to
onth's inands that
after the

improve be abun-

t farmers
leans unthe seed
l kinds of
d. With
give, the
ds for the
he would
may get
and the
e woods,
account,
3 class of
ence for

long and restored he fields in beautiful green, and all nature appears to rejoice. Though every field may not be equally luxuriant, the general appearance of the country is delightful, and ought to be perfectly satisfactory to all those engaged in agriculture, more particularly those who have performed their part well.

Cote St. Paul, May 31, 1834

WM. EVANS.

That the climate of Canada has undergone a change is shown by the mean height of the thermometer at 8 a.m., for the month of July in the following years:—1799, 66.87; 1802, 68.35; 1806, 65.96; 1809, 60.60; 1812, 62.16; 1814, 60.45, 1816, 58.65; 1818, 64.00. Since 1818 the change has been considerable, partly owing to the motion of the Magnetic Poles,* and the clearing consequent on the cultivation of the country, the effect of which is mainly

* It is supposed that the poles of the globe and the isothermal poles (which appear to approximate very near to the magnetic poles of the earth), are by no means coincident-but that on the contrary, there exist two different points within a few degrees of the poles, where the cold is greatest in both hemispheres; this connection led Dr. Brewster to suppose that if the centres of greatest cold be also precisely the centres of magnetic attraction, and if from some unknown but necessary connection they are always coincident, then we derive from the known motion of the magnetic poles, an explanation of the most remarkable revolutions that have taken place on the surface of the earth. This theory of Dr. Brewster's appears to me to be borne out by facts—by the singular change which the climates of all countries have at various times undergone, and by the great breaking up of the icy regions of the south pole which is now taking place. Dr. Brewster thinks that the cold points are at present situate about the 80th parallel of Latitude, and in the meridians of 950 East and 1000 West Longitude. The meridians of these isothermal lines he considers as lying nearly at right angles to the parallels of what may be termed the paobservable in the lengthened duration of summer, and consequent shortening of winter.

During the summer months there is a great deal of electric fluid in the atmosphere, and the vividness of the lightning and loudness of the thunder are sometimes appalling in the extreme. As a general rule, it may be observed that the prevailing winds (viz. N. E., N. W. and S. W.) have considerable influence on the temperature of the atmosphere and state of the weather. The S. W. (the most prevalent) is generally moderate, and accompanied by clear skies; the N. E. and E. bring continued rain in summer, and snow in winter; the N. W. is dry, cold and elastic, owing to the ice-bound region from which it springs. Winds from due N., S. or W. are not frequent, and the direction of the tide, which is felt for nearly 60 miles above Quebec, often causes a change in the atmospheric current.

rallels of the Meteorological Latitudes, which Dr. B. supposes to have an obliquity of direction as regards the equator, after the manner of the zodiac-ergo, the cold circle of latitude which passes through Siberia, would be the same that traverses the coldest part of Canada. It is a fact that a wide discrepancy marks the temperature of corresponding latitudes in Europe and America; the inhabited parts of the two Canadas lie between 42 and 48 of N. Latitude, and should therefore enjoy the temperature of central and southern Europe, if influenced merely by their distance from the Equator and Pole, but the tables given in various parts of this volume show that it is far otherwise; yet when we remember that the Tiber was formerly frozen annually-that snow was usual at Rome-that the Euxine sea, the Rhone and Rhine were almost every year covered with a strong sheet of ice, we may look forward to yet greater modifications of the climate of Canada,

ent deal
vidness
der are
general

winds
ble inere and
prevay clear

n sumold and thich it not fre-

felt for change

upposes
or, after
e which
ses the
repancy
Europe
lie be-

joy the merely tables otherrmerly

at the ear co-

to yet

Among the meteoric phenomena observed in Canada, I may here record that singular one, termed the 'dark days' which occurred in October, 1785, and in July, 1814. These appearances (as described in the transactions of the Quebec Literary and Horticultural Society,) consisted of a dismal pitchy darkness at noon-day, continuing about ten minutes at a time, and frequently repeated at twelve. two, three and four o'clock, the intervals being partially relieved by vast masses of clouds streaked with yellow, driving athwart the darkened sky, accompanied by sudden gusts of wind with much thunder, lightning and rain, the latter extremely black, and in 1814, mixed with ashes and black powder. In the latter instance, when the sun could be seen, it appeared of a bright red colour. Indians account for this phenomenon by ascribing it to a volcano, in Labrador; and Mr. Gagnon has placed on record that he witnessed at St. Paul's Bay, in the Saguenay country, in 1791, the flames of a vast volcano, during the month of December, accompanied by violent shocks: flames mixed with dark smoke were thrown to a great height, causing the whole atmosphere to appear one mass of fire,—which was in strange contrast with the surrounding snow. As Canada becomes cleared, and its swamps drained, the health of its inhabitants is materially benefitted, and they may be said in general to enjoy as salubrious an atmosphere as we do in England, while the heat of summer is less relaxing, and the cold of winter more bracing than at New York, or indeed any part of the United States. As regards agriculture, the lengthened winter of Lower Canada is certainly not on the whole unfavourable to the tiller of the soil. The effect of snow on the earth for a long period, is well known to be favourable; and the fall of deep snow in a country where frost prevails from five to six months, is one instance among many, of the beautiful arrangements of Providence; had it not been so, the continued action of cold on the earth would have so robbed it of its natural caloric, that the heat of several hot summers would have been required to restore the warmth necessary to the germination of plants, and the ascension of the sap in vegetables. The natural heat of the earth is about 42° Fahrenheit; but it has been ordained by the Being, who has so wonderfully adapted means to an end in every instance, that water when cooled down to 32° Fahrenheit, should be converted into snow and ice; by this means, the rivers and the land, with their myriads of fish and insects, are protected by a dense crust of ice, which is a non-conductor of heat, from the pernicious influence of that immense volume of cold atmosphere, which is continually pressing from the polar regions towards the equator. Thus, that very coating of snow, which seems so rigorous in itself, is in fact a warm garment for the earth; and as soon as the returning sun has driven back the north winds to their icy region, the latent caloric of the earth begins to be developed, the snow melts, and percolates with rapidity the stiffest soils, rendering them peculiarly friable, and adapted to the immediate labours of the husbandman; while it is a singular

Canada
to the
e earth
urable;
e frost
ustance
of Proaction
bed it

ore the ts, and natural t it has lerfully e, that

ral hot

should ns, the sh and which ous in-

sphere, regions ing of in fact

as the nds to begins colates

them lediate ngular fact, that for a month or six weeks before the visible termination of the Canadian winter, vegetation is in active process even on the surface of the earth, beneath a covering of snow several feet thick.

Montreal being a central point of Lower Canada, it will be preferable to give an idea of its climate in regard to the thermometer, barometer, winds and rain. I therefore subjoin the following extracts from Meteorological Tables for the year 1831, kept at Montreal by Dr. W. Robertson.

JANUARY.

Date.	Therm	ometer.	Baron	eter.	Inches of Rain.	Wind a Noon.
	7 A. M.	3 P. M.	7 A. M.	Р. М		
1	30	24	29.50	29.15		WSW
2	18	18	30. 5	30. 5		SW
3	15	21	30.35	30.35	.20	NE
4	26	33	30. 7	29.90	.40	N.
5 6 7 8	36	33	29,90	29.92	.15	SW
6	2	34	30.15	30.17		SW
7	25	24	30.12	30.18		W
	12	18	30.37	30.38		SW
9	8	13	30.32	30.27		N
10	-2	13	30.17	30. 7		NNE.
11	14	29	29.97	29.87	S.	ESE
12	8	8	30. 8	30.20		WNW
13	-6	6	30.45	30.42	.,	WSW
14	6	16	30.38	30.35		W
15	3	11	30.15	30. 4		N
16	17	22	30. 0	29.98		NNE
17	3	13	30. 0	29.90		WSW
18	13	30	29.68	29.63	S.	SW
19	12	16	29.47	29.46		W
20	8	6	29.79	29.99		WNW
21	15	3	30. 5	30. 0		SW
22	- 3	8	29.55	29.45	S.	NE
23	5	1	29.60	29.70	S.	WSW
24	-10	0	29.75	29.68		WsW
25	4	9	29.58	29.50		SW
26	10	22	29.50	29.48		sw
27	12	22	29.60	29.65	s.	W
28	13	20	29.97	30. 0		W by N
29	5	20	29 99	29.95		WSW
30	6	23	29.95	29.95		WSW
31	21	32	29.95	29.93		S

JULY.

Date.	Therm	ometer.	Baro	meter.	Inches of rain.	Wind at Noon.
	7 A. M.	3 P. M.	7 A. M.	3 P. M.		
1	64	83	30.25	30.20		N.
2	72	88	30.28	30.30		SSW
3	72	92	30.32	30.25		WSW
4	74	95	30.20	30.12		WSW
5 6	75	86	30.10	29.86	.20	SW
6	71	87	29.81	29.90	.20	W
7	69	88	29.97	29.97		N
8	71	92	29.96	29.90	.20	SE
9	80	ő 8	29.75	29.80	.15	WNW
10	50	65	30. 3	30. 7		WNW
11	52	75	30.27	30.25		SW
12	58	82	30,25	30.10		SW
13	60	88	30. 7	30. 0		SSW
14	65	82	29.92	29.88		SSE
15	64	68	29.87	29.82	.15	NE
16	65	76	29.86	29.80		WSW
17	62	76	29.90	29.89		wsw
18	65	70	29.85	29.60		SSE
19	66	76	29.70	29.60	.40	SW
20	65	78	29.70	29.64		SW
21	66	80	29.70	29.65		WSW
22	66	80	29.70	29.73		W
23	65	76	29.75	29.68	.10	SE
24	67	82	29.75	29.78		SSW
25	66	79	29.82	29.72	.30	SSW
26	66	74	29.75	29.70	.23	W.
27	55	76	29.85	29.95		W.
28	65	79	29.80	29.75	.25	SSE.
29	60	80	29.90	29.92		SW.
30	62	85	29.95	29.78	.10	S.
31	70	78	29.85	29.92	.5	N.

Upper Canada.—Of course, in an extent of country, lying, between 42 and 50 of north latitude, the climate is various; in the settled townships it is generally delightful, neither so cold in winter as Lower Canada, nor so hot in summer as New York; in the Newcastle district, between 44 and 45, a man may work in the woods, the whole winter, with his coat off, as in England; and the summer heat is tempered by a cool breeze, which sets in from

the S. W. about 10 a. m., and lasts generally to 3 or 4 p. m. In summer, the wind blows two-thirds of the season from the S. W., i. e. along the great lakes.

In spring and autumn, this wind brings a good deal of moisture with it. The N.W. which is the most frequent in winter, is dry, cold, and elastic; the S. E. soft, thawy, and rainy: the wind seldom blows from west or south, more rarely still from the north. Of course, changes of wind are accompanied by corresponding alternations of weather; the most sudden are to the N. W., followed by weather clear and cold for the season—almost every thunder shower clears up with this wind: the longest storms of rain, and the deepest falls of snow, are usually accompanied by easterly winds. It may be generally remarked, that the human frame, in all climates, is more sensibly affected by the quarter whence the wind blows, than by the mere height of the thermometer,—humidity with cold or heat rendering the extremes of each less endurable. table which will be found on the following page, affords a comparative view of the climate of Upper and Lower Canada throughout the year, as regards the highest, lowest, and mean tempertaure, for each month, in Upper and Lower Canada, —latitude 42. north in Upper Canada,—latitude 45. in Lower Canada.

intry, e, the it is er as ?ork;

man with heat from

Comparative View of the Climates of Upper and Lower Canada.

	TH	ERMO	THERMOMETER—FARENHEIT.	-FAR	ENHE	Ë			WEAT	WEATHER.		
	UPPE	UPPER CANADA.	.vav	TO W	LOWKE CANADA.	ADA.	UPP	UPPER CANADA.	DA.	ro.	LOWER CANADA.	ADA.
	Max.	Min.	Mean.	Max.	Min.	Mean.	Mean. Clear.	Rain or Snow.	Cloudy Clear.	Clear.	Rain or Snow.	Cloudy
							days.	days.	days.	days.	days.	davs.
January	48	-20	18-17	33	-23	11-14		.00	.6	. 23	7	*
February	20	œ	23-87	97	- 50	10-69	=	10		21	83	· 103
March	25	0	26-92		95	12-13	21	œ	. 24	25	e	63
April	83	40	29-70	81	6	48-91	23	77	4	255	က	3
May	6	40	67-32		30	07-84	55	ņ	7	533	78	4
June	97	27	77-51		22	76-31	55	30		56	C1	67
July	103	9	81-37		20	85-53	25	85	8	56	83	**
August	66	22	73-51	100	28	7-1-7	21	2	'n	91	12	61
September	35	33	64-45	8	30	59-16	24	2.	4	81	œ	10
October	ť.	58	48-	55	6.	32-24	13	œ	6.	91	2	90
November	7	10	34-53	-	13	77	Ξ	7-1	1	7		0.0
December	4	7	25-43	£	-21	11-9-	=	2	30	3	81	'n
For the year	73-8	25-72	48-37	68-25	11-75	43-1	214	68	63	256	26	53
June, July, &	99-96	57-33	77-37	99-33	58-33	77-54		31			21	
August	46-33	-4-67	46-33 4-67 22-49 38-66 -24-33	38-66	-24-33			Snow.			snow.	
		_	_					· ·	-			

The winter of Upper Canada, although even not at present severe, is becoming milder every year, as cultivation extends. It is a great error to suppose that the great Lakes, Ontario, &c. are frozen over

at any time: they are always open in the centre, frequently exhibiting a beautiful and striking phenomenon, during the inclement season. By reason of the water being warmer than the circumambient atmosphere, an evaporation resembling steam, may be observed ascending in every variety of shape, in clouds, columns and pyramids, with uncommon grandeur and magnificence, from the vast surfaces of Ontario, Erie, Huron and Superior, as if from so many boiling cauldrons.

The chain of shallow lakes which run in an east and south-easterly direction from Lake Simcoe towards the midland district, are seldom frozen more than inch thick until about Christmas, and they are again open before April.

The earth in Upper Canada is not generally frozen at a greater depth than from 12 to 18 inches, and the snow rarely lies at a greater depth than from 18 inches to two feet, unless when drifted. It is very seldom that the roads are permanently fit for the use of the sleigh or carriole, before the second week in January, and they are again broken up by the end of March: this shows the duration of sharp frosts and snow: in fact a labouring man may, if he chuses, work at all times out of doors: whereas in Lower Canada, at the more northerly stations, it would be impossible so to do.

Winter months 46-33 -4-67 22-49 38-66 -24-33 11-25

n not

ear, as

ppose

over

There are several remarkable phenomena in the climate of Upper Canada, hitherto unaccounted for —one of these is termed—

The Indian Summer, which almost uniformly commences and terminates in the month of Novem-

ber, when the weather is delightfully mild and serene with a misty hazy atmosphere, though the haze is dry and soft, appearing to rest chiefly on the horizon. In the evenings of the Indian Summer, the sun generally goes down with a crimson flush on the western heavens: the temperature is exceedingly grateful; and the feathered tribes, who, instinctively seek a southern region on the approach of the rigorous winter of the north, avail themselves of this delightful season to prosecute their journey. Accordingly at this time, the rivers and lakes of Upper Canada may be seen covered with innumerable flocks of wild fowl.

Another very extraordinary meteorological phenomenon is that which may be denominated the tertian intervals. The greatest intensity of frost is always remittent at the end of the third day, when several days of mild weather succeed; thus the extreme severity of the winter is never felt more than two or three days at a time.

Owing perhaps to the distance from the sea, and the absence of saline particles in the atmosphere, the climate is so dry, that metals rust but slightly by exposure, even on board vessels navigating lakes. Hence iron bolts are used in ship building, instead of copper.

As the country becomes more settled and cleared, the winters are less rigorous and snowy, and agues and March fevers disappear. The people think, and observation justifies the popular opinion, that when the water rises to a great height, the season is unhealthy. In 1815, the waters of Lake Ontario,

d and the effy on ommer, a flush is exwho, oroach selves urney.

l phed the ost is when se ex-

innu-

e, and e, the ey exlakes. estead

eared, agues hink, that eason tario,

which had been annually rising, rose higher than they had done for thirty years, and the season was unhealthy. In several districts, particularly in Niagara, peaches and other fruits of a warm climate arrive at great perfection. The healthiness of the climate is indicated by the roses on the cheeks of the children of the peasantry; and the general appearance of the people is very different from the sallow leaden hue of the inhabitants of the United States, or indeed of the Lower Districts of Quebec.

CHAPTER IV.

POPULATION OF THE CANADAS FROM THE EARLIEST PERIOD, AND CLASSIFICATION OF IT BY DISTRICTS AND COUNTIES, ACCORDING TO THE LATEST CENSUS.

CANADA, as well as the other portions of the American continent, was comparatively densely peopled by a dark race, termed Indians, when first discovered by Europeans; and as colonisation extended, the coloured population was destroyed by the whites; somewhat, I regret to say, after the manner that the Norway rat annihilated his less formidable com-It does not, however, fall within the scope of this work to enter into abstract disquisitions, or to offer speculative opinions as to the origin of the Aborigines of the North American continent;* suffice it here to observe, that the wars between the French and English in Canada, and the United States, hastened the destruction of the Aborigines; a very few of whom still exist in the Lower Province, while their numbers are decreasing so fast that, in a comparatively brief period, the far-famed Indian race will probably be extinct.

* From a coincidence between the usages of the N.A. Indians and Asiatic tribes, particularly the Tartars, it has been supposed that America was peopled from Asia; but the affinity in language, religion, architecture, customs, &c. between the Mexicans and Polynesian nations, is really very remarkable.

CHAPTER IV.

POPULATION OF THE CANADAS FROM THE EARLIEST PERIOD, AND CLASSIFICATION OF IT BY DISTRICTS AND COUNTIES, ACCORDING TO THE LATEST CENSUS.

CANADA, as well as the other portions of the American continent, was comparatively densely peopled by a dark race, termed Indians, when first discovered by Europeans; and as colonisation extended, the coloured population was destroyed by the whites; somewhat, I regret to say, after the manner that the Norway rat annihilated his less formidable compeer. It does not, however, fall within the scope of this work to enter into abstract disquisitions, or to offer speculative opinions as to the origin of the Aborigines of the North American continent;* suffice it here to observe, that the wars between the French and English in Canada, and the United States, hastened the destruction of the Aborigines; a very few of whom still exist in the Lower Province, while their numbers are decreasing so fast that, in a comparatively brief period, the far-famed Indian race will probably be extinct.

* From a coincidence between the usages of the N.A. Indians and Asiatic tribes, particularly the Tartars, it has been supposed that America was peopled from Asia; but the affinity in language, religion, architecture, customs, &c. between the Mexicans and Polynesian nations, is really very remarkable.

PERIOD, UNTIES,

e Ameeopled overed ed, the phites; er that

scope ons, or of the ent;*

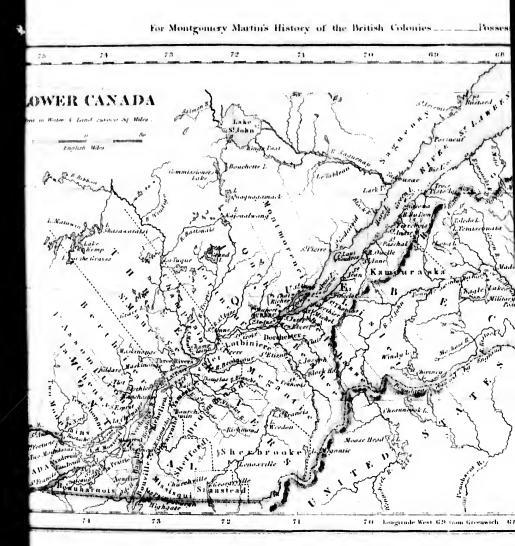
e com-

while com-

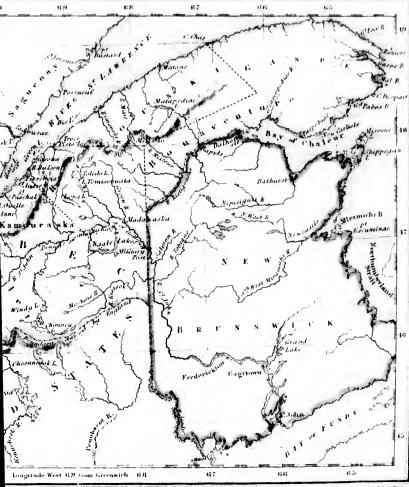
a race

States,

A. Inas been
affinity
een the
ble.



Published by 6 B.Whittaker & C. he Maria Lan London 1836.



Prewn & Engraved by A&C Walter

A C. Ne Maria Lan London 1836.

SI

The earliest European census of Lower Canada took place in 1622, when Quebec, then a small village, did not contain more than 50 persons. A general capitation took place in 1676, at which time there were 8415 inhabitants. The rapid increase of late vears, is evidently the effect of emigration from Europe.

Several interesting particulars are given in the census of Lower Canada for 1831; in the present case I give the following brief abstract:-

Quebec District contains 13 counties, viz. Beauce, population, 11900; area in square miles; 1007. Bellechasse, p. 13,529; sq. m. 1775. Dorchester, p. 11,946; sq. m. 348. Islet, p. 15,518; sq. m. 3044. Kamouraska, p. 14,557; sq. m. 4320. Lotbiniere, p. 9151; sq. m. 735. Magantic, p. 2283; sq. m. 1465. Montmorenci, p. 3743; sq. m. 7396. Orleans, p. 4349; sq. m. 69. Portneuf, p. 12,350; sq. m. 8640. Quebec, p. 36,173; sq. m. 14,240, Rimouski, p. 10,061; sq. m. 8840. Saguenay, p. 8385; sq, m. 75,090. Total p. 151,985; sq. m. 127,949.

Montreal District contains 19 counties, as follows:—Acadie, p. 11,419; sq. m. 250. Beauharnois, p. 16,857; sq. m. 717. Berthier, p. 20,225; sq. m. 8410. Chambly, p. 15,483; sq. m. 211. La Chenaye, p. 9461; sq. m. 299. La Prairie, p. 18,497; sq. m. 238. L'Assomption, p. 12,767; sq. m. 5008. Missisqui, p. S801; sq. m. 360. Montreal, p. 43,773; sq. m. 197. Ottawa, p. 4786; sq. m 31,669. Richelieu, p. 16,149; sq. m. 373. Rouville, p. 18,115; sq. m. 429. St. Hyacinthe. p. 15,366; sq. m. 477. Shefford, p. 5687; sq. m. VOL. 1.

749. Terrebonne, p. 16,625; sq. m. 3169. Two Mountains, p. 20,905; sq. m. 1086. Vaudreuil, p. 13,111; sq. m. 330. Vercheres, p. 12,319; sq. m. 198. Stanstead, p. 10,306; sq. m. 632. Total pop. 290,050: sq. m. 54,082.

Three Rivers District contains six counties:—Champlain, p. 6991; sq. m. 783. Drummond, p. 3566; sq. m. 1674. Nicolet, p. 12,504; sq. m. 487. St. Maurice, p. 16,909; sq. m. 9810. Sherbrooke, p. 7104; sq. m. 2786. Yamaska, p. 9496; sq. m. 283. Total pop. 56,570; sq. m. 15,823.

The character of the Canadians partakes of the source whence they spring—if of French descent, levity and servility give place to easiness, or rather mildness of manner, combined with a manly but yet respectful freedom of deportment: the descendants of the English lose the rusticity and boorishness of their ancestors; and with abundance of the necessaries of life, and leisure for the improvement of their minds, the natural saturnine character of the British is relieved with a pleasing buoyancy of spirits, and enthusiasm of action.

The offspring of the original French inhabitants, forming seven-eighths of the population, deserve a few special remarks as to their habits and manners. The mass of the people are proprietors of land to a greater or less extent; and the equal division of property, on the demise of a parent, contributes to spread a large mass of floating industry and capital over the country. Thus possessed of the means of a comfortable existence, and freed from the dread

69. Two udreuil, p. 1319; sq. 32. Total

rummond, 4; sq. m. 10. Shermaska, p. 0; sq. m.

tes of the h descent, or rather ly but yet escendants ishness of the necestate of their he British pirits, and

nabitants, deserve a manners. land to a n of probutes to d capital means of the dread

of future want, the Canadian enjoys a life of pleasing toil, and evinces by the lightsomeness of his heart, and the hospitality and sociability of his manners, the blessings derivable from an enjoyment, on no harsh terms, of the necessaries of life.

The true Canadian, although fond of pleasure and social happiness, is rather a sedentary being, and of a staid, often sombre deportment; peculiarly attached to the locality which gave him birth; devoted to the religion in which he was educated, and sineere in his respect for those whom he considers his superiors. Although unlettered himself in the European sense of the term, the Canadian is ever ready to pay his tribute of respect to those who possess mental endowments—the more so if literary attainments be accompanied by moral worth; with a mind deeply imbued with early prejudices as to religion, country, and institutions, yet charitable to a considerable extent towards the feelings (or what he may term, the failings) of others; polite, without affectation; generous, without parade; slow to offend; quick to resent an insult, yet ready to forgive; warm, nay, enthusiastic in his friendship: in short, fulfilling with a sacred fidelity every social duty, which the obligations of society impose, the Canadian may, with all the faults and imperfections to which human nature is liable, be justly esteemed one of the finest specimens of our race, and as offering a demonstration how much the originally noble character of man is debased and depraved, by the poverty and starvation which crush to the earth, in misery

and vice, the greater part of the European community.

I should be guilty of an unpardonable omission, were I not to refer to the delightful characteristics which distinguish the fair sex among the Canadians. It is a common remark, that a man of sombre mind enjoys most keenly the society of those who are cast in a lighter mould: accordingly nature, following out her own arrangement, suits the softer sex to the other, which has indeed the shew of ruling, but in fact often submits to a pleasing despotism, and wears its silken fetters. It is thus with the Canadian ladies, who, though in appearance, only charming toys, are capable of wielding supreme controll over their sterner The beauty of a Canadian is peculiar neither English nor French, but combining the more exquisite elements of each: she possesses more of vivid emotions than ideas, and though deficient in the nervous intellect of the Scotch, she exhibits the ardour of the Italian, and the vivacious archness of the Parisian: the quick and varied impulses of her inward soul are mirrored in the piquant glance of her dark, expressive, and passionate eve, whose lambent fire is ever kindling into flame.

Women are generally good judges of character, and severe scrutinizers of their own sex: I may add, therefore, on the testimony of a lady, I believe, (if I mistake not the style, and tone of sentiment of an anonymous correspondent), who has penetrated the mysteries of female society in Canada, that the Canadian fair sex are passionately fond of finery

omission, eteristics anadians, mind eneast in a

an com-

ie other, act often ts silken es, who,

are cap-: sterner culiar—

he more more of cient in bits the

mess of of her ance of

whose

I may clieve, nent of etrated

etrated nat the finery and society; that their wit is sparkling, and in constant exercise, more satirical than sarcastic, delighting rather than wounding, but withal remarkable for a kind of good-natured maliciousness.

All who have visited the Canadas will agree with me in the remark, that society there is extremely agreeable,—freed from unnecessary forms, giving to life an air of delightful case, and to private intercourse a charming tone and colouring. Those who have had the *entrée* to the polished circles of France, and who have observed that talent finds a readier welcome there than titled inanity, may imagine what society is, even in the middle ranks of life, under the clear blue æther of Montreal.*

As in all Roman Catholic countries (and I might add, in Hindoo and other Pagan lands) the enjoyments of the people are connected with their religious ceremonies; the forms, and I would hope the essentials of religion are fulfilled on the Sabbath morn; the parish, or village chapel, is thronged with both sexes, clad in their best habiliments; but the service over, and that part of their duty to the Creator fulfilled, it is considered equally a duty to devote the remainder of the day to festivity; the enjoyment of social happiness, being considered an essential part of the weekly festival. Sunday afternoon

^{*} It is impossible to avoid observing that society is undergoing a great change in England. A man is now beginning to be valued for what is in, rather than what is on, his head, and the speculative, and almost universally cultivated doctrine of phrenology has contributed, in no slight degree, to give to mental superiority its proper station in society.

is, in fact, a season of gaiety; the parish church collects together an assemblage of relatives and friends intent on rational enjoyment; the old meet to converse on the state of the weather—the crops—the politics of the day; the young habitans to meet their sweethearts—the chevalier, on his best pacer, or driving his finest carriole—the lady, adorned in the most becoming style, palpitating with the hopes and fears of an approaching bridal day—the evening ending in cheerful feasts, to which dancing is frequently superadded. The Canadians, with all this, profess to be a pious people, and to set an extraordinary value upon the scrupulous performance of the rites of religion.

The dress of the *Habitan* (French Canadian) is peculiar, as well as his manners; it consists of a gray cloth capot, or large coat reaching to the knee, bound round the middle with a sash of scarlet, or exhibiting various bright colours, and close buttoned to the neck: the head is surmounted by the bonnet bleu, or by a light straw hat in the heat of summer, or a fur cap in the dead of winter; mocassins of sole leather complete the male peasant's usual dress. The female peasant's costume is similar to that worn in the south of France,—the mantelet, a jacket of dark, or a different coloured cloth, with a stuff petticoat, mocassins and a head dress a la Française: on Sunday, of course, the habiliments are of more varied character, and where the English girl wears one colour, the Canadian will exhibit half a dozen of the brightest hues.

Of the houses it may be sufficient to observe that

d friends
t to conops—the
neet their
r, or drivthe most
and fears
g ending
requently
rofess to
ury value

rites of

sts of a che knee, carlet, or puttoned e bonnet of sumussins of al dress. to that a jacket tuff petuncaise: of more l wears

ve that

ı dozen

there is a great similarity between those of the farmers and peasantry in Normandy, and the people of a similar grade in Canada; the story seldom more than one; the building of wood, whitewashed, extremely clean within, and the chimney in the centre of the building; a partition between the kitchen and large apartment, where the immates dwell; and the sleeping rooms at either end of the house, which is furnished with beds in abundance, home made linen of excellent texture, every necessary variety of culinary utensils, and homely, strong, and often handsome furniture.

Around the house is a garden laid out, without the formal regularity of an English horticulturist, but abounding in fruit and vegetables, the rearing of which devolves on the women of the family; whose taste is often displayed in the small patches of flowers which appear to grow wild, but really are raised for the purpose of enjoying that delicious luxury, which the rudest people seem to feel in viewing and scenting 'the lilies of the field.' The farm lies around the house; and at a greater or less distance, the river or lake furnishes an ample supply of the finny tribe for a cuisine, always abundant, often luxurious; while the rich maple yields a large store of sugar, for the preservation of their luscious summer fruits, throughout a long and dreary winter.

In fine, the people of Lower Canada possess a bold spirit of independence, and a polite dignity which makes the poorest peasant appear a gentleman; in their behaviour to strangers, the cut of a coat, or style

of an equipage does not influence their demeanour; a species of deference is paid to a superior, which neither debases the one, nor exalts the other; an inferior is not treated with rudeness because he is poor, for if they cannot relieve his poverty, they do not insult him: their bravery has been evinced on various occasions, in resisting the encroachments of the Americans, and in the cause of England; and may England never give so fine a race of people reason to repent of the confidence promptly and generously bestowed on the British nation.

The Upper Canadians are a different people from the French habitans of the Lower Province, the former being generally of British or American birth or descent.

The carliest European settlers in Upper Canada, were some French families, who settled near the banks of the Detroit and on the St. Lawrence, previous to the British acquisition of the province; after which period, the settlements of Europeans or of loyal inhabitants from the United States, began to be encouraged.

In 1806 the population was estimated at 70,718, in 1811 at 77,000; but the war with the United States tended much to check the prosperity, and with it the increase of population in the province.

According to some returns before me, the number of males and females stood in the following years thus —1821, m. 65,792, f. 56,795—total 122,587; 1828, m. 99,465, f. 89,093—t. 188,558; 1830, m. 151,081, f. 100,386—t. 251,467.

Happily, however, some more complete documents than the foregoing are in my possession, which are the only returns furnished by the Colonial Office, to the statistical department of the Board of Trade.

The Population of Upper Canada deduced from the Returns to the House of Assembly.

DISTRICTS.	1823.	1827.	1830.	1833.	Increase in 10 years.
Eastern	14879	18368	21163	22286	7407
Ottawa	2560	3133	4456	6348	3789
lohnstown	14741	16719	21961	27058	17317
Bathurst	10121	12207	20212	22286	12055
Midland	27695	30000	36322	42294	14599
Newcastle	9292	12283	16498	25560	16268
Home	16609	21295	32871	47650	38853
Gore	13157	15483	23552	31820	18677
Niagara	17552	19500	21974	24772	7220
London !	17539	18912	20180	33225	21374
Western	6952	7956	9970	11788	4836
Total	151097	176059	234865	296544	145447

The increase of European, and European descended population, during the ten years previous to 1833, was 145,447: this is exclusive of the Indian population, whose numbers, though fast diminishing, amount, according to some estimates, to 28,000. Mr. McTaggart, the engineer, collected in 1828, the following data of the Indian population throughout North America: he does not state on what authority he gives these figures, and it is difficult to place reliance on the number he mentions, namely, upwards of two millions and a half. I give his statement without further comment than the expression of a hope that it may be true, and that every

le from ce, the n birth

anour;

, which

ier; an

e he is

they do

ents of

d; and people tly and

canada, car the vrence, vince; is or of

gan to

O,718,
Juited
, and
vince.
unber
s thus

1828, ,081, effort will be made by the Europeans, to preserve from further destruction, so fine a race as the North American Indians, of whom I regret my limits forbid my giving a historical account.

The following will shew the increase of male and female population separately at two periods, and the extent of land occupied and cultivated in 1832:

British Possessions.—Natives.—Lower Canada, 1500, Upper Canada, 28,000, New Brunswick, 12,000, Nova Scotia, 5000, Cape Breton, 4000, Prince Edwards Island, 3000, Newfoundland, 4000, Anticosti, 30, Labrador, 3650, North-west Territory, 285,000, Hunting Ground of the Hudson's Bay Company, 654,000, Esquimaux Country, 84,000. Total, 1,097,680.

Possessions of United States,—Natives.—Indiana, 124,000, Louisiana, 186,000, District of Colombia, 226,000, Michigan Territory, 23,000, Missouri Territory, 54,000, Mississippi Territory, 21,000, Northwest Territory, 62,000, Illinois Territory, 5000, in the other 18 States, 815,000.—Total, 1,516,000.*

* Some of the land in Upper Canada has been purchased by the British Government from the Indians, who receive their payments annually in clothing, ammunition, &c., and such articles as they require. Some of the recent purchases were, in October 1818. Lake Huron, 1,592,000 acres, at 1,200l. per annum; the Mississagua 648,000 acres, at 522l. per annum. In November same year, the Rice Lake of 1,861,200 acres, at 740l. per annum; in April, 1819, the Long Wood of 552,190 acres, at 600l. per annum; in February, 1820, the Mohawk purchase of 27,000 acres at 450l. per annum; being 4,680,390 acres, at an annual charge of 3,512l., which is defrayed by an appropriation of part of the amount received for fees on the grants of land to emigrants.

eserve North ts for-

de and s, and 1832 : anada,

swick, 4000, 4000,

Terriidson's

64,000.

ndiana,

ombia, ri Ter-North-

5000, ,000.* archased

ive their nd such es were, 1,200*l*.

per an-861,200

Wood of

820, the ; being h is de-ived for

White population of Upper Canada in 1823 and 1832, exclusive of King's troops, which in 1823 amounted to 1,123; accompanying these, there were of women, 102; children, 168. The number was less in 1832.

		In 1823.				In 1832.			Acres	Acres of Land.	
		, s		Ma	Males.	Fem	Females.		u u	1832.	Total
DISTRICTS.	Males	Pemale	Total.	Under 16 yrs.	Above 16 yrs.	Under 16 yrs.	Above 16 yrs.	Total.	Culti- vateu.	Unculti-	of Land.
Eastern	7707	1173	0.2841	5640	5002	5208	2005	217.65	66435	341960	108305
Ottawa	7	1031	2500	546	366	205	952	5203	1277.5	60106	103184
Bathurst	5275	4810	10121	4073	5353	1073	1637	19636*	41996	31,154.3	358299
Johnstown .	7885	6856	14741	6280	6645	5671	5703	24260	69534	29761	50506
Midland	14788	12007	27003	9419	10373	801	51.3	12	154935	432055	586991
Newcastle .	4088	4304	9203	557	0.15	2015	1027	8116	736235	316220	1112155
Home	8591	2018	16600	1080	11350	6816	6914	40050	115053	#8000 s	663291
Gore	6838	6316	13157	7421	8058	6876	6310	55488	130521	カケショウサ	551909
Niagara.	0158	8125	17652	6362	6:112	5708	57.00	24181	106324	352913	459237
London .	881:1	27.08	17539	2022	7553	1351	6320	288.81	104205	180306	584601
Western	3749	3203	6952	2819	5850	27.02	2256	10627	29651	184819	214470
Total .	79233	70931	150109	63041	66962	58012	58097	276953	1639965	3511162	517,2127

* Darlington, Levant, and Horton, not included, and amounting to 790 souls.

In consequence of the increasing interest felt in England regarding everything relating to the Canadas, and especially the upper province, where so many persons have now near relatives and friends, and also on account of the field for emigration which those colonies present, I think a more detailed view of the statistics, &c. of each district or country will be acceptable to my readers. I begin, therefore, with the eastern district, which lies along the St. Lawrence, as the traveller proceeds from Montreal towards Lake Ontario. The following return regarding the district in question, was printed by the House of Assembly in 1833.

The Eastern district is formed into three counties. and these again are subdivided into 12 townships; viz. in Glengarry County:-Lancaster, pop. 2230, amount of property rateable, 28,749l.; Charlottenburgh, p. 4576; prop. 58,619. Kenyon, p. 1573; prop. 14,645l. Lochiel, p. 2152; prop. 26,129.— Total p. 10,531; prop. 128,132l. Stormont County: -Cornwall Town, p. 1047; Ditto Township and Roxborough, p. 3539; prop. 60,925l. Finch, p. 413; prop. 4159l. Osnabruck, p. 2313; prop. 30,868l.—Total pop. 7312; prop. 95,962l. Dundas County:—Williamsburgh, p. 1586; prop. 25,8871. Matilda, p. 1448; prop. 17,237l. Mountain, p. 707; prop. 6708l. Winchester, p. 181; prop. 1345l. Total pop. 3922; prop. 51,1771. The district commences at the boundary lines separating Upper and Lower Canada, and runs along the St. Lawrence, with part of Lake St. Francis (an expansion of the

felt in

the Ca-

here so

friends,

gration

ore de-

trict or

begin,

s along

s from

ing reprinted

unties,

ships;

2230,

lotten-

1573:

29.---

ounty:

p and

ch, p.

prop.

undas

887l.

707;

345l.

com-

rand

ence,

f the

St. Lawrence), and the Long Sault rapid * in front, until it reaches the adjoining district of Johnstown; inland it is bounded by the Ottawa district. A range of elevated table land commences at Lochiel and runs diagonally to the township of Matilda, whence it passes into the adjoining district.

The soil is rich and well-watered, cultivated and fertile; some of it has been granted to discharged soldiers, a good deal to the children of New England loyalists, and the Canada Company possesses some lots in it.

* While this sheet was going to press, I received informa. tion from Canada, that the Americans contemplate an improvement, on their own side of the river, of the navigation of St. Lawrence past these rapids. The following is the communication alluded to, and it contains proof of the ever active mind of our neighbours:—"The Grass River is now navigable by steam-boats, from where it empties into St. Lawrence to within about three miles of the village of Massena. From this point, on the Grass River, there is a deep ravine of low land to within about half a mile of the head of the Long Sault Rapids; this half mile would require a deep cut, through a clay bank, of perhaps 30 or 40 feet, and probably not more than two locks would be required on the entire route, which is only about five miles from the St. Lawrence to the Grass River. The St. Lawrence is already navigated by a steamboat, on the Canada side, several miles below the point where this proposed canal will enter the St. Lawrence; and the legislature of Upper Canada made an appropriation last winter, for a canal round the Long Sault Rapids, which will probably cost ten times as much as the one now alluded to. This improvement would bring the entire carrying trade of the St. Lawrence through this channel, and extend facilities to the American side which can never be enjoyed by our Canada neighbours."

The district in the rear of the one just described, and bordering on the south shore of the Ottawa, from the Rideau River to the St. Lawrence, is termed the Ottawa district; its statistics are as follow:—

Prescott County:—Hawkesbury, E. pop. 833; (no returns of rateable property in the Ottawa district.) Hawkesbury, W. pop. 1440. Longueil, 855. Alfred, 112. Caledonia, 311, Plantagenet, 613:—Total, 4164. Russell County:—Clarence, pop. 125. Cumberland, 1161. Gloucester, 653. Osgoode, 198. Cambridge, (no return.) Russell, 37. Total, 1129.

The returns for the Ottawa are not complete; it is, however, but thinly settled; the lands are good, but low and marshy; along the Rideau Canal cultivation is progressing, and as civilization increases, those very lands which are now considered useless, marshy soils, will become the most fertile sections of the country.

The district which follows in the official documents is Johnstown, which lies along the St. Lawrence to the westward of the Ottawa and Eastern districts, and through the centre of which the Rideau canal passes.

The only returns I have been able to obtain are as follow:—

Leeds County:—Burgess, pop. 304. Grosby, N. 185. Ritley, 1071. Yonge, 2894. Leeds and Lansdowne rear, 842. Elizabeths Town, 4350. Bastard, 1825. Grosby, S. 554. Leeds and Lansdown Front, 1025. Elmsley, 1070.—Total, 14,129.

lescribed,
Ottawa,
rence, is
s are as

op. 833; tawa dis-Longueil, ntagenet, Clarence, ter, 653. issell, 37.

aplete; it are good, anal culincreases, I useless, sections

ial docu-St. Law-Eastern hich the

btain are

rosby, N. eeds and n, 4350. id Lans-14,120. Grenville County:—Oxford, 1292. Edwardsburgh, 1584. Wolford, 1121. Gower, S. 646. Montague, 755. Gower, N. 245. Marlborough, 445. Augusta, 4091.—Total, 10,179. The total of rateable property for the two Counties, amounts to 281,090l.; Assessments, 1171/.

The soil in Johnstown is generally good, and it is advantage usly situated. The district on the north, bounded by the River Ottawa, is called Bathurst, an idea of whose progress may be formed from the following table:—

Carleton County:—Nepcan, p. 2810; prop. 20,031l. Goulburn, p. 1913; prop. 17,927l. March, p. 426; prop. 6115l. Torbolton, p. 96; prop. 1562l. Fitzroy, p. 327; prop. 6413l. M'Nab, p. 318; prop. 2751. Huntley, p. 1031; prop. 9252l. Pakenham, p. 408; prop. 3880l. Total, 7329; prop. 67,931l. Lanark County:—Beckwith, p. 2217; prop. 18,387l. Drummond, p. 2472; prop. 25,135l. Bathurst, p. 2019; prop. 19,476l. Sherbrooke, N., p. 262; prop. 2342l. Ditto, S., p. 98; prop. 1179l. Dalhousie, p. 1019; prop. 11,661l. Lanark, p. 1845; prop. 16,676l. Ramsay, p. 1775; prop. 16,470l. Total pop. 11,707; prop. 111,326l.

The townships on the Ottawa, N. W. of Bathurst district, are in great demand: lumberers now go 150 miles beyond Lake Chat; and as the Ottawa has few rapids to the northward, towards its junction with Lake Nipissing, we may command a shorter communication between Montreal and Georgiana Bay, and Lake Huron, than we now have through Lakes Ontario, Erie, and the Detroit, with the great

additional advantage of its being beyond reach of the threats of the American Government. A great part of this district is colonized by Highland and Lowland Scotchmen, whose prudent, thrifty habits admirably qualify them for emigrants.

The next division, as we proceed westward, is the long and extensive tract called the *Midland District*, whose base or southern extremity rests on the St. Lawrence and Lake Ontario, in the parallel of 44° south Latitude, while its northern boundary extends to 46.30, and is terminated on the N. E. by the Ottawa river. Its population, property, cultivated land and stock are as follow:—

Frontenac County: -Kingston Town, pop. 4196; prop. 72,877l. Ditto, Township, p. 3013; prop. 38,661l. Pittsburgh, p. 987; prop. 11,643l. Loughborough, p. 1112; prop. 13391l. Portland, p. 484; prop. 6325l. Wolf Island, p. 611; prop. 5533l. Total, p. 10,403; prop. 148,430l. Lennox and Addington Counties: - Ernestown, p. 3763; prop. 60,582l. Fredericksburgh, p. 2556; prop. 38,901l. Adolphus Town, p. 666; prop. 13,3371. Richmond, p. 1367; prop. 18,326. Camden, p. 1730; prop. 20,626l. Sheffield, p. 89; prop. 1176l. Amherst Island, p. 512; prop. 5569l. Total, p. 10,733; prop. 158,5171. Prince Edward's County: - Marysburgh, p. 1674; prop. 23702l. Hallowell, p. 3525; prop. 57,405l. Sophiasburgh, p. 2137; prop. 36,588l. Hillier, p. 1733; prop. 27,698l. Ameliasburgh, p. 1722; prop. 24,079l. Total, pop. 10,791; prop. 169,472. Hastings County: -Sidney, p. 2237; prop. 33,419l. Thurlow, p. 1511; prop. 43,867l. Raweach of the great part d Lowland admirably

yard, is the ad District, on the St. llel of 44° ary extends by the Otvated land

op. 4196; 13; prop. l. Loughid, p. 484; p. 5533/. ex and Ad-3; prop. 38,901/. ichmond,); prop. Amherst

Amherst 10,733; —Marysp. 8525; 36,588*l*. purgh, p.

; prop. 7; prop. . Rawdon, p. 409; prop. 4669l. Marmora, p. 205; prop. 3823l. Huntingdon, p. 271; prop. 3000l. Madoc, p. 205; prop. 1984l. Tyendinaga, p. 692; prop. 7806l. Hungerford, (no ret.) Total, p. 5530; prop. 98,568l.

The five districts now detailed may be considered as forming the eastern section of the province, and present generally a moderately elevated table land, declining towards its numerous water courses; the timber of the forests is large and lofty, and of every The soil, though moist and marshy in variety. many places, is extremely rich; consisting chiefly of a brown clay and yellow loam, admirably adapted to the growth of wheat and every species of grain: the rivers and lakes are extremely numerous; of the former may be mentioned as the most remarkable the Rideau, Petite Nation, Mississippi and Madawaska, which have their sources far in the interior, generally to the westward, and which fall into the Ottawa: the Gannanoqui, Raisin, Cataraqui, Napance, Salmon, Moira, and part of the Trent discharge themselves into the Bay of Quinté and the St. Lawrence: these streams, besides fertilizing the lands through which they flow, afford, many of them, con venient inland communications, and turn numerous grist, carding, fulling and saw mills.

Besides numerous lesser lakes, there are the Rideau, Gannanoqui, White, (Henderson's) Mud, Devil, Indian, Clear, Irish, Loughborough, Mississippi, Olden, Clarendon, Barrie, Stoke, Marmora, Collins, Blunder, Angus, and Ossinicon. There are many roads throughout the section; the principal one is along the St. Lawrence, between Montreal and King

ston, traversing Cornwall and Lancaster, through which a line of stage coaches run between the two provinces, every lawful day, when steam-boats cannot travel. Kingston, the maritime capital of Upper Canada, has to the westward, the fine Quinté tract, in a prosperous state of cultivation.

By-town, in Nepean, on the south bank of the Ottawa, is most picturesquely situate; as is also Kinnel Lodge, the romantic residence of the Highland chieftain, M'Nab, on the broad, bold, and abrupt shore of the Lake of Chats. Perth is a thriving village in the township of Drummond, on a branch of the Rideau, occupying a central position between the Ottawa and St. Lawrence. There are several other rising settlements, which it would be impossible for me to enumerate.

The central section of Upper Canada embraces the large 'districts of Newcastle and Home—with a frontage of 120 miles along Lake Ontario, in 44.30 Lat. and stretching back northerly to the Ottawa, Nipissing Lake, and French River in 46.30 north Latitude. The division and statistics of Newcastle are thus—

Northumberland County:—Hamilton, p. 2871; prop. 57,337l. Haldimand, p. 1857; prop. 31,067l. Cramaghe, p. 1905; prop. 25,125l. Murray, p. 1738; prop. 20,944l. Percy, p. 377; prop. 5349l. Asphodel, p. 265; prop. 3410l. Otonabee, p. 862; 11681l. Douro, p. 571; prop. 5328l. Smith, p. 753; prop. 8099l. Ennismore, p. 254; prop. 1772l. Monaghan, p. 850; prop. 10,114l. Durham County:—Hope, p. 2272; prop. 34,719l.

r, through en the two pats cannot of Upper tinté tract,

ank of the as is also the Highand abrupt riving vilbranch of etween the veral other ossible for

braces the
-with a
, in 44.30
e Ottawa,
.30 north
Newcastle

p. 2871; 31,067*l*. urray, p. p. 5349*l*. p. 862; Smith, p. t; prop. *l*. Dur-34,719*l*. Clarke, p. 919; prop. 10,761l. Darlington, p. 1098; prop. 13,741l. Mariposa, p. 208; prop. 1941l. Eldon, p. 406; prop. 2965l. Ops, p. 545; prop. 5126l. Emily, p. 1095; prop. 7704l. Cavan, p. 2173; prop. 20,769l. Total, p. 8716; prop. 97,726l.

The soil throughout this large district is generally good; and though the population is large, compared with other districts, there is yet abundance of room for more settlers. It is well watered by the Rice, Balsam, Trout, and other lakes, and by the Otanabee rivers, part of the Trent, &c. The extensive territory adjoining Newcastle, with its N. W. extremity resting on Georgiana Bay (an inlet of Lake Huron) is termed the Home District: it contains the capital of Upper Canada, Toronto (late York), and its statistics are as follow for 1834 as regards the population, and for 1832, in reference to the other parts.

York County. 1st Riding:—City of Toronto, p. 9174; prop. 95,628l. Township of York, p. 3544; prop 51,879l. Vaughan, p. 2861; prop. 27,787l. King, p. 1672; prop. 13,904l. Etobicoke, p. 1290; prop. 17,023l. Total pop. 18,541; prop. 206,221l. 2d Riding:—Township of Toronto, p. 4990, Toronto Gore, p. 183; rateable property in the two latter Townships, 50,257l. Chinguacousy, p. 2728; prop. 22,562l. Caledon, p. 1233; prop. 9483. Albion, p. 1050; prop. 9587l. Total pop. 9624; prop. 91,889l. 3d Riding:—Markham, p. 4436, prop. 54,572l. Whitby, p. 3212; prop. 27,131l. Scarborough, p. 1897; prop. 18,120l. Pickering, p.

1807; prop. 20,858. Total, pop. 11,353; prop. 120,681*l.* 4th Riding:—Whitchurch, p. 2732; prop. 29,329l. Uxbridge Reach (no returns). East Guillimbury, p. 1389; prop. 18,8871. N. Guillimbury, p. 467; prop. 4097l. Brock, p. 1032; prop. 7528l. Georgina, p. 855; prop. 3540l. Scott (no returns.) Total pop. 8207; prop. 63,381l. Simcoe County:-Tecomseh, p. 1389; prop. 9945l. W. Guillimbury, p. 1293; prop. 13,394l. Mono, p. 1208; prop. 3021. Oro, p. 881; prop. 1924l. Adjala, p. 787; prop. Medante, p. 448; prop. 479l. Thorah, p. 431; prop. 3860l. Innisfil, p. 406; prop. 596l. Tiny and Tay, p. 401; prop. 3110l. Vespra, p. 236; prop. 1912. Essa, p. 167. Flos, p. 90; prop. 407. Total pop. 7737; prop. 42,651l.

The central section of Upper Canada does not fall short in fertility, either of the east or west portions of the province: it is well watered, the Nottawasaga, Holland, Musketchsebé, Beaver, Talbot, and Black Rivers fall into Lake Simcoe; the Credit, Etobicoke, Humber, and Don Rivers flow into Lake Ontario. There are excellent roads throughout the section; a canal is projected through the Home District, to connect Lakes Huron and Ontario. Toronto, the capital, is rapidly improving: in 1833 its population was—

Males above 16, 2,597.—Females above 16, 2,155. Males under do. 1,404.—Females under do. 1,317.

4,001.

3,472.

In the suburbs—Macauley town, 558—from Osgoodehall, where Macauley town ends, to Farr's brewery, Lot-street, 400; from the eastward of Kingstreet to the Don Bridge, taking in all about the Windmill, 300, making a grand total of 8,731.

The next section of the province is termed the Western; it embraces the Gore, Niagara, London and Western Districts, and, circumscribed as it is by the waters of the great Lakes Ontario, Erie, and Huron, it may be considered a vast equilateral, triangular peninsula, with its base extending from Fort Eric to Cape Hurd, on Lake Huron, measuring 216 miles, and a perpendicular striking the Detroit river at Amherstburgh, of about 195 miles in length; with an almost uniformly level, or slightly undulating surface, except a few solitary eminences, and a ridge of slightly elevated table land in the Gore and Niagara districts, averaging 100 feet, and at some points approaching to 350 feet in height. The whole tract is alluvial in its formation, consisting chiefly of a stratum of black and sometimes of yellow loam, above which is found, when in a state of nature, a rich and deep vegetable mould. The substratum is a tenacious grey or blue clay, sometimes appearing at the surface, intermixed with sand. Throughout the country, there is an almost total absence of stones or gravel, within the greatest arable depth, but numerous and extensive quarries exist, which furnish abundant supplies for building, &c. forests are remarkable for the steady growth and the rich foliage of their trees: in several places immense prairies or natural meadows exist; extending for hundreds of miles, and with the vista delightfully relieved by occasional clumps of oak, white

53; prop. 732; prop. East Guilnillimbury, 20p. 7528*l*.

o returns.)
County :—
tillimbury,
rop. 3021.
37; prop.

Thorah, rop. 596l. Vespra, p. 90; 51l.

es not fall
t portions
Nottawaalbot, and
ne Credit,
into Lake
ghout the
he Home
ario. Toin 1833

6, 2,155. o. 1,317.

3,472. from Osto Farr's pine, and poplar, as if planted by man with a view to ornament. With a delicious climate stretching from 42 to 44 north Latitude, it is not to be wondered at that this section is the finest in Upper Canada. The statistics of the first, pursuing our route as before from east to west, are as follow:

Hatton County:—Flamborough, W. p. 1398; prop. 23,486l. Dumfries, p. 2936; prop. 42,514l. Nelson, p. 1809; prop. 23,250l. Waterloo, p. 2320; prop. 44,395l. Esquesing, p. 1700; prop. 21,915l. Beverly, p. 1050; prop. 13,036l. Flamborough, E. p. 712; prop. 10,056l. Grand River, p. 1967; prop. 29,277l. Erin, p. 611; prop. 6042l. Nichol, p. 134; prop. 5267l. Nasagiweya, p. 484; prop. 4926l, Trafalgar, p. 2730; prop. 33,523l. Eramosa, p. 421; prop. 5355l. Wilmot, p. 645; prop. 8681. Woolwich, p. 439; prop. 14,704l. Guelph, p. 1068; prop. 9633. Total pop. 20,424; prop. 296,060l. Wentworth County: -Ancaster, p. 2267; prop. 54,493l. Salt Fleet, p. 1769; prop. 19,914l. Glanford, p. 653; prop. 9425l. Barton, p. 1776; Binbrook, p. 335; prop. 38511. prop. 28,520l. Total pop. 6800; prop. 116,2031.

The district to the southward of Gore, and termed Niagara, from being bounded to the east by the river and cataract of that name, is one of the finest and richest tracts in the world, and most eligibly situate in a bight, as it were, between the magnificent sheets of water, Erie and Ontario: its statistics are as follow:

Lincoln County.—Niagara Town, p. 1406; prop. 31,445l. Ditto Township, p. 1717; prop. 32,079l.

stretching
be wonderer Canada.
route as
p. 1398;
b. 49,514*l*.
b, p. 2320;

ith a view

nborough, , p. 1967; l. Nichol, 84; prop. 83l. Era-45; prop.

. 21,915l.

. Guelph, 24; prop. p. 2267; . 19,914*l*. p. 1776; p. 3851*l*.

nd termed st by the the finest t eligibly magnifistatistics

6; prop. |32,079*l*. Thorold, p. 2052; prop. 26,420l. Grimsby, p. 1614; prop. 25,914l. Clinton, p. 1572; prop. Bertie, 2159; prop. 31,836l. 28.571l. ford, p. 1493; prop. 30,568l. Grantham, p. 2454; prop.38,240l. Gainsborough, p. 1252; prop. 18,068l. Louth, p. 1157; prop. 18,287l. Pelham, p. 1106; prop. 19,433l. Crowland, p. 841; prop. 13,165l. Willoughby, p. 569; prop. 11,852l. Humberstone, p. 1554; prop. 13,012l. Wainfleet, p. 842; prop. 11,516l. Gainsborough, p. 292; prop. 6643l. Claistor, p. 329; prop. 4385l. Total, p. 22,412; prop. 361,434l. Haldimand County.—Rainham, p. 340; prop. 6119. Walpole, p. 480; prop. 5347l. Haldimand, p. 421; prop. 6152l. Moulton, p. 528; prop. 4619l. Total, pop. 24,181; prop. 22,237l.

It will be perceived from the foregoing, that in this comparatively small district, the quantity of land in cultivation, and amount of rateable property, are very large in proportion to what may be observed in the other districts; there is still however a large quantity of uncultivated land in Niagara.

The scenery throughout this part of Canada is extremely picturesque. Fort George, or Niagara, is the sea port (if it may be so called) of the district;—the fort is strong, and the neat town all bustle and gaiety, owing to the frequent arrival and departure of steam boats, sloops and other vessels.

I now shew the population and extent of the large territory termed the London District:—

Norfolk County:—Charlotteville, p. 1460; prop. 22,016l. Windham, p. 930; prop. 10,833. Middleton, p. 361; Houghton, p. 141; prop. of the

two latter, 5563l. Walsingham, p. 790; prop. 9245l. Townshend, p. 1847; prop. 25,813l. Woodhouse, p. 1298; prop. 19,427l. Total, p. 6827; prop. 92,897l. Oxford County: - Oakland, p. 490; prop. 5692l. Nissouri, p. 725; prop. 7431l. Norwich, p. 1977; prop. 21,493l. Zorra, p. 1801; prop. 9780l. Blenheim, p. 916; prop. 8365l. Blandford, p. 214; prop. 845l. Oxford, East, p. 568; prop. 4411l. Dereham, N. p. 193; Dereham, S. p. 143; property in the two latter, 2757l. Burford, p. 1302; prop. 14,864l. Oxford, W. p. 1141; prop. 13,714l. Total, p. 9470; prop. 89,352l. Middlesex County: —Malahide, p. 1948; prop. 21,113*l*. Delaware, p. 212; prop. 2060l. Ekfrid, p. 406; prop. 3038l. Williams, p. 251; prop. 379l. Westminster, p. 357; prop. 18,583l. Lobo, p. 684; prop. 5789l. Bayham, 1871; prop. 20,866l. Dorchester, p. 1576; prop. —. Mosa, p. 690; prop. 5545l. Aldborough, p. 637; prop. 5433l. Caradoc, p. 550; prop. 3824l. Goderich, p. 874. Southwold, p. 2404; prop. 26,704l. London, 4152; prop. 34,325l. Yarmouth, 2676; prop. 25,524l. Dunwich, p. 564; prop. 11,417l. Biddulph, part of, p. 70. Adelaide, part of, p. 718. Total pop. 20,616; prop. 184,600l.

This immense district has the advantage of a great extent of water frontier, along the shores of Lakes Erie and Huron, besides a large portion of the Thames, and the river Ouse on Lake Erie, and Aux Sables and Maitland on Lake Huron. London, though at present small, is in the heart of a fertile country, on the banks of the fine river Thames, and will no doubt rapidly increase;—who can say but

that at some distant (may it be far distant) day, the modern Babylon may be reduced to a heap of ruins, and its celebrity and fame be revived across the Western Atlantic.

p. 92451.

odhouse,

; prop.

O; prop. Norwich,

; prop.

landford,

3; prop. . p. 143;

p. 1302 ; 13,714*l*.

County:

ware, p. 5. 3038*l*.

, p. 357;

l. Bay-

). 1576 ;

orough,

o. 3824*l*.

26,704l.

2676;

11,417*l*.

p. 718.

a great

f Lakes

of the

nd Aux

∠ondon, a fertile

es, and

say but

About the central part of the north coast of Lake Erie, the eccentric, but honest and philanthropic Colonel Talbot has founded a settlement which reflects credit on his head and heart. Ever since the year 1802, this benevolent man has persevered in opening the fine country around him to the English emigrant. The Upper Canada Company have their land in this district. The scenery around which, on the river Maitland, is more English-like than that of any other in America.

Extensive roads are now making in every direction, and the London district offers a most eligible spot for the consideration of the intending settler.

Western District Census.—Townships:—Sandwich, males 1176, females 1072. Malden, m. 685, f. 666. Colchester, m. 351, f. 316. Gosfield, m. 441, f. 350. Mersea, m. 179, f. 170. Maidstone and Rochester, m. 178, f. 148. Tilbury and Romney, m. 231, f. 161. Raleigh, m. 350, f. 341. Harwich, m. 287, f. 175. Howard, m. 444, f. 408. Oxford, m. 189, f. 163. Camden, m. 98, f. 71. Dacon, m. 163, f. 127. Zone, m. 154, f. 101. Chatham, m. 143, f. 143. Dover, m. 357, f. 318. Sombra, m. 165, f. 139. Walpole Isle, m. 38, f. 37. Moore, m. 76, f. 82. Total of inhabitants, 10,687. The total amount of rateable property, is 134,8741.

In addition to the foregoing, I have a return of the population of each parish in Upper Canada, to each of which there is a clergyman, whose fixed salary averages on the maximum 2091. and minimum 1001.; Eastern district. — Cornwall, 3900; Matilda, 1801; Osnabruck, 2468; Williamsburgh, 2003. Bathurst ditto .-- Perth, 2442; Beckwith, 2256; Richmond, 1376; March, 1604; Goulburn, Johnstown ditto. — Brockville, 4195; unknown. Prescott, 3087; Yonge, &c. 2392; Oxford, 1052. Midland ditto. - Kingston and township, 6937; Bath, Ernestown, &c. 3470; Adolphus Town, 617; Hallowell, 3313; Belleville, 2676; Murray, 1314. Newcastle ditto.—Coburg, 2420; Port Hope, 1757; Cavan, 1777; Peterborough, 652. Home ditto.— York and township, 8750; Toronto, 2752; Markham, 3411; Vaughan, 1724. Gore ditto.—Ancaster and Barton, 2027; Hamilton and Dundas, 1597; Brantford and Indians, 2756; Grand River, 987; Niagara ditto. - Niagara, 2890; Guelph, 821. Chippawa, Stamford, and Queenstown, 1532; Grimsby, 1398; St. Catherine's, 2770; Fort Eric, 2082. London ditto.-St. Thomas, 1900; Woodhouse, 1067; London, 3360; Adelaide, 457; Caradoc, unknown. Western ditto. — Amherstburg, 1228; Sandwich, 2213; Chatham, 249.

The foregoing detail will afford a more complete and accurate view of the progressive state of the colony, than pages of descriptive writing; the reader will perceive the increase of population in each district for a series of years, then its actual amount at present—the quantity of land cultivated and occupied by that population, the stock on the land, and the value of the property sunk in it.

Number of Houses, Mills, Stores, &c. in each district.

Picasure waggons.		N99-88-8N9+	
		2 2 1 2 2 2 2 2 2 2 3 2 4 4 4 4 4 4 4 4 4 4 4	851
Phaetons, glgs, &c.		20 8 5 2 1 2 3 8 5 L	35.
Storehouses.		1 3 2 6 5 5 5 7 4	90
Merchant's shops.		65866889888	ş
Mills, &c.	'MBS	5 2 2 2 2 2 2 2 2 2 2 2 2 2 2 2 2 2 2 2	0.0
	Additional pair of stones.	994911194819	156
	Mrought by water.	70441388375	310
Houses in Upper Canada.	Total of houses.	1385 232 232 1202 364 2750 800 2275 1445 1260 665	14.15.0
	Additional .ess.	52 17 17 16 10 10 10 33 33	2900
	Frame, brick or stone, 2 stories.	66 192 31 31 477 119 652 150 113	9123
	Additional fire-places.	12 12 12 13 14 15 16 16 16 16 16 16 16 16 16 16 16 16 16	900
	Brick or stone, 1 story,	36 10 269 155 324 34 34 247 3	1100
	Additional fre-places.	222 109 177 177 180 147	2011
	Frame under 2 stories.	733 65 517 1694 609 1070 845 805 969	000
	Square timber, 2 stories,	25.0 2.0 2.0 2.0 2.0 2.0 2.0 2.0 2.0 2.0 3.0 3.0 3.0 3.0 3.0 3.0 3.0 3.0 3.0 3	1
	Additional fire-places.	100 0 0 1 1 1 1 1 1 1 1 1 1 1 1 1 1 1 1	1
	Square timber, 1 story.	545 140 211 86 250 60 428 320 567 169 478	
DISTRICTS.		Eastern Otts wa Otts wa Otts wa Bathurst Midland Newcastle Gotc. Niagara	Topoli,

sburgh, ekwith, ou<mark>lburn</mark>, 4195; d, 1052. ; Bath, ; Hal-, 1314. , 1757 ; ditto .--Mark-Incaster , 1597; r, 987; 2890; 1532 ; rt Erie, Wood-

se fixed id mini-3900;

omplete
of the
e reader
ich disount at
d occu-

nd, and

7 ; Carstburg, I have given, in order to render the view complete, the preceding table of the number and description of the houses occupied in each district, the sort of houses (indicating comparative stages of wealth), and even the additional fire-places, which luxury or convenience may require; also the number of merchants' warehouses and stores, the number of different kinds of mills, and the vehicles kept for pleasure. Let those who peruse these facts remember that, the comforts and wealth thus produced within a few short years, arise from the united labours of Englishmen, Irishmen and Scotchmen, who have transplanted all the virtues of their progenitors to the forests of America, and left behind them most of the vices which disgrace their native land.

In concluding this section, I shall only add that all who have visited Upper Canada unite in their commendations of the hospitality, frankness, and industry of the farmers, and the urbanity and gentlemanly demeanour of the upper classes, whose numbers are by no means so few as might at first be supposed.

ew comand dedistrict, e stages es, which he num-.he numcles kept facts rehus prohe united otchmen, ir progeind them ve land. add that in their ess, and l gentlese num-

first be

۷

CHAPTER V.

ANIMAL AND VEGETABLE KINGDOMS, &c.—STAPLE PRODUCTS
OF THE CANADAS.

The New World, when discovered, was found to possess few animals, and those neither large nor dangerous to man. Some are peculiar to the American Continent, but it is probable that many species have become utterly extinct. I may advert briefly to a few, which however a few years more of extended colonization and civilization will utterly extirpate.

The Moose Deer is the largest wild quadruped of the continent—being in height seven feet, (exceeding a tall English horse) and weighing from 10 to 12 cwt.: the large palmated horns, the immense downcast head, a short neck and thick body, give it a savage aspect; but the animal is timid and inoffensive, even when attacked by the hunter. The upper lip, called the mouffle, is very large, broad and pendant, and the hoofs sharper and more stiff than those of the rein-deer, somewhat resembling the camel's; its nostrils are very wide, the upper jaw is without teeth, and the legs are so long, and the neck so short, that the animal cannot graze, but browses on the leaves and young shoots of trees. The male is larger than the female, the latter with-

out horns, and with shorter and lighter coloured grey hair, mixed with reddish—going eight months with young, and bringing forth from one to three at a birth. The moose, like the sheep, is easily domesticated—it is not gregarious like the other species of deer, but generally the male, the female, and one or two fawns accompany each other: the flesh is exceedingly delicate and nutricious, and the skin valuable for its softness.

There are a great variety of common deer, but the elk is now rarely met with.

The Cariboo is distinguished from the moose by having brow antlers, which are rounder than the horns of the latter, and meet near the extremities. It is not so tall as the moose, and is of such amazing swiftness as to be with difficulty caught.

The American Elk is the largest of the deer kind, and the skeleton is somewhat similar to those dug up in the bogs in Ireland; his horns are palmated like those of the moose, but consist of three divisions—1st. the brow-antlers—2nd, the middle prongs (called the fighting horns)—3rd. the horns properly so called;—he sheds them annually, when a pith is left, which soon becomes protected by a cover resembling velvet, and in eight weeks, the horns begin to grow again, and soon attain their usual size, which on a young animal of Upper Canada was thus measured: distance between the root of the horns. four inches; brow-antlers, one foot six inches; fighting horns, one foot six inches; longest horn, three feet four inches; from the tip of one horn to another, two feet six inches. The size of the elk,

to three easily doer species and one effesh is the skin

deer, but

than the cremities.
uch ama-

eer kind, hose dug palmated ree divie prongs properly a pith is over rens begin ial size, was thus e horns, inches; st horn, horn to the elk, on which the foregoing measurement was made, was from the snout to the tail, seven feet three inches; height, four feet seven inches; belly girth, five feet six inches; withers, four feet ten inches; length of the head, one foot eleven inches—of the ear, nine inches; and from the tip of one ear to the other, two feet two inches.

There are a great variety of deer, some weighing nearly 300lbs.

The Musk Ox somewhat resembles the buffalo, and is found principally in the arctic regions. Both the Musk Ox and the Bison are varieties of the domestic cow, with a rough covering of hair, and great strength and agility suited to their situation.

The B ison, which inhabits the western regions, is now seldom or never seen near the British settlements; he is shy and fearful of man, unless when wounded, when he turns on the hunters; he is in appearance somewhat like an immense bull, (weighing sometimes 2,000lbs.) of a brown colour, with two short black round horns, elevated shoulders, short and thick legs, naked stumpy tail, and the forehead, the chin, neck and dewlap, covered with long flocks of woolly hair, which give to him a savage appearance.

The Wolf somewhat resembles an immense dog, of a dirty sallow or grey colour, with a black line along the back; in weight, he has been known to exceed 90lbs. the length of the body is five feet, exclusive of the tail, which is one foot six inches; the circumference of the animal is two feet nine inches, and the fore legs, each, one foot six inches

long. He is very voracious, committing considerable depredations on the sheep-fold, and howling in concert most hideously; but the Canadian settlers and their dogs are fast exterminating the race. Wolvereens are common in the Northern territories and very powerful animals.

Bears are numerous—generally black, (except towards Labrador and Hudson's Bay) and of greater size than the European animal, having been known to weigh more than 400lbs. Although carnivorous, they are timid, unless when wounded or hungry; and in default of sheep, pigs or other flesh, they feed on nuts, berries, corn, &c. On the approach of the cold season, the bear, without making any provision for winter, retires to a hollow tree or cave, where, according to the vulgar opinion, he sustains life by sucking his paws—the fact is, Bruin sleeps through the frost and snow months, and comes forth with the return of spring, to recruit his famished strength, and get fat before the revolving solstice again sends him back to a fasting dormitory,—which is prepared with sticks and branches, overlaid with a coating of warm moss.

The bear is exceedingly strong; the largest will climb a tree like a cat, and they possess all the cunning of the fox, with a deal of the instinct of the dog: they are dexterous in catching smelt and small fish that abound in the Canadian streams,—the inmates of ant hills are frequently devoured wholesale by their arch-enemy, and the honey of bees is a temptation so irresistible, that Bruin often risks being stung to death or madness,

ng considerd howling in dian settlers g the race. In territories

ck, (except d of greater been known gh carnivoded or hunother flesh, On the apout making flow tree or opinion, he act is, Bruin onths, and precruit his e revolving ing dormi-

argest will
ess all the
instinct of
ing smelt
n streams,
ently deand the
stible, that
madness,

branches,

for the sake of gratifying his sweet tooth. The black bear will seldom or never attack man—indeed the Indians say that as soon as he hears the human voice, he scampers off, knowing full well that the armed biped is more than his match, with some villainous gunpowder. The flesh of the bear is palatable, and the ham considered a delicacy. The female is very seldom taken when with young, and it is said that gestation takes places in the winter retreat of the animal.

Fores are numerous, and equally cunning as their European brethren; their prevailing colour is a very bright red—some are jet black, others of a silvery grey, and in the polar regions, white; when hard pressed for food, the last-mentioned, it is said, will prey upon each other.

Hares are abundant, and turn white in winter as in Norway.

The Racoon somewhat resembles the fox, with head and teeth like the dog—of a brown colour, with large and greenish eyes, surrounded by a circle of black. The tail is round, bushy, tapering to the end, and annulated with several black bars: the fore-legs are shorter than the hind, both armed with sharp claws, enabling the animal to leap from tree to tree, like the squirrel, with surprising agility: it is often tamed, and the fur is preferable to that of the beaver.

Martins and Wild Cats are numerous; between the two a deadly enmity exists, the former, which resemble the weasel in appearance, often killing the latter. Porcupines, Squirrels and various small animals with fine furs, under different names, are abundant in America.

The Beaver, forming the connecting link between quadrupeds and fish, is numerous in North America. The length of this singular amphibious animal is about two feet nine inches, with very short fore feet and divided toes, while the hinder are membranous, and adapted for swimming; the body is covered with a soft glossy fur, the tail is oval, scaly, destitute of hair, and one foot long;—it has sixteen grinders, eight in each jaw, four front teeth, called incisors, of which the two upper are truncated, and excavated with a transverse angle, and the two lower transverse at the tips. With the incisors, trees of soft wood are cut down, of the diameter, it has been said, of eighteen inches—while the truncated grinders serve to break hard substances.

The instinct of these animals, which prompts them to unite in communities and live in houses of their own construction, is well known; their habitations are built in ponds, or running streams; when building in the latter, the sagacity of the beaver enables it to choose a place easily dammed, which they accomplish by cutting down wood of the requisite thickness, (about eight inches in diameter,) placing the pailing up and down the stream, connecting the stakes with mud, and finally cementing and coating the whole with a mortar made of twigs and a tenacious clay, using their tails as trowels, with all the expertness of a 'free and accepted mason.' When the dam is constructed, the beavers proceed to erect

nk between
th America.
s animal is
ort fore feet
embranous,
is covered
scaly, deshas sixteen
eeth, called
ncated, and
d the two
ne incisors,
diameter, it
le the trun-

all animals

ompts them
es of their
habitations
when buildver enables
h they ace requisite
r,) placing
necting the
nd coating
and a tenaith all the
n.' When
ed to erect

ances.

their chateau, which is generally two or three stories high, with walls of five feet thick, on which the last coating of mud plaster is not put, until the frost sets in, by which means it is frozen so hard, that the wolvereen, their great enemy, cannot break through; and the house is so constructed, that the upper floor is above the level of the highest flood, and perfectly dry in the worst of times, while a sluice is left to carry off any surplus water. * The trees which are nearest the water are chosen to furnish building materials, and cut in such a manner that when they fall, it will be into the stream, so that they may be readily floated to the spot where they are wanted. Some of the large houses have several apartments; but generally each family of beavers has its own house, though they all labour together in rearing the common edifice.

The shape of the beaver-castle is oval, and so well roofed in as to be perfectly water proof. When the beavers build in a pond, they do not form a dam, but select a situation which will admit of an open passage from the cellar on the shore or river bank, to the water under the ice, in which several breathing holes are kept always open. The winter food, consisting of poplar logs, pieces of willow

^{*} It is a remarkable circumstance that the great wild meadows, or savannahs of America, have been caused by the beaverdams which, by covering the ground with water, destroy the trees and bushes, and form reservoirs for the melted snows and autumnal rains to deposit the rich particles of the soil swept from the high lands. May not this account for the large prairies found totally destitute of trees?

alder, &c. is collected in autumn, and sunk in the water near the dwelling houses, which they generally build in places where a certain thick root grows in the water or on the margins of lakes, and of which they are particularly fond. When the community of beavers increases, either by immigration or birth, —rendering an addition to their township necessary; or when from being disturbed by the Indians, or other enemies, they deem it advisable, after consultation, to shift their dwellings—the work of cutting down the timber, and preparing the new dam commences in the middle of summer, though they wait for the setting in of the frost, before attempting to complete the work.

Such is the ingenuity of this extraordinary animal; which, it may be added, is easily tamed, and of scrupulously cleanly habits, either in its own house or in that of man, and whose instinctive sagacity is so great, that when caught, or even when perceiving the approach of an enemy, it gives a smart blow on the water with the flat part of its tail, in order to give the alarm to its companions.

The Musk Rat, or Musquash is amphibious, resembling the beaver in its habits, and is about 15 inches in length. It is said that in winter, when the ponds or rivers are entirely frozen over, the family of the musquashes build huts on the ice of sticks, rushes, and mud, keeping a hole open under the building, for the purpose of getting into the water for fish or other feod.

The Otter somewhat resembles the beaver, but its eeth are like those of the dog; it does not build like

y generally of grows in d of which community on or birth, necessary; andians, or ter consuiof cutting

dam com-

they wait

empting to

tinary anicamed, and a its own etive sagaeven when it gives a part of its panions.

panions.
ibious, resabout 15
nter, when
over, the
the ice of
open under
g into the

er, but its build like the beaver, and is said not to be an amphibious animal in the true sense of the word.

There are several other amphibious animals in E. America of which we know little or nothing; among these is the

Walkus (sea Horse or sea Cow) which has now deserted the shores of the gulph of St. Lawrence, and is only to be met with on the north coast of Labrador and about Hudsons's Bay. In shape, the walrus is somewhat like the seal, but of great size, a full grown male weighing 4,000lbs. They are gregarious, extremely attached to their young, in defence of whom, or when wounded, they will use their formidable tusks with terrible effect; but they are unable to defend themselves out of the water, and when attacked in this situation, set up a most piteous and heart-rending cry, or rather howl.

Birds.—The coldness of the climate of Lower Canada is unfavourable to an extensive variety of birds: many of the feathered tribe are birds of passage; and in general they differ little from the birds of the same name in Europe. There are varieties of the eagle, hawk, owl, crow, woodpecker, swan, goose, duck, gull, pigeon, plover, partridge, snipe, and grouse, and also of many of the smaller winged race. The plumage of the American birds is far more splendid than that of their congeners in Europe, but the latter are compensated for their want of brilliant exterior, by the rich and varied melody in which they surpass their transatlantic namesakes. Many, if not most, of the birds of Lower Canada are migratory: the wild goose, duck, teal, and such

tribes, leave Canada, during the summer, for more northerly and cooler regions; while the summer birds migrate southerly during the period of intense cold. There is good shooting in Canada; but it is purchased at an expense of great hardship, and no little danger, amidst the lakes and forests of the uncultivated country. Most of the birds are reckoned delicacies, in particular the wild pigeon, of a beautiful blue plumage, tinged with shades of green, red, and gold, and whose numbers are so great as to darken the sky for miles, when annually migrating towards the North.

In Upper Canada the native birds are numerous, and though differing in some instances, and in some respects from those of England, they are popularly known by the appellations of turkey, goose, swan, duck, brant, water hen, pheasant, partridge, quail, pigeon, eagle, hawk, raven, vulture, crow, owl, whip-poor-will, (so called from its cry) bat, swallow, robin, lark, heron, pelican, gull, snipe, plover, diver, kingfisher, black and blue birds, jay, mocking bird, woodpecker, cuckoo, sparrow, snow bird, wren, humming bird, with many others; all indicating that the emigrant need not fear being deprived in America of the company of his usual feathered warblers or water birds.

There are snakes as in England, but few of a venomous nature; many of them are exquisitely beautiful. The intelligent and patriotic traveller, Mr. N. Gould, has favoured me, among many other valuable communications, with the following observations on the rattle-snake of North America. The rattle-

the uncule reckoned
of a beaugreen, red,
reat as to
migrating
numerous,
id in some
popularly
ose, swan,
ge, quail,
ow, owl,
bat, swal-

e, plover,

mocking

ird, wren,

ndicating

prived in

ered war-

r, for more

mmer birds

itense cold.

t it is pur-

nd no little

of a veely beau-, Mr. N. valuable tions on

snakes are caught with cleft sticks by the Indians, who instantly cut off their heads before they have an opportunity of biting themselves, and afterwards use them for food. It is universally acknowledged, that cold weather weakens or destroys their poisonous qualities, and that in the spring, when they come forth from their places of torpid concealment,* they are innocuous till they have got to water; and at that time, they have so strong and peculiar an odour, as to cause sickness to those who hunt them. some parts of Ohio they are still numerous, and in a few spots of Upper Canada; but to the generality of Americans in the long settled parts, and to the Canadians, they are as rare as to Europeans. There are some persons who doubt their fascination, but others, who have paid much attention to the subject, speak positively of this power; one gentleman indeed asserted that, in a swamp, near his house, he used to kill numbers, being led there by seeing the blackbirds (a species of the starling) flying round and round in narrower circles, under the paralizing effect of their fascination: he added that, when once the attention of the snake was withdrawn by his presence from its prey, the charm was broken, and the birds flew away.

Several varieties of lizards and frogs abound; and the land crab, to be met with on the north shore of Lake Erie, has some resemblance to a lizard. Insects abound, and are of every variety of colour.

^{*} Petrified beds or nests of snakes are often found in digging canals, &c.

Mosquitoes and sand flies are troublesome in the new lands. A species of fresh water tortoise, or land turtle, is found on the shores of the lakes, and is tolerable food; seals have been seen on the island in Lake Ontario, and there are reports of a cracken, or large serpent, having been observed on the north shore of the same lake.

For fine fish, the waters of Upper Canada are unequalled: the sturgeon weighs from 75 to 100 lbs., and is capital eating; the shell-back species have been taken in Lake Ontario. The mosquenonge, rather a rare fish, weighing from 50 to 60 pounds, is preferred to our salmon. The trout of the upper lakes attains the size of 80 or 90 pounds, and resembles the salmon in colour, but is not so highly flavoured; the white fish, resembling the shad, is plentiful; the pike of Ontario weighs from three to 10 pounds; the pickerel is not so round as the pike, shorter, flatter, and deeper; there are three species of bass; the perch weighs about a pound, and is a good pan fish; among the other species are dace, chub, carp, mullet, suckers, billfish, lake herrings, and eels; the latter are not caught, I believe, beyond the Falls of Niagara, where they may be observed endeavouring to ascend the slimy and perpendicular rock, where it is over-arched by the The manner in which the fish are caught in Canada has been thus described: Those living on the borders of the numerous lakes and rivers, are provided either with a light boat, log, or what is by far the best, a bark canoe; a barbed fishing spear, with light tapering shaft, about 12 or 16 feet long, cracken. the north la are un-100 lbs.. cies have quenonge, ounds, is ie upper and reo highly shad, is three to the pike. e species and is a re dace, errings, eve, bebe obind perby the

ught in

ving on

ers, are

it is by

spear,

t long,

ne in the

e, or land

es, and is

the island

and an iron basket for holding burning pine knots, and capable of being suspended at the head of the boat, when fired. In the calm evenings after dusk, many of these lights are seen stealing out from the woody bays in the lakes, towards the best fishing grounds, and two or three canoes together, with the reflection of the red light from the clear green water on the bronzed faces of either the native Indian, or the almost as wild Backwoodsman, compose an extraordinary scene: the silence of the night is undisturbed, save by the gurgling noise of the paddles, or the sudden dash of the spear, followed by the struggles of the transfixed fish, or perhaps the characteristic "Eh," from the Indian steersman. In this manner sometime 50 or 60 fish, of three or four pounds each, are speared in the course of a night, consisting of black bass, white fish, and sometimes a noble mosque-A little practice soon enables the young settler to take an active part in this pursuit. The light seems to attract the fish, as they thickly congregate round it. But few fish are caught in this country by the fly: at some seasons, the black bass will rise to it.

VEGETABLE KINGDOM.*—The vegetation of Canada is as varied as it is beautiful; it will be sufficient, however to detail the loftier species of timber, which forms the staple produce of the colony. In the low and light sandy soil, almost every species of pine is produced, together with cedars and swamp

^{*} The necessity for brevity has compelled a curtailment of this section; but in those Colonies where the Vegetable Kingdom is an object of greater interest, the subject will be more largely treated of.

ash; the dry and more elevated land yields oak, elm, ash and birch of various kinds, as also maple, walnut, chesnut, cherry, hiccory, hazel, iron wood, thorn, &c. but the pines and firs are monarchs of the forest.

I avail myself of a description by another hand, of the beautiful family of the Coniferæ.

SPRUCES.—PINUS BALSAMEA, L.—A beautiful evergreen tree, in open situations feathered to the ground, and rising in a pyramidal shape to the height of 30 feet or more; and, on these accounts, much planted for shrubbery and park scenery in Great Britain. The famous Canada Balsam is procured from this tree; it is found in small blisters in the bark, extracted by incision, and received in a limpid state into a shell or cup. Perhaps there is not a better varnish for water-colour paintings, than that which is prepared from this liquid resin. branches of this, as well as the hemlock, are used by the Indians, and Canadian voyagers, to sleep upon. In their winter voyages, they scrape the snow into heaps with their snow-shoes, making a kind of snow wall on each side of their lair, then strewing the ground with branches, wrap themselves in their blankets; and thus sleep, when the thermometer is many degrees below zero. In this way, between two Indians, did Captain Thompson sleep, in his unsuccessful attempt to overtake Captain Franklin in his artic journey.

PINUS CANADENSIS, L.—A large tree, with beautiful foliage, in some degree resembling yew, vying in magnitude with the *Pinus Strobus*, or white

elds oak, so maple, on wood, ths of the

er hand,

beautiful
I to the
e to the
ecounts,
enery in
is problisters
ved in a
there is
gs, than
i. The
are used
p upon
ow into
of snow

beautivying white

ing the

n their neter is

etween

in his

ranklin

pine: it is an ornamental tree, coveting dry sandy soils. The leaves have the flavour of juniper-berries, and are occasionally used by the country people to make a *ptisanne*. The bark is greatly used for tanning leather, even in preference to oak bark.

PINUS NIGRA.—A middle-sized tree, tall, straight and taper; the foliage dense and dark. Large tracts of swamps are seen covered with this and other evergreens, giving them a dark dismal aspect, hence called black swamps, or blackwood lands. From the spray of this tree it extracted the essence with which that wholesome beverage, spruce beer is made; and the Indians turn to a valuable account the slender roots, for stitching the sheets of birch bark, of which their frail-looking, but invaluable canoes are made. The root is merely slit longitudinally into strips as thick as packthread, moistened, twisted, and applied: the sewing is then payed over with resin extracted from the pine-tree, or its knots, by boiling them in water.

Cinus Alba.—A tree very similar to the preceding one; but its foliage neither so dark in colour nor dense, having a blue cast; growing in drier soils. From this tree chiefly the Indians collect the gum with which they pay the seams of their bark canoes; it exudes on the surface, and at the knots and wounds, whence it is taken and melted, to free it from impurities.

PINUS RESINOSA.—A handsome tree of large growth; bark scaly, and of a reddish colour. This tree is the glory of Canada; it grows on light and sandy soils throughout the country; competing in

every respect with the yellow deals of the north of Europe.

The timber, in colour, quality, and durability, appears to be in every respect equal to the best Riga; and in one particular superior, viz., that of being more free from knots; which in some parts of the country, particularly in Scotland, gives it a preference over Baltic: there is still, however, much prejudice to overcome.

PINUS BANKSIANA.—A small tree, rather shrubby, but varying in size according to the nature of the soil.

PINUS RIGIDA.—A tree of large growth, about the size of the red pine, said to be a native, but certainly of rare occurrence in Canada; though abundant in some parts of the United States. So abundant is its resinous quality, that the knots are incorruptible, and being found in considerable quantities in groves consisting of this wood, they are collected by the Americans, piled upon a stone hearth, covered with soil and earth, and set on fire in the same manner as charcoal is made; the heat causes the tar to leave the knots, and to flow over the hearth, by a groove cut in it for the purpose. The smoke of the same fires is condensed, and collected in wooden receptacles; and thus by one process, are tar and lampblack manufactured.

PINUS SEROTINA.—Little is known of this tree; it is said by Purch to abound in the island of Anticosti.

PINUS STROBUS, L.—This tree, called in our English parks the Weymouth pine, is the most majestic of all the Canadian pines, and, with the excep-

north of

sility, apst Riga; of being ts of the preferuch pre-

shrubby, e of the

bout the certainly ndant in ndant is ruptible, in groves d by the covered he same uses the hearth, a smoke ected in pess, are

is tree; nticosti. in our ost maexception of some of this family to be found in the neighbourhood of the Columbia river, on the north-west coast of America, reported to be 250 feet high and 50 feet in circumference, towers over all the trees of the forest, being occasionally found of 150 feet in height, and 5 feet in diameter at the base. When growing in open situations, it is feathered to the ground; but, as generally found in Canadian forests, it is little more than an immense stick, with a quantity of brush at its head, in about the same proportion as the hair on the tail of an elephant. It is of this tree, that in general, the forests of all British America are composed; and it is in fact peculiar to America. It is called in commerce white pine, pellow pine, or American pine.

The age to which this tree arrives is not known; 1500 annular divisions have been counted. It has been remarked, both in the United States and Canada, that in general the largest trees of this species stand blighted or dead, as if the remains of more ancient growth, or blasted by lightning. Perhaps, as has been generally supposed, the colder the situation, the slower the growth, and the stronger and harder the timber.

LARCHES.—PINUS PENDULA LB.—A tall taper tree. The timber is straight, grained, and strong, and suited for spars of ships; but inferior to white and black spruce for that purpose, on account of its greater weight; it burns briskly, and furnishes a great sudden heat, and is, therefore, in request as fuel for steam-engines on the St. Lawrence. Some idea of the immense consumption of fire-wood by steam-

boats in America may be formed, when it is known that these boats are as numerous on their rivers, as coaches on our public roads, and that one of them of 80-horse power, consumed on its voyage from New York to Albany, (about 130 miles), in 11 hours, 22 cords of wood, each 8 foot long by 4 feet wide and 4 feet high, or 2,816 cubic feet, costing 5 dollars, or 22s. 6d. per cord. The expence, and the quantity of space required on board, have led to the use of coals; and for the last two years, large quantities of coals have been shipped to New York and Philadelphia, from the Albion coal-mines at Picton.

JUNIPERUS, L.—A small evergreen tree. It delights in a deep clay, or vegetable soil, subject to overflowings.

JUNIPERUS COMMUNIS DEPRESSA, L. — A low spreading shrub, about two feet high. Although hitherto the berries have not been used by the distiller, it is difficult to find a reason for the neglect.

JUNIPERUS SABERIA, L.—A low decumbent shrub, about six inches high. I am not aware that it is used medicinally in Cauada; the leaves are, however, occasionally made up with hog's lard, for the cure of rheumatism.

Thuya, L.—This tree looks like a species of Cypress; it grows generally in moist grounds, or clay soils, subject to overflowings, and on the sides of hills, attaining a large size in favourable situations. In the Back Lands of the Mississippi, there are immense swamps covered with this wood, than which no prospect on earth can be more gloomy. It might have been supposed that the ancients, who

is known rivers, as of them age from 11 hours, feet wide ng 5 dol., and the led to the rge quantork and

A low Although the disneglect. nt shrub, that it is re, how-

, for the

t Picton.

. It deubject to

es of Cys, or clay sides of cuations. e are imn which my. It its, who dedicated the Cypress to funereal rites, had seen these "Black Swamps;" nothing so forbidding in a vegetable shape, exists in Europe.

The timber has the lowest specific gravity of all Canadian hard wood, but the greatest durability. It is of slow growth, Michaux having counted 277 annular rings in a stem of 21 inches diameter.

Taxus, L.—A recumbent evergreen shrub, rising obliquely to the height of four or five feet. In foliage it resembles Spruce; although called 'Buis' by the Canadians, it has little resemblance to Box. The berry is very similar to the fruit of the European species, found in shady woods, and the north sides of hills.

There are several varieties of the Oak,—all good woods when cut down in the proper season, and cured sufficiently before use. I cannot help thinking, however, that the rapid decay of many timbers is owing to their being cut in summer instead of in winter, and at the *full* instead of at the dark moon.*

As regards the Canadian Oak, it is stated by Mr. Mc Taggart (the engineer who so ably distinguished himself while in the colony) that it is not so durable as that of the British, the fibre not being so compact

* Mr. Nathaniel Gould informs me, that he found in the United States, and in Canada, that the wane of the moon in the winter months was, universally considered, the best season for felling timber. The Americans contract for their ship timber, to be felled or girdled, between the 20th October and the 12th February. In fact, dry rot appears to me to be caused by the natural moisture or sap being left in the wood, and, therefore, the less there is in the tree when cut, the longer it will keep sound.

and strong; it grows in extensive groves near the banks of large lakes and rivers, sometimes found squaring to 50 feet in length, by two feet six inches, -its specific gravity greater than water; and, therefore, when floated down in rafts, it is rendered buoyant with cross-bars of pine. It is easily squared with the hatchet, and answers well for ship-building and heavy work,—will endure the seasons for about 15 years,—and does not decay in England so soon as in Canada, Another kind of timber, called the scrubby oak, is much like the British gnarly oak, difficult to work with the hatchet, but of a very durable nature. The swamp oak of Canada grows in marshy places,—is full of branches, irregular in form, and soft to work: it is extremely heavy, and when water-soaked, useful in forming wharfs and jetties in sandy bays, where there are no stones, and where piles cannot be driven.

The Birch tribe is numerous; the wood of the betula nigra is finely shaded, and susceptible of a high polish: and the sap drained in March and April, from all the varieties of birch, makes excellent vinegar; or a pleasant weak wine may be obtained by boiling and fermentation.

The American maple is a beautiful tree in all its forms; that called the birds eye, takes its name from its mottled hue; the curled maple is richly shaded in fibres, admits a high polish, and forms the ornamental work so much admired in the American packets. It is from a variety of the maple (accresaccharinum), that the celebrated maple sugar is made; the production of which, in Lover Canada,

s near the mes found eet six inater; and, s rendered ly squared p-building for about id so soon called the narly oak, a very dugrows in regular in neavy, and vharts and stones, and

ood of the otible of a darch and kes excelary be ob-

in all its
its name
is richly
forms the
American
iple (acer
sugar is
r Canada,

amounts to about 25,000 ewts. annually. is large and shadowy, with richly tinted foliage in autumn; and its timber is valuable for its strength, weight, closeness of grain, waving fibre, and susceptibility of polish. The sugar is extracted by evaporation from the sap, which it yields abundantly, when the bark and wood are wounded in spring; one tree yielding from a pint to two gallons per day. A plantation of maples is termed a suegari, and is justly considered valuable, as the sugar is rich, and pleasant to the taste, and sells from 3d. to 6d. per pound. The vegetable productions of the Upper Province are nearly akin to those of the Lower; the forest trees most prevalent are beech, maple, birch, elm, bass, ash, oak, pine, hiccory, buttermint, balsam, hazel, hemlock, cherry, cedar, cyprus, fir, poplar, sycamore (or button wood), white wood, willow and spruce.

Many other trees and vegetable productions would claim notice, did space permit; I must conclude the section with observing, that all European plants, fruits, vegetables, grain, legumes, &c. yield even in greater abundance than in the old world; sarsaparilla, ginseng, and other medicinals, are plentiful; but their virtues are as yet imperfectly known. Tobacco,* hemp, hops, may all be reared, in any quantity the mother country may require.

Tobacco was used by the Indians in Canada, when discovered by the Europeans. Cartier, in his voyage to Canada of 1535, describes, "a certain kind of herbe whereof in sum-vol. t.

STAPLE PRODUCE.—The principal productions of Canada may be partly judged of from the foregoing statements:—the colony is as yet decidedly agricultural, the principal exportable articles which do not come under that denomination, being timber and The production of timber is very great, and capable of being continued for many years: an idea may be formed of its extent from the fact, that the capital employed in the lumber (timber) establishments and saw-mills in the neighbourhood of Quebec, is £1,250,000: this sum is laid out in erecting sawmills, forming log-ponds, building craft for the transport of deals, and forming a secure riding for the ships in the strong tide-way of the St. Lawrence, while shipping the timbers. The lumber trade is of the utmost value to the poorer inhabitants, as it furnishes their only means of support during the severity of a long winter, particularly after seasons of bad crops (frequent in the lower provinces); and as it enables young men and new settlers most readily to establish themselves on the waste lands.

There are manufactories of different articles esta-

mer, they make a provision for all the year, making great account of it, and only men use of it; first they cause it to be dried in the sunne, then weare it about their neckes wrapped in a little beaste's skinne, made like a little bagge, with a hollow piece of stone or wood like a pipe; then, when they please, they make powder of it, and then put it in one of the ends of the said cornet or pipe, and laying a coal of fire upon it at the other end, sucke so long that they fill their bodies full of smoke, till that it cometh out of their mouth and nostrils, even as out of the tonnell of a chimney."—Hakluyt, iii. 224.

ductions of e foregoing dly agriculhich do not timber and great, and rs: an idea that the cablishments Quebec, is ecting sawr the transng for the Lawrence, trade is of ants, as it during the er seasons ices); and

ticles esta-

ost readily

ing great acause it to be kes wrapped, with a holthey please, the ends of pon it at the dies full of ostrils, even 224.

blished at Montreal and Quebec; soap and candles are now exported; in 1831, of soap, 81,819 lbs., and of candles, 31,811, almost entirely to the other northern colonies; and the corn and flour trade of Canada promises to be a great source of wealth to the colonists.

Horned cattle, sheep, swine, &c. multiply with astonishing rapidity, and the European breeds seem improved on being transplanted to the American continent. The quantity of fish caught in the river and gulf of St. Lawrence, and in other streams, is very great, and the consumption of this diet is considerable, in consequence of the prevalence of the Roman Catholic faith. Fish oil is becoming an extensive article of export; as are also hides and horns. The peltry or fur trade has its outlet from the N. W. territories, through Lower Canada. I hope to see ere long, tobacco, hemp, wool, wax, rape and other oils, among the staple products of this fine colony. The value of the property is thus estimated:—Annually created, 17,417,696l.; moveable, 34,413,870l.; immoveable, 26,556,358l.; Grand Total, 78,387,924l.

Lower Canada.—The census of 1831 gives the agricultural produce of the colony as follows:—Area of sq. miles, 205,963. Acres of land occupied, 3,981,793. Acres of improved land, 2,065,913. Minots of wheat, 3,404,756. Do. of peas, 984,758. Do. of oats, 3,142,274. Do. of barley, 394,795. Do. of rye, 234,529. Do. of Indian corn, 339,633. Do. of potatoes, 7,357,416. Do. of buck wheat,

106,050. Neat cattle, 389,706. Horses, 116,686. Sheep, 543,343. Hogs, 295,137. Taverns, 1035. Spirit stores, 857. Grist mills, 395. Saw do. 737. Oil do. 14. Fulling do. 97. Carding do. 90. Iron works, 103. Trip hammers, 18. Distilleries, 70. Pot and pearl ash manufactories, 489. Manufactories containing machinery, 64.


The number of ships built in the Lower Province, with their registered tonnage, is—1825, ves. 61, tons 22,636; 1826, ves. 59, tons 17,823; 1827, ves. 35. tons 7540; 1828, ves. 30, tons 7272; 1829, ves. 21, tons 5465; 1830, ves. 11, tons 3059; 1831, ves. 9, tons 3250; 1832, ves. 13, tons. 3,952.

There is a large quantity of domestic manufactures made in the colony; the looms are in number upwards of 13,000: of linen, the average quantity spun annually is 1,000,000 French ells; of flannel, nearly an equal amount; and of woollen cloth, 1,150,000 ells. I cannot ascertain how much iron is produced at the forges of St. Maurice; the quantity however is considerable, and the metal is esteemed for its flexibility and strength. The American ashes (made from the residue of any burned plant, or timber, growing at a distance from the sea shore) contain a greater proportion of real potash than those of Dantzic or Russia. In fine, it rests with England to decide, whether the Canadians are to be forced to become a manufacturing people, or remain principally agricultural, and furnish us with abundance of the necessaries of life, in return for our linens, woollens, and hardware. Instead of being , 116,686. rns, 1035. w do. 737. 90. Iron eries, 70. Ianufacto-

Province, s. 61, tons 7, ves. 35. 9, ves. 21, 31, ves. 9,

manufacn number quantity of flannel, len cloth, ich iron is e quantity esteemed can ashes nt, or timore) conhan those with Engare to be or remain ith•abunn for our of being

supplied with tobacco from the United States, and with hemp, tar, and timber from the Baltic, we certainly ought to have recourse to this colony for these productions, for reasons dictated alike by nature and sound policy.



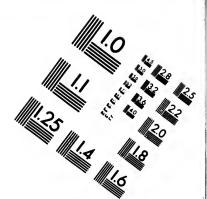
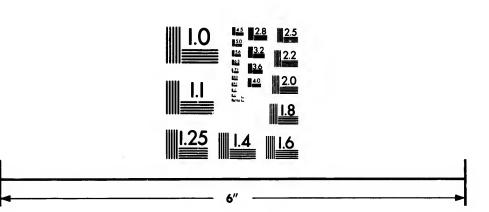



IMAGE EVALUATION TEST TARGET (MT-3)



Photographic Sciences Corporation

23 WEST MAIN STREET WEBSTER, N.Y. 14580 (716) 872-4503

STATE OF THE STATE



CHAPTER VI.

THE COMMERCE, SHIPPING, IMPORTS AND EXPORTS OF QUEBEC AND MONTREAL; VALUE OF THE TRADE, WEIGHTS AND MEASURES—MONETARY SYSTEM—BANKS, ETC.

QUEBEC and Montreal are the shipping ports of Upper as well as Lower Canada. The value of the Maritime trade is thus indicated for 1831:—Imports from Great Britain, 96,803l., from British Colonies, 838,482l., from Foreign States, 770,298l. Total, 1,705,623l. Exports to Great Britain, 987,694l., to British Colonies, 128,526l., to Foreign States, 79,292l. Total, 1,195,512l.

The maritime trade of Canada may, in fact, be estimated at upwards of three millions sterling per annum: the shipping employed in 1832 is thus shewn:

Ships Inwards—from Great Britain, 1821, Tons, 244,493. From British Colonies, 217, Tons, 26,652. From Foreign States, 18, Tons, 10,199. Total, 1056. Tons, 281,344.

Ships Outwards,—To Great Britain, 892, Tons, 254,891. To British Colonies, 201, Tons, 22,388. To Foreign States, 5, Tons, 1254. Total, 1098, Tons, 278,533.

Thus it will be observed that, there is an inward and outward tonnage, to the amount of upwards of half a million tons!

The following is a Statement of the Number of Vessels cleared out at Quebec for the following Ports in 1833, 1834, 1835:

TS OF QUEBEC VEIGHTS AND

g ports of due of the :—Imports of Colonies, 3l. Total, 987,694l., gn States,

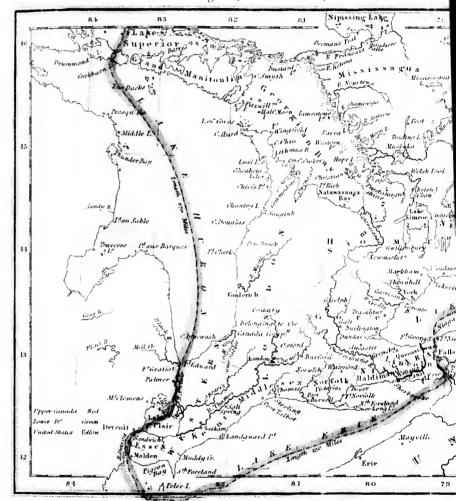
in fact, be terling per 2 is thus

ns, 244,493. om Foreign 344.

ns, 254,891. eign States,

an inward pwards of

sels cleared 1, 1835 : For Montgomery Martin's History of the British Couni



Published by G.B.Whittaker & Co. h. Marie



Drawn & Engraved by J. & C. Walker

hed by G.B. Whittaker & Co. Av. Maria Lune London 1836.

of the house was as became of attack to all the time of the time of the time.

	London,		LIVERP	LIVERPOOL.	
·	Ships.		Ships.		
1833 Oct. 25			94	30,168	
1834 — 31	111	37,723	113	40,254	
1835 26	95	32,134	140	52,184	
Loading	21	6,989	21	8,474	
C	CLYDE. CORK.		k. Du	Dublin.	
Ships	. Tons.	Ships.	Fons. Ships.	Tons.	
1833Oct. 2543.	. 17,263	3510	0,767 51	13,237	
1834 3138	.17,000	4212	2,423 41	10,382	
1835 2645	20,622	19 6	5,270 24	6,070	
Loading — 9	4,092	7 :	2,265 3	777	
Вет	FAST.	Hull. Sunderlan		ERLAND.	
Ships	. Tons.	Ships.	Tons. Ships.	Tons.	
1833 Oct. 25 31.	. 8,424	21 7	,761 23	5,795	
1834 3144	.12,211	3415	2,363 20	4,924	
1835 2639	. 11,496	341	1,738 15	3,933	
Loading — 3.	943	6 1	1,918 7	1,831	

Having now demonstrated the amount of shipping and the value of the trade at Canada, I proceed to give the principal articles of import and export for 1832, in quantity, and not according to value.

Madeira, gal. 22,327; Port. do. 79,592; Teneriffe, do. 94,227; Fayal, do. 110; Sicilian and Spanish, do. 131,718; other kinds, do. 62,376. Brandy, do. 183,613; Gin, do. 60,520; Rum, do. 1,099,578; Molasses, do. 127,143; Refined Sugar, 1,655,348.lbs. Muscovado, do. 577,961, lbs.; Coffee, 174,901. lbs; Leaf Tobacco, 125,774 lbs.; Manufactured 147,109 lbs; Tea, 983,256 lbs.; Salt, 287,436 lbs; Merchandize, paying 2½ per cent. duty, 1,327,3691.

The following enumeration of the articles (in quantities) exported from Quebec by sea, in the year ending 5 January, 1834, will indicate the importance of the Colony.

QUEBEC.—Ashes, pot, 7579. brls. Do. pearl, 5175, do. Apples, 388, do. Beef, 3909, do. Ditto, half-barrels, 481. Beef, round and Tongues, 18,887 lbs. Butter, 26,936, do. Biscuit, 2380 cwts. Flour, 59,651 brls. Fish,—Alewives, do. 657. Cod. 5617 cwts. Herrings and Mackarel, 575 brls. Ditto, 175 boxes. Shad, 118 brls. Salmon, 161 tierces. Do. 59 brls. Do. 23 half-brls.—Grain:—Wheat, 106,301 minots. Indian Meal, 476, brls. Oats, or Rye, 429, do. Flax-seed, 1345 min. Oats, 6185, do. Ditto, 1882 bags. Pease, 1748 min.-Hams and Sausages, 43 kegs. Do. 10,884 lbs. Lard, 13,020, do. Pork, 10.118 brls. Ditto, 399 half-brls. Timber,-Ash, 1394 tons. Birch and Maple, 486 do. Elm, 11,528 do. 26.125 do. Pine, 188,778 do. Broad Planks, 4804 do. tens, 89,478 pieces. Billets, 174 do. Deals, 2,083,302 do. Dealends, 69,865 do. Masts and Bowsprits, 776 no. Spars, 3104 do. Knees, 230 do. Oars, 17,973 do. Hoops, 77,990 do. Treenails, 23.756 do. Shingles, 37,100 do. Lathwood, 1946 cords. Staves, side and heading, 752,500 pieces. Do. Pipe and Puncheon, 2.939,049 do. Do. Barrel, 848,819 do. Deal-ends, 4574 do. Do. packs, 6426 packs. Handspikes, 13,028 no. Tobacco-leaf, 5890 lbs. Furs.-Beaver, 5490 skins. Bear and Cub, 264 do. Fox. 684 do. Fisher, 47 do. Lanx, 385 do Minx, 530 do. Martin, 4536 do. Muskrat, 16,848 do. Otter, 729 do. coons, 4 do. Wolverine, 16 do. Castorum, 169 lbs. Skins, 30 packs. Buffalo, 31 skins.

The Maritime Exports for the same year (1834) from Montreal, which first became a port of entry in 1831, were as follows:—

Montreal.—Ashes, pot, Canada, 14,091 brls Ditto, United States, 1334 do. Do. Pearl, Canada, 4436 do. Do. United States, 3740 do. Apples, 107 do. Biscuits, 335 do. Bones, 2000 pieces. Butter, 103 kegs. Candles, 100 boxes. Castorum, 260 lbs. Furs and Skins.—Beaver, 3811 no. Bears and Cubs, 537 do. Fishers, 249 do. Fox, 751 do. Lynx, 187 do. Martin, 8322 do. Minx, 2016 do. Musk Rat, 49,538 do. Otter, 1871 do. Racoon, 130 do. Flour, 32,218

do.

84.

do.

dυ.

rls.

Do.

ots, 345

1.--- do.

394 Oak

Bat-

eal-

do.

ails,

ves, eon,

do.

leaf,

do.

do.

Ra-Seal

34)

· in

ited

ted

as-

ars

nx,

lat,

18

brls. Grain, Wheat, 547,357 minots. Pease, 186 do. Hides, raw, 2510 no. Beef, 1441 brls. Pork, 1266 do. Oil Cake, 48,000 lbs. Oars, ash, 1899 no. Staves, W. I. 218,433 do. Do. Standard, 98,671 do. Do. Barrel, 15,644 do. Do. Foreign, 7197 do. Timber.—Ash, 123 tons. Birch, 7 do. Basswood, 3 do. Elm, 203 do. Oak, 719 do. Pine, 1092 do, Boards, 28,171 pieces. Deals, 64,788 do. Dealends, 5853 do. Planks, 782 do. Handspikes, 6020. Soap, 110 boxes. Tobacco-leaf, 14,000 lbs.

I must refer to the large edition of my "History of the British Colonies," for more ample details of the trade of both the Canadas, of which the foregoing is but a brief outline.

The progress of trade between Upper and Lower Canada may be judged of from the rapid growth of Prescott, on the St. Lawrence, in the route from Montreal to Kingston, and distant from the former 127 miles, and from the latter 62 miles. In 1815, the largest vessel employed for the transit of merchandise between Kingston and Prescott, was one schooner of only 40 tons burden. In 1833, there were 14 steamboats of different sizes, from 30 to 500 tons; and 50 schooners from 40 to 150 tons. These are employed between Prescott and the ports on Lake Ontario, besides a number from Lake Erie, whose tonnages we could not ascertain. The agister tonnages of the steamboats and schooners actount to 5,647 tons! This speaks volumes in behalf of the resources of the upper province, as well as of the industrious and enterprising spirit of its inhabitants. The number of buildings in Prescott, in 1815, was barely eight houses; in 1833 it contained nearly 300 excellent buildings, some of which are

not surpassed in size and elegance of structure by any in the province. Its population in 1815, did not exceed fifty. In 1833, it numbered fully 1,400. Such is the rapid progress of agricultural improvement in Upper Canada, that she can supply the whole population with every kind of food, without importing; while the export of her raw and manufactured materials pays for all foreign luxuries, and leaves a balance in her favour. Her exports of wheat last year were 69,948 bushels; and of wheat flour 48,509 barrels. This year her exports will nearly double those of last year. These are cheering pros-Although the yearly increase of her population, by emigration and otherwise, has, for some years past, been great, yet it has not kept pace with the increase of her trade. Since 1825 the forwarding trade at Prescott has more than doubled, every three years. From these facts we should infer that the population must be in prosperous circumstances. In 1815 the entire population of the upper province did not exceed 40,000 souls: in 1833, it exceeded 300,000; having thus, in 18 years, encreased more than seven-fold. In 1815 the business done was little more than nominal; at present it almost exceeds belief.

In reference to a topic now under discussion, I may observe that one of the most important branches of our commerce with the North American colonies is that in timber. This trade has, in our own possessions, a fixed capital employed in it to the amount of 2,150,000l. sterling, sunk in saw mills, canals, wharfs, warehouses, &c.; it enables the colonies to receive the vast immigration which has been pouring

into them from the mother country;—it provides the means of paying for the large and annually increasing quantity of British manufactures consumed in our colonies—it gives employment to nearly 300,000 tons of English shipping; it prevents us from being at the mercy of foreign countries, for an extensive supply of an article indispensable to a maritime nation, and which, previous to the creation of the Canada timber trade, gave to our rivals " exorbitant profits and the power of enforcing arbitrary rates,"*—it enables us in turn to govern the prices of foreign timber, for if colonial competition were removed, the Baltic merchants would not be slow in availing themselves of the monopoly which the destruction of the Canadian timber trade would give them; for to place the duties on the wood of each country on an equality, would be tantamount to the immediate destruction of our Colonial trade -the shipping engaged in which cannot make more than two voyages in the year, while the Baltic merchant may send his vessel four times to England in the same period—with this additional advantage, that he is not obliged to keep his ships lying idle during the winter, as is the case with the Canadian merchant,—to say nothing of the inferior cost in building, and diminished charges in navigating a Baltic as compared with a British ship, though both now enter our ports on the same terms.

* This is the language of the enactment of 1809, when Government encouraged the colonists to embark in the timber trade, by pledging its faith for protecting duties against undue foreign competition.

e by l not 400. ovethe hout

anu-

and
wheat
flour
early
prosoulayears
e in-

ears. ation the ceed ving fold.

no-

n, I ches onies posount nals, s to ring If it be intended to reduce the duty on Baltic timber, a preliminary measure I trust will be, the total removal of the duty from our Colonial timber, or as British goods are admitted into the Canadas at $2\frac{1}{4}$ per cent. that no higher tax be levied on Canadian timber when imported into England.

WEIGHTS AND MEASURES.—In the Lower Province the English weights are used, viz. lb. troy and avoirdupois. The standard wine gallon is the liquid measure; the Canada minot, for all grain, &c., except when specially agreed on to the contrary; the minot is an eighth larger than the Winchester bushel. The Paris foot is employed for all measures of land granted previous to the conquest, the English for all since that era. The arpent is for all other measures English, unless it may be otherwise agreed on.

In Upper Canada, the weights and measures are all English.

Monetary System.—Intimately connected with the commerce and prosperity of a country, is its monetary system, which I now proceed to describe.

Lower Canada.—Accounts are kept in Halifax currency, by which a guinea (weighing 5 dwts. and 6 grs.) is equal to 23s. 4d. currency; a sovereign to 22s. 3d.; a Joannes (a gold coin, weighing 18 dwts.) to 4l.; a moidore (weighing 6 dwts. and 18 grs.) to 2l.; and an eagle (weighing 11 dwts. and 6 grs.) to 50s. The gold Spanish and French coins, are a doubloon (17dwts.) 3l. 14s. 6d.; Louis-d'or, coined before 1793, (5 dwts. 4 grs.)

11. 2s. 8d.; the pistole, ditto, (4 dwts. 4 grs.) 18s. 3d.; the forty franc piece, coined since 1792, (8 dwts. 6 grs.) 11. 16s. 2d.; the twenty-franc piece (4 dwts. 3 grs.) 18s. 4d. In silver coins the crown is equal to 5s. 6d.—Spanish and American dollar to 5s.; English shilling 1s. 1d.; pistareen 1d.; French crown, coined before 1793, 5s. 6d.; French piece of six francs 5s. 6d., and so on. The coins in most general circulation are dollars of various denominations.

The metallic circulation may be, estimated at about 250,000l. sterling; this sum is independent of a balance of from 100,000l. to 150,000l. sterling, in the military chest; and if it be true that many of the Canadians hoard their gold coins to a considerable extent, we may suppose that full half a million gold and silver money exists in the province.

We come now to the paper circulation. There are no notes issued by the Government, or on the credit of the colony, nor have the government any shares in the private banks, which are three in number -viz. the Quebec, Montreal, and City banks, which are authorized by charter to issue notes from one dollar in value to any amount, payable on demand in specie, and subject to the proviso of having cash in their vaults to the extent of one-third of their circulation. A full account of each bank is required to be printed and laid before the Legislature annually. The Quebec Bank as appears from a general statement of its affairs as they stood on the 17th January, 1834, had a capital stock paid in of 75,000l.; the notes in circulation, in value five dollars and up-

nber, al reor as at 2‡ adian

y and
iquid
&c.,
rary;
ester

Pro-

meat, the s for ther-

s are

with is its de-

lifax
and
eign
hing
and
wts.
ench

rs.)

wards amounted to 37,571*l.*; under five dollars 9180*l.* Total, 46,752*l.* The nett profit in hand was 9572*l.*; the balance due to other banks 3432*l.*; cash deposited, not bearing interest 44,930*l.* Total, 179,587*l.**

The rates of the semi-annual dividend 3 per cent. declared in August, 1833 was 2250l.; and the amount of profits reserved, at the time of declaring such dividend, 6410l.

The shares of the Quebec bank are in number 3000, divided among seventy-six stockholders, who each hold a greater or lesser number of shares.

The state of the Montreal Bank on the 18th January, 1834, was capital stock paid in, 250,000l.—bills in circulation 190,297l.—nett profits on hand 37,172l.—balances due to other banks for notes collected on their account 16,960l.—amount of dividend owing to the stockholders 592l.—balances due to foreign agents in exchange transactions 6617l.—cash deposited, including all sums whatsoever, due from the bank, not bearing interest, its bills in circulation, profits, and balances owing to other banks and agents, excepted 184,882l.—drafts on the banks accepted by the cashier, oustanding 100l. Total, 686,624l.

Amount of last semi-annual division at 4 per cent. 10,000l.; amount of reserved profits at time of declaring the same, 29,676l.; amount of debts owing to the banks, secured by pledge of its stock, 1765l.

The number of shares, in the Montreal bank, is

^{*} Shillings and pence omitted, which will account for the slight discrepancy in the totals.

5000, divided among 173 stockholders; the greater number being in small shares of from ten to fifty each.

The actual circulation 1st December, 1832, of paper money—73,999 of one dollar 48,711 of two D. 274 of four D. 172,517 under five D.—53,370 of five D. 31,676 of 10 D. 1684 of 20 D. 2398 of 50 D. 1531 of 100 D.—890,290 five D. and upwards. D. 1,062,807—265,701l. 15s.

The books of the City bank (Montreal), exhibited a general statement of the affairs of that Institution, on the 15th January, 1834—thus: Capital stock paid in 84,121l.; bills in circulation 34,235l.; nett profits on hand 1866l.; balance due to Montreal bank 3583l.; cash deposited, including all sums whatsoever due from the bank, not bearing interest, its bills in circulation, profits and balance owing to Montreal bank excepted 12,937l. Total 136,744l.

Amount of debt owing to the bank, and secured by a pledge of its stock 25l.; amount of debt unpaid and over due 47l.

The cash which the City bank (a recent establishment) possessed in its vaults in 1834, amounted to 15,244l.; Montreal bank, ditto. 73,860l.; and Quebec bank, 21,011l.;—making a total metallic money, belonging to private individuals, of 110,115l.

The paper currency in circulation in 1825 and in 1834 was—Quebec bank 28,393l., 46,752l.; Montreal ditto 885,45l., 190,297l.; Canada* (now City) 8432l., 34,235l.; Total 125,370l., 271,284l.

72*l*. ; sited, * cent.

180l.

the ring

mber who

18th
Ol.—
hand
notes
t of

hatt, its g to rafts

ding

per ime ebts

ock,

t, is

^{*} Discontinued.

It will be evident from the foregoing statements, that banking is on the increase in Lower Canada, and with it the commerce of the colony. ani

clu

del

oth

bal

cir 83

Bil

du sit

be

of

ca

tin

du

B

O

Upper Canada.—The monetary system is carried on by means of the incorporated banks, an insight into whose proceedings may be obtained from the following statements:—

General Statements of the Affairs of the Bank of Upper Canada, on Wednesday, the 21st day of January, 1835, furnished by order of the Honourable the Commons House of Assembly.

Capital stock paid in 200,000l. Amount of notes in circulation not bearing interest of the value of five dollars and upwards, 198,510l. Ditto under five dollars, 45,329l. Bills and notes, in circulation bearing interest none. Balance due to other banks 14,993l. Cash deposited, including all sums whatsoever due from the bank not bearing interest, (its bills in circulation and balances due to other banks excepted) 180,735l. Amount deposited bearing interest being for the home district savings bank, and district bonds in part repaid 1,799l. Total 641,368.

Resources of the bank. Gold, silver, and other coined metals in the vaults of the bank at Toronto, 76,049l. Ditto at its agencies, 24,697l. Real estates and bank furniture 8,698l. Bills of other banks 10,936l. Balances due from other banks and foreign agents, in London and New York, on exchange transactions 140,502l. Balances due by the agencies at this date, being money in transitu 3,849l. Amount of all debts due, including notes, bills of exchange, and all stock and funded debts of every description, excepting the balances due from other banks 376,634l. Total 641,368l.

Statement of the Affairs of the Commercial Bank of the Midland District, on Thursday, the 22d of Jan. 1835.

Gold, silver, and copper in the vaults of the bank and its offices 29,429l. Real estate, office, furniture, &c. 3,367l. Bits of other banks 5,060l. Balance due from other banks

and foreign agents 11,349l. Amount of all debts due, including notes, bills of exchange, and all stock and funded debts, of every description, excepting the balance due from other banks 203,1071. Total amount of the resources of the bank 252,314l. Stock paid in 100,000l. Amount of notes in circulation, not bearing interest, of five dollars and upwards Under five dollars 33,250l. Total 117,080l. Bills and notes in circulation hearing interest none. Balance due to other banks and foreign agents 11,8001. Cash deposited, including all sums whatsoever due from the bank, not bearing interest 21,210l. Cash deposited bearing interest 2,2131. Total amount due from the bank 252,3141. Rate of dividend on the 1st December, 1834, four per cent. on capital, making 4,000l. Amount of reserved profits at the time of declaring the last dividend 4,108l. Amount of debts due to the bank, and not paid, being over due 10,574l. Of which the sum of 151l. 7s. 6d. is considered doubtful.

The money transactions with the agents of the Bank of Upper Canada are, relatively considered, very large; they amounted in one year to upwards of 1,000,000*l*. sterling, viz.—

Remittances to Thomas Wilson and Co., London: from 1st January to 30th June, 1833, 100,808l.: from 1st January to 17th December, 1833, 118,007l.

Total to London 218,815l. Remittances to Montreal Bank, same dates, first half-year 267,095l.: second ditto, 332,707l. Total 599,802l.; and the remittances to New York for the same period were, first half-year, 116,087l.; second ditto, 116,900l.—Total, 232,987l.—making a grand total of 1,051,604l. To carry on this extent of business very little cash is required—the principal circulation is paper notes and bills of Exchange,

VOL. I.

т

tements, Canada,

is cars, an ined from

of Upper 835, fur-House of

es in cirllars and M. Bills ce due to all sums (its bills excepted) 5 for the

rt repaid

Ditto at e 8,6981. er banks exchange a at this all debts d funded ue from

of the

and its 3,3671.

and as is the case in every well regulated community, a large amount of trade is carried on by means of credit. The following shews the number of shares subscribed, in the several districts of the province, on the New Stock of the Bank of Upper Canada in August, 1832 :- York, No. 10,039, 125,4871.; Niagara, No. 6,841, 73,637l.; Brockville, No. 2,824, 35,300l.; Kingston, No. 2,136, 26,700l.; Hamilton, No. 1,279, 15,987l.; London, No. 1,020, 12,750l., Cobourg, No. 633, 7,912l., Cornwall, No. 560; 7,000l.; Perth, No. 806, 10,975l.; Amherstburg, No. 91, 1,137*l*. Total No. of shares, 25,679—total amount, 320,987l. The government hold 2,000 shares of the capital stock of the bank of Upper Canada, to the amount of 25,000l. currency, the whole of which has been paid in. The liabilities of the bank, are similar to those described under the head of Lower Canada. The rate and amount of the dividend on the 1st July, 1833, was four per cent. upon the capital paid in-making 5,239l. Amount of reserved profits, after declaring the same dividend, 6,661l. Amount of debts to the bank, and not paid, being over due, 23,075l. of which 5721. were considered doubtful or bad.

Every commercial man will be able to estimate the progress of the colony, from the foregoing trading and monetary details. amunity, neans of of shares province, anada in 'l.; Nia-. 2,824, amilton, 2,750l., o. 560; arg, No.

2,750l., o. 560; urg, No. 9—total d 2,000 Upper ney, the abilities l under amount our per 5,239l. ng the to the 75l. of

stimate trading

CHAPTER VII.

THE GOVERNMENT, LAWS, MILITARY DEFENCE, AND FINANCES OF THE CANADAS.

GOVERNMENT.-When Canada was in the possession of the French, the Government was a pure despotism. In 1774 the first British Act of Parliament was passed, fixing the boundaries of Canada making provision for the better government of this part of His Majesty's dominions, and vesting the authority in a Governor, aided by a council of not less than 17 persons, and not exceeding 23 in number, who had power to frame ordinances, but not to levy taxes, except for making public roads, and erecting a few local structures. By this Act the English criminal law was preserved; but it was enacted that 'in all matters of controversy, relative to property and civil rights, resort should be had to the rule and decision of the laws of Canada —excepting however from this concession to French law, 'lands which had been or should be granted in free and common soccage.' The Roman Catholic religion, with all its immunities and rights, was secured to those of the Canadians who professed that faith.

After an interval of 17 years, this Act was followed by Mr. Pitt's, or rather Lord Grenville's Act, styled the Constitution of 1791, under the provisions of which, Canada was divided into the upper and lower provinces.

Lower Canada received from this Act a Constitution, consisting of a Governor, and Executive Council of 11 members, appointed by the Crown, (similar to the Privy Council in England)—a Legislative Council appointed by mandamus from the King, forming the second estate, and at that time consisting of 15 members, but since increased to 34, and a Representative Assembly, or third estate, composed of 50 members, and consisting of four citizens from each of the cities of Quebec and Montreal,three burgesses, (being two for the town of Three Rivers, and one for William Henry,*) and the remaining number divided over the province as knights of the shire, representing 20 counties, into which Lower Canada was divided. Population was partly made the basis for regulating the division: thus a small and thickly-peopled territory on the banks of the St. Lawrence was found sufficient to form a county, and in the more distant parts, large areas were included in one county, in order to obtain the amount of population necessary to a representative election.

The unequal manner in which this division into twenty one counties operated, from its having regard to population and not to area, was felt after a few years; and it was set aside by the Provincial Act of 9 Geo. IV., which subdivided Lower Canada into 40 counties.

The Constitution of the Lower Province as at present regulated, may be thus summarily stated.

The authority of the Sovereign in Canada is limited

^{*} So called in honour of the visit of his present Majesty.

xecutive Crown, a Legisom the nat time ed to 34, te, comcitizens itreal, f Three the reknights o which s partly : thus a oanks of form a ge areas tain the

Consti-

on into ving reter a few l Act of into 40

entative

s at preed. limited

ajesty.

by the laws of Great Britain, and by the capitulations The supreme legislative authority, of the province. is in his Majesty and the two Houses of the Imperial Parliament: this authority is in like manner limited by the capitulations, and its own Acts; the most remarkable of which is the Act 18 Geo. III. cap. 12. confirmed by 31st Geo. III. cap. 13. which declares that 'no taxes shall be imposed on the colonies but for the regulation of trade, and that the proceeds of such taxes shall be applied to, and for the use of the province, in such manner as shall be directed by any law or laws which may be made by his Majesty, his heirs or successors, by and with the advice and consent of the Legislative Council and Assembly of the Province.'*

The Provincial Legislature consists of his Majesty, acting by the Governor of the province;—of a legislative council of 34 members; \dagger appointed by his Majesty for life; of a House of Assembly, of 88 members, elected for four years by his Majesty's subjects resident within the province, who possess in the counties, property to the yearly value of 40s. ster.; in the towns to the yearly value of £5. ster., or paying rent to the amount of £10. ster. The constituency of Lower Canada is very widely diffused—among the half million of people there are at least 80,000 electors of whom nine-tenths are pro-

^{*} This is one of the main points in which a large portion of the Canadians are at issue with the home Government: the former desire to have an entire control over all sums of money raised within the province, and free from any interference on the part of the parent State.

[†] The Chief Justice and Protestant Bishop are members.

prietors of the soil; several counties have from 4 to 5,000 electors, all of whom are landed proprietors. The total number of proprietors of real property in 1831, was 57,891: and of persons holding property not otherwise than real, 25,208; of families employed in agriculture, 50,824; and of families engaged in commerce, only 2,503. The number of farm servant's employed was 7602, which shows what a large proportion of the agriculturists are small farmers. The number of persons subsisting on alms, in a total population of upwards of half a million, was only 1282; and which, I suppose, included a large proportion of 408 deaf and dumb, 334 blind, and 924 insane persons.

No religious disabilities exist as to electors; but Clergymen or Jews are not eligible as representatives. The Assembly is empowered to make laws for 'the peace, welfare, and good of the government, of the province, such laws not being inconsistent with the Act of 31 Geo. III. c. 31.* The elections are conducted by open voting.

The Governor, in his Majesty's name, assembles, prorogues, and dissolves the two Houses, which must be called together once in every twelve calendar months. All questions arising in either of the

* The Members of the House of Assembly have for the last three sessions, been allowed by grants of the Legislature, an indemnity of 10s. currency per diem, and 4s. per league as travelling expences from their places of residence to Quebec, where the sittings of the Legislature are held. The session of the Parliament of Lower Canada generally lasts three months, seldom more than four, and is held during the winter. The salary of the Speaker of the House of Assembly is £900, voted annually by the Provisional Legislature.

from 4 propriedal probolding of fal of fal of fal which lturists subsistof half uppose, dumb,

s; but esentae laws overnconsise elec-

mbles, which calenof the he last ure, an

three winter.

two houses, are decided by the majority of the members present by open voting. The Governor gives, withholds, and reserves for the further signification of his Majesty's pleasure, the royal sanction to Bills proposed by the two other branches. Laws assented to by the Governor, may be disallowed by his Majesty within two years. His Majesty may not assent to any Act or Acts affecting the dues of the clergy of the Church of Rome, or the established Church of England within the province, or the provisions made for the same, or the enjoyment or exercise of any religious form or mode of worship, or creating penalties, burthens, disabilities, or disqualifications on that account, or granting, or imposing any new dues in favour of any ministers of any former mode of worship, or affecting the prerogative, touching the granting of the waste lands of the Crown; until such Acts shall have been at least 30 days before both Houses of the British Parliament, without either of the Houses having addressed his Majesty praying him not to sanction the same.

Upper Canada.—The Government has been administered since 1791 by a Lieutenant-Governor, Executive and Legislative Councils, and a House of Assembly or Representatives. The Executive Council consists of six members chosen by the Crown; and the Lieutenant-Governor, the presiding Councillor, is the Archdeacon of the Province.

The laws in force in Lower Canada are: 1st, The Acts of the British Parliament which extend to the colonies: 2nd, Capitulations and treaties: 3rd, The laws and customs of Canada, founded principally on the jurisprudence of the Parliament of Paris, as it stood in 1663, the edicts of the French kings, and their colonial authorities, and the Roman civil law: 4th, The Criminal law of England, as it stood in 1774, and as explained by subsequent statutes: 5th, The ordinances of the governor, and council, established by the Act of the above year: 6th, The Acts of the provincial legislature since 1792. These laws are executed in his Majesty's name, and in virtue of his commission and instructions, by the governor, or person administering the government, through the agency of a number of inferior officers, all of whom are appointed during The governor besides possesses all other powers and prerogatives generally, which his Majesty may legally enjoy, and may delegate to him.* The judiciary consists of a High Court of Appeal, a Court of King's Bench, presided over by a Chief Justice of the province, and three Puisné Justices for the district of Quebec; another Court of King's Bench for Montreal, with a Chief Justice and three Puisné Justices; there are three provincial courts, with a judge for Three Rivers, and terms of the Court of King's Bench, including the Provincial Judge for trials of causes above 10l., one for Gaspé, and one for the district of St. Francis,

There are also a court of Vice Admiralty, Quarter Sessions, and other minor tribunals for civil matters. The Court of Appeal, the highest legal tribunal in

^{*} The governor of Lower Canada is Governor General of all the British Colonies in North America, and Commander-in-Chief of all the forces in those provinces; I know not how far his power extends to Upper Canada, which has a Lieutenant Governor.

the province, consists of the Governor (ex-officio President), the Lieutenant-Governor, Chief Justice of the province, the Chief Justice of Montreal, and the Members of the Executive Council, five of whom, including the President, are a competent quorum to hear and determine appeals from judgments pronounced in the courts of King's Bench in civil matters. Should the matter in dispute exceed 500l. in value, an appeal lies to the King and Privy Council; if below that sum, the decision of the Canadian High Court of Appeal is final.

The Canadian Court of King's Bench combines a jurisdiction similar to those of the King's Bench and Common Pleas at Westminster; it has distinct civil and criminal terms, and an appellate as well as an original jurisdiction; appeals lying, in certain cases, from the decisions of the provincial Judges, or inferior courts, over each of which a Puisné Judge presides; whose jurisdiction, in the district of Three Rivers, is limited to 10l. sterling, (with the exception before explained,) in St. Francis, to 20l.—but in Gaspé, by reason of its distance from the superior tribunals, it is extended to 100l.

The duties of the Vice Admiralty Court devolve, by commission, on a Judge Surrogate, who is also a Judge of the court of King's Bench; this union is justly considered objectionable, as the Court of King's Bench possesses a controlling power over the Admiralty court; and, owing to the increasing commerce of Quebec, it is desirable that the Vice Admiralty Judge should be unconnected with any other office.

ng the during I other is Mahim.* appeal, a Chief sustices King's I three courts, of the

French

Roman

d, as it

equent

or, and

year:

since

ijesty's

nstruc-

uarter atters. nal in

Judge

, and

l of all der-inot how tenant The Court of Escheats was created by the 10th sec. 6 Geo. II. ch. 59; it consists of Commissioners appointed by the Governor to inquire, on information being filed by the Attorney-General, into the liability of lands to be escheated, by reason of the non-performance of the conditions on which they were granted. The decision is by a verdict of a jury composed of twelve men, summoned in the usual way; and the lands forfeited become revested in the Crown.*

The other courts being similarly constituted to those of the same name in England, require no explanation. The police of the country is administered by unpaid justices of the peace, of whom there are 110 in the Quebec district; 215 in the Montreal; 44 in Three Rivers, 23 in Gaspé, and 19 in St. Francis, exclusive of the members of the executive and legislative councils, the judges, &c. who are everywhere justices of the peace ex-officio. by jury is universal in all criminal cases; but in civil matters, the appeal to this mode of trial is confined by statute to certain cases, viz., the demand must exceed 10l, sterling, the parties being merchants or traders, and the subject matter grounded on debts, promises, contracts, and agreements, of a mercantile nature only; or else the action must arise from personal wrongs, to be compensated in damages: in all other cases, the Bench are judges both upon the law and the fact,—a very small portion of these cases are tried by jury. Law proceed-

^{*} This Court exists only in name; as yet, I hear, it has done nothing.

ings are in French and English, and it is not unusual to have half the jury English and the other half mation
iability

200 lawyers on the rolls of the Courts of King's
Bench, who are solicitors and proctors as well as barristers: * the notaries, who are the conveyancers in the country, now form a distinct class, and are upwards of 300 in number.

Of the laws it may be said, that the criminal is English, with some provincial statutes engrafted on it not repugnant thereto; the admiralty is wholly English; the commercial laws of evidence are English. Quebec and Montreal are corporate cities, having each a mayor and common council.

In Upper Canada the laws are wholly English, and administered by a Court of King's Bench, with two Puisné Judges, and 11 District Judges. There are courts of Quarter Sessions, Requests, &c. as in England, and there are about 500 unpaid magistrates.

LANDED TENURES.—Before closing this section, it will be necessary to advert to the peculiar state of the landed tenures in Lower Canada. When the country was first settled by the French, the feudal tenure was in full vigour on the continent of Europe, and naturally transplanted by the colonizers to the new world. The King of France, as feudal lord,

l way; in the uted to no exminis-

in St.
cutive
o are
Trial

1 there

itreal :

but in s conemand merunded , of a

must ed in idges por-

ceedit has

^{*} In the Quebec district there are 45 advocates, or barristers, 43 advocates, or solicitors, and 128 notaries. In Montreal district 26 avocats, 60 advocates, and 164 notaries; and Three Rivers, St. Francis and Gaspé, 72, making a total of 538 lawyers!

granted to nobles and respectable families, or to officers of the army, large tracts of land, termed seigniories, the proprietors of which are termed seigniors; these possessions are held immediately from the King, en fief, or en roture, on condition of the proprietor rendering fealty and homage, on accession to seigniorial property; and in the event of a transfer, by sale, or gift, or otherwise (except in hereditary succession), the seigniory was subject to the payment of a quint; or fifth part of the whole purchase-money; and which, if paid by the purchaser immediately, entitled him to the rabat, or a reduction of two-thirds of the quint. This custom still prevails; the King of Great Britain having succeeded to the claims of the King of France.

Estimating the number of acres of land under cultivation in Lower Canada at 4,000,000, and the seignorial grants of good and bad land, at 10,000,000 acres, it will be perceived that a large portion of territory is embraced under the seigniories. On this account it will be necessary to give some explanation of the different terms used in relation to this property.

Quints are a fifth part of the purchase money of an estate held en fief, which must be paid by the purchaser to the feudal lord, that is, the King. If the feudal lord believes the fief to be sold under value, he can take the estate to himself, by paying the purchaser the price he gave for it, together with all reasonable expenses.*

Reliefe is the rent or revenue

^{*} The Committee of the House of Commons in their Report on the affairs of Canada, in 1828, recommended the Crown to relinquish the quints.

termed termed ediately n of the cession transheredito the le purrehaser reduction stilling suc-

l under and the 200,000 of terthis acation of operty. oney of by the ng. If r value, ng the with all revenue

r Report Crown to of one year for mutation fine, when an estate is inherited only by collateral descent. Lods et ventes, are fines of alienation of one-twelth part of the purchase money, paid to the seigneur by the purchaser, on the transfer of property in the same manner as quints are paid to the King on the mutation of fief; and are held en roture, which is an estate to which heirs succeed equally. Franc aleu noble is a fief, or freehold estate, held subject to no seignorial rights or duties, and acknowledging no lord but the King. The succession to fiefs is different from that of property held en roture or by villainage. The eldest son, by right, takes the chateau, and the yard adjoining it; also an arpent of the garden joining the manor-house, and the mills, ovens, or presses within the seigniory, belong to him; but the profit arising from these is to be divided among the other Females have no precedence of right, and when there are only daughters, the fief is equally divided among them. When there are only two sons, the eldest takes two-thirds of the lands, besides the chateau, mill, &c, and the younger one-third. When there are several sons, the elder claims half the lands, and the rest have the other half divided among them. Censive is an estate held in the feudal manner, subject to the seigniorial fines or dues. All the Canadian habitans, small farmers, are censitaires. Property, according to the laws of Canada, is either propre, that is held by descent, or acquits, which expresses being acquired by industry or other means. Communité de bien is partnership in property by marriage; for the wife, by this law, becomes an equal partner in whatever the husband possessed before, and acquires after marriage, and the husband is placed in the same position in respect to the wife's dowry. This law might operate as well as most general laws do, if both mari and femme died on the same day; but very unhappy consequences have arisen when one has predeceased the other. For instance, when the wife dies before the husband, the children may claim half of the father's property, as heirs to the mother; and the mother's relations have often persuaded, and sometimes compelled them so to do.*

or ec

be

se

lo

lo

re

of

se

m

th

or

pa th

th

su

ni

tr

siz

The dot or dowry, is the property which the wife puts into the communité du bien: moveable or immovable property, falling to her by descent, is a propre, and does not merge in the communité. Dower in Canada, is either customary or stipulate. The first consists of half the property which the husband was possessed of at the time of marriage, and half of all the property which he may inherit or acquire—of this the wife has the use for life, and the children may claim it at her death. If they be not of age, the wife's relations, as guardians of the children, can take it out of the father's hands, and may compel

^{*} I am indebted to Colonel Bouchette and Mr. Mc Gregor for many valuable remarks on this subject; the latter observes, that it would be almost impossible to have formed a law more fruitful of family discord, or more destructive of that affection which ought to subsist between parents and children. So fully sensible, in fact, are the most simple habitans of the unhappy operation of this law, that scarcely any of them marry without an ante-nuptial contract, which bars the communité du bien.

him to sell his property to make a division. Stipulated dower is a portion which the husband gives instead of the customary dower.

Those farmers who hold land from the seignieur en roture, and who are termed tenanciers or censitaires, are subject to certain conditions, viz. a small annual rent, from 2s. 6d. to 5s. (or perhaps more of late years) for each arpent in front; * to this are added some articles of provision annually—such as a pig or goose, or a few fowls, or a bushel of wheat, according to the means of the farmer, who is also bound to grind his corn at the moulin banal, or the seignieur's mill, when one-fourteenth is taken for the lord's use, as mouture or payment for grinding. The lods et ventes form another part of the seignieur's revenue: it consists of a right to one-twelth part of the purchase-money of every estate within his seigniory, that changes its owner by sale, or other means equivalent to sale: this twelfth to be paid by the purchaser, and is exclusive of the sum agreed on between the latter and the seller, and if promptly paid, a reduction of one-fourth is usually made, in the same manner as two-thirds of the quints due to the Crown are deducted on prompt payment. On such an occasion, a privilege remains with the seignieur, but is seldom exercised, called the droit de retrait, which confers the right of pre-emption at the

ossessed he husspect to as well d femme or conseased the fore the

father's

nother's

es com-

the wife r immopropre, ower in the first and was

If of all aire—of ren may ge, the en, can

compel

regor for observes, aw more affection on. So

s of the em marnmunité

^{*} The Canadian farms are remarkable for the small breadth of the farm on the bank of the river, and its great depth inland; the latter being often in proportion to the former as sixty to one; namely, half an arpent broad in front of the St. Lawrence, or other river, and 30 arpents in depth.

highest price offered, within forty days after the sale has taken place.

All the fisheries within the seigniories contribute also to the lord's income, as he receives a share of the fish caught, or an equivalent in money: the seignieur is also privileged to fell timber any where within his seigniory, for the purpose of erecting mills, constructing new or repairing old roads, or for other works of public and general utility. In addition to the foregoing burdens on the farmer, he is, if a Roman Catholic, bound to pay to his curate one twenty-sixth part of all grain produced, and to have occasional assessments levied on him for building and repairing churches, parsonage houses, &c.

The duties of the seignieur to his tenants are also strictly defined,—he is bound in some instances to open roads to the remote parts of his fief, and to provide mills for the grinding of the feudal tenants' corn;—he cannot dispose by sale of forest lands, but is bound to concede them; and upon his refusal to do so, the applicant may obtain from the Crown the concession he requires, under the usual seignorial stipulations, in which case the rents and dues appertain to the King.

tl

a

fe

fo

t

fe

ti

It will be perceived that the seignieurs of Lower Canada are the counterpart of those feudal barons so charmingly described by Sir Walter Scott, in various parts of his picturesque works; and notwithstanding the apparent disadvantages of the system, the habitans, as the French Canadians are termed, are strongly prepossessed in favour of its continuance, and averse to the free and common

ontribute share of ney: the ny where ing mills, for other Idition to if a Roe twenty-

lding and

r the sale

s are also tances to f, and to l tenants' est lands, is refusal he Crown seignorial dues ap-

of Lower al barons Scott, in and nots of the dians are our of its common soccage tenure introduced about 30 years after the British conquest in 1759—since which time little or no land has been granted, subject to the seignorial or feudal privileges just described, but all on free or common soccage terms. The soccage tenure, like franc aleu roturier,* leaves the farmer or landholder wholly unshackled by any conditions whatsoever, as to rents, corvees, mutation fines, banaleté (corn grinding obligation,) without in fact any other obligation than allegiance to the King, and obedience to the laws. The quantity of land thus granted in Lower Canada amounts to upwards of 7,000,000 acres—while under the seignorial grants, there are nearly 11,000,000 acres held by a vast number of small proprietors.

From the earliest period, the Government were desirous of converting the seigniorial into soccage tenures, but nothing compulsory has been attempted. In 1825, an act was passed (6th Geo. IV. c. lix.) for the gradual extinction of the feudal rights, and enabling seignicurs to release themselves from the feudal burthens (quints, &c.) due to the Crown, and for granting their lands in free and common soccage to tenants, who were also to be released from their feudal burdens; which act, while it provided for the voluntary surrender by the seignieur, of his rights, also gave the tenant in fief a right to claim exemption of burthens from the seignieur; who, on re-

VOL. I.

^{*} According to the Coutume de Paris, the 'Franc aleu roturier est terre sans justice ou seignieurie pour laquelle le detenteur ne doit cens, rentes, lods et ventes, ni autres redevances.'

fusal, was subject to be impleaded in a court of law, and bound, on a commutation fixed and given, to grant his lands on soccage tenures. But this act has, with two exceptions, been of no effect; the Canadians are peculiarly attached to ancient customs,—they contend that a conversion of tenure is equivalent to a conversion of law, as the descent by inheritance would be altered, and with it the whole body of the law applicable to real property. It is, therefore, probable that the old tenures, en roture, will remain, and those in soccage are not likely to be converted into the former by the present generation.

MILITARY DEFENCE.—Lower Canada possesses an extensive militia, offering a most effectual means of organizing the numerical strength and physical energies of a people, to repel invasion or aggression. By means of a militia, such as that organized in Canada, and in several of our colonies, the higher and lower ranks of the community are brought into immediate contact, the patriotic feelings of the one class act on the minds of the other, and a degree of order is the result, highly advantageous to the stability of the social fabric. As previously stated, England mainly owes the present possession of Canada to the gallant conduct of the Canadian militia, who so nobly exerted themselves, on two occasions, to drive the Americans from their territory; confiding still in that militia, now that its numbers and intelligence are daily augmenting, I have little fear that as long as Britain acts with justice towards the Canadians, she has nothing to fear

given, to t this act ffect; the t customs, is equivaent by inthe whole ty. It is, en roture, t likely to

it genera-

possesses effectual ngth and vasion or as that colonies. unity are otic feelhe other. advanta-As prepresent ct of the mselves, om their v that its nting, I vith jusg to fear

from the jealousy of the United States, or the hostility of any European power.

In 1807, the militia men bearing arms consisted of 50,000 able bodied soldiers, with a due proportion of officers, who possessed as their own property, (i. e. independent of the arms furnished by government) 10,000 muskets. From this period to 1815, their numbers were little increased; but in the report of a Special Committee of the Assembly appointed in 1827 to enquire into the state of the militia, which is now before me, I find the following statement:—Quebec, 31,508; Three Rivers and St. Francis, 13,004; Gaspé, 1536; Montreal, 47,797; Total, 93,854.

By the militia Act, every able-bodied male inhabitant, from 18 to 60 years of age, after six months' residence, is liable to serve in the militia, unless specially exempted by law; the exceptions embrace the clergy, civil and military officers of His Majesty's Government, physicians, surgeons, schoolmasters, stewards of religious communities, students in colleges and seminaries, notaries, land surveyors, ferrymen, millers, &c. and persons who had served as officers of militia previous to the Act. The officers are appointed by the government; the qualification for those above the rank of captain being a bona fide possession of an estate yielding 50l. currency per annum; half the sum qualifies for a captain's or subaltern's commission. There is an annual muster by companies (29th June) throughout the province. The light cavalry, artillery, and rifle corps, would do honour to any military power in Europe; and

there is an *esprit du corps* throughout the service, highly honourable to all the members of a force, which, with readiness, could turn out nearly 100,000 armed men to repel invasion, if the Americans should ever again feel disposed to attempt the conquest of Canada.

The King's troops in Lower Canada, generally amount to three regiments of infantry, two companies of foot artillery, and two companies of the royal engineers; the head-quarters of two regiments are at Quebec, and of one at Montreal. pregnable fortifications of Quebec I have already detailed; the island of St. Helens, near Montreal, is also strongly defended, and there are some posts near the American frontier, on Lake Champlain. Quebec, however, is the key both to Lower and Upper Canada; the command of that post is sufficient, without the occupation of minor fortresses. The Governor of Quebec garrison is a Major-General, and the Lieutenant-Governor holds the rank of Lieutenant-General. The head-quarters of the Commissariat, and other militry departments, for Upper and Lower Canada, are in the Lower Province. The naval station of our North American colonies is Halifax, Nova Scotia.

The barracks at Quebec (formerly the Jesuit's College,) which the troops at present occupy, are situate nearly in the centre of the Upper Town, forming the west side of the Market-square; the building is of a quadrangular figure, of stone, three stories high, with a large open space in the centre, and is capable of containing 1500 men. The armoury at

e service, f a force, y 100,000 ins should onquest of

generally
o compaes of the
regiments

The ime already
ontreal, is
me posts
namplain.
ower and
et is suffiortresses.
or-Genee rank of
the Comor Upper
ice. The
es is Ha-

Jesuit's upy, are r Town, are; the ne, three ntre, and noury at

Quebec is very extensive, and in excellent order: and the several departments of the army, medical, commissariat, &c. are well attended to. The following is a return of the British troops in the Canadas at intervals since 1816, including artillery and engineers.

YEARS.	Colonels.	LtColonels.	Majors.	Captains.	Licutenants.	Ensigns.	Paymasters.	Adjutants.	Qr. Masters.	Surgeons.	Ast. Surgeous.	Sergeants.	Drummers.	Rank and File.
January 25, 1816. 	-: 111	9 5 7 6	8	44	50	$\frac{34}{21}$	5 5		4	10 3 5 5	19 7 6 7	592 174 171 159	101 59	8205 2986 2855 2551

The regular troops classified in the foregoing table, are dispersed throughout the Upper and Lower Provinces according to circumstances. In Upper Canada, there are 60 regiments of enrolled and embodied militia—with a Colonel, Lieutenant-Colonel, a Major, 10 Captains, 10 Lieutenants and 10 Ensigns to each regiment, the whole forming an available force of upwards of 50,000; as gallant soldiers as could be found in any part of Europe.

Finances—Lower Canada.—The Canadians defray the whole expenses of the Civil Government; they are free from debt, are not heavily taxed, and have a large surplus revenue for public improvements. From 1815 to 1831 the House of Assembly in Lower Canada has caused half a million sterling of the colonial revenue, to be expended in making roads and canals. The income of the State is gradually on the increase, as the following statement

satisfactorily demonstrates: 1821, 52,532*l*.; 1823, 133,333*l*.; 1825, 96,627*l*.; 1827, 95,980*l*.; 1828, 108,425*l*.; 1830, 213,295*l*.; 1831, 157,154*l*.; 1833, 200,000*l*.

The revenue of lower Canada for the year ending 10th October, 1834, was 227,314*l.* currency, of which 30,000*l.* was paid to Upper Canada, being the proportion of the Custom duties which it is entitled to receive.

The largest portion of the revenue is derived from the Custom duties: the territorial and casual revenue being about 5000l. per annum: the duties on spirits and wines about 50,000l. The lightness of the Custom dues is shown by the following rate of taxation levied, viz: on sugar, $1\frac{1}{2}d$. per lh.; do. refined, 1d.; tea per lh., hyson, 6d.; bohea, 2d.; all other sorts, 4d.; coffee per lb. 2d.; wine, rum, brandy or Geneva, per gal. 6d.; Whiskey, do. 3d.; tobacco, manufactured, per lb. 3d.; snuff, do. 4d.; Pimento do. $1\frac{1}{2}d$.; cocoa, per cwt. 5s.: salt per pk. 2d.; and upon all other goods, wares, or merchandize (not included under the free trade goods or otherwise,) $2\frac{1}{2}$ per cent.

EXPENDITURE.—The accounts which we have of the past are vague and imperfect; the total Civil expenditure of Lower Canada was in 1794, 23,768l.; 1799, 28,967l.; 1804, 39,364l.; 1809, 50,067l.; 1814, 186,106l.; 1816, 88,745l., being at the average rate of upwards of 64,000l. per annum.

I have no return from 1816 to 1821, when I find the following statement commencing with the latter year, and ending in 1831:—

2*l.* ; 1823, 0*l.* ; 1828, 4*l.* ; 1833,

ar ending rency, of da, being h it is en-

tived from the control of the contro

e have of tal Civil 3,768l.; 0,067l.; he aver-

goods or

n I find he latter Civil Expenditure. — 1821, 79,911l.; 1825, 64,194l.; 1828, 68,267l.; 1831, 174,799l.

Military do.—1821, 1864l.: 1825, 1848l.; 1828, 900l.: 1831, 1974l.

Upper Canada.—The income of the Upper Province consists of one-third of the custom duties levied at Quebec and Montreal, together with the proceeds of a duty upon shop and tavern licences for vending of spirits, and those of distillers, hawkers, pedlars, and auctioneers, and a duty upon certain imports from the United States, paid by the importer. These form the public resources of the province, and are at the disposal of the Provincial Legislature, for the payment of public officers, and for such general purposes as may be deemed essential to the welfare of the people, and the interest of the province.

The following is the abstract for 1833, of the sums paid into the Receiver-General's office.—From Lower Canada 41,416l. ditto ditto difference between one third and one fourth, per award 13,803l.; Bank Stock Dividend 2,000l.; ditto Bonds 1,500l.; Duties on Imports from United States 5,580l.; Duties on ditto of Salt from ditto 1,782.; Hawkers and Pedlars' Licences 393l.; Auction Duties 511l.; Light House, York 54l.; Shop, Tavern, and Still Licences 5,905l.; Burlington Bay Tolls 915l.; Ale and Beer Licences 2l.; Interest on Loans 371l.

It will be observed, that the largest part of the income of Upper Canada arises from the duties paid in Lower Canada, at the ports of Montreal and Quebec; the internal revenue of the province

consists of duties levied on spirits, both on the distillation and sale, on the importation of salt (sixpence per bushel) from the United States; on licences to auctioneers, innkeepers,* pedlars, hawkers, &c.; and some tolls, levied at the Burlington Bay Canal.

Tavern and Shopkeepers' Licences.—Persons keeping an inn or tavern must be licensed by the magistrates, and the license costs, 11l. 5s. per annum. The penalty for retailing without a licence is 20l. Shopkeepers can take out a licence, which costs 5l. 3s. for selling spirituous liquors, wines, &c., in quantities not less than one quart. The penalty for selling without a licence, or in quantities less than a quart, is 20l.

A revenue is also derived from the lands sold to the Upper Canada Company. The first instalment,

* There are 840 innkeepers, who pay each from 3l. to 10l. the duty amounting to 3,643l.; and 443 shopkeepers, licensed to sell spirituous liquors, who contribute 1,505l.; the number of stills, in gallons measure, is 5,846, paying 730l.; and three steam-boats to pay 151., being a total currency on those four items of 5,394l,—gross, or deducting the allowance to inspectors, 565l.—4,829l. Salt, imported from the United States, yields, 1,617l.; and the expense of collection is 382l., leaving net 1,235l. The hawkers and pedlars on foot pay 5l. annually; and those who travel with one horse, 10l.; two horses, 15l.; the gross amount of revenue from this source is 5201.—(collector's allowance, 261.); net 4941.; levied on— 41 foot pedlars, 30 one-horse pedlars, there being only one pedlar or hawker with two horses. The number of auctioneers is 23, who pay yearly 51, for a license, together with duty on sales; which, for 1832 amounted to 2511.

n the dissalt (sixites; on ars, hawurlington

ons keepthe mar annum. e is 201. ch costs i, &c., in nalty for ess than

s sold to stalment,

3l. to 10l.

s, licensed
e number
and three
those four
ice to inie United
n is 382l.,
ot pay 5l.
10l.; two
source is
vied on—
only one
actioneers
n duty on

paid on the 29th July, 1827, amounted to 20,000/.; in 1833, 18,000l.; and in lieu of sundry fees, &c. 1,776l.; the total in seven years was 117,776l. In 1834, the amount payable by the Company was 19,500l., and every subsequent year 20,000l. until the whole sum of 348,680l. be paid in 1842.

Post-office. The post-office receipts for Upper and Lower Canada in 1831 were as follow; in Upper Canada, Letters, 9870l. Newspapers, &c. 790l. In Lower Canada, Letters, 10,494l. Newspapers, &c. 566l.

The letter postage includes the British and sea postage, as well as the internal rates in the provinces.

The nett proceeds, after defraying the expenses of the establishment in the provinces, and the conveyance of the mails, &c., are remitted to the General Post Office, London.

The gross amount of Newspaper Postage paid by printers or proprietors of newspapers in the Canadas, in 1831, was 10221.

THE LOCAL TAXES OR DISTRICT RATES are collected from each individual, at the rating of one penny in the pound, according to the quantity of land and other property he may possess, agreeably to the assessed value fixed by law, viz.—

Every acre of arable pasture or meadow land, 11.; every acre of uncultivated land 4s.; every town lot, 501.

Every house built with timber squared or hewed on two sides, of one story, with not more than two fire-places, 201.; for every additional fire-place, 41. Every house built of squared or flattened timber on two sides, of two stories, with not more than two fire-places, 301.; for every additional fire-

place, 81. Every framed house under two stories in height, with not more than two fire-places 35l. for every additional fire-place, 51. Every brick or stone house of one story, and not more than two fire-places, 40l.; every additional fireplace, 10l. Every framed brick or stone house of two stories, and not more than two fire-places, 60l.; for every additional fire-place, 10l. Every grist mill, wrought by water, with one pair of stones, 150l.; for every additional pair, 50l. Every merchant's shop, 200l. Every store-house, 200l. stone-horse, 1991. For every three-year-old and upwards, 81. Oxen of the age of four years and upwards, 41. Horned Cattle from two to four years and upwards, 41. Every close carriage with four wheels, kept for pleasure, 100l. Every open earriage, or curricle, ditto, 25l. Every other carriage, or gig, with two wheels, ditto, 20l. Every waggon kept for pleasure, 15l. Every stove erected and used in a room, where there is no fire-place, is considered a fire-place.

HIGHWAY RATES.—Every person inserted on the assessment roll is, in proportion to the estimate of his property, held liable to work on the highways or roads in every year, as follows:—

If his property be rated at 25l., 2 days; do. 25l. to 50l., 3 days; do. 50l. to 75l., 4 days; do. 75l. to 100l., 5 days; do. 100l. to 150l., 6 days; do. 150l. to 200l., 7 days; do. 200l. to 250l., 8 days; do. 250l. to 300l, 9 days; do. 300l. to 350l., 10 days; do. 350l. to 400l., 11 days; do. 400l. to 500l., 12 days.

For every 100*l*. above 500*l*., to 1000*l*. one day; for every 200*l*. above 1000*l*., to 2000*l*. do.; for every 300*l*. above 2000*l*., to 3000*l*. do.: for every 500*l*. above 3500*l*., do.

Every person possessed of a waggon, eart, or team of horses, oxen, or beasts of burthen or draft used to draw the same, is held liable to work on the highways three days. Every male inhabitant, from 21 to 50, not rated on the assessment roll, is compelled to work on the highways three days. Persons emigrating to this province, intending to become settlers, and not having

in height, additional story, and ional firewo stories. additional , with one 0l. Every l. Every owards, 8/. ·l. Milch s and up-, kept for litto, 25l. litto, 20/. e erected

d on the mate of ghways

considered

to 50*l.*, 3 lays; do. 200*l*. to to 350*l*., to 500*l*.,

or every e 2000*l.*,

f horses, same, is ery male t roll, is emigratable thaving

been resident six months, are exempt; and all indigent persons, by reason of sickness, age, or numerous family, are exempt at the discretion of magistrates. Any person liable, may compound, if he thinks fit, by paying 5s. per day for each cart, &c., and 2s. 6d. for each day's duty; to be paid within ten days after demand made by an authorised surveyor, otherwise the magistrates can issue their distress for double the amount, with costs. Members of the House of Assembly for townships, are paid 10s. per day during the sitting of the House, from an assessment upon the inhabitants, apportioned according to the foregoing scale. Members for towns are not paid. A police tax, of 100l. per annum, is raised from the inhabitants of York, (Toronto) according to the same assessment scale.

EXPENDITURE.—A document prepared at the Colonial Office states, in pounds sterling, the gross expenditure and revenue of Upper Canada, for 1831, thus:—Revenue, 102,289*l*.; Civil Expenditure, 98,928*l*.; Military, 2007*l*.; Total, 101,035*l*.

For the year 1833 the Expenditure was, Civil List estimate, 9,379l.; for Officers of the Legislature, 890l.; Contingencies of the Legislature, 5,000l.; Permanent Salaries, 7,223l.; Arrears of 1832, 4,929l.; Common School Appropriations, 2,900l. District Schools, 1,100l.; Militia Pensions, 1,000l.; Adjutant-General's Establishment, 650l.; Inspector-General's ditto, 778l,; Agricultural Societies, 600l.; six Pensioners, 120l.; Clerk in Chancery, 75l.; Lighthouses, 760l.; Harbour at Kettle Creek, 1,500l.; Kingston Hospital erection, 2,000l.: Redemption of Debentures, 18,890l. and Interest on Public Debt, 8,303l.—Total, 66,500l.

As considerable interest is felt, respecting the debt which Upper Canada is incurring for public works, I subjoin the following detail, as printed in

the proceedings of the House of Assembly in 1833. The total amount outstanding of debentures in provincial currency is 138,833l., at an interest of five and seven-eighths per cent. per annum; 52,666l. in debentures, bearing six per cent., have been redeemed—namely, 25,000l. for the Militia; 16,000l. for the Public Service in 1824; 3,000l. of the Burlington Canal; and 8,666l, of the Welland Canal: of the debentures outstanding the several amounts are, Burlington Canal, 5,000l,; Welland ditto, 16,334l.; Burlington ditto, 4,500l.; Welland ditto, 50,000l.; Kettle Creek Harbour, 3,000l.; Welland Canal, 25,000l.; Burlington ditto, 5,000l.; Oakville Harbour, (loan to Mr. Chisholm,) 2,500l.: Roads and Bridges, 20,000l.; Kettle Creek Harbour, 2,500l.; Port Hope Harbour, 2,000l.; and Coburg Harbour Loan, 3,000l.—Total, 191,500l. The interest is paid half yearly as the debentures fall due, and their amount varies from 25 to 100l.

In 1833 the Provincial Legislature authorized the borrowing of mone, by debentures, to the extent of 70,000l., to be applied to the improvement of the St. Lawrence, but only to bear 5 per cent. interest, and not the usual interest of 6 per cent.; the consequence was, that the loan could not be raised in either of the Canadas, or in the United States. Mr. Du.n, the Receiver-General, was sent to England, and subsequently authorised to negotiate a loan with the House of Thomas Wilson and Co. to the amount of 200,000l. paying interest 5 per cent. in London, or 6 per cent. in Canada, for the purpose of redeeming the debentures that have

been issued from year to year for the Welland Canal, &c., as stated above. The legislature of Upper Canadahas also sanctioned the borrowing of 350,000l. for making the St. Lawrence navigable for ships, from Montreal into Lake Ontario: of 50,000l. to pay the debts due by the Welland Canal, and to keep it in repair:—and of 45,000l. for making roads and bridges in the province; these sums, together with the existing debt of 258,138l. will make the whole (including minor items) upwards of 800,000l.

I have been rather minute in the foregoing details, in order that intending emigrants may see the state of the finances of the country in which they are about to settle.

Expenditure incurred by Great Britain.—The largest item is for the troops, which amounted in 1832, according to the document printed by the House of Commons in 1834, to 208,248l. for both provinces. The details are given in the large edition of this work, and in my Colonial Policy. An annual sum is voted, in the British Parliamentary estimates, for the Indians, which is thus divided between Upper and Lower Canada. Lower Canada, in the year ending 31st March, 1835, obtained 18131.; which was distributed as follows; to the secretary, 239l.; superintendants, 239l.; interpreter, Quebec, 107l.; do. do., 102l.; missionary, 75l.; do. do, 50l.; schoolmaster, 20l.; a superintendant at Montreal, 231l.; three interpreters, 102l. each; a resident, 1311.; two missionaries, 501. each; and one at 451. There is a nearly similar establishment

in 1833.
s in prost of five 2,666l. in been re16,000l. the Burd Canal: amounts and ditto, welland l.; Oak-

00*l.*; and 191,500*l*. ebentures to 100*l*.

2,500*l*.:

eek Har-

extent of nt of the . interest, the conraised in

rized the

l States.
to Enggotiate a
and Co.

st 5 per pada, for hat have for Upper Canada, of which the salaries are 1757l.; and the pensions for wounds and long services, 572l. The total expense of Indian presents, stores, &c., for the year ending April, 1845, is 15,856l.; making a grand total, in the miscellaneous British Parliamentary estimates, of 20,000l.

There is also voted in the British Parliamentary estimates for the year ending March, 1836, a sum of 6,540l. for the Clergy of North America, of which the Protestant Bishop receives 3,000l. per annum: the Roman Catholic Bishop 1,000l.; the Archdeacon of Quebec 500l.; the Rector of Do. 400l.; and the remainder is divided between ten Protestant Clergymen, of whom three are Presbyterians. The expense of the water communication in Canada, as defraved by Great Britain is thus shewn:—

b

p

B

ar

a

or

ρι

An estimate of the sum that will be required between the 1st April, 1835, and 31st March, 1836, on account of the Canal Communications in Canada, 34,511*l*.

The amount required to defray the expenditure up to the period of completing the works of both lines of canal 1,045,126l. The amount required on account of compensations to individuals, for losses sustained and lands taken, according to the best estimates that can now be formed, 23,900l. The amount expended in maintaining and repairing the canals, up to September, 1834, 19,911l. The amount estimated to be necessary on this account, during the years 1835-6, 8,365l. Total 1,097,302l. Towards which there has already been granted:—On account of the works of the canals 1,032,765l.

e 1757l.; services, s, stores, 15,856l.; is British

amentary
a sum of
of which
annum:
chdeacon
Ool.; and
Protestant
ns. The
Canada,

required ch, 1836, Canada,

penditure s of both required duals, for mg to the 23,900l. repairing 1l. The account, 097,302l. ranted:—032,765l.

On account of the maintenance and repair 18,800l. And the produce of the tolls and rents, to Sept. 1834, has been 7,826l. Estimated produce for 1835, at the rate 3,400l. Total 1,062,791. Amount required 34,511l.

The whole revenue raised in the Upper and Lower Provinces may be estimated in round numbers, and on an average, at 300,000l. and as the population is about 900,000 the taxation is not 7s. 6d. per head per annum. The charge on Great Britain is now not much more than 200,000l. per annum—so that the whole expenditure for nearly a million of people is but half a million a year, or 10s. per head. This shews the lightness of the public burthens in Canada.

CHAPTER VIII.

RELIGION—EDUCATION AND THE PRESS—SOCIAL STATE— EMIGRATION—WAGES, &c.

THE prevailing form of Religion in Lower Canada is the Roman Catholic, the clergy of which are educated in Canada, and have no civil or secular connexion with the Pope; they are not paid by government, but have for their support the twenty-sixth part of all the grain raised on the lands of the Catholics. Hay and potatoes are exempted from the charge, and if a Catholic turn Protestant, or sell his lands to a Protestant, the estate is no longer subject to this moderate burden. The Church is governed by a Bishop (a Canadian born and educated), who receives, in addition to the rent of some lands of little value, a stipend of 1000l. per annum from Great Britain. The incomes of the Curés average 300l. per annum, by which they are enabled to live respectably, and even to practise hospitality; and so long as they confine themselves to their religious duties, they invariably meet with all the respect which piety and philanthropy so well deserve. In Canada, Upper and Lower, as well as in our other colonies, great attention is paid to the observances of religion by people of every persuasion, more than I believe to be the case in the mother country.

The bishop, or primate has two coadjutors or titular bishops, and four vicars general, and there are upwards of two hundred vicaires, curés, &c. Several religious communities exist, viz. the Hôtel Dieu de Montreal, founded in 1664, and containing 37 religieuses professes, the Congregation de Nôtre Dame à Montreal, with 80 professes; the Hôpitalgeneral de Montreal, with 29 professes; the Hôtel Dieu de Quebec, with 58 religieuses professes; the Ursulines de Quebec, with 47 professes; and the Hôpital-general de Quebec, with 51 professes: all these establishments have novices and postulants, and it is but justice to add, that the numeries of Lower Canada are exemplary as to their management, and the piety and charity of their inmates.

The church of England establishment consists of a bishop (of Quebec) and 40 clergymen. The Presbyterian clergymen of the Church of Scotland are about 14 in number, and there are 12 Wesleyan ministers.

The ecclesiastical charges, voted in the last parliamentary estimates, will be found under the head of Finance.

The number of Churches in Lower Canada is about 30, One seventh of the whole of the lands in the townships is set apart for the Protestant church.

In Upper Canada the prevailing form of religion is that of the Established church, which is under

VOL. I.

X.

L STATE-

Canada is h are educular cony governenty-sixth ds of the oted from nt, or sell no longer Church is and edue rent of 000*l*. per es of the they are practise iemselves et with all z so well

is well as

id to the

y persua-

the superintendence of the Bishop of Quebec, whose subordinates are the Archdeacons of Toronto and Kingston, and about 40 clergymen,—the number of Protestant churches in the province being about It is calculated that the area of Upper Canada is 31,000,000 acres, of which 26,000,000 are capable of cultivation. One-seventh of which, or 3,700,000 are set apart for the maintenance of a Protestant clergy—that is, 18,000 reserved lots of 200 acres each. Archdeacon Strahan says, that this is not an extravagant provision, for judging from what takes place in the United States, each lot will not produce in a century, 201. per annum, making a total of 376,000l. which, divided among 2000 clergymen, (a very small number for a country as large as England) gives only 1881. per annum to each minister.

Independently of a clergyman of the established Church to each parish, there are ministers of several other persuasions. Of the Presbyterian Church, in connexion with the Church of Scotland, there are in Upper Canada, 21 ministers and preachers;—of the United Synod of Upper Canada, 20; of the Roman Catholic Clergy, 20; namely, one bishop and 19 priests, with 35 chapels built and building. The bishop receives 500l. per annum from Government, and the clergy 1000l. a-year divided among them as a Government appropriation. The Methodist Episcopal Church consists of 18,451 members; in York there are 250 members divided into 14 classes. The British Wesleyan Mission have three

ec, whose ronto and number of ng about er Canada are capawhich, or ance of a ed lots of says, that r judging ates, each er annum, ed among a country annum to

established
of several
a Church,
and, there
breachers;
a, 20; of
the bishop
building.
a Governed among
the Methomembers;
l into 14
ave three

preachers; The Primitive Methodists (whose doctrines are the same as the Wesleyans, from whom they differ in some points of church government, their district and annual conferences being composed of two parts laymen, and one part travelling preachers, for the purpose of preserving a just equipoise of power, and uniting all the intelligence and experience of their society in their church government) have five travelling and 14 local preachers, 250 members, and 14 district congregations.* Of the Baptists there are about 40 or 50 churches in Upper Canada, and as many ordained ministers, besides 35 ordained preachers or licentiates.

According to a recent Parliamentary Return, the 40 working clergy of the established church, among the stations of Upper Canada, have stipends of from 50l. to 130l. each, the majority being 100l. payable out of funds raised in the province; the 23 working clergy of the Romish Church, have salaries averaging 50l. each, and of the Church of Scotland there are 15 clergy with salaries of about 60l. each, all paid out of funds raised in the province of Upper Canada: the Archdeacons of York and Kingston, have 300l. each; the Prelate

^{*} Recent accounts from Kingston state, that the long contemplated union, between the British Methodists and their more numerous Episcopalian brethren, has been accomplished. Episcopacy is to be renounced, and a president to be sent out annually from the British Conference, with power to direct the affairs of the Canadian Conference; the vacancies that may occur to be filled up indiscriminately by the British and Canadian Conferences.

of the Romish Church styled Bishop of Regiopolis, stationed at York, has a salary of 500l. The total clerical charges on the colonial revenue of Upper Canada for 1832 were—for the Church of England, 4,430l.; Romish Church, 1500l.; Scotch Church, 1120l.; Presbytery Synod of Upper Canada for salaries to ministers, 700l.; Roman Catholics, 900l.; British Wesleyan Methodists, 900l.; Canadian Methodists, 600l.;—Total, 10,150l.

EDUCATION I am happy to say, is making rapid progress in both provinces,—the following is a recent General Statement of Education in the Province of Lower Canada, made from the Returns transmitted to the House of Assembly by the Visitors, named in virtue of the Act 1st William IV. chapt. 7.

regiopolis,
The total
of Upper
England,
Church,
unada for
cs, 900t.;
udian Me-

ing rapid ving is a the Pro-Returns the Visiilliam IV.

COUNTIES.	hools.	ry attend. School.	78.	ng 5 <i>i</i> 6 <i>d</i> . p lonth	er	No. Teac er:	chs	Population of each County.	Propor. of Inhab. in each School Dist.	One child, &c. •
	No. of Schools.	In ordinary attend ance at School.	Boys.	Girls.	Free.	Males.	Females.			
Bonaventure	7	203			73	5	2	8309	235	40
Gaspé	4	- 1				4		5003	298	
Rimouski	18	664	137	73	565	15	4	10061	303	15
Kamouraska	39	1231	118	99	1058	21	17	14557	428	12
L'Islet	27	994	206	195	760	18	9	13518		13
Bellechasse	54	1642	95	123	1535	28	26	13529	276	8
Dorchester	27	802	134	97	635	15	12	11946	398	15
Beauce	22	542	26	62	445	12	10	11900		22
Megantic	4	104	8	8	91	4		2283	134	22
Lotbiniere	58	1667	122	95	1450	36	21	9191	191	5
Nicolet	27	1091	313 62	140	811	16		12504	227	11
Yamaska	18,	664	21		626	10	8	9499	316	14
Drummond	10	342	21	29	282	8	2	3506	178	10
Sherbrooke	50	1270	,	1			49	7104	95	5
Stanstead	69	1976 1241	438	630	139	10	69 46	1030 6 8801	166	7
Missiskoui Shefford	50	595	187	216	138	2	24	5087		8
Richelieu	26	723	148	96	478	10		16149		19
Bourg de Sorel.	17	116	60	8	166	3	7 2	10149	.738	19
St. Hyacinthe	34	1336	473	302	847	21	13	15369	495	1)
Rouville	46	1766	422	367	1555	22	-	18115		ic
Vereheres	13.	600	127	81	249	9		12319		20
Chambly	22	844	174	107	348	18		15483		18
Laprairie	28	971	276	234	482	23	8	18497		19
L'Acadie	31	1154	231	188	790	18	13	11419		10
Beauharnois	41	1514	501	436	342	33		16859		i
Vaudreuli	12	260	119	89	120	11		13111		50
Outanuais	9	241	90	96		6		4786		20
Deux Montagnes	37	1332	300	225	640	27		20905		13
Terrebonne	15	900	160	140	600	10		15623		18
Lachenaie	18	650	153	112	321	13		-		14
L'Assomption	27	889	165	141	591	14		12767		14
Montreal, Cité	54		1245	1743	1097	42		27297		
Do. Comté	21	701	142	147	666	11		16476		2:
Berthier	37	1332	306	225	643	27	11	20225	412	1:
St. Maurice	49	1763	363	463	1073	29	23	16909	466	10
Champlain	27	826	25	11	824	12	15	6991	240	1
Portneuf	54	1726	180	146	1430	:15	19	12350	280	:
Quebec, Cité	49	3413	1918		975			27562		
Do. Comté	19	623	126	131	192		6	8611		1:
Montmorency	23	773	153	97	754	13	10	3743	220	
Saguenay	4	237	46	39	129	4	2	8385	399	3
Orleans	9	241	115	38	212	4	4	4349	434	18
	1216	43799	9015	9001	23805	670	635	511919		

[•] One child attends school to the undermentioned proportion of population.—(Heading of the last column.)

The foregoing table speaks volumes in favour of the Canadian House of Assembly—a committee of which body thus reports on the subject—

'In 1830, there were 981 schools; in 1831, 1216; teachers in 1830, 947; in 1831, 1305; scholars in 1830, 41,791; in 1831, 45,203.*

The number of scholars taught gratuitously has increased from 21,622, to 23,805. Those who pay, from 16,591 to 18,016.

The whole amount of expenses for elementary schools, paid out of the public chest, in 1830, was about 20,000*l*., in 1831, it will be about 26,000, giving an average for each scholar, in 1830, of 10s. 4*d*.; in 1831, of 11s. 2*d*.

'The proportion which the number of children, receiving elementary instruction, bears to the whole population, is about one in twelve throughout the province, instead of one in four, the proportion in the adjoining state of New York. The counties of Montmorency, Stanstead, Sherbrooke, and Lotbiniere, are the only counties out of 41 where nearly all the children, of a fit age to attend school, are receiving a school education. In some counties only one child in 12, and one in 10, are at school. The average throughout the province of the children at school is one out of three.'

The money paid towards public schools by the House of Assembly was, in 1829—6439l.; 1830—18,088l.; 1831—17,317l.; 1832—23,324l.; making in four years 65,168l. sterling, or 72,409l. currency, distributed through upwards of 2000 schools annually.

The lands granted to the Jesuits by the French Government, and which fell into the Crown on the

^{*} In 1829 the total number of children reported as receiving elementary education was only 18,410, of which 3675 were under the Royal Institution.

favour of unittee of

6; teachers 41,791; in

as increased 16,591 to

ry schools, 20,000*l*., in 3e for each

on, is about of one in York. The and Lotbiarly all the ng a school 2, and one province of

ls by the 0l.; 1830 23,324l.; 72,409l. of 2000

e French vn on the

l as receivwhich 3675 demise of the last of the Jesuits in 1800, have been granted by the government for purposes of education. Under a very bad system of management, however, these lands did not yield 50,000l. from 1800 to 1831,

Some alterations have been recently made for the purpose of distributing the elementary schools more equally over the province. The number of school districts, in 1833, was:—

Bonaventure, 22; Gaspé, 14; Rimouski, 35; Kamouraska, 34; L'Islet, 25; Bellechasse, 49; Dorchester, 37; Beauce, 67; Megantic, 17; Lotbiniere, 41; Nicolet, 41; Yamaska, 27; Drummond, 10; Sherbrooke, 51; Stanstead, 62; Missiskoui, 48; Shefford, 25; Richelieu, 29; St. Hyacinthe, 31; Rouville, 47; Vercheres, 17; Chambly, 35; Laprairie, 34; L'Acadie, 30; Beauharnois, 59; Vaudreuil, 24; Ottawa, 19; T. Mountains, 49; Terrebonne, 23; Lachesnaye, 21; L'Assomption, 36; Montreal, 18; Berthier, 48; St. Maurice, 36; Champlain, 27; Portneuf, 45; Quebec, 23; Montmorency, 19; Saguenay, 19; Orleans, 10.— Total, 1295 school districts.

For the higher branches of education there are various establishments; such as the Seminary of St. Sulpice, at Montreal; the New French College, at Montreal; M'Gill College, English, at the same place.

There are French colleges, also, at Quebec, Chambly, Nicolet, and St. Hyacinthe; and there are many high class public and private schools.

In several of the colleges there are professorships of divinity, medicine, anatomy, philosophy, mathematics, &c., and the chairs are all ably filled.

There are not such complete statistics showing the state of education in Upper Canada, as in the Lower Province, although upwards of half a million acres of land have been reserved for promoting public instruction, of which 225,944 have been reinvested in the Crown, in lieu of scattered reserves granted as an endowment to King's College; 66,000 acres have been set apart for the benefit of Upper Canada College, and 258,330 disposable acres for the extension of education. The legislature also grants from 4000l. to 8000l. per annum.

The annual charges for the Upper Canada College for 1832, were—Principal, 600l.; Vice Principal, 400l.; Mathematical Master, 300l.; two Classical do. 300l. each; French Master, 200l.; Drawing do. 2001.; Writing and Cyphering, do. 1501.; Preratory Master, 150l.—Total, 2,600l. There are upwards of 100 scholars in the respective forms of the The terms at the Upper Canada College are 30l. currency per annum for board and tuition, with some extra College dues. At the York National Central School, which gave instruction, in the year ending April 1833, to 402 boys and 235 girls, the terms for instruction to those who are unable to pay the higher terms, is one dollar per quarter; and no family is required to pay for more than two children, how many soever there be.

The scholars at public or free schools, in which

essorships y, matheed.

s showing as in the a million promoting been red reserves e; 66,000 of Upper acres for

ture also

la College
Principal,
Classical
Drawing
Ol.; Pree are upms of the
a College
I tuition,
National
the year
girls, the
le to pay

in which

; and no

children,

an academical education is given, are stated to have been in 1832 thus distributed:—

District.	Situation of School.	f Scholars.	Situation of District, School, Scholars						
Eastern	. Cornwall	40	Home	. York	0				
Ottawa	. Hawkesb	ury30	Gore	. Hamilton	1 40				
Bathurst	Perth	30	Niagara	Niagara.	26				
Johnstown.	. Brockvili	e 35	London	London.	40				
Midland	. Kingston	46	Western .	Sandwic	h30				
Newcastle .	. Cobourg	h 25							

In the common schools, there are 18,000 children, of both sexes receiving education.

The Press.—This novel and extraordinary element of civilization, and adjunct of national, as well as protector of individual liberty, is making rapid progress in Canada; where the journals are unstamped, the paper without an exciseable duty, and the advertisements exempt from tax. I have no separate return of the increase of the press in each province: but in both together, the number of newspapers was, in 1827, 17; in 1828, 20; in 1829, 27; in 1830, 30; and in 1831, 37. This information is derived from Parliamentary Papers. I think I may add that the present number is about 50; namely, 20 for Lower and 30 for Upper Canada.

Newspapers published in Montreal, and their Politics:—

1. Montreal Herald and Daily Commercial Gazette, published daily. (Tory.) 2. Montreal Herald, for the country, twice a week. (do.) 3. New Montreal Gazette, weekly. (do.) These three newspapers issue from the same press.—4. Montreal Daily Advertiser, daily. (Neutral.) 5. The Courier, three times a

week. (Tory.) 6. The Weekly Abstract, from the The three latter newspapers Daily Advertiser. issue from the same press. The Courier is for country circulation, and the Weekly Abstract being filled chiefly with the commercial information of the week, is filed by the merchants, and sent to Europe to their correspondents.—7. The Morning Sun, daily; containing advertisements only. 8. The Montreal Gazette, three times a week. (Tory), the oldest of the Montreal newspapers, and supposed to be the greatest in point of circulation.—9. The Settler, twice a week. (Tory.) 10. The Vindicator. twice a week. (Whig.) The foregoing eight newspapers are all in English.—11. L'Ami du Peuple, in French, twice a week. (Tory.) 12. La Minerre, in French, twice a week. (Whig.)

Published in Quebec:

13. Quebec Gazette, by authority, once a week. (Neutral.) 14. Neilson's Quebec Gazette, daily. (Tory.) 15. Quebec Mercury, three times a week. (Tory.) 16. Le Canadien, three times a week. (Whig.) The Gazette is in English and French. Neilson's Gazette is three days of the week in English, and the other three days in French. The Mercury is in English, and Le Canadien in French.

In the Country:

17. The Farmer's Advocate, or Township Gazette, published at Sherbrooke, in the Eastern Townships, in English, weekly. (Tory.) There were two other newspapers published in the Townships, the St. Francis Courier and Colonist: it is said that they were lately discontinued. — 18. L'Echo du Pays,

from the ewspapers rier is for struct beformation and sent to Morning . 8. The Yory). the pposed to The Set-Vindicator, ght news-Peuple, in

e a week.
y. (Tory.)
. (Tory.)
ig.) The
's Gazette
the other
English,

linerve, in

o Gazette, ownships, two other the St. that they du Pays, published at St. Charles, on the Richelieu, in French, weekly. (Whig.) 19. A new "Penny Magazine," printed in French, entitled L'Abeille Canadienne, is announced for publication; to be devoted to the interests of the people, but excluding polities.

The newspapers just enumerated are all conducted with ability; but, as may naturally be expected, with a good deal of party violence; the Whigs (4) supporting the House of Assembly, the Tories (10) the Government and Legislative Council. They are also abundantly supplied with advertisements; and as commercial speculations, independent of their value as political engines to either party, are found worthy the attention of capitalists. There are not at present, I believe, any monthly or quarterly journals.*

The fine arts are making no inconsiderable progress;† the Montreal Museum of Natural History, is increasing rapidly; and the Quebec Literary and Historical Society, is rising into notice; hopes are entertained, that when the existence of these institutions is more generally known in England, books, tracts and manuscripts, &c. will be sent to them gratuitously from the mother country. There are several public libraries; one in Quebec contains upwards of 6,000 volumes of standard and valuable

^{*} I do not know whether the "Montreal Museum," a monthly journal devoted to literature, be in existence this year. The published proceedings of the Historical Society of Quebec, not being periodical, are not taken into account.

[†] A concert was given during the present year, at Quebec, which would have been considered highly creditable in Paris or London.

works, and the Montreal public library is fast overtaking its elder brother of Quebec. The Mechanics' Institution, school societies, agricultural associations, &c. all indicate the rapid progress of mind in Lower Canada.

In Upper Canada the Press is also unstamped, paper unexcised, and advertisements free from tax; the consequence is, a rapid increase of this necessary element of civilization. There are thirty newspapers in the province; which have been thus classified on the occasion of Mr. Hume's recent letter; eighteen support the existing state of things: twelve oppose it. Three fully approved of Mr. Hume's letter, viz: the Correspondent, Advocate, and Reformer;—three partly approved of it, viz: the Brockville Recorder, Spectator (Kingston), and St. Thomas Liberal. Six Whig papers were opposed to it, viz: the Hamilton Free Press, British Whig (Kingston), British American Journal (St. Catharines), Niagara Reporter, Christian Guardian, and Granville Gazette (Prescott); -as were also the following Tory papers: Sandwich Emigrant, St. Thomas Journal, London Free Patriot, Western Mercury, Dundas Post, Niagara Gleaner, Canadian Wesleyan, Canadian Freeman, Patriot, Port Hope Wonder, Coburg Star, Belleville Standard, Hallowell Free Press, Kingsion Chronicle, Kingston Herald, Cornwall Observer, and Upper Canada Courier; one is omitted in the Canadian analysis; it is supposed the Toronto Recorder, a new Journal.*

^{*} A late number of the Canadian Courier says: within the last ten or twelve days we have received a copy of the first

lechanics'
associaof mind

ast over-

rom tax; its necesrty newspeen thus e's recent of things; d of Mr. ocate, and viz: the on), and were op-

s, British l (St. Cardian, and

o the folt. Thomas ury, Dun-

eyan, Car, Coburg

ess, King-Observer,

d in the onto Re-

within the f the first Another analysis states that ten Journals are Whig; four ultra Tory; ten moderate Tory; two Orange, or of doubtful character; one Literary, and one Official. The circulation of the Whigs is the greatest, but their advertising patronage not equal to that of the Tories. The Newspapers published in Toronto in 1834, were the Christian Guardian, Colonial Advocate, Canadian Correspondent, Patriot, Upper Canada Gazette, Courier, and Canadian Freeman. There is also a Canadian Magazine; an Almanac or two; and Annual Records, &c.

In the capital there are an Agricultural Society, a Mechanics Institute, a Medico-Chirurgical Society, Literary and Philosophical do.; Savings' Banks; various Hospitals and charitable institutions, and Schools; Temperance and Bible Societies, &c.

SOCIAL STATE.—The facts developed in the preceding pages, amply demonstrate the progress which the Canadas have made in all the elements of social

number of no less than four new papers which have been established in different parts of the province, viz.—The Brockville Gazette, well edited, and a little ultra tory in its politics; it has for its motto the following quotation from Bolingbroke: "Those who are preparing to build up a Government, should recollect that the Kingly power ought to form the basis, and the popular the superstructure; for, if you place a republic as the basis, and afterwards build a monarchy upon it, your building will fall into ruins on the slightest shock." The Phanix, at Belville. The Hamilton Free Press, edited with spirit and ability. The London Sun is published in the new Town of London, in the township of London, county of Middlesex, and district of London. It is very gratifying to observe these new sources of intelligence opening to the public in the different sections of this thriving colony.

wealth; indeed in no country, ancient or modern, have there been such rapid strides in civilization, as Upper Canada in particular has made; the progressive state of which may be estimated by the inland navigation now in full activity on Lake Ontario and the St. Lawrence, between Montreal and Kingston.

I may here add, that there is a daily steam-packet between Montreal and Quebec (180 miles), the usual fares for which were 20s. cabin, and 5s. steerage; but opposition has reduced the latter to 1s. From the number of steam-boats building, in every direction, and from the circumstance of the engines being now made at home, instead of in the mother country, we may expect yet greater facilities for travelling and communication in Upper Canada.

The stage and steam-boat line from Montreal to Prescott is the property of a joint stock company, under the title of "The Canada Steam-boat and Mail Coach Company."

le

V

e

t

t

F

The number of horses on the line considerably exceeds a hundred, and the coaches are of sufficient number, at each station, to accommodate a large number of passengers.

The steamer Henry Brougham is on Lake St. Louis.

The Brockville new steamer, built at the flourishing town whose name she bears, is one of the most beautiful models,—length, 144 feet; breadth of beam, 22 feet 10 inches; breadth on deck, 45 feet; and depth of the hold, 7 feet 6 inches in the clear. The promenade deck is 110 feet in length. She plies on Lake Ontario.

The Iroquois was the first boat that attempted to ascend the powerful rapids between the head of the Long Sault and Prescott. The engine of the Iroquois is on the horizontal principle, with a large wheel in the stern; her rudder is also on a novel plan, adapted to the navigation in which she is employed.

Galoup Rapid, and the Rapid Plat, can now be

Galoup Rapid, and the Rapid Plat, can now be ascended with ease,—a part of the St. Lawrence, proverbial for the extraordinary rapidity of its currents, and the romantic beauty of the surrounding scenery.

The United Kingdom is one of 120-horse power, high pressure. She leaves Prescott every Monday afternoon, touching at Kingston, Toronto, and arriving at Niagara every Wednesday evening.

The Cobourg is 152 feet in length on deck; 36 feet in breadth of beam; 11 feet in hold; and 418 tons burthen, by admeasurement. She is propelled by two low pressure 50-horse power engines. She leaves Prescott on her upward trip (on the arrival of Wednesday's stages from Montreal) every Thursday evening, arriving at Niagara on Sunday. She leaves that place on her downward trip every Monday afternoon, touching at Toronto, &c.

Steam-packets are constantly running between Prescott, York, and Niagara, and schooners every week to Rochester, Kingston, Hamilton, and every other direction.

The increased intercourse between Upper and Lower Canada may be judged of from the rapid growth of Prescott, on the St. Lawrence, in the route from Montreal to Kingston, and distant from the former 127 miles, and from the latter 62 miles. In

ntario and Kingston, um-packet, the usual steerage; s. From ery direcines being her countravelling

ontreal to company, t and Mail

nsiderably sufficient e a large

Lake St.

the most eadth of 45 feet; he clear. th. She 1815, the largest vessel employed for the transit of merchandise, between Kingston and Prescott, was one solitary schooner of only 40 tons burden. In 1833, there were 14 steam-boats, of different sizes, from 30 to 500 tons; and 50 schooners, from 40 to 150 tons. These are employed between Prescott and the ports on Lake Ontario, besides a number from Lake Erie, whose tonnages we could not ascer-The register tonnages of the steam-boats tain*. and schooners amount to 5,647 tons! This speaks volumes in behalf of the resources of the upper province, as well as of the industrious and enterprising spirit of its inhabitants. The number of buildings in Prescott, in 1815, was barely eight houses; in 1833, its number nearly 300; all excellent buildings, some of which are not surpassed in size and elegance by any in the province. Its population in 1815, In 1833, it numbered full did not exceed 50. Such is the rapid progress of agricultural improvement in Upper Canada, that she can supply from her own internal resources her whole population with every kind of food, while the export of her raw and manufactured materials pays for all foreign luxuries, and leaves a balance in her favour. Her exports of wheat last year were 69,948 bushels; and of wheat flour 48,809 barrels. This year (1835) her exports will nearly double that of last year—these are cheering prospects. Although the yearly increase of her population, by immigration and otherwise, has, for some years past, been great, yet it has not kept

^{*} Last year there were two steam-boats started on the Otonabee river, and one on Lake Simcoe.

e transit of escott, was ourden. ferent sizes, from 40 to en Prescott a number I not ascersteam-boats This speaks upper proenterprising of buildings houses; in t buildings, nd elegance n in 1815, nbered full igricultural can supply population ort of her all foreign our. shels; and (1835) her —these are ly increase erwise, has,

s not kept

urted on the

pace with the increase of her trade. Since 1825 the forwarding business at Prescott has more than doubled every three years: this year it will double that of last year. From these facts we should infer that the population must be in prospering circumstances. In 1815 the entire population of the upper province did not exceed 40,000 souls: in 1833, it exceeded 300,000; * having thus, in 18 years, increased more than seven-fold. In 1815 the business was little more than nominal; at present, it almost exceeds belief. Were we asked to explain this, we would state, it is to be attributed to the inexhaustible resources of the country, and enterprising habits of the people, who are deep and shrewd calculators, fond of enterprise, persevering, and determined in their dispositions and habits.

A gentleman writing from Chatham, on the Thames, in July last, says:—"We have now in progress a rail-road between this town to London, thence to Hamilton, on the head waters of Lake Ontario, which will connect Lakes Huron, St. Clair, Eric, and Ontario; and from the work already performed, I doubt not it will be quite equal to the far-famed Manchester rail-road. Ten years since, not a white inhabitant was within 20 miles of this town; we have now upwards of 18,000 active and industrious inhabitants in this township, with four mills, six pair of French bur stones, two breweries, many saw-mills,

^{*} A farm within the limits of the corporation, (Hamilton) was lately sold for 22,500 dollars! the same about six years ago being purchased for 1,500 dol. It is to be laid out in huilding lots.

&c. We have ten steam-boats, some of them upwards of 700 tons, plying between this and Lakes Michigan, Detroit, Godrich, Sandwich, Chipawa, Buffalo, &c., with one of the most productive soils in the world, that will yield 18 to 20 barrels of the finest white wheat per acre, without any manure, from 10 to 15 years to come. All British persons are entitled to 200 acres of land, at 15s. per acrepayment to be complete in 10 years. I would recommend all persons to come out whose property is dwindled at home." The writer proceeds to say: -" Settlers must work hard themselves, at the same time they should recollect it is on their own estates they are working, and that they have no rent, tithes. taxes, &c. to pay, except 6d. per acre per year, the government tax for making roads, bridges, &c. after the land has been reclaimed seven years. In this township we have two large Protestant churches, four Methodist meeting-houses, two Presbyterian, and two Quaker meeting-houses, a Roman Catholic chapel, three endowed schools, two newspapers (published three times a week), a ladies' boarding-school, an excellent commercial and classical academy; an agricultural society has also been established here; all creeds live here on very friendly terms, and much united,—endeavour to forward each other's views and interest by mutual good offices." There is no exaggeration in the foregoing picture; it is a noble proof of what Britons can accomplish.

An American journalist of the present year, speaking of the United States portion of Lake Erie, says, that the first vessel navigating its waters, under the American flag, was in 1796, which was a schooner

f them upand Lakes Chipawa. uctive soils rrels of the ny manure, ish persons per acre-I would rese property eds to say: at the same own estates rent, tithes. er year, the s, &c. after s. In this t churches, resbyterian, an Catholic apers (pubing-school, idemy; an ished here; , and much ner's views There is no t is a noble

ear, speak-Erie, says, , under the a schooner of 70 tons burthen. Up to 1810 there were not more than four or five other vessels of a similar size. 'Now,' says the American writer, 'Lake Erie appears like a frequented track in the highway of commercial nations. Its waters are navigated by 30 steam-boats, (exclusive of other American steamboats connected with them, and running on the Detroit river and Lake Michigan), and 150 sloops and The shipping on this lake has increased, in the three last years, from 6 to 18,000 tons. The tonnage entering the port of Buffalo * last year, was more than 200,000; and 100,000 passengers are estimated to have left it for the west. Previous to opening the canals last season, the tolls were reduced 28 1.2 per cent. on most of the products of the country, and 14 1-4 per cent. on merchandize. Notwithstanding this reduction, the amount of tolls received on the Erie and Champlain canals during the last season, is 1,464,059 dol. 99 cents, which is 234,776 dol. 51 cents more than the receipts of the preceding year."

* Buffalo is on the American shore of Lake Eric at its S. E. extremity, where the Niagara river commences to connect Eric and Ontario. The ever speculating Americans project entting a ship canal to connect these lakes, thus opening up the whole commerce of the Ohio territory, (which is connected with Lake Ontario by a canal, 397 miles, commenced in 1825 and completed in seven years, at a cost of £2,000,000 sterling!) to New York, and thus avoiding the tedious and dangerous navigation of the Mississippi, Gult of Mexico, and the Atlantic. A shrewd American merchant says, that unless the Yankees open a steam-boat communication between New York and the great lakes, their whole commerce from Superior downwards will centre in Montreal.

On the whole, Upper Canada holds out an eligible situation for emigrants of the higher class, and abundance of employment for those of the labouring community. To the former I should observe, that no person (except United Englishmen, Loyalists,* or those entitled by existing regulations to the Government free grants) can obtain any of the waste Crown Lands otherwise than by purchase: the sales take place under the direction of a Commissioner on the first and third Tuesday of every month in the different districts. The lands are put up at an upset price, of which notice is given at the time of advertising the sale, and the conditions are one-fourth of the purchase-money paid down—the remainder in three equal annual instalments, with interest at 6 per cent. payable on and with each instalment: when this is completed a patent for the lands is issued free of charge. The clergy reserves are sold on these terms -10 per cent. payable at the time, and the remainder in nine annual instalments of 2 per cent. each, with interest. There are occasional sales of town lots, &c. The general size of a township is 69,000 acres—12 miles by nine, say with nine lines of nine miles each, (called concession lines), 400 rods apart, upon each of which a narrow line is reserved for a road: there are also two cross or check lines, each at right angles to the concession lines, and three miles apart, upon which the corners of the lots are marked, 80

^{*} On the separation of the United States from Great Britain, those who preserved their allegiance to the British Crown and fled to Canada, were entitled to 200 acres of land each, by Act of Parliament.

rods apart; thus 400 rods deep, with 80 rods front, gives 200 acres to each lot, with a road in the front and rear of the farm.

It is difficult to ascertain the quantity of lands settled or ungranted in the province. In 1830, according to a document in the Surveyor-General's Office, the surveyed townships appeared thus:—

Granted prior to 1804, 4,500,000 acres; ditto since 1804, 3,800,000; to be settled by Colonel Talbot, 302,420; total granted, 8,602,426 acres. Remaining ungranted, 1,537,439 acres; Crown and Clergy reserves 2-7ths, 4,1-42,750; total, 5,680,189 acres.

Although a great part of the Crown reserves have been sold to the Upper Canada Company, and a very valuable part of them given to the University, it is estimated that there are still upwards of 5,000,000 acres of good land open for settlement without going north of the back line where 7 or 8,000,000 acres of excellent soil may yet be found. Exclusive of the lots remaining ungranted in the surveyed townships before mentioned, the rough estimate by Mr. Richards, the Commissioner of Land, at present available in round numbers is:—

In townships not surveyed from Luther to Zero, 730,000 acres; in the Newcastle district and joining the Home ditto, 550,000; in the western ditto, west of the Upper Canada Company, 350,000; in the London ditto, north of ditto, 340,000; in ditto, not yet purchased from the Chippewa Indians, 2,500,000 acres; total, 4,470,000 acres.

an eligible class, and labouring erve, that coyalists,* o the Gothe waste the sales ssioner on the in the ct an upset e of adverse-fourth of nainder in st at 6 per

hese terms remainder each, with on lots, &c.

when this

ied free of

acres—12 niles each, upon each

pad: there h at right hiles apart, narked, 80

ireat Britain, h Crown and each, by Act It must be self-evident, that for years to come, Upper Canada can find room for an immense population; its fertile soil, the productive nature of the fine climate, extensive water communication, and beautiful scenery, peculiarly fit it for the reception of British emigrants.

Lower Canada has certainly not kept pace in its advancement and prosperity with the Upper province: this may be accounted for partly by the disposition of the Canadians of French descent, and partly by the nature of the landed tenures along the St. Lawrence. It must, however, be admitted, that the political disputes in the Lower Province have tended much to unsettle men's minds, and to prevent emigrants of respectability from settling in the Colony: I trust that the disputes between the French and English party are drawing to a close; the main object of the former is, that the Legislative Council should be an elective chamber, chosen by a higher class of electors than those who exercise the franchise for returning members to the House of Assembly; and, secondly, that all the revenues raised within the province should be at the disposal of the representatives of those from whom it is levied. offer here no opinion on either of those points, they are fully treated of in my Colonial Policy, and will be settled, I trust, to the satisfaction of all parties, by his Majesty's Commissioners now in Canada. The tide of emigration has for some time been settling towards the North American continent, as shewn by the following returns:—

Emigrants to the British N. American Colonies and to the U. States.

	1825	1826	1827	1828	1829
To N. American Colonies	8741	12818	12648	12084	13307
To United States	5551	7063	14526	12817	15678
Total	14292	19881	27174	24901	28985
	1830	1831	1832	1833	1834
To N. American Colonies To United States				28808 29109	
	55461	81485			73134

Of the foregoing, a large number in the first line were for Upper and Lower Canada, and many who shipped themselves for New York did so for cheap conveyance, and on account of the winter season, afterwards passed over into Canada. The number of emigrants proceeding to Canada the first year after the peace was about 1,250; from that period the number has gradually increased, and the following shews the number who arrived in Quebec from 1819 to 1834:—

1819, 12,907; 1820, 11,239; 1821, 8,050; 1822, 10,468; 1823, 10,258; 1824, 6,515; 1825, 9,097; 1826, 10,731; 1827, 16,862; 1828, 11,697; 1829; 13,356; 1830, 24,391; 1831, 49,250; 1832, 51,422; 1833, 21,752; 1834, 30,933,—shewing a total in 16 years of 298,928 persons.

In conclusion, I may observe, that the father of a large family, or the young man without occupation at home, has, in the Canadas, ample scope for employment; and I trust that no mistaken views of

pace in its oper proby the discent, and along the itted, that nee have

to come, use popure of the tion, and

ing in the he French the main e Council

d to pre-

a higher the franse of Asues raised

sal of the levied. I ints, they

, and will ll parties, ada. The

settling

shewn by

expected commercial advantages may prematurely force those fine agricultural colonies into manufacturing communities, but that they become the granary of England, and continue as heretofore an invaluable addition to the British maritime empire.

In 1807 the gross revenue of Canada was about 30,000l.; in 1833 it was 227,314l. including 30,000l. payable to upper Canada as its share of the Custom dues received at Quebec on merchandise of general use.

The Emigrants arriving at Quebec and Montreal were from—

	1829	1830	1831	1832	1833	1834
England.	3,565	6,799	10,343	7,481	5,198	6,799
Ireland,	9,614	18,300	34,133	28,204	12,013	19,206
Scotland,	2,643	2,450	5,236	5,500	4,196	4,591
Total	15 999	97 540	40 819	51 195	91 407	20 806

The emigrants had, it was estimated, with them in 1832, specie to the amount of 700,000/l. sterling.

The foregoing returns sufficiently demonstrate the extent to which emigration has taken place. I close them with the following statement of the location of the settlers (the latest in my possession), and which shows how much Upper Canada is a fayourite with the emigrants.

1829	1830	1831	1832
3,565	6,799	10,243	17,731
2,643	2,450	6,354	4,379
9,614	18,300	34,133	27,631
123	451	424	164
	3,565 2,643 9,614	3,565 6,799 2,643 2,450 9,614 18,300	3,565 6,799 10,243 2,643 2,450 6,354 9,614 18,300 34,133

Total, 15,945 28,000 51,154 49,905 Emigrants to the Lower Ports, not included in

the above, for the years 1825, 27, 29, 30, 31, 32, 36,000.

EMIGRANTS INTENDING TO Settle in Proceed to Proceed to Grand L. Canada. Up. Canada. a Scotia. Total. &c. Male, and Female. Total. From ${1601 \atop 1033}$ 10502 8901 61966 England 15097 7229 ${2113 \atop 1512}$ { 14159 9829 { 16281 11350 Ireland ... 3625 23985 21 936 1546 ${12 \atop 10}$ 2494 1675 Scotland .. 2682 739 1136 1885 Neighbouring Pro-77 71 148 vinces ... New York 16 11 $8098 \left\{ \frac{24603}{17161} \right\}$ 41764 { Total 43 49905

N.B. The first line of figures in each column shows the number of males, while the second exhibits the number of females.

These details, I repeat, show the extent to which emigration has been carried, and the rate at which it is still progressing; whether an island like England is weakened by it, or one like Ireland, with a more dense population than China,* the reader will find discussed in my Colonial Policy, I proceed next to show the rates of wages and provisions, in order

* China with 352,866,012 mouths, on an area of 1,225,823 square miles, has 288 mouths to each square mile: Ireland with 8,000,000 mouths, on an area of 27,000 square miles, has almost 300 mouths to the square mile! England has 250 mouths to the square mile: Wales 110: Scotland 80 mouths to the square mile; the average for the United Kingdom being 220 mouths to each square mile. Whether nations should not, like bees, send out their annual swarms, in order to make room for new generations, is a question deserving consideration.

including are of the landise of

was about

ematurely

manufac-

e the gra-

ore an inmpire.

Montreal

with them . sterling. monstrate place. I

of the lossession), la is a fa-

1632 17,731 4,379 27,631 164

49,905 cluded in that those who are determined on emigrating may judge for themselves,

WAGES AND PRICE OF PROVISIONS.

The rate of wages at Kingston, Upper Canada, during the whole of 1833, was—for masons, 7s. 6d.; carpenters and joiners, 6s. 6d.; labourers, 3s. to 3s. 6d.; plastering, including materials, three coat work 1s. 8d. per yard; building, per toise, 12s. 6d. of ?2 solid feet, for labour only; no walls taken at less than two feet thick. The prices of country produce in the Market at Toronto, on the morning of Wednesday, the 9th July, 1834, were:—

Firewood, cord, 11s. 3d. a 12s. 6d.; beef, lb. $3\frac{1}{2}d$. a 4d.; eggs, doz. 7d.; cheese, 6d. a 7½d.; butter, lb. 7d. a 7½d,; oats, bushel, 1s. a 1s. 3d.; barley, do. 3s. 1½d.; wheat, 60 lbs. 3s. 9d. a 3s. 10d.; flour, fine, barrel, 18s. 9d. a 20s.—Montreal, July 5, 1834.

The following is an average of the prices of provisions in Lower Canada.

	January.		January.		May.		July.		September.		November.	
	8.	d.	s.	d.	8.	d.	s.	d·	8.	d.	8.	d.
Wheat, bls.	5 3	3	5	1	5	4	5	3 3 2 10	5	1	5	6
Maize, do.	3	10	3	3	3	2	3	3	3	3	3	1
Oats, do.	2	4	2	6	2	2 3 10	3	, 2	2	8	2	6
Barley, do.	3	6	3	8	3	10	3	10	3	10	3	10
Potatoes, do.	. 2	0	2	6	2	6	2	6	2	6	2	6
Butter, fresh, lb.	1 1	3	1	3	1	0	1	0	1	0	1	3
Do. salt, do.	0	11	0	11	0	11	0	9	Û	9	0	11
Cheese, lb.	0	5	0	6	0	5	0		0	5	0	6
Hay, 100 bundles	40	0	45	0	50	0	50		45	0	45	0
Straw, do.	12	6	12	6	15	0	15	0	15	0	12	6
Bread, 4lb. lcaf	0	7	0	7	0	7	0	7	0	7	0	6 7 8 3
Meat, stone	3	6	3	6	4	6	4		3		3	8
Beef, lb.	0	3	0	31	0	4	0	4	0	31		
Mutton, do.	0	4	0	314	0	5	0	5	0	44		- 4
Pork, do.	0	5	0	5	0	41	0	4 ફ	0	4	0	5
Veal, do.	0			6	0	5	0	44	0	4 1	0	6
Flour, 100 lbs.	15	0	16	0	14	9	14	0	14	0	14	6
Fine do. do.	14	6	15	0	13	0	13	6	13	9	14	0
Seconds, do. do.	13	0	13	6	12	10	12	0	12	ø	12	10

s.
r Canada,
s, 7s. 6d.;
3s. to 3s.
hree coat
12s. 6d. of
s taken at

ting may

of country

e morning

es of pro-

Prices at Montreal in 1834.]—Ashes, pot, per cwt. 22s. 6d a 23s.; pearl do. 23s. 6d. a 24s.; pork, mess, per barrel, 30s.; prime mess, do. 42s. 6d. prime, 55s. 3d.; lard, lb. $5\frac{1}{2}d.$ a 6d.; butter, salt, lb. 6d. a 7d.; flour, superfine, per barrel, Canada, 26s. 6d. a 27s.; fine do. 25s.; middling do. 17s. 6d. a 18s.; Tobacco, U. C. leaf, per lb. $5\frac{1}{2}a.$ 6d.; rum, Jamaica, per gall. 4s. 3d.; whiskey, Montreal, 1 to 2, 3s. 6d. a 3s. 9d.; Tea, twankey, per lb. 2s. $10\frac{1}{2}d.$; hyson skin, 2s. $7\frac{1}{2}d.$ a 2s. 9d.; hyson do. 4s. $4\frac{1}{2}d.$ a 4s. 6d.; coffee, per lb. 10d. a 11d.; sugar, Barbadoes, per cwt. 40s. a 42s. 6d.; iron, English, per cwt. 12s.; Swedes, do. 20s.; Russia, do. 22s. 10d. a 25s.; salt, Liverpool, per bushel, 1s. 3d. a 1s. 6d.

In Upper Canada the wages of labour are more likely to continue high than in Lower Canada, except in the eastern townships.

The wages at the Royal Engineer Office, Quebec.

Class	per de	ay in (cur.	Pa	v	Class p	er da	v in (ur.	P	ay.
	_	1831	l	18	32			18		13	832
			•	_		1		_			
		8. a	l.	s,	d.			8.	d.	8.	d.
Masons	1	6	0	6	0	Carpenters	1	4	6	5	0
	2	5	6	5	6	-	2	4	0	4	6
	3	5	0	5	0		3	3	6	4	0
	4	4	6	4	6	Smiths	1	4	6	4	6
	5	4	0	4	0		2	4	0	4	0
	6	3	6	3	в		3	3	6	3	6

Labourers, I class, 2s. 6d.

Labourers at the Cove, 3s. 6d. per day; better informed class, 5s.; boom men, 5s.: broad-axe do. 5s. to 7s. 6d.; narrow do. 4s. 6d. to 5s.; sawyers, 6s. 6d.; labourers on board ships, 3s. 6d. to 5s. per day, and found in the best of every thing. The same rate of wages, with occasional variations, still exists.

These statements will enable a man, who has no other wealth than his labour, or his skill as a tradesman, to estimate his value in Canada; where there

is still room for a population of many millions. The emigrant, who has a little capital with which to commence farming, may judge of the soil, from the following specimen of American farming, opposite the Canadian territory, according to a statement just received from the United States. Ten acres of orchard ground produced 25 tons of hay; 26 acres of maize, 1580 bushels; 4 acres of wheat, 140; 1 acre of flax, 600; 8 acres of oats, 560; 1 acre of barley 60; 2 acres of potatoes, 1000: 2 acres of vegetables fattened 400 chickens. Much of the industry of the American farmers is exercised in rearing cattle, hogs, and poultry, for the market of the towns. The hogs are fed chiefly on Indian corn, and the plenty of that kind of grain often makes it be given to them, when they might be fattened on much cheaper stuff. The rearing and feeding of cattle is carried on very systematically, and to a great extent; there being drovers, as in this country, who purchase the beasts from the farmers, and often drive them as far as 600 miles to he sold. New York consumes about 700 oxen per week, weighing on an average 55 stone of 14 lbs. each. Canada presents many other features deserving of the attention of the intending emigrant, and which a man of shrewd mind may gather from the foregoing statements.

lions. The which to , from the , opposite statement en acres of ; 26 acres at, 140; ! 1 acre of 2 acres of ch of the cercised in he market fly on Ingrain often ght be fatearing and ematically, ers, as in from the o miles to oxen per of 14 lbs. res deservgrant, and

r from the

CONCLUSION.

The preceding pages will, it is to be hoped, convey an accurate idea of the Canadas to the general reader, and enable him to estimate in some degree the progress and civilization of this highly important section of the British Empire; those who seek further details, as contained in elaborate statistical tables, will find abundant materials in the large Edition of my work.

In the present edition, I have not entered into any disquisition respecting the political disputes now unhappily prevailing in Lower Canada,but it may be necessary for the general reader to know, that two parties exist in the Province,—the one calling itself the French party, consisting of the descendants of the original French or Acadian Settlers,-the other being British and Irish emigrants and their descendants. It is difficult to estimate the numerical strength of these parties;those of French origin are stated by M. Papineau (who is the Speaker of the House of Assembly and their leader) at 525,000—while the British are reckoned at about 75,000. This, however, is incorrect; the latter are estimated by their party at 150,000; so far as to their numbers; with regard to their intelligence, wealth, and station in society,

there is less difficulty in forming a judgment; the British and Irish comprize according to the statement of the "Constitutional Association of Quebec," nearly all the merchants, the principal Members of the learned professions, a large body of skilful and wealthy artizans, mechanics, and a great number of respectable and industrious agriculturists, possessing extensive real estate, and holding by far the greatest portion of the capital employed in the pursuits of trade and industry.

The party, however, who by reason of the ex-

tended elective franchise return the greatest number of deputies to the House of Assembly, are the habitans or farmers of the province,—men of estimable character, simple habits, and but little experienced in political matters: they are consequently too liable to be influenced by designing individuals, who may wish to make a trade of agitation and turn it to their personal interest and pecuniary advantage. Such men avail themselves of the existence of every grievance, however slight, which they magnify to the greatest possible extent, and fan by unceasing efforts the smallest excitement into a flame. Government, on the other hand, have for a series of years done little or nothing to meet the coming storm; abuses of various kinds were permitted, pluralities of places sanctioned—and frauds left unpunished. The result has been, that a few men either really, or affectedly imbued with philanthropic views, have sown the seeds of dissension in the colony and are now reaping an abundant harvest. National

ment; the the staten of Queipal Meme body of and a great iculturists, ling by far yed in the

of the exst number the habiestimable xperienced iently too duals, who ind turn it advantage. e of every nagnify to unceasing me. The a series of e coming permitted, ds left unmen either pie views, olony and

National

prejudices have been appealed to by the leaders of the habitans—the British and Irish C ... onists have been denounced as foreigners, monopolists, and despots, and discord with its fell brand has lit a torch which time and judicious measures can alone extinguish: The House of Assembly demanded an unconditional control over the Crown (and other,) revenues;—this demand should have been met with calmness and acceded to, on the granting of a proper Civil list, whereby the chief officers of the Government,-the Judges, &c. should have been rendered independent of the annual vote of the House of Assembly. But no tact or discretion was used, and the Colonial officers would have gone without their salaries but for the loan of a sum of money from the Military or Commissariat Chest, whence the troops are paid by Great Britain, and which sum the French party hesitate to refund. The Government have now conceded what ought never to have been refused -namely the abolition of pluralities in the public offices,—the removal of political judges—and the settlement of the revenue and civil list; but a new demand has been made by the leaders of the French party; who, conscious that the Legislative Council, so long as it is elected by the Crown, is a bar to their proceeding, are anxious to make it elective by the people as in the United States. It is not within my province here to discuss this question; the full examination of so momentous a topic belongs to my Colonial Policy; but I would earnestly entreat all classes in the province to moderate their political animosities, to reflect that by

making the Colony a hot-bed for strife, they are not merely poisoning the sources of individual happiness, but essentially retarding the progressive improvement of their country. Every thing that is desirable for the welfare of the Settlement is attainable by mildness and calm remonstrance; and while on the one hand I would counsel the Govern. ment at home and at Quebec, to grant with a good grace, and in time, every liberal measure consistent with the wants and wishes of the people and the due prerogative of the Crown,—so on the other I would earnestly recommend the so called French party not to make demands which a little reflection will teach them England cannot at present grant, and even if she could, it is more than doubtful whether an elective Legislative Assembly would under present circumstances be adapted to the happiness of the colony.

By loyalty—by obedience to the laws—and by social concord, Canada will make more rapid strides in wealth and strength than she has even yet accomplished; and when the Canadians reflect that there are things dearer to mankind than riches or political power, they will not, I trust, rashly fling away the substance by grasping at the shadow,—they will remember that the neighbouring republic, with 2,000,000 African slaves within its territory, and a host of minor differences, now requires the utmost exertion to preserve its territorial integrity; and that sooner or later the present United States will be divided into a number of petty oligarchical republics, or consolidated in an empire, with a single

fe, they are ividual hapgressive imhing that is ment is attrance; and the Governwith a good e consistent ple and the n the other illed French tle reflection esent grant, an doubtful ably would

ted to the

ws—and by

more rapid nas even yet s reflect that an riches or rashly fling shadow,—ng republic, ts territory, nires the utlintegrity; nited States oligarchical with a single

despot swaying the destinies of millions. In fine, Canada has every thing to lose, and nothing to gain by revolutionary proceedings; and I fervently hope the day is far distant, when its innocent, brave, and hospitable people may, either by factious proceedings or coercive measures, be induced to forfeit that allegiance to the British Crown which it is their interest—their honour—and their duty to preserve inviolate.



FINIS.

PROSPECTUS

OF THE

BRITISH COLONIAL LIBRARY.

THE COLONIES of Britain are without a parallel in the history of the world. In each hemisphere, under every zone, and beneath various climes, ONE HUNDRED AND THIRTY MILLIONS OF human beings, differing in colour, language, laws, religion, institutions and manners, are linked together in a Maritime Empire, on which the sun never sets, and over whose vast and fertile area the blessings of civilization and Christianity are rapidly extending, diffusing light and life into every section of the habitable earth.

It has been a matter of surprise, that, while we have historical accounts of almost every other section of the Globe, of whatever extent or importance, we should be without any History of these invaluable possessions, now so closely connected with our country, and forming so vast and interesting a portion of the British Empire.

To supply this desideratum, and to lay before the public in a complete and popular form, and at an easily accessible price, the History of our several Colonies, separated as they are by geographical distinctions, and yet connected by political institutions and commercial intercourse, is the object of "THE BRITISH COLONIAL LIBRARY;" The work will be published in monthly volumes, illustrated with Engravings and Maps, and will embrace the History of the Conquest or Cession, and early settlement of each Colony, an account of the Climate, Geology, Natural History, Population, Government, Finance, Commerce, Manufactures, Staple Products, Monetary System, Religion, Education and the Press, Value of Property-moveable and immoveable, Military Defences, Social State, Character, Manners, Progress of Civilization, &c.; -- nothing, in fact, being omitted which may be useful to Emigrants, or serve to convey to the general enquirer an exact idea of the ACTUAL CONDITION of each Settlement; thus rendering the work one which will blend the useful with the agreeable-the instructive with the entertaining.

It remains only to be added, that the author has passed one-third of his life, either as an officer in His Majesty's service, or as a private individual, exploring the Colonies of the British Empire; that since his return to Europe his stores of information have been enriched by official documents, never before published, derived from the Colonial Office, the India House, the Board of Trade, the Custom-House, &c., and by many very valuable private and semi-official communications from the various Companies connected with the Colonies, the Governors of each Settlement, and numerous Merchants interested in their welfare in London and Liverpool, as well as in the Colonies themselves.

SYNOPSIS OF

THE

BRITISH COJ ONIAL LIBRARY.

In Monthly Volumes, Six Shillings each,

ILLUSTRATED BY ENGRAVINGS AND MAPS.

THE CANADAS, Upper and Lower.

- NEW SOUTH WALES, VAN DIEMEN'S LAND, SWAN RIVER, and SOUTH AUSTRALIA.
- THE CAPE OF GOOD HOPE, MAURITIUS, SEYCHELLES, the FALKLAND ISLANDS, ST. HELENA, and ASCENSION.
- NOVA SCOTIA, NEW BRUNSWICK, CAPE BRETON, PRINCE EDWARD'S ISLE, NEWFOUNDLAND, &c.
- THE WEST INDIES—Leeward Islands:—containing JAMAICA, ANGUILLA, TORTOLA, ST. KITTS, BARBUDA, ANTIGUA, MONTSERRAT, DOMINICA, the BAHAMAS, and HONDURAS.
- THE WEST INDIES—Windward Islands:—containing Barba-Does, St. Lucie, St. Vincent, Grenada, Tobago, Tri-Nidad, the Bermudas, Demerara, Essequibo, and Berbice.

BENGAL, MADRAS, and BOMBAY.

CEYLON, PENANG, MALACCA, and SINCAPORE.

SIERRA LEONE, the GAMBIA, CAPE COAST CASTLE, and ACCRA.

GIBRALTAR, MALTA, the IONIAN ISLANDS, HELIGOLAND, &c.

NEW BOOKS

PUBLISHED OR PREPARING FOR PUBLICATION,

RV

WHITTAKER AND CO.,

AVE-MARIA LANE, LONDON.

Travels, Geography, &c.

MODERN INDIA;

WITH ILLUSTRATIONS OF THE RESOURCES AND CAPABILITIES OF HINDOSTAN.

By HENRY H. SPRY, M.D., F.G.S.S., M.R.A.S. &c. of the B ngal Medical Service, &c.

In 2 vols. post 8vo., with a coloured Map of India, price £ 1. is. cloth.

SKETCHES OF GERMANY AND THE GERMANS, With a Glance at Poland, Hungary, and Switzerland, in 1834, 1835, and 1836.

By An Englishman, Resident in Germany.

In Two vols. 8vo., with Illustrations of interesting Localities and Costumes, a new Map of Germany, and Frontispieces in Oil Colours, by BAXTER, price 24s. cloth, lettered.

*** This work comprises a full development of the present social and political state of Germany, gathered from a long residence at Vienna; including notices of its commercial relations and views, and the operation of the Prussian Commercial League. Also, a Tour from the German Ocean to the Baltic; from thence through Berlin to Warsaw, on to Silesia and Bohemia; and through the greater part of the Austrian Empire to the Adriatic; with a Voyage down the Danube, from Ulm into Hungary.

LARY,

ch,

MAPS.

N RIVER, and

CHELLES, the

TON, PRINCE

ing JAMAICA, DA, ANTIGUA, Id HONDURAS,

ining Barba-Tobago, Trisequibo, and

E, and Accra.

GOLAND, &c.

Law Commissioners.

MR. INGLIS'S WORKS.

1.

A JOURNEY THROUGHOUT IRELAND,

During the Spring, Summer, and Autumn of 1834.

Fourth Edition, in one volume, revised, and illustrated by a Map of Ireland and a Chart of the Shannon, post 8vo. 12s.

*** This work, besides a personal narrative of a journey through every part of Ireland, and the ascent of the Shannon from its mouth to its source, contains ample notices of the condition of all classes of the people, and of the social and political aspect of the country; and a report upon the state of the poor, founded on the same instructions as were issued to the Poor

A PERSONAL NARRATIVE OF A TOUR THROUGH NORWAY, SWEDEN, AND DENMARK. Fifth edition, post 8vo., with a Map, price 9s. cloth.

Uniform with the foregoing,

A JOURNEY THROUGH THE NORTHERN PROVINCES OF FRANCE, THE PYRENEES, AND SWITZERLAND.

In 1 vol., price 10s. 6d. cloth.

SPAIN:

With an introductory chapter, giving an outline of the proceedings in the Peninsula since the lamented decease of the Author.

Third Edition. In 2 vols. post 8 vo., price 11. 1s. cloth.

The TYROL;

WITH A GLANCE AT BAYARIA. Third Edition. In 1 vol. post 8vo.

6.

SOLITARY WALKS THROUGH MANY LANDS, In 2 vols. price 16s.

7

The CHANNEL ISLANDS—JERSEY, GUERNSEY, ALDERNEY, &c.

Second Edition. 1 vol. price 12s. with Illustrations and Maps.

PEDRO OF PENAFLOR.

In 2 vols. post 8vo. price 16s.

THE BRITISH COLONIAL LIBRARY,

FORMING

A POPULAR AND AUTHENTIC DESCRIPTION

OF THE SEVERAL

COLONIES OF THE BRITISH EMPIRE,

AND EMBRACING THE

History — Physical Geography — Geology — Climate — Animal, Vegetable, and Mineral Kingdoms— Government—Finance— Military Defence—Commerce—Shipping—Monetary System— Religion—Population, white and coloured—Education and the Press—Emigration, Social State, &c. of each Settlement.

Founded on Official and Public Documents, furnished by Government, the Hon. Fast India Company, &c.

And dedicated, by express command, to the King.

BY R. MONTGOMERY MARTIN, ESQ., F.S.S. Illustrated by original Maps and Frontispieces, and handsomely bound in cloth and lettered.

Foolscap 3vo. price 6s. per volume.
Each volume is complete in itself, and is issued periodically, at intervals of not less than two months, and the whole work will not exceed 12 volumes.

Already Published.

Vol. I.—The CAPE OF GOOD HOPE, MAURITIUS, and SEYCHELLES.

Vol. II.—NEW SOUTH WALES, VAN DIEMEN'S LAND, SWAN RIVER, and SOUTH AUSTRALIA.

Vol. III.—The CANADAS, Upper and Lower.

Vol. IV.—The WEST INDIES, Vol. 1.—JAMAICA, HONDURAS, TRINIDAD, TOBAGO, GRENADA, the BAHAMAS, and the VIRGIN ISLES.

Vol. V.—The West Indies, Vol. 2.— Containing Barbaboes, St. Lucie, St. Vincent, Demerara, Essequibo, Berbice, Anguilla, Tortola, St. Kitts, Barbuda, Antigua, Montserrat, and Dominica.

Vol. VI.—Nova Scotia, New Brunswick, Cape Breton, Prince Edward's Isle, and Newfoundland.

Preparing for Publication.

Vol. VII.—GIBRALTAR, MALTA, the IONIAN ISLANDS, HELIGOLAND, &c.

BENGAL, MADRAS, and BOMBAY.

CEYLON, PENANG, MALACCA, and SINCAPORE.

SIERRA LEONE, the GAMBIA, CAPE COAST CASTLE, Accra, the FALKLAND ISLANDS, ST. HELENA and ASCEN-

тикоиси RK. s. cloth.

LAND,

ated by a

a journey

Shannon

the condi-

d political

f the poor,

the Poor

8vo. 12s.

834.

THERN NEES,

of the pro-

s. cloth.

LANDS,

ERNSEY,

s and Maps.

Published by Whittaker and Co.

ALGIERS;

With Notices of the Neighbouring States of Barbary.

By Perceval Barton Lord, M.D., M.R.C.S., of the Bombay Medical Establishment.

2 vols. post 8vo. with a Map and View of Algiers, 21s. cloth.

The DOMESTIC MANNERS of THE AMERICANS, By Mrs. Trolloff, Authoress of "Tremordyn Cliff," &c. Fourth Edition, 2 vols. post 8vo. with 24 plates, 21s.

Biography, Mistory, &c.

A GENERAL BIOGRAPHICAL DICTIONARY,

By John Gorton.

*** A new Edition, brought down to the present time.

In three thick 8vo. volumes, 2l. 2s. cloth lettered.

An Appendix may be had to the First Edition, price 8s. sewed.

BIOGRAPHIA BOREALIS;

Or LIVES of DISTINGUISHED NORTHERNS.

By HARTLEY COLERIDGE.

In 1 vol. 8vo. Illustrated with Portraits from Original Pictures, price 16s. cloth.

MEMOIRS OF NAPOLEON BUONAPARTE,

From the French of BOURRIENNE, Private Secretary to the Emperor.

Translated by John S. Memes, LL.D.

Complete in 4 vols. illustrated by a Portrait and Views, 18mo. price 10s. cloth.

The HISTORY OF ITALY;

From the Fall of the Western Empire to the Commencement of the Wars of the French Revolution.

By GEORGE PERCEVAL, Esq.

In 2 large vols. 8vo. price SOs.

The HISTORY OF THE OVERTHROW OF THE ROMAN EMPIRE,

And the formation of the principal European States. From original sources, Oriental and European, and comprising the latest elucidations of the Continental and English Antiquarians and Scholars.

By W. C. TAYLOF, LL.D., M.R.A.S., and F.S.S.

In one vol. 12mo. price 6s. 6d. cloth.

An HISTORICAL EPITOME OF THE OLD AND NEW TESTAMENTS, AND PART OF THE APOCRYPHA;

In which the Events are arranged in Chronological Order.

By A MEMBER OF THE CHURCH OF ENGLAND.

In 12mo. a New Edition, corrected and amended, with a variety of Engravings, price 6s. bound and lettered.

RICANS, Cliff," &c.

ARBARY.

no Bombay

21s. cloth.

IONARY,

nt time. tered.

e 8s. sewed.

n Original

MY TEN YEARS' IMPRISONMENT IN ITALIAN AND AUSTRIAN DUNGEONS.

By Silvio Pellico. Translated by Thomas Roscoz.

The Third Edition. Royal 18mo. 6s. cloth.

A MANUAL OF UNIVERSAL HISTORY AND CHRONOLOGY.

By H. H. Wilson, M.A., Boden Professor of Sanscrit, Oxford.

For the use of Schools.

In 12mo. price 4s. 6d. bound, and illustrated by three Maps.

*** This work differs from those in ordinary use, by the insertion of detailed notices of the leading occurrences of Asiatic History, and particularly of the history of India.

Miction, &c.

LA HOUGUE BIE DE HAMBIE,

A Tradition of Jersey.

An Historical Tale, with copious genealogical and antiquarian Notes, developing many minute and interesting particulars relative to the Norman Conquest; selected from the "Roman de Rou," and other Metrical Romances, and from various rare manuscripts and ancient documents.

By JAMES BULKELEY, Esq.

Embellished with numerous highly-finished Wood and Lithographic Engravings, 2 vols. 12mo. price 14s. LIAN

OE.

AND

Oxford.

Maps.

by the nces of a.

d antiing parrom the nd from ts.

od and

The FORSAKEN,

A Tale.

In 2 vols. post 8vo. price 16s.

GILBERT GURNEY,

By the Author of "Sayings and Doings," "Jack Brag," &c. Second Edition.

In 3 vols. post 8vo. price £1 11s. 6d.

LÖWENSTEIN, KING OF THE FORESTS.

A Tale.

By the Author of "Two Years at Sea." 2 vols. post 8vo., price 18s.

OUR VILLAGE;

Sketches of Rural Character and Scenery.

By MARY RUSSELL MITFORD.

A new Edition, illustrated by numerous Wood-cuts, in the highest style of the art, by BAXTER.

In three volumes, feelscap 8vo. bound, 24s.

The ROMANCE OF ANCIENT EGYPT.

Second Series of the ROMANCE of ANCIENT HISTORY.

By John Gunning Seymer, B.A.

In 2 vols. post 8vo., price £1.1s.

The ENGLISH BOY AT THE CAPE:

An Anglo-African Story.

By the Author of "Keeper's Travels."

In 3 vols. royal 18mo., embellished with Engravings, price 10s. 6d., half-bound and lettered.

The NAVAL SKETCH-BOOK, Second Series.

By Captain GLASCOCK, R. N., Author of "Tales of a Tar,"&c.

A new Edition, with several Illustrations, from Drawings by Schetky. 2 vols. post 8vo., 21s. cloth lettered.

WHITTAKER'S

SERIES OF FRENCH CLASSIC AUTHORS.

In royal 24mo. with Frontispieces and Vignettes.

ATALA, par Chatraubriand; et LA CHAUMIERE IN-DIENNE, par St. Pierre. 3s.

PAUL et VIRGINIE. Par St. Pierre. 2s. 6d.

ELISABETH; ou Les EXILES en SIBERIE. Par MADAME COTTIN. 2s. 6d.

HISTOIRE de CHARLES XII. Par Voltaire. 4s. 6d.

BELISAIRE. Par MARMONTEL. 3s.

Les AVENTURES de TELEMAQUE. Par Fenelon. 5s. NUMA POMPILIUS. Par Florian. 4s. 6d.

La HENRIADE, POEME. Par Voltaire. 3s.

ESTELLE, Pastorelle. Par Florian. 2s. 6d.

Les INCAS; ou, la Destruction de l'Empire de Pérou. Par MARMONTEL. 5s.

GONZALVE de CORDOUE; ou, Granade Reconquise. Par Florian. 5s.

GUILLAUME TELL; ou, la Suisse Libre; et Eliezer Nephthali. Par Florian. Ss.

HISTOIRE de GIL BLAS de SANTILLANE. Par Le SAGE. 2 tom. 10s.

ABREGE des VIES des ANCIENS PHILOSOPHES. Par Fenelon. 4s.

HISTOIRE de l'EMPIRE de RUSSIE sous PIERRE le GRAND. Par VOLTAIRE. 5s.

The BEAUTIES OF THE BRITISH POETS.

With a few introductory Observations. By the Rev. G. CROLY, D.D.

In 12mo, with several Engravings, price 7s. THE SECOND EDITION, ENLARGED.

The RURAL MUSE. POEMS.

By John Clare,

The Northamptonshire Peasant: Author of "The Village Minstrel," "The Shepherd's Calendar," &c.

In foolscap 8vo., illustrated with a View of the Poet's Cottage, and other Embellishments, in cloth, price 7s.

Natural Wistory and Gardening.

The only complete modern Natural History in the language.

THE ANIMAL KINGDOM,

Described and arranged in conformity with its organization,

BY THE LATE BARON CUVIER,

Member of the Institute of France, Sc. &c.

Translated, with large additional Descriptions of all the Species hitherto named, and of many not before noticed, and with other original matter, by E. GRIFFITH, F.A.S., Lieut.-Colonel C. Hamilton Smith, F.R.S., E. Pingeon, J. E. GRAY, F.R.S., and others.

This elaborate work is divided into the following classes,

each of which may be had separately :-

•	Yols.	ols. Demy Sve, Royal Sve.		Royal Svo Coloered.	Pruufe.	
MAMMALIA, with 200 Engravings	3		£ s. d.	£ s. d.	£, s, d	
AVES, with 150 Engravings	3	5 8 0	8 9 0	10 16 0	10 16 0	
REPTILIA, with 60 Engravings	1	1 16 0	2 14 0	3 19 0	8 12 0	
INSECTA, with 140 Engravings	ů.	4 4 0	8 6 0	8 8 0	8 6 0	
ANNELIDA, CRUSTACEA, and ARACH- NIDA, with 60 Engravings	1	1 16 0	2 14 0	3 14 0	3 19 0	
MOLLUSCA and RADIATA, with 64 Engravings	1	1 16 0	2 14 0	3 12 0	3 12 0	
PISCES, with 60 Engravings	i i	1 16 0	2 14 0	3 12 0	3 19 0	
POSSIL REMAINS, with 50 Engravings .	1	1 16 0	211 0	211 0	3 12 0	
CLASSIFIED INDEX	1	0 12 0	0 15 0	0 18 0	1 4 0	
THE WHOLE WORK COMPLETE	16	26 8 0	39 12 0	51 12 0	52 16 0	

s, price

ies. 'ar,"&c.

rawings ed.

ORS.

RE IN-

MADAME s. 6d.

ON. 5s.

ou. Par

onquise.

Eliezer

LE SAGE.

ES. Par CRRE le

The FEATHERED TRIBES OF THE BRITISH ISLANDS.

By ROBERT MUDIE.

With considerable Additions and Improvements, and embellished with numerous Engravings of Birds, carefully drawn and coloured by the best Artists, from real Specimens; and also by various Engravings on wood, illustrative of some of the more remarkable points in the Natural History of Birds.

A New Edition, in 2 volumes, post 8vo. 28s. cloth lettered.

Also by the same Author,

A POPULAR GUIDE TO THE OBSERVATION OF NATURE:

Or, Hints of Inducement to the Study of Natural Productions and Appearances in their Connexions and Relations; showing the great extent of knowledge attainable by the unaided exercise of the Senses.

In 18mo., price 3s. 6d. in cloth.

And,

FIRST LINES OF ZOOLOGY:

By Question and Answer. For the use of the Young. 18mo., with Engravings, price 6s. bound.

The ORNITHOLOGICAL GUIDE;

In which are discussed several interesting Points in Ornithology. Containing also a Catalogue Raisonné of the chief Works on Natural History, and a List of the Birds of Great Britain, with their scientific and common Names.

By CHARLES THOROLD WOOD.

Post 8vo., price 5s. cloth, lettered.

The SEA-SIDE COMPANION:

Or, Marine Natural History.

By Miss Roberts.

Foolscap 8vo., illustrated by numerous wood-cuts by BAXTER.
6s. 6d. cloth, lettered.

By the same Authoress,

The CONCHOLOGIST'S COMPANION:

Foolscap 8vo., with several superior wood engravings, the Second Edition, cs. 6d. cloth lettered.

Also, by the same,

The WONDERS OF THE VEGETABLE KINGDOM DISPLAYED.

12mo. 6s. cloth, lettered.

The HISTORY AND DESCRIPTION OF FOSSIL FUEL,

The COLLIERIES & COAL TRADE of GREAT BRITAIN.

By the Author of "Treatise on Manufactures in Metal," in Lardner's Cyclopædia.

In 1 vol. 8vo. Illustrated by various Wood-cuts, Price 14s. cloth.

The NATURAL HISTORY OF SELBORNE.

By the late Rev. GILBERT WHITE, M.A.

With Additions by Sir WILLIAM JARDINE, Bart.

Small 8vo. a New Edition, with 18 superior Engravings on wood by Branston, price cs. 6d. cloth lettered.

rish

d emrefully imens; f somo Birds.


ered.

TION

uctions showinaided

ung.

in Ornithe chief of Great es.



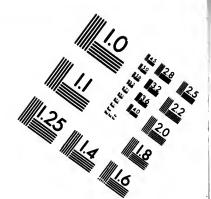
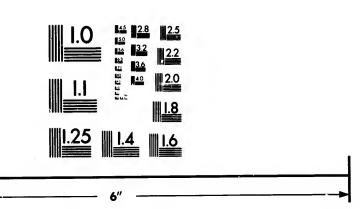


IMAGE EVALUATION TEST TARGET (MT-3)



Photographic Sciences Corporation

23 WEST MAIN STREET WEBSTER, N.Y. 14580 (716) 872-4503

TO THE STATE OF TH



The BOOK OF BUTTERFLIES, MOTHS, AND SPHINGES.

By Captain THOMAS BROWN, F.R.S., F.L.S., &c.

In 3 vols. 18mo. with numerous highly-coloured illustrative Engravings, price 10s. 6d. cloth.

The VILLA AND COTTAGE FLORIST'S DIRECTORY:

Being a familiar Treatise on Floriculture; particularly the Management of the best stage, bed, and border Flowers, usually cultivated in Great Britain. To which are added, Directions for the management of the Greenhouse, Hothouse, and Conservatory; with the different modes of raising and propagating Exotic Plants. Interspersed with many new physiological observations, and various useful lists.

By James Main, A.L.S.

The Second Edition, in foolscap 8vo. price 6s. cloth lettered.

The GREEN-HOUSE COMPANION;

Comprising a general course of Green-house and Conservatory practice throughout the year; a natural arrangement of all the Green-house Plants in cultivation; with a descriptive Catalogue of the most desirable to form a collection, their proper soils, modes of propagation, management, and references to botanical works in which they are figured. Also, the proper treatment of Flowers in Rooms, and Bulbs in Water Glasses.

In 8vo. with a coloured Frontispiece, the 2nd Edition, 12s.

The DOMESTIC GARDENER'S MANUAL;

Being an Introduction to Gardening. To which is added, a concise Naturalist's Calendar, and English Botanist's Companion; or, Catalogue of British Plants, in the Monthly order of their Flowering.

In 8vo. illustrated by several Engravings, 12s. cloth lettered.

, AND

cc.

lustrative

STS

eularly the ers, usually Directions and Conropagating ysiological

th lettered.

N;

onservatory nt of all the ptive Cataheir proper ferences to the proper ter Glasses. tion, 12s.

UAL;

is added, a nist's Comle. Monthly

th lettered.

FLORA DOMESTICA;

Or the Portable Flower Garden; being a familiar Description of all Plants now cultivated in Britain, with particular Instructions for the Treatment of Plants in pots. Illustrated by Quotations from the Poets.

In 8vo. price 10s. 6d. cloth lettered.

A CONCISE AND PRACTICAL TREATISE

On the GROWTH and CULTURE of the CARNATION, PINK, AURICULA, POLYANTHUS, RANUNCULUS, TULIP, HYACINTH, ROSE, and other Flowers; including a Dissertation on Soils and Manures, and Catalogues of the finest varieties of each Flower.

By Tuomas Hogg.

The 5th Edition, with coloured Plates, price 8s. cloth boards.

SYLVAN SKETCHES;

Or, Companion to the Park and Shrubbery;

Describing every variety of Forest Trees and Arboraceous Plants, with Directions for Planting.

8vo. price 10s. 6d. cloth lettered.

Miscellancous.

A HISTORY AND DESCRIPTION OF MODERN WINES;

With considerable Improvements and Additions; and comprising the last Parliamentary Reports on French Wines, and other statistical information.

By Cyrus Redding.

A New Edition, in 8vo. with Sixteen Engravings, price 16s. cloth lettered.

The PARLIAMENTARY POCKET COMPANION.

Contents :-All Peers of Parliament, their Ages, Marriages,

Residences, Offices, Church Patronage, &c.

Lists of Places returning Members, with their Population, £10 Houses, Assessed Taxes, prevailing Interests, &c. and several particulars connected with the last Election, including the number of Voters registered, the gross Poll at each Contest, and the Number who voted for each Candidate.

Members of the House of Commons, their Residences, Professions, Offices, Church Patronage, Political Principles and Pledges, the Places for which they formerly sat, and other

Particulars of their Public Life.

Lists of the Cabinet Ministers, the chief Public Functionaries, Parliamentary Agents, Officers of both Houses, Britsh and Foreign Ambassadors, &c.

Also, a Variety of Miscellaneous Information connected with the foregoing, and with the several Public Offices.

The whole carefully compiled from Official Documents, and from the personal Communications of Members of both Houses.

New Edition, carefully revised, and giving the latest state of the Representation, royal 32mo. Price 4s, bound and gilt.

The EXPERIMENTAL PHILOSOPHER.

By WILLIAM MULLINGER HIGGINS,

Author of "The Earth," late professor of Natural Philosophy at Guy's llospital, and Honorary Member of various Literary Institutions.

Illustrated by numerous Wood-cuts, uniform with "The Earth."

In 1 vol. royal 16mo. cloth lettered, price 9s. 6d.

A DICTIONARY OF THE ENGLISH LANGUAGE,

Greatly Improved. The Punctuation ascertained by a new, and simple notation. To which are prefixed, the Principles of English Pronunciation, and the Elements of Reading; with copious lists of Greek, Latin, and Scripture proper names, &c.

By G. Fulton, and G. Knight.

In 1 vol. square 12mo. price 4s. 6d. bound.

PRINCIPLES AND ILLUSTRATIONS OF MORBID ANATOMY;

Illustrated by A COMPLETE SERIES of COLOURED LITHOGRAPHIC DRAWINGS, from Originals by the Author. Adapted to the Elements of M. Andral, and to the Cyclopædia of Practical Medicine, with the latter of which it corresponds in size, and designed to constitute an Appendix to all works on the Practice of Physic, and to facilitate the study of Morbid Anatomy in connexion with Symptoms.

By J. Hope, M.D. F.R.S. Physician to the St. Mary-le-bone Infirmary, &c.

In one volume, royal 8vo., 5l. 5s. cloth, lettered.

The SECRETARY'S ASSISTANT;

Exhibiting the various and most correct Modes of Superscription, Commencement, and Conclusion of Letters, to Persons of every Degree of Rank, including the Diplomatic, Clerical, and Judicial Dignitaries: with lists of Foreign Ambassadors and Consuls. Also the Forms necessary to be used in Applications or Petitions to the King in Council, Houses of Lords and Commons, Government Offices, and Public Companies; with a Table of Precedency, and the Abbreviations of the several British and Foreign Orders of Knighthood.

By the Author of the Peerage and Baronetage Charts, &c. In a pocket volume, the Fifth Edition, 5s. cloth lettered.

The BOOK OF FAMILY WORSHIP;

Consisting of a Four Weeks' Course of Prayer, and Prayers suitable to the Festivals of the church, and other solemn Occasions; together with general Prayers for the Church, King, Clergy, Wives, Husbands, Children, Friends, &c. and General Benedictions.

By the Editor of the "Sacred Harp."

To which are added, JEREMY TAYLOR'S Sacramental Meditations and Prayers.

New and enlarged Edition, in post 3vo. with beautiful wood-cut Vignettes, by Baxter, in cloth, 7s. 6d.; and also, handsomely bound in Turkey Morocco, with gilt edges, 12s.

&c. and ncluding Contest,

ces. Pro-

ples and

NION.

arriages,

pulation,

nd other
'u. ctions, Britsh

onnected es. ents, and of both

est state and gilt.

ER.

al Philof various

with

Бd.

UAGE,
y a new,
ciples of
g; with
nes, &c.

An EXAMINATION OF THE ANCIENT ORTHO-GRAPHY OF THE JEWS,

And of the ORIGINAL STATE of the TEXT of the HEBREW BIBLE.

Part I., containing an Inquiry into the Origin of Alpha-Betic Writing; with which is incorporated an Essay on the Egyptian Hieroglyphics.

By CHARLES WILLIAM WALL, D.D.

Senior Fellow of Trinity College, and Professor of Hebrew in the University of Dublin.

In super-royal 8vo. illustrated by elaborate plates, price 15s, cloth lettered.

A DICTIONARY OF ENGLISH QUOTATIONS From the BRITISH POETS.

Part 1.—Shakspeare.—Part 2. Blank Verse.—Part 3. Rhyme. New Edition, in 3 vols. 12mo. 21s. cloth.

A DICTIONARY OF FOREIGN AND CLASSICAL QUOTATIONS,

With ENGLISH TRANSLATIONS, and illustrated by remarks and explanations.

By Hugh Moore, Esq.

In 1 volume, post 8vo. 12s. boards.

MACDONNEL'S DICTIONARY OF LATIN AND FRENCH QUOTATIONS.

To which are added many from the Greek, Spanish, and Italian Languages. Translated into English, with illustrations.

In 1 vol. 12mo. 7s. 6d. boards, the 9th edition, revised and improved.

RTHO-

of the

f Alpha-

Hebrew

es, price

TIONS

. Rhyme.

SSICAL

trated by

N AND

isir, and

ised and

The STREAM OF HISTORY:

Showing the Rise and Fall of Empires, and the Progress of the Arts, Sciences, and Literature of every Nation in the World, from the earliest ages to the year 1825.

Originally invented by Professor STRASS.

Mounted on rollers, price £1. 16s.

* This elegant and useful appendage to the library exhibits a clear and comprehensive view of the principal events of General History; and to those who have not opportunities or time for research, it may be truly said to be invaluable.

AN EPITOME OF UNIVERSAL CHRONOLOGY, HISTORY, AND BIOGRAPHY;

Forming a Companion to the "Stream of History."

By C. Hamilton.

12mo. Price 3s. 6d.

The WRITER'S AND STUDENT'S ASSISTANT;

OR, A COMPENDIOUS

DICTIONARY OF ENGLISH SYNONYMES;

rendering the more common Words and Phrases in the English Language into the more elegant and scholastic, and affording a choice of the most appropriate, from a variety of nearly the same Significations; with concise Notes, pointing out, in a familiar way, the Distinction between such words as are frequently (in error) used synonymously.

The Third Edition, very considerably improved and enlarged, 18mo. 3s. in cloth.

L'ITALIE; abrégée de "CORINNE, ou L'ITALIE." Par MADAME DE STAEL.

In 1 vol. 12mo. with Frontispiece, price 3s. 6d. cloth.

* This Book is peculiarly adapted for a French Class Book, as it comprises an example of the most elegant style of the French language, gives a very excellent account of Italy, and has an interesting story, which abounds with the purest sentiments and precepts.

WHITTAKER'S MODERN GENERAL ATLAS;

Comprehending all the Empires, Kingdoms, States, &c. in the World, constructed from the most correct authorities, and containing all the recent discoveries. To which are added, three Maps of Ancient Geography, the whole comprising 36 plates.

Neatly half-bound.

In 8vo., coloured outline, 12s.; full coloured, 15s.; in 4to. 18s. and 21s.

The MORAL AND POETICAL MISCELLANY:

Containing choice Selections from our most approved Poets, arranged under distinct Heads.

In 18mo. price 3s.

Classical and Philological Works.

ARISTOPHANIS COMŒDIÆ.

With a new Text and Scholia, revised by Professor BEKKER, of Berlin.

The Fragments, Indices, Latin Version, and the Annotations of Beck, Bentley, Bergler, Brunck, Burney, Couz, Dobree, Elmsley, Kuster, Porson, Reisig, Schutz, and others, are added.

5 vols. royal 8vo. 6l. 6s.—The same, 5 vols. demy 8vo. 3l. 15s.

The following Plays are sold separately:

AVES, 9s. NUBES, 12s. PLUTUS, 15s. RANÆ, 9s.

NOTÆ PHILOLOGICÆ ET GRAMMATICÆ IN EURIPIDIS TRAGŒDIAS;

Ex variis Virorum Doctorum Commentariis Maxima ex Parte selectæ, et Textui Matthiæano accommodatæ. In Usum Prælectionum Academicarum et Scholarum.

2 vols. 8vo., price 11. 4s.

TLAS;

es, &c. in rities, and ded, three 36 plates.

15s.;

LANY:

ed Poets,

orks.

BEKKER,

nnotations z, Dobree, thers, are

vo. 3l. 15s.

ICÆ IN

nxima ex In Usum

ÆSCHYLI PROMETHEUS VINCTUS.

With English Notes.

By JOHN GRIPFITHS, M.A., Fellow and Tutor of Wadham College, Oxford.

In 1 vol. 8vo., price 5s.

Also, by the same Editor,

ÆSCHYLI SEPTEM CONTRA THEBAS.
The Text of DINDORP. With English Notes.

1 vol. 8vo. 5s.

The GREEK TESTAMENT, with English Notes. By the Rev. Edward Burton, D.D., late Canon of Christchurch, and Regius Professor of Divinity.

2 vols., price 24s.

HERODOTI HALICARNASSEI HISTORIARUM LIBRI IX.

Codicem Sancrofti Manuscriptum denuo contulit necnon reliquam Lectionis varietatem commodius digessit THOMAS GAISFORD, A.M.

2 vols. 8vo., price 1l. 4s.

THE ILIAD OF HOMER,

Translated into English Prose, as literally as the different Idioms of the Greek and English Languages will allow: with Explanatory Notes

By a Graduate of the University of Oa oad.

The third edition, thoroughly revised and corrected; with additional Notes.

8vo., price 16s.

THE ODYSSEY OF HOMER,

Translated in the same manner as the foregoing. 8vo., price 16s.

HOMERI ILIADIS

Liber Primus, Studio GEORGII SYLVANI, accedunt quædam Anacreontis Carmina, cum Notis.

8 vo., 5s.

P. VIRGILII MARONIS OPERA,

In Tironum gratiam perpetua annotatione illustrata à CHR. GOTTL. HEYNE, edidit et suas animadversiones adjecit post curas Ernesti Car. Wunderlichii, l'ridericus Ernestus Ruhkopf.

8vo., 14s.

MARTYN'S GEORGICS OF VIRGIL,

With an English Translation and Notes.

8vo. boards, new edition, 16s.; with coloured plates, 1l. 1s.

Also, by the same,

THE BUCOLICS OF VIRGIL,

With an English Translation, &c. 8vo., 16s.; with coloured plates, 1l. 1s.

HORATII FLACCI OPERA,

Recensuit et illustravit F. G. Doering, accedunt indices locupletissimi. Editio nova, auctior et emendatior.

8vo., 18s.; super-royal, 1l. 11s. 6d.

HORATII FLACCI OPERA,

Cum selectis scholiis et observationibus BAXTERI, GESNERI, et ZEUNII. Editio nova, cum indice verborum et nominum copiosissimo: in usum SCHOLE CARTHUSIANÆ.

8vo., 10s. 6d.

HORATII FLACCI OPERA, in Usum Delphini. 8vo., 12s. bd.

HORATII FLACCI OPERA,

With Annotations in English, from the Delphin Commentaries and others.

By the Rev. H. PEMBLE.

8vo., 11s.

quædam

à Cur. jecit post Ruhkopf.

L,

s, 1l. 1s.

nt indices

Gesneri, nominum

lphini.

mentaries

JUVENALIS et PERSII SATIRÆ EXPURGATÆ,

With Explanatory Notes, &c., by E. OWEN, M.A.

12mo., 6s. 6d. bd.

THE SATIRES OF JUVENAL AND PERSIUS,

From the Texts of RUPERTI and ORELLIUS; with English Notes, partly compiled from various editions and translations, and partly original.

By CHARLES WILLIAM STOCKER, D.D., Vice-Principal of St. Alban's Hall; late Fellow of St. John's College, Oxford; and Principal of Elizabeth College, Guernsey.

In 1 vol. 8vo., price 14s. cloth.

The SATIRES OF JUVENAL AND OF PERSIUS,

Translated into English Verse, by WILLIAM GIFFORD, Esq.; with Notes and Illustrations.

In 2 vols. 8vo., 1l. 1s.

TACITI (CORNELII) OPERA,

Recognovit, Emendavit, Supplementis Explevit, Notis, Dissertationibus illustravit, G. BROTIER.

4 tom. 8vo., 2l. 16s.

The HISTORY of the PELOPONNESIAN WAR,
By Thucydides.

The Text according to BEKKER's edition, with some alterations. Illustrated by Maps, taken entirely from actual Surveys. With Notes, chiefly Historical and Geographical. By THOMAS ARNOLD, D.D., Head Master of Rugby School.

3 vols. 3vo., 2l. 8s.

Vol. II. 14s.; Vol. III. 16s. May be had separately.

XENOPHONTIS MEMORABILIA SOCRATIS;

Cum Apologia Socratis eidem Auctori Vulgo Adscriptæ; cum Textu et Notis Plurimis J. G. Schneideri, auxit Notis et Variis Lectionibus ex Simpsonio et Benwellio excerptis J. Greenwood, M.A., accesserunt Valckenaerii et Ruhnkenii Annotationes integræ.

8vo. 9s.; idem Latine, 8vo. 10s. 6d.

XENOPHONTIS CYRI EXPEDITIO,

Ex Recensione et cum Notis T. HUTCHINSON, A.M. 3vo., 9s.; with Latin, 10s.

XENOPHONTIS DE CYRI INSTITUTIONE,

Libri octo, ex Recensione et cum Notis T. HUTCHINSON, A.M. Grace et Latine.

8vo., 12s. bd.

LEXICON HEBRAICUM ET CHALDAICUM;

Complectens voces omnimodas quæ in Sacris Bibliis exstant: exemplorum Biblicorum copia et locorum difficilium ex Hebræorum Commentariis explicatione, auctum et illustratum. Accesserunt Lexicon breve Rabbinico-Philosophicum, et Index Latinus. Studio Johannis Buxtorfii. Editio nova, sedulo recensita.

8vo., 16s.

A GRAMMAR OF THE HEBREW LANGUAGE,

With an Appendix on the Anomalies of Verbs. By H. D. OPPENHEIM, Teacher of Languages. 8vo., price 9s.

CORNELII SCHREVELII LEXICON MANUALE,

Græco-Latinum et Lutino-Græcum; studio atque opera Josephi Hill, Johannis Entick, Gulielmi Bowyer, necnon Roberti Watts, et Caroli Tayler, vocabulorum duodecim quasi millibus auctum. Ad calcem adjectæ sunt sententiæ Græco-Latinæ, quibus omnia Gr. linguæ primitiva cemprehenduntur: item Tractatus duo; alter de resolutione verborum, de articulis alter; uterque perutilis, et æque desideratus. Editio XXII., prioribus auctior et emendatior.

8vo., 12s. bound.

GRÆCÆ SENTENTIÆ:

A Delectus of Maxims, Sentiments, and Precepts, selected from the Greek Profane Writers and the New Testament.

New edition, with additions by the Rev. W. TROLLOPE.

12mo., 3s. 6d.

O, A.M.

IONE, son, A.M.

ICUM;

s exstant: um ex Helustratum. hicum, et 1. Editio

UAGE,

ages.

on

que opera
Bowyer,
cabulorum
ectie sunt
primitiva
resolutione
æque deendatior.

s, selected l'estament.

THE ART OF LATIN POETRY;

Founded on the work of M. C. D. Jani. By a Master of Arts. 8vo., 8s.

CLAVIS HOMERICA;

Or a Lexicon of all the Words which occur in the Iliad.

Translated from the original, with corrections and additions.

By JOHN WALKER, A.B.

Fourth edition, 12mo. 9s. bound.

CLAVIS HOMERICA, à S. Patrick. 8vo., 10s.

THE ELEMENTS OF GREEK PROSODY.

Translated from the German of Dr. FRANZ SPITZNER, by a Member of the University of Oxford.

Price 6s. sewed.

The ELEMENTS OF GREEK ACCENTUATION.

Translated from the German of Dr. KARL GOETTLING, by a Member of the University of Oxford.

Price 5s. sewed.

EXERCISES FOR GREEK VERSE.

By the Rev. EDMUND SQUIRE, M.A. Second edition. 12mo., price 5s. 6d. cloth.

KEY TO DITTO.

12mo., 4s. 6d. cloth.

A GREEK-ENGLISH SCHOOL LEXICON,

Containing all the words that occur in the books used at school, and in the under-graduate course of a collegiate education.

To which is added, a DICTIONARY OF PROPER NAMES. By the Rev. THOMAS DIX HINCKS, M.R. Inst., Professor of Hebrew in the Belfast Institution.

CONSTABLE'S MISCELLANY,

COMPRISING THE FOLLOWING POPULAR AND ORIGINAL WORKS. History.

An Historical View of the Manners, Costume, Arts, Literature, &c. of Great Britain. By R. Thompson, Esq. 2 vols. The History of Oliver Cromwell. By Dr. Russell. 2 vols.

Life of Mary Queen of Scots. By H.

G. Bell, Esq. 2 vols. Life of King James the First. By R.

Life of King James the First. By K. Chambers, 2 vols.
History of the Rebellions of Scotland.
By R. Chambers, 5 vols.
The History of the Civil Wars of Ireland.
By W. C. Taylor, LL.D. &c. 2 vois.

Life of the famous Sir William Wallace, of Elderslie. ByJ. D.Carrick, Esq. 2 vols. Memorials of the Late War. 2 vols. Bistory of the Principal Revolutions

in Europe. From the freuch of C. W. The Historical Works of Frederick Schiller, from the German. By G. Moir,

Esq. 2 vols.

The General Register of Politics,

Ine General Register of Politics, Science, and Literature, for 1827.
History of Chivalry and the Crusades, by the Rev. H. Stebhing, M.A. 2 vols. Memoirs of Napoteon Bonaparte, from the French of Bourrienne. By J. S. Memes, L.D. 4 vols.
The Achievements of the Knights of Malte.

Malta. By A. Sutherland, Esq. 2 vols. History of the Ottoman Empire, from its Establishment in 1326, to 1828. By

its Establishment in 1326, to 1828. By E. Upham, Esq. 2 vos. History of the War of Independence in Greece. By T. Keightley, E. 2 vols. History of Remarkable Conspiracies, connected with European History. By J. P. Lawson, M.A. 2 vols. History of the Conquest of Mexico; comprising the Life of Heroau Cortes. By Don Telesforo de Trueba. History of the Conquest of Pern by

History of the Conquest of Peru by the Spaniards. By Dea Telesforo de Trueba, 1 vol.

Biography.

Memoirs of the Empress Josephine. By J. S. Memes, Esq. LL.D. Life of Robert Burns. By J. G. Lockhart, LL.D.

Memoirs of the Marchioness de la Rochejaquelein. With a Prefac Notes, by Sir Walter Scott, Bart.

Natural History.

Selections of the Most Remarkable Phenomena of Nature, By H. B. Bell, Esq. Natural History of Seiborne. By the iate Rev. G.White, M.A.; with Addutions, by Sir W. Jardine, Bart. A Popular Guide to the Observation

of Nature. By R. Mudic.

American Ornithology of Alexander Wilson and C. Lucien Bonaparte, with Notes and Additions, by Professor Jameson. 4 vols

The Book of Butterflies, Moths, and Sphinges; with 168 coloured Engravings. By Capt. T. Brown, P.R.S. &c. 3 vots.

Voyages, Travels, etc.

A Personal Narative of a four through Norway, Sweden and Denmark. By H. D. Ingin.

By H. D. Ingus.

A Journey through the Northern Provinces of France, the Pyrenees, and Switzerland. By H. D. Inglis. 2 vois.
Journal of a Residence in Normandy, By J. A. St. John, Esq.

An Autumn in Italy. By J. D. Sinclair,

Esq. A Tour in Germany, in 1820-21-22. By

J. Russell, Esq. 2 vois.

Narrative of a Pedestrian Journey through Russia and Siberian Tartary. By Capt. J. D. Cochrane. 2 vols. Caprain Hall's Voyages. 3 vols. Mariner's Account of the Natives of the Tonga Islands, in the South Pacific Ocean. 2 vols.

Voyages and Excursions on the East Coast. and in the Interior of Central

Coast, and in the Interior of Central America. By O. W. Roberts. Symes' Embassy to the Kingdom of

Ava. 2 vois.

Fine Arts.

History of Sculpture, Painting, and Architecture. By J. S. Memes, LL.D.

The History of Music. By W. C. Stafford.

Religion.

Converts from Infidelity. By Andrew Crichton. 2 vols.

Evidences of Christianity. By Venerable Archdeacon Wrangham. By the

Miscellaneous.

Adventures of British Seamen. By H. Murray, Esq. F.R.S.E.

Table Talk; or Selections from the

Perils and Captivity. 3 vols. Shipwreeks and Disasters at Sea. By C. Redding, Esq. With numerous En-gravings. 2 vols.

Eighty-one Volumes, 18mo., bound in cloth, price Ten Guineas. 31. öd. per volume, separately. Each volume contains at least STO pages, the print being of a good size; has a Viguette Title-page, and is otherwise tilustrated by Maps, Pottratts, &c.

ъ.

ANY, RIGINAL WORKS.

do di charge de la la rea della care la

Register of Politics, rature, for 1827. alry and the Crusades. ebbing, M.A. 2 vols. oleon Bonaparte, from lourrienne. By J. S. ols. nts of the Knights of therland, Esq. 2 vols. Ditoman Empire, from in 1826, to 1828. By 2 vols.

in 1326, to 1876. By 2 vo.s. Yar of Independence Keightley, E 2 vols. arkable Conspiracies, uropean History. By A. 2 vols. Couquest of Mexico; fe of Heroan Corteade Trueba. Conquest of Peru by By Doa Telesforo de

e Marchioness de la With a Preface and ter Scott, Bart.

hology of Alexander cien Bonaparte, with tions, by Professor

utterflies, Moths, and s cotoured Engravings. n, F.R.S. &c. 3 vots.

Pedestrian Journey and Siberian Tartary. ochrane. 2 vols. Voyages. 3 vols. unt of the Natives of s, in the South Pacific

xcursion... on the East e Interior of Central W. Roherts. y to the Kingdom of

f Music. By W. C.

Christianity. By the acon Wrangham.

vity. 3 vols. Disasters at Sea. By With numerous En-

Ten Guineas.

of a good size; has a ps, Portraits, &c.

