CIHM Microfiche Series (Monographs)

2

ICMH Collection de microfiches (monographies)



Canadian Institute for Historical Microreproductions / Institut canadian de microreproductions historiques




Technical and Bibliographic Notes / Notes techniques et bibliographiques

The Institute has attempted to obtain the best original copy available for filming. Features of this copy which may be bibliographically unique, which may alter any of the images in the reproduction, or which may significantly change the usual method of filming are checked below. L'Institut a microfilmé le meilleur exemplaire qu'il lui a été possible de se procurer. Les détails de cet exemplaire qui sont peut-être uniques du point de vue bibliographique, qui peuvent modifier une image reproduite, ou qui peuvent exiger une modification dans la méthode normale de filmage sont indiqués ci-dessous.

X	Coloured covers /		Coloured pages / Pages de couleur
	Couverture de couleur		Pages damaged / Pages endommagées
	Covers damaged /		
	Couverture endommagée		Pages restored and/or laminated / Pages restaurées et/ou pelliculées
	Covers restored and/or laminated /		
	Couverture restaurée et/ou pelliculée	\checkmark	Pages discoloured, stained or foxed / Pages décolorées, tachetées ou piquées
	Cover title missing / Le titre de couverture manque		Pages detached / Pages détachées
	Coloured maps / Cartes géographiques en couleur		Showthrough / Transparence
	Coloured ink (i.e. other than blue or black) /		
	Encre de couleur (i.e. autre que bleue ou noire)		Quality of print varies /
			Qualité inégale de l'impression
	Coloured plates and/or illustrations /		
	Planches et/ou illustrations en couleur		Includes supplementary material / Comprend du matériel supplémentaire
	Bound with other material /		
	Relié avec d'autres documents		Pages wholly or partially obscured by errata slips, tissues, etc., have been refilmed to ensure the best
	Only edition available /		possible image / Les pages totalement ou
	Seule édition disponible		partiellement obscurcies par un feuillet d'errata, une pelure, etc., ont été filmées à nouveau de façon à
\checkmark	Tight binding may cause snadows or distortion along interior margin / La reliure serrée peut causer de		obtenir la meilleure image possible.
	l'ombre ou de la distorsion le long de la marge intérieure.		Opposing pages with varying colouration or discolourations are filmed twice to ensure the best possible image / Les pages s'opposant ayant des
	Blank leaves added during restorations may appear within the text. Whenever possible, these have been omitted from filming / II se peut que certaines pages blanches ajoutées lors d'une restauration apparaissent dans le texte, mais, lorsque cela était possible, ces pages n'ont pas été filmées.		colorations variables ou des décolorations sont filmées deux fois afin d'obtenir la meilleure image possible.
\checkmark	Additional comments / Various pagings. Commentaires supplémentaires:		

This item is filmed at the reduction ratio checked below / Ce document est filmé au taux de réduction indiqué ci-dessous.



The copy filmed have has been reproduced thanks to the generosity of:

National Library of Canada

The images appearing here are the best quality possible considering the condition and legibility of the original copy and in keeping with the filming contract specifications.

Original copies in printed paper covers are filmed beginning with the front cover and ending on the last page with a printed or illustrated impression, or the back cover when appropriete. All other original copies are filmed beginning on the first page with a printed or illustrated impression, and ending on the last page with a printed or illustrated impression.

The last recorded frame on each microfiche shall contain the symbol \longrightarrow (meaning "CON-TINUED"), or the symbol ∇ (meaning "END"), whichever applies.

Maps, pletes, charts, etc., may be filmed at different reduction ratios. Those too large to be entirely included in one exposure are filmed beginning in the upper left hand corner, left to right and top to bottom, as many fremes as required. The following diegrams illustrate the method: L'exemplaire filmé fut reproduit grâce à la générosité de:


Bibliothèque nationale du Canada

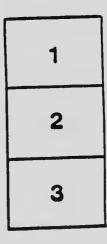
Les images suivantes ont été reproduites avec le plus grand soin, compte tenu de la condition et de la netteté de l'exemplaire filme, et en conformité evec les conditions du contret de filmege.

Les exempleires origineux dont le couverture en pepier est imprimée sont filmés en commençant par le premier plat et en terminent soit par la dernière page qui comporte une empreinte d'impression ou d'illustration, soit par le second plet, selon le ces. Tous les autres exemplaires originaux sont filmés en commençent par la première page qui comporte une empreinta d'impression ou d'illustration et en terminant par le dernière page qui comporte une telle empreinte.

Un des symboles suivants appareitra sur la dernière image de chaque microfiche, selon le ces: le symbole → signifie "A SUIVRE", le symbole V signifie "FIN".

Les certes, planches, tebleeux, etc., peuvent etre filmés à des taux de réduction differents. Lorsque le document est trop grand pour être reproduit en un seul cliché, il est filme à partir de l'angle supérieur gauche, de gauche à droite, et de haut en bas, en prenant le nombre d'imeges necessaire. Les diagrammes suivants Illustrent le méthode.






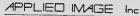
1	2	3	
4	5	6	

÷

MICROCOPY RESOLUTION TEST CHART

(ANSI and ISO TEST CHART Na. 2)





1653 East Main Street Rochester New York 14609 USA (716) 482 - 0300 - Phone (716) 288 - 5989 - Fdx

Canada Department of Mines

10. P. L. REONDEN, M. E. Ster R. G. M. CONNECE: Deputy Manster

Geological Survey

Museum Bulletin No. 25

GEOLOGICAL SERIES, No. 34

MARCH 26, 1917


RECENT AND FOSSIL RIPPLE-MARK

by

E. M. Kindle

OTTAWA Government Printing Bureau 1917

No. 4658



CONTENTS.

Introduction	PAGE
Introduction	1
Recent ripple-mark.	3
General considerations.	-
Field work and methods	5
Wind ripple-mark	8
Asymmetrical ripple-mark.	12
Symmetrical ripple-mark.	23
Ripple-mark of imbricated or complex pattern	
Interference rinnle-mark	29
Interference ripple-mark.	34
Current-mark	- 36
Depth to which ripple-mark extends	38
rossil ripple-mark and its interpretation	43
Fossil ripple-mark characteristics and horizons	43
Ripple-mark as a criterion of marine or lacustrine sediments	••
Palæoreographic significance of significance of significance of	48
Palæogeographic significance of ripple-mark	53
Order of succession indicated by ripple-mark	54
Cross bedding	55

ILLUSTRATIONS.

PLATE	EI	. A	Ripple-mark on a sand dune near Wellington, Ont	57
		B	Ripple-mark and wind excavation around a stump on	51
			a sand dune near Wellington, Ont	57
		С	. Margin of an advancing dune, Sand Banks, Ont	57
	П.	Α	. Plaster cast of wind-made ripple-mark from dune near	51
			Wellington, Ont	59
		B	. Plaster cast of curved wind-made ripple-mark from	39
			dune west of Port Colborne, Ont	59
	,	A	Brook with rippled surface	61
		B	Grass river, New York	61
	1V.	Α.	Brook flowing over sand, Hemlock lake, Ottawa	63
		B.	Prc le view of brook shown in A	63
	- V.	Α	and B. The bore ascending the Petitcodiac river,	05
			Moncton, N. B.	65
	VI.	Α	and B. High and low tide in bay of Fundy, Port	05
			Lorne, N. S.	67
	VII.	Α.	Current ripple-mark, Windsor, N.S	69
		Β.	Current ripple-mark, Windsor, N.S.	69
١	VIII.	Α.	Asymmetrical ripple-mark, St. Mary bay, N.S	71
		Β.	Asymmetrical ripple-mark, Avon river, Windsor, N.S.	71
			, windsor, windsor, windsor, w.S.	11

.

.1

_	PAGE
PLATE IX. A. Asymmetrical ripple-mark modified by waves, Avon	PAGE
river, N.S. B. Plaster cast of ripple-mark of large amplitude, Kings-	73
port, N. S.	7.3
X. A. Plaster cast of asymmetrical ripple-mark, Windsor, N.S.	
B. Plaster cast of asymmetrical ripple-mark, Avon river, N. S.	75
AL A. Flaster cast showing detail of asymmetrical ripple	75
B. Plaster cast of ripple-mark formed by river current	77
St. Lawrence river, at Lanoraie, One	77
And A Asymmetrical ripple-mark of irregular pattern Kinge-	
port, N. S.B. Ripple-mark interrupted by small boulders, Columbia	79
XIII. A. Irregular basin structure, Avon river, N.S.	79
B. Scalloped and terraced beds of sand, Avon river, N.S.	81 81
AIV. A. Ripple-mark of in-squar pattern, Annisonam Mass	83
B. Int. 'ated ripple-mark, Annisquam, Mass	83
XV. A. Current ripple-mark with fine cross ripples, Avon	
B. Current ripple-mark with cross ripples developed	85
furtpor than in A, Avon river, N.S.	85
C. Current ripple-mark altered to rows of irregular knobs	0.9
Avon river, N. S.	85
B. Plaster cast of current mark, middle ground her	87
mouth of Avon river, N.S. XVII. A, B, and C. Plaster casts of types of current mark	87
XVIII. Surf on sandy beach, Lockeport, N. S.	89
XIX. A. Plaster cast of wave-marks left by retiring waves,	ſ
snore of lake Effe	93
D. Flaster cast of imbricated wave sculpture Port Col	y 3
borne, Ont	93
	95
- Symmetrical ripple-mark, west lake, Wellington, Ont.	95
 XXI. A. Symmetrical ripple-mark, Aylmer, Que. B. Plaster cast of symmetrical ripple-mark, Aylmer, Que. C. Plaster 	97 97
C. Flaster cast of symmetrical tipple-mark, near Welling-	
XXII. Plaster cast of interference ripple-mark, Lake Deschenes,	97
Ont	99

00936559

ii

PAGE		**
	PLATE XXIII. A. Interference ripple-mark in a shallow pond, Hamil-	PAGE
73	ton county, Ind	
73	D.In terrerenee ripple-inark, Britannia Ont	101
	C. Plaster cast of interference ripple-mark. Britannia	101
75	Unt	101
	AAIV. A. Symmetrical ripple-mark, Edmonton formation	101
75	Red Dee rive, Alberta	103
	B. View of shale series in which ripple-mark shown	
77	in A occurs.	103
~ -	XXV. A. Symmetrical ripple-mark on Cambrian sandstone, Hamwood N. X	
77	Hammond, N. Y B. Symmetrical ripple-mark, Coal Measure, Joggins,	105
79	N.S.	
17	XXVI. Symmetrical ripple-mark, Berea sandstone, Berea, Ohio	105
79	XXVII. A. Asymmetrical ripple-mark on Cambrian sand-	107
81	stone, South March, Ont	100
81	D. Asymmetrical ripple-mark on quartize Tigor	109
83	peak, Cour D'Alene district. Idaho	109
83	AAVIII. A. Asymmetrical ripple-mark. Blacksmith canyon	100
	Logan, Utah	111
85	D. Asymmetrical ripple-mark with transverse ripple	
00	mark on Cambrian sandstone. Castle mountain B.C.	111
85	XXIX. Asymmetrical ripple-mark crossed by miniature	
	ripple-mark, Red beds, Soshone reservation, U.S.A.	113
85	XXX. A. Interference ripple-mark on Coal Measure sand-	
87	stone, Cape Breton, N.S. B. Interference ripple-mark on Berea sandstone, Ely-	115
	ria, Ohio	
87	XXXI. A. Current mark on Carbeniferous sandstone, Joggins	115
89	section, N. S.	
ſ	B. Current mark on Carboniferous sandstone, Jog-	117
	gins section, N. S.	117
93	right in A. Symmetrical ripple-mark with transverse ripples	117
	on Carbonilerous sandstone, loggins section NS	119
93	D. Petrical ripple-mark with saucer-shaped depres-	
95	SI' arconilerous sandstone Logging spectrum M.C.	119
95	Adam, Cu., in mark on Carboniferous sandstone Loggins	
97	section, N. S.	21
97		9
	a apple mark promes	9
97	 Asymmetrical current, ripple-mark profiles. Symmetrical, wave, ripple-mark profile. Entrance to Service Service	9
	5. Entrance to Squara estuary, Mass	23
99	6. Current mark ofiles	33
	7. Ripple-mark profiles up condetent	43 43
		T .1

iii

-



March 26, 1917

Canada **Geological Survey** Museum Bulletin No. 25

GEOLOGICAL SERIES, No. 34.

Recent and Fossil R. ple-Mark.

By E. M. KINDLE.

1. TRODUCTION.

The general mechanical principles underlying the phenomena of ripple-mark formation have been made the subject of experimental laboratory investigations by various geologists,1 who have developed the physical theory of this subject to a fairly satisfactory stage. The present study makes no attempt to enter this field but confines itself to the description and illustration of the phases of ripple-mark phenomena met with on sandy sediments and their correlation with the geologic agencies which produce them.²

The study of ripple-mark formation under present ce^{-1} itions was undertaken for the purpose of securing more preceptions of the significance of the different types of fossi, rappleconmark. A definite and distinctive type of cipple-mark, always results from current action on sandy bottom, ~ different type

¹Hunt, A. R., "On the formation of ripple-mark," Proc. Roy. Soc., London, vol. XXXIV, Jet 20, 2012.
¹Hunt, A. R., "On the formation of ripple-mark," Proc. Roy. Soc., London, vol. XXXIV, Jet 20, 2012.
¹B82, pp. 241-278.
¹Fort, F. A., "Les rides de fond étudiées dans le lac Léman," Archives des sciences physiques et naturelles, Geneva, 3e sér., 183, pp. 30-72.
¹Darwin, G. H., "On the formation of ripple-mark in sand," Proc. Roy. Soc., London, vol. XXXVI, 1883, pp. 18-43.
¹Cornish, Vaughan, "On the formation of sand-dunes," Geog. Jour., vol. 1X, 1897, pp. 278-309, figs. 1-15, plates 3-4.
¹Ayrton, "The origin and growth of ripple-mark," Proc. Roy. Soc., ser. A, vol. 84, 1910, pp. 285-310, figs. 1-15, plates 3-4.
¹An accellent summary accompanied by bibliographic references to much of the literature on ripple-mark, by Prof. D. W. Johnson, appeared after this paper was completed; to which the reader is referred—"Contributions to the study of ripple-marks," Jour. Geol., vol. 24, 1916.

from wave action, and still another type from the direct action of the wind on sand. If these different types can be recognized by the geologist in examples of fossil ripple-mark, their discrimination will in many cases afford important aid in determining the history of the formations with which he has to deal. Marine deposits of the coastal zone are subject almost continuously during their formation to the action of tidal currents; while in the formation of lake deposits the influence of such currents is absent and the presence of other currents is comparatively rare. The preponderance, therefore, in a given formation of the wave-made type of ripple-mark, would furnish strong evidence of continental origin. The general occurrence on the other hand of current made ripple-mark and absence of the wave type would afford very strong evidence of marine origin.

The present paper aims to present the criteria by which the many varieties of ripple-mark met with in nature may be referred to a few general types. These distinctive characteristics are shown chiefly through the use of photographs and profiles from casts of plaster of paris moulds taken directly from ripplemark shortly after its formation and from fossil ripple-mark. The conditions under which the recent ripple-mark thus illustrated has been formed have in most cases been carefully observed. Many of the moulds have been taken under water by means of specially devised apparatus.

A distinct relationship exists between the physical geography of modern seas, lakes, and estuaries and the currents and waves within them. Currents and waves so impress themselves on the deposits formed under their influence that their characters may be recognized from the peculiarities of these deposits. Hence through the correct interpretation of the physical features of ancient sediments in terms of the current and wave factors which moulded them, the features of the attendant physical geography can be inferred within certain limits.

Geological literature abounds with references to ripplemark which indicate a lack of knowledge of the different types of ripple-mark and of the varying conditions under which they are produced. In a paper published recently the surprising

statement is made that "ripple-marks are the work of the tide and of that alone."1 Various authors, who evidently are not aware that certain types of ripple-mark may be formed at great depths, speak of fossil ripple-mark as an evidence of shore or very shallow water conditions. Geologists are also told that observation of fossil ripple-mark affords in areas of great orogenic disturbance a means of determining whether the beds have been overturned or not, without being told what types can and what can not be used in this way. These and other considerations have led to the belief that a detailed discussion of the conditions under which ripple-mark is formed in nature would be useful to geologists. This belief appears to be well supported by one of the ablest investigators of ripple-mark who wrote as late as 1904 that "The apparent contradictions of writers on ripplemark are so surprising that one fails to see how the student or even the text-book writer can find his way through the mist."2

Consideration of ripple-mark on calcareous beds will be omitted from this discussion because the writer has had no opportunity to study its formation on recent deposits.

RECENT RIPPLE-MARK.

GENERAL CONSIDERATIONS.

Beds of sand when exposed either to wave action or to currents of air or water of the proper degree of intensity, become covered by the beautiful flutings known as ripple-marks. On the sea beach at low tide the sandy strectches, with their innumerable, equally spaced ridges and furrows look as if they might have been combed with a giant comb. The parallelism of the troughs and ridges of ripple-mark distinguish it from other forms of water sculpture (Plate VII). Wherever beds of sand occur which are subject to the action of subaqueous or subaerial currents with neither too low nor too high a velocity, or to wave action, ripplemark is formed. Material in which there is little or no cohesion between the particles composing it is essential to ripple-mark formation. Mud, marl, and slimy sediments are never ripplemarked. It sometimes happens that a bed of mud and sand is

¹ Ann. Rept. Smlth. Inst., 1913 (1914), p. 310. ⁹ Hunt, A. R., Nomenclature of ripple-mark, Geol. Mag., vol. I, p. 417, 1904.

separated by a sharply defined contact line; in such a case ripple-mark if present on the sand will stop abruptly at the mud contact line. I have observed striking examples of this truncation of ripple-mark pattern by mud beds along the St. Lawrence river. The limitation of ripple-mark to granular sediments affords an important clue to the original texture of ripple-marked limestones.

The universality of this phenomenon on the sands of dune and desert regions and on the sandy beds of seas, lakes, and rivers, gives to it a degree of importance hardly suggested by the brief treatment usually accorded to it in textbooks. Ripple-mark, as observed by Sir J. D. Hooker,¹ has sometimes been mistaken for the fluting of Sigillaria stems and has led to the grave error of determining as Coal Measures beds far removed from this horizon.

A record of the work of air and water currents has been inscribed in terms of ripple-mark on some of the oldest of the sedimentary rocks. Even before marine life began to record its history with fossil remains, ripple-mark was being formed which has persisted in a good state of preservation to the present time. In many later formations where fossils are rare or unknown ripple-mark is often most beautifully preserved. Thus it happens that where the palæontological record fails much may be gleaned from a study of ripple-mark concerning the history of older sediments. Fossil ripple-mark should indicate whether the material impressed by it was laid down under wave or current action, and if currents were present their direction and within certain limits their velocity. Where both fossils and ripple-mark are preserved in the same beds the correct interpretation of the latter may aid greatly in understanding the environmental conditions of the former. It is evident that any trustworthy interpretation of the significance of fossil ripple-marks must rest upon a detailed study of the conditions under which they are now being formed. The first part of this paper will, therefore, undertake to indicate the conditions under which the several types of ripple-mark are formed. With reference to their

Himalayan Journals, pp. 31 and 41, 1891.

e

s

r

f

2

modes of formation ripple-mark may be classified as current ripple-mark, wave ripple-mark, and ripple-mark resulting from combinations of these two fundamental types. Dune ripplemark is the product of air currents and belongs in the first mentioned class. This subaerial form of ripple-mark is distinguished by well marked features from subaqueous ripple-mark.

FIELD WORK AND METHODS.

Parts of three field seasons have been devoted to the accum ation of the data on which this paper is based. The field observations have been made chiefly along the shores of lakes Ontario, Erie, and Deschenes, and the bay of Fundy. A few days were also spent in studying ripple-mark phenomena along the St. Lawrence river between Montreal and lake St. Peter. Through the courtesy of Mr. H. L. Cole of the Mines Branch, I had the use, during the St. Lawrence River studies, of quarters on a launch which had been chartered for the purpose of investigating, from the economic standpoint, the sand deposits along the St. Lawrence river. Much of the field work has been taken up for periods of a few days or weeks when expeditions planned primarily ior researches in stratigraphic palæontology have made easily accessible areas favourable for ripple-mark studies.

In both field and office work, E. J. Whittaker has furnished invaluable assistance.

A primary object of the field work has been to get a precise knowledge of the shape and physical features of ripple-mark as it exists under water where it is formed, and of the special conditions under which different types are developed. Such information concerning bottom features as the observer can obtain by looking through the water from a boat is subject to the same limitations as are his observations of fish and other forms of subaqueous life. The naturalist fortunately has his dredge but it affords no aid in the study of ripple-mark. I have, however, found it possible by means of plaster of paris to secure perfect moulds of ripplemark in which the finest details of contour are preserved without the slightest distortion or compression. By this means exact duplicates in plaster of the various types of ripple-mark which occur on lake, stream, and sea bottom have been obtained for

office study, and comparison with a considerable collection of fossil ripple-mark. The collections which have been acquired during the progress of the work include a fine slab of ripplemarked Berea sandstone from Ohio which was presented to the Museum by Prof. C. S. Prosser, and specimens of Cambrian sandstone ripple-mark from northern New York collected and presented by Mrs. Orra P. Phelps. I am also indebted to Mrs. Phelps for valuable photographs and profiles of Cambrian ripple-mark. Several members of the Geological Survey have contributed interesting specimens of fossil ripple-mark to this collection. The most important part of my own collection of fossil ripple-mark was secured at the Joggins section of the Nova Scotia coal measures. The plates of ripple-mark profiles in this paper and many of the photographs have been made from the plaster of paris duplicates of recently formed ripple-mark which have been made during the progress of the field work.

Where the water over the ripple-mark is very shallow-one foot or less-the process of taking a mould is very simple. Any box of convenient size may be used for the mould by knocking out the bottom and cutting the edges which are to be pressed into the ripple-marked sand to a bevel edge in order to produce the minimum disturbance of the beds. A size 10 by 16 or 18 inches has been found convenient to use. After pressing the edges of the wooden frame firmly into the sand on which the ripple-mark to be moulded is impressed, plaster of paris is sifted through a wire screen until a thicknes. f one inch or more of the plaster has been deposited inside the frame. Ripplemark with deep furrows and angular crests, of course, require a thicker deposit of the plaster than the shallow trough type of ripple-mark. About one hour is required for the plaster to harden under water sufficiently to permit removal. Plaster moulds may be made from ripple-mark uncovered at ebb tide by using the wooden frame described above. Plaster of paris is sifted over the ripplc-mark to be moulded inside the frame until a layer of the desired thickness has been spread over it. Water is then added by sprinkling very gently and uniformly until the entire upper surface is uniformly saturated, when it may be added more rapidly until the plaster is soaked throughout.

Moulds made in this way require a much shorter time to harden than when made under water.

For making moulds under water too deep to use the wooden frame referred to above I have devised a piece of apparatus comprising a base about 16 inches in diameter resembling an inverted dish-pan with a sharp edge, in which the plaster mould is formed. A cylindrical tin reservoir holding about $2\frac{1}{2}$ quarts is mounted on top of the broad circular base with which it is connected by a wide short neck at the bottom. This neck fits snugly into a hole in the centre of the base and is filled with a valve opening upward. The top of the reservoir is closed by a cap like that of a milk can. A small hole in the centre of this cap permits a string to pass which is connected with the valve at the bottom of the reservoir, thus permitting the operator to open the valve after the apparatus is in position for taking a mould on the bottom. Two or more valves in the top of the lower section of the apparatus so constructed as to open in descending and automatically close on reaching bottom facilitate the process of lowering to the bottom. Short nails inserted through holes in the lower margin of the apparatus prevent the mould from slipping out when the apparatus is lifted. The reservoir is filled with a mixture of plaster of paris and water, equal volumes of each being used; after reaching bottom the valve at the bottom of the reservoir is opened by means of the attached cord and the plaster of paris mixture pours into the base of the apparatus and forms the desired mould. It is necessary to empty the reservoir within five or six minutes after preparing the mixture since it becomes viscid in six or eight minutes. During the hour required for the setting of the plaster the apparatus is left marked by a buoy. In using either this or the ripple-mark mould apparatus the operator should be provided with a small instrument known as a "telegraph snapper" for sampling the bottom and locating sandy deposits in which ripple-mark may be expected. Another desirable but more expensive piece of apparatus which can be used advantageously in studying current ripple-mark is the Ekman current metre. This instrument records not only the velocity but the direction of the current as well. It, therefore, enables the investigator

when dealing with current ripple-mark to determine the orientation of the ripple ridges and troughs whatever the depth may be. The very brief period during which the plaster mixture remains fluid after preparation limits the depth at which this method is practicable.

Another device usable at any depth, which I have employed in obtaining information regarding the spacing or amplitude of ripple-mark in water too deep for taking ripplemark moulds, consists of a thin piece of shect iron or zinc 18 or 20 inches square. A hole at each corner affords a means of attaching four short cords to the metal plate; these are united to a single cord by which the plate is lowered after being properly weighted. The under side of the plate is coated with vaseline. When drawn up the plate will show parallel lines of sand corresponding to ripple-mark crests, if ripple-mark has been encountered.

WIND RIPPLE-MARK.

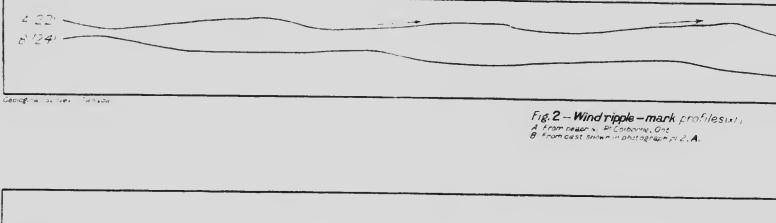
The ease with which every feature connected with the development of wind-made ripple-mark can be observed, makes it convenient to begin the study of ripple-mark with the examination of this type of ripple-mark which finds its best development on the surface of sand dunes (Plates I and II).

Sir Chas. Lyell's¹ description of the formation of ripple-mark by the wind can hardly be improved upon as regards the essential facts which are stated thus by him:

"The following is the manner in which I once observed the motion of the air to produce this effect (ripple-mark) on a large extent of level beach, exposed at low tide near Calais. Clouds of fine white sand were blown from the neighbouring dunes, so as to cover the shore, and whiten a dark level surface of sandy mud, and this fresh covering of sand was beautifully rippled. On levelling all the small ridges and furrows of this ripple-mark over an area several yards square, I saw them perfectly restored in about ten minutes, the general direction of the ridges being always at right angles to that of the wind. The restoration began by the appearance here and there of small detached heaps

Elements of geology, 6th Ed., 1841, pp. 41-43.





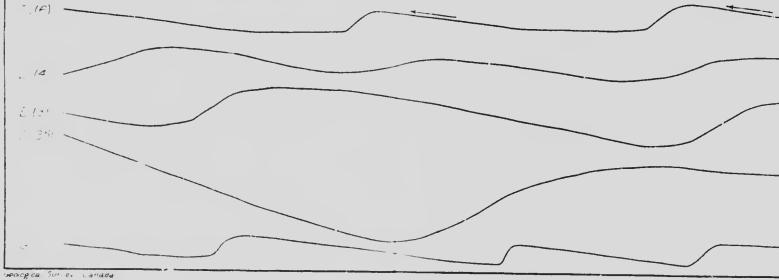

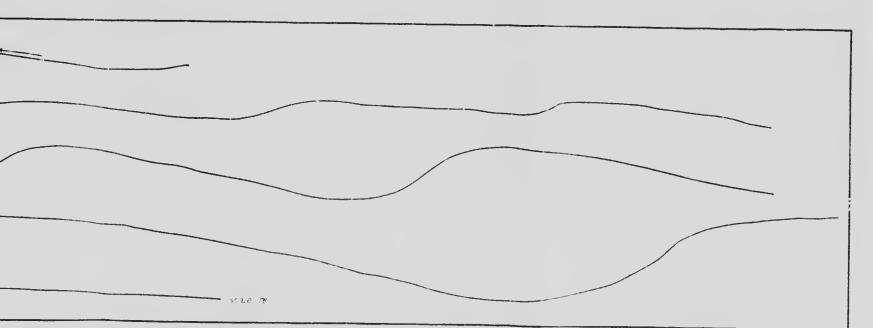



Fig. 3 - Asymmetricu G from cast of ripp e-n are or of this and buckeding wrothin D.E.F.G. Profiles resulting from to freet. E from cast shown of





R

nmetrical current ripple-mark profiles & lexect () e-nare on muchy and town p. 10, B. Arrow indicates rent on ing windues to this " in this from the control of the public verying from 3 notes at shown not 9, B. G from cast shown in pl. 8, A.



of sand, which soon lengthened and joined togetler, so as to form long sinuous ridges with intervening furrows (Figure 1). Each ridge had one side slightly inclined, and the other steep; the lee-side being always steep, as bc and de; the windward-side a gentle slope, as ab and cd. When a gust of wind blew with sufficient force to drive along a cloud of sand, all the ridges were seen to be in motion at once, h encroaching on the furrow before it, and in the course of a few minutes filling the place which the furrows had occupied. The mode of advance was by the continual drifting of grains of sand up the slope ab and cd, many of which grains, when they arrived at b and d, fell over the scarps bc and de, and were under shelter from the wind; so that they remained stationary, resting, according to their shape and momentum, on different parts of the descent, and a few only rolling to the bottom. In this manner each ridge was distinctly seen to move slowly on as often as the force of the wind augm ated."



Figure 1. Wind ripple-mark, profile after Lyell.

The diagrammatic figure here reproduced after Lyell, although the troughs are too deep for their width, very well illustrates the mode of formation and movement of ripple-mark. The lee slope is much longer in proportion to the windward slope than it is ever found in nature. The actual relations and appearance of the lee and windward slopes in wind ripple-mark are shown in Figure 2A and B. These show the very short lee slope and shallow trough which are characteristic of wind ripple-mark.

Examination of a large number of sand dunes along the north shores of lakes Ontario and Erie shows the surface of the sand, where free from vegetation, to be nearly everywhere covered by ripple-mark in dry weather (Plate I). These, of course, are obliterated by heavy rains but reappear soon after the surface dries. The only areas which are free from the ripple-marks are those where the slope is very steep, and where the action of the wind is interrupted by trees or other obstructions. Whenever the wind is strong enough and the surface of the dune sufficiently

dry for sand grains to roll freely the whole surface of a sand dune to a depth equal to the elevation of the ripple-mark crest above its trough moves forward through the progressive movement of the hundreds or thousands of ripple-marks which cover it. The rate of movement of the ripple-mark depends on the size of the grains and the velocity of the wind. Observations on the dune sand east of Wellington showed the ripple-mark during a gentle breeze to be advancing with it at the rate of $4\frac{1}{2}$ inches per hour. At Port Colborne on lake Erie measurement of the movement of wind ripple-marks made in connexion with anemometer readings showed the ripple-mark to be moving at the rate of 24inches per hour with a wind velocity of 12.9 miles per hour. This ripple-mark had an amplitude of $3\frac{1}{2}$ to 5 inches with a depth of about $\frac{1}{2}$ inch.

The size or amplitude of wind ripple-mark varies but little with variation of wind velocity. The variations in amplitude noted in measuring some hundreds of examples on the dunes near Wellington all fell between 2 and 4 inches. The height of the crest above the trough in all of these was very close to $\frac{1}{8}$ Although variation of wind velocity appears not to affect the amplitude of the ripple-mark its rate of advance is directly proportional to it. My observations with reference to the slight variation in the amplitude of sand ripple-mark within the limits of an area of the same degree of fineness of sand grains coincide with those of W. W. Strickland who states that "The first thing to be observed about them is that they are nearly all the same size, viz., about $3\frac{1}{2}$ inches from crest to crest."¹

W. Harding King² who has studied dune ripple-mark in desert regions writes: "So far as I have seen the ordinary rippling on a dune never develops much beyond 4 inches in average length."

The principal factor controlling the slight amount of variation which is shown by the amplitude, appears to be the coarseness of the sand. The crests of wind ripple-mark at Sand Bank: on lake Ontario were found to be separated by intervals of from 2 to 4 inches.

¹ "Notes and observations on forms of sand," pp. 1-36, 32 figs., 1915, p. 16; R. H. Smithson and Blanchard, London.

³W. J. Harding King, "The nature and formation of sand ripples and dunes," Geog. Jour., vol. XLV11, 1916, p. 191.

nd dune t above nent of . The of the e dune gentle hour. ement ometer t of 24 hour. depth

little little litude dunes of the i i. t the rectly the t the rains 'The y all

k in oling rage

arirseind als

eog.

At Port Colborne on lake Erie, with the exception mentioned below, they varied in amplitude between 3½ and 5 inches. The sand at the latter point is slightly coarser than at Sand Banks. A wind gap about 80 yards wide and 60 feet deep has been cut across the sand ridge which borders the north shore of lake Erie one-half mile west of Sug ' Loaf sand dune. Near the lake end of this wind gap the sorting action of the wind has left some very coarse sand on the lower part of an up-slope. Wind ripple-mark of a very rude type was observed on this coarse sand. The ridges were quite irregular in their trend as well as parallelism. The troughs were about 10 inches apart and onethird inch in depth. These observations appear to show that the amplitude increases with the coarseness of the sand. This was the conclusion reached by Sokolow1 who found that the height and amplitude of the ripples vary with the size of the sand grains.

In the case of very coarse sand ordinary wind velocities either produce no ripple-marks or very irregular ones. Occasionally when both coarse and fine sand are present, examples of ripple-mark may be observed in which the coarse sand or fine gravel grains occupy the crests of the ripple-mark while fine sand comprises the slopes. Ordinarily, however, no distinction in the coarseness of the material of the slopes and the crests can be recognized in the lake Ontario and lake Erie dures.

A unique variety of ripple-mark formed on highway dust by artillery fire so directed that the shells from the g^{+,+} passed at a slight elevation above the road has recently been described.² The ripple ridges are reported to be one-half inch apart, much closer than they are ever formed in sand. They were produced according to the observer by the explosive wave passing over the road during the action of the field g⁺ ns.

The most striking characteristic of wind-made ripple-mark is the very slight elevation of the ridges as compared with the height of the crests of ripple-mark made under water (Figures 2 and 3). This difference is clearly shown by a comparison of the ratios

¹ Die Dünnen, Bildung. Entwickelung und Innerer Bau. Deutsche vom Verfasser Ergänzte Ausgabe von Andreas Arzreni, Berlin.

² The formation of dust-ripples by H.U.G. (C.F.), Nature, vol. 97, p. 530, 1916.

of the depth and width of troughs in wind-made and waterformed ripple-marks. This will be called the ripple-mark index.

The index numbers of two examples of water-made ripplemark found respectively in the St. Lawrence river and lake Ontario, and determined from moulds, are 6.3 and 4. The index numbers of two examples of moulds of wind-made ripplemarks taken at Wellington are 24 and 25, thus s wing an index number four to six times greater than that of the water-made ripple-marks. The sharp contrast in the height of the crest in dune ripples and in subaqueous ripples is illustrated by the profiles of examples of both types which have about the same amplitude as shown in Figures 2A and 4E.

ASYMMETRICAL RIPPLE-MARK.

The action of a current of water flowing over a bed of sand resembles closely in its effects the work of air currents on sand (Plate III A). The surface becomes covered with ripple-mark ridges and troughs which are asymmetrical like those produced by the wind on sand dunes (Plate VII A and B). Wherever tidal currents or river currents traverse beds of sand such ripplemark is found in abundance. The asymmetrical or current ripple-mark is characteristic of marine and fluvial deposits but it is seldom met with in lacustrine sediments. The ridges trend at right angles to the direction of the current. The upstream slope is long and gentle while the downstream slope is short and steep (Figure 3C-G and Plates VII and X to XII). Like the windripples they travel with the water current which is continuously eroding the up. "eam side of the ripple-mark ridges and carrying the grains over the crest and dropping them in the trough. obstruction to the current caused by the ridge of the ripple-mark The creates an eddy in the lee of the crest and the return current of this vortex keeps a film of sand grains ascending the lee side of the ripple-mark against the general current thus preventing the troughs from filling, while ripple-ridges move forward with the current. Under the action of a strong current this movement is comparatively rapid. Where the current is barely perceptible

13

l waterle-mark

ripplend lake . The ripplen index r-made crest in by the e same

f sand 1 sand -mark duced erever ippleirrent s but trend ream t and vindously ving The nark it of f the the the lent ible

and too weak to initiate ripple-mark it will still be able to slightly modify the shape of wave-made ripple-mark as it is developed and to cause it to migrate so long as wave action is active. Two cases were observed and timed near Lanoraie on the St. Lawrence by placing pegs in the ripple crests. In one case ripple-mark ridges with an amplitude of 11 inches in 3 inches of water moved $1\frac{1}{2}$ inches in 20 minutes, a distance equal to their amplitude. In the other observation at the same locality ripple-marks with an amplitude of 2 inches in 6 inches of water moved 2 inches in 20 minutes. This ripple-mark was made by onshore waves working in the presence of a barely perceptible current. Many clear rivers with broad shallow streams and sandy bottoms afford good examples of current ripple-mark. In such streams the ripple-mark trends across the channel at right angles to the current and moves down stream when the current is sufficiently strong. In clear shallow streams the sharp crested parallel lines of ripple-mark may often be seen extending from bank to bank. The ripple-mark produced by river currents and that formed by tidal currents are both asymmetrical and easily distinguished from the symmetric type produced by wave action. The photographs reproduced in Plate IV A and B show a small brook flowing over a bed of sand near Ottawa. In this case the volume and velocity of the water was sufficient to develop ripple-mark only over the middle portion of the channel where the stream had its maximum velocity and depth. In this middle zone the photograph shows the water breaking into tongue-shaped ripples which are directly over corresponding ridges in the sand.

There is, according to Vaughan Cornish, remarkable exception to the usual downstream migration of current ripple-mark in the case of currents maintaining a velocity of about $2 \cdot 2$ feet per second. Cornish states that "The most remarkable property of the sand waves produced in very shallow water when the velocity attains about $2 \cdot 2$ feet per second is that they travel up-stream." "It is very curious to see a group of these sand ripples moving in procession up-stream against the current which produces them."¹ This phase of ripple-mark

¹ "Waves of sand and snow," 1914, p. 278, F. Fisher Unwin, London.

behaviour has been mentioned by John S. Owens¹ and by G. I Gilbert.² These ripple-mark ridges which travel against t current are called by Gilbert antidunes, the ordinary current ripples which travel with the current being called dunes by hir Gilbert recognizes three phases in connexion with the condition governing migrating ripple-mark depending on the stream loa "With any progressive change of conditions tending to increase the load the dunes eventually disappear and the debris surface becomes smooth. The smooth phase is in turn succeeded by second rythmic phase in which a system of hills travel upstream These are called antidunes, and this movement is accomplishe by erosion on the downstream face and deposition on the up stream face."3 The term sand wave has been used frequently in Great Britain for the migrating ripple-mark, pa-ticularly when it is of large size. Some French writers hav ployed the term greve but I prefer the term asymmetrical or current ripple-mark. One American author4 has used the terms "rippleof deposition" and "ripples of erosion" corresponding respectively to asymmetrical and symmetrical ripple-mark as these terms are used in this paper. This nomenclature is based upon inferences regarding the respective roles played by the two types of ripple-mark which are open to the question and is, therefore unsatisfactory. When viewed through water the symmetrical and asymmetrical types often can be distinguished only with difficulty or not at all. Because of their close resemblance the term ripple-mark should, I think, continue to be associated with the two types of fluting produced respectively by current and wave-action.

Reference may be made here to a recent paper by Ch. Epry⁵ which introduces an explanation of the formation of ripple-marks wholly novel and different from the one generally accepted. No reference is deemed necessary by this author

* Ibid, p. 11.

4 Brown, A. P., "The formation of ripple-marks, tracks, and trails," Proc. Assoc. Nat. Sc., Philadelphia, LX111 (1911), pp. 536-47.

"Annales de l'Institut Oceanographique" (Fondation Albert ler Prince de Monaco) Paris, vol. 4, pt. 3, 1912, Ann. Rept. Smithsonian Inst. for 1913 (1904), pp. 307-318.

¹ London, Geog. Jour., vol. 31, 1908, p. 424.

^{2 &}quot;The transportation of debris by running water," U. S. Geol, Surv., Prof. paper 86, 1914, p. 31.

by G. K. gainst the y current es by him. conditions eam load. o increase is surface eded by a apstream. mplished the uprequently -+icularly ployed current "ripples pectively se terms ed upon the two herefore metrical ly with nblance sociated current

by Ch. tion of generauthor

paper 86,

soc. Nat.

Monaco)

to the excellent experimental work of Hunt, Darwin, and others which was designed to develop the principles underlying the formation of ripple-marks; but we are assured on the first page that "no one seems until now, to have definitely ascertained their cause." This author denies that wind and waves have any power to produce ripple-mark and states that "Ripplemarks are the work of the tide and of that alone." He concludes that ripple-marks are the product not of the direct action of the tidal current but of transverse currents which are accessory or incidental to the action of the tidal current with which they are associated. It is indeed surprising that he should forget that ripple-marks are formed on the bottoms of all small lakes with sandy beaches where tidal action is entirely absent and where wind developed waves are alone competent to produce them. The evidence furnished by the ripple-mark of any small lake directly controverts Dr. Epry's statement that "There is no correlation between the movements of the aerial ocean and the wrinkling of the sandy surface submerged under a very thin stratum of water " One of the essential premises on which this new theory of ripple-mark formation is based rests on the author's observation that "On the upper beach ripplemarks are never found. They occur in contrast in great abundance on the lower beach "With this observation as a starting point the author develops his theory that ripple mark results from the interaction of the down-flowing curren.« of the upper steeper beach and the normal current of the lower less steeply graded beach meeting more or less at right angles to each other. It must be pointed out here, however, that this fundamental premise regarding the absence of ripple-mark from the upper beach is true only locally. I have observed on the uppermost part of the beach at Kingsport, N.S., perfectly developed ripplemark where the beach is almost flat, so that no transverse current, such as Epry's theory calls for, could have been developed. Epry's statement that ripple-mark occurs only on the lower beach, though subject to numerous exceptions, is true for shores with a moderate tidal current; because during the first part of the ebb the direct current is too weak to produce ripple-mark. It is only on those parts of the beach which are uncovered after

the ebb tidal current has reached approximately its maximum strength, that ripple-mark is generally abundantly developed Some of the illustrations of ripple-mark parallel with the shor and the general trend of the tidal current (Figure 91) which ar introduced to prove his theory are undoubtedly chiefly th product of wave action and cannot be admitted to furnish any evidence of the work of supposed transverse currents. In brie this author entirely overlooks the fact that asymmetrical ripplemark can be produced in any properly equipped laboratory by the direct action of a water current, or may be seen on the bed of any stream with suitable bottom, and that these will be oriented at right angles to the _urrent. Symmetrical ripplemark can likewise be developed by wave action under 'aboratory conditions. Comparison of Figures 3 C and 4 A and Plates VII and XXI will show the sharp contrast between these two types which have been confused by Epry.

Under the simple conditions existing in the bed of a shallow stream flowing over fine sand quantitative studies of the factors determining ripple-mark formation by current action have been made by two or three careful observers. Sowerby,² as a result of a study of the work of a small brook flowing over sand, has recorded the following observations regarding the relations between current velocity and ripple-mark formation:

"By these experiments, and by observations made in a clear brook at Fulwood (near Sheffield), I came to the conclusion that, when the velocity of the current is about 6 inches per second, sand with grains about a hundredth of an inch in diameter is drifted along slowly, and a surface is produced, grained in the line of the current, but no ripple-marks are formed. When the velocity is somewhat greater than 6 inches per second, ripples are produced. When it is about 1 foot per second, these are well developed and advance about 3 inches per minute, by the sand being washed up on the exposed side and deposited on the other; which velocity may be looked upon provisionally as an average for undoubted drifted ripples. If the velocity attains 18 inches per second the ripples are destroyed by the washing away of the

² Henry C. Sowerby, "On the application of quantitative methods to the study of the

structure and history of rocks," Jour. Geol. Soc., vol. LXIV, 1908, p. 180.

maximum leveloped. the shore which are iefly the nish any In brief al rippleboratory n on the e will be l rippleporatory l Plates use two

shallow factors ve been a result nd, has lations

e in a clusion es per in the in the in the ipples e well sand other; erage nches f the

of the

sand; but the surface may still show graining in the line of the current. Much depends, however, on whether sand is or is not being deposited from above; since, when it is, ripples are produced at a somewhat lower velocity and advance more quickly. These results applied to the case of water varying from 1 to 8 inches in depth, and might be very different in the case of much deeper water. I have long felt that such experiments ought to be conducted on a much larger scale but had never had the opportunity in a suitable and convenient place, free from disturbance. In the present state of the subject it may be assumed that, in the case of moderately fine sand, the well-developed rippledrift, so common in certain rocks, indicates a current with a mean velocity of about 1 foot per second." Owen1 has also investigated the relations which exist between ripple-mark formation and current velocity. That portion of his table relating to ripple-mark follows:

Nature of bottom.	D .1 .	Velocity of current.		
Nature of bottom.	Depth in	Miles	Feet	
	inches.	per hour.	per second.	
Rippled sand Rippled sand Rippled sand, soft Rippled sand, very soft Fine sand moving in a sheet, not	1 2 3 5	$ \begin{array}{r} 0 \cdot 91 \\ 0 \cdot 92 \\ 1 \cdot 20 \\ 1 \cdot 50 \end{array} $	$ \begin{array}{r} 1 \cdot 33 \\ 1 \cdot 35 \\ 1 \cdot 76 \\ 2 \cdot 20 \end{array} $	
rippled	3 ¹ / ₂	$1 \cdot 70$	$ \begin{array}{c} 2 \cdot 50 \\ 2 \cdot 7 \\ 3 \cdot 20 \end{array} $	
Sand moving in a sheet, not rippled	3	$1 \cdot 84$		
Sand moving in a sheet, no ripples.	3	$2 \cdot 18$		

A favourable locality for observing the correlation of current velocity with the formation or non-formation of ripplemark was found in the Avon river a half mile above the railway bridge at Windsor, Nova Scotia. There at low tide a section of the river about 125 feet long by 45 feet wide flows over a stretch of sand with very uniform slope but with sufficient grade to give a strong current; a good opportunity is afforded to observe the successive for nation of a series of ripple-mark

""Experiments on the transporting power of sea currents," Geog. Jour., vol. XXX1, 1908, pp. 415-420.

ridges and their destruction by the automatic variation of current velocity above and below the critical velocity for ripp mark formation. In the first stage of the cycle of ripple-ma formation observed, a strong current flows over a smooth a rippled sheet of sand; then ripple ridges form extending acre this stream 4 to 6 or 7 feet apart. The position of these was ve apparent through the breaking of the thin sheet of water ov Immediately after the formation of these ripples of lar amplitude the slackened current produced intermediate ripp at much closer intervals. These quickly resulted in a furth slowing down of the current by the damming effect of the rippl ridges. The reduction of velocity was accompanied by an i crease of the volume held on the slope until the current som where, usually in upper part of the grade, breached a rippl This, of course, increased the pressure on the next ripple belo which gave way and thus the constantly augmenting volume of water swept away all of the closely placed ripple-marks leaving a smooth slope of sand; then the process was repeated beginnin with the formation of the widely spaced ripples. At this pecul arly favourable locality it was thus possible to directly observ under natural conditions the alternate formation and sweepin away of ripple-mark through a slight reduction followed by a increase in current velocity.

Plate III B affords an interesting example of the record which is sometimes left on the banks of streams, of the work of a current with decreasing velocity. On the left hand side of the picture is seen well-developed ripple-mark which was formed when the stream was at flood stage and the current correspondingly swift. When the water had fallen to the level of the top of the terrace which truncates the ripple-mark pattern, the velocity became too low to form ripple-mark and it began to erode and destroy the pattern previously formed over the whole of the slope shown in the picture. The remaining stages of the retreat were marked by six periods of comparatively rapid withdrawal of the water which are indicated by the small terraces.

As already pointed eut the amplitude of dune or wind ripple-mark shows only slight variation. Subaqueous current

tion of the for rippleipple-mark mooth unding across e was very water over les of large ate ripples a further the rippleby an inent somea ripple. ple below volume of s leaving beginning iis peculiy observe sweeping ed by an

e record, work of a de of the formed respondthe top ern, the began to be whole es of the y rapid nall ter-

or wind current

ripple-mark on the other hand displays an enormous amount of variation in amplitude (Figure 3). This variation of the amplitude appears to depend chiefly on the load of sediment carried and on the velocity of the current. The estuaries of the bay of Fundy afford ample opportunities for studying this variable feature of current ripple-mark. The tidal currents of the bay of Fundy furnish a large variety of the conditions influencing ripple-mark formation. The great range of the tides in the bay, amounting to more than 40 feet at some points (see Plate VI), results in currents of unusual power in the estuaries of the rivers entering this bay. In some of these streams the turn of the tide is accompanied by the phenomenon known as the bore. The advancing tide ascends the river channel in the form of an abrupt steep faced wave 1 to 3 feet high, or as a succession of waves. Both of these phases of the bore are shown on Plate Under the influence of the powerful tidal currents heavily V. – loaded with silt, a mammoth type of ripple-mark is developed in many estuaries of the bay of Fundy. The ripple-mark which is most commonly seen along the sea shore and which at most localities is the only kind seen has the ridges spaced at intervals of about 3 inches. This familiar form of ripple-mark is shown on Plate VII. A graded series of these forms can be selected showing ridges varying from a few inches to several feet apart (see Figure The mouth of a stream entering St. Mary bay at the 3). northwest corner just above the bridge affords some striking examples of a large type of ripple-mark produced by the very strong current of the stream at ebb tide. These are remarkable for their large amplitude, the crests being 2 to 4 feet apart and the trough 3 to 6 inches deep (see Plate VIII A). Their large size and nearly flat upstream sides give them a terrace-like appearance. They have less perfect parallelism than ordinary ripples but are, nevertheless, parallel in a general way. In this ripplemark the lee slopes are inclined at angles of from 25 to 32 degrees and the upstream slopes at $\frac{1}{2}$ to 5 degrees. The profile of an example which was measured is shown in Figure 3 G. The slope of the upstream side is often very irregular and may be trough-like just in front of the steep sloping face.

Sand waves or asymmetrical ripples of mammoth size developed in the Ottawa river during the flood stage over broad sand bar at Duck island. In late summer when these laid bare by low water the crests of the ridges are seen to be to 45 feet apart and 1 to 2 feet above the troughs. These a found on extremely coarse sand.

R. C. Pierce describes sand waves in the San Juan riv California, which are 15 to 20 feet from crest to crest and r 3 feet above the troughs. "At one moment the stream is ru ning smoothly for a distance of perhaps several hundred yard Then suddenly a number of waves, usually from 6 to 10, appea They reach their full size in a few seconds, flow for perha two or three minutes, then suddenly disappear. Often f perhaps half a minute before disappearing the crests of the wave go through a combing movement, accompanied by a roaring sound. On first appearance it seems that the waves occup fixed positions, but by watching them closely it is seen that the move slowly upstream."1 The upstream movement of the sand waves doubtless persists only so long as a particular stream velocity is maintained. Similar upstream migration of ordinary ripple-mark has been observed at a stream velocity of 2.2 feet per second.

Examples of large ripple-marks on sand waves were observed at Kingsport, Nova Scotia. Their relations to the other feature of the beach are indicated in the following excerpt from my notes on the Kingsport beach: At low tide the beach exposures at Kingsport may be classed in three groups: (1) the rock ledges and interspersed stretches of sand and gravel beginning 300 yards north of the pier and continuing an undetermined distance in front of sandstone cliffs to the north; (2) the sandy beach extending south from the rock ledges past the pier to the head of the tidal ravine and creek district at south side of town; (3) the mud and clay beach extending southward from (2) and embracing the creek and flats to south.

The beds forming the irregular floor of (1) are nearly all of very coarse Triassic conglomerate including pebbles generally $\frac{1}{2}$ to 4 inches in diameter.

Water-supply paper 400-C, U.S., Geol. Surv., 1916.

oth size are ge over the en these are en to be 30 These are

Juan river, st and rise am is runred yards. 0, appear. or perhaps Often for the waves a roaring es occupy that they the sandr stream ordinary y of 2.2

bbserved r feature ny notes sures at k ledges ing 300 distance v beach he head town; (2) and

urly all nerally

This rock floor is fairly smooth over a portion of its surface and thinly covered with sand in some places; in other places sand and gravel are mixed. In the latter areas the straight parallel lines of ripple-mark formed by the currents of the outgoing tide are beautifully shown. Where sand without gravel is present in the area east of the cliffs the strong outgoing currents develop good examples of large current ripples. These are all of the asymmetrical type, most of them showing an amplitude of 6 inches to 1 foot. But over one stretch of the sand area a mammoth type of ripple-mark similar to that at the head of St. Mary bay is seen: the crests are 5 to 8 feet apart and the troughs 3 to 5 inches deep. A characteristic of all the smaller examples of ripplemark seen here is the graded character of the materials in them; for the current has left the coarse materials and fine gravel in the troughs, and the sand on the crests and upper slopes (Plate IX B). The mammoth ripples have their crests more scalloped and less nearly parallel than the smaller ones but still show a general parallelism. These large ripple-marks are in many places broken up into an intricate pattern and lose the ordinary ripple-mark characteristics by irregularities in the currents which have breached the crests of the ripple-mark with various irregular slashes not easily referable to any definite type of water sculpture.

In estuaries subject to these unusually strong currents during ebb and flow of the tide, terrace-like waves of sand are often formed, resembling ordinary ripple-mark in all respects except their extraordinary size. This gigantic kind of ripple-mark is developed on the west side of the channel of Avon river near the railway bridge at Windsor, N.S. The abrupt contraction and increased grade of the channel of the Avon river near the Canadian Pacific Railway bridge accelerates the current of the ebb tide as it passes this point. The effect of the swift current heavily loaded with silt in producing "sand-waves"¹¹ or ripplemarks of enormous amplitude is manifested at low tide when the extensive sandbanks above and below the bridge are laid bare. In the middle of the channel at the bridge the whole of

¹ Cornish, Vaughn, "Waves of sand and snow," 1914, p. 300.

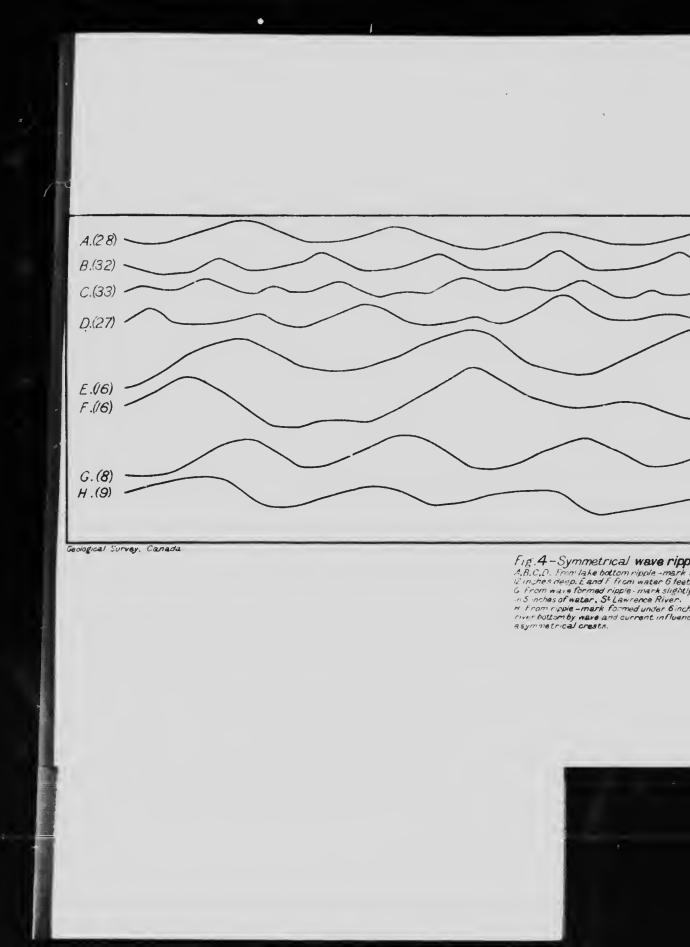
the sand is removed leaving only rough angular rock boul on the bottom. Near the west bank, where the current somewhat less power, the sand remains and ripple-mark forms sand waves, which have an amplitude of 15 to 20 feet and cru rising 5 to 20 inches above their troughs. The sand flats ab these and the monster ripple-mark ridges themselves are cove at low tide with small ripple-mark pattern having an amplitu of 3 inches. A photograph of the large ripple-mark at Avon River bridge is shown in Plate VIII B. It will be not that the large ripple-marks are covered with small ripple-mark The latter were doubtless formed near the end of the ebb ti when the current was comparatively weak and held a small volume of sediment than earlier. Both sets trend at rig angles to the direction of the current. Plate VII shows the typ of ripple-mark formed on the wide sand bars below the bridg by a lighter current. The ripple-mark of both views wa formed by the currents of the same tide. Near the east ban above the bridge the swift current, which is strengthened by wing dam from the west side, keeps the sand swept clean leaving a hard bottom of coarse gravel and small stones. The sand plain which fills most of the river bed elsewhere shows an area of 3 acres or more adjacent to the stony bottom where the currents have been presumably too strong or too irregular to form the sand waves described above. Here the sand is cut into a series of basin-like depressions most irregular in shape and depth (Plate XIII A and B). These range in depth from 3 to 5 feet and in diameter from 3 to 40 feet with outlines of extremely variable shape. This is the type of suructure which would result in cross-bedded sandstone. It is in another zone near the west shore where the current must be less powerful that regular "sand waves" are developed.

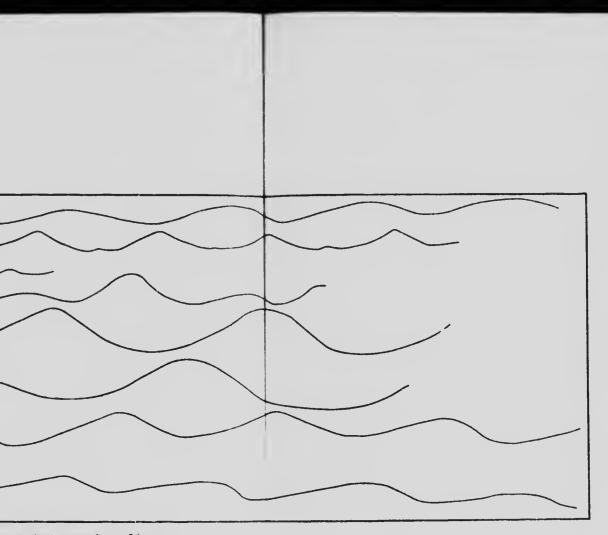
Vaughn Cornish¹ has found by observation of large sand waves in tidal estuaries in Great Britain that they advance with the tidal current. An average advance of 13 inches, with one ebb tide was found in one case. Cornish also found by a series of observations on large sand waves extending through spring

¹ Ibid.

ock boulders current has irk forms on t and crests flats above are covered amplitude ark at the l be noted ple-marks. e ebb tide a smaller at right s the type he bridge iews was east bank ned by a n leaving The sand an area here the gular to d is cut in shape from 3 lines of e which er zone owerful


e sand ce with th one series spring





ave ripple-mark profiles (x1.) whe-mark formed in water 4 inches to later 6 feet deep. mark slightly modified by a weak current worder 6 inchesof water on S^e Lawience int influence combined resulting in





and neap tides that the length or amplitude and the height of the waves were directly related to the stage of the tide. He states that:¹ 'As the tides diminished after springs, the length of the waves diminished very slowly, but their height fell off rapidly, and a the time of neap tides they were nearly obliterated, the surface of the condbank being almost smooth. The average level of the condbank was, however, unchanged. When the tides increased after neape, well-defined steep sand-waves were again formed which grew in height and length."

The reason for the formation of the mammoth sized current ripples is not altogether clear at first sight since small ones are developed near them. It has been observed, however, in certain cases that the sand waves lie on a surface sloping with the direction of the main currents where the velocity would probably have its maximum rate. The small ripple pattern associated with the larger forms is in all probability developed in the last stages of the ebb when the velocity of the current is much reduced.

All available observations appear to indicate that current velocity is an important factor in determining the amplitude of current or asymmetric ripple-mark, the amplitude increasing or decreasing with the current velocity. Volume of sediment in suspension is certainly another factor and depth may be a third. With decrease in current a point is reached where ripple-mark is not developed while increase in velocity results, where the bottom is sandy silt, in rapid addition to the load of sediment carried. A strong current carrying a maximum load of sand probably forms ripple-mark of large amplitude where a slightly loaded current having the same velocity would leave no ripplemark.

SYMMETRICAL RIPPLE-MARK.

A type of ripple-mark which differs distinctly in its perfect symmetry (Figures 3 and 4 and Plate XXI) from the asymmetric current ripple-mark is produced by the oscillation of water resulting from wave action. This is the type of ripple-mark which characterizes the sandy bottoms of lakes and ponds but which is seldom

[&]quot;Waves of sand and snow" 1914, p. 316.

seen on the seashore. Since ripple-mark is not uncovered on the lake shore as it is twice daily on the seashore by the ebbing tide, its almost universal occurrence on suitable bottom a few feet or yards from shore in water of moderate depth might never be suspected by the casual observer. Observations made from the lake shore alone, however, would lead to the erroneous conclusion that ripple-mark is not widely or senerally present on sandy bottom; for it is developed in water very near the shore-line only where the slope of the bottom is very gentle. Where the shore slopes abruptly under the water ripple-mark is not formed up to the very edge of the beach. A 2-mile walk for example along the sandy beach of lake Ontario near Wellington when the waves are forming ripple-mark would enable one to see ripple-mark along perhaps not more than 100 yards of this distance (Plates XX and XXI). But observations made from a small boat off this shore in water 4 to 10 feet deep would show an uninterrupted stretch of ripple-marked bottom. A water glass or a small wooden box with glass bottom will enable the observer, where the water is clear, to see the wide distribution of wave ripple-mark wherever the bottom is sandy. One of the localities on the Ontario beach, where the slope is sufficiently gentle to permit ripple-mark formation nearly to the edge of the water, is represented in Plate XX A and B, which shows ripple-mark through a very thin cover of water and the advancing waves which have

Under the conditions generally met with along sandy lake beaches, a broad belt of smooth sand is seen which extends from the upper limit of wave action under the water. The swish of the water from advancing and retreating waves across this zone, varying from a few feet to many yards in width, which is alternately submerged and uncovered does not form ripple-mark. But it leaves a very distinctive and characteristic record of wave action under subaerial conditions in the shape of fine thread-like ridges of sand called wave-marks which mark the maximum reach of the waves at any particular time. The appearance of these is indicated in Plate XIX A. The front of the nearly exhausted wave which makes them is shown in Plate XVIII. The remnant

of the broaking wave, which continues up the beach as a thin sheet of water loaded with sand picked up during its advance, drops this load at the instant when it starts back down the beach slope. Wave marks are left only by every third or fourth wave where I have observed their formation. This is due to the fact that they will not form on sand completely saturated with water. A short period, equivalent to that separating the larger waves, suffices to dry the sand to the extent of letting the outer fringe of the larger waves sink instantly into it, thus leaving a little ridge instead of partially carrying back the sand load over a saturated surface. Under a very hot sun the interval between successive waves might suffice for this.

Symmetrical ripple-mark under a few inches of nearly still lake water is shown in Plate XX B. The sharp contrast between the symmetrical or oscillation and the asymmetrical types of ripple-mark can be clearly seen by referring to Figures 3 and 4. The mechanical theory of the formation of oscillation ripple-marks has been developed and the general relation of the essential factors involved has been shown by the work of Hunt, Forel, Darwin, and others. G. K. Gilbert has formulated the essential elements of the theory of their formation in the following passage:

"The ordinary ripple-mark of beaches and rock faces is produced by the to-and-fro motion of the water occasioned by the passage of ' waves. During the passage of a wave each particle of - ar the surface rises, moves forward, descends and moves describing an orbit which is approximately The orbital motion is communicated downward, with circular. gradually diminishing amplitude. Unless the water is deep the orbits below the surface are ellipses, the longer axes being horizontal and close to the bottom the ellipses are nearly flat, so that the water merely swings forward and back. It is in this oscillating current, periodically reversed, that the sand-ripples are formed. A prominence occasions vortices alternately on its two sides, and is thereby developed in a symmetric way with equal slopes and a sliarp apex. There is a strong tendency to produce the mole laterally into a ridge, the space between ridges is definitely limited by the interference of vortices and in

the tide, feet r be the conon the ere not for ton to his ı a an r a re rk 1e it)h e e

1

f

,

time there results a regular pattern of parellel ridges, equally spaced. It has been found experimentally that by varying the amplitude of the water oscillation and also by varying its frequency the size of the resulting ripples can be controlled; but the precise laws of control have not been demonstrated. Evidently the frequency of the natural oscillation equals the frequency of the wind waves, and its amplitude is a function of the size of the waves and the depth of the water; so that a relation will ultimately be established between wave-size, wave-period and waterdepth as conditions and ripple-size as a result."1

The reasons for the initiation of the ripple-mark ridges have been discussed in some detail by Hertha Ayrton.²

Although the symmetrical or oscillation ripple-mark is the prevailing type in lake sediments, asymmetric ripples are occasionally developed on lake bottoms by currents set up by storms or other causes. De la Bache³ as early as 1851 clearly distinguished the wave from the current type of ripple mark, and Prof. F. A. Forrell⁴ pointed out many years ago how ripple-marks made by wave action differ in form from those made by river and tidal currents. Prof. Barrell⁵ has also noted the marked difference in symmetry between wave and current formed ripple-But geologists appear generally to have failed to appreciate the importance of the distinction, and have made no use of the important clue which the determination of the type of ripple-mark may give concerning the history of a ripple-marked

The symmetrical or oscillation type of ripple-mark is less accessible to study than the current ripple-mark. It is the prevailing type in lake waters where the bottom is sandy and where, owing to the absence of tides, it is seldom uncovered by the water. Examination of symmetrical ripples is, therefore, restricted ordinarily to viewing them through water of varying depths.

⁴ Bull, de la Société Vandoise des Sciences Naturelles, Feb. 1878. * Bull. Geol. Soc. Am., vol. XX111, 1912, p. 432.

Gilbert, G. K., "Ripple-marks and cross-bedding," Bull. Geol. Soc. Am., vol. X. 1899, pp. 137-138, 3 "The Origin and growth of ripple-mark," ____.c. Roy. Soc., London, vol. 84, 1911, pp.

equally ing the its frebut the dently ncy of of the l ultiwater-

ridges

is the p by early , and harks and ifferoplel to e no type tked

less oreere, ter. ted :hs.

899,

On the seashore, where the current of the ebbing tide nearly always develops the asymmetric or current ripple-mark type, the retreat of the tide removes every obstacle to close examination. The numerous photographs of ripple-mark uncovered by the tide, which have been published, consequently show current ripple-mark but not oscillation ripple-mark. The photographs and profiles of wave ripple-mark, which are here shown, have been obtained by making, under water, plaster moulds of these ripplemarks. The method used in taking these preserves perfectly the finest details, notwithstanding the fact that they are composed of material so unstable as sand.

Symmetrical ripples do not travel like the asymmetrical or current ripple-mark. They maintain a permanent position so long as the conditions which produced them remain unchanged. In specimens of fossil ripple-marks in the Joggins, N.S., section, I have observed symmetrical ripple-marks directly superimposed throughout a bed of sandstone 6 inches thick. Gilbert records an observation in which the lamination of the strata showed that a set of ripple-marks had held the same position while 2 feet of sediment were accumulated.¹

All waves have a tendency, whatever their direction may L at a distance from the shore, to change gradually the direction in which they are trending'as they approach land and enter shoal water, so that they reach the beach with troughs and crests approximately parallel to it. "The action of the bottom on a wave may be compared to that of a friction brake on a machine." The end of a wave which first "feels the bottom" in shallow water will slacken its speed while the opposite end in deeper water travels faster, thus causing the entire wave in approaching shore to swing round and face the beach. As a result of this tendency of waves to face the beach in approaching land, the ripple-marks made by them always trend with the direction of the strand line near the shore. On the shores of lakes where ripple-mark is due entirely to wave action it always runs parallel with the coast-line. Ripple-mark along the sea coast is generally the work of tidal currents which follow the shore-line. These

¹ Bull. Phil. Soc., Washington, vol. 2, 1874-78, pp. 61-62.

current made ripple-marks consequently trend at right an to the coast-line. Lake shore and sea shore ripple-mark are t differently oriented with respect to their adjacent shore-lin the former trending with the shore-line, the latter at right any to it.

The relationship which the amplitude of wave-made ripp mark bears to depth is a subject which needs further investigat before any final conclusion can be formulated. Mrs. Her Ayrton¹ concludes as a result of experimental work on ripp mark in small tanks: "But as the heights and ripple-distant of all vary with the amplitude of the wave, they are grea after a storm than during calm weather." My own observation on ripple-mark in water from 1 to 25 feet deep do not appear sustain this opinion. Little if any change in the amplitude ripple-mark was observed after periods of stormy weather Mrs. Ayrton also states that the side of a ripple facing the sho is steeper² than the opposite side. None of the numerous way ripple-mark moulds which I have taken under water, however show any modification of symmetry with reference to the shor line. The precise relative influence which depth and way amplitude have on the height and spacing of ripple-mark ha not yet been ascertained, although the observations mad indicate that depth is one of the factors controlling amplitude of ripple-mark. Observations in shallow water 'learly show a increase in the size of the ripple-mark ridges and troughs with increasing depth; to what depth and at what rate this increasing will extend remains to be determined. A large number of observ ations on ripple-mark in water less than 6 inches deep indicate that the crests of the ripples at this depth are never more than 1 o 2 inches apart. In water 3 to 10 feet deep the crests are from 2 to 5 inches apart. The following series of observations taken near Wellington in water ranging in depth from 15 inches to 20 feet will suffice to show one example of the evidence secured on this problem.

¹ Proc. Roy. Soc. Lond, ser. A, vol. 84, 1911, p. 307.

^{*} Ibid, p. 305.

right angles ark are thus shore-lines, right angles

ade ripplevestigation rs. Hertha on ripplee-distances are greater oservations appear to plitude of weather the shore rous wave however, the shoreind wave mark has ons made plitude of show an ighs with increase of observindicate than 1 or from 21 ken near o 20 feet on this

3

Depth of water. 15 in	Amplitude of ripple-mark.
22 It	
10 ft 11 ft.	\cdots 4 to 6 in.
20 ft	\dots

The large number of observations which have been made on ripple-mark in depths between 6 inches and 10 feet may be summarized in the statement that the amplitude at the former depth varies between 1 and 2 inches and at the latter between $3\frac{1}{2}$ and 6 inches. Ripple-mark with an amplitude of less than 2 inches is, so far as my observation goes, formed only in water having a depth of less than one foot.

It is probable that the factors controlling amplitude and height of crest in symmetrical ripple-mark include coarseness of saud, depth of water, and wave amplitude. Much additional work is needed to determine the relative importance of these factors.

RIPPLE-MARK OF IMBRICATED OR COMPLEX PATTERN.

The more simple and common forms of ripple-mark are included in the two types which have already been described. The more complex forms resulting from various combinations of these fundamental types will now be considered. Ripplemark of simple type is often modified by the superposition upon it of another type thus producing a complex or complicated pattern. The relationship of the different features of these complex forms of ripple-mark to the factors producing them has been ascertained in many cases by observation of them as they emerge from the ebbing tide.

Ripple-mark developed by current action is frequently modified by wave action. If the wind should blow at right angles to the course of a stream in which current mark is forming, or transverse to the direction of a tidal current, the ripple-mark resulting from these currents will be crossed transversely by ripple-mark which trends at right angles to the course of the wind. If the waves are the product of a moderate breeze and are of small size the current ripple-mark will be marked on its gentle slopes only by a miniature ripple-mark pattern which will be

broken or interrupted by the troughs of the current ripples. This type of ripple-mark is shown in Plates IX A, XV B, XXVII, XXVIII B, and XXIX. The size or prominence of these superimposed ripples will depend on the strength of the waves producing them. Under the influence of a strong wind they will dev lop to the extent of breaking across the current ripple pattern and produce a knobby surface like that shown in Plate XV C. The ripple-mark superimposed on the current mark by wave action is always of the asymmetrical type owing to the influence of the current upon it, as will be seen by an examination of Plate IX A. The current ripples and superposed wave ripples shown in the photograph on Plate XV were formed under water and air conditions which were closely observed. These conditions are indicated in the following excerpt from my notes: The mud bank of the east shore of the Avon river 1¹/₁ miles below Windsor, slopes gently toward a broad sand plair 100 to 250 yards wide which is nearly flat and uncovered at low This sand flat is beautifully ripple-marked throughout a tide. low tide, when there has been little or no wind, by regular ripples with an amplitude of 3 to $3\frac{1}{2}$ inches. These are to-day rippled a right angles by very small ripples caused by the waves set up by the strong westerly breeze which has been blowing during ebb tide These small ripples of wave origin over considerable areas are of one inch amplitude. At lower levels where the ripple-mark formed after the breeze dropped somewhat, these superposed ripple-marks are much smaller, making only small ridges one fourth to one-third inch apart on the steep and gentle slopes of the current-ripples.

Wave ripole-mark is subject to modification by curren action, the resulting form depending on the strength of the current. The symmetrical crests of wave-ripples are extremely sensitive even to very gentle current action. A current which is barely perceptible is sufficient to modify wave-made ripple mark and give it a slightly asymmetrical form. These sligh modifications of the symmetry of wave ripple-marks can seldon be clearly recognized in observations made through the wate but are easily seen in the plaster moulds. Many observation on the influence of current on wave-made ripple-mark wer made along the St. Lawrence river. The breadth of the river, an

ripples. XXVII, superimroducing v lop to pioduce ole-mark ys of the ponit, as it ripples Plate XV e closely gexcerpt on river, and plain rd at low ghout at ir ripples ippled at et up by ebb tide. areas are ple-mark perposed lges onebes of the

current h of the extremely nt which le rippleese slight n seldom he water ervations ark were river, and the generally sandy shores along parts of its course above lake St. Peter afford favourable conditions for the formation of ripplemark by wave action, in the very shallow water along shore where the current alone is not strong enough to produce ripplemark. Where the current is strong in the deeper water of the river, true current ripples unaffected by wave action are doubtless form d where the bottom is suitable but these were not observed.

We are at present concerned only with rippie-mark developed along the shore by waves produced by the wind. These are generally parallel with the shore. In one case symmetrical wave ripple-ma ks were observed within 4 feet of ripple-marks which though due prima ily to wave action had been given an asymmetric form by the very gentle current which reached them. Examples of the two types within a few feet of each other were marked and the symmetrical ripple-mark was found to be stationary while the asymmetrical forms a few feet away moved $1\frac{1}{4}$ inches in 25 minutes. At a point above Lauoraie, Que., on the west bank of the St. Lawrence, the following notes were made on the wave-made ripple-marks observed: A strong upstream breeze makes waves out in deep water transverse to the channel; but along the beach waves come in parallel to the beach with crests 6 to 10 inches high and 4 to 8 feet apart. These have kept the bottom rippled in the shallowest water (1 to 5 inches) with asymmetrical ripples with crests about $1\frac{1}{2}$ to $1\frac{1}{4}$ inches apart. Three of these were marked and observed. Their crests moved shorewards a distance equal to their amplitude (crest to crest $1\frac{1}{2}$ inches) in 20 minutes. Water was 3 inches deep. Above observations were repeated in 6 inches of water where crests are 2 inches apart; ripples moved shorewards at the same rate, viz., distance of amplitu 'e, 2 inches, in 20 minutes.

Comparison of the profile (Figure 4 G) of the moulds of modified wave ripple-mark taken at Lanoraie with typical current ripple-mark profiles from Windsor (Figure 3 C and D) shows a marked difference in the degree of asymmetry, the latter showing a very much steeper lee slope than the former. There is considerable difference in this respect also among the current modified ripples, some specimens like Figure 4 G showing a barely perceptible amount of asymmetry.

Observations and photographs of ripple-mark phenomer Annisquam, Mass., accompanied by a sketch map and of section which were kindly placed at my disposal by Mr. G Gilbert¹ illustrate some of the ripple-mark patterns which refrom the joint work of wave and current action when opp to each other. Mr. Gilbert writes regarding the Annisq ripple-mark: "When the currents are strong the ripples assume character of subaqueous dunes with rounded crests and for beds at the angle of instability; and when the currents move different direction from the wind waves the ridge crests br up in a rhythmic way, giving a sort of imbricated pattern, had an opportunity to study this phenomena at Annisqua Mass., where I spent the summers of 1911 and 1912.

"Figure 5 shows the relations of a sand spit to a broad sh on one side and a tidal channel on the other. There is a la estuary to furnish strong tidal currents, and these currents i only follow the channel but cross the bar obliquely -an arr shows the direction of the outgoing tide, and another arrow general direction of approaching waves and ground swe On the shoal are ripple-marks of ordinary type. On the sp each storm from the north, and each period of heavy grou swell, develops large ripples and these nearly always assur the imbricated pattern. When exposed at low tide they a asymmetric, with the lee side toward the ocean, and thus facil obliquely against the formative water waves. They are form under 5 feet or more of water, and their size varies with the dept That is they are smallest at C and grow larger toward D (s cross section, Figure 5). I was able to trace them to about feet below low tide level. Often they are covered by rippl marks of smaller size which I assume to have been formed after the water had become shallow on the spit; and in the hollows of the pattern are still smaller ripple-marks. I enclose photo graphs. The oar is 7 feet long. The photograph (Plat XIV A) looks along the spit toward rocks at E, while Plat XIV B looks in the opposite direction. The largest example of ripple-mark seen measured about 15 feet from crest to cres and about 15 inches in height."

Letter to the author, Jan. 16, 1914.

33

henomena at p and cross y Mr. G. K. which result hen opposed Annisquam s assume the and foreset ts move in a crests break pattern. I Annisquam, ۵

broad shoal e is a large urrents not -an arrow r arrow the nd swells. n the spit, vy ground ys assume e they are hus facing nre formed the depth. ard D (s about 10 by ripplemed after nollows of se pliotoh (Plate ile Plate examples t to crest

Other observations of Mr. Gilbert¹ on ripple-mark of complex pattern are as follows: "While at the seashore in the summers of 1911 and 1912 I visited almost daily a sand spit bare at low tide and saw each day a new pattern of ripple-mark. Cross patterns were common—or rather not rare—but only a few of them indicated equal action in two directions. Usually a system of parallel ridges was given an appearance of reticulation by

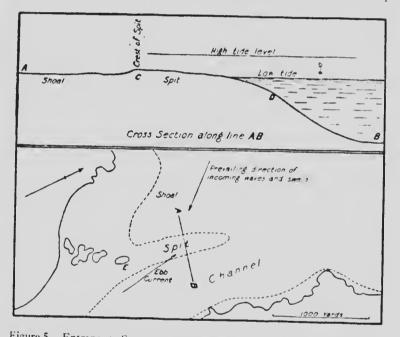


Figure 5. Entrance to Squam estuary, Mass., with section along A B. Heavy lines, high water: dotted lines, low water. The figure illustrates conditions under which ripple-mark shown in Plate XIV was developed.

systematic offsets the lines of offsets making o0 degrees with the trend of ridges. As the lines of offsets were not equally spaced I did not refer them to a crossing system of water waves. Occasionally there were two systems of offsets producing a pattern with three directions. Not rarely the crests of the ridges were

¹ Letter of Dec. 12, 1913.

double, a character I have noted also in fossil examples. Stimes the whole system of ripples would take the charact dunes and in that case the pattern was usually imbricated. might say that the dunes fell into two sets of rows of whice directions made an angle less than 90 degrees or that the su was occupied by two systems of ridges, at the intersection which were special developments.

I also saw something of the process of ripple making, ob ing the eddies in the intervening hollows and the cloud of projected from each crest as a water wave passed over.

By the way this reticulated pattern of subaqueous d is the feature in the Portage formation which Hall called flow. The material is sand rather than mud and the for developed (at Annisquam) by the joint action of waves current."

One of the unusual varieties of ripple-mark pattern is sh in Plate XIX B, which was photographed from a mould take the edge of the beach near Port Colborne on lake Erie. example is the result of the action of very small waves lapping crossing each other from opposite sides of a miniature spit. position of a small partially submerged outward projecting p of sand bar supplied the conditions for complex wave action in lee of the bar.

INTERFERENCE RIPPLE-MARK.

A form of ripple-mark which has little resemblance to ordinary forms is generally designated as interference ripp mark. It has been called "dimpled current mark" by Jul It has sometimes been described under the name of "tadp nests"¹ with reference to its supposed origin. In place of parallel trough and ridge structure of the common forms ripple-mark a deeply pitted or cell-like structure is characteris of interference ripple-marks (Plates XXII and XXIII). I has found that different examples of interference ripples show rather wide range of characteristics with respect to the appearant of the pits or cells comprising them. Just as ordinary ripp

¹ E. M. Kindle. "An inquiry into the origin of 'Batrachoides the Antiquor' of the L port dolomite of New York," Geol. Mag., dec. V1, vol. 1, 1914, pp. 158-161.

pples. Somecharacter of ricated. One of which the at the surface tersections of

king, observcloud of sand ver.

l called mud the form is **waves** and

tern is shown uld taken at Erie. This alapping and e spit. The ecting point action in the

ance to the ence ripple-' by Jukes. of "tadpole blace of the n forms of earacteristic I). I have les show a appearance lary ripple-

or' of the Lock-

marks show crests, which, in examples produced under different conditions, range from sharply angular to nearly flat or rounded, so interference ripples exhibit corresponding variations of type. Successive observations of one set of interference ripples, continued for three days, have also shown that aging of the impressions, under the influence of a shifting direction of the wind, tends to alter angular partitions to rounded ones, thus producing patterns resembling the "tadpole nests" of Hitchcock. The comparative rarity of the so-called "tadpole nests" affords strong evidence that they are the product of the wind rather than of tadpoles. I have observed many scores of pends with tadpoles, but have only once seen the dimpled surface called "tadpole nests" by Hitchcock associated with tadpoles. Interference ripples are much less common than the wave-like type of ripplemark so frequently seen in shallow water. They are developed under shallow water in which the ordinary wave generated by the action of the wind on the surface is split up into two or more sets of oscillations moving in different directions. The gradual movement of fine sediments by such conflicting oscillations results in the coarse cell-like structure shown in Plate XXII. The interruption or breaking up of regular wave oscillation, which occurs about the ends of bars, piers, or stranded logs, affords favourable conditions for the development of interference ripples. When the bottom is favourable interference ripples are generally found in the shallow water of such localities. The cast of the interference ripples shown in Plate XXIII C was made in water about 6 inches deep and protected on all sides by stranded logs from any but the lightest wave action. The photograph shown in Plate XXII was taken from a plaster mould of interference ripples made under a few inches of water at Britannia bay, Ontario, where the regular wave oscillations are interrupted by the pier and stranded logs. This picture indicates the close relationship of the interference ripple-mark to ordinary wave ripple-mark. The lower half of the picture shows a type belonging more to the ordinary oscillation ripple than to the interference form. The upper half shows the troughs of the oscillation ripples broken up by a series of more or less discontinuous partitions giving the effect of a series of four-

sided cells. In the waters of small shallow ponds development of interference ripples frequently occurs in which the cells have rounded instead of quadrangular sides. A photograph of this kind of interference ripple-mark is shown in Plate XXIII A which shows the bottom of a small pond from which most of the water has evaporated leaving the interference ripple-mark structure exposed on the surface. Interference ripple-mark is frequently seen in miniature coves or identations of the shoreline but never along a straight uninterrupted shore-line. The Triassic sandstone of the Connecticut valley has furnished some striking fossil examples of this type of ripple-mark. It was originally described by Hitchcock from these beds as "tadpole nests."¹ It also occurs, though rarely, in the Berea sandstone, as shown by Plate XXX B.

CURRENT-MARK.

In preceding pages it has been shown that water currents passing over sand at certain velocities develop ripple-mark over the whole surface; at other velocities the surface film of sand is moved along in a uniform sheet without the formation of ripple-mark and the surface is left smooth. If the sand transporting current joins a slower current or enters quiet water its load is thrown down in a fan-shaped mass called a delta (see Plate XVI A). When converging currents meet or, where owing to irregular contour of the bottom or sides of the channel, variable or irregular currents are developed, there results an intricate interplay of the forces tending to produce ripple-mark and those tending toward delta formation. Instead of the regular rhythmic succession of ridges and furrows of ordinary ripple-mark variable currents often produce a great variety of irregularly mammillated and lip-shaped surfaces on sandy bottom which may be called current mark (Plate XVII and Figure 6). Jukes has described this type of current sculpture and its cause as follows:

"In places where the current was troubled a modification of these rippled surfaces is sometimes produced, the bed being

[&]quot;Ichnology of Mass.", pl. I, fig. 1, 1858.

lopment lls have of this XIII A st of the ble-mark ble-mark e shoree. The ed some It was 'tadpole ndstone,

currents ark over of sand ation of d transvate**r** its elta (see re owing iel, variintricate nd those r rhythple-mark regularly n which . Jukes cause as

lification ed being

irregularly mammillated on its surface, which is pretty equally, although irregularly divided into small hollows and protuberances of a few inches in diameter."....."It might be called dimpled current-mark."1 Strong currents which impinge upon each other over a sand bar which lies between two channels are apt to produce this phase of water sculpture showing a peculiar pendant and elongated lip-like effect. Examples of this phase of current mark are shown in Plates XVI B and XVII A and B. Plate XVII B and C represents current-mark which was made by a small brook near its junction with the St. Lawrence river. Plate XVII A is from the mould of a cast taken on the sand bar at the mouth of the Avon river. Plate IV A shows the appearance of the surface of a small brook near Ottawa which is flowing over a sandy bottom and producing in parts of its channel a variety of currentmark. Two lines of tongue-like ripples on the surface of the brook indicate the zones of maximum bottom ridging. Where these two lines of ripple unite below the small bar current-mark is formed. This photograph clearly shows the varying intensity of the action of the current in different parts of the bottom of the narrow channel shown. The different types of current mark are all apparently the result of irregular or "troubled" currents. Some of these, like the structure shown in Plate XVI B, have the appearance of mud flows.

Many geologists have been puzzled by these curious features on the surface of stratified rocks and they are frequently erroneously called "mud flows" in geological reports. Jas. Hall² figured examples of this structure as "casts of flowing mud." David Dale Owen[‡] figured a fine example of current mark but wrote "I am rather disposed to the belief that the material of which the rock is composed was once volcanic mud and that while in a viscid state, it congealed suddenly, or became fixed in the very act of flowing down the hillside; transmitting to us a lapidified memento of the action of some mud volcano in the vicinity." The peculiar impressions left by the swirl of waters on sand in eddying currents resembles often the sweeping

¹ J. B. Jukes, Manual of geology, 1872, pp. 163-164.

³ Geology of New York, pt. 4, fig. 10, 1843, p. 233.

² Illustrations to the Geol. Rept. of Wis., Iowa, and Minn., table 1, fig. 1, 1852.

curves of a rooster's tail feathers. Some of the described spec of *Taonurus* are probably of current rather than plant or Typical examples of fossil current mark are common in the lo part of the Joggins section, N.S., at the old grindstone qua The Aylmer sandstone at Ottawa is nearly always character by these impressions. Plates XXXI and XXXIII show exam of current mark from the lower part of the Joggins section.

DEPTH TO WHICH RIPPLE-MARK EXTENDS.

The discussions of ripple-mark found in many texts and tre ses on general geology treat them as shallow water featu LeConte¹ states that "By means of these characteristics of sh deposit (ripple-marks) many coast lines of previous geolog epochs have been determined." A bulletin of the Uni States Geological Survey, intended primarily for use in scho and colleges, informs the student that: "In the water th (ripple-marks) are formed only where it is shallow and they not extend beyond the depths to which the water is agita by the wind."2 Fossil ripple-mark has thus come to be regard by many geologists as a criterion of very shallow water conc ions. This conception of ripple-mark has no doubt arisen chie through the fact that direct observation of it has been limit to shallow water. But we have little better reason for assumi that ripple-mark extends no deeper than it has been actual seen, than we have for inferring that the natural habitat fishes extends no deeper than we have actually observed them.

Curiously enough the statements regarding ripple-ma contained in some of the older text books are much more accurathan are discussions of the same subject in many of the morecent manuals. Thus the statement of Jukes regarding ripp mark produced by current action requires no revision at presen-He writes: "A rippled surface, therefore, to a rock, is no proofits having been necessarily formed in shallow water, thou rippled surfaces are perhaps more frequently formed then but simply a proof of a current in the water sufficient to mo-

¹ Elements of geology, 1888, p. 3a.

⁹ J. S. Diller, "The educational series of rock specimens collected and distributed by t U. S. Geol, Survey," Bull, U.S.G.S., No. 150, 1898, p. 82.

ibed species plant origin. in the lower one quarry, haracterized ow examples ection.

s and treatier features. ics of shore s geological the United in schools water they nd they do is agitated be regarded ter conditsen chiefly een limited r assuming en actually habitat of ed them. ipple-mark re accurate the more ing rippleat present. 10 proof of er, though ned there, t to move

ributed by the

the sand at its bottom gently along at whatever depth that bottom may be from the surface of the water.^{n_1} This entirely correct statement removes ripple-mark from the list of features which can be regarded as evidence of shallow water conditions.

Among the earliest observations on the depth to which wave action extends are those of Siau.² A translation of his description of the ingenious methods of observation used and his conclusions follow:

"The observations which $w_{1} \rightarrow w_{2}$ rd were made on whit madreporic and black basaltic sa." ttoms. They were made during the course of examinations in inection with the establishment of a harbour at Sant Gilles where there is a natural channel current through the coral reef that lies along the coast.

"When the sea is calm enough to allow the gravelly sand of the channel bed to be seen, parallel ripple-marks may be discerned, the transverse section of which changes with the state of the sea which causes their formation. On the occasions when observation was possible the distance betweer two consecutive troughs or two crests was estimated to be 30 to 50 centimetres, the depth of the trough below the crest being about 10 to 15 centimetres.

"The heavier materials such as coarse sand, gravel and small stones are found in the hollows of the undulations and the finer sand at the summits.

"When the ripples are made up of materials of the same size but of differing specific gravities, like basaltic and calcareous sand, the heavier materials are found in the hollows and the lighter at the summits.

"It may be readily seen that the undulations are due to the actions of the waves. When the water is undisturbed and the bottom is visible, the waves have very slight effect on it; but when the water is agitated, the materials are set in motion. Little by little as the waves decrease, their effective action diminishes, until they are no longer able to move the heavier

²Slau, "De l'action des vagnes à de grandes profondeurs." Comptes Rendus Hebdomadaires des Séances de l'Académie des Sciences. Tome X11, 1841, pp. 770-776,

¹ Manual of geology, 1857, p. 172.

particles. Sifting or sorting then takes place; the lighter particles are separated and continue to move forward as before, so in the undulatory course which the movement always follo the wave action stirring up the bottom of the troughs, carried the fine particles to the crests, leaving the heavier mater uncovered in the hollows.

"Advancing along the channel toward the entrance, it v seen that the ripple-marks maintained their parallelism and their their section gradually diminished. The same is true in the opsea, the undulations there are parallel to those in the channer Alternating zones of heavier and lighter material can always distinguished and they may be easily seen, when the sea is cal at depths of at least 20 metres.

"Proceeding farther out to sea and making soundings with lead charged with tallow, it was found on raising the lead that to zones above referred to were stamped on the tallow. Sometim a uniform zone of heavy material was brought up and the tallo had a convex surface or, again, a zone of light particles w brought up when the tallow had a concave form. Finally, great depths, two narrow zones of fine particles of differe specific gravities were brought up together and it was noted th the heavier particles covered a protuberance in the tallow an the lighter, a depression.

"These considerations have led us to recognize that, whe our observations were made, the motion of the sea makes itse felt at greater depths than have been recorded by previou observers, who have worked in a less precise way.

"We regret that time and circumstances prevented us from making further research, for the nature of the bottom in whice we were working was favourable for such observations becaus of its being made up of materials of different specific gravities and of different colours.

"The deepest sounding which has been definitely recorder was one of 188 metres (578 feet) made in St. Paul channel on basaltic sand and gravel bottom. In this case the occurrence of zones was recognized by the clearest evidence.

"Soundings were made also at much greater depths, bu while the results seemed to us to be in all probability analogou

ter particles before, still ays follows; ghs, carries er material

mce, it was m and that in the open he channel. always be sea is calm,

ings with a ad that the Sometimes the tallow rticles was Finally, at f different noted that tallow and

hat, where akes itself previous

d us from i in which is because gravities

recorded nnel on a urrence of

pths, but inalogous to those quoted we have not cited them in the absence of their confirmation by further observations."

In recognizing the importance of these observations it is necessary to point out that Siau fails to consider the possibility that the ripple-marks which he found at such great depths may have been caused by tidal currents. While this possibility does not seem very probable to the writer it must nevertheless be taken into account and until eliminated the parallel zones or ridges found by Siau at 578 feet cannot be considered conclusive evidence of wave action at that depth.

Rather sharply contrasted with Siau's statement that he observed ripple-mark with crests 11 to 20 inches apart is Pirsson and Schuchert's¹ report of Prof. Verrill's observation near the island of Anticosti. "Ripple-marks have been seen and measured in depths of 75 feet with the ridges still 3 inches apart." It is possible that the discrepancy between the two scatements with reference to amplitude at a considerable depth may be due to the greater amplitude being the product of wave action and the lesser the result of tidal current action. It is not stated how the ripple-mark was "seen and measured" at the considerable depth of 75 feet.

The statements of some geologists who have had opportunities for examining the sea bottom through the clear sea water and brilliant light which prevails on sub-tropical coasts indicate that under these favourable conditions ripple-marks may be seen from the surface at considerable depths. Prof. John L. Rich² states that, "I have seen from a glass-bottomed boat ripple-marks developing in water estimated to be 70 or 80 feet deep, at Avalon, California, under the influence of the ocean swell. At Avalon in the deeper water the ripple-marks might be likened more nearly to windrows than to anything we are likely to think of as ripple-marks. They must have been 5 or 6 feet apart and 1 or 2 feet in height."

The only observations of my own bearing on this question were made in lake Ontario. In the bay at Wellington on lake Ontario, I was able one still, bright day to observe ripple-marks

¹ Pirsson and Schuchert, "A text book of geology," 1915, p. 491. ² Letter to the author, Feb. 15, 1915.

which extended continuously over the bottom from a dep 1 foot near shore to 19 feet about one-third of a mile shore. They were seen very clearly to a depth of 15 feet less distinctly to 19 feet and beyond that depth vision fa A sounding lead drawn over the bottom showed clearly by jerking pull on the line that the ripple-marks continued out water about 24 feet deep. Beyond this depth the increased d of water takes up or modifies the vibration on the line to suc extent as to cause this method to give no precise information regarding ripple-mark. Attempts to secure plaster mould ripple-mark in 30 feet of water failed, apparently because of strong bottom current which undercut the edges of the appar before the plaster had hardened. The greatest depth at whi have taken moulds of ripple-mark is 27 feet.

In considering the maximum depth at which ripple-n may occur it is important to discuss separately the two kind subaqueous ripple-marks which have been described. symmetrical type of ripple-mark produced by wave action certainly be developed on sandy beds at any depth to which effective oscillatory movement of waves extends. I have sho elsewhere1 that wave action of an extremely vigorous type exte to depths of 10 fathoms in lake Ontario. Wave action whic violent enough to break up a lake tug at a depth of 10 fathe could hardly fail to make itself felt on the bottom at several tir that depth. Fifty fathoms would seem to be a conservat estimate of the depth at which ordinary storm waves wor develop ripple-marks on the bottom. With reference to t question Dana stated that:2 "Ripple may form over the botto as far down as the oscillation in the water extends, which may a hundred yards or more."

In the case of asymmetrical ripple-mark the only factor essential to their formation are current action and suital bottom material. There is no reason why both of these may n be found at any depth known in epicontinental waters. Unli wave action current action may extend to any depth. Curre ripple-marks may, therefore, be formed at great depths.

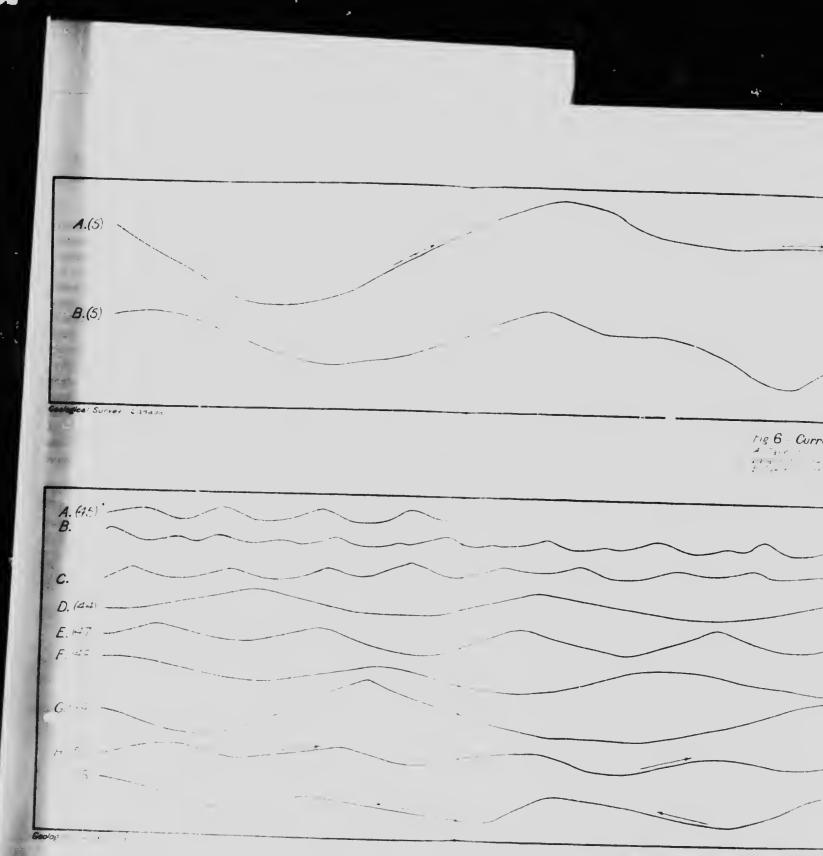
² J. D. Dana, Manual of geology, 4th. ed., 1895, p. 94.

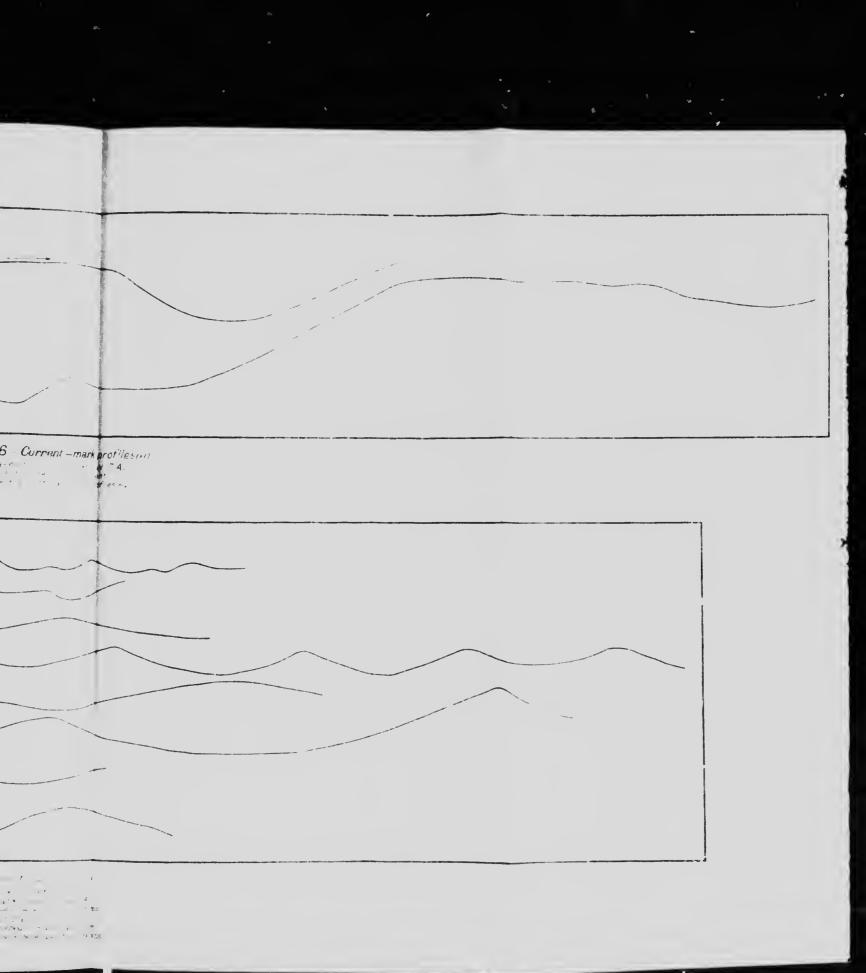
Sedimentation in lake Ontario, MS.

m a depth of a mile from 15 feet, and vision failed. learly by the nued out into creased depth ne to such an information er moulds of ecause of the he apparatus h at which J ·**

ripple-mark two kinds of ribed. The action will o which the have shown ype extends on which is 10 fathoms everal times onservative aves would nee to this the bottom ich may be

nly factors d suitable se may not s. Unlike Current







FOSSIL RIPPLE-MARK AND ITS INTERPRETATION.

FOSSIL RIPPLE-MARK CHARACTERISTICS AND HORIZONS.

Sandstone formations which are conspicuously ripple-marked occur at horizons ranging in age from the Pre-Cambrian to the present. These fossil ripple-mark impressions include all of the types which have been described in preceding pages. Examples of wave formed ripple-mark as it appears in sandstone are illustrated both by profiles and photographs in Figure 7 A to G and in Plates XXIV, XXV, and XXVI. The appearance of Palacozoic fossil current ripple-mark is shown in Plates XXVII and XXVIII and Figure 7 H and I. Besides the two simple fundamental types of symmetrical and asymmetrical ripples which record precise evidence of the movement of the ancient waves and the direction of currents which produced them, the sandstones afford good examples of current marks (Plates XXXI and XXXIII) and of interference ripple-mark (Plate XXX). Even the transverse, secondary, ripple ridges impressed on an ancient sand by a shifting wind are found on ripple-marked sandstone (Plate XXXII A).

Geological reports dealing with sandstone formations seldom fail to mention ripple-mark as a characteristic of certain beds. They generally neglect to state, however, the type of ripplemark represented. Beautifully preserved ripple-mark of both symmetrical and asymmetrical type occur in the Huronian. A good example of asymmetrical or current ripple-mark from the lower Huronian found at lake Chibougamau, Quebec, has been figured in a report by Faribault, Gwillim, and Barlow.1

Photographs published by Hore² show ripple-mark of symmetrical type in the Huronian of Ontario.

In southeastern British Columbia, Daly³ has described a quartzite formation 1,650 feet thick called the Ripple formation, which he referred to the Lower Cambrian, but which has since been placed in the Pre-Cambrian by Schofield.4 These quartz-

[&]quot;Report on geology and mineral resources, Chibougamau region, Quebec", Mines Branch, Quebec, 1911, p. 136.

¹ Mich. Acad. Sc. Rept., vol. 15, 1913, p. 59.

¹ Geol. Surv., Can., Menu. 38, pt. 1, 1912, pp. 155-156, plates XVII and XVIII.

Geol. Surv., Can., Mus. Bull. 2, 1914, pp. 79-91.

sore characterized by ripple-mark in a very perfect state of pose of the quartzite is the occurrence of extremely well-dot in the quartzite is the occurrence of extremely well-dot in the quartzite is the occurrence of extremely well-dot in the quartzite is the occurrence of extremely well-dot in the quartzite is the occurrence of extremely well-dot in the quartzite is the occurrence of extremely well-dot in the quartzite is the occurrence of extremely well-dot in the second term is a second term of the quartzite is the occurrence of extremely well-dot in the second term is a second term of the old sand were monified into the together in the second term of the old sand were monified into the together is a second term of the old sand were monified into the together is the second term of the old sand were monified into the together is the second term of the old sand were monified into the together is the second term of the old sand were monified into the together is the second term of the old sand were monified into the together is the second term of the old sand were monified into the together is the second term of the old sand were monified into the together is the second term of the old sand were monified into the together is the second term of the old sand were monified into the together is the second term of the old sand were monified into the together is the second term of the old sand were monified into the together is the second term of the old sand term of the old term of the term of term o

I dam sandstone of the Cambrian is beautifully "ople-it of t many localities. Good examples of ripple-mark it this here, on many be seen at South March quarry near Ottawa Ontario, in the quarries near Montebello, Quebec, and a Hammond, New York. Photographs of both current and way ripple-marks from the first locality have been published else where,¹

At South March quarry the rock is a hard, white to buffish grey, moderately coarse sandstone. It is thin-bedded, lying is strata 2 to 10 inches thick. Some of the strata are beautifull ripple-marked. All of the ripple-marked beds and those associated with them appear to be quite barren of fossils, although *Lingulepi* acuminata Con. occurs abundantly a little lower in th section along the railway. Two distinct types of ripple-mark symmetrical and asymmetrical, occur in the highest beds expose on the hilltop.

Perhaps no formation is more uniformly and generall ripple-marked than the Berea sandstone at the base of th Carboniferous section of Ohio and northern Kentucky. The sandstone has been described by E. B. Andrews² and Orton an later by Hyde³ who studied it with reference to the evidence afforded on the palæogeography of its epoch.

^{*} Kindle, E. M., Jour, Geol., vol. XXII, pp. 704-705, figure 2.

^{*} Geol, Surv., Ohio, Rept. Prog. (1869) in 2d. dist., ed. 1870, p. 68; ed. 1871, p. 72.

Jour. Geol., vol. 19, 1911, pp. 257-269.

state of principal dy well-. Ripple fashion, together d ripples as they of sand, I troughs ions."

autifully ple-ma**rk** Ottawa, and at ind wave hed else-

o buffish-, Iying in eautifully se associthough a wer in the ple-mark, Is exposed

generally se of the sky. The Orton and vidence it

4

5.72

In the Coal Measures, sections at Joggins and at Sidney, Nova Scotia, afford notable examples of ripple-mark horizons.

While ripple-mark is a very common characteristic of the sandstone horizons mentioned as well as of many others, it is worthy of note that it is absent or extremely rare in various other sandstone horizons.

Although familiar with numerous sections of the Oriskany sandstone along its entire line of outcrop from Ontario to Mabama I have never observed ripple-mark in this formation. Prof. Van Ingen informs me that he has noted ripple-mark in the New York Oriskany, but evidently this phenomenon is rare in the Oriskany as compared with many formations. In the Knobstone or Riverdale sandstone of Indiana and Kentucky ripple-mark is equally rare throughout its extended outcrop area. The Kaskaskia sandstone of southern Indiana is also entirely free from ripple-mark so far as I have observed. These sandstone formations without ripple-mark are composed of materials which closely approach the highly ripple-marked beds of other formations in general texture and composition. Scores of other examples might be given of formations in which ripple-mark is either a very rare or a very common feature. The contrast in this particular between different sandstone formations raises the interesting question: why should ripple-mark be a conspicuous feature throughout some sandstone formations and generally absent in others ? An explanation of the comparative abundance of ripple-mark in some horizons and its scarcity or absence from others would doubtless go far toward a complete interpretation of the complicated history of the beds discussed. While an adequate explanation may not yet be practicable, a brief consideration of some of the possible reasons for this difference may afford valuable clues to some of the factors in the history of particular formations.

In seeking an explanation of the apparent anomaly of the great abundance of ripple-mark in some sandstone formations and its absence or rarity in others, it is well to remember that the preservation of ripple-mark in marine sands is probably always the result of a special combination of conditions. If the tidal currents which produce asymmetric ripple-mark always flowed

with the same strength in successive tides the ripple-mark resulting from each tide would doubtless be always obliterated by the migrating ripples of the succeeding tide. But tidal currents may be interrupted and even completely checked in certain areas by winds or flooded rivers. In the latter case large accessions of sediment from the land, in the temporary absence of the regular tidal current, might result in the ripple-mark of the last tide being covered and permanently preserved under the influence of a current from a flooded river strong enough to check the tidal current but too weak to produce ripple-mark. The flood tidal current is thus sometimes held in abeyance in San Francisco bay. In the Colden Gate the current during spring tide has a maximum velocity of 6 or 7 miles per hour. "At periods of great freshets in the Sacramento and San Joanquin rivers there have been instances of very slight surface current or none at all on the smal flood in the Golden Gate."1 In such a case as this the sediment discharged by the rivers would be likely to bury the ripple-mark formed by the outgoing tidal current and thus protect it from destruction by later current action. It is safe to assume that during the deposition of those sandstones in which ripple-mark is absent such special conditions as these never occurred.

Probably the simplest and most frequently applicable explanation of the presence or absence of ripple-mark in sand stone formation is to be found in the fact that ripple formation depends on current velocity. Dr. Owen2 finds that in shallow water a current of less than 0.85 feet per second does not mov ordinary sea sand. A speed of current between 0.85 and 2. feet per second moves the sand in the form of ordinary curren ripples. With a current above 2.5 feet per second the sand move in a sheet without forming ripples. Current velocities betwee these produce ripple-mark. The absence of current ripple mark from parts or the whole of a formation would, therefore suggest that the beds without ripple-mark had been deposite under the influence of a current velocity which was above th

""Experiments on the transporting power of sea currents," Geog. Jour., vol. XXX Jan.-June, 1908, pp. 415-420.

Coast Pilot, p. 74.

resultby the urrents certain e accese of the the last ifluence eck the he flood rancisco le has a of great 's there ne at all e as this burythe nd thus t is safe tones in as these

pplicable in sandormation a shallow not move and 2+5 y current and moves a between at rippletherefore, deposited above the

, vol. XXXI.

critical velocity of $2 \cdot 5$ feet per second. If cross-bedding is found to characterize the beds without ripple-mark it would no doubt denote a current much too strong or too irregular to produce ripple-mark.

In the case of the paucity of ripple-mark in the Oriskany sardstone still another explanation suggests itself. In many places this formation is highly calcareous. In many sections where it is at present a pure sandstone the original calcareous material has been leached out. It appears most probable that the calcareous matter in the sand of this formation would have interfered with ripple-mark development during its deposition and the absence of ripple-mark in many sections can probably be attributed to this calcareous cement.

It seems from my observations that ripple-mark of large amplitude is much more common in limestone than in sandstone horizons. Numerous examples have been cited in other papers¹ of ripple-mark in limestone with an amplitude of one foot or more. J. A. Udden² has reported ripple-mark in the Lower Burlington limestone of Iowa having an amplitude of 4 to 6 feet and with crests rising 6 inches above the troughs. Sowerby mentions 3 to 4 inches as the usual width of ripple-mark crests

in "medium sandstone" and gives about three-fourths of an inch as the smallest and about one foot the greatest amplitude observed in sandstone. With one exception,³ in the Medina sandstone, I recall no observation or record of sandstone ripplemark with amplitude exceeding one foot. The sizes commonly met with are indicated in Plates XXIV to XXIX. The observations recorded in the first part of this paper, however, show that the formation of ripple-mark in sand with an amplitude of several feet is not uncommon. The extreme rarity of such large ripplemark in sandstone can, therefore, hardly be due to its not having

⁴ E. M. Kindle, "Note on a rlpple-marked limestone," Ottawa Naturalist, vol. 26, 1912, pp. 1-3, plate V11.

[&]quot;A comparison of the Cambrian and Ordovicion ripple-mark found at Ottawa, Canada, Jour. Geol., vol. 22, 1914, pp. 703-713.

C. S. Proseer, "Ripple-marks in Ohio limestones," Jour. Geol., vol. XXIV, 1916, pp. 456-475.

² Geol. Surv., Iowa, Ann. Rept., vol. XI, 1901, p. 87.

⁸G. K. Gilbert, "Ripple-marks and cross-bedding," Geol. Soc. Am., Bull., vol. X, 1899. 30. 133-140.

been formed while the beds were being deposited. It is probab that these large ripple-marks were more subject to destruction by erosion than the smaller ones, while later deposits of sar were being laid down, or less capable owing to size of being fully uncovered when preserved without partial destruction.

RIPPLE-MARK AS A CRITERION OF MARINE OR LACUSTRINE SEI MENT.

Since the symmetrical and asymmetrical types of ripple-ma are the product respectively of wave and current action, it possible to infer from the absence or rarity of one or the oth type of ripple-mark in a given series of rippled beds whether th were accumulated under the dominant influence of current wave action. Current action is nearly everywhere a feature shallow marine waters, owing to the tides, and it is genera absent or comparatively rare in lakes. Hence the abundance the wave-made type of ripple-mark in a sandstone format (Plates XXV, XXVI) and the absence of the asymmetrical ty would indicate its formation under lacustrine conditions. great predominance on the other hand of the asymmetric type (Plates XXVII, XXIX) of ripple-mark would as certain suggest the work of tidal current action and marine cor tions. Wave action is, of course, as much a feature of man as it is of lake waters; but, as has been pointed out in the f part of this paper, the product of the joint action of wave a current on sand is invariably the asymmetric ripple, while entire absence of current action is essential to the formation of symmetrical ripple.

The Joggins section well illustrates this interpretation of significance of types of ripple-mark. The Carboniferous secat Joggins, Nova Scotia, was carefully examined with refere to the type of ripple-mark developed in it. The general absofrom this section of marine fossils and the marvellous abunda at many horizons of upright tree trunks often holding terres fossils and other land plants can leave no doubt that the sedim in it, with the possible exception of some interpolated mabeds, are of non-marine origin and represent the deposits shallow marshy lake probably near and at times conne

49

s probable estruction is of sand e of being ction.

RINE SEDI-

ipple-mark ction, it is • the other iether they current or feature of s generally undance of formation etrical type tions. The ymmetrical as certainly rine condie of marine in the first of wave and e, while the iation of the

tation of the rous section th reference eral absence is abundance ing terrestrial he sediments ated marine leposits of a es connected

with the sea. If, as my observations on land and marine ripplemark appear to indicate, the symmetrical type is generally found en lake bottoms and the asymmetrical type on sea bottoms the first named type of ripple-mark should greatly predominate in the sandstones of the Joggins section. The ripple-mark beds of this section were carefully examined twice along the series of beds extending from the old grindstone quarry to the cliffs southwest of the Joggins mines. Many horizons of finely preserved ripple-mark occur in this famous section (Plates XXV B and XXXII). All of those observed are, with one exception, of the symmetrical type. One slab which had fallen from the cliffs near the middle of the section displayed the asymmetrical type of ripple-mark, probably representing either current action under special conditions within a lacustrine area or temporary access of marine currents. The evidence of the other ripple-mark horizons fully conforms with and corroborates the evidence of the fossils in indicating lacustrine origin for the great bulk of the sediments of the section. The current marks found in this section (Plates XXXI and XXXIII) occur below the Coal Measure series.

The Berea sandstone of Ohio is another terrane which furnishes in its abundantly ripple-marked beds important evidence regarding their history (Plate XXVII). With reference to the type of ripple-mark characterizing these beds Hyde writes¹: "The ripples are entirely (so far as observed) of the oscillation (symmetrical) type, that is, formed by the slight forward-and-back motion of the water which is caused by the passage of a wave. Not a single occurrence has been noticed which suggests typical 'ripple-drift,' the type of ripple which is produced by strong currents of water moving in one direction. The ripple crests are usually from three to five inches apart and rarely reach six inches. This interval varies within a few feet on any surface." My own observations which include numerous sections of the Berea sandstone between lake Erie and central Kentucky coincide with those of Prof. Hyde in noting no exceptions to the

¹ Hyde, Jesse E., "The ripples of the Bedford and Berea formations of central and southern Ohio with notes on the palæogeography of that epoch," Journ. Geol., vol. XIX, No. 3, 1911, pp. 262-263.

symmetrical type of ripple-mark in this formation. A specime of Berea sandstone ripple-mark presented to the Geologic Survey by Prof. Prosser shows rounded crests and troughs with an amplitude of $2\frac{3}{4}$ to $3\frac{1}{4}$ inches and maximum elevation of cres of one-fourth inch. It appears safe to conclude in view of th absence of asymmetrical ripple-mark in the Berea that it re resents a lacustrine deposit. Some of Prof. Prosser's1 caref descriptions of the ripple-mark and closely associated su cracks in this horizon can only be interpreted as indicating ve shallow water in this lake which at times over the shallower par entirely disappeared. Prosser states: "The coarser layers sandstone have numerous examples of small ripple-marks with t crests from 1 to 2 inches apart. The shale shows splend examples of sun-cracks, extending almost to the very base of t zone, some of which have fillings an inch in width." Ripp marks with an amplitude of 1 inch would certainly indica water not many inches in depth (see page 28.) while the s cracks, of course, show temporary desiccation. This associati of ripple-mark of small amplitude and mud-crack in the same s of beds confirms the inference of very shallow water condition an inference that would be drawn from the ripple-mark alone

The evidence for the lacustrine or continental origin of the Berea sandstone furnished by the fossils, though somewline conclusive when taken alone, points toward their non-mark origin. Several fragments of fish remains have been found some of the Berea sandstone quarries. These afford little or evidence regarding their affinities to marine or freshwater typ. Other fossils are unknown in it in Ohio, although its suppor equivalent, the Cocy sandstone of Pennsylvania, carries a mar fauna of Pennsylvanian age. The absence of invertebr fossils from this horizon in Ohio is itself evidence of some bar their existence in the waters in which the Berea sandstone valid addown and the evidence of the ripple-mark leads to the co clusion that this bar was the fresh water of a shallow la The Berea sandstone is considered by Girty, Prosser, Kindle, a others to represent the initial formation of the Carboniferour

Bull. Geol. Surv., Ohio, No. 15, pp. 250, 266-7.

RECENT AND FOSSIL RIPPLE-MARK.

specimen Geological ughs with n of crests ew of the at it rep-'s¹ careful ated sunating very ower parts layers of ks with the s sple**ndi**d base of the . Ripplev indicate le the sun association ie same set conditions. rk alone.

rigin of the somewhat non-marine n found in little or no cater types as supposed es a marine nvertebrate some bar to idstone was to the connallow lake. Kindle, and oniferous ir Ohio. It has been shown by Prosser,¹ Cushing,² and others to be separated from the Bedford formation below it by an unconformity. It may be regarded as representing the lacustrine or lagoonal conditions which initiated the Carboniferous period in northern Ohio.

There are other formations in which the evidence of ripplemark, with reference to marine or continental conditions, is not so clear. In the Potsdam sandstone of Ontario and New York, for example, the ripple-mark evidence does not admit of such easy interpretation as in the Berea sandstone. Both symmetrical and asymmetrical ripple-mark (Plates XXVA and XXVIEA) are found in the sections which I have examined. In the South March section west of Ottawa 35 or 40 feet of this sandstone are exposed. In the lower 10 feet of the section Lingulepis acuminata Con. and Scolithus canadensis are abundant fossils. In the higher beds, however, fossils of any kind appear to be entirely absent, while ripple-mark which has not been noted in the fossiliferous beds appears. Both the symmetric and asymmetric types are present. The former seems to be more common than the latter. It is perhaps not safe to offer any positive opinion regarding the inferences to be drawn from the presence of the two types of ripple-mark in closely associated beds. The facts noted appear to suggest, however, that most of the Potsdam beds originated under non-marine conditions.

The numerous beds of symmetrical ripple-mark which are so common in the Potsdam could not possibly have been produced by tidal currents. If these beds were chiefly marine sediments and if their sands had been subjected to the action of tidal currents asymmetrical ripples should greatly predominate over the symmetric type. The symmetric type, however, appears to be the dominant form and the presence of the asymmetrical ripples seems to be most easily explained as the result of lake currents or of tidal currents representing occasional marine connexion with lagoonal waters. The entire absence of marine fossils from most sections of the Potsdam in Ontario and the presence in others of fossil trails which have not been correlated

¹ Geol. Surv., Ohio, Bull. 15, 1912, pp. 105, 252.

^{*} Bull. Geol. Soc. Am., vol. 26, 1915, p. 155,

with any species known in the marine facies points strongly toward the absence of marine conditions and tends to confirm the interpretation of the evidence of the ripple-mark gives above.

Considerable interest attaches to the history of the Edmor ton beds of Alberta because of the numerous specimens of uniqu vertebrate fossils which have been found in them. The fresh water fossils found in these beds clearly indicate their cor tinental origin. But the fossils afford no definite evidence as t whether the beds are of fluvial or lacustrine origin. Some of the thin sandstone beds of this formation are beautifully ripple marked. The character of this ripple-mark should indicate whether it is the product of current or wave action; if the forme origin is indicated we may infer that it was formed on the be of a river; if the latter we may conclude that it originated on lake bottom. Examination of a very fine slab of this ripple-man which was collected by Geo. Sternberg and of photographs mad in the field by Mr. Sternberg clearly indicate the symmetric typ of ripple-mark. This is shown in Plate XXIV. The sla examined was collected 2 miles above Tolman ferry, Re Deer river, Alberta, in tp. 33, range 22. The ripple-mark show gently rounded troughs and sharp angular crests spaced, whe simple, $\frac{7}{8}$ to $1\frac{1}{8}$ inches apart. The troughs have a depth to 1 inch. Parts of the ripple-mark pattern show a sma secondary ridge in the middle of the troughs rising $\frac{1}{16}$ of an inc The ripple-mark with a mid-ridge has the main ridges spaced $1\frac{1}{4}$ to $1\frac{1}{4}$ inches. The distinct symmetry of this ripple-ma clearly stamps it as of wave origin; and its extremely small amplitude almost certainly indicates its formation under wat not more than 1 or 2 feet in depth. It was, therefore, evident formed beyond the influence of any river current, probably the shallow water of a marshy lake. Mr. Barnum Brown¹ giv the following description of this locality: "At a point 2 mi above Tolman ferry on the left bank there is a bed 100 yar square, and in which four successive series of ripples are preserv one above the other. Each series was evidently formed by cu

⁴ Bull. Geol. Soc. Am., vol. 25, 1914, pp. 365-366.

RECENT AND FOSSIL RIPPLE-MARK.

strongly confirm rk given

e Edmonof unique he freshheir conence as to me of the ly rippleindicate he former n the bed ated on a pple-mark phs made etric type The slab erry, Red ark shows ed, where depth of v a small of an inch. spaced at pple-mark nely small ider water evidently. robably m own¹ givent 2 miles 100 yard preserved ed by currents coming to the shore line from a different angle as no two are parallel. On one of the slabs collected there are worm tracks and several impressions of a horse-tail rush." As already stated the symmetry of these ripple-marks shows that they are not current but wave made. Mr. Brown would have been correct if he had stated that they indicate winds of varying direction rather than currents.

At other levels in these beds asymmetrical ripple-mark has been found by Mr. Sternberg which indicate current action.

PALÆOGEOGRAPHIC SIGNIFICANCE OF RIPPLE-MARK.

In formations which are very generally ripple-marked throughout careful tabulation of the general trend of the ripplemark may afford important evidence regarding the position of shore-lines at the time of their formation. Symmetric or wavemade ripple-mark if found in water of moderate or slight depth will trend approximately with the shore off which it was formed. Asymmetric or current ripple-mark (Plates XXVII to XXIX) will trend at right angles to the course of the current which produced it. In the case of tidal currents the direction of the current is generally parallel to the nearest shore. Hence the asymmetrical ripple-mark produced by them trend at right angles to adjacent shore-lines. Fossil asymmetrical ripples thus indicate a shore-line trending at right angles to their course while symmetrical ripples indicate a shore-line parallel to their own direction. It is, of course, evident that any trustworthy deductions of this kind must be based upon a large number of observations.

Prof. Jesse E. Hyde has made effective use of this kind of evidence in his study of the ripple-mark in the Bedford and Berea formations. His deductions regarding the trend of the shore-line, based upon the observed constancy of direction of the ripple-mark, are indicated in the following extract from his paper:⁴ "The conclusion seems to be warranted that the persistency of direction of the ripples of the Bedford and Berea indicates the prevailing direction of the water waves which formed them and that this in turn was controlled, either by a shore line or water so shallow as to bring the waves into adjustment parallel to this

¹ Jour. Geol., vol. X1X, No. 3, April-May 1911, p. 265.

shore line, or, if it was only shallow water control, to the cotours on the sea floor....This shore line or the contour of t bottom must have been parallel to the ripple direction, that it must have extended in a northwest southeast direction. Hyde's conclusions regarding the trend of the shore-line secunassailable from the evidence of the ripple-mark presente But no direct evidence as to whether the shore-line was east west from the area studied can be derived from the ripple-mark Prof. Hyde's conclusions that the Berea shore-line lay to t southward is based upon other considerations than the ripp mark evidence. In this conclusion I do not concur, but th point is not material to the present discussion and need not pursued here.

ORDER OF SUCCESSION INDICATED BY RIPPLE-MARK.

In areas of excessive orogenic disturbances it is often ve difficult to ascertain with certainty the original order of sup position of the beds. The discovery in such beds of ripple-ma often serves to clearly indicate which is the top and which is t bottom of the section. A reversed or overturned bed of ripp mark would, of course, indicate a corresponding reversal of t original order of the beds of the section. This use of ripple-ma in determining order of superposition, of course, assumes that t trough and crest in ripple-mark are unlike and distinguishab Certain kinds of ripple-mark which have ridges and troug distinctly unlike may be used in this way. Where the crest a trough show a similar degree of curvature as in the case of some wave-made ripple-mark it would be impossible to distinguish t sandstone mould from the original ripple-mark. Most examp of current made ripple-mark exhibit the same characterist the contour of the trough and crest being so nearly identical th discrimination between a mould and the original would be ve difficult and often impossible in the case of fossil ripple-mark beds where the order of superposition was unknown. This v be clearly seen by reference to the ripple-mark profiles in Figu 3 and 7 H and I. If the top and bottom of figures 3 E a 3 F or 7 H and 7 l be reversed the figures will show nearly the sa

54

a'

RECENT AND FOSSIL RIPPLE-MARK.

o the conour of the on, that is, direction." e-line seem presented. vas east or pple-mark. lay to the the rippler, but this eed not be

ARK.

often very r of superipple-mark hich is the l of ripplersal of the ipple-mark es that the iguishable. id troughs e crest and ise of some inguish the t examples racteristic, entical that ild be very ole-mark in This will in Figures s 3 E and ly the same

contours for the tops of the ridges as before reversing. It is, therefore, evident that current ripple-mark and wave ripplemark with crests and troughs of similar contour cannot be used as criteria for determining the true order of superposition in areas of complex structure. The type of ripple-mark, which is very common in wave ripple-mark, characterized by sharp angular crests separated by wide rounded troughs (Figure 7 C, D, and G) or rounded hollows, each of which has a low sharp ridge in the centre (Figures 4 C and D and 7B) may be depended upon, however, to furnish decisive evidence regarding the order of superposition in disturbed areas. There appears to be no exception to the rule that in the type of ripple-mark in which the profile shows a series of gentle curves connected by angles the angles will represent the crests. Mr. G. K. Gilbert's1 observations on this point coincide with my own. Since no examples of ripplemarks with rounded crests and angular troughs are known, the angular parts of the profile can be considered to represent the crests when found in beds whose order of superposition is unknown. While the evidence of this kind of ripple-mark is entirely trustworthy it should be clearly understood that the interpretation of the evidence of the other types referred to is difficult and generally of no value. Prof. Van Hise² pointed out some years ago the utility of ripple-mark in determining order of superposition, but neither he nor Jukes nor Geikie,3who discussed this principle, indicated that many varieties cannot be used in this way.

Cross Bedding.

Cross bedding represents in many instances one phase of a phenomenon called sand waves which are nothing more than current made ripple-mark of mammoth porportions that appear to be formed instead of ripple-mark when the current is overloaded with sediment. The crests are often 15 to 35 feet apart and rise 2 to 3 feet above the troughs. They are formed on the beds of most streams which are heavily laden with sediment and along most coast lines which are subject to the action of powerful

¹ Bull, Fhil, Soc. of Wash., vol. 2, 1874-78, pp. 61-62.

² 16th Ann. Rept. Direct U. S. Geol. Survey, Pt. 1, 1896, pp. 719-721.

^{*} Student's manual of geology, 3d. ed 1371, p. 63.

tidal currents. A set of beds which have been laid down in a zone characterized by sand-wave formation may not preserve the outlines of any single set of sand waves but the steep foreset beds which are .ormed as these waves travel with the current will be preserved as the familiar cross bedding so common in many coarse sandstones. Cross bedding is thus characteristic of both river and tidal current laid beds. The direction of the inclined beds in the river deposits should, however, possess a degree of uniformity not shared by those which have been produced in marine deposits under the influence of a current which daily reverses its direction. The variable direction of the cross bedding in marine clastics should serve to distinguish them from continental river laid beds.

Cross bedding on a much finer and smaller scale than that developed in connexion with sand waves may characterize sandstones formed under water velocities suitable for the formation of ordinary asymmetrical ripple-mark. J. E. Spurr¹ and T. A. Jagger, jun.,² who held different views of the subject, have very fully discussed this type of structure.

¹ Spurr, J. E. "False bedding in stratified drift deposits," Am. Geol., vol. X111, 1894, pp. 43-47. "Oscillation and single-current ripple-marks," Am. Geol., vol. X111, 1894, pp. 201-206.
 ¹ Jagger, T. A., jun., "Some conditions of ripple-mark," Am. Geol., vol. X111, 1894, pp. 199-201.

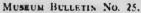


PLATE L.

57

wn in a preserve p foreset current amon in acteristic n of the ossess a ve been current n of the tinguish

han that racterize the for-Spurr¹ subject,

XIII, 1894, I, 1894, pp.



- A. Ripple-mark on a sand dune near V'ellington, Ont.
- B. Ripple-mark and wind excavation around a stump on sand dune near Wellington, Ont.
- C. Margin of an advancing dune showing sand at angle of rest; the house is now (April, 1916) partially buried; photo taken July 9, 1914; Sand Bank, Ont.

(Pages 8, 9.)







A. Plaster cast of wind-made rippie-mars from dune near Wellington, Ont. (Page 8.)



B. Plaster cast of curved wind-made ripple-mark from dune west of Port Colborne, Ont. (Page 8.)





B. View on Grass river, New York, showing ripple-mark on left side and small terraces in middle of picture, left by falling stream. Photo by Orra P. Phelps. (Page 18.)





A. Brook flowing over sand and forming ripple-mark and current mark of irregular pattern, under the two curving lines of dimples, Hemlock lake, Ottawa. (Pages 13, 37.)



B. Profile view of brook shown in A. (Page 13.)





A and B. The bore ascending the Petitcodian river at the turn of the tide, Moneton, N.B. (Page 19.)






A. High tide in bay of Fundy at Port Lorne, N.S. (Page 19.)



B. Low tide in bay of Fundy at Port Lorne, N.S. (Page 19.)





B. Asymmetrical rithtermark, current direction from left to right, Windsor, N.S. (Pages 5, 12, 19, 22.)

e,

.






A. Asymmetrical ripple-mark with amplitude of 2 to 4 feet, at the mouth of a tidal stream, northwest corner St. Mary bay, N.S. (Page 19.)




B. Asymmetrical ripple-mark or "sand waves," with amplitude of 10 + 15 feet, Avon river, Windsor, N.S. (Page 22.)



MICROCOPY RESOLUTION TEST CHART

(ANSI and ISO TEST CHART No. 2)



APPLIED IMAGE Inc

1653 East Main Street Rochester, New York 14609 USA (716) 482 - 0300 - Phone (716) 288 - 5989 - Fax





P. Plaster cast of asymmetrical ripple-mark of large amplitude with gravel and coarse sand in troughs, beach at Kingsport, N.S. (Page 21.)



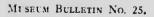
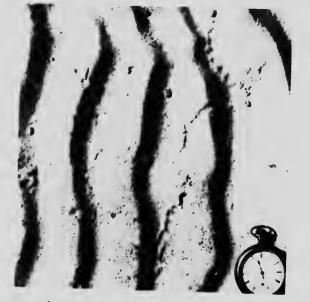


PLATE X.

75



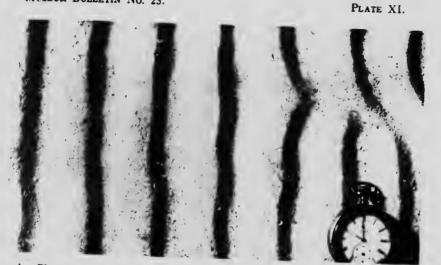
 Plaster cast of asymmetrical ripple-mark with tracks of invertebrates, Windsor, N.S. (Page 12.)



Plaster cast of asymmetrical ripple-mark and invertebrate trails on sand mixed with a percentage of mud, Avon river, Windsor, N.S. (Page 12.)

B.





A. Plaster cast showing detail of asymmetrical ripple-mark made by river current, bed of St. Lawrence river, at Lanoraie, Que. (Page 12.)



B. Plaster cast showing asymmetrical ripple-mark formed by river current, bed of St. Lawrence river at Lanoraie, Que. (Page 12.)

ÿ

.






3. Asymmetrical ripple-mark of irregular pattern, Kingsport, N.S. (Page 12.)




 B. Asymmetrical ripple-mark interrupted by small boulders; estuary at low tide of Columbia river near Ilwaco, Washington. Photograph by G. K. Gilbert, U.S.G.S. (Page 12.)







PEALE XIV.



A. Ripple-mark of irregular pattern resulting from junction of incoming waves and ebb current; view on spit looking toward E, Figure 5, Annisquam, Mass. (Page 32.) Photograph by G. K. Gilbert.



B. Imbricated ripple-mark resulting from converging waves and tidal currents looking in direction opposite to that in A, Annisquam, Mass. (Page 32.) Photograph by G. K. Gilbert.





A

PLATE XV.

83



 A. Current ripple-mark with fine cross ripples developed by waves running at right angles to the current, Avon river, below Windsor, N.B.
 B. Current ripple and the current of the current of

B. Current ripple-mark with transverse wave ripple-mark developed further than in A, Avon river, below Windsor, N.S.
C. Current ripple-mark altered to reveal in the second s

C. Current ripple-mark altered to rows of irregular knobs by wave action transverse to direction of current, Avon river, below Windsor, N.S. (Page 30.)



PLATE XVI.

87



A. Plaster cast of miniature delta formed by ebbing tidal current and asso-ciated with ripple-mark, Kingsport, N.S. (Pages 36, 37.)






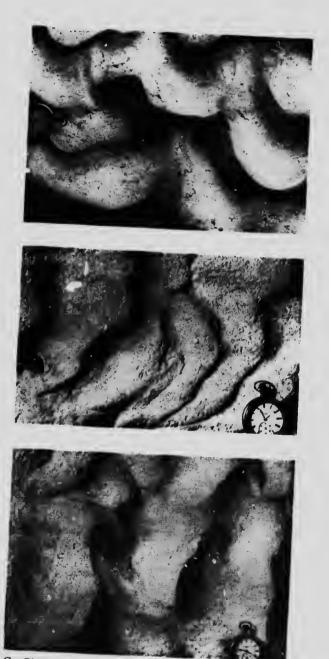



PLATE XVII.



A, B, and C. Plaster casts of types of current mark. A is the result of tidal current action, while B and C represent the work of the current of a small brook. (Pages 36, 37.)








PLATE XIX.



A. Plaster cast of wave marks left by retiring waves, showing fine lines of sand left by four successive waves, shore of lake Erie. (Page 24.)



B. Plaster cast of imbricated wave sculpture formed at the margin of the beach by waves crossing a miniature spit, beach of lake Erie at Port Colborne, Ont. (Page 34.)





PLATE XX.



A. Symmetrical ripple-mark forming under wave action, Wellington, Ont. (Page 24.)



B. Symmetrical ripple-mark under about 6 inches of water with slightly rippled surface, West lake, Wellington, Ont. (Pages 24, 25.)





A. Symmetrical ripple-mark formed by wave action, under 4 inches of water, and photographed through water, Aylmer, Que.



B. Plaster cast of symmetrical ripple-mark with rounded ridges, formed by wave action, under 4 inches of water, Aylmer, Que.



 C. Plaster cast of symmetrical ripple-mark with angular ridges, from cast taken at a depth of 6 feet, lake Ontario near Wellington.
 (Pages 23, 24.)





PLATE XXII.



A. Plaster cast of interference ripple-mark showing cells giving way to ordinary ripple-mark in lower right hand corner, lake Deschenes, Ont. (Pages 34, 35.)






PLATE XXIII.




- A. Interference ripple-mark in a shallow pond, Hamilton county, Ind. (Pages 34, 36.)
- B. Interference ripple-mark photographed in shallow water, Britannia, Ont. Photograph by L. D. Burling. (Page 34.)



C. Plaster cast, taken under water, of interference ripple-mark, Britannia, Ont. (Pages 34, 35.)






View series in which tople-mark shown in A occurs; the man is g on the ripple-r bed; thin seams of coal occur just under the series; Edmonton formation; Red Deer river, Alberta. Photograph by Geo. Sternberg. (Page 52.)



10.

PLATE XXV.



A. Symmetrical ripple-mark with small median ridges between much stronger angular ridges on Cambrian sandstone, Hammond, N.Y. (Pages 43, 51.)



B. Symmetrical ripple-mark with sharply angular ridges, Coal Measures, Joggins, N.S. (Page 49.)

105

s






PLATE XXVI.



Symmetrical ripple-mark with rounded ridges and traces of diagonal ripple pattern in the troughs, Berea sandstone, Berea, Ohio. Photograph by G. K. Gilbert, U.S.G.S. (Pages 43, 49.)



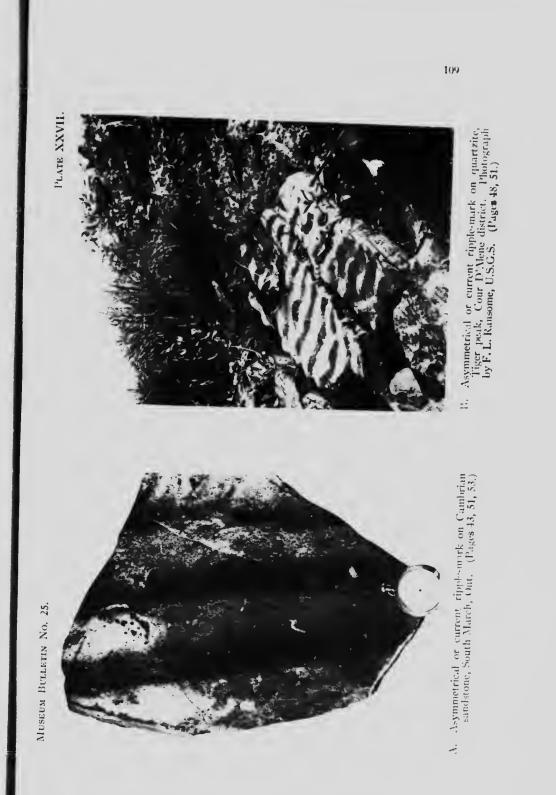




PLATE XXVIII.



A. Asymmetrical ripple-mark, Blacksmith canyon, Logan, Utah. (Page 48.)



 B. Asymmetrical or current ripple-mark with transverse wave ripple-mark on Cambrian sandstone, Castle mountain, B.C. Photograph by L. D. Burling. (Pages 30, 43, 53.)





PLATE XXIX.



Asymmetrical ripple-mark crossed by miniature ripple-mark due to waves transverse to the direction of current, Red beds, Muddy creek, Shoshone reservation, U.S.A. Photograph by N. II. Darton, U.S.G.S. (Pages 30, 53.)



PLATE XXX.



A. Interference ripple-reark on Coal Measure sandstone, Cape Breton, N.S. (Pa



B. Interference ripple-mark on Berea sandstone, Elyria, Ohio. Photograph by G. K. Gilbert, U.S.G.S. (Pages 36, 43.)





A. Current mark on Carboniferous sandstone, Joggins action, N. S. (Pages 38, 43, 49.)



B. Current mark on slab of Carboniferons sandstone, Joggins section, N.S. (Pages 38, 43, 49.)



and the second second

119

PLATE XXXII.

A. Symmetrical ripple-mark with transverse ripples, on Carboniferous sandstone, Joggins section, N.S. (Pages 43, 49.)



B. Symmetrical ripple-mark with saucer-shaped depressions in the troughs, Carboniferous sandstone, Jogging section, N.S. (Page 49.)



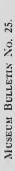


PLATE XXXIII.



Current mark on Carboniferous sandstone, Joggins section, N.S. (Pages 38, 43, 49.)



LIST OF MUSEUM BULLETINS.

The Museum Bulletins, published by the Geological Survey, are numbered consecutively and are given a series number in addition, thus: Geological Series No. 1, 2, 3, etc.; Biological Series No. 1, 2, 3, etc.; Anthropological Series No. 1, 2, 3, etc.

In the case of Bulletins 1 and 2, which contain articles on various subjects, each article has been assigned a separate series number.

The first Bulletin was entitled Victoria Memorial Museum Bulletin; sub-sequent issues have been called Museum Bulletins.

MUS. BULL. 1. Geol. Ser. 1. The Trenton crinoid, Ottawacrinus, W. R. Billings-by F. A. Bather.

Geol. Ser. 2. Note on Merocrinus, Walcott-by F. A. Bather. Geol. Ser. 3. The occurrence of Helodont teeth at Roche Miette and vicinity, Alberta-by L. M. Lambe.

Geol. Ser. 4. Notes on Cyclocystoides-by P. E. Raymond. Geol. Ser. 5. Notes on some new and old Trilobites in the Victoria Memorial Museum—by P. E. Raymond.

Geol. Ser. 6. Description of some new Asaphidae-by P. E. Raymond.

Geol. Ser. 7. Two new species of Tetradium-by P. E. Raymond.

Geol. Ser. 8. Revision of the species which have been referred to the genus Bathyurus (preliminary report)-by P. E. Raymond.

Geol. Ser. 9. A new Brachiopod from the base of the Utica-by A. E. Wilson.

Geol. Ser. 10. A new genus of dicotyledonous plant from the Tertiary of Kettle river, British Columbia-by W. J. Wilson.

Geol. Ser. 11. A new species of Lepidostrobus-by W. J. Wilson.

Geol. Ser. 12. Prehnite from Adams sound, Admiralty inlet, Baffin island, Franklin-by R. A. A. Johnston.

. Ser. 1. The marine algae of Vancouver island-by F. S. Collins. Biol.

Biol. Ser. 2. New species of mollusks from the Atlantic and Pacific coasts of Canada—by W. H. Dall and P. Bartsch.

Biol. Ser. 3. Hydroids from Vancouver island and Nova Scotia-by C. McLean Fraser.

Anthrop. Ser. 1. The archeology of Blandford township, Oxford county, Ontario-by W. J. Wintemberg.

MUS. BULL. 2. Geol. Ser. 13. The origin of granite ("icropegmatite) in the Purcell sills-by S. J. Schofield.

Geol. Ser. 14. Columnar structure in limestone by E. M. Kindle.

Geol. Ser. 15. Supposed evidences of subsidence of the coast of New Brunswick within modern time-by J. W. Goldthwait.

- Geol. Ser. 16. The Pre-Cambrian (Beltian) of southeastern British Columbia and their correlation-by S. J. Schofield.
- Geol. Ser. 17. Early Cambrian stratigraphy in the North American Cordillera, with discussion of the Albertella and related faunas-by Lancaster D. Burling.
- Geol. Ser. 18. A preliminary study of the variations of the plications of Parastrophia hemiplicata, Hall-by Alice E. Wilson.

Anthrop Ser. 2. Some aspects of puberty fasting among the Ojibwas-by Paul Radin.

MUS. BULL. 3. Geol. Ser. 19. The Anticosti Island faunas-by W. H. Twenhofel.

MUS. BULL. 4. Geol. Ser. 20. The Crowsnest volcanics-by J. D. Mac-Kenzie.

- MUS. BULL. 5. Geol. Ser. 21. A Beatricea-like organism from the middle Ordovician-by P. E. Raymond.
- MUS. BULL. 6. Anthrop. Ser. 3. Prehistoric and present commerce among the Arctic Coast Eskimo-by V. Stefansson.
- MUS. BULL. 7. Biol. Ser. 4. A new species of Dendragapus (Dendragapus Obscurus Flemingi) from southern Yukon Territoryby P. A. Taverner.
- MUS. BULL. 8. Geol. Ser. 22. The Huronian formations of Timiskaming

MUS. BULL. 9. Anthrop. Ser. 4. The Glenoid Fossa in the skull of the Eskimo—by F. H. S. Knowles.

- MUS. BULL. 10. Anthrop. Ser. 5. The social organization of the Winnebago Indians, an interpretation—by P. Radin.
- MUS. BULL. 11. Geol. Ser. 23. Physiography of the Beaverdell map-area and the southern part of the Interior plateaus of British Columbia—by L. Reinecke.
- MUS. BULL. 12. Geol. Ser. 24. On Ecceratops Canadensis, gen. nov., with remarks on other genera of Cretaceous horned dinosaurs -by L. M. Lambe.

MUS. BULL. 13. Biol. Ser. 5. The Double-crested Cormorant (Phalacrocorax Auritus) and its relation to the salmon industries on the

- Gulf of St. Lawrence-by P. A. Taverner. MUS. BULL. 14. Geol. Ser. 25. The occurrence of glacial drift on the Mag-
- dalen islands-by J. W. Goldthwait. Mus. Bull. 15. Geol. Ser. 26. Gay Gulch and Skookum meteorites-by
- R. A. A. Johnston.

Mus. Bull. 16. Anthrop. Ser. 6. Literary aspects of North American mytho-logy—by P. Radin.

- MUS. BULL. 17. Geol. Ser. 27. The Ordovician rocks of lake Timiskaming-by M. Y. Williams.
- MUS. BULL. 18. Geol. Ser. 28. Structural relations of the Pre-Cambrian and Palæozoic rocks north of the Ottawa and St. Law-rance valleys-by E. M. Kindle and L. D. Burling.

MUS. BULL. 19. Anthrop. Ser. 7. A sketch of the social organization of the Nass River Indians-by E. Sapir.

MUS. BULL. 20. Geol. Ser. 29. An Eurypterid horizon in the Niagara forma-tion of Ontario-by M. Y. Williams.

MUS. BULL. 21. Geol. Ser. 30. Notes on the geology and palæontology of the lower Saskatchewan River valley-by E. M. Kindle.

MUS. BULL. 22. Geol. Ser. 31. The age of the Killarney granite-by W. H. Collins.

MUS. BULL. 23. Geol. Ser. 32. The Trent Valley outlet of Lake Algonquin and the deformation of the Algonquin water-plane in Lake Simcoe district, Ont.--by W. A. Johnston.

MUS. BULL. 24. Geol. Ser. 33. Late Pleistocene oscillations of sea-level in the Ottawa valley—by W. A. Johnston.
 MUS. BULL. 25. Geol. Ser. 34. Recent and fossil ripple-mark—by E. M. Kindle.

