CIHM Microfiche Series (Monographs) ICMH Collection de microfiches (monographies)



Canadian Institute for Historical Microreproductions / Institut canadien de microreproductions historiques



# Technical and Bibliographic Notes / Notes techniques et bibliographiques

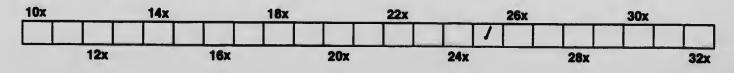
The institute has attempted to obtain the best original copy available for filming. Features of this copy which may be bibliographically unique, which may alter any of the images in the reproduction, or which may significantly change the usual method of filming are checked below.

L'Institut a microfilmé le mellieur exemplaire qu'il lui a été possible de se procurer. Les détails de cet exemplaire qui sont peut-être uniques du point de vue bibliographique, qui peuvent modifier une image reproduite, ou qui peuvent exiger une modification dans la méthode normale de filmage sont Indiqués cl-dessous.

$\Box$	Coloured covers /		Coloured pages / Pages de couleur
	Couverture de couleur		
	0		Pages damaged / Pages endommagées
	Covers damaged /		
	Couverture endommagée		Pages restored and/or laminated /
			Pages restaurées et/ou pelliculées
	Covers restored and/or laminated /		
	Couverture restaurée et/ou pelliculée		Pages discoloured, stained or foxed /
		V	Pages décolorées, tachetées ou piquées
	Cover title missing / Le titre de couverture manque		
			Pages detached / Pages détachées
	Coloured maps / Cartes géographiques en couleur		
			Showthrough / Transparence
	Coloured Ink (i.e. other than blue or black) /		enerninought nanopaienee
	Encre de couleur (i.e. autre que bleue ou noire)		Quality of print varies /
			Qualité inégale de l'impression
	Coloured plates and/or illustrations /		disante megale de l'impression
	Planches et/ou illustrations en couleur		Includes supplementary material /
			Comprend du matériel supplémentaire
	Bound with other material /		comprend du materier supprementaire
	Relié avec d'autres documents		Pages whelly as particilly changed by another the
			Pages wholly or partially obscured by errata slips,
	Only edition available /		tissues, etc., have been refilmed to ensure the best
	Seule édition disponible		possible image / Les pages totalement ou
	oedie edition disponible		partiellement obscurcies par un feuillet d'errata, une
	Tight binding may any serves she down or distantion along		pelure, etc., ont été filmées à nouveau de façon à
	Tight blnding may cause shadows or distortion along		obtenir la meilleure image possible.
	interior margin / La reliure serrée peut causer de	_	
	l'ombre ou de la distorsion le long de la marge		Opposing pages with varying colouration or
	intérieure.		discolourations are filmed twice to ensure the best
	Disability and distance of the state		possible image / Les pages s'opposant ayant des
	Blank leaves added during restorations may appear		colorations variables ou des décolorations sont
	within the text. Whenever possible, these have been		filmées deux fois afin d'obtenir la meilleure image
	omitted from filming / II se peut que certaines pages		possible.
	blanches ajoutées lors d'une restauration		
	apparaissent dans le texte, mais, lorsque cela était		
	possible, ces pages n'ont pas été filmées.		
-	Additional comments / Various pagings.		
	Additional comments / Various pagings.		

This item is filmed at the reduction ratio checked below / Ce document est filmé au taux de réduction Indiqué ci-dessous.

Commentaires supplémentaires:



Various pagings.

The copy filmed here has been reproduced thanks to the generosity of:

National Library of Canada

The images eppearing here are the best quality possible considering the condition and legibility of the original copy and in keeping with the filming contract epecifications.

Original copies in printed paper covers are filmed beginning with the front cover and anding on the last page with a printed or illustrated impression, or the back cover when appropriate. All other original copies are filmed beginning on the first page with a printed or illustrated impression, and ending on the last page with a printed or illustrated impression.

The lest recorded freme on each microfiche shell contain the symbol  $\longrightarrow$  (meening "CON-TINUED"), or the symbol  $\nabla$  (meening "END"), whichever epplies.

Meps, pletes, cherts, etc., mey be filmed et different reduction retios. Those too lerge to be entirely included in one exposure ere filmed beginning in the upper left hend corner, left to right end top to bottom, es meny fremes es required. The following diegrems illustrete the method: L'exempleire filmé fut reproduit grâce à la générosité de:


Bibliothèque nationale du Canada

Les Imeges sulventes ont été reproduites avec le plus grend soin, compte tenu de le condition st de le netteté de l'exempleire filmé, st en conformité evec les conditions du contret de filmege.


Les exempleires origineux dont le couverture en papier est imprimée sont filmés en commançent par le premier plet et en terminent soit per le dernière page qui comporte une empreinte d'Impression ou d'illustration, soit per le second plat, selon le cas. Toue les eutres exemplaires origineux sont filmés en commençent per le première page qui comporte une empreinte d'Impression ou d'Illustration et en terminant per la dernière page qui comporte une telle empreinte.

Un des symboles suivents appareitre sur le dernière image de cheque microfiche, selon le cas: le symbole — signifie "A SUIVRE", le symbole V signifie "FIN".

Les certes, pienches, tableeux, etc., peuvent être filmés à des taux de réduction différents. Lorsque le document est trop grend pour être reproduit en un seul cliché, il est filmé à pertir de l'engle supérieur geuche, de geuche à droite, et de heut en bes, en prenent le nombre d'imeges nécessaire. Les diegremmes suivents Illustrent le méthode.



1	2	3
4	5	6



D: R.M. Bell

# CANADA

# DEPARTMENT OF MINES

## GEOLOGICAL SURVEY BRANCH

Hon. W. TEMPLEMAN, MINISTER; A. P. LOW, DEPUTY MINISTER; R. W. BROCK, DIRECTOR.

MEMOIR No. 16-E

# THE CLAY AND SHALE DEPOSITS

C₽

# NOVA SCOTIA AND PORTIONS OF NEW BRUNSWICK

BY HEINRICH RIES


ASSISTED BY JOSEPH KEELE



OTTAWA GOVERNMENT PRINTING BUREAU 1911

No. 1113







Canada Department of Mines GEOLOGICAL SURVEY

HON W TEMPLEMAN MINISTER A P LOW DEPUT / M & STR. RW BROCK DIRECTOR





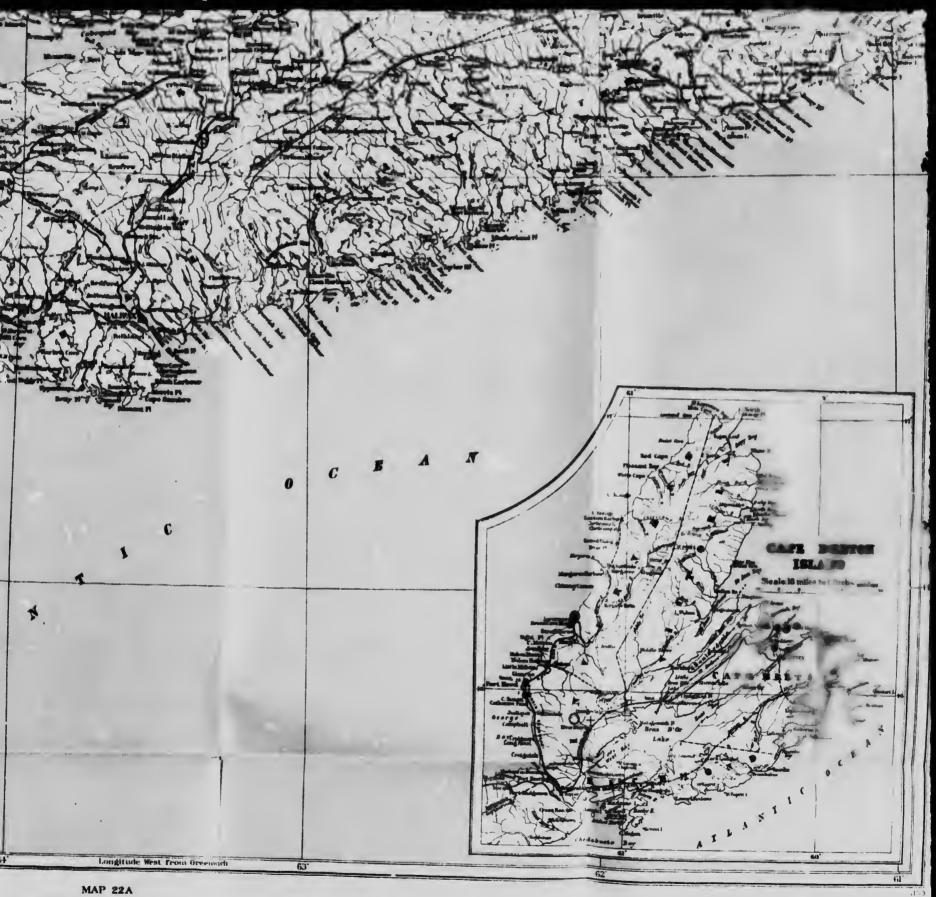
2



CiO. Senecal. Gargenphar and Chad Draughtamas A.Dirkinon, Fraughtaman

N

-----



# NOVA SCOTIA



Compiled by A Decision from published and impublished maps of the Boological Survey.



## CANADA

# DEPARTMENT OF MINES

### GEOLOGICAL SURVEY BRANCH

Hon. W. TEMPLEMAN, MINISTER; A. P. LOW, DEFUTY MINISTER; R. W. BROCH, DERCTOR.

MEMOIR No. 16-E

-----

# THE CLAY AND SHALE DEPOSITS

07

NOVA SCOTIA AND PORTIONS OF NEW BRUNSWICK

BT

HEINRICH RIES

ABSISTED BY JOSEPH KEELE



OTTAWA GOVERNMENT PRINTING BUREAU 1911

No. 1113



To R. W. BROCK, Esq., Director Geological Survey, Department of Mines, Ottawa.

SIR,-I beg to submit, herewith, a report on the Clay and Shale Deposits of Nova Scotia and a portion of New Brunswick.

> I have the honour to be, Sir, Your obedient servant.

> > (Signed) Heinrich Ries.

September 20, 1910.



## TABLE OF CONTENTS.

	Late +
Letter of transmittal	3
Introductory	11
PART 1.	
Clay Deposits and Clay Industry	19
Nova Scotia.	13 13
Chapter I	
Formations of no great value to the clay workers	13 13
Pre-Cambrian	
Coxheath mountain	14
Silurian	16
Devonian	16
Triassic.	17
Important clay-bearing formations	17
Lower Carboniferous series.	17
S, 'rey area	18
Hawkesbury area	18
Pugwash	18
Shubenacadie	20
Millstone Grit	21
Coal Measures	21
Sydney field	24
North Sydney to Bras d'Or	25
Black point	30
Black point to Oxford point	32
Keating pond to Plant point	33
Black Rock point	34
Sydney to Cow Bay	35
Low point to Glace Bay	37
Glace Bay -castward	39
Toron, sine	41
Sydney area	43
Pictou field	43
Inverness field	49
Port Hood field	53
Joggins field	55
Permian	57
Chapter II	60
Pleistocene clays	60
Mira river	60
Sydney and vicinity	62
McKinnon harbour	62
Baddeck	63
Eden Siding	64
5	

Chapter II-Continued.	
Pleistocene clays-Continued.	PAGE.
Diogenes brook	65
Antigonish	66
Sylvester	66
Parrsboro and vicinity	66
Shubenacadie valley	67
Elmsdale	67
Enfield	69
Shubenacadie	70
Annapolis valley	71
Avouport	71
Middleton	72
Annapolis Royal	73
Yarmouth	73
Me-ozoic	73
Clays in Musquodoboit valley and at Shubenacadie	73
Musquodoboit valley	74
Borings for clay near Elmsdale	77
Borings for clay in Middle Musquodoboit	78
Analyses of Cays from Murphy brook	83
Shubenacadie	83
Borings in J. A. Ettars field	81
Borings near Kilpatrick Siding	85
'	85
Borings on property of Mr. M. Anthony	85
Age of the Shubenacadie fireclays	87
ww Brunswick	88
('hapter III	89
Lower Carboniferous	88
Weldon creek, near Albert Mines	89
Shale from Frederick brook	89
Chipman, Queens Co	89
Dorchester	90
Coal Measures	90
Grand Lake district	90
Salmon bay	91
Flower cove	92
Minto	94
Harcourt	91
Beersville	95
Permian	96
Plaistocene	96
Fredericton	96
St. John	97
Moneton	97
Chapter IV	98
C'ay working industry	98
Nova Scotia.	99
Annapolis Royal.	99
Middleton	99

6

a **t** 

ę

#### CLAY AND SHALE DEPOSITS

7

Chapter IV-Continued.	
Clay working industry-Continued.	PAGE.
Avonport	100
Shubenacadie	100
Elmsdale	101
Pugwash	102
New Glasgow	102
Eden Siding	105
Mira River	105
New Brunswick.	105
Fredericton	105
St. John	106
Chapter V	107
Tests of brick	107
Method of testing	107
Crushing tests	107
Absorption tests	109
Results of tests: tables	108

#### PART II.

Or	igin and Properties of Clay	115
	Origin of clay	115
	Definition	115
	Weathering processes involved	115
	Residual clay	116
	Kaolin	117
	Form of residual deposits	
	Transported clays	
	Sedimentary clays	1
	Origin	118
	Structural irregularities in sedimentary clays	119
	Classification of sedimentary clays	119
	Marine clays	119
	Estuarine clays	120
	Swamp and lake clays	120
	Flood-plain and terrace clays	121
	Drift or boulder clays	121
	Æotian clays	122
	Classification of clays	122
	Secondary changes in clay deposits	123
	Mechanical changes	123
	Formation of shale	123
	Chemical changes	123
	Changes of colour	124
	Leaching	124
	Softening	125
	Consolidation	125
	Minerals in clays	135
	Kaolinite	125
	Quartz	126
	Feldspar	126

•

Origin and Properties of Clay-Continued.	
Minerals in clays—Continued.	PAGE.
Mica	
Iron ores.	127
Limonite.	127
Siderite.	127
Pyrite.	128
Pyrite	128
Calcite	128
Gypsum.	129
and analysis of clays.	129
ortimate analysis, the second se	129
tractorial analysis.	131
a count in the they and their sheet	131
Clarence of the second second second	131
The oxide.	182
	132
	133
Colouring action of iron exide on burned clay.	133
Fluxing action of incurrent burned clay	133
Fluxing action of iron exide	136
Effect of lime carbonate on clay	136
marce of gypsum.	137
and green the second se	137
	137
a second unit, a second a se	197
	138
mechanicany compined water.	138
Chemically combined water	139
interes of carbon in clay.	140
AMOUNT OF ARTER OF DISOF COLLING	
	141
and the second state of a subbury	141
	143
	144
	144
Prevention	146
Prevention	146
Methods of use,	147
Remedy for wall-white	148
Plasticity	48
Definition	15
Tensile strength	45
remaining	48
ractical bearing,	48
	48
acasurement of tensile strength	49
on inkage.	47
AIT SHTHKAGE.	
rire snrinkage.	49
	50
THEIDERE VILLINGATION	50
CONTRICT VITTINGSTICE	50
Viscosity	51
Viscosity.	51

#### CLAY AND SHALE DEPOSITS.

Э

Origin	and Properties of Clay-Continued.	
	Fusibility-Continued.	PAGE.
	Seger cones	. 151
	Composition and fusing points	. 152
	Appendix I	folder
	Appendix II	**
	Index	. 157
	List of Geological Snrvey Publications of Economic interest.	

#### ILLUSTRATIONS.

#### Photographs.

late	· I.	Quarry in felsite, Coxheath monutain, C.B	14
"	II.	General view of Maritime Brick Works, Pugwash, N.S.	-
**	111.	Quarry of Maritime Brick Works, Pugwash, N.S.	18
**	IV.	top of bank Quarry of Maritime Brick Works, Pugwash, N.S., base of bank	18
**	Υ.	Cranberry head, near Sydney Mines, C.B.	- 15
"	VI.	Coal Measures shales, Indian covc, Sydney herbour, C B.	26
••	VII.	Shale bank near Victoria Mines P.O., Sydney har- bour, C.B.	-
••	VIII.	Joint of sandstone, overlain by red shale, Lower Barachois, C.B.	36
•	IX.	Shales near No. 2 mine, Glace Bay, C.B.	38
**	X.	Lower shale in pit of Dominion Fire Brick and Tile	40
"	XI.	Company, New Glasgow, N.S	44
**	XII.	New Glasgow Brick and Tile Works	46
	XIII.	Shale and sandstone beds north of Port Hood, C.B.	40 52
44	XIV.	Clay outcrops south of Port Hood, C.B.	51
••	XV.	Alternating beds of shale and sandstone, Joggins, N.S.	56
**	XVI.	Shale beds south of Merritt point	60
"	XVII.	Continuous kiln under construction, Mira River Brick Company, C.B	60
••	XVIII.	Clay conveyer, Mira River Brick Works, Mira river, C.B.	60
	XIX.	Clay bank, Mira River Brick Works, C.B	60
	XX.	View of brick works at Sylvester, N.S.	62
44	XXI.	Miller Brothers' brickyard, Eden Siding, C.B	64
14	XXII.	Clay pit at Miller Bros.' brickyard. Eden Siding, C.B.	64
**	XXIII.	Robert Shaw's brick works, Avonport, N.S	70
**	XXIV.	Clay bank, showing laminations, Avonport, N.S.	70
**	XXV.	Plant of Buckler Brick Co., Annapolis Royal, N.S.	72
••	XXVI.	Clay pit, Buckler Brick Co., Annapolis Royal, N.S.	72
••	XXVII.	Prescott's pottery between Elmsdale and Enfield, N.S	84
44	XXVIII.		84

Pla	te	XXIX.	Vir # of coal mine at Beersville, southeast of Har-	PAGE.
**	,		court, N.B	91
			Moneton, N.B.	
		XXXI.	ALL AVAILS DELOKVARD Endomintary NT 13	96
**		XXXII.	Clay hank nt same	96 96
			Drawings and Maps.	
Fig	. 1.	Outline	e Map of Nova Scotig showing localities visited. Frontis	
"	2.		of felsite deposit in quarry on Coxheath mountain,	piece
~ e	3.	Outline	Map of Pugwash and vicinity, N.S.	15
**	4.			19
6 Ø	5.	Section	as d'Or, C.B.	26
<i>c1</i>	6.	Section	at Cranberry head, C.B of Black point, C.B	28
"	7.	Section	on east side of Oxford point, C.B.	31
"	8.			32
**	9.	Outline	Map of Sydney coal field from Barachei	35
**	10.			38
**	11.	Outline	Map of northeastern portion of Sydney coal field.	10
	12.	Section	Map of portion of New Glasgow coal field.	41
**	13	~	one mile north of Joggins, N.S	55
**	14.		sdale	69
¢1	15.	Outline	Map of Shubenacadie, showing location of shaft in	74

## THE CLAY AND SHALE DEPOSITS

96

lece

15 19

26

28 31

32

35

39

44 55

69

74

81

89

## OF

### NOVA SCOTIA AND PORTIONS OF NEW BRUNSWICK,

BY

#### HEINRICH RIES.

ASSISTED BY

Joseph Keele.

#### IN FRODUCTORY.

The following report on the clay and shale deposits of the Maritime Provinces embraces the results of field work earried on during the summer of 1909; and laboratory tests made during the following winter. The writer was assisted in the field hy Mr. Joseph Keele, and in the laboratory by Mr. E. K. Soper, and in part by Mr. Keele.

The object of the investigation was to ascertain, as far as possible, which of the geological formations in the area referred to contained elays or shales of economic value, and, consequently, special attention was given to those that appeared to be promising. In our field work we were guided to a large extent by the geologic maps prepared with such eare by the late Mr. Hugh Fletcher.

Certain areas were examined by Mr. Keele alone, and the deseriptions of these are credited to him.

As it is difficult to tell much about the qualities of a clay from its appearance in the field, samples for laboratory tests were taken from a number of localities. These samples were generally of about 50 pounds weight, and were taken usually by trenching the bed from top to bottom, throwing out or excluding only such impurities or layers as it would be practicable to remove in working.

In the laboratory the samples were put through a jaw erusher, the erushed material mixed with the necessary amount of water, and moulded into bricklets  $4'' \times 2'' \times 1\frac{1}{2}''$ .

These bricklets were, after air drying, burned to cone 010 in an oil kiln, in 10 hours. The other burns were made in a gas-fired kiln. The shrinkage, colour, hardness, and absorption of the bricklets were measured after burning to each cone.

Many of the samples were barned at successively higher temperatures until they fused, but others of less importance were fired at only one or two cones.

A separate lot of clay was mixed up for making the briquettes.

In describing the results of the work it seems best to take up the discussion of the clays by formations, treating the several provinces separately.

The clay-working industry, and the tests made on the bricks, are given in separate chapters.

in an kihn. sklets

perat only

ttes. e up pro-

. are

### PART I.

#### THE LAY DEPOSITS AND CLAY INDUSTRY.

#### NOVA SCOTIA.

#### CHAPTER I.

The geological formations of Nova Scotia range from the Pre-Cambrian to the Triassic, and are nearly everywhere overlain by a mantle of Pleistocene material of variable thickness. In certain formations the character of the material is such that there is little probability of its being of any value to the clay worker; others, how ever, contain a large number of argillaceous beds.

Those geologic formations of little or no value are referred to first, while the details of the more promising ones are discussed next.

#### Formations of no Great Value to the Clay Worker.

#### PRE-CAMBRIAN.

The Pre-Cambrian, which includes crystalline rocks of either igneous or metamorphic character, underlies a large portion of southwestern and southern Nova Scotia proper, as well as extensive areas in northern Cape Breton and scattered tracts in the southeastern portion of it.

None of the Pre-Cambrian rocks are of plastic character, nor do they become plastic when finely ground, and while they have no doubt weathered down to residual clays in the past, these have been largely removed by glacial action.

The only deposit of residual material known to the writer is a small pocket on Coxheath mountain, near Sydney, the clay there having been formed by the decomposition of a light coloured felsite, rather common in that region. This deposit is too small to be of any economic value, but nevertheless it has served to attract attention to the locality, and in recent years numerous rumors have been circulated regarding the availability of the felsite for firebrick manufacture.

In view of these facts the locality was examined with some care.

Coxheath Mountain.—Coxheath mountain lies in a southwesterly direction from the city of Sydney. It is surrounded by lower Carboniferous shales and conglomerates, and these also rest on its lower slopes, and form the flanks of an anticline, of which the mountain is the central portion.

The summit and main part of the mountain is composed largely of Pre-Cambrian felsite, cut in places by basic intrusions. Metamorphism has induced a schistosity in some parts, at least, of the felsite.

Two kinds of felsite were noticed, the one a yellowish white type, and the other deep red. The former has a composition somewhat resembling that of a siliceous fireclay, and it is probable that its decay would yield a kaolin, or whitish residual clay, of fairly refractory character. It is inconceivable how—if any did form in the past—much of it could have remained, because of the glaciation to which the ridge has been subjected.

There is in the Provincial Museum at Halifax, a specimen of white residual clay, said to have come from Coxheath mountain, and collected a number of years ago. Inquiry, and a search of certain private records placed at our disposal, showed that a small pocket of clay was found in a depression on the top of the ridge, about half a mile beyond John McMillin's house. It may be a patch that has escaped glacial erosion, or it may possibly be of post-glacial origin, although the former is more likely. There is not enough in any case to be of economic value.

But there is an unlimited quantity of the light-coloured felsite, and this material is locally called fireclay, and the statement often made that firebrick ca. be and have been manufactured from it alone. A small amount has been quarried in the woods on the John MeMillin property, and piled up by the opening. (See Plate I.)

This material is a fine-grained, much sheared felsite, often having a somewhat talcose appearance. and in places traversed by numerous small quartz veins, which appear to occupy torsion cracks. At the eastern end of the quarry the felsite is in contact with a darker coloured sheared porphyry. (Fig. 2.)

In order to thoroughly test the possibilities of this rock, a sample of it was collected from the pile at the quarry and broken down in the crusher.

As using the felsite alone, without a bond, is out of the question, three sets of mixtures were made up as follows:--

14

-

hwesterly ower Carits lower mountain

d largely Metamore felsite. hite type, omewhat that its refracin the ation to

imen of ain, and certain pocket out half hat has origin, in any

felsite, t often alone, IcMill-

n havled by cracks, with a

ample wn in

stion,

ин**л<sup>-----</sup>8907** р. 14



Quarry in Felsite, Covheath mountain, Cape Breton.



#### CLAY AND SHALE DEPOSITS

I. Felsite 75 per cent, and 25 per cent elay from Hussey drift at Inverness.

II. Felsite 50 per cent, and 50 per cent Hussey elay.

III. Felsite 50 per cent, and Shuhenacadie fireclay 50 per cent. The percentage of plastic clay used was greater than necessary, and it is probable that 10 per cent would suffice.

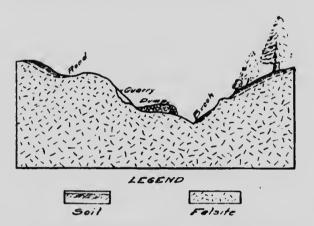


Fig. 2.-Section of felsite deposit at quarry, Coxheath mountain, C.B.

The properties of the several mixtures above mentioned were as follows: $\rightarrow$ 

1. Water required, 16-6 per cent, and resulting mixture quite plastic. Air shrinkage, 5 per cent. Cone 010, fire shrinkage, 1-6 per cent. Cone 5, fire shrinkage, 0 per cent; absorption, 9:22 per cent. Cone 9, fire shrinkage, 0 per cent; absorption, 5:45 per cent. The bricklets were solid and steel hard at cone 5.

11. Water required, 17 per cent. Air shrinkage, 5-6 per cent. Cone 010, fire shrinkage, 0-6 per cent. Cone 5, fire shrinkage, 2-3 per cent; absorption, 6-81 per cent. Cone 9, fire shrinkage, 3-3 per cent; absorption, 3-35 per cent. The elay barns steel hard at cone 5, and shows a tendency to form slight cracks around the angular felsite grains.

III. Water required, 19 per cent. Air shrinkage, 3-3 per cent. Cone 010, fire shrinkage, 1-3 per cent, Cone 5, fire shrinkage, 0-4 per

The bricklets were steel hard at cone 5.

It can thus be seen that the use of the felsite alone is out of the question; and the test brieks which were shown to the writer in Sydney contained a fireelay bond, by the use of which, as corroborated by our own experiments, it is possible to make a hard brick.

If the clay from the Hussey drift at Inverness were used as a binder it could be combined with the felsite found in the mountains northeast of the town, instead of shipping it to Sydney.

#### SILURIAN.

The rocks of this system underlie a narrow area on the south side of the Annapolis valley, and irregular areas in the eastern half of Pictou and northern half of Antigonish counties'. They are of economic importance because of the deposits of iron ore they eontain. Associated with these are somewhat extensive deposits of shale, but the material is rather siliceous and slaty in its character, and of exceedingly doubtful value for the manufacture of burned elay wares.

Some of those associated with the Clinton ores near Arisaig were tested, but were found to be rather low in their plasticity, and also of low fire shrinkage, but good red colour when burned. Their only probable use would be for mixing with some of the shales from the Millstone Grit found along Bailey brook, in Pictou county. These are referred to on a subsequent page.

#### DEVONIAN.

The Devonian rocks underlie a narrow belt of irregular width extending through the central part of Nova Scotia; some small areas in southwestern Cape Breton to the northeast and southwest of St. Peter bay; and another on the northeastern side of the Straits of Canso, near Hastings.

The Devonian rocks were examined in these several areas, but were found to be either too schistose in their character, or, where of argillaceous nature, contained too much silica, present either as disseminated sand in the shale, or as interbedded sandstone layers. Were it not for the latter, the material, though siliceous, could no doubt in some cases be used for brick manufacture.

Some of the latter may be Ordovician.

#### CLAY AND SHALE DEPOSITS

#### TRIASSIC.

The Triassic rocks underlie one belt that follows the Annapolis valley, and another one along the north shore of Cobequid bay, tapering out east of Truro. They are usually sandy in character, and, as far as has been determined, cannot be considered as a source of either clay or shale to be used in the manufacture of clay products.

#### Important Clay-Bearing Formations.

From what has been said in the preceding pages it will be noted that the formations likely to yield clay or shale deposits of value must be the lower Carboniferous, Millstone Grit, Coal Measures, Permian, and Pleistocene. These are few in number, but nevertheless they underlie areas of considerable extent.

#### LOWER CARBONIFEROUS.

Underlying, as it does, a rather extensive area in central Nova Scotia, and another one in Cape Breton, it is to be regretted that the lower Carboniferous has not been more widely investigated by clay-product manufacturers. The formation has strong possibilities, however, and should be carefully looked into, but it cannot be expected to yield plastic materials at all points, especially where it is composed largely of conglomerate. The socalled Carboniferous Limestone member is the most promising.

Many shales associated with the gypsum beds are quite plastic when ground and mixed with water, but in places these are also highly ferruginous, and often contain impurities, such as concrctions of gypsum, etc. They could be used for brick manufacture, provided these impurities were eliminated by screening, or rendered more or less harmless by crushing.

The Carboniferous Limestone Series.—This is described by Fletcher as 'consisting of thick beds of red and grey argillaceous shalc, sometimes calcareous, approaching in character to marks, and frequently without any traces of lamination or bedding; these beds being often copiously charged with nodules of limestone and argillaceous iron ore. With them are associated numerous beds of limestone, concretionary, laminated, and compact, and generally dark grey or almost black.' Beds of gypsum and sandstone may also be present.

8907-2

it of the riter in s corrod brick. ed as a untains

in the in the inties'. on ore eposits charure of

were also only the Chese

ular iome uththe

but e of disers. no

Sydney Area.—The Carboniferous limestone formation underlithe city of Sydney, and forms a narrow belt along the east side of Sydney harbour almost to Liseomb point. A much broader and crescent-shaped area extends from the valley of Sydney river up to Point Edward, and southwestward up the valleys of Bull creek and Leitch ereek, whenee it sends a narrow extension up the valley of George ereek to St. Andrews channel.

Outerops are rather scarce, and where found they are apt to be limestones.

Shales, may, however, occur, and were found outcropping at a few points, one of the best exposures found being along the shore of the South Arm of Sydney harbour, just north of the Marine Hospital.

A sample of these shales was taken from near the Marine Hospital. Hospital on Point Edward. This sample worked up with 18.6 per cent water to a coarse-grained but plastic mass, whose air shrinkage was 3-9 per cent.

It burns to a reddish brick, with 0.3 per cent fire shrinkage, and 10.78 per cent absorption at cone 010, but is puffed and blistered by cone 1. The material could be used for common brick, but some trouble would be caused in digging it, by the thin sandstone layers. They may, however, be less abundant in other parts of the formation.

Hawkesbury Area.—South of Hawkesbury, and north of Bear head there are a number of outcrops of sandstone with interbedded shales. Most of these are ferruginous and silieeous. Even if they were of proper quality, they are so intimately interbedded with the sandstones as to be of no value.

However, two small sacks were taken from one bed, just north of Bear head. The laboratory tests bore out the impression formed in the field, viz., that the shale is too hard and sandy to be of much value. It burns to a dark red colour, with a low fire shrinkage, and fuses at cone 1.

Pugwash.—The lower Carboniferous limestone formation underlies a small area on the southwest side and northeast side of the inner harbour at Pugwash; the two as indicated on the map, Fig. 3, being evidently parts of the same belt. Another small area of irregular oval form lies south of Pugwash river, about four miles south of ...e village of Pugwash (Fig. 3.)

PLATE IL

n underlies ast side of oader and iver up to creek and valley of

apt to be


ping at a shore of Hospital. Marine 18.6 per shrinkage

age, and stered by out some e layers. e forma-

of Bear rbedded if they vith the

t north formed f much se, and

underof the Fig. 3, ea of miles



General view of Maritime Brick Works, Pugwash, Nova Scotia.

PLATE III.



Quarry of Maritime Brick Works, Pugwash, Nova Scotia. Top of bank. 8907-p. 18

.



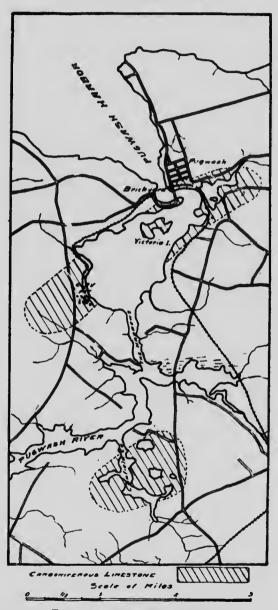


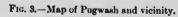


3307-р. 18



4





8907-21

19

¥

In the first named of the three areas, as is sometimes the the shale is far more abundant than the limestone, but no de statement can be made regarding the other two, owing to the set of outerops.

It is in the area on the west side of the inner harbour t clay pit has been opened for obtaining brick material, and the neter of the product made is such as to warrant its trial at localities where the shale of this formation can be found. The crop at Pugwash forms a bank about 25 feet high, the upper 5 being c somewhat stony glacial clay, but under it is the st dipping mellowed shale, which seems to extend to a depth of 10 feet, below which it becomes somewhat harder.

About 500 feet west of the shore, a steeply dipping bed of i stone has been worked for furnace flux, and the shale is said to tend back to this.

The only visible impurities in the shale are some streak selenite.

The following tests give the characters of a mixture of mellowed and nearly fresh shale, the sample being taken from stock pile at the factory.

The shale worked up with 22 per cent of water to a smooth p tie mass, 67 per cent of which, when dry, passed through a 200 m siove. Its air shrinkege was 6 per cent, and the average ten strength 75 pounds per square incl. The firing tests were as below

Cone,	Fire Shrinkage	Absorption.	Colour.
010	0°1	15	Red.
05	3°6	8°31	Dark red.
03	7°3	2°95	Red brown.

This is a good brick clay, for it burns to a hard body, with fire shrinkage, good colour, and moderate absorption at 010. It comes steel hard, but of darker colour at 03.

A good dry-press bricklet, with 8.16 per cent absorption, and d. red colour, was obtained at cone 03.

Shubenacadie'.--Two miles west of Shubenacadie, grey plas shales occur on the property of Mr. John McDonald. The sh

<sup>1</sup> Examined by J. Keele.

times the case, but no definite to the searcity

arbour that a and the chartrial at other nd. The outupper 5 feet is the steeply oth of 10 to 15

bed of limeis said to ex-

e streaks of

ixture of the ken from the

smooth plash a 200 mesh erage tensile e as below;—

Colour.

red. Fown,

dy, with low 010. It be-

on, and dark

grey plastic The shale weathers easily at the surface into a dirty yellowish plastic clay. Tho thickness of the shale bed is unknown, but it is at least 4 feet thick where exposed in the field near Mr. McDonald's house. The same shale is also seen on Ryans brook in this vicinity. The shale when worked up with 30.4 per cent of water was quite plastic, but rather gritty, the average air shrinkage being 8.6 per cent. In burning it behaved as follows:—

Cone.	Fire Shrinkage,	Absorption.
	%	0/ /n
010 03	0.3	21 · 83 17 · 10

It burns to a fair colour, but is not steel hard at cone 03. Common brick could be made from it, but with the abundance of good surface clay which exists in this region it would hardly pay to work it.

#### MILLSTONE CRIT.

This formation is well exposed at a number of points, as follows: (1) in the area north of the Coal Measures in the Joggins district; (2) north of the area of outerop of t'  $\odot$  Coal Measures in the Pictou coal field; (3) southeast of Hawkesbury; (4) near Wallace in Pictou county; (5) north of Antigonis<sup>1</sup>: (6) west and southwest of the Sydney coal field.

Speaking in general terms, one cannot predict the universal distribution of promising clay or shale beds in the Millstone Grit, but small beds are not uncommon. Unfortunately, outcrops are scarce in many of the areas underlain by the rocks of this age, and this increases the difficulty of finding clay or shale beds in it.

North of Joggins, the Millstone Grit shows a continuous exposure in the cliffs along the Bay of Fundy shore; but the beds are mostly sandstones, with here and there a few thin shaly layers. Only one shale bed of importance was noted, and that was in the grindstone quarry about one mile north of the Joggins wharf. This hed is not more than 10 feet thick, nor is it well located for extensive working. If used, it would have to be opened as a long narrow cut.

In the Pictou coal region, some red-burning shales are found in the Millstone 'wit, just north of the Intercolonial railway, and about

half way between Now Glasgow and Woodburn; but they a doubtful value, partly by reason of the uncertainty of their e. The overburden is, moreover, too thick to permit the elay worked as an open pit, and it is not of sufficiently high grad underground mining.

There are some exposures of a soft shale in the Millstone along the shore road just west of Wallace, but they do not at to be of high grade, and their proximity to the highway and rounding houses would provent their being worked. Red pl shales were found by Mr. Keele along the road crossing on D brook, Pieton county, within the area underlain by the Mills Grit. This bed comes to the surface, and is of sufficient thick to form a workable deposit.

The following data show the results obtained on testing: (1) red shale of Millstone Grit from Bailey brook, Pietou county, (2) a mixture of 50 per cent No. 1612 and 50 per cent grey Silu shale from Arisaig:-

	1.	2.
	%	%
Plasticity Air shrinkage	Pata	
	Fair.	Low.
	10	3 3
Fire shrinkage	2.6	0
	9.5	11.9
Colour.	Red.	Red.
		abect,
Fire shrinkage	5.3	0
	410	3 7
Colour	Red.	Dark re
Fire shrinkage		
Absorption	5.3	0.8
Colour.	0.2	1.5
	Red brown.	Brown

A similar bed of red shale, but containing sandy layers, is posed on the shore about half a mile beyond the mouth of Knoyd, brook.

One drawback to the Bailey Brook material is that it lies too if from rail or water transportation. Yet it is probable that this san shale may be found in a more favourable location, since the form tion extends northeastward to the shore, and southwestward to t line of the Intercolonial railway.

it they are of if their extent. the clay being high grade for

Millstono Grit, do not appear away and sur-Red plastic ing on Bailcy tho Millstone ient thickness

ting: (1) the county, and grey Silurian

	2.
	%
	Low. 3 33
	0 1t-9 Red,
Da	0 3*5 ark_red,
I	0 8 1 8 Brown.

yers, is exof Knoydart

lies too far t this same the formavard to the The Millstone Grit occupies a rather extensive area to the east of Sydney, and borders the Coal Measures on the west, southwest, and sonth, a strip projecting to the shore on the north side of Cow bay.

The beds are woll exposed in the cliffs along: (1) the east side of Sydney harbour south of Victoria Mines P.O.; (2) on the west side of Sydnoy harbour, south of Stubbart point; (3) on both sides of St. Andrews channel from about Jessop and Grove points to the entrance of the Little Bras d'Or; and (4) on the north side of Cow bay.

Wherever exposed the formation consists usually of sandstone, with occasional beds of shale and coal. Aside from the exposures along the coast line outcrops are rather scarce.

Although scattered shale beds occur, the only one of importance is that seen in the Ashby pit, on the border of the city of Sydney.

Here, the Dominiou Iron and Steel Company has made an opening to obtain clay for stopping the tap holes of the blast furnace4, taking their supply in part from surface clay, and in part from the weathered outcrop of a 12 foot layer of shalo, underlying sandstone. The lower 4 feet of the shale bed are somewhat sandy.

This shale, when ground and passed through a 20 mesh siove, was mixed with 22 per cent of water, giving a smooth and plastic mass. The air shrinkage was 9.2 per cent, and the tensile strength averaged 148.3 pounds per square inch. The firing tests were as follows:—

Cone.	Fire Shrinkage.	Absorption.	Colour.
	%	0/ /e	
010	t-2	11-24	Buff.
05 03	4.3	6·75 6·40	Dark buff.
1	5.0	3.83	
3	0.3	3.43	н
5	2.3	4:16	
9	Swelled and blistered		

WET MOULDED BRICKLETS.

The conclusions regarding this sample are that it would make a good building brick at cone 010, but the colour is rather light. It gave a good colour and was steel hard at cone 05. On further heating it showed little change at 03. At cone 1, the colour is dark

2::

and the brick apparently vitrified, but it held its shape even to 3. It makes a fairly hard dry-press brick with good colour at 03, and could be used for pressed brick. The material is not a clay, as has been claimed by some, although it is one of the refractory found in the Sydney field, not excluding the Coal M ures shales and clays.

The exact extent of the bed is not known, as glacial drift co the outcrop, but a little ditching and boring would be require ascertain its probable continuation along the strike; although situation is such that for any considerable production it would necessary to employ underground methods of working.

A similar clay is said to occur at the base of the hill behind coking plant of the Dominion Iron and Steel Company.

## COAL MEASURES.

The Coal Measures represent the most important clay and sh bearing formations in Nova Scotia and deserve somewhat detain mention. They were also somewhat carefully examined because was hoped that they might contain fireclays. This hope was und tunately strengthened at first by the numerous rumours of firecbeds which we heard, but most of these arose from the custom macoal miners hav, of referring to every clay under coal as a fired. This view is incorrect, as is also the view held by many that fielays always occur in close association with coal seams. Indeed, find a contradiction of this statement in the Shubenacadie distriwhere fireclay occurs, but no coal is found.

The areas in which the Coal Measures rocks are found includ (1) the Sydney area of northeastern Cape Breton; (2) Inverse area; (3) Port Hood area; (4) Mabou area; (5) Pictou county are (6) Maccau district; (7) Joggins area.

The most abundant exposures, and most extensive deposits the Coal Measures clays and shales, are found in the Sydney regio and may, therefore, be first mentioned.

Sydney Field.—In this district the shales and clays form an a most continuous series of outcrops from the Big Bras d'Or to Co bay, the only interruptions being at a few points where the land sur face is low and covered by drift, and at Cape Percy on the north eastern shore of Cow bay, where the Millstone Grit extends to the shore line and cuts out the Coal Measures.

e even to cono colour at cone is not a firee of the most be Coal Meas-

l drift covers e required to although tho it would be

ll behind the y.

y and shalehat detailed l because it e was unfors of fireclay ustom many is a fireclay. by that fire-Indeed, we die district,

nd include: Inverness Sounty area;

deposits of ney region,

orm an al-Or to Cow e land surthe northnds to the Owing to the almost uninterrupted line of cliffs along the shore a fine series of exposures was obtained.

By way of general explanation it may be remarked that the Sydney coal region is divided into several parts by deep northcastsouthwest bays, and, consequently, it is somewhat difficult for geologists to correlate the sections in the several subdivisions of the field.

It may be stated, however, that the coal beds are interstrutified with shales, sandstones, and some limestones, the whole series being bent into a number of gentle folds, forming the bottom of a broad trough dipping out under the sea. Cow bay, Glace bay, Sydney harbour, and the Bras d'Or mark the position of the synclinal basins. Low dips prevail throughout the region, thus giving fairly broad outcrops in many cases.

The coal seams appear to be fairly continuous, but the same cannot always be said of the shales or sandstones. This, consequently, minimizes the importance of any statement relating to the stratigraphic position of any given shale beds.

Towards the northwestern and southeastern ends of the field the sandstone beds predominate, and the shales are of poorer quality, being very gritty; but in the central portion representing the higher beds, the shales are as abundant as the sandstones.

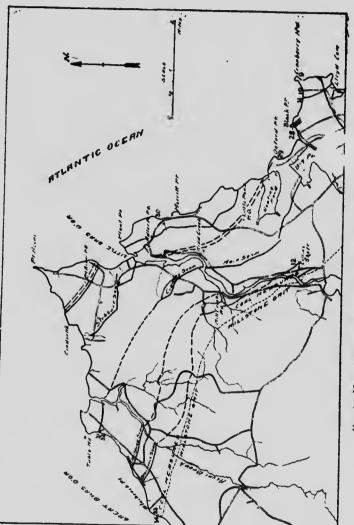
The shales themselves range from fairly smooth, fine-grained, plastic shales of grey or red colour to others quite silicecus in their character, and of doubtful value. Although the aggregate thickness of the shale beds is high, few of the individual beds are very thick; indeed, there is frequently a rapid alternation of shales, sandstones, and sandy shales. As a result, many shales of good quality are not workable under local conditions, becauso of the abundance of sandstone layers which they contain.

The land area occupied by the productive Coal Measures amounts, according to Fletcher, to about 200 square miles.

The Coal Measures overlie the Millstone Grit, but are not always sharply differentiated from it.

The several parts of the coast line exposures may now be referred to in more detail, beginning at Sydney and following the coast to the Big Bras d'Or, and then from Sydney to Cow bay.

North Sydney to Big Bras d'Or.—From North Sydney to Indian cove (Fig. 4) there are low cliffs of sandstone, with few shales, belonging to the Millstone Grit. The Coal Measures, however, begin



Fid. 4.--Map of Sydney coal field from Cranberry head to Ga. 5 d'Or.





Cranberry head, near Sydney Mines, Cape Breton.

PLATE VL



Coal Measures shales, Indian cove, Sydney harbour, Cape Breton,  $8907{-}1^\circ,\ 26$ 



about half a mile south of Indian cove; and about quarter of a mile south of this point there is a low northeasterly dipping bed of shale about 10 feet thick, which is overlain by sandstones, but which could be worked along the outcrop.

This shale is of somewhat gritty character, but worked up with 17.6 per cent of water to a fairly plastic material, whose air shrink-age was 4.3 per cent.

Cone.	Fire Shrinkage.	Absorption.
		%
010 03	0.7	13·42 5·84

The clay became steel hard at 03, and had a fair red colour, but it was much darker at cone 1, and would not stand much more than this. It could be used for common brick.

This is about 300 feet south of Stannart point, and shortly before reaching the first house on the shore south of Indian cove. Between 'is point and the dock nothing promising appears.

Just north of Indian cove there is a shale bed, similar to the manberry Head material, but it carries a heavy overburden of sandstone. (Plate VI).

From Indian cove to Cranberry head there is an almost unbroken line of high cliffs, containing many shale beds, but so interbedded with sandstones that they are not workable. Moreover, to work these would interfere with the surface operations of the coal company.

When Cranberry head, north of Sydney mines is reached, some good exposures appear.

Cranberry head is a point which projects into the sea from a point on the shore line,  $1\frac{1}{2}$  miles north of Sydney mines. The sides are quite steep, and the point is surrounded by water. On the south side one sees a good exposure of shale, which is not less than 20 feet thick and dips eastward, (Plate  $\nabla$ ), so that it passes under other beds forming the end of the point.

The bed is mostly a greyish, soft shale, containing small iron carbonate concretions in the upper 3 to 6 feet. Under this is a greyish shale, then a layer streaked with limonite and some thin films of

coal. This shale, which is underlain by a harder one not less than 15 to 20 feet in thickness, weathers down to a soft, very plastic clay

Since it was evident that the deposit as a whole was probably no a fireclay, but that certain portions of it which were clean and smooth looking might be, small samples were tested of the severa parts, and a large sample representing the run of the bank. The results were as follows:—

The first sample was collected from 4 feet below top of shall bed, near northeast end of outcrop. Scattered concretions were found in the layers over it. The clay is plastic but somewhat gritty to the feel, with an air shrinkage of 5 per cent. Its fire shrinkage at 010 is 0.5 per cent; absorption, 14.42 per cent, and colour buff.

At cone 1, it burns brown, with a firc shrinkage of 5 per cent and absorption of 3.08 per cent.

It is unaffected at cone 3 and would probably stand heating to cone 5.

The second sample tested represents a streak 3 feet thick beginning 6 feet below the top of the bed. It contains a few very thin coal streaks, and looks more ferruginous than the preced ing, and behaves somewhat similar to it.

This shale had air shrinkage of 5.1 per cent. At cone 010 it fire shrinkage was 0.5 per cent, colour red, and absorption 19.96 per cent. At cone 1, fire shrinkage 4 per cent, absorption 4.72 per cent and colour red brown. It is nearly fused at cone 3, being, therefore slightly less refractory than the preceding.

This, the third sample, represents the lower 3 feet of the bed and was not included in the large sample.

Like the two preceding it burns buff at cone 010, and red brown at cone 1. It is nearly fused at cone 3.

A sample of the entire bed, excepting the lower 3 feet, gave the following results:--

When well ground, it worked up with 22 per cent of water to a smooth and plastic mass, whose air shrinkage was 6 per cent.

The average tensile strength of the clay was 85 pounds per square inch, and 33.6 per cent of the material passed a 200 mesh sieve

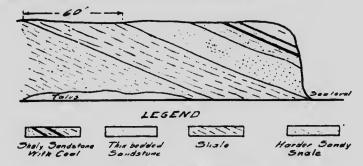
In burning it behaved as follows:-

# CLAY AND SHALE DEPOSITS WET MOULDED BRICKLETS.

Colour. Fire Shrinkage. Absorption. Cone. % % 1.7 15.01 Pink. 010 4 3 8:30 Dark red. 05 6 46 1 35 03 4.6 Chocolate brown. 5.6 1.45 5.6 3

A sample of the clay moulded dry press had 13.20 per cent absorption at cone 03.

The clay burned to a good colour and was steel hard at coue 05, but at 1 it was too dark, and apparently vitrified. It held its shape even at cone 3. The probabilities are that this clay could be worked for either common or pressed brick, or when hard burned might even be used for paving purposes. If this deposit were worked, it could be opened up on the outcrop, or possibly worked from the basc, in which case it would be necessary to remove the material by boat, or else haul it up an incline to the top of the bluff.



#### FIG. 5.-Section at Cranberry head.

Along the north shore, and just west of the base of Cranberry Lead is a considerable outcrop of a reddish, somewhat plastic clay shale, which becomes more sandy to the eastward. The main outcrop is just at the foot of the street leading northward from No. 2 shaft of the Nova Scotia Steel and Coal Company. As the bed has a width of outcrop of not less than 50 fect, and strikes south, it could be opened as a cut extending inland for some distance. (Fig. 5).

less than astic clay. obably not clean and he several ank. The

o of shale ions were hat gritty shrinkage our buff. per cent,

neating to

eet thick a few he preced-

ne 010 its 19.96 per per cent, therefore,

the bed,

red brown

gave the

water to cent. per square sieve

The physical properties of this shale wern as follows: w. required for mixing, 16.8 per cent; plasticity, fair; air shrink 5.25 per cent; average tensile strength, 71 pounds per square in When ground up for moulding, 20.8 per cent passed through a mesh sieve. The clay behaved as follows in burning:—

WET	MOULDED	BRICKLETS.

Cone.	Fire Shrinkage.	Absorption.	Colour.
	%	%	
010 05 03 1	0.4 5.3 7.0 Fused	14·00 5·71 2·24	Red. Dark red.

A dry-press brucklet burned to a dark red at cone 03, and show an absorption of 6.02 per cent.

The shale would make a good common brick at cone 010, gives a good hard body at cone 05.

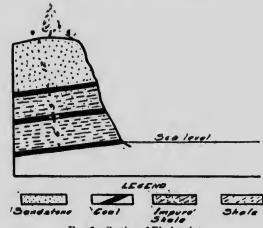
It should make a good common brick, and could probably be u also for red pressed brick.

The shore line from here to Long pond is low, and shows a outcrops, except for a short distance just west of the Cranberry H shale. In this short distance there is found a thin bed of grey sh associated with the Lloyd coal seam, and thought by some to b fireclay, but it did not prove to be such.

Black Point.—The red shale of the Cranberry Head type, as v as other shales, are found outcropping along the shore in this vicin

Thus, on the west side of Black point, the section is as shown Fig. 6. Here there is a soft shale underlying the middle coal sec It is not accessible for working on the point, but comes to the s face with a broad outcrop and low dip about 350 feet south of point. The following data give the properties of this shale.

As this shale did not slake down at once when put into wa two samples were tested. One of these was ground in crusher set at  $\frac{1}{16}$ , the other was ground still finer. The cos



F1G. 6.-Section of Black point.

material is Lab. No. 1513a, and the finer material is 1513. For comparative purposes the tests on the two are given in parallel columns below:---

	Lab. No. 1513.	Lab. No. 1513a.
Per cent water required	23.8	18.5
Air shrinkage Tensile strength lbs. per sq. in Cone 010—	5·7% 75·2	5·2% 51·4
Fire shrinkage. Absorption. Colour	1.6% 14.86 Pink	1%
Cone 05— Fire shrinkage.	3	4
Absorption	13·20 Light red.	12.62 Light red
Cone 03- Fire shrinkage	4.6	4
Absorption Colour	10.61 Red	9.70 Red
Cone 1— Fire shrinkage	9.3	7
Absorption	1.08 Red brown	1·39 Red brown

Comments: No. 1513a has a good ring when burned to 010, and a fair colour, which does not deepen much up to cone 03, at which it is nearly steel hard. The colour is too deep at cone 1.

llows: water ir shrinkage, square inch. arough a 200

Colour.

l. rk red. Allt "

and showed

one 010, but

ably be used

d shows few nberry Head of grey shale, ome to be a

type, as well this vicinity.

as shown in le coal seam. Is to the sursouth of the male.

into water, und in the The coarse

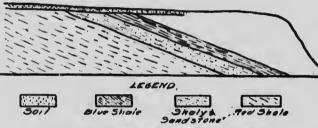
No. 1513, aside from the differences noted above, does not much from the other.

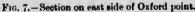
The clay also makes a dry-press brick of fair colour.

Black Point to Oxford Point.-Sample 28 was taken on wes of Black Point. Just west of this, and to the east of furnace dump, there is an outcrop of red clay of the Cranberry Head ty

Beyond the slag dump to the northwest there is a long beach at the end of this the shale outcrops again.

That cutcropping at this last-mentioned point is, at best, only for common brick. Its air shrinkage is 4.2 per cent. It buff at 010, and red brown at 1, with fire shrinkages of 1 and 6cent, and absorptions of 16.97 and 1.42 per cent respectively at cones.





On the east side of Oxford point, (Fig. 7), beginning at the rest end of the beach and going towards the east head of the the low cliff show the red Cranberry Head shale type first, and 250 feet farthe wis capped by a thin 2 foot bed of shale wh thought by so who be a fireclay, but tests prove this to be income

It is fair  $\cdot$  smooth and plastic, with an air shrinkage of cent. It shrinks 1 per cent at cone 010, and 6.3 per cent at c the absorption at these two cones being 16.97 and 1.42 per respectively. The clay burns buff at 010, and red brown at c It is not a fireclay, as it is thoroughly vitrified at 3 and fur cone 5.

Farther west along the shore line, at a point just north small beach, and due south of east from Alder Point P.O., th Cranberry Head type again outcrops, and is here und by a 5 foot bed of blue shale, of somewhat gritty character

loes not differ

n on west side f furnace slag y Head type. ong beach, and

at best, good eent. It burns 1 and 6.3 per ctively at these



ag at the northd of the point, first, and about shale which is to be incorrect. nkage of 4 per cent at cone 1, 1.42 per cent own at cone 1. 3 and fuses at

ust north of a t P.O., the red nere underlain character, but good plasticity, and which burns to a good red colour and hard body. It breaks up rather easily, and with ordinary grinding 25 per cent passes through a 200 mesh sieve.

It also requires only 15.4 per cent of water for working, and has a tensile strength of 68 pounds per square inch. The air shrinkage is 5.9 per cent. In burning, the wet-moulded bricklets behaved as follows:---

Cone.	Fire Shrinkage.	Absorption.	Colour.
		%	
010 05 03	0	12.49	Light red. Red.
05	2	7190	Red.
03	2.3	G-85	
1	1 2	1.89	Chocolate brown.
3	1.3	1.30	н н

The clay is in part beyond vitrification at cone 1, which accounts for the slight swelling. There is no reason why this should not be mixed with the Cranberry Head type of shale which overlies it.

The shale also gave a good dry-press bricklet at cone 03, with 11.80 per cent absorption.

Keating Pond to Plant Point.—Just southeast of the inlet to Keating pond there outcrops blue shale similar to that found on the southeast side of Oxford point, but gritty so far as could be ascertained.

To the north of the same pond, and opposite point marked '40 feet,' there is some shale, but it is under a rather heavy cover and not accessible. It is of doubtful value.

On the same shore, just due east of a point marked Little Pond P.O., there is a high cliff, which shows bluish shale at the bottom, but it is too gritty and covered by too much overburden.

Bonar point is bordered by inaccessible cliffs, and the shales observable in them do not appear promising. In the coastal cliffs to the northwest of Bonar point there are bluish siliceous shales at the base of the cliff.

Again. at a small beach, at the juncture of two roads, threeeighths of a mile south of Merritt point, the red Cranberry Head type of shale outcrops, and is 8 to 10 feet thick, as well as being free from overburden for a distance of about 150 feet.

8907-3

Grey shale 8 feet thick outcrops on the north side of Me point. Sample 30 was taken north of Merritt point. The road crosses the neck to Little Bras d'Or.

Sandy shales are seen here at several points, and there is a surface clay for brick along the road where the arm makes a quarter of a mile southwest of Kidd creek.

Black Rock Point.—This point, situated at the entrance to Great Eras d'Or, is capped by boulder clay, underlain by Coal I ures shale. The latter does not crop out on the point, but is exsouth of the lighthouse. Here the northward dipping shales in the lower half of the bluff, but they are quite variable in character, and intermixed with sandstone seams. None of there clean or free from grit, with the exception of one thin bed, we resembles a fireclay in appearance, and underlies the coal seams cropping at that point, but while it burns buff at cone 010, at 3 it is beyond vitrification.

Nearer the lighthouse is another thin bed supposed to be fire which is also buff burning, with 13.74 per cent absorption at It is not vitrified at cone 3, but is not a fireclay.

There are outcrops of shale north of the lighthouse, but mo them are thin, or interbedded with numerous sandstone layers.

From Point Aconi southwest to Cinder head and Table head is an unbroken line of cliffs, which appeared inaccessible, no did they, so far as one can see from a boat, show many prom shale deposits, the sandstone layers being too numerous.

In the cove on the west side of Table head the exposed bed southward, and show about 30 feet of sandy shales, overlain h to 20 feet of sandstones. The shales are not workable becau this heavy overburden.

Near the base of the section, there are two thin coal seams under each of these is a smooth light-coloured clay, which wou doubt be regarded as a fireclay by many, simply because it und a coal seam.

The upper bed has 4.6 per cent air shrinkage. Its fire shrin is 0 per eent at cone 010, and 7.6 per cent at cone 1; absorp 16.64 per cent at 010, and 2.09 at 1. The elay burns buff, is vit at cone 3, and nearly fused at cone 6.

The lower bed shows 6.6 per cent air shrinkage. Its fire sh age is 1.4 per cent at cone 010, and 5.3 per cent at cone 1; al

de of Merritt The road then

here is a good makes a bend,

atrance to the by Coal Measbut is exposed g shales show riable in their e of them are in bed, which coal seam oute 010, at cone

to be fireclay, rption at 010.

e, but most of le layors. able head there

ssible, neither any promising ous.

posed beds dip overlain by 15 ble because of

oal seams, and hich would no se it underlies

fire shrinkage 1; absorption, uff, is vitrified

Its fire shrinkone 1; absorption, 15-43 per cent at cone 010, and 4-27 per cent at cone 1. The colour is red.

The two thin seams presumably represent splits of the Crawley seam shown on Fletcher's map.

Between here and the exposures noted at Black Rock light, there are shale beds showing in the cliffs, but they could not be reached.

The shalo beds appear to be thinner and less persistent along this part of the coast than they are around Cranberry head.

Sydney to Cow Bay.—The Millstone Grit extends up the east side of Sydney harbour, to a point three-quarters of a mile southwest of Victoria Mines P.O., where the Coal Measures begin, and are exposed in a line of low cliffs as far as a point about one mile southwest of Low Point lighthouse.

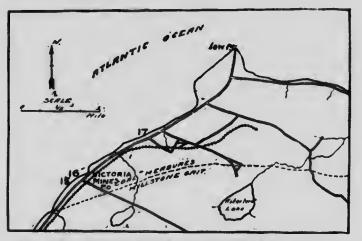


FIG. 8.-Map of Sydney coal field from Victoria Mines P.O. to Low point.

A bed of hard grey shale, not less than 15 feet thick, outcrops along the shore below the wagen read, and at a point just south of the first mine building at Victoria Mines P.O.

It is a dark coloured shale, with a sandstone capping, and a harder and sandy under shale of a type common near Cranberry head on the other side of the harbour. The dip is steep.

The material did not show up as well in the laboratory tests as it appeared to be in the field, for it has low plasticity.

8907-31

The air shrinkage is 5 per cent, and only 20 per cent of material washes through a 200 mesh sieve. The burning tests o wet-moulded bricklets were as follows:---

Cone.	Fire Shrinkage.	Absorption.	Colour.
010 05 03	% 0 1 1	% 11.65 9.65 5.27	Red. Brown.

A dry-press bricklet at cone 03 showed 12.28 per cent ab tion.

The clay does not yield a hard bricklet below 03, which is hit than common bricks are usually burned at.

Fifty feet north of this, along the shore, is a bed of red about 7 feet thick, which is interbedded with greyish shales, bu total available bed of shale is small. The beds strike north 70° and dip 40° northwest.

It represents the best of the shale types along this part o shore, the others being more sandy.

This is a coarse-grained shale, working up with 13 per cent w and having an air shrinkage of 4.2 per cent.

It burns to a good red at cone 010, with 5.9 per cent fire sh age, and 6.91 per cent absorption, but at cone 1 is almost fused

Farther along the shore, at a point just northeast of a l coming down from a pond, 1½ miles west of Waterford lake, is of shale similar to sample 15, with layers similar to sample 16.

The shales continue to outcrop for the next 500 feet, and represented in character by a soft shale, which, though soft, ap to be porous and lacking in plasticity.

The sample has 3 per cent air shrinkage, and burns red at 010, with 0 per cent fre shrinkage, and 10.13 per cent absorp It fused about cone 1.

The shore now bows out a little and shows a series of sand beds, which are evidently higher up stratigraphically than the s and there is then an absence of exposures up to Low point.

r cent of the g tests of the

Colour.

. wn.

cent absorp-

hich is higher

l of red shale shales, but the north 70° east,

is part of the

er cent water,

nt fire shrinkost fused.

st of a brook lake, is a bed ample 16.

feet, and are soft, appears

ns red at cone ent absorption.

s of sandstone han the shales, point.



Shale bank near Victoria Mines P.O., Sydney harioour, Cape Breton.



Low Point to Glace Bay.—There is a more or less continuous series of outcrops along the shore between these two points, but few favourable localities for working exist even if the shales were good.

There are several reasons for this. In the first place, the shales are often interbedded with sandstones, and, therefore, could not be economically worked. A second reason is that there is a low dip seaward, and the shore line is approximately parallel with the strike. The beds do not outcrop on the surface for some distance inland, which also precludes economical working. Samples were collected, however, at a few of the more favourable points, even though tho deposits were not very large.

Two thin beds of coal outcrop in the first cove east of Lower Barachois. Between these is a thin bed of shaly clay, not unlike many Pennsylvania fireclays in appearance, but it was found to be lacking in refractoriness. This shale, though quite gritty, is fairly plastic. It burns red, and at cone 010 and 1, showed a hard body, but it is not a fireclay.

About 1½ miles east of Lower Barachois the outcropping red shale (Plate VIII) is quite gritty, and when ground and mixed with water does not show much plasticity. Bricklets made from it had an air shrinkage of 4.1 per cent. Their fire shrinkage at 010 and 03 was 0.3 per cent and 1.6 per cent, respectively. The corresponding absorptions were 13.18 and 4.52 per cent. The shale burns red, and fuses at cone 1. About 150 feet west of this point is an outcrop of red shale free from overburden. This shale is also rather low in its plasticity, but could be improved by weathering. It burns to a red colour at 010, with 0 per cent fire shrinkage, and 14.26 per cent absorption, but fuses at cone 1.

At one locality, however, along the shore northeast of Glace bay, and at a point directly opposite No. 2 colliery, grey shale is exposed in low bluffs along the shore for a distance of not less than 150 feet.

At the northeast end of the exposure the shale is overlain by a thin sandstone bed, but this disappears towards the southwest, its place being taken by a thin layer of stony clay. The bed could be worked inshore for some distance, without the probable necessity of removing much overburden. A sample was taken for testing, and worked up with 13.2 per cent water to a mass of moderate plasticity, whose tensile strength when air dried was 58 pounds per square

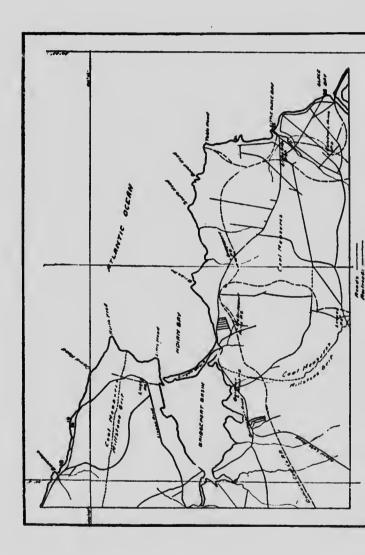




Fig. 9. - Map of Sydney coal field from Barachois to Glace bay.

PLATE VIII.



Jointed sandstone, overlain by red shale, Lower Barachois, Cape Breton.





inch. About 30 per cent passed a 200 mesh wire sieve. The air shrinkage was 6-1 per cent.

The burning tests of the wet-moulded bricklets were as follows :--

Cone.	Fire Shrinkage.	Absorption.	Colour.
010 05 03	% 1 3·6 4·6 Fused.	% 12 72 6 74 5 53	Light red. Dark red. ""

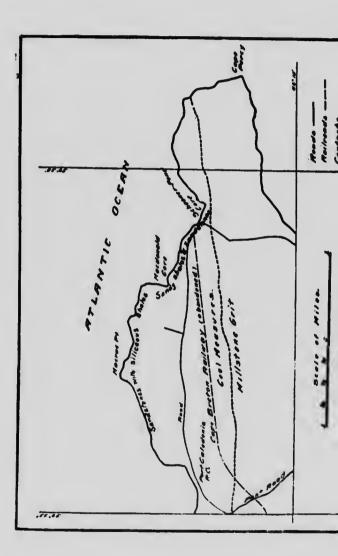
The wet-moulded bricklets had a good ring and colour even at cone 010. A dry-press bricklet at cone 03 gave a good body of red colour.

Weathering would undoubtedly improve the workability of this brick shale.

Glace Bay Eastward.—Eastward along the shore from Glace bay the Coal Measures outcrops continue until near Cape Percy, where the Millstone Grit appears.

They are well exposed in the cliffs, and present the usual series of interbedded sandstones and shales, although the former rather predominate.

At a few points, beds of brownish, fissile, though somewhat gritty shales occur, which could be worked. One of the best exposures of this type is along the shore just east of the entrance to Glace Bay harbour, where the bluff is quite low (Plate IX). The shale bed which appears to dip northward at a very low angle is not less than 10 feet thick, and is free from overburden for a distance of 75 to 100 feet. Inshore, the land rises but little, and the shale could be easily excavated in that direction. A sample of it gave the following results on testing, having first been ground so as to pass a 40 mesh, in order to improve its plasticity, which it did. Water required, 17.6 per cent; air shrinkage, 5 per cent; average tensile strength. 67 pounds per square inch.





Fie. 10.-Map of northeastern portion of Sydney coal field.







Cone.	Fire Shrinkage.	Absorption,	Colour.
	%	%	
010	0	14:66	Red.
03	1.2	10·48 2·27	H
03	3 3 5 3	2.27	19

This is a good red burning shale, which burns to a hard brick, but unless ground and weathered first it may cause trouble in moulding.

The Millstone Grit, as exposed on the north shore of Cow bay, shows but few shaly layers.

Few outcrops of shale are to be seen in the Coal Measures around Port Morien, but a so-called fireday underlies the Blockhouse seam in the mines of the North Atlantic Coal Company at that locality. We were not able to see it in place, but took our sample from a large pile that had been brought to the surface under the direction of Mr. Richardson, former superintendent of the mine.

The following tests indicate that it is not of refractory character.

The clay works up to a quite plastic mass with 15.4 per cent water, and 33.4 per cent of the clay passes a 200 mesh sieve. its average tensile strength is 64 pounds per square inch, and the air shrinkage 5.6 per cent.

Cone.	Fire Shrinkage.	Absorption.	Colour.
	%	%	-
010	0.4	17.25	Red,
05 03	33 5	12 32 9.88	94 97
	6	3.52	

The wet-moulded bricklets behaved as follows in burning :----

The dry-press bricklets burned to a hard body at 03, with 19 per cent absorption.

Toronto Mine.—Near Little Bras d'Or bridge the Colonial Coal Company was in the summer of 1909 re-opening an old mine, which had not been worked for 30 years. Two openings have been made, one of these being a drift run in from a point along the Little Bras

d'Or, and the other a slope sunk at a point up the hill and to the wagon road.

At the former, a somewhat soft shale overlies the coal, sample was taken, as it would be impracticable to work it. slope, the coal is overlain by a thin sandstone roof, and this by about 3 feet of shale. The coal is underlain by a plast said to be a fireclay, which as then exposed was from 12 to 1 thick and immediately under the coal. A sample of it was partly because it was desirable to look into all possible occu of refractory clays in the Sydney region, and not because i ness of 12" was regarded as sufficient for working. In som a 12" layer of clay may yield a considerable supply of man the accompanying coal seam is extensively worked. However such a thin bed could, if persistent, be removed and used, an mining operations were at all extensive, not a little clay of obtained in this manner. There is, of course, a possibility bed may thicken, and an equal possibility that it may t altogether.

As the tests given below will show, the material is not a but it is one of the best clays found in the Coal Measures Sydney district.

It is a smooth, sticky clay, 32.2 per cent of which passes a 200 mesh sieve. The clay, when worked up with 27.2 p water, had an average air shrinkage of 7 per cent. Its avera sile strength was good, being 129.1 pounds per square inch.

Colo	Absorption.	Fire Shrinkage.	Cone.
	%	%	
Buff.	16.10	0.2	010
	6·52 1·87	6	05 03
Yellow bro	0.27	7.3	1

In burning, the wet-moulded bricklets behaved as follows

The bricklets were not very hard at 010, but had a good . 05, and were steel hard at 03.

The clay could no doubt be worked dry-press, but laborate indicated that it would have to be burned to cone 1 in order duce a good brick.

hill and nearer

the coal, but no work it. At the and this in turn y a plastic shale an 12 to 15 inches of it was taken, sible occurrances because a thick-. In some cases by of material if . However, even used, and if the de clay could be sability that the t may thin out

is not a fireclay, Measures of the

h passes through th 27.2 per cent Its average tennre inch.

is follows:-

Colour.

Buff.

Yellow brown.

d a good ring at

in order to pro-

Sydney Area.—Another refractory shale was reported from the new fan shaft of No. 4 colliery of the Nova Scotia Steel and Coal Company, but it is a hard gritty material of no probable value.

Immediately over the clay, howover, is a 3 foot layer of smooth, though somewhat carbonaceous shale, containing numerous plant impressions. This material is sandy, but still rather plastic when ground up and mixed with water. Its air shrinkage was 4.5 per cent, and at cone 010 the fire shrinkage was practically zero, but had increased to 1 per cent at cone 03, and 4 per cent at cone 1. The absorption at these three cones was 12.71, 7.77, and 5.17 per cent, respectively. The shale burns buff, and if enough of it could be obtained, could probably be employed for face brick.

Pictou Field.—In this field, in which the coal mining operations are centred around the towns of New Glasgow, Stellarton, Westville, and Thorburn, there is a strong development of shales in the Coal Measures.

The latter consist of shales, sandstones, and coal beds, the whole series having a general northward dip, interrupted here and there by local folds, and also a number of faults.

The shales are not uniformly distributed through the field, nor are they all of the same character.

Thus, those around New Glasgow are often of smooth character, but run rather high in their carbon content, while around therburn there is very little shale, and sandstone predominant

At Westville, most of the shales are highly carbination .

Up to the present time the shales have been worked analy around New Glasgow, and outside of this only at all with

The best exposures of shale in the district are the water of Clellan brook, Shale brook, and East river.

The most important opening is that worked by the standard Drain Pipe Company, whose bank lies along McClellan brook (Fig. 11) about a quarter of a mile west of the works. About 30 feet of greyish-black shale is exposed, overlain by a reddish glacial clay, containing scattered pebbles. The shale, which strikes northwest, and dips about 15° northeast, contains small discontinuous layers of siderite concretions. These, if not thoroughly ground up, cause fused spots in the burned ware.



Fig. 11.-Map of portion of New Glasgow coal field.

FIG. 11.--Map of portion of New Glasgow coal field.


PLATE N.



Lower shale in pit of Dominion Fire Brick and Tile Company, New Glasgow, Nova Scotia.

8907 p. 44







## CLAY AND SHALE DEPOSITS

The fresh material is a moderately hard, smooth shale, which, when ground up and mixed with 17.6 per cent of water, gave a mass of fair plasticity, 31.29 per cent of which (in the dried state) passed through a 200 mesh sieve. Its air shrinkage was 5.5 per cent, and the average tensile strength 107 pounds per square inch.

C'one.	Fire Shrinkage.	Absorption.	Colour.
010 05 03 1 3	% -0·3 3·6 4·00 6 Nearly fused.	% 14·20 6·81 6·9 2·10	Buff. Red brown.

The wet-moulded bricklets behaved as follows in burning :-

The shale burns to a good hard body, and is utilized in the manufacture of sewer pipe, and hollow blocks. It has to be burned with great care, however, owing to the quantity of carbonaceous matter which it contains. Indeed, even the bricklets burned in the laboratory had to be held for some hours below 900° C in order to free them from the carbon which they carry.

Specks or lumps of carbonate of iron may be present in the clay, and these are liable to cause blistering in the bricks above cone 1.

North of this point, and not far from the works of the Standard Drain Pipe Company, is an old pit, opened on a bed outcropping perhaps 30 feet above the stream level, and extending to a point above Brook's common brick-yard. This was formerly worked to supply the pipe works, but was abandoned because of the numerous layers of concretions. This bed is higher stratigraphically than that worked at the plant of the Dominion Fire Brick and Tile Company, a short distance up the stream.

At the latter works, an opening has been made close to the stream level, for extracting a smooth, greyish-black shale (Plate X) which turned out to be the most refractory worked in this district. The properties of this shale are given below.

This works up with 18 per cent water to a smooth, plastic mass, whose air shrinkage is 5 per cent, and average tensile strength 98.5 pounds per square inch. About 59 per cent of the ground material passes a 200 mesh sieve.

Cone.	Fire Shrinkage.	Absorption.	Colour
	%	%	
010	0	11:42	Cream.
05 03	2.3	8143 7157	Buff.
1	6	2.04	Buff brown.
3	5	0.10	Brown.
5	5	1.20 0.80	Grey. Brown.
14	Nearly fused.	0.00	Drown.

In burning, the wet-moulded bricklets behaved as follows :---

The bricklets are not sufficiently hard at 010, but make a go body at 05. The shale is steel hard at 03, and holds its shape to cone 9, though portions are beyond vitrification, which causes t swelling. It is considerably more refractory than the Standard Pi Company's shale.

A thick bed of black shale, appearing like oil-shale, outcro by a ford over McClellan brook about half a mile south of east the Trotting park. The material is not adapted to brick making, it is very gritty and of low plasticity. It burns red, with a low a and fire shrinkage, and fuses a little above cone 3. Its absorpti ranged from 19.02 per cent at cone 010 to 14.24 per cent at cone

Some distance east of New Glasgow, on the road to Woodburgrey shale outcrops in the bed of a small brook. It is probably reworkable, owing to its position. It is not a fireclay, as it burns to dark red colour, and is practically vitrified at cone 1. The fire terms were:-

Five Shrinkage.	Absorption.	Colour
%	~~~~~~~~~~~~~~~~~~~~~~~~~~~~~~~~~~~~~~~	
0.6	15.65	Light red. Dark red.
	%	% %

Coal brook, a tributary stream of the East river, passes direct across the strike of the beds in the district northwest and north Stellarton.

WA: Colour. PLATE NH. own. ake a good s shape up causes the New Glasgow Brick and Tile Works, ndard Pipe e, outcrops of east of making, as h a low air absorption t at cone 1. Woodburn, robably not burns to a he fire tests

Colour.

ed. et.

ses directly ad north of

8907 p. 47



### CLAY AND SHALE DEPOSITS

The beds dip northeast, and, therefore, in going down stream one is passing over the outcrops of successively higher beds.

Most of the shales encountered along this section are carbonaceouin their character, but there are several beds which are free from such impurity.

One of these lies between the Third and McGregor seams, and outcrops just northwest of Coal brook and on the south side of the old Middle River road.

The clay worked up with 17 per cent water to a mass of fair plasticity, whose air shrinkage was 5 per cent, and average tensile strength 69 pounds per square inch. Of the shale prepared for moulding, 26.4 per cent passed through a 200 mesh sieve.

Cone.	Fire Shrinkage.	Absorption.	Colour.
010 05 03 1	% 0.8 3.3 5.6 5.7 4	% 15·14 12·20 4·37 4·93 2·28	Dark buff. Red brown. Spotted brown "

The wet-moulded bricklets gave the following results in firing :---

A-dry-press bricklet gave a good body at cone 03, with 12.20 per cent absorption. It should be burned at cone 1 if dry-pressed.

The wet-moulded bricklets gave a rather coarse-grained body of fair ring at cone 05, but the colour was not very good. At cone 3 the clay was beyond vitrification, and the fracture of the bricklet showed numerous quartz grains in a fused matrix.

Another sample was taken from a point along Coal brook, about half a mile southwest of the Allan shaft of the Acadia Coal Compuny. It is not less than 19 feet thick, and lies between black fissile shales, which outcrop continuously along Coal brook from the old Middle River road to the Allan shaft.

The black shales, though abundant, are probably too carbon sences to be of any value.

The other shale, however, is fairly plastic in its character, when worked up with 18.6 per cent water. Its air shrinkage is 5 per cent, and its average tensile strength 146 pounds per square inch. When ground in the crusher for moulding, 33.2 per cent passed a 200 mesh sieve.

The wet-moulded bricklets gave the following results on testing :

 Cone.
 Fire Shrinkage.
 Absorption.
 Colour.

 010
 0.0
 15.11
 Lt. red.

 05
 1.6
 11.51
 Hel.

 03
 Fueel.
 9.60
 Hed brown.

The shale burned to a fair body at 010, and a good hard one 05 and 03, but the colour was not very clean. The shale is p vitrification at cone 1.

A dry-press bricklet at cone 03 gave a much better colour and hard body.

Along the shore of the East river, and across the river futhe Allan shaft, shales may be found outeropping in some of ravines. Most of them appear too earbonaceous, however, to be any value for making elay products. One of these outcrops is in guleh, directly opposite the Allan shaft. Although it appeared w unpromising, it was tested to see how it would behave.

The shalo, though not vory hard, gave a sandy, coarse-grain mixture of low plasticity, and 3.3 per cent air shrinkage. It bur red and steel hard at cone 03, and showed moderate absorption (3 per cent). Its low plasticity would interfere somewhat with moulding, and the earbonaceous character of the material would for slow and eareful firing.

For several years bricks have been manufactured at West from the hard, greyish-black shale found under the No. 3 sean the mine of the Intereolonial Coal Company. The bed is 4 thick, and the shale burns to a buff colour, but while its fusion p lies at cone 14, it is not to be regarded as a fireclay, although called by some.

The shalo in its ground condition worked up with 13 per cer water to a gritty but fairly plastic mass. Its air shrinkage is per cent, and average tensile strength 60 pounds per square is The wet-moulded bricklets behaved as follows:--

At cone 010, fire shrinkage 0 per cent, absorption 11.03 per and colour buff.

### CLAY AND SHALE DEPOSITS.

At cone 05, fire -hrinkage 2 per cent, absorption 9-19 per cent, and colour buff.

At come 63, fire shrinkage 2-3 per cent, absorption 8-08 per cent.

At cone 1, fire shrinkage 0.4 per cent, and absorption 4.80 per cent.

At cone 3, fire shrinkage 4 per cent, alsorption 5-94 per cent, and colour still buff.

The bricklets were not carried above this temperature, but the fusion point was determined to be about cone 14. Owing to the carbonaceous character of the chay, great care has to be taken in firing it to burn off the carbon, and prevent black coring, and swelled bricks.

The clay can be worked in either a stiff nund or dry-press machine, and gives a good dry-press body at cone 03, with an absorption of 9.25 per cent.

Inverness Field.—A small coal area is found along the shore of Cape Breton, in the region surrounding Inverness, the Coal Measurebeing exposed along the shore both north and south of the town, and forming a shallow basin, which pitches westward under the waterof the Gulf of St. Lawrence.

Little attention has been given to the shales of this area, the coal alone having been regarded as worthy of consideration.

Along the shore south of luverness there are a number of good exposures in the eliffs, but few of them appear to be promising, as the beds are mostly sundstone.

About one-eighth of a mile south of McIsaac poud a 2½ foot coal seam outcrops, and this is underlain by a bed of smooth, plastic, mottled clay shale, not less than 8 feet thick.

The following tests give its properties.

This smooth, plastic shale, when ground up ready for moulding, had 61 per cent of grains that would pass a 200 mesh sieve. It was worked up with 21-2 per cent water, had an air shrinkage of 5-7 per cent, and an average tensile strength of 145 pounds per square inch.

8907---4

testing :-

Colour.

14

wwn.

hard one at hale is past

olour and a


eriver from some of the er, to be of crops is in a ppeared very

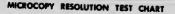
barse-grained b. It burned prption (9.36 hat with the al would call

at Westville o. 3 seam at ed is 4 feet fusion point although so-


3 per cent of inkage is 3.6 square inch.


1.03 per cent,





(ANSI and ISO TEST CHART No. 2)





1653 East Main Street Rochester, New York 14609 USA (716) 482 - 0300 - Phone (716) 288 - 5989 - Fax



The burning tests of the wet-moulded bricklets are given below :----Colour. Fire Shrinkage. Absorption. Cone. % 12.13 Buff. 018 010 9:61 ded 2.6 05 Red brown. 3.18 6.6 03 1.80 616 Brown. 5 ŝ

The bricklets burned at cone 010 had a good ring, and were steel hard at cone 05. At cone 1 numerous blisters began to appear. It is badly blistered and past vitrification at cone 3.

North of McIsaac pond are a number of low eliffs along the shore, showing southerly dipping beds of shales and sandstone.

A small sample was taken of the shale outeropping half way be tween the Inverness mine and Big river. or about 800 feet east of the line dividing the Coal Company's property from the old Mus grave property. The material is a clay shale, of low dip, viz., 15 west, and strike north. It is covered by drift.

The shale is smooth and of fairly plastic character, when worken up with 22 per cent water. Its air shrinkage is 5.0. At cone 01 the fire shrinkage is -.8 per cent, absorption 18.06 per cent, an colour buff. At cone 03 the fire shrinkage is 7.7 per cent, absorption 5.42 per cent, and colour red. The shale burns steel hard at 0 and has a good colour. It is hardly of sufficient thickness to 1 used.

More sandy shale outcrops a little farther along the shore to the north. Tests show that the shale, although sandy, works to to a very plastic mass with 19.4 per cent water, and 4.4 per cent air shrinkage. At eone 010 the fire shrinkage is 0 per cent, absortion 16.01 per cent, and colour reddish buff. At cone 03 the fishrinkage is 3 per cent, absorption S.88 per cent, and eolour re-It gives a good hard bricklet at the latter cone.

The most important deposit in the district is the clay overlyi the 13 foot or Hussey scam.

This is well seen in the outerop along Big river. north of Inv ness, where a drift was run in, known as the Hussey drift.

The coal seam at this point is overlain by a clean looking plas grey clay, which ranges in thickness from 18 inches to nearly 3 for

### CLAY AND SHALE DEPOSITS.

This is in turn overlain by an 18 inch scam of coal, and over this again there is c dark shale, which could not be properly sampled owing to the wash from the upper part of the bank.

The clay is very plastic in its character, and appears to be free from coarse sand, but occasional pyrite nodules were noticed.

If this clay seam is worked it would have to be in connexion with the 13 foot coal, and as the latter contains good coal in its upper bench, this is not an impracticable proposition.

The following tests give the properties of the clay from the Hussey drift.

It is a very smooth, sticky clay, which, however, contains so much fine sand that only 58.4 per cent passes through a 200 mesh sieve. It took considerable water (30.8 per cent) to work it up, and had an air shrinkage of 8.5 per cent. The average tensile strength was 206 pounds per square inch. The burning tests on the wet-monlded bricks are as follows:—

Cone.	Fire Shrinkage.	Absorption.	Colour.
	%	~~~~~~~~~~~~~~~~~~~~~~~~~~~~~~~~~~~~~~~	
010	11.3	15.74	Pink buff.
05	4.3	9179 2125	Buff. Dark buff,
- 03 1	6.6	ومت کے • • • • • • • • • • • • • • • • •	, Buff.
3	7.3	0	Drab.
ō	10	0	58
9	. 5	0	Grey.

The clay behaves like a stoneware clay, and its fusing point lies about cone 25. It makes a good dry-press hody at cone 1.

A chemical analysis of this clay made by M. F. Connor, of the laboratory of the Mines Branch, gave:—

Silica				•	• •	 		•	•	•	•	• •	·	••		•	•	•	 ٠	•	• •	•	•	٠	• •	•	• •	•	٠	- 55	2	Ð
Alumina											•		•		• •					•				•						-2	Э.	×
Ferric oxide					 						• •			•	 															1	2.	
Titanic oxide	۰.				 										 															1	Ŀ	Э
Marmonia															 																Ŀ	0
Lime.		 					 	 				• •	 						 											1	0.	2
Soda															 																•	7
Potash															 															1	3	4
Water																			 												R	3

This is one of the best clays found in Nova Scotia, and several possible uses suggest themselves. It could no doubt he used for 8907-44

elow:--

ur.

1.

vere steel pear. It

along the cone. f way beet east of old Mus-, viz., 15°

en worked ; cone 010 cent, and absorption arıl at 03, ness to he

hore to the works up .4 per cent ent, absorp-03 the fire colour red.

y overlying

th of Invert.

king plastic early 3 feet.

pressed brick. If mixed with some burned clay (grog), it could a be used for firebrick. The high plasticity and dense burning qu tics also make it available for stoneware manufacture. Lastly represents a type of clay used for mixing with short-fibre asbes for making asbestic.

On McClellan brook, which lies between Big river and Kenn brook, the 13 foot seam is present, but the dip here is very low ( over 10° west). The clay here is not as clean locking as in Hussey drift. Its properties given below, show that it is also slig different in its characters.

This material is very plastic, and 50 per cent of it passes a mesh sieve. It worked up with 28 per cent of water, had an shrinkage of 7.8 per cent, and an average tensile strength of pounds per square inch.

The wet-moulded bricklets behaved as follows in burning:-

Cone.	Fire Shrinkage.	Absorption.	Colour
010 05 03 1 3 5	% 0°8 4 7 7 6°3	% 16:81 8:81 0:7 0 0 0	Buff. Dark buff. Drab. Grey brown. Grey.

The clay, it will be noticed, burns to a dense body at a very cone (03), and preserves its buff colour up to the same. It also serves its form up to cone 1, and could no doubt be used for m common stoneware.

A good dry-press brick was obtained at cone 1, with 6.40 per absorption, and buff colour.

The 13 foot seam is also found outcropping along the li its strike on Kennedy brook, to the north of Big river, but dip here is vertical; and while the fireelay is known to be put according to Mr. Beaton, the surface had caved in so that is not possible to get a sample. The floor of the coal at this per a siliceous shale clay, with plant impressions. Its exact this is not known, but it is quite plastic, even though sandy. I shrinkage is 4.4 per cent, and the fire shrinkage, at both 010 a under 1 per cent. The absorption at these two cones is littl 16 per cent.

it could also rning quali-. Lastly, it bre asbestos,

ery low (not ag as in the also slightly

passes a 200 , had an air ength of 164

12

ning:-

Colour.

.

k buff. b. y brown. y.

at a very low e. It also preed for making

1 6.40 per cent

ng the line of river, but the to be present, so that it was at this point is exact thickness sandy. Its air oth 010 and 03, es is little over



8907 p. 52



### (LAY AND SHALE DEPOSITS)

It is doubtful if the clay would have much value if used alone. but it could be mixed with the overlying clay.

Port Hood Field.—This small nrea of Coal Measures, surrounded by Millstone Grit, lies also along the west shore of Cape Breton. The Coal Measures form a somewhat unsymmetrical trough, whose axis extends approximately northeast-southwest, and carries one coal seam which is worked.

Both north and south of Port Hood there is a somewhat continuous series of exposures.

Northward from Port Hood, the section in the cliffs shows a series of shules, with interstratified sandstone beds. (Plate XIII). The latter occasionally predominate to the exclusion of the former, while at others the shales are in excess, but contain so many thin sandstone seams as to be unworkable.

It is doubtful if any of these shule beds north of the town are workable, unless of high grade, such as fireclays, in which case they could be worked by underground methods. Since, however, they are usually referred to as fireclays, and considered by many to be such, a few samples were tested. These were as follows:---

One example from the heavy shale bed, along the shore a few hundred teet north of Cape Linzie, proved to be red burning and not refractory.

Another sample tested was a shale clay, overlying sandstone, above quarry on Cape Linzie.

There is not a heavy bed of this clay, and a sample of it was taken for testing because it was claimed to be a fireclay. The shale is quite plastic, and burns to a red, but not very dense body, though a steel hard one at cone 03.

It has 6 per cent air shrinkage, and at 03 the fire shrinkage is 3.3 per cent, with 9.24 per cent absorption. It is not refractory.

Shale also outcrops along the shore, north of the government wharf at Port Hood, and is exposed between high and low tides.

This is to be classed as a common brick shale, which, though gritty to the feel, works up to a rather plastic mass with 19.4 per cent water. Its air shrinkage was 5 per cent. At cone 010 the fire shrinkage is 0.4 per cent, and ubsorption 13.69 per cent. At cone 03 the fire shrinkage is 5 per cent, and the absorption 4.11 per cent. The shale burns red, and gives a hard body at 03, but is not a fireclay.

South of Port Hood, the rocks outcropping in the cliffs alo the shore are nearly all sandstone, until a point about two mi south of the town is reached, where the coast line turns sligh southwestward and crosses the strike of the beds at a very act angle. Some shales then begin to appear.

One of these is of a light greenish colour, of rather smooth f and plastic character, which worked up with 32 per cent water. a had an air shrinkage of 6 per cent.

At cone 010 the fire shrinkage was under 1 per cent, absorpt 20.18 per cent, and colour buff.

At cone 03 the fire shrinkage was 6.3 per cent, absorption 12 per cent, and colour pink. This shale can be used for common br manufacture, and burns steel hard at 03.

A little farther south, and at a point lying south 50° west for the north end of Henry island, and south 25° east from the so point of Smith island, there is a rather long outcrop of vertice dipping, bluish clay shale, from 8 to 10 feet in thickness. (P. XIV.) This is really the only important bed in the section for Port Hood to Judique harbour.

Its characters were as below :---

Clay plastic and smooth, working up with 29.4 per cent wate a mass whose air shrinkage was 5.8 per cent, and average ten strength 65 pounds per square inch.

Cone.	Fire Shrinkage.	Absorption.	Colou
010 05	× 0°2 7°6	% 2.52 4.94	Red.
03 1	9.6 12.6	1·51 0·11	

WET-MOULDED BRICKLETS.

The clay burns steel hard at cone 05, giving a very smooth of good colour. It would do for manufacture of common ear ware or drain tile. Just before reaching Judique harbour the Measures end, and the lower Carboniferous shales with their gy beds appear. One example tested shows the shale to be very s

cliffs along two miles rns slightly very acute

smooth feel t water, and

, absorption

rption 12-62 mmon brick

" west from m the south of vertically ness. (Plate section from

cent water to erage tensile

Colour.

Red.

smooth body mon earthenbour the Coal their gypsum be very sandy

٠



Clay outcrops south of Port Hood, Cape Breton.

8907-p. 54

PLATE XIV.



### CLAY AND SHALE DEPOSITS.

and of low plasticity. Its air shrinkage (3.6 per cent) is therefore low. It burns to a good red colour, and could be improved by weathering.

At cone 010 the fire shrinkage is = 0.3 per cent, absorption 15.70 per cent, and colour red.

At cone 03 the fire shrinkage is 4.3 per cent, absorption 8.20 per cent, and colour red brown.

The shale could be used for comm a brick, but owing to scattered concretions and stones in it, preliminary crushing in rolls would be necessary.

Joggins Field.—This field contains a number of shale beds, which are well shown in a remarkable section exposed in the high cliffs along the Bay of Fundy shore<sup>1</sup>. (Plate XV.)

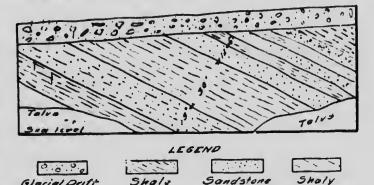


Fig. 12.- Section one mile north of Joggins.

While the shale beds in the Coal Measures are very numerous. (Fig. 12), there are several factors which prevent the profitable working of most of then., :--

(1.) Few of the b are thick.

(2.) Sandstone layers are abundant in them.

(3.) The beds are usually too steep to give a good broad outcrop, and not steep enough to be worked without removing the overburden.

(4.) The high tides would interfere somewhat with shipments, although it could be done.

<sup>1</sup>Those who wish the details of this remarkable section should consult Proceedings and Transaction of Nova Scotia Mining Institute, Vol. XI. Part 3, pages 417-550.

Jandstone

The coal worked at Joggins is known as the Joggins seam. In the centre there is a parting of dark grey shale clay, which may bunder a foot thick, and in other places thickens to 3 feet. In this case it may be solid shale, or a mixture of shale and sandstore.

At present only the upper split of the Joggins seam is worked and the shale parting is left as a floor, nuless the bottom has to be taken up to get head room.

The sample taken from the mine of the Maritime Coal, Railway and Power Company at Joggins, represents the run of the shale paring. It is a hard shale when first quarried, but disintegrates of exposure to the atmosphere, and works up with 17 per cent of wate to a fairly plastic mass, with an air shrinkage of 5-1 per cent, an an average tensile strength of 58-5 pounds per square inch.

It behaved as follows in burning:-

Cone.	Fire Shrinkage.	Absorption.	Colour
010 05 03 3	0 6 3 6 3 Fued.		Red. 

It gives a good red brick at 010, and is steel hard at 03. T shale could probably he used for common or pressed brick, but a paving brick.

At the north end of the eliffs, showing Coal Measures exposur there is a thick bed of elay of the Cranberry Head type, probably feet thick. There is a 10 foot capping of sandstone over it, but t cuterop is quite broad. (Fig. 12). No tests were made, but could be doubtless used for brickmaking.

About one third of a mile south of the bridge across McCarr brook, south of Joggins, there is a reddish shale bed, 15 to 20 f thick, underlain and overlain by alternating shales and sandstones

...6

seam. In ch may be c. In thistone. is worked, has to be

l, Railway, shale partegrates on at of water cent, and b.

Jolour.

-----

t 03. The ck, but not

exposures, probably 30 it, but the ade, but it

until Lower Grit, there Cranberry worked for

s McCarren 5 to 20 feet andstones. <image>

8907-p. 56



## CLAY AND SHALE DEPOSITS

This is the first heavy shale bed met, for down to this point there had been a succession of thin beds of alternating shales and sandstones.

The qualities of this material cannot be given, as the sample was lost in transit.

A shale bed 15 fect thick outcrops at Ragged Reef point, two nulles south of Joggins, and is suitable for brick manufacture, but the quantity is not large.

#### PERMIAN.

This includes: (1) a series of disconnected areas extending from Chiguecto bay, along the north shore to a little beyond Merigomish harbour: (2) an area south of Joggins.

As far as could be ascertained, there are no clay or shale beds of importance in the Permian, except around Woodburn, east of New Glasgow. This area, according to Poole's map of the Pictou coal field, lies in the Permian conglomerate, but a map published by the Geological Survey, Canada, places the southern boundary of the Permian a little farther to the north, which, if correct, would put the Woodburn clays in the Millstone Grit. In this discussion it has been left in the Permian.

Outcrops in the district are not very abundant, and only two exposures of elay were seen.

One of these is along Small brook, about one mile northwest from Woodburn station, the other lies one mile north of Woodburn station, where the wagon road crosses a bridge over the creek.

The first locality was prospected originally by Mr. M. E. Sutherland, who opened up the deposit along Small brook, and sunk a test boring which gave the following section:--

Glacial drift.	4-6 feet.
Red clay Mottled and bluish white.	4 11
Mottled and bluish white.	11
Red shaly clay	125-150 m

The actual thickness of the outcrop in the bank of the stream is not over 6 feet, and the thickness given in the above section was found by boring in search for coal.

The land rises somewhat steeply from the brook, and if the deposit were worked on a large scale it would involve quite a bit of stripping in the beginning.

The following are the properties of this clay :--

Water required for mixing, 18.5 per cent; plasticity, exceller per cent through 200 mesh, 35.6 per cent; air shrinkage, 7.6 p cent; average tensile strength, 190 pounds per square inch:-

WET-MOULDED	BRICKLETS.
-------------	------------

Cone.	Fire Shrinkage.	Absorption.	Colour.
	%	?:	
010	0	12 60	Pink buff.
05	1.3	9 93	Buff.
03	1.3	9.73	41
1	2.3	4114	Spotted buff.
3	2.7	2.42	Spotted buff. Grey buff.
5	3.3	2.15	0 H
9	2.3	1.88	Brown.

The bricklets showed a good colour up to cone 03, at which po they were nearly steel hard. Indeed the bricklets were moderat hard even at 010. At cone 1 the bricklets became somewhat speckl and at cone 3 a number of fused spots appeared. These were grea emphasized at cone 9, and are probably the cause of the swelli although even at this cone the bricklets held their shape.

A dry-press bricklet at cone 03 showed 8.21 per cent absorpti but if worked this way the clay would give better results at cone 1

Some of the wet-moulded bricklets were re-pressed and burn at 03, yielding a nice buff product of steel hard character.

This clay is not to be regarded as a fireclay, but it could be u for making face brick, and perhaps cheap terra-cotta or fireproofi

The two following analyses made by A. L. McCallum, of Halif represent the composition of samples taken by Mr. Sutherland fr the wall of a test pit sunk along the bank of Small brook. The indicate a slight variation in the composition of the clay, and wo lead one to believe that it is more refractory than it really is.

	I	II
Silica. Alumina. Iron oxide. Lime. Magnesia Alkalis. Water	% 70·15 19·01 1·27 0·59 0·86 0·91 7·14	% 73:58 15:93 3:17 0:14 0:27 0:59 6:21
-	99.93	99.89

#### CLAY AND SHALE DEPOSITS.

; excellent; ge, 7.6 per ch:—

Colour.

uff.

d buff. puff.

which point moderately at speckled, were greatly he swelling,

absorption, at cone 1. and burned er.

ould be used fireproofing. of Halifax, herland from brook. They or, and would ally is.

11 % 73:58 15:93 3:17 0:14 0:27 0:59 6:21 99:89 There are not sufficient outerops to definitely ascertain the stratigraphic relations of the clay on Small brook, and that one mile north of Woodburn, but from the meagre evidence it seems fairly safe to say that the latter overlies the former, and that a limestone bed to the west of the second outerop lies between the two.

The material from the locality north of Woodburn station is a red and mottled shaly clay, which is not less than 15 to 20 feet thick. The clay dips to the northward at a low angle, and at the bottom of it is about 10 feet above the creek level at which the limestone outcrops. It could not be worked far into the hill without having to strip off heavy overburden, but could be worked for some distance along the strike, however, without much stripping.

Scattered through the clay are small sandy concretions, but these could be easily crushed.

The clay somewhat resembles that on Small brook in appearance, but is evidently higher up stratigraphically. It had the following physical characters:--

The clay worked up to a smooth and very plastic mass with 19.8 per cent water, the air shrinkage of which was 6 per cent. and average tensile strength 157 pounds per square inch. About 64 per cent passed through a 200 mesh sieve.

The wet-moulded bricklets yielded the following results in the fire test:-

Cone.	Fire Shrinkage.	Absorption.	Colour.
	%	%	
010	0.3	12:75	Red.
05	3	10.33	0
03	3.3	8.14	Dark red.
1	4.3	1.77	Red brown.
3	5	1 54	0 0

The bricklets were nearly steel hard at cone 03, and fully so at 1. They also had a good red colour up to 03, but at 1 were rather dark, and showed small fused spots. The clay makes a good dry-press bricklet if burned to cone 1. This material could probably be used for face bricks, or fireproofing, or even common ornamental terracotta.

## CHAPTER II.

### Pleistocene Clays.

These may be roughly divided into two classes, viz: (1) glacin clays, often of stony character, but very plastic, tough, and red burn ing, and (2) estuarine clays, usually strongly laminated, but als quite plastic, and red burning.

There are some, such as those at Eden Siding, which do no strictly speaking, fall in either of the two classes mentioned, an may be modified drift clays.

The descriptions of the individual localities are taken up ge graphically from east to west.

Mira River.—Mira river is a stream emptying into Cow bay Mira station on the Sydney and Louisburg railway. The stream proceeding upward, passes first through a narrow but not deep gor known as Mira Gut, and then broadens out into a lake, containing numerous islands, only to narrow again in a short distance. Border ing this lake at several points are low hills, which are underlain many places by deposits of laminated clays and sands, evidently estuarine character, and resembling those found in the Annapov valley, although more sandy.

At the time of our visit the deposit was being worked at one point by the Mira River Brick Company, at a locality about four minifrom Mira River station. (Plate XIX.)

The clay bank, which lies to the west of the works, shows at lea 25 feet of blue laminated clay, overlain by a comewhat sharply of fined lyer of yellowish clay, from 2 to 3 feet thick, which is aligh denser and more sandy than the blue.

Topping this is a pebbly sand layer 2 to 8 feet thick, the pebb being of different kinds, but not a few of them representing cr talline rocks. More clay is found at Clay Banks, four miles up t river, and at a point about 1½ miles down stream.

In utilizing this clay it is necessary to add about one-third as to counteract the shrinkage, but unfortunately no attempt is muto screen the sand. The clay is loaded into barrows and whee



Shale beds, red on top and blue below, south of Merritt point.



Continuous kiln under construction, Mira River Brick Co., Cape Breton. 8907-p. 60

(1) glacial red burnl, but also

ch do not, ioned, and

en up geo-

Now bay at the stream, deep gorge containing e. Bordernderlain in vidently of Annapolis

t one point four miles

sharply deh is slightly

the pebbles enting crysniles up the

e-third sand apt is made and wheeled



## PLATE XVIII.



Clay conveyer, Mira River Brick Works, Mira river, Cape Breton.

8907-p. 60



PLATE NIN. Clay bank, Mira River Brick Works, Cape Breton. 890%-y, 60



## CLAY AND SHALL DEPOSITS

to a belt conveyer, which takes it to the moulding machine. This belt is not run to its full capacity.

The blue clay is said to have a higher shrinkage than the yellow. If the sand were screened, a smoother brick would result, and in many cases also a stronger one.

The clay is moulded in a soft mud machine, dried on pallet racks. and burned in a seven chamber Haigh continuous klin.

This clay deposit is said to have been first worked about 42 years ago, the first yard being run by a man ded Haile, half a mile up stream from the present yard. About 40 years ago Caleb Hunting.on began manufacturing brick on the site of the present yard.

The bricks are loaded on scows and taken to Glace bay and Sydney.

Tests of the clays follow :--

No. I represents the blue clay; No. II is the yellow clay; No. III is the brick mixture. The three are placed in parallel columns for comparison —

#### WET-MOULDED BRICKLETS.

	I	11	III
Water required Plasticity Air shrinkage Tensile strength, ibs. per sq. in Per cent passing 200 mesh	24 % Good. 7 % 60 99 %	24-2 Slight. 3-1 Low.	21-2 Good. 6-15 118 67-6 %
Cone 010— Fire shrinkage Absorption Colour	-0.8 % 19.49 % Red.	- 0 · 65 20 · 62 Red.	0°3 12°45 Red.
Cone 05 Fire shrinkage Absorption Colour.	2 15:32 Red.	1 19•98 Red.	4^3 6*61 Red.
Cone 03— Fire shrinkage Absorption Colour	4 9.37 Red.	1-3 18-18	5 1·43 Chocolate brown
Cone 1— Fire shrinkage Absorption Colour		2 14*06 Red.	1 1.59 Brown.

I. This clay alone is barely hard enough at 010, but steel ha at 05. It gives a good dry-press at cone 03.

II. This is an exceedingly sandy clay, and too sandy when us alone. It is mixed with the blue clay.

III. This mixture is quite different from the clay alone, and h about 25 per cent of admixed sand. It burns to a good red body 010, and becomes steel hard at 03, but is beyond vitrification at co 1. It gives a good dry-press at 03.

Sydney and Vicinity.--Much of the surface in the Sydney regi is underlain by a yellowish loany clay, at times more or less pebl in character. Such clays sometimes attain an undeserved reputati as being fireclays, possibly for the reason that they may have be used for patching up stove brick, or a cupola lining.

Such a clay, for example, is found in the fields around No colliery of the Nova Scotia Steel and Coal Company. This partic lar deposit is said to be 30 feet thick, and possibly it is, but i material is not a fireclay. It would make good brick.

Clays have also been found and worked for common brick alo George creek and Leitch creek, near their entrance to Sydu harbour. The deposits are usually shallow.

McKinnon Harbour.—There are no brick works or clay pits this vicinity, but there is a somewhat abundant deposit of stiff : stony glacial clay, which covers much of the lower lying knolls ale the north side of the Big Bras d'Or lake. This has been well posed in a number of cuts made for the quarry road to the r gypsum quarries west of Ottawa siding. The material could be u for common brick manufacture, provided the stones were removand some saud added to the clay. It is too tough and stony to used alone. The following tests represent its character:—

The clay worked up with 20.8 per cent water to a very stic plastic mass, whose air shrinkage was 7.6 per cent. The aver tensile strength was 222.3 pounds per square inch, and 64.6 per c of the clay passes a 200 mesh sieve.

t steel hard

when used

ne, and has red body at tion at cone

dney region less pebbly reputation have been


ound No. 3 his particuis, but the

brick along to Sydney

clay pits in of stiff red knolls along een well exto the new build be used ere removed stony to be

very sticky, The average 64-6 per cent

2



View of brick works at Sylvester, Nova Scotia.

8907—р. 62



The following results were obtained in the firing tests :---

WET-MOULDED BRICKLETS.

Cone.	Fire Shrinkage.	Absorption.	Colour.
010 05 03 1 3	% 0'4 2'6 3'6 Fuset.	% 14*27 9*92 10*19 0*94	Red. Dark red. "

The clay gave a fairly hard body of good colour at cone-010, and does not darken much up to cone 03.

There are small white specks in some of the bricklets, which are evidently calcined gypsum grains, but these do no harm, as they do not slake as lime grains would.

The material is a common brick clay of good character, but it would require at least one-fifth to one-fourth sand to be added to it.

Baddeck.-This village lies on the shore of Little Bras d'Or lake, about twelve miles northwest of Grand Narrows.

The hills surrounding it are mantled with glacial drift, but there are a few surface deposits of clay, which may be of estuarine character. Their extent and thickness arc. however, but imperfectly known, and few of them lie close to the shore.

One in particular which has attracted attention is a blue clay on the property of C. L. Campbell, about one mile northeast of the town. It contains a bronzy material, which was described by Dr. Hoffman as a new mineral species, and called baddeckite.

As is often the case, the clay has been called a fireclay for no apparent reason.

Outcrops of the clay were found in the woods along Miles brook, and about 10 to 20 feet above the stream level. Owing to the limited outcrops. and abundance of slide material, it was impossible to tell anything definite regarding the extent of the material without making a number of borings.

In its field characters the elay is somewhat similar to that worked at Eden Siding, but lacks the numerous stones.

The clay is very smooth and plastic, and of very fine grain, as 94.6 per cent passes a 200 mesh sieve. It worked up with 24.2

 Cone.
 Fire Shrinkage.
 Absorption.
 Colour.

 %
 %
 %

 010
 0.5
 15.06
 Pink.

 05
 4.3
 9.81
 Light red.

 03
 5.3
 4.30
 Red brown.

 1
 7.6
 0.07
 Dark brown.

The clay is a good brick clay, and might do for common red earthenware.

Eden Siding.—This locality is a flag station on the Intercolonial railway, four miles northeast of River Denys Station. The material is a tough, reddish brown surface clay, presumably of glacial origin. and while it is much freer from stones than the glacial clays usually are, it lacks the laminations so characteristic of the estuarine clays. (Plate XXII.) The clay is used for common brick, and is said to fire crack if used alone. Even with sand added the bricks are more tender than those made from the Shubenacadie clay, and have to be set perfectly dry.

This holds true, it is said, even when 10 per cent of sand is added. A sample of the clay was tested without adding sand, and yielded the following results:--

Water required for mixing, 25 per cent; plasticity, high; average tensile strength, 230.2 pounds per square inch; amount passing through 200 mesh sieve. 88 per cent.

Cone.	Fire Shrinkage.	Absorption.	Colour.
	_%	%	
010 05 03	1.5 4.3 5.0 Fused.	16·24 9·85 7·62	Red. Dark red.

WET-MOULDED BRICKLETS.

PLATE XXI.



.

ir.

•

on red

eolonial aterial origin, usually e clays, said to e more e to be

added. vielded

verage assing

**.** 



Miller Bros'. brickyard, Eden siding, Cape Breton.



Clay pit at Miller Bros'. brickyard, Eden siding, Cape Breton. 8907-p. 61



The bricklets have a good colour and ring at 010 and are steel hard at 05. A good dry-press bricklet was obtained at cone 03, which had 9.16 per cent absorption.

Diogenes Brook.—Considerable attention has been drawn to certain deposits of Pleistocene clay found on Diogenes brook, and some rather exaggerated statements have been made regarding their extent and value. In order to confirm or contradict the statements which have been somewhat widely spread, the locality was visited by Mr. Keele, and his notes are given below. These show that the clays do not possess the market value which has been assigned to them by some persons.

Mr. Keele's notes follow :--

Э

"A deposit of white clay is found near the headwaters of Diogenes brook, one of the tributaries of Denys river. This brook cuts through the eastern flanks of the Craignish hills, which form the western border of a wide valley across which Denys river flows.

"The clay is at present only exposed at one point on the brook, at a short distance below a small fork that comes in from the west. A few years ago a quantity of the clay was shipped, but the openings made then are now concealed by gravel slides.

"The portion of the brook where the clay occurs is situated in a narrow gorge of steep grade, sunk to a depth of about 250 feet below the level of the upland. A road was built down the brook, leading to the open valley below, in order to haul the clay to River Denys Station, the nearest point on the Intercolonial railway, a distauce of nine miles. The bottom of the gorge is so narrow that there is scarcely room for both the road and the brook.

"Borings made on the clay were said to have revealed a sufficient thickness to form a workable deposit, but that the clay was interstratified by sandy layers. The deposit, however, appears to be of limited width, as rim rock crops out at several points along the gorge. Any attempt to mine the clay on a large scale is liable to serious interruption by landslides from the glacial drift, which clings in large masses to the steep slopes.

"Both the valley bottom and the slopes of the gorge are now heavily timbered, which serves to hold the loose material in place.

"At the forks of the stream, at the upper end of the clay deposit, is a considerable thickness of white clayey sand, from which the white 8907-5

66

clay appears to have been derived by the washing of the brook. The white sand appears to be preglacial, and is probably derived from the breaking down of the igneous rocks which form the upland. The principal rocks are felsite, syenite, and sericite schist, judging by the wash in the brook. A short distance below the white clay a mottled red and dark blue clay is exposed on the brook side. A similar clay is found widespread in the valley through which the Denys river meanders, and is worked for brick making at Eden Siding on the Intercolonial railway. This clay overlies the glacial drift in the valley. and may be a lake or estuarine clay. If so, it would indicate a greater submergence of the land than has been supposed for this region. Tests of these are given in the table, Appendix I.

"Town of Antigonish.—Three brickyards were in operation in the vicinity of the town of Antigonish a few years ago, making soft mud bricks, principally for the local market. Two of these yards obtained their material from the intervale land, lying along the river banks. Here a flood-plain clay is found, about 4 feet thick, and carrying the proper proportion of sand for bricks. Owing to the scarcity of labour, and the low price obtained for brick, none of these yards are now in operation."

Sylvester.—A plant has been established at this locality by the Sylvester Brick and Tile Company, to utilize a somewhat stony, gritty, glacial clay lying about half a mile south of the railway station. The material is so stony, however, that its use does not seem to have met with much success, although considerable money was evidently expended on the plant. It was not in operation in the summer of 1909, but is said to have been running for a short time in the spring of that year.

"Parrsboro and vicinity."—A deposit of highly plastic red clay occurs on the shore about half a mile beyond the Government wharf. This clay is laminated with thin sandy partings, and is similar to that found in the Annapolis valley, where it is worked into brick and drain tile. The clay is exposed in a bank along the shore, in a bed from 3 to 5 feet thick, overlying boulder clay, and covered by stratified sand and gravel, which varies in thickness from a few inches to several feet. This clay 15 again seen at the mouth of Swan creek about five miles east of Parrsboro, where a small quantity of bricks

<sup>1</sup> Notes by J. Keele.

were made about fifty years ago. The thickest deposit of this clay occurs at Whitehall creek, about one mile south of Parrsboro, and bricks were made at this point about 20 years ago by Mr. John Manning. During the rebuilding of St. John, after the great firc, a schooner load of bricks was sent to that city from his yard.

"This plastic red surface clay probably extends for some distance up the valley of Parrsboro river. No bricks are manufactured in this neighbourhood at present.

Shubenacadie valley.—During the glacial period a considerable quantity of glacial drift, much of it of gravelly, stratified character, was deposited in the Shubenacadie valley. Subsequent to this there was a submergence of the land, to at least 75 feet below the present level, during which the sea entered the Shubenacadie and Annapolis valleys, converting them into arms of the sea.

It was at this time that much fine elay and sand were laid down on the uneven surface of glacial drift which floored these valleys. A subsequent re-elevation of the land caused the streams occupying these valleys to erede some of these elays, but much of it has been left, and is now found underlying the flood-plain terraces on either side of the river.

It will be easily understood that the depth of these estuarine clays must be variable, because of the uneven surface of the underlying drift. Indeed, in some cases the drift rises close to the surface of the intervale, or sometimes extends above it.

Along the Shubenacadie river, which rises near Halifax, and flows in general northward, into Cobequid bay, the estuarine clays are found at a number of points, and are worked at several localities as described below.

*Eimsdale.*—The elay deposit worked by the Elmsdale Brick and Tile Company lies near Charley brook, a branch of the Shubenacadie river. It underlies the flat lands bordering the river, and is of uneven depth, ranging from 4 to 20 feet, with gravel underneath, and an occasional thin covc.ing of sand on top. The top elay is of a greyish colour, and the underlying material reddish brown.

8907-51

ok. The from the nd. The ng by the a mottled ailar clay nys river g on the t in the indicate for this

on in the king soft yards obthe river and carrycarcity of yards are

ty by the ay, gritty, y station. n to have evidently ummer of e in the

red elay ent wharf. similar to brick and in a bed by stratiinches to can creek, of brieks

The following tests give the properties of,  $(\cdot)$  the clay, and (2) the clay with one-quarter sand added:—

-	1	2
Water required	30°5 % 143 lbs. 90°6 % 6°3 %	23.8 % 140 lbs. 70.6 % 7.3 %
Cone 010- Fire shrinkage Colour Absorption	4 % Red. 13.6 %	1.6% Red. 8 54%
Cone 05 Fire shrinkage Colour Absorption	9*6 % Red brown. 2*22 %	6.0 % Red brown, 4.23 %
Cone 03— Fire shrukage Colour Absorption	4 % Red brown.	7.0 % Red brown. 1.14 %
Cone 1- Fire shrinkage	Melted.	Nearly fused.

WET-MOULDED BRICKLETS.

No. 1 burns to a hard body at 010, but shows a tendency to warp, and shrinks too much at that cone. It is very plastic, and does not work well alone wet-moulded, but works all right when drypressed. This clay can also be used for drain tile.

No. 2 represents the green-brick mixture, that is, No. 1, with about 25 per cent sand added. The addition of the sand reduces the air and fire shrinkage, as comparison of the two sets of tests given above will show. A good body for common brick is obtained at cone 010, and a good dry-press at 05, although at this last cone the colour deepens considerably.

Enfield.—Clay is known to occur at a number of points bordering the Shubenacadie river, from Shubenacadie to Enfield. Between Enfield and Elmsdale, the material is variable in its character, and some of it is quite smooth and plastic enough for making pottery. Near Preston's pottery, 1½ miles south of Elmsdale, the clay is to be found at a number of points in the flood-plain border-

ing the river, but its thickness is not great, ranging from 3 to 15 feet, and underlain by gravel. Going away from the river the clav thins out.

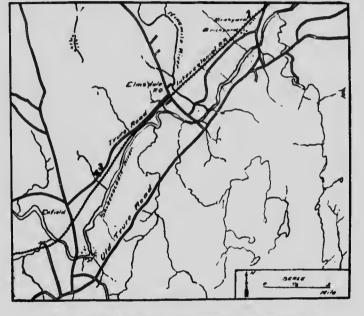


FIG. 13.—Map of the valley of the Shubenacadie, between Enfield and Elmsdale.

The clay in its general properties is somewhat similar to that worked at the brick-yard above Elmsdale, but it is less sandy.

The clay used for this purpose represents one of the finer grained and more plastic phases of the estuarine clays found bordering the Shubenacadie river.

It is an exceedingly plastic and smooth material that required 30 per cent of water to work it up for moulding. In spite of its apparent smoothness and fineness so far as one could judge from the feel, only 70 per cent passed a 200 mesh sieve.

The average tensile strength is 226 pounds per square inch, and the air shrinkage 8.3 per cent.

and (2)

2

18% 10 164. 16%

6% Red. 54%

8 0 % Red brown. 1 23 %

ed brown. 14 %

arly fused.

dency to stic, and when dry-

No. 1, the sand to sets of brick is h at this

Between cter, and g pottery. clay is a border-

Cone. Fire Shrinkage. Absorption. Colour. % % 010 1.3 11:81 05 - 12 0.20 brown. 113 8 3 0 027 d brown. 1 Fused.

The clay behaved as follows in burning :---

The elay burns to a dense hard body at 010, and is steel hard at 05. It made an excellent dry-pressed body at 03.

In some pits dug by the pottery makers there is a lower red elay, which differs somewhat from the blue in having higher fire shrinkage, as shown by the following tests:---

Water required, 31.6 per cent; per cent passing 200 mesh sieve, 59.2; average tensile strength. 194 pounds per square inch; air shrinkage, 9.2 per cent.

In burning, the wet-moulded bricklets behaved as follows :--

Cone.	Fire Shrinkage.	Absorption.	Colour
	%		
010	2.4	14.69	Red.
05 03	8 9*3	0.42 0.00	Dark red.
00	Nearly fused.	0.00	Red brown.

The elay burns to a good hard body, but is not steel hard until cone 05. A dry-press bricklet burned to cone 03 had a good hard ring, but the colour was not very bright.

Shubenacadie.--About two miles north of Shubenacadie the Pleistocene clays are opened up for briek making.

The elay is evidently of estuarine character, and while its general surface is not much above that of the plain bordering the river, its bottom seems to be somewhat irregular. The deposit is also surrounded in part by hillocks underlain by glacial drift.

Since this elay is post glacial it must, therefore, have been deposited here on the uneven surface of the drift.

The estuarine clay, or that used for briek manufacture, is as much as 25 feet thick and is underlain by gravolly glacial elay. It is mostly reddish brown, with bluish streaks, and there is a blue clay at the bottom which carries a high percentago of soluble salts, which como out strongly, if any of this elay is used.

Annapolis Valley Region.—From Wolfville to Annapolis bay there is a valley bounded by the Silurian ridge on the southeast ...d the hills of Triassic rock on the northwest. The bottom of this depression is flat, or very gently rolling, and the surface formation is usually a stratified sand, which is underlain by estuarine clays. At many points these are found close to the surface, with little or no sand covering. They are underlain in turn by glacial drift.

How continuous these estuarine cley deposits are it is not possible to say, but the fact that they occur at \_ number of points from Avenport to Digby indicates that they must be rather wide-spread. This is not surprising, since the floor of the valley must have been flooded during the post-glacial submergence. We have no records, however, showing that the deposits are of great thickness; and that this is often improbable is shown by the fact that in all the cley pits glacial drift is encountered at no great depth.

At present these clays are opened up for working at Avonport. Middleton, and Annapolis Royal. Another deposit, not being worked at present, is located at Bridgetown, south of Middleton.

The character of the deposits at several of these localities is given below.

Avonport.--A laminated clay, with sandy laminæ more numercus in the upper portion, is opened up near Shaw's brickyard. (Plate XXIV.)

The average thickness is 9 to 10 feet, but it may reach 25 feet in places. There is a thin bed of capping sand, but the two are not always sharply separated, and the sand where differentiable is not over 2 feet thick. The lower beds in the pit are more plastic, and the elay rests on a so-called hardpan.

The following tests indicate the character of the clay :---

Clay fine-grained, 96 per cent passing through a 200 mesh sieve. It worked up with 25.6 per cent water to a ve v smooth and plastic mass, whose air shrinkage was 7.2 per cent, and average tensile strength 145 pounds per square inch.

71

ard at

d clay, nkage,

sieve, 1; air

·.

l until I hard

Pleis-

eneral er, its o sur-

en de-

Cone.	Fire Shrinkage.	Absorption.	Colour.
010 05 03	% 2 2 5 6 Fused.	% 11:36 6:43 2:96	Red. Red. Red brown

The wet-moulded bricklets behaved as follows in burning :-

The clay gives a good body and colour at coue 010, which it holds up to 03. A good dry-press bricklet, with 6.43 per cent absorption was obtained at 03.

This makes a good common brick at 010, and could also be used for drain tile.

Middleton.—The town lies on a flat sand-plain, which is underlain by a laminated, at times silty clay, known to be from 5 to 10 feet in thickness in the brick-yard pit, but said to be over 100 feet thick in some of the well borings around town. The material is probably an estuarine clay, deposited in a basin in the stony glacial clay. The latter is found in the field to the west of the brick-yard, and the same material is found underlying the stratified brick elay at the yard, at a depth in places of not more than 6 feet.

The qualities of the brick clay are given below, these determinations being made on a sample cut from the top to the botton: of the working face.

The addition of 21 per cent of water to the dry clay gave a very plastic mass, with an air sbrinkage of 7 per cent.

At cone 010 the fire shrinkage is 0.3 per cent, absorption 21.36, and colour red.

At cone 03 the fire shrinkage is 2 per cent, absorption 13.31 per cent, and colour the same.

A saleable brick is obtained even at cone 010, although the absorption is rather high.

This material makes an excellent common brick, while the more plastic smoother portions are also employed for drain tile. The latter can also, without washing, be used for making the cheaper kinds of art pottery and art tiles.

PLADE XXIII



e used

lerlain feet in nick in obably y. The e same ard, at

rminaof the a very

21.36,

31 per

he ab-

more The heaper



Robert Shaw's brick works, Avonport, Nova Scotia.

PEVIE XXIV.



Clay bank, showing laminations, Avonport, Nova Scotia, 8967 p. 72



PLATE XXV.



Plant of Buckler Brick Co., Annapolis Royal, Nova Scotia.

PLATE XXVL.



Clay pit Buckler Brick Co. Annapolis Royal, Nova Scotia

8907-p. 72



Annapolis Royal.—A small area of estuarine elay is being utilized by the Buckler Brick Company, southeast of the town. (Plate XXVI.)

The deposit is elaimed to have a depth of 20 feet, and is underlain by gravel or boulder elay, and covered by 1 to 2 feet of sand, the latter usually sharply separated from the former.

The elay whose properties are given below is less strongly laminated than that at Avonport and Middleton, but appears to be tougher.

The lowest beds in the bank evidently contain an appreciable quantity of soluble salts, for they whitewash badly if it is used.

The elay deposit does not appear to rise much more than 30 feet above the shore line of Annapolis bay.

Tests on the Buckler elay gave an air shrinkage of 7.2 per cent. At cone 010 it had shrunk 1.3 per cent, and absorbed 13.41 per cent. At cone 03 the fire shrinkage was 5.3 per cent, and absorption 5.85 per cent. It burns to a good red colour and body at 010, but does not become steel hard until cone 03. The elay is adapted to the manufacture of common brick, and it is probable that the smoother and more plastic portions of it could be used for making drain tile, and common red earthenware.

Yarmouth.—We were informed that a pottery was at one time in operation at this locality, but were unable to find any trace of it, and the rumour probably had no foundation. Indeed, aside from bare rock, the only surface formation is boulder drift.

#### zoic.

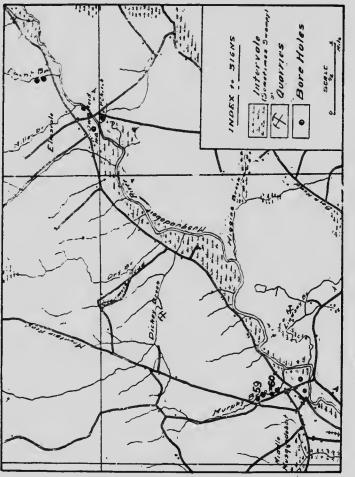
# CLAYS IN MUSQUODOBOIT VALLEY AT SHUBENACADIE.

A most remarkable elay, and one of undetermined age, is that found in the Musquodoboit valley, and at Shubenssadie. The material is a highly plastic elay, of dark grey, white, or mottled red and white colour, lying beneath glacial drift, and resting probably on bed-rock.

Scattered lumps of lignite were found in the elay at both localities, and it is hoped that the age of these can be determined.

It is exceedingly difficult to ... ine the exact area underlain by this deposit, owing to the heavy mantle of glacial drift overlying this region, but the fact that the material is found at several points, extending over a distance of seven miles, indicates its probable extent,

unless some of the masses have been pushed along with the drift. Borings could, of course, only be made at those points where the drift cover was thin, or absent.



The following description of the deposit, and the sections obtained by borings, are mainly by Mr. Keele.

Musquodoboit Valley.—The valley of the Musquodoboit river is a broad besin-like depression, bordered by rather high even-topped

ft.

he

Fue. 14.—Map of a portion of the valley of the Musquodoboit river

d

3

d

ridges with gentle side slopes. The valley is floored with glacial drift, which overlies unconsolidated sediments of unknown depth, and is here referred to as the 'underclay.' The river at present flows with a meandering course, in a wide trench cut through the glacial drift, and at some points has sunk its bed below the surface of the underclay.

The intervale, or flood-plain of the river, averages less than half a mile in width, and is generally fertile meadow land.

The underclay outcrops at a few points along the banks of the river at the village of Middle Musquodoboit and for several miles above, and cn Murphy brook, and Paint brook, two small streams entering from the north.

By reason of its bright colours and high plasticity, the underelay has attracted the attention of the inhabitants along the valley for many years. Samples of the clay have been taken out at various times for the purpose of testing its quality, but no definite result as to its uses, or concerning the character of the deposit, has been hitherto available.

A small portion of this deposit was examined in 1900 by Mr. F. H. Mason, of Halifax, his operations being confined to a part of Murphy brook at Middle Musquodoboit. The results of his investigation were given in a paper read before the Nova Scotia Mining Institute, in 1901. He was in scarch of a highly refractory material to use in the manufacture of firebrick, and did not test the clay for any other purpose.

The underclay was laid down previous to the glaciation of the region and consequently has suffered much from erosion during that period. The glacial drift—principally a stiff boulder elay—covers the underclay for the most part with a thick mantle. The matrix of the boulder clay contains a fairly large proportion of the underelay thoroughly mixed with ordinary glacial clay, but occasional large patches of the underclay were floated off and incorporated in the drift. The underclay is rarely seen, as, owing to its highly plastie nature, it flows easily, when exposed by river erosion to a vertical face, thereby causing the collapse of the overlying drift, which effectually buries it again.

The limited number of borings made revealed the fact that there is not a mass of pure high grade clay, such as is generally alleged in the neighbourhood, but that the occurrence is a stratified

deposit made up of alternating beds of clays, silts, and sands, with occasional layers of lignite, and some concretionary iron pyrite.

The sections obtained show considerable variation in the sequence and thickness of the beds, even within short distances, which would indicate that the deposit is irregular in its horizontal, as well as in its vertical distribution.

The prevailing colour of the clay is mottled grey and red: this grades into beds of a solid grey eolour, either dark or light shades, and is generally considered the most desirable portion of the deposit; or into beds of a solid red colour, which contain too high a percentage of iron, and are, therefore, undesirable. On a short exposure to weathering all the colours bleach considerably, the dark or leadcoloured elay becomes light grey, the light grey becomes white, and the red a salmon colour.

The materials composing the clays are, as a rule, in an exceedingly finely divided state.

The character of the deposit would indicate that the sediments composing it were laid down during the occupation of the valley by a shallow body of still water, possibly an arm of the sea. The clays may have been transported for long distances, probably from the granite areas eastward of the headwaters of the present river, which were then highlands and subject to decomposition and erosion. During periods of flood, sands, silts, and floodwood were washed in from the surrounding hills and carried out to various distances from the shores, and deposited as impurities with the transported elays. Most of the iron oxide distributed through the beds was probably derived from the ferruginous slates, which form the bed-rock of the ridge bordering the valley to the north.

Borings were attempted at a number of points in the vicinity of Elmsvale, but owing to the bouldery character of the glacial overburden, and the short time devoted to the investigation, very few of the boreholes succeeded in reaching the underclay.

The best section in this locality was obtained at Paint brook, where this stream has worn down to the underclay. Here a considerable body of plastic elay, with only a very slight proportion of sund, was revealed by the borings. Unfortunately this elay earries more iron than was found at any other locality, the upper beds having a solid bright red colour. This portion of the deposit has been used to some extent as a paint for barns and outbuildings in the

valley. The elay here, as well as in all the borings published, is of unknown depth, the holes going to the depth limited by the apparatus used, but in most eases they were earried only far enough to prove a workable deposit. The clay has been exposed for years on the river bank about half a mile above Paint brook, where the river swings close against the road. A good deal of clay was taken from this point, but operations were stopped on account of the sliding of the overburden, and eaving of the roadway. This outerop is now completely concealed.

No elay is reported to have been seen in the valley above this point, and no borings were made above Paint brook by the writer.

On the south bank of the river, about a quarter of a mile above the bridge, there is a good exposure of the elay, seen best at low water. The south bank rises rather steeply, and the overburden here is very thi  $\dot{x}$ , being from 20 to 40 feet.

A number of years ago a boring was made for coal at this point, and a depth of 205 feet was reached, which was said to be all in clay. Mr. Millen, who assisted at the drill, informed the writer that at a depth of 65 feet they went through a bed of black elay, which was about 10 feet thick; and at 138 feet deep a similar bed, carrying float coal, and 15 or 20 feet thick, was pierced.

#### BORINGS FOR CLAY NEAR ELMSVALE.

On property of Norman Deal, west bank of Paint brook-

	Ft.	Ins.
Soil	1	0
Bright red clay	8	0
Mottled red and grey clay	3	0
Grey sand	1	0
Mottled red and grey clay	8	0
Coarse dark red sand	- 0	6
Mottled red and grey clay	3	6
	25	0
Paint brook-75 feet higher up stream-		
	Ft.	Ins.
Soil and gravel.	3	6
Mottled red and grey clay	4	6
Light grey clay.	25	0
Mottled grey and red clay	5	0
Dark grey clay	1	6
Mottled red and grey clay	1	6
	18	0

### with

124

ould is in

this ades, osit; centre to leadand

# ngly

ents y by clays the hich Durrom the fost ived idge

y of verv of

ook,

On

coni of ries iaveen the

On road near Presbyterian church, patch of clay exposed on roadside-

	Ft.	Ins.
Light grey elay	1	-11
Coarse brown sand	4	0
Coarse brown sand Light grey clay	0	6
Yellow sandy clay	0	6
Mottled red and grev clay	3	0
Red and grey stratified sand with some thin layers of clay.	6	0
Mottled red and grey clay	1	0
Light grey sand	3	0
	19	0
field on intervale, property of D. W. B. Reid, about 500 feet we	it of	church-
	Ft.	Ins.
Will and glacial glay with pubbles	11	0

Loose pebbles from side of horehole jammed the auger and prevented further boring at this point.

A small quantity of the underclay has been mined and sent abroad from Murphy brook at Middle Musquodoboit, where the clay may be seen at two or three places in the brook.

The sections here show a rather good body and quality of clay on the lower portion of the brook, near Mr. G. T. Reid's house, the clay being at least 17 to 20 feet thick, beginning at the surface, and containing no sandy partings. At a short distance from the edge of the creck in this vicinity, the overburden becomes heavy, particularly on the cast side, where there is a gravel terrace about 20 feet high.

Although good beds of clay were found in the upper portion of the brook, they were of no great thickness; and being interstratified with sand and silt could scarcely be economically worked, as far as the area examined is concerned.

A boring made almost at water level on the bank of the river, about one-eighth of a mile above Murphy brook, and situated on Mr. Wm. McCurdy's property, showed at least 23 feet of elay and silt. This section, taken in conjunction with that obtained at the higher elevation on Murphy brook, would give a thickness of *et* least 50 feet of underelay, on the assumption that the beds are first lying, which they appear to be.

#### BORINGS IN CLAY AT MIDDLE MUSQUODOBOIT.

Borehole No. 1-Murphy brook, about 225 feet above G. T. Reid's house (ciay exposed in bed of brook)-

		Ins.
Grey clay, with some mottled red and grey bods	17	0
Silty clay Mottled red and grey clay	·· 4	0
Mothed red and grey clay	·· _	
	22	0

78

In f

۹,

Borehole No. 2-Murphy brook, about 400 feet above No. 1 (clay exposed at edge of brook) --

	F t.	Ins.
Mottled red and grey clay	20	11
Dark grey clay, sand and lignite	1	6
Dark grey clay	2	0
Mottled red and grey clay	1	6
	25	0

Borehole No. 3 – Murphy brook, on west bank, 30 feet from brook, about 250 feet above No. 2 –

	Ft.	Ins.
Soil	1	0
Mottled red and grey clay	1	0
Glacial clay	5	0
Dark grey clay	1	63
Red and grey mottled clay	1	0
Light grey clay	2	0
Ked and grey mottled clay	1	0
Grey mandy clay	1	0
Red sand	1	0
White sand-water	2	a
	16	0
Borehole No. 4 - Murphy brook, about 250 feet above No. 3 (clay ex	posed	l on bank)
	Ft.	Ins.
Light grey clay	3	t,
Mottled red and grey clay	2	0
" silty clay	4	0
Yellow, white, and grey stratified sands	9	0
	18	0

		. 1ns.
Mottled white and red clay	1	0
Grey clay	- 3 -	0
Mottled red and grey clay	8	0
Red and grey silty clay,	3	0
Grey clay	- 4	(1
Brown and grey silty clay	3	0
Grey and mottled clay.	1	0
	23	0

Borehole No. 6-On William Sedgewick's property at edge of terrace, 20 feet above river level-

	Ft.	Ins.
Red clay	2	0
Light grey clay and silt	2	0
Brownish clay	2	0
" silt	1	0
Red sandy clay	0	6
Reddish sand	0	6
Light brown silt	1	0
Dark grey sand with lignite	Ū	G
" clay	4	6
" sand with lignite	ĩ	0
White clay	2	0
Reddish sand	ī	Ő
Mottled red and grey clay	ī	6
White sand	ō	G
Mottled red and grey silty clay	2	0
	9.1	0

ther

-

the

elay

the and of arly of fied r as

ver, on and the et flot

osed

-79

Some of the borings made by Mr. Mason, on Murphy brook, resulted as follows: The first borehole showed 4'-6" of white clay, then 2 feet of micaceous sand, in which occurred fair sized pieces of iron pyrites, then 11'-6" of mottled clay. The next hole, some 600 feet higher up stream, gave 6 feet of white clay, followed by 12 feet of mottled clay. Another hole, 100 feet away from the last, gave 1 foot white, 7 feet mottled, then 17 feet of white, and another hole gave 7 feet of surface alluvium, and 22 feet of white clay. Several other boreholes were put down and some shafts sunk, but the details were not given. Ho states that there is undoubtedly a large body of clay at this point, but the general results are disappointing, as the clay contains too much iron to be of any use as a fireclay. Mr. Mason had some of the clay made up into bricks, containing 25 per cent of silica sand. These were subjected to the heat of the bla-t furnace, with the result that they were cut up in 24 hours.

The deposit is unquestionably an extensive one, probably covering several squaro miles in superficial area. A complete vertical section would be extremely interesting, from a scientific point of view at any rate, but it is unlikely that clay prospectors will bore so deeply.

In prospecting for workable deposits of this clay it is advisable to make several borings in order to locato 'he best material and the amount of covering upon it. The surface of the ground forms no clue to the depth of which the underclay will be found, as the upper surface of the underclay is undulating, owing to uneven glacial scouring, and at some places comes quite close to the surface, while at other places it may be too deeply buried to be economically worked.

Owing to the shifting character of the sediments the individual beds are often of very slight lateral extent, so that a good bed of clay suitable for some of the better grades of pottery ware may be found to pinch out, or become too sandy, or carry too much iron within narrow limits.

The plasticity of the elay is generally good, even the silty beds possess fair plasticity, and as the shrinkage of the latter is less than in the purer beds, they may be manufactured into the higher grades of structural naterial, such as pressed brick and floor tiles.

Along the strip of intervale, and generally close to the river, are some large patches of very stiff and very adhesive clay of light grey or bluish colour. The searcher for clay is likely to be referred to these localities by the inhabitants, but they are of no importance,

0

being usually about a foot in thickness, and representing sediment deposited in time of flood.

The only means of transportation in the region is by wagon. The road followed in going to market, from Middle Musquodoboit leads to Shubenaeadie on the Intercolonial railway, a distance of about eighteen miles. This road traverses an undulating, well wooded, but otherwise rather barren country, and is poorly maintained.

The physical tests of the clay, and chemical composition, are given below.

The red and grey mottled elay is from outerop on Murphy brook, at borehole No. 2.

This is a very fine-grained clay, as 91.6 per cent passed through a 200 mesh sieve. It worked up with 50.8 per cent water to a very smooth plastic mass, the air shrinkage of which was 6.5 per cent, and average tensile strength 68 pounds per square inch. The elay showed a tendency to warp in air drying.

#### WET-MOULDED BRICKLETS.

Cone.	Fire Shrinkage.	Absorption.	Colour.
	%	<b>5</b> / /3	
010	0.1	21.68	Salmon pink.
05	2.6	18:29	Light salmon pink
03	6	12:96	0 H
1	6.3	7:00	Pink.
•	6.3	5 41	Pink.
:	7.3	3.66	Red.
9	9	0.29	Red brown.

The bricklets had a good body at 05, and were steel hard at 03. They preserved their form at 9, but the shrinkage was rather high.

The clay gave a good dry press body at cone 03.

Another sample represents the light grey elay from the opening farthest up Murphy brook.

This was also very smooth and plastie, and 99 per cent of it passed through a 200 mesh sieve.

The clay had an air shrinkage of 6.8 per cent, and an average tensile strength of 81 pounds per square inch.

8907-6

rook, clay, ieces some y 12 gave hole ceral tuils y of the Mr. per olast

ring tion any

able

the no oper ceial hile ked. lual l of be iron

oeds han ides

are rey to nce,

It behaved as follows in burning :-

WET-MOULDED BRICKLETS.

Cone.	Fire Shrinkage.	Absorption.	Colour.
annan a san a san an an an	%	%	
010	0.4	19.3	White.
05	23	16.71	**
03	6.0 )	15.92	1. 14
	6.0	7:41	
4	7 0	7.71	Cream,
3	7 3	4:89	
1	8.0	4.34	

The bricklets were somewhat soft at cone 010, and fairly hard at (05), but did not become steel hard until cone 1, at which cone the body is very dense, like that of a stoneware clay. The colour did not deepen until cone 0. The clay fuses at cone 27. It may, therefore, be classed as a No. 2 fireclay, and could be used in the manufacture of stoneware, face brick, or terra-cotta. It burns rather dense for a firebrick, and if used for making these, some grog would have to be added.

The following chemical analysis of this clay was made by M. F. Connor, of the Laboratory of the Mines Branch:--

Alumina	53	÷	• •	•	•	• •	•	٠	•	• •	•	•	•	• •	•	•	• •	•	•	• •		•	• •	•	• •	,	•	•	• •		•	•	• •	•			•			28	
erric ox	10		• •	• •	•	• •	• •	٠	٠	• •	•			•	• •	٠				• •			• •	• •	•		•								ι.					1	- 1
itanic o	XI	d	۹.														• •																							2	12
<b>Lagnesia</b>																												Ì												0	• 6
														١,					j.		ľ								•						1	•	•			ň	٠ŝ
oda											·	•	•						·		1	•			•	•••		•	•	• •	•				1	1	1			ň	J
otash	•••	•	•••	•	•	•••	•	•	•	• •	'		•	• •		•	• •	••	1	• •		•	•••		• •		•	•	•	• •	•	•	• •	• •	11		•	• •	•	Y	
17.4	• •	•	•	•	•	• •	٠	•	•	• •	٠	•	• •	• •	٠	٠	• •	•	• •	•	*	•			• •	• •	٠	•	• •	• •	٠	• •	• •	•	٠		•	• •		1	. 6
Vater	•	÷		•	٠				٠	• •	٠	٠	٠	•		٠		•	÷	• •	•	*	• •	•	•			•	•	• •			• •		ι.			*		9	1

82

### ANALYSIS OF CLAYS FROM MURPHY BROOK.

Analyses of the borings were made by cutting V shaped pieces out of each section of the core, giving the following results:--

	Average sample white clay from 18 ft. bore-hole,	Average sample mottled clay from 15 ft. bore-hole,	Floated mottled clay.	Floated white clay.
Silica.	53-20	63 91	52.10	53 00
Alumina	30 25	18 60	20100	32.10
Dxide of iron	1.73	5.75	3:20	t-70
Lime	nil	trace		nil
Magnesia. Alkalies.	trace 1:33	trace		trace
and On ignition.	12.00	10:30	12.10	0.97
litanic oxide.	1:47		12 10	12:20

"Not determined.

Shubenacadie.—A light grey coloured plastic clay is exposed beside the Intercolonial Railway tracks, about three-quarters of a mile south of Shubenacadie station.

Small quantities of this clay were mined several years ago and shipped to the Enfield pottery, where a coarse stoneware was manufactured from it.

Lately, an effort was made to place the elay again on the market, and a shaft was sunk by Mr. E. Thompson on his property adjoining the railway track, and not far from the original exposure. This shaft is about 30 feet deep, and penetrates marine and boulder clay for 20 feet, and grey clay for a depth of 10 feet. About 7 feet of clay is exposed in the face of three short drifts leading from the shaft. A boring made by the auger in the bottom of this shaft showed an additional depth of 16 feet of grey clay of a rather silty character. Furt' or boring in the shaft was stopped by the auger striking a stone which could not be penetrated, but whether a boulder or bed-rock is unknown.

A number of borings were made at various points around the village of Shubenacadie. The most of these borings did not reach the grey clay on account of the bouldery nature of the overburden. From the evidence obtained, and the information given by well borers, it appears quite probable that the greater part of the ground occupied by the village of Shubenacadie is underlain by this clay.

rd at e the r did hereufacdense have

**I.** F.

<sup>&</sup>lt;sup>1</sup> Analysis by Mr. F. H. Mason. 8907-61

The grey clay was deposited previous to the glaciation of the region. and has suffered much from ice erosion, so that its upper surface is very uneven; consequently the depths at which it may be struck below the ground will be very irregular, even where the present sur-



F16. 15.—Map of Shubenacadie, showing location of shaft in fireclay.

face is fairly level. For example, while the elay lies at a depth of 20 feet below the ground in the shaft, at a point about 350 feet north of this, in Ettars field, the elay eomes almost to the surface. At 150 feet farther north the boring did not reveal the elay at 10 feet deep.

The boring in Ettars field revealed the following section :--

# BORING IN J. A. ETTAR'S FIELD.

			0 We # \$100e
Soil			0 6
Grey clay with silt and sand layers			4 6
Grey clay.	••	• •	3 0
Black clay with lignite	••	•	0 6
Grey clay	•••	••	0 0
Black clay with lignite	•••	••	3 0
Grey sandy clay	•••		2 0
Compact grey sand (not penetrated)	• •	•••	
		-	
			19 0

is ick ur-



Prescott's Pottery, between Elmsdale and Enfield, Nova Scotia.

PLATE XXVIII.

PLATE XXVII.



General view of Miller's brickyard, Elmsdale, Nova Scotia.  $8907{-}\mathrm{p},\,84$ 

of rth 150 ep.



#### BORING NEAR KILPATRICK SIDING.

	Ft.	Ins.
Soil	. 1	0
Grev sandy clay with lignite.	6	- 0
Black clay with lignite and sandy partings	. 3	0
Coarse grey sand (not penetrated)	. 4	0
		-
	14	1 11

#### BORING ON MR. DEWIS' PROPERTY.

	Ft. 1	
Drift (principally glacial clay containing pebbles)	9	6
Light grey clay	Ð	0
Sandy clay	1	6
Compact sand (not penetrated)	~	-
		-
	16	0

JN PROPERTY OF MR. M. ANTHONY.

Ft. Ins.

Drift (principally pebbly glacial clay)	10	0
Drift (principally pebbly glacial clay) Light grey clay (not penetrated, owing to pebbles in overlying drift which jammed the auger)		•
drift which jammed the auger)	1	U

.

A partial test of the dark clay from the shaft at Shubenacadie, shows it to be a very smooth, plastic clay, that works up with 24 per cent water. Its air shrinkage is 7 per cent. It burns white up to cone 1, and its fire shrinkage at cone 010 and 1 is 0 and 5.4 per cent, while the absorption at these two cones is 20.19 and 10.17 per cent respectively. It is steel hard at cone 1.

A small sample of light clay from the shaft was also tested, with the following results.

Like the preceding, this is a very smooth and plastic clay, the air shrinkage of which is 5.8 per cent. In burning it behaved as follows:--

Cone.	Fire Shrinkage.	Absorption.	Colour
	%	%	
010	-0.6	14:23	White.
05	0.6	13.46	1 11
03	2	11.00	10
1	2	10.74	99
3	2 1	10.64	
5	2	10.64	Cream white.

WET-MOULDED BRICKLETS.

The clay is nearly steel hard at cone 03. It does not burn dense enough for stoneware, but tests made on a larger sample show that it is sufficiently refractory for firebrick, and could be used for pressed brick, and terra-cotta.

The shaft shows at least 7 feet of clay, mostly of light colour, with layers and wedges of the dark clay.

Near the floor of the drifts the clay is sandy, and contains pyrite concretions which have formed around the sand.

The Intercolonial Coal Company had a number of borings made in the lot in which the shaft is sunk. Most of these were bored under rising ground, where the drift overburden increases, so that only red gravelly clay was encountered. No borings were made on the north side of the ridge. A laminated clay, evidently of estuarine origin, overlies the glacial material in the holes indicated.

# FIRECLAY FROM SHUBENACADIE.

The tests were made on a sample taken from a carload lot dug out of the shaft near Shubcnacadie.

The clay, of which 74 per cent passed through a 200 mesh sieve, worked up with 22 per cent of water to a very plastic mass, the air shrinkage of which was 6.3 per cent. The average tensile strength was 110 pounds per square inch.

Cone.	Fire Shrinkage.	Absorption.	Colour
	%	%	
010	0.0	14.9	White.
05 03	0.6	13 9 12 05	**
1	2.0	9.95	Cream.
}		9.1	Buff.
9	3·0 4·0	910 4141	Sunta al a
30	Fused.	4 41	Spotted buff.

In burning it behaved as follows :---

The clay is not very hard at cone 010, but gives a good body at cone 03. The fire shrinkage is low, and it is somewhat dense-burning. It could be used for firebrick, provided some grog was added. The material could, I believe, also be employed in the manufacture of pressed brick, terra-cotta, and stove linings.

Analysis of clay from shaft at Shubenacadie, by M. F. Conner, of the Laboratory of the Mines Branch:-

Silica																																							4	•	3
Alumina								•				•																										1	7	3	0
Ferric oxide																																							1	• 1	ī.
Titanic oxid	e			•	• •		•																																1	0	4
Magnesia	• •	• •	•	•	• •	•	•	• •	•	•	•	• •	• •	•	•	• •	• •	•	•	• •	• •	• •	•	•	• •	•	•	•		•		•	•			•	•		0	1	15
Lime		• •	•	1	• •	•••	•	•	• •	•	٠	•	•	•	•	•	•	•	٠	•	•	• •	÷	,	• •	• •	•	•		•	•	•			•	•	•		0	3	N
Potash	••	• •	•	1	• •	•••	•	• •	•••	•	•	• •		•	•	•	• •	•	•	• •	• •	• •	•	•	• •	•	•	•	• •	• •	•	•	•	• •	•	•	•		U A	0	3
Water			Ċ			•	• •			:	•				• •	•			•	•••			•	•		•	•	•		ľ	1	•	• •	•	•	•	•		4	07	
						Ĩ		-			Ĩ	Ī	•	Ĭ	Ĭ				·	ľ				•			`		•	•	•	•		•	•	•	۰.		_	_	
																																					1	10	Q,	2	5

### AGE OF THE SHUBENACADIE FIRECLAYS.

It required only a hasty examination to convince us that the fireclay found near Shubenacadie, and in the Musquodoboit valley, was quite different from any other found in Nova Scotia. It is evidently of pre-glacial age, because it underlies the drift. Its lithological character is so unique as to reasonably preclude its belonging to any of the geological formations of pre-Pleistocene age hitherto recognized in the Province. It bears a striking similarity to the lower Cretaceous clays found in New Jersey, and like them contains lignite. No other organic remains were found in the clay, and for the present the determination of its age must rest on the identification of the wood of the lignite, if this i \_\_\_\_\_le. For these reasons the clay is tentatively classed as Mcsozoic.

ense that ssed

lour,

rite

nade orcd that on rine

dug

evc, air Igth

ng. The of  $87^{-}$ 

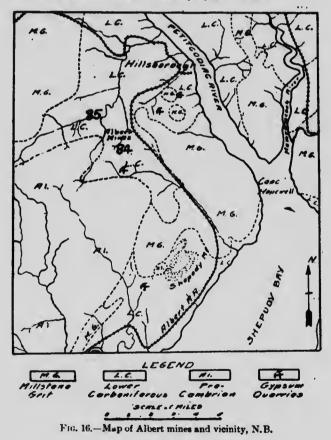
# CHAPTER III.

# NEW BRUNSWICK.

# Lower Carboniferous.

As most of the field season was spent in Nova Scotia, little time remained for investigation in New Brunswick. Several areas were, however, visited, and some preliminary notes regarding them are here presented, the localities being grouped according to the geological age of the clay or shale formations which they contain.

The field data were collected mainly by Mr. Keele.



Weldon Creek, near Albert Mines.—This shale is of very sandy character, and not highly plastic. It worked up with 19.8 per cent of water, and had an air shrinkage of 5.6 per cent. The average tensile strength was 74 pounds per square inch.

At cone 010 the fire shrinkage was 1 per cent, abso. tion 13.14 per cent, colour red.

At cone 05 the fire shrinkage was 1.3 per cent, absorption 11.22 per cent, colour dark rcd.

At cone 03 the fire shrinkage remained the same, with little difference in the absorption and colour.

The shale makes a good common brick.

Shale from Frederick Brook.—This material is a somewhat hard shale when fresh, but weathers down to a fairly soft mass. The sample worked up with 21.2 per cent of water to a somewhat gritty, though plastic mass, of which the air shrinkage was 6.2 per cent, and average tensile strength 137 pounds per square inch.

In burning it behaved as follows :--

#### WET-MOULDED BRICKLETS.

Cone.	Fire Shrinkage.	Absorption.	Colour.
(10 05 03 1 3	% 0·3 0·6 1 5·3 Fused.	% 13·00 14·55 13·37 7 32	Red. " " brown.

The shale burned to a good colour, had a fair ring at 010, and became steel hard at cone 03. It would make either common  $\alpha_1$ pressed brick, but must be fired slowly, on a rount of the carbon it contains.

Chipman, Queens County.—About one mile east of Chipman a weathered shale is found in the cut of the Grand Trunk Pacific railway. The deposit, as exposed, shows a thickness of not less than 5 feet, and in the cut is capped by 8 to 14 feet of sandstone, but the same shale, covered by a thin soil layer, is found near the station.

time were, here al age

The material was not tested in any great detail, as it appeared adapted for little else than common brick manufacture.

It was fairly plastic, but somewhat gritty, and had an air shrinkage of 5.2 per cent. At cone 010 it burned to a dark buff body, with under 1 per cent fire shrinkage, and 12.52 per cent absorption.

At cone 03 its colour was red, fire shrinkage 5.7 per cent, and absorption 4.14 per cent. It could be used for common brick making, and possibly dry-press brick.

Red shales, of plastic character, are found about 11 miles west of Chipman, in the railway cut. They are very similar to red shales of the same age found near Albert Mines, Albert county, N.B.

Dorchester.—The only favourable shale exposures in this region were at a point about four miles from the town. This about 1½ miles out the road to the right of the court house, and in a shallow valley to the right of the road, near some sandstone quarries. The shales arc similar to those found at Pugwash, but less weathered. They are also of lower Carboniferous age. The outcrops are small, but th. 3 may be an abundance of the material. Two samples represent, in part, their characters. One is from the west side of the brook, and the other is from the east side. The two samples were submitted to a few tests, and show a curious similarity. Both samples are quite gritty, but still work up to a fairly plastic mass. Tests of these are given in the table, Appendix I.

#### Coal Measures.

Grand Lake district.—The most important Carboniferous clays and shales are those found in the Grand Lake coal mining district, twenty-five miles east of Fredericton. The coal mines are located on the northern side of Grand lake, the localities at which coal is mined for shipping being on the Castle river and Salmon bay. The Grand Trunk Pacific railway traverses the area, the principal station in this district being at Chipman, on the Salmon river.

The coal seams where mined are found at depths varying from a few feet to 60 feet below the surface, the shallower seams being mined by open pits, and the deeper lying ones by drifts or shafts.

The main coal seam, which is about 30 inches thick, is overlain by 8 to 10 feet of hard grey shale, and underlain by 4 or 5 feet of rather soft elayey shale. The beds are nearly horizontal. Much

of the ten shale is removed in mining, while the shale floor is generally left.

The descriptions of the samples collected from the Coal Measures in the Grand Lake district follow.

Salmon Bay, N.B.—This material is a shale underlying the coal in the mines of the Canadian Coal Corporation, at Salmon bay. It is quite gritty, not very plastic, and required only 15 per cent water to work it up. The air shrinkage was 4.8 per cent, and the average tonsile strength less than 25 pounds per square inch.

In burning it behaved as follows:---

red

ık٠

ith

nd

ıg,

of

of

on les ley les ire in nd to

ite

ire

ys

ct,

ed is

he on

m ng

in of ch

Cone,	Fire Shrinkage.	Absorption.	Colour.
	%	%	
010	0.0	10.20	Buff.
03 03	2.6	4.60	Red.
	2.3	2 05	Brown.

The clay has a good ring even at cone 010, and burns steel hard at cone 05. It is probably only of value for brick manufacture, but unless used to make dry-press face brick would hardly be worth extracting.

The shale over the coal at the Canadian Coal Corporation's mine is also very gritty, but much moro plastic than the under clay. It worked up with 16 per cent of water to a mass whose air shrinkage was 4.7 per cent; the averago tensile strength was 62.5 pounds per square inch.

In burning it behaved as follows:-

Cone.	Fire Shrinkage.	Absorption.	Colour
010 05 08	% 0 2	% 12.60 9.19	Dark buff. Light red.
03 1 3	2·3 3·3 3·6	7·78 3·9 2·4	Red. Brown. Red brown.

The shale does not burn to a very bright red colour in the gas kiln, but makes a steel hard body at cone 03. It also made a good dry-press bricklet at the same cone.

Flower Cove, N.B.—One sample represents the weathered outcrop of an under elay collected by Mr. F. W. Sypher.

It is soft, and works up with 26.4 per cent of water to a very smooth, plastic mass, whose air shrinkage was 8.6 per cent. The average tensile strength was 201 pounds per square inch. About 50 per cent of the clay passed through a 200 mesh sieve.

The fire tests yielded the following results:-

Cone.	Fire Shrinkage.	Absorptica.	Colour.
	0/	%	
010	0.8	15.91	Cream.
05	1.3	14.60	Pink.
03	1.0	12.69	Cream pink.
	5	8.87	64
	7.7	0.26	Grey.

The clay burned steel hard at cone 1, and gave a nice cream colour, even when moulded dry-press.

The unweathered part of the deposit was somewhat hard, but, when crushed, worked up with 21 per cent of water to a very plastic but somewhat gritty mass whose air shrinkage was 8.2 per cent. The average tensile strength was 252 pounds per square inch.

The following results were obtained in burning the samplas:

Cone.	Fire Shrinkage.	Absorption.	Colou
<u></u>	%	%	_
010	0.3	12.37	Whitish.
05	1.6	11.97	Cream.
03	2	11.06	16
1	2.6	8.09	
5	4:33	5.60	Speckled buff.

A dry-press brick burned at 03 was buff coloured, with 14.41 per cent absorption. The shale bricklets were nearly steel hard at cone 05, and thorough, so at 03. A brick with a good ring was, how-

ever, obtained at cone 010. The clay burns to a fine-looking body, and should be of use for making buff face brick. It could also be employed in a terra-cotta body, and probably for making boiler setting brick.

The Barnes coal mine is situated near Minto, the present terminus of the New Brunswick Central railway. Great quantities of shale suitable for brick making are taken out with the coal. These shales, especially that which overlies the coal, are hard when first taken from the mine, but on being exposed to the weather on the waste dumps they slack down into a plastic mass.

Small samples of these shales were taken and submitted to a few physical tests, the results being as follows:---

The shale overlying the coal seam, when ground and passed through a 20 mesh sieve, formed a gritty but somewhat plastic mass, with an air shrinkage of 4.6 per cent.

Fire Shrinkage.	Absorption.	Colour.
%	%	
0.0	11:00	Light red. Red.
	1.30	Dark red. Chocolate.
	%	%         %           0:0         11:00           4:0         5:29           4:7         1:30           4:6         2:30

The shale underlying the coal mixed with 24.2 per cent of water was quite plastic, but somewhat gritty. The air shrinkage was 6.6 per cent.

Cone.	Fire Shrinkage.	Absorption.	Colour.
	%	%	
010	0.12	13:27	Pink.
03 1	4.00 5.00	7·38 0·75	Red. Dark red.
3	6.00 Viscous,	0.20	Red brown.

Gives good common brick at the lower cones, or good dry-press at cone 1.

gas good

crop

very The at 50

but,

astic cent.

per cone how-

Minto, N.B.—The shule overlying the coal at the Evans mine works up to a mass of rather low plasticity, whose air shrinkage is 3.5 per cent. In burning, the wet-moulded bricklets behaved as follows:—

Cone.	12 - 1 1 1 2 1 Ke	Absorption,	Colour.
		¢., (1)	
010 05		11 5 8 7	Pale red. Red.
		8	Red brown, Red brown,

The body is stee. Jurd at Ph.

The under shale from the one ine gave better results, burning to a handsome buff with fused specks of iron onide, and should be well adapted for the manufacture of pressed brick. The details of the tests are as follows: plasticity fair; average air shrinkage 3.8 per cent.

Cone,	Fire Shrinkage.	Absorption.	Colour.
	%	%	
010 05	0.3	15	Buff.
00	1	13 6 10 7	
	1620	10 <sup>.</sup> 0 8 <sup>.</sup> 0	17
,	2:33	10.00	
2	2 66	9140 7114	10

The fused iron specks began to show at cone 1.

Harcourt, N.B.—About two miles southwest of Harcourt a red shale of Carboniferous age outcrops along the Salmon river, and an attempt was made to utilize it for brick manufacture.

This is one of the smoothest shales which we saw in the Maritimc Provinces. It has about 14 feet overburden, and Mr. Van Buskirk, the owner, attempted to work it by underground methods. A small kiln of brieks was built, but they were not burned sufficiently hard.





Beersville, N.B.—Becrsville lies about ten miles southeast of Harcourt, a station on the Intercolonial railway, and is connected with the main road by a switch. It lies in the Coal Measures arca, and the beds outcrop on the slopes of a crescentic hill, formed by a bend in the river.

The coal bed, which is about 16 inches thick, is roofed by a very smooth shale, with some plant remains, and not over 4 to 5 feet thick, as sandstone outcrops that distance above the coal seam. Underlying the coal is a soft, dark bluish-grey shale, which is called fireclay. These two are found in all the drifts which are run in on the seam.

The coal is worked by the Imperial Coal Company.

The over clay, which is the harder of the two, is not highly plastic, and works up with 16.5 per cent of water to a mass whose air shrinkage was 4.5 per cent, and average tensile strength when dried 87 pounds per square inch.

At cone 010 its fire shrinkage and absorption were respectively 0 per cent and 10.23 per cent.

At cone 03 they were respectively 6 per cent and 1.6 per cent.

The shale burned to a hard body with a fair ring at cone 010, but was barely hard enough; it became steel hard at cone 05, and at cone 1 was a little beyond vitrification. When moulded dry-press it gave a hard body at cone 03. The clay needs to be slowly burned on account of its carbonaceous character, but could be used for pressed brick. It would, however, have to be worked in conjunction with the coal.

The under clay, when freshly taken from the mine, is not highly plastic, but weathering would no doubt improve its quelity in this respect. In the laboratory it worked up with 20.2 per cent of water to a mass whose air shrinkage was 7 per cent, and average tensile strength 103 pounds per square inch. It gave a fair brick at cone 010, with a fire shrinkage of -2.3 per cent, and absorption of 13.64 per cent, but not very good colour.

At cone 05, the fire shrinkage was 2 per cent, absorption 8.67 per cent, bricklet steel hard, and colour red. It was vitrified at cone 1, and a good dry-pressed brick obtained at cone 03. The shale has to be fired slowly on account of its carbon contents. The material is not a fireclay.

#### Permian.

Red shales interbedded with sandstones of Permian age underlie the region in the vicinity of Sackville. These rocks have a dip of about 20 degrees from the horizontal. The shales weather easily into plastic clay, and their outcrops are marked by depressions between sandstone ridges. The shales could be mined along the outcrops for brickmaking. A small sample of the shale was collected, which showed the following physical properties:—

Quite smooth and plastic when mixed with 22 per cent of water. Air shrinkage 6 per cent, which is probably higher than it would be in actual practice. At cone 010 there was practically no fire shrinkage, and an absorption of 14.7 per cent. The colour of the brick was salmon pink. At cone 03 the brick was steel hard, and of a dark red colour. The fire shrinkage was 7 per cent, and the absorption 1.98 per cent.

#### Pleistocene.

Pleistocene clays, evidently of estuarine character, and bearing a strong structural and physical resemblance to the Nova Scotia clays, are found in the Annapolis and Shubenacadie valleys.

These clays are worked at several localities, including St. John and Fredericton, and make an excellent grade of common brick. Some portions of the deposits are sufficiently smooth and plastic to make drain tile, and common red eathenware.

Fredericton, N.B.—There is a good exposure here of estuarine clay, about 1 mile north of Fredericton. The clay is clearly laminated, (Plate XXXII), yellowish above and bluish below. The total thickness ranges from 18 to 27 feet, and the clay is bottomed by a stony sand. It is evident that both the top and bottom of the clay are uneven. Thus, to the south the clay thins out up the slope, while if followed towards the St. John river, it dips under the floodplain sand deposit, whose thickness, where it is known to overlie clay, is from 6 to 14 feet.


The blue bottom clay outcrops in the river bank at low water. The deposit is evidently extensive, for hlue clay is said to underlie the whole of the city of Fredericton. The clay is classed as a good grade of common brick clay, and has the following characters which are characteristic of the New Brunswick estuarine clays:—





General view of baick works at Louisville, n ar Moneton, New Branswick






Kilns at Ryan's brickyard, Fredericton New Brun-wick

8907-p. 96





8907 p. 96



The material is very plastic and works up with 33.4 per cent of water to a mass whose air shrinkage is 7.8 per cent, and average tensile strength 109 pounds per square inch. In practice the air shrinkage is somewhat less. The material is quite free from sand, as 94 per cent of it passes a 200 mesh sieve. In burning it behaved as follows:--

Cone.	Fire Shrinkage.	Absorption.	Colour.
	%	%	-
010 05 03	0 3.6 10.3 Fused.	22:06 1:69 0	Red. Dark red. Chocolate.

A dry-press bricklet at 03 had 0.91 per cent absorption.

The clay burns to a fair colour and a fair degree of hardness at 010, and is very hard and of deep red colour at cone 05, but at this temperature its shrinkage is too high. It would, however, probably make a good dry-press brick at this last cone.

St. John, N.B.—Several brick yards are in operation around this city, the product being largely consumed locally.

The clays at all the yards are somewhat similar, being evidently remnants of estuarine deposits laid down over this region, at no great elevation above sea-level.

At Lee's yard the material is a tough reddish-brown clay of variable depth; and while the pit does not exceed 5 feet in depth, they have gone down 30 feet in the clay, and found that the lower beds are blue. The lower surface of the deposit must be very uneven, as the underlying glacial drift comes close to the surface in several places. The clay is very tough, with some sandy streaks, but not as strongly laminated as that at Fredericton, N.B.

Moncton.—The brickworks are located at Louisville, (Plate XXX), two miles from Moncton. The material used is a glacial clay, situated almost at tide level, and underlain by till. The maximum depth of the clay is 7 feet. Some clay has also been dug from an embankment adjoining the yard.

8007-7

# CHAPTER IV.

## The Clay-Working Industry.

# NOVA SCOTIA.

Up to the present time the clay deposits of Nova Scotia have been little developed. Common brick are made at Annapolis, Middleton, and Avonport, in the Annapolis Velley region, and at Shubenacadie, and Elmsdale, in the Shubenacadie valley. Other brick plants have been established, and are in operation at Pugwash, New Glasgow, Sylvester, Eden Siding, and Mira river.

In most cases these are operated to supply a somewhat local demand, although the Pugwash and Annapolis bricks are often shipped some distance.

Common earthenware is made from the smoother phases of the estuarine clays, south of Elmsdale, in the Shubenacadie valley. Sewer pipe, flue linings, and drain tile are made from the shales at New Glasgow, and some drain tile are produced at Middleton. Avonport, Annapolis, and Shubenacadie. Most of the common brickyards turn out a few hand re-pressed brick. A hard brick, known in the trade as firebrick, is produced from the Carboniferous shales at Westville, in the Pic<sup>+</sup> u field.

There is room for development in the Nova Scotia industry, but the product resulting from it will have to be marketed mainly outside the Province. For this reason, new plants should be favourably located for the shipment of their product.

There are few pressed brick works between Ontario and Nova Scotia, and this territory should afford a good field.

The estuarine clays of the Shubenacadie and Annapolis valleys could be used for making red pressed brick, while the fireclay at Shubenacadie is available for buff pressed brick.

Much of the smoother clay found in the Annapolis Valley could be employed for stoneware manufacture, and the same is true of the clay overlying the 13 foot scam at Inverness.

Much of the smoother clay found in the Annapolis valley could be used for making cheap art pottery, and terra cotta tiles. The

making of this class of ware would involve the investment of little capital, and the output should find a ready market at the numerous much frequented summer resorts of this beautiful Province.

Large numbers of firebrick are consumed annually by the steel works at Sydney, but these are obtained mainly from Scotland, and the United States. The brick made at Westville have, however, given satisfaction when used as a lining for the ladles, into which the molten steel is poured from the reverberatory furnaces.

e

-

į.,

۶۰ d

e

ŗ.

it

1-

ls

e

ıt

ıt

t-

y

'a

rs at

ld

le

ld

ıe

It is hoped that some attempt will be made to develop the fireclay at Shubenacadic for firebrick manufacture. and that later, when a railway is built up the Musquodoboit valley, the fireclay on Murphy brook, near Middle Musquodoboit. will also be mined for this purpose. The following details may serve to give a better idea of the clay-working industry in Nova Scotia.

Annapolis Royal.-The Buckler Brick Company, located at this town, is engaged in the manufacture of common brick and drain tile.

For making brick, clay enough for moulding 20,000 brick is mixed with four loads of sand, and the whole dumped into the pugmill of the stiff mud machine. The bricks are side cut and show but little lamination. Drying is done on pallet racks, and burning in Dutch kilns. The product is of a good red colour.

Mr. Buckler's father started a small yard on Sawmill creek about 1850, but this is no longer in operation. The present yard was established about 1885, using a double-header plunger machine, made by Norsworthy, of St. Thomas, Ontario. The product now made consists mainly of common brick, which are shipped to different ports on the Nova Scotia coast.

Tests of the brick are given in the following chapter.

Middleton.—A brick-yard, operated by the Middleton Brick Company, is located along the tracks of the Dominion and Atlantic railway on the western edge of the town. The clay is too plastic to be used alone for brick, and sand found underlying the clay is added to reduce the shrinkage.

The clay is tempered in a pugmill and moulded in a stiff mud machine. The bricks are dried on pallets, and burned in scove kilns. In burning, the clay shrinks 10 to 12 inches. in about 32 courses. 8907-71

This is 2 inches more than the kilus settle at Avonport, and 6 to 5 inches more than at Bridgeton.

Some drain tile are also manufactured.

The clay burns to a good red colour, and gives a hard, saleable product. Tests of the brick are given in the following chapter.

A conport.—There are two brick firms in operation at this point, viz.. Robert Shaw, and Jacob Walton. Both yards use the estuarine clay. At the Shaw yard both common brick and drain tile are manufactured, the upper part of the bank being used for the former, and the lower part for the latter, but even the brick clay requires the addition of sand. The common brick are moulded on a steampower soft mud machine, or, if they are to be re-pressed, in a horse-power machine. The yard is also equipped with a stiff mud machine, and formerly some end-cut brick were made on it, but it is now used only for drain tile. Drying is done on pallet racks, and the brick arc burned in scove kilns, set 37 courses high, settling 9 to 10 inches in burning. The tile are fired in a circular downdraft kiln.

The clay burns to a good red colour, but even if a little hardburned tends to develop a greyish brown tinge.

At Walton's yard, which adjoins Shaw's, the method of manufacture is similar, as is also the clay.

These two yards are not the first started in this vicinity, for Elijah Eldekin established one at Wolfville between 1840 and 1850. Later an Englishman made a few bricks at Falmouth. Mr. R. Shaw commenced operations in 1862 at Hantsport, and worked 11 years, until his clay gave out. He then moved to Avonport, where his present yard is located.

A man named Albert Read had, however, before this begun.to make bricks in 1867 on the site of Walton's present yard, but failed, and Walton is really his successor.

Shubenacadie.—James Miller and Sons: t.e works of this Company are located on the Intercolonial railway, about two miles north of Shubenacadie.

The clay deposit, which adjoins the yard, is worked by means of a cutter and scraper, and owing to the toughness and shrinkage of the clay about 10 per cent of sand is added, before it is moulded.

The machinery used consists of rolls, pugmill, and side-cut auger

. 6

ble

nt,

ne

nd

he

/er

/er

nd ily

re

in

rd-

ıu-

fot

50,

aw

rs, his

.to

ed,

m-

rth

of of

ger

machine. The bricks are dried mostly in an open yard, although pallet racks are sometimes used.

Burning is done in scove kilns, set 32 courses high, and giving 10 inches settle. The clay seems capable of burning to a good red colour, wit the harder bricks show a distinct greyish tint. A few are re-pressed in a handpower machine to supply occasional demand.

The sand used in moulding is not screened, and the bricks, therefore, contain numerous pebbles, which cause breakage of the wires, and also cracks in the brick .n drying and burning.

The re-pressing is don only on the soft mud brick.

Samples for testing were taken of the well burned bricks, and also of some that were only moderately burned. The results of these tests will be found in the next chapter.

Elmsdale.—The Elmsdale Brick and Tile Company, Limited. is located on the Intercolonial railway, about 11 miles north of the town.

The clay deposit is a shallow excavation adjoining the yard, and the clay is removed with plows and scrapers. It requires to be mixed with sand before moulding.

The bricks are moulded on a side cut, stiff mud machine. and burned in Dutch kilns.

Steam heated tunnels are employed for drying.

Some drain tile, fireproofing, and conduits are also made. the latter being salt-glazed.

Burning of the hollow ware is done in a circular downdraft kiln.

This yard was started by Lantz and Thompson, about 1900. the product being dry-pressed brick.

A second yard, belonging to the same Company, (Miller and Sous), is located about an eighth of a mile farther up the track. The elay is similar but the methods more primitive, and only common brick are turned out. There is a line of soak pits, in front of which a track is laid. The horse-power soft mud machines are placed on this, and moved along from one soak pit to another. Drying is done in open yards.

Spares Bros.—This yard is located about one mile up the track from the preceding. The clay and method of manufacture are similar.

**Pugwash.**—The only plant located at this locality is that of the Maritime Clay Works. The raw material used is a mellowed shale derived from the Carboniferous Linnestone formation, the aim being to avoid the use of the fresh shale alone. The material is brought from the pit to the works on a nurrow gauge steam road.

At the works it is put first through two pairs of rolls, and then charged into a pugmill for tempering. The moulding is done on a sidecut stiff mud machine, and re-pressed if front brick are demanded. Drying is done in tunnels, and burning in a Haigh continuous kiln.

The maufacture of brieks was started by this firm in 1898. They first tried surface clay from River Philip, near Oxford, there being at that time works near that point, but the elay was found to be unsatisfactory, and did not give good results on a dry-press machine, which was the type then employed. The plant was then moved to Pugwash, and the elay brought there and tried on a stiff mud machine. The shale was adopted later.

Other briek-yards have been in operation in this region in the past, but none are running now. About 50 years ago (1860) a man named Lowden began making hand-moulded briek from surface elsy, at a yard situated just south of the present shale pit. This yard was run by different men for about 20 years. At Wallace Bridge, the Battye Briek Company commenced about 1903, and ran for 3 years. The plant is now idle.

New Glasgow.—Several brick plants are operated in the vicinity of this town, as described below.

The New Glasgow Briek and Tile Company is situated about 11 miles southeast of New Glasgow station, and use a partly weathered Coal Measures shale. As they plow and scrape over a considerable area, it has not been worked to any great depth. There are a few seattered cobbles and pebbles in it, which may be drift material, although they are all of local rock.

The method of operation is somewhat more detailed than would seem necessary. The clay is first pulverized in a dry pan, whence it passes to a pugmill, and from this through rolls. Moulding is done on a small auger machine, and drying in open yards.

The bricks are burned in Dutch kilns with 12 to 13 inches settle. If burned too fast, they naturally develop black cores and swelling, due to the carbonaceous matter and sulphur in the clay. If properly

fired, the clay burns to a hard brick of good red colour. Tests of the brick will be found in the next chapter.

The following determinations were made on the green brick, and one of the burned brick with black core:-

I, green briek; II, outer red portion of burned briek; III, black core of burned briek.

	I	I II	111
FeO FeaO <sub>3</sub> O Sos	0.09 8.34 0.12 None.	9:03 9:96	5 20 0 97 Undet, Very small, None.

The analyses were made by Mr. F. G. Wait, of the chemical laboratory, Mines Branch, Department of Mines, Ottawa.

The black core is due to the high percentage of ferrous iron, eaused by improper burning, as a result of which the ferrou iron was mostly reduced to the ferrous form. Had the moisture and carbon been driven off first, and the brick held at a low red to permit the iron to oxidize, this would not have occurred. As it was, there was an insufficiency of air present, the carbon robbed the ferric oxide of its oxygen, reducing it to the ferrous form. After the earbon was driven off, the heat was raised too rapidly and the pores of the clay closed up so that the iron in the interior of the brick did not get a chance to oxidize again.

George Brooks operates a small common briek-yard, located on the bank of McClellan brook, about 1% miles cast of south of New Glasgow station. The material used at the time of our visit was a somewhat silty elay taken from the bed of McClellan brook, but formerly glacial clay was used. The product is moulded on a soft mud briek machine, and oceasionally re-treated on a hand-power repress. It is dried in open yard and burned in a Dutch kilu.

Dominion Fire Brick and Tile Company.—These works were established in 1901, and lie immediately southeast of the Standard Drain Pipe Works. The material used is a bluish-black shale, which outcrops at the foot of the bluff along McClellan brook.

The exact thickness of this good shale is not known, but it is not more than 3 feet, so far as exposed, and it is covered by about 20 feet

of shale, similar to that worked by Trotter, and this in turn by sandy and coaly shale and drift.

To work this deposit, therefore, it would have to be operated along the face of the bluff, and if worked into the bluff, the overburden would be heavy.

There is no doubt that the bottom shale stands more heat than the overlying shale, and also that worked for the pipe plant. The bottom bed in Brooks' bank also contains fewer concretions.

In considering this, however, it must be remembered that the beds outcropping along the brook level are not all part of the same bed. If the lines of strike given on Poole's map (Can. Geol. Surv. Part M, XIV, No. 833), are correct, and they appear to be, then the lower part of Brooks' shale bank is higher stratigraphically than the shale exposed in the new bank of the Standard Company, and lower than that in the old bank of the same Company.

The plant of the Dominion Fire Brick and Tile Company. which is not a very large one, is situated at the top of the bank, the shale being hoisted up an incline. It is first pulverized in a dry pan, and then, after tempering, moulded in a soft mud machine. Re-pressing is done in a handpower re-press. Mr. Brooks has one circular downdraft kiln. The re-pressed bricks have a granular structure like those made in a dry-press. It is said that the bricks made from the lower clay had been sold for lining ladles. It is also used for making bag-wall bricks for use in the kilns at the pipe works.

Standard Pipe Works.—This plant is a branch of that firm, and of the same name, located at St. Johns, Que. The product consists chiefly of sewer-pipe, but flue linings, hollow blocks, fireproofing, and drain tile are also manufactured.

The firm has a large and well equipped factory.

The material originally used was a red boulder clay, but in recent years a mixture of the shale and boulder clay, and also the shale alone, have been tried. The mixture stands less fire than the shale, but is said to take a better salt-glaze.

In making pipe, they have tried to use shale alone, but this, on account of its carbonaceous character, has to be very slowly fired in order to prevent bloating.

The clay also shows a rather high percentage of soluble salts, and this was at first believed to prevent the formation of a good saltglaze. This difficulty was subsequently found to be due to the ware

not being fired hard enough. The salt-glaze is improved, however, by adding some surface clay to the shale. The siderite concretions may cause fused specks in the ware.

The shrinkage of the sewer pipe mixture is a little over 1 inch per foot, and no pipes of more than 24 inches diameter are made.

The market for the ware is chiefly outside the Province.

Eden Siding.—Miller Brothers have one yard in operation at this locality, the product of the same being common brick, which are made from a mixture of the surface clay, with about 10 per cent sand.

The materials are mixed in a soak pit, and moulded in a horscpower soft mud machine. Drying is done in an open yard, the brick being sprinkled with sand, as it is claimed that this prevents cracking. The air dried brick are burned in scove kilns set 32 courses high.

The product of the yard goes mainly to Sydney, but some brick are also shipped westward along the line of the Intercolonial railway.

Mira River, B.C.—The works of the Mira Brick Company are located on Mira river about four miles from its mouth. The product is made of a mixture of about two-thirds blue clay and onethird sand, but the latter is not screened. A belt conveyer takes the clay from the bank to the works, where it is discharged into the pugmill of the soft mud brick machine. Drying is done on pallet racks, and burning in a seven chamber Haigh continuous kiln. The product goes mainly to Glace Bay and Sydney.

## NEW BRUNSWICK.

Fredericton.-M. Ryan and Son are the only brick manufacturers at this city.

The material used is an estuarine clay somewhat similar to that worked in the Annapolis valley of Nova Scotia.

The clay is moulded in a soft mud machine, without any preliminary pugging, but nevertheless makes a good grade of brick.

The freshly moulded bricks are hacked at once, and air dried in that manner, although at the time of our visit Mr. Ryan contemplated the erection of pallet racks.

Burning is done in a patent double-chambered downdraft kiln, each half having a capacity of 90.000 brick.

The elay settles 12 inches in 31 courses, during the burning. Tests of the briek are given in the next chapter.

St. John.—There are several yards in operation in the immediate vieinity of the city, all engaged ehiefly in the manufacture of common brick.

At Lee's yard the clay, when dug, is thrown into soak pits, and then taken to the machine, where one-third sand is added. Moulding is done on a stiff mud, sidecut machine, and drying on pallet racks.

The bricks are burned in scove kilns, showing 8 inches settle in 38 eourses. Some of the bricks are rc-pressed by hand power, and sold for facing. Tests of the product are given in a later chapter.

The yard of John Lee and Company is located about 11 miles west of the city. on the Little River road. They have a second yard about a quarter of a mile nearer town. The clay and methods employed are similar to those used at the first Lee yard, described before.

B. Mooney and Sons also operate a common brick-yard, located at Fuirville, a suburb of St. John. The brick are moulded by the soft mud process, dried on pallet racks, and burned in scove kilns.

J. W. Foley and Company have the only pottery in operation at St. John, the works being located on the Silver Falls road. The raw material is imported mainly from New Jersey, U.S.A., and the product consists chiefly of butter crocks, teapets, flower pots, and jars.

# CHAPTER V.

#### Tests of Brick.

At all of the yards visited samples of briek were collected. In every case, unless otherwise stated under the tests, an effort was made to collect normally burned samples.

These samples were then sent to Professor A. Maephail, of the Kingston School of Mines, and subjected to crushing, transverse, and absorption tests. The results of these tests, together with a description of the method of testing, are given below.

# METHOD OF TESTING.

The transverse tests were undertaken in general on six brieks. They were tested on the flat, being supported on two circular knifeedge supports at the ends, and loaded in the centre, the load being applied by a steel circular knife-edge. The supports were 7 inches apart in every ease, and were self-adjusting, and hung so as to give a full bearing over the full width of briek. In every case the appearance of the fracture is noted. In the table of transverse tests, the dimensions of the bricks are given under 'Size,' the breaking load at the centre under 'Load,' and the modulus of transverse rupture under 'Mc.'.' calculated by the following formula:—

# $Modulus = \frac{3 \text{ Wl}}{2 \text{ bd}^s}$

Where W is the breaking load in pounds: 1 the length in inches; b the width of briek; and d the depth in inches.

#### CRUSHING TESTS.

For these tests half of each brick broken in the preceding test was prepared by sawing the fractured end by means of a diamond saw to a plane surface. As the capacity of the testing machine used was only 100,000 pounds, and in some cases the crushing strength of the half bricks would be more than this amount, the specimens had to be re-sawed so as to come within the capacity of the machine. The results are given in pounds total load, and also in per square

inch of the specimen. They were crushed on the flat. As the bricks were somewhat irregular in shape, it was necessary to provide some form of cushion between the crushing blocks and the brick itself and a sand cushion was used. A bed of fine dry sand (passing through 40 mesh sieve) one-eighth of an inch thick, was placed upon the lower crushing block of the machine. The brick was placed upon this cushion of sand and another bed of sand was placed upon the top of the brick. The upper crushing block was then lowered so as to just touch the sand on top of the brick, and the sand was struck off by means of a thin steel straight edge so as to leave the surfaces strictly parallel, and then the crushing was proceeded with. The sand cushion in each case was one-eighth inch thick before compression. It is believed that greater uniformity is gained in this way than by any other method.

#### ABSORPTION TESTS.

For this test the half bricks were first thoroughly dried by being kept in a steam-heated room for four weeks. They were then weighed, a Fairbanks scale weighing to single gram<sup>4</sup> being used. The bricks were then immersed in water, where they remained for 24 hours, and after being slightly dried on the outside with blotting paper, were weighed again. Absorption is expressed as a percentage of water absorbed referred to the weight of the brick when dry.

#### RESULTS OF TESTS.

The following tables give the results of these tests:--

						alum!	
Vanaderska		Small quartz pubbles. Lumps of elay. One large pubble.		Parter.	- taken	Fine grain, clear break. Small lumps of clay. Rough and uneven, contain-	Weil burnt, fine grain. Weil burnt, fine grain. Utail burne human of alaw
N.	Per cent	1114 150 156	N.B.	ž	Per cent	9.8 10.0 10.0	9.2
A BBORPTION.	Wet.	1045 803 803 803 803 803 801 803 801	ST. JOHN, N.E.	ABSORPTION.	Wet.	702	1400
V	Dry.	28728 <u>5</u>	1 11	¥	Dry.	697 1210 1018	1304
	Sq. in.	410 3410 3410	IK BROS		Sq. in.	4950 4100 3880	0899
o TESTS.	Load.	60260 54310 87000 64950 22990 47890	ICK, LF	TESTS.	Loud.	029620	50620 94000 34000
CRUSHING TESTS.	Sixe.		SOFT MUD BRICK, LAR BROS.	CRUSHING TESTS.	Size.	2000 2000 2000 2000 2000 2000 2000 200	N X
	Mod.	1669138	×.	-	Mod.	600 710 895	980
about ve	Loud	11+5 1966 1840 1380 1380	and any other second	sk Trats.	Land.	1340 1540	2120
THAN OVERAN THAT	Nine	22222222222222222222222222222222222222	-	TRANSVERSE TESTS.	Nize.	200 200 200 200 200 200 200 200 200 200	
	whan N	~ 21 07 4 10 19			- Zumpea	-26	400

	Fracture.	Fine texture, over burnt; secredary	line of fracture. Lumpa of clay. Small pebbles. Sand and clay lumpa. Very hard, clay lumpa; secondary				Fracture.	Quartz pebbles and fow fire cracks.
	Per cent	11.5	14.85 11.8 11.8 12.0	11.74	BUCKLER BRICK CO., ANNAPOLIS	N.	Per cent	6955801 6955801
ABSORPTION.	Wet.	1283	1433 1366 1215 1215	1350	O., ANN	ABSCRITION.	Wet.	1256 1256 1171 1164 1164
V	Dry.	1151	1249 1212 1085 1048	1209	ICK OC	¥	Dry.	11165 11100 11175
	Sq. in.	2420	2960 4800 3875	01.11	LER BR		Sq. in.	6650 6650 6610 6610 6610 6610 6610 6610
TIRSTS.	Load.	21400	25000 36200 54000 35000	40000		TIDSTS.	Lond.	80000 83400 78400 70450
CRUSHING TESTS.	Size.	34 x 24	239222 ****	32 x 24	MUD BRICK,	CRUSHING TESTS.	Size.	
	Mod.	662	196 908 908	806	STIFF		Mod.	1160 1020 1160 11180 11180
SE TRETS	Load.	1196	1740 1545 1460 1580	1615		se Tests.	Load.	2100 2100 2140 2070 282140
TRANSVERSE TERIS	Size.	72 x 34 x 24	1000 x x x x x x x x x x x x x x x x x x	72 x 38 x 24		TRANSVERSE TESTS.	Size.	**************************************
r. 	ədmuN		01040	y			əquin <sub>N</sub>	-004000

110

and a second sec

The second second

A PARTY AND A PART

EOLOGICAL SURVEY, CAN

Fracture.		Fire cracks and pebbly. Not very compact; lumpa of clay. Well burnt; a few pobbles O, er burnt; few fine pebbles Sightly overburnt, few pebbles. Sightly overburnt, few pebbles.			racture.	Well burnt. Clay streaks. Vitrified. Suft yellow.
0N.	Per cent	6.4.6.6.4 6.4.6.6.4 6.5.9.6.4	N.	×	Per cent	135 135 135 135 135 135 135 135 135 135
ABHORITION.	Wet.	*****	skicro	ABSORPTION.	Wet	11147 1165 1165 1165 1165 1165 1165 1165 116
V	Dry.	22 × 22 × 25	FREDI	ĄI	Dry.	550 85 85 85 85 85 85 85 85 85 85 85 85 85
	Sq. in.	1260 1260 1260 1260 1260 1260 1260 1260	RYAN,		.u.	6800 1220 1220 1220 1220 1220 1220 1220 1
CRUSHING TESTS.	Lond.	Refer 65470 96550 76650 76650 76650 76650 100720 98540	BRICK,	G TENTN.	Load.	82570 71690 90140 46800 90140 43620 17470
CRUSHI	Size.		SOFT MUD BRICK, RYAN, FREDERICTON	CRUSHING TENTN.	Size.	
	Mod.	2111 2011 2001 2001 2001 2001 2001 2001			Mod.	1050 2100 2100 885 885 885 885 885 885 885 885 885 8
TRANSVERSE TESTS.	Load.	1875 1460 1770 2970 1575 1575		USE TESTS	Load.	27.30 27.50 27.500
	Size.			TRANSVERSE TESTS.	Size.	
	oquinN			•	Number	-017-021

	Fracture.	Well burnt. Under burnt. Under burnt, yellow. Oree burnt, black cure. Well burnt.			Fracture.	Lumps of clay and prbbles. Over humt, coarse texture, many Coarse texture, many prbbles.
	Per cent	11111 11111 11111 11111 11111	/ER, C.I	ABSORPTION.	Per cent	•*****
ABSORPTION.	Wet.	1165 1062 1052 1052 1192	RA RIV		Wet	1055 1612 1465 1215 1215
Y	Dry.	1045 660 890 955 9165 1105	1W ''OC		Dry.	11496
	Sq. in.	2130 17760 17760 6400 6400 6400 6400 6400	BRICK		Nq. in.	10060 3730 6020 8100 8100
CRUSHING TENTS.	Lond.	234000 234000 223000 234000 234000 234000 234000 234000 240000 2400000000	MIRA I	CRUBHING TESTS.	Load.	88000 35040 62040 62040 110000
CRUBHIN	Size.		SOFT MUD BRICK, MIRA BRICK CO., MIRA RIVER, C.B.	CRUSHIN	Size.	200000 200 22222 20 20000 20
			Mod.	1240 1469 1180 1180 1580 810		
HE TEST	Load.	2800 11200 1600 1600 1600		ISE TESTS	Load.	2200 2700 2700 2800
TRANSVERSE TESTS.	Size.			TRANBVERSE TESTS.	Size.	
·1.	Numb			ч. г.	Numbe	

112

# GEOLOGICAL SURVEY, CANADA

Fracture.		Fine, well burnt. Over burnt. Under burnt. Under burnt. Medium burnt.	H.		Fracture.	Small pribles.
ж.	Per cent	11 14 14 15 15 15 15 15 15 15 15 15 15 15 15 15	UGWAS	zi	Per cent	
A BORPTON.	Wet.	1269 1375 1375 1375 1384 1096 11192 11115	RKS, P	A monition.	Wet	1211 121 1211 1211 1211 1211 1211 1211
Y	Day	1155 1167 1167 1167 1985 1995 1995	AY WO	V	Dry.	1003 1003 1003 1003 1003 1003 1003 1003
	Sq. in.	2130 2130 2130 2130 2130	INE CL		Sq. in.	0.0000000000000000000000000000000000000
CRUBHING TESTS.	Lond.	55000 31000 18000 18000 18000	MARIT	CRUSHING TRATS.	Load.	61000 61000 61000 61000 61000 61000 61000
	Size.		STIFF MUD BRICK, MARITIME CLAY WORKS, PUGWASH.		Size.	******* ******* *******
	Mod.	280 280 280 280 280 280 280 280 280 280	STIFF A	·	Mod.	700 1730 780 1410 1140
Tan'	Lond.	2160 500 500 500 500 500 500		se Tastr	Load.	1370 2470 2470 2010 2010
TRANSVERSE TRATS.	Size.	2829939 2829939 2829999 2829999 2829999 282999 282999 28299 28299 28299 28299 28299 28299 28299 28299 2829 28299 2829 28299 2829 2		TRANSVERSE TESTS.	Size.	ополос нанана робосо нанана с.е.е.е.е.е.е.е.е.е.е.е.е.е.е.е.е.е.е.е
·E.	Numbe		-		admu N	

8907-8

CLAY AND SHALE DEPOSITS

113

· Estimated.

1		Well burst. Fine grain. Public and pines of chy.	X), WISTVILLE			ariting firms you
-	1	<u><u><u></u></u></u>	INTERCOLONIAL COAL CO.		1	
BORTTON.	Wet	NAME NO	LONIA	MOLLINO	Wet	
4 -			TEROO	4	.ied	
	.11 *	855A			. <b>:</b> \$	TRUES!
Common Terrer	İ		RE-PRIMSED,	Į	Int	
	1	मेन्द्रम म म म म संस्थान	MUD,	Canada		
	Mod		MADE STIFF		Mod.	
and in	L'en		BRICK, J	T.	-	
Taxwernes Tam.	Sim	нини нини нини колог инии колог	FIRE B	Transverse	38	
	ndanu V				Namber	

114

GEOLOGICAL SUBVET, CARADA

# PART II.

# THE ORIGIN AND PROPERTIES OF CLAY.

As many persons having occasion to use this report may not have an extended knowledge of the origin, mode of occurrence, and properties of clay, it seems desirable to add some information on this subject.

# Origin of Clay.


Definition.—Clay is the term applied to those earthy materials occurring in nature the most prominent property of which is that of plasticity when wet. On this account they can be moulded into almost any d used shape, which is retained when dry. Furthermore, if heated to redness, or higher, the material becomes hard and rock like. Physically, clay is made up of a number of small particles, mostly of mineral character, ranging from grains of coarse sand to those which are of microscopic size, or under ¥000 of a millimetre in diameter. Mineralogically, it consists of many mineral fragments of varying degrees of freshness, and representing chemically many different compounds, such as oxides, carbonates, silicates, hydroxidos, etc. Some of the constituents are of colloidal character.

Weathering Processes Involved.—Clays are always of secondary origin, and result primarily from the decomposition of rocks, very frequently from rocks containing feldspar; but in some cases rocks containing little or no feldspar, such as gabbro or serpentine, may, on weathering, produce some of the most plastic clays known.

In order to trace the changes occurring in the formation of clay we may take the case of a rock like granite.

When such a mass of rock is exposed to the weather, minute cracks are formed in it, due to the rock expanding when heated by the sun and contracting when cooled at night, or they may be jointplanes formed by the contraction of the rock as it is cooled from a molten condition. Into these cracks the rain water percolates, and, when it freezes in cold weather, it expands, thereby exerting a pry-

8997-8





đ

116

ing action, which further opens the fissures, or may even wedge off fragments of the rock. Plant roots force their way into these cracks, and, as they expand, supplement the action of the frost, thus further aiding in the breaking up of the mass. This process alone, if kept up, may reduce the rock to a mass of small angular fragments, or even a mass of sand.

The rock having been opened up by disintegrative forces, the silicates are next attacked by the surface waters, although those exposed on the surface of the stone may already have begun to change.

The most prominent chemical change is the alteration of the feldspar grains to a white, powdery substance, known as kaolinite, a hydrous silicate of alumina. The alteration of the feldspar is termed kaolinization. Other silicates, such as hornblende, probably undergo similar changes.

As a result of these changes the entire rock may slowly but surely break down to a clayey mass.

Residual Clay.—Where the clay is thus found overlying the rock from which is was formed, it is termed a residual clay, because it represents the residue of rock decay, and its grains are more or less insoluble.

If a granite which is composed chiefly of feldspar decays under weathering action, the rock will be converted into a clarey mass, with quartz and mica scattered through it. Remembering that the weathering began at the surface and has been going on there for a longer period than in deeper portions of the rock, we should expect to find, on digging downward from the surface, (A) a layer of fully formed clay, (B) below this a poorly defined zone containing clay and some partially decomposed rock fragments, (C) a third zone, with some clay and many rock fragments, grading downward into the solid bed-rock. In other words, there is usually a gradual transition from the fully formed clay at the surface into the parent rock beneath. The only exception to this is found in clays derived from limestone, where the passage from clay to rock is sudden. The reason for this is that the change from limestone into clay does not take place in the same manner as granite. Limestone consists of carbonate of lime, or carbonate of lime and magnesia, with a variable quantity of clayey impurities, so that when the weathering agents

attack  $t^+$  > rock, the carbonates are dissolved by the surface waters, and the insoluble clay impurities are left behind as a mantle on the undissolved rock, the change from rock to clay being, therefore, a sudden one, and not due to a gradual breaking down of the minerals in the rock, as in the case of granite.

Kaolin.—A residual clay derived from a rock composed entirely of feldepar, or one containing little or no iron oxide, is usually white, and, therefore, termed a kaolin. Deposits of this type may contain a high percentage of the mineral kaolinite', this being assumed, because, after washing the sand out of such materials, the silica, alumina, and water in the remaining portion are in much the same ratios as in kaolinite, although, as previously mentioned, other aluminous silicates may at times be present.

A clay made up entirely of kaolinite is sometimes termed a pure clay, but since the term clay refers to a physical condition, and not a definite chemical composition, it would perhaps be more correct to term kaolin the simplest form of clay.

Form of Residual Deposits.—The form of a residual clay deposit, which is also variable, depends on the shape of the parent rock. Where the residual clay has been derived from a great mass of granite or other clay-yielding rock, the deposit may form a mantle covering a considerable area. On the other hand, some rocks, such as pegmatites (feldspar and quartz), occur in veins, that is, in masses having but small width as compared with their length, and in this case the outcrop of residual clay along the surface will form a narrow belt.

Clay derived from a rock containing much iron oxide will be yellow, red, or brown, depending on the iron compounds present. Between the white clays and the brilliantly coloured ones others are found representing all intermediat, stages, so that residual clays vary widely in their colour.

The depth of a deposit of residual clay will depend on climatic conditions, character of the parent rock, topography, and location. Rock decay proceeds very slowly, and in the case of most rocks the

<sup>&</sup>lt;sup>1</sup> The terms kaolinite, referring to the mineral, and kaolin, referring to the clay-mass, are often carelessly confused even by scientific writers, although there seems to be little excuse for so doing.

rate of decay is not to be measured in months or years, but rather in centuries. Only a few rocks, such as some shales or other soft rocks, change to clay in an easily measurable time. With other things equal, rock decay proceeds more rapidly in a moist climate, and consequently it is in such regions that the greatest thickness of residual materials is to be looked for. The thickness might also be affected by the character of the parent rock, whether composed of easily weathering minerals or not. Where the slope is gentle, or the surface flat, much of the residual clay will remain after being formed, but on steep slopes it will soon wash away.

In some cases the residual materials are washed but a short distance, and accumulate on a flat or very gentle slope at the foot of the steeper one, forming a deposit not greatly different from the original ones, although they are not, strictly speaking, residual clays'.

Deposits of residual clay are exceedingly rare in all parts of the Dominion of Canada, for the reason that nearly all of those formed have been swept away by glacial action. None are known to occur in Nova Scotia, except the small pocket referred to on Coxheath mountain.

### Transported Clays.

### SEDIMENTARY CLAYS.

Origin.—As mentioned above, residual clays rarely remain on steep slopes, but are washed away by rainstorms into streams, and carried off by these to lower and sometimes distant areas. By this means residual clays, possibly of different character, may be washed down into the same stream and become mixed together. This process of wash and transportation can be seen in any abandoned clay bank, where the clay of the slopes is washed down and spread out over the bottom of the pit.

As long as the strcam maintains its velocity it will carry the clay in suspension, but if its velocity be checked, so that the water becomes quiet and free from currents, the particles begin to settle on the bottom, forming a clay layer of variable extent and thickness. This may be added to from time to time, and to such a deposit the name of sedimentary clay is applied. All sedimentary clays are stratified or made up of layers, this being due to the fact that one

1 Colluvial deposits of G. P. Merrill.

layer of sediment is laid down on top of another. These layers may also vary in thickness, and since there is less cohesion between unlike particles, the two layers will tend to apparate along their line of contact.

As the finer material can only be deposited in quiet water, and coarse material in disturbed waters, so from the character of the deposit we can read much regarding the conditions under which it was formed. If, therefore, in the same bank, alternating layers of band, clay, and gravel are found, it indicates a change from disturbed to quiet water, and still later rapid currents over the spot in which these materials were deposited. The commonest evidence of current deposition is seen in the cross-bedded structure of some sand beds where the layers dip in many different directions, due to shifting currents which have deposited the sand in inclined layers.

Sedimentary clays can be distinguished from residual clays chiefly by their stratification, and also by the fact that they commonly bear no direct relation to the underlying rock on which they may rest.

Structural Irregularities in Sedimentary Clays.—All sedimentary clays resemble each other in being stratified, but, aside from this, they may show marked irregularities in structure.

Thus, any one bed, if followed from point to point, may show variations in thickness, pinching or narrowing in one place and thickening or swelling in others.

Occasionally a bed of clay may be extensively worn away or corroded by currents subsequent to its deposition, leaving its upper surface very uneven, and on this an entirely different kind of material may be deposited, covering the earlier bed, and filling the depressions in its surface.

### CLASSIFICATION OF SEDIMENTARY CLAYS.

The general character of sedimentary clays is more or less influenced by the locality and conditions of deposition, which enables us, therefore, to divide them into the following classes:---

Marine Clays.—This class includes those sedimentary clays deposited on the ocean bottom, where the water is quiet. They have, therefore, been laid down at some distance from the shore, since nearer the land, where the water is shallower and disturbed, only

coarser materials can be deposited. Beds of clay of this type may be of vast extent and great thickness, but will naturally show some variation, horizontally at least, because the different rivers flowing into the sea usually bring down different classes of material. Since most marine clays have become deeply buried under other sedimentary rocks subsequent to their deposition, they are often changed to shale: these shale beds, moreover, are sometimes interstra "" d with sandstones. The shale is now found exposed, because the ocean bottom has been uplifted, and the overlying rocks worn away.

Estuarine Clays.—These form a second type of some importance in certain areas. They represent bodies of clay laid down in shallow arms of the sea, and are consequently found in areas that are comparatively long and narrow, with the deposits showing a tendency towards a usin shapes. If strong currents enter the estuary from its upper end, the settling of the clay mud may be prevented, except in areas of quiet water in recesses of the bay shore. Or, if the estuary is supplied by one stream at its head, and this of low velocity, the finer clays will be found at a point most distant from the mouth of the river. In such cases we should anticipate an increase in coarseness of the clay bed, or series of beds, as they are followed from what was formerly the old shore line up to the mouth of the former river that brought down the sediment.

Estuarine clays often show sandy laminations, and are not infrequently associated with shore marshes, due to the gradual fillingup of the estuary, and the growth of plants on the mud flats thus formed. The clays of the Annapolis and Shubenacadie valleys areof estuarine type.

Swamp and Lake Clays.—Swamp and lake clays constitute a third class of deposits, which have been formed in basin-shaped depressions occupied by lakes or swamps. They represent a common type, of variable extent and thickness, but all agree in being more or less basin-shaped. They not infrequently show alternating beds of clay and sand, the latter in such thin lavinae as to be readily overlooked, but causing the clay layers to split apart easily. Many of the lake clays are directly or indirectly of glacial origin, having been laid down in basins or hollows along the margin of the continental ice sheet, or else in valleys that have been dammed up by-

the accumulation of a mass of drift across them. This wall of drift serves to obstruct the "-ainage in the valley, thus giving rise to a lake, in which the clay has been deposited. Clay beds of this type are extremely abundant in all glaciated regions. They are usually surface deposite, of varying thickness, often highly plastic, and more or less impure. Their chief use is for common brick and earthenware, and they are rarely of refractory character.

Flood-plain and Terrace Clays.—Many rivers, especially in broad valleys, are bordered by a terrace or plain, there being sometimes two or more, extending like a series of shelves, or steps, up the valley side. The lowest of these is often covered by the river during periods of high water, and is consequently termed the flood-plain. In such times much clayey sediment is added to the surface of this flood-terrace, and thus a flood-plain clay deposit may be built up.

Owing to the fact that there is usually some current setting along over the plain when it is overflowed, the finest sediments cannot settle down, except in protected spots, and consequently most terrace clays are rather sandy, with here and there pockets of fine, plastic clay. They also frequently contain more or less organic matter. Along its inner edge the terrace may be covered by a mixture of clay, sand, and stones, washed down from neighbouring slopes.

Drift or Boulder Clays.—In that portion of the United States formerly covered by the continental ice sheet there are occasional deposite of clay formed directly by the glacier. These are usually tough, dense, gritty clays, often containing many stones. The material deposited by the ice (till) is usually too stony and sandy to serve for brick making, although often known as boulder clay. Locally, however, although the ice-transported material has been largely ground to a fine rock flour, the boulder clay is plastic enough, and not too full of stones for use. Such deposits are mostly of limited extent, impure, and of little value.

In addition to this type of clay, formed directly by the ice, there were clays deposited in lakes or along flood-plains by the streams issuing from the glacier. These were composed of material derived from the ice, but since they were deposited by water they were stratified, and may properly be classed as lacustrine, estumine, or floodplain clays of glacial age. Boulder clays, although a dantly dis-

tributed, are often too stony to be of much value for the manufacture of clay products.

*Evolian Clays.*—In many parts of the west there is found a silty, often calcareous clay, termed the loess. This, although commonly a water deposit, may at times have been formed by wind action. It can, therefore, properly be classed as transported clay, and also shows a stratified structure.

# Classification of Clays.

Considering the different ways in which clays have been formed, it is possible to formulate the following classification, based primarily on their origin, and also bringing out, somowhat, their commercial characters.

A. Residual clays. (By decomposition of rocks in place).

- I. Kaolins or china clays. (White burning, and derived from igneous or metamorphic rocks low in iron oxide).
  - (a). Vein-like deposits derived from pegmatite veins or dikes of igneous rock, such as rhyolite.
  - (b). Blanket deposits, derived from extensive areas of igneous rock.
  - (c). Pockets in limestone, as the indianaite of Indiana, U.S.A.
- II. Red-burning residuals, derived from different kinds of rocks. These may be formed by the decomposition of such rocks as granite, by a process of solution as in limestone, or by simple disintegration as in many shales.
- B. Colluvial clays, representing deposits formed by wash from the foregoing, and of either refractory or non-refractory character.

C. Transported clays.

I. Deposited in water.

(a). Marine clays or shales. Deposits often of great extent.

White burning clays. Ball clays and plastic kaolins.

Fireclays or shales. Buff burning.

(Calcareous. Impure clays or shales.

Non-calcareous.

- (b). Lacustrine clays (deposited in lakes or swamps). Fireclays and some shales. Impure clays or shales, red-burning. Calcarcous clays, usually of surface character.
- (c). Flood-plain clays. Usually impure and sandy.
- (d). Estuarine clays (deposited in estuaries). Mostly impure and finely laminated.

# Secondary Changes in Clay Deposits.

Changes often take place in clays subsequent to their deposition. These may be local or widespread, and in many cases either greatly improve the deposit or render it worthless. The marked effect of some of these changes is often well seen in clay beds of which only a portion has been altered. These secondary changes are of two kinds, viz., mechanical and chemical.

### MECHANICAL CHANGES.

Formation of Shale .- Clay deposits laid down on the ocean floor often become covered by many hundreds of feet of other sediments, whose weight alone is often sufficient to cause a consolidation and hardening of the clay mass. Deposition of mineral matter around the grains may cement them together and aid in the hardening procers. Such a consolidated clay is termed a shale. When ground and h water, it may develop high plasticity. Shale deposits : received their properties by deep burial, but are now often 951 the surface because the overlying strata have been worn

Shale beds were originally formed in a more or less horizontal position, but since then have often become more or less tilted by uneven movements of the earth's crust. As evidence of this the shale beds near Grand Lake, N.B., are nearly flat, while those around Sydney or Joggins show varying angles of dip.

### CHEMICAL CHANGES.

Nearly all clay deposits are frequently changed superficially, at least, by the weather, or by surface waters. The changes are chiefly

chemical, and can be grouped under the following heads: 1, change of colour; 2, leaching; 3, softening; 4, consolidation.

Change of Colour.—Many clay deposits which are yellow, red, or brown, near the surface, are grey or greyish-black below. This is due primarily to the iron in the clay being oxidized, that is, changed from ferrous to ferric oxide. (See under iron oxide). This change in colour will extend to a variable depth below the surface, depending on the distance to which the weathering agents have penetrated the clay.

Leaching.--Clays usually contain at least some soluble materials, the commonest of which is lime carbonate. Surface waters seeping into the clay may take this lime carbonate into solution, and thus the upper layers, or portion of the deposit, may be freed from it. The lime carbonate so removed may be carried off by the infiltrating waters, or deposited in the lower layers. In a deposit of calcareous clay, therefore, the upper layers may be red burning, while the lower beds are buff-burning. This change is more common in moist than in arid climates, and at any rate, is characteristic only of highly calcareous clays. The idea held by some that lime, *cz* even other impurities, will decrease with the distance from the surface, is "Troneous.

Some clays contain considerable gypsum, often in a finely divided condition. Such clays sometimes show coarse crystalline masses of gypsum on the outcrop, due to the fact that water entering the deposit has dissolved the gypsum, and brought it to the surface in solution, where, on the evaporation of the water, it has crystallized out in large crystals. This process takes place chiefly in arid regions.

In moist climates this segregation of the gypsum usually occurs within the clay mass, and transparent plate-like masses of selerste of varying size may be formed.

The formation of concretions may be regarded as the result of leaching action.

By concretions are meant the hard, often rounded masses found in many clay or shale deposits. They are most commonly formed of iron carbonate, or hydrous iron oxide (limonite), but lime carbonate concretions are likewise not uncommon. They have probably been formed by the dissolving of iron or lime compounds in the

clay by infiltrating waters, and their re-deposition around some nucleus.

Concretions of lime carbonate are found in the brick clays of the Shubenacadie valley; of iron carbonate in the Carboniferous shales; of pyrite in the Shubenacadie fireclay. Unless ground up or removed from the clay concretions may cause considerable trouble, such as splitting of the bricks in drying and burning. The lime pebbles found in some surface clays cause similar trouble, but are not to be mistaken for concretions.

Softening.-Many shales become softened on exposure to the weather. This is largely a simple process of disintegration, and usually involves little change in composition, except in the case of calcareous shales, which may show but little lime at the surface.

Consolidation.—Clays, especially those of a sandy and porous character, sometimes become hardened along certain layers, or along joint planes due to the deposition of iron oxide. This may result . in the formation of a number of crusts, or hard layers in the deposit, which have to be crushed or thrown out if the clay is to be used. In some localities these are so numerous as to render an otherwise good clay worthless.

### Minerals in Clay.

Owing to the ine-grained character of most clays, it is usually impossible to recognize the mineral grains in them with the naked eye, but microscopic study of clays has revealed the presence of a number of different mineral species. A few of these, such as quartz, mica, gypsum, calcite, and pyrite, are sometimes of sufficient size to be recognized at sight.

It is not ne... y here to enumerate all the mineral species that have been found clays, and only those which are of probable common occurrence need be referred to.

Kaolinite.—This mineral, which is a hydrous aluminium silicate, having the formula,  $Al_{s}C_{s}$ ,  $2SiO_{s}$ ,  $2H_{s}O_{s}$  is thought by many to be present in all clays, but its existence has not in all cases been definitely proven; moreover, it is somewhat difficult to recognize even under the microscope. If the kaolinite itself is not present, it is probable that other hydrous aluminium silicates, such as pholerite, halloysite, etc., exist in the clays.

 $125^{\circ}$ 

Clays of high purity no doubt contain a considerable recentage of kaolinite, the best grades of china clay running as high as 95 per cent, or even more.

Kaolinite is exceedingly refractory, and is to be regarded as a heat-resisting element, but at high temperatures it fluxes actively with silica, if the latter is present. This fact is contrary to the view formerly held by many firebrick manufacturers. It will be seen from what has been said above, that a good fireclay should be low in silicia and high in kaolinite.

Quarts.—This mineral, whose formula is  $SiO_p$  is found in at least small quantities in nearly every clay, whether residual or sedimentary, but the grains are rarely large enough to be seen with the naked eye. They are translucent or transparent, usually of angular form in residual clays, and rounded in sedimentary ones on account of the rolling they have received while being washed along the river channel to the sea, or dashed about by the waves on the beach previous to their deposition in deeper, quiet water. The quartz grains may be colourless, but are more often coloured superficially red. or yellow by iron oxide. Nodular masses of amorphous silica, sormed chert or flint, are found in some clays.

Both quartz and flint are highly refractory, being fusible only at cone 35 of the Seger series, but the presence of other minerals in the clay may exert a fluxing action and cause the quartz to soften at a much lower temperature.

The amount of quartz in clays varies from under 1 per cent in some kaolins or fireclays to over 50 or 60 per cent in some very sandy brick-clays.

Feldspar.—This mineral is nearly as abundant in some clays as quartz, but, owing to the ease with which it decomposes, the grains are rarely as large. When fresh and undecomposed the grains have a bright lustre, s ad split off with flat surfaces or cleavages. Feldspar is slightly softer than quartz, and while the latter, as already mentioned, scratches glass, the former will not.

The fusing point of spar is about cone 9 (see Seger cones, under Fusibility), but the different species vary somewhat in their melting points. The feldspar grains may, however, begin to flux with other ingredients of the clay at a much lower temperature. (See under Alkalis).

Mica.—This is one of the few minerals in clay that can be easily detected with the naked eye, for it occurs commonly in the form of thin, scaly particles, whose bright, shining surface renders them very conspicuous, even when small. Very few clays are entirely free from mica, even in their washed condition, for, on account of the light scaly character of the mineral, it floats off —ith 'the elay particles. Some clays are highly micaceous, but such are rarely of much commercial value.

Iron Ores.—This title includes a series of iron compounds, which are sometimes grouped under the above heading, because they are precisely similar to those that serve as ores of iron when found in sufficiently concentrated form. The mineral species included under this head are: limonite  $(2Fe_iO_i \ 3H_iO)$ ; hematite  $(Fe_iO_i)$ ; magnetite  $(Fe_iO_i)$ ; siderite  $(FeCO_i)$ .

Limonite.—This mineral occurs in clays in a variety of forms, and is often widely distributed in them, its presence when in a finely divided condition being shown by the yellow or brown colour of the material. When the clay is uniformly coloured the limonite is evenly distributed through it, sometimes forming a mere film on the surface of the grains; at other times it is collected into small rusty grains, or again forms concretionary masses of spherical or irregular shape; in still other clays it is found in the form of stringers and crusts, extending through the clay in many directions. The concretions are often especially abundant in some weathered class. 'At times they take the shape of thick-walled cylindrical b?' i which have apparently formed around plant rocts. The beds of sandstone found in many of the sand and gravel deports associated with some clays are caused by limonite tenenting the sand grains together.

Limonite concretions can often be removed by hand-picking. If left in the clay, they cause fused blotches, which are unsightly and sometimes even cause splitting of the ware.

Limonite is most abundant in surface clays, especially those which are of sandy character or sufficiently porous to admit the oxidizing waters from the surface. It is also found quite frequently in the weathered outcrops of many shales.

Siderite, the carbonate of iron, may occur in clay in the following forms: (1) As concretionary masses known as clay-ironstones, ranging in size from a fraction of an inch to several feet in diameter. They are very abundant in some Carboniferous shales, as those at New Glasgow. and are often strung out in lines parallel with the stratification of the clay. If near the surface, the siderite concretions often change to limonite. (2) In the form of crystalline grains, scattered through the clay and rarely visible to the paked eye. (3) As a film, coating other minerals in the clay. This mineral will also change to limonite if exposed to the weather.

When iron carbonate is in a finely divided condition and evenly distributed through the clay it may give it a blue or slate-grey colour.

Siderite may be present in some surface clays, but it is probably of greatest importance in shales, notably those associated with coal seams, and may occur in oither finely divided (disseminated) or concretionary form.

 $Pyrite^i$  (FeS<sub>i</sub>=Fe 46.6 per cent, S 53.4 per cent).—This minoral, which is not uncommon in some olays, can be often seen by the naked eye, and is known to the clay miners in some districts as sulphur. It has a yellow colour, metallic lustre, and occurs in large lumps, small grains, or cubes, or again in flat rosette-like forms. Not infrequently it is formed on or around lumps of lignite, showing quite clearly that the carbonaceous matter has reduced some iron sulphate present to sulphide. The only Nova Scotia clays in which it was found were those at Shubenacadie, and in the Musquodoboit valley

When exposed to the weather, pyrite alters rather easily, first to the sulphate of iron, and then to limonite. Clays containing pyrite are not, as a rule, desired by the clay-worker, and in mining the . pyritic material is rejected.

Pyrite may be found in almost any clay or shale, but owing to the ease with which it is converted into limonite its formation or permanence in surface clays is rare.

Calcite (CaCO<sub>3</sub>=CaO 56.00 per cent, CO, 44.0 per cent).-This mineral, when abundant, is found chiefly in clays of recent geologi-

<sup>&</sup>lt;sup>1</sup> In some clays this may be marcasite, the orthorhombio form of FeS.

cal age, but some shales also contain considerable quantities of it. It can be easily detected, for it dissolves rapidly in weak acids, and effervesces violently upon the the application of a drop of muriatic acid or even vinegar. It is rarely present in grains large enough to be seen with the naked eye, but has been detected with the microscope.

In some clays, calcite, as well as some other minerals. may form concretions. The brick clay found on the Mira river contains lime carbonate in a finely divided form, but not in sufficient quantities to make the clay burn buff coloured.

Gypsum (CaSO., 2H,O=CaO 32.6 per cent, SO. 46.5 per cent, H.O 20.9 per cent).—It is doubtful whether this mineral is widely distributed in clays, but it is true that some deposits contain large quantities of it. It may occur in a finely divided condition, or in the form of crystals, plates, or fibrous masses of selenite. Its softness, pearly lustre, and transparency render its identification easy when the pieces are of sufficient size to be seen with the naked eye. When heated to a temperature of 250° F, (121° C) the gypsum loses its water of combination, and when burned to a still higher temperature the sulphuric acid passes off. The lower Carboniferous shales of Nova Scotia sometimes carry nodules or plates of gypsum.

# Chemical Analysis of Clays.

There are two methods of quantitatively analyzing clays. One of these is termed the ultimate analysis, the other is known as the rational analysis.

The Ultimate Analysis.—In this method 'of analysis, which is the one usually employed, the various ingredients of a clay are considered to exist as oxides, although they may really be present in much more complex forms. Thus, for example, calcium carbonate (CaCO<sub>2</sub>), if it were present, is not expressed as such, but instead it is considered as broken up into carbon dioxide (CO<sub>2</sub>) and lime (CaO), with the percentage of each given separately. The sum of these two percentages would, however, be equal to the amount of lime carbonate present.

Altogether too much weight is attached to the chemical analysis by those unfamiliar with the properties and behaviour of clay, and 8907-9

many wholly unwarranted deductions are made from it. It is true that the chemical analysis indicates the percentage of different substances present in the clay, and that the effect or action of these substances is understood in a fairly definite way, as indicated on pages 123 to 125, but their effectiveness depends to a large degree on their uniformity of distribution, and this is not indicated by the analysis.

Moreover, the ultimate analysis gives us little or no information regarding certain physical properties, such as the plasticity, degree of shrinkage in drying and burning, density after burning, etc.

It is, therefore, more or less absurd to conclude from a chemical analysis alone that a clay could be used for certain classes of ware.

But, regarding the matter from a fair and conservative standpoint, it would seem that the following inferences may be made from an ultimate chemical analysis, provided the clay is of fine-grained uniform texture, and the elements in it evenly distributed, and not forgetting that there may be numerous exceptions to every case:-

(1) The purity of the clay, showing the proportions of silica, alumina, combined water, and fluxing impurities present. High grade clays often show a percentage of silica, alumina, and chemically combined water, approaching quite closely to kaolinite.

(2) The approximate refractoriness of a clay; for other things being equal, a clay with high total fluxes is commonly less refractory than one with low total fluxes. Several factors, it must be remembered, such as texture, irregularity of distribution of the constituents, and condition of kiln atmosphere may affect the result.

(3) The colour to which the clay burns. This must be judged with extreme caution. Assuming the constituents to be evenly distributed, then a clay with 1 per cent or less of ferric oxide is likely to burn pure white, but at high temperatures titanium, if present, appears to produce discoloration. One with 2 to 3 per cent ferric oxide is likely to burn buff, and one with more than this will probably burn red, if there is not an excess of lime or alumina present.

(4) Excess of silica. A high percentage of silica (80 to 90 per cent) may indicate a sandy clay, and possibly one of low shrinkage. but it does not necessarily indicate low plasticity. High silica in a fireclay usually shows moderate refractoriness, provided it is evenly distributed.

(5) Carbon. This should be determined, as it causes trouble in burning if present to the extent of several per cent, requiring thor-

ough oxydation in firing before the clay is allowed to pass to the vitrification stage.

(6) Sulphur trioxide. Since this may be the cause of swelling in improperly burned wares, and also indicate the presence of soluble sulphates, it should also be determined.

(7) The presence of a high percentage of lime carbonate shows the clay to be of calcareous character, and if this is evenly distributed it is likely to be of buff-burning character, with low refractoriness, and a narrow margin between vitrification and viscosity.

(8) Titanium dioxide should be determined in fireclays, as 2 or 3 per cent may reduce the refractoriness to an appreciable degree.

Yet, though the above deductions appear to yield much information, the conclusions are not definite, and, as mentioned above, we are still left in the dark regarding many important physical properties. The physical tests of a clay are, therefore, of vastly more importance and practical value, and it is for this reason that so few chemical analyses appear in this report.

The Rational Analysis .- In this method of analysis an attempt is made to determine the compounds actually present in a clay, such as kaolinite, quartz, feldspar, etc. The methods thus far developed are unsatisfactory.

# Substances present in Clay and their effect.

Silical.-This is present in clay in two different forms, namely, uncombined as silica or quartz, and in silicates, of which there are several. Of these, one of the most important is the mineral kaolinite, which probably occurs in all clays, and is termed the clay base, or clay substance. The other silicates include feldspar, mica, glauconite, hornblende, garnet, etc. These two modes of occurrence of silica, however, are not always distinguished in the ultimate analysis of a clay, but when this is done they are commonly designated as 'free' and 'combined' silica, the former referring to all silica except that contained in the kaolinite, which is indicated by the latter term. This is an unfortunate custom, for the silica in silicates is, properly speaking, combined silica, just as much as that contained in kaolinite. A better practice is to use the term sand, to include quartz and silicate minerals other than kaolinite, which are sup-

<sup>1</sup> See also description of the minerals quartz, feldspar, kaolinite, and mica, above.

8907-91

posedly not decomposable by sulphuric acid. In most analyses, however, the silica from both groups of minerals is expressed collectively as total silica.

The percentage of both quarts and total silics found in clays varies between wide limits.

The free silica or quartz is one of the commonst constituents of clay, and ranges in size from particles sufficiently large to be visible to the eye down to the smallest grains of silt.

Sand (quartz and silicates) is an important anti-shrinkage agent, which greatly diminishes the air shrinkage, plasticity, and tensile strength of clay, its effect in this respect increasing with the coarseress of the material; clays containing a high percentage of very finely divided sand (silt) may absorb considerable water in mixing, but show a low air shrinkage. The brickmaker recognizes the value of the effects mentioned above, and adds sand or loam to his clay, and the potter brings about similar results in his mixture by the use of ground flint. If too much sand is added to the brick mixture it makes the product too porous, and soft.

It is thought by some that because of the refractoriness of quartz its addition to any clay will raise its fusion point, but this is true only of those clays containing a high percentage of common fluxes and silica, and which are burned at low temperatures. Its effect on highly aluminous low flux clays reduces their refractoriness.

In considering the effects of sand in the burning of clays, it must first be stated that the quartz and silicates fuse at different temperatures. A very sandy clay will, therefore, have a low fire shrinkage, as long as none of the sand-grains fuse, but when fusion begins a shrinkage of the mass occurs. We should, therefore, expect a low fire shrinkage to continue to a higher temperature in a clay whose sand-grains are refractory.

Iron Oxide: Sources of Iron Oxide in Clays.—Iron oxide is one of the commonest ingredients of clay, and a number of different mineral species may serve as sources of it, the most important of which are grouped below:—

Hydrous oxide, limonite; oxides, hematite, magnetite; silicates, biotite, glauconite (greensand), hornblende, garuet, etc.; sulphidcs, pyrite; carbonates, siderite; sulphate, melanterite.

In some, such as the oxides, the iron is combined only with oxygen, and is better prepared to enter into chemical combination with other elements in the clay when fusion begins. In the case of the sulphides and carbonate, on the contrary, the volatile elements, namely, the sulphuric-acid gas of the pyrite, and the carbonic-acid gas of the siderite, have to be driven off before the iron contained in them is ready to enter into similar union. In the silicates the iron is chemically combined with silica and several bases, forming mixtures of rather complex composition, and all of them of low fusibility, particularly the glauconite. Several of these silicates are easily decomposed by the action of the weather, and the iron oxide which they contain combines with water to form limonite. Thi, is usually in a finely divided condition, so that its colouring action is quite effective.

Effects of Iron Compounds.—Iron is the great colouring agent of both burned and unburned clays. It may also serve as a flux, and even affect the absorption and shrinkage of the material.

Colouring Action of Iron in Unburned Clay.—Many clays show a yellow or brown coloration due to the presence of limonite, and a red colouration due to hematite.

Colouring Action of  $Ir_{0.4}$  Oxide on Burned Clay.—All of the iron ores will, in burning, change to the red or ferric oxide, provided a sufficient supply of oxygen is able to enter the pores of the clay before it is vitrified; if vitrification occurs the iron oxide enters into the formation of silicates of complex composition. The colour and depth of shade produced by the iron will, however, depend on, (1) the amount of iron in the clay; (2) the temperature of burning; (3) condition of the iron oxide; and (4) the condition of the kiln atmosphere.

Clay free from iron oxide burns white. If a small quantity, say 1 per cent, is present, a slightly yellowish tirge may be imparted to the burned material, but an increase in the iron content to 2 or 3 per cent often produces a buff product; while 4 or 5 per cent of iron oxide ip many cases makes the clay burn red. There seem, however, to be not a few exceptions to the above statements. Thus, we find that the white-burning clays carry from a few hundredths per cent to over 1 per cent of iron oxide, the more ferruginous containing more iron than the purer grades of buff-burning clays. Again,

among the buff-burning clays we find some with an iron oxide content of 4 or 5 per cent, an amount equal to that contained in some red-burning ones.

The facts would, therefore, seem to indicate that the colour of the burned clay is not influenced solely by the quantity of iron present.

The brilliancy of the colour appears to be influenced by the texture, as the more sandy clays can be heated to a higher temperature, without destruction of the red colour, than the more aluminous ones. Alkalis also appear to diminish the brightness of the iron coloration.

Among the oxides of iron two kinds are recognized, known respectively as the ferrous oxide (FeO), and ferric oxide (Fe<sub>2</sub>O<sub>2</sub>). In the former we see one part of iron united with oxygen, while in the latter one part of iron is combined with one and one-half parts of oxygen. The ferric oxide, therefore, contains more oxygen per unit of iron than the ferrous salt, and represents a higher stage of oxidation. In the limonite and hematite the iron is in the ferric form, representing a higher stage of oxidation. In magnetite both ferrous and ferric iron are present, but in siderite the ferrous iron alone occurs. In the ultimate analysis the iron is usually determined as ferric oxide, no effort being made to find out the quantity present in the ferrous form, although if there is any reason to suspect that much of the latter exists it should be determined. Iron passes rather readily from the ferric to the ferrous form. It also oxidizes easily unless carbon and sulphur are present, in which case its oxidation is not possible until these two substances have been oxidized. Indeed they are sometimes supplied with oxygen at the expense of the iron, which may be left in a ferrous, magnetic, or even spongy, metallic condition; so if there is a deficit of oxygen in the inside of the kiln the iron does not get enough oxygen, and the ferrous compound results, but the latter changes rapidly to the ferric condition if sufficient air carrying oxygen is admitted. If, however, the oxidation of the iron does not begin until the clay has become so dense as to prevent free circulation of the air through it, then it may form ferrous silicates, which impart black or dark colours to the clay.

Moreover, in the burning of ferruginous clays it is usually desirable to get the iron thoroughly oxidized to prevent trouble in the later stages of burning. To accomplish this the iron must be freed

of any sulphur or carbon dioxide which may be combined with it, and other volatile or combustible elements in the clay must be driven off, so as to allow the oxidizing gases to enter the clay and unite with any ferrous iron that may be present.

Sulphide of iron (pyrite) loses half its sulphur at a red heat, and the balance will, under oxidizing conditions, pass off probably by 900° C, while siderite or ferrous carbonate loses its carbon dioxide between 400° and 500° C; magnesium carbonate and calcium carbonate lose their CO, at about 500° C, and 800° to 900° C respectively. Carbonaceous matter or sulphur, if present, must also be carefully burned off. If the clay contains much volatile or combustible matter the burning must proceed slowly below 1000° C, in order to remove it and allow the iron to get oxidized while the clay is still porous.

After oxidation the clays will show a more brilliant iron colour than they do at the end of the dehydration period. They are also harder, and show a slight decrease in volume.

If the clay has been improperly oxidized it shows later when vitrification is reached, by the dark ferrous silicate cores in the centre of the brick. This may form, however, without the development of any swelling. When swelling does accompany the formation of this black core it is to be traced to sulphur.

Fine-grained clays are more difficult to oxidize than coarsegrained, because of the small size of their pores, and grog is, therefore, added at times to open the grain of the material.

Since the stage of oxidization of the iron is dependent on the quantity of air it receives during burning, the condition of the kiln atmosphere is of great importance. If there is a deficiency of oxygen in the kiln, so that the iron oxide, if present, is reduced to the ferrous condition, the fire is said to be reducing. If, on the contrary, there is an excess of oxygen, so that ferric oxides are formed, the fire is said to be oxidizing. These various conditions are often used by the modufacturer to produce certain shades of colour effects in his warc. Thus, for oxample, the manufacturer of flashed brick produces the beau...ul shading on the surface of his product by having a reducing atmosphere in his kiln, followed by an oxidizing one. The potter aims to reduce the yellow tint in his white ware by cooling the kiln as quickly as possible to prevent the iron from oxidizing.

In those clays which are of grey or black colour the iron may

 Field Number.

 Field Number.

 41.
 42.
 47.
 91.
 94.

 FeQ.
 1.56
 1.96
 1.34
 2.46
 1.91

 FeQ.
 4.97
 3.19
 6.12
 2.29
 3.61

be present in both the ferrous and ferrio form; the quantity present in that from several localities is shown below :--

41. Shale from Standard Drain Pipe Works, New Glasgow.

42. Lower shale, Brooks' brickyard, New Glasgow.

47. Shale, Intercolonial Coal Company, Westville.

91. Shale under coal seam, King mine, Minto, N.B.

94. Shale under coal, Canadian Coal Company, Salmon bay, N.B.

All analysed by H. A. Leverin, analyst, Mines Branch.

As these clays and shales all contain small amounts of sulphur and carbon, it is highly important to fire the material slowly, in order to burn off the carbon, and as much sulphur as possible, as well as to cause the large amount of ferrous iron to become oxidized.

Fluxing Action of Iron Oxide.—Iron oxide is a fluxing impurity, lowering the fusing point of the clay, and this effect will, in general, be more pronounced if the iron is in a ferrous condition, or if silica is present.

Effect of Lime Carbonate on Clay.—Lime is probably most effective in the form of the carbonate, and if finely divided is an active flux. When clays containing it are burned, they not only lose their chemically combined water but also their carbon dioxide; but while the water of hydration passes off between 450° C ( $642^{\circ}$  F) and 600° C, (1112° F) the carbon dioxide (CO<sub>2</sub>) does not seem to go off until between 600° C, (1112° F) and 725° C, (1562° F). In fact, it more probably passes off between 850° C (1562° F), and 900° C, (1652° F). The result of driving off this gas, in addition to the chemically combined water, is to leave calcareous clays more porous than other clays up to the beginning of fusion.

If the burning is carried only far enough to drive off the carbonicacid gas, the result will be that the quicklime thus formed will absorb moisture from the air and slake. No injury may result from this if the lime is in a finely divided condition and uniformly distributed

through the brick, but if, on the contrary, it is present in the form of lumps, the slaking and accompanying swelling of these may split the brick.

Limestone pebbles, if present in the clay, should be either removed, if this can be done cheaply, or crushed before the clay is moulded.

Effect of Gypsum.—Gypsum in the clay has probably often been formed by sulphuric acid, liberated by the decomposition of iron pyrite, acting on lime carbonate. Lime, if present in the form of gypsum, seems to behave differently from lime in the form of carbonate, although few clays contain large percentages of it.

If present in grains or lumps these burn to a white powder, but unlike lime do not slake and swell.

Magnesia.—Magnesia (MgO) rarely occurs in clay in larger quantities than 1 per cent. When present, its source may be any one of several classes of compounds, that is, silicates, carbonates, and sulphates.

It is to be regarded as a flux, but perhaps not as active a one as lime. It is always present in a finely divided form.

Alkalis.—The alkalis commonly present in clays include potasb (K<sub>0</sub>, soda (Na<sub>0</sub>, and ammonia (NH<sub>1</sub>). There are other alkalis, but they are probably of rare occurrence.

Several common minerals may serve as sources of the alkalis. Feldspar may supply either potash or soda. Muscovite, the white mica, contains potash. Greensand, or glauconite, contains potash. Other minerals, such as hornblende or garnet, might serve as sources of the alkalis, but are unimportant, as they are rarely present in clays in large quantities.

The alkalis are strong fluxes, but they are rarely present in large amounts.

Titanium.—Titanium is an element which is found in several minerals, some of which are more common in clays than is usually imagined, although they appear rare because they are seldom found in large quantities. The two commonest of these are rutile and ilmenite. So far as known, neither of these is ever found in clays in sufficiently large grains to be visible to the naked eye, so that a microscopic examination would be necessary to identify them. Al-

though titanium is such a common constituent of clay, it is rarely shown in an analysis, because its determination by chemical methods is attended with more or less difficulty and is rarely carried out. In the ordinary process of chemical analysis it is usually included with the alumina.

Titanium may be regarded as a flux, but since the quantity present in most clays is usually small, it seems to operate mainly at high \*smperatures. Thus, a clay whose fusion point lay between con 34 (1810° C) and 35 (1830° C), fused at cone 32 (1770° C), when 5 per cent of titanium oxide was mixed with it.

### WATER IN CLAY.

Under this head are included two kinds of water: (1) mechanically combined water or moisture; (2) chemically combined water.

Mechanically Combined Water.—The mechanically combined water is that which is held in the pores of the clay by capillary action, and fills all the spaces between the clay grains. When these are all small, the clay may absorb and retain a large quantity, because each interspace acts like a capillary tube. If the spaces exceed a certain size, they will not longer hold the moisture by capillary action, and the water, if poured on the clay, would fast drain away. The fine-grained clays, for these reasons, show high powers of absorption and retention, while coarse, sandy clays or sands represent a condition of minimum absorption. This same phenomenon shows itself in the amount of water required for tempering a clay. Thus, a very coance sandy mixture from one deposit may require only 15 per cent of water, while a very fat one from another deposit may take 45 per cent of water. It is not the highly aluminous ones, however, that always absorb the most water.

The total quantity of water found in different clays varies exceedingly. In some air dried clays it may be as low as 0.5 per cent, while in those freshly taken from the bank it may reach 30 to 40 per cent without the clay being very soft.

Clay is very hygroscopic, and when thoroughly dry greedily absorbs moisture from the atmosphere; indeed it may absorb as much as 10 per cent of its weight.

Water held mechanically in a clay will pass off partly by evaporation in air, but can all be driven off by heating the clay to 100° C, (212° F) he evaporation of the mechanical water is accom-

panied by a shrinkage of the mass, which ceases, however, when the particles have all come in contact, and before all the moisture is driven off, because some remains in the pores of the clay. This last portion is driven off during the early stages of burning. The shrinkage that takes place when the mechanical water is driven off varies, ranging from 1 per cent, or less, in very sandy clays up to 10 or 12 per cent in very plastic ones.

Since most clays having a high absorption \_\_\_\_\_ink a large amount in drying, there is often danger of their cracking, especially if rapidly lried, owing to the rapid escape of the water vapour. Mechanical water may hurt the clay in other ways. Thus, if the material contains any mineral compounds which are soluble in water, the latter, when added to the clay, will dissolve a portion of them at least. During the drying of the brick the water rises to the surface to evaporate, and brings out the compounds in solution, leaving them behind when it vaporizes. It may also help the fire games to act on certain elements of the clay, a point explained under "Burning."

Chemically Comlined Water.-Chemically combined water, as its name indicates, is that which exists in the clay in chemical combination with other elements, and which, in roost cases, can be driven out only at a temperature ranging from 400° C, (752° F), to 600° C (1112° F). This combined water may be derived from several minerals, such as kaolinite, which contains nearly 14 per cent white mica or muscovite with 4 to 51 per cent, and limonite with 14.5 per cent. Unless a clay contains considerable limonite or hydrous silica, the percentage of combined water is commonly about one-third the percentage of alumina found in the clay. In pure, or nearly pure kaolin, there is nearly 14 per cent, and other clays contain varying amounts, ranging from this down to 3 or 4 per cent, the latter being the quantity found in some very sandy clays. The loss of its combined water is accompanied by a slight but variable shrinkage in the clay, which reaches its maximum some time after all the volatile matters have been driven off.

In many clay analyses the chemically combined water is determined as loss on ignition, which is incorrect if the clay contains carbon dioxide, sulphur trioxide, or organic matter, all of which are driven off, in part at least, at a dull red heat.

### EFFECTS OF CARBON IN CLAY.

Carbon may be present in clay in the form of: (1) vegetable matter; (2) asphaltic carbon, and (3) fixed carbon. Only the secondand third of the groups mentioned need be considered. The first alone causes trouble when it occurs in the form of stleks or thick roots, and has to be screened out. It is, therefore, not included inwhat follows.

Carbonaceous matter often serves as a strong colouring agent of raw clays, tinging them grey, bluish-grey, or black. Indeed, so ' strong may this be that it masks the effect of other colouring agents, such *s* iron. In fact, two clays coloured black might burn red and white respectively, because one had much iron and the other none, and yet, owing to their black colour, this could not be foretold with definiteness.

Asphaltic carbon, aside from its colouring action, often causes much trouble in burning, causing black cores, or even swelling and fusing of the brick. More than this, it may keep the iron in a ferrous condition and prevent the development of the best colour effects in the ware.

The reason for this is due to several causes.

Carbon has a strong affinity for oxygen. much stronger than that. of iron, therefore as long as it remains in the clay it will monopolize the supply of oxygen and keep the iron in a ferrous condition, the form in which much of it is, in grey or black clays and shales. Now, in burning a clay, one of the aims of the clay worker is to get the iron into a ferric condition, so as to fully develop its colouring properties and prevent other troubles. As long as any carbonaceous matter remains the oxidation of the iron is prevented or retarded, and consequently the carbon must be burned out.

The experiments of Orton and Griffin have shown that between 800° and 900° C is the best temperature interval for burning off the carbon, as below this its oxidation does not proceed as rapidly, and above this there is danger of vitrification beginning, and the oxidation being stopped.

The method of procedure would, therefore, be to drive all moisture out of the clay first, then raise the heat as rapidly as possibleto a temperature between 800° and 900° C, and hold it there until: the ware no longer shows a black core denoting ferrous iron.

In order to burn off the carb h and oxidize the iron, hir supplying oxygen must be drawn into the kiln during burning, for the gases of combustion from the fuel will supply none. Oxidation may be accelerated by increasing the amount of air entering the kiln, and by reducing the density of the clay as much as possible. In onse this is not done, and the pores of the clay close up before all the carbon is burned off, it also interferes with the expulsion of sulphur present which may result in a swelling of the clay. This may be even followed by complete fusion of the interior of the mass, caused by the formation of an easily fusible ferrous silicate. When the carbon is all burned off the iron has a chance to oxidize. If the clay contains much asphaitic carbon the oxidation must be carried on with as little air as possible, otherwise the hoat generated by the burning hydrocarbous may be so intense as to vitrify the ware beforo the oxidation is completed.

Since dense clays are more difficult to oxidize than those which are porous, the process of manufacture may also influence the results, and in this connexion it has been found that bricks made by the sof mud process are most rapidly oxidized, followed by either the stiff mud or dry-press (there being no difference between the two), and lastly by the semi-dry-press.

Effect of Water on Black Coring.—It is often stated by brickmakers that black cores are caused by the brick being set too wet. This is not strictly true, and the relation is a very indirect one. While carbon burns off most rapidly between the temperatures of 800° and 900° C, it also passes off somewhat at much lower temperatures. If the brick is set wet it requires so much more heat in the early stages of firing to drive out or evaporate the water that other changes, such as the oxidation of the carbon, will be retarded, and brick begins to vitrify before the process is completed.

#### SULPHUR.

Many ciays contain at least a trace of sulphur, and some show appreciable quantities, but determinations of it are rarely made, unless the clay is to be employed for Portland cemont manufacture. As can be seen from the experiments of Seger, and more especially Orton and Staley. it may cause serious trouble, and should always be determined in the analysis of a clay.

Sulphur might be present in a clay, as:-

(1) Sulphate, such as gypsum (CSO, 2H,O), epsomite (MgSO, 7H,O), or melanterite (FeSO, 7H,O).

(2) Sulphide, as pyrite (FeS,) or marcasite (FeS,).

Few investigators have, however, given much attention to the matter.

From experiments on a Columbus black shale, running high in carbon, ferrous iron, and sulphur, Orton and Staley adopted the series of conclusions given below:---

The shale contained an average of 2.997 per cent of total sulphur, expressed as the element, of which 0.76 per cent was contained in soluble sulphates, and 2.235 in sulphides.

They conclude:-

(1) Both sulphates and sulphides experience rapid diminution by dissociation, in that portion of the burn up to 800° C, in those portions of the ware which get air freely. This loss of sulphur may amount to two-thirds or three-fourths of the amount originally present.

(2) Both sulphates and sulphides experience a further slow diminution by dissociation or oxidation, beginning at 800° C, and continuing as long as the clay structure remains porous and permeable to air. The loss of sulphur may amount to 90 per cent or more of the initial sulphur content at the end of the period, but it proceeds increasingly slowly, and would probably never become complete.

(3) In the interior portions of the clay, to which air cannot readily penetrate, the loss of sulphur may be less, and if there are any bases, such as FeO, CaO, or MgO present, with which the sulphur may combine, the sulphur is not likely to be expelled.

(4) Carbon, even in small quantities, interferes strongly with the expulsion of sulphur, which does not pass off to any extent until after the carbon goes. The clay may, therefore, have become too dense by that time for the oxidation of the sulphur to proceed, so that the carbon has virtually prevented its escape.

(5) Sulphur retained in the clay in any form, and from any cause, is not likely to cause physical disturbances in the clay until a fairly complete degree of vitrification is reached.

(6) When a clay reaches a dense vitrified condition it proceeds normally, after a longer or shorter interval, to become less dense. by reason of the development of multitudes of minute vesicles in

pr

t

0

O

c

n

g

sl

h

ec

 $\mathbf{fr}$ 

the viscous body; this process is progressive and in the end the body becomes spongy and worthless.

(7) The length of this period of dense vitrification is much shortened, and in some cases practically abolished, by the presence of sulphur compounds, which break down and evolve gases copiously, producing a prematurely spongy body.

(8) The cause of this gas evolution is chiefly the dissociation of sulphides and sulphates by silicic acid, which becomes increasingly combined with the sulphur.

(9) In clays of low sulphur content, and of favourable structure for oxidation, the amount of sulphur left in the clay at vitrification is very small. Hence the period of good structure is long, the vesicular structure develops slowly, and the clay is said to stand overfiring well.

(10) In clays of high sulphur content, or of dense structure unfavourable for oxidation, or of high content of iron and carbon, the escape of the sulphur is prevented, the clay has a very narrow period of usefulness, or none at all, and the vesicular structure becomes enormously exaggerated.

(11) While this premature and exaggerated swelling from sulphur may in aggravated cases occur in well oxidized clays, it is practically certain to occur where clays containing a partly oxidized core are allowed to reach the vitrification period.

(12) This breaking down of sulphur compounds by silicic acid is the chief or common cause of the premature swelling of black coloured clays, and the occasional cause of sudden and severe swelling of properly oxidized clay wares.

(13) The proper way to avoid the effects of sulphur in vitrifying clay bodies is to apply a deliberate and complete oxidation treatment while the clay remains porous. This will rid the clay of the greater part of the sulphur, and will prevent sudden or premature slagging of the clay by ferrous oxide, if it is true that ferrous oxidc has such a tendency, and will thus avoid, so far as possible, the conditions which favour swelling. Clays which still give trouble from swelling after this treatment must be regarded as bad clays.

REACTIONS INVOLVED IN EXPULSION OF SULPHUR.

These may be expressed briefly as follows, the simpler and most. probable ones only being given :--

Pyrite heated to 400° C, gives FeS, + heat=FeS + S.

The S in the air catches fire and burns to SO, or SO, but if liberated in a clay soft and spongy by heat it may attack FeO, CaO, or MgO. However, most of it probably escapes.

FeS exposed to oxidizing conditions might oxidize to ferrous sulphate, but further heating to  $550-650^{\circ}$  C breaks it up, leaving FeO, the latter in an oxidizing atmosphere changing to Fe<sub>2</sub>O<sub>2</sub>.

Calcium sulphate also breaks down, but at higher temperatures than ferrous sulphate and less completely. The action of carbon in restraining the liberation of sulphur is explained as follows:-

### $FeCO_{1} + 425^{\circ} C = FeO + CO_{1}$

If, now, free sulphur is liberated in the immediate vicinity, FeO + C + S = FeS + CO.

This ferrous sulphide cannot be broken up by heat alone, but only by roasting in air, or interaction with silicic acid, for as pointed out by Seger, silicic acid at high temperatures has the power of displacing all other common acids, and combining with their bases to form silicates. It thus has the power to replace sulphuric acid, and the sulphur of sulphides. He found that a bisilicate glass mixture, saturated with sulphates, showed 4 per cent sulphuric acid; while the same glass, with one more molecule of silica added and melted at the same temperature and under the same conditions, contained only 2 per cent sulphuric acid. Now, in raising the temperature of burning, the fusing matrix of a clay becomes more siliceous, resulting in the expulsion of sulphur.

### SOLUBLE SALTS.

p

i

(

W

80

81

ar

de

is

in

to

we

Origin.—It has been pointed out, in explaining the origin of clay, that in the decomposition of mineral grains in clay soluble compounds are often formed. During the drying of the clay the moisture brings these to the surface, and leaves them there when it evaporates, thus forming a scum on the air-dried ware, and sometimes a white coating on the clay after it is burned. Those found in the clay are commonly sulphates of lime, iron, or alkalis, and their formation is generally due to the decomposition of the iron pyrite frequently contained in the clay. A much greater quantity of soluble sulphates will be formed if the pyrite is in a finely divided condition and evenly distributed through the clay, but soluble compounds may also be formed without the aid of pyrite, as when car-

bonates are set free by the decomposition of silicates, such as feldspar. When the soluble compounds have formed in the green clay their presence can often be detected by spreading the dug clay out to weather, which will result in their forming a crust on the surface of the mass.

Their formation does not cease, however, when they are removed from the ground, for in some cases fresh pyrite grains remain in the clay after mixing, and if the clay is stored in a moist place these may decompose, yielding an additional amount of soluble material. One means of preventing this would seem to be the use of the clay as soon as possible after mixing.

In some cases soluble sulphates may be even introduced into the clay by the water used for mixing, for distilled water is the only kind that is free from soluble salts. All well and spring waters contain solution at least, and if these flow or drain from clays or rocks containing any pyrite they are almost sure to contain soluble salts. Those flowing from lime rocks are usually hard, on account of the lime carbonate which they contain. Still another source of soluble salts in raw clay lies in some of the artificial colouring materials which are sometimes used.

Soluble salts brought out in the drying of the clay are termed dryer-white, but do not differ in composition from those formed during burning and known as kiln-white.

Soluble sulphates are sometimes formed in burning, through the use of sulphurous fuel, that is, coal containing more or less iron pyrite. When the coal is burned part of the sulphur in the pyrite is expelled, and, uniting with the oxygen, forms sulphuric-acid gas  $(SO_s)$ . This passes through the kiln, and, if it comes in contact with carbonates in the clay, converts them into sulphates, because some substances, such as lime (CaO), have a stronger affinity for sulphur trioxide  $(SO_s)$  than for carbon dioxide  $(CO_s)$ .

It frequently happens that clay products come from the kiln apparently free from any superficial discoloration or coating, but develop one later on if subjected to moisture. This type of coating is known as wall-white. It may be derived from salts formed within the body of the ware during burning, and subsequently brought to the surface by the evaporation of moisture absorbed during rainy weather, or it may come from the mortar, either by the direct in-

8907-10

146

troduction of soluble salts from it, or by reaction between carbonates of magnesium, potassium, and sodium of the mortar, with calcium sulphate in the brick. This gives calcium carbonate.

Mäckler found that, in a series of fifty bricks examined, the sum of the sulphates of lime, magnesium, and alkalies varied from .0134 per cent to .7668 per cent.

The coatings thus far mentioned are all white in colour. In some instances, however, the product becomes covered with a yellow or green stain, which is caused either by the growth of vegetable matter on the surface of the bricks, or by soluble compounds of the rare element vanadium.

Quantity of Soluble Salts in Clays.-The amount of soluble salts present in a clay is never very great, but less than 0.1 per cent is often sufficient to produce a white incrustation.

Prevention of Soluble Salts .- The methods of prevention that have been suggested for dryer-white and kiln-white are:-

(1) Use of the clay in its unweathered condition, or before the soluble salts have time to form.

(2) Use of the clay in a thoroughly weathered condition, thus permitting removal of soluble salts by leaching.

(3) Change of the soluble salts 'n a harmless form by precipitation with barium compounds.

(4) Prevention of concentration of salts on surface of brick by rapid firing.

(5) Removal of whitewash in the kiln by using a reducing flame.

(6) Coating the brick with some combustible substance, as wheat flour, or coal tar, which burns away with a strong reducing action and removes the whitewash.

Referring in more detail to (3), it may be explained that the substance commonly added is either barium chloride or barium carbonate. When barium salts come in contact with soluble sulphates, barium sulphate is formed, a combination which is insoluble in water. This is expressed by the first of the following chemical reactions, if barium is used, and by the second, if barium chloride is employed :-

(1)  $CaSO_{+}BaCO_{-}=CaCO_{+}BaSO_{-}$ .

(2) CaSO,+BaCl,=CaCl,+BaSO,.

sol the eit bot wit

in ( use clay inte sma wha

of 1 of how wou sup bari for chlo henc quar when the : in t solut  $\mathbf{I}$ it we

this i S from heavi

orate

surfa 89

and

With

We thus see that in both cases we get compounds which are insoluble, or nearly so. If soluble sodium compounds are present, the addition of barium carbonate, or barium chloride, will form either sodium carbonate or sodium chloride (common salt), but since both of these are easily soluble in water they can be washed off without much trouble.

Method of use.—As carbonate of barium is insoluble in water; in order to make it thoroughly and uniformly effective, it should be used in a finely powdered condition, and distributed through the clay as thoroughly as possible, because it will only act where it comes into immediate contact with the soluble sulphates. While only a small quantity of barium is necessary, it is desirable to use somewhat more than is actually required.

According to Gerlach, a clay containing 0.1 per cent sulphate of lime, which is the same as 0.4 grams per pound, would need 0.6 of a gram of barium carbonate per pound of clay. For safety, however, 6 or 7 grams should be added to every pound of clay. This would be about 100 pounds for every thousand bricks, based on the supposition that a green brick weighs 7 pounds. As a pound of barium carbonate costs about 22 cents, the amount required for 1,000 bricks would be \$2.50. It is cheaper to use barium chloride, for the reason that the salt is soluble in water, and hence can be distributed more evenly with the use of a smaller quantity; the chemical reaction also takes place much more rapidly when it is used. There is this objection to it, however, that as near the theoretic amount us possible must be used; for if any remains in the clay unchanged, that is, without having reacted with the soluble salts, it may of itself form an incrustation.

In the case of a clay contrining 0.1 per cent calcium sulphate it would require 26 pounds of barium chloride per thousand bricks, and this, at 2½ cents a pound, would mean an outlay of 65 cents. With the barium-chloride treatment, chloride of lime is formed, but this is decomposed in burning.

Since, in drying moulded-clay objects, the evaporation is greatest from the edges and corners of the ware, the incrustations may be heaviest at these points, but the more rapidly the water is evaporated the less will be the quantity of soluble salts deposited on the surface. Incrustations which appear during drying are found 8907-104

more commonly on bricks made from very plastic clays, which, owing to their density, do not allow the water to evaporate quickly.

Remedy for Wall-white.—This is more difficult, but consists primarily in preventing entrance of moisture to the walls. It is suggested to make the walls as impervious as possible by the use of well-burned brick, and proper drainage and waterproofing of tho foundations. If the efflorescence appears, the walls may be painted so as to cover the efflorescence, but it may then peel off in damp spots. A coat of paraffin or linseed oil will conceal the white coating somewhat, but also darken the brick. They should also be made waterproof if possible.

#### PLACTICITY.

Definition.—Plasticity is probably by far the most important property of clay, lacking which it would be of comparatively little value for the manufacture of clay products. Seger has defined it as the property which solid bodies show of absorbing and holding a liquid in their pores, and forming a mass which can be pressed or kneaded into any desired shape, which it retains when the pressure ceases, and, on the withdrawal of the water, changes to a hard mass. The term hard, of course, refers to its hardness as compared with its wet condition, for some air-dried clays are rather soft.

### TENSILE STRENGTH.

Definition.—The tensile strength of a clay is the resistance which it offers to rupture or being pulled apart when air-dried.

Practical Bearing.—The tensile strength is an important property, and has a practical bearing on problems connected with the handling, moulding, and drying of the ware, since a high strength enables the clay to withstand the shocks and strains of handling. Through it, also, the clay is able to carry a large quantity of nonplastic material, such as flint or feldspar, ground bricks, etc.

Relation to Plasticity.—Although it was formerly believed by many that tensile strength and plasticity were closely related, this view is no longer generally accepted. High tensile strength and high plasticity often go together, but a clay low in tensile strength may have high plasticity, and vice versa.

ť

t

Measurement of Tensile Strength.—The tensile strength is measured by moulding the thoroughly kneaded clay into briquettes, of the same shape and size as those made in cement testing, and, when thoroughly air-dried, pulling them apart in a suitable testing machine.

### SHRINKAGE.

All clays shrink in drying and burning, the former loss being termed the air shrinkage, and the latter the fire shrinkage.

Air Shrinkage.—In a clay which is perfectly dry all the grains are in contact, but between them there will be a variable amount of pore space, depending on the texture of the clay. The volume of this pore space is indicated somewhat by the quantity of water that will be absorbed without the clay changing its volume, this water filling in the space between the grains. It may be termed pore water.

The presence of more water than is required to fill the spaces between the grains produces a swelling of the mass, and in this condition each grain is regarded as being surrounded by a film of water; but while the grains still mutually attract each other the attraction is less than in the dry clay, and the mass yields readily to pressure. An excess, however, separates the clay particles to such an extent that the clay softens and runs. A clay will, therefore, continue to swell as water is added to it, until the amount becomes too great to permit it to retain its shape.

The amount of air shrinkage is usually low in sandy clays, at times being under 1 per cent in coarsely sandy ones, while it is high in very plastic clays, or in some very fine-grained ones, reaching at times as much as 12 or 15 per cent. Five or six per cent is about the average seen in the manufacture of clay products.

All clays requiring a high percentage of water in mixing do not show a high air shrinkage. The air shrinkage of a clay will not only vary with the amount of water added, but also with the texture of the materials.

Sand or materials of a sandy nature counteract the shrinkage, and are frequently added for this purpose, but, since they also render the mixture more porous, they facilitate the drying as well, permitting the water to escape more readily, and often reducing the dan-

ger from cracking. If the sand added to dilute tr., surinkage is refractory it also aids the clay in retaining its shape during burning.

h

Fire Shrinkage.—All clays shrink during some stage of the burning operation, even though they may expand slightly at certain temperatures. The fire shrinkage, like the air shrinkage, varies within wide limits, the amount depending partly on the quantity of volatile elements, such as combined water, organic matter, and carbon dioxide, and partly on the texture and fusibility.

Fire shrinksge may begin at a dull red heat, or about the point at which chemically combined water begins to pass off, and reaches its maximum when the clay vitrifies, but does not increase uniformly up to that point. The clay worker, however, always tries to get a low fire shrinkage, using a mixture of clays if necessary in order to prevent cracking and warping. After the expulsion of the volatile elements the clay is loft in a porous condition, until the fire shrinkage recommences.

#### FUSIBILITY.

All clays fuse at one temperature or another, the temperature of fusion depending on (1) the amount of fluxes; (2) the size of grain of the refractory and non-refractory particles; (3) the homogeneity of the mass; (4) the condition of the fire, whether oxidizing or reducing; and (5) the form of chemical combination of the elements contained in the clay.

When clays undergo a fusion process they do not soften at once, but melt with comparative slowness. This is not surprising when we consider their heterogeneous composition, and may account for their slow softening, as one kind of mineral after another fuses. As soon as a softening of one or more of the mineral grains occurs, interreactions between the different ones begin, the number involved increasing until all constituents of the mass are involved. In most cases no reaction occurs between any of the grains until one melts, but it is not necessary to reach the fusion point of each before it can react with the others.

Incipient Vitrification.—In this stage the clay has softened sufficiently to make the grains stick together, and enough to prevent the

recognition of any, except the larger ones. The particles have not, however, softened sufficiently to close up all pores of the mass.

Complete Vitrification.—A further heating of the clay, through a variable temperature interval ranging from about 27.7° O (500° F) to 111.1° C (200° F), or sometimes even more, produces an additional softening of the grains sufficient to close up all the pores and render the mass impervious. Clays burned to this condition of complete vitrification show a smooth fracture, with a slight lustre. The attainment of this condition also represents the point of maximum shrinkage.

Viscosity.—A still further variable rise in the temperature is accompanied by both swelling and softening of the clay, until it flows or gets viscous.

It is sometimes difficult to recognize precisely the exact attainment of these three conditions, for the clay may soften so slowly that the change from one to the other is gradual.

#### SEGER CONES.

These test pieces consist of a series of mixtures of clays with fluxes, so graded that they represent a series of fusionpoints, each being a few degrees higher than the one next to it. They are so called because originally introduced by H. Seger, a German ceramist. The materials which he used in making them were such as would have a constant composition, and consisted of washed Zettlitz kaolin, Rörstrand feldspar, Norwegian quartz, Carrara marble, and pure ferric oxide. Cone 1 melts at the same temperature as an alloy composed of one part of platinum and nine parts of gold, or at 1150° C (2102° F). Cone 20 mclts at the highest temperature obtained in a porcelain furnace, or at 1530° C (2786° F). The difference between any two successive numbers is 20° C (36° F), and the upper member of the series is cone 39. Cone 36 is composed of a very refractory clay slate, while cone 35 is composed of kaolin from Zettlitz, Bohemia. A lower series of numbers was produced by Cramer, of Berlin, who mixed boracic acid with the materials already mentioned. Hecht obtained still more fusible mixtures by adding both boracic acid and lead in proper proportions to the conce. The result is that there is now a series of 61 numbers, the fusion-point of the lowest being 590° C (1094° F) and that

of the highest 1940° C (3470° F). As the temperature rises the cone begins to soften, and when its fusion-point is reached it begins to bend over until its tip touches the base. For practical purposes these cones are very successful, though their use has been somewhat unreasonably discouraged by some. They have been much used by foreign manufacturers of clay products, and their use in the United States and Canada is increasing.

The composition and fusing points of the different members of the series are given below:-

No. of Cone.	Composition.			Fusing-point.	
	(0.5 Na.O)	( 0.0 810		Degrees F.	Degrees C
·022	(0.5 Pb0 }	2 0 SiO, 1 0 B,O	}	1,004	590
.021	(0.5 Na <sub>1</sub> O) 0.5 PbO 0.1 A1 <sub>1</sub> O <sub>1</sub>	2 2 SiO	}	1,148	620
.020	(0.5 Na,0) 0.2 A1,0,	2 4 SiO	Ś	1,202	650
·019	(0.5 Na O 10.9 110	1 0 B <sub>1</sub> O <sub>1</sub>			
	(0'S No O)	1 0 B.O. 2 8 SiO.	{	1,256	680
·018	(0.5 Pb0 )	1'0 B,O,	} • • • • • • • • • • • • • • • • • •	1,310	710
017	{0.5 Na <sub>1</sub> O 0.5 PbO 0.5 A1 <sub>8</sub> O	3 0 8iO		1,364	740
·016	{0.5 Na O 0.5 PbO 0.55 Al O	8 1 SiO,		1,418	770
.015	(0.5 NaO)	8-2 SiO,			
	(A.K.N. O)	1 0 B,O,	•••••	1,472	800
·014	(0.5 Pb0 ) 0.00 AI 01	1 0 B,O,	•••••	1,526	830
.013	{0.5 Na O 0.5 Pb0 0.7 A1 O	3 4 SiO <sub>3</sub> 1 0 B <sub>2</sub> O <sub>3</sub>		1,580	860
·012	(0'5 Na O 0'5 PbO 0'75 A1 O	3 5 SiO		1,684	890
·011	(0.5 Na.0)	3.6 SiO,		1,688	920
·010	(0 5 Pb0 ) 0 8 AliOi (0 8 KiO ) 0 2 FejOi	1 0 B <sub>1</sub> O <sub>1</sub> 3 50 SiO <sub>1</sub>	•••••		
1	0.7 CaO 0.3 A1,0, (0.3 K,O 0.2 Fe,O, (	0 50 B,O,	•••••	1,742	960
·09	10.7 CaO /0.3 A1,0,	3.55 SiO <sub>4</sub> 0.45 B <sub>1</sub> O <sub>1</sub>		1,778	970
·08	0 3 K,0 0 2 Fe <sub>2</sub> O <sub>2</sub> 0 7 CaO 0 3 A1.0.	3 60 SiO <sub>2</sub> 0 40 B <sub>2</sub> O <sub>3</sub>		1,814	990
.07	10.3 K,O 10.2 Fe,O,	3.65 SiO, )		1,850	1,010
-06	10.3 K,O 10.2 Fe,O,	0.35 B.O.			
	0'7 CaO 10'3 A1,0	0 30 B.O.	•••••••	1,886	1,030
.02	0.7 CaO JO 3 A1.0.	0 25 B,O,	• •••••	1,922	1,050
.04	$ \begin{cases} 0.3 K_1 O \\ 0.7 CaO \\ 0.3 A1.O_1 \end{cases} $	3.80 SiO <sub>1</sub> 0.20 B <sub>2</sub> O <sub>1</sub>		1,958	1,070
.03	[0 8 K,0 10 2 Fe,0, ]	3 85 SiO,		1,904	1.090
.02	(0'8 K,0 ) 0'2 Fe,O, (	0.15 B <sub>2</sub> O <sub>3</sub> / 3.90 SiO <sub>2</sub> /			
-	10.7 CaO JO.3 A1,0, 1	0 10 B,O,	****	2,030	1,110

COMPOSITION AND FUSING-POINTS OF SEGER CONES.

## CLAY AND SHALE DEPOSITS 153

# COMPOSITION AND FUSING POINTS OF SEGER CONES.

4

No. of Cone.		Composition.	Fusing-point.						
			Degrees F.	Degrees C					
.01	10.4 COO	$ \begin{cases} 0 & 2 \ Fe_1O_1 \\ 0 & 8 \ A1_1O_1 \\ 0 & 06 \ B_1O_1 \\ \end{cases} \cdots \cdots \cdots \cdots $	2,066	1,180					
1	(0.3 K <sub>1</sub> O) (0.7 CaO) (0.8 K <sub>1</sub> O)	<b>0.2 Fe<sub>3</sub>O<sub>3</sub> 4</b> SiO <sub>3</sub> <b></b>	2,102	1,150					
2	$\begin{cases} 0.3 \text{ K}_1\text{O} \\ 0.7 \text{ CaO} \end{cases}$	0 1 Fe <sub>1</sub> O <sub>1</sub> { 4 SiO <sub>1</sub> }	2,138	1,170					
8	$\begin{cases} 0.3 \text{ K}_{1}\text{O} \\ 0.7 \text{ CaO} \end{cases}$	$ \begin{cases} 0.05 \ Fe_1O_1 \\ 0.45 \ Al_1O_1 \\ \end{cases} 4 \ SiO_2 \\ \end{cases} $	2,174	1,190					
4	0.8 K.O 0.7 CaO	0.5 A120, 4 SiO2	2,210	1,210					
5	0.8 K <sub>2</sub> ()	0.5 A1,0, 5 SiO,	2,246	1,230					
6	0-3 K10	0.6 A120 6 SiO		1,250					
-	0-3 K <sub>2</sub> O	0 7 A1,0, 7 SiO,		1,270					
	0.3 K,0	0'8 A1,O1 8 SiO1	2,854	1,290					
	0 3 K,O 0 7 CaO	0.9 A1,O1 9 SiO,		1,310					
	(0.8 K.O	1 0 A1,0, 10 SiO,		1,330					
	0 7 CaO 0 8 K <sub>2</sub> O	1 2 A1,O1 12 SiO1	2,462						
	0.7 CaO (0.3 K <sub>2</sub> O (0.7 CaO	1'4 A1,0, 14 SiO,	2,498	1,350					
3	(0.3 K.O)	1.6 A1,0, 16 SiO,		1,870					
	0.7 CaO		2,534	1,390					
	0.7 CaO	1 8 A1 <sub>1</sub> O <sub>1</sub> 18 SiO <sub>1</sub>	2,570	1,410					
1	0 7 CaO	2 1 A1 <sub>2</sub> O <sub>2</sub> 21 SiO <sub>2</sub>	2,606	1,430					
	0.7 CaO	·2·4 A1,0, 24 SiO,	2,642	1,450					
	0 7 CaO	·2·7 A1 <sub>2</sub> O <sub>2</sub> 27 SiO <sub>3</sub>	2,678	1,470					
	0.7 CaO	-3 1 A1 <sub>2</sub> O <sub>2</sub> 31 SiO <sub>2</sub>	2,714	1,490					
	0.3 K <sub>2</sub> O 0.7 CaO 0.3 K <sub>2</sub> O	3 5 A1202 35 SiO2	2,750	1,510					
	0.7 CaU	3 9 A1 <sub>2</sub> O <sub>2</sub> 39 SiO <sub>2</sub>	2,786	1,530					
∟  {	0-3 K <sub>2</sub> O 0-7 CaO	4 4 A1 <sub>2</sub> O <sub>2</sub> 44 SiO <sub>2</sub>	2,822	1,550					
	0 3 K <sub>2</sub> O 0 7 CaO	4 9 A1202 49 SiO2	2,858	1,570					
i i i	0 8 K <sub>2</sub> O 0 7 CaO	5 4 A12O2 54 SiO2	2,894	1,590					
11	0.3 K <sub>2</sub> O 0.7 CaO	6 0 A1,0, 60 SiO,	2,930	1,610					
	0.3 K.O	6.6 A1,0, 66 SiO,	2,966	1,630					
	0 3 K.O	7.2 A1,0, 72 SiO,	3,002	1.650					
.  {	0 3 K <sub>2</sub> O 1 0 7 CaO 5	20 A1,0,200SiO,		1,670					

\$

COMPOSITION AND FUSING-POINTS OF SEGER CONES.

No. of Cone.				Our	apo	itio	a.			Fusin	e-point.
										Dogrees F.	Degrees O
85	AL JA	10	SiO.					 	• • • •	 3,074	1,690
	A1,0		SiO.					 			1.710
80	A1,0,	. 6	SiO.					 		 8,146	1.730
81	ALO.	8	NIO.					 		 3,182	1.750
82	A1.0.	4	SiO.					 		 3,218	1.770
33	A1.0	8	SiO.					 		 8,254	1.790
84	A1.0.	2.5	SiO.					 		 8,200	1.810
35	A1.0.	2	SiO.					 		 8,326	1.830
36	A1.0	1.9	SiO.					 			1,850
87											1,890
16	1										1,910
39											1.940

In actual use they are placed in the kiln at a point where they can be watched through a peep-hole, but at the same time will not receive the direct touch of the flame from the fuel. It is always well to put two or more cones of different numbers in the kiln, so that warning can be had, not only of the end point of firing, but also of the rapidity with which the temperature is rising.

In determining the proper cone to use in burning any kind of ware, several cones are put in the kiln, as, for example, numbers .08, 1, and 5. If .08 and 1 are bent over in burning, and 5 is not affected, the temperature of the kiln is between 1 and 5. The next time numbers 2, 3, and 4 are put in, and 2 and 3 may be fused, but 4 remains unaffected, indicating that the temperature reached the fusing-point of 3.

While the temperature of fusion of each cone is given in the preceding table, it must not be understood that these cones are for measuring temperature, but rather for measuring pyrochemical effects.

The cones used in the different branches of the clay-working industry in the United States and Canada are approximately as follows:--

Common brick Hard burned, common brick	
Buff face brick	
Terra-ootta	02-7 or 8
Conduits	

# CLAY AND SHALE DEPOSITS

																													 1.0	1.0		- W	
White earthenware Firebricks											٠	•	• •	•		• •	٠		۰	۰			•	•	•		1		1	1		-1	4
AA Ulten and and a second																						1.4		٠		٠		۰					
Firebricks Porcelain		٠	•	•		٠		• •	• •	•	۰	۰.																			. 1	1-1	3
Wanalala												٠	٠	٠	•		• •	1.1		1	9	• •	• •					1			010	0.0	1.0
S.OLORIPPINT	• •																														UL		~
The second secon			۰.	- 4		. 0	Ψ.		۰.																							<b>D</b> - 2	•
All and a state the										,		٠	۰	٠	٠	٠	•	• •	٠	٠	٠	0	• '	1		1			1			0_1	9
Drollin warat	• •																												4.1				
Stoneware, Electrical porselain Newer pipe.					•		9	٠	•		• •	*	*	*	۰.	۰.			1													3-7	τ.
it and allow											 					٠						٠	٠			1		•		1		-	
NAME OF DESIGNATION		8.9		۰.	· ·																												





# APPENDI


boratory umber.	Field Number.	LOCALITY.	Per cent Water Sequired.	Air Shrinkage,	
					Fire Shrinkag
1505	15	Shale, near Victoria Mines P. O., Sydney		5.0	
$1511 \\ 1518 \ a)$	41 (a)	Shale, near Victoria Mines P. O., Sydney Drift clay and shale mixture, New Clasgow. Mixture, Coxheath faluite and Museum and	15.4	5 0 5 9	
1523	22	Mixture, Coxheath felvite and Hussey clay. Yellow clay, Mira River Brick Works Shale, west of Black point, under Lloyd Seam, C.B Lower 3 feet of shale, Cranberry head, C.B Layer, 3 feet thick, 6 feet from top, shale at Crauberry head Upper part of shale bed, Cranberry head, C.B Shale, east side of Oxford point, C.B.	17.0	5.6	-0
1530	11	Shale, west of Black point, under Lloyd Seam C B	2412	3·1 4·0	-0
1531 1532	875	Lower 3 feet of shale, Cranberry head, C.B		4.0	31
533	5	Unner part of shale had Cramborn hand G D		51	0.
534	29	Shale, east side of Oxford point, C.B.	17.0	5.0	0
535 1536	31	Shale, éast side of Oxford point, C.B. Shale with Crawley seam, Big Bras d'Or, C.B. Shale with coal, near Black Rock point, Big Bras d'Or Shale on shore of Sydney harbour, 500 feet north of Victoria Mines P () Black shale, near ford on McLullan brock North Cherry Cherry	11.0	4.0	1.0
537	32 33	Shale with goal man Died, D. 1.		6.6	1
538	34	inale with coal, near black Rock point, Big Brasd'Or		4.3	0.
539	17	Shale on shore of Sydney harbour, 500 feet north of Victoria Mines P ()	·····	4.7	0.
540 542	40	CL-1. 1) I I I I I I I I I I I I I I I I I I		3.7	0.
544	40 38	Shale near Marine Harris D. 114 WRENDITY	13.2	1.3	0.
545	36	Shale, Bear head, south of Hawkeebury	18.6	3.9	0
646	20	Shale, about 14 miles east of Lower Barachois, C. B	22.0 17.6	415	-0
547 548	19 18	Red shale, about 11 miles east of Lower Barachois, C.B.	11 0	4.1	0
549	39	Shale from first cove, east of Lower Barachois, C.B.	13.8	5.0	
550	46	Shale, East River, opposite Allan shaft New Clasgow	17.6		0
551	51	Shale on brook between New Glasgow and Woodburn.	16.8	3·3 6·0	0.
552 568	16 86	Shale, near Victoria Mines P.O.	13.0	4.2	5
570	70	Shale, near Victoria Mines P.O		5.0	11
571	70 72 56	Green shale, south of Port Hood.	22·0 33·0	6.0	-0:
572 574	56 80	Fireclay, Shubenacadie	24.2	6·0 7·0	0.
575	71	Fireclay, Shubenacadie Shale near sandstone quarry, north of Dorchester, N.B Shale on shore Port Hood	17.6	5.5	0-
576	81	Shale near sundations quarter month of These to the	19:4	5.0	0.
577	71 81 77 73	Shale along shore, south of Joggins	16-8 18-8	5.0	0.
578 579		Sub-carboniferous shale, south of Port Hood		3.6	- 0
580		Fireclay, Shubenacadie. Red clay, Diogenes brook, C.B.		5.8	- 0
581	57 (6)	WIIIO CIAV "	19.0	6.6	-0
583 584	57(d)	White clay Blue clay Red shale, Sackville, N. B.	22·0 20·0	6-3 7-0	-0.
585	57 (e) 57 (f)	Tidal mud. Shubeneoedie		6.0	0.
586	57 (9)	Tidal mud, Shubenacadie		1.0	
87	62 63	Shale on shore, between Inverness and Big river.	29·0 22·0	8·1 5·1	0
88	63 67 1	I dai mud, Shubenacadie. Shale, Port Hood Shale on shore, between Inverness and Big river	19.4	4.4	0
590	67 (a)	Brick clay, Baddeck C B	13.2	4.3	0.
91	67 (6) 1	Red shale near Harcourt	27:2	6 3	
i93 i94	91 U 92 S	Underclay, King mine, Minto, N.B.	13.2	5.5	0.
95	92 93 T	Shale over coal, Barnes mine, Minto.	14.4	4.6	0.
96	88 5	Underclay Shale from Chipman, N.B., at R. R. station	24.2	6.6	0.
97	···· ····   1	White surface clay, near Marshalltown.	16 6 33 0	5.2	0.
98   05			30.4	6.5	0.
06	75 F	Brick day, Middleton	18.6 ,	7.2	1.
07		Silurian shale, Arisaig	21.2	7·2 7·0	0.3
69		Silurian shale, Arisaig. Shale from Baltimore, N.B.	22.0	1.1	-0.

8907—a

# NDIX I.

	Cone 010.			Cone 03.		Cone 1.						
Fire arinkage.	Colour.	Per cent Absorption.	Fire Shrinkage.	Colour.	Per cent Absorption,	Fire Shrinkage.	Colour.	Per cent Absorption.				
0	Red buff	11+65 11+66	1:0 7:0	Brown Bright red			:					
-0.6 -0.6 3.4 5.3 0.5	Red Buff	$\begin{array}{r} 20.62 \\ 18.56 \\ 13.62 \end{array}$	1.2	Dark red	18.18	6.0 2.0	Dark red., Reddish brown,	14:06 2:42 6:08				
0-5 0-5 1-0 0-0 1-4	Red Buff	$     \begin{array}{r} 19.96 \\     14.42 \\     16.97 \\     16.64 \\     15.43 \\     \end{array} $		· · · · · · · · · · · · · · · · · · ·	••••••	510 63 716	Brown Reddish brown Red.	$\frac{1.42}{2.09}$				
0.0	Brown	13-43 13-76 15-79 10-13 19-02	1.0	Red		••••	•••••••••	•••••				
0.0 0.3 -0.2 0.0	Dark red Pink Buff Dark red	13·37 10·78 12·71 14·26	1.0	Dark red Buff	7 77	4.0	Red Buff	5.17				
0.3 0.7 0.0 0.6	Red Light red Red Light red	$     \begin{array}{r} 13^{\circ}18 \\     13^{\circ}11 \\     13^{\circ}42 \\     18^{\circ}37 \\     15^{\circ}65 \\     \end{array} $	1.6  5.0 5.6	Reddish brown Dark red	5·84 9·36	5.0	Dark red.	719 				
5.9 11.6 0.4 0.3	Red Cracks and w Pink Buff	6.91			····· 9·24							
	Red Red Pink	20.19 13.15 13.69 13.90	5°6 5°0 6°0	Dark red	3.78 4.11 3.62	· · · · · · · <b>· · · · ·</b>	White					
$ \begin{array}{r} 0.0 \\ -0.3 \\ -0.6 \\ -0.9 \\ 0.1 \end{array} $	"	13.50 15.70 14.23 13.66	6·3 4·3 2·0 0·0	"Reddish brown White Pink	$     \begin{array}{r}       1 \cdot 32 \\       8 \cdot 20 \\       11 \cdot 00 \\       12 \cdot 03     \end{array} $	2.0		10:74				
-0·2 -0·6	Reddish buff	13·72 11·97 14·74 19·00	1°0 4°0 7°0	Reddish brown.	12·41 6·73 1·98			•••••				
-0.8 0 -0.4 1.2	Buff. Reddish buff Pink	18.06 16.01 16.72 16.02	7·7 3·0 0·0 8·6	Pink	5·42 8·88	· · · · · · · · · · · · · · ·		· · · · · · · · · · · · · · · · · · ·				
	Red Buff. Light red Pink	13.51 10.11 11.60 13.27	0.3 1.6 4.0 4.0	Dark red Red Light red Red	9·24 6·85 5·29 7·38		Dark red.	1°30 0°75				
0.0 0.3 1.3	Dark buff White Pink Red Light red	12.52 25.94 21.83 13.41 21.36	5.7 1.6 1.6 5.3 2.0	White Red	17.10 5.85	5.0	Cream	12.64				
-0.8	Red	15·41 15·52		o Swelled up			••••	· · · · · · · · · · · · · · · · · · ·				

### WET MOULDED.






		annen en					í					$\mathbf{A}$	PPEN
	Freid Number.	Locality.	Per cent water required.	Average tensile strength, lis,	For over through 200 Mesh.	.Air Sürinkage.	Fire Shrinkage.	Cone (10) Colour,	Per cent Absorption.	Fire Shirinkage.	Cone 05, Cologr,	Per cent Alworytion.	Fire Fire Poly Poly Poly Poly Poly Poly Poly Poly
1604	Brick clay, Elmas Shale, Standard I Shale, Intercolon Shale, one mile w Shale, run of ban Shale un-ler sand Shale un-ler sand Shale un-ler sand Shale un-ler sand Shale nuder midd. The same, ground fine Shale east of entra Same, ground fine Shale east of No. 2 Shale, Coal brook, Brooks lower shale Red shale, Cranbea Pottery clay, sont Yellow clay, No. 3 Fireclay, Shubenaa Blue clay, Mira Ri Glacial clay, Mira Ri Clay over end clay at 1 Brick mixture, Elm Top clay, Hussey d Shale, south of Mol Shale, north of Judi Clay over Cal, Beersvi Clay over coal, Bee Brick clay, Frederic Shale, north of Judi Clay over 13 ft, sear Shale, north of Judi Clay over coal, Kee Shale, north of Judi Clay over Cal, Frederic Shale (rug, Murphy 1 Red shale, Weldon c Underclay, Can. Coa Shale over coal, Can. Weathered shale, Fit	y, northeast of Woodburn Station. Atlantic Coal Co., Port Morien. Iale. Drain Pipe Co., New Glasgow. ial Coal Co., Weitville. est of Woodburn. k, Cranberry head, C.B. stone, Ashby pit, Sydney. Point P.O., C.B. siding. ie coal, west side of Black Print, C.B. coarse. south of Allen shaft, New Glasgow. ry head. of Elmsdale. Colliery, Nova Scotia Coal Co. adie. ver Brick Works, C.B. non harbour. o mine, C.B. ra River Brick Works, C.B. non harbour. seam, Stellarton. Pottery, south of Elmsslale. neadle. ry Klast. State pod, Inverness. Isaac pond, Inverness. Ile, N.B. 4, C.B. rederick brook, Albert Mines, N.B. i Coallan brook, Inverness. Frederick brook, Albert Mines, N.B. 1 Co., Salmon bay, N.B. Coal Co., Salmon bay, N.B. Coal Co., Salmon bay, N.B. N.B	$\begin{array}{c} 15\cdot 4\\ -30\cdot 5\\ -30\cdot 5\\ -17\cdot 6\\ -13\cdot 0\\ -22\cdot 0\\ -22\cdot 0\\ -22\cdot 0\\ -23\cdot 8\\ -15\cdot 5\\ -15\cdot 5\\ -15\cdot 5\\ -15\cdot 5\\ -15\cdot 5\\ -17\cdot 6\\ -17\cdot 6\\ -17\cdot 6\\ -15\cdot 5\\ -17\cdot 6\\ -20\cdot 8\\ -20\cdot 8\\ -20\cdot 8\\ -20\cdot 8\\ -20\cdot 8\\ -20\cdot 2\\ -21\cdot 2\\ $	$\begin{array}{c} 64\\ 143\\ 167\\ 60\\ 190\\ 85\\ 148\\ 230\\ 75\\ 50\\ 75\\ 50\\ 75\\ 50\\ 75\\ 88\\ 230\\ 75\\ 146\\ 38\\ 57\\ 58\\ 88\\ 57\\ 226\\ 75\\ 129\\ 44\\ 110\\ 75\\ 60\\ 922\\ 226\\ 64\\ 129\\ 222\\ 64\\ 129\\ 222\\ 64\\ 129\\ 129\\ 129\\ 129\\ 129\\ 129\\ 129\\ 129$	399124666100 2 6268667776592357050882258346264 51 20868761 3991268666100 2 62686667776592357050882258346264 264660 6544761	$\begin{array}{c} \mathbf{\hat{r}_{0}} \\ \mathbf{\hat{r}_{0}} \\ \mathbf{\hat{r}_{2}} \\ \mathbf{\hat{r}_{1}} \\ \mathbf{\hat{r}_{2}} \\ \mathbf{\hat{r}_{2}} \\ \mathbf{\hat{r}_{1}} \\ \mathbf{\hat{r}_{2}} \\ \mathbf{\hat{r}_{2$	4.0 0 0 0 0 0 0 0 0 0 0 0 0 0 0 0 0 0 0	te	$\begin{array}{c} 12^{\circ}75\\ \cdot 17^{\circ}25\\ \cdot 13^{\circ}60\\ \cdot 14^{\circ}20\\ \cdot 15^{\circ}01\\ \cdot 12^{\circ}60\\ \cdot 15^{\circ}01\\ \cdot 12^{\circ}49\\ \cdot 12^{\circ}49\\ \cdot 12^{\circ}49\\ \cdot 16^{\circ}24\\ \cdot 12^{\circ}72\\ \cdot 16^{\circ}24\\ \cdot 12^{\circ}72\\ \cdot 16^{\circ}24\\ \cdot 12^{\circ}72\\ \cdot 15^{\circ}11\\ \cdot 11^{\circ}42\\ \cdot 14^{\circ}66\\ \cdot 12^{\circ}72\\ \cdot 15^{\circ}11\\ \cdot 11^{\circ}46\\ \cdot 12^{\circ}72\\ \cdot 15^{\circ}11\\ \cdot 11^{\circ}46\\ \cdot 12^{\circ}72\\ \cdot 14^{\circ}66\\ \cdot 12^{\circ}72\\ \cdot 14^{\circ}66\\ \cdot 12^{\circ}72\\ \cdot 12^{\circ}72\\ \cdot 12^{\circ}72\\ \cdot 14^{\circ}66\\ \cdot 10^{\circ}11^{\circ}45\\ \cdot 14^{\circ}46\\ \cdot 10^{\circ}11^{\circ}45\\ \cdot 14^{\circ}46\\ \cdot 10^{\circ}11^{\circ}45\\ \cdot 14^{\circ}45\\ \cdot 15^{\circ}74\\ \cdot 15^{\circ}74\\ \cdot 15^{\circ}74\\ \cdot 15^{\circ}74\\ \cdot 15^{\circ}74\\ \cdot 15^{\circ}91\\ \cdot 11^{\circ}36\\ \cdot 5^{\circ}91\\ \cdot 11^{\circ}36\\ \cdot 5^{\circ}91\\ \cdot 15^{\circ}91\\ \cdot 15^{\circ}9$	3 0 3 0 3 3 9 6 3 6 2 0 1 3 4 3 2 0 1 3 4 0 1 5 3 6 1 5 5 6 6 1 1 5 7 5 6 6 6 1 1 5 7 5 6 6 6 1 1 5 7 5 6 6 6 7 5 7 5 6 6 6 7 5 7 5 6 6 6 7 5 7 5 6 6 6 7 5 7 5 6 6 7 5 7 5 6 6 6 7 7 5 6 6 7 7 5 6 6 6 7 7 5 6 6 7 7 5 6 6 7 7 5 6 6 7 7 7 6 6 7 7 7 6 6 7 7 7 6 6 7 7 6 6 7 7 7 6 6 7 7 7 6 6 7 7 7 6 6 7 7 7 6 6 7 7 7 6 7 7 7 6 7 7 7 6 7 7 7 6 7 7 7 6 7 7 7 7 7 6 7 7 7 6 7 7 7 7 7 6 7 7 7 7 6 7 7 7 7 6 7 7 7 7 7 7 7 7 7 7 7 7 7	Red	$\begin{array}{c} 10\ 53\\ 12\ 32\\ 2\ 22\\ 6\ 81\\ 9\ 9\ 93\\ 8\ 30\\ 6\ 75\\ 7\ 90\\ 9\ 93\\ 8\ 30\\ 6\ 75\\ 7\ 90\\ 9\ 93\\ 8\ 30\\ 12\ 62\\ 10\ 48\\ 6\ 74\\ 11\ 51\\ 8\ 43\\ 5\ 71\\ 0\ 29\\ 9\ 92\\ 6\ 52\\ 6\ 61\\ 12\ 20\\ 0\ 42\\ 4\ 23\\ 9\ 92\\ 6\ 52\\ 6\ 61\\ 12\ 20\\ 0\ 42\\ 4\ 23\\ 9\ 92\\ 6\ 52\\ 6\ 61\\ 13\ 19\ 6\\ 8\ 81\\ 7\\ 16\ 9\ 81\\ 6\ 71\\ 3\ 69\\ 3\ 30\\ 9\ 3\ 30\\ 9\ 3\ 50\\ 9\ 3\ 50\\ 9\ 50\\ 7\ 70\\ 70\\ 70\\ 70\\ 70\\ 70\\ 70\\ 70\\ 70\\ 70\\$	0 White. 0 Dark red.

£

PENDIX II

WET MOULDED, Cons 03, DRY PRESS. Cone 1. Cone 3. Cone 5. Cone 9. Alsorption. Per cent Absorption Fire Shrinkage. Per cent Almorption. Colour. Per cent Absorption Colour. Fire Shrinkar Per cent Fire Colour. Per cent Alsorption. Fire Shrinkage. Colour. Colour. Colour, Cent Cone. R Dark not ..... Per 8:14 4'3 Reddish brown. Red Dark red 1.77 5.0 [Reddish frown. 1 88 6.0 Brown...... 3.52 1:54 ···00 . . . . . Brown, ... ..... .... .... 6.9 .... .... Buff. .... • • • ..... 4.0 2.7 Yellowish grey 5.7 Dark brown .... ...... 03 Red.... 2.10 .. .... . . . . . . . . 8:08 4.0 Buff..... 9 80 . . . . 03 2.3 5.6 Dark brown.... 4.80 Dark red 9.73 . . . . .... 19:00 5.042.42 1.45 . . . . . . . . . Brown..... 03 4.14 Light buff 6.46 .... 0.63 3.3 Yellowish grey. 1.35 5.0 Light huff ..... 2.0 Dark brown ..... 6:40 Red Dark red Buff 2.3 2.15 63 0.3 Bnff.... 1.3 Dark brown... Brown ..... 9.25 3.83 6.85 4 16 1.88 Reddish brown 3:43 63 1.89 2.3 Buff..... 7.62 . . . . . 8:21 Light red. .... ........... 1:30 03 Buff. ..... 10:61 9.3 Dark brown .... ..... 13 20 1 08 03 .......... . . . . . 9:70 7.0 ..... 12:08 03 Reddish brown. ..... 1:39 .......... 11:80 ..... Red..... . . . . . . 03 Dark red.....  $\frac{2.27}{5.53}$ 5.3 Dark brown.... 1-15 . . . . 9:16 .... ....... ..... · · · · · · · · · · · · · · · · ..... ......... . . . . Reddish brown ..... Red..... 03 13 52 9:00 . . . . ..... ..... ....... ..... Buff. Dark red .......... Red. 7:57 4.0 . Buff..... ..... 5.0 Dark brown ... 03 2.04 ..... 9 10 Reddish brown .. 0.03 . . . . .... Reddish brown. D'0 Brown Dark red..... .. .... ...... ..... ... .... .... 03 14:20 3.62 ... ... White ..... 0.80 . . . . . . . . . . . . . . . 2.0 Cream, . . . . . . . . . . . . . ..... 03 Buff. .... ..... 12:05 .... 12.10 . . . . . . . . . . . . . . . . 3.0 Buff..... 03 Red .... Dark red. ..... Buff. 9.37 6 6 3 6 Dark brown.... 7 3 Yellowish brown 1 0 Dark brown.... 9.95 Dark red..... 3'0 Creani. 6.05 9.10 03 10 19 0.44 9100 4.0 Buff..... 4:52 03 Buff..... Dark brown.... . . . . . . . . . . . . . . . . ···+·+i 1.87 ...... 6.29Cream..... 0.27 . . . . . . . . . . . . . . . . . .... .... ...... ..... 15:75 Red Reddish brown. 03 ...... ...... . . . . . . 4.37 Reddish brown. 5.7 ..... \*\*\*\* 15:06 ..... 0 4.0 Dark brown.... 03 4.93 9.00 .... • • 2.26 15.60 ..... . . . . 03 Yellowish brown Dark buff. .....  $\frac{1.14}{2.25}$ . . . . . . 12:59 Buff. Reddish brown 03 6-6 ........... Dark brown .... Brown ..... . .. ..... ...... 8.78 Reddish brown. 0.00 7-3 10-0 Drah..... Mottled brown ... 03  $3.18 \\ 7.12 \\ 1.62$ 0.00 12:20 6.6 0.00 5.0 Drab..... Brown 1.80 bark red. 5.0 . ....... ... 03 . ............. 0.00 ..... .... 0.00 Buff. Pink. Mottled red. 10:01 .. ... ..... leddish brown. 63 7.6 Dark brown . . . . . . . 4:30 . . . ................. 10:90 . . . . . . . 0 07 03 ..... •• 1:51 12.6 Reddish brown . . . . . . . . . . . . 11.68 ark buff..... 03 ...... 0.11 0.70 7.0 5.3 6.3 Drab. • • • • • • | • • • • • 12.60 .... 7.0 Brown . . . . . . . . . . . .. ... ..... 03 Reddish brown. 0.00 13 37 ..... ............ Brown ..... 7:45 6 3 Drab..... ······  $7.32 \\ 7.00$ 5-3 Pink. 0.00 63 12:96 \*\* Red..... 0.00 • • • • • • • • • • ark brown ... + 7.3 Reddish brown. ..... 0.05 ed ..... 5.41 ..... Dark bnff..... . . . . . ..... .. ..... 1 6.4 5.00 9.0 Red brown..... . . . . . 3.66 ..... ............. Mottled pink.... . . . . . .... 2.96 . . . . . . ..... . . . . bite. ..... ...... 0.29 • • • • • • • ..... ... . ............ 2.95 ..... ..... 03 6 0 White Dark red ..... . . . . . . 15 92 ... 0.91 . . . . . . 7.41 ..... ..... .. ..... 7.0 Cream. Reddish brown 13 15 .... ..... Dark brown ... 7 71 03 6.43 8.0 Cream. ..... 2:63 2 3 7.3 Crean..... ..... .... ..... Dark red..... . . . . 4.89 03 0.75 .... .... .... 4 34 3.3 . . . 8.16 ..... ..... 3 6 Red brown..... 1 Cream.... . . . . . 3:19 ..... . . . . 14.78 5.0 Cream..... ..... 2.4 ..... 8.87 . . . . . . . . . . . . . . . . . . 2.6 Cream 8.09 4.3 Red brown 1.4 ..... 2.6 • • • • • • • 7.7 ...... . . . . . . . . ·am..... 11.00 . . . . . . . . . . . . . . . Reddish brown. 0.58 7 69 13 76 1 ..... 113 ..... 4 33 Speckled buff ... .... 4.3 1.6 Red brown..... 1.4 Buff...... 10.0 Buff. Light red. . . . . . . . 633 1.4 5.00 1 0 Buff ..... . . . . . . . 03 2.0 Buff ..... . ... ........ • •• 15.34 . . . . . . . . Bnff. .... 2.33 Buff ..... 03 14:41 8:0 ..... 9'4. . . . . . . . .................

••••



# INDEX.

419 14 1	PAGE.
Alkalis in clay	137
Analyses, F. G. Walt.	103
"H. A. Leverin, iron in shales	194
" rational of clave	100
" rational, of clays	131
" ultimate, of olays	129
Analysis, clay, Murphy brook.	83
Shubenacadla.	87
Annapolis Royal, clay deposit at	79
" manufacture of brick at	
Annapolis Valley series	
Annapolis Valley region	71
Anthony, M., boring on property of	85
Antigonish, brickyards at	66
Aspestio, clay suitable for	52
Avonport, brick making at	100
" clay at	100
" clay at	71

# 

Baddeck, olay in vicinity of	63
	63
Barlum preventive of coluble colta	
Barlum, preventive of soluble salts	146
Barnes coal mine, shale procured from	23
Battye Brick Co	102
Beersville, N.B., shals at	95
Black point, shale at	
"I Deale whether the second se	30
" Rock point	34
Bonar point, shale at	33
	29
" tests of	
" " methods amplement	W
" methods employed	07
results	14
Brickmaking, clay suitable for.	89
Brooks, George, brickyard at New Glasgow	
if if it inchische at	03
" " iron in shale at 1	36
Buokler Brick Co	99
" " Annapolis, result of tests	10

# С

Calcite	in	clay		••	•• •• •	•		•	••	••	••	••	•••	•••	••	••		128
Campbe	u,	C. L.,	CIRY	on	prope	rty	b1	••	••	••	••	• • •	••	• • •	•••	••	••	63
Canadia		COAL CO	orpora	CIO	<b>n</b>			••	••		••	••	• •	• • •	••	••	••	91
d'about	2-	-1			iron	in	shale	•••	**	• •	••	••	••	••	••	••	••	136
Carbon	IN	clay	•••••	••	•• ••	••	** **	••	••	• •	••	• •	••	••	••	• •	• •	140
							157											

Carboniferous, lower, in New Brunswick					-
"Westville	Carb		• •		
Chemical analysis of clays.       159         Chipman, shale deposit at.       160         "best in Nova Scotia.       110         "best in Nova Scotia.       110         "chemical changes in.       120         "drift or boulder.       121         "fusibility of.       121         "marine.       122         "minerals in.       123         "minerals in.       125         origin and properties of.       126         "itare in Canada.       128         "itare in Canada.       128         "itare in Canada.       129         "itare in Canada.       129         "itare in Canada.       129         "itare in Canada.       131         "edimentary.       131         "itare		snale at Harcourt			
Chipman, shie deposit at		" " Westville			
Chipman, shale deposit at	Chen	tical analysis of clave	• •		129
Clay, Zolian.       120         best in Nova Scotia.       51         earbon m, effect of.       160         chemical analysis of.       120         chemical changes in.       121         citasification of.       121         driff or boulder.       121         fusibility of.       121         fusibility of.       120         marine.       123         marine.       126         origin and properties of.       126         origin and properties of.       126         origin and properties of.       126         results of tests.       42, 32, 35, 45, 35, 39, 62, 63, 64.         results of tests.       42, 32, 35, 45, 35, 39, 62, 63, 64.         set in results of tests.       42, 32, 35, 45, 35, 36, 99, 62, 63, 64.         substances pice at in.       129         substances pice at in.       131         substances pice at in.       131         substances pice at in.       132         substances pice at in.       131         substances pice at in.       131         subphur in.       131         subphur in.       131         subphur in.       131         substances pice at in.       131 </td <td></td> <td></td> <td></td> <td></td> <td></td>					
"best in Nova Scotia					122
carbon in, effect of.       140         chemical analysis of.       129         chemical changes in.       129         classification of.       129         drift or boulder.       121         restarine.       67, 76, 71, 73, 98, 97, 93, 100, 106         food-plain and terrace.       121         food-plain and terrace.       122         food-plain and terrace.       126         marine.       126         origin and properties of.       128         residual.       126         residual.       126         ' iare in Canada.       128         results of tests.       .42, 52, 53, 54, 58, 59, 62, 63, 64         '' iare in Canada.       129         '' sedimentary.       118         '' classification of.       119         '' shrinkage of.       119         '' shrinkage of.       129         '' soluble salts ir       129         '' soluble salts ir       129         '' strinkage of.       129					51
chemical analysis of.       139         chemical changes in.       139         classification of.       131         restuarine.       131         restuarine.       131         restuarine.       131         restuarine.       131         fully of.       131         restuarine.       131         fully of.       136         marine.       139         minerals in.       132         origin and properties of.       135         plasticity of.       146         " lare in Canada.       138         residual.       136         " lare in Canada.       138         results of texts.       42, 32, 35, 54, 56, 59, 62, 63, 64, 64, 68, 69, 70, 71, 73, 80, 61, 82, 85, 84, 52, 85, 97, 97         sedimentary.       138         " classification of.       139         subtances pite* 41 in.       131         subphur in.       149         subphur in.       141         " substances pite* 41 in.       141         " substances pite* 41 in.       131         " subphur in.       149         " subphur in.       140         " various deposits described.       37, 41, 42, 23, 51,	()				
chemical charges in					
charmical changes in					
classification of					
article article.					
food-plain and terrace.       131         fusibility of.       156         marine.       119         mechanical changes in.       123         minerals in.       123         minerals in.       125         origin and properties of.       115         plasticity of.       126         iare in Canada.       116         '' tare in Canada.       118         '' cassification of.       118         '' classification of.       119         soluble salts ir       131         '' classification of.       131         '' subtances picewatt in.       135         subtances picewatt in.       136         '' various deposits described.       37, 41, 42, 43, 51, 60, 65         '' various deposits described.       37, 41, 42, 43, 51, 60, 65         '' various deposits described.       136         '' various deposits described.       137         '' various deposits described.       137         '' vitrification of.       150         '' various deposits described.       140         '' various deposits described.       150         '' various deposits described.       17, 72, 75, 80, 96         '' various deposits described.       17					
noodepint and torrace	**	estuarino	8, 1	100,	105
"fusibility of	**	flood-plain and terrace	• •		121
"marine	**				150
mechanical changes in	**				119
minerals in.       125         origin and properties of.       115         plasticity of.       148         residual.       118         "esidual.       118         "esidual.       118         "esidual.       118         "esidual.       118         "esidual.       118         "esults of tests.       42, 52, 53, 54, 55, 59, 62, 63, 64.         68, 69, 70, 71, 73, 80, 81, 82, 85, 86, 92, 95, 97         schimentary.       118         "elassification of.       119         shrinkage of.       144         substances picebalt in.       131         sulphur in.       141         swamp and lake.       120         "tensile strength of.       149         various deposits described.       37, 41, 42, 23, 51, 60, 65,         "viscosity of.       151         "tirification of.       150         water in.       138         Coal Measures.       24, 95         Coal Measures of N.B.       90         Colonial Coal Co.       41         Concretions, formation of in clay.       124, 137, 128, 129         Connor. M. F., analysis of clay by.       51, 62, 67         Coxheath mountain, pook					123
arise in and properties of.       115         plasticity of.       148         "residual.       116         "are in Canada.       116         "seults of tests.       42, 52, 53, 54, 55, 59, 62, 63, 64, 68, 69, 70, 71, 73, 80, 61, 52, 65, 66, 92, 65, 97         "sedimentary.       118         "classification of.       119         shrinkage of.       149         soluble salts ir       144         substances pressat in.       131         sulphur in.       131         sulphur in.       132         "social deposits described.       37, 41, 42, 43, 51, 60, 65, 66, 67, 66, 71, 72, 75, 80, 96         "viscosity of.       131         "viscosity of.       138         Clay-bearing formations.       17         Coal Measures.       41         Concretions, formation of in clay.       124, 137, 126, 129         Connor, M. F., analysis of clay by.       51, 52, 57         Correations, boring on property of.       77         D       D					125
" plasticity of	**				
plasticity of					
" iare in Canada					
"results of tests					
68, 69, 70, 71, 73, 80, 81, 82, 85, 84, 92, 95, 97         "edimentary					110
"sedimentary		results of tests	э,		
"       classification of					
************************************			••	••	
"soluble salts ir       144         "substances prevent in	•#	CIRBRICATION OI			119
"soluble salts ir       144         "substances prevent in	**	shrinkage of	••		149
"substances prevent in	**				144
"sulphur in	**				131
"swamp and lake	**				141
"tensile strength of	**				120
"various deposits described	**				149
66, 67, 68, 71, 72, 75, 80, 96         "viscosity of		tensile strength dananihad 97 41 49 18 81	60	65	
"viscosity of					-
"vitrification of					
"water in					
Clay-bearing formations.       17         Coal Measures.       24, 95         Coal Measures.       90         Colonial Coal Co.       41         Concretions, formation of in clay.       124, 127, 128, 129         Connor, M. F., analysis of clay by.       124, 127, 128, 129         Contor, M. F., analysis of clay by.       18, 14         Cranberry head, shale at.       27         D       D         Deal, Norman, boring on property of.       16         Dewis, Mr., boring on property of.       85					
Coal Measures.       24, 95         Coal Measures of N.B.       90         Colonial Coal Co.       41         Concretions, formation of in clay.       124, 127, 128, 129         Connor, M. F., analysis of clay by.       51, 82, 67         Cocheath mountain, pooket of residual clay.       13, 14         Cranberry head, shale at.       27         D       D         Deal, Norman, boring on property of.       77         Dewis, Mr., boring on property of.       85					
Coal Measures of N.B       90         Colonial Coal Co	Clay	-bearing formations	•••	••	
Coal Measures of N.B       90         Colonial Coal Co	Coal	Measures	••	2	4, 95
Concretions, formation of in clay					90
Concretions, formation of in clay	Colo	mial Coal Co			
Connor, M. F., analysis of clay by	Con	retions, formation of in clay	17,	128	129
Conheath mountain, pooket of residual clay	Con	nor. M. F. analysis of clay by.		1, 8	2, 87
D         D           Deal, Norman, boring on property of	Con	heath mountain nooket of residual clay.		1	8, 14
D Deal, Norman, boring on property of	Car	heave head shale at			27
Deal, Norman, boring on property of	UTA	aberry meau, same at			
Devonian in Nova Scotia		D			
Devonian in Nova Scotia	Des	Norman having on property of			77
Dewis, Mr., boring on property of 85	Det	I, Norman, boring on property or			
Dewis, Brr., boring on property ort	Dev	Onian in Nova Scotla	•••	•••	

1

I

IF FFFF

F

G

G

H H H

# CLAY AND SHALE DEPOSITS

Build mining and a second		Pie
Dominion Fire Brick and Tile Co	15,	108, 104
Dominion from and Steel Co.		
Dorometter, N.D., Basin exposures at.		
Drift clays. See Pleistoc. ne; also Clay.	••	
Dryer-white.		148 148

#### E

Earthenware, clay for	4, 73, 9	16
"manufacture of in Nova Scotia	1	8
Eden siding, brickyard at.	10	6
clay in vicinity of		4
Bidekin, Elijah, early hrickyard at Wolfville.		ю.
Einedale Brick and Tile Co	. 67. 10	1
brickmaking at	10	1
clay deposit at	6	7
Elmsvale, borings for clay	7	7
Enfield, clay at	6	8
" pottery	8	3
Estuarine clays. See Pleistocone; also Clay.		
Ettar, J. A., boring on property of	8	4
Evans Mine, Minto, N.B., shale and coal at	9	4

#### F

reidepar in clay	
Felsite, use of	4
Firehrick, clay suitable for	
1 1 1 1 1 1 1 1 1 1 1 1 1 1 1 1 1 1 1 1	
large number required by Sydney steel works.	19
made in Nova Scotia	A
Fireclay	
If not always appainted with and	0
" not always associated with coal 2	
Flashed brick, how produced	5
Fletcher, Hugh 1	1
" description of Conharithmens Timester	1
" description of Carboniferous Limestone series 1	7
Flower cove, N.B., underclay at	2
Foley, J. W. and Co., pottery at St. John 10	
Frederick proof, shale deposit at	9
F. * -i-ton, hrlckmaking at	6
estuarine clay at	
Fusibility of clay	
10 and other of the second s	U

### G

Glacial clay at Moncton				
Grand Lake district, N.B., clays and shales in			••••	90
" sometimes found in clay	• • •	•••	. 124	137
	••••			

### н

Haile,	, early hrick	manufacture	hy		• ••	••	•••	 	61
Halloysite	in clay							 	125
Harcourt,	N.B., Carbon	iferous shale	at	·					94

Hawkesbury area	• •	18
Hoffman, Dr., description of haddeckite		63
Hollow blocks, shais used for		45
Huntington, Caleb, brick manufacture by		61
iluntington, Calen, prick manufacture with the terminet	50	
Hussey drift		
Imperial Coal Co		95
Intercolonial Coal Co., borings by		86
" " iron in shale	1	136
" Westville, result of tests		114
		19
Inverness field		133
Iron, great colonring agent in clays		
" ore in clay		127
" oxide, ferrous and ferric forms	••	134
" " fluxing action of	••	136
" " in clay		132
J		
Joggins field	••	54
ĸ		
Kaolin		117
Kaolinite	125	131
		33
Keating pond, shale at	•••	
Keele, Joseph, assistance of acknowledged		11
" notes on Diogenes Brook clays		65
Kiln, reducing and oxidizing fires		135
Kiln-white	.145,	146
Kilpatrick siding, log of boring near		85
King mine, iron in shale at		136
King mine, iten in same sett if it it it it it it it it		
L		
Laboratory tests, methods of making		11
Lantz and Thompson, brickyard at Elsmdale		101
Lee's brickyard, St. John		
" " result of tests	• ••	109
Leverin, H. A., analyses by	• ••	136
Lignite in clay of Musquodoboit vailey		73
" " Shubenacadie		87
Lime carbonate, effect of on clay		136
Limonite in clay	197	
		97
Louisville, brickworks at		
Lowden, hand moulded bricks made by	• ••	102
м		
McCaiium, A. L., analyses of clay		58
McCurdy, Wm., boring on property of	78	, 79
MccDonald, John, shale on property of		20
McKinnon barbour, clay in vicinity		62
McMillin, John, felsite deposit		14
· · · · · · · · · · · · · · · · · · ·	• ••	
Macphail, Prof. A., tests of brick	• ••	107

7

M M M

М

N

Ne

# CLAY AND SHALE DEPOSITS

Magnesia, effect of in ciny		PAR
Manning, John, brickmaking at Parrsboro'		
Map, Albert Mines and vicinity. Middle Musquedobait value		. 67
Middle Musanadabalt vallas		- 88
		19
the start starte note to the bay.		38
Classificity need to Hras d'Op		26
Austavast part.		40
		35
		84
		69
Marcasite		128
		. 114
Coai, Rallway and Power Co		34
Masket for clay products of Nova Scotia.		98
Ma-on, F. H., examination of Murphy brook underclay by Meiritt point, shale at.	7	5. 80
Meiritt point, shale at		34
		1. 87
Mica in clay		127
Middle Musquodoboit, borings in clay at		78
Middleton Brick Co		99
		99
		72
Miller Bros., brickyard at Eden siding		105
the cons, brickyard at Snubenacadie.	100	101
		110
Miller's brickyard, Elmsdale, result of tests.	••	111
Millstone Grit formation.		21
		23
Minto, N.B., shale overlying coal at		96
Mira gut		60
Mira river		60
		05
		05
		12
Moneton, brickworks and clay at.		97
		06
furphy brook, a rlysis of clay.		83
TOB OF DOTCHUICH AL.	-	79
		75
		78
fusquodoboit valley, clays in	. 73, '	74
N		
au Brungwich class in the state		

			ons in								
New Glasgow	Brick	and Til	e Co	•••	•••••	•••••	••••	• • •	••	••	88
New Glasgow						••••	•••••	• ••	••	••	102
8907-11			" result	01	tests.	• ••	•••••	••	••	••	112

	PAGE.
New Glasgow, brickmaking at	. 102
Nova Scotia, clay deposits and clay industry in	13, 98
" Steel and Coal Co., shale in shaft of	. 43
Breef and Coar Con, share in mart of the ter	
0	
Orton and Griffin, experiments of referred to	11, 142
Oxford point, shale ut	. 32
oniora point, control to the total of the	
P	
Paint, clay of Paint brook used as	. 76
" brook, boring for clay on	. 77
" " outcrop of underclay on	
" " thickness of clay deposit at	
Parrsboro, clay deposit at	
" early brickmaking near	
Permian, fcw clay or shale beds in	
" of New Brunswick	
Pholerite in clay	
Pictou field	-
Plasticity of clay	
Pleistocene clays	
Port Hood field.	
Pottery, clay suitable for	
"St. John, N.B., only one at	
" vellow tint, how climinated	
Preston's pottery	
Pugwash, brickmaking at	
" Lower Carboniferous limestone at	
Pyrite in clay	
" nodules in clay	, 10, 80
Q	

#### R

-

T T T T T T

U

v v

Rational analysis of clays	131
Read, Albert, brickyard at Avonport	
Reid, D. W. B., boring for clay on property of	
Ryan, M. and Son, brickmakers at Fredericton	
Ryan's brickyard, Fredericton, result of tests	111

8

St. John, N.B., clays and brickmaking	at						97, 10
Salmon bay, N.B., shale deposit at					••	••	9
Salts, soluble, in clay				••••		••	14
Sand in clay							
Sedgewick, Wm., borehole on property	y of	••••		• ••	••	••	7
Seger cones		•••••		•••••		••	15
Selenite, formation of in clay		•••••	•••••	••••		•••	12
Sewer pipe, made in Nova Scotia					• • •	••	9
" shale used for				•••••		••	

CLAY AND	SHALE	DEPOSITS
----------	-------	----------

Shale, formation of	PAGE.
Shale, result of tasts on on on on on on on on	123
Shale, result of tests	
36, 37, 39, 41, 42, 43, 45, 46, 47, 48, 49,	
50, 51, 53, 54, 56, 61, 89, 90, 91, 93, 94,	95, 96
Shales, various deposits described	
24, 25, 34, 35, 36, 37, 39, 41, 42, 43,	
45 40 17 10 10 10 10 10 10 10	. 94
Shaw, Robert, brick works at Avonport.	100
Possilt of tosts	113
Shaw's Orickyard, Middleton, result of tests	109
Surfarkage of citay	149
bruerite in clay	149
Shubenacadie, borings at	
briokmaking at	83
fireclay, age of	100
	87
" at	
similarity of to New Jersey clays	87
" shales at	20
valley, clays of	3, 83
Silica in clay.	131
Silurian in Nova Scotia.	16
Sman brook, analysis of clay from.	58
clay deposit on	57
Super, D. R., assistance of acknowledged	11
Spares Dros, prickyard at Elmadala	
Standard Drain Fipe Co	48
Tipe works.	104
Iron in clay at.	100
Stoneware, clay suitable for	130
Sulphur in clay	
Sutherland, M. E., prospecting done on Small brook.	141
Sydney area	57
Sylvester Brick and Tile Co	
Sypher, F. W. clay collected at Flores	66
Sypher, F. W., clay collected at Flower cove	92

# т

Tensile strength of clay.	• ••					••	••	••			••••					148
Thompson, E., shaft sun	k in		av	r bv	••	••	••	••	•	• •	.58,	59,	82	, 86	, 93	3, 98
Toronto mine.	•••	•••	••	••	•••	•••	•••	••	•	•••	• ••	••	••	••	••	137
Triassic in Nova Scotia	••	••	••	••	••	••	••	••	••	•	• ••	••	••	•••	•••	17

# U

Ultimate a	analysis (	of	clays	•••	••	••	••	••	•••	•••	••	••	••	••	 	 129
						۷	1									

Witnifeestion	ciay	•••	••	••	••	••	••	••	••	••	••	••	••	••	••	••	•••		151
Vitrification	or clay	••	••	••	••	•••	••••	• ••	••	••	••	••	••	•••				150,	151

. <b>w</b>	
	PAGE
Wait, F. G., analyses by	
Wall-white	145
" remedy for	
Walton, Jacob, brick works at Avonport	100
Water in clay	138
Weldon creek, shale deposit at	89
Woodburn station, clay outcrops near	
Y	

Yarmouth,	pottery	at	••	••	••	••	•	••	••	••	•••	••	••	••	••	73

M

7

M

H a

-

164

....

# CANADA

# DEPARTMENT OF MINES GEOLOGICAL SURVEY BRANCE

Hon. W. TRMPLEMAN, MINISTER: A. P. LOW, DEPUTT MINISTER: R. W. BRCCK, DIRECTOR.

# SELECTED LIST OF REPORTS AND MAPS

# (SINCE 1885)

# OF SPECIAL ECONOMIC INTEREST

#### PUBLISHED BY

## 'HF GEOLOGICAL SURVEY.

mehour	e.	section:-	-				
No. 245. 272 *300	Report of	Mines Section,	1886. 1887. 1888.	No. 662, 698 718	Report o	f Mines Sectio	1898.
301		44	1889.	744	44	4	1899.
334	и	16	1890.	800	4	"	1900.
335	ч	4	1891.	835	ч	-	1901.
360	*	44	1892	893	44	"	1902.
572	44	64	1893-4		64		1903.
602	44	4	1895.	971	и	4	)4.
625	и	4	1896	011			1905.

#### Mineral Production of Canada:-

No. #414.		1886.	No.	*422.	Year	1893.	No	719.	Veen	1900.	
*415	46	1887.		*555	4	1894		7198	I Car		
*416	и	1888.		+577	"	1895				1901.	
*417	- 44	1889.		*612	4			813		1902.	
*418	4	1890.		*623		1896.		861		1903.	
*419	4	1891.				1886-96	<b>)</b>	896		1904.	
*420	4	1886-91		*640		1897.		924	*	1905.	
	4			*671	*	1898.		981		1906.	
*421		1892,		*686		1899					

#### Mineral Resources Bulletins-

857. I	Coai. Asbestos. Infusoriai Earth. Manganese.	872, *877.	Zinc. Mica. Molybdenum and Tungsten Graphite. Peat.	882. 913. 953. 984.	Phosphate. Copper. Mineral Pig- ments. Barytes. Mineral Pig- ments (French).
--------	---	---------------	--	------------------------------	--

# Report of the Section of Chemistry and Mineralogy:-

No. *102. *110 *119 *126 *138 *148 *148	44 44 44 44 44	1875-6. 1876-7. 1877-8. 1878-9. 1879-80.		222. 246 273 299 333	и и и и	1882-3-4. 1885. 1886. 1887-8. 1888-8. 1890-1.	No. 580. 616 651 695 724 821	u u M	1894, 1895, 1896, 1898, 1899, 1909,	
*156	*	1880-1-2	2.	359	*	1892-3.	*958	44	1909, 1906,	

\*Publications marked thus are out of print.

#### REPORTS.

#### GENERAL.

745. Altitudes of Canada, by J. White. 1899.
\*972. Descriptive Catalogue of Minerals and Rocks, by R. A. A. Johnston and G. A. Young.
1073. Catalogue of Publications: Reports and Maps (1843-1909).
1085. Descriptive Sketch of the Geology and Economic Minerals of Canada, by G. A. Young, and Introductory by R. W. Brock. Maps No. 1084; No. 1042 (second edition), scale 100 m. - 1 in.
1086. French translation of Descriptive Sketch of the Geology and Economic Minerals of Canada, by G. A. Young, and Introductory by R. W. Brock. Maps No. 1084; No. 1042 (second edition), scale 100 m. - 1 in.
107. Part II. Geological position and character of the oil-shale deposits of Canada, by R. W. Ells.
1146. Notes on Canada, by R. W. Brock.

#### YUKON.

YUKON.
\*260. Yukon district, by G. M. Dawson. 1887. Maps No. 274, scale 60 m. =1 in.; Nos. 275 and 277, scale 8 m = 1 ln.
\*205. Yukon and Mackenzle bashns, by R. G. McConnell. 1889. Map No. 304, scale 48 m. =1 ln.
687. Klondike gold fields (preliminary), by R. G. McConnell. 1900. Map No. 688, scale 2 m. =1 in.
884. Klondike gold fields, by R. G. McConnell. 1901. Map No. 772, scale 2 m. = 1 in.
\*909. Windy Arm. Tagish lake, by R. G. McConnell. 1906. Map No. 916. scale 2 m. =1 in.
943. Upper Stewart river, by J. Keele. Map No. 938, scale 8 m. =1 ln.
951. Peel and Wind rivers, by Chas. Causell. Map No. 942, scale 8 m. =1 in.
979. Klondike gravels, by R. G. McConnell. Map No. 1011, scale 40 ch. = 1 ln.
982. Conrad and Whitehorse unlning districts, by D. D. Calrnes. 1901. Map No. 909, scale 2 m. = 1 in.
1016. Klondike Creek and Hill gravels, by R. G. McConnell. (French.) Map No. 1011, scale 40 ch. =1 in.
1050. Whitehorse Copper Belt, by R. G. McConnell. Maps Nos. 1,026, 1,041, 1,044-1,049.
1097. Reconnaissance across the Mackenzle mountains on the Pelly, Ross, and Gravel river? Vikon and North Wart Torritoring the lower the districts.

1,014-1,049.
1097. Reconnaissance across the Mackenzle mountains on the Pelly, Ross, and Gravel rivers, Yukon, and North West Territories, by Joseph Keele. Map No. 1099. scale 8 m. = 1 in.
1011. Memoir No. 5 (Preliminary) : on the Lewest and Nordenskiöld Rivers coal field, Yukon, by D. D. Cairnes. Maps Nos. 1103 and 1104, scale 2 m. = 1 in.

2 m. = 1 in.

#### BRITISH COLUMBIA.

212. The Rocky mountains (between latitudes 49° and 51° 30'), by G. M. Dawson. 1885. Map No. 223, scale 6 m. = 1 in. Map No. 224, scale 12 m. = 1 ln.

\*235. Vancouver Island, by G. M. Dawson. 1886. Map No. 247, scale 8 m. =

\*233. Vancouver Island, by G. M. Dawson. 1880. Map No. 247, scale 8 m. -1 ln.,
236. The Rocky mountains, geological structure, by R. G. McConnell. 1886. Map No. 248, scale 2 m. -1 ln.,
263. Carlboo mining district, by A. Bowman. 1887. Maps Nos. 278-281.
\*271. Mineral wealth, by G. M. Dawson.
\*294. West Kootenay district, by G. M. Dawson. 1888-9. Map No. 303, scale

8 m. =1 ln.

\*573. Kamloops district, by G. M. Dawson. 1894. Maps Nos. 556 and 557, scale 4 m. = 1 in.
574. Finlay and Omineca rivers, by R. G. McConnell. 1894. Map No. 567, scale 8 m. = 1 in.

\* Publications marked thus are out of print.

- 743. Atlin Lake mining division, by J. C. Gwillim. 1899. Map No. 742, scale 4 m. -! in.
  969. Rossland district, by R. W. Brock. Map No. 941, scale 1,600 f<sup>+</sup> -1 in.
  9640. Graham island, by R. W. Ells. 1905. Maps No. 921, scal. i m. -1 in; No. 922, scale 1 m. -1 in.
  986. Similkameen district, by Chas. Camsell. Map No. 989, scale 2 m. -1 in.
  986. Nanaimo and New Westminster districts, by O. E. LeRoy. 1907. Map No. 997, scale 4 m. -1 in.
  1035. Coal-fields of Manitoba, Saskatchewan, Alberta, and Eastern British Columbia, by D. B. Dowling.
  1093. Geology, and Ore Deposits of Hedley Mining district, British Columbia, by Charles Camsell. Maps Nos. 1095 and 1096, scale 1,000 ft. -1 in.; No. 1105, scale 600 ft. -1 in.; No. 1105, scale 1,000 ft. -1 in.

#### ALBERTA.

- \*237. Central portion, by J. B. Tyrrell. 1886. Maps Nos. 249 and 250, scale S m. = 1 in.
  324. Pcace and Athabaska Rivers district, by R. G. McConnell. 1890-1. Map No. 336, scale 48 m. = 1 in.
  703. Yellowhead Pass route, by J. McEvoy. 1898. Map No. 676, scale 8 m. =

- 1 in.
  \*949. Cascade coal-fields, by D. B. Dowling. Maps (8 sheets) Nos. 929-936, scale 1 m. 1 in.
  \*968. Moose Mountain district, by D. D. Cairnes. Maps No. 963, scale 2 m. = 1 in.; No. 966, scale 1 m. 1 in.
  1035. Coal-fields of Manitoba, Saskatchewan, Aiberta, and Eastern British Col-umbia, by D. B. Dowling. Map No. 1010, scale 35 m. 1 in.
  1035a. French translation of coal-fields of Manitoba, Saskatchewan, Aiberta, and Lastern British Col-umbia, by D. B. Dowling. Map No. 1010, scale 35 m. 1 in.
- 35 m. = 1 in. 1115. Memoir No. 8-E: Edmonton coal-field, by D. B. Dowling. Maps Nos. 1117-5A and 1118-6A, scale 2640 ft. = 1 in.

#### SASKATCF VAN.

- Cypress hills and Wood mount.
   R. G. McConnell. 1885. Maps Nos. 225 and 226, scale 8 m. 4
   Country between Athabaska lake and visic hill river, by J. B. Tyrrell and D. B. Dowling. 1895. Map No. 4, scale 25 m. -1 in.
   Souris River coal-field, by D. B. Dowling. 1902.
   Coal-fields of Manitoba, Saskatchewan, Alberta, and Eastern British Col-umbia, by D. B. Dowling. Map No. 1010, scale 35 m. -1 in.

#### MANITOBA.

- 264. Duck and Riding mountains, by J. B. Tyrrell. 1887-8. Map No. 282, scale 8 m. = 1 in.
  296. Glacial Lake Agassiz, by W. Upham. 1889. Maps Nos. 314, 315, 316.
  325. Northwestern portion, by J. B. Tyrrell. 1890-1. Maps Nos. 339 and 350, scale 8 m. = 1 in.
  704. Lake Winnipeg (west shore), by D. B. Dowling. 1898. Map No. 664, scale 8 m. = 1 in.
  705. Lake Winnipeg (east shore), by J. B. Tyrrell. 1895. Mound together.
  1035. Coal-fields of Manitoba, Saskatchewan, Alberta, and Eastern British Columbia, by D. B. Dowling. Map No. 1010, seale 35 m. = 1 in.

#### NORTH WEST TERRITORIES.

- Hudsou bay and strait, by R. Beil. 1885. Map No. 229, scale 4 m. -1 in.
   Hudson bay, south of, by A. P. Low. 1886.
   Attawapiskat and Aibany rivers, by R. Beil. 1886.

\*Pubilcations marked thus re out of print.

\*584. Labrador peninsula, by A. P. Low, 1895. Maps Nos. 585-588, scale

25 m. -1 in. 618. Dubawnt, Kasan, and Ferguson rivers, by J. B. Tyrrell, 1896, Map No. 603, scale 25 m. - i in.

603, scale 25 m. = i in.
657. Northern portion of the Labrador penlnsula, by A. P. Low.
650. South Shore Hudson strait and Ungava bay, by A. P. Low.
680. South Shore Hudson strait and Ungava bay, by A. P. Low.
713. North Shore Hudson strait and Ungava bay, by R. Bell. Map No. 699, scale 25 m. = 1 in.
725. Great Bear lake to Great Siave lake, by J. M. Bell. 1900.
778. East Coast Hudson bay, by A. P. Low. 1900. Mape Nos. 779, 780, 781, scale 8 m. = 1 in.
786-787. Grass River region, by J. B. Tyrrell and D. B. Dowling. 1900.
815. Ekwan river and Sutton lakes, by D. B. Dowling. 1901. Map No. 751, scale 8 D. m. = 1 in.

scale 50 m. -1 in.

scale 50 m. -1 in.
S19. Nastapoka islands, liudson bay, by A. P. Low. 1900.
905. The Cruise of the Neptune, by A. P. Low. 1905.
1006. Report of a Traverse through the Southern Part of the North West Territories, from Lac Seui to Cat lake, 1902. by A. W. G. Wilson.
1080. Report on a Part of the North West Territories, and together. drained by the Winisk and Upper Attawapiskat rivers, by W. McInnes. Map No. 1089, scale

rivers, by W = 1 in, -1 in.

8 in. - 1 in.
1069. French translation report on an exploration of the East coast of Hudson bay, from Cape Wolstenholme to the south end of James bay, by A. P. Low. Maps Nos. 779, 780, 781, scale 8 m. -1 in.; No. 785, scale 50 m. -1 in.

10%. Reconnaissance across the Mackenzle mountains on the Pelly, Ross, and Gravel rivers, Yukon, and North West Territories, by Joseph Keele. Map No. 1099, scale 8 m. - 1 ln.

#### ONTARIO.

215. Lake of the Woods region, by A. C. Lawson. 1885. Map No. 227, seale 215. Lake of the woods region, by A. C. Lawson. 1887. Map No. 283, scale 4 m. =
 \*265. Rainy Lake region, by A. C. Lawson. 1887. Map No. 283, scale 4 m. =

l in.

266. Lake Superior, mines and mining, by E. D. Ingali. 1888. Maps No. 285, scale 4 m, -1 in.; No. 286, scale 20 ch. -1 in.
326. Sudbury mining district, by R. Bell. 1890-1. Map No. 343 scale 4 m. -1 in.

327. Hunter island, by W. H. C. Smith. 1890-1. Map No. 342, scale 4 m. -

1 in. 332. Natural Gas and Petroleum, by H. P. H. Brumeil. 1890-1. Maps Nos. 344-349.

357. Victoria. Peterborough, and Hastings counties, by F. D. Adams. 1892-3. 627. On the French River sheet, by R. Bell. 1896. Map No. 570, scale 4 m.

== 1 in.

678. Seine river and Lake Shebandowan map-sheets, by W. McInnes. 1897. Maps Nos. 559 and 560, scale 4 m. -1 in.

Maps Nos, 559 and 560, scale 4 m, -1 in.
723. Iron deposits along the Kingston and Pembroke railway, by E. D. Ingali.
1900. Map No. 620, scale 2 m. -1 in.; and plans of 13 mines.
\*739. Carieton, Russeii, and Prescott counties, by R. W. Ells. 1899. (See No. 739, Quebec.)
741. Ottawa and vicinity, by R. W. Elis. 1900.
760. Perth sheet, by R. W. Ells. 1900. Map No. 789, scale 4 m, -1 in.
961. Sudbury Nickei and Copper deposits, by A. E. Barlow. (Reprint.) Maps Nos. 775, 820, scale 1 m. -1 in.; Nos. 824, 825, 864, scale 400 ft. - 1 in. 1 in.

962. Nipissing and Timiskaming map-sheets, by A. E. Barlow. (Reprint.) Maps Nos. 599, 606, scale 4 m. = 1 in.; No. 944, scale 1 m. = 1 in.

\*Publications marked thus are out of print.

- 965. Sudbury Nickei and Copper deposite, by A. E. Barlow. (French.)
  970. Report on Magara Falle, by J. W. Spencer. Maps Nos. 926, 967.
  977. Report on Pembroke sheet, by R. W. Ells. Map No. 660, «cale 4 m. -1 in.
  980. Geological reconnaissance of a portion of Algonia and Thunder Bay district, Ont., by W. J. Wilson.
  1081. On the region lying north of Lake Superior, between the Pie and Nipgon rivers. Ont., by W. H. Col-lins. Map No. 964, scale 8 m. -1 in.
  992. Report on Northwestern Ontario, traversed by National Jranscontinental railway, between Lake Nipgon and Sturgeon lake, by W. 11. Collins. Map No. 993, scale 4 m. -1 in.
  998. Report on Pembroke sheet, by R. W. Ells. (French.) Map No. 660, scale 4 m. -1 in.

- 999. French translation Gowganda Mining Division, by W. II. Collins. Map No. 1076, scale 1 m. 1 in.
  1038. French translation report on the Transcontinental Railway location between Lake Nipigon and Sturgeon lake, by W. II. Collins. Map No. 1076, and the second start of the transcontinental Railway location between Lake Nipigon and Sturgeon lake, by W. II. Collins. Map No. 1076, and Sturgeon lake, by W. II. Collins. 1076, and 1 No. 993, scale 4 m. -1 ln.
- 1059. Geological reconnaissance of the region traversed by the National Transcontinental railway between Lake Nipigon and Clay lake, Ont., by W. H. Collins. Map No. 993, scale 4 m. 1 ln.
   1075. Gowganda Mining Division, by W. H. Collins. Map No. 1076, scale 1 m.
- -1 in.

- 1 in.
  1082. Memoir No. 6 : Geology of the Haliburton and Bancroft areas, Ont, by Frank D, Adams and Alfred E. Barlow, Maps No. 708, scale 4 m, -1 ln.; No. 770, scale 2 m, -1 in.
  1091. Memoir No. 1: On the Geology of the Nipigon basin. Ont., by A. W. G. Wilson. Map No. 1090, scale 4 m, -1 in.
  1114. French translation: Geological reconnaissance of a portion of Algoma and Thunder Bay district, Ont., by W. J. Wilson. Map No. 964, scale 8 m, -1 ln.
  1119. French translation: On the region lying north of Lake Bound together. Superior, between the Pic and Nipigon rivers, Ont., by W. H. Collins. Map No. 964, scale 8 m, -1 in.

#### QUEBEC.

- 216. MI-tassinl expedition, by A. P. Low, 1884-5, Map No. 228, scale 8

- M. tassinl expedition, by A. P. Low. 1884-5. Map No. 228, scale 8 m, -1 in.
   Compton, Stanstead, Beauce, Richmond, and Wolfe counties, by R. W. Ells. 1886. Map No. 251 (Sherbtooke sheet), scale 4 m, -1 in.
   Megantic, Beauce, Dordnester, Levis, Bellechaise, and Montmagny counties, by R. W. Ells. 1887. Map No. 287, scale 40 ch, -1 in.
   Mineral resources, by R. W. Ells. 1889.
   Portneuf, Quebee, and Montmagny counties, by R. W. Ells. 1896. Montmagny counties, by R. W. Ells. 1887.
   Fortneuf, Quebee, and Montmagny counties, by A. P. Low. 1899 1, 579. Eastern Townships, Montreal sheet, by R. W. Ells and F. D. Adams, 1894. Map No. 571, scale 4 m. -1 in.
   Laurentian area north of the 1-land of Montreal, by F. D. Adams, 1895. Mo, 590, scale 4 m. -1 in.
   Auriferous deposits, southeastern portion, by R. Chalmers. 1895. Map No. 567, scale 8 m. -1 in.
   Argenteuil, Ottawa, and Pontiac counties, by R. W. Ells, 1899. (See No. 739. Ontario).
   Nottaway basin, by R. Bell. 1000. \*M. No. 702, scale 10 m. -1 in.
   Wells on L-land of Montreal, by F. D. Ac uns. 1901. Maps Nos. 874, 875, 876.
   Chibougamau region, by A. P. Low, 1905.
- 875, 876.
  923. Chibougamau region, by A. P. Low, 1905.
  962. Timiskaming map-sheet, by A. E. Barlow, (Reprint), Maps Nos. 599, 606, scale 4 m. = 1 in.; No. 944, scale 1 m. = 1 in.
  974. Report on Copper-bearing rocks of Eastern Townships, by J. A. Dresser, Map No. 976, scale 8 m. = 1 in.
  975. Report on Copper-bearing rocks of Eastern Townships, by J. A. Dresser, (Freach).
  978. Dependence bearing rocks of Eastern Townships, by J. A. Dresser, (Freach).

- 998. Report on the Pembroke sheet, by R. W. Ells. (French),
  1028. Report on a Recent Discovery of Gold near Lake Megantic, Que., by J. A. Dresser. Map No. 1029, scale 2 m. = 1 in.

\*Publications marked thus are out of print,

8907-12

1032. Report on a Recent Discovery of Gold near Lake Megantic, Que., by J. A. Dresser. (Frenci). Map No. 1029, scale 2 m. -1 in.
1052. French translation report on Artesian wells in the Island of Montreui, by Frank D. Adams and O. E. LeRoy. Maps Nos. 874, scale 4 m. -1 in.; No. 375, scale 3,000 ft. -1 in.; No. 876.
1144. Reprint of Summary Report on the Serpentine Belt of Southern Quebec, by J. A. Dresser.

#### NEW BRUNSWICK.

Western New Brunswick and Eastern Nova Scotia, by R. W. Ells. 1885. Map No. 230, scale 4 m. -1 in.
 Carleton and Victoria counties, by L. W. Bailey. 1885. Map No. 231,

scale 4 m. -1 in.

scale 4 m. -1 in.
242. Victoria, Restiguuche, and Northumberland counties, N.B., by L. W. Bailey and W. McInnes. 1886. Map No. 254, scale 4 m. -1 in.
269. Northern portion and adjacent areas, by L. W. Bailey and W. McInnes. 1837-8. Map No. 290, scale 4 m. -1 in.
330. Temiscouata and Rimouski countles, by L. W. Bailey and W. MeInnes. 1800-1. Map No. 350, scale 4 m. -1 in.
661. Mineral resources, by L. W. Bailey. 1897. Map No. 673, scale 10 m. -1 in.
661. Mineral resources, by L. W. Bailey. 1897. Map No. 673, scale 10 m. -1 in.
662. Carboniferous system, by L. W. Bailey. 1900. [Bound together.
983. Coal prospects in, by 11. S. Poole. 1900. [Bound together.
983. Mineral resources, by R. W. Ells. (French). Map No. 969, scale 16 m. -1 in.

1 in.

#### NOVA SCOTIA.

243. Guy-borough, Antigonish, Pictou, Colchester, and Halifax counties, by Hugh Fletcher and E. R. Faribault. 1886.
331. Pictou and Colchester counties, by II. Fletcher. 1890-1.
358. Southwestern Nova Scotia (preliminary), by L. W. Balley. 1892-3. Map No. 362, scale 8 m. - 1 in.
628. Southwestern Nova Scotia, by L. W. Balley. 1896. Map No. 641, scale 8 m. - 1 in.

m. -1 in.

685. Sydney coal-field, by H. Fletcher. Maps Nos. 652, 653, 654, scale 1 m. -1 ln.

797. Cambrian rocks of Cape Breton, by G. F. Matthew, 1900 871. Pictou coal-field, by H. S. Poole, 1902. Map No. 833, scale 25 ch. = 1 in.

#### MAPS.

1042. Dominion of Canada. Minerals, Scale 100 m. -1 in.

#### YUKON.

\*S05. Explorations on Macmilian, Upper Pelly, and Stewart rivers, scale 8 m. -1 in.

in. S91. Portion of Duncan Creck Mining district, scale 6 m, -1 in. S94. Sketch Map Kiuane Mining district, scale 6 m, -1 in. \*916. Windy Arm Mining district, Sketch Geological Map, scale 2 m, -1 in. \*900. Conrad and Whitehorse Mining districts, scale 2 m, -1 in. \*901. Tantalus and Five Fingers coal mines, scale 1 m, -1 in. 1011. Bonanza and Hunker creeks. Auriferous gravels. Scale 40 chains -1 in. 1013. Lower Lake Laberge and vicinity, scale 1 m, -1 in. 1026. 1044-1049. Whitehorse Copper belt, scale 1 m, -1 in. 1026. 1044-1049. Whitehorse Copper belt. Details. 1039. Pelly, Ross, and Gravei rivers, Yukon and North West Territories. Scale 8 m, -1 in. 1103. Tantalus Coal area, Yukon. Scale 2 m, -1 in. 1104. Braeburn-Kynocks Coal area, Yukon. Scale 2 m, -1 in.

\*Publication- marked thus are out of print.

### BRITISH COLUMBIA.

- BRITISH COLUMBIA.
  27%. Carlboo Mining district, scale 2 m. -1 ln.
  604. Shuswap Geological sheet, scale 4 m. -1 m.
  771. Preliminary Edition, East Kootenay, scale 1 m. -1 in.
  772. Geological Map of Crowsnest coal-fields, scale 2 m. -1 in.
  773. Tereiminary Edition, East Kootenay, scale 4 m. -1 in.
  774. Geological Map of Crowsnest coal-fields, scale 4 m. -1 in.
  775. Boundary Creek Mining district, scale 4 m. -1 in.
  800. Nicola coal basin, scale 1 m. -1 in.
  801. Preliminary Geological Map of Rossiand and vicinity, scale 1,600 ft. -1
  97. Princeton coal basin and Copper Mountain Mining camp, scale 400 ft. -1 in.
  987. Princeton coal basin. Scale 2 m. -1 in.
  997. Nanaimo and New Wessimin-ter Mining division, scale 4 m. -1 in.
  902. Special Map of Rossiand. Geological sheet. Scale 400 ft. -1 in.
  1003. Special Map of Rossiand. Geological sheet. Scale 400 ft. -1 in.
  1004. Rossiand Mining camp. Geological sheet. Scale 1,200 ft. -1 in.
  1005. Sheep Creek Mining camp. Geological sheet. Scale 1,000 ft. -1 in.
  1064. Rossiand Mining camp. Geological sheet. Scale 1 m. -1 in.
  1074. Rossiand Mining camp. Geological sheet. Scale 1,000 ft. -1 in.
  1075. 1A. Hedley Mining district. Topographical sheet. Scale 1,000 ft. -1 in.
  1076. 2A. Hedley Mining district. Topographical sheet. Scale 1,000 ft. -1 in.
  1076. 3A. -Mineral Claims on Henry creek. Scale 1,000 ft. -1 in.
  1077. Hedley Mining district: Structure Sections. Scale 1,000 ft. -1 in.
  1078. Hedley Mining district: Structure Sections. Scale 1,000 ft. -1 in.
  1079. Badwood Mining camp. Scale 400 ft. -1 in.
  1070. A. -Mineral Claims on Henry creek. Scale 1,000 ft. -1 in.
  1071. Hedley Mining district: Structure Sections. Scale 1,000 ft. -1 in.
  1073. Hedley Mining district: Structure Sections. Scale 1,000 ft. -1 in.
  1074. Hedley Mining

### ALBERTA.

- 594-596. Peace and Athabaska rivers, scale 10 m. = 1 in. \*808. Blairmore-Frank coal-fields, scale 1×0 ch. = 1 in. 892. Costigan coal basin, scale 40 ch. = 1 in. 929-036. Caacade coal basin. Scale 1 m. = 1 in. 963-966. Moose Mountain region. Coal Areas. Scale 2 m. = 1 in. 1010. Alberta, Saskatchewan, and Manitoba. Coal Areas. Scale 35 m. = 1 in. 1117. 5A.—Edmonton. (Topography). Scale  $\frac{1}{2}$  m. = 1 in. 1113. 6A.—Edmonton. (Clover Bar Coal Seam). Scale  $\frac{1}{2}$  m. = 1 in. 1132. 7A.—Bighorn coal-field. Scale 2 m. = 1 in.

#### SASKATCHEWAN.

1010, Alberta, Saskatchewan, and Manitoba. Coal Areas. Scale 35 m. -1 in.

#### MANITOBA.

- 804. Part of Turtle mountain showing coal areas. Scale  $1\frac{1}{2}$  m. -1 in, 1010. Alberta, Saskatchewan, and Manitoba. Coal Areas. Scale 35 in, -1 in,

# NORTH WEST TERRITORIES.

1089. Explored routes on Albany, Severn, and Winisk rivers. Scale 8 in -1 in. 1099. Pelly, Ross, and Gravel rivers, Yukon and North West Territories. Scale

#### ONTARIO.

- 227. Lake of the Woods sheet, scale 2 m. =1 in.
  \*283. Rainy Lake sheet, scale 4 m. =1 in.
  \*342. Hunter Island sheet, scale 4 m. =1 in.
  343. Sudbury sheet, scale 4 m. =1 in.
  \*373. Rainy River sheet, scale 2 m. =1 in.
  560. Seine River sheet, scale 4 m. =1 in.
  570. French River sheet, scale 4 m. =1 in.

\*Publications marked thus are out of print.

\*559. Lake Shebandowan sheet, scale 4 m. -1 in.
509. Timiskaming sheet, scale 4 m. -1 in. (New Edition 1907).
600. Nipissing sheet, scale 4 m. -1 in. (New Edition 1907).
601. Nipissing sheet, scale 4 m. -1 in. (New Edition 1907).
602. Fembroke sheet, scale 4 m. -1 in.
603. Ignace sheet, scale 4 m. -1 in.
604. Nipissing sheet, scale 4 m. -1 in.
605. Manitou Lake sheet, scale 4 m. -1 in.
709. Manitou Lake sheet, scale 4 m. -1 in.
709. Manitou Lake sheet, scale 4 m. -1 in.
709. Manitou Lake sheet, scale 4 m. -1 in.
709. Manitou Lake sheet, scale 4 m. -1 in.
709. Bancroft sheet, scale 4 m. -1 in.
709. Bancroft sheet, scale 4 m. -1 in.
709. Perth sheet, scale 4 m. -1 in.
709. Perth sheet, scale 4 m. -1 in.
709. Perth sheet, scale 4 m. -1 in.
709. Bancroft shiet, could 2 m. -1 in.
709. Perth sheet, scale 4 m. -1 in.
824. S25. Sudbury district, Copper Cliff mines, scale 400 ft, -1 in.
824. S25. Sudbury district, Copper Cliff mines, scale 400 ft, -1 in.
825. Northeast Arm of Vermilion Iron ranges, Thangami, scale 40 ch, -1 in.
826. Ottawa and Cornwall sheet, scale 4 m. -1 in.
937. Ottawa and Cornwall sheet, scale 4 m. -1 in.
944. Preliminary Map of Timagami and Rabbit lakes, scale 1 m. -1 in.
945. Geological Map of parts of Algoms and Thunder bay, scale 8 m. -1 in.
946. Geological Map of parts of Algoms and Thunder bay, scale 8 m. -1 in.
947. Gowganda Mining Division, scale 1 m. -1 h.
948. Hainary Map of Division, scale 1 m. -1 h.
944. Stale Rin Hard Rocks. Central Ontario, Scale 174 m. -1 in.
945. Goological Map of parts of Algoms and Thunder bay, scale 8 m. -1 in.
946. Geological Map of parts of Algoms and Thunder bay. scale 8 m. -1 in.
947. Gowganda Mining Division, scale 1 m. -1 h.
948. Hainiary Map of Division, sc

#### QUEBEC.

\*251. Sherbrooke sheet, Eastern Townships Map, scale 4 m. = 1 in.
287. Thetford and Coleraine Asbestos district, scale 40 ch. = 1 in.
375. Quebec sheet, Eastern Townships Map, scale 4 m. = 1 in.
\*571. Montreal sheet, Eastern Townships Map, scale 4 m. = 1 in.
\*665. Three Rivers sheet, Eastern Townships Map, scale 4 m. = 1 in.
\*666. Graphite district in Labelle county, scale 40 ch. = 1 in.
\*668. Graphite district in Labelle county, scale 40 ch. = 1 in.
\*668. Graphite district in Labelle county, scale 40 ch. = 1 in.
\*669. The Older Copper-bearing Rocks of the Eastern Townships, scale 8 m. = 1 in.
1007. Lake Timi-kaming region, scale 2 m. = 1 in.
1029. Lake Megantic and vicinity, scale 2 m. = 1 in.
1066. Lake Timi-kaming region. Scale 1 m. = 1 in.

#### NEW BRUNSWICK.

\*675. Map of Principal Mineral Occurrences. Scale 10 m. - 1 in. 009. Map of Principal Mineral Localities. Scale 16 m. - 1 in.

#### NOVA SCOTIA.

\*812. Preliminary Map of Springhill coal-field, scale 50 ch. =1 in.
\$33. Pictou coal-field, scale 25 ch. =1 in.
\$97. Preliminary Geological Plan of Nictaux and Torbrook Iron district, # 7. 25 ch. = 1 in. 927. General Map of Province showing gold districts, scale 12 m. = 1 in. 937. Leipsigate Gold district, scale 500 ft. = 1 in. 945. Harrigan Gold district, scale 400 ft. = 1 in. 905. Malagn Gold district, scale 250 ft. = 1 in. 1012. Brookfield Gold district, scale 250 ft. = 1 in. 1019. Halifax Geological sheet. No. 68. Scale 1 m. = 1 in. 1025. Waverlev Geological sheet. No. 67. Scale 1 m. = 1 in. 1036. St. Margaret Bay Geological sheet. No. 73. Scale 1 m. = 1 in. 1037. Windsor Geological sheet. No. 70. Scale 1 m. = 1 in. 1043. Aspotogan Geological sheet. No. 70. Scale 1 m. = 1 in.

Nore .- Individual Maps or Reports will be furnished free to bona fide

Reports and Maxy may be ordered by the numbers prefixed to titles. Applications should be addressed to The Director, Geological Survey, tment of Mines, wa. Canadian applicants

Department of Mines,

\*Fublications marked thus are out of print.



