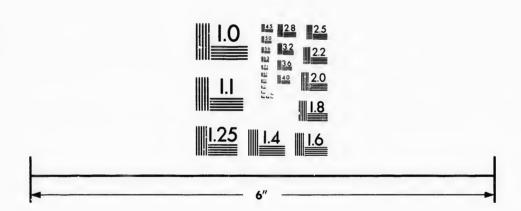


IMAGE EVALUATION TEST TARGET (MT-3)



Photographic Sciences Corporation

23 WEST MAIN STREET WEBSTER, N.Y. 14580 (716) 872-4503 Will Still S

Cai

128 M22 18 M22 18 M22

CIHM/ICMH Microfiche Series. CIHM/ICMH Collection de microfiches.



Canadian Institute for Historical Microreproductions / Institut canadien de microreproductions historiques



(C) 1987

## Technical and Bibliographic Notes/Notes techniques et bibliographiques

The to th

The poss of the filmi

Orig begi

sion othe first sion or ill

The shall TINU

Map: diffe entir begin right requi meth

The institute has attempted to obtain the best original copy available for filming. Features of this copy which may be bibliographically unique, which may alter any of the images in the reproduction, or which may significantly change the usual method of filming, are checked below.					L'Institut a microfilme le meilleur exemplaire qu'il lui a été possible de se procurer. Les détails de cet exemplaire qui sont peut-être uniques du point de vue bibliographique, qui peuvent modifier une image reproduite, ou qui peuvent exiger une modification dans la méthode normale de filmage sont indiqués ci-dessous.				
✓	Coloured covers/ Couverture de cou	leur			Coloured pages Pages de coule				
	Covers damaged/ Couverture endom	magée			Pages damaged Pages endomm				
	Covers restored an		é e		Pages restored Pages restaurée				
	Cover title missing Le titre de couvert			V	Pages discolour Pages décolorée			es	
	Coloured maps/ Cartes géographique	ues en couleur			Pages detached Pages détachée				
	Coloured ink (i.e. o Encre de couleur (i				Showthrough/ Transparence				
	Coloured plates an Planches et/ou illu				Quality of print Qualité inégale		ion		
	Bound with other material/ Relié avec d'autres documents				Includes supplementary material/ Comprend du matériel supplémentaire				
	Tight binding may along interior marg Lare liure serrée pe distorsion le long d	gin/ out causer de l'or	mbre ou de la		Only edition available/ Seule édition disponible  Pages wholly or partially obscured by errata				
	Blank leaves added during restoration may appear within the text. Whenever possible, these have been omitted from filming/ il se peut que certaines pages blanches ajoutées lors d'une restauration apparaissent dans le texte, mais, lorsque cela était possible, ces pages n'ont pas été filmées.				slips, tissues, etc., have been refilmed to ensure the hest possible image/ Les pages totalement ou partiellement obscurcies par un feuillat d'errata, une pelure, etc., ont été filmées à nouveau de façon à obtenir la meilleure image possible.				
V	Additional comme Commentaires sup		Pagination is as fol	lows : [362	?] - 366 p.				
Ce d	item is filmed at th ocument est filmé a								
10X	14X	1	8X	22X	26X		30X		
	12X	16X	20 X		24X	28X		32X	

The copy filmed here has been reproduced thanks to the generosity of:

Library, Geological Survey of Canada

ils tu

difier

ne age

ata

lure.

The images appearing here are the best quality possible considering the condition and legibility of the original copy and in kaeping with the filming contract specifications.

Original copies in printed paper covers are filmed beginning with the front cover and ending on the last page with a printed or illustrated impression, or the back cover when appropriate. All other original copies are filmed beginning on the first page with a printed or illustrated impression, and ending on the last page with a printed or illustrated impression.

The last recorded frame on each microfiche shall contain the symbol → (meaning "CONTINUED"), or the symbol ▼ (meaning "END"), whichever applies.

Maps, plates, charts, etc., may be filmed at different reduction ratios. Those too large to be entirely included in one exposure are filmed beginning in the upper left hand corner, left to right and top to bottom, as many frames as required. The following diagrams illustrate the method:

L'exemplaire filmé fut reproduit grâce à la générosité de:

Bibliothèque, Commission Géologique du Canada

Les images suivantes ont été reproduites avec le plus grand soin, compte tenu de la condition et de la netteté de l'exemplaire filmé, et en conformité avec las conditions du contrat de filmage.

Les exemplaires originaux dont la couverture en papier est imprimée sont filmés en commençant par le premier plat et en terminant soit par la dernière page qui comporte une empreinte d'impression ou d'illustration, soit par le second plat, selon le cas. Tous les autres exemplaires originaux sont filmés en commençant par la première page qui comporte une empreinte d'impression ou d'illustration et en terminant par la uernière page qui comporta une telle empreinte.

Un des symboles suivants apparaîtra sur la dernière image de chaque microfiche, seion le cas: le symbole — signifie "A SUIVRE", le symbole V signifie "FIN".


Les cartes, planches, tableaux, etc., peuvent être illmés à des taux de réduction différents. Lorsque le document est trop grand pour être reproduit en un seul cliché, il est filmé à partir de l'angle supérieur gauche, de gauche à droite, et de haut en bas, en prenant le nombre d'images nécessaire. Les diagrammes suivants illustrent la méthode.

1	2	3

1	2	3
4	5	6

From the PROCEEDINGS OF THE ROYAL SOCIETY, VOLUME


ME 829. D. 27a
PAM.
Pam.



ADDITIONAL REPORT ON ERECT TREES CONTAINING ANIMAL REMAINS IN THE COAL FORMATION OF NOVA SCOTIA.

BY

SIR J. WILLIAM DAWSON, F.R.S.



"Additional Report on Erect Trees containing Animal Remains in the Coal Formation of Nova Scotia." By Sir J. WILLIAM DAWSON, F.R.S. Received March 19, 1896.

In April, 1892, I communicated to this Society a report supplementary to my paper of 1882 on the above subject.\* This was published in the 'Proceedings' of the Society, Vol. 52. In this report reference was made to the work done by Dr. Scudder, of Cambridge, U.S., on the Myriapods and Arachnids of the reptiliferous trees. Dr. Scudder's results have now been published with two illustrative plates in the 'Contributions to Canadian Paleontology of the Geological Survey of Canada,' Vol. 2, Part I, 1895. In this paper Dr. Scudder describes three additional Myriapods and three Scorpions, making in all eight species of Millipedes and three of Scorpions which the erect trees of the South Joggins have added to the fauna of the Carboniferous Period.

In the spring of 1893 I was informed by Mr. P. W. MeNaughton of the South Joggins, who had kindly undertaken to examine the cliff for me, that he had observed in two distinct beds considerably below that which had afforded the twenty-four erect trunks taken out of the cliff and reef at Coal-mine Point and reported on in 1882, erect stumps which he believed to contain animal remains. As I was at the time incapacitated for field work by the effects of a serious illness, I made arrangements, with the aid of Mr. McNaughton, to have the two trees in sight removed from the cliff and boxed up in as large pieces as possible and forwarded to me in Montreal.

81

C

m

m

tε

g li

af

t!

th

tl

 $\mathbf{T}$ 

tł

ne

aı

aı

ec

ei

SC

fc

st

tl

J

p

00

m

ti

The material thus obtained has proved rich in Batrachiau remains, but less favourably preserved for extraction and study than in some of the previous specimens; and though I published a preliminary note on the material in the 'Canadian Record of Science' in 1894, I was desirons to revisit the coast and to study the mode of occurrence of the trunks in these new beds as well as to ascertain if additional material could be obtained from them before reporting to this Society. This I was enabled to do in the summer of 1895, when I succeeded in obtaining from the reef extending seawards from one of the beds, the bases of two additional stumps, the upper parts of which had, however, been removed by the waves.

One of the trees discovered by Mr. McNaughton was in Group 4, Section XIII, and upper part of Coal-group 26 of the section in my "Acadian Geology." It was, therefore, about 190 ft. below the bed at Coal-mine Point in which the original reptiliferous trees were rooted. The lower part of the trunk was filled to the height of 18 in. with black and grey coaiy and arenaceous matter of laminated structure, and containing the animal remains, which were of dark colour and much injured by the percolation of ferruginous water. Above this, to the height of about 7 ft., the trunk was filled with sandstone. It was 22 in. in diameter at the base. This tree had been rooted in a grey shale or underelay 5 ft. thick, and the stem was enclosed in a sandstone about 7 ft. in thickness. The top of the trunk is cut off by a shaly underclay, on which were seen a few obscure footprints of small reptiles, and on this rest coaly layers and elay partings, of Coal-group 20, 2 ft. 4 in. thick, and roofed by a tough, bituminous shale with shells of Naiadites, Cyprids, and fish scales. The remains of the two additional stumps found in the reef were similar to that in the cliff, but only the basal part of their productive material remained. So far as yet studied, the bones in these three stumps belong to species already known, as follows:-

Hylonomus Lyelli, scattered bones of several individuals, and one

H. latidens, \(\begin{align\*} \text{nearly complete skeleton.} \\ Hylerpeton longidentatum, three individuals. \end{align\*}

H. Dawsoni, two individuals.

Dendrerpeton Acadianum, three individuals.

D. Oweni, one individual.

Fritschia curtidentata, one individual.

There are also considerable portions of cuticle with horny scales and ornamental appendages, apparently belonging to Hylerpeton and Dendrerpeton, and also specimens of their ventral armour, and a few remains of Millipedes.

The other tree, taken cut by Mr. McNaughton, was rather more than 204 ft. vertically below the preceding, and, in round numbers, 400 ft. below the original bed at Coal-mine Point. It was in Divi-

19,

us,

nic

ry

, I

ice

nal

ty.

in

lie

w-

4,

ny

 $\mathbf{e}\mathbf{d}$ 

re

of

 $_{
m ed}$ 

rk

r.

th

 $^{\rm ad}$ 

m

he

b-

ıd

 $\mathbf{a}$ 

sli

 $_{
m ef}$ 

0-

se

ne

28

ıd

sion 4, Section XII, of the general section, and in the upper part of Coal-group No. 21. It presented several interesting peculiarities. It was about 2 ft. in diameter, near the base, and stood 8 ft. high. As much as 5 ft. of its lower portion was filled with a very irregular mixture of hard arenaceous and carbonaceous matter and vegetable fragments, evidently drifted in by rain-water, while there were also layers and patches of brownish coprolitic matter, largely composed of calcium phosphate, and showing under the microscope innumerable fragments of chitinous matter, probably remains of Millipedes, with numbers of small bones and bony fragments. The great thickness of productive material and the abundance of coprolite indicated that the tree had long remained open, and that some at least of the animals contained in it had subsisted for some time on the bodies of smaller Batrachians and Millipedes which had fallen into their prison. One specimen of Dendrerpeton, found near the top of the mass, is the largest yet known, its head being 5 in. in length. The long duration of this tree is, perhaps, accounted for by the unusual thickness of its outer bark. It stood upon a thin, coaly layer resting on an underclay, passing downward into a gray shale, 8 ft. in thickness. The lower part of the trunk was enclosed in alternations of argillaceous shale and flaggy sandstone to the height of about 5 ft., and above this it penetrated for 3 ft. into a thick, compact sandstone, containing a few drifted trunks of trees. It would seem, therefore, either that the current conveying the sand had cleared away 3 ft. of soft deposits surrounding the hollow trunk, or that the animals had found access to the interior by a crevice or hole in the bark of a tree standing 3 ft. above the surface on which they walked.

I may remark here that the beds enclosing erect trees are often very irregular, as if deposited by local inundations, and that the thick beds of reddish, mottled, and greyish sandstones which at the Joggins separate the coal-groups, appear to be of similar origin. The great bivalve shell, Asthenodonta Westoni, of Whiteaves,\* is found in one of these beds along with drift trees; and as it must have been a freshwater species, it was probably swept from some inland lake or pond by a land flood. This would seem to indicate excessive rains as occurring at intervals in the deposition of the coal-bearing rocks, more especially in the Cumberland coal-field, and this may have been connected with the number of erect trees, and the manner of their burial.

The tree just referred to must have entrapped at least twenty Batrachians, as well as many Millipedes and land snails, embracing most of the species hitherto found in these depositories, and two additional species, which I have named Hylerpeton intermedium and Platysteyos loricatum. Their description is as follows:—

<sup>\* &#</sup>x27;Roy. Soe. of Canada, Trans.,' 1893.

## Hylerpeton intermedium, s. n.

81

in

SO

va

aı

in

le

fu

dυ

This species is known as yet only by the mandibles and portions of the skull, which are rather shorter than those of adult individuals of H. longidentatum, a few scattered bones and portions of the scaly skin and ventral armature. The extremity of the mandible and the cranial bones have the same slightly waved surface as in the other Mandibles 3 cm. long, and the teeth, which are about fifteen in each ramms of the lower jaw, are simple, with large pulp cavities: those of the maxillary bone slightly enlarging upwards, and intermediate in form between the long slender teeth of H. longidentatum and the thick obtuse teeth of H. Dawsoni. The ventral surface was armed with thoracic plates and long oat-shaped scales closely placed in chevron. The upper parts were covered with a shining skin, in places ornamented with scales or rows of vandyked processes, as in the other species of the genus. The limbs seem to have been well developed.

## Genus Platystegos, Dawson.

Head broad and short; orbits very large; cranial bones deeply sculptured; teeth strongly plicated and curved, with sharp edges at apices, especially the inner palatal teeth, which are very large; many minute teeth on the vomerine bones; vertebrae ossified, biconcave; limb bones imperfectly ossified, short; lower surface protected with a thoracic plate and thick, densely imbricated oval or quadrate bony scales in transverse, chevron-wise rows; body above with thin, rounded scales, concentrically marked.

## Platystegos loricatum, s. n

Characters as above. Head about 8 cm. long; when flattened, 9 cm. broad across parietal foramen; squamosal or supratemporal bones projecting backward much behind the condyles; parietal foramen small; orbits large; length of longest tooth seen 7 mm.; cranial bones closely and deeply pitted; humerus with very thin bony walls, cartilaginous within, 3.5 cm. long.

This animal seems, in its teeth and the form and sculpture of the skull, to have been intermediate between Dendrerpeton and Baphetes. The bones of the best specimen are unfortunately dispersed in a very hard matrix.

These new discoveries have not added much to our list of species; and they show that no material change of land fauna occurred during the deposition of 400 ft. of bcds. I hope in the course of this year to work out, photograph, and prepare for publication the principal portions of the new species, and also some new points relating to

ions of unls of aly skin ad the cother about

ar. 19,

owards, . longiventral l scales with a

ndyked seem to

deeply edges at; many oneave; ed with the bony

h thin,

attened, emporal parietal 7 mm.; ery thin

re of the aphetes. n a very

species; occurred se of this principal lating to species previously known, more especially the ornate corneous coverings of their apper parts and their abdominal bony armour, of which some instructive specimens have been preserved in these trees.

I may add that Mr. Devine, a miner who has devoted some time to collecting on the coast, has observed footprints of Batrachians, of various forms and sizes, in many of the beds between McCairn's Cove and the abandoned Cumberland Mine, a thickness of about 2,500 ft., including the whole of the productive coal-formation. A large collection of these now exists in the Peter Redpath Museum, awaiting further study and description.

While at the South Joggins last sammer, I had two erect trees taken out in other parts of the section, but they proved unproductive.

