



gi

Ó

N N

MAGE EVALUATION TEST TARGET (MT-3)





Photographic Sciences Corporation

23 WEST MAIN STREET WEBSTER, N.Y. 14580 (716) 872-4503

CIHM/ICMH Microfiche Series.

CIHM/ICMH Collection de microfiches.



Canadian Institute for Historical Microreproductions / Institut canadien de microreproductions historiques



Technical and Bibliographic Notes/Notes techniques et bibliographiques

The Institute has attempted to obtain the best original copy svallable for filming. Features of this copy which may be bibliographically unique, which may alter eny of the images in the raproduction, or which may significantly change the usual method of filming, are checked balow.

- je

L'Institut a microfilmé le meilleur exempleire qu'il lui s été possible de se procurer. Les détails de cat axemplaire qui sont peut-être uniques du point de vue bibliographique, qui peuvent modifier une image reproduite, ou qui peuvent exiger une modification dans la méthode normele de filmage sont incliqués ci-dessous.

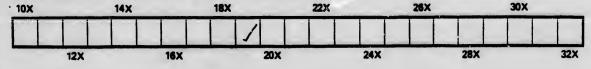
0

t

f

	Coloured covers/		Coloured pages/
	Couverture de couleur		Pages de couleur
		-	Pages damaged/
	Covers damaged/ Couverture andommagée		Pages andommagées
			rayos intermination
-	Covers restored and/or laminated/		Pages restored and/or laminated/
	Couverture restaurée at/ou pelliculée		Pages restaurées at/ou pelliculées
	Cover title missing/	\Box	Psges discoloured, stained or foxed/
	Le titre de couverture manque		Pages décolorées, tachetées ou piquées
			Pages detrobed (
	Coloured maps/ Cartes géographiques en coulaur		Pages datached/ Pages détachées
	Cartes geographiques en couleur		
-	Coloured ink (i.e. other than blue or black)/		Showthrough/
	Encre de coujeur (i.a. autre que bleue ou noire)		Transparence
	Coloured piates and/or illustrations/		Quality of print vertes/
	Planches at/ou illustrations en couleur		Qualité Inégale de l'Impression
	Bound with other material/		Includes supplementary material/
	Ralié avec d'autres documents		Comprand du matériel supplémentaire
_	Tight binding may cause shadows or distortion	_	Only edition available/
	along Interior margin/		Seuje édition disponible
	La rallure sarrée paut causer da l'ombre ou da la		
	distorsion le long de la marge intérieure		Pages wholiy or pertially obscured by errata
			slips, tissues, etc., have been refilmed to
	Blank leaves added during restoration mey		ansure the best possible image/
	appear within the text. Whenever possible, thase have been omitted from filming/		Les pages totalement ou partiellement
	Il se peut que cartaines pages blanches ajoutées		obscurcles par un fauillet d'erreta, une pelure, atc., ont été filmées à nouveau de façon à
	lors d'une restauration apparsissent dans le taxta,		obtenir is melliqure image possible.
	mais, lorsque cala étalt possibla, ces pages n'ont		
	pas été filmées.		
_			
	Additional comments:/ Commentaires supplémentaires:		
	commenteres subbientences:		

This item is filmed at the reduction ratio chacked balow/ Ce document est filmé eu taux de rèduction indiqué ci-dessous.



tails du odifier une mage

-

errata to

pelure, n à The copy filmed here has been reproduced thanks to the generosity of:


New Brunswick Museum Saint John

The images appearing here are the best quelity possible considering the condition and legibility of the original copy and in keeping with the filming contract specifications.

Originel copies in printed paper covers ere filmad beginning with the front cover end ending on the last page with a printed or illustrated imprecsion, or the back cover when appropriate. All othar original copies are filmed beginning on the first page with a printed or illustrated impression, and anding on the last page with a printed or illustrated impression.

The last recorded frame on each microfiche shell contain the symbol → (meening "CON-TINUED"), or the symbol ♥ (meening "END"), whichever applies.

Meps, plates, cherts, ctc., may be filmed et different reduction ratios. Those too large to be antirely included in one exposure aro filmed beginning in the upper left hand corner, left to right and top to bottom, es many frames as required. The following diegrams illustrate the method:



L'axemplaire filmé fut reproduit grâce è le générosité de:

> New Brunswick Museum Saint John

Les images suivantes ont été reproduites avec le plus grand soin, compte tenu de la condition et de le netteté de l'exempleire filmé, et en conformité avec les conditions du contrat de filmege.

Les exempleires origineux dont le couverture an papier est imprimée sont filmés en commençant par le premier plat et en terminent soit per le dernière page qui comporte une amprainta d'impression ou d'illustration, soit par la second plat, selon le cas. Tous les autres axemplaires originaux sont filmés en commençant par le première page qui comporte une ampreinte d'impression ou d'illustration et en terminant per la dernière page qui comporte une taile empreinte.

Un des symboles suivants apparaîtra sur la dernière image de cheque microficha, selon le cas: le symbole —> signifie "A SUIVRE", le symbole V signifie "FIN".

Les cartes, planches, tableaux, etc., peuvant êtrefilmés à des taux de réduction différents. Lorsque le document est trop grand pour être reproduit en un seui cliché, il est filmé à partir de l'angle supérieur geuche, de gauche à droite, et de haut en bas, en prenant le nombre d'Imeges nécessaire. Les diegrammes suivants illustrent le méthode.



1	2	.3
4	5	6

and the monor a well there is not cost a most light a train a strain a - BRUIL INFORMATION A WERE LINE IN AND

UNDARIES OF SCHOOL DISTR an ad in this dig de call

County of Westmorland, N. B. well at fear I for the state files Land his H were able how and we have " 1. 49 2 24. 13 that the me band monther is the with as " 18 1245 13 1

The Board of Education, under the Authority of the Act 34 Vic. Cap, XXI, has established the following School Districts in the County of Westmorland. and the Theodore H. Rand, and and the store 14:00 814 Reported and Stranger when the Benshir Hilt and the

the series with the third of the lite of the lite EDUCATION OFFICE, FREDERICTON, Control December 9th, 1874.

marten all . . It . to a martine PARISH OF BOTSFORD on the all i's in the second shall an a share

WOODSIDE, -School District No. 1, in the Parishes of Botsford and Westmorland, County of Westmorland.

This district extends along Great Shemogue Road from Oxley Brook to David Niles' North Line, and along the Davis Road from its junction with the Shemogue Road to Joseph Davis's N. East line, and along the Woodside Road one mile west of the Westmorland boundary, embracing all the farms or lands on these roads, on either side, including that of Jessie Tingley, together with any intervening.lands.

BAYSTDE —School District No. 2, in the Parish of Botsford, in the County of Westmorland.

This District embraces the front tier of lots on the Bay Shore from 'Timber River to John Rayworth's western line.

UPPRE CAPE. School District No. 3, in the Parish of Botsford, in the County of Westmorland. militin . . .

This District embraces the front tier of lots on the Bay Shore from John Ray-worth's west line to the Abideau on John Allan's marsh. 2. Calebor

EMIGRANT ROAD. School District No. 4, (A) in the Parish of Botsford, in the County of Westmorland.

Beginning at the south-east corner of Mrs. Murphy's farm and following the rear line thereof, and said line produced This District extends from John Mo-westerly to Daniel Mahaney's west line, Kay's westerley line to Richard Allan's thence direct to Benjamin Allen's bridge, northerly line, embracing the front tier of

+uns in many contract, is instantion without the on Cove road, thence due west to Timber River, thence north crossing the main road

Chief Superintendent of Education.

I real of marches the st. out have character i see the

south we seedy live, as the paper way to an

to a point cutting Daniel McCarthy's rear line produced, thence easterly to the northwest corner of Patrick Reiley's farm, embracing the settlers on the Tiva Savage Road, with their farms, thence southerly to the place of beginning.

EMIGRANT ROAD. -School District No. 5. (B) in the Parish of Botsford, in the County of Westmorland.

This District embraces one tier of lots on each side of the Emigrant Road, from District No. 4 to William Barry's east line on the one side of said road and James Spence's west line on the other side.

EM GRANT ROAD. -School District No. 6, (C) in the Par.sh of Botsford, in the County of Westmorland.

This District embraces one tier of lots on each side of the Emigrant Road, be-tween District No. 5 and the eastern ex-tremity of said road. tremity of said road.

LOWER CAPE .- School District No. 7, in the Parish of Botsford, in the County of Westmorland ... stal in aroli and millionard

This District embraces the front tier of lots along the Bay shore from District No. 3 to John McKag's westerly line.

THE BAY SHORE. -School District No. 8. in the Parish of Botsford, in the County of

lots on the Bay shore within said lines or Blackloc''s south line, embracing all the bounds.

BAYFIELD. -School District No. 9, in the Parish of Bolsford, in the County of Westmonland.

Bounded south by Richard Allan's north line produced to the Emigrant Road; cast Blacklock's south line to Little Shemogue and north by the shore as far as to William Spence's south-westerly line; thence by said line prolonged to the rear of the Emierant lots; thence by said rear running easterly to Daniel Lean's cast line; thence by said east line till it strikes the Emirout road. 195.102 Stable ADDA

SPENCE .- School District No. 10, in the Parish of Botsford, in the County of Westmorland.

This District extends westerly along the North Shore road from William Spence's south-westerly line, to the west boundary of lands occupied by James Spence, embracing all the farms on said road between cald lines, together with the lands between these and the Emigrant lots.

MURRAY'S CORNER. -School District No. 11, in the Parish of Botsford, in the County of Westmorland.

This District extends westerly along the Shore road from James Spence's west boundary to Amos Murray's west boundary, and southerly along the Murray road, from the Shere road to the west lines of James Stevens and of Joseph Murray, em-bracing all the farms on skil roads, within said limits or bounds.

OADMAN. -School Distrect No. 12, in the Parish of Botsford, in the County of Westmoriand.

This District extends along the Shore road from Amos Murray's west boundary to Kelley's Creek, embracing all the Shore lots between said limits."

MURRAY ROAD. -School District No. 13, - in the Parish of Bolsford, in the County of Westmorland.

This District extends along the Murray road from District No. 11 to the east line of William Duncan and John Amon, embracing two tiers of lots on each side of anid road to that extent in the state of

MOUNT PLEASANT. - School District No. 14. in the Parish of Botsford, in the County of Westmarland.

This District extends along the Murzay road from the east lines of William Duncan and John Amos to Oulton's corner, and along the Oulton read from District No. 4 to said corner, and thence westerly along Little Shemogue read to William

lands on said roads within said bounds.

CHAPMAN. -School District No. 15. in the Parish of Botsford, in the County of Westmorland.

Bounded as follows :- South by Wm. river; thence north easterly by the rear of the Simpson Grant to Kelly's Creek; thence by the Shore round Shemogue Head and up Fox Creek to George Amos's at the Big Shemogue road; thence by a direct imagirary line to the south west corner of lands occupied by John Murray; thence by his south line, and said line prolonged to William Taylor's east line; thence directly to the western extremity of firstnamed line.

BRISTOL .- School District No. 16, in the Parish of Botsford, in the County of Westmorland.

This District extends along the Shemogue road from Fox Creek to the north line of Geo. Grant, and along the following roads from their junction with the Shemo-gue road, namely: the Midgic road to the Parish line, the Little Cape road to Nelson Trene's east line, the road to Downing's Point to its extremity, and the road to Long Lake as far as it is settled, em-bracing all the farms and lands on both sides, and on all of said roads.

BOTSFORD PORTAGE -School District, No. 17, in the Parish of Botsford, in the County of Westmorland

This District extends along the Portage road from Geo. Grant's north line t Thaddi O'Brien's north line, embracing all the farms and lands on said road within the said bounds, together with the lands of Amos Goquin.

LITTLE CAPE (SOUTH.) - 5 ool District No. 18, in the Parish of Botsford, in the County of Westmorland.

This District extends westerly along the Shore road from Nelson Trene's east line to Philippe Melancon's west line, embrac-ing the Shore lots within said bounds.

LUTTLE CAPE (NORTH.) — School District No. 19, in the Parish of Botsford, in the County of Westmorland.

This District extends westerly along the Little Cape road from Philippe Melancon's west line to Thaddi Burk's westerly line, embracing all the residents and farms on said road within said bounds.

CAPE BALD. -School District No. 20, in the Parish of Botsford, in the County of Westmorland.

This District extends westerly from the

bast alor Abi and

CH.

a P D'C B alor nor lanç Mai witl and bety said thei erly

> · Yele CAP of la

Ists. .

171717

B She erly the mer ish : the

line

DOR 181 13-11 B trid nor Tur

to s

line

Mit MI 100 fr . F ri.B No. land

proc rive of G ast lots.

Wo P B

the

all the nds. in the unty of

Wm. emogue rear of thence ad and at the direct ruer of thence longed nce diof first-

in the unty of

Shemo-

rth line lowing Shemo to the o Nel-Downne road ed, ema both ct, No. Counortage ine (t

ing all within lands District in the

ng the st line mbracds. District

in the

ng the ncon'i line, ns on

20, in nty of m the

eastern extremity of Cape Bald settlement along the line of the Shore road to Tedish Abideau, and embraces all the residents and their lands within said bounds,

OHAPEL .- School District No. 21, in the Parishes of Botsford and Shediac, in the County of Westmorland.

Bounded as follows:-Extends westerly along the Post road from Thaddi O'Brien's northerly line to the westerly line of the lands occupied by Pavifique LaBlanc: and Martin LeBlanc, embracing all the lands within the said bounds, also the residents and their farms on the Little Cape road between Thaddi Burk's westerly line and said Post road, and the residents and their lands between Gregory Burk's easterly line and the Post road at the Chapel.

men The Army step will be present in the men man manual invariant trans and in the states of the states

PARISH OF DORCHESTER.

CAPE -School District No. 1, in the Parish of Dorchester, in the County of Westmorland.

Bounded as follows:-- Westerly by Shepody Bay and Dorchester River; north-erly by Palmer's Creek, but not to include the possessions of Captain Ebenezer Pal-mer; south-easterly by the Sackville Par-ish line, deflected to include the lands of the families named "" Oook," near said Courses if it est marte ret. line.

DORCHESTER. -School District No. 2, in the Parish of Dorchester, in the County of Westmortand. Molt

Bounded as follows:-Southerly by District No. 1; west by Dorchester River, north by the line dividing the lands of Turner and Weldon, prolonged westerly to said river; easterly by Sackville parish line, but not to include the lands of the Mitten family.

MIDDLETON .- School District No. 3, in the Parish of Borchester, in the County of Jen Westmortand. Handell 1 State unente

Bounded as follows:-South by District No. 2, that is by the line dividing the lands of J. C. Turner and Thomas Weldon, produced to Dorchester river; west by said river; north by the line dividing the lands of George F. Black and W. K. Chapman; east by the rear line of the front tier of lots. lots.

WOODVILLE -School District No. 4, in the Parishes of Dorchester and Sackville, in the County of Westmorland.

Chapman and George Fillmore; westerly by the base line of the front tier of lots on Dorchester road, and by the eastern boundaries of the lands of Elijah Ayer and James Anderson; north by James Anderson's south line and Elijah Ayer's south line; east by an imaginary line including all the lands in the Woodville settlement.

CENTREVILLE. School District No. 5, in the Parish of Do. chester, in the County of Westniorland.

Bounded as follows :- South by the line dividing the lands of Geo. F. Black and W. H. Chapman, prolonged to Dorchester river; west by said river; north by the north line of Geo. Bishop, prolonged west-erly to said river, and easterly to the rear of the front tier of lots, easterly by the rear of the front tier of lots, that is, the lots on the main road, and by the eastern boundaries of the lands of Elijah Ayer and James Anderson. rober H 'to utenal) and

THE LAKE. -School District No. 6. in the Parish of Dorchester, in the County of Westmorland.

Bounded as follows: --- South by the north line of the lands of George Bishop, prolonged west to Dorchester river, and east to the rear of the front tier of lata; west by said river; north by the south line of William Bissett, prolonged to said river; east by the base line of the front tier of lots. I was madden to of barred to and

BONHOMME. -School District No. 7, in the Parish of Dorchester, in the County of Westmorland.

Bounded as follows: South by the south line of lands occupied by Yves Dupuis; west by the rear line of the front tier of lots situated on Dorchester road; north by the north line of the lauds of Teakles and Kinnear; east by the rear line of the sec-ond tier of lots from Dorchester road.

DUNGIVEN. - School District No. 9, in the Parish of Dorchester, in the County of Westmorland. 1 415 21 1 1 1 1 1 1 1 1 1 1 1

Bounded as follows: - South by the north lines of the lands of William Lawrence and Sauvere Belliveau; west by lange known as the Des Barres Grant; north by the north lines of the lands of Matthew Tait and Samuel Tait, and said lines pro longed easterly one mile beyond the parase line; east by an imaginary line drawn thence southerly to the north-cast angle of Patrick Powell's land; thence by the north line of his land till it strikes Dorchester Bounded as follows:-South-westerly by line of his land till it strikes Dorchester the line dividing the lands of William river there by said river down till it Long route rever was a by List the route and

meets the north line of William Law

MCGINLEY. —School District No. 10, in the Parish of Dorchester, in the County of Westmorland.

Bounded as follows: -Beginning at Dorchester river at the point cut by the prolongation of the northerly line of the land occupied by Philip Cormier, thence following said line so prolonged to his rear line; thence southerly along said rear line to the north line of the lands of the late Laurant B. LeBlanc; thence westerly slong last.named line and crossing Moncton road to and along the north line of David LeBlanc's land to Jerome Legere's mill Brook; thence down said brook to said river; thence northerly up stream to the point of beginning.

DOVER ROAD CORNER. —School District No. 11, in the Parish of Dorchester, in the County of Westmorland.

Bounded as follows:—Easterly on District No. 10; northerly by the Petitcodiac Lake Brook; westerly by the boundary of the Des Barres Grant till it meets the west line of Joseph P. Cormier's land; thence by said line, and the west line of the late Raphile LeBlanc; southerly by the rear line or lines of the lots on the south side of the Dover road as far easterly as to the Mountain road; thence by a direct imaginary line drawn to the north line of David B. LeBlanc at Jerome Leigere's Mill Brook.

THE MOUNTAIN.—School District No. 12, in the Parish of Dorchester, in the County of Westmorland.

Bounded as follows: -- Northerly on Districts Nos. 10 and 11; westerly by the base line between the Dorchester river lots and those of Petitcodiac river; southerly by the south line of the lands of the late Joseph Melancon, prolonged to the Dorchester river; easterly by said river.

CHAFEL School District No. 13, in the Parish of Dorchester, in the County of Westmorland.

Bounded as follows: -- North by the South line of the lands of the late Joseph Melancon, prolonged to Dorchester river; west by the base line of the lots on Memramicook road; south by the south line of Belloni Burk's lands; east by Dorchester river.

ROUKLAND. -School District No. 14, in the Parish of Dorchester, in the County of Westmorland.

No. 22, south by District No. 21, east by Menarameook river, west by District No. 15.

BUDRBAU.—School District No. 15, in the Parish of Dorchester, in the County of Westmorland.

Ste

rive

-

Sou

87

: 0

mai

Pet

TAY

2

0

1. B

PTO

clu

Bui

Joh

OWI

Wa

Wei

Dis

* 15

Lo

ŧ

0

E She

the

lan

801

Ga

dra pro

Inn

on.

lon, from líne

HA

S. C

dist

bou

Mo Kii

the

gra

Fo

E Drj

Bounded as follows:-East on District No. 14; south by the prolongation of Robert A. Chapman's south line to the Petitcodiac river; west by said river; north by Dock Creek, so called, running from said river easterly to the base line of the lots on the main road.

BELLIVEAU. -School District No. 16, in the Parish of Dorchester, in the County of Westmorland.

Bounded as follows:--South by Dock Creek, so called; west by Petitcodisc river; north by the south line of the lands or lot of the late Thomas' Belliveau, but including in this district the lands of Thomas C. White, at the east end of said Belliveau lot, last named line being prolonged weat to said river; east by the base line of the lots within said bounds.

GOTHRO. - School District No. 17, in the Parish of Dorchester, in the County of Westmorland.

Bounded as follows:—South by District No. 16; west by Petitcodiac river; north by James Powell's south line; east by the base line of the river lots.

LOWER DOVER. -School District No. 18, in the Parish of Dorchester, in the County of Westmorland.

Bounded as follows:-South by James Powell's south line; west by Petitcodiac river; north by William Steaves' north line; east by the DesBarres Grant, so called.

MOUTH OF DOVER ROAD. -- School District No. 19, in the Parish of Dorchester, in the County of Westmorlund.

Bounded as follows:-West by Petitcodiac river; north by Moncton Parish line from said river as far easterly as to the rear of the fourth tier of lots from said river; easterly by a direct imaginary line drawn thence to Robert Ballard's west line; thence by said west line to its southern extremity; thence by an imaginary line drawn to the south-east corner of Andrew Govang's land; thence by said Govang's south line; thence by his west line to the north-east corner of the lands of James O'Neill; south by the north line of said O'Neill, running to the river aforesaid.

UPPER DOVER. —School District No. 20, in the Parish of Dorchester, in the County of Westmorland.

Bounded as follows:-South by William

4

o. 15, in the Coun-

n District on of Robthe Petitnorth by from said the lots

To. 16, in the Coun-

by Dock disc river; lands or , but inof Thol of said eing prothe base ls.

17, in he Coun-

District r; north st by the

No. 18, in the

James

ticodiac i collac of Disof Dororland. Petitcosh line to the bom said sy line 's west

s southaginary rner of by said s west e lands th line r afore-

Vo. 20, in the Steeves' north line; west by Petitcodisc river; north by James O'Neil's north line; east by the DesBarres Grant, so called.

South Rockland.—School District No. 21 in the Parish of Dorchester, in the County of Westmorland.

Bounded: North by lands of James Dryscale; west by rear line of R. A. Chapman's land and continuation of same to Petitcodiac river; south and east by Memramcook river.

TAYLOR'S VILLAGE. School District No. 22, in the Parish of Dorchester, in the County of Westmorland.

Bounded:-North by the north line of property owned by David Taylor, but excluding the properties owned by Beloni Burk, Vetal Burk, John Landry and Fred. Cormea; south, by the north line of the John Lamb property, so called, now owned by George Cochraine and James Wallace; east by the Memrancoek river; west by the rear line dividing Taylor's Village from Budreau and Billivean School Districts, Nos. 16 and 16.

PARISH OF MONCTON.

from with a some the all

the second and the second as a second as a

LOCKHART.—School District No. 1, in the Parish of Moneton, in the County of Westmortand.

Bounded as follows:--On the east by Shediac parish line running southerly to the south east of William Hemsworth's lands; thence by an imaginary line drawn south easterly to the south east of Robert Garishe's lands, on the south east of Robert drawn thence next to meet the southern prolongation of the west line of the lot of land on which Rev. William Allan resider; on the west by the said west line to prolonged; on the north by a line drawn east from the uorth extremity of last, named line to the parish line aforesaid.

HARBISVILLE. — School District No. 2, in the Parish of Moncton, in the County of Westmorland.

Bounded as follows:--On the east by district No. 1; on the south by the south bounds of the lots on the road leading from Monoton to Shediac; on the west by Hasen Kinnear's west line, and a line running themee to the north west of the Gould grant, so cal'ed; on the north by the rear line of the French grants.

For CREEK. -School District No. 5, in the Parish of Moncton, in the County of Westmarland. Bounded is follows:- On the south by

the Parish line; on the west by the Petitcodiso river; on the north by the north line of the late Charles White, prolonged casterly to the rear of the second tier of lots from said river; on the east by said rear line till it strikes the parish line sfore said.

CHARTERS.—School District No. 4, in the Parish of Moncton, in the County of Westmorland.

Bounded as follows --- On the south by the north line of the late Charles White; on the west by the Petitcodiac river; on the north by the north line of the lands of Frank Thibedo running west to the foot of the upland, thence along the marsh border towards the river to an old dyke between the French marsh and the David Wilbur's marsh, thence following said vike to the river aforesaid; on the east by the rear line of the front lots.

TOWN OF MONOTON. — School District No. 5, in the Parish of Moneton, in the County of Westmorland.

District No. 5, embraces the area formerly comprising "The Municipality of Moncton," together with the lands on the post road extending from the border of said Municipality as far west as Andrew Somer's east line, and the lands as far north of said Municipality as to the south bounds of the school districts on Lutz Mountain road, and not included in other districts.

IRISHTOWN ROAD.—School District No. 6, in the Parish of Moncton, in the County of Westmorland.

Bounded as follows:--North by Cocaigna river and R. C. Scovil's Iand, produced to the line easterly by William Johnson's west line; south by the rear line of the lots of the McDougall settlement; west by James O'Donnel's west line prolonged to the river aforesaid.

IRISHTOWN-School District No. 7, in the Parish of Moneton, in the County of Westmorland.

Bounded as follows:-North by Cocaigne river; east by district No. 6, by Caledonia district and the eastern boundary of lets on the Irishtown road; south by the south line of the Fitzgerald lot, so called, and said line prolonged westerly to a point equally distant from Irishtown road and the McLaughlan road; west by an imaginary line drawn thence northerly, parallel to last manual road, to the Cocaigne inverstoresaid.

RITCHIE .- School District No. 8, in the Parish of Moneton, in the County of. Westmorland. I te straty 10 211

Bounded as follows :--- North by district No. 7, and by the Budd district hereafter described; east by the eastern bounds of the lots on Irishtown road; south by Louther Somer's north line prolonged west to the McLaughlan road; west by last named road.

THE MILL.-School District No. 9, in the Parish of Moncton, in the County of Westmorland.

Bounded as follows :-- North by the Ritchie district and the Groundwater district, hereafter described; east by the Harrisville district; south by the Shediac line of road prolonged to the Irishtown road, thence by last named road prolonged to Hall's Creek, thence by said Creek up stream to the western boundary of Steph en Humphrey's lands; west by said western boundary prolonged to the Ground-water district aforesaid. Excluding from this district the Abner. Jones farm.

Louisville.-School District No. 10, in No. 15; thence as follows : beginning at the Parish of Moncton, in the County of Westmorland.

Bounded as follows :- North by the Mill district; east by the Harrisville district, and the Charter's district; south by the Petitcodiac river and Hall's creek; west by the Mill district and Hall's creek. Includ ing in this district the Abner Jones' farm.

WILSON.-School District No. 11, in the Parish of Moncton, in the County of Westmorland.

Bounded as follows :- East by Audrew Somers' east line; south by the Petitcodiac river; west by Malcolm Somers' east line; north by the rear boundaries of the River lots.

STEEVES. -School District No. 12, in the Parish of Moneton, in the County of Westmorland. Enception to r

Bounded as follows:-East by the east line of Malcolm Somers; west by William Nichol's east line; north by the rear line of the river lots; south by the Petitcodiac

No. 13, in the Parish of Moncton, in the Roundy of Westmorland. BOUNDARY CREEK.

property now owned by Warren Taylor.

IN

Cr

lin

er

8110

tai

nin

dis

STI

Mo

lin

Ph

Co

801

to

the

lin

dis

Al

the

Me

Bu

112

Di of

Jo

lot

Di

of

601

mı

rui sai

dia

801

bo

801

M

L

erl

bo CUI fai

ge ros me N

STEEVES MOUNTAIN. -School District No. 14, in the Parish of Moncton; in the County of Westmorland.

Bounded as follows :--- West by Salisbury parish line; north by Kent County line: east by Archibald Steeves' east line prolonged to said County line; south by the rear line of the river lots, including the lands owned by Job Steeves the second, Alexander Brown and James Brown.

R. R. CROSSING. - School District No. 15, in the Parish of Moncton, in the County of Westmorland.

Bounded as follows .--- West by Steer es' Mountain District; north by the County line; west by Charles Gammon's east line prolonged north to said County line, and south to the Petitcodiac river lots; south by the rear bounds of said river lots. the

LUTZ MOUNTAIN. -School District No. 16, in the Parish of Moncton, in the County of Westmorland. 1284 12 2.17/10171

Bounded as follows :-- West by District the border of said district on the road leading to the Matthew's Settlement, and running thence east along said road to the road leading to David Rogers; thence, along last named road to the north line of the lots on the road leading past Malcolm Steeves'; thence easterly along said north line or lines to Levi Steeves' east line; thence south along last named line to the north-easts of Alexander Clark Lutz's farm ; thence south along his east line prolonged to its intersection with the prolongation of the south line of the lands of Cutler; thence westerly along last named line to his south-west ; thence along an imaginary line to the south-east of District No. 15 first named. (* state

GROUNDWATER. -School District No. 17, in the Parish of Moncton in the

County of Westmorland.

Bounded as follows :-- West on Lutz Mountain District as far north as Horsman's mill, and running thence north on Alexander Clarke Lutz's east line to Matthew Wilson's south line ; thence along his south line to his east line; thence north to his north east; thence along an imagi-nary line directly to Sam Somers' north-west; thence due east to the McLaughlin Bounded as follows: East by William west; thence due east to the McLaughlin Nichol's east line; south by the Petitodiac road; east by said road running thence river; west by Frederick Wortman's west south one mile south of the Luts Monn-line, or the district at Salisbury Corner; tain road; southerly by an imaginary line north by the rear bounds of the front or river lets. Including in this District the Lutz Mountain district storesaid.

INDIAN" MOUNTAIN, - School District No. 18, in the Parish of Moncton, in the County of Westmorland.

Bounded as follows :-- West on R. R. Crossing District ; north by Kent County line; east by the west line of Ornon Somer's prolonged north to said County line and south to the border of Lutz Mountain district ; south hy said border running thence west to the R. R. Crossing district first named, pa apola distant deter

STILRS. -- School District No. 19; in the Parish of Moneton, in the County of Westmorland.

Bounded as follows :-- West on Indian Mountain District; north by Kent County line; east by the east line of the lands of Philip Kelly, prolonged north to said County line, and by a line drawn from the south extremity of said east line directly to David McFeater's north-east corner; thence southerly by said McFeater's east line running to the border of Groundwater district; thence by said border, westerly to Alexander Clark Lutz's north-east line; thence directly to the border of Indian Mountain District first named: at the and

BUDD. -School District No. 20, in the Parish of Moncton, in the County of Westmorland.

Bounded as follows :--- West on the Stiles' District; north by the southern boundary of the lots on the Cross Road leading from John McQuade's, and said boundary pro-longed to the west boundary of the Stiles' District; easterly by the west line of lots of land on the McLaughlan road running southerly to a point in range with the communication road; thence by a direct line running east to last named road, and by said road to the boundary of Irishtown district; thence by said boundary running southerly to the prolongation of the north-boundary of the Groundwater district; south by the last named district.

MCLAUGHLAN ROAD. - School District No. 21, in the Parish of Moncton, in the County of Westmorland.

District No. 21 extends along the Mc-Laughlan road, nearly three miles south-erly from Cocaigne river, to the north boundary of the Budd district near the communication road, embracing all the farms on said road within said bounds, together with all the lands on the Hibernia road, so called, or in the Hibernia settle. ment. sen

Bounded as follows .- North by Kent County line; east by Samuel West's east line; south by the southern bounds of the lots on the New Scotland road; west by districts Nos. 19 and 21: 49 -5 6922 8 1

CALEDONIA. -School District No. 23, in the Parish of Moncton, in the County of Westmorland.

Bounded as follows: Beginning at the mouth of McLean's brook on Shediac river and running south across said river to the road leading to the Cape Breton settle-ment; thence westerly along said road to Donald McDonald's eastern boundary; thence along said boundary to the south-east corner of his lot; thence west along the rear or base line of the block prolonged to intersect the prolongation of John Robert's west line; thence north along said west line, so prolonged, to the road leading to lrishtown; thence along the west boundary of other lots of same block to the northwest corner of land owned by J. & C. Harris; thence along the north boundary of last named land to the Hennigan Road; thence along said road to the northwest corner of land formerly owned by the late William Chandler; thence running east by an imaginary line to the northwest corner of Allan Murray's lot; thence south to the south-west corner of lot of land owned by Donald Duff; thence east following south line of said lot , to , its south east corner; thence north to the north west corner of lands owned by John MoLean; thence east to the north-east corner of said land; thence south to John McLean's south-east corner of said land; thence south easterly to the place of beginning. and facel to and

a thenk , able and china estent ; second r really a wat him to previo attrict the a PARISH OF SACEVILLE, I de la

there a mark to the said of the first the SECOND WESTCOCK .- School District No.

1, in the Parish of Sackville, in the Coun-ty of Westriorland.

Bounded as follows :- South westerly by Grandanse District No. 4, north-westerly by Shepody Bay and Dorchester parish line deflected so as not to include the lands of the families named Cook near said parish line; north-easterly by the Intercolonial railroad, south-easterly by the rear line of the Second Westcock Hill los.

LOWER ROCKPORT. -School District No. 2, in the Parish of Sackville, in the County of Westmorland, I here and Sugar

Bounded as follows :- District No. 2 NEW SCOTLAND. --School District No. 22, in embraces the peninsula from Cape Maran' the Parish of Moneton, in the County of guin to the Paint Road, so called, between Westmorland.

Taylor.

trict No. n; in the

Salisbury nty line: line proh by the ding the second, wn.

rict No. , in the

Steer as' e County east line ine, and s; south ots." dife L

rict No. , in the " starl

District uning at the road ent, and id to the thence th line of Malcolm id north at line : to the Lutz's ast line the prolands of a Jonas t named long an District

ct No. in the •1-2:1:1至点素易 n Lutz

s Horsnorth on to Matlong his e porth n imaginorthaughlin Monnary line

1-east of Baund

by the Milledge plan, and leading from Peck's Cove to the south-east corner of lot No. 3; thence south-westerly along the rear line of last named lot, prolonged to the shore of Shepody Bay.

UPPER ROCKFORT. -School District No. 3. in the Parish of Sackville, in the County of Westmorland.

Bounded as follows .-- South-westerly by District No. 2: south-easterly by the Bay of Fundy, north-easterly by the division line between Letter B and Letter C, 44 are lots at Green Creek, north-westerly by the rear line of lot No. 48 of the second tier of said lets and said rear line, prolonged south-west to District No. 2

GRANDANSE — School District No. 4, in the Parish of Sackville, in the County of Westmortand.

Bounded as follows .- South westerly by District No. 2, north westerly by Shepody Bay; north-easterly by the north east line of lot No. 43 of the 44 acre lots in Letter. C division by the Milledge plan, and said line prolonged north-westerly to the Bay shere, south-easterly by District No. 3.

Wood Posur. School District No. 6, in the Parish of Suckville, in the County of Westmortand.

Bounded as follows :--On the south west by the line below Allan's Oreek, dividing the 44 nore lots from the HO acre lots ; on the south cast by Cumberland Bay up to Wood Oreek ; thence up said creek to the Aboideau ; thence 'running' northerly along the read from the Aborleau to the line of land owned by the late Edward Barnes ; thence south west along said line to the south corner of said land ; thence north-westerly along the south-west line of said land to the weland ; thence south westerly following the line between the land of Robert L. Hazes and land occupied by Sanford Barns till it strikes the road leading from Westock to Woodpoint. (all of Hazen's land is this hoaly to go into Mo. 5] thence following said re al southray to the line between John Boultanhouse said Chipman Chase ; thence follow ing last named line and the Line between settlers. This District is box ded on the settlers and by the lands of the residents of the Church mad settlement.

Wasston, School District No. 6, in the Parish of Backville, in the Churchy of Wassworland of I have a railed fit and Bounded as follows :--On the south-west by Wood Point district and Second Westcock Hill district ; on the south-east by Cumberland Bay ; on the north-east by the Tantramsr river running up to Mill Creek; thence up said ereek to the fine between Rafus Bulmer and Weldon Richardson; thence 'running north-westerly along said line to the south-west line of the land of John Richardson and along fast named line to the main road; thence north-easterly along said road to the southwest line of lands occuped by Oliver Wry; thence north-westerly along last named line till it meets the prolongation of the south-east line of the Christopher Humphrey grant; thence for the north-westerly along said south-east line of asid grant and its prolongation to the Intercolonial Railway. with

the s

Hum the F

trict,

longe

line v

the m south

west

ali

point line

gley;

name to th

bho I

Wee

then

Long

rive

of N

BEA

10

O

B

the s

lines

in L ville

28 in sout

the ly b the

dary

broc

a di

occi thei Bab

10:

ter

said Up:

İ

Fee

the

Ph Ma

the

the

FAIRFIELD. School District No. 7, in the Parish of Suckville, in the County of Westmorland.

Bounded as follows: On the southwest by the main road leading from Sackville to Dorchester and by Dorchester Parisk line, but including all the residents of the Mitten settlement; on the north west by said parish line and the new road from Dorchester corner to Beech Hill; on the north-east by the south-west tier line of lots Nos. 28, 27; and 26, prolonged northwesterly to said road; on the south-east by the north-west line of the wood lots in Letter B division, Nos 20 and 21, owned by John and Robert Fawcett; thence by an imaginary line drawn southerly from the west angle of said lot, No. 20, at the Fairfield road to the north angle of Westcock district; thence south-westerly along the boundary of said district to road first named.

COLES' ISLAND. -School District No. 8, in the Parish of Sackville, in the County of Westmorland.

Bounded as follows: Beginning at the mouth of Sackville river and running up said river to the mouth of the Jolicure canal; thence up said canal to the old cross dyke, so called; thence following said dyke and its prolongation to the Aulac river; thence down Aulac river to place of beginning.

SACKVILLE School District No. 9, in the Parish of Sackville, in the County of Westmonland, 19 514 Office (as Juny)

Bounded as follows: On the south west by the north east boundary of Westcock District from Sack ville river to the intersection of Oliver Wry's south-west line

8

south-west ond Westh-east by th-east by p to Mill o the line don Richh-westerly st line of and along d; thence the southiver Wry; st named a of the Humphest bounh-westeraid grant reolonial

in the county of we the areas

buthwest Sackville Parish ts of the west by d from on the line of north--east by lots in .owned nce by y from at the Westy along ad first

No. 8, County

olicure he old lowing he Auver to

in the nty of h-west itcock interline with the north-casterly prolongation of the south-cast line of the Christopher Humphrey grain; on the north-west by the Fairfield district and Beech-hill district, running north-casterly to the prolongation of Philip Palmer's north-east line which is the division line between the said P. Palmer and Zeohariah Tingley; on the north-cast by the said line running south-casterly till it strikes the main road leading through Sickville, thence southwaterly following the main road to a point in a direct line with the division line between P. Palmer and Josiah Tingley; thences south easterly following last named division line and its prolongation to the Mill Creek, thence up asid creek to the Bridge on the 'road' leading to the West Marsh, thence's with easterly islong asid youd to the Creek 'Aboideau, thence continuing along stid road to the Long Creek Aboideau, thence along eaid road and its prolongation to the Boundary of No. 8.

BRACH HILL. School District No. 10, in the Parish of Sackville, in the County of Westmorland.

Bounded as follows:--North easterly by the north-west line of the Lander farm, so called; north-westerly by the north-west lines of the Wood Lots Nos. 22, 23 and 25 in Letter O Division of the town of Sackville, and by Wood Lots Nos. 61, 44 and 28 in Letter B Division in asid township; south-westerly by the south-west line of the lands of Eliphalet Read; south-easterly by lots Nos. 25 and 38, by a section of the mill pond, and by the south-easterby ooks, thence running north-easterly in a direct line to the west corner of lands occupied by Caleb Babcook and Sons, thence along the north-west line of said Babcock's lands and its prolongation to lot. No. 61; bounded thence by the northwest lines of lots Nos. 61, 4 and 36 in letter C Division to the prolongation of the north-east line of the Lander farm aforesaid.

UPPER SACEVILLE. School District No. 11, in the Parish of Sackville, in the County of Westmorland.

Bounded as follows:-North by the south line of lands excepted by Dan Mo-Fee, and by an imaginary line drawn thence touching the north extremity of Phinney Island and extending to the Main stream of floating Canal, thence by the south boundary of the Midgie District; thence bounded exterily by the Parish

with the north-casterly prolongation of line as far as the old Marah read; thence the south-cast line of the Christophee southerly and easterly by Cole's Island district, running north-casterly to the protrict, running north-casterly to the protrict, running north-casterly to the protrict and Bosch-hill disto the south-cast boundary of No. 9; on the north-west by the south-cast boundary of Beech Hill longation of Philip Palmer's north-cast line which is the division line between the sid P. Palmer and Zeotharish Tingley; on the prolongation.

> COUNVILLE. -- School District No. 12, in the Parish of Sackville, in the County of Westmorland.

Bounded as follows:-North by James Distant's north line prolonged to West/ morland Parish line; west by the base line of the lots on the Cookville road, running southerly; south by Thompson Easterbrooks' south line prolonged till it strikes the main stream running from Cookville; east by the said main stream running northerly to Hazen Easterbrooks south line, thence easterly sloig sail line to the Westmorland Parish line, thence along gaid parish line to the south-west corner of the Mill lot, so called, thence northeasterly to the east corner thereof, thence north-westerly to the parish line again.

MIDGIO. -School District, No. 13, in the Parishes of Sackville and Westmorland, in the County of Westmorland.

Bounded as follows:-Beginning on the road leading from Midgic to Centreville at Daniel Fillmore's north line, following and lime to Fillmore's north east corner; thence by an imaginary line in a southerly direction to Miles Finney's north corner; thence along said Finney's north corner; thence along said Finney's north corner; thence along said Finney's north corner; thence by an imaginary line to the Big Canal where it flows from Long Lake; thence following said Canal to a point in a direct line to the Dixon Ditch; thence by said line and said ditch and the road, to the main Canal leading from Cookville; thence along said main Canal or stream northerly to a point in a direct line with 'Haten' Easterbrock's south line; thence along said line to his south east corner; thence by an imaginary line to Daniel Fillmers's north line on the Centreville road, the place of beginning.

ABOUJAGAN ROAD. -School District No. 14, in the Parish of Sackville, in the County of Westmorland.

Boundad as follows;--North by the northern boundary of Robert Tewns's metdow; east by the base line of the Cockville lots running southerly be the point out by the west prolongation of Joseph Patterton's north line; south by Robert Main's north line; west by the base line of the lots on the Aboujagan road. haster

CHERRYDALE, School District No. 15. in the Parish of Sackville, in the County of Westmorland.

Bounded as follows:-North by Robert Main's north line and, said line, produced, easterly to the Main stream leading from Cookville; cast by said stream, running thence to a point opposite to Phinney Island; south by an imaginary line drawn thence to Daniel McFee's south line and by said McFee's south line; west by the rear line of lots on the Abonjagan road. including also the farms of Robert Amos, Wilson Thompson and Alexander Anler, son our haur div dow? side an etcl out 30

near add we and rations ORDERED, December 18th, 1873, that all dyked marsh lands in the Parish of Westmorland owned by residents respec-tively of School Districts Nos, 8, 9, and 11, in the Parish of Sackville be attached to and included in the District in which such resident lines. offer or still their and ? why to the cast corner thereast, thenew continue teris to the pariah line again.

PARISH OF SALISBURY.

in the Parish of Salisbury, in the County of Westmorland. Bounded as follows --- Beginning on the Petitoodiac river, at the south extremity of James Taylor's east line, and running along said line to his rear; thence westerly along his rear line and its prolongation to the North river; thence westerly by an imaginary line, excluding Uz Bleakney's farin, to the north-west line of James Price's land: on the Anagance; thence southerly along his western line prolonged to the south line of lot 59, granted to John D. MoLean; thence easterly Ling the south value thereof, prolonged to the north boundary of range of lots granted to G. W. Roberts and others; hence east along said north boundary to the north east line of lot 55, granted to R. Seelv: thence along an simeginary line running horth easterly to the intersection of the north west line of lot 24 granted to P. R. Inche. with the read leading from Petit-codiac station to Pollett river, thence directly to the south east line of Samuel Steeves' lands; thence wortherly along his eastern line to the river first named; thence up stream to the place of beginning." Ht.

CHIERTER School District No. 2, in the Parish of Salisbury, in the County of K" stmorland, simult will re as !

to Bounded as follows .--- North by the southern boundary of District No. 1, running easterly from the south corner of lot 59 granted to John McLean, to the intersection of the north-west line of lots Nos. 24 and 25 granted to P. R. Inches with the road leading from Petiteodiac istation to Pollettriver; thence running north-easterly along sa'd line of said lots to the north. dorner of lot 25 aforesaid; thence: south. easterly along the end line of the same prolonged to the north-west corner of the Glebe lot No. 8; thence easterly along the northern line of said filebe to the northeast angle thereof; thence south easterly on a direct line to the south-west angle of the 25 acres lot granted to James Baunister; thence east along the sont's line thereof prolonged to Albert County line; thence along said County line, first southerly, then westerly till it strikes the west line of lot 21, granted to Robert Ferguson; thance north easterly along a direct limaginary line to the south angle of lot 59 to the place of beginning. \$.6% 20

ly al

rang

136,

ther

the

nor

tot

Fre

nor

Cho

bou

tin

the

cor

line

Inc

Lo

1.3

28.7

Ail

ter

Di

sai

lòt

501

gri

50

sti ve

th na

lin

or

lir

liı

P

in

10

WR

1

JONES. School District No 3, in the Parish of Salisbury, in the County of Westmorland. M. antion H in

Section 1 Bounded as follows: -Beginning at the southern extremity of James Taylor's east line on the Petitcodiac rive:, and follow-ing said line to his rear; thence north east. erly along the rear of the David Bleakney grant to the north-east angle thereof; the cash direct imaginary line to the most southern corner of lands granted to Allar Godard; thence following an imaginary line north easterly to the south east corner of lands granted to George Jones; thence northerly along his west line to the south west angle of Saintiel Crostnwaite's lands; thence south easterly along an imaginary line to the north-east corner of Daniel Holme's lands; there southerly along his cast side line to "the south side line of the Martin Gay grant; thence south westerly along last named line to the south corner of the same; thence slo.g. direct imaginary line to the south east corner of Samuel Streves' lands at the boundary of District No."1; thence northerly along said boundary to the Petitoodiac river; thence up stream to the place of beginning, he if its parate

CENTRAL POLLET RIVER. -School Dis-trict No. 4, in the Parish of Salisbury, in the County of Westmorland.

Bounded as follows :- Beginning at the north corner of lot 25, granted to Peter R. Inches on the border of District No. 2; and running south easter'y along said border to Albert County line; thence northerby the lo. 1, runmer of lot the interlots Nos. ches: with estation orth-eastthe north ce:: south. he same er, of the along the e northh-easterly t angle of Baunisine therea; thence outherly. west line Ferguson; irect imlot 59 to d .0% to

s, in the ounty of

g at the lor's east followorth-east-Bleakney thereof; to the anted to an imhe south-George his west Samuel easterly orth-east ; then ce to the y grant; t named line to Steeves ct No."1; adary to itream to

ool Disalisbury, g at the Peter R. No. 2:

said bornortherly along said County line to a point in range with the north line of lots Nos. 134, 136, 138, and others on the Bannister road; thene, west in a direct course to and along the no th line of said lots and along the northern bounds of other lots on said road to the eastern line of lot No. 2, granted to Frederick Steeves; thence southerly to the north east corner of lands granted to Charles Cain; thence along the north boundary of last named lands to the Martin Gay grant; thence south-westerly along the couthern side line thereof to its south corner; thence directly on an imaginary line to the north corner of the Peter R. Inches grant to the place of beginning.

LOWER POLLET RIVER. -School District No. 5, in the Parish of Salisbury, in the County of Westmorland.

Bounded as f illows:-Beginning at the Albert County line at the point of its intersection with the north boundary of District No. 4, and running westerly along said boundary to the north-east corner of lot No. 3 granted to Charles Cain, at the southern boundary of the Martin Gay grant; thence north-easterly along said boundary to Pollet River; thence down stream to the Petitcodiae river, but diverging therefrom to include the lands of the late Jacob Jones, jr.; thence down last named river to 'Duncan' McFee's upper line; thence south-easterly along 'said line or its prolongation to the Albert County line to the place of beginning.

PRIDE OF THE PLAINS. -School District No. 7, in the Parish of Salisbury, in the County of Westmorland.

Bounded as follows: Beginning at the intersection of the most northern line of lot H. granted to St. Andrew's Church, with the eastern line of the grant to Robert. Russell, on the border of District No. 6. and following said border easterly, to the Monoton parish line; thence northerly along said Parish line to Kent County line; thence westerly Llong said County line till it meets the north prolongation of the parish of the lands on which George A.

in resides; thence south along last near time so prolonged to its south extremity; thence along a direct line southeasterly to the north angle of land granted to George Cochran; thence south-easterly along said Cochran's north-eastern side line to the north boundary of the North River lots; thence north-easterly along said boundary till it strikes the western 're of lands granted to William and George 'aylor; thence southerly along last named

line to the south-west angle of same lands; thence north easterly along their southern boundary to the south-cast angle thereof; thence following east an imaginary line to the north-west corner of lands granted to Robert Russell; thence north easterly to the north-east angle of the same; thence southerly along the east line thereof to the place of beginning.

P

FREDERICTON ROAD. -School District No. 8, in the Parish of Salisbury, in the County of Westmorland.

Bounded as follows:-Beginning on the Fredericton road, at the south extremity of George A. Cochran's west line, and following said line prolonged north to to Kent County line; thence westerly along said County line till it meets the north prolongation of the west line of Lot 15 on Fredericton road, granted to James Malone; thence south along said prolongation and said line, prolonged also south to the rear of the first tier of lots on said road; thence east along said rear to the northcast corner of James O'Neil's lands, thence south along the east side line of the same to the rear of the second tier of lots; thence east along said rear boundary, to the south east corner of the lands of John Keenan; thence north to the rear line of the first tier of lots south of said road; thence easterly along the southern boundary of last named lots to the north angle of the lands of the late George Cochran; thence north, westerly, in a direct line to the place of beginning.

HAREWOOD.—School District No. 9, in the Parish of Salisbury, in the County of Westmorland.

Bounded as follows: Beginning at the north extremity of the west line of land granted to James Quailey and running north along its prolongation to Kent County line; thence westerly along said County line to Queen's County line; thence south, erly along last named line till it strikes the west angle of lot 37, granted to William C. Steeves; thence north-easterly along said Steeves; thence north-easterly along said Steeves; northern line to his north angle; thence following a direct line to the south-west angle of lot 150 south of Fredericton road, granted to Lewis Rivers; thence east along the southern bounds of the first tier of lots south of the Fredericton road to the place of beginning. Ordered, April 4th, 1874, that the foregoing boundary be changed as follows:—The properties of all the residents on the north side of Canaan River, also the properties of Oliver Brown and Edwan Higarty, be excluded from District No. 9. SOOTCH. — School District No. 10, in the Parish of Salisbury, in the County of Westmorland.

.2

Bounded as follows:—Beginning at the point of intersection of the east line of the grant to Robert Russell, in the boundary of Districts No. 7, and following the various courses of said boundary westerly to the south-east corner of. lot 15 granted to Alexander Kennedy; thence westerly in a direct line to North River Bridge, at Jehiel Hoar's; thence southerly in a direct line to John Gay's north-east corner; thence sontherly along the various courses of his eastern boundary, and along the eastern boundary of the grant to S. L. Tilley, to the south-east corner thereof; thence following in a direct imaginary line to the south-east corner of the grant to William E. Ross, on the border of the Martin Gay grant; thence north-easterly to the west line of Martin Beck, jr., on the boundary of District No. 7; thence along-Bid boundary to the place of beginning.

PLATFORM—School District No: 11, in the Parish of Salisbury in the County of Westmortand.

Rounded as follows: - Beginning at Martin Beck's west line, on the bank of the Petitoodiac river, and running up stream to the Pollet River; thence up the Pollet river to Edward Haesty's southwest line; thence following an imaginary line to exclude the latids of the late Jacoh Jones, jr., and strike the road leading from the Platform to Pollet river on the southern boundary of John Negus' lands; thence numing south 56° west, or parallel to the south west line of the Martin Gay grant to Daniel Holme's east line; thence along his east line to his rear line; thence in a direct line to the south west corner of Samuel Crosthwaite's land; thence northerly along his western line prolonged to the north west corner of Thomas Crosthwaite's land; thence along an imaginary line to the west corner of Thomas Crosthwaite's land; thence north easterly along the norther boundary of said Tilley grant to the north corner thereof; the boundary of District No. 10; thence following the various courses of said boun dary, first southerly, then easterly to the west line of Martin Beck, junr.; thence southerly along the said line to the place of beginning.

WHEATON SETTLEMENT: - School District No. 12, in the Parish of Salisbury, in the County of Westmorland. Bounded as follows: Beginning at the

south east corner of lands becupied by

John Gay, and running thence northerly along his eastern line and prolonged to the bridge across the North River near J. Hoar's; thence westerly in a direct line in the north corner of lands granted to W. D. Murray; thence westerly by an imaginary line to the north-west corner of Jas. Morton's grant; thence southerly along Morton's western line and its prolongation to south west corner of lands granted to A. E. Killam; thence easterly in a direct line to the north-east corner of Thos. Crosthwaite's land on the boundary of District No. 11; thence ensterly along the said boundary to the south-east corner of John Gay's land, the place of beginning.

nigle o McAda

ary lin

grante easterl

ast ap

imagin

STEEV

le, Cour

Boui north-Killan

andira

theno

erly al

north

along

corner thence longed thence

corner

Fee, o Samue

northhis sor

of lot, bound

the va

FAWC

North

No. 1

neetie

S: He south dary; of The

ary lin

to Joli from thence line of

rear 1

along and it

ner of

theno

land t

line to

North the place

Bou

LEWIS MOUNTAIN.—School District No. 13, in the Parish of Salisbury, in the County of Westmorland.

Bounded as follows .-- Beginning at the north-west line of lot 1 on the North River granted to Daniel Wheston, and running thence easterly along the various courses of the boundary of District No. 12 to the bridge across the North river near J. Hoar's; thence on a direct line to the southeast line of lands granted to Alexander Kennedy; thence north-easterly along the western line thereof to his north-east line: thence south-westerly along the northern line of the same prolonged to the south east line of lands granted to George Cochrant thence north-westerly, to his north line; thence westerly along the southern bounds of the lots south of and fronting on the Fredericton road to the west side line of land granted to John Keenan; thence southerly on a direct line to the south-east line of lot 35 granted to Daniel Rogers; thence southerly in a direct course to the north-west line of lot 1 aforesaid, the place of beginning trun flatte add in muture and

CONSTANTINE. School District No. 14 in the Privish of Satisbury in the County of Westmorland.

Bounded as follows: Beginning at north-west line of lot K, fronting on the North River and granted to James Morton, and running thence eastafy along an imaginary line to the north-west line No. 1, granted to Daniel Wheaton, boundary of District No. 13, and folsaid boundary northerly to the north-east angle of lot 28, granted to Daniel Rogers; thence west to the south-east angle of lot 14, granted to James O'Neill; thence north to the rear of the first tier of lots south of the Fredericton road; thence west along and fear to the north-east angle I hands granted to Benjamin Alward; note to his south-east corper; thence south-east along at imaginary line to the south-west rtherly to the iear J. line to to W. maginof Jas. along olonger manted a di-Thos. ary of ng the mer of ming.

No. 13 County 19 218

at the n River unning courses to the ear J. southxander ng the st line: orthern thieast ohran; h line; bounda on the ine - of thence th-east logers; to the e place

To: 14 County ing at on the

lorton.

n ima tittogers; e north outh of along

landi nce to b-wee

augle or corners of lands granted to Hugh McAdam: thence easterly along an imagin-ary line to the north-east angle of lot 31, granted to Allan Killam; thence south-easterly along his castern line to his south-east angle; thence south-easterly along an imaginary line to the place of beginning.

STEEVES SETTLEMENT. -School District No. 16, in the Parish of Salisbury in the County of Westmorland and atter the

Bounded as follows: Beginning at the north east corner of lot 9, granted to Allan Killam, on the road to Butternut Ridge, and running westerly along said road to the northwest corner thereof; thence southerly along his western side line to the north line of block 17; theace westerly along last named line to the north-west corner of lot 34, granted to Amos Hicks; thence southerly along his west line pro longed to Hiram Wilson's south corner; thence north-easterly to the north-eastern corner of lot 26, granted to Angus Mc-Fee, on the south line of lands granted to Samuel Holstead, in block 17; thence morth-east along Holstead's south line to his south-east corner; thence easterly along an inagenary line to the north-west corner of lot K, granted to James Morton, on the boundary of District No. 14; thence along the various courses of said boundary to the place of beginning. thence north-easterly to the north-eastern

FAWORTE HILL School District No. 17, or the Parish of Salisbury, in the County of Westmorland. Bounded as follows:-Beginning at the North River on south west corner of J: Morton's grant; on boundary of District No. 12, and ranning northerly along his western lines: to his north west corner; tende in a direct line to eastern corner of Si Holitead's grant; thence along his southern boundary to his western boundary; thence in a direct line to the corner of Thos Hope's land, thence by an imaginary line to a point sixty rods westerly from the north-westerly corner of lands granted to John G. Humphreys, on road leading from North River to Butternut. Ridge; thence southerly and parallel to the side line of the John J. Burnham grant to the rear line; of the same; thence easterly along the southern boundary of said grant and its prolongation to the south-cust corner of land owned by Hiram Humphreys; thence along the eastern side line of said land to the Ridge road; thence in a direct line to a point where the weatern side line of the John Garland grant crosses the North River; thence northerly following the several courses of said ever to the place of beginning.

INTERVALE .- School District No. 13, in the Parish of Salisbury, in the County of Westmorland.

Bounded as follows: -Beginning at the south corner of lands granted to Amasa E. Killam, on boundary of District No. 12; thence northerly along his western line to the North River; thence southerly along said river on the boundary of No. 17 to the south-east corner of land owned by Hiram Humphreys; thence in a direct line to the south corner of the David Bleakney grant; thence easterly along the base line of said grant on the boundary of District No. 3, and its several courses to the southern corner of lands granted to Allau Godard; thence north-easterly in a direct line to the south-east corner of the grant to George Jones; thence northerly along the eastern line of said lot and its prolongation to the north-west corpor of S. Crosswaithe's land; thence in a direct line to the south corner of lands granted to A. E. Killam, the place of beginning.

KINNEAR SETTLEMENT. — School District No. 19, in the Parishes of Salisbury and Havelock, in the Counties of Westmorland and Kings.

Bounded as follows :- Beginning at the orth-west line of Lot 17, granted to Amon Hicks, and following thence his southestern side line prolonged southerly, to the most eastern angle of Lot 23, granted to Timothy Murray on the border of Diswithin the senter of the south line of the same; thende south-westerly along an imaginary line to the north-east line of Lot 20, granted to C. W. Stockton; thence along the northern line of last named lot to the south-west line of Lot 3, granted to John Alward, in Havelock; thence north on a direct line to the north-wast line of Lot 80, granted to Alfred Wears; thence north east along the north-ern boundary of said lot No. 80 to the north-east line of the same; thence north-easterly along an imaginary line directly to the King's County line on the road lead ing to Butternut Ridge; thence northerly along said County line to the south and line of Lot 4, granted to James Price; thence easterly along last named line pro-longed to place of Deginning. The families in King's County embraced

within shows bounds ars excluded from No. 19.

GLENVALE. -- School District No. 20, in the Parish of Salisbury, in the County of Westmorland.

Bounded :- Beginning on King's County line at the south end of the Stockton grant and running east along said grant to the west line of a lot of land occupied by the Rev. D. Bleakney; thence south to the extremity of said lot; thence east to the Plaster rock; thence along said rock to the west line of a lot of land claimed by Hugh Davidson, thence south two hundred rods; thence east to the division line between the Dunlop farm, so called, and Uz Bleak-ney, and along said division line to the south-east corner of the Dunlop farm; thence north along the east line of said farm to its north-east corner; thence wes-terly along the boundary of District No. 19 to the King's County line; thence south along said County line to the place of beginning.

ALWARD. -School District No. 21, in the Parish of Salisbury, in the County of Westmorland.

unded:-Beginning at the north-east of land occupied by George Russell current boundary of District No. 14 and running southerly along said boundary to the north-west line of land granted to Hugh McAdam on the road leading to Butternut Ridge; thence westerly along said road to the north east line of land granted to Joseph Chapman; thence southerly along the eastern line thereof to the south east line of the same; thence along said southern line and along the northern line of block 17 to the southwest corner of Daniel Keith's farm, including the property of George E. Keith; thence northerly along the said Daniel Keith's western line to the boundary of District No. 15; thence easterly along said boundary line to the place of beginning.

SALISBURY. —School District No. 24, in the Parishes of Salisbury. Moncton and Cov-erdale, in the Counties of Westmorland and Albert.

Bounded:- Beginning on the Albert County line at the point of its intersection with the north boundary of District No. 5, and running thence north-westerly to the Petitcodiac river; thence up stream to the upper line of the lands of Martin Beck, jr.; thence northerly to his rear; thence north-westerly along a direct ima-ginary line to the point of intersection of the most north-eastern line of lands grant-ed to St. Andrew's Church, with the eastern line of lands granted to Robert Russell, and running thence easterly along, the north-east boundary of said Church

rant, prolonged to the west line of W. B. Killam's grant; thence southerly along said west line to the south line thereof; thence easterly along last named line prolonged to meet the eastern side line (or its north prolongation) of the lands of the late Jacob Wortman; theuce southerly along last named line to the Petitcodiac river; thence up stream to the mouth of Coverdale river; thence up last named river to the line between the lands of the late Ralph Mitten, and John Leeman; thence along said line or its prolongation to the Albert County line; thence along said County line to the place of beginning. 14. 5. 3 x 312893 5512 453

Rev. 1

tremit

Plaste west]

David

thence

the D

ney, a uorth

thenc

his so

an im

of Ja

thend line (longa H. S

last

corn

therl

sa me

bour

then

the

ELM

PB

ta

B tren grai the

lot

nor 40

the lia

to

net

the

688 iin

lin

on ed

lar

801 to

W

 \mathbf{th}

gi

E

Border Districts.

281 2

5 8. 18 20

HICKS.-School District No. 15, in the Parishes of Salisbury and Havelock, in the Counties of Westmorland and Kings.

117.7 1 1/

1. 1

150 8 13

Bounded as follows:-Beginning at the south-east corner of lot M. granted to Benjamin Alward on the boundary of District No. 14, and running contherly along said boundary to the north east corner of a lot of land occupied by George Russell; a lot of land occupied by cherge luces, thence westerly by an imaginary line be-tween the Butternut Ridge and Hick's settlement roads to the easterly line of land owned by Amos Hicks; thence south erly along said line to the south east corn-er of said land; thence westerly along the south line of said land to the south west corner of the same; thence northerly along a road leading to the Hick's settlement to the south east corner of land owned by Elias Keith; thence westerly, crossing the King's County line to the south west corner of said land; thence northerly along Elias Keith's and Rufus Hick's westerly: line to the north-west corner of land owned by the said Rufus Hicks; thence easterly along the said Rufus Hick's north line, to, the King's and Westmorland County line; thence northerly along said County line to the north-west line of lot 37 granted to William C. Steeves; thence easterly along the north line of lot 37 to the north east line thereof; thence easterly by man imaginary line to the south-west corner of lot M. granted to Benjamin Alward; thence along said Benjamin Alward's southern line to the place of beginning. Shere and for

ROCKLAND. School District No. 22, in the Parishes of Salisbury and Havelock, in the Counties of Westmorland and King's.

Bounded:-Beginning on King's County line at the south end of the Stockton grant and running east along said grant to the west line of a lot of land occupied by the

of W. y along thereof; ne proe (or its of the utherly itcodiac outh of named of the Leeman; ongation. ce along ginning. n en print

WELL STONES

Sup & Strates

5, in the elock, in nd Kings. g at the anted to ry of Diserly along corner of o Russell; line bed Hick's y line of ace south east cornalong the outh-west erly along tlement to owned by rossing the outhwest erly along s westerly: land owned ce easterly th line , to; ounty line; inty line to granted to terly along north-east ynan imaorner of lot rd; thence s southern

o. 22, in the Iavelock, in and King's. ng's County ockton grant rant to the pied by the

1 1 × 1. 5. 1.s

Rev. D. Bleakney; thence south to the extremity of said lot; thence east to the Plaster rock; thence along said rock to the west line of a lot of land claimed by Hugh Davidson; thence south two hundred rods; thence east to the division line between the Dunlop farm, so called, and Uz Bleakney, and along said division line to the north-east corner of Uz Bleakney's farm; thence south along Bleakney's east line to his south-east corner; thence westerly by an imaginary line to the north-west angle of James Price's land on the Anagance; thence southerly along the western side line of said Price's land to the eastern pro-Ine or said Price's land to the eastern pro-longation of the southern line of the Geo. H. Smith Grant; thence westerly along last mentioned line to the south-west corner of the said Smith grant; thence nor-therly to the north west corner of the same; thence easterly along the north boundary of said grant to the County line; thence northerly along the County line to the place of beginning. the place of beginning. ME.

ELMWOOD School District No. 23, in the Parishes of Salisbury, Havelock and Brunswick, in the Counties of Westmorland, Kings and Queen's.

Bounded :- Beginning at the south extremity of the west line of Lot No. 39, granted to John Frice; thence east along the base line to the south east corner of lot No. 10 granted to Seth Bryant; thence north along the side line of said lot No, 40 to west angle of lot 5; thence east along the base lines of lot W. granted to Wil-liam Hughson, and of lot No. 44 granted to James A. Keith to the south-cast cor-ner of last named lot; thence north along the east side line of said lot to its worth east corner and prolonged to Kent County iine; thence westerly along said County line to Queen's County line; thence south on said line to the base line of land granted to Ebenezer Ryder; thence west to lands owned by S. S. Stockton; thence south to the Canaan River; thence west to the line between Charles Keith and Wm. Perry; thence south to the base line; thence prolonged east to the place of be-13. . . 18: C. 18. ginning.

111 1 18 PARISH OF SHEDIAC.

(the still be work with a rear

ST. ANDREWS (A). -- School L strict No. 1, in the Parish of Shediac, in the County of Westmorland.

Bounded as follows: - Extends from Hinpolyte Burk's easterly line to Simon Burk's west line, embracing all the St.

Andrews lots within said bounds; also all the lots along the Joe Burk road from D. Melancon's south line; also, the second tier of lots extending from the Botsford parish line to the old St. Andrews road.

ST. ANDREWS (B).—School District No. 2, in the Parish of Shediac, in the County of Westmorland.

Bounded as follows :- Extends westerly along the road from Simon Burk's west line to the Kinnear road, and embraces all the lands along said road, within said bounds; together with the lots or lands between Peter Belliveau's east line and 'said road."

TEDISH. -School District No. 3, in the Parish of Shediac, in the County of

Westmorland.

Bounded as follows :- Extends westerly along the Shore road from the west line of the lands occupied by Pacifique and Martin Le Blanc, to Andre Gould's east line, embracing all the shore lots within seid bounds. dure.

KOUCHIBOUGUAC. -School District No. 4, in the Parish of Shediac, in the

County of Westmorland. made edt guils Bounded as follows :-- Extends westerly

along the shore road from Andre Gould's east line to the north-east corner of the lands of Calixte Legere, jr., embracing all the shore lots so far; and also, southery along the Kinnear (road to Doithe Le-gere's south line, embracing the farms to that extent on last named road also, (1113)

ABOUJAGAN SOUTH. -School District No. 5, in the Parish of Shediac, in the County of Westmorland.

Bounded as follows :- Extends northerly: along the Aboujagan road from Thomas Godet's south line, and said line produced to the rear of range of lots west of and bordering on the Aboujagan river to the north lines of David Cormier and Hippolyte Legere on said road, and to Calixte LeBlanc's north-west line on the west side of said river. The district embracing all the farms on said road,' and on said river, within said bounds.

ABOUJAGAN NORTH-School District No 6, in the Parish of Shediac, in the County of Westmorland.

District No. 6 extends northerly along the Aboujagan roads, embracing all the farms or lands on said road from District. No. 5 to the north lines of the lands of Thomas Gothro, and Charles Legere. No. 6 extends also easterly along the Kinnear t 1 2 cm appro tust amino car

.

18

road from its junction with the main Aboujagan road to Thaddi Hebert's easterly line, embracing the farms to that extent on said Kinnear road.

BARACHOIS. -School District No. 7, in the Parish of Shediac, in the County of Westmorland.

District No. 7 extends northerly along the Aboujagan road, from District No. 6 to the shore road, embracing all the lands on said road, within said bounds, together with the farms of Damien Theriault, Deminique Cormier, John Raberts, Thomas Cormier, Thaddi Wallett, and Ted Richard, on second tier of lots. No. 7 extends the north-east angle of the land of Calinte Legere, jr., to the westerly line of lands owned by Thomas E. Smith and Sons, at the fishing road, so called, embracing the first and second tier of lots from the shore within said bounds. what ..

PARACHOIS WEST -School District No.

8, in the Parish of Shediac, in the County of Westmorland.

Bounded as follows: Extends westerly along the shore road from District No. 7 to the east boundary of No. 19. Simon

SHEDIAC STATION. School Dist ict No. 10, in the Parish of Shediac, in the County of Westmorland.

Bounded -- Northerly by Shediac Bay; ensterly by the east line of Glebe land commencing at the harbor and following said line southerly till it strikes the Bara chois Road; thence along said road west-enty to the west line of Church lands; thence southerly to rear of said lands; thende westerly along the frear line to the Soundottc river; thence northerly along said. river to the mouth of the Scott Brook; thence following said brook to a point half a mile west of the road leading to Derchester; thence northerly to the north line of Philip Chapman's land; thence east-

SHEDIAC. -School District No. 11, in the Parish of Shediac, in the County of Westmorland.

Bounded as follows: Beginning at the point where Aime Richard's south line meets the bay shore, and running westerly along said line prolonged to the east line of the Graut to faac Hache and others; thence southerly along said east line to the south side of lot No. 8 of said grant; thence directly to the east boundary of Edward Casey on the Moneton road; thence southerly along said east line to the north line of Charles Dickey's land purchased from Hen. D. Hannington; thence easterly along the boundary of District No. 10 to the harbor; thence northerly along the bay shore to the place of beinning.

DORCHESTER ROAD. - School District No. 19, in the Parish of Shediac, in the County of Westmorland.

Bounded as follows :- Beginning at Johnson's bridge, so called, and thence following the brook to the Scoudouc river, and up said river, passing Bevere's mill, to the late Thomas Elliot's south line, or said line produced; thence westerly along said line, and (crossing Dorchester road) to the rear of range of lots situated on said road; thence northerly along said rear to the north-west corner of Charles Dickey's land, purchased from Hon. D. Hannington; thence easterly along said Dickey's north line to the place of beginning.

SCOUDOUC NORTH. -School District No.

13, in the Parish of Shediac, in the County of Westmorland.

Bounded as follows :- North by the late Thos. Elliott's south line produced to Scoudouc river; east by an imaginary line drawn thence directly to intersect the pro-longation of Simon Burk's north line, at a longation of Simon Burk's north line, at a point three miles east of the Dorcheeter road; south by said Simon Burk's north line so produced, and produced also westerly to the rear of the second tier of lots west of said road; west by the rear boundaries of said second tier of lots running northerly and intersecting the west prolongation of the south line of the late Thomas Ellicit aferesaid. aforesaid, if of the bine to sail of is deep out

Scoubouc Sourn. -School District No. 14, in the Parish of Shediac, in the County of Westmorland.

Bounded as follows :- North by District No. 13; east by an imaginary line drawn directly from the south-east angle of District No. 13, to a point in Moses Leger's south line (produced easterly) three miles, from the Dorolester road, including the Malakoff settlement, so called; south by said Moses Leger's south line, produced also westerly, to the rear of the meadow lots; west by the rear line of said meadow lots running mortherly to simon Burk's north line produced.

PAINSEC (A) .- School District No. 15. in the Parish of Shediac, in the County of Westmorland

Bounded as follows: District No. 15, A, extends westerly along the Painsec road, from the east boundary of Damet

Pel bin bou roa soù call

Mo

1 31

010

"**B**

exte fron

duc

dary

side

SHE

>11

- C

B

Bay

Rev.

ning to th

prola ern] ern'l trem line er's f east : and a line; rear] direc

along ning. SHED

18,

Richa

of sai

Co Bot embra the S from Reube

line to cludin north far, we Casim

side f

SCOTO No. the Bou McLea erly fo

I.E.S.

ased from e easterly No. 10 to ing the bay

1 District iac, in the

ng at Johnice follow. river, and nill, to the long said or said ad) to the said road; r to the ey's land, nnington; y's north

rict No. , in the

the late luced to nary line the proine, at a orchester orth line sterly to west of aries of ortherly Elliott

3200 0 1 ict No. in the

District. drawn of Dis-Leger's miles ng the uth by oduced neadow aeadow Burk's

10. 15. County

o. 15, ainsec Daniel

Pelerin to Fred Gould's westerly line, embracing, within said bounds and said bounds produced, all the lands on "eaid road; together with one tier of lots lying north of these, and two tiers of lots lying south, to include the Lake settlement, so called.

MONOTON ROAD. School District No. 16, in the Parish of Shediac, in the County of Westmorland.

Bounded as follows :--- District No. 16 extends westerly along the Moncton road from Edward Casey's easterly line (produced northerly) to Moncton Parish boundary, embracing one tier of lots 'on' each side of said road, within said bounds

SHEDIAC BORDER. --- School District No. 17, in the Parish of Shediac, in the

17, in the Parson of County of Westmorland. Bounded as follows: Beginning on the Bay shore at the eastern extremity of Bounded: East by Timber River; south Bay Shore at the eastern extremity of Bounded: East by Timber River; south by Bay Verte shore and the old Fort by Bay Verte shore and the old Fort by the point of its intersection with the eastern line of Cyrus Chappell's lands; prolongation of Charles Babeneau's west, thence north-westerly by said line and ern line (so prolonged) to its southern exceeded west, easterly by an imaginary line drawn to easterly along the rear Oxley Brook at the Post road; thence by an imaginary line drawn to the head of the of Timber river aforesaid. er's east line; thence southerly along said east line to the Shediac River; thence up and across said river to Mark Poirier's east line; thence along last named line to his rear line; thonce along an imaginary line directly to the south-west corner of Aime Richard's lot; thence along the south line of said lot to the Bay shore; thence north along the Bay shore to the place of beginning. in Henderson burnet.

SHEDIAC RIVER, School District No. 18, in the Parish of Shedive in the County of Westmorland hor was of ou

Bounded as follows: District No. 18 embraces one tier of lots on each side of the Shediac River. On the south side, from Mark Poirier's east line upwards to Reuben Gallant's west line; on the north side from Joseph Paschal Poirier's east line to the widow, Tidd's west line, ----including also the second tier of lots on the trict No. 1. north side along the McDongal, road, as TIDNISH, Sc far, westerly as to include the lands of TIDNISH, Sc Parish of the lands of Schuler and Schuler and Schuler Casimer. Fontain on this latter road. Size 201

SCOTCH SETTLEMENT. School District

COTCH SETTLEMENT. — School District No. 20, in the Parish of Sheddac, in No. 2; easterly by Bay Verte shore; south-the County of Westmorland. Easterly by the Province boundary. em-Bounded :- Beginning at the month of bracing within these bounds, all the resi-McLean's Brook, and running north-west dents and farms on both sides of the Tid. erly following the boundary line; of Cale, nish and Uniack roads. line: Received a last on a I have not to be but so we wat line of said Outson's land and

donia District, No. 23, in its various courses to the north-west corner of land owned by Allen D. Murray; thence by an imagin-ary line to the north-west corner of land owned by Donald Duff; thence east to the north-east corner of land owned by John McDougall, Senior; thence south following John McDougall's east, line and its pro-longation to Coll McDougall's south line prolonged; thence south westerly by an imaginary line including lands belonging to Jehn McDougall and Duncan McDougall to the place of beginning. AV. Sand (

PARISH OF WESTMOBLAND.

the set that is not specify

PORT ELGIN .- School District No. 1, in

an imaginary line drawn to the head of the west branch of Timber river aforesaid.

BAIE VERTE. -School District No. 2, in the Parish of Westmorland, in the County of Westmorland.

Bounded: North easterly by District No. 1, south-easterly by Baie Verte shore and the south east line of lands occupied by James Scott to its intersection. with the Tidnish road; thence south westerly by said road as far as to the southeast line of the lands of Joshua Chappel; thence by last named line produced to the south west line of lands occupied by John Lanchester; thence by last pamed line produced to the distance of two miles beyond Bay Verte road which it crosses; thence by an imaginary line drawn north-easterly to include the lands of James Brown on Coburg road; thence by an imaginary line drawn directly to the west angle of Dis-

ule sub me mash TIDNISH. -School District No. 3, in the Parish of Westmorland, in the County, of Westmorland.

15 Cat in 1.

18

Bounded:-Easterly by Districts Nos. 2 and 3, and the Province boundary; southwesterly by the north-east line of the estate of Charles Dobson's land, and said line produced north-westerly to the rear of the third tier of lots from the Bay Verte road; thence northerly by an imaginary line drawa directly to the west angle of District No. 2, 16 dill al 10 *

JOLICURE. -School District No. 5, in the Parish of Westmorland, in the County of Westmorland.

Bounded :-- Northerly by the north-east lines of Charles Dobson's land and said lines prolonged; edaterly by the Nova Scotia bounlary; southerly by Alfred Tingley's upper line till it strikes the Point de Bute road, thence by said road to Busby Oulton's southern boundary, thence by said boundary to the An Las. Creek, thence by said Oreck down to John Smith's upper line, thence by last named line prolonged to Sackville parish line; thence by an imaginary line drawn directly to the late Martin Oulton's west corner; thence along said Oulton's south west line to the road, and along the road southerly to the south corner of land owned by Ralph Oulton, thence along the south east line of said land and its prolongation to the Brooklyn road, so called, thence by an imaginary line ranning directly to the west corner of District No. 4.

WRLLS.—School District No. 6, in the Par-ish of Westmorland, in the County of Westmorland,

Bounded:-Northerly by District No, 5 easterly by the Missiquesh (Province line) as far down as Weston Jones' lower line, southerly by said line and its prolongation north-westerly (including Joseph Person's property) to the Point de Bute road, thence by a line ranning northerly and westerly following Joseph H. Dixon's line to David Mitten's north east corner, and thence in a direct line north-westerly to the Aboi-deau on the An Lac Creek; thence westerly by said creek upwards to District No. 5.

TRENHOLM'S CORNER.--School District No.

The trait of the state of the same of the meets the prolongation of John Smith's upper (north-easterly) line, sinceres whereast

WESTMORLAND POINT. School District No 8, in the Parish of Westmorland, in the County of Westmorland.

Bounded:-Northerly by District No. 7. e., Richard Carter's lower line prolonged to Sackville parish line; easterly by the Province line; south by Cumberland Basin, and westerly by the AuLac Oreek

MIDGIO ROAD. -- School District No. 9, in the Parish of Westmorland, in the County of Westmorland.

Bounded: - Beginning at Benjamin Tingley's south-west corner on the Midgie' Read, and following his south line to the rear of his lot; thence in a northerly direction along the Sackville parish line to the north corner of land owned by Lorang Niles; thence easterly following the north-ern bound of said Niles' land and the northern bound of John Wells' land to the Midgie road; thence crossing Midgie road to a point where the Botsford Parish line strikes said road; thence easterly along the Botsford Parish line to the east corner of land owned by Pollett Leshere; thence by an imaginary line embracing the land owned by the said Pollett Leahere and lands of estate of the late William Lowder to the south corner of Stephen Pescock's land; thence along said Pescock's south-west boundary to the Midgic road, the place of beginning, S as See

CENTREVILLE -School District No. 10, in the Parish of Westmorland, in the County of Westmorland.

This District extends along the Midgie road from Benjamin's Tingley's southerly line to the northerly line of Daniel Fillmore, embracing one tiev of lots on both sides of said road. . 9. . 8 1. mail 160

BROOKLYN. -School District No. 11, in the Parish of Westmorland, in the County of Westmorland.

Bounded:-Beginning at Daniel Fillmore's north east corner and running south easterly by an imaginary line to Miles Finney's north corner; thence follow-ing said Finney's north east line to the Big TRENHOLM'S CORWER.—School District No. 7, is the Parish of Westmorland, in the County of Westmorland. Bounded:—Northerly by Districts 5 and 6; estarly by the Province boundary; southerly by Eichard Carter's lower boundary prolenged to Sackville parish line; westerly by last named line till it south-east line of said Oulton's land and its p thenc ton's Danie place

Oı

a't ad a a art ohn Smithis farm mangad

District No land, in the

strict No. 7, ac prolonged orly by the rland Basin, reck.

t No. 9, in the County

Benjamin the Midgie line to the stherity diish line to by Lorang g the northid' and the land to the didg'c road Pariah line terly along east corner ure; thence g the land shere and shere and shere and shere southroad, the

No. 10, in the County

he Midgie southerly niel Fillon both

11, in the County of

niel Fillrunning y line to to the Big s said lake the late ance along the road long said er of land along the

land and

its prolongation to the Brooklyn road; thence along said road northerly to Wheaton's Mill: thence by an imaginary line to Daniel Fillmore's north-east corner, the place of beginning.

OBDERED, December 18th, 1873, that

all dyhed marsh lands in the Parish of Sackville, owned by residents respectively of School Districts Nos. 5, 6, 7, and 8, in the Parish of Westmorland be attached to, and included in, the District in which such resident lives.

