

## CIHM Microfiche **Series** (Monographs)

1.0

and an an

ICMH **Collection de** microfiches (monographies)



Canadian Institute for Historical Microreproductions / Institut canadian de microreproductions historiques



Fechnical and Bibliograp	hic Notes / Notes	s techniques et bibliographiques
--------------------------	-------------------	----------------------------------

The Institute has attempted to obtain the best original copy available for filming. Features of this copy which may be bibliographically unique, which may alter any of the images in the reproduction, or which may significantly change the usual method of filming, are checked below.

12X

16X

20 X

L'Institut a microfilmé le meilleur exemplaire qu'il lui a été possible de se procurer. Les détails de cet exemplaire qui sont peut-être uniques du point de vue bibliographique, qui peuvent modifier une image reproduite, ou qui peuvent exiger une modification dans la méthode normale de filmage sont indiqués ci-dessous.

										J									T				
10×			14X				18X			 22 X		_		264	_			30 x					
Ce do	cument	est filmé a	au tau:	x de i	réducti	ion ii	ndiqu	é ci-d	essous.														
This :		med at th				a			,														
		ntaires su			res:																		
	Additio	nal comm	ente./																				
										[		Masth Génér		périos	diaue	s) de l	a live	aison					
	pas été f	rsque cela filmées.	etait	possi	Die, ce	s pa	ges n'o	ont		l		Titre	de dép	part de	e la li	vraiso	n						
	lors d'u	ne restaux	ation	appa	raissen	t dar	ns le te	exte,		[		Captio											
	Il se peu	ut que cer	taines	page	s blanc	ches	ajout	ées		l		Page o	de titr	e de la	a livra	lison							
		the text. nitted fro			possible	e, th	ese ha	ve				Title (											
	Blank le	aves add	ed dur	ing re	estorati	ion r	nay a	ppear				Le ill	re ue	en-te	rie pr	ovient	.:						
	distorsi	on le long	de la	marg	e intér	ieur	8									from:	·						
		re serrée						e la													1		
		nterior ma		36 2116		51 01	storti	on						dex(e: un (de		dex							
<b></b>	Tighth	inding ma			dowe	نام مم																	me
		vec d'autr												contin									req
	Bound	with othe	r mate	erial/							<b></b>	l Conti	nuou	s pagin	natio	-1							rig
L	Planche	es et/ou il	lustrat	tions	en cou	leur										pressi	ion						ent
		ed plates									57			print									dif
L	_ Encre c	e coulou	r (I.e. a	autre	que bi	eue	ou no	ire)			Ľ.	Trans	sparen	ce									Ma
		ed ink (i.e de coulour									$\overline{V}$		rthrou	-									wł
																							TI
		géographi	ques e	en co	uleur							-	s detai s détai										Th
	1 Colour	ed maps/										1 0											-
L	Le titre	e de couve	erture	mane	que						Ľ	Page	s déco	lorées	, tacl	netées	ou pi	quées					
<b>—</b>	Cover	title missi	ng/									7 Page	s disco	oloure	d. sta	ined a	or for	orl/					
L	Couver	ture resta	uree e	et/ou	pellicu	liee					L	Page:	s resta	urées	et/ou	u pelli	culées	5					or
	and the second se	restored														lamin							fir
·											L	Jrage	s enac	omma	gees								ot
	1	damaged ture endo		née								-	s dam	-								,	sic
· · · · · ·												-											be
	1	ture de c		,										pages/ ouleu								ł	Or
	7 Colour	ed covers	1								_		urad	pages/	,								

24 X

28 X

32 X

Th to

Th po of filr The copy filmed here has been reproduced thanks to the generosity of:

National Library of Canada

The images appearing here are the best quality possible considering the condition and legibility of the original copy and in keeping with the filming contract specifications.

Original copies in printed paper covers are filmed beginning with the front cover and ending on the last page with a printed or illustrated impression, or the back cover when appropriate. All other original copies are filmed beginning on the first page with a printed or illustrated impression, and ending on the last page with a printed or illustrated impression.

The last recorded frame on each microfiche shall contain the symbol → (meaning "CON-TINUED"), or the symbol ▼ (meaning "END"), whichever applies.

Maps, plates, charts, etc., may be filmed at different reduction ratios. Those too large to be entirely included in one exposure are filmed beginning in the upper left hand corner, left to right and top to bottom, as many frames as required. The following diagrams illustrate the method:

2

1

L'exemplaire filmé fut reproduit grâce à la générosité de:

Bibliothèque nationale du Canada

Les images suivantes ont été reproduites avec le plus grand soin, compte tenu de la condition et de la notteté de l'exemplaire filmé, et en conformité avec les conditions du contrat de filmage.

Les exemplaires originaux dont la couverture en papiar est imprimée sont filmés en commençant par le premier plat et en terminant soit par la dernière page qui comporte une empreinte d'impression ou d'illustration, soit par le second plat, selon le cas. Tous les autres exemplaires orlginaux sont filmés en commençant par la première page qui comporte une empreinte d'impression ou d'illustration et en terminant par la dernière page qui comporte une telle empreinte.

Un des symboles suivants apparaîtra sur la dernière image de chaque microfiche, selon le cas: le symbole → signifie "A SUIVRE", le symbole ▼ signifie "FIN".

Les cartes, planches, tableaux, etc., peuvent être filmés à des taux de réduction différents. Lorsque le document est trop grand pour être reproduit en un seul cliché, il est filmé à partir de l'angie supérieur gauche, de gauche à droite, et de haut en bas, en prenant le nombre d'images nécessaire. Les diagrammes suivants illustrent la méthode.




í	2	3				
4	5	6				

3

a'il let le vue l ion és

32 X



# **TENTH REPORT**

#### OF THE

### COMMITTEE

#### OF THE

## HOUSE OF ASSEMBLY,

ON THAT PART OF THE SPEECH

OF

HIS EXCELLENCY THE GOVERNOR IN CHIEF

WHICH RELATES

TO THE

## SETTLEMENT

OF THE

# CROWN LANDS,

REPORT ON HIS EXCELLENCY'S MESSAGE RELATING TO THE OFFER,

FROM

LIEUT. COL. JOSEPH BOUCHETTE, SURVEYOR GENERAL OF THE PROVINCE, TO THE GOVERNMENT, OF THE PLATES OF HIS MAPS OF CANADA :

WITH THE

## MINUTES OF EVIDENCE

TAKEN BEFORE THE COMMITTEE.

[ORDERED TO BE PRINTED THE FIFTH MARCH 1824.]

QUEBEC : Printed by NEILSON & COWAN, No, 3, Mountain Street. 1824.

Y poin whic Trad mends ously this J of the wades made cellen " The " and " frest " the T. " the Son" " the S. " Th " vince " ons, " Th " ween " that S. " Th " ween " that S. " the S. " Th " Supported the S. " Suppore مر 890417

OUR Committee, in the Report which they submitted to the House on the third day of February last, amongst the other matters pointed out the injurious consequences to the people of this Country, which would flow from that part of the Act commonly called the Canada Trade Act which relates to the commutation of the Tenure, and recommended an Address to His Majesty, praying that he would be graciously pleased to cause to be remedied the various abuses which exist in this Province relative to the Waste Lands of the Crown.

But as Commutations might be effected from one day to another by His Excellency the Governor in Chief in Council, under the authority of the aforesaid Act, and an injury thus infflicted which could not afterwards be repaired, your Committee directed that a motion should be made in the House, that an Humble Address be presented to His Excellency the Governor in Chief representing :-

"That by an Act passed in the Parliament of the United Kingdom, in the Third year of His Majesty's Reign, intituled, " An Act to regulate " the Trade of the Provinces of Lower and Upper Canada, and for other " purposes relating to the said Provinces," it is provided, that any per-" son or persons holding Lands therein en Fief et Seigneurie, may render " the same into the hands of His Majesty, and may, by and with the advice " and consent of the Executive Council of the said Province, obtain a " fresh Grant to be made thereof in free and common Soccage, subject to " the payment of certain sum or sums of money, in commutation of the " Fines and other dues thereon which might be payable to His Majesty, " and to such conditions as to His Majesty or the said Governor, Lieute-" nant Governor or person Administering the Government shall deem

" That the unconceded Lands held by the Seigneurs en Fief in this Pro-" vince, are held by them, subject to be regranted to any applicant enga-" ging to settle thereon, subject only to the accustomed dues and conditi-" ons, and that it is on Grants of those Lands that the Cultivators of the " Soil in this Province depend for the Settlement of their children, they " the said Cultivators, and their children, having a legal right to obtain

"That any arrangement which might be made under the said Act, bet-" ween His Majesty & the holders of such Waste Lands en Fief et Seigneu-" rie would deprive a third party of a legal right, which is beneficial to the " individual, advantageous to the community, & guaranteed by the Capi-" tulations of the Colony, & by an Act of the fourteenth year of the Reign

"That this House, conceiving that it is a duty incumbent upon it to " support, in so far as may depend upon the House, every right of its " constituents, humbly represent the matter to Your Excellency, and " pray, that in any conditions which may be imposed on any Seigneur, "rendering Lands under the said Act to obtain a Grant thereof in "Free and Common Soccage, such conditions may be imposed on "such Seigneur, in conformity to the said Act, as may preserve en-"ture the right of the Subject to a Grant of said Waste Lands, at "the usual *Redevanes* or dues and conditions."

Which was accordingly done, and the said Address Ordered.

That the said Address was presented to His Excellency on the third day of March instant, and that His Excellency was graciously pleased to give the following Answer:

"I shall pay every attention to the subject of this Address, when any exchange of the Seigniorial Tcnure shall come under my consideration."

Your Committee next proceeded to take into their serious consideration the gracious Message of His Excellency the Governor in Chief to the House, bearing date the 21st day of February last, and the offer from the Surveyor General of the Province to the Government, of the plates of his Maps of Canada, recommended by His Excellency to the favorable consideration of the House.

Your Committee examined the Surveyor General upon the subject of the Reference, they caused to be laid before them and carefully rerused the Message of His Excellency the Governor in Chief dated 28th February 1821, also the Report of the Special Committee to whom the said Message was referred, bearing date the 7th March 1821, also the Report of a Special Committee dated 15th March 1819 on a Petition from the Surveyor General, recommended by His Grace the late Duke of Richmond the then Governor in Chief, also the Report of a Committee dated 16th January 1818, on a Petition from the Surveyor General recommended by Sir John Coape Sherbrooke the then Governor in Chief, also the Report of a Committee dated 4th March 1817, on a similar Petition from him, and likewise recommended by the then Governor in Chief Sir John Coape Sherbrooke.

Your Committee then caused to be laid before them the Map as improved by Lieutenant-Colonel Bouchette and the Original Documents and Plans referred to in his examination.

Your Committee satisfied that the improvements already made and those contemplated by Lieutenant-Colonel Bouchette would be of great utility, deliberated upon his proposal to assign over to the Province the orginal Plates as well of his large Map of Lower-Canada, as of his general Maps of Lower & Upper-Canada, and the neighbouring Countries, for the price which the same cost him, & to complete in the course of the next six months his improved large Map of Lower-Canada, receiving as a remuneration for his labour & trouble, a sum making with the before mentioned cost of the said Plates the sum of fifteen hundred pounds, or that he would be willing to assign over to the Province the said improved Map engaging to complete the same as before, upon receiving the said cost of the Plates and as a remuneration for his said trouble one half of the impression free from the expense of the Engraving, Printing and Stationaay. Ti sal o ever

produ Mapi ly be where them could

if so Tł

prop

" the

" of " me

" Ca

" ing

" the

" lati

" ple

Th the ex as upc

nic tie mittee

Th their l

> lates : partic

Yo of Hi bruary

the He lency

" Leg

" Pro

" fer Exp

" of A

" rec

The said M the sai

25th d

eof in sed on ve ends, at

third oleased

en any nsider-

eration to the from plates favo-

ject of verused th Feom the lso the 'etition Duke a Com-General rnor in ', on a en Go-

as im-

de and of great e the ogeneral hert six remunentioned e would ogaging he Plapression sy. The result of the deliberations of your Committee upon this proposal of Lieutenant-Colonel Bouchette was the conviction that which ever of the alternatives was adopted would if acceded to by the House produce trouble and require superintendance of the impression of the Maps and of their Sale when printed, which could not be advantageously bestowed, and that they therefore could not recommend the same ; whereupon they caused Lieutenant-Colonel Bouchette to come before them stated to him the above objection and enquired of him whether he could make any other proposal not liable to the foregoing objection, and if so to communicate the same to the Committee in writing.

There was subsequently laid before the Committee the following proposal.

"At the request of the Committee Lieutenant-Colonel Bouchette has "the honor of submitting to them the following proposal, that a Sum of  $\pounds$  450 Sterling be allowed him as a remuneration for the improvements made and to be made by him upon his large Map of Lower-Canada, and a further Sum of  $\pounds$  450 Sterling be appropriated for aiding in such manner as the House shall deem most expedient, to meet the expenses of Engraving, Printing and Stationary to be incurred in republishing the same, he furnishing to each Branch of the Legislature two Copies of the said Map when the impression shall be compleated."

This subject being intimately connected with the important matter of the exploring of the Interior of Lower-Canada as well upon the North as upon the South Shore, and with the opening of Roads of Communication to the remote and unsettled parts of the Province.—Your Committee next directed their attention to these objects.

The Evidence taken before your Committee since the making of their Report on the third day of February last, and which Evidence relates as well to the general objects of the Reference as to these two particular heads, will be found in the Appendix to this Report.

Your Committee also caused to be laid before them the Message of His Excellency the Governor in Chief, bearing date the tenth of February one thousand eight hundred and twenty three, and received by the House on the twelfth day of the same month, wherein His Excellency is graciously pleased to say.

"The Governor in Chief does not intend to call the attention of the "Legislature in this Session to the state of the Roads generally in this "Province, but as there are some points where the Public Interests suffer from want of Roads which may be obtained at a very moderate Expense, the Governor in Chief lays a list of them before the House of Assembly with such information as he has obtain upon the subject and recommends such aid may be granted for each as may seem proper."

They caused also to be laid before them the papers accompanying the said Message, as well as the Report of the Special Committee to whom the said Message and Papers were referred, received by the House the 25th day of February of the same year. Where there is so much to be done in the way of exploring the Province generally, ascertaining its resources, and rendering its remote parts accessible to settlers, it is difficult for your Committee to select the part of the Province where a beginning ought to be made.

the

sho

tha

do

ters

mag

lop

line

mit

Pro

gisl

£

Upon examining the improved Map of Lieutenant Colonel Bouchette, and referring as well to his evidence as to the evidence of Jean Thomas Taschereau and Robert Christie, Esquires, and to the local advantages of inland navigation which the Country affords, and the smallness of the expense to be incurred when compared with the advantages which a measure such as your Committee is about to recommend would produce, it appears to your Committee, that the country from the sources of the Saint John's River to Temiscouata ought to be explored without loss of time, and that for this purpose an appropriation of One hundred pounds Sterling ought to be made, and further, that when and so soon as the just claims of His Majesty to that portion of the country are finally settled, measures should be taken to open a direct communication from the settled parts of the Province on the southern banks of the Saint Lawrence, from the most convenient point which can be selected between Point Levy and Kamouraska, and your Committee have reason to believe, that a sufficient Road for the introduction of first Settlers could be opened from the St. Lawrence to the River Saint John, for an expense not exceeding Five hundred pounds.

Your Committe would next submit to the House, whether it would not be advantageous to explore the country lying between the Parishes of Maskinongé and River du Loup, on the North Shore of the Saint Lawrence, and the Lake of the Chats of the River Ottawa, with a view of ascertaining whether any and what quantity of cultivable ground was to be found there, and whether a Road could advantageously be made connecting the settlements upon the said Lake with the old Settlements in the said Parishes of Maskinongé and River du Loup, and at what expense; and your Committee have reason to believe that such a Survey would not cost more than Two hundred pounds.

Your Committee also submit to the House, whether it would not be advantageous to the Province to possess these Plates of Colonel Bouchette's Maps, for the purpose of obtaining hereafter, at a moderate expense, improved Maps of the Province, containing the additional information resulting from recent Surveys, and such as may hereafter be made from time to time.

Your Committee would also submit to the House, whether it would not be desireable that an exploring Survey should be made of the country lying between Quebec and Lake *Temiscaming*, following as nearly as possible the parallel of North Latitude 47 deg., ascertaining the quality of the Lands, and the practicability of making a Road thither as near as might be on the said parrallel, with a branch from the said Road striking the River Ottawa at Lake *des Chats*.

Your Committee also submit to the House, whether it would not be desirable that the interior country lying between Lake St. John and Proparts part

ictte, omas zes of f the meae, it f the oss of unds the setn the Lawween becould n ex-

view saint view l was made nents it exirvey

ot be Bouerate nformade

ould counly as ality ar as king

t be and the Saguenay on the one side, and the River St. Maurice on the other, should be explored.

But at this late period of the Session, your Committee can do no more than advert to these latter great objects, generally leaving it to the wisdom of the Executive Government, which possibly may deem the matters to which your Committee have turned their attention of sufficient magnitude and importance to the welfare of the Province and the developement of its agricultural resources, to adopt, in the mean time, such line of conduct as may be conducive to those purposes, which your Committee are persuaded there is a strong tendency in the population of this Province to pursue, if properly directed, and to which some future Legislature may give effect.

All which is nevertheless humbly submitted.

#### ANDREW STUART,

Quebec, 5th March 1824.

Chairman.



# APPENDIX.

[APPENDIX.]

Louis Montizambert, Esquire, appeared before your Com-

Q. Are you and how long have you been Provincial Secretary and Registrar for the Province of Lower-Canada?

A I am and have been acting Provincial Secretary and Registrar for this Province fince the month of June 1822.

Q What are the Dutics and Emoluments of that Office ? A. Part of the duties of the Office of Registrar confist in Registering all Land Patents and making enrolments of the fame. The Emoluments accruing to the Registrar on Land Patents are 5s. per 1000 Acres granted by fuch Patent and 10s. for the Enrolment of each Patent of 2000 words or under, when above 2000 words 6d. per 100 words.

Q. Are there any Dockets made in the faid Office before upon or after the granting of Lands in the faid Province?

A. After the Patent is iffued an entry is made in a Book kept for the purpole, of the names of the Grantee or Grantees named in fuch Patent, with the number of the Lot or Lots granted to each, and also of the number of the range in which fuch Lot or Lots are fituated.

Q. Are there any Reports made by you from time to time and at what times of the proceedings had in your faid Office to any Board or Boards or any other Public Authorities either within this Province or in Great Britain in relation to or concerning the Granting of Lands?

A. No, not any.

Andrew Wm. Cochran, Esqr. appeared before you Committee. Q.—Are you, and how long, have you been Auditor of Land Patents for the Province of Lower Canada ?

A.-I have held the fituation of Auditor of Land Patents for this Province, fince February 1819-I have performed the duties of the fituation fince 1814.

Q.-What are the duties and Emoluments of that office ?

A.—The duties of that office are to examine and to enter Abftracts or dockets of all Letters Patent, that are iffued granting Wafte lands of the Crown, water lots or Town lots, and alfo of all leafes of Crown Referves—By a fyftem adopted in 1822, the Auditor of Land Patents is charged with the duty of receiving from the Sheriffs the rents of Crown Referves collected by them,

and Aux exar Cro ling Gra cage Tow Q on, i A. letter the C Q. and a Board this I the C A.. made, cafes i ftaten declin Docke the Lo find b practic times, exacted raifing came i Audito

Jose nada, a Q. ( the for Brunsw departur A. N bec and Com-

retary

legis-

Reame. s are Enbove

fore

cept med d to t or

and anv hin the

ee. nd

for ies

bng of he ıg n,

and to account for the fame, and he is alfo a Member of the Auxiliary Land Board established in 1822, for the preliminary examination of all Petitions for Grants of the Wafte Lands of the Crown.—The Emoluments of the office are, a falary of  $\pounds 200$  Sterling per annum, and a Fee of 6s. 8d. per 1000 Acres on all Grants of Wafte Lands of the Crown in Free and Common Soccage, and £1 3 4, for 100 feet front on Grants of Water lots or Town lots.

Q .- Are there any Dockets made in the faid office before, upon, or after the Granting of Lands in the faid Province ?

A .- Dockets are made in that office as above stated after the letters Patent Granting Lands as before mentioned, are figned by the Governor.

Q .- Are there any Reports made by you, from time to time, and at what times of the proceedings had in your faid office, to any Board or Boards, or any other Public authorities, even r within this Province or in Great Britain, in relation to or concerning the Granting of Lands?

A .- No reports of the nature flated in this queftion are now made, except when er ors are found in Letters Patent, in which cafes I return the Patent to the Secretary of the Province, with a ftatement of the circumftance and if the error is a material one I decline auditing the Patent-Reports or Copies of the Entries or Dockets appear to have been made formerly to the Secretary or the Lords Commiffioners of His Majefty's Treafury, but I do not find by the Books that this has been done fince 1800 .--- The practice originated I believe from the circumstance that in former times, in this, as in most of the Colonies, quit rents were either exacted or made payable on Grants of Lands for the purpose of raifing a revenue, and the fituation of Auditor of Land Patents became in fome refpects connected with and fubordinate to that of Auditor General of the Plantations.

Joseph Bouchette, Esquire, Surveyor General of Lower-Canada, appeared before your Committee.

Q. Could a road be advantageoufly carried from any part on the fouth shore of the St. Lawrence to Fredericton in New-Brunswick, and what would be the most advantageous point of departure.

A. No doubt a fhorter route of Communication between Quebec and Fredericton may be ultimately effected by opening a B

9

Road in a more direct line between thefe two places, and the distance compared with the Temiscouata route rendered nearly one third florter; perhaps from L'Islet as the point of departure to the St. John's, and thence in the nearest direction towards Frederickton-But at this moment there are ftrong reafons which induce me to think that the flortest and only practicable route from Quebec to Frederickton for feveral years to come, must inevitably be that of the Temisconata Portage Road. -- Ift, becaufe the Country from the St. Lawrence to the fouthern boundary of the Province in the direction of a new communication is yet in a flate of perfect wildernefs, and it would be in vain to attempt the opening of a Road through fuch an extensive tract of Country but little known, and how much thereof is practicable for fettlements being ftill unknown .- And 2ndly. becaufe no final decifion on the fubject of the boundary line between this Province and the United States, under the 5th Article of the Treaty of Ghent has been given.

Q. What is the course of the river St. John from Lake  $T_{c-miscouata}$  to the Bay of Funday, what is the general defcription of the water communication, and how far is it navigable and by what fort of crafts—and what are the obftructions by rapids, falls or otherwife ?

A. The general courfe is about fouth eaft, and the diftance down, by the rivers Madawaska and St. John to the Bay of Funday is about three hundred miles, the average breadth of the Madawaska is from five to ten chains, and that of the St. John from ten to twenty chains, until it widens confiderably below Presqu'Isle. The waters rife confiderably in the Fall and Spring of the year in both rivers .- The current is in fome places very rapid, at others gentle-both are navigable for canoes and flat boats with the exception of those places or parts of the river obstructed by Falls or Rapids, at which places there are fhort portages, the principal are the Great Falls of 75 feet high, and the Little Falls near the confluence of the two rivers-as to Rapids there is one a little below the forks-from thence to the Great Falls the navigation is easy and fit for steam-boats, and fo is the Madawaska above the Little Falls to Lake Temiscouata-then again from the Green River below the falls of the St. John, there are a few interruptions by Rapids—but of no great confequence— to Presqu'Isle; from Presqu'Isle to Frederickton, long intervals are to be found where fteam-boats may ply down to Frederickton where veffels of 50 to 100 tons come up from the fea-The importance of this water communication is not fufficiently appreciated, and it may ultimately be found, that a Steam-Boat navigation may be R

o

po Ra Ri the To me and fro fou M. La ext nec the

Ģ

its

pid

nav

dau

gab

Rap

Cha

the

of N

with

ever

but r

A

A

the disarly one re to the ederick-1 induce ite from t inevitaaufe the ry of the yet in a empt the f Coune for fetinal deci-Province **Creaty** of

ake Tefcription le and by pids, falls

ce down, unday is ladawasfrom ten esqu'Isle. e year in at others h the exby Falls principal s near the ie a little avigation ka above he Green erruptions le; from be found veffels of rtance of ed, and it n may be effected from the fource of the River St. John, 50 or 60 miles from Quebec, at all events with few interruptions. For further information respecting this communication, I beg leave to refer to my Topography of Canada.

Q. What is the diftance from the St. Lawrence at l'Islet to the River St. John ?

A. Perhaps about fourteen leagues.

Q. What is the depth of the Settlements of 1 Islet ?

A. About a league and a half.

Q. Would there be any and what advantage derived by the opening of fuch a Road, and is the St. John navigable at the point fuch a Road would ftrike and for what diftance?

A. The River St. John is navigable nearly from its fource to its confluence with the River Madawafka, and from where fuch a Road would interfect it-the diftance to the junction of the two Rivers may be faid to be from twenty five to thirty Leagues by the courfes of the River; upon the borders of which a chain of Townships might be laid out to advantage for Emigrant Settlements, and the furplus population, the Militia of this Province, and more particularly for those refiding in that direction, indeed from the general courfe of the River St. John which takes its fource near that of the Etchemin (I believe in Standon) to the Madawaska and running as it does, nearly parallel to the St. Lawrence, I have always viewed the fame as offering a fair and extensive field for fettlements which would in a fhort time be connected with those on the St. Lawrence by various roads traversing therefrom.

Q. What is the breadth and depth of the River St. John from its fource to its confluence with the Mudawaska, and is it a rapid river or otherwife, and for what description of veffels is it navigable?

A. I have no perfonal knowledge of that River from the Madawaska to its fource, but have been informed that it was navigable for Boats of every description and was not interrupted by Rapids. At its confluence with the Madawaska it is 15 or 20 Chains wide. I believe tolerably deep : but a fhort diffance below the forks, there is a rapid, and the water is very fhallow.

Q. How far is the Madawaska navigable, for what description of Veffels and what is the general description of that River?

A. With the exception of the little Falls at its confluence with the St. John it may be faid to be navigable for Boats of every description and like the St. John, there are shallow parts but no rapids. It is 30 miles to Lake Temiscouata, on which Lake

Veffels of burthen may navigate, and indeed I am of opinion a Steam-Boat might ply from that Lake to the Little Falls. The Current is gentle and the River may be faid to be about from five to ten Chains wide. The Banks of the River are generally low and the Lands fit for Settlement. There are fome at prefent in progress fuch as the Trout and Birch River Settlements, compofed of disbanded Veteran Soldiers.

#### [COMMISSION of Jos. BOUCHETTE, Efq.]

#### (Signed) ROB. S. MILNES, Lieutenant Governor.

#### PROVINCE OF LOWER-CANADA.

GEORGE the THIRD, by the Grace of Gon, of the United Kingdom of Great Britain and Ireland King, Defender of the Faith ;-

Fiat. sions, folio 124.

(Signed) NATH. TAYLOR, Dep. Reg.

To all to whom these Present shall come, Greet-Fiat. Fiat. Recorder in the Regis. ing : KNOW YE that we reposing especial trust ter's Office of Enroll- and confidence in the abilities, experience, care ment, at Quebec, on and fidelity of our trusty and well beloved Joseph November 1803, in the Bouchette, Esquire, have nominated, constituted second Register of Let- and appointed, and by these Presents do nominate, ters Patent and Commisconstitute and appoint him, the said Joseph Bouchette, to be our Surveyor General for the admeasuring, surveying and setting out of Lands in our

Province of Lower-Canada in America, in the room, place and stead of Samuel Holland, Esquire, lately deceased, with power to the said Joseph Bouchette to do, execute and perform by himself or his sufficient Deputy or Deputies all things whatsoever belonging to the said Office, to have, hold, execute and enjoy the said Office during our Pleasure, together with all Salaries, Fees, perquisites, Profits and Advantages thereunto of right belonging or appertaining : And we do hereby charge and require him, the said Joseph Bouchette, in the execution of the Trust hereby committed unto him and in all things concerning the same, to observe, follow and govern himself according to such Orders, Rules and Instructions as he shall receive from us by any Warrant or Writing under our Royal Sign manual, or under the Hand and Seal at Arms, of our Governor, Lieutenant Governor or other Person administering the Government of our said Province for the time being. In Testimony whereof, we have caused the Great Seal of our said Province of Lower Canada to be hereunto affixed, and the same to be entered of Record in our Registrar's Office or Office of Enrollments for our said Province. Witness our Trusty and Well beloved Sir Robert Shore Milnes, Baronet, our Lieutenant-Governor of and for our said Province of Lower-Canada, at our Castle of Saint Lewis, in our City

of of fo

foi of

as

ed ren 1 cy t соп the adv tage fuch line. Q thei viga fame А whic and whic with ble f one TI fouth ry fh to ab nion a The m five ly low fent in ompo-

nor.

United ith ;— Greetl trust e, care Joseph tituted nicate, h Bouadmeain our in the ceased, ırm by er bee said uisites, ining : chette, in all elf acom us ler the • other e time of our me to Iments ir Rour said r City

of Quebec, in our said Province, the first day of November, in the year of our Lord Christ one thousand eight hundred and three, and in the forty fourth year of our Reign.

(Signed) NATH. TAYLOR, (Signed) R. S. M.

Dy. Secry.

I do hereby certify the foregoing to be a true Copy of the Entry as found on Record in the Office of Forollments at Quebec, in Register of Commissions and Letters Patent 10. 2, folio 124.

Provincial Secretary's Office,

Quebec, 4th February 1824.

#### Ls. MONTIZAMBERT, Actg. Prov. Secy. and Reg.

Major Elliot appeared before your Committee and answered as follows :

Q. Have you had any and what means of becoming acquainted with the Country lying on the fouthern shore of the St. Lawrence, between this Province and New Brunfwick ?

A. In the month of July last I was employed by His Excellency the Governor General to examine that part of the line of communication which lies between the River St. Lawrence and the Madawaska Settlement, with a view to afcertain if it were adviseable to give a different direction to the Road across the portage of Temiscouata &c. and alfo to enquire into the state of fuch of the Pensioners as might remain on that portion of the line.

Q. Will you state to the Committee the streams and Lakes, their size and courfe refpectively, how and for what diffance navigable, and what species of fish are found therein, as far as the fame came under your observation ?

A. The largest fiream on the Portage is the River du Loup which crofses it about five miles from Cote's on the St. Lawrence, and runs in a north westerly direction towards that River, into which it falls. Its breadth at the bridge is about 80 or 90 yards, with high fleep banks, but is very fhallow, being hardly navigable for a bark Canoe; the bridge at this place is a flat wooden one appearing well conftructed and in good repair.

The little River du Loup about one mile further on runs in a foutherly direction and is about twelve or fourteen feet wide, very shallow and is merely a branch of the above, which it falls into above the bridge.

The St. Francis, fixteen miles from the St. Lawrence is about thirty feet wide and very fhallow, this is the only river on the Portage, which runs continually in a fouthern direction and is faid to fall into the St. John.

pro

net

fuc

ma

me

tiva

ble

but

and

Ag

and

wor

trul

fetti

ceda

grov

the

this

Deer

guid

as th

dant

no va

hood

ter tl

awar

Temis

from

I sket

navig

Q.

Ã.

Q.

W

As

Т

Q

A

Ç

A

In addition to the above named Streams there are the Verte, Grunde, Petite Fourche and Little, Rivers, all of which are from fifteen to twenty-five feet wide, besides a number of fmaller ones which vary from ten to fifteen feet in width, and alfo run towards the north; thefe different streams are all very fhallow and in general fupplied with Trout and other fmall fish.

In exploring to the north of the Portage, I came upon the banks of a fmall Lake of about three miles in circumference, its average breadth being about one quarter of a mile, and on the fouth I faw two more, one of which appeared to be about three and the other from five to six miles in circumference, but not having made any furvey of their exact positions, and my guides having told me they had no names, I can give no further information respecting them, except that they are faid to abound with Fish and that the land about them appeared in many places fit for cultivation.

My guides also informed me there were two Lakes on the north (which I did not fee) of larger dimensions, which from their account appeared to be situated formewhere about three leagues from the Lake Temiscouata and nearly the fame diffance from the Portage Road.

The River Cabinot runs into the Lake Temifcouata to the fouth of the Portage about three miles from Long's and is faid to be thirty fect wide, but no great depth.

The Lake Temifcouatz is a very fine sheet of water, faid to be 27 miles long, averaging I fhould suppose one mile in breadth and is of a sufficient depth to be navigated by Veffels of confiderable burthen, this Lake is faid to abound with most of the varieties of Fish ufually found in the waters of this Country, among which is a fpecies of Salmon or Lake Trout weighing from ten to twenty pounds, which the Settlers frequently spear.

Q. What is the nature of the Climate and what is the general appearance of the Country ?

A. Having only vifited the fection of the Country once and that in the month of July last, I can merely obferve that there appears little difference of climate between it and Quebec—I was however informed by the fettlers that wheat is an uncertain crop, and that they are more fubject to frofts in the Autumn, which fometimes deftroys their Potatoes: this evil may in a great meafure be removed when a greater fpace is cleared. bout the d is

from ones toand

the the the three thasharmawith t for

1 the from hree: ance

the

o be adth nfidvanong ten

heral

aud here was rop, hich meaIn exploring the Country to the right and left of the Portage I proceeded as far as three leagnes diftant from it, and found the general appearance of the Country very uneven, being a continued fucceflion of mountains feparated by cedar fwamps, extending in many inftances from one or two teagues, and my guides informed me they were much more extensive.

Q. What is the quality of the foil and its fufceptibility of cul-

A. The fwamps when cleared and drained would prove valuable as meadow Lands, the foil being in many places very deep; but the mountainous parts with little exception are very rocky and gravelly, confequently but little fuited to the purpofes of Agriculture, there are however fpots of fome extent every here and there covered with fugar maple and other hard wood well worth attention; but fo long as the road remains in its prefent truly wretched ftate, the man muft be little lefs than Infane who fettles upon it without promifes of great affistance.

Q. What defcription of Timber did you obferve ?

A. The timber found on this tract is principally composed of

cedars, Sapins, Pines, Hemlock and Bafs, interfperfed with a few groves of Maple and a fprinkling of Beech or Birch.

The trees are in many places of an unufual size, particularly the Cedars, fome few Pines and Hemlock.

Q. What are the animal, vegetable and mineral productions of this tract of Country?

A. I faw no animals except a very few Birds; tracks of Bears, Deer, Rabbus and one Beaver Dam were to be feen and my guides who go out every winter to hunt for those animals as well as the Martin, Otter and Mufquash, fay they are not very abundant, and that they are evidently decreasing in numbers.

With regard to the vegetable productions there appears to be no variation from those which are to be found in the neighbourhood of Quebec.

As to minerals I had no time to make any particular fearch after them, and the only production of any importance that I am aware of, is a bed of excellent lime found on the shore of Lake *Temisrouata* by Colonel Fraser.

Q. What was your Route ?

A. I went from Quebec near to Kamouraska by water, and from thence by land to Long's at the end of the Portage, which I sketched as I went along.

Q. What is the character of the River Madawaska its size and navigability ?

B 4

A. This River is formed by the waters of the Lake *Temiscou*ata, from which it iffues at its fouthern extremity and is about twenty-eight miles long, falling into the St. John at the head of what is called the *Madawaska* iettlement.

Its breadth varies from ninety to one hundred and fifty yards and in many parts very fhallow during the fummer months, indeed fo much fo, as to render it not navigable for any thing but a Canoe; it is however poffible that it might be navigated by very flatly conftructed Boats, but the ftrength of the current would make it difficult to get them up again; in the spring I am told large Rafts of 'Timber defcend this River; the little Falls, which are within a fhort diffance of its junction with the St. John, render a Portage of from fifty to a hundred yards necefsary even with a Canoe.

There is a great abundance of the ufual varieties of fish in this River as well as in the Bouleau, Perche and Trout Rivers, which are from twenty to thirty feet wide each and all fall into this River.

The land on the banks of the *Madawaska* and its tributary ftreams, as far as I explored them, appeared to be in most places of a fuperior quality.

There is very much wanted a road from Long's at the end of the Portage to pass near the edge of the Lake and to terminate at the Degelé, a diftance of about fifteen miles, which would connect the Portage with a road opened two years ago by the Province of New Brunfwick, which Mr. Ebert of *Madawaska* faid he underftood had cost three hundred pounds for an extent of twenty-eight miles of twelve feet wide.

Q. Do many perfons travel that route, at what feafons of the year, and for what purpoles ?

A. I was on the Portage eight or ten days and during that period met generally two or three families who feemed mostly to be poor persons removing from one Province to the other.

The Storekeepers at Madawaska generally bring their Peltries to Quebec, and purchafe their goods here in preference to getting them at Fredericton; the reafon affigned to me was that the pasfage up the River St. John was tedious, and Merchandize was cheaper at Quebec, where the Merchants import their Goods direct from England, whereas thofe imported at Fredericton mult have been transhipped at St. John's and conveyed from thence up that River in fmaller Craft, and as I was informed the Merchants at Fredericton obtain all their supplies from those at St. John, the Importers, they must of courfe add to the original price the costs and charges at that Port in addition to their own profit.

The fo

lst. with the vers w 2d.-Saguer 3d.- about about ad of

yards s, inbut a very would told vhich John, even

sh in ivers, fall

utary laces

nd of te at con-Profaid t of

the

o be

tries ting pashearect have that s at the ofts I have therefore little doubt that with the exception of Lumber the whole trade of that part of the Country would come to Quebec if there was a good Road.

Q. What is the extent and description of the Settlements upon that portion of the St. John that lies within this Province upon the Madawaska River and the Lake Temiscouata?

A. I cannot fay exactly where the Boundary between the two Provinces terminates.

There were only three Families on the fhores of the Lake *Te-misconata* befides Colonel Frafer's, the Seignior, who went there this year for the purpofe of Settling it.

On the Banks of the Madawaska River there are five Families and eight new clearings begun laft year, with every appearance of Families Settling on them, and as the Land on both fides of this River is in most places of a fuperior quality, I have no doubt with good Roads every inch of it would be foon fettled.

The object of my visit to the Madawaska Settlement being accomplished on my arrival at the upper end of it, and being limited as to my time, I did not proceed more than four miles down the St. John, but on this space there was every appearance of comfort and the highest state of cultivation; the lands bordering on the River being remarkably fine and the farms joining one another the fame as on the old Settlements on the Banks of the St Lawrence.

The Inhabitants are almost all o. French extraction and Catholics, I took advantage of being there on a Sunday to go to their Church, which although of confiderable dimensions was as full as it could hold, there being apparently from three to four hundred perfors prefent, who for their station in life were well dresfed.

They are faid to have no Medical man in the Settlement, which extends about 25 miles down the River and contains a population of from feven to nine hundred Souls, who had every appearance of being remarkably healthy.

The following Questions were sent by the Committee to divers gentlemen in the Country.

1st.—Q. Have you had any and what means of becoming acquainted with the River Saguenay or Lake St. John, and the Streams and Rivers which fall into them respectively ?

2d.-Q. What is the length, breadth, depth, and course of the River Saguenay ?

3d.-Q. What are the Streams which fall into that River or into

Lake St. John, their length, breadth, depth and course respectively, how and for what distance navigable, and what species of Fish are found in the said River Saguenay, or in Lake St. John, or in the Streams which empty themselves into either of them ?

4th.-Q. What are the Lakes in the Country commonly called King's **Posts**, and what are their sizes, shapes, positions, depth of water, and susceptibility of navigation respectively:---and what are the various species of Fish produced therein and in what quantities ?

5th.-Q. What is the size, shape & extent, & of what depth of water is Lake Mistassinis situate upon the height of land between Hudson's Bay and Lake St. John, and what species of Fish are produced therein?

6th.—Q. What is the distance of the sources of the River St. Maurice, or the Black River as it is sometimes called, and the sources of the Gatineau River from the sources of the Rivers that empty into Lake St. John, describe particularly the appearance of the Country, and the sources of these and of any other Rivers which take their rise therein, as well from your own observation as from information upon which you can depend?

7th -Q. Is it practicable to ascend the Saguenay in Indian Canoes, pass through Lake St. John ascend one of the streams which fall into it, and after any, and what portages descend the St. Maurice at Three-Rivers; and has this Route been practised for any and what length of time and by whom, and what are the difficulties, obstructions or dangers to be encountered upon the said Route, and are there any Trading Posts upon the same, and if so, how long have they been established, and what is their number and how situated?

8th.-Q. What are the advantages and disadvantages of the Port of Tadoussac, and when does the navigation of the Gulph from that Port commence and end, and at what period of time is the Saguenay frozen over, and when does the ice disappear therefrom ?

9th.-Q. What are the animal, vegetable and mineral productions of the Country commonly called the King's Posts?

10th -Q. What is the quality of the soil and Timber, the climate, extent of cultivable ground, as well of the Country lying between the mouth of the Saguenay and Lake Mistassinis, as of the Country lying between the cources of the St. Maurice, and the cultivated parts of the District of Three-Rivers near its month, and what is the course, depth and breadth of the said River St. Maurice, and are there any and what obstructions to its navigation, and what is the nature and description of the interior Country lying behind the existing settlements, bounded on the one side by the Saguenay, Lake St. John, and the streams which fall into the latter Lake, and on the other side by the River St. Maurice ?

11th.—Q. Have you had any, and what means of becoming acquainted with the Country which lies with the St. Maurice on one side and the River Ottawa on the other, and if so are there any and what navigable streams therein, and how navigable, and for what distance, and are there any and what Lakes in the said Tract of Country and what is To

found treams

King's r, and is spe-

of wadson's terein? aurice, of the Lake nd the herein, ch you

anoes, ll into l'hreegth of r danrading lished,

ort of Port frozen

ons of

mate, n the lying of the depth what on of ed on h fall ice ? naintand vigad are hat is their size, depth and situation, and do they produce any and what species of Fish, and what is the climate and quality of the soil, what Trees grow in the said Country, of what size, and what are the vegetable, animal and mineral productions of the same ?

12th.—Q. Are there now in the said two Tracts of Country any Tribes of Indians, and what are their numbers, manners and means of obtaining a livelihood, and have their numbers increased or diminished since you first became acquainted with them, and if they have so increased, or diminished to what cause or causes do you attribute their increase or diminution ?

13th - Q. Are there any and what Traditions amongst the said Indians relative to the late order of Jesuits, and to their labours amongst them?

To the foregoing Questions the following Answers were transmitted to the Committee by *Charles Taché*, the Elder, of Kamouraska, Esquire.

1.1 know the River Saguenay, Lake St John, and its vicinity, as having refided and been in that Country thirty years.

2. The River Saguenay from Tadouffac at its mouth as far as Cape  $\dot{a}$  lest, is nearly twenty leagues in length by more than half a league in breadth, there it forms on the left a confiderable Bay called *Ha ha Bay*, and bending northwards it is contracted to one quarter of a league in breadth, as far as the Fall of the Grand Portage, which forms a diffance of nearly ten leagues from Cape  $\dot{a}$  lest, and thirty leagues from Tadouffac.

3. The Rivers Ste. Marguerite, St. Jean, the lesser Saguenay, La Trinité, Caribou, Outardes, Valin, Pissaoutiche, Chicoutimy, and the River of broken Lands, empty themfelves into the River Saguenay. The River Saguenay is navigable for the largeft Veffels which fail on the Ocean as far as Cap à l'est, and thence to the great carrying place already mentioned for veffels, of from eighty to one hundred tons. The other Rivers are inconfiderable, they are nearly fuch as the River St. Charles is in the vicinity of Quebec. The Fifh in the Saguenay are the Gibard a kind of fmall Whale, which never ascends above Cape à l'est, the Porpoife, Sturgeon, Seal, Salmon, Pike, White Fifh, Pickerel and Trout.

Lake St. John fituate about thirty-five leagues from Chicoutiny and fixty leagues weft north weft of Tadouffac, is nearly forty leagues in circumference. Its outlet forms the Saguenay. Into this Lake the Rivers Belle Rivière, Metabitchouanc, Mitabetchouanish, Viatehouane, Uniatchouanish, Chuamoushuane, Mistassia and Perchaca empty themfelves. Each of those Rivers is navigable for large Batteaux for many leagues, and farther on for Bark Canoes. Lake St. John is navigable for fmall Veffels of between thirty and forty Tons, and abounds in Fifh of various kinds, as Pike, Pickerel, Trout, Awaranish, the most delicious Fifh in the world There are also Salmon in the River à l'Ours which flows into the River Chuamoushuane.

fro

cha mo

fro

fevi

Ta

Pol

uar E

ry difa

of t

and

whi

at t

Ott

mer Yel

Spr

Line

any

goin

who

inco my

dimi

occa

whic

deftr pany

ving

ded .

mere

man perie

tally

Fron

who

13

1

1

1

9

4. Leaving the Saguenay at Chicoutiny and following the River of that name on the left for feven leagues Lake Chinouagomy is reached which is about feven leagues long and more than half a league wide, navigable for veffels of fixty or eighty Tons. There is then a carrying place of about half a league, after which is a fmall Lake called Chinouagomichiche, of about three leagues, which has a narrow outlet winding among Alders which connects it with the Belle Rivière which is ultimately loft in lake St. John. On ascending the River Chuamoushuane, there are on the right and left feveral small Lakes, and thirty-five or forty leagues from Lake St. John the River Chigoubiche on the left is entered. It has two branches forming an Angle like that of the Rivers Richelieu and St. Lawrence. Ascending that River Lake Chigoubide is met, which is about three leagues long, fhallow and feparated by only one carrying place from Lake Chuamoushuane the latter being nearly feven leagues long, shallow, yet deep enough, as is allo the Chigoubiche, to carry large Bateaux. From Lake Chuamoushuane to Lake Mistassinis the diftance is nearly fixty leagues. On that Route lies Lake Utsissagomo (vomiting Lake) about thirty leagues in circumference, full of Islands and abounding in Fifh. Next is Lake Uakanatsi (the Lake of Crooked Mountains) about ten leagues long and three leagues broad, very deep and abounding in Fifh. A fingle carrying place feparates it from the great Lake Mistassinis. 1 he latter empties itfelf into Hudson's Bay by the River Rupert and another outlet.

5. The dimensions form and extent of that Lake is not well known. According to the Report of the Indians it greatly exceeds Lake Ontario in extent. It is very deep. Pike, White Fish and Pickerel of confiderable fize and exquisite quality are taken there. There is also a kind of Trout called by the Aborigines Mingoache, which weighs as much as two of our largeft Salmon.

6. I do not know the fources of that River. The Country from Cape à l'est ou the Saguenay as far as the fources of the River Saint Maurice, strack from Eaft to Weft of about feventy or eighty leagues and a state forty or fifty leagues from North to South, is extremely fere arths Climate is nearly as good as at Quebec, for all that had has a fouthers afpect and is fheltered on for fiels of various clicious l'Ours

g the romy in half Tons. which agues, nnects John. right s from d. It rs Rigoubiarated latter as is Chuaagues. thirty Fifh. about oundgreat ay by

well reatly White y are borirgeft

th to as at ered from the north wind, and the more fo the nearer the foot of the chain of Mountains at the height of the land is approached.

7. I am not well acquainted with the route from Lake Chnamoushouane to the fources of the River Saint Lawrence. I know from the Report of the Indians that there is accefs thereto by feveral Rivers and Lakes in large Canoes of four feats. Between Tadoussac and Lake Chnamoushuane there are three trading Pofts, that is to fay Chicoutimi, Lake St. John and Chnamoushuane, I do not well know how long they have been eftablished.

8. That Harbour is theltered from almost every wind, it is very deep, the ice forms there much later than at Quebec, and difappears much earlier, which is occafioned by the extreme depth of the waters which are much more falt than to the fouthwards, and by the prevalence of North-Weft winds in fpring and Fall, which drive to the fouthwards all the broken ice which is formed at the mouths of fresh water Rivers.

9. Caribou, Beaver, Bear, Lynx, Fox, Wolverine, Porcupine, Otter, Hare, Ground Hog, the Poll Cat, the Elk, the animal laft mentioned has nearly difappeared—the Timber is white Pine, Yellow Pine, Red Pine, White Spruce, Red Spruce, Gray Spruce, Elm, Black Birch, Maple, Poplar, White Birch, Ash, Linden, and Cedar—I have never remarked whether there were any minerals.

10. What I have to fay on that queftion is answered in the foregoing article.

11. I do not know that part of the Country.

12. There are in the tract of land I have defcribed, Indians who are called the Montagnais Nation. Their number is very inconfiderable and has diminifhed during the laft thirty years of my refidence by at least one fourth-I have been told that it has diminished as much more fince my leaving those Countries. The occasion of this diminution is in my opinion a want of the animals which that Nation used for their fuftenance. The cause of the destruction of those animals is of very remote date. The company of the Indies which had an exclusive right to the trade having greatly enhanced the value of Elk Skins which then abounded in that Country, induced the Nation to deftroy that animat merely for the fake of his fkin. The avidity natural to the human heart and which the favage and the civilized man alike experience, induced that improvident nation to deftroy almost totally the species of animal which supplied their chief subsistence. From that time the nation has been gradually decreafing.

13. It appears from the Report of the Indians, that the Jefuits who went to fettle at Lake St. John, in the Reign of Louis XIV,

at which time the *Montagnais* Nation was in its higheft profperity, were fix in number—that they had settled there under pretext of diffusing christianity among the Indians—they only cultivated the foil for the wants of their fettlement. They prevailed on almost all the Indians to become Christians and had the greatest influence over them.

All was well for fome years, but the Company of the Indies having perceived that the Reverend Fathers, with Rofaries, fmall croffes, relics and an abundance of prayers, procured more Furs and of a quality fuperior to that of thofe which the Company could procure with Merchandife, which they imported at great expense from Europe, fucceeded in fending the Reverend Fathers to fell their Merchandife elfewhere.

#### (Signed) CHARLES TACHE', the Elder.

th

Co

D th

te

lu or

Α

18: Tř

an

18

Henry Cowan, Esquire, Post-Master of Quebec, answered as follows :

Q What was the original route from Quebec to Halifax via St. John, and what is the present route; what are the refpective diftances, and what time did the couriers take to perform the journey by the old route, and what time do they now take to perform it by the new route?

A. The Halifax Mail by the old route via St. John was from twenty eight to thirty-two days before it was received at Quebec, it is now received by the way of Frederickton as per Way Bill herewith in fourteen or eighteen days; as much depends on the ftate of the roads, the Courier employed between Quebec and Frederickton is from nine to eleven days; between Frederickton and Halifax five or feven days; diftance 6364 miles.

#### WAY BILL FROM HALIFAX TO QUEBEC.

#### Haste ! Haste ! Post Haste !

To the several Couriers on the Route.

You are hereby Ordered to use the utmost diligence in your respective Stages, to convey in safety, and with the greatest possible speed, the Mail herewith delivered to you.—You are to shew this Way Bill to the Post Masters on your route, who are required to note the day of the month and the exact time of the day of your arrival at their Offices respectively; together with the time when the Mail is again by them set in motion, with profpeder preonly culrevailed e great-

e Indies cs, fmall ore Furs ny could expense s to fell

Elder.

ered as

fax via spective ie jourerform

s from Juebec, ay Bill on the ec and fickton

your st posare to , who me of gether , with the name of the Courier into whose charge it is given : And the Courier will himself set down the Time of his Arrival at, and Departure from, any of the places named in this Bill, at which there is no Post Master—And wherever any unavoidable detention may have happened, it must be noted in the proper column, and certified by the next Post Master, or by a Magistrate, or by some credible person residing where the delay happened.— And hereof you are not to fail.

By Order of the Deputy Post Master General,

#### J. HOWE, Junr.

1821		Departure and arrivals,	Dist.	Post-Masters and couriers names.				
Date	Hour	Stages	Miles					
Thursday		Despatched from the Post Of-		J. Howe, Junr. Post Master				
Dec. 20	2. P. M.	fice at Hahfax, At Keys,	32	Samuel Polleys, Courier,				
- 21	10 A. M.	Received at Truro,	32	Wm. Dickson, Post Master				
	101 Do.	Left Truro,		M. Summares, Courier,				
	$5\frac{1}{2}$ Do.	At top of Coblaind Mountain, Ditto, Ditto,	28	M. Summares,				
29		Ditto, Ditto, Received at Fort Lawrence,	38J	J. Worden, Courier, Thomas Roach, Post Master				
	1	Left Fort Lawrence,	-	Isaac Gordon, Courier,				
22	21 P. M	Dorchester Court House to						
29	2 P. M.	Exchange Mails,	24 <u>}</u>	Joseph Brannan, Courier,				
22	41	Left Ditto, Coon's Pedicodiack,	20	G. Pitfield, Courier,				
23	6 A. M.	At Blackcrey's,		or a macia, courrer,				
		Spicer's Sussex Vale,						
	10 P. M.	At Crumbly, is to be left and						
27	3 P. M	receiv'd, Received at Fredericton,	51 54	E. Dibbles, Courier, A. Hamilton, Post Master,				
	5 Do.	Left Fredericton.	1.01	A. Martin, Courier,				
		At Nikiwiki River.	24	, , ,				
	1	Maduxnikik,	26					
		Presque Isle, The Rock Tobique,	24 24					
arrived 30	2 P. M.	The Great Falls,	28					
		The Grand River,	15	1				
		Indian Village at the month						
		of Madawaska River, White Birch River,	30 24					
		Paradis' Mountains,	284					
		River des Caps,	295					
	1 '	River Ouelle,	251					
1822		St. Jean, Berthier,	24					
Jany. 7	8 A. M.	Received at Quebec,	523 253					
		tarrent,		-				
		1	6561					

Hy. COWAN, Post-Master.

Edward Isaac Mann, Elquire, appeared before your Committee and answered as follows :

Q.—Where does the River Saint John take its source, what is its ufual diftance from the St. Lawrence, its courfe, breadth and depth, and how far is it Navigable and for what description of Veffels or Boats?

A.—I have never travelled up the River St. John, further than the fettlement of *Madawaska*, but I am informed that it takes its fource near the River Chaudière, and runs thence in a very winding courfe about eaft to *Madawaska*—its general diftance from the St. Lawrence is from twelve to fifteen leagues—it is Navigable for a confiderable diftance above *Madawaska* for flat bottomed boats of a large description, and for Canoes—it is from one hundred to one hundred and fifty yards wide.

Q.-Are there any falls in it?

A.—I believe not of any confequence, I learn that this River has been lately explored a long diftance above or Weft of Madawaska, and that there is a fine tract of level Country on its Shores, where large quantities of Red and White Pine Timber, have been found, and a great number of Lumber-Men are now employed in getting out timber, and this induces me to fuppofe that there exift no confiderable falls in this River.

Q.—Have you any idea what the quality of the Land is which lies between the River St. John and the Parishes of Beaumont, St. Michel and St. Thomas, and what distance is the River St. John, in those parts from the St. Lawrence ?

A.—The land in these parts is reported to be of excellent quality, the diftance of the St. John from the St. Lawrence, I have already flated in my answer to a former question.

Q.-To what depth do the old fettlements extend in the tract lying between Point Levi and Cacona ?

A.—From three to four leagues in fome places, and not fo far South in others ?

Q.—At what diftance are the Mountains generally from the St. Lawrence in that Tract of Country ?

A.—From fix to feven leagues in general, but in fome places confiderably farther South, say eight or nine leagues.

Q.—What would be the probable diffance of Fredericton from the St. Lawrence, following a Road traverling the Mountains at the most convenient place, and proceeding as nearly as possible in a ftraight line 'till you reach Fredericton ?

A.-Not understanding from what part of the St. Lawrence, this Road is comtemplated to fet off, I cannot form an idea what wi

m

m

co

to

ble

th

ing

the

the

Inc

 $\mathbf{C}h$ 

wh

chi

lea

as :

abo

wit

of :

lag

fett

me

ma

dov

into

for

that

ging

the

has

con

late

refe

info

Free

have

Č

A

Ç

A

İ

#### Commit-

what is dth and ption of

er than akes its y windrom the able for ed boats dred to

s River Madaon its 'imber, e now uppofe

which nt, St. John,

t qual have

tract

fo far

n the

places

from as at ole in

ence, what

will be the probable diftance, nor how a ftraight Road can be made from the St. Lawrence to Fredericton, even should it commence fo low down as Grand Milis, without paffing through a confiderable tract of land claimed by the United States according to the Treaty of Ghent-In my opinion the only and most eligible route to avoid the United States Territory, would be to run the Road from Grand Milis, to the Head of Chaleurs Bay, ftriking Matapediac Lake and along its discharge to the Riftigouche, thence to the Head of Chalcurs Bay croffing the River which is the Boundary between this Province, and New-Brunswick at the Indian Village, and following the South Shore of the Bay of Chaleurs to the Harbour of Nepisiquit, eighteen leagues from whence there is a ftraight Post Road forty-four miles to Miramichi, and from thence to Fredericton .- Grand Mitis, is fixty one leagues diftant from Quebec, thence the Road requires to be made as far as the above Indian Village in this Province, a diffance of about 00 or 100 miles, which has been carefully explored in the winter of 1821 and 1822, and fairly afcertained to be fusceptible of a good Road-The lands on the Route between the Indian Village and Nepifiquit, a diftance of twenty leagues, are mostly all fettled and a good Road will foon be completed thro' that fettlement by the Inhabitants.

Q.-What would be the probable Expense of fuch a Road, making it in a fufficient, but least expensive manner?

A.—I am of opinion that a Road of twelve feet wide cutting down all Trees that hang towards the Road and are liable to fall into it, whatever the diftance may be, particularly spruce and fir, for a diftance of thirty feet at each fide, might be made through that tract for from ten to twelve Pounds a mile, exclusive of bridging, ditching and caufewaying.

Q.—What is the Route now used by the Courier in conveying the Mail from Quebec to Fredericton? Describe the Route that has been and is now used particularly?

A.—Not having had occafion to travel on that Route and the conveyance of the Mail between Quebec and Halifax, having been lately altered, I cannot give any correct idea on this fubject, but refer to the Poft Mafter here who doubtless can give the required information.

Q.-What do you conceive is the diftance between Quebec and Fredericton, as travelled by the Courier by the prefent Route ?

A.-Not having travelled from Fredericton to Madawaska, I have no recollection of the diftance between these two places, but

from the latter to Quebec is about fixty-five leagues, and the Post Master here can inform as to the remaining distance.

a

be

di

ter

m

8

lat

Ro

Su

di

ter

on

or

ma

Su

by

in

fol

eac

to

par bat

the

at t

per

29s

RE

E

veyo

oft

resp

merc

any ment

gouc

sons

·G

Q —Have you at any time and when explored the Country, lying between the Great Falls of St. John and the old fettlements on the South fhore of the St. Lawrence at or near Kamouraska.

A.—Yes, I did fo in the winter of 1787 and 1788, and fubfequently feven or eight times, but only as a Common Traveller from Riftigouche to Quebec, ftriking the St. John a few miles above the Great-falls, thence across *Temiscountu* Lake and the Portage, out to the Parifh St. André, on the South fhore of the St. Lawrence, about thirty eight leagues below Quebec.

Q — Did you ever explore the Country lying between the Parish of *Mitis* on the St. Lawrence, and the head of the *Baie* of *Chalcur*, and if so at what time and upon what occasion?

A.—I had this Route explored in the months of December and January of the years 1821 and 1822 as one of the Commiffioners for the Internal Communications of the Inferior Diffrict of Gaspé, for the express purpole of ascertaining a Route of Communication between the Parish of Little *Mitis*, fituate about fixty-four leagues below Quebec on the South shore of the St. Lawrence, and the head of the Bay of *Chalcurs*, as was contemplated by a Grant of £1000 from the Legislature of this Province, to open a Road between these two points, a diffance of about one hundred miles.

Q.—State particularly the Expense of the faid exploring, the number of men, & the time employed & generally the circumstances and manner of it, and the practical results to which you came ?

A.—As one of the Commiffioners for the Internal Communications of the Inferior Diftrict of Caspé in December 1821, I fitted out a well chofen party of four white men and two Indians, who were employed in exploring the before mentioned Tract during the period of thirty-fix days, which with the Report of their proceedings; together with a Map and description of the • Tract of Country they explored coft one hundred and fixty-three Pounds, a Copy of which Report and description being voluminous, I herewith fubmit, as alfo the above mentioned Map for further particulars.

Q.—What is the most convenient, effectual, and least Expenfive mode of exploring a New Country, with a view of making a Road through it, giving the details of the number of perfons to be employed, the time that the exploring would take, the circumftances which might florten or lengthen that time, and the Expenses per day ?

A.-This queftion can only be answered as it merits, when the importance, extent and description of the Road is known; fay for

#### d the Poft

untry, lyettlements mouraska. and fubfe-Traveller few miles and the ore of the

ween the e *Baie* of ?

mber and ioners for Jaspé, for ation betir leagues and the Grant of Road betiles. ring, the cumítanu came ? ommuni-1821, I Indians, ed Tract leport of of the . ty-three olumino for fur-

Expenaking a ns to be circumthe Ex-

hen the lay for

a Road of importance every poffible caution and exertion fbould be clofely attended to in laying it out with the utmost care and difinterested prudence, which unfortunately has been too little attended to lately in this Province, if Public Reports speak true. In my opinion the perfon employed in fuch duty should be well paid & of unexceptionable and difinterested character, who acting on the latter principle might fave a great deal although well paid .- For a Road of importance, nine or ten men would be neceffary, fay three Surveyors at 15s. each per day, one of whom to proceed on the direct line through the tract of Country where the Road is contemplated to run, the two others cruifing in a half circular direction on each fide of the ftraight line propoled, to meet every one, two or three days the Surveyor on the ftraight line as circumstances may require, and there compare and form their obfervations. The Surveyor who proceeds on the straight line should be accompanied by three trufty men to blaze the Trees on the track he purfues, in fuch way that his Route may be eafily found by those who may follow him; the two other Surveyors cruifing as above should each be accompanied by one man, and two men may be required to transport provisions &c. on the straight line, these men accompanying the Surveyors may be employed at 3s. per day, or probably less and the party may be expected to proceed fo as to carry the ftraight line at the rate of about three miles per day, making allowance for usual tracts of rough Country and bad weather, and at the Expense of about £3 6 0 besides the usual Rations fay 2s. per day, for each man will bring the total coft of Survey about 29s. per mile.

#### REPORT referred to in the foregoing Examination.

REMARKS respecting the District of Gaspé relative to a Communication from the Bay of Chaleurs to the River Saint Lawrence.

Having in 1819 visited the District of Gaspé in the capacity of Surveyor to the Commission for settling the Land Claims of the Inhabitants of that District, it enables me now to offer a few general observations as respects its local situation and its relative advantages.

Gaspé may be esteemed among the nost eligible situations for commerce in British America, from its numerous Harbours, wherein Vessels of any burden can lie in perfect security; two in particular deserve to be mentioned, the south-west arm of Gaspé Bay and the Bay of Ristigouche, which afford good Anchorage and au easy resort for vessels during the most violent tempetts, which prevail in the Gulph at certain seasons of the year, and that District, from its peculiar situation as a peninsula

C 2

being bounded by the County of Cornwallis and the River St. Lawrence on the north, the Gulph of St. Lawrence on the east, the Bay of Chaleur and the River *Ristigouche* or the Province of New Brunswick on the south, and the District of Quebec on the west, which is either by a line due north from the north-west angle of New-Brunswick, formed by the intersection of the Boundary Line between the United States and His Britannic Majesty's Territories, to the southern limits of the County of Cornwallis, or occupying the whole space of country parallel to the said county to the Madawaska River, is rendered susceptible from the intrinsic worth of its soil, the natural wealth derived from its abundant and valuable Timber and its extensive Fisheries, of becoming at no very distant period, by due regard to the effectual means of ameliorating the state of the country, and stimulating the rising population to agricultural pursuits, a District not inferior to any in Canada.

n tl

a

in

E

w

al

or

to

L

th

R

un

co

th

fro

val

М

Ri

fac

of

cat

wh

tol

COU

a I

Ca

sed

mat

cur

intr

wh

an i

hun

sepa

whi

the

fron

valu

Its :

are

its g

1

The land in general, which is of an excellent quality, abounds with a variety of Timber, as Maple, Beech, Birch, Spruce, &c. &c. and almost inexhaustible Pineries, which together with the Cod and Salmon Fisheries form the staple commodities for exportation. The whole District is remarkably well watered with numerous Streams which take their rise in the mountains that bound the River St. Lawrence, and then flowing in various directions to the Bay of Chaleurs, the Gulph and River St. Lawrence abounding with various kinds of Fish, and mostly all traversing tracts of land clothed with immense Pineries. But notwithstanding those real advantages in the richness of its soil, &c. the District of Gaspé compared with its neighbouring Province, on the opposite side of the Bay of Chaleur, is obviously backward as respects Agriculture, an object which ultimately forms the permanent wealth of a country when its other resources are exhausted. This tardiness may in some measure be attributed to the extensive Fisheries and Lumber Trade, which form the chief occupation of its Inhabitants, who in the anticipation of wages are loath to apply themselves to tilling a few acres of ground, that might when wearied of the Axe and Line afford them a peaceable retreat. Thus a valuable tract of country is left in almost a state of native barrenness, bereaved of its wealth by benefiting some individuals, without its reaping an adequate return.

But I suspect another cause which has sensibly conspired unfavourably to agriculture, besides the uncasiness which must have prevailed in. the minds of the Inhabitants respecting their Land Claims; and that is, the deficiency under which it actually labors of efficient Roads between the several parts of the District, and one main Road to the Capital. Nothing can militate more against the progressive improvement or settlement of any new country, as well as operate against an object so desirable as agriculture, than this defect, whilst on the other hand no greater and more effectual stimulus can be given to industry, than the opening of a new Road, so gratifying to Settlers, being enabled by these means of lending or receiving assistance, or communicating with their more distant neighbours. awrence Chaleur on the by a line ad by the and His oounty of the said the intrint and vav distant he state icultural

s with a and al-Salmon ole Diske their and them and Riostly all otwith-&c. the on the respects ealth of ardiness Lumber who in a few e afford s left in nefiting

avouraailed in . that is, etween Capital. settleso degreatpening means ore disThe District of Gaspé thus destitute of so important a land commumication with Quebec, a water communication is generally practised, thereby exposed to the many casualties attendant upon a sea voyage, and a dangerous and iron bound shore, along which on leaving Gaspé Bay, in case of great stress of weather it is almost impossible to find a safe Harbor, if we except *Cape Chat*, which however must be approached with the greatest precaution, or be exposed to imminent danger. There is also an inland communication up the River Ristigouche to a small Portage on the River Wagansis, which strikes the Grand River, down the same to the Madawaska settlement on the River St. John, thence proceeds to Lake Temiscouata, and along the Portage Road, about thirteen leagues through a mountainous and barren Country to the St. Lawrence at River des Caps.

On examining the most correct Maps of that part of the Country, under consideration, it will be found that an easy and praticable Route could be established, and the shortest to the River St. Lawrence, along the River and Lake *Matapedia* to the head thereof, whence a Portage from twenty to twenty one miles in length, which lies through a cultivated country, leads to the River St. Lawrence a few miles below Mr. Macnider's Establishment in his Seigniory of Mitis, whence the Road to *Rimouski* lies along the beach, yet praticable for wheel carriages, much facilitated by the points of land having been cut across at the expence of that Individual.

The Commissioners having agreed upon returning by that communication to Quebec, it afforded me the means of making some Remarks which may, combined to other useful information, contribute to give a tolerably correct idea of the facility with which such an important object could be carried into effect, as connecting under various considerations a District which has almost apparently formed a portion not of Lower Canada, but of the Sister Province of New Brunswick. As I progressed in Canoe, I noted the course of the Rivers by compass, and estimated the distance by our rate of going, taking into balance the strong currents and rapids, which frequently rendered the reckonning of an intricate nature, from which I have been enabled to deduce the Plan to which these remarks are annexed, I also derived much information from an intelligent Indian who had repeatedly traversed the Country in his hunting rambles for the Beaver, the Martin and the Otter.

The River Matopédia rises in a spacions Lake at the highlands which separate the waters running into the River St. Lawrence from those which run towards the Sea, the same chain of Mountains now claimed by the United States as the northern boundary of the District of Maine, from whence it traverses in a général S. S. E.  $\frac{1}{2}$  E. course through a valuable Country, till it disembogues itself in to the River Ristigcuche.— Its Navigation is free to the Lakes, if we except a few bad rapids which are however no impediment in the Spring and Fall Seasons, when from its great depth of Water it is capable of bearing down small Vessels of

C 3

ten to twenty Tons with the greatest safety and facility.—This handsome River in its numerous and extensive branches, waters and enriches a large tract of excellent Country which are principally the *Piscaminean*, the *Casimiquagan*, the Casupscull and the Humquin Rivers.

Pi

ag

ex

qu

the

ho

sor

pre

sist

do

Ri

exc

dua

of

Ri

**con** 

teri

rob

try.

and

whe

Lal

ing

scer

nati

sent

moi

to b

to a

ábo

twe

a mi

as tl

aboi

mor

man

timb

one

may

of a

is he

of a

view

vers

C

1

From the Mission or Indian Village, the River Ristigouche is much interrupted by Shoals during the dry Season of the year to Mr. Adams's, a neat establishment and the last Settlement in the District .---The River forms between those two points a deep Bay, along which are settled from six to eight families much on the same system as that of our Canadian Farmers. At Mr. Adams' the Rivers is divided into numerous Channels by Islands, some of which are one to three miles long, the southern Channel is however the most navigable at all Seasons .----On the New Brunswick side flourishing Settlements are to be seen, which with the small Church of the Mission in the distant perspective, and the prominent Mountains to the South East, combine to enhance the beauty of the Landscape. Progressing upwards in a West and by South course from Mr. Adam's betwixt several Islands, which contract the Channel about the distance of one mile and a quarter, the River is interrupted by a considerable rapid, which is however easily surmounted by the surprising skill of the Indian in the management of his Canoe, so peculiar to the tribe which inhabit this part of the Country. At this place, on the South Shore, there is a good road that runs along the Bay of Ristigouche, on which are settled upon lots of two hundred acres each about forty families.

The land which assumes a highland appearance, descends in a gentle slope to the River and is thus rendered more practicable for a road, and eligible for settlers .- From this place the River takes a western course to the mouth of the Matapedia, interspersed with several small Islandsits banks are clothed with mixed Timber, amongst which however quantities of Pine may be clearly distinguished .- From the mouth of the Matapedia to a small Creek on the East side, the land rises gradually into steep and lofty Mountains; about a mile and a half above this Creek at a sudden bend the range of hills, which commence at Mr. Adam's running from thence in a North East Course, bear a prominent appearance, the principal Mountain called Pectianook rising from the River to a height of about three hundred feet-The western shore also bears a bold aspect which here gives to the waters an apparent tinge of obscurity .- This mountainous appearance however, is not so prevalent on the Eastern Shore as we approach the Piscamineau, a River on which is built a Saw Mill appertaining to Messieurs Chamberlain and Rice, it affords immense quantities of Pine, which can be floated down to the Mills with facility for many miles in the interior of the Country .- From this River on both sides of the Matapedia, the land, with little exception although Mountainous, is fit for Agriculture to the River Cassimaguagan, which discharges itself on the Eastern side, affording at its entrance a favorabble Site for a Mill and excellent situation for Settlers It is I am informed navigable for many miles and abounds with valuable

I hand. iches a minean,

is much Mr. A. trict.--ich are that of nto nues long, 50118.--e seen, bective. nhance ind by ontract liver is ounted noe, so At this ong the d acres

gentle d, and course andsowever of the adually ve this Mr. Aminent om the ore also inge of evalent which ice, it to the -From excep-Cassiat its ettlers luable

Pineries, about two miles above this river as well as two miles above this again are two handsome and navigable streams which also are lined with extensive Pineries .- The Banks of the main River, from the Cassimaguagan upwards rise boldly, timbered with Maple, Birch and Pine, the River is frequently interrupted by rapids and strong Currents, which however do not obstruct the Navigation .- The Islands are numerous, some of which are of handsome extent. The soil in general from the prevalent quality of the timber is of a dark yellow loam, sometimes consisting of a subordinate bed or stratum of Clay which seems only to predominate in the Valleys and Intervals .- From this latter stream to the River Casupscull the general surface of the land seems to present also excellent spots for cultivation, as the land commonly descends by gradual Swells to the banks which are clothed with almost all the varieties of Timber peculiar to the growth of that part of the Country. The River Casupicull is the largest which empties itself into the Matapedia, coming from about a North East direction to its discharge on the Eastern side ; it ie, I am informed, navigable for fifty or sixty miles, as corroborated by a Report of an exploring Survey of that part of the Country. From thence the land is level, in some parts it appears to be swampy and low intervals until approaching the Lake called Obstchquosquam, where it rises in gentle slopes to the mountains. On entering upon the Lake, the eye is much relieved from the sameness existing when proceeding on the River, by the expansive sheet of water; the surrounding scenery delights at once the beholder from that symmetry in the works of nature which here seem to be providently bestowed. The land presents every appearance fit for cultivation, besides the abundance of Salmon, Trout, Pike, Eels and White Fish of a large description, which is to be found in the Lake. It is about three miles in length by one half, to a mile in breadth, and contains a great depth of water. From thence about one mile, there is a handsome stream on the western side about twenty yards wide, which is said also to be navigable ; thence about half a mile the River is interrupted by a great Rapid bearing the same name

as the last mentioned River. The Matapedia, from the Lake to the chain of the Obswantel Lakes, about four miles, is constantly winding in a very irregular manner, and is more frequently impeded by Rapids ; this chain of small Lakes affords many delightful seats for cultivation, from the excellence of the soil and timber, and the advantages of the Lakes, some of which are one mile by one half in breadth.

On leaving these small Lakes we enter upon Lake Matapedia, which may be estimated from fifteen to sixteen miles in length, and not upwards of a league in its greatest breadth. A charming combination of scenery is here afforded, the face of the country is elevated and bold, composed of a succession of hills rising from the waters and terminating to the view by distant ridges to the northward ; the centre of the Lake is diversified by a cluster of Islands, which, with the extensive surface of

C 4

waters, the projecting points of the Lake, and the grandeur of the surrounding scenery, attracts the attention of the traveller. The land on either side of the Lake consists of Pine, Birch, Beech, Maple and a variety of other Trees. The Western shore would appear somewhat more level as the mountains recede from the Lake in about a south-west course. Besides the cluster of Islands, there are three or four other Islands mostly dispersed along the eastern shore. There are on that side of the Lake a few small streams, one in particular called *Wagansir*, which communicates by portage with some branches of River Matane. On the Western shore there are also one or two streams which water the interior of the country.

This Lake, with a league in depth around it, was granted under the Feudal system in May 1694, to Nicolas Joseph Damour, and now appertaining to \_\_\_\_\_\_ Grant, Esquire and others :- It is a valuable tract of country, and would doubtless become by due encouragement to Settlers a flourishing part of Canada, as the Lake with other advantages, possesses abundance of Salmon, Trout and White Fish.

On the whole, I have remarked, it is navigable for Rafts of all kinds of Timber, with which the banks of this noble River are in various parts thickly covered. The Rapids in some places of the Kiver, although of magnitude, will cause no injury or impediment ro Rafts going down to the Ristigouche, while Canoes can ply during upwards of seven months between the Portage and the Indian Village. The country is in the greatest part wild and barren, the soil and timber are however of the best quality. The scenes which present themselves along the shore of the Matapedia, are in some places of a romantic description, and in others so beautifully picturesque, that they cannot fail to interest the spectator. It is in many places diversified with numerous Islands and handsome windings, sometimes its waters are contracted between stupendous mountains, at others they are expanded to a great extent between a fine open country.

The portage which communicates from the head of the Lake to the River St. Lawrence, is traversed by one or two prominent ridges of Mountains; the one near to the Lake called *Les Montagnes de Notre Dame*, commands a view of the whole Country to the Southward which appears to extend tolerably level for many miles.—The other is situate about half way across the Portage between the Rivers *Tuctigoo* and *Tuctigooshiche*, and the last highlands and the most remarkable are those which bound the St. Lawrence. The land throughout the Portage is commonly good for cultivation, with the exception of a few spots of Swamp and a few steep Mountains, which however could be easily obviated by making a circuit of the Mountains or causewaying the swampy portions. In particular as regards the Portage, which is at présent merely an irregular Indian Path, I would refer to Mr. Mann from whom the principal information can be derived, as well as the cotroborative report of the explorers who traced the Country from the Mission to the River St. L

re

ro

wl

lie

tal

ap be

fax

WO

Tei

to

Br

rap

ver

me

ob

be

wh

hal

teri

sup

still

M

low the

wet

Bay

the

has

land

clas

whi

mui calc

Cha

Gas

selv

sion

cilit

and

and

ç

I

and on and a vaat more course. 5 mostof the ch com-Ou the ae inte-

der the low apvaluable nent to ntages,

l kinds various ver, als going f seven intry is ever of e short and in est the ds and tupenween a

to the lges of *Notre* which situate d *Tuc*those s comwamp ted by rtions. n irrencipal of the er St. Lawrence, which, from its coincidence with my Notes, can doubtless be relied upon.

It will be perceived what would be the probable advantages of the road of communication along a navigable river, and through a Country wherein the surplus population of Lower-Canada, and the many families which annually emigrate from the Mother Country could be comfortably settled, besides the Expences necessary to be incurred (if justly applied) would be esteemed trivial, in comparison to the convenience to be derived by a new course of conveying the Mails from Quebec to Halifax, which from the facility of the Navigation afforded by the Matapedia would gain upon the present course of conveyance by the Portage of Temiscouata, thence down the river St. John, which runs nearly parallel to and a few miles from the line between the United States and New Brunswick Territories, where the American Settlements are advancing by rapid strides on the several branches of the Penobscot, and indeed on that very boundary Line .- In the event of differences between these Governments our mails must be exposed to danger, whilst a route which would obviate those apprehensions in benefitting the District of Gaspé, might be practised, first from Quebec to Mitis, thence across the Portage, wherein might be settled at Tuctigoo and Tuctigobschiche (which is about half way) a few families, to the head of Lake Matapedia along the Eastern side thereof, which seems to be more suitable for a Road, to the Casupscull, where again some families might be also settled, and proceeding still along the Eastern side across Cassimaquagan to the entrance of the Matapedia, thence along the Ristigouche, either crossing above or below the rapids, to the road on the New Brunswick side, or continue along the north side of the Ristigouche as far as Mr. Mann's Establishment, were an easy passage can be procured across to the opposite side of the Bay, thence proceed on a very good road to Nipisjiguet, where it strikes off towards Miramichi River, and meets the road to Halifax.

I would finally observe, that these Notes have chiefly been taken on the spot, besides information I have since acquired from Mr. Mann, who has repeatedly travelled the Country at different Seasons by the two inland communications, *Temiscouata*, and *Matapedia*, which here I have classed together to be annexed to the Plan of my exploring Survey, which may give an idea of this portion of Country and desirable communication; a road, abstract to the place under consideration, of incalculable advantage, in facilitating the intercourse between the Bay of *Chaleurs* and the higher Districts. Through it the whole Country from Gaspé Bay to *Ristigouche*, and from all the waters which empty themselves into the *Matapedia*, upon which Townships of the usuai dimensions could be laid out, would find an easy communication. The facility which it would afford to all commercial and military operations, and also as regards the Mail conveyance cannot be too highly estimated, and may from the interests to which it relates merit attention.

.

(Signed) JOSEPH BOUCHETTE, Junr. Quebec, 16th Decr. 1822. D. P. S. Mr. Wm. Hall of the City of Quebec, appeared, and made answer to the following question.

Q —What in your opinion are the Causes, which have prevented the the Roads from being made in the Townships, and what are the disadvantages under which grantees and actual Settlers labour ?

A. The Causes why Roads are not made, under the act of the last Session of the Provincial Parliament, "for making Roads through the grant-"ed Lands in the Townships," and the many grievances that Individuals labour under, can be proved without any difficulty.

The provincial Legislature ought to prevent foreigners from coming into the Country and taking possession of the uncultivated Lauds against the will of the owners.—These people settle on those Lands, cut down the best timber, erect small Log houses and clear perhaps a few acres this they call improvement—but in the course of a few years the most valuable timber is destroyed and the Land is worth less than it was in a state of nature, and if the owner wishes to dispose of this Land or even to settle a friend or a relation on it, he is deprived of his own property, unless he begins an expensive Law suit with the settlers of this kind, who are here called Squatters, which the great distance from Courts of Justice renders almost impracticable. Even should the owner succeed in expelling these people, in that case before leaving it they burn and destroy the Buildings, and the property is then worth less perhaps than the Costs of suit.

These Squatters after leaving the Land, immediately commence depredations on another Spot.—They are mostly people from the United States, and in the event of a war with that Country would all quit these Lands; they are therefore bad subjects and not to be relied upon, notwithstanding which they receive the same protection from our Laws during their residence in this Country as good subjects receive.

Any Legislative measures which could be adopted to prevent these encroachments in future, or to dislodge the Squatter with less Expence, would encrease the value of Lands in this Country, and enable better and fitter men to establish themselves thereon—These Squatters are chiefly of that description of people who abandon their Country, being Vagrants, through dread of the State Prison.

I shall now proceed to particular Roads.

Craig's Road.—In 1805, I paid out of my own pocket £130, to assist in opening that Road—the first opening of this Road was made by subscription—Sir J. H. Craig then made a further opening as far as River St. Francis—afterwards the Commissioners for internal Communications for the District of Three Rivers, spent a considerable Sum of Money on this Road and opened it as far as the back part of Shipton. The Commissioners for internal Communications for the County of Dorchester made this Road to the District Line of Three-Rivers on two points, got the same verbalizé by the Grand-Voyer, and requested Commissioners for the District of Three-Rivers, to meet that Road on I

Ç

as f

soil

rice

Cul

£ 28 V fron am vant gra: catt proc on t app Ç bute A Rive then QA trary lude who cons of it the o thro the a duri Rese oblig own by I ment pital close of th

Q

А

the s

#### nswer to

ited the e disad-

last Sese grant-Indivi-

coming against it down acreshe most was in a or even operty, s kind, ourts of succeed and dehan the

depre-United it these n, notws du-

it these spence, ter and chiefly being

, to asade by far as ommu-Sum of lipton. f Dorn two uested oad on

2

one or both points, so that the people of the Eastern Townships might have a direct Communication with Quebec.

Mr. Ruggles Wright, appeared before your Committe e and answered as follows :

Q. Have you had any and what means of knowing the quality of the soil and the climate of the tract of country lying between the St. Maurice and the Ottawa ? and if so is the said Country susceptible of being cultivated'?

A. I have travelled over part of the lands in question, and have found as well from my own personal experience as by information obtained from the Indians, that there exists a very great similiarity throughout : I am of opinion that these lands are susceptible of being cultivated to advantage in a variety of ways, and are highly to be recommended for grazing .- The ridges capable of affording the richest feed for horned cattle, sheep, &c. and the vallies being composed of rich soils would be productive of hay, wheat, pease and oats in great abundance, the climate on the St. Maurice is similar to that of Quebec, and is more favourable exapproaching the Ottawa River, being nearly a south-west course.

Q. In what manner have the Crown and Clergy Reserves been distributed throughout the Townships ?

A. The Crown and Clergy Reserves on the north side of the Ottawa River have been distributed generally by commencing with a Reserve, then three lots for settlers and so on, throughout the whole Township.

Q. What are the advantages and disadvantages of the said distribution ? A. In my opinion there are no advantages whatever, but on the contrary very great disadvantages to the settler in such a distribution (as alluded to in my second answer.)-1st. The Reserves generally remain wholly uncultivated for many years, the wood growing thereon shades a considerable portion of the adjoining cultivated lot, much to the detriment of its settler, and serves as a harbour for beasts of prey destructive to the crop .- 2ndly. No provision whatever being made to obtain roads through the Reserves, except by the labour which can be afforded by the settlers, who have quite enough at home to occupy their attention during our short season, and-3dly. The want of settlers upon these Reserves creates a heavy tax on the industrious settler adjoining, who is obliged to make the whole of the fence along the division lines at his own expense-when the reserves are leased they are commonly occupied by persons without capital who soon become a nuisance to the settlement-and the short term for which the leases are granted prevents capitalists or industrious men from applying for them, fearful that at the close of the lease their improvements may be taxed by an enhancement of the rents.

Q. How could these lands be most advantageously distributed for the settlers in the said Townships ?.

A. By placing the Reserves in a block, vizt :- The Crown Reserves

in the north east corner and the Clergy Reserves in the north west corner of a Township, and in the adjoining Township reserve them so that the Crown and Clergy reserves may remain in separate blocks.

Q. What are the inconveniences to which the settlers in new Townships are most liable—What is the most convenient season of the year for commencing a new settlement, pointing out the conveniences and inconveniences of each particular season in this respect. What is the smallest capital with which an industrious settler with his family may commence a settlement in a new country with any prospect of success ?

A. 1st. The want of a convenient and cheap legal mode of establishing roads and compelling the inhabitants to labour thereon. The Grand-Voyer residing some distance from the Townships which incurs a very heavy expense and great inconvenience to the inhabitants to transport him to the place where the road is required, and from the want of knowledge by the Grand-Voyer and his deputies of the Chart du Pays they frequently trust to the information obtained from some self interested person, whereby roads are established not only without advantage, but which operate to the prejudice of the settlement, and are homologated in consequence of the distance the inhabitants are placed from the Court, which prevents their making any opposition .- 2ndly. The want of small Courts in the Townships .- 3dly. The want of Register Offices which causes a mistrust by the purchaser of lands and of course reduces their value from the uncertainty of titles .- 4thly. The present distribution of the Crown and Clergy Reserves .- 5thly. The season for commencing on new lands must depend upon the capital of the settler ; I would advise a man possessing a small capital to commence about the first of September, as he would then have sufficient time before the winter to build a house, cut the underbrush and small timber on a few acres of land ; during the winter the large timber can be cut and all the brush piled ready to burn in the following spring and enable him to receive grain, potatoes and turnips sufficient to support his family during the ensuing year .- And 6thly. The amount of the capital would much depend upon the capability of a man as to strength and activity, as well as the circumstances of his family whether males or females, young or old, and at what distance from a settlement he would be obliged to transport his effects, provisions, &c.

Q. In the absence of capital in the first instance, by what application of his industry and in what time can he most readily obtain sufficient means to effect a clearing and settlement?

A. I have known Emigrants who were destitute of capital that by labouring a short time for others acquired sufficient provisions to support themselves during a few months and establish themselves comfortably in the course of three or four years, having cleared from twenty to thirty acres of land, and acquired a cow and a yoke of oxen, but all depends upon capability and industry.

Q. Have you had an opportunity of observing the Emigrants from

J ans Q road

mitt

road

A whe the the mad thro per to ef proc  $\mathbf{T}$ dian the aroa Hors ing. it is and Repo migh by p after

Tŀ

whole

th west them socks. Townthe year s and inat is the ily may uccess ? of estab-The 1. incurs a to transwant of du Pays lf intervantage, mologarom the he want ter Offiurse represent ison for settler : out the he winw acres e brush receive ing the ich de-

well as or old, ansport

ication fficient

hat by upport ably in thirty epends

from

Great Britain and Ireland, in what time do they usually acquire a knowledge of the use of the axe, and what are the obstacles which settlements a ttempted to be made by them have encountered and how could they be best surmounted.

A. I have observed many Emigrants from Great Britain and Ireland acquire a perfect knowledge of the axe in five or six months, the greatest difficulty is to acquire a knowledge of the mode of clearing new lands to advantage—it is a difficult art and requires much experience, this on a general scale might be in some measure overcome by settling experienced men promiscuously and from whose examples the Emigrants would soon learn, or otherwise employ a man in each township who has a perfect knowledge of the proper method, to give instructions to settlers, which in a short time would render them expert in the task.

John Neilson, Esquire, a Member of this House made answer to the following Questions.

Q. Have you had any experience in laying out and making roads through wild lands, and if so, will you inform the Committee of what you think the best and cheapest plan for opening roads through such lands?

A. I have had some experience of the kind at Valcartier, where I personally superintended the opening of a road through the woods of nearly three miles in length from St. Ambroise to the River Jacques Cartier; I have also had several other roads made in that quarter; last fall I had a very good Cart Road, through the bush made for 10s per Arpent, or about  $\pm 13$  10s. per mile. If I intended to get a new Road laid out and made, to effect a first settlement at a distance in the proceed in the following manner.

The first step to be taken would be to employ three trusty Indians, or others accustomed to the Woods and Country work, by the day, to explore and mark out the easiest and nearest place for a road, avoiding steep Hills and Morasses, by which a Common Horse and Cart might transport, say five Cwt. without unloading. If the Road is not well laid out by men who know what it is to drive a Horse and loaded Cart in the woods, the labour and Costs will be endless and perhaps altogether lost. On the Report of the Indians or others well qualified as above, the road might be visited and proposals for contracting issued immediately by posting in public places and notifying by *Criée* on a Sunday after Divine Service at the Church door.

The Road should be cut twelve french feet wide, and the whole width cleared off; the ftumps taken out or cut below the level of the road and the black earth, or six inches below the general surface, the high places to be levelled down and the hollows filled up, so that a Common Horse could travel it in the wettest seasons with a Cart loaded with five Cwt. at least without unloading.

Logging, paving with logs, and draining, where necessary, are of course included, the price to be so much per Arpent, advance of one third on furnishing two good securities and commencing the work, one third when completed, and one third on report of approval by experts : the time at which the work will be ready for delivery to be stated : it might be proper perhaps to divide the whole into numbered lots of thirty arpents, each commencing from the opening of the road, receiving proposals for either of the numbers.

The manner in which the road is to be made to be carefully, expressed in the Advertisements, for the price depends upon the manner in which the work is to be done as well as well as the decision of the Experts : unless a legal road is made at once thirty, six french feet wide, and the Trees cut down half an arpent on both sides, it is not necessary to make a first cart road in the woods wider or better than above described, twenty, thirty, forty or even sixty feet wide would not prevent it being encumbered with falling Trees, indeed when the Road is wide they are more apt to fall, and the sun getting in, the brush grows up sooner and snow drifts form in winter. If a cart road is made, immediately after it is done, there ought to be a *Proces Verbal* of it by the Grand Voyer, determining the manner and by whom it is to be made and kept up in future.

Q. What do you conceive to be the most advantageous mode of exploring extensive tracts of wild lands, with a view of ascertaining the practicability of forming thereon new settlements ?

A. New settlements can only be successfully formed where there is a certain degree of facility in communicating with the old—the wants of an agricultural population are so extensive, the means and support that they require from external sources before they can derive them from the soil which they occupy, are so considerable, that no successful agricultutural settlements have ever been made in America without such facility of communication. The ocean and navigable rivers at first afforded this facility, the settlements made on the sea shore or on the banks of navigable rivers having subsequently furnished the external support to the new settlements in the interior, by means of Roads of communication open, ed in the rear of successive settlements. These are only practicable as a means of communication to a certain distance and where natural circumstances are favorable.—For the purpose of forming agricultural settlements it is not necessary then to explore a country to any great distance fro su dia pla

be tai

thi tra ter exi

is s

wit

To C٥ wa tha et ( dia tinc in a at froi try cho ploy Ł be e und exp puts I acqu nada T are a 0 expl 0 ment

settle

and

the gene holin the with-

r, are of ince of ing the port of ready divide nmen-, ither of

refully, on the dethirty ent on woods rty or d with re apt er and diately by the to be

of exing the

ere is a ants of bit that om the ricultuility of this fanavigane new open., ble as a ircumsettlestance from existing settlements or navigable waters. No new settlement can support itself far from the aforementioned aids. To attempt them is a disadvantageous waste of means which ought to be more usefully employed.

It is necessary however to explore a country to a considerable extent beyond the immediate scite of an intended settlement, in order to ascertain whether it possess those prospects of future prosperity, which in no small degree depend on its situation in respect to adjacent tracts of land.

The inhabitants of a small tract of the most fertile soil are never so thriving as those even of an inferior soil, when surrounded by extensive tracts of fertile land, particularly if the roads of communication of the latter to their markets lie thro' the lesser tract.

The general Geographical knowledge of Lower Canada, shewing the existing settlements and the courses of the Rivers towards their mouths, is sufficient to point out where exploring parties ought to be employed with a view to the forming of new settlements. The Surveys of the Townships have given much information, and the Topography of the Country is well known to its inhabitants, although much of it is in the way of being lost. The Indians whose knowledge of this sort exceeds that of any other description of people are disappearing. The Voyageurs et Coureurs de bois, persons formerly employed in trading with the Indians, and who traversed the country in every direction, are nearly extinct. There are, however in every Parish many persons employed in agriculture, who make long excursions into the rear of the settlements at certain periods of the year for the purpose of hunting and fishing, from whom much information might be had of the nature of the Country in different directions, and of great utility for forming a judicious choice of places, where exploring parties might be advantageously employed.

Heavy expenses attending those parties and uscless attempts ought to be carefully avoided.—Where the expenses are permitted to be high, the undertaking becomes a job for senseless and useless persons, and as these expenses must be borne by the public, an outcry is soon raised which puts a stop to almost every useful undertaking of the kind.

I should conceive that a party consisting of one intelligent person, well acquainted with the inhabitants and the soil and climate of Lower-Canada, and able to keep a journal, as manager.

Three Indians who have frequented the tract to be explored and who are active and sober and of good character.

One Canadian farmer who has made excursions into the country to be explored.

One American farmer who has been accustomed to open new settlements—would be sufficient for exploring any tract adjoining the existing settlements in Lower Canada that might be thought worth the trouble and expense, The entire cost, provisions included would be per diem.

L	Manager	-	-	15s.
3	Indians 5s.	•	-	158.
2	Farmers 5s.	-	-	10s.

### 40s. per diem.

One month would be sufficient for exploring any tract that it would be desiral to explore at present with a view of opening new settlements, which would give an entire expense to the public of about sixty pounds.

The manager ought to be able to ascertain pretty correctly the latitude and longitude of the places where he may happen to be—He ought to keep a journal in which he should insert daily his course and distance with his observations.

1. On the weather and temperature.

2. On the timber and other productions of the soil.

S. On the face of the country, including of course whether level or broken or gullied, streams, swamps, mountains, extending at least by his own observations the daily excertions of his men to a breadth of several leagues, by daily view (if practicable) from the tops of trees and in high situations a distance of a great many leagues, particularly noticing the sorts of timber on the views beyond the excursions of his assistants.

4. On the nature of the soil, mentioning particularly the nature of the ledges of stone or rock which may be discovered. The stones brought down by the rivers and the nature of the substrata along their banks.

5. On the most advantageous route for a road, which ought as much as practicable make his own tract.

This tract he ought to lay down on a plan or sketch of the face of the Country, shewing every day's march with the distances, the direction and apparent course of all streams he may have crossed, their breadth, current and the character of their waters, and the composition of the soil through which they pass. It would not be amiss for him to blaze or mark on the trees his general course.

A great many other things necessary to be done occasionally will strike any experienced and intelligent manager who may be employed.

From my present information the parts of the country in which exploring parties might be advantageously employed are as follows--viz :

## ON THE NORTH SHORE

1. A Party, by water, to explore the Coast and mouths of the principal rivers falling into the St. Lawrence from the Province line to the Saguenay.

2. The Saguenay from where the Mountains or highlands begin to recede from the River, including Lake St. John and the country about the mouths of the Rivers falling into that lake, ascending the most navigable of them to the second fall or series of rapids, so as to get a near view of the mountains of primitive formation. th ver

6 Ch 7 by 8 Fra Ç the trod A kno Ί of 1 tion that  $\mathbf{T}$ ting on t by tl T thefe ciety Ŵ recor to be they peop noife Tł

Gove Mont

temp

were

ducen

Th

would be tlements, pounds. e latitude ought to distance

level or ist by his of several s and in noticing sistants. nature of he stones ong their

as much

ce of the direction breadth, of the soil blaze or

ally will ployed. hich ex-

the prinie to the

gin to rebout the avigable r view of 3. From the Jacques Cartier by the foot of the mountains to the St. Maurice.

4. From the River du Loup by the foot of the mountains to the River Lachigan.

5. From the head of the River L'achigan to the Ottawa.

### ON THE SOUTH SHORE.

6. A Party by water as on the north shore from Mitis to Gaspé, and Chaleurs Bay and by the Ristigouche to the St. Lawrence.

7. By the Etchemin to the St. John as far as the great Falls and back by the River St. Francis.

8. From the Plateau below the Richelieu to the settlements on St. Francis in the direction of Sherbrooke.

Q. What in your opinion are the causes which have prevented the success of the different attempts which have been made to introduce the culture of Hemp in Canada ?

A. Only two or three attempts have been made within my knowledge.

The first—Between the Peace of 1783, and the French War of 1793; it consisted chiefly in written and printed recommendations to the farmers by an Agricultural Society which exifted in that time in Lower-Can da.

The Second—Was an attempt by the Government at home, acting with the Colonial Government here to introduce the Culture on the South fhore of the St. Lawrence, by a perfon employed by them.

The Third—Was a fimilar attempt near Montreal. Befides thefe attempts there have been the premiums offered by the Society for the promotion of Arts.

With refpect to the first the Canadians are rather fuspicious of recommendations to make attempts which in the end are promifed to be very profitable to those that make them—They fay that they have generally observed that where profit is to be had, people generally fet to work to obtain it we dout making much noise about it, and particularly without recommending it to others.

The Widow or family of Mr. Campbell, who was feur out by Government for the Diftrict of Three-Rivers, and Mr. Greee of Montreal, could best explain the caufes of the failure of the attempts made by them. They both I believe complained that they were not fufficiently affifted.

The premiums offered by the Society of Arts may form an inducement to fome large Proprietors of land, but they can have little influence upon the mass of laboring Proprietors, who Cultivate their own Lands and depend upon the produce for fubliftence.

42

Hemp grows well in Canada and the rind has proved to be of very good quality. It is a fit firft Crop for all newly cleared lands of good quality. Thefe generally, are too rich for a Grain Crop till they have been reduced by a root Crop, which is hardly ever wanted to the extent of the whole of the new clearings— Hemp alfo anfwers well on all old lands richly manured, and brought into a State of Garden Culture. The Expense and the quantity of manure for any great extent of it, would be great and hinder other Culture which is confidered to be indispensible.

From 1793 to 1816. The price of Wheat in Canada was so high as to leave no inducement to try any other Article of Culture, particularly one which is not an Article of food and for which there was no certain and ready demand.

Wheat which forms the Chief Article of food in the Country requires to be fown in quantity fufficient in the event of a bad year, ftill to enfure a fufficiency of food. All the labour that can be spared is generally and may be fafely laid out on its Culture. If the feafon prove favorable the furplus finds a fale at the farmers' own door. Hemp does not offer the fame advantages. It might be Cultivated in fmall patches about the Houfes; but what is to be done with it after it is Cultivated-It may be known how it is to be fown to produce the best rind - When the two forts are be pulled, how prepared; yet what is to be done with it ? Carry it to the Town ? Who will buy it ? What price ? Take it to the Naval Yard at Kingston in Upper-Canada or look out for an Agent ? Carry it round the Shops to look for a purchafer and not one to be found ; who knows the Article or thinks it worth buying ? Yet under these circumstances it is fometimes thought wonderful that the Canadian farmers do not Cultivate Hemp! The only wonder is that there should be any person who can expect, that under such circumftances they will attempt to Cultivate it.

To give them a fair trial, samples of Hemp dreffed as it is required, with the price per pound, ought to be fent to every Marchand in the Country :- Let him flew the Article and offer the price in ready money; if it is a remunerating price, the article will certainly be produced in abundance. Short printed directions might alfo be placed with the Marchand; but they muft be very short and sure, otherwife better have none, but merely fay to be Cultivated the fame as flax but only thinner and prepared in the fame way, to be produced like the fample.

I have been told that in Ruffia the whole of the Hemp is grown in finall patches near the Houfes. br

gra

I v

fix

try

vin

exp

bir

I tł

the

taw

exp

bor

pari

the

that

retu

as re

Rive

term

Gran

fucce

miles

bord

not c

great

fels.

TI

I

ho Cultibliftence. ed to be y cleared : a Grain 1 is hardearingsred, and and the great and ible. la was so Culture, or which

untry rebad year, be fpared he feafon wn door. ultivated e with it fown to how pre-Town ? Yard at Carry it e found ; t under that the onder is ler fuch

it is reo every nd offer e article irections be very ay to be d in the

s grown

I do not know in what state it is received from the peafantry, the famples given here ought to be in the fame ftate if practicable.

# SKETCH OF THE FIRST SETTLEMENT ON THE OTTAWA OR GRAND RIVER.

The Committee having requested from P. WRIGHT, Esquire, a particular account of the Settlement by him effected in the Township of Hull, and any observations which he might think material upon the fubject of new Settlements, the following paper was delivered in by him.

My Parents were of the County of Kent, England, and were brought up to the Farming and Grazing business. They Emigrated to the Province of Maffachuletts, in New-England, where I was born in the year 1760, and there I lived until I was thirtyfix years of age in the occupation of Farming and Grazing.

In 1796 I came to Montreal, in Canada, to explore the Country, being determined to change my refidence into Canada having a large family to provide for; after fpending fome time in exploring the Country, I returned to Woburn the place of my birth, and in 1797, I came again to Canada and visited Quebec. I then viewed the Country on both fides of the Saint-Lawrence, the whole of the diftance from Quebec until I arrived at the Ottawa or Grand River, in the Township of Hull, taking time to explore and examine the Country, but more particularly the parts bordering upon both fides of the Ottawa or Grand River; I alfo particularly examined the faid River as respects Navigating it, with the advantages and difadvantages attending a new Settlement in that Country : after fpending fome time in the above purfuit, I returned home to Woburn.

In the year 1798, I came again to obtain further information as regards the local fituation of the Lands on the Ottawa or Grand River ; which having done, I returned to Maffachufetts with a determination to commence a Settlement upon the faid Ottawa or Grand River. I endeavoured to hire fome Axemen but could not fucceed in confequence of the great diftance, having to go eighty miles beyond any Settlements, as was the fituation of the Country bordering on the Ottawa or Grand River at that time.

This part of the Country has immense resources in fine Timber, not only Merchantable but for making Afhes, fufficient to furnish great fupplies for any foreign Market, even to Load 1000 Vesfels. This part of the Country was unknown or unthought of

by the Inhabitants of Montreal, except the North Weft Company whofe intereft appeared to be to keep the faid Country in the then unhabited ftate, and confequently not feeling a defire to recommend a Settlement in this part of Canada; however, not wifhing to give up my intentions of Eftablifhing a Settlement, I hired two respectable Men in Maffachufetts, for the purpofe of goirg with me to the Ottawa or Grand River, and after having viewed the Country we returned home, and they made a Report to the Public nearly as follows :--

ſ

C

C

n

S

n

tl

tl

a

C

r

tł

tl

tł

e

fl

01

p

w

fo

an

fo

ou

th

un

les

qu

pa

th

ice

an

of

That they had ascended the Ottawa or Grand River one hundred and twenty miles from Montreal; the first forty-five miles they found fome Settlers who appeared rather inactive as far as related to their farms, but little done, to what apparently might be done, towards making themfelves independent Farmers. We however ascended the Ottawa or Grand River up the Rapids fixteen miles farther, to the head of the Long Sault, continuing our courfe fixty four miles farther up the river; from the head of the Long Sault to Hull the River is remarkably fmooth and the water ftill and fufficiently deep to float a Sloop of War: at the last mentioned place we proposed to explore the Township back of the River ; accordingly we spent twenty days, fay from the 1st to the 20th October 1799. I fhould think that we climbed to the top of one hundred or more trees to view the fituation of the Country, which we accomplished in the following manner, we cut finaller trees in fuch a manner as to fall slanting and lodge in the branches of those large ones, which we ascended until we arrived at the top, by this means we were enabled to view the Country, and alfo the timber, and by the timber we were enabled to judge of the nature of the foil which we found to answer our expectations; and after having examined well the local fituation of the Township of Hull, we descended the River and arrived after much fatigue at Montreal, where we gave a general description of our discoveries and returned home to Maffachufetts, where after a Report was made public about the fituation of this part of the Country, I was enabled to obtain and hire as many men as I wanted, in order to commence the new Settlement.

I immediately hired about twenty-five Men and brought them with my Mill Irons, Axes, Scythes, Hoes and all other kinds of Tools I thought moft ufeful and neceffary, including fourteen Horfes and eight Oxen, feven Sleighs and five Families, together with a number of Barrels of clear Pork, defitiute of bone, of my own raifing, all of which left Woburn on the fecond of February 1800, and arrived in Montreal on the tenth, and after a fhort be then recomwishing I hired f going viewed rt to the

undred les they related e done, lowever n miles fe fixty ig Sault ill and ntioned River ; 1e 20th top of ountry, fmaller ranches he top, alfo the the nas; and fhip of tigue at overies: ort was ntry, I n order

t them inds of ourteen ogether of my Sebruaa fhort

ftay in Montreal we proceeded on our route for the Township of Hull, making generally amongst the old Settlements about fifteen miles, per day for the first three days owing to our Horses and Oxen travelling abreaft, and our Sleighs being wider than what is ufual in this Country ; under these difficulties we travelled the three first days, stopping with the habitans those three nights until we got to the foot of the Long Sault, which was to the end of any travelled road in that direction in Lower-Canada, being then eighty miles from our deftination, and no road, we found that it was impossible to proceed in confequence of the depth of fnow, and were therefore obliged to make a ftand and fet one part of our men to alter our teams to as to go fingly, and the other part of the men to proceed forward to cut the road, after making the neceffary preparations we proceeded on for the head of the Long Sault, observing before night come on to fix upon some spot near water to encamp for the night, particularly obferving that there was no dry trees to fall upon us or our cattle, and if there was to cut them down. Then we cleared away the fnow and cut down trees for fire for the whole night, the Women and Children fleeping in covered Sleighs and the Men with blankets round the fire, and the Cattle made fast to the standing trees; in this fituation about thirty of us spent the night, and I must fay that I never faw men more cheerful and happy in my life, than they feemed to be, having no landlord to call upon us for our expenses, nor to complain of our extravagance, nor no dirty floors to fleep upon, but the fweet ground which belonged to our ancient Sovereign, observing to take our refreshment and prepare sufficient for the day, so as to lose no time on our journey when day light appeared, always observing to keep our Axemen forward cutting the road and our foraging Team next the Axemen, and the Families in the rear, and in this way we proceeded on for three or four days, observing to look out for a good place for our Camp, until we arrived at the head of the Long Sault. From that place we travelled the whole of the diftance upon the ice untill we came to the intended fpot which is about fixty-five mi-My guide that I had taken up with me the fall before ; was les. quite unacquainted with the ice and likewife the whole of our party, as not one of us had ever travelled up this ice before, our three former journies had been by water. We travelled up the ice very flow, as we were very much intimidated for fear of lofing any of our Cattle, keeping our Axemen forward trying every rod of ice. The ice being covered with fnow about one foot thick,

D 3

fo that it was impossible to know whether the ice was good without founding it with the axe.

I cannot pass over this account without giving the particulars of a Savage, fo called, from whom I received the greatest humanity it is possible to express. On our journey up the River on the first day we met a Savage and his Wife drawing a Child upon a little bark fleigh ; they looked at us with aftonifhment, at feeing in our habit, manner and cuftom, and more especially at our cattle, they viewed us as if we had come from fome diftant part or from the Clouds, they were io aftonished walking round our teams as we were then halted, and trying to make discourfe with us concerning the ice ; but not a word could we understand from him. We observed him point to the wood as if giving directions to his Squaw to go into the Woods and make herfelf comfortable ; fhe immediately left him and went off into the woods, and he immediately proceeded to the head of our company without the promife of fee or reward, with his fmall axe trying the ice every ftep we went, as if he had been the proper guide or owner of the property. We paffed on until we found night coming on, and the Banks of the River being fo high, fay about twenty feet, that it was found impoffible to ascend them with our fleight, we then left our fleighs upon the ice and ascended the Banks of the River and cleared away the fnow, cut down large trees as ufual to make a fire, carefully observing that no stooping or dead trees could fall upon us; and after cooking our fupper and getting our regular refreshment we then brought up our bedding and spread sound the fire and made ourfelves as comfortable as poflible, having nothing over us but large trees and the Canopy of the Heavens. Before day light in the morning we cooked our breakfast and provisions for the day, and as soon as day light appeared we were ready to proceed on our march. I must observe that our Indian behaved with uncommon civility during the night taking his regular refreshments with us, and proceeded to the head of the company as he had done the preceding day with uncommon agility. All being under way as foon as day light appeared, we proceeded on this day as usual without meeting with any accident, when night was approaching we did the fame as the night before, and likewife began our march early in the morning in much the fame way, our Indian taking the lead as before. Owing to the deepness of the fnow it took us about fix days in paffing up this River, about fixty-tour miles, and we all arrived fafe at the Township of Hull. After fome little trouble in cutting the brush and banks we ascended the height which is about twenty feet from the water. Our Savage after he had feen us fafe up the bank and fpent the

n h g at b h ar Wi pe cu cle tin tio cut at Тο and of in nef wit. the fore the to Axe ec f they cut and The abou mad T terpi India both auth their Ta bec f water

## I with-

ticulars humaonthe upon a feeing ur catpart or nd our fe with d from ections rtable ; he imout the every of the n, and t, that e then River make could egu'ar ound having avens. d proe were Indian his recomgility. eeded: when e, and : fame epness River, hip of ks we water. t the

night with us, gave us to understand that he must return back to his Squaw and Child, and after receiving fome prefents for his great iervices, he took his departure for his Squaw, having to go at least fixty miles when he left us. Our men thanked him in the best manner they could make him understand, and three times huzzaed him, and he left us in great fpirits, being well pleafed. We arrived at this place on the feventh of March, and immediately with the affiftance of all hands we felled the first tree, for every perion that was able to use the Axe endeavoured and affisted in cutting; after having fo done we commenced cutting down and clearing a fpot for the erection of a Houfe, and we continued cutting, clearing and ere ting other buildings for the accommodation of the families and men. And as foon as we commenced cutting and clearing, the Chiefs of two Tribes of Indians that live at the Lake of the Two Mountains came to us and viewed all our Tools and Materials with aftonifhment, and would often hoop and laugh as they were quite unacquainted with Too's or things of that nature. They also viewed with aftonishment the manner in which we harnefled our Oxen, riorfes, &c. all being harneffed by pairs. They feemed to view all our things, cattle, &c. with great pleafure. Some of them fetched their children to fee the Oxen and Horfes, they having never feen a tame animal before, being brought up near the great Lakes upon the Westward : they would also ask the liberty of using one or two of our Axes to fee how they could cut down a tree with them, as their Axes are very small, weighing only half a pound, our axes weighec from four to five pounds. When they had cut down a tree they would jump, hoop and huzza, being quite pleafed with having cut down the tree fo quick. They received a glass of rum each and returned to their fugar making in the greatest harmony. They continued very friendly to pass backward and forward for about ten days, often receiving fmall prefents, for which they made me returns in fugar, venifon, &c.

Their Chiefs affembled together and procured an English Interpreter of the name of George Brown, formerly a clerk in the Indian Trade, who also had an Indian wife and family, and spoke both Languages. They requested him to demand of me by what authority I was cutting down their wood and taking possession of their land.

To which I anfwered—by virtue of authority received at Quebec from their Great Father who lived on the other fide of the water, and Sir John Johnston, whom I knew was agent in the

D4

Indian Department, for through him they received their yearly dues from Government.

They could hardly fuppofe their Great Father or other perfons at Quebec would allow me to cut down their Timber and clear their Land and deftroy their Sugaries and Hunting Ground without confulting them, as they had been in the peaceable and quiet poffeffion of thefe Lands for generations paft. I muft confider that thefe falls and rivers were convenient for them to carry on their bufinefs, and that their families wanted fupport as well as mine.

I told them I had got regular documents from their Great Father which I had received at Quebec, and alfo orders from Sir John Johnfon fo to do; and I had been to my Country, being five hundred miles diftance, and brought all thefe Men and Materials to carry the bulinefs into effect—and the documents I was ready to produce when regularly called for, and I had further to ftate to them from the mouth of Sir John Johnfon—that if they injured me or any of my property, to go and make complaints to him, and I fhould have a renumeration for fuch injury out of their yearly dues.

They believed that if I had flayed at home it would have been to their intereft as they had great dependance upon that fituation, it being the chief Hunting Ground, Sugaries and Fifheries &c. which was the chief fupport of their families, and they were afraid of further difficulty that would arife between us, fuch as taking their Beaver, deftroying their Deer, breaking up their Sugaries and caufing a deal of trouble; that I muft know that clearing off the Foreft was driving back their game, which would totally ditlodge them of their former expectations.

I told them they muft be fenfib. that the tools and materials which I had brought were not for hunting or fifting, but for the clearing of land, and I fhould endeavor to protect their Beavers and Fifting Ground; but as to the Sugaries, them I muft make use of as the land was a ready given me. I would observe further to them that this establishment would be a great convenience to them, and was intended fo by their Great Father, to have a Settlement and Mills, in order to fupply them with all their provifions instead of going to Montreal, which they knew was a dangerous and difficult passage.

They answered—we know the paffage is very difficult and are furprifed how you found the way here with all these men, Baggage and Cattle. The white people always tell us fair stories to drive us back; you tell us that you come here for Farming, and that you will protect our Beaver Hunts, Fisheries &c. but we fi to

F

e

a

b

0

21

01

ta

21

is

b

I

co

h

2

dc

th

wi

OF

lai

th

Fa

Wa

La

lai

rig

ari

by

pa

the

the

the

for

Sti

mi

cn

## yearly

perfons d clear Ground de and t confio carry as well

eat Faom Sir being Mates I was ther to if they aints to out of

ve been uation, ies &c. e afraid taking ugaries ing off lly dif.

aterials for the Beavers t make further ence to a Setprovia dan-

nd are , Bagpries to g, and but we fee you have got Guns, Powder and Shot-what are you going to do with them ?

We observed that all our Farmers where we come from keep Guns, Powder and Shot to protect our Farms, such as killing Hawks when they come upon our Poultry, the Squirrels that eat up our Grain in the fields, Bears when they kill our Hogs and Calves, and Wolves when they kill our Sheep.

They then faid, that is all very good, if ufed for that purpole; but if you do as other white people have done you will make ufe of thefe Guns for killing our Beaver, Deer, Otter, Mufk-Rats and Bears, we are afraid you will not be contented upon your own Lands, but will go out a diftance to our ponds and take our Beaver, and then for retaliation if we fhould come and take your Sheep and Cattle, that will bring on difficulties and difputes, and that wo'nt answer. You say our Great Father is making this fettlement for our good, but we are afraid it will be to our difadvantage instead of doing us good.

I told them I had received itrict directions to use them well and I intended fo to do, and if they would go to their Sugaries and collect all their materials that they wished to part with, as they had finished making of Sugar, that I would pay cash for them at a fair price.

They agreed that this was very fair and accordingly it was done and the amount was paid, which wounder five pounds, and they affured me, that as I appeared to be very honeft and fair with them, they would always be fo by me, and that they had one more offer to make me, that if I would give them thirty dollars they would give up their claim to the Lands -I told them that I had offered to fhew them all my Titles from their Great Father and would wish to have them produce their Titles, as that was the way we white people made our arrangements refpecting Lands, and I could not give them any money on account of the land business until they produced to me papers that they had a right to them. They observed to me that they did not make the arrangements themfelves with the Great Father, but it was made by their anceftors prior to their doing business, and they had no papers to fhew at this time, but that they always fuppofed that they had an undoubted right to the Lands from what their Fathers had told them, together with the Islands in the River; as they had in Montreal given leafes of fome of those Iflands before Peter Lukin, Notary Public, particularly an Ifland called Studders Ifland in the Rapids of the Long Sault, about feventy miles below, and that they were willing we should make further enquiry respecting the same. I faid that according to the infor-

mation I had collected from their Fathers at Quebec they had no politive right to any Lands, nor could they hold any title in their own capacity, and if they had leafed any Lands they had done wrong, for they knew they received annually prefents from the Government, which were on account of their relinquishing all claims to the Lands. They observed if that was the cafe it was hard on them, as their annual prefents were but trifling, and that they would revert to their fuperiors to decide that I should go to Montreal to Sir John Johnfon, Mr. Lee, the Commiffary of the Indian Department and to Mr. Lukin,--- I agreed to go the next Moon and their answer was to be decifive-I accordingly went the next moon and Sir John Johnfon told me the Indians had no right to the Lands for they had their prefents in lieu of Land, and that they could not hinder me from the lawful poffeifion of it-I also went to Mr. Lee, and he told me the fame. I then went to Mr. Lukin and asked him if he had ever made out the faid leafe to Mr. Studders, and he told me he had done fo: I afked him if he supposed he had any right or authority to to do, he observed that that was more than he could answer-he made it his rule as a Notary Public when two perfons came to him and asked him to do a piece of writing between them, that he did it according to their directions, and it was their bufinels to underftand the propriety or impropriety of the fame. I then returned home to Hull and made my Report in the following manner to the Indians-that Sir John Johnston, Mr. Lee and Mr. Lukin, had observed to me that they had no right to the Lands as they received prefents as a compensation, and requested me to observe to them that their Great Father expected them to treat me as the owner of the foil, and not injure any of my property in any way or manner, and to treat me as their brother and for me to use them in as friendly a manner as circumstances would allow, and to tell them they must not lease any Lands or Islands, if they did it would have a tendency to deftroy their yearly prefents. They answered that they had never understood it in that nature, but they did not know that they had any reason to dispute the report made by me, although it appeared hard to them, and they found they had not the advantages they thought they had before, and for the future I should always find them friendly. They then agreed that I should be a Brother Chief, and if any difficulties occurred it should be fettled by mutual agreement amongst the Chiefs. Then they proceeded to crown me in their usual manner as a Brother Chief-then we dined together and kiffed each others cheeks, and a number of other ceremonies paffed, too numerous to mention, fuch as burying the hatchet, and a number

(whi

to be

good

oblig

mile

veste

ment

and t

entir

manr

of th

of

of other ufual Indian formalities. Since which we have often assembled together in the greateft harmony in both Villages upon various occafions, all which has been with the greateft friendthip and good understanding without having to revert to one question for the Law to decide. I must acknowledge that I never was acquainted with any people that more strictly regarded justice and equity than those people have for these twenty years past.

After having arranged with the Indians we continued cutting down and clearing a fpot for the erection of a houfe and we continued cutting and clearing and erecting other buildings for the accommodation of the families and men.

As I had laid in a good flock of Hay and Grain which I gave freely unto my Cattle, I was furprifed to find that they took to the woods living upon browfe, fuch as the buds of fallen timber and the joint ruth that flood through the fnow, which was about feven inches deep. In this way the Horfes and Oxen finithed out the fpring, and I never faw working cattle in fo good condition in the month of June as they were, being in full flefh and good fpirits. Our grain was ufed by the men, thereby making to me an additional faving in provisions.

I was alfo much furprized to find the flow difappearing fo very soon by thawing underneath, and on examination I found no froit in the ground; being quite the reverfe of Maffachufetts where there is from three to four feet froit in the ground in the fpring, which prevents vegetation from coming forward fo foon as if it were otherwife. The Spring opened much earlier than I ever kncw it in Maffachufetts, which gave us all great encouragement, all the men being much pleafed with Country in finding vegetation come forward fo much earlier than they were accuftomed to fee it; which gives life to the farmer and is the fupport of Agriculture.

We continued cutting down during the whole of March, April and May, building and putting in our vegetables and Garden Stuffs, &c. and continued fo to do until we began to burn our fallows (which is the timber felled in rows) for winter wheat, which ought to be put into the Ground in the month of August to expect a good Crop—Our provifions now began to run flort and we were obliged to go to Montreal, a distance of one hundred and twenty miles, to obtain means of fubsistance until our Crops could be harvested—this circumstance retarded in fome meafure the advancement of the Settlement. Our only communication was by water and the Navigation of the River, particularly the Long Sault was entirely unknown to our men, and those who understood the manner of going up and down the River, could not be hired flort of three Dollars per day—The fwiftness of the water and crooked

ey had

title in

y had

s from

ifhing it was

z, and

fhould

niffary

go the

dingly

ns had

Land,

on of

then

it the

fo:I

o do, made

n and

did it

nder-

ırned

er to ukin,

they

ferve

s the

way

o ule

and did

They

but

port

and

n ailties

the

nan-

nu-

iber

Channel, being interrupted with large rocks or reefs of Stone projecting into the River, and the Waters rifing and falling about fourteen feet on those rapids owing to the North Waters or Spring freshets, being compelled to pass as near the shore as possible to have the benefit of Tow Ropes, renders the Navigation very difficult:

The year 1800 was spent in clearing land, building, and raising vegetables and roots, among the latter was about one thousand bushels of Potatoes, which I put into the ground (to keep them through the winter) so deep, that I lost the whole of them by the rot occasioned by the heat of the ground.

We prepared some land for the fall wheat, and sowed about seventy bushels upon seventy statute acres, and prepared about thirty acres for spring wheat and peas; also a great deal of time spent in exploring and going to Montreal for provisions. Seeing my people were going on well, and comfortable as to provisions, houses, &c. I gave directions how to proceed until my return.

1801; I returned back to Woburn in Massachusetts, and at the same time carried my men home according to our agreement and paid them off, but the greater part of them came back again the same winter, and by an agreement took lands, they finding the lands much better in the Township of Hull than in the State of Massachusetts. This spring we finished our spring wheat sowing in the month of March, about thirty acres. I had the second year of my clearing one hundred acres of the best wheat I ever saw. I immediately built a large barn, 36 by 75, and 18 feet posts, and this barn was not large enough to hold the whole of my wheat by seven stacks ; I should suppose there were 3000 bushels at least ; I measured one acre, and then threshed it out upon the spot, there were forty bushels upon that acre. I also surveyed the Town- and ship of Hull this year, commencing upon the second day of July with ten men, and continued until the ninth day of October and placed 377 square posts, being a Township of 82,429 acres, it being a bad Town. ship to survey, owing to the Gatineau River running at an angular direction through the whole of the Township, and not fordable at any place that we knew of for the space of fifty miles up ; this Survey I should suppose cost me about £800.

In the autumn I secured all my crops, the crops exceeded every person's expectations that was with me, or any thing we had ever seen or known in the latitude of 42 degrees, and all without the help of manure, which was the more surprising to those who had been accustomed to go to Boston and obtain it at the price of three dollars per load. After closing our fall work, I then issued a Notification that any person who understood farming and wished to obtain lands, might be supplied on application to me, on the most advantageous terms, and I would lend them a certain quantity of wheat and other seed, until they could raise a sufficient quantity upon their own farms to repay me. Then the settlement commenced by several persons, in that part of the Township which I was e: tl

ŧ١

a

al

h

qı V

ar

m

th

vi:

th

C

th

M

\$0

pr

or

H

in

to

us

ac

£

aci

lo

for

Ia

be

to

the

wo

by

is

bel

Ma

tab

I e

for

nee

Hu

em

A

of Stone ing about or Spring offible to very dif-

sing vegeels of Pole winter) y the heat

acres for oring and going on tions how

the same aid them inter, and er in the his spring out thiracres of 6 by 75, ie whole 0 bushels the spot, own- and uly with ced 377 I Town. lar direciny place I should

very perseen or manure, ed to go . After son who ed on apnd them ise a sufttlement ch I was

entitled to, and I commenced building Miils, there being no Mill nearer than eighty miles of the Township. Before I built my Mills, it cost me twice as much to get my grain ground, as it did to raise it : I then built a Saw-mill and Grist Mill, which cost me eight hundred pounds and about five hundred pounds in other buildings. I also cleared about one hundred Acres of Land this year, and laid down in grass about the same quantity. I also received a quantity of Hemp Seed from Commissary J. W. Clarke ; I sowed it and it did exceedingly well. I then sent a bundle and gave it to the Hemp Committee, and it was deposited in the Committee Room, it measured fourteen feet long, and very fine. I raised that year eleven parts out of thirteen that was raised in the whole Province of Lower-Canada, according to a Certificate that I received from the Hemp Committee of Montreal, and another from the Commander in Chief. I sent two samples of Seed with two bundles of the Henry and the Certificate to the Society of Arts, and received in return a Silver Medal. This is a very fine country for the growth of Hemp, but the reason I did not continue to grow it upon a large scale, was, the expense of preparing it for market ; my Hemp peelers charged me one dollar per day, or one bushel of wheat, abovers being very scarce in the Township of Hull. I saved nearly oue hundred bushels of Hemp Seed which I sold in Montreal at a fair price. I was obliged to send the Hemp to Halifax to find a sale for it. I still continue to grow small quantities for my own use.

I also built a Hemp Mill, which cost me  $\pounds$  300, which Mill was by accident burnt with two other Mills. I lost by this accident about  $\pounds$  1000.

1803, I extended my improvements in clearing of lands to about 380 acres, generally sowing down to grass the Land that had borne two crops of corn, in order to obtain a quautity of good Timothy and Clover Hay for wintering my cattle; this is one of the first points in grazing farms. I am much surprised the Inhabitants dont sow more grass seed, it must be a great disadvantage to them in summering their cattle; if they were to clear some new lands, high swells of land, and sow it with grass seed, there the grass is sweet and the cattle would go into their parns fat, and would not take half the quantity of fodder to winter them, as they do by the rable they pow follow.

1804, 1'his year I commenced building a Blacksmith's shop, which is large enough for four workmen to work in, (it contains four pair of bellows which are worked by water) also four forges; likewise a Shoe-Maker's shop and Taylor's shop, with a large Bake House : all those establishments give employment to a great number of workmen. Brfore Y established these different branches, I was obliged to go to Montreal for every little article of Iron work or other things which I stood in need of, until I commenced these different branches in the Township of Hull; the number of men under my employ was about 75, those were employed in the different mechanical bueiness, trades and agriculture. And I also commenced a Tannery for tanning of leather upon a large scale, and I obtained from New-York a Cylinder for grinding of bark, also by water; also cleared a quantity of Land, commenced making Roads and built several Bruges.

1805, This year we continued also much in the same course to clear off Lands and arranging the new Roads, making provisions for new settlers' sowing wheat; I employed about the same number of men as the year before, and laid down more land for grazing, pastures, &c. I also made a trip to Massachusetts, and procured some valuable Stock and Grass Seed, and collected arrears of debts due to me.

F

v n n

d

86

a

ni de

W

ar

G

pe

di

m

an M

&

cle

\$111

W

ha

sur

and

nin

me

a la

plet twe

1806-I now thought proper to post and make up my Accounts and see what I had expended how much the Inhabitants owed me, as I had then expended twenty thousand Dollars. I had just returned from Montreal having been down with flour, the expences of this journey had consumed the whole value of it, as it was conveyed upon Sleighs drawn by Oxen and the Roads b.d. As I had now been six years in the Township of Hull and expended my Capital it was time for me to look out for an Export Market to cover my Imports ; no Export Market had then been found, as not a stick of Timber had ever been sent from that place down those dangerous Rapids. I then agreed to try to get some Timber ready and try it, and accordingly I then set out to examine the Rapids quite down to the Isle of Montreal. The Habitans who had been settled there nearly two hundred years, told me it was not possible for me ever to get Timber to Quebec by the route on the North side of the Isle of Montreal, as such a thing never had been done nor was it possible it ever could be done, I said I would not believe it until I had tryed it. I prepared my Rafts for the Spring and came from Hull down my new discovered Channel for the Quebec Market. From Hull we came down all the Rapids of the Long Sault to the Island of Montreal & the River Saint Lawrence ; it was a new thing but a costly one to me. Being a total stranger to navigating the Rapids, we were thirty six days getting down as our Rafts would often times run aground and cause us a deal of labour to get them off again, and I had no person that was acquainted with the Channel; but having from experience learnt the manner of coming down we can now oftentimes come down them in twenty four hours: however after much fatigue and expence, we arrived at Quebec with the first Timber from that Township that ever came to Quebec. It can be brought a half penny cheaper to Quebec than it can to Montreal. This was in the year 1807. Now in the year 1823, upwards of three hundred common Cargoes were brought to Quebec, and not one to Montreal through the same Channel, only seventeen years back not one Cargo of Timber came from the Grand River, and whoever lives to see seventeen or eighteen years hence will no doubt see four times that quantity, not only of Timber, but Potashes and Flour, Beef, Pork and many other Articles too numerous to mention brought from the same quarter to Quebec.

1808.—This Winter I endeavored to obtain employment for my surplusmen. The Summer we are obliged to employ a number of men, and of bark, making

to clear new settn as the c. I altock and

unts and me, as I led from rney had s drawn s in the me to : Market ent from y to get examine who had ot pose North one nor it until e from From land of a costly e were ground person erience down id exwnship iper to Now in rought , only Grand will no tashes men-

y suri, and

in the Winter one quarter of that number is sufficient to carry on the business of the Farm, and in order to find employment for those additional or surplus men, I commenced the Lumber business, drawing and procuring Timber for my Mills and sawing them into Planks and Boards &c. If I had not given these men employment during the Winter, it would have been impossible for me to have obtained men in the Spring when I most wanted them, as the distance from any settlement was so great ; but unfortunately for me on the 8th day of May 1808, my Mills were burnt and not my Mills only, but a large quantity of Boards, Planks &c. which were preparing for the Quebec Market : I had not a piece of Board left for my own use without either chopping it with an Axe or obtaining it from a distance of eighty miles, except what was upon my buildings. This loss was most severely felt, as it was very near destroying the Settlement ; there was no insurance effected upon my Mills; this loss made me almost despair of ever recovering it, or doing any good upon the Settlement, and I was about to quit it, but my sons wished me not to despair : it was also a great loss to the Settlement as the greater part of our corn was in the Mill and burnt, with the exception of seven bushels of Flour, which was taken from the Mill the night before. And to see the distress that was occasioned by this accident was most affecting. The square Timber lying a float was saved, with which I came to Quebec and returned as soon as possible, and commenced a new Saw Mill; I set all hands to work I could obtain, and finished the Mill in sixty days. After so doing I commenced a Grist Mill, which I also finished at the Fall of the year; during this period I was obliged to obtain provisions from Montreal.

1809—This year was spent in much the same routine as the preceding year, except clearing about fifty acres of land, and also having in my employ about eighty men, some in different mechanical Branches and others upon the Farm, and in preparing Timber for the Quebec Market; I likewise built a number of buildings such as Barns, Stables, &c.

1812—This year, I let out one hundred acres of woodland to be cleared, branded, &c. and made fit for the harrow, for the price or sum of four pounds per acre: I also built a House in the centre for the Workmen. I paid twenty five pounds for the Ashes and fifty pounds to have it well harrowed and cross harrowed, the whole amounting to the sum of  $\pounds$ 500, which was finished and sown that September with Wheat, and fenced round : I also employed a number of men in exporting Timber to Quebec, and also upon the different Farms amounting to about ninety men.

1813—This year, I made a Road from the Saw Mill to the last mentioned house I built, distance about one and a half mile, and built a large Barn (say 40 by 70) eighteen feet post, covered in and complete for receiving my Wheat; at the time of harvest I employed about twenty additional men to assist in getting in the harvest, reaping, cart-

ing, &c. which wheat I got in well and in good order. I also made an addition to this Farm by clearing about eighty acres for the next year's crop of wheat with my own men laborers, and during the Winter we threshed out our wheat and paid the laborers six shillings for every ten bushels for threshing, which they cleaned and brought to the Grist Mill. At the finishing of threshing of this wheat, we measured three thousand bushels : these three thousand bushels cost me two thousand Dollars, for which I was offered nine thousand Dollars, three Dollars per bushel being at that time the commen price on account of the war. I must say it was the most advantageous undertaking that I ever engaged in since I commenced the Settlement, having a clear profit of seven thousand Dollars. I continued to expend upon the Farm. I then commenced building sheds adjoining the same Barn upon this same Farm 1C, feet west, 200 feet south, 200 feet east and 100 feet to the barr., making in the whole eight hundred feet of shed. The sheds are eighteen feet in width on the west, and on the south thirty six feet, and upon the north and east they are eighteen feet wide, eighteen feet high on the east side in the front of the square, by twelve in the rear with racks and mangers, the whole of the distance round bound with iron, the yard also is fenced across for different kinds of Cattle. besides a number of smaller appartments all sufficient to contain aboutwo hundred head of Cartle, well clap boarded, painted, &c. Upou the outside in this way I keep my Cattle, giving every kind a fair chance to the air. I likewise built a large Distillery 40 by 80 with every article necessary for this Establishment with a shed of five hundred feet, and troughs to receive the wash for the benefit of the Cattle, Hogs, &c.

1814 .- In the year 1804 I sold one hundred acres of wood land adjoining this said Farm, at the price of ten Shillings per acre, and in the year 1814 having occasion to enlarge my Farm, I bought this same Farm of 100 acres, after the person had held it ten years and cleared sixty acres and put some buildings thereon and paid him five pounds per acre. I cleared in addition to this purchase 120 acres, seeded dcwn about the same quantity with red Clover, white Clover and Timothy ; and to sow this Land with the above kinds of grass seeds, I take about, a quart of each kind per acre, this is my general rule. I this year employed about twenty men upon this Farm ; they were employed mostly in clearing of Land and building of fences, &c; and also sowing the fallows with fall wheat : I also made a new Road through the centre of this Farm and we arranged the Farm into different Sections or Pastures for the accommodation of mowing, tillage and pasturage, and also put upon this Farm an additional number of Cows, so as to make the number up to forty, besides thirty yoke of Oxen, old and young, twenty working Horses, besides breeding Mares, Sheep, Goats, Swine, &c. This Farm up to the present day contains about eight hundred acres of cleared land, divided into different Divisions for the accommodation of the different kinds of Cattle. I also built in addition to form :- buildings six Barns upon this Farm to stow the Hay and Corn, besides having a

so made an next year's Winter we revery ten the Grist ured three thousand ce Dollars f the war. I ever enfit of seven then comame Farm o the harn, s are eighfeet, and i feet high rear with und with of Cattle, tain abou" c. Up0.1 fair chance every ard feet, and , &c. wood land re, and in this same nd cleared ounds per ded down Timothy ; ske about, year emed mostly owing the centre of Pastures l also put the numz, twenty wine, &c. d acres of odation of buildings having a

1.8 .

TURO MODER.	I Children under	10 years.	Children over 10	Horses		Uren.	Cows.	Sheep.	Pigs.	Goats.	Tons of Hay.	Acres of Oats.	Ditto of I. Corn.	Ditto of Peas.	Ditto of Beans.	Ditto of Wheat.	I Do of Potatoes.	Truning County	I Turnips, canora	Taverns.	)	rule to Lambs, le that nprove r, and
3		4	\$		5	4	12	12	20	0	130	15	10	5	2	25	2	0	5	0	C 1	l, were ployed est of
1		0	C	•	2	2	3	°.	2	0	60 1	0	2	0	C	•	E	:9	2	0	- 1	tumps. t after ble to
3	;	0	4	£ .	3	2	9	0	6	0	110	12	8	5	5	2 1 !	5 1	15	5	0		taken
1		3	c	)	0	0	2	0	2	0	20	2	4	1	1		3	6	2	0		a cer-
C	)	0	(	)	0	0	0	0	0	0	0	0	0	0			>	0	0	0		n up, el the
١	L	0	C	)	0	0	0	0	0	0	5	0	0	0	) (	2	0	0	0	0		n our intil a
9	2	4	(	>	1	4	3	0	7	0	รา	8	10	) 2	2	1 1	5	20	1	0	•	ening upon
:	2	2		2	2	2	2	0	4	0	0	0	20	) 1	. :	1	4	0	1	1		ed for nder- f cut-
1	3	4		4	0	2	5	6 0	. 3	0	` <b>1</b> 5	52	: 2	5 1	L	1	3	3	1	1		snow t and
	0	0		0	0	0		) o	0	0	c		) (		D	0	0	0	c	) (		o the
;	2	3		0	2	4	. 2	50	ç	0	20		1 1 1	2 (	6	31	0	15	\$			
		-		-											-							rou-
:	2	0		0	1	2		30	• •	5 0	10	0 9	•	1 :	2	1	4	6	1	0	,	ince
;	3	2		0	2	6	5 .	5 0	16	52	1	0 8	3	4	2	1)	15	10	5	2 (	)	dred
												_										143
3	1	2		0	1	(	)	1 0	) :	2 0		5 9	2	1	1	1	2	2			)	
2	1	3		0	2	: :	2	3 (	•	<b>4</b> C	, .	5	1	1	0	0	6	3	5	1	D	

E

- No. 1-1800-This Farm was begun by P. Wright, Junr. and is called the Gateno Farm, this was the first begun upon the Grand or Ottawa River and was used as a farm for raising stock upon. Owing to the spring waters covering it about once every 7 years, sometimes we are obliged to put the Stock and Cattle on the high lands, as the waters remain about 10 days upon this fine meadow. This
- No.
- 2-1802-This Farm is now managed by Sarah Wright. S-1802-This Farm was begun by P. Wright, and is now superintended by T. Brig-ham and is called the Waterloo Farm, it is chiefly made use of as a Meadow 3-1810-This Farm was commenced by E. Chamberlin, and is called Chamberlin No.
- Farm, and is now superintended by Asa Meech, and has about 200 acres of cleared land. No.
- 4-1817-This Farm was commenced by John Rousenstrum, and is called Larnard Farm, and is superintended by Larnard, has about 35 acres. No.
- 5-1817-This Farm was commenced by Andrew Sanstrum, and is called the Swedish Farm, and is superintended by T. Brigham, and used as a Grazing Farm for the Columbia Farm, and has about 15 acres cleared.
   6-1818-This Farm was commenced by David Benedict, and is called Benedict Farm, is empirintended by P. Weicht, head but head of the intermediate form. No.
- is superintended by R. Wright, has about 30 acres under improvement and is
- used for Grazing, Pasture and mowing. 7-1818-This Farm was commenced by -No.
- is superintended by Richards, has about 80 acres of cleared land. Chase, and is called Richards' Farm, No.
- 8-1821-This Farm was commenced by P. Wright, Junr. and is called the Chaudiere' Lake Farm, and is superintended by \_harles Simms, has a good house and store and lies upon the borders of the Lake and is used as a Public Stand and Tayore
- No. 9-1821-This Farm was commenced by G. Gilson, and is called the Gilson Farm, and superintended by Gilson, and has about 15 acres cleared.
- No. 10-1821-This Farm was commenced by John Underhand, and is called the Bucking-ham Farm, and is superintended by Underhand, and has about 2 acres of
- No. 11-1821-This Farm was commenced by Wyer Levet, and is called Templeton Farm, and is superintended by Levet, and has about 60 acres cleared land.
- No. 12-1821-This Farm was commenced by ----- Vallie, and is called Vallie Farm, and
- No. 12-1821- This Farm was commenced by ------ value, and is called value Farm, and superintended by Vallie, and has about 40 acres cleared land. No. 13--1822-This Farm was commenced by C. C. Wright, and is called the Gateno Height Farm, and superintended by C. C. Wright, and has about 60 acres cut down
- No. 14-1822-This Farm was commenced by Abijah Lardord, and is called Lock Harbour Farm, and is superintended by J. Fobert, and has about 12 acres cleared. No. 15-1822-This Farm was commenced by Thomas Brigham, and is called Brigham Farm,

is also superintended by him, and has about 12 acres of cleared land.

1

0

	· · · · · · · · · · · · · · · · · · ·																													
unr. and is called the Gateno Farm, r Ottawa River and was used as a		Houses.	Barns.	Stores	Cleared Acres of		Saw Mills.	Labouring Men.	Ditto Women	Children under	-	Children over 10					Sheep.	Pigs.	Goats.	Tons of Hav.		Acres of Oats.	Ditto of I. Corn.	Ditto of Peas.	Ditto of Beans.	Ditto of Wheat.	Do. of Potatoes	Turnips, Carrots	Taverns.	*
to put the Stock and Cattle on the days upon this fine meadow. This	}	2	1	0	33	50	0	6	3		4	4				-	-	-	-	-		-	-	-	-	-	20	-	•   Th	
d is now auperintended by T. Brig- chiefly made use of as a Meadow es. mberlin, and is called Chamberlin Meech, and has about 200 acres of	] }				12		0	3	1	0	,	0	2	: :	2	3	°,	2	0	60	)	0	2	0	0		20		0	
busenstrum, and is called Larnard <sup>2</sup> s about 35 acres.	{	2		0	200		0	4	3	0		4	3	2	2 9	9	0	6	0	110	1	2	8	5	2	15	15	5	0	
anstrum, and is called the Swedish , and used as a Grazing Farm for es cleared.	1		0	0	i 5			3 0	1 0	3 0		0 0	0 0	0 0	0		0	2 0	0 0	20 0		-		1 0	1	6 0	6	2	-	
30 acres under improvement and is nase, and is called Richards' Farm,	- 1	(	5	0	30	) .	ı	1	1	0		0	0	0	0			0	0	5	0		D (		0	-	-	0		
acres of cleared land. Junr. and is called the Chaudiere les Simms, has a good house and and is used as a Public Stand and	1	1		0	80				2	4	(	D	1	4	3	C	•	7 (	D	50	8	10	-	-	-	0		0	-	
and is called the Gilson Farm, and	1	1		-	30	0			2	2	5	2	2	2	2	0	4	1 0	>	0	0	20	) 1	1	1	4	0	1	1	
rhand, and is called the Bucking.	1	0		-	15	0				4	1	ł (	D	2	5	0	. 3	6	•	15	2	3	1	1	1	3	3	1	1	
t, and is called Templeton Farm, 7	1	1	0		60	0	0 3			0 3	0		)	0	0 7	0	0	0		0	0	0	0	į	, (	0 (	D	0 (	5	
, and is called the Gaters IV		1	0		40	0	2	2		0	0	1		2	3	0	9 6	0			8 2	12 1	6 2		10	0 1	5 5	2 (	)	
lord, and is called Lock Hatte	1	1	0	(	60	Ó	6	3		2	0	2	•	5	5	0	16	2	1	10	8	-	2	-	15	; c	, , , ,	2 0		
iam, and is called Brigham Farm	1 1 1	1	0 0		-	0	2	1		2	0	1	C	)	1	0	2	0		5 :	2	1	1	1	Q	1	: 1	0		
Secure miles 5	-		Ű	1	4		*	1	-	3	0	2	2	3	3	0	4	0	٠	5	1	1	0	0	6	3	5 1	0		

ing, &c. v addition to crop of w threshed c bushels for Mill. Att thousand | Dollars, f per bushel I must say gaged in si thousand I menced by 100 feet w making in teen feet i upon the n on the east racks and iron, the besides a 1 two hundri the outside to the air. ticle necess troughs to 1814 .adjoining t the year 18

Farm of : sixty acres acre. I c about the i and to sow a quart of ployed abo in clearing fallows wit this Farmi for the acc

upon this Farm an ac

1

-..., was to make the number up to forty, besides thirty yoke of Oxen, old and young, twenty working Horses, besides breeding Mares, Sheep, Goats, Swine, &c. This Farm up to the present day contains about eight hundred acres of cleared land, divided into different Divisions for the accommodation of the different kinds of Cattle. I also built in addition to former buildings six Barns upon this Farm to stow the Hay and Corn, besides having a

numl raise Pigs nnorp 18 this about emplo in tak the pl Beech the se rot, a out es tain ni with s collect places mowin future of dite the firs mowin brushe ting ou should sown w Farmer 1816 tine as whole a the yea Acres

head of

number of large lay ricks, for some years past. I had made it a rule to raise from thirty to forty Calves upon this Farm, besides Colts, Lambs, Pigs, &c. I have in general about thirty old Pigs and double that number of young ones, besides fifty breeding Sheep.

1815 .- During the year 1815 we continued to clear and improve this Farm and employed about twenty men during the Summer, and about seven during the Winter, the others, which were not wanted, were employed in preparing Timber for the Quebec Market ; some employed in taking out the small stumps and roots, and level the roughest of the places, as the roots began to decay according to the size of the stumps. Beech and rock maple stumps are with much more ease taken out after the seventh year, Pine, Elm, Basswood and Hemlock are less liable to rot, and therefore require about fifteen years before they can be taken out especially those of the largest size. Every season I set a part a certain number of days, and take from two to six pair of Oxen harnessed with strong chains which are fastened round the stumps and drawn up, collected together into Piles and burnt upon the ground, and level the places from which they were drawn ; this work is done mostly in our mowing and tillage Lands, but those of the largest kind we omit until a future time, as very year we are obliged to spend some time in opening of ditches for draining the Land, and also being very particular upon the first fall of Snow to sow my grass seed upon the Lands intended for mowing or pasturage, and also to have a quantity of Wood land underbrushed, and the underbrush piled for the better accommodation of cutting our fire wood, so as to have easy access for the wood, if the snow should happen to be deep. This Land in the Spring is then burnt and sown with Spring Wheat or other Seeds which is a great saving to the Farmer.

1816 to 1823.—These years were managed in much the same routine as the former year. This Farm called the Columbia Farm has in the whole about 800 acres of land cleared off, from its natural Forest, since the year 1811, into tillage, mowing and pasturage, &c. say three hundred Acres in tillage. And 1 have within these five years past raised 143 head of Cattle upon this same Farm.

mty c. of of gs 0

E

## COLUMBIA FALLS FARM AND VILLAGE, No. 4, formerly called the Chaudière Falls.

In the year ISO1, I began to clear off this Land, which was at that time in its N tural state, not a single tree or bush cut down ; also built a log house and erected my Mills .- The Columbia falls which are adjoining the Village in the township of Hull, are of a very curious nature. A reef of Rocks stretching across the river, occasions the Water to fall about thirty feet perpendicular, and upon the upper part of these Falls there are three Islands, one of those Islands divides the stream of Water so as to cause about one fourth part to turn a little out of its original course, and fall into an immense chasm, which has been sounded to the depth of 113 feet, this water is then lost in the bowels of the Earth and no person knows where it again rises ; In these falls are immense caverns in an irregular form of about thirty feet deep, the number of Rocks and caverns at this place are immense; the strata and layers are of various and curious form. This cavern or tunnel will at high water in the spring of the year, convey large quantities of trees and timber into it-And to see the velocity with which it is whirled round is most suprising ; the force of water causing such vast quantities of froth or surf, to collect to the thickness of 6 or 8 feet .- We have collected two hundred Cords of broken timber out of this place in the spring season, when the water is nigh. The great advantages of these Falls are not yet known, the river might be easily bridged across as the Rocks are remarkably high upon each side. It seems as if nature had formed the abutments of a bridge, the span from side to side, is about 92 feet, and this great body of water is crowded through this Channel with immense force. There is no place between these Falls and Montreal, a distance of 120 miles, that there is any possibility of building a bridge across except at this place, from hence down the River for sixty four miles, is a beautiful piece of smooth water, from one to three miles wide, and generally from 20 to 30 feet deep, fit for a sloop of war to pass. We have a Steam-boat of ninety three feet keel, which passes four times a week up and down this fine River, besides the conveniency of a fine smooth water above these Falls which runs about thirty miles; and it is expected there will be established a Steam-boat upon that part of the River immediately-The Mill sites upon those Falls, exceed every thing a person can have an idea of, one hundred mills, might be placed there without the smallest injury to each other with perfect safety-I have two Mills at this place, which are doing business for persons who reside near 100 miles up and down the River. These Falls are composed of remarkably fine Lime Stone. I have no doubt but Lime could be made here at half the expence required in any other place-I generally make large quantities every year, and it will be found to be of the greatest advantage for Agricultural purposes. No place affords such quantities of valuable Building Stones as this place, and at the same time so easy to be obtained, as it lies upon the surface of the Earth. There is also a remarkably fine bed of Iron Rock ore within four miles of this place, lying on the height of a declivity and in strata not more than 18 inches

und In rior oft mal cess page in cl vale this and terin 120 I wa full | secor proo ced fit fo 18 Black comp for e 18 and a nefit prove Fall V 18 for th which and c of the 18( money 180 180 and no 180 Dam, 181 to tak 181 of busi House 181

## alled the

as at that lso built a re adjoinre. A reef fall about s there are so as to urse, and th of 113 on knowe irregular rns at this ous form. ar, convey ocity with er causing ss of 6 or ber out of e great adeasily bridseems as if de to side, ough this Falls and y of build-River for ne to three op of war ich passes onveniency irty miles; n that part ceed every be placed t safety—I ersons who composed could be I generally f the greata quantities so easy to re is also a this place, n 18 inches

under the surface of the earth; and the time is not far distant when this Iron ore will become valuable and of the greatest advantage to the interior part of the Country, as we have already made use of some and find it of the best quality .- Finding this place to be the most advantageous for making a place of deposit for my general concerns, owing to the easy access to the water communication up and down the River, and the stoppage by reason of the Portage, I thought to expend considerable money in clearing land and building, knowing its local situation could not be rivaled by any, having two large Rivers emptying into the Ottawa near this place, The Gateno from the North, and the Rideau from the South, and generally a good surrounding Country. All these things were flartering even to overcome the disagreeable sensation of thinking that I was 120 miles from all business, and 80 miles from as y Settlement, however I was determined to use every exertion that lay in my power, with a full hope and expectation that at some future period, it would become a second Montreal ; such was then my opinion and is now from convincing proofs from twenty years' experience. Since that time I have commenced clearing and building, and have also laid down the site of a Village fit for business, which has answered my expectations in every respect.

1802 — I finished these Mills and Log House, and built a temporary Blacksmith's Shop, and purchased a set of Tools at Montreal, so as to complete any work in that line and save the trouble of going to Montreal, for every little article we wanted of that nature.

1803.—Hired a Blacksmith and Miller to attend the Shop and Mill, and also cleared 100 Acres of Land on the Gateno Meadow, for the benefit of the Columbia Falls Farm, (1804) made some additional improvements in buildings and cleared fifty Acres of Land, sowed it with Fall Wheat.

1805—Built a large Barn 40 by 60, eighteen feet posts, and Sheds for the accommodation of my Cattle; gathered in the aforesaid Wheat which proved an extraordinary Crop, not short of forty bushels per acre; and cleared 100 Acres of Land on the Gateno Meadow, for the benefit of the Columbia Falls Farm, and also sowed it with Fall Wheat.

1806 .- Built one small House and expended considerable sums of money in other improvements (say about One hundred and fifty Pounds.)

1807.—Built a Hemp Mill and made some other improvements.

1808.—On the eighth day of May, the whole of my Mills burnt down, and no insurance, same year commenced building them again.

1809.-Made improvements upon the Land, repairs upon the Mill Dam, &c.

1810.—Built a dwelling House and Store and removed to this place, to take charge of the whole (cost about 1200 Pounds.)

1811.—Employed about ten men upon this farm in different branches of business, and made further improvements, and also built a large School House.

1812 .- Much the same as the preceding year, upon this part.

E 2

1813.—Built a House cleared some Land and made considerable fencing also built a Barn and cleared about 100 Acres of Land to the Gateno Meadow, for the use of the Columbia Falls farm.

1814, 15, 16.—Much the same routine as the years before mentioned, except letting out a number of Jobs for clearing of Land.

1817 .- Built a large School House.

1818 .- Built a large dwelling House about 150 Rods from the Falls upon a height of Ground which as soon as finished, I removed into, and placed one of my Sons in the one I had jost left, to take charge of the Falls Store &c this House was 40 feet square, two Stories high, Kitchen to the same 24 feet by 48 with five stacks of chimneys at the expense of about \$2000, with Sheds adjoining the same, Barn, &c. This House is inclosed with a handsome railed fence, and the Ground planted with ornamental trees of different kinds, Elm, English Poplar, Rock Maple and Butternut ; we likewise laid out a Road to the Lake Chaudière, seven miles in length, called Britannia Road, then plowed it on each side, and threw the earth to the centre to form it oval, levelled the hills and laid . thestuff from the top into low places, built a number of Bridges and paved it with broken Stones in the low places, also built Stores at each end, for the deposit of different kinds of Goods, for the accommodation of the Upper Country. I also built a large Barn, 40 by 60-18 feet posts, Sheds, Yards, &c. to the amount of 1500 Pounds, 3 Gardens, also fenced round with a Stone Wall ; with an extensive Nursery of young Fruit Trees, which cost me about £300.

1819.—Erected a large Tannery with Cylinder to Grind Bark by water, 40 feet by 75, three Stories high with Dams to contain the water for working the Mill; cost about £600—1 also built a dwelling House, 20 feet by 30 upon the Common so called, this cost me about £200.

1820 .- Built a large House called the Columbia Hotel, 40 feet by 83 with four Stacks of Chimneys, and eighteen fire places, three Story high on the front, this House is upon a large scale with two handsome Arched Chambers, and well finished off, painted and railed in front with seats and trees planted for the accommodation of public travellers, cost me about [2200-1 have also erected a large Stone House, three Stories high thirry feet by sixty three, the lower floor being appropriated for Blacksmiths, Gunsmiths, and other Mechanical Workmen, with the advantage of the bellows being worked by water and also a trip hammer to strike by water, this cost me about £1200-Also two new Mills, one a Saw Mill, the other a Grist Mill at the expense of £1600, with an expensive Stone Dam to convey the water to the said Mills, 13 hundred feet long, 20 feet broad and ten feet deep, the walls upon each side are built with the best and largest Quarry Stone, the whole of the Stone rough faced on the front sides, the insides of the walls filled up with pounded Stone ; this is the finest Piece of Stone work in North America, as is supposed by many ; some of the Stones required ten yoke of Oxen, to draw them to the spot, cost was about 2000 Pounds, I also built a

Lie

Lower

follow

ed wit

Q. .

A. Q. A. haps a thousar pression the thic be worn each op it could pression fording Q. H A. I

of that

ble fen-Gate-

ention-

e Falls o, and of the Kitchen ense of se is inith or-Maple , seven ie, and und laid . es and at each odation 18 feet 18, also young

ark by e water House, 00. feet by Story idsome t with s, cost three priated ith the ammer ls, one ith an indred ide are Stone p with nerica, Oxen, built a

Stone building say 40 by 41-22 feet high with lofts, the Stone Wall hewed on three sides of the building, which cost me about £1000.

1821 .- Built a Saddler's Shop and Shoemaker's Shop, and cleared about 100 Acres of Land, the Shops cost me about £100 and clearing the Land about £400.

1822 -Built a Bakehouse, which cost me about £75-also built a Stone Gun House, 28 feet by 38, 12 feet high finished complete having arched Magazine and other Apartments, a good well painted Roof to cover the same, which also cost me about L200, for the deposit and safety of two handsome pieces of Brass Cannon, three pounders. And I also raised a Company of seventy-three men which are commissioned by His Excellency the Earl of Dalhousie.

1823 .- Have been Chiefly employed in building a Church of Stone, in this village 46 feet by 68 feet ; height of the walls 28 feet, the front or south end, is of well hewen. Stone, and about 15 feet high, in this said front wall, there are two square polished Stones, with the following inscriptions engraven thereupon one, (Erected in the year 1823) upon the other (built by subscription and donations). The Steeple is 121 feet high ; the body of the Church is well covered and the frame is of the best Ked Pine. We this year cleared sufficient Land to make up the quantity to about 600 Acres for the Village and benefit of the present establishment. the contract frame of 1.00

a contract and the second of the Lieutenant Colonel Bouchette, Surveyor General of the Province of Lower-Canada, appeared before your Committee and made Answer as followeth : 

There and a state of

11 . ... T L!

at Strange

Q. Are the Plates of your Map engraved with the dry point or etched with an acid?

A. I am not certain, but probably both ways.

Q. What was the thickness of the Plates?

A. I believe about one fifth of an inch.

Q. How many Impressions should you consider proofs ?

A. At least a hundred, { I am not a Connoisseur in Engraving ) per-haps a great many more. I am informed by the Engravers that one thousand have been struck off and that at least fifteen hundred more impressions might be taken. The Engravers have also informed me that the thickness of these plates is such, that after the first engraving shall be worn out, it will be possible twice to retouch it, so as to admit after" each operation the taking of a number of good impressions, equal to those it could at first afford, so that I conceive the whole number of good impressions which these plates by means of retouching are capable of affording is between seven and eight thousand.

Q. Have you since the publication of that Map improved it ?

A. I have bestowed considerable time and labor on the improvement of that Map from actual Surveys, that have taken place since the date of its publication and from my own actual Survey along the Boundary Line under the Authority of the Treaty of Ghent.

Cou

diar

men

sage

ling

to t

nada

pris

the

Cou

this

Offi

A

1

V

wer

ticu

proc

are

am,

info

rem

180

men

Poft

Poft

to al

this

hund

and

give

Coat

obje

ting

afho

whil

T

A

Ç

Ç

Q. Please to lay before the Committee the Map as improved ?

[Lieut.-Colonel Bouchette sent for and laid before the Committee the Map as improved, accompanied by further documents for its future Improvement.]

Q. What length of time would it take you to complete the improvements?

A. About six months.

Q. What sum of money would you expect for your draught containing the improvements of your Map as now completed ?

A. £1500, or I would be willing to take the sum actually paid by me for the plates, and I would besides expect to receive for my trouble in improving the Map, one half of the impression free from the expense of the Engraving, Printing and Stationary.

Q. What would be the expense of the engraving of the whole with its impravements ?

A. About £250 for the Engraving of the Map of Lower-Canada.

Q. What would be the expense of an Exploring Survey of the Country lying along the River St. John from its source to Lake Temiscounta?

A. Not much more than two hundred pounds; but much depends on circumstances and the nature of the Country to be explored.

Q. Are there any Townships laid out in the rear of the Townships bordering on the Ottawa ?

A. None except Wentworth in the rear of Chatham.

Q. What would be the expense of an exploring Survey of each of those Tracts of Country ?

A. I cannot say what such Survey would cost, but I would beg leave to refer to the system suggested in my answer to the queries put to me and now forming part of the appendix of the last Report of this Committee.

Q. What would be the probable expense of an exploring Survey of the interior C untry lying between Quebec and Lac des Chats on the Ottawa, extending North Westerly to an imaginary line from the depth of Stoneham to Lac des Chats?

A. It is difficult to say with any certainty what would be the expense as much depends upon circumstances, the nature of the Conntry to be explored, and yet I should conceive that a sum of  $\pounds$  500 would go a considerable way in the effectuating that object, and at any rate produce much valuable information.

Q. What are the documents from which that Country is laid down upon the Map published by you in 1815, respecting the interior Country lying between Lake St. John's and the Saguenay on the one side and the Ottawa on the other ?

A. Principally from an old Map of 1775 and Indian sketches, which appeared to me to convey the most correct idea of that unexplored y Line

tee the re Im-

impro-

it con-

aid by rouble xpense

e with

ada. of the **Femis-**

epends

nships

ach of

g leave to me Com-

vey of he Otpth of

xpense to be go a roduce

down ountry le and

which plored Country, and that Map appeared to me to have been compiled from Indian sketches.

Q. What did the Plates offered by you to the Provincial Government and mentioned in His Excellency the Governor in Chief's Message of the 21st February last, cost you ?

A. They have cost eight hundred and ninety one pounds, twelve shillings and four pence.

Q. What are the dimensions of Lake Temiscouata ?

A. Its length is about nine leagues and its breadth varies frome one to two and a half miles.

Q. Did the general Survey made by Major Holland, of Lower-Canada, under orders from His Majesty's Government in England, comprise the Country lying between Lake St. John and the Saguenay on the one side and the River St Maurice on the other, and also the Country from the latter to Lake Temiscaming and the Ottawa ?

A. I cannot say whether the instructions comprised the Survey of this tract of Country, but it does not appear from the documents in my Office that such a Survey has ever taken place, nor do I believe it has,

David Stuart, Esq. appeared before your Committee and Answered as follows :

With regard to your questions respecting the King's Posts, particularly the Soil, Climate, Timber, Lakes, Rivers, with their productions, &c. you have had information from people who are better acquainted with the Country and better judges than I am, therefore I beg leave to be filent on that fubject.

The twelfth queftion is the only one on which I can give fome information, in the Fall of 1803 I went to the King's Posts where I remained for fix years; the following fummer that I went there (fay 1804), I found that there were about one thousand Indians, Women and Children included, between the River St Maurice, King's Pofts, Mingan Seigniory and Coaft of Labrador. When I left the Posts in 180º I was forry to find that their numb r had diminished to about eight hundred, and as far as I can learn they do not at this moment amount to more than fix hundred and fifty or feven hundred at most, owing to starvation, small pox, venereal, fevers and what is still worfe, the quantity of spirituous liquors that is given to them by the Company and people trading along the Coafts. When they go on board of Veffels, Rum is their principal object, by which they get fo much intoxicated that often in getting afhore they upfet and many get drowned, and those that get ashore carry rum to their friends by which they all get drunk, and while in this ftate they often fleep in damp places by which they

E 4

get their death. During Summer they fublist on Fish, Fowl and Eggs, of which they have great plenty; and in Winter, on Beaver, Deer, Partridges, Porcupine; and when they are near Lakes by cutting holes in the ice they get Trout and White Fifh; the former they take with hooks, the latter with nets, but as this is a kind of laborious work, the ice being from three to four feet thick, they feldom try it only when in a state of starvation.

Mr. Richard Deloughry, appeared before your Committee and Answered as follows :-

"Q. Have you, as requested by the Committee examined the New Settlements of Lake Beauport, Stoneham, Valcartier, St. Patrick's and Port Neuf, and have you completed Statiffical Tables of those New Seitlements?

A. I have commenced the examination of the New Settlements referred to in this interrogatory and am proceeding in the faid examination. I now lay before the Committee a Statiffical Table of the New Settlement of Valcartier, under fuch general heads as feem to me most likely to convey the information defired. I will proceed with all diligence to examine the other Settlements mentioned in the interrogatory and when I have completed the examination will frame and lay before the Committee fimilar Tables of those Settlements.

Mr. Deloughry, afterwards also delivered to the Committee the following Tables. die i i

n ba. L. Concorrige. the constraint of a second price of the second seco in Meneral constants a bair of the a to had a model of the second and a second se A the ball of the set of the set renter of the contract of the countract of the

and a construction of the second s

the state of the

and the the second states of the

l and aver, akes the his is feet , 1 's

1.0

55

ittee

l the , St. ables

faid fable eads i. I ents the Ta-

1

ittee

•

## SETTLEMENT OF LAKE BEAUPO

8		Î		nber		-ur	6	rain	8, 8	ce.	Sown	A	rpe	nte	So	wn	in		-		Γſ	VE	S	T	DC	K
Number of Famili	HEADS OF FAMILIES			sons	Time they began	of Land u	of Wheat	of Oats	14	of Peas	Minots Potatoes															
Numbe		Age	Males	Females	Time when they	Arpens der c	Minots of	Minote	Minots	Minots of	Minots	Turnips	Timothy	Clover	Hemp	Flax Cabhages	Carrots	Bulls	Oxen	Cows	Calves	Sheep	Boars	Sows	Pigs	Stallion
0	Mr. Shadgett,	34	5	3	1821		1	Mr.	SI	had	gett ha	s er	ecte	ed	thre	e co	ttage	SOL	th	e ]			es.	Ī	1	1
12	Mr. Langlois, Mr. Frost,	1			1000	10	1	Mr.	L	nug	iois re	sldi	ng i	in t	ow	n. (	1	1	1	1	1	1	1	1		
4	Mr. Kelsell	50	4	2	1823		E				3	1	1		1				1			1				
	Mr. Hender an,	60 45	2	3	1823		L				24								1							
6	Mr. Beattie,	50	3		1823		1		ł			•				11	1			1	1					
7	Lieut. Horsley,	En		Non	e un	ler cı	nitis	atio	n			1						1	1			1	İ.			
8	Mr. Headon,	1 i		Non	e un	der ci	ilti	atio	n.									1	1	1	1	1		1		
9	Thomas Humble,	50 36	2	2	1825	5 3	1	1 1			10						1	1	1							
10	Mr. Norris,	36	2	6	1822	23					10							1	1	1	1	1		i I	1	
11	Peter Courtney,	38	6	2	1823		1			1	14	11						£	1		1			1		
12	John French,	40		1	1823		1		1		6							1	1					t i		
13	Evans Rees,	66	4	8	1822	1	a	( )	1		1 5	1	1		1			1	ł.							
14	John Carnell,	36 35 51	4	3	1822		ië i	inde	rcui	ltiva	ation.		1		1			1	Í.	ł	11		1			
10	Thomas Marsden, Mr. Milbourn,	35	2	4	1822		1	11	1	1	14										11					
17	Martin Ray,	51	2	4	1822	11	Ł.	1.1			17															
18	James Wallace,	40			e un		m	ratio	n,		1.	8										- 1				
19	Mr. Darbison,	50	22		1822				1		4	1	1													
20	Mr. Scully,	60	4	2	1823		L				1 1	1		1					Ł	1						
21	Mr. Bamfield,	40	2	2	1925	1 1	Ł				1 2	100								2						
22	Mr. Auderson,	42		4	1823	Non	ie u	nde	- cul	ltiva	tion.									ĺ						
İ	Total	Γ	54	51	1	51	Г		-		106	1		1	÷.	T	1		-	T	-		-	1	-	-1

# NEW SETTLEMENT OF PORTNEU

llies		Nuu	iber of		-	G	RAI	NS,	åe	. 8	lown,	A	RP	EN	S	Sov	vn	m			1	JIV	/E	S	то	CF	ζ.
HEADS To OF FAMILIES,	Age		rons	Time when they began	s of Land ltivation	Minots of Wheat	Minots of Oats	Minots of Rye	Minots of Barley	Minots of Peas	Minots Pctatoes	Turnips	Timothy	Clover	Ilemp	f'lax	abbages	arrots	Bulls	Uxen	Cows	Calves	Sheep	Boars	Sows	L'1gs	Deldings
Michl. Kerney	58 50 30	5	5	1821	20		30		164	1	30	듬		10	F	1 1			E	-		0	1	20			12
2 Join Geddes	50	3		1821	4		6			-	33	1	•			2					1	- 1	2		2	5 2	
3 James Thompson 4 James Blair	50 50	13355		1821	4		4				20			(											1	ĩ	
CICI	-	2	3	1821 1822	5 none		10				26												2	-1		2	
6 Geo. Kingshorough	62	5		1822	none	101		culti	vati	on											2	1	1		1	2	
7 Claude Laird	35	5		1822	-8		6		- 1	- \$	16	4									1		1			4	11
6 Geo. Kingsborough 7 Claude Laird 8 Daniel Kelly 9 George White 10 Richd. White 11 John Melghan 12 George Boust 13 Decis Doyle 14 Wm. Chambers 15 Raiph Callagan 16 Jamea Black	25	1 2 1	•	1822	4		9 4		1		16	2							- 1						1.		
9 George White	45	2	7	1822			31		4	1	8							- 1		- 1	- 1						
10 Richd. White	25	1	i	1822			-		-1	1	13	ч														2	
11 John Melghan	60	4	4	1823	none	ur	ider i	culti	valid	on		- 2								- 1			1		i	1	
12 George Boust 13 Deais Doyle	50	4 4 2	1	1822	30		12		1		15	12	8								3	2	3		1	1	
14 Wm. Chambers	42	2	4	1822			7				20	-*	1					- 1			il	٦.	1	1	1	1.	
15 Reinh Callegan	30	1 3	3	1822	2						10	3	1			1			- 1		-				1		
15 Ralph Callagan 16 Jamea Black	32	2	23	1822	5		2		1		7	1				- 1				- 1	1						
Journea Mack	-0	-	2	1823	8		10				12									1	1						
Grand Total		42	50		111		1033		14	7	234	51	9	-	-	1					10	2	8			-	-
									-			2	1			4				i	10	4	•		4 20	11	- 1

# SETTLEMENT IN STONEH

ies.	Î					G	ains	, åc	. Sov	'n,	1	Ar	pen	s S	owi	j in	Ý	1944.00	-	T	T.	E	S	TO	G	ĸ	
HEADS or FAMILIES.	Age	Per	sons	Time wh n they began	Arpens of land an der culars ar	Vinols of lieat	Minots of Rye	Minots of Barley	Pol		Lornips	Timothy	Hamp	Flax	Cabhag.	Carrots	A THE PARTY OF THE	U24,	SHO	Calves	Sheep	Boars	Sows	Pigs	Stallions	Geldings	Iares
1 John Collier, 2 Thos. Scott,	20 50 44 34 45 40	25	2 13	$1822 \\ 1821$	4	31	2		11	1	01		1	T	ī	ĪĪ	1	1		Ť		1			100	Ť	31
3 Matthew Davis.	44	5	4	1820		1	а.		10		$\frac{2^{1}_{2}}{2}$	8 2	.				*	1	4			1			- F	1	.
4 Nicholas Murphy,	34	4	4	1821	7		7	3			Ĩ	Ĩ	2	1			1	1 1	1			- 1					1
5 John Wilson,	45	3		1829	4				20				-					11	•								
6 James Cody, 7 Mr. Reyner,	40	3	1	1825	4				12		J.															-	
8 Andrew Byrne,	50	1	3	1825	5				12					1			1		- 1								
9 James Brown,	50 34	4		1825	18				12								1										
10 John Pattlson,	50 40 35	17		1822	4		4		10										,								
11 Simon Graham,	40	3		1822		2	1		24		1						1		i				1	4			
12 John Henderson,	35	4	2	1825	none	und	ler c	ultiv	ation		1								1	1							
Gd. tot. Males & Fema	les,	41	29		773	33 3	2	6	161	11	51,1	3 3	2	1-	-		1	- ,	71	- -	- -			- -		- ;	

# EMENT OF LAKE BEAUPORT.

s Sown in	LIVE STOCK	PRODUCE
Hemp Flax Cabbages Carrots	Bulls Oxen Cows Cows Sheep Sheep Boars Sows Swallions Galdings Mares	Minots of Wheat Minots of Nats Minots of Barley Minots of Peas Minots Turnips Bundles of Hay and Clover Cabbages Minots of Carrots Libs. of Sugar Calves Lambs Lam
three cottages	sou the Premises.	
town.		300 300
		200 150 520 65 62
		200 50
		45 35 43 15
	╘╌╎╾╎╾╎╼╎╼╿┓┥╾	1515'100 1500 9, 300

•

### TTLEMENT OF PORTNEUF.

-

The second second second second second second second second second second second second second second second s

Sown m	LIVE STOC	К.	PRODUCE.
Flax Cabbages Carrots	Buils Oxen Cows Calves Sheep Sows Figs	2 2	Minots of Wheat Minots of Oats Minots of Rye Minots of Barley Minots Potatoes Minots Turnips Bundles of Hay and Clover and Clover bubs, of Carrots Lbs. of Sugar Lbs. of Lbs. of
	$ \begin{array}{c ccccccccccccccccccccccccccccccccccc$	1	$ \begin{array}{c ccccccccccccccccccccccccccccccccccc$
2	10 2 8 4 20	1 1 1	541 10 10 2375 330 700 500 420 1 1 18

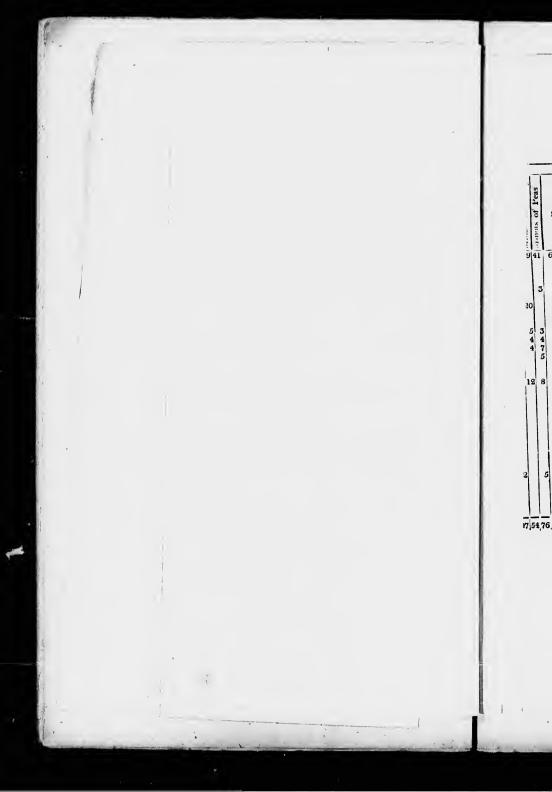
# TTLEMENT IN STONEHAM.

2

own in	1	LIVE ST	OCK					PROD	UCE	
Cabhage Corruts	even even ous Calves	Slicep Boars Sows Piece	Stallions Geldings	Mares Colts	Minots of Wheat Minots of Oats	Minots of Ryc Minots of Barley Minots of Peas	Minots Potatoes	Minots Turnips Bundles of Hay and Clover	100 Cabbages Minots of Carrots	Lbs. of Butter Lbs. of Sugar Calves Lambs Lambs Lambs Clover & Timothy seed
			1	1	40 8 50 60 30 20 10 10	12	240 560	300 150 1000 40 20	400	40 50 60 40 50
	- 7	1	1		50 178	55	2120	510 1000	400	40

6

.



	PROD	UCE.			
Minots Potatoes	Minots Turnips Bundles of Hay and Clover	100 Cabbages Minots of Carrols	Lbs. of Butter Lbs. of Sugar	Calves 1.ambs	Clover and Timo- thy seed
9 41 6190 360 150 3 200 120 30 400 120 3 200 400 400 400 400 400 400 400	210 80 8 15 20 25 0 25 0 25	500 500 300	1040 50 60 120 40 30 150 160 50 60 70	1	
2 5 40 300 2 5 40 2 5 40 30 30 30 30 15	D     120       0     120       0     50       0     50       0     80       0     400       00     400		60 50 1100	1	8
17 54 76 1934	0 990 2	50 800	2040	15	8

# GETLEMENT OF Sr. PATRICK, (Continued)

$\begin{array}{ c c c c c c c c c c c c c c c c c c c$			1 1010	AINS &	c. sown ARPENS Sown in LIVE STOCK.
Brought over,       384       631       113 5       56       221       681       421       421       421       421       421       421       421       421       421       6       421       6       421       6       421       6       421       6       6       1	HEADS. OF FAMILIES	of ersons	when they b s of Land u litivation	1 1.	Alinous Potatoes Lunnips Lunnips Linouthy Linouthy Hax Calves Calves Steep Sues Sues Sues Sues Sues Sues Sues Sues
60 John M'Clury, 134 4 5 1531 4 15206 34 14 18 1547 144 5 1 1 3 53 8 1 48 5 5	Brought over, 51 John Bourke, 55 32 Michl. Maher, 40 33 John Dee, 40 34 William Walsbe, 50 35 Patrick Kelcoe, 50 36 Loughlan Coughlan, 50 37 William Grant, 48 38 Michl. McGrath, 60 39 Charles Gouge, 48 40 Denis Doule, 48 40 Denis Doule, 48 41 Jacob Doyle, 48 43 Maurice Dunn, 42 41 Jacob Doyle, 48 43 Maurice Dunn, 42 44 Wm. McCord, 34 45 Michl. Carroll, 44 46 Wm. Synnott, 33 47 Wm. Paine, 14 46 Wm. Synnott, 33 47 Wm. Paine, 14 46 Kms. Lowther, 25 51 Michl. Murphy, 55 53 John Ardell, 45 54 John Ardell, 45 54 John Ardell, 45 55 John Ardell, 45 56 Wm. McLauskey, 57 56 Michl. Manning, 59 59 John Sullivan, 60 John M'Ciury, 45 51 Michl. Manning, 59 50 John Sullivan, 60 50 John M'Ciury, 45 51 John Sullivan, 56 51 John Sullivan, 56 51 John M'Ciury, 45 51 John Sullivan, 56 51 John Sullivan, 56 51 John M'Ciury, 55 51 John M'Ciury, 55 51 John Sullivan, 56 51 John Sullivan, 56 51 John M'Ciury, 55 51 John Sullivan, 56 51 John Sullivan, 55 51 John Sullivan, 56 51 John Sullivan, 56 51 John Sullivan, 56 51 John M'Ciury, 55 51 John M'Ciury, 55 51 John Sullivan, 56 51 John Su	$\begin{array}{c ccccccccccccccccccccccccccccccccccc$		56         2           6         1           1         2           2         1           2         1           2         1           1         10           2         12           1         10           2         1           1         10           2         1           1         10           2         1           1         10           2         1           1         1           1         2           1         1           1         2           1         1           1         1           1         1           1         2           2         1           1         1           1         2           2         1           3         3           4         3	$\begin{array}{c c c c c c c c c c c c c c c c c c c $

•

d'a

Cur.

# Sr. PATRICK, (Continued)

$\begin{array}{c ccccccccccccccccccccccccccccccccccc$		Lbs. of Butter Lbs. of Sugar Calves	Lambs Pigs Clover and Timo
$\begin{array}{ c c c c c c c c c c c c c c c c c c c$	1 1 1		1-1-
$ \begin{array}{ c c c c c c c c c c c c c c c c c c c$	500	40 30 150 160 50 60	1
$\begin{array}{c c c c c c c c c c c c c c c c c c c $		60 50 3100	1 6 8

٩.


	IN	andrer of	1	1 :	Tir	HPs.	10,40	19.1		SE'T					-					_	_	K.	_	_	_	_	_			100			_	_		
	Maio 1	Females	Time Time	Arpents of Lard	Manuts of Where	Munds of Ryc	3 1	-	Turn pe	-	Caner	Fiat	L'abbages	Carnets	Dues	Cours	Calves	Bours	Soles	Sections.	Ucidings Mater	( tules	Minute of When	Milliots of Oans	Minute of Ryc	Minors of Barley	Manuto of Peas	Minute of Potences	Munthed Turning	Bunches of lisy	Cabiagues	Minots of Carnes	In. of Butter	liber of Sugar	Lamba	Page
atter Houcke, atter Abraham, atter A	的物料科科研研制制物物的物料的物料的物料和有品质物化学的发展体系在含含的原因化学的内容化学的生产生素的	441911591499419914928555552889 51194551154110135552	18:11 18:11 18:11 18:11 18:11 18:11 18:11 18:12 18	144 90 122 235 90 90 161 15 90 161 15 90 161 15 90 16 10 0 16 10 0 16 10 0 16 10 0 16 10 0 16 10 0 16 10 10 0 16 10 10 20 5 90 10 10 20 5 90 10 10 20 5 90 10 10 20 5 90 10 10 20 5 90 10 10 20 5 90 10 10 20 5 90 10 10 20 5 90 10 10 20 5 90 10 10 20 5 90 10 20 5 90 10 20 5 90 10 20 5 90 10 20 5 90 10 20 5 90 10 20 5 90 10 20 5 90 10 20 5 90 10 20 20 10 20 20 20 10 20 20 20 20 20 20 20 20 20 20 20 20 20	settler 10 10 10 10 10 10 10 10 10 10			4 4 444 444 444 444 444 444 444 444 44		0 3 2 3 3 3 3 3 3 3 3 3 3 3 3 3 3 3 3 3				-8	2 2 2 2 1 2 2 1 2 2 1 1 2 2 1 1 2 2 1 1 2 2 1 1 2 2 1 1 2 2 1 1 2 1 2 1 1 2 1 2 1 1 2 1 1 2 1 1 2 1 1 2 1 1 2 1 1 2 1 1 2 1 1 2 1 1 2 1 2 1 1 2 1 1 2 2 1 2 2 1 2				3	1 3 1			76	gréo 1 60 11 90 25 90 40 12 90 12 90 12 90 12 90 12 90 12 90 12 90 12 90 12 90 12 90 12 90 12 90 12 90 11	30 10 10 10 10 10 10 10 10 10 1	5	10 10 10 10 10 10 10 10 10 10	350         600           601         700           530         700           530         700           530         700           900         900           900         350           1100         1100           1100         1200           1100         1200           100         1200           900         900           900	20 40 200 30 40 40 1.50	660 1000 5000 5000 1000 1000 1000 1000 1	800 800 800 800 800 800 800	10	1 80 600 1 40 300 1 40 300 90 300 90 300 40 80 80 50 50 50 50 50 100 400 100 100 400 100 100 10	1.50	2 1 1 1 1 1 1 1 1 1 1 1 1 1 1 1 1 1 1 1	5 6
in Oneil, m. Hrown, Hd. Ward, mrv Patten, an Mathers, drew Kerr, 10 Sollivan, nes Johnson, 28	554994	4 20 20 20 4 4	818 821 818 818 818 818 818 821 821	87 24 15 42 29 99 99 99 100 4	30 1212 121 71 201 121 201		3 1 1 1 1 1 1 1 1 1 1 1 1 1 1 1 1 1 1 1	60 45 94 50 30 30 10	8	1:1 8 4 14 4 5	1				2	5 6 4 1 5 9 12	1 3				1 1 1 1 1 1	1		100 200 50 3 ree u 60	18 1 10 5 8	1 8	ree n 6 ree n do 6 6	600 400 800 400 600 530 600 80	3.50 900 520 50	1000 700 160 300 180 100		4 9 3	600 600 150 200 50 100 000	90	8 3	5

TABLES

# SETTLEMENT OF SAINT PATRICK

All     All <th>Numbe</th> <th>13 3 mm</th> <th>LIVE STOCK.</th> <th>PRODUCE.</th>	Numbe	13 3 mm	LIVE STOCK.	PRODUCE.
d primes Amon.       23       1       1:2       1       1:2       1       1:2       1       1:2       1       1:2       1       1:2	Age Age Number	Time whon for a set of the set o	Lulis Oxen Oxen Cows Lalvey Boars Boars Boars Boars Lars Autors Cots	Linots of Outer Linots of Narey Linots of Paricy Linots of Paricy Linots Postees Linots Postees Linots Lumps under of Linot Linots Carrots See of Botter As of Suger Linot Linots Carrots See of Botter As of Suger Linots Paricy Linots Carrots Linots
	el Francis Arnett, 52, 1, 1 5 Veter Anderson, 53, 1, 1 4 Dinita Zeil, 27, 1 4 Dinita Alore, 57, 1 5 Parra Marca, 57, 2 5 Dinita Marady, 57, 4 5 Didohn Marady, 57, 4 5 Didohn Mulally, 40, 2 5 Didohn Mulally, 5 5 Didohn Mulaly, 5 5 Didohn Mulally, 5 5 Didohn Mulally, 5	$\begin{array}{ c c c c c c c c c c c c c c c c c c c$		$\begin{array}{ c c c c c c c c c c c c c c c c c c c$

i



Robert Christie, Esquire, of Quebec, Advocate appeared before your Committee and answered as follows:

Q. Have you any local know edge of the Country on the Ristigouche River and what is the nature of it in general?

A. Yes, I had occasion to pass that way last Summer towards the latter end of July, in Company with J. T. Taschereau, Esquire. The Country is generally mountainous, the whole distance from the Indian Village to near the Portage on the Wagansis, and with little exception, the Hills advance to the Edge of the Water; they appear for the most part unfit for the purpose of Agriculture and are in general stupendously high and steep, and in some places almost precipitous. There are however fmall intervals of alluviat Land in certain places, but thefe are not very frequent nor fufficiently extensive for making any confiderable Settlements .- The face of the Country near the Wagansis and on the Riftigouche, for fome diftance below it, is more level than in the Inferior Parts of the latter river, but I think that a Settlement hereabouts would labour under many disadvantages by reason of its remoteness from other Settlements and the difficulty in approaching it

Q. What is the diffance and the nature of the Soil and Country on the Portage between the two Rivers Wagansis, one emptying into the Riftigouche, the other into the Grand River, which alfo discharges itfelf into the River St. John, at about five leagues above the Grand Falls?

A. The diftance over the Portage is I believe generally reputed to be three leagues, and from having travelled it, I fhould myfelf think it to be fully that diftance. On leaving the Wagansis on the Riftigouche fide, there is a confiderable ascent, after which the land gradually flopes away until reaching the Wagansis on the opposite fide. The Land is very good and well wooded all over. The whole courfe of the Grand River from the Portage to the St. John, eight leagues, is alfo good land, and the people on the Madawaska Settlement are beginning to make Settlements on the Lower parts of it near the mouth, which promife well. The Navigation of this River (Grande Rivière) is in many places obftructed by Jambs of drift-wood torn away by the floods in the Spring, which form dams across it, which year after year accumulate filling up with Soil, fometimes divert the courfe of the River into new Channels.

Q. What is the diftance from the confluence of the Grand and St. John Rivers to the confluence of the St. John and Maduwaska, and what is the nature of the Soil and appearance of the Country? A. The diftance is about eight leagues and the whole way on both fide is well fettled by a Colony of Acadians, who appear to be in good circumftances, the land is a rich loamy Soil in general. The River in the Spring overflows its banks and leaves a deposit which fertilizes the Ground to an aftonifhing degree. On either fide of the River, the p/atins or flat Grounds extend inland for fome diftance. They produce abundance of Hay and Pafturage, and enable the Inhabitants to keep numerous flocks and herds, and thefe would if they had any means of getting to Market with them be a fource of great wealth to the Settlement.

Q. Have they no roads to as to come out to the St. Lawrence and thence to the Quebec Markets ?

A. No, they have in fact no fuch thing as a main road in their own Settlement, ufing the river as fuch by means of *pirogues* or fmall wooden Canoes, and this even from houfe to houfe. Their communication with the St. Lawrence, is extremely difficult and has I believe never been attempted by them with any thing like produce or Stock of any kind: the people feel the difadvantages under which in this refpect they are placed, and complain much on that fubject. They have in coming to the St. Lawrence fifteen leagues of water carriage to perform up the River Madawaska and Lake Temiscounta, before getting to the Portage, which is twelve leagues through and entirely impracticable for carriages. They are distant from Fredericton in New-Brunswick upwards of fifty leagues, and the interruption of the Great Falls as well as a want of roads in that direction alfo precludes them from that Market.

Q. Is the land generally good throughout the Temiscouata Portage, fo as to be fit for Settlements ?

A. Generally, it is good, but there is one tract near the River St. Francis, where it will be utterly impoffible to place Settlers— It extends three or four miles on either fide of the Portage, but I cannot fay how far in depth. The whole face of the Country hereabout is one entire bed of fhivered Stone. It would be very eafy to form Settlements on that Portage if the road were only opened.

Q. Does the Portage abound with materials for making roads, and what in your opinion might a good road across that whole line of Portage coft?

A. The Portage in many places abounds with good materials for roads, fuch as timber for *Pontages* or caufeways, Stone and Gravel in abundance. I do not confider mytelf as any way fit for giving an opinion as to the probable cost of making a good road through the Portage from St. André to the Lake *Temisconata*, but

way

wou who

the

it ?

have

ever

it fe

ten l

Rive

but

two

the c

Maa

alon

prob

The

J

to

Q

Q

Rift

try o

ing i

alfo (

abov

and a

dawa

the (

rence

Port

road

whol

Q

Q

Q

Q

A

Q

A

1 both be in The which · fide fome d enthefe n be

rence

their les or **F**heir t and like tages nuch fteen vaska h is: ages. ds of ell as that

uata

liver ersbut I ntry very only

bads, line

rials and t for road uata;

but should imagine that four thousand pounds would go a great way towards it :- Six thousand pounds under proper management would I apprehend fuffice to make a good road throughout the whole distance.

Q. Have you any knowledge of the nature of the Country on the St. John river above the Madawaska Settlement and what is it ?

A. I Have no knowledge of it from my own obfervation, but I have understood from good authority that it is a rich Country and every way fuited to Agriculture.

Q. What fort of land is there on the Madawaska River and is it fettled ?

A. The land on the Madawaska river, a distance I believe of ten leagues or thereabouts from the head to its confluence with the River St. John, is of a most excellent kind as it appeared to me, but there are no Settlements on it with the exception of one or two families placed there, as I underftood, by the Government for the convenience of the Mail ('ourier. The young people of the Madawaska Settlement, are however beginning to make clearings along this River in fome fpots, and in a few years hence it may probably become as flourishing a Settlement as Madawaska itfelf.

The following queftions were transmitted by the Committee to J. T. Tuschereau, Elquire, who communicated the answers

to them annexed.

Q. 1. Have you any local knowledge of the Country on the Riffigouche River, and what is the nature of it in general ?

Q. 2. What is the diftance, the nature of the foil and Country on the Portage between the two rivers Wagansis, one emptying into the Riffigouche, the other into the Grand river, which also discharges itself into the River St. John at about five leagues above the Grand Falls ?

Q. 3. What is the diftance from the confluence of the Grand and St. John Rivers to the confluence of the St. John and Madawaska, and what is the nature of the foil and appearance of

Q. 4. Have they no roads fo as to come out to the St. Lawrence and thence to the Quebec markets?

Q. 5. Is the land generally good throughout the Temiscouata Portage, fo as to be fit for fettlements?

Q. 6. Does the Portage abound with materials for making roads, and what in your opinion might a good road acrofs that whole line of Portage cost?

Q. 7. Have you any knowledge of the nature of the Country on the St. John River above the *Madawaska* fettlement and what is it?

Th

fed

con the

Mr. Dis

clea

ry o "P

" C

" e'

66 C

« 1)

" d " tl

• J

« ir

se tr

· cc in

66 W

« O

۰۰ tl

« m

" th

« tu

« th

« ft:

« ht

« ne

« no

« pre

« ca

difch

other

autho

me t

River

that fpcke

up fre

"

As

Q. 8. What fort of land is there on the Madawaska River, and is it fettled ?

### [Answers to the questions above annexed.]

A. 1. I afcended the river Riftigouche in a canoe last summer as far as the River *Hagansis*. This is the only means by which I have been enabled to acquire any local knowledge of the Country Its nature appeared to me to be generally mountainous and little fit for culture, excepting that part from the mouth of the river Riftigouche to a little diftance above the river Metapedia. There is alfo a confiderable extent of land at the head of the River Riftigouche where good fettlements might be made. The borders of the River Riftigouche are covered with very fine timber for building, a great deal of which is taken for purpofes of commerce. This river is further remarkable for its Salmon.

A. 2. The diftance of the portage between the two rivers Wagansis is about nine miles, the land is divided by a height which is of pretty eafy afcent, this portage is well fitted for culture and is covered in general with hard wood, fpruce and other woods. The river Wagansis which difcharges itfelf into the river Ristigouche, would be navigable for canoes if cleared of the trees which obfruct it, the land about it is flat and covered principally with Alders. The river Wagansis which difcharges it-feif into the Great River is alfo navigable for canoes if cleared of trees, its borders are low and covered with Alders and high trees. The fame obfervation might be made upon the Great River which difcharges itfelf into the river St. John, the greatest part of the borders of which is covered with maple, building wood and mixed wood, the whole appears fit for culture.

A. 3. The diftance from the difcharge of the Great River into the St. John to the difcharge of the River Madawaska into the St. John, is about 27 miles. The country in this extent is level and inhabited on both sides; the farmers appear well off notwithftanding the inconveniences they labour under, effecially those of want of roads and of an outlet, and also those arising from the state of uncertainty in which they are, not knowing whether they form part of Lower Canada or New Brunswick, or the State of Maine. The foil appears to be rich (rich loam) very fit for culture. There appear to be very fine fields; wheat and other grain grow well. This country, in appearance promises to become a country of great importance in agriculture untry and

liver,

ier as ich I lounand f the edia. the The tims of ivers ight ture ther e rithe rin-; itd of ees. iich the and innto leot. ılly ing

ing

or

m)

eat

ro-

re

fed to flight frofts about the twenty-fifth of August; but this inconvenience must dilappear there as well as elfewhere as foon as the clearing of land augments I will cite on this fubject what Mr. Mofes Greenleaf has faid in his " Statistical view of the District of Maine" of 1816, page 25, on the effect of land clearing or of felling trees, and this in relation to a place not very diftant from the river St. John. " It is well known in other " parts of the United States that any confiderable progrefs in " clearing the furface of the earth has been attended with an "evidently favorable change in the temperature of the atmo-" sphere. These facts will in a degree account for and be confirm-" ed by the varieties in the climate noticed; and in fupport of " the general inference, another circumftance in point may be ad-" duced ; near the centre of the diffrict and beyond all the fet-" tlements yct made (if we except the few near the river St. " John) is a tract containing about four hundred thousand acres " in which the fnow is ufually gone and the leaves appear on the " trees two or three weeks earlier in the fpring, and the weather " in the fummer, particularly during the night, is fenfibly much " warmer than in any part of the furrounding country within 40 " or 50 miles of it. The only observable difference between " this and the adjacent country, to which this difference in cli-" mate can be readily referred, is, that the earth's furface in " this tract is more exposed to the direct rays of the fun than in " any other part of the Country of equal extent. In the au-" tumn of the year 1798 a tremendous hurricane fwept over " this tract and levelled with the earth nearly all the trees then " ftanding; fince which fires kindled by the Indians and other " hunters have overrun the most of it, and in many places " nearly cleared the furface, a young growth has arifen but it is " not yet in many places fufficient to fhaue the ground, fo as to

" prevent in any degree the direct action of the funs' rays upon it." " I will refer also to " Young's letters of Agricola" on the " causes which affect the climate and ameliorate or temper it."

As to that part of the river St. John which extends from the difcharge of the River Madawaska to its fources, I have no other knowledge but from the reports of farmers and of the authors which I will cite. The farmers of Madawaska told me that the foil of the land along the latter part of the River St. John is nowife inferior in geodnefs and quality to that of the first part of this river of which I have just now fpcken. This fecond part is inhabited for about eight leagues up from the difcharge of the Madawaska, and I have been

told that many perfons are defirous of having land there. This part of the river St. John, that is to fay, from its junction with the Madawaska up towards its fource, reaches nearly to the River St. Lawrence, it comes from feveral lakes into which feveral rivers difcharge themfelves and approaches very near the river Etchemin. The Indians afcend this river in Canoes at times and reach the river Etchemin by a portage in order to come to Quebec. Some Americans have gone down this River in canoes by making fome portages from the State of Maine. It appears that this river affords a communication very far into the interior approaching the Etchemin in Lower-Canada and the State of Maine. It appears that an extensive lumber trade might be carried on here and lumber arrive into the Bay of Fundy by this River.

To give an account of what the older observers thought of the country in the neighbourhood of this river, and of what modern observers think of it, and in support of the reports concerning it, I will cite the following paffages of Charlevoix and of Greenleaf. Charlevoix. vol. 1st quarto page 117, fays "to return to the Ri-" ver St. John, it is one of the largest of New-France. The bor-... ders are covered with fine oaks and many other forts of trees, « the wood of which is of good quality, and particularly the a beech trees, the fruit of which is triangular and difficult to o-« pen; but when prefented to the fire it opens itself and has a very good tafte. There are also to be found there vines, the "grape of which is very large, the skin thick and hard, and " the tafte delicious". Greenleaf after having given a general defcription of the Interior of the Diftrict (now State) of Maine which he reprefents as excellent Land, and where he fuppofes that the River St. John forms a part of the State of Maine, fays page 126 of his Book, " The Country watered by the St. John " and its numerous branches forms the largest fection of the In-" terior of Maine. In the eastern part of this the furface is com-" paratively very level, lying generally in broad gentle fwells of " an excellent foil, with a large growth of maple, beach, bafs, "Walnut &c. intermixed occafionally with firs and other ever-" greens. On the ftreams are large and rich intervals. Proceeding " weftward the hills rife higher with greater diverfities in the " furface and qualities of the foil, about the heads of the Aroos-" took on the fouth and Madawaska on the north, are Moun-" tainous tracts, the intermediate fpace and that extending weft " to the boundary of the Diftrict may be confidered generally " as a hilly Country of a good foil; the growth of Timber is ge-" nerally the fame as in other parts of the Diffrict between the

"

58

44

"

66

" "

"

66

66 -

"

66

66

66

"

66 1

66 (

66

66 1

66 t

\*\* :

66 C

66 t

66. 0

" 2

46 m

" {

46 k

« j

. . . (

. 66 t

er ti

66 lo

66 f

I .....

\$6 r

E

2 " 1 fouth western branch of the St. John and the Canadian Frontier, there is a tract of fome extent of level, poor land, covered
principally with hemlock and white birch, and about the great
Lakes on that branch are fome confiderable tracts of low Land
with a growth of fpruce and cedar, but these are not sufficiently extensive to form an important exception to the general des-

" Page 123 he fays on the whole there is no vacant territory in the United States, which affords fo many advantages of communication with different markets already eftablifhed and flourifhing, as are to be found in the unfettled part of Maine; and it may be confidered as rich in point of foil and containing as little wafte Land as any other part of New-England of equal extent. As it proceeds in improvement, flour, pork, beef, wool, flax, &c. will become its' ftaple articles. The products of about one half the territory will moft naturally find their way to market on the St. Lawrence and St. John, whence neither confumption or exportation; unlefs meafures are seafonably taken to provide for good roads to the markets within the Diftrict (of Maine); and more effecially to improve the advantages offered by it."

Page 129 he fays " the St. John is paffable for boats afcending " and defcending from the grand falls near the eattern bouns" dary, to its fource in the Lake Ahpmoojeenc-Gamook, excep-" ting a fmall portage above the junction of the Madawaska of " about 20 rods in length. The general rapidity of the current " is not great, boats defcending with it requiring about half the " time which they do in the alcent. To pafs the grand falls re-" quires a portage of about  $1\frac{1}{2}$  mile, below which is good boat " navigation to Frederickton at the head of the tide."

Page 131, he fays; "nearly one half of the yet unfettled part of the Country lies on the waters of the St. John, which will afford the cheapeft conveyance for its Lumber and produce for many years; it may therefore be expected that whenever this fhall be fettled, nearly its whole trade will be confined to markets on that river, out of the Jurifdiction or controul of the tate and dependant on the policy or caprice of a Foreign Government; and whenever profit or advantage might accrue to the community from the reciprocal exchange of commodities between its different members or fections, it will be wholly loft, unlefs a fafe and eafy communication fhould be opened from form of the Sea-Ports within the Diffrict (of Maine) to that

there, i juncnearly es into very in Cain ordown State cation .owerenfive into

of the odern ing it, nleaf. 1e Rie bortrees, y the to ohas a , the , and eneral Maine pofes fays John e Incomills of bafs, evereding the the roosounweft rally s gethe

" extensive and valuable territory, to fuggest the practicability of " fuch communication is the prefent object" &c.

Page 132, he fays.

"To reach the central part of the Territory or the South "Western branches of the St. John, by the assistance of canals from the tide waters in Maine, three Routes present themfelves, viz:-Ist Through the Kennebeck into Moose-head lake, thence into the West branch of Penobscot through that descending to Chesuncook Lake, from thence ascending through "Umbazukicus to its source and thence to Lake Ahpmoojeene-Gamook at the head of the South Western branch of the St. John.-2nd. Through the Penobscot, following its Western branch to the head of Chesuncook, and thence as before.-3rd "Or through various small Streams and Ponds connecting in a "measure both the former."

It appears by these extracts of Greenleaf, that he considers the Territories on the River St. John as forming part of the State of Maine, and that he already contemplates the means of drawing the commerce of it to the seaports of this State, and to turn it away from Quebec or New-Brunswick.

A. 4. 'The Farmers settled on the River St. John have no roads on their Farms, nor any outlet to go to Lake *Temiscouata*, their only communication between each other, and at this lake, is by canoes upon the River St. John and on the River *Madawaska*, they do not even know the regulations they ought to observe respecting the roads, not knowing under what Government they are.

From Lake Temiscouata there is a very bad road or outlet called the Temiscouata Portage of about thirty six miles long, to reach the River St. Lawrence ; It may be said that they cannot make use of it in its present state to come to the Quebec Market.

A. 5. The land is fit for settlement in the greater part of the Te-miscouata portage, but there is a chain of high Mountains which divides it, and one part of this read for about two miles' is a complete uncultivable rock.

A. 6. This portage abounds with the necessary materials fit for the making of roads, either upon the old plan of the Country or according to the system of M<sup>4</sup>Adam. To make and complete this road and make the hills in the mountains of easy ascent would cost I think about  $\pounds$ 4000 Currency. Perhaps en the M<sup>4</sup>Adam plan a less sum might answer. From the end of this Portage to go to the River Madawaska a fmall steam boat might be confructed to navigate on the Lake Temiscouata, which would facilitate the communication by this route to New-Brunfwick. From this Lake to the River St. John a road would be required along the River for pea [Ex

L

1. 2. 3.

Road

4.

5. Leed

6.

1

To Hi Dal litar &c.

The u

That ance of

#### ity of

louth anals mfellake, desough eenee St. stern -3rd in a

s the te of wing rn it

oads heir s by iska, resare. cal-, to not ket. Tehich om-

for r or lete uld lam ) go :ted the ake iver

Madawaska the Lands of which are habitable. If the Lands about the River St. John were fettled up to its fources, divers other roads would be required between the river St. Lawrence and this river, between Quebec and St. André, and particularly one opposite to Quebec.

A. 7. This queftion is answered by the answer to the third question.

A. 8. The lands along the river Madawaska are fettled only for a finall diftance from its junction with the St. John ; they appeared to me to be generally fit for culture and tolerably level.

# [EXTRACT from the JOURNALS of the House of Assembly.] MONDAY, 17th February, 1823.

IST of Roads referred to in the Governor in Chief's Message, with a Schedule of the documents relating thereto.

Read through the Portage.

1. Petition of André Marquis, Courier.

2. Further statement of André Marquis.

3. Petition of Charles Taché, Esquire.

Road from Grand Point in the Township of Kingsey to Seigniorial Line of Saint Gregoire.

4. Petition of several inhabitants of Three-Rivers.

Road commonly called Craig's Road.

5. Petition of Landholders in the Townships of Ireland, Inverness and Leeds.

Road from Sorel to Drummondville. 6. Petition of Inhabitants of Sorel and Drummondville.

Road to Kennebec, State of Maine, United States of America.

#### No. 1.

To His Excellency George, Earl of Dalhousie, Baron Dalhousie, of Dalhousie Cassle, Knight Grand Cross of the Most Honourable Military Order of the Bath, Governor General of North America, &c.

The undersigned, Courier, carrying the Mails between Quebec and Fredericton,

Humbly represents to Your Excellency,

That the changes that have taken place since last year, in the conveyance of Mails by the way of the Portage which leads to the Lake Temiscouata, requiring your Petitioner to pass this Portage every week instead of every fortnight, as formerly, it becomes more necessary than ever to repair the worst parts of this Portage, as well to accelerate their passage as to secure their safety and that of the Courier and other Travellers.

That about Two Hundred Pounds has sufficed, not only for making the Bridges required, but also to make Causeways over the Marshes, the passage of which was almost impracticable in many places for six leagues and a half, that is to say from the St. Lawrence to the place called the *Grande Fourche*.

That from that place to the Lake, a distance of five leagues and a half, there are still some Marshes, the passage of which is dangerous and extremely difficult, and over which causeways are highly necessary, as it has already been done lower down. Wherefore your Petitioner respectfully prays that your Excellency will be pleased to order, that the latter portion of the said Road be repaired like the former, and shall pray.

Riv. du Loup, 12th Dec. 1821.

#### His ANDRE ⋈ MARQUIS. mark.

Th. Casault, Ed. Michaud. } Witnesses.

We the undersigned certify that the allegations contained in this Petition are true.

Rivière du Loup, 12th December 1821.

#### ADOLPHE ROBITAILLE, ED. MICHAUD, LOUIS CARON.

#### No. 2.

André Marquis, Courier between the entrance of the Portage to Long's on Lake Témiscouata, has been seventcen years in the service.

Says,

The Road from the *Grande Fourche* to Long's, a distance of eighteen miles is in so very bad order, that it is necessary in the Spring and Fall to take a circuitous route through the woods, and that a sum of about four hundred pounds would be adequate to repair the Road.

That in the Spring and Fall of the year, he is compelled to go through the woods from Long's to the entrance of the Madawaska River, a distance of fifteen miles : that a Road might be made for about two hundred pounds.

That to make a permanent Road fit for carriages, from the entrance of the Grand Portage to Long's at Lake Temiscouata, a distance of thirty-six miles and sixteen acres, a sum of two thousand and five hundred pounds to three thousand pounds would be required. tati cer men this tere six sett T the four men

To

T

H pour Laka your insuf T the s necess of si over W Excess shillin accou

laid ł Aı

K:

To H

eek inhan ee their er Tra-

naking es, the for six e place

and a us and y, as it especthe latpray.

IS.

his Pe-

LE,

Long's

ghteen nd Fall fabout

hrough , a diso hun-

ntrance ince of e hun-

That he has ten leagues through the Portage without a single habitation, that it would greatly facilitate the conveyance of the Mails, if a certain number of settlers could be procured, and that unless Government would insure rations or a compensation in money, no settlement on this route will be made.

That one of his sons will agree to settle on one of the Lots latterly entered upon by one David Gardner, on being allowed two shillings and six pence a day, for two years, and that a son of Long's would also settle.

That the Courier employed from Lake Temiscouata to a place calle the Dégéle, a distance of forty five miles, not a single habitation is to be found, that in consequence the Courier is much exposed, and that settlements can only be expected by compensation.

#### No. 3.

To His Excellency George Earl of Dalhousie, Knight Grand Cross of the Most Honourable Military Order of the Bath, Governor in Chief of the Province of Lower-Canada, &c. &c. &c.

The Petition of Charles Taché, the younger, of Kamouraska, Esquire. Humbly Sheweth-That the small Sum of one hundred and fifty pounds currency granted by the Legislature for repairing the Road to Lake Temiscouata in the year 1821, which repairs were made under your Petitioner's direction, by order of your Excellency, has proved insufficient for the purpose.

That your Petitioner in consideration of the impossibility of rendering the said Road fit for travelling, and of making the works of absolute necessity with that sum, has expended out of his own monies the sum of sixty one pounds thirteen shillings and two pence halfpenny currency over and above the sum granted by the Legislature.

Wherefore your Petitioner most respectfully prays that it please your Excellency to order that the said sum of sixty one pounds thirteen shillings and two pence half pency be reimbursed to him, or that the accounts and receipts of your petitioner respecting the said repairs be laid before the Legislature at the next se sion for their consideration.

And shall pray, &c.

Kamouraska, 8th January 1823.


#### CHS. TACHE', Junr.

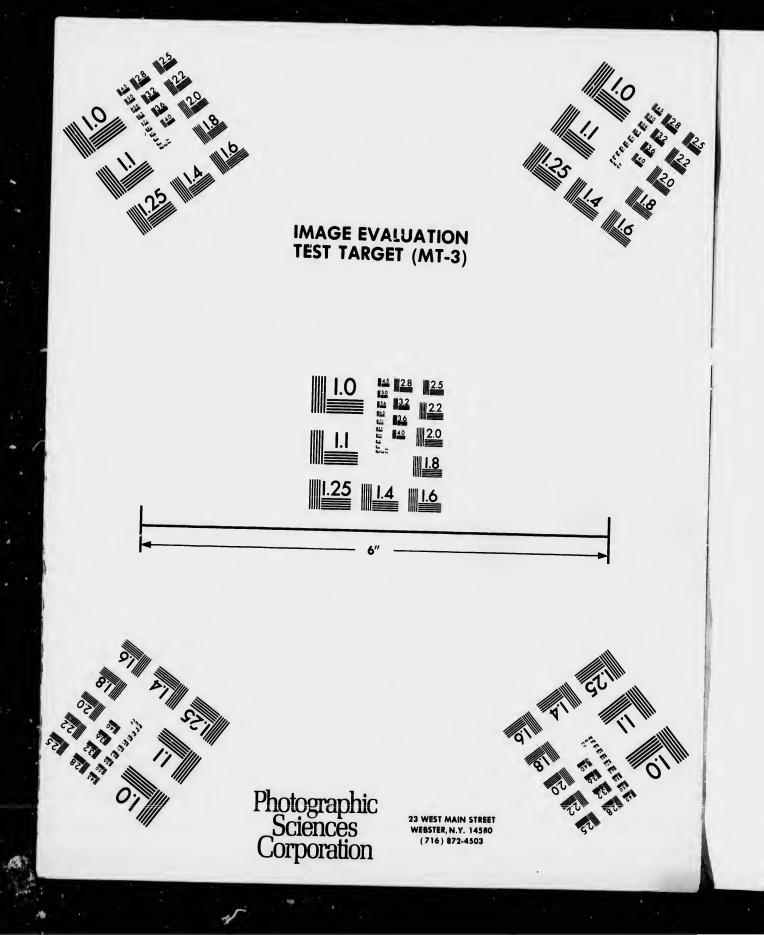
#### No. 4.


To His Excellency the Earl of Dalhousie, Knight Grand Cross of the Most Honourable Military Order of the Bath, Captain General and Governor in Chief of British North America, &c. &c.

The memorial of the Subscribers to the Winter Road lately completed from Grand Point in Kingsey to the Seigniorial Line of Saint Gregoire,

F 2







tweenty-four miles of which were begun in one thousand eight hundred and sixteen by the Commissioners for the interior communications in the County of Buckinghamshire;

Humbly represents,

That they were induced to finish the opening of that Road from a conviction of its being of great utility in promoting the Settlement of the neighbouring Townships, and also benefiting the Commerce of the Town of Three Rivers as well as shortening the distance from Grand Point to Three Rivers by twenty three miles.

That a moderate aid from the Legislature not exceeding three hundred Pounds, would effectually complete the Summer Road of twenty-eight miles, and thereby tender most essential services to all the adjoining Townships, and greatly faciliate their progress of culture and encreasing population.

Wherefore, your Excellency's Petitionates, humbly request that an aid not exceeding three hundred pounds should be granted them.

And your Petitioners as in duty bound will never cease to pray.

Three-Rivers, January 7th 1823.

[Signed by 29 persons.]

#### No. 5.

To His Excellency George, Earl of Dalhousie, Knight Grand Cross of the most Honourable Military Order of the Bath, Captain General and Governor in Chief in and over the Provinces of Lower-Canada, Upper-Canada, Nova-Scotia, New-Brunswick and their several dependencies, Vice Admiral of the same, &c. &c. &c.

The Petition of the undersigned Land-Holders of the Township of Ireland, Inverness and Leeds.

Humbly represents,

That in consequence of the Lands bordering on Craig's Road from the Seigniory of Saint Giles to the District line, being owned by persons who have not performed the settling duties or caused the said Lands to be occupied, the making and repairing of the Roads have thereby not been attended to, and have therefore become so excessively bad a to deprive the persons now settled in the said Twonships of Ireland, Inverness and Leeds, from bringing the produce of their Farms to market.

That the bad state of these Roads is of the greatest injury and detriment to all the Settlers upon the Township Lands generally, and will ultimately be ruinous to the settled Landholders in the said Townships, unless the said Roads and Bridges be repaired. The full amount of costs for so doing will not exceed the sum of two hundred and fifty Pounds currency.

Your Petitionners therefore humbly pray that Your Excellency will

be j

I the 1 the tence Que is no 2 about cause the y since your will of

A Prov

To :

т

Th

which

Villag

them,

littera

cularl

as the

duce e

a dist

Yo

hundred as in the

fro.n a ment of e of the Grand

hundred ty-eight djoining treasing

it an aid

y.

Cross of General Canada, veral de-

ship of

d from by perhe said ds bave ressively of Ire-'arms to

d detriand will vnships, of costs Pounds

cy will

be pleased to take their case into consideration and to grant such relief as may be deemed necessary.

And your petitioners as in duty bound will ever pray.

[Signed by 35 persons.]

# Ireland, 10th January 1823.

I beg leave to state you partly the situation of some of the Bridges on the Road stated in the Memorial.

1st. Kempt Bridge which is about one hundred and fifty feet between the two Lakes, namely, the Trout Lake and Lake Pitt, if it's not attended to, will stop all the communication between the Townships and Quebec, unless they go round by Three-Rivers, which I am informed is near one hundred miles farther.

2d The Grenadier's Bridge about one hundred feet, Miller's Bridge about the said extent; forty several other Bridges of inferior sizes and causeways that were built in the time of Sir James Craig, as I think in the year one thousand eight hundred and nine, have never been repaired since, only little temporary repairs that the few Inhabitants did; I hope your goodness will state the said to His Excellency, and so doing you will oblige,

#### Sir,

SIR.

Your very obedient humble Servant,

## JOHN MILEAN, L. M.

A. W. COCHBAN, Esq. Provincial Secretary, Quebec.

#### No. 6.

To His Excellency the Right Honourable George Earl of Dalhousie, Knight Grand Cross of the Most Honourable Military Order of the Bath, Captain General and Governor in Chief in and over the Provinces of Upper and Lower-Canada, &c. &c.

The Petition of the Inhabitants of Sorel, Drummondville, &c. Humbly Sheweth,

That at present there is no Road between Sorel and Drummondville, which not only affects the advancement of these important and growing Villages, but is a serious embarrassment to the trade carried on between them, as well as most injurious to the intermediate Inhabitants, who are litterally shut up from all communication with these places, but particularly with the former one to which they transport their produce.

Your Petitioners daily continue to lament the want of a direct Road, as the Inhabitants of Drummondville are obliged to transport their produce either by the River Saint Francis or by the present circuitous rour, a distance of no less than seventeen leagues, while Drummondville is only nine leagues distant from Sorel in a straight line and across a fine level Country, most suitable for a Road, having no hills, and but one River to be crossed to impede the progress of any carriage, while the present mode of conveyance is attended with innumerable inconveniences from the unevenness of the Road, Ferries, &c. if the goods are sent by land, and by many rapids, portages, &c. if conveyed by water, together with the great distance of the journey, whereby the expenses of transportation are considerably encreased.

That a direct Road has long been desired by all the Inhabitants of these places, and they have succeeded in completing part of the proposed Road, but are unable to finish the whole without Your Excellency's assistance. On the proposed Road leading directly from Sorel to Drummondville, about five miles have been made and are in good order, as also six miles through the Seigniory of *Deguire*, leaving only about sixteen miles of new Road to be made at the public expense, and out of those sixteen miles four and half leagues of the new Road are cut, twelve feet wide, marking out the Road very distinctly from *Deguire* to Drummondville.

I

at

vi

hi

т

si

k

m

pa

an

 $\mathbf{pl}$ 

R

mi

М

R| vil

That Mr. Josia. Wurtele has a Settlement of about three hundred Settlers, in the Seigniory of *Deguire*, who are totally destitute of a Road to either of the aforementioned places, thereby suffering great inconveniences, as they are unable to take their produce to Sorel and also to convey those articles in return to their Settlement which their necessities require.

That Sorel and Drummondville are rapidly encreasing in population, that at the former place, five new wharves have been lately erected for the accommodation of Steam-Boats, that ar extensive Tradents between Sorel and Drummondville, as also with the intermediate try and with the Country South of Drummondville; further, such a Road as the one laid out by your Petitioners would undoubtedly enhance the value of the Lands through which it may pass, as well as the circumjacent Lands; but above all, it would contribute greatly to the prosperity, welfare, and hapiness of your Petitioners.

Your Petitioners are further stimulated to petition Your Excellency on the present occasion, as no public monies have a yet been expended on the improvement of Roads, convenient to theru; and as they have advanced considerable sums, especially at Sorel, for the making of this new Road, they have little doubt but Your Excellency will take their circumstances into consideration, and will grant them that supply which the nature of their case requires.

And your Petitioners, as in duty bound, will ever pray.

Sorel, December 30th 1822.

[Signed by 36 persons.]

s a fine ut one ile the niences sent by togenses of

ants of roposed lency's orel to order, about and out re cut, ruire to

undred te of a great ind also neces-

ilation, ited for ts asucn a nhance he cirto the

ellency pended y have of this e their which

#### Monday, 17th February 1823.

PRESENT, Messrs. Taschereau, Oldham, Clouet and Cuvillier, Mr. Taschereau called to the Chair.

Mr. William Sax appeared before your Committee, and made answer to the following Questions.

Q. Is there a Road between Sorel and Drummondville?

A. Yes, it is open as far as Upton, but not in a direct line. From Upton to Drummondville there is no Road.

Q. What length of Road remains to be made between Sorel and Drummondville, by the shortest way?

A. The shortest and most direct way is eleven leagues long, and there are about five miles of Road already made from Sorel to Drummondville, and I have heard that Mr. Wurtele has made part of the Road at his own expense on the Seigniory of Deguire.

Q. What Seigniories and Townships would that Road cross ?

A. The Seigniories of Sorel, Bonsecours and Deguire, and the Townships of Upton and Grantham.

Q. Is the whole Township of Grantham in which Drummondville is situated all granted, is it well settled, and what is its population?

A. It is all granted by the Crown, and in great part settled-I do not know what may be its population, but it is considerable.

Q. Is Upton so likewise?

A. There are some Settlements in that Township, but there is not to my knowledge in that part which the Road would cross, although that part also is granted by the Crown.

Q. Are the Seigniories of Deguire, Bonsecours and Sorel settled ?

A. Yes, the greater part of them is settled.

Q. Is the Road from Sorel to Drummondville of public necessity, and if so, wherein consists such necessity ?

A. I think that Road the best outlet from the Townships, for people going thence to Montreal.

Q. Why should not that Road be made by virtue of the existing Road Acts, without the aid of the Legislature ?

A. I cannot answer that.

The Honourable Charles William Grant appeared before your Committee, and answered as follows, to the same questions as were put to Mr. Sax.

To the first Question.

A. Yes, there is a Road which passes by Yamaska, thence to the River Saint Francis, and upwards along the River ar far as Drummondville.

F 4

tł M

Ν

an

St

if

Viz

go

Ca

be

Co

all

tio cor

to of

mil

be

the

rod

gre

mig

doll

and

tion

COS

A. From Sorel to the second Concession of the Pot au Beurre, the distance is two leagues. There would be about two leagues of new Road to make in a direct line, as far as the River Yamaska; from that River to the River David there would be a league to make, which the proprietor J. Wurtelc, Esquire, intends to open ; and by that way most of the ascent is avoided. This Road might be completed according to law for Five Pounds per arpent, although in great part through a forest of light wood. The distance from the River David to the line of the Township of Upton, is two leagues and a half, and the Road is well made, and settled on both sides. There would besides be a Bridge to make, or a Ferry to establish on the River Yamaska : from the line of Upton to the ninth or tenth Range of Grantham there is no Road made, but there should be made one of about two leagues in Upton and two leagues in Grantham; I think the latter portion of that Road could not be made for less than Ten Dollars per arpent, of that sum the proprietors should contribute one third. This last mentioned Road would terminate at the Road established in Drummondville. This outlet would be of the greatest benefit to all the Townships along the River Saint Francis, by communicating with all the Townships as far as Lake Mempbremagog.

To the seventh Question.

A. All the Townships commonly called the Eastern Townships would have direct access to Sorel, and consequently a good market, which at present they have not.

To the eighth Question.

A. In the Seigniory of Sorel there is already a Road, and I should not think it just to compel the Inhabitants to contribute for that new Road in the Townsbips, where the Crown and Clergy have extensive possessions.

Mr. Jonathan Wurtele appeared, and having heard the answer made by Mr. Sax and the Honourable Mr. Grant, he confirms the same, and says he has nothing to add.

Robert Jones, Esquire, a Member of this House, confirmed the evidence aforesaid, and made answer to the following Question :

Q. Can you say, why, to your knowledge, part of the money voted by virtue of the Internal Communication Act, was not laid out on that Road ?

A. The greater part of that Road lying within the County of Buckinghamshire, it was the interest of the Commissioners for that County, that the Road should lead to Three-Rivers, and when I applied to those Commissioners, they gave as their reason, that the money appropriated was not destined for the County of Richelieu, but that in their Report they would recommend the opening of that Road as far as Sorel. 1avthe

new that the nost g to rest the well e to e of ade, two buld oroblue ould aint

lips iich

em-

uld new sive

ade and

evi-

ted hat

ucty, ose ted

¥

ort

Mr. Henry Scott appeared before your Committee.

Q. Have you been in the State of Maine?

A. Yes.

Q. Is a Road between this Province and that State as necessary to the Commerce of this Country, as the Roads of Communication between Montreal and the United States ?

A. Yes.

Q. Are there any Roads of Communication between that State and New-Brunswick ?

A. Yes: but the Roads are very bad.

Q. Is any Road opened between this Province and the State of Maine? Ar Yes, this is what we call the Kennebee Road, but it is very bad, and not fit for carriages.

Q. Is any trade carried on between this Province and the United States by that Road ?

A. Yes, there is no question but there would be an extensive trade, if the Road were good ; it leads to the nighest Sea-ports in the States, viz. Bath and Portland.

Q. What kind of Road would it be expedient to make, to effect a good communication for carriages?

A. The trees ought to be cut down four or five rods in breadth, and Causeways and Bridges made.

Mr. William Hall appeared before your Committee.

He approved the above deposition, and adds, that this Road would be a great advantage to Quebec, and that the Inhabitants of the back Concesssions of the State of Maine would come to Quebec to purchase all kinds of goods ; a good deal of cattle and provisions of all descriptions would be brought in by this Road; that he has known prople coming from the State of Maine by the way of Stanstead, bringing goods to Quebec and carrying back other goods, by which they make a circuit of four hundred miles although they are hardly one hundred and fifty miles distant from Quebec.

Q. Is any Seignery or Township granted on that Road ? A. None.

Q. What is the length of that Road, and what sum of money would be requisite to complete a Road, and what kind of Road ?

A. From the Mouth of the River du Loup to the Provincial Line, the length is about twenty-eight miles ; the Road should be made four rods wide, as Mr. Scott observed, and not wider, because in winter the great drift of snow would make it impassable in many places. The trees might be cut down and trimmed ready for burning, at the rate of four dollars per running acre, the making of the Roads according to law, and rounded off in a turnpike manner, and the Bridges, with the exception of one only, might cost at the rate of two pounds an arpent. 'The cost of the remaining Bridge would be about twenty pounds.

8

The Honourable W. B. Felton appeared before your Committee.

Q. Will you read the evidence given by the Honourable Charles William Grant, and by Mr. Sax, Mr. Wurtele and Mr. Jones, respecting the Road from Sorel to Drummondville; have you any thing to add or observe on their testimony?

A. I shall only add, that as respects the general utility of the Road to the people of the Eastern Townships, it is, next to the direct communications with Montreal and Quebec, of the greatest importance, and is by far the most useful of the lines of communication, running parallel to the River Saint Francis.

Q. Do you know the Road opposite Long Point in the Township of Kingsey to the Seigniorial Line of Saint Grégoire, in what state is it, does it want any repairs or completing : will you read the Petition of several Inhabitants of Three Rivers, and have you any thing to observe on it, and on the Road therein mentioned ?

A. On this Road I should remark, that as it runs through some unsettled Townships, it must of course be of a great utility to the people establishing themselves therein, and if properly made, will shorten the distance from the Banks of the Saint Francis to Three Rivers : so much of this Road as was contracted for by the Commissioners, requires to be ditched and drained throughout its whole length ; and in short, there remains every thing to be done to it, excepting the felling of large timber, which would be better standing, as the logs and rubbish thrown down by the Contractors, only serve to embarrass the operation of ditching it.

Q. Are any persons obliged by the Road Laws to complete that Road and keep it in repair ?

A. Not by the presumed construction of the Law in the District of Three-Rivers.

Q. Could not the work asked for in the said Petition be done by any persons by virtue of the Road Laws as in the other parts of the Province without the assistance of any sum of money from the Legislature ?

A. No, it is impossible.

Q. What sum of money would be required for this Road ?

A. About three hundred pounds.

Q. Do you know the part of Craig's Road from Shipton to the District line of Quebec, in what state is it, have the Commissioners of Internal Communications of Buckinghamshire in the District of Three-Rivers contracted with any person for this Road, and what has been done in this respect ?

A. I am perfectly acquainted with this Road, it is almost impassable in its present state. The Commissioners contracted for making twenty miles of this Road from Shipton, nineteen miles of which were widened by felling the timber on either side, but the Road is now quite as impracticable as before the Contract was made.

Q. What sum of money would be required to complete this Road from the River Saint Francis in Shipton to the District of Quebec line? 0

n

harles specng to

Road comand rallel

ip of is it, on of serve

e uneople n the much res to there timrown f dit-

Road

ct of

y any Proture ?

Disf Ine-Ridone

sable enty ened im-

line?

A. It would require twelve hundred pounds to make the Road as it ought to be made.

Q. What is the length of this Road ?

A. Forty miles.

Q. Is any body bound by the Road Laws to complete and keep the Road in repair ?

A. I believe only ten miles of this Road has been laid out by the Grand-Voyer from the River Saint Francis

Q. Why was not the whole of the Road laid out by Proces-Verbal of the Grand-Voyer?

A. Because it has not been petitioned for, the few Inhabitants on that Road not being able to pay the expenses of laying it out.

Q. Does not Dudswell Road shorten the distance from the Eastern Township and from the River Connecticut to Quebec, and what length of Roads remain to be done that way?

A. From the Townships bordering on the River Connecticut, this Roads shortens the distance to Quebec, it is laid out by the Grand-Voyer from Hereford to Dudswell and there remains about thirty-five miles without Inhabitants, on this it would be desirable to expend about five hundred pounds which would make it passable for cattle.

Q. Would not that Road be of great public advantage ?

A. It would.

Q. Would any person be obliged by the Roads Laws to complete this Road?

A. Not as the Law now stands, and there are many miles of this Road as it is now laid out, which can never be settled, but I believe that, by varying the direction of the road in a slight degree, it may be carried through a Country that would admit of partial Settlement.

Q. What sum of money would be required to complete this Road.

A. To make a good and practicable Road it would require a large sum of money, but five hundred pounds judiciously laid out will make it passable.

Q. Will you read the Petition of the Landholders in the Township of Ireland, Inverness and Leeds, and what have you to observe on their demand?

A. I think their request should be acceded to, as that Road is very useful.

Mr. William Sax again appeared before your Committee.

Q. Will you read Mr. Felton's testimony, and have you any thing to add ?

A. I should think the sum of two hundred and fifty pounds would be sufficient to make the road from the end of Saint Gregoire to the River Saint Francis opposite Long Point, because twenty-one miles of that Road are already opened, so that winter carriages may pass, and with the aid of the above two hundred and fifty pounds it may be made so that summer carriages may pass with ease and safety. With respect to Craig's road I have to observe that the work done upon it by the Contractors has ameliorated it in several places within the distance of nincteen miles.

Mr. William Hall again appeared before your Committee.

Q. Do you know the Dudswell Road, what have you to observe on it, what length is it, and what sum of money would be required to open it, so as to make it passable for carriages ?

A. I know the Road of Dudswell; it will be, in my opinion, the most public Road in the country; the making a good Road will not cost less than seven hundred pounds, but with the aid of Subscription, it would perhaps only cost between three or four hundred pounds; the length of the road is about thirty-six miles; the people on that road offered a few years ago to give a thousand days work upon it, and I have reason to believe they are of the same opinion now, if an aid was given by the Legislature. The proposed manner of making this Road, was, to have each mile of it measured off, and set up at public auction, and the lowest bidder would have that mile to do, at the lowest rate adjudged to him, by finding proper and sufficient security to fulfil his contract.

Mr. E. I. Man, appeared before your Committee.

Q. Will you read the Petition of the Inhabitants of the District of Gaspé, praying for a Road from the river St. Lawrence to Lake Matapediac and river Ristigouche, and what have you to observe as to the advantages of that Road ?

A. I have had communication from some of the first characters in Halifax, Nova Scotia, on the subject of that road, so late back as twenty years, at which time it was thought an object of the first importance, not only as related to the improvement of the country, but also as related to the immediate interest of Government, as promising great advantages in the safe conveyance of the Mails between this city and Halifax, as also a *readezvous* at Ristigouche for a fleet of Ships, which might from thence find the means of conveying troops through to the Settlement of Rimouski, by an eligible route at about five or six days march.

Q. What sum of money would be required to make this road ?

A. I beg to refer to the Report of the Exploring Party, appointed under the Act , which is now before the Governor in. Chief, which states that it will require the sum of three thousand two hundred and sixty pounds.

Q. What is the length of this Road ?

A. As near as could be ascertained without an actual survey, it has been estimated at about ninety-eight miles from *Mitis* to the New Mission Point at Ristigouche, which is about eighteen miles from the Head of Chalcur Bay, and which last distance of eighteen miles is a safe navigation for large ships. ors

on pen the not

on, the ofave

as, nd lgct.

of ip-

la. ty

to in a ce

li-

ed in.

as on of Mr. C. N. Mallory, of the Township of Eaton, appeared before your Committee.

Q. Do you know the Dudswell Road, what have you to observe on it, what length is it, and what sum of money would be required to open it, so as to make it passable for carriages ?

A. I know the Dudswell Road, from the East Line of Wolfstown to the North Line of Dudswell, the distance is, as I am informed, about twenty-three miles; I think that a sum of five hundred pounds or thereabouts, with the assistance of the Inhabitants of several Townships, viz : Dudswell, Westbury, Eaton, Newport, Clifton, and Hereford, together with the encouragement which Mr. Anthony Anderson promises to give would be sufficient to make this Road passable for carriages.

John M'Nider, Esquire, appeared before your Committee.

Q. Do you know the place called the Petit Mitis ?

A. Yes.

Q. Is it practicable to make a Road from that place to Ristigouche River and in what direction ?

A. think it very practicable by deviating a little from Mr. Man's plan.

Q. What advatages would derive to the Province at large from the opening of this Road ?

A. In the first place this Road would open a sure communication with Halifax; secondly, the advantages would be the supply of Quebec during the winter season, with Fish from Little Mitis and from Ristigouche, by this new communication; and thirdly, the opening a fine Country for Settlers, as it abounds in good Land, good Timber and excellent Fisheries. Befides the distance from Ristigouche to Quebec is much shorter than from Boston. Fish from Mitis and Ristigouche can be brought here in much better state than from Boston, owing to the greater constancy of climate. From all the information I have collected it appears practicable, that a good Road from Mitis to Ristigouche may be made at little expense.

Q. Is any work necessary to be made to the Road from Rimouski to Mitis, and what sum of money would be required in that respect ?

A. The Road to be made is very triffing, the expense according to my idea would not exceed one hundred and fifty pounds, because the Road from Rimousky Ferry is good for about a league or a league and a half on the other side of L'Ante du Cog, and there turning in to the country, to the southward one mile deep, the Road will continue east by south until you meet the Grand River Mitis, where a Bridge may be constructed constructed at a very little expense, suppose fifty pounds, continuing in that direction through the Seigniory of Mitis, till you meet the projected Road to Ristigouche, this distance of about two leagues be done at the expense of the Seigniory. Jean Baptiste Taché, Esquire, a Member of this House, appeared before your Committee, and produced vouchers in support of the Account of Charles Taché, Esquire, (absent,) laid before your Committee, for divers works performed on part of the Road of the Portage of Temiscount a, by which it appears, that he has expended to the extent of two hundred and eleven pounds thirteen shillings and one halfpenny on this Road, as appears by the vouchers produced, and which the said Sieur J. B. Taché withdrew, after their having been examined by the Committee. The said Charles Taché has received on account of the said sum one hundred and fifty pounds from Government, and which leaves a balance of sixty-one pounds thirteen shillings and one halfpenny, in favour of Charles Taché, Esquire.

Q. Does there remain any more work to be done on this road, and what fum would be neceffary to complete it ?

A. There remains, according to what the Courier (who goes that way every week regularly) flates, five leagues and a half, which it would be neceffary to improve, as has been done with refpect to that part of the faid Road, which is mentioned in the Account before produced, and I have heard my brother fay, that a fum of about two hundred pounds would fuffice for that work.

Q. Is not this Road partly on the Territory of the United States ?

A. I cannot fay, not knowing the Boundaries of the Province, but it is the only Road by which the Courier can go to Halifax.

Lieutenant Colone! Bouchette, Surveyor General, appeared before your Committee, and anfwered as follows:

ł

C

1

a

-

0

tl

V

r

iı

R

h

0

as

at

Ce

M

Q. Will you inform the Committee whether the Témiscouata Portage Road, the ufual route of the Halifax Courier, is fituated in part, and what part, upon the Territory of the United States?

A. That part of the Boundary Line between His Majefty's Dominions in America and the United States, comes under the fifth Article of the Treaty of Ghent, and the Commiffioners under that Article have difagreed, in refpect to which of the Ridges of High Lands fhould be the Boundary. In confequence thereof, after having communicated with each other on the point of difference exifting between them, they have reported to their refpective governments on that fubject. It is therefore not in my power to ftate, whether any part of the Témifcouata Portage Roads is or is not fluated within the Territory of the United States, but this, however, I can fay, that one half thereof would fall within their limits, were the Ridge of High Lands affumed as the Boundary by the American Government acceded to, inftead of the adoption of Mars Hill Ridge of High Lands, maintained as the Boundary on the part of the British Government. I am neverthelefs induced to believe, that fome amicable adjustment of these differences is about taking place between the two Governments and that no part of that Road will be comprehended within the limits of the United States, inafinuch as the Boundary Line will most probably not extend as far North as the Great Falls on the River Saint John. These observations are only offered as my individual opinion.

In refpect to every further information on the fubject of the Road in queftion, I beg leave to refer to my Topography, French Volume, Page 556.

Q. Do you think a Road from Mitis to the River Riftigouche, and paffing near Lake Matapediac neceffary, and for what rea-

A. Yes, I conceive this Road neceffary for the following reafons, first, because the greater part of the Lands on the whole of that projected Road appear to be fit for fettlement ; fecondly, on account of the neceffity of fuch a Road of Communication between the Districts of Quebec and Gaspé, and under the doubts ftill exifting in refpect to the Témifcouta Portage Road being or not being in the Territory of the United-States; this is another ftrong reason why that Road should be opened and encouraged in preference to the Témifcouata Road, added to the impracticability of rendering this latter Road fufficiently good for Carriages unlefs confiderable deviations are made in the direction of that Road, owing to the immenfe hills and rocky parts thereof : befides it appears to me that upon the event of that part of the country through which the Boundary Line between the British Dominions in America and the United-States is likely to pafs, a florter Road of Communication from Quebec to New-Brunfwick might ultimately be opened from about Cap Saint Ignace on the Saint Lawrence, nearly to the head of the main Branch of the River Saint John, thence along that River to New-Brunfwick, on which River for an extent of about feventy miles numerous Townships could be laid out on each fide thereof and offering a field for Settlements, as well as upon various parts of the Road from Cap Saint Ignace to the River Saint John. I am however of opinion that the Témiscouata Portage Road being the only route by Land for the Courier, might be fo far improved as to render it more convenient and fit for travelling than it is at prefent, and indeed it appears to me effentially neceflary to a certain extent, inasmuch alfo as it is the only route to and from

Q. Do you think the Kennebec Road advantageous to the

Acitee, emistwo

this ur J. ittee. hunie of ir of

bad,

goes half, with the that ork. ited

nce, fax.

be-

lata ited es ? Doifth der s of eof, Ferecowls is but hin unthe

the

District of Quebec and to the Province at large, and for what reason?

A. I think the opening of that Road neceffary in a commercial point of view and beneficial to this Province as well as to the United-States: it prefents a flort Communication from this Province to feveral Sea Ports in the United-States, the diffance from Quebec to the firft Sea Port called Hallowell being about two has been deal and eight miles, and the greateft diffance of the laft Canadian and the firft American Settlement, by the Road now laid out does not exceed forty fix miles. It is however to be observed that the greater part of the lands on that Road are flated to be rather uneven, rocky and wet; for further reafons I beg to refer to my Topography, page 508—French'volume.

Your COMMITTER having taken into confideration the Meffage of this Excellency the Governor in Chief and the feveral Petitions and Papers fubmitted, and the foregoing evidence, are of opinion, that there ought to be appropriated feveral fums of money for opening or completing fuch parts of the Roads hereinafter monthoned as cannot be opened by virtue of the exifting Laws, that is to fay:

For a Road from Sorel to Drummondville, a			
fam not exceeding	£500	0	0
For the continuation of Craig's Road by Dudf-			
well	438	7	0
For the Kennebec Road	1300	0	0
For the Portage Road	200	0	0
To reimburfe Charles Taché, Efquire, a fum			
by him applied on the fame Road	61	13	0
For a Road from Mitis to the River Rifti-			
couche including the Sum of £1000 heretofore			
appropriated by the Act 57 Geo. III. Cap. 13	2500	0	0
	£5000	0	0

Being in all the fum of five thousand pounds Currency.

The whole neverthelefs humbly fubmitted.

#### J. T. TASCHEREAU,

Chairman.

	~	- ef. /		· · *
r what				
merci- to the				
e from				
off Ca- ow laid				
merci- to the is Pro- e from at two aft Ca- ow laid ferved l to be o refer				
leffage				
leffage Petiti- of opi- noney nafter Laws,				
nafter Laws,				
0 0				· , sbi
7 0 0 0 0 0				
3 0				
0				
) 0				
U,				
•				
	0			 

