# CIHM Microfiche Series (Monographs)

ICMH Collection de microfiches (monographies)



Canadian Institute for Historical Microreproductions / Institut canadian de microreproductions historiques



### Technical and Bibliographic Notes / Notes techniques et bibliographiques

ci-dessour.

L'Institut a microfilmé la mellleur axamplaire qu'il

lui e été possible de se procurer. Les détails de cet

reproduite, ou qui peuvent axiger une modification

dans la méthode normale de filmage sont indiqués

bibliographique, qui peuvent modifier una image

axemplaire qui sont peut-être uniques du point de vue

The Institute has attempted to obtain the best original copy available for filming. Features of this copy which may be bibliographically unique, which may alter any of the images in the reproduction, or which may significantly change the usual method of filming, are checked below.

					11				
	14X		182		22 X		26 X	30 X	
	filmé au taux								
item is film	id et the reduc	tion main e	hasked hele	uu l					
	ires supplémen		Paginatio	n is ea fe	ollows: p.	[59]-69.			
Additional	comments:/		Development						
						Génériqu	l/ le (périodiques)	de la livraison	
pas été film	nées.								
lors d'une restauration apparaissent dans la texte, mais, lorsque cela était possible, ces pages n'ont					Caption of issue/ Titre de départ de le livraison				
	ue certaines p								
been omitted from filming/					Title page of issue/ Page de titre de le livraison				
	es edded durin text. Whenev			er	_		n of hours !		
A.,	an and daugh days for						de l'en-tête pro		
distorsion le long de la marge intérieure					Title on header taken from:/				
	along interior margin/ Le reliure serrée peut causer de l'ombre ou de la					Comprend un (des) index			
Tight binding may cause shadows or distortion					Includes index(es)/				
•					-				
Bound with other material/ Relié avec d'autres documents						Continuous pegination/ Pegination continue			
Report	h ather - if	-17							
Planches at/ou illustrations en couleur						Qualité inégale de l'impression			
Coloured	plates and/or il	lustrations/	1			Ouality	of print varies/		
Encre de c	Encre de couleur (i.e. eutre que bleue ou noire)					Transperence			
Coloured ink (i.a. other than blue or black)/					Showthrough/				
	a springers at				<b>L</b>	-T . alles Gi			
Coloured maps/ Cartes géographiques en couleur					Pages detached/ Pages détachées				
1 Only 1	-								
Le titre de	Le titre de couverture manque				Pages décolorées, tachetées ou piquées				
Cover title	missing/				-	7 Pans di	scoloured, stair	net or found/	
Convertie	e restaurée et/	ou pelliculé			L_	Pages re	staurées et/ou j	pelliculées	
	tored and/or l				Г		stored and/or l		
					_				
Covers demaged/ Couverture endommagée						Pages damaged/ Pages endommagias			
Course de	- and f				_				
							e couleur		

The copy filmed here has been reproduced thenks to the generosity of:

#### **Netional Library of Canada**

The images appearing hare are the best quality possible considering the condition and legibility of the original copy and in keeping with the filming contract specifications.

Original copies in printed paper covers are filmed baginning with the front cover and anding on the last page with a printed or illustrated kaprassion, or the back cover when appropriets. All other original copies are filmed baginning on the first page with a printed or illustrated implet sion, and ending on the last page with a printed or illustrated impression.

The last recorded freme on each microfiche shall contain the symbol  $\longrightarrow$  (meaning "CON-TINUED"), or the symbol  $\nabla$  (meaning "END"), whichever explice.

Maps, plates, charts, etc., may be filmed at different reduction ratios. Those too lerge to be entirally included in one exposure ere filmed beginning in the upper left hand corner, left to right end top to bottom, as many frames es required. The following diegrems illustrete the method: L'examplaira filmé fut raproduit grâce é le générosité da:

Bibliothéqua nationala du Canada

Les images suivantes ont été raproduites avec la plus grend soin, compte tenu da la condition et da la nettaté de l'axampiaira filmé, at an conformité evec las conditions du contrat de filmege.

Les axempleiras originaux dont la couverture an pepier est imprimée sont filmés en commençent per la premier plat et en terminant solt par la darnièra pege qui comporta une amprainte d'imprassion ou d'illustration, solt per le second plet, salon la cas. Tous les eutres exampleires originaux sont filmés an commançant par le première pega qui comporta una emprainte d'impression ou d'illustration at en terminant per la darnièra paga qui comporta una talle ampreinta.


Un des symboles sulvents appereître sur la dernière imega da chequa microficha, salon le cas: la symbola → signifia "A SUIVRE", le symbola ▼ signifie "FIN".

Las cartas, planchas, tableaux, atc., pauvant étre filmés à des taux de réduction différents. Lorsque la documant est trop grand pour étra raproduit en un seul cliché, il ast filmé é partir da l'engle supérieur geucha, da geuche é droite, at da haut en bas, an pranant la nombre d'Imagas nécessaire. Les diegremmes sulvents lilustrent la méthode.






1	2	3
4	5	6



(ANSI and ISO TEST CHART No. 2)

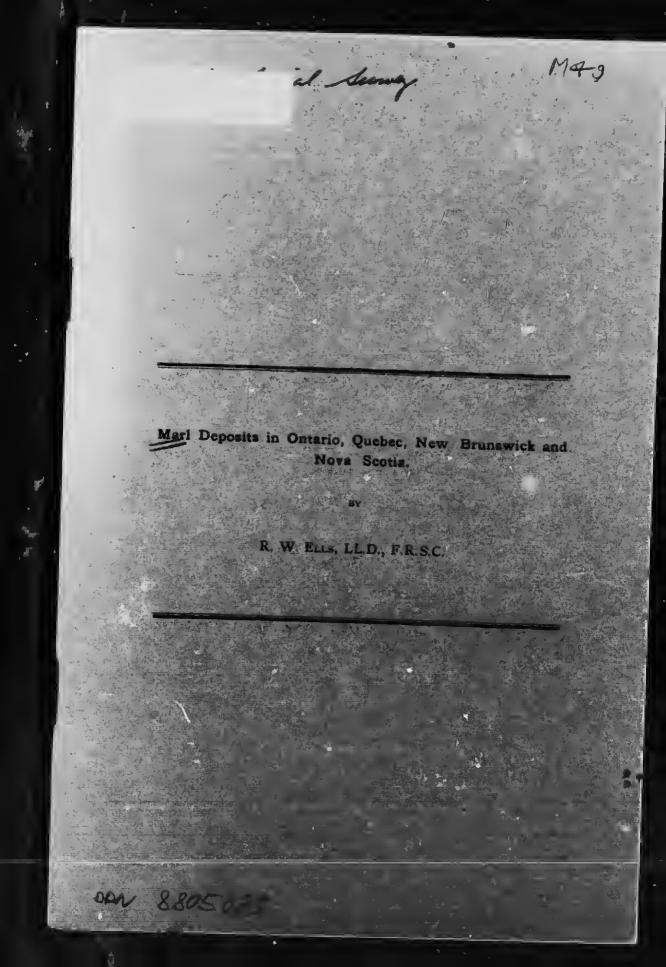




. .

APPLIED IMAGE Inc

1653 East Main Street Rochester, New York 14609 USA (716) 482 - 0300 - Phone (716) 288 - 5989 - Fax



# MARL DEPOSITS IN ONTARIO, QUEBEC, NEW BRUNS-WICK AND NOVA SCOTIA.<sup>1</sup>

# By R. W. Ells, LL.D., F.R.S.C.

# THE MARL DEPOSITS OF EASTERN CANADA.

The presence of shell-marl in the provinces of Ontario and Quebec, at many widely separated points, has long been known, and many localities where this material occurs have been described in the Reports of the Geological Survey from a very early date. Value of mart The chief value attributed to this substance was for many years supposed to be confined to its use as a fertilizer for soils lacking in calcareous matter, since it furnished a ready kind of lime, easily applied, and showing good results in regard to the cultivation of certain crops where its application was carried out with proper judgment.

Within the last few years, however, marl has been found to be especially adapted to the manufacture of the best grades of cement, when mixed with a proper proportion of clay. Large Manufacturing manufacturing establishments have been already estabplants for cement lished at several points and others are in proce s of construction, more especially in the

construction, more especially in the provioce of Ontario, where large and valuable deposits of marl occur at many places. Among these may he mentioned the great works at Marlbank, a few miles north of Belleville, and at Strathcona, about five miles northwest of Napanee, where the manufacture of high-grade Portland coment has been prosecuted on a large scale for several years.

The demand for marl deposits conveniently situated near to railway lines or other means of shipment has increased

<sup>1</sup>Published by permission of the Director of the Geological Survey of Canada.

very largely. Ecquiries are frequently made as to the ex-

Sources of in- istence of these deposits, and in order ... preformation sent in a readily accessible form such information as is available from the published reports of the Geological Survey, some of which are long out of print and others not convenient for reference, the present paper has been prepared. While it is not maintained that the subject has been exhaustively treated, since the information relative to the occurrence of this substance increases from year to year as the scope of the Survey's operations is extended, the present paper will information on the subject in regard to its occurrence in the provinces of Ontario, Quebec, New Brunswick and Nova Scotia, taken from the published reports of the Geological Survey and from other sources of information, brought, down to the present time.

Fresh-water marl occurs usually in marshes and shallow lakes, and generally contains the shells of several species of freshwater mollusks. In the Geology of Canada, 1863, a good descrip-Mode of occurs tion of the mode of occurence and physical characters

rence and of this material is giveo, which may be here quoted. "Although belonging to the present geological period, this marl is not always of recent formatioo ; inasmuch as the beds of it are sometimes overlaid by peat, or by a soil supporting a growth of large trees. At other times however, the marl covers the bottom of shallow lakes or ponds, and is evidently in the process of deposition. It appears to be formed by the waters of springs highly charged with lime, which is at first held in solution as bicarbonate but is deposited when these waters come to the air. It is thus similar in its origin to the deposits of calcareous tufa, which occur in many places where such calcareous springs flow over earth, rocks and vegetation. instead of falling into lakes or marshes. The presence of carbonate of lime is a necessary condition of the development of shells, and various species of mollusca abound in such waters. These by their remains, which often form a considrable portion of the deposits, give to them the name of shellmarl, which is frequently applied. This substance is white and earthy in its aspect, and, unless mingled with clay, is a nearly pure carbonate of lime, which from its finely divided state is well adapted to serve as a dressing for such soils as are deficient in

60

Tune

t

#### ELLS-MARL DEPOSITS.

calcareous matter. When calcined, marl yields a nearly pure and very white lime, well adapted for mortar and for other uses. In many parts of Vermont large quantities of lime are thus manufactured. The marl is moulded in the shape of bricks hich are dried and burned in a kiln."

"When pure, marl may be used as a substitute for prepared chalk or whiting in cleaning metals and for similar purposes. In Uses of mart many parts of the country it is commonly employed by the people for whitewashing their buildings. It has also been used for the production of carbonic acid gas in the manufacture of soda-water and other aerated waters in place of the pulverized chalk or marble dust which is generally employed."

Marl deposits are numerous in many of the lake bottoms throughout the province of Ontario. They are also found at Distribution various points in the province of Quebec, though, as a rule, such deposits are not so large as in the former province-Further east in New Brunswick this material also occurs at several points around the Bay des Chaleurs, and also near the city of St. John, but the occurences are still less abundant than in Quebec, while in Nova Scotia shell-marl, it so far as at present known is comparatively rare, It may, how ser, be remarked in connection with the maritime provinces that many lakes which should naturally contain marl are supplied with extensive deposits of infusorial earth, this material being very undant in the lakes which are scattered throughout the Cobeq. . stain range in Nova Scotia, and also in the eastern por e province including the island of Cape Breton. In New Laswick, also, large and valuable deposits of infusorial earth have h ag been known to occur in the southern and east portions of the province. This material has recently come into considerable der and and several large lake-deposits have been quite extensively w ked, the output being prioripally shipped to points in the Unite States.

The successful manufacture of Portland cemen thich in Ootario is destined apparently to utilize many of the positie

Portland Cement of fresh-water marl found in the province, the proper admixture of the marl with certain proport. These materials after mixing thoroughly are burned, and the sulting compound very finely ground, the success of the operate.

June

being due to a very careful series of experiments which have been carried on tor some years till the proper adjustment of materials and the right degree of burning and subsequent reduction to an almost impalpable powder has been reached.

#### ONTARIO,

Among the largest deposits of the marl, some of which have already been utilized on an extensive scale, may be mentioned the Localities of following localities : At Marlbank in the township of Marl deposits Hungerford, on the line of the Bay of Quinte railway the great works of the Deseronto Cement Co. are located. The raw Marlbank material is derived from the beds of White and Dry lakes, the deposit extending over several square miles and having a depth in places of at least 20 feet. Large works in connection with this company are also located at Strathcona, formerly Napanee Mills, which is about five miles northwest of the town of Napanee, the capacity of the plant being over 100,000 barrels annually.

Another very important deposit is situated in the bottom of Shallow Lake, Keppel towoship, county of Grey, about nine miles from Owen Sound on the west side of Georgian bay. The property here comprises nearly 600 acres, the marl having a thickness of from one to six feet, with ao average depth of four feet, underlaid by clay with a thickness of two feet.

Another large deposit is found in Williams lake in the township of Holland, in the same county, near the line of the Tor-Williams Lake onto, Grey and Bruce. Ry., and also near Durham Grey Co. which is also convenient to railway communication.

Marl also occurs on lots 25 and 26, ranges VII and VIII, Flos township, Simcoe county, but the thickness and extent of the deposit is oot yet definitely known, though apparently quite large. This area lies a short distance to the southeast of Georgian bay.

Large deposits of excellent marl are found in the counties of Peel and Dufferin. In the tirst-named county Poeland Dufferin Co's a deposit in the fourth and fifth concessions of Caledon the township of Caledon, in close proximity to the railway, is reported as covering about 350 acres with an average depth of 13 feet, overlaid by a deposit of peat from two and a Orangeville half to six feet in thickness. This is near Orangeville East Oarafraxa station. In Dufferin county on lot I, range B, East Garafraxa, there is a deposit of marl extending over at least 20 acres with a depth of six feet. Large plants are contemplated for working these areas.

Peterborough Further east, at Lakefield, near Peterborough. there is Buckley's I ake an area of marl lands amounting to about 800 acres, at what is known as Buckley's Lake, where the marl deposit is reported to be 20 feet deep. Large areas of excellent peat are in close proximity, and the district is connected by rail with the town of Peterborough.

sheffield Tap. The deposit at Marlbank has already been referred to; White Lyke but in the township of Sheffield other large areas of marl have been reported which should be of value. Among these may be mentioned the following—In White lake and on the brook flowing from it to Beaver lake, as also on the fifteenth and sizteenth lots of the second concession, and on the twelfth lot in the third and fourth concessions. The deposit on the first named is stated to extend over at least 200 acres with a thickness throughout the greater portion of at least ten feet, the bottom of the deposit not being reached, having a thin covering of soil with a luxuriant growth of grass.

The second of these deposits extends over an area estimated at from 300 to 400 acres, but the thickness was not ascertained. It is covered by an accumulation of peat with a thickness of four teet or more in places.

Storrington. In the township of Storrington, about ten miles north Loughborough Lake of the city of Kingston, there is a large deposit of marl occupying the bottom of Loughborough lake, more especially the southeastern portion. The depth of water is not great, and the marl extends over many acres of the lake bottom, but the thickness was not tested, though the extent of the deposit is apparently very large. The marl is also found in the bottoms of many of the lakes between this place and White lake in Olden township. The Loughborough lake deposit can be easily removed by dredging, and the locality is little more than a mile from the present line of the Kingston and Pembroke railway, while by hauling from Bat-

1902]

tersea village on the south side of the lake to the shore of Dog lake, two miles distant, communication can be made with the Rideau canal.

Belleville Near the city of Belleville marl also occurs, but no data are to hand regarding its extent. It is presumably not so extensive as the Sheffield deposits.

Yonge Tnp. In the township of Yonge, near the village of Athens. Athens and in close proximity to the line of railway from Westport to Brockville, there are several deposits of marl which have never been exploited. One of these is on lot 13. range VIII., and is said to occur over an area of at least 25 acres, with an ascertained depth of seven to fifteen feet. The material is also reported as occurring on lots 7, 8 and 9, range IX, in the bottom of Mud lake, and possibly at other points in the vicinity.

South Elmsley, In the township of South<sub>H</sub> Elmsley it is found underly-Bass Lake ing portions of Bass lake, with a thickness of three to four feet, but the exact extent of the deposit is uncertain. This place is but a short distance from the foot of the Rideau lake at Oliver's Ferry.

Wilberforce In the township of Wilberforce, near the Bonnechére Mink Lake river, and about three miles from the line of the Canadian Pacific railway between Douglas and Eganville, is Mink lake. This lake has an area of over 1,000 acres, the marl being visible at many points and probably occupying most of the hed of the lake. The thickness of the deposit has been proved to be at least nine feet in places and may be much greater in parts of the lake basin. The area can be easily drained so as to expose a large surface of the deposit.

McNab Tmp. In the township of McNab the lower end of White White Lake lake shews a large area of the marl, extending over some 700 acres, and ranging from five to seven feet in depth. The area could be readily drained so as to expose a large body of the material, but the distance from the town of Arnprior and railway communication is about eight miles. It is ahout the same distance to Glasgow station on the Canada Atlantic.

Ross Top. In the township of Ross, several deposits are found in Green Lake connection with a chain of lakes which extend southeast from Muskrat lake, near Cobden village. On one of these,

June

# ELLS-MARL DEPOSITS.

koown as Green lake, on lot 13, raoge IV, about one mile north of the line of the Canadiao Pacific railway, the marl is found along the shores of the lake, in one place with an exposed extent of five acres, and a depth of from five to twelve feet, and also along the southeast shore of the lake over a space of ten acres, having about the same thickness. On lot 15, range II, in another small lake the marl is found banked up four to five feet near the outlet, extending for several hundred yards, and probably underlying the water of the lake. In several others of this chain of lakes, which extends across into the township of Horton, there are indications of marl, but the extent of the deposits has not been determined. The locality probably represents an old valley of the Ottawa river extending from Pembroke eastward.

Westmeath In the township of Westmeath, on lots nine and ten, east front B, shell-marl is seen all round the shores of a small lake, but the depth and extent of the deposit are unknown.

Emerald Lake On Emerald lake, about five miles west of Opimika Temiskaming District narrows, Lake Temiskaming, there is a deposit of marl of unknown depth, but of considerable thickness, since the bottom could not be found on souoding with a long pole. Though the lake is of small size the amount of the marl will here be of importance.

Among other places where the material is found in this Lanark province but where the extent of the deposits have not been determined, may be mentioned, lot 13, range IV, Lanark Co., six acres and seven feet deep ; Chalk lake, lots 1 and 2, Reach Tp. Ont. Co. range I, and lot 1, range II, township of Reach, Ontario Co., in a lake of 75 acres with a marl bottom, the thickness of which is considerable but not definitely stated; White White Lake lake, on lots 18 and 19, range IX, Huotingdon, Hast-Huntingdon Tp-Hastings Co. ings Co., the deposit extending out under the waters of the lake, the extent unknown, but found to be 30 feet thick in places; Eramosa branch of Green river, Eramosa Eramosa places, Dramosa Co., the extent of the deposit Wellington Co. township, Welliogton Co., the extent of the deposit unknown but reported to be at least three feet thick with a cover-Artemisia Tp. ing of three feet of peat; and in Artemisia township, Grey Co. Where it and in Artemisia township, Grey Co., where it occurs over an area of at least 12 acres, with a depth of at least seven feet.

1902

June

Sebastopol Tp. In the township of Sebastopol, at the lower northwest Clear Lake end of Clear Lake, near the outlet, there is a large quantity of marl, the depth of which has not yet been proved, and it occurs also in several small lakes adjacent. This locality is about eight miles from the Canada Atlantic railway at Eganville. MacKay Lake On the shore of Hemlock or MacKay lake in New New Edinburgh Edinburgh. Ottawa, marl has long been known to exist, extending over 100 acres or more with a depth of at least five feet. The deposit is, however, largely covered with soil and forest growth, but has been locally used to some extent in the manufacture of white bricks.

The localities mentioned for the province of Ontario do not profess to describe the occurrences of marl for all portions of the area. Doubtless many deposits occur at various localities, the details of which have not yet reached this Department, but sufficient has been stated to show that the material exists over a great area and frequently in very large and economic quantities.

West In the vicinity of the Ottawa river, on lot 18, range IV, Hawksbury west Hawksbury, there is a deposit the extent of which has not been definitely determined, but it is known to extend over an area from five to ten acres, with a proved depth of 2 to 4 feet, and covered with peat for four feet. It has been locally used as a fertilizer by the settlers in the vicinity.

#### PROVINCE OF QUEBEC.

In the province of Quebec, marl deposits, while not so widely distributed as in Ontario, are also found at points from the western limit to the peniosula of Gaspé.

Argenteuil aear Lachute In the township of Argenteuil, lot 3, range I., marl is found occupyiog the basin of a lake, in depth from five to thirteen feet, overlaid by about nine feet of peat. The area of the overlying peat is about 22 acres. On the same lot, another peat-bog with an area of half a mile from east to west and a breadth of 150 yards occurs underlaid by marl which has a depth of t2 feet. The locality is not far from the line of the Canadian Pacific railway at Lachute.

Wentworth Tp On lot 22, range VIII, Wentworth township, marl is Eagle Nest reported as occurring in the bed of Eagle Nest lake, which is a short distance south of 16-Island lake, the quantity, not

being stated, but apparently considerable. The nearest shipping point to this place is the line of the Montford Colonization railway near the latter lake. It is also reported as occurring in a small lake on lot 5, range IV, Harrington township, but at present this locality is too far removed from railway communication to be practically available.

Vaudreuil Point à Cavag nol, Ottawa River. In the seigneury of Vaudreuil, at Point Cavagnol on the Cavag the lower Ottawa, a bed of marl extends over at least twenty acres, the thickness being apparently from a foot to a foot and a half. It has been locally used to some extent as a fertilizer. Small depnsits of excellent marl are also known to Montreal exist in the vicinity of Montreal, as at Thornberry in the rear of Montreal mountain, and on the St. Pierre river, between Mootreal and Lachine, which are overlaid in part by beds of peat. The extent of these deposits has not yet been definitely determined, but a company for the manufacture of cement has heen established at Pointe Claire.

In the area east of the St. Lawrence river a small de-East of the St. Lawrence posit of marl has been long reported as occurring near the foot of Yamaska mountain, near the junction of the road to Granby, with that leading to St. Pie, the thickness of the material being stated to be one foot, and extending over about seven acres. In the township of St. Armand on lots 156 and 157, St. Armand about one mile southeast of Phillipsburgh, it is also found in a small lake with a thickness of seven feet, and extending, as far as known, over thirty to forty acres. This locality is in close proximity to the Phillipsburgh branch railway, and also to the shore of Missisquoi bay, through which the Chambly canal passes. The deposit here rests upon a bed of marine shells. In the township of Stanstead it also occurs in a small lake bottom on Stanstead lots four aod five, ranges X and XI, with an area of 20 acres and a reported thickness in places of 30 to 40 feet. This is within a short distance of the village of Stanstead Plain,

A small deposit of marl has recently been reported by Mr Obalski as occurring near the village of Beauport, a few miles east of Quebec city, and also at Lake a la Peinture in the township of Neigette, but the extent of these deposits is not stated.

1902]

Gaspé In the eastern part of the province of Quebec marl has been reported as occurring on the south side of the St. Lawrence at a point about five miles below the mouth of the Matane river. The deposit extends over an area of 60 to 70 acres and has a depth of one to two feet, and another deposit occurs at the upper end of the lower Metis lake, the extent of which has not been stated.

In the peninsula of Gaspé several important deposits of this substance are found, especially along the north side of the Bay des Chaleurs. All of these are but a short distance Bay dea Chaleurs from the line of railway running from Metapedia to Among localities in this area may be mentioned Paspebiac. several lake hottoms lying to the north of the village of New New Cartisle Carlisle and in a narrow valley about two miles distant from this place, in all of which and around their margins the marl occurs with a depth of from one to six feet. Further west it is also found in lake bottoms a short distance north of the village New Richmond of New Richmond near the Great Cascapedia river, and in what are known as the Blue lakes to the west Blue Lakes of that stream, the bottoms of which are apparently filled with this substance. The depth and extent have not been determined, though the quantity appears to be considerable. The latter place is in the Irish settlement.

#### ANTICOSTI.

On Anticosti island deposits of excellent marl were reported by Mr. James Richardson from his exploration of this area in 1856, as occurring at several widely separated points. He states that "the bottoms of all the lakes and small ponds examined, with the exception of such as were surrounded by peat, were more or less covered with it. Marl lake at the northwest extremity of the island near the West point lighthouse, showed a deposit of about 90 acres, with a considerable thickness, which however was not definitely ascertained, and the brook which empties this lake carries down with it to the shore a large quantity of marl as a sediment where it was spread out along the beach for a considerable space."

Another locality noted was about three miles west of South west Point, where marl was observed along the bank of a brook and

68

June

### ELLS-MARL DEPOSITS.

extending inland for a fourth of a mile. It had a thickness of about ooe foot, and was covered with peat. In a lake about half a mile inland it was seen to cover an area of about 200 acres but the thickness here was not ascertained; and near South Point, which is near the southeast end of the island, about twenty-six miles west of Heath Point, it was also seen along the shore, resting upon the rocks and covered with a deposit of peat about ten feet thick.

### New BRUNSWICK.

BaydesChaleurs In the province of New Brunswick shell-marl in so far as yet known is rarely seen. In the northern portion around the Bay des Chaleurs it occurs on the shore at Belledune underlying peat, the quantity apparently not being very large, and also at Charlo river in the bottom of a small lake where the marl is said to have a depth of nine feet. This deposit has been locally used to some extent as a fertilizer.

Lawlor's Lake Bt. John. In the southern part of the province, marl occurs at several points. The most important of these apparently is in the bed of Lawlor's Lake, which is about five and a half miles from St. John city on the line of the Intercolonial railway. The marl has been exposed by a partial drainage of this lake, the deposit apparently underlying the whole of the lake basin, but is apparently thickest at the two extremities, especially the eastern, where the depth of the marl is reported as two feet. In places this deposit is associated with peat. In the western part marl has been found in the peak of the Tobique river.

### NOVA SCOTIA.

Canaan near Kentville. In Nova Scotia no deposits of special economic value have as yet been reported with the exception of an area on the South Mountain ridge at Canaan to the south of the village of Kentville. This has been locally used as a fertilizer for some years and has been to a large extent exhausted. The beds of many of the lakes, especially on the range of the Cnbequid mountains as well as in portions of Cape Breton are filled with large deposits of infusorial earth, as is also the case with several lakes in eastern New Brunswick.

[Reprinted without change in paging from THE OTTAWA NATURALIST, JOURNAL OF THE OTTAWA FIELD-NATURALISTS' CLUB, Vol. XVI, (1902). Published at Ottawa, Canada. Price \$1.00 per year; 10 foreign countrics \$1.25] Issued June 3rd.

1902]

