

CIHM/ICMH Microfiche Series.

CIHM/ICMH Collection de microfiches.



Canadian Institute for Historical Microreproductions / Institut canadien de microreproductions historiques



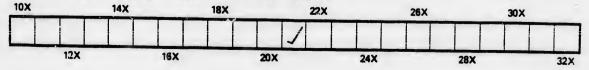
Technical and Bibliographic Notes/Notes techniques et bibliographiques

The institute has attempted to obtain the best original copy available for filming. Features of this copy which may be bibliographically unique, which may alter any of the images in tha reproduction, or which may significantly change the usual method of filming, are chacked below. L'Institut a microfilmé le meilleur exemplaire qu'il lui a été possible de se procurer. Les détails de cet exemplaire qui sont peut-être uniques du point de vue bibliographique, qui peuvent modifier uns image reproduite, ou qui peuvent exiger une modification dans la méthode normale de filmage sont indiqués ci-dossous. Th to

Th

pa

				of
	Coloured covers/	_	Coloured pages/	til
	Couverture de couleur		Pages de couleur	
	Covers damaged/	_	Pages damaged/	Or
	Couverture endommagée	\bigvee	Pages endommagées	be
			, ages andowing dear	th
	Covers restored and/or laminated/	_		sic
	Couverture restaurée et/ou pelliculée		Pages restored and/or laminated/	ot
	Couverture restauree et ou penicuree	لمسما	Pages restaurées et/ou peliiculées	fir
				sic
	Cover title missing/		Pages discoloured, stained or foxed/	or
<u> </u>	Le titre de couverture manque	LV I	Pages décolorées, tachetées ou piquées	
	Coloured maps/		Pages detached/	
V	Cartes géographiques en couleur		Pages détachées	
			ges detaellags	74
	Coloured ink (i.e. other than blue or black)/		Chaushan -1 /	Th
	Encre de couleur (i.e. autre que bleue ou noire)		Showthrough/	sh
			Transparence	Ti
	Coloured plates and/or Illustrations/	-		w
	Planches et/ou illustrations en couleur		Quality of print varies/	
	Fighteres et ou mustrations en couleur		Qualité inégale de l'impression	Mi
	Bound with other material/			dli
	Rellé avec d'autres documents		Includes supplementary material/	en
	inche avec a autres documents		Comprend du matériel supplémentaire	be
_	Tight bladles may says the days of the st			rig
	Tight binding may cause shadows or distortion		Only edition available/	rec
	along interior margin/		Seule édition disponible	me
	La reliure serrée peut causer de l'ombre ou de la			
	distorsion le long de la marge intérieure		Pages wholly or partially obscured by errata	
			slips, tissues, etc., have been refilmed to	
	Blank leaves added during restoration may		ensure the best possible image/	
	appear within the text. Whenever possible, these		Les pages totalement ou partiellement	
	have been omitted from filming/		obscurcles par un feuillet d'errata, une pelure,	
	Il se peut que certaines pages blanches ajoutées		etc., ont été filmées à nouveau de façon à	
	lors d'une restauration apparaissent dans le texte,		obtenir la meilleure image possible.	
	mais, lorsque cela était possible, ces pages n'ont pas été filmées.		the second of th	
	pas ara mmans.			
	Additional comments:/ Pages 45 - 46 are missing			
	Commentaires supplémentaires:			
This i	tem is filmed at the reduction ratio checked below/			
Le do	cument est filmé au taux de réduction indiqué ci-dessou			



The copy filmed here has been reproduced thanks to the generosity of:

Douglas Library Queen's University


The images appearing here are the best quality possible considering the condition and legibility of the original copy and in keeping with the tliming contract specifications.

Original copies in printed paper covers are filmed beginning with the front cover and ending on the last page with a printed or illustrated impression, or the back cover when appropriate. All other original copies are filmed beginning on the first page with a printed or illustrated impression, and ending on the last page with a printed or illustrated impression.

The last recorded frame on each microfiche shall contain the symbol \longrightarrow (meaning "CON-TINUED"), or the symbol ∇ (meaning "END"), whichever applies.

Maps, plates, charts, etc., may be filmed at different reduction ratios. Those too iarge to be entirely included in one exposure are filmed beginning in the upper left hand corner, left to right and top to bottom, as many frames as required. The following diagrams illustrate the method:

4



L'exempiaire filmé fut reproduit grâce à la générosité de:

Douglas Library Queen's University

Les images suivantes ont été reproduites avec le plus grand soin, compte tenu de la condition et de la netteté de l'exemplaire filmé, et en conformité avec les conditions du contrat de filmage.

Les exemplaires originaux dont la couverture en papier est imprimée sont filmés en commençant par le premier plat et en terminant solt par la dernière page qui comporte une empreinte d'impression ou d'illustration, solt par le second plat, selon le cas. Tous les autres exemplaires originaux sont filmés en commençant par la première page qui comporte une empreinte d'impression ou d'illustration et en terminant par la dernière page qui comporte une telle empreinte.

Un des symboles sulvants apparaîtra sur la dernière image de chaque microfiche, selon le cas: le symbole → signifie "A SUIVRE", le symbole ⊽ signifie "FIN".

Les cartes, planches, tableaux, etc., peuvent être filmés à des taux de réduction différents. Lorsque le document est trop grand pour être reproduit en un seui cilché, il est filmé à partir de l'angle supérieur gauche, de gauche à droite, et de haut en bas, en prenant le nombre d'images nécessaire. Les diagrammes suivants lilustrent la méthode.




1	2	3
4	5	6

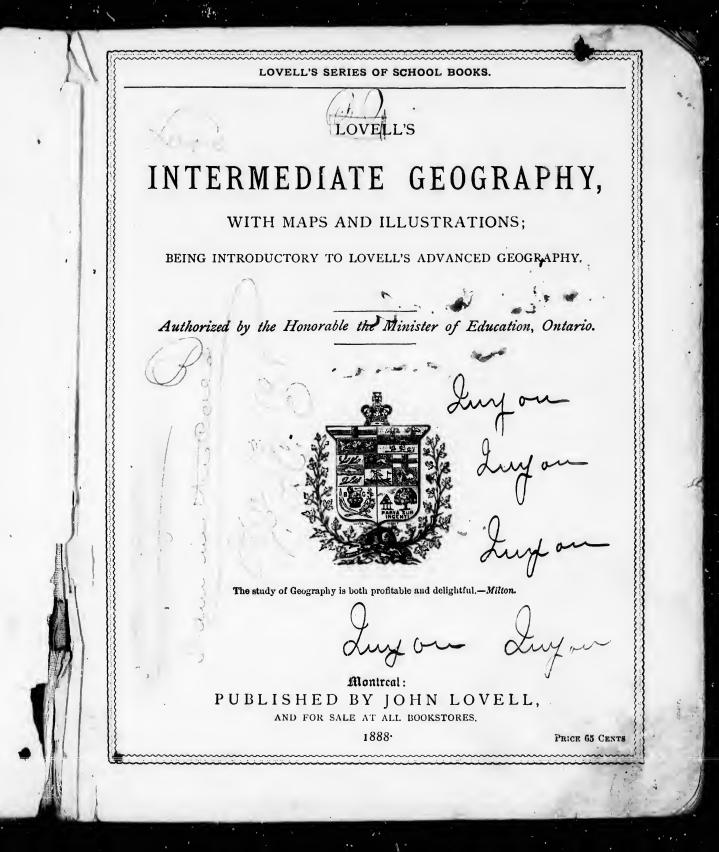
e étails s du nodifier r une Image

rrata

pelure, nà

32)



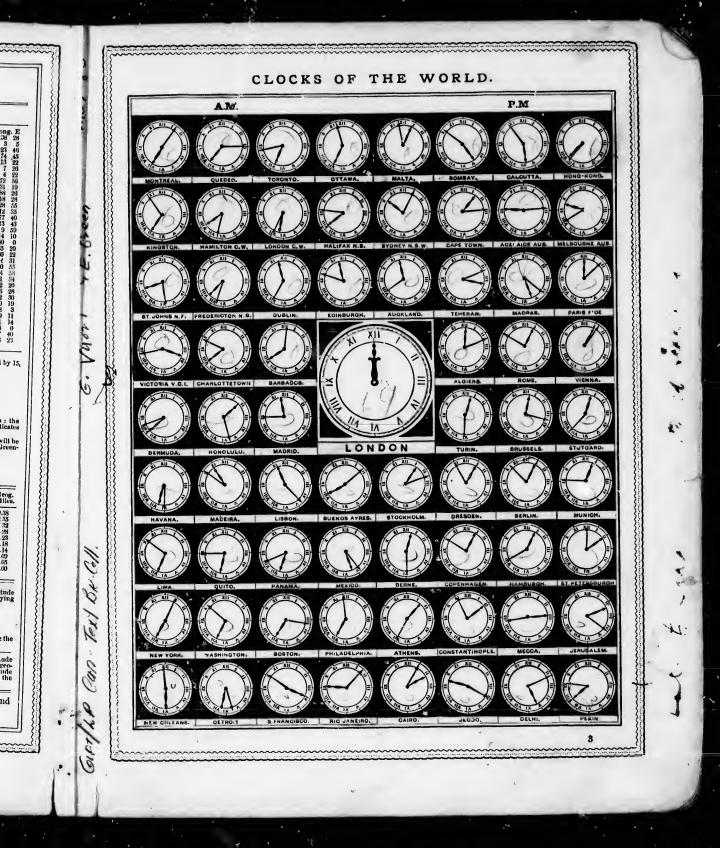


Ba		Twelve o'clock Noon at London, the commercial met (Illustrative of the 'Table of A. M. OR FORENOON,					Clocks of th	e World, oppo	oslte.)				. {	3
Ba						1.7		P M. OR AFTERNOON.						8
Che Det Dult Edit Free Hau Hau Hau Hau Hau Hau Hau Mad Mezy Mon Otta Paulo Otta Dub St J San Toro	min Autes, and the state of the	et Indica, it Indica, husetta, U., R husetta, U., R husetta, U., R leand, ew Brunawi, cota, ew Brunawi, cota, with Islands, ic of Mexico, ouisiana, U. Grunada, ennayivania, azil, cuidand, California, U uver Island, tula of the U uver Island.	ek, ek, S., S., S., S., S., S.,		$\begin{array}{c} 6 & 740 \\ 0 & 0 & 30 \\ 0 & 1 & 228 \\ 6 & 542 \\ 11 & 235 \\ 11 & 235 \\ 11 & 235 \\ 11 & 235 \\ 11 & 235 \\ 11 & 57 & 4 \\ 5 & 57 & 4 \\ 5 & 57 & 4 \\ 5 & 57 & 4 \\ 6 & 547 \\ 6 & 547 \\ 6 & 548 \\ 201 \\ 5 & 201 \\ 8 & 201 \\ 8 & 201 \\ 8 & 3643 \\ 3 & 644 \\ 3 & 644 \\ 4 & 644$	Long. W 38 41 64 300 717 44 30 65 7 718 42 7 65 22 6 20 6 20 6 20 6 20 6 32 6 32 6 5 32 7 5 55 5 5 55 7 6 5 55 8 1 1 7 6 5 7 7 7 5 10 7 7 1 4 5 8 4 9 9 7 7 1 4 5 7 7 5 10 7 7 1 4 5 8 4 9 9 7 2 4 2 124 22 21 2 21 2 22 4 5 7 7 5 10 7 1 16 7 7 5 10 7 7 1 16 7 7 2 12 12 2 2 1 2 2 4 2 2 2 12 2 2 2 1 2 2 4 2 2 2 1 2 2 4 2 2 2 2 2 4 2 2 2 1 2 2 4 2 2 1 2 2 1 2 2 1 2 2 1 1 1 2 3 1 1 3 5 1 1 3	Alguers Alguers Bertin, Berne, Brussel, Bombag Cairo, Calcuth Constinh Ochi, 1 Dresden Hambur Hong-K Jeildo, J Jerweule Maitras, Michour Manich, Tharin, I Neroca, Michour Manich, Tharin, S Stutgard Stutgard Stutgard	ke, South Au, Colony of A Greece, W. New Zeal Prussie, Bwitzerland, Bwitzerland, Bwitzerland, Bwitzerland, Bwitzerland, China, China, Barn, Cane C. Chinople, Turk gen, Dennia, Saxony, Gei Baban, M. Free City mg, China Saxony, Guesta, Manda, M. Free City mg, China Saxony, Guesta, Bavaria, Gen- huna, Saxony, Guesta, Saxony, Guesta, Manda, Saxony, Guesta, Saxony, Gue	olony, ey, many, Germany, Syria, Austrolia, many, g. Germany,		2 2]	144 58 11 34 2 20 116 28 12 30 30 19 18 3 9 11 151 14		
					6 52	77 1	•				1 6	48 0 7 40 16 23		
and t	he result w	he Longitude	of any tude in d	Place.—M legrees.	ultiply the	difference o	f time betwe	en London an	d the place	whose long	gitude is re	equired by 15,		
		w n	en the L	ondon tin de is east	teed at an				r all the rest, ngitude is we				}}	
		RULES	TO FIND	, ON THE	TERRESTR	IAL OLORY								
Le legree orth	atitude,—Br e-figure of ti latitude : 16	he meridian a	bove the	place is i	ts Intitude, o	tri of the bri	iss meridian	hich is numb	cred from th	e equator	towards th	e noles : the		1
Le los	ngitude of t	Bring the desi he place, or i	red place	south lati	tude. ohe to the b	rass meridia	n, and the nu	mber of degre	es on the ea	of the equi	ator, the fig	ure indicates		
rien,	the degree-	igure on the	brass me	ridian Ind	licates east h	ongitude ; if	the place lie to the left, w	mber of degre to the right he est longitude.	and of the n	ueridian j	passing thr	ough Green-		
	L	ENOTH, IN C	EOORAP	HICAL MI	LES, OF ON	E DEOREE	OF LONGITUI	E FOR EVERY	DEOREE OF	LATITU	DE.			
Lat.	Geor. II	Lat. Geog. Miles.	Lat.	Geog. Miles.	Lat. Ger Mil	g.	Geog. Lat	Geog. II -	at Geog.	I Tet I	Geog. -	at Geog.	1 83	
012	60.00 59.99 59.96	11 58 90 12 58 69	21 22	56.02 55.63	31 51.4 32 50.8 33 50.3	3 <u>41</u> 8 <u>42</u>	45.28 51	37.76	61 21.08	71	Miles.	at. Miles.		
3 4 5 6	59.92 59.85 59.77	13 58 46 14 58 22 15 57.67	23 24 25 26 27	55.23 54.81 54.38	34 49. 35 491	8 41 4 44 5 45	44.59 52 41.88 51 43.16 54 42.43 55	35.46 1 6	$\begin{array}{cccccccccccccccccccccccccccccccccccc$	72 73 74	18.55	8.35		
678	59.56	18 57.33	28	53.93 53.46 52.97	30 48.5 37 47.9 38 47 2	4 46 47	41.68 50 40.92 57	33.53	1 26 31 55 36 36 24 41 37 23,45	75	16 53 8 15 53 8 14 51 8 13 50 8 12 48 8	5 5.23 6 4.18		
9 10		19 56 73 20 56,38	29 30	52.47 51.96	39 46.6 40 43.9	3 49	40.15 39.36 38.57 60	31.79 6	9 21.51	78 79 80	11.45 8	9 1.05	3	
No	e - At the	quator, degre	es of lor	ngitude ar	nd iaiitude a	re of the se	me length				10.42 9	0 0.00	3	
ow≍µ	y 69.07.	, anni at the	Potes th	e aegree t	erminates li	apoint. C	eographical i	nit as we go f liles may be	converted int	ator, ever to English	y degree of miles by r	f longitude nultiplying	1	
em by			TO				-						1	
		quadrant of lical miles, or	by 69,07 (to give th	wo places,	Count the ni	imber of degr	ces between th	em • multin	y that nu	mber by An	to give the		
Rul	in geograph	Vhon 14 1- 20.	o'clock n	titude hy	ndon, what	o'clock is it	t Barhaclos, J	ermuda, &. ?	nt Adelaide	Algiera	0 2 17		{ }	
Rul		ne found ? I	tow is lai		ator ? How	nany mile	in a degree of	f longitude in f longitude in g? How is t	he distance	dc so fom	nd? How in the second s	many geo- in latitude	8	
Rul wer Our diffe phice ? io be fo	I miles In a stitude 50%	u degree of lo 	ngitude r What is	the lengt	h of a degre	e or longitu	and the point				ing two pu	ICES ON the II	11	
Rul wer Our diffe phies ? io be fo	I miles in a stitude 50%	u degree of lo 						e year on f Agricultu						

Į

Bindie M. In Sugar Sur

ridy.



PREFACE.

THE INTERMEDIATE GEOGRAPHY is intended to be introductory to LOVELL'S ADVANCED GEOGRAPHY, and is designed, as far as possible, to form a brief outline of that work. It consists of seven Parts. Part I. contains the introductory lessons and those on the definitions. The remaining six Parts are devoted to the six great land-divisions of the Globe. In each of these will be found a general lesson on the Continent of which the Part treats, followed by special lessons on the various countries of the Continent. In Part II. this plan has also been followed in discussing British North America, the United States, and the West India Islands.

As already intimated, the general arrangement is similar to that of the ADVANCED GEOGRAPHY; and many of the definitions in the introductory part are the same. This will render the study of the ADVANCED GEOGRAPHY itself more easy and agreeable to the pupil, while the disadvantage of using an entirely new larger book will be avoided. The one gives a rapid and general view of the subject, suited to a beginner; the other is more minute and thorough, as well as better adapted to the advanced pupil.

No attempt has been made to give the pronunciation of the various geographical names, it being considered preferable that the proper pronunciation should be given orally by the teacher.

Q

A in tl

Q the s

sky.

the reve ens

TORONTO, March, 1879.

Birdie Mohn Suyar



INTERMEDIATE GEOGRAPHY.

"HE HANGETH THE EARTH UPON NOTHING."-Job. xxvi. 7.




Fig. 1.-THE SUN, JARTH, MOOP, STARS, AND CLOUDS, IN THE HEAVENS.

PART I.

Lesson 1.

The Earth and its Appearance.

Q. Where does the light of day come from ?

's ef ie is

n

A. From the sun, which appears to rise up in the sky every morning.

Q. In what direction does the sun appear to travel in the sky ?

A. From east to west, along the southern sky.

Q. Do the moon and stars appear to travel in the sky?

A. Yes; in the same general direction as the sup, from east to west. They appear to revolve once a day round a point in the heavens near the pole-star. Q. When the snn is out of sight at night, what do we see if the sky is clear ?

A. The stars; and also the moon at her regular times of appearing.

Q. Does the sun rise every morning, as he appears to do?

A. No; it is the earth which turns round and brings him daily into view.

Q. Where are the stars during the day?

A. In the sky; but as the sun shines so brightly they cannot be seen.

Q. Whence do the moon and stars get their light?

A. The moon gets her light from the sun; but the fixed stars, which/are very far off, have light of their own, and are supposed to be other suns.

B

TIME AND ITS DIVISIONS-WHAT GEOGRAPHY TEACHES.

Q. Are the stars as large as the moon ?

A. They are much larger than the moon, but appear smaller because they are much farther off.

Q. How long does it take the earth to turn round once ?

A. One day, which for convenience is divided into twenty-four equal parts called hours; giving us, on an average, about 12 hours of day and 12 hours of night.

LESSON 2.

Time and its Divisions.

Q. Name the principal divisions of thme.

A. Seconds, minutes, honrs, days, weeks, months, years, and centuries.

Q. Can you repeat the time-table ?

A. Yes; 6) seconds make 1 minute.

6) minutes	66	1	hour.	
24. hours	"		day.	
7 days	66		week.	
· 4 weeks	"	1	lunar* mont	1
mar months	("			1

13 lunar months, or } make 1 civil year. 12 calendar months, }

100 years make 1 century.

Q. How many days or weeks are in a year ?

A. 3651/4 days, or 52 weeks.

Q. How many days are there in each month ?

A. Thirty days hath September, April, June, and November : February hath twenty-eight alone, And all the rest have thirty-one; But leap year coming once in four, February then hath one day more.

Q. Into how many seasons is the year divided ?

A. Into four : called Spring, Summer, Autumn, and Winter.

Q. Name the months in each season.

A. The Spring months are March, April, and May ; Summer, June, July, and August ; Autumn, September, October, and November; Winter, December, January, and February.

Q. Describe, in your own words, the seasons of Spring, Summer, Antanan, and Winter.

* From the Latin word luna, the moon.

LESSON 3.

What Geography Teaches.

- Q. What is this book intended to teach you ?
- A. General Geography.
- Q. What is General Geography?
- A. A general description of the earth.
- Q. What is the earth ?
- A. The great globe on which we live.
- Q. What appearance does the earth present to us?

A. It appears to us to be nearly flat, and to be covered overhead with a lofty sky, which seems to over-arch us like a dome.

Q. Is this a correct description of the earth ?

A. No: the earth is round like an orange, as shown in Figures 1 and 2; and has the sky on all sides of it, as shown in Figure 1.



Fig. 2. ROTUNDITY OF THE EARTH ILLUSTRATED.

Q: How can we prove that the earth is round ?

A. By the appearance of a ship at sea. From a distance we can see only the top of its masts; but, as it comes nearer, its rigging and hull appear.

Q. Into how many branches is Geography usually di-vided, and name them ?

A. Three: Mathematical (or Astronomical), Physical, and Political Geography.

Q. What is Mathematical (or Astronomical) Geogra-

A. A description of the earth, as one of the planets, its size and figure, and its relation to the other heavenly bodies, as the sun, moon, and stars. It treats also of the position of places on the earth's surface.

Q. What is Physical Geography?

A. A description of the natural divisions of land and water on the globe.

THE HEMISPHERES.

Q. What is meant by the untural divisions of the earth?

A. The divisions formed by nature, such as continents, islands, oceans, seas, lakes, &c.

O. What is Political Geography?

A. A description of the various political divisions of the world, and of their inhabitants, forms of government, commerce, trade,

Q. What is meant by the polltical divisions of the world?

A. Those divisions of the world which have been formed by man; such as empires, kingdoms, and republics.

LESSON 4.

The Hemispheres.

- Q. What is the earth ealled ?
- .1. A planet, a world, a globe, or a sphere.
- Q. How is the world pictured to us?
- .4. On a globe or a map.
- Q. What is a globe ?

A. A globe is a ball with drawings on it, to represent the surface of the earth.



Q. What is one half of a globe called ?

.4. A hemisphere.

Q. What is a map?

A. A map is a representation of the earth, or of a part of it, on a flat surface.

Q. Which is the more natural way of showing the whole earth?

A. On a globe; for we can then see its different sides, and how the land and water are connected.

Q. How is the earth, when it is shown on a map, made to look like a bull ?

A. By means of curved or circular lines, which are drawn npon it to make it appear round, as in Fig. 3.

Q. How is it that we can see only one-haif of the round world on a map ?

A. Because the surface of the map is flat, and it is impossible to show on a flat surface more than half of a round body.

Q. How, then, is the other haif of the world shown?

A. By means of a seco .d map.

Q. Wimt are these maps called?

A. Maps of the hemispheres.

Q. Which two ure most generally shown or used in geographies?

A. Those of the Eastern and Western Hemispheres.

Q. Why are they called the Eastern and Western Hemispheres?

A. Because the chief part of the land and water described in them lies east and west of Europe, where these names were first given.

 $Q, \ {\rm Why} \ {\rm is \ one \ of \ these \ divisions \ also \ ended \ the \ Oid \ World \ ?}$

A. Because it was first known to our forefathers.

Q. Why is the other division called the New World?

A. Because it was not known to Europeans till discovered by Columbus in 1492.

Q. How do the proportions of land and water in the Eastern and Western Hemispheres compare?

A. The Eastern Hemisphere contains more land and less water than the Western Hemisphere.

Q. Point out on the map and name the great land-divisions in the Eastern Hemisphere.

A. Europe, Asia, Africa, and the greater part of Oceania.

Q. What are these great land-divisions called ?

A. Continents; except Oceania, which eonsists of the continent of Australia and a great number of islands scattered over one of the oceans.

Q. What are the proportions of land and water in the Western Hemisphere?

A. The Western Hemisphere contains much more water than land.

A 2

tion of

visions

rth.

ve.

to ns? t, and to

y, which

orange, has the ure 1.

TED.

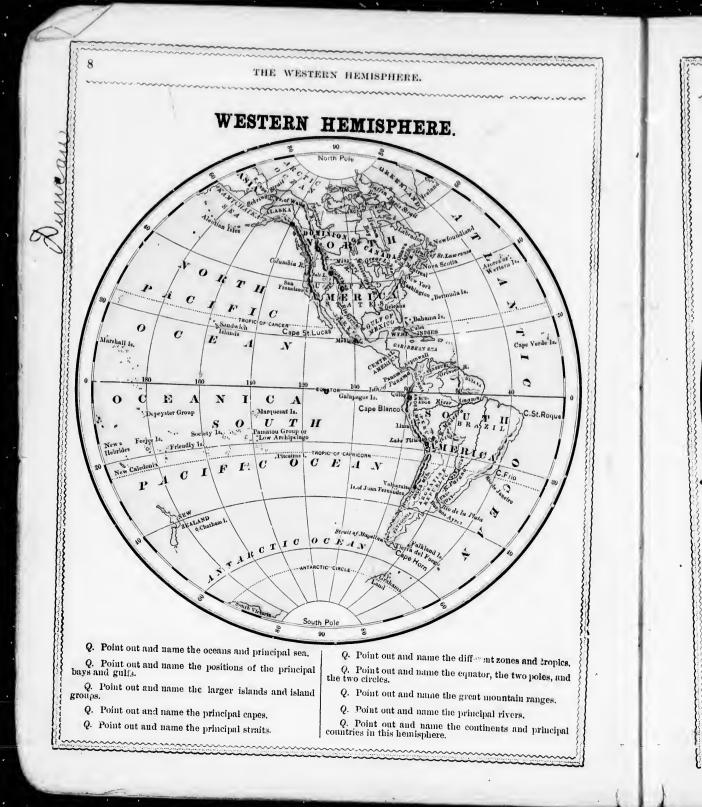
12 at sea. top of rigging

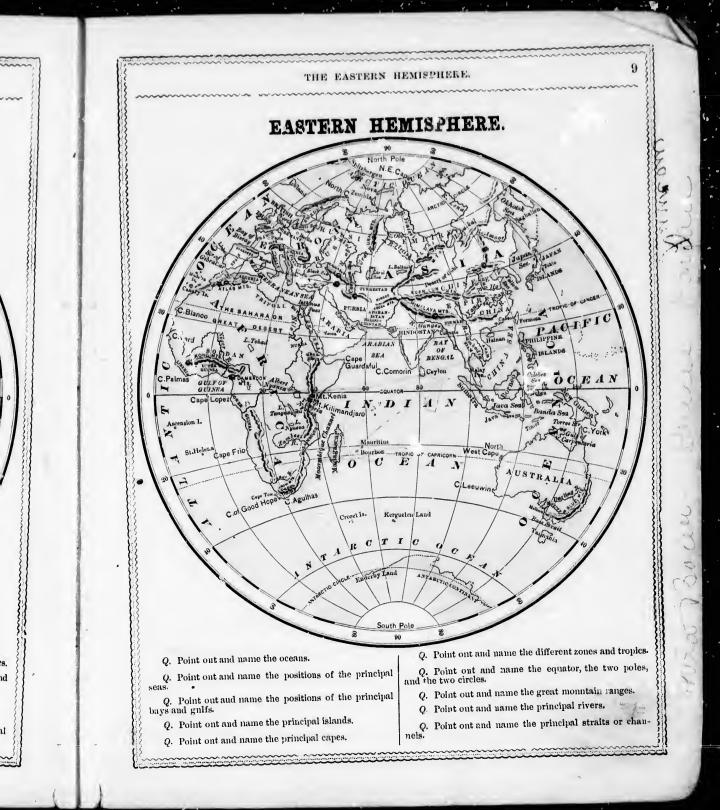
sually di-

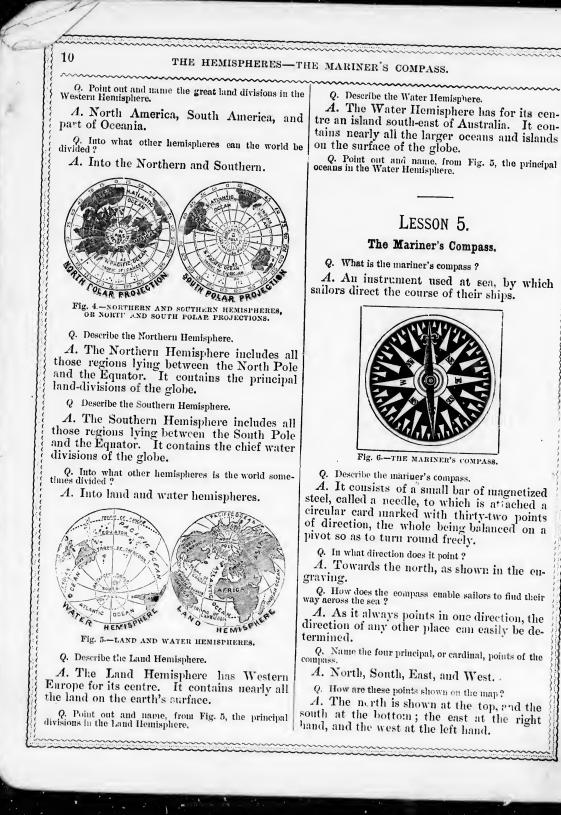
ronomy.

Geogra-

e of the tion to moon,







soutl

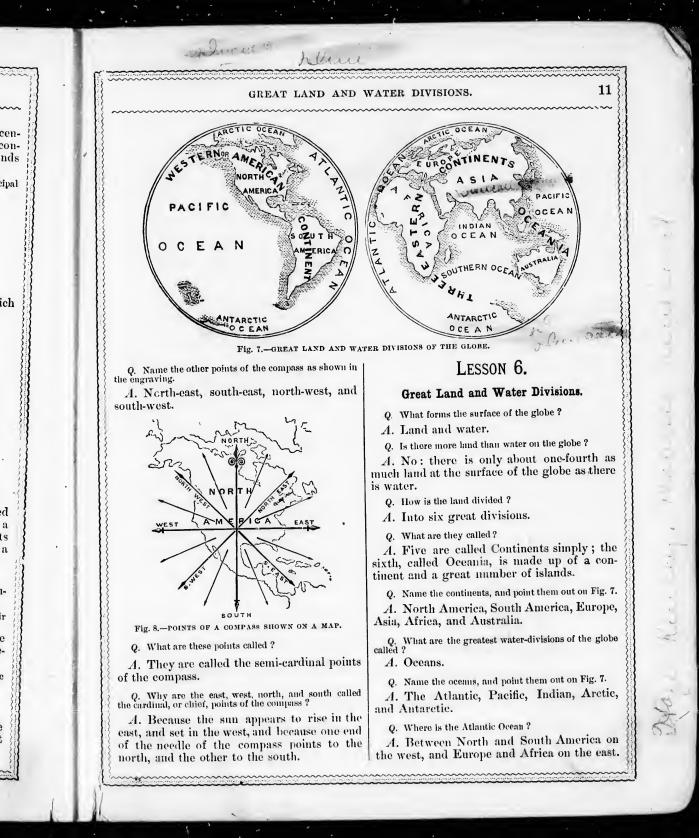
the en 1.

of tl

the c

east

of t norf



DIVISIONS OF LAND ON THE GLOBE.

Q. Where is the Pacific Ocean ?

A. Between North and South America on the east, and Asia and Australia on the west.

Q. Where is the Indian Ocean?

A. South of Asia, and between Africa and Australia.

Q. Where are the Arctic and Antarctic Oceans ?

A. The Arctic Ocean lies around the North Pole, and within the Arctic Circle; and the Antarctic lies around the South Pole, and within the Antarctic Circle.

Q. Do you know anything about the ocean tides ?

A. Yes. At regular hours the waters of the ocean overflow the land along the shore, and then flow off again : this is called a tide.

Q. What about occan currents?

A. The ocean has regular currents, which flow steadily in one direction.

Q. Name some of the principal ocean currents.

A. The Polar and Equatorial Currents, the Mexican Gulf Stream, and the Japan Current.

LESSON 7.

Divisions of Land on the Globe.

Q. Name the chief natural divisions of land.

A. Continents, islands, peninsulas, isthmuses, and capes.



Fig. 9. AN ISLAND (NEWFOUNDLAND).

- Q. What is a continent ?
- A. A vast body of connected land.

- Q. What is an island ?
- A. A piece of land with water all around it.

Q. What is an archipelago ?

A. An archipelago is a cluster of islands. It sometimes comprises several groups.




Fig. 10.-ARCHIPELAGO, PENINSULA, ISTHMUS, AND AV.

Q. What is a delta ?

A. Land formed at and by the mouths of a river.

Q. What is a peninsula ?

A. A piece of land with water nearly all round it.

Q. What is an isthmus?

A. A narrow neck or piece of land joining together two larger pieces of land.

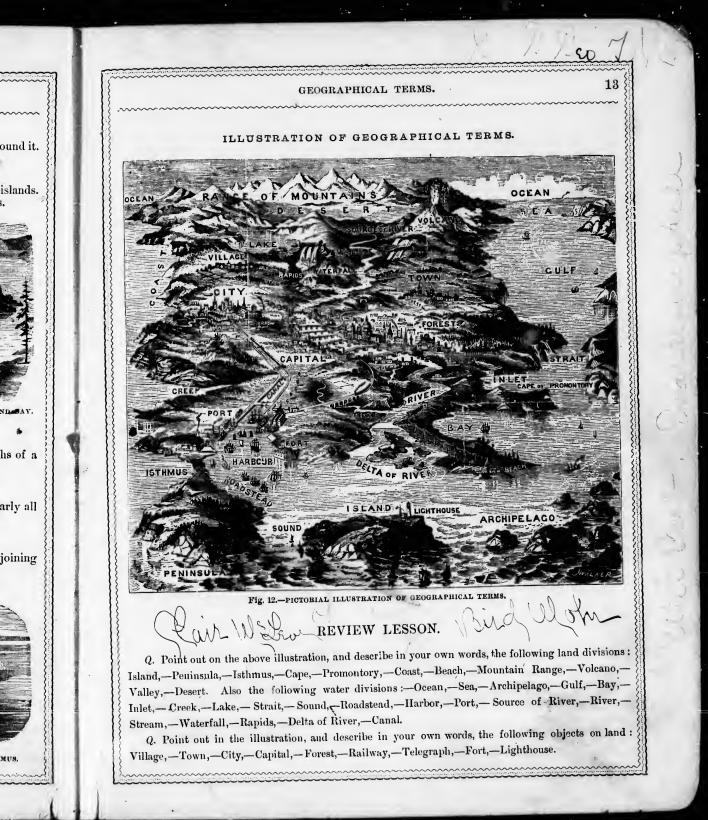


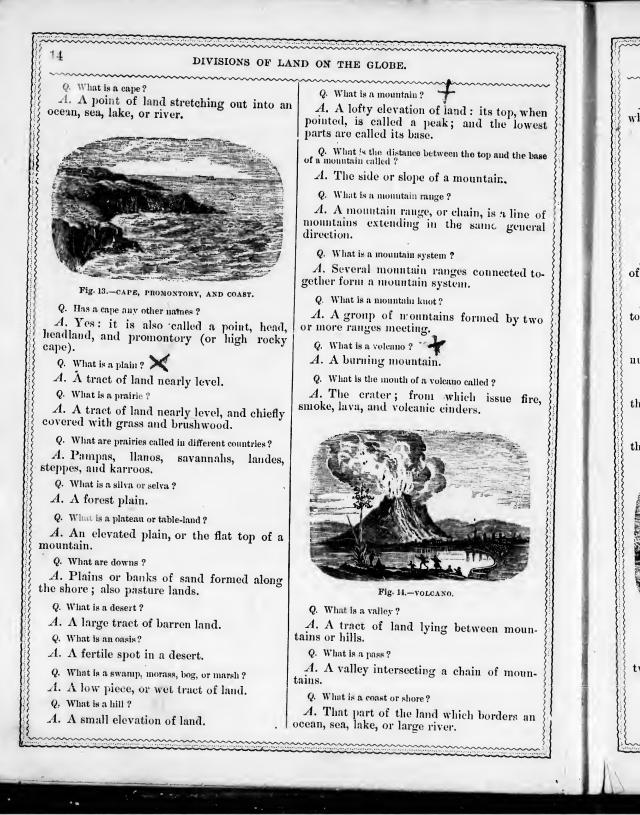
Isl Va In

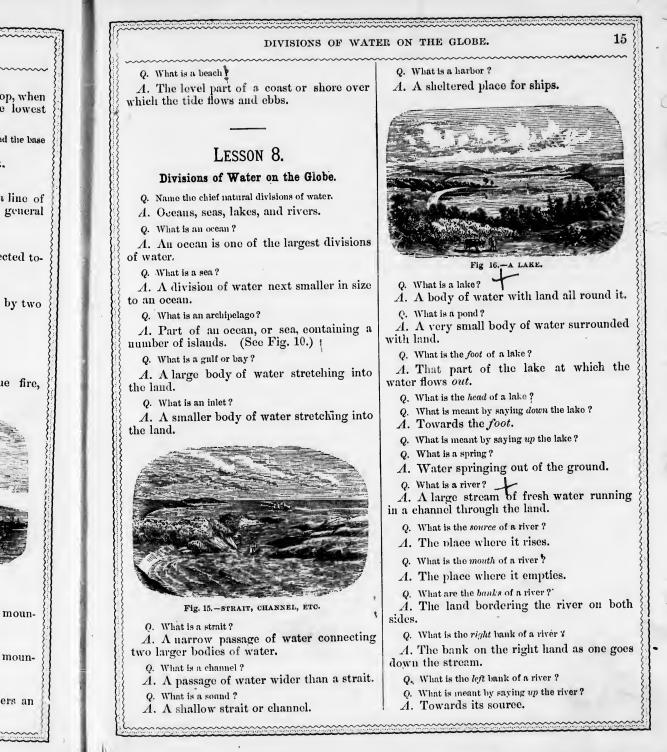
St

Fig. 11 .- PENINSULA (NOVA SCOTIA) AND ISTHMUS.

12







ie fire,

moun-

moun-

ers an

OBJECTS ON LAND-SIZE AND MOTIONS OF THE EARTH.

Q. What is meant by saying down the river?

Q. What is meant by the basin of a river?

A. The tract of land which is drained by a river and its branches.

Q. What are small streams of water called ?

A. Rivulets, rills, creeks, or brooks.

Q. What is a waterfall or cataract ?

A. Water falling over a bank or over rocks.

Q. What is a rapid ?

16

A. Water rapidly descending over stones or rocks; generally at a shallow portion of a river.

Q. What are those rivers called which flow into other rivers ?

A. Branches, forks, tributaries, or affluents.Q. What is an estuary ?

A The 'l suit stuary f

A. The wide mouth of a river into which the sea tide flows.

Q. What is a canal?

A. An artificial channel of water, like a river, formed for the passage of boats and ships.

Lesson 9.

Various Objects on Land.

Q. Explain the difference between a village and a town.

A. A village is a small collection of inhabited houses in the country; a town is a larger collection of inhabited houses.

Q. Describe a city.

A. A large incorporated town enjoying certain privileges conferred upon it by law.

Q. Describe a capital.

A. The political capital is the seat of government and legislation in a country; the commercial capital is the chief seat of trade or commerce.

Q. Describe a forest.

A. A large tract of country covered naturally with trees and brushwood.

Q. Describe a railway or railroad.

A. A level roadway on which are laid two long lines of iron rails, a few feet apart, for the passage along them of carriages, which are usually drawn by a steam-engine. Q. Describe an electric telegraph.

A. An invention for transmitting news and messages, to a longer or shorter distance, by means of electricity, which is sent along wires.

Imagi

Q. I

A. '

Q. 1

A. '

north

minat

A. . the ea

EQUA'

Α.

Q.

A.

at a

Sout

Q.

A.

0.

Α.

* 1

thro

preces

with

him, t

lines

son is

sphe

two 1

line, r

Q. Describe a fort.

A. A fort is an earthwork, building, or walled enclosure, usually defended by cannon.

Q. Describe a lighthouse.

A. A lighthouse is generally a lofty circular tower of great strength, erected on a dangerous coast or shore, or on rocks of the sea-coast, from the top of which a strong bright light shines over the water at night, to guide or warn sailors as to their position.

Lesson 10.

Size, Motions, and Measurement of the Earth.

Q. Of what size is the earth ?

A. It is about 8000 miles straight through its centre, or in diameter; and nearly 25,000 miles round its outside, or in circumference.

Q. How many motions has the earth?

A. Three: 1st, its daily motion on its axis; 2nd, its yearly motion round the sun; and 3rd, its translatory motion (or movement in space) with the sun and the other members of the solar system.

Q. How is the extent of a country measured ?

A. By miles of length and breadth, or square miles.

Q. What is a mile in length?

A. The distance of 1760 yards in a straight line between any two points or places.

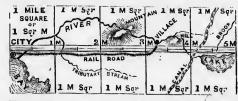


Fig. 17.-- A PIECE OF COUNTRY 5 MILES IN LENGTH BY 2 WIDE, MAKING 10 SQUARE MILES.

Q. What is a square mile ?

A. A square tract of country every side of which is a mile in length.

ws and nce, by gwires.

ing, or eannon.

ity cird on a of the strong night, nition.

Earth.

hrough 25,000 rence.

ts axis; n; and nent in embers

? lth, or

traight

MASqu

SM AKE

M Sq: }

side of

IMAGINARY LINES ON THE EARTH AND IN THE HEAVENS.

EQUATOR

LESSON 11.*

Imaginary Lines on the Surface of the Earth

and in the Heavens.

A. The axis of the earth is an imaginary

A. The points on the earth's surface, at the

A. A great circle is any circle that divides

MORTH POLF

SOUTH POLE.

Q. How does the equator divide the earth ? A. Into the Northern and Southern Hemi-

through the North and South Poles.

Q. What are meridian circles?

Q. What is a small circle ?

two unequal parts. Q. What is the equator?

South Poles.

spheres.

Fig. 18.-AXIS, POLES, GREAT AND SMALL CIRCLES.

A. Any circle that divides the earth into

A. A great circle running round the earth at an equal distance from the North and

A. Great circles passing round the earth

• This lesson, following its natural order, should have preceded Lesson 5. It was deemed desirable, however, rather to familiarize the mind of the pupil, at that stage, with the appearance of the Farth as it is actually seen by him, that to confuse him with a lesson on the imacinary lines on the surface, which cannot be seen at all. The lesson is therefore transferred to this place.

north and south, where the earth's axis ter-

Q. Describe the axis of the earth.

Q. What is a great circle ?

the earth into two equal parts.

minates.

EQUATO

line, round which it rotates or spins.

Q. What are the North and South Poies ?

Q. How does every meridian circle divide the earth?

A. Into two hemispheres, an eastern and a western.

Q. What meridian circle has been selected to divide the globe into what are known as the Eastern and the Western Hemisphere?

A. The meridian circle twenty degrees west of Greenwich.

Q. What is a meridian ?

A. A meridian is half of a meridian circle, or a line extending from the North to the South Pole.

Q. What is a first meridian ?

A. A line running from the North to the South Pole through any place fixed upon by geographers.

Q. Do you know of any such place ?

A. Yes; Greenwich, near London, in England; Paris, in France; and Washington, in the United States.

Q. What is the use of a first meridian line?

A. To calculate the distance in degrees east or west from such first meridian line to any other place on the earth's surface.

Q. What is longitude ?

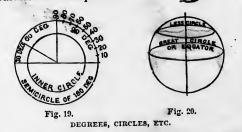
A. The distance in degrees of any place lying east or west from the first meridian line.

Q. What is latitude ?

A. The distance in degrees of any place lying north or south from the equator.

Q. What are parallels of latitude ?

A. Small circles running round the earth parallel to the equator.



Q. Where are degrees of latitude and of longitude marked on the map?

A. Degrees of latitude are marked in figures on the right and left hand sides of a map; and degrees of longitude at the top.

VENS

17

18 IMAGINARY LINES ON THE I	EARTH AND IN THE HEAVENS.
 Q. What is a geographical degree ? A. A geographical degree is one of the three hundred and sixty equal parts into which every circle, whether large or small, is divided. Q. How many degrees are there from the equator to either pole ? A. Ninety; that is, one-fourth of a circle. 	 Q. Name the twelve signs of the Zodiac, as shown in the engraving. Spring Signs. A. 1. Aries, the Ram. 2. Taurus, the Bull.
 A. Amety; that is, one-fourth of a circle. Q. What are minutes of space and of time? A. A minute of space is the one-sixtieth part of a geographical degree; a minute of time is the one-sixtieth part of an hour. Q. What is a second of space or time? A. The one-sixtieth part of a minute. Q. Repeat the astronomical table. A. 60 seconds (") make a minute ('). 60 minutes make a degree (°). 360 degrees make a circle (O). 30 degrees make a sign of the Zodiac. 3 signs, or 90 degrees, make a quadrant (or one-tourth) of the Zodiae. 12 signs, or 4 quadrants, or 360 degrees, complete the circle of the Zodiac. 	 3. Gemini, the Twins. Summer Signs. 4. Cancer, the Crab. 5. Leo, the Lion. 6. Virgo, the Virgin. Autumn Signs. 7. Libra, the Balance. 8. Scorpio, the Scorpion. 9. Sagittarius, the Archer. Winter Signs. 10. Capricornus, the Goat. 11. Aquarius, the Water-bearer. 12. Pisces, the Fishes. Q. What is an orbit ? A. The path or course of a planet or other
EQUAL DAY & NIGHT Losa Viaco	 celestial body in the heavens. Q. Describe the ecliptic. A. The eeliptie is the apparent annual path of the sun in the heavens, but the real path of the earth round the sun. Q. Why is it called the ecliptic? A. Because an eelipse of the sun or moon takes place when the moon, at the new or full, is on or near it. Q. Describe the Arctic and Antarctic or Polar circles. A. They are two small circles running round the earth parallel to the equator; one being about 23½ degrees from the north, and the other the same distance from the south

A. It is one of the twelve parts into which the ancients divided the Zodiac.

Q Describe the Zodiac.

A. The Zodiæ is a space in the heavens of eight degrees wide on each side of the ecliptic, within which the major planets perform their annual movements round the sun.

Q. Why was it called the Zodiac ?

A. Because the ancients named its twelve

Q. Point them out in Fig. 22.

Q. Name the tropics.

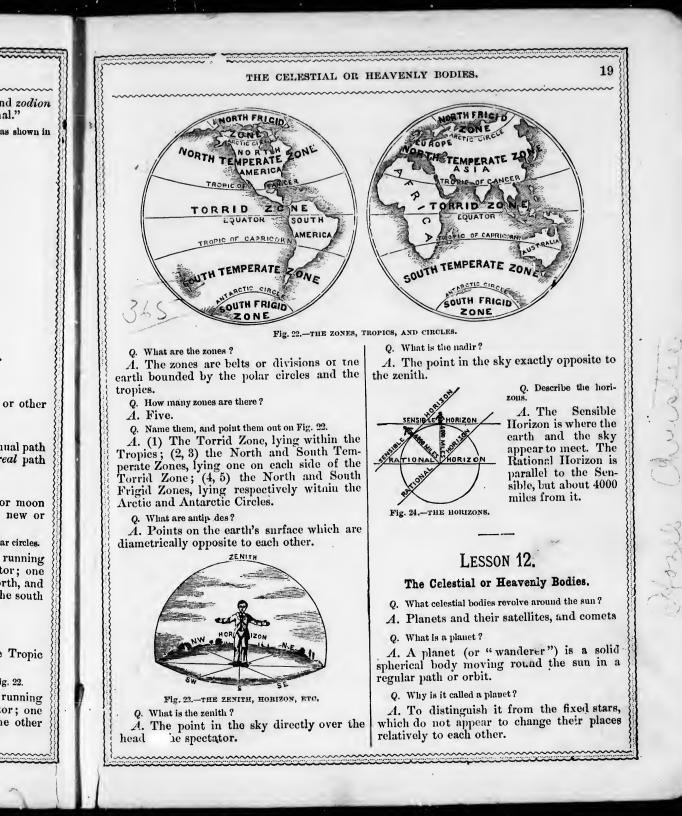
A. The Tropic of Cancer, and the Tropic of Capricorn.

Q. A. earth trop Q. A. Q. A. Troj pera Tor Frig Arc Q. A diar

hea

Q. Describe them, and point them ont on Fig. 22.

A. They are two small eircles running round the earth parallel to the equator; one being about $23\frac{1}{2}$ degrees north, and the other the same distance south of it.



THE WORLD AND ITS INHABITANTS.

Q. Do the planets always maintain the same relative positions in the sky ?

A. No: unlike the fixed stars, they are always slowly changing their places.

Q. What are the minor planets or planetoids ?

A. A number of small planets, invisible to the naked eye, which revolve round the sum between the orbits of Mars and Jupiter. Over 190 of these have been discovered by means of the telescope.

Q. What is a comet ?

A. A heavenly body, probably composed of gaseons matter, whose orbit is very eccentric,—that is, not nearly eitenlar, or round.

Q. What is the meaning of the word comet ?

A. "Comet" is from a Greek word meaning "hair." A comet is so ealled from its bright hair-like tail.

Q. Name the planets which NEPTUNE revolve around the sum, beginning with the one nearest to it.

A. Vulean, Merenry, Venns, Earth, Mars, the Minor Planets, Jupiter, Saturn, Uranns, and Neptune.



Q. What are moons, and how Fig. 25-comparative many has each planet? Sizes of THE PLANETS.

A. Satellites, or "attendants," which revolve around the planets. The earth has one moon; Mars has two; Jupiter has four; Saturn eight; Uranus four; and Neptune one.

Lesson 13.

The World and its Inhabitants. (See Map, page 24.)

Q. Into what two main divisions may the things in and on the earth's surface be divided ?

A. Into non-living and living; or, as they are usually called, inorganic and organic.

Q. Into what three departments are inorganic and organic things divided ?

A. The mineral, vegetable, and animal kingdoms.

A. Natural History.

Q. What is Meteorology ?

A. The study which treats of the varions phenomena which have their origin in the atmosphere, such as winds, clouds, rain, hail, snow, storms, thunder and lightning, fogs, dew, and generally what is understood by the word "weather."

A.

are c

gama

Q.

A.

apple

plant

veget

cabba

eom

such

Q.

Λ.

moss

tree-

weed

whic

Q.

Λ.

Q.

A.

Q.

Λ.

whe

scop

tape

worn

tiped

mos

and

Q.

A

trou

the

tort

allig

fow

ostr

elep

last

Q

A

mot

pole

brea

dev

wit

Inve

Q. What is Geology?

 \mathcal{A} . The study of the earth's ernst in regard to its general nature, and its structure, formation, and origin.

Q. What is Mineralogy ?

A. The study of the components of the earth's crust in regard to their forms and chemical composition.

Q. Mention some of the components of the earth's crust.

A. Gravel, sand, loam, elay, rocks of various kinds, such as granite and limestone, and the various minerals and metals.

Q. What is the study of living things called?

A. Biology.

Q. into what two main divisions are living things divided ?

A. Vegetals * and animals.

Q. How are vegetals and animals distinguished from each other ?

A. There is no distinctive mark which serves to distinguish all vegetals from all animals; the most usual distinctive marks are, that vegetals are fixed and animals can move about, and that vegetals feed on nonliving or inorganic matter, and animals on organic matter, that is, on matter which once possessed life. There are, however, exceptional cases which do not come within this definition.

 $Q. \ \ \, \mbox{Then there is no strict line of separation between vegetals and animals ?}$

A. There is not; the one division gradually merges into the other, and there is a class of living things, or organisms, called Protista, which can hardly be called either vegetal or animal, and which partakes of the nature of both.

Q. What is the study of vegetals called?

A. Botany.

* The word "vegetal" was coined some years ago as the correlative of "animal." It is coming into general use, and, being very convenient, is adopted here.

20

THE WORLD AND ITS INHABITANTS.

Q. Winst are the two main divisions of vegetals?

A. Flowering and flowerless. The former are called Phanerogamæ, the latter Cryptogamæ.

Q. Mention some of those classed as flowering.

A. Trees, such as the oak, maple, beech, apple, cherry, peach, pine, cedar, and spruce; plants (including what are commonly called vegetables), such as the rose, hily, potato, cabbage, tomato, melon, and pumpkin; the common grass of the fields; and cereals, such as wheat, oats, barley, rice, and maize.

Q. Mention some of the vegetais classed as flowerless.

A. Ferns, mosses, lycopodimms or ehubmosses, lichens (commonly called rock or tree-mosses), mushrooms and toadstools, seaweed, and moulds, such as the green mould which grows on cheese and other things.

Q. What is the study of animals called ?

A. Zoology.

various

in the

ain, hail,

g, fogs,

d by the

n regard

ure, for-

of the

ms and

he earth's

various

and the

ng things

shed from

which

rom / all

marks

als ean

on nonnals on

el once

excep-

in this

n between

n grad-

ere is a , called

l either

of the

go as the

use, and,

2

Q. What are the two main divisions of animals?

A. Those which have not a backbone, and those which have. The former are called Invertebrata, the latter Vertebrata.

Q. Mention some of the invertebrate animals.

A. The animaleula which are seen in water when examined through a powerful microscope; the sponge animal; the eoral animal; tape-worms and star-fishes; leeches and earthworms; lobsters, shrimps, erabs, spiders, centipedes, beetles, bees, butterflics, flics, and mosquitos; and oysters, clams, periwinkles, and snails.

Q. Mention some of the vertebrate animals.

A. Fishes, such as the salmon, white-fish, trout, and bass; amphibious animals, such as the frog and toad; reptiles, such as turtles, tortoises, snakes or terpents, lizards, and alligators; birds, such as ducks, geese, fowls, swallows, canaries, eagles, hawks, and ostriches; beasts, such as lions, tigers, elephants, horses, dogs, and monkeys; and, lastly, man.

Q. What is an amphibions animal ?

A. An animal which undergoes a metamorphosis or change. In the early or tadpole stage it lives in water like a fish, and breathes by means of gills; and afterwards develops into a lizard-like or frog-like animal, with lungs.

Q. Give a general account of the human inhabitants of the earth.

A. Mankind is spread over the whole habitable globe, and varies in many physical characteristics, such as stature, the shape of the body, the proportion and shape of the limbs, the color and texture of the hair, the color of the eyes and skin, and the size and shape of the skull. These variations have given rise to the division or classification of mankind into various races.

Q. How does the color of the hair, eyes, and skin vary?

A. The color of the hair varies from flaxen, golden, red, auburn, and brown, to black; the color of the eyes varies from blue, grey, and brown, to black; the color of the skin from white to black, through the various shades of yellow, olive, copper-color, and brown.

Q. Into what two main divisions are the people of the earth divided?

A. Into the erisp or woolly-haired races, and the smooth-haired races.

Q. Where are the crisp or woolly-inaired races principally found ?

A. In Africa (except the island of Madagascar), south of the Sahara desert, and south of Nubia and Abyssinia; and in the island of Papua or New Gninea, the Fiji Islands, and New Caledonia.

Q. Where are the smooth-haired races found ?

A. In the rest of the world, including Madagascar, in which island only a small proportion are woolly-haired.

Q. What is the total population of the earth?

A. About 1,440,000,000 (one thousand, four hun-lred, and forty millions).

Q. Give the areas and the populations of the great divisions of the world.

Population.
313,000,000
831,000,000
205,000,000
86,500,000
4,500,000

Total..... 51,392,900 1,440,000,000

21

molie

C qit C-lucuel

*

22

. GOVERNMENTS, LANGUAGES, AND RELIGIONS OF THE EARTH.

LESSON 14. 11

Governments, Languages, and Religions of the Earth.

Q. What is a country ?

A. A portion of land inhabited by a particular people. The inhabitants of the earth live in many councies, and are divided into a great many nations.

Q. Are all nations equally civilized?

A. No; some are uncivilized, others are partly civilized, and others are civilized.

Q. Are they all ruled by the same laws and the same kind of government?

 Λ . No; each nation has its own laws and its own kind of government.

Q. What are the two fundamental forms of government?

.4. The one, where the people govern themselves, either directly, or indirectly through their representatives; the other, where they are governed by some person or persons holding sway over them.

Q. What is that form called where the people govern themselves?

A. A democracy.

Q. What is the other form called ?

A. Either a monarchy or an oligarchy, according to circumstances.

Q. What is a monarchy ?

A. A government by one person, sovereign, or monarch, who in some cases is called by one title, in some by another, as emperor, empress, king, queen, sultan, dictator.

Q. What is an oligarchy?

A. A government by a few persons. A government by an aristocracy is a species of oligarchy. A bureaucracy is a sort of oligarchy subordinate to an absolute monarch.

Q. Mention two celebrated oligarchies.

A. The Thirty Tyrants of ancient Athens, and the Council of Ten of modern Venice.

Q. How are monarchies divided?

A. Into two kinds: absolute, and limited or constitutional.

Q. What is an absolute monarchy?

A. A monarchy where the sovereign has actual absolute and despotic control in every department of government. The will of the sovereign is the supreme law.

Q. Mention a country in Enrope where the form of government is absolute monarchy.

A. Russia.

Q. What is a limited or constitutional monarchy?

A. A monarchy where the power of the sovereign is not absolute, but is limited by the laws or constitution of the country. In those cases where the sovereign has little or no real power, this species of government, though in form and name a monarchy, is really a democracy, and may be called a monarchical democracy.

Q. Mention the name of a ilmited or constitutional monarchy.

A. The United Kingdom of Great Britain and Ireland.

Q. Mention the names of some partially limited monarchies in Europe.

A. Germany, Austro-Hungary, Italy, Spain, and Greece.

Q. What is a republic ?

A. A democracy where the chief magistrate or head is elected by the people or their representatives for a limited time.

Q. Mention the two leading republics now existing.

A. The United States and France.

 $Q_{\rm c}$. What is the chief magistrate or head of a republic called ?

A. Usually a president. Other names are archon, consul, doge, protector. When elected for life, or when entraordinary powers are conferred upon or assumed by him, he is usually called a dictator.

Q. What is the difference between a monarchical democracy and a republic ?

A. In the former the chief magistracy is hereditary; in the latter elective.

Q. What do you understand by heredltary government?

A. A government n which the sovereignty descends to the son or heir of the preceding ruler.

awa a Cut.

Q. What is the city or place called at which the laws of a country are made?

A. The capital or metropolis.

 \vec{Q} . What are the names of the great national divisions of the earth ?

A. Empires, kingdoms, republics, principalities, and duchies.

Q. What is an empire?

A. A number of countries or kingdoms united under one government, the ruler being usually called emperor or empress.

Q. What is a kiugdom ?

A. A country where the chief ruler or head is ealled a king or

queen. Where more than one such country is united under one ruler, it is called a united kingdom.

Q. What is the general name for rulers of an empire or kingdom ?

A. Sovereigns or monarchs.

Q. What are principalities and duchies?

A. Countries where the chief ruler or head is called a prince or duke.

Q. Describe the government of the United Kingdom of Great Britain and Ireland.

A. It is a constitutional monarchy in form and in theory; but the real power or prerogative of the erown is so extremely limited that, in reality, it is a democracy. The sovereign "reigns, but does not govern." The people govern themselves through representatives ehosen by them to form the House of Commons, which is the dominant power in the parliament of the kingdom.

Q. What constitutes the parliament of the United Kingdom ?

• A. The King or Queen, the House of Lords, and the House of Commons.

 $Q. \ \ \, Is the monarchy of the United Kingdom hereditary or elective ?$

A. It is both. In the last resort the mon- classified. B_1

arch is chosen by parliament, or by the people through their representatives; but the monarchy is at present hereditary in the reigning honse, because it was made so by parliament in 1701, by a law "Called "The Act of Settlement."

Q. Who is the present monarch?

A. Her Majesty, Queen Victoria.

Q. Do ail nations speak the same language ?

A. No; there are a large number of different languages spoken in the world.

HER MAJESTY, QUEEN VICTORIA.

A. About one thousand.

Q. How many ?

Q. Winat are the tirree divisions or familles into which some of these languages have been grouped on the ground of similarities existing among the members of each group?

A. Aryan or Indo-European, Semitic, and Turanian or Ural-Altaic.

Q. Where are the Aryan languages spoken ?

A. In Europe and the European colonies, including Iceland, in Kurdistan, Armenia, Bokhara, Persia, Afghanistan, Beluchistan, and India (except the southern portion).

Q. Where are the Semitic languages spoken ?

A. In Syria, Arabia, and Abyssinia.

Q. Where are the Turanian languages spoken?

A. In Lapland, Finland, Hungary, Siberia, Mongolia, and in parts of Turkey 'n-Europe, and Turkey-in-Asia.

Q. What do you know as to the classification of the other languages spoken in the world ?

A. The languages of the native races of China, Tibet, Southern India, Ceylon, Farther India, Japan, America, Oceania, and Africa (except Abyssinia) have not yet been classified.

in every l of the

e form of

ign has

rchy ?

of the

ited by { try. In } little or { rnment, } .rchy, is { called a }

stitutional

Britain

ited mon-

, Spain,

gistrate or their

xisting.

a republic

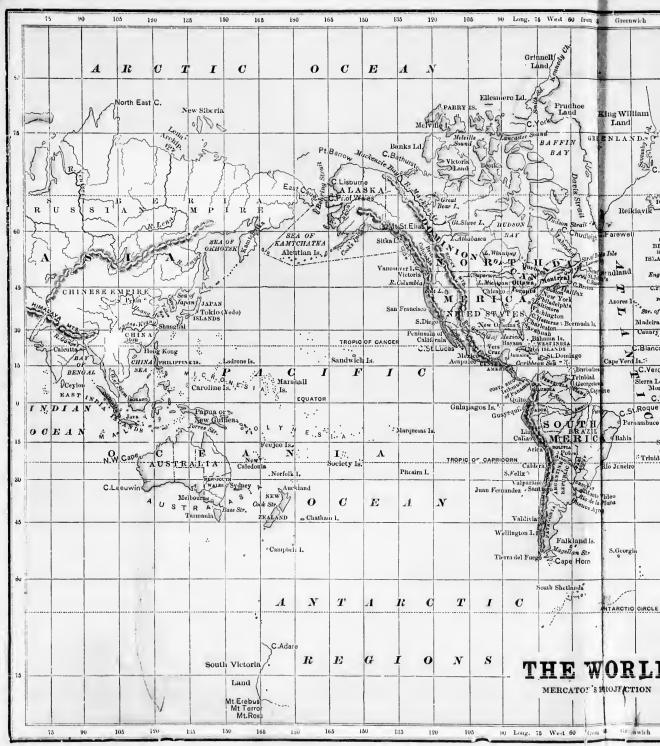
mes are elected vers are a, he is

onarchical

tracy is

y govern-

ereignty rect ling





	me illa ill reau
26 GOVERNMENTS, LANGUAGES, A	ND RELIGIONS OF THE EARTH.
 Q. Name the principal religions of the world. A. The Christian, Jewish, Mohammedan, Brahmin, Buddhist, Parsee, and Sikh. Q. Give a rough estimate of the number of the peoples or nations professing these religions. A. Christian	Q. Point out and name the holy city of Buddhism. A. Lhasa, or Lassa, in Tibet. Q. What is Parsism and where does it prevail ? A. It is the religion of the ancient Persians, and still survives to a small extent in parts of Persia, and on the west coast of India, in and
Jewish	near Bombay. Q. Where does the Sikh religion prevail ? A. Among the Sikhs, a people who inhabit the Punjab in the north-west of India. Q. Point out and name the holy eity of the Sikhs.
1,440,000,000 Q. Where does Christianity principally prevail? A. In Europe and its Colonies, and in North and South America.	A. Amritsar, near Lahore, in the Punjab. Q. What are the three principal divisions of Chris- tianity? A. Roman Catholicism, Protestantism, and
 Q. Where does Judaism prevail ? A. The Jews are scattered throughout the world. Q. Point out and name the holy city of Christianity 	the Greek Church. Q. Where does Roman Catholicism principally pre- vail? A. In Italy, Spain, Portugal, France, Ire-
and Judaism. A. Jernsalem, in Palestine. Q. Where does Mohammedanism prevail ? A. In Northern Africa, from the Mediter-	land, Belgium, Austro-Hungary, Poland, South America, Central America, Mexico, Cuba, the Province of Quebec, and the Philippine Islands.
ranean to the fifth parallel of north latitude, in Arabia, in parts of Turkey-in-Europe and Turkey-in-Asia, in Persia, Afghanistan, Beln-	Q. Who is the head of the Roman Catholie Church, and where does he reside ? A. The Pope; he resides at Rome.
ehistan, Sumatra, Java, Borneo, to a large extent in India and Central Asia or Turkes- tan, and to a small extent in Guiana in Sonth America.	Q. Where does Protestantism principally prevail? A. In Germany, Switzenland, Denmark, Scandinavia, Holland, Great Britain and its Colonies, the United States, and Madagascar.
Q. Point out and name the holy city of Mohammed- anism. A. Mecca, in Arabia, the birthplace of Mahomet.	Q. Where does the Greek Church principally prevail? A. In Russia, European and Asiatic Tur- key, and Greece.
 Q. Where does Brahminism prevail? A. Throughout India, where it is professed by about three-fourths of the inhabitants. 	Q. What potentate claims to be the head of the Greek
Q What do you know of the sacred localities of Brahminism? A. There are many holy cities of Brahmin- ism, the most important being Benares, on	Q. What other Christian Churches do you know of ? A. Other Christian Churches exist in Ar- menia and Abyssinia.
the Ganges. Most of the larger rivers are looked upon as sacred, the Ganges being the principal one. Q. Where does Buddhism prevail? A. In Cevlon, Burmah, Siam, Anam, Cen-	Q. Give a near estimate of the numbers of the divisions of Christians. A. Romau Catholics

10, W

Q. A. 1492

Q. Amer

A. puec to tl acco

Q. A. (Sec

A. In Ceylon, Burmah, Siam, Anam, Cen-tral Asia, the Chinese Empire, and Japan.

Y ...

. .

375,000,000

PART II.

LESSONS ON THE GEOGRAPHY OF NORTH AMERICA.



PRINCIPAL ANIMALS ON THE CONTINENTS OF AMERICA.

1. Wolf; 2, Fox; 3, Otter; 4, Bear; 5, Moose; 6, Llama; 7, B. alo (or, more correctly, the Bison); 8, 9, Beaver; 10, Wild Horse; 11, Condor; 12, Alligator; 13, Turtle.

LESSON 15.

Continents of America.

Q. By whom and when was America discovered ?

A. By Christopher Columbus, in October, 1492.

Q. How did the new continents receive the name of America ?

A. They were named after Amerigo Vespucci, an Italian, who made several voyages to the New World, and wrote an interesting account of them.

Q. Name the two great divisions of America.

A. North America and South America.

Q. By what are they connected ?

A. By the Isthmus of Darien, or Panama (See Western Hemisphere, page 8.)

LESSON 16. North America.

Q. Point out on the map and name the boundaries of North America.

A. It is bounded on the north by the Arctic Ocean; on the east by the Atlantic Ocean, Gulf of Mexico, the Caribbean Sea, and the Isthmus of Panama; and on the south and west by the Pacific Ocean.

Q. Point ont and name the chief political divisions of No."h America.

A. Danish America; British America; United States; Mexico; British Hondua; the Centr." American Republics; and the West India Islands.

Q. In what direction is British America from the United States? Punish America from British America? Mexico from the United States? British America from the West Indies? 'Mexico from Central America? Central America from the United States? 97

NORTH AMERICA-DANISH AND FRENCH NORTH AMERICA.

Q. Point out and name the great mountain ranges in North America.

A. The Rocky Mountains, on the Paeific coast; and the Alleghany Mountains, on the Atlantic coast.

Q. Point out and name the highest summits of the Rocky Mountains in British America and in the United States.

A. Mount Brown, in British America, 16,-000 feet, and Monnt Whitney, in the United States, 15,000 feet.

Q. Point ont and name the highest summits of the Alleghanies.

A. Black Mountain and Mount Washington, in the United States.

Q. Point out and name the loftiest mountain in North America.

A. The volcano of St. Elias, on the boundary of Alaska and Canada, 19,500 feet.

Q. Point ont and describe the Great Central Plain.

A. It extends from the Rocky Mountains to the Alleghanics, and from the Arctic Ocean to the Gulf of Mexico.

Q. In what direction does the Great Central Plain slope ?

A. From about the parallel of 50° it slopes on one hand to the north, and on the other to the south.

Q. Point out and name the principal lakes.

A. Ontario, Erie, Huron, Michigan, Superior, Winnipeg, Athabasca, Great Slave, and Great Bear.

Q. Which lake extends farther south, Michigan or Erie?

Q. Point ont and name the great rivers.

A. The St. Lawrence, with its tributary, the Ottawa, to the east; the Mississippi, with its tributaries, the Ohio and the Missouri, to the south; and the Mackenzie, to the north.

Q. Point out and name the other principal rivers.

A. Rio Grande, Rio Colorado, Columbia, Yukon or Kwickpack, and Saskatcheway,

Q. Point out and name the oceans.

A. The Atlantic, Pacific, and Ar, tie Oceans.

Q. Point out and state the position of the Caribbean Sea.

Q. Point out and name the principal bays.

A. Baffin, Hudson, Fundy, Campeachy, and Honduras. Q. Point out and name the principal gulfs.

A. St. Lawrence, Mexico, and California.

Q. Point out and name the principal straits.

A. Davis, Hudson, Belle-Isle, Florida, and Yucatan Channel, along the cast coast; Juan de Fuca, Queen Charlotte Sound, on the west coast; and Belring, in the north-west.

Q. Point out and name the principal islands.

A. Greenland, Parry Isles, Banks, Albert and Victoria Land, Coekburn, Cumberland, and Southampton, at the north; Newfoundland, Anticosti, Prince Edward Island, Cape Breton, Long Island, the Bermudas, and the West Indies, off the east coast; Vancouver, Queen Charlotte, Prince of Wales, the Aleutian Islands, and St. Lawrenee, off the west coast.

Q. Point out and name the principal capes.

A. Farewell, Chudleigh, Race, Ray, Breton, Sable, Cod, May, Hatteras, Sable (Florida), Catoche, Gracias-a-Dios, Corrientes, St. Lucas, Mendocino, Blanco, Flattery, Prince of Wales, Barrow.

Q. Point out and name the chief peninsulas.

A. Boothia, Melville, Labrador, Nova Seotia, Florida, Yucatan, Lower California, and Alaska.

Q. Point out and name the chief isthmuses.

A. Chignecto, Tehuantepec, and Panama.

Q. Which peninsula extends farther south, Florida or Lower California ?

Q. Which cape lies farther to the north, Farewell or Chudleigh?

LESSON 17.

Fanish and French North America.

Q. What countries are included in Danish America?

A. The Island of Greenland, and the Island of Iceland. (See Western Hemisphere, p. 8.)

Q. Point out their position on the map.

Q. Who are the native inhabitants of Greenland ?

 Λ . The Eskimos or Innuits, a race who live chiefly on fish, the fat of animals, and seal oil.

Q. What are the exports of Greenland ?

A. Skins of seals, eider-down, whalebone, and train-oil.

 $\mathbf{28}$

lifornia. ts.

rida, and ast; Juan the west est. ds.

s, Albert nberland, ewfoundand, Cape s, and the ancouver, the Aleuthe west

, Breton, Florida), St. Lucas, of Wales,

ıs. Nova Scornia, and

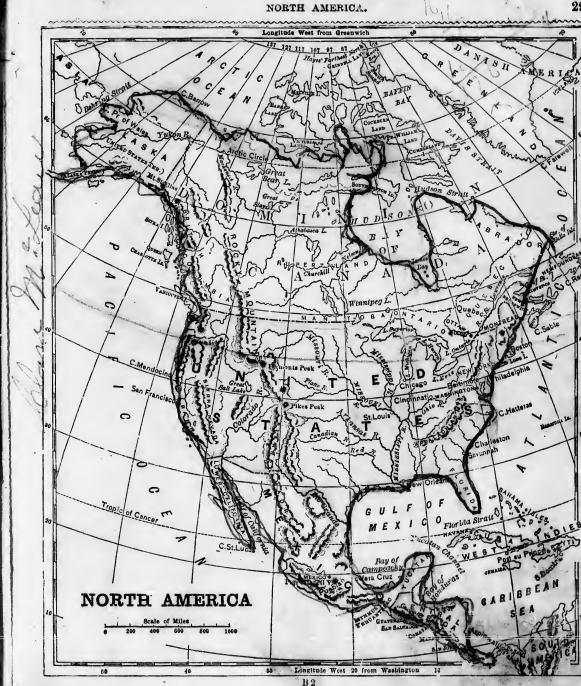
s. Panama. , Florida or Farewell or

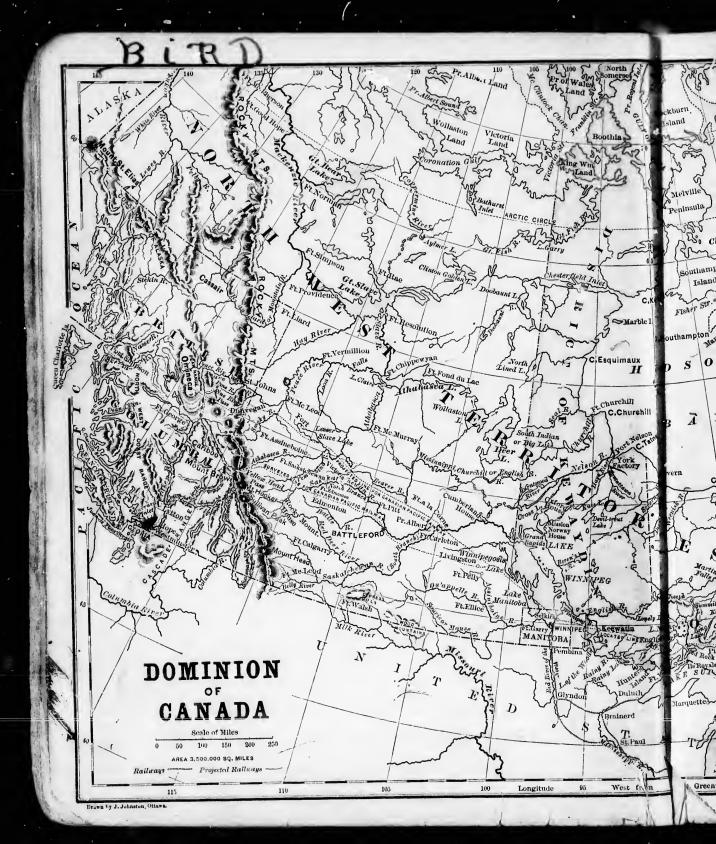
rica.

America ? he Island ere, p. 8.)

enland ? who live and seal

halebone,







32

DANISH AND FRENCH NORTH AMERICA-BRITISH NORTH AMERICA.

Q. What minerals are found on the west coast?

A. Coal and eopper.

Q. Name the place of meeting of the whale fishers.

A. Godhavn on Disco Island.

Q. Name the chief villages on the west coast.

A. Juhanshaab, the capital; Herruhut, the chief mission station; and Upernavik, the most northerly eivilized settlement on the globe.

Q. For what is Iceland noted?

A. For its volcances (of which Hecla is the chief one); its geysers, or hot springs; and its fisheries.

Q. Name the chief settlements in Iceland?

A. Rezkjavik, the capital, on the southwest coast; Skalwit, near Mount Heela; and Holar, on the north coast.

Q. What is the chief employment of the inhabitants ?

A. Rearing cattle, sheep, and horses, and fishing.

Q. Name some of the exports of Iceland.

A. Wool, Iceland moss, dried fish, salted mutton, eider-down, and sulphur.

Q. Point out on the map of Newfoundland (p. 47) and name the French islands.

A. Miquelon, Langley, and St. Pierre.

Q. What is the chief occupation of their inhabitants ?

A. Cod-fishing, and drying the fish for export.

LESSON 18.

British North America.

Q. Name and point out on the map of North America the boundaries of British North America.

A. Ou the north, the Arctic Ocean; east, Baffin Bay, Davis Strait. and the Atlantic Ocean; south, the United States; west, the Pacific Ocean and Alaska.

Q. What great bay lies north of Canada?

A. Hudson Bay, discovered by Henry Hudson' in 1607.

Q. What is the southern part of Hudson Bay called ? A. James Bay.

Q. What bay and strait lie still farther to the northeast?

A. Baffin Bay and Davis Strait.

Q. What great range of mountains lies near the Pacific coast ?

~~~~~~

A. The Rocky Mountains.

Q. What range between the Hudson Bay Rivers and the tributaries of the St. Lawrence?

A. The Laurentide Mountains, called in Labrador the Wotchish Mountains.

Q. What range lies south of the St. Lawrence ?

A. The Notre Dame Mountains, which, under the name of the Shickshock Mountains, extend to Gaspé Point.

Q. Point ont on the map of the Dominion (p. 30) and name the great rivers of British North America.

A. The St. Lawrence, the Saskatchewan and Nelson, the Mackenzie, and the Fraser.

Q. Point out and name the great lakes drained into the Arctic Ocean.

A. Athabasca, Great Slave, and Great Bear.

Q. Point out and name the great lakes drained into Hudson Bay

A. Manitoba, Winnepegosis, and Winnipeg.

Q. Point out and name the great lakes drained by the St. Lawrence.

Q. Point out and name the divisions of British North America.

✓ A. The provinces of Ontario, Quebec, New Brunswick, Nova Scotia, Prince Edward Island, Mauitoba, and British Columbia; and the North-West Territories, the District of Keewatin, the North-East Territory, Newfoundland, and Labrador.

Q. Point out on the map and name the capitals of the provinces, and of the North-West Territories and Newfoundland.

A. Gntario, Toronto; Quebec, Quebec; New Brunswick, Fredericton; Nova Scotia, Halifax; Prince Edward Island, Charlottetown; Manitoba, Winnipeg; British Colnubia, Victoria; North-West Territories, Battleford; and Newfoundland, St. John's.

Q. Point out and name the other large cities.

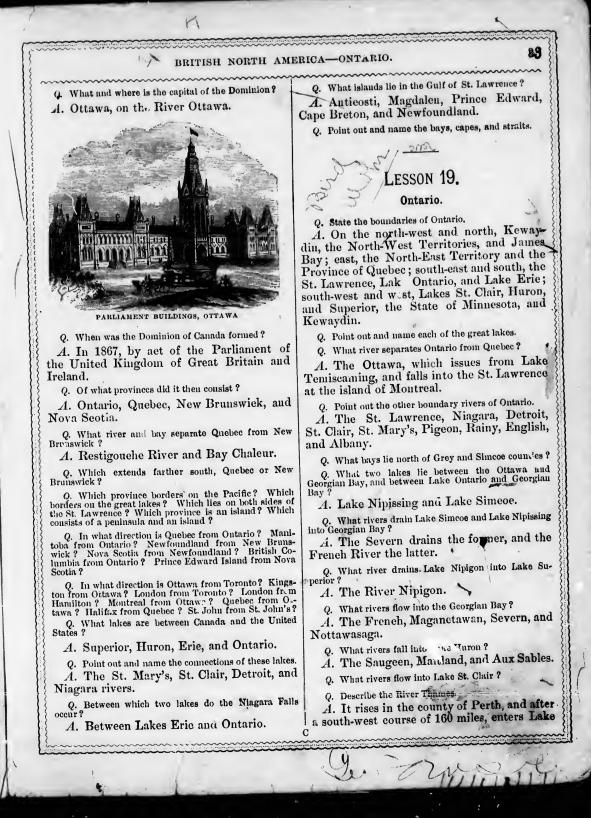
A. Montreal, St. John, Hamilton, Ottawa, Kingston, and London.

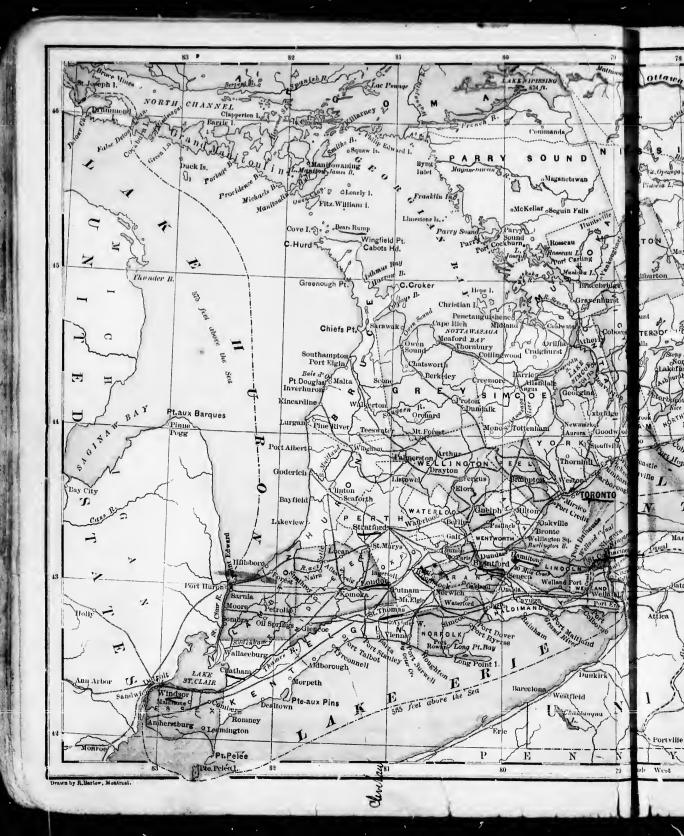
Q. How many of these provinces touch upon the coast?

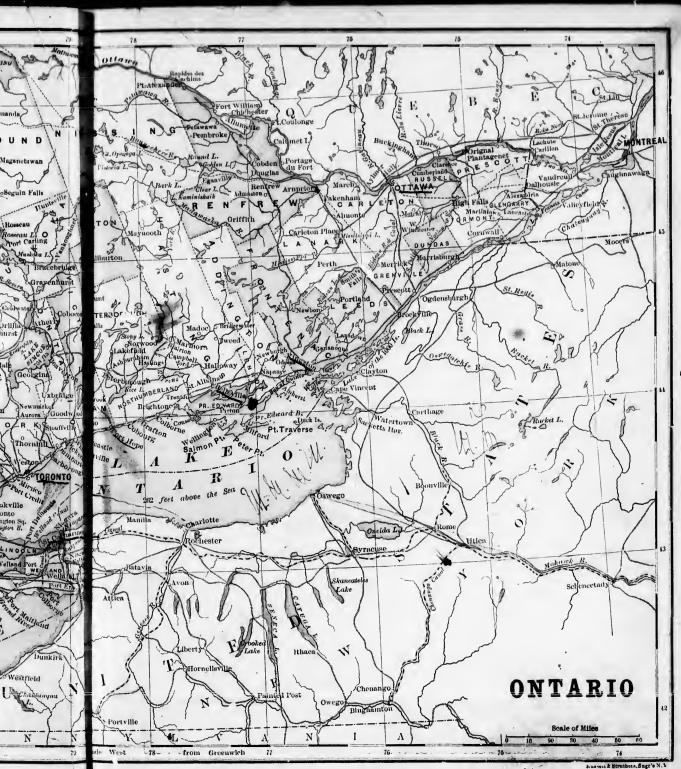
A. All of them but Manitoba.

Q. What do these divisions (excluding Newfoundland and Labrador) form?

A. The Dominion of Canada.







ONTARIO.

some Lesson's

St. Child On its banks are St. Mary's, London, and Chatham.

Q. Describe the Grand River.

**1.** It rises in the county of Grey, flows chrough Wellington, Waterloo, Brant, and Haldimand, and enters Lake Erie after a course of about 130 miles. It passes Elora, Galt, Paris, Brantford, Caledonia, and Dunnville.

Q. Show on the map the position of Niagara Falls

Q. Describe the Trent.

A. The Trent issues from Rice Lake, in Northumberland, and after a winding south and east course, falls into the Bay of Quinté, at Trenton.

Q. Point out the Madawaska River.

Q. What canal runs from Kingston to Ottawa?

A. The Ridean Canal. 🧆

Q. Where is the Welland Canal?

A. It extends across the Niagara peninsula, from Port Dalhousie to Port Colborne.

Q. Point out and name the capital of Ontario.

A. Toronto, noted for its university, fine public buildings, its bay and harbor, and as the centre of education for the province.

Q. Point out and name the other cities of Outarlo.

A. London, Gnelph, Brantford, St. Catharines, Hamilton, Belleville, Kingston, and Ottawa.

Q. Point out and name the chief towns on the map.

Q. For what is Ontarlo chiefly noted ?

 $\overline{\Lambda}$ . For its great lakes; its fertile soil; its lumber trade and agricultural products; its copper, iron, and other minerals; and its oil springs and salt wells.

Q. Point out on the map and name the varions counties in Ontario bordering on the River Ottawa,—on the River St. Lawrence,—on Lake Ontario,—on Lake St. Clair,—and on Lake Hnron.

Q. Point out and name the five conntles on Georgian Bay and Lake Huron, and their chief towns.

A. Simcoe, chief town Barrie; Grey, Owen Sound; Bruce, Walkerton; Huron, Goderich; Lambton, Sarniq.

Q. Point out and name the six countles on Lake Erie, and their chief towns.

A. Essex, Sandwich; Kent, Chatham;

Elgin, St. Thomas ; Norfolk, Simcoe; Haldimand, Cayuga; Welland, Welland.

Q. Point ont and name the twelve counties on Lake Ontario, and their chief towns.

A. Lincoln, St. Catharines; Wentworth, Hamilton; Halton, Milton; Peel, Brampton; York, Toronto; Ontario, Whitby; Durham, Port Hope; Northumberland, Cobourg; Prince Edward, Picton; Hastings, Belleville; Leimóx and Addington, Napanee; Frontenae, Kingston.

Q. Point out and name the five counties on the St. Lawrence, and their chief towns.

A. Leeds, Brockville; Grenville, Prescott; Dundas, Morrisburg; Stormont, Cornwall; Glengarry, Alexandria.

Q. Point out and name the five counties on the Ottawa, and their chief towns.

A. Prescott, L'Orignal; Russell, Russell; Carléton, Ottawa, Lanark, Perth; Renfrew, Pembroke.

Q. Point ont and name the nine interior counties, and their chief towns.

A. Middlesex, London; Oxford, Woodstock; Brant, Brantford; Perth, Stratford; Waterloo, Berlin; Wellington, Guelph; Nictoria, Lindsay; Peterborough, Peterborough; the provisional county of Haliburton, Minden. duffer \_ Oraugeville

Q. Point out the districts of Thunder Bay, Algome, Nipissing, Parry Sound, and Muskoka.

Q. Point out and name the chief towns in these districts.

A. Thunder Bay, Prince Arthur's Landing; Algoma, Sault Ste. Marie; Nipissing, Manager Parry Sound, Parry Sound; Muskoka, Bracebridge.

Q. What large Island lies in the northern part of Lake Haron ?

A. Grand Manitoulin Island; chief town Little Current.

Q. Point out and name the three principal lakes in the Muskoka District.

A. Muskoka, Rosseau, and Joseph, noted for their beautiful scenery, and as being attractive summer resorts.

Q. For what is Prince Arthur's Landing noteworthy?

A. As being the terminus of the projected Canadian Pacific Railway.

Course Lesson's

OUPREC

LESSON 20. Quebec.

al-

nko

th,

111-

y; Co-

gs,

1p-

St.

tt;

11;

Ot-

ll;

w,

and

 $d^{-}$ 

h;

ter-

ali-Q

ill

mø,

ICNO

nd-

ng, d;

ake

wn

the

ted

at-

1y ?

ted

Q. Point out the position and boundaries of Quebec.Q. Which is its largest river?

A. The St. Lawrence, which flows northeast into the gulf of the same name.

Q. What province lies to the south-east?

Q. What states lie to the south and south-east?

Q. What province lies to the south-west?

Q. What lake lles north-west of the Ottawa?

Q. What lake does the Saguenny flow through ? Q. What counties lie south of the St. Lawrence ?

Q. What countles he solution the St. Lawrence Q. What countles he north-east of Quebec ?

. What counties lie between Quebee and the Ottawa?

2. What counties lie south-east of Quebec ?"

Q. What counties lie south of the St. Lawrence?

2. What countles lie north of the Ottawa?

Q. Name the principal rivers north of the St. Law-

A. The Saguenay, St. Maurice, and Ottawa. Q. Name the principal rivers south of the St. Lawgace.

A. The Richelieu, St. Francis, and Chaudière.

Q. For what is Quebec noted?

4. For its shipping, shipbuilding, lumbering, fisherics, iron and copper mines, and its beautiful scenery.

Q. What peninsula lies to the north-east?

A. Gaspé; lying between the Gulf of St. Lawrence and the Bay Chalenr.

Q. Point out and name the nine counties on the Ottawa, and their chief towns.

A. Pontiac, Bryson; Ottawa, Hall; Argenteuil, Lachute; Two Mountains, Ste. Scholastique; Vandreuil, Vaudreuil; Soulanges, Coteau Landing; Jacques Cartier, Point Claire; Hochelaga, Longue Pointe; Laval, Ste. Rose.

Q. Point out and name the fourteen counties north of the St. Lawrence, and their chief towns.

A. Terrebonne, St. Jérome; L'Assom ption, L'Assomption: Montcalm, St.

THE VICTORIA TUBULAR RAILWAY BRIDGE, FROM ST. LAMBERT

Julienne; Joliette, Joliette; Berthier, Frankling, Maskinongé, Rividre du Laup, St. Maurice, Three Rivers; Champlain, Laur can; Portneuf, Cop Santé; Quebec, Para bourg; Montmorency, Chatedu Piccher; Charlevoix, St. Paul's Bay; Chicoutimi, Chicoutimi; Saguenay, Tadousac.

Q. Point out and name the twenty-six counties south of the St. Lawrence, and their chief towns.

A. Huntingdon, Huntingdon; Beauharnois, Beauharnois; Chateauguay, Ste. Martine; Laprairie, Laprairie; Napierville, Napierville; St. Johns, St. Johns; Chambly, Longueuil; Verchères, Verchères; Richelieu, Sorel; Yamaska, St. François; St. Hyacinthe, St. Hyacinthe; Bagot, St. Hugues; Rouville, Ste. Marie; Herville, Ste. Athanase; Nicolet, Bécanéour; Lotbinière, Lótbinière; Lévis, Pointe Lévis; Dorchester, Ste. Hénédine; Bellechine, St. Michel; Montmagny, St. Thomas; L'Islet, St. Jean Port Joli; Kamouraska, Kamouraska; Témiscouata, Isle Verte; Rimouski, Rimouski; Bonaventure, New Carlisle; Gaspé, Percé.

Q. Point out and name the Eastern Townships (or counties) south of the St. Lawrence, and their chief towns.

A. Arthabasca, St. Christophe; Mégantic, Leeds Village; Beance, St. François; Drummond, Drummondville; Richmond, Richmond; Wolfe, Dudswell; Shefford, Waterloo; Sherbrooke, Sherbrooke; Compton, Cookshire; Missisquoi, Frelighsburg; Brome, Knowlton; Stanstead, Stanstead.

Q. Point out and name the capital.

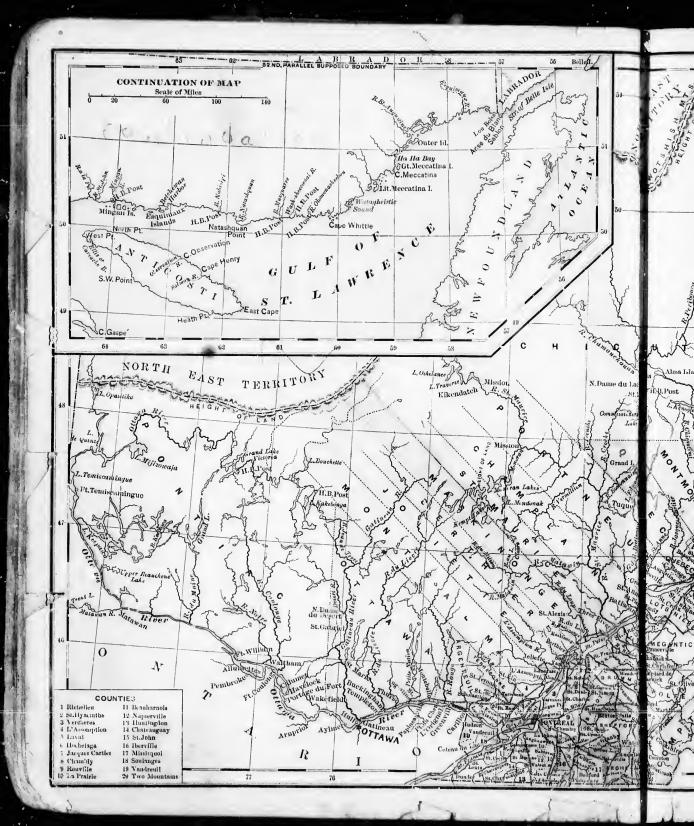
A. Quebec, noted for its citadel, which is the strongest fortress in America.

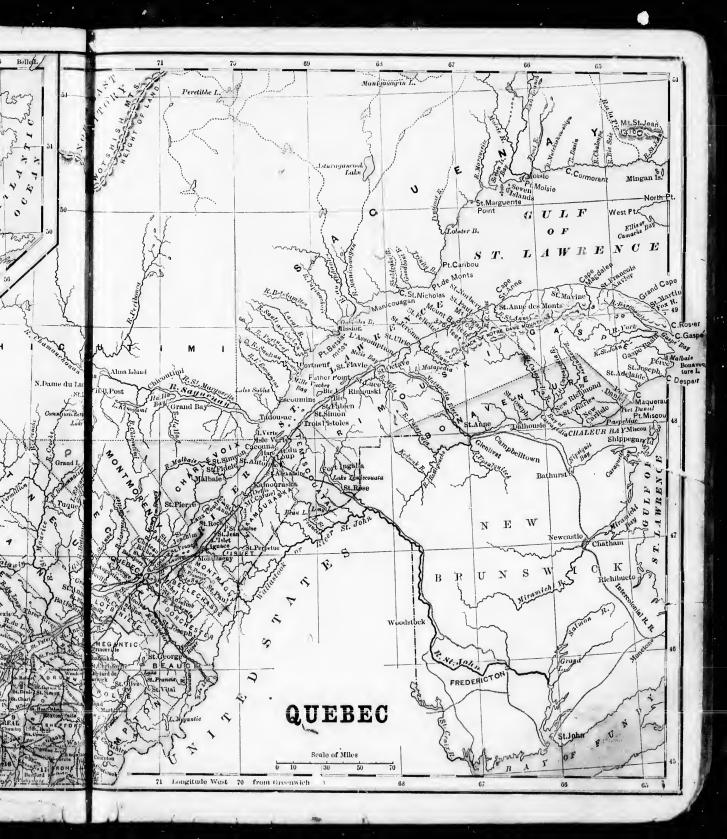
Q. Point out and name the other cities.

A. Montreal, Three Rivers, St. Hyacinthe, and Hull.

Q. What colebrated railway Tubular bridgo crosses the St. Lawrence at Montreal?

A: TheVictoria Tubular Bridge, which is shaped like a tunnel, and is nearly offe mile and a half long





#### QUEBEC-NEW BRUNSWICK.

Q. Name the chief town in the Eastern Townships.

A. Sherbrooke, on the rivers St. Francis and Magog.

Q. What railway connects Quebec and Montreal with Portland in the State of Maine?

A. The Grand Trunk Railway, which extends to Lake Huron in Ontario.

Q. Which are the principal islands in the St. Lawrence ?

A. Moutreal and Isle Jésus, at Montreal; Orleans, at Quebec; Anticosti and the Magdalen Islands in the Gulf.

## Lesson 21.

#### New Brunswick.

Q. Point out the boundaries of New Brunswick.

A. On the nor<sup>th</sup> Quebec, and the Bay Chaleur; east, A. Gulf of St. Lawrence, Northumberland Strait, and Nova Scott south, the Bay of Fundy; west, the Station Maine, and Quebec.

Q What large bay separates New Braswick from Q ... Dec?

4. The Bay Chaleur, at the north.

Q. Point out and name its other bays and harbors.

Q. Point out and name the principal islands.

Q. How many counties are there in New Brunswick?

A. Fifteen.

Q. Point out and name the two counties on the Bay Chaleur, and their chief towns.

A. Restigouche, Dalhousie; Gloucester, Bathurst.

Q. Point out and name the three counties on the Gulf of St. Lawrence, and their chief towns.

A. Northumberland, Newcastle; Kent, Richibucto; Westmoreland, Dorchester.

Q. Point out and name the three conuties on the Bay of Fundy, and their chief towns.

A. Albert, Hopewell; St. John, St. John; Charlotte, St. Andrews.

Q. Point out and name the four counties in the interior, and their chief towns.

A. King's, Hampton; Queen's, Gagetown; Sunbury, Oromocto; York, Fredericton. Q. Point out and name the three conuties in the west, and their chief towns.

A. Carleton, Woodstock; Victoria, Grand Falls; Madawaska, Little Falls.

Q. For what is New Brunswick chiefly noted ?

A. For its many rivers, and its important lumbering, shipbuilding, fishing, and mining industries.

Q. Point out and name its principal lakes.

A. Grand Lake, in Queen's County, and Grand Lake, on the Maine boundary.

Q. What isthmus connects New Brnuswick with Nova Scotia ?

A. The Isthmus of Chignecto, 14 miles wide.

Q. Which are its largest rivers?

A. The Restigouche, which falls into the Bay Chaleur; Miramichi, which falls into Miramichi Bay; and the St. John, which falls into the Bay of Fundy.



GRAND FALLS ON THE ST. JOHN RIVER, NEW BRUNSWICK.

Q. Point out and name the capital.

A. Fredericton, 84 miles up the St. John.

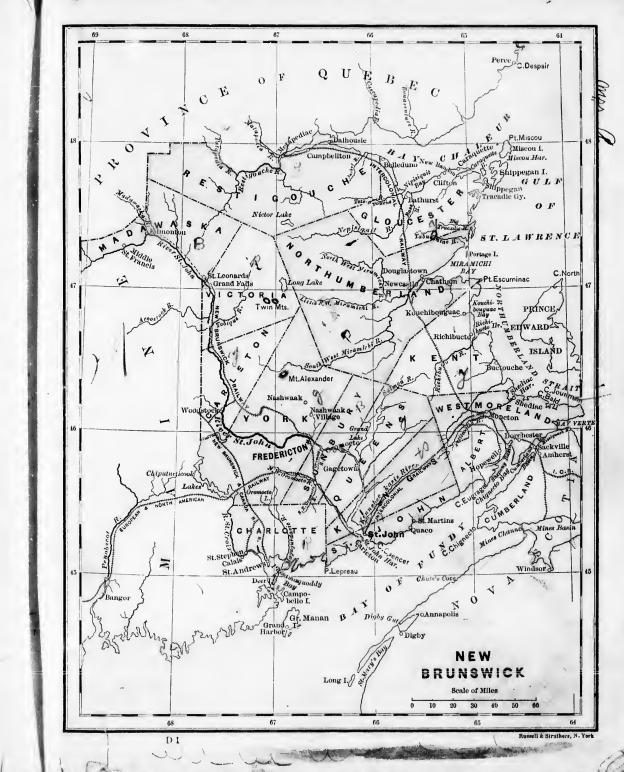
Q. Point out and name the chief seaport.

A. St. John, at the month of the St. John river.

Q. Point out and name three shipbnilding towns.

- .1. Chatham, Newcastle, and Moneton.
- Q Point ont and name two fishing towns.
- A. Richibueto and Shediac.

40



1

κ.

n

24

Ø

#### NOVA SCOTIA AND CAPE BRETON ISLAND.

## Lesson 22.

#### Nova Scotia and Cape Breton Island.

Q. Point out the position and boundaries of the Province of Nova Scotia and Cape Breton Island.

Q. By whom and when was Nova Scotia discovered ?

A. By Cabot, in [1497]

Q. What islands lie to the north and to the northeast of Nova Scotia?

A. Prince Edward and Cape Breton.

Q. To what province is Nova Scotia connected by an isthmus ?

A. To New Branswick, at the north-weet, by the Isthmas of Chignecto.



APPEARANCE OF NOVA SCOTIA, ETC., FROM A BALLOON.

Q. What bay separates Nova Scotia from New Branswick ?

A. The Bay of Fundy, 145 miles long, and 45 miles wide.

Q. What is peculiar about the Bay of Fundy?

A. Its great tides, which sometimes rise 60 feet high.

Q. Point ont and name the principal capes, work

Q. Point out and name the principal bays and harbors.

Q. For what are Nova Scotia and Cape Breton noted ?

A. For their coal, iron, gold, and other minerals; for their fisheries; and for their extensive coasts and good harbors.

Q. What separates Cape Breton from Nova Scotia?

A. The Gut, or Strait, of Canso.

Q. By what is Cape Breton nearly divided in two?

A. By an arm of the sea, called Bras d'Or.

Q. Point out and name the principal islands.

 $Q_{\rm c}$  . Point out and name the principal lakes, rivers, and monntains.

Q. How many counties are there in the province?

A. Eighteen, namely, fourteen in Nova Scotia, and four in Cape Breton.

Q. Point out and name the six counties in Nova Scotia on the Atlantic coast, and their chief towns.

A. Guysborough, Guysborough; Halifax, Halifax; Lunenburg, Lunenburg; Queen's, Liverpool; Shelburne, Shelburne; Yarmouth, Yarmouth.

Q. Point out and name the four counties on the Bay of Fundy, and their chief towns.

A. Digby, Digby; Annapolis, Annapolis; King's, Kentville; Hants, Windsor.

Q. Point out and name the four counties on Northumberland Strait, and their chief towns.

A. Cumberland, Amherst; Colchester, Truro; Picton, Pictou; Antigonish, Antigonish.

Q. Point out and name the four connties in Cape Breton, and their chief towns.

A. Inverness, Port Hood; Victoria, Baddeck; Cape Breton, Sydney; Richmond, Arichat.

Q. Point out and name the capital and principal towns of Nova Scotia.

A. Halifax, the capital, in Halifax County; Pictou, at the north; Truro, at the head of Cobequid Bay; Windsor, in Hants County; Yarmouth, in Yarmouth County; Liverpool, in Qneen's County; and Lunenburg, in Lunenburg County.

Q. What group of islands lies north-west of Cape Breton Island ?

A. The Magdalen Islands, which belong to a Quebec.

Q. Point out and name the islands which lie to the north-east and to the south of Cape Brcton Island, and at the entrance of Bras d'Or.

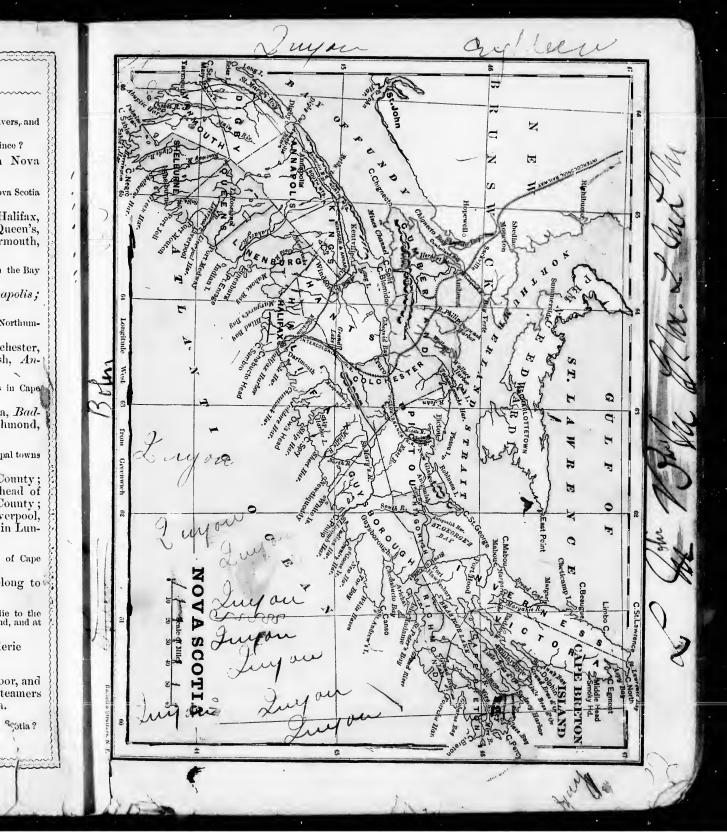
A. St. Paul's, Arichat, and Boularderie

Q. For what is Halifax noted ?

A. For its fortifications, its fine harbor, and as being the winter port of the steamers running between England and Canada.

Q. Where is the principal coal raine in Nov. Septia? A. At Pictou.

42



PRINCE EDWARD ISLAND-NEWFOUNDLAND AND LABRADOR.

## LESSON 23.

#### Prince Edward Island.

Q. Point ont (on the map of Nova Scotia) the position and boundaries of Prince Edward Island.

Q. What countries lie to the east, sonth, and west of it?

A. Cape Breton Island, Nova Scotia, and New Brunswick.

Q. Point out and name its principal bays and capes.

Q. Point out and name its county divisions and their chief towns,

A. King's, Georgetown; Queen's, Charlottetown; Prince, Summerside.

Q. For what is the island chiefly noted ?

A. Its fertility and its healthy elimate.

Q. Point ont and name the strait at the south.

Q. Point out and name its capital.

A. Charlottetown, near Hillsbrough Bay.

Q. What are the chief employments of the inhabitants?

A. Agriculture, fishing, and pipbuilding.

Q. When was Prince Edward Island admitted into the Dominion ?

.A. In the year 1873.

## LESSON 24.

#### Newfoundland and mbrador.

Q. Point out on the map the postion and boundaries of Newfoundland.

Q. What countries lie to the north-west, west, and south-west of the island?

.4. Labrador and Canada.

Q. Point out on the map, and name its chief bays.

A. White, Notre Dame, Bonavista, Trinity, Conception, St. Mary, Placentia, Fortnue, and St. George's.

Q. Point out and name its chief eapes.

A. Bauld, Freels, Race, Ray, Bonavista, Fogo, St. Francis.

Q. Point ont and name its chief ponds or lakes.

A. Grand Pond, Red Indian or Bathurst Lake, and Gander or Bourke Lambert Lake.

Q. Name its chief rivers.

A. River of Exploits (150 miles long), the Humber, the Gander, and the Great Cod Roy. Q. Point out and name its ten district divisions.

A. Burgeo and Lapoile, Fogo, Fortune Bay, Burin, Bonavista, Trinity Bay, Placentia and St. Mary, Conception, St. Johns, and Ferryland.

Q. For what is Newfoundland famous ?

A. For its valuable coast fisheries, and for being the first settled British American Colony.

Q. For what is Newfoundland noted ?

A. The fogs on the coast, and the great banks or shoals at the south and east of the island.

Q. What produces the fogs?

A. The meeting of the cold Arctic current with the warm Gulf stream.

Q. What is the size of the Great Bank?

A. The Great Bank, the most important fishing ground in the world, is 600 miles long, and 200 miles wide.



APPEARANCE OF NEWFOUNDLAND FROM A BALLOON,

Q. For what is Trinity Bay noted?

A. As the landing point of the first Atlantic Telegraph Cable. (Valentia Bay, in Ireland, is the starting point.)

Q. Point out the course of the Telegraph between St. John's and Nova Scotia, by way of Cape Ray.

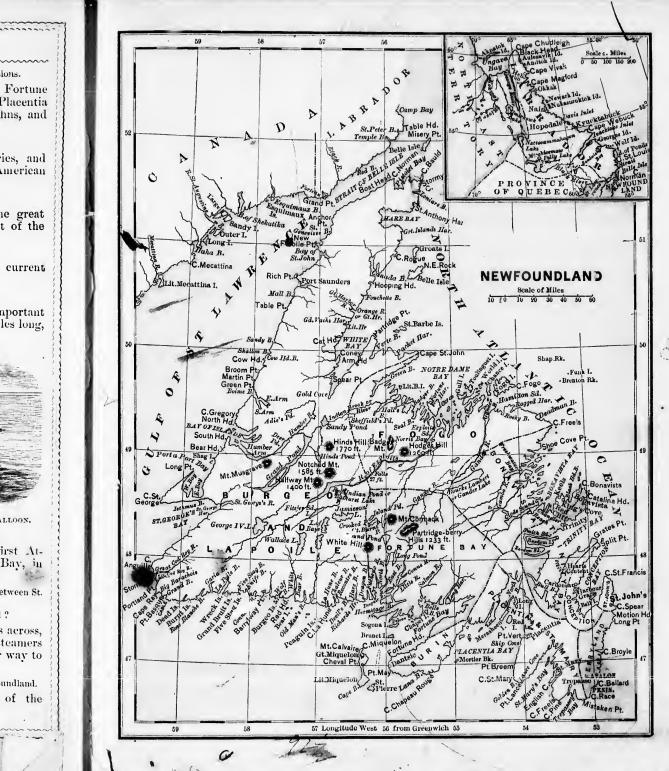
Q. What strait lies at the north of the island ?

A. The Strait of Belle Isle, 12 miles across, —through which the Canadian mail steamers pass, in the summer season, on their way to and from Enrope.

Q. Point out and name the capital of Newfoundland.

A. St. Joha's, at the sonth-east of the Island, in the peninsnla of Avalon.

-14



48BRITISH COLUMBIA-NORTH-WEST TERRITORIES-KEWAYDIN, ETC. Q. For what is British Columbia chiefly noted ? south, Quebec; and west, Ontario and Hu'-A. For its rich gold-fields. son Bay. Q. What are the chief occupations of the inhabitants? Q. What were these immense territories formerly called ? A. Mining, agriculture, rearing cattle, and A. The Hudson Bay Territory, after Henry fishing. Hudson, an Englishman, who discovered Q. Point out and name the capital of British Columbia. Hudson Bay in 1607. A. Victoria, at the south end of Vancouver Q. When did these territories come into possession of Island. Three miles from it is the harbor of the Dominion of Canada? Esquinalt.

Q. Point out and name the chief town on the mainland.

A. New Westminster, near the month of the Fraser River.

Q. Point out the principal straits, gulfs, and capes.

Q. Point out to unap the position and boundaries of Vancouver Island.

Q. By what is it separated from the mainland ?

A. By Queen Charlotte Sound and Juan de Fuea Strait.

Q. For what is it chiefly noted ?

A. As being the largest island on the Pacific coast, and for its fisheries, coal, and furs.

Q. What place is noted for its coal-fields ?

A. Nanaimo.

## LESSON 27.

#### North-West Territories, Kewaydin, and North-East Territory.

Q. Point out and name the boundaries of the North-West Territories.

A. North, the Arctic Ocean; east, Kewaydin and Manitoba; south, the United States; west, British Columbia and Alaska.

Q. Point out and name the boundaries of Kewaydin.

A. North, the Arctic Ocean; east, Hudson Bay, and a meridian line running about 91° 10' W.; south, Ontario and the United States; west, Manitoba and the North-West Territories.

Q. Point out and name the boundaries of the North-East Territory.

A. North, Hudson Strait; east, Labrador;

A. In 1870 they were transferred from the Hudson Bay Company to Canada.

Q. How many forts have the Company for trading purposes ?

A. About 100, of which Fort York, at the mouth of the Nelson, is the chief.

Q. Point out and name the principal rivers that fall into the Arctic Ocean.

A. The Dackenzie and its branches, the Du Liards, the Peace, and the Athabasea; the Coppermine; and the Back or Great Fish River.

Q. Point  $\gamma\gamma\gamma$  and name the rivers flowing into Lake Winnipeg.

A. The Saskatchewan and Red River.

 $Q_{\rm c}$  Point out and name the rivers flowing into Hudson Bay.

A. Chnrchill, Nelson, and Severn.

Q. Point out and name those flowing into James Bay.

A. Albany, Moose, Rupert, East Main, and Great Whale.

 $Q_{\rm c}$  Point out and name the great lakes in the basin of the Mackenzie river.

A. Athabasca, Great Slave, and Great Bear.

Q. Point out the principal lakes in the Hudson Bay Basin.

A. Wollaston, Deer, Winnepegosis, Man toba, and Winnipeg.

Q. Point out a lake on the United States boundary.

A. Lake of the Woods.

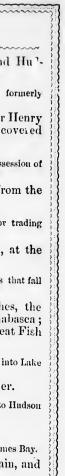
Q. Point out two lakes drained into James Bay.

A. The Abbitibbe and the Mistassini.

Q. For what are the basins of the Saskatchewan, Athabasea, and Pence Rivers noted ?

A. For their fertile soil and rich coal-fields.





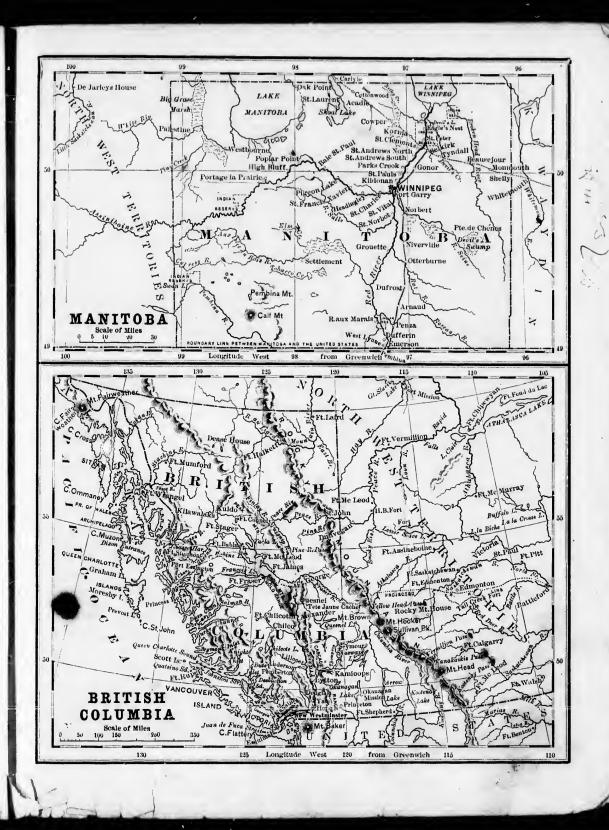


dson Bay

ındary.

ay. 11. 1tchewan, 11-fields.

 $\sim$ 



GOVERNMENT OF CANADA—UNITED STATES OF AMERICA.

## Lesson 28.

#### The Government of Canada.

Q. What is the Dominion of Canada politically ?

A. A colony of the United Kingdom of Great Britain and Ireland, and an integral portion of the British Empire. It is a Dominion consisting of a number of Provinces united together as a Federation, under a constitution set forth in a law passed by the Parliament of the United Kingdom, in the year 1867, and known as "The Act of Confederation."

Q. What is a Federation?

A. A number of states or provinces united together under one government, but where the states or provinces have certain specified powers of self-government.

Q. How is Canada governed federally?

A. Nominally and in theory by the Queen, through her representative, the Governor General; but really, in purely colonial matters, by the people of the Dominion, through representatives chosen by them to form the House of Commons, which is the dominant power in the Parliament of Canada.

Q. What constitutes the Parliament of Canada?

A. The King or Queen of the United Kingdom, represented by the Governor General; the Senate; and the House of Commons.

Q. How are the varions provinces, which in part make up Canada, governed ?

A. Nominally and in theory by the Queen, through her representatives, the Lieutenant Governors; but really, in all matters of local provincial concern entrusted to them by the constitution, by Provincial Legislative bodies elected by the people in each Province.

Q. How are the various provinces divided ?

A. Into counties and townships, each having its own local municipal government.

Q. How are the cities and towns governed?

A. Cities, by a mayor and eity council; towns, by a reeve and town council.

- Q. Who is the present Governor General of Canada?
- A. His Excellency the Marquis of Lorne.

## Lesson 29.

#### The United States of America.

TI

En

co

B

pe

no

lis

ec

wi

Yc

St

Q. Point on the map and name the boundaries of the United States of America.

A. Omitting Alaska, the United States are bounded on the north by British America; east by the Atlantic Ocean; south by the Gulf of Mexico and Mexico; west by the Paeific Ocean.

Q. Point out the great mountain systems which cross the United States.

A. The Alleghany and the Rocky Mountain systems.

Q. Point out the three regions into which these monntain systems divide the country.

A. The Atlantic slope, the Pacific slope, and the Mississippi valley.

Q. Point ont the principal rivers in the United States.

A. The Mississippi, with its tributaries, the Ohio, Missouri, and Arkansas; the Rio Grande del Norte; the Colorado; and the Columbia.

Q. Point ont and name the principal bays and gulfs.

Q. Point ont and name the principal capes.

Q. How many states and territories are there in the United States?

A. Thirty-eight states, ten territories, and one federal district.

Q. How are these states divided ?

A. Into six large groups, named according to their position.

Q. What are the names of these groups?

A. 1. The North Atlantic States; 2. The Middle Atlantic States; 3. The South Atlantic States; 4. The Gulf States; 5. The Central States; 6. The Pacific States.

Q. What would you call the United States politically?

A. A Federal Republic.

Q. Name and point ont the capital of the Unit States.

A. Washington, on the Potomae, in the District of Columbia.

Q. Name and point out the commercial capital.

A. New York.

Q. Where is Alaska, and to what power did it formerly belong?

A. It lies at the extreme north-west of North America. It formerly belonged to Russia.

50

-----

NORTH, ATLANTIC OR NEW ENGLAND STATES-MIDDLE ATLANTIC STATES. 51Q. What states does the Connecticut River separate, LESSON 30. and what states does it cross? A. It separates New Hampshire from Ver-The North Atlantic or New, England States. mont, and crosses Massachusetts and Con-Q. Point out and name the six North Atlantic or New England States, and their capitals. neeticut. A. Maine, Augusta; New Hampshire, Concord; Vermont, Montpelier; Massachusetts, Boston ; Rhode Island, Providence and New-The Middle Atlantic States. port ; Connecticut, Hartford. Q. For what are the New England States chiefly noted? Q. Point ont and name the seven Middle Atlantic States, and their capitals. A: New York, Albany; Pennsylvania, Har-risburg; New Jersey, Trenton; Delaware, A. For their early settlement by the English, and for their extensive manufactures, Dover ; Maryland, Annapolis ; Virginia, eommerce, and fisherics. Richmond ; West Virginia, Wheeling. 2. What state lies between Quebec and New Brunswick? maine marsachelles Q. State the position of the Middle Atlantic States. Q. What three states border on the State of New York ? A. They extend from Lake Champlain to Lake Erie, and from the Atlantic to the Ohio. pennsylvania. Vernout-Q. What two states border on the Canadian Lakes ?N 9 Q. What state hes between Maine and Vermont? Q. What two states fo south of Massachusetts ? Q. What two states lie south of New York ? mus? Q. What states lie sonth-west of New Jersey? • A. Connectieut and Rhode Island. tola Q. What large island lies east of New Jersey? Q. What mountains run through the New England Q. What mountains extend through the Middle At-States ? Q. Name the principal rivers. A. The Alleghanies, which run southward. A. Hudson, Delaware, Susquehanna, Chesa-Q. What are these mountains called in Vermont and peake, Potomae, and James. in New Hampshire? . Point out and name the capes and bays on the coast ? C. ud. may . Cours. Hallers . Le A. In Vermont they are called the Green aar Mountains; and in New Hampshire, the Q. What bay separates Delaware from New Jersey ?
 Q. What river separates Maryland from Virginia ? White Mountains. Q. What river separates Maine from New Hampshire? A. The Potomac, which rises in the Alle-Q. What lake forms part of the western boundary of Vermont? ghany Mountains. Q. What river separates Pennsylvania from New Jersey ? Q. Which is the chief railway centre in the New England States ? A. The Delaware. . The deland Boston, the chief business eity of New nd, on Massachusetts Bay. Q. What river flows through New York ? 2: In what direction is Maine from New Brunswick? Rhode Island from Connecticut? New Hampshire from Vermont? Connecticut from Massachusetts? A. The Hudson, celebrated for its seenery. Q. Which is the chief railway centre in the Middle Q. What sound is between Connecticut and Long Island? Atlantic States ? A. New York, on Manhattan Island, the commercial capital of the United States. Q. For what are the Middle Atlantic States chiefly noted ? A. Long Island Sound. Q. What river connects Lake Champlain and the St. Lawrence? A. New York for its commerce, Pennsylvania for its eoal, New Jersey for its frnit, A. The Richelieu. Delaware for its peaches, Maryland and the Q. Name the New England States bounded on the north by Qu bec. Virginias for their eotton, tobacco, and rice.

oundarles of

states are

America ;

h by the

st by the

which cross

cy Moun-

liese monn-

fic slope,

ited States.

taries, the

io Grande

Columbia.

there in the

ories, and

according

s; 2. The

th Atlan-The Cen-

politically?

c, in the

did it for-

n-west of

onged to

the L

pital.

and gulfs.



A. Missonri, Iowa, and Mebraska, and the Territorios of Dakota and Montana.

Q. What states are crossed by the Arkans, 3?

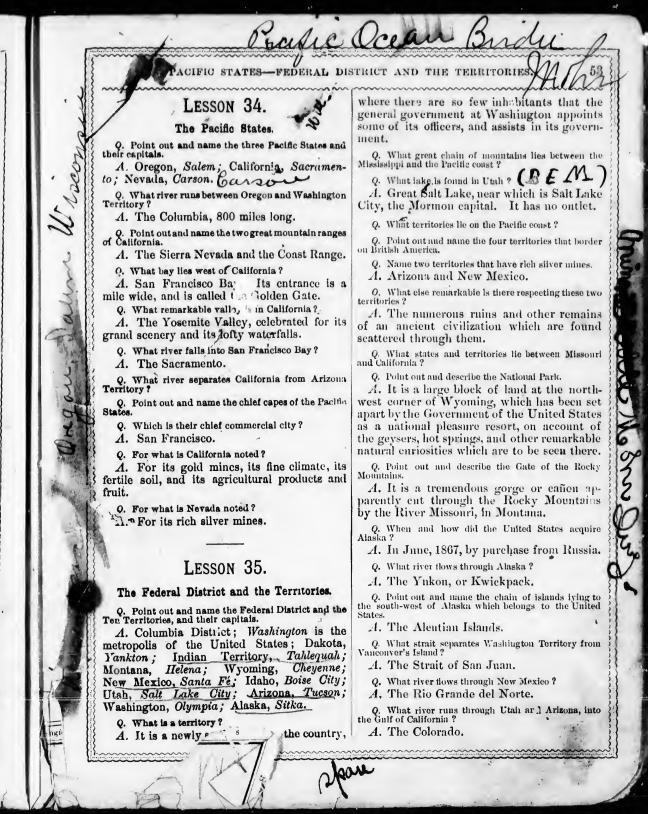
A. Arkansas, Kansas, and Colore

A. For their cot-

ton, tobacco, and

rice.

TOBACCO PLANT IN FLOWER



statos east

S. WITH A. AIN MAG-WIFTED.

o and the

ik of the

nd Ten-

tates west

Moines ; Rock ; · Colo-

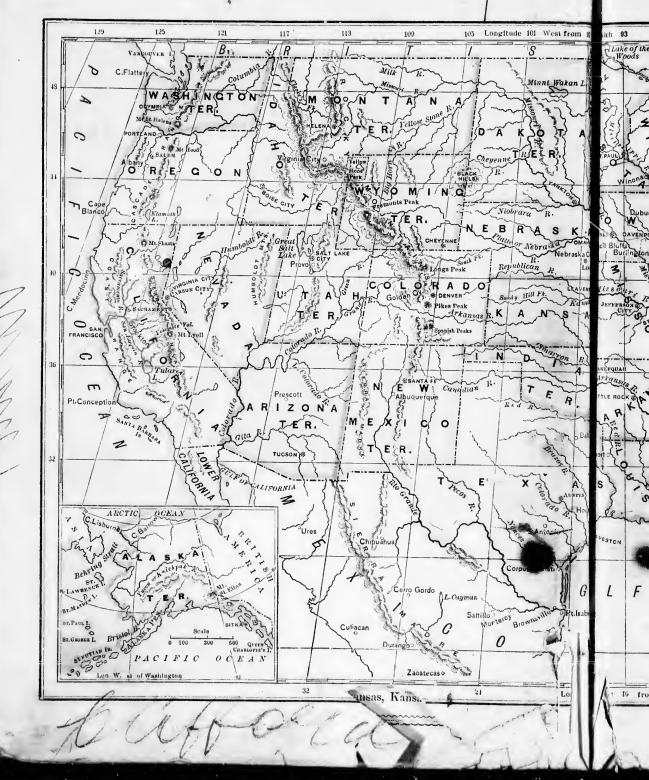
nd min-

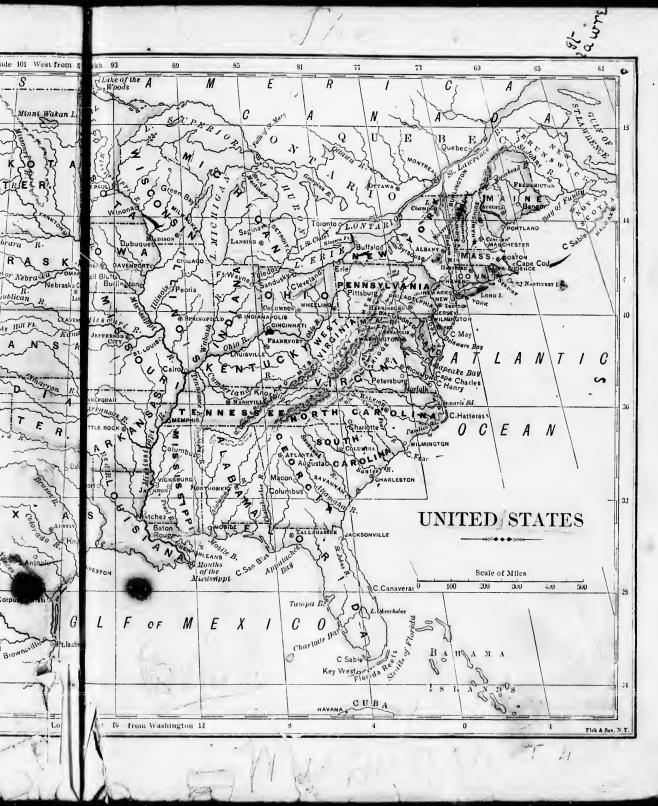


River. the Mis-

md the

the Mis-





.....

REPUBLIC OF MEXICO—CENTRAL AMERICA.

## Lesson 36.

#### The Republic of Mexico.

(See Map of North America, page 29.)

Q. Point out and name the boundaries of Mexico.

A. Mexico is bounded on the north and north-east by the United States; on the east by the Gulf of Mexico and the Caribbean Sea; on the sonth by Central America and the Pacific; and on the west by the Pacific.

Q. Point out the direction of the great monntain range.

Q. What noted volcano is in Mexico ?

A. Popocatepetl (Smoke Mountain), 17,773 feet, the highest mountain but one in North America.

Q. Into what three regions is Mexico divided physically ?

A. The Tierras Calientes, or Hot Regions; the Tierras Templadas, or Warm Regions; and the Tierras Frias, or Cool Regions.

Q. What is the table land of Mexico also called ?

A. The Plateau of Anahuac.

Q. Name the longest lake in Mexico.

A. Chapala, 50 miles long.

Q. Point out and name the two peninsulas of Maxico.

A. Lower California, and Yucatan.

Q. Point out and name the chief town in Yucatan.

A. Merida, near the north-west corner of the peainsnla.

Q. Point out and name the chief rivers at the north.

Q. Point out and name the gulfs and capes.

Q. Point ont and state the position of the capital.

A. Mexico, near Lake Tezcuco.

Q. How many departments are included in Mexico ?

A. Twenty-nine: namely, twenty-seven States, the Territory of Lower California, and the Federal District, which includes the capital.

Q. Name the chief seaports of Mexico on the Gulf of Mexico.

A. Vera Cruz and Tampico.

Q. Name the chief seaports of Mexico on the Pacific.

A. Acapulco and Mazatlan.

Q. Name the chief vegetable productions of Mexico.

A. The banana, pine-apple, orange, and vanilla.

Q. What isthmus is in the southern part of Mexico?

A. Tehnantepec.

Q. Name some of the exports of Mexico.

A. Metals, of which silver is the chief, dyestuffs, cattle, hides, and medicinal herbs.

Q. For what is Mexico chiefly noted ?

A. For its ancient civilization, of which numerous remarkable remains are still in existence, especially in the southern portion and in Yucatan, its volcanoes, and its silver mines.

## Lesson 37.

#### **Central America**

Q. Point out the position of Central America.

Q. What great mountain range extends through it ?

A. The Andes.

Q. What countries, with their capitals, are included in Central America?

A. The republics of: 1. Guatemala, New Guatemala; 2. San Salvador, San Salvador; 3. Honduras, Comayagua; 4. Nicaragua, Managua; 5. Costa Rica, San José; and 6. The British Colony of Belize, or British Honduras, Belize.

Q. Where are the bays of Honduras and Fonseca?

Q. Name the largest lakes in Central America.

A. Lake Nicaragna and Lake Managna.

Q. What river separates Hond \_\_\_\_\_ from Nicaragua?

A. The Segovia.

Q. What river drains Lake Nicaragua?

A. The San Juan.

Q. Where is the Mosquito Coast?

A. It extends from Cape Gracias a Dios to the River San Juan.

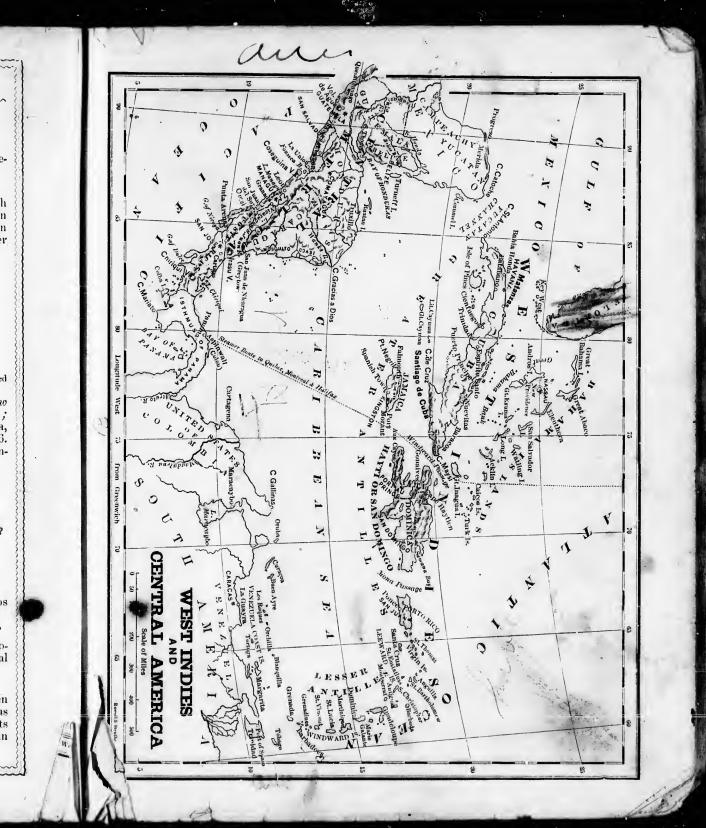
Q. What are the chief products of Central America?

A. Indigo, cotton, sugar, cocoa, coffee, tobacco, mahogany, dye-woods, and tropical fruits.

Q. For what is Central America noted?

A. For being the connecting link between North and South America, for its numerous volcanoes and terrific earthquakes, and for its numerons ruins and other remains of an ancient civilization.

56



 $\mathbf{58}$ WEST INDIES AND BERMUDAS BRITISH WEST INDIES LESSON 38. Q. Where are the Veneznelan Coast Islands ? A. West of Trinidad, along the northern The West Indies and the Bermudas. coast of South America. Q. Of what do the West Indies consist? Q. Name the chief products of the West Indies. A. Sugar, rum, coffee, allspice, cotton, A. They consist of nearoranges, and tobacco. ly 1000 islands, extending from Florida to the mouths Q. What European States have possessions in the West Indies? of the Orinoco, and thence A. Britain, Spain, France, Holland and to the Gnlf of Venezuela. Denmark. "Q. What waters do they enclose? Q. What and where are the Bermudas? A. The Caribbean Sea, A. They are a group of nearly 400 small and part of the Gulf of Mexico. miles east of South Carolina. Q. How are the West Indies divided ? Q. Name the capital of the Bermudas. A. Hamilton, on Long Island. A. Into fonr groups, viz. : Q. For what are the Bermudas chiefly noted ? the Bahamas, Great Antilles, Lesser Antilles, and A. For their isolation, coral reefs, fine cli-Venezuemate, and fruits. lan Coast Q. What are the chief exports ? Islands. A. Arrow-root, potatoes, and onions. Q. What do the Bahamas include ? A. About LESSON 39. 500 islands south - east of Florida. The British West Indies. Q. Name Greater Q. Name the five governments into which the British West Indies are formed, and their capitals. the Antilles. A. 1. The Bahamas, off Florida; capital A. Cuba, Nassau, on New Providence Island. 2. Ja-SUGAR CANE. Jamaica, maica, lying south of Cuba ; capital Spanish Hayti or San Domingo, and Porto Rico. Town. 3. The Leeward Islands; capital St. Q. What islands compose the Lesser Antilles? John, on Antigua. 4. The Windward Is-A. All the Islands from Porto Rico to lands; capital Bridgetown, on Barbadoes Trinidad, including the latter. 🚽 Island. 5. Trinidad, lying off the coast of Q. Point out and name the divisions of the Lesser South America; capital Port of Spain. Antilles. A. The Leeward or North Caribbee, and Q. Name the principal of the Bahama Islands. ØA. Great Bahama, Great Abaco, Andros, the Windward or South Caribbee Islands Great Inagua, and New Providence. Q. What do the Leeward Islands comprise ? .A. All the islands from the Virgin Isles to Q. For what are the Bahama Islands chiefly noted ? Dominica.

Q. What do the Windward Islands comprise?

A. All the islands from Martinique to Trinidad.

Q. What parallel of latitude divides the Leeward from the Windward Islands ?

A. The 15th parallel of North latitude,

to

**a**1)

Cl

aı

Is

coral islands, belonging to Britain, about 600

A. For their great number, and for one of them (Watling's Islant) having been the land first reached by Columbus when he discovered the New World.

Q. Which are the two largest of the British West India Islands ?

A. Jamaica and Trinidade.

Q. Describe Jamaica. Q. Name the French West India Islands. A. Jamaica is 150 miles long and 50 wide. A. Martinique, Guadeloupe, Marie Galante. northern The Blue Mountains traverse its entire length. Désirade, St. Bartholomew, and) the north part of St. Martin." Q. Name the capital and the chief town of Jamaica. Q. Name the principal capitals. A. Spanish Town is the capital; but Kingscotton, A. Fort Royal is the capital of Martinique ; ton is the chief place of trade. Basse Terre of Guadeloupe; and Gustavia Q. For what is Trinidad chlefly noted? ions in the of St. Bartholomew. A. For its pitch lakes, and its scenery. Q. Name the Danish West India Islands. und and Q. Name Its capital. A. Santa Cruz St. Thomas, and St. John, A. Port of Spain, a very flourishing town. all in the Virgin Group; canital Christian-Q. What are the chief exports of these islands? stadt. 00 small A. Sugar, tobacco, coffee, rice, and fruit. Q. Point out and name the Dutch West India Islands. bout 600 Q. Name the principal British Leeward Islands. A. St. Martin (south part), and Los Roques, A. The Virgin Islands (Tortola, Anegada, Buen Ayre, Curaçoa, and Oruba, off the coast and Virgin Gorda); Anguilla, Barbuda, St. of South America. Christopher, Nevis, Antigna, Montserrat, and Q. Which is the most in ortant of the group? A. Curaçoa; capital Williamstadi. Dominica. Q. Name the principal British Windward Islands. , fine cli-Q. Point out and name the Venezuelan West India A. St. Lucia, St. Vincent, Grenadines, Gre-Islands. a, Barbadoes, Tobago, and Trinidad. A. Margarita, Tortuga, and Orchilla, off the South American coast; capital Asuncion. Q. What island is independent? LESSON 49. A. Hayti, San Domingo, or Hispaniola. Q. Point out and name the republics of Hayti and The Foreign West India Islands. their capitais. A. Hayti, in the west; capital Port-au-Q. Point out and name the Spanish West India Islands. A. Cuba, Isle of Pines, Porto Rico, and two Prince; and Dominica, or San Domingo, in the east; capital San Domingo. of the Virgin Isles. Q. Describe the island of Hayti. Q. Point out and describe the Island of Cuba. ; capital A. Hayti is about 360 miles long, and is A. Cuba is 700 miles long, and is the largest the most fertile island in the West Indies. and one of the richest of the West India The greater part of the island is covered by Islands. dense forests of mahogany, iron-wood, log-Q. Name its capital and other chief towns. wood, cedar, and other trees. A. Havana, on the north coast, a place of Q. What are the principal products? extensive commerce. Near it Columbus is buried. The other chief towns are Matanzas, A. Mahogany and a per woods, hides, dried beef, and coffee. Pnerto Principe, and Santiago de Cuba. Q. Of what people does the population of Hayti con-sist? Q. What are the principal products of Cuba? A. Sugar, tobacco, coffee, maize, and cop-A. Nearly the whole population are neper. groes or mulattoes; the whites do not num-Q. What is the Gulf Stream? ber more than a few hundreds. A. It is a remarkable ocean current which Q. In what direction is Florida from Cuba? Porto Rico from Hayti? Jamalca from Cuba? Trinidad from flows from the Gulf of Mexico, between Cuba and Florida, to and across the Atlantic. Porto Rico? Dominica from Trinidad? Barbadoes from Januaica ? the Bermudas from Cuba ? Q. Point out and describe the Island of Porto Rico Q. Point out and state the position of Florida Strait, the Strait of Yucatan, Windward Passage, and Mona A. Porto Rico is a beautiful island, and lies east of Hayti; capital San Juan. Passage. olowino

18 ?

dies.

ns.

the British

2. Ja-

Spanish

pital St.

vard Is-

irbadoes

coast of

Andros,

noted ?

r one of

een the

hen he

itish West

in.

ids.

at do what A a

# PART III.

## LESSONS ON THE GEOGRAPHY OF SOUTH AMERICA.

## LESSON 41.

#### South America.

Q. Point out and name the boundaries of South America.

A. South America is bounded on the north by the Caribbean Sea; on the north-east and east by the Atlantic; on the south by the Antarctie Ocean; and on the west by the Pacific Ocean and Central America.

Q. Point out and name the chief divisions of South America and their capitals.

A. United States of Columbia, Bogota; Venezuela, Caracas; British Guiana, Georgetown; Dutch Guiana, Paramaribo; French Guiana, Cayenne; Brazil, Rió de Janeiro; Ecuador, Quito; Peru, Lima; Bolivia, Oruro; Chili, Santiago; the Argentine Republie, Buenos Ayres; Paraguay, Asuncion; Uruguay, Monte Video.

Q. Point out and name the greatest mountain range in Sonth America.

A. The Andes, running north and south.

Q. Point out and name the highest summit.

A. Sorata, or Ancoluma, in Bolivia, 24012 feet.\*

Q. Where are the Parimé Mountains?

A. In Venezuela.

Q. Point out and name a range of mountains in the east of Brazil.

A. The Sierra Espinhaço, running parallel with the coast, to the north of Rio de Janeiro.

\* Some authorities give the height of Sorata at 21,86 feet; if these figures are correct then the highest mountain in South America is the volcano of Aconcagua, in the Argentine Republic, near Chill, 22,422 feet. Q. Point out and name the great rivers.

A. The Orinoco, Amazon, and the Rio de la Plata.

Q. Name the principal lakes.

A. Maracaybo, Patos, Merim, Aullagas (also called the Uros or Poopo), and Titicaca.

Q. Name the principal gulfs on the north.

.A. Darien, Venezuela, and Paria.

Q. Polut out and name the principal bays and gulfs on the east.

A. All Saints, San Matias, and St. George.

Q. Name the principal bays and gulfs on the Pacific coast.

A. Penas, Guayaquil, Choco, and Panama.

Q. Point out and name the strait at the south.

A. Magellan, between the mainland and Tierra del Fuego.

y. Name the principal islands.

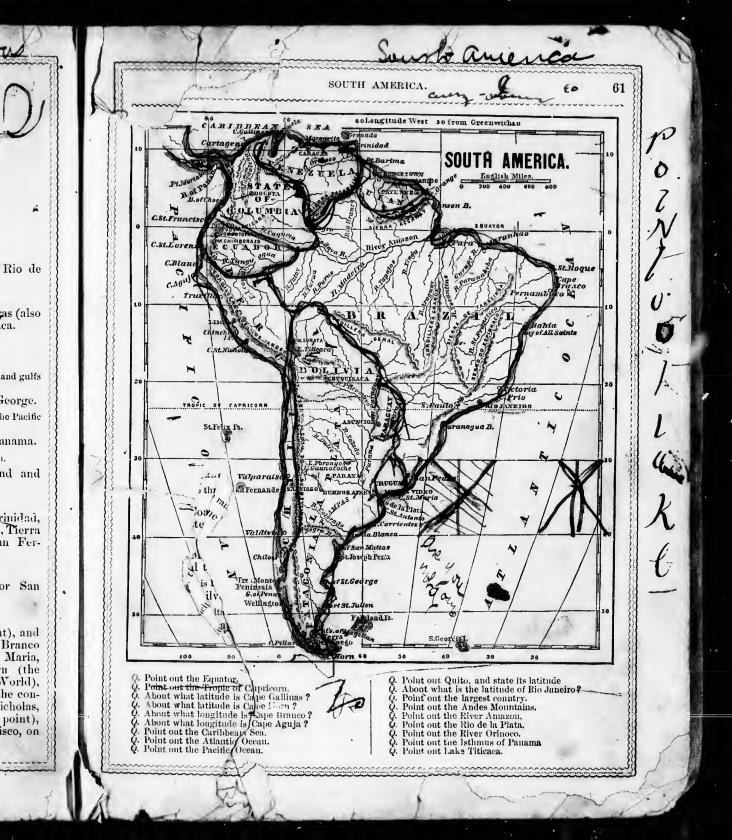
A. The Venezuelan coast range, Trinidad, Joannes, Falkland Isles, South Georgia, Tierra del Fuego, Wellington, Childe, Juan Fernandez, Chinchas, and Galapagos.

Q. Name the principal peninsulas.

A. Guajira, Paraguana, Valdes, or San Josef, and Tres Montes.

Q. Name the principal capes.

A. Gallinas (the northermnost point), and Do Norte on the north; St. Roque, Braneo (the most easter point), Frio, St. Maria, and Corrientes, on the east; Horn (the southernmost point of the New World), Froward (the southernmost point of the continent), on the south; Pillar, St. Nicholas, Aguja, Parina (the most western point), St. Helena, St. Lorenzo, and St. Francisco, on the west.



Colora is he - alo UNITED STATES OF COLUMBIA AND VENEZUELA-GUIANA-Q. Which division lies to the west, a.d LESSON 42. Republics of the United States of Columbia A. British to the west, and French to the and Venezuela. east. Q. Point out and name the position and boundaries of the republic of the United States of Columbia. Q. For what is Guiana chiefly noted ? A. For its fertility, spices, and dye-woods. Q. Name the capes and bays on the coast. Q. What is throws of this Republic unites North and South America ? Q. What mountain ranges separate Gulana from Brazil? A. The isthmus of Panama, or Darien. A. The Sierra Acarai, and 'the Tumucuraque Mountains. Q. What celebrated range of mountains runs through Q. Point out and name the capitals of each division of A. The Andes, which are a continuation of Guiana. the Rocky Mountains of North America. - A. Georgetown, the capital of British; Paramaribo, the capital of Dutch; and Cay-Q. What river flows into the Caribbean Sea? enne, the capital of French Guiana. A. The Magdalena. Q. What other rivers take their rise in Columbia? A. The Orinoco, Rio Negro, and Caqueta. # LESSON 44. Q. For what is Columbia chiefly noted ? A. For its celebrated isthmus of Panama. The Empire of Brazil. Q. Name the capital and other chief cities. Q. Point out the position and boundaries of Brazil. A. Bogota, the capital; Cartagena, and Q. Point out and name its capes and bays. Q. What countries lie along its northern, western, and southern boundaries? Q. Point out and name the position and boundaries of A. Every one in South America, except Q. Name the capes, gulfs, and islands on the coast. Chili. Q. Point out and name the principal rivers. Q. How many principal mountain "sare there ? A. The Orinoco and its tributaries. A. Six: two at the north, of at the south, and three at the east. Q. For what is Venezuela chiefly noted? Q. Point out and name the principal Vivers. A. For its llanos, or grassy plains, and its A. The Amazon and its ty ataries; the variety in the animal kingdom. Tocantins and its tributary he Araguay; Q. Name the capital and other chief towns. and the St. Francisco. A. Caracas, the capital, near the coast; Merida, Cumana, and Augostura. Q. Point out and name the print al tributaries of the River Amazon. Q. What island lies at the my th of the Amazon?

## LESSON 43.

## British, Dutch, and French Guiana.

Q. Point out the position and boundaries of Guiana.

Q. How is it divided?

62

Columbia?

Panama.

Venezuela.

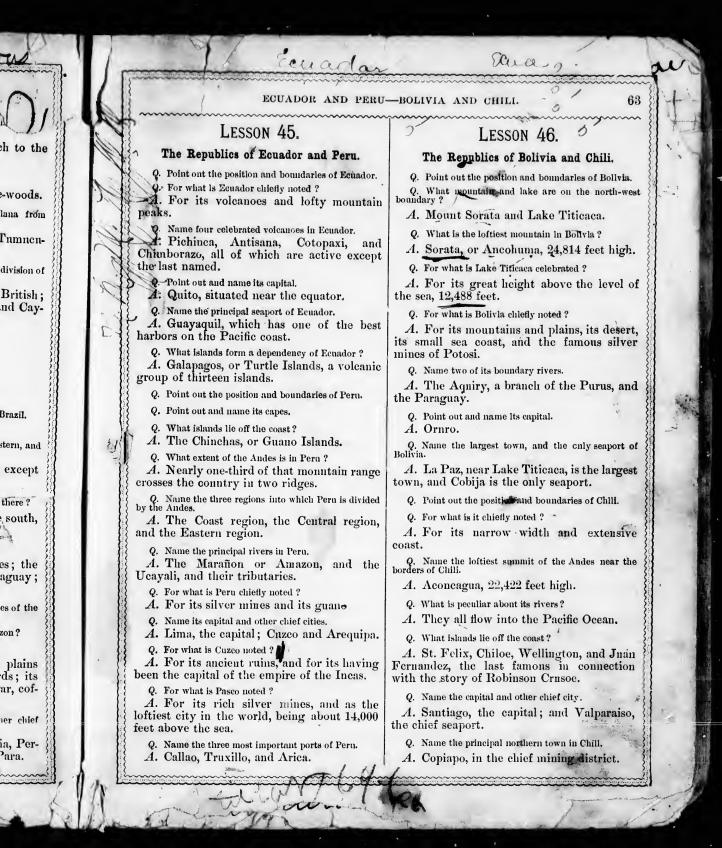
A. Into British, Dutch, and French Gui-

Q. For what is Brazil chiefly noted ? A. For its great rivers, mountains, plains

and forests; its wild animals and birds; its gold and diamond mines; and its sugar, coffee, and cotton.

Q. Point out and name the capital and other chief

A. Rio de Janeiro, the capital; Bahia, Per-nambuco, San Panlo, Marranhao, and Para.



ARGENTINE REPUBLIC-PARAGUAY AND URUGAUY-FALKLAND ISLANDS. LESSON 47. LESSON 48. The Argentine Republic. The Republics of Paraguay and Usuguay. Q. Point ont the position and boundaries of the Ar-Q. Point out the position and boundaries of Paraguas gentine Republic. Q. For what is it chiefly noted? Q. For what is it chiefly noted ? A. For lying entirely inland. A. For its pampas, or vast treeless plains. Q. Name its two boundary rivers. Q. Name the desert regions in the north-east, northwest, and centre of the Argentine Republic. A. The Paragnay and the Parana. A. El Gran Chaco, in the north-east, Des-Q. Point out and name its capital, poblado, or "uninhabited country," in the north-west, and Las Salinas, in the centre, A. Asnneion, the capital, on the Paragnay. Q. Name the territory in the south. Q. What is the principal export? A. Patagonia. A. Maté, or Paragnay tea, which grows abundantly in the district round Asuncion. Q. Point ont and name the gulfs, bays, and capes. Q. Point ont and name the peninsulas and islands. Q. Point out the position and woundaries of Urnguay. Q. Name the chief rivers. Q. For what is lt chiefly noted ? A. The Parana, the Uruguay, and the Col-A. For being the banda oriental, or eastern orado, or Cobu Leofu. boundary, of the former Spanish America. Q. What is there remarkable about the rivers in the Q. Name its capital city. central desert region ? A. Monte Video, on the Rio de la Plata. A. They have no outlets, but lose themselves in salt water lakes or marshes. Q. What river forms the western boundary? A. The Uruguaye Q. Name the capital and other chief towns. A. Buenos Ayres, the capital; Cordova, Parana, Tuenman, and Punta Arenas, on the male Strait of Magellan. LESSON 49 Q. In what does the wealth of the country principally consist? The Colony of the Falkland Islands. A. In immense herds of sheep, cattle, and Q. What constitutes the Colony of the Falkland Islands? horses. Q. What strait separates the mainland of the Argen-tins Republic from Tierra del Fnego? A. The Falkland Islands and the Island of South Georgia. A. The Strait of Magellan, so ealled after Q. To what country do these belong? the celebrated Portuguese navigator who discovered and passed through it, when A. Great Britain. making the first voyage round the world, in Q. Point ont the position of the Falkland Islands.

Q. How are they divided ?

1519-21.

Land of Fire.

the mainland.

Q. For what is Tierra del Fnego noted ?

A. For its volcanoes. Its name means

Q. Point out and name the most southern point of South America.

A. Cape Horn, or Hoorn, on Horn Island.

Cape Froward is the most southern point of

A. Into East Falkland and West Falkland.

- Q. Name the capital.
- A. Stanley.

Q. Point out and describe South Georgia.

A. It lies to the south-east of the Falkland Islands, and is an uninhabited and inhospitable place.





PART IV.

ONS ON THE GEOGRAPHY OF THE CONTROL OF EUROPE.

1, The Reindeer; 2, Chamois; 3, Goat; 4, Bull; 5, Cow; 6, Sheep; 7, Horse; 8, Ass; 9, Wild Boar; 19, 11, Golden Pheasant; 12, Bittern; 13, White Swan.

### LESSON 43.

### The Continent of Europe.

Q. Point out and name the Loundaries of Europe.

A. North, the Arctic Ocean; east, the Ural Mountains, Ural River, and Caspian' Sea; south, the Caucasian Mountains, the Black Sea, Sea of Marmora, and the Mediterranean Sea; west, the Atlantic Ocean.

Q. Point ont and name the principal Islands.

A. 'The British Isles, Sardinia, Corsica, Sicily, and Crete, or Candia.

Q. Point out and name some of the smaller islands.

A. The islands north and west of Scotland; the Danish Islands; the islands cast of Spain; Malta, and the Ionian Isles.

Q. Point out and name the principal peninsulas.

A Norway and Sweden, Denmark, Spain and Portngal, Italy, Greece, and the Crimea.

Q. Point out and name the principal capes.

A. North, Naze, Skaw, Clear, Land's End, La Hague, Ortegal, Finisterre, St. Vincent, Tarifa, Spartivento, and Matapan. Q. Point out and name the principal seas.

A. White, Baltje, North, Irish, Mediterranean, Adriatic, Ægean, Marmora, Black, Azof, and Caspian.

Q. Point out and name the principal guifs.

A. Bothnia, Finland, Riga, Skager-Rack, Cattegat, Lion, Genoa, Taranto, Venice, and Lepanto, or Corinth.

Q. Point out and name the principal bay.

A. Biscay, west of France.

Q. Point out and name the principal channels.

A. The North, St. George's, and the English.

Q Point out and name the principal straits.

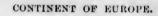
A. The Sound, Dover, Gibraltar, Bonifacio, Messina, Otranto, Dardanelles, Bosphorus, and Yenikale.

Q. Point ont and name the principal rivers.

A. Ural, Volga, Don, Dileiper, Dneister, Danube, Po, Rhone, Ebro, Tagus, Douro, Garonne, Loire, Seine, Rhine, Elbe, Oder, Vistula, Dana, Dwina, and Petchora.

Q Point out and name the principal lakes.

A. Ladoga, Onega, Wener, Wetter, Geneva, Constance, Garda, Maggiorc, Como, Windermere, Lomond, Neagh.



Q. Describe the Mediterranean.

A. It is the largest inland sea in the worlds being more than 2400 miles in length, and nearly 1,000,000 square miles in area. Its greatest depth, about 9600 feet, occurs between Spain and Sardinia, and its-least between Sicily and Cape Bon, in Africa, where the deepest part is only about 500 feet. Its water is much safter than that of the occan in general, and its tides are almost imperceptible, rising only a few inches.

Q. Trace out on the map and describe the course of the Volga.

A. It rises in the Valdai fills, to the sontheast of the Gulf of Finland, and flows in a south-easterly direction into the Caspian Sea. It is the longest river in Europe, having a course of about 2300 miles.

Q. Trace out on the map and describe the course of the Dannbe.

A. It rises in the Black Forest, in Baden, in Germany, flows in a south-easterly direction through Southern Germany, Austria, and Hnngary, and between Ronmania and Bulgaria, and empties itself into the Black Sea. Length bout 1700 miles.

Q. Trace out on the map and describe the course of the Rhine.

editer-

Black.

-Rack,

e, and

uglish.

ifacio,

horus,

eister,

Douro,

Oder,

eneva,

inder-

A. It rises in the Alps, in Eastern Switzerland, and flows through Germany and Holland into the North Sea. Length about 760 miles.

Q. Point out and describe the two most remarkable isthumses in Europe.

A. The Isthmus of Corinth, which unites the Morea to the rest of Greece, and is less than 4 miles wide; and the Isthmus of Perekop, which joins the Crimea to the mainland of Russia, and is only 5 miles across.

., Q. Point out and name the principal mountains.

4. The Ural, Scandinavian Grampians, Pyrences, Sierra Nevada, Hartz, Alps, Alennines, Carpathians, Balkans, and Caucasns.

Q. Point out and name the highest peak in Europe.

A. Mount Elburz, in the Caucasns, 18,526 feet.

Q. Name the two highest peaks of the Alps.

A. Mont Blanc, 15,781 feet, the second highest mountain in Europe and Monte Rosa, 15,217 feet.

Q. Point out and name the principal countries in Europe.

A. The United Kingdom, Norway and Sweden, Denmark, Germany, Holland, Belgium, Traice, Spain, Portugal, Switzerland, Italy, Taktro-Hungary, Russia, Turkey, and Greece.

haractor

1000

5

/ Q. Name the four principal races of Europe.

A. The Teutonic, Celtic, Greco-Latin, and Slavonian.

Q. Point out and name the principal countries inhabited by the Tentonic races.

A. England, the Lowlands of Scotland, Norway and Sweden, Denmark, Germany, Holland, parts of Anstria and Switzerland, and that portion of Russia lying along the Baltic, between the Gnlf of Finland and Germany, called the Baltic Provinces,

Q. Point out and name the principal countries inhabited by the Celtle races.

A. France, Ireland, the Highlands of Scotland, Wine, and, to a partial extent, Spain and Portugal.

Q. Point out and name the principal countries inhabited by the Greeo-Latin races.

A. Italy, Greece, Roumania, Transylvania, and, to some extent, Turkey.

Q. Point out and name the principal countries inhabited by the Slavonian races, or Slavs.

A. The greater part-of Russia, including Poland; Posen, Silesia, Bohemia, Moravia, Gallicia, Croatia, Slavonia, and Servia.

Q. Name the principal race of Spain and Portugal.

 $\Lambda$ . The Iberian ; but it is largely intermixed with the Celtic and Gothic, the latter being a Teutonic race.

Q. Name the principal Turanian races in Europe

A. The Finns, of Finland; the Lapps, of Laplaud; the Magyars, of Hungary and Transylvania; the Bulgarians; and the Turks.

Q. Mention the chief mineral products of Europe, with the countries where they are principally found.

A. Coal, in England and Belgium; iron, in Britain, Sweden. and France; copper, in Britain, the Ural Mountains, and Norway; lead, in England and Spain; tin, in England; quicksilver, in Spain and Hungary; gold and silver, in the Carpathians; platimum, in the Urals; marble, in Italy and Greece; sulphur, in Sicily; and salt, in Poland and England.

### ONTINEXT OF EUROPE-BRITISH EMPIRE-BRITISH ISLES.

Q. Point out and name each of the chief divisions or countries of Europe.

Q. Which of these countries are called first class powers?

A. Great Britain and Ireland, Germany, Russia, France, and Austria-Hungary.

Q. Name the second class powers.

A. Italy, Spain, Belgium, Norway and Sweden, and Turkey.

Q. Which are the third class powers?

A. Portugal, Switzerland, Holland, Greece, and Denmark.

Q. In what direction is France from England? Ireland from Scotland? Austria from Russia? Switzerland from Italy? Denmark from Spain? Sweden from Austria? Greece from Holland?

Q. In what direction is London from Edinburgh? Paris from Berlin? Lisbon from Madrid? Vienna from Stockholm? Athens from Rome? Rome from Constantinople?

## LESSON 51.

#### The British Empire.

Q. What constitutes the British Empire?

A The United Kingdom of Great Britain gnc Ireland, and its various colonies and dependencies.

Q. What is a colony?

A. A country settled by people from another, called the mother country.

Q. What is a dependency?

A. A conntry already inhabited, which is acquired by conquest, or otherwise, and governed by another.

Q. What is the difference, as regards government, between the colonies and the dependencies of the United Kingdom ?

A. The colonies are self-governed; the dependencies are governed by the mother country.

Q. Point ont and name the principal British colonies.

A. Canada, the Australian colonies, Tasmania, New Zealand, the South African colonies, Newfoundland, and the Falkland Islands.

Q. Point out and name the principal British dependencies.

.4. British India, British Burmah, British Honduras or Belize, the Bahamas, Jamaica, Trinidad, British Guiana, Malta, the Fiji Islands, and Mauritius. Cyprus belongs to Turkey, but under treaty with that power, is occupied and governed by the United Kingdom.

Q. What is the capital of the British Empire?

A. London, on the River Thames, in England.

## LESSON 52.

#### The British Isles.

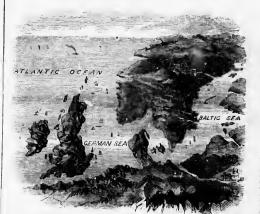
Q. Point out the boundaries of the British Isles.

Q. Point out the principal countries in these islands.

A. England and Wales, Scotland, and Ireland.

Q. Point ont a.: I name the capitals of England, Scotland, and Ireland.

A. London, Edinburgh, and Dublin.



BRITISH ISLES, NORWAY, SWEDEN, DENMARK, AND PART OF GERMANY AND FRANCE, AS SEEN FROM A HALLOON.

Q. What islands lie to the west and to the north of Scotland and to the south of England ?

Q. Point out the Channel Islands.

Q. What islands lie between England and Ireland ?

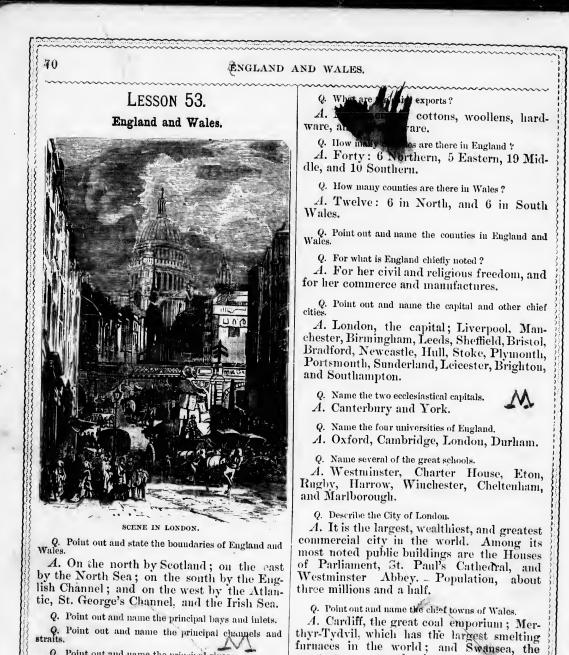
Q. Point out and name the channels which separate Scotland from Ireland, Wales from Ireland, and southern Wales from southern England.

Q. What channel and strait separate England from France ?

Q. What hills separate England from Scotland ?

 $\bar{Q}.$  What sens lie to the east and to the west of England ?





Q. Point out and name the principal rivers.

A. The Thames, Avon, Severn, Mersey, Tyne, Humber, Trent, and Onse.

Q. Point out and name the princingl seats of commerce.

A. London, Liverpool, Br, tol, Hull, and Newcastle-on-Tyne.

greatest copper market in the world Q. What is the chief seat of education ?

A. Lampeter College.

Q. For what is Wales chiefly noted ?

A. For its beautiful mountain scenery, and its great iron works.



2º

igland and lom, and

d ?

other chief ol, Man-, Bristol,

ymouth, Brighton,



urham.

, Eton, tenham,

greatest ong its Houses al, and about

les. ; Mermelting ea, the

ry, and

#### SCOTLAND-IRELAND.



BALMORAL CASTLE, THE QUEEN'S HIGHLAND RESIDENCE.

Q. Point out the position and boundaries of Scotland.

A. It is bounded on the north by the Atlantic Ocean; on the east by the North Sea; on the south by England; and on the west by the Atlantic.

Q. Point out and name its capes and heads.

Q. Point out its sounds, bays, and friths.

Q. Point out and name the principal islands.

A. Bute and Arran; Islay, Jura, Mull, and Skye; the Hebrides, Orkney, and Shetland Islands.

Q. Point out and name its principal lochs or lakes.

A. Lomond, Awe, Katrine, Tay, Rannoch, Ericht, Ness, Oich, Lochy, Marce, and Shin.

Q. Point out and name its principal mountains.

A. The North Cheviots, the Grampians, and the Northern Highlands.

Q. State how Scotland is divided by the Grampians.

A. Into the Highlands and the Lowands.

Q. Point out and name the principal rivers.

A. The Clyde, flowing west, and the Tweed, Forth, Tay, Dee, and Spey, flowing east.

Q. Where is the chief mining district of Scotland,?

A. It stretches from Fifeshire to Ayrshire.

Q. Into how many counties is Scotland divided?

A. Thirty-three, including the islands, viz. :

ten northern, ten central, and thirteen sonthern.

Q. Point out and name these counties.

Q. What are the chief exports ?

A. Linens, machinery, steamships, coal, and agricultural products.

Q. For what is Scotland chiefly noted ?

A. For its highlands, its wild and picturesque scenery, and its many friths.

Q. Point out and name the principal Scottish cities.

A. Edinburgh, the capital; Glasgow, Dundee, Aberdeen, Greenock, Leith, Paisley, Kilmarnock, and Perth.

Q. What city is regarded as the capital of the High lands?

A. Inverness.

Aberdeen.

Q. Name the four universities of Scotland. A. Edinburgh, Glasgow, St. Andrew's, and

Q. Describe Edinburgh, the capital of Scotland.

4. Edinburgh is a beautiful and picturesque city, and contains many noble buildings, and literary institutions... The new town is handsomely laid out. Population, 220,000.

# Lesson 55.

#### Ireland.

Q. Point out the position and boundaries of Ireland. A. It is bounded on the north, west, and south by the Atlantic Ocean; and on the east by the North Channel, the Irish Sea, and St. George's Channel.

Q. Point out and name its chief bays and inlets.

Q. Point out and name the chief rivers.

A. The Shannon, Suir, Barrow, Liffey, Boyne Bann, Foyle, and Erne.

Q. Point out and hame the principal capes.

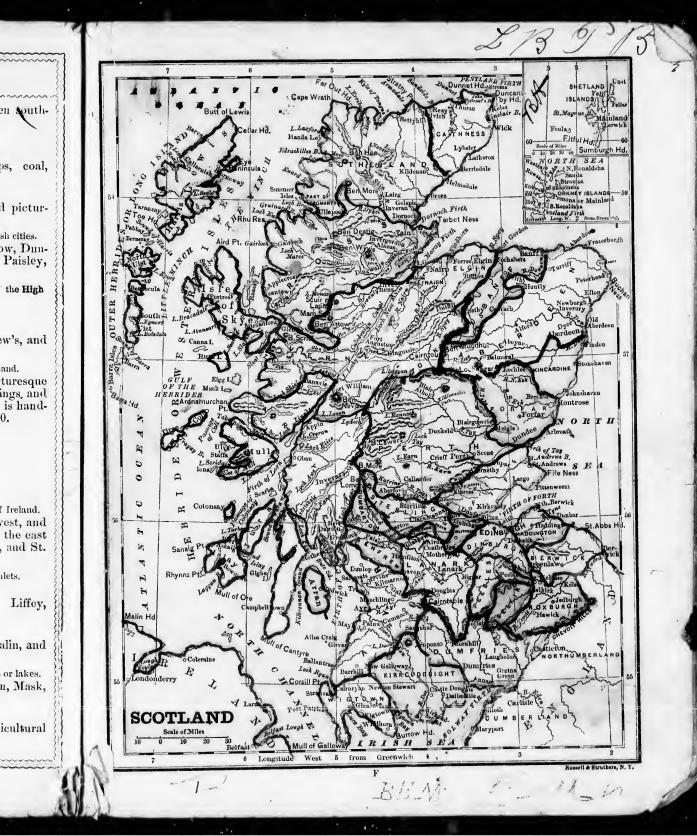
A. Clear, Valentia, Loop, Achil, Malin, and Carnsore.

Q. Point out and name the principal lengths or lakes.

A. Foyle, Neagh, Erne, Ree, Conn, Mask, Corrib, Derg, and Killarney.

7. What are the chief exports ?

1. Laces, poplins, linens, and agricultural products.



#### IRELAND-BRITISH DEPENDENCIES IN EUROPE-AND PORTUGAL. 74

m

Q. Into what provinces is Ireland divided?

~~~~~

A. Leinster, Munster, Ulster, and Connaught.

Q. How many counties are there in Ireland ?

A. Thirty-two: in Leinster, twelve; Munster, six; Ulster, nine; and Connanght, five.

Q. Point ont the provinces and counties.

Q. Name the capital of each of the provinces.

A. Dublin, of Leinster; Cork, of Munster; Belfast, of Ulster; and Galway, of Connaught.

Q. For what is Ireland chiefly noted ?

A. For its beautiful seenery, its fertility, and its agricultural or farm products.

Q. Name and point out its chief cities.

A. Dublin, the capital; Belfast, Cork, Limerick, Londonderry, Waterford, Drogheda, and Galway.

Q. Name the three universities of Ireland.

A. Dublin, Queen's, and Maynooth, the Roman Catholie.

Q. Describe Dublin, the capital of Ireland.

A. Dublin is one of the finest cities in Enrope, and contains a number of beautiful publie buildings. Population, about 310,000.



COUN

Lesson 56.

British Dependencies in Europe.

Q. Name the Lritish Dependencies in Europe.

A. The Channel Islands, the Isle of Man, Gibraltar, the Maltese Islands, and the Island of Heligoland.

Q. Point out and name the Channel Isles.

A. Alderney, Guernsey, Herm, Sark, and Jersey. (See map of France, page 77.)

Q. Point out the Isle of Man.

Q. What and where is Gibraltar?

A. It is a strongly fortified town, on a rocky promontory, in the south of Spain. It is the key of the Mediterranean.

Q. Give the name of the Maltese group of islands.

A. Malta, Gozo, and Comino.

N. Where is the Island of Heligoland?

A. It is about thirty miles from the mouth of the Elbe.

LESSON 57.

The Kingdoms of Spain and Portugal.

Q. Point out the boundaries of Spain and Portugal.

A. On the north by the Bay of Biscay and the Pyrenees; on the east by the Mediterranean; on the south by the Mediterranean, the Strait of Gibraltar, and the Atlantic; and on the west by the Atlantie.

Q. Point out and name the capes and strait.

Q. What do Spain and Portugal together form ?

A. The Iberian, or Spanish Peninsula, which is the most westerly of the three great peninsulas of Southern Europe.

Q. Name two groups of islands belouging to Spain.

A. The Balearic Islands, east of Spain, and the Canary Islands, south-west of Maroeco.

Q. Name two groups of islands belonging to Portugal.

A. The Azores, 800 miles west, and the Madeira Isles, 660 miles south-west of Portugal.



76 SPAIN AND PORTUGAL—REPUBLIC OF FRANCE—HOLLAND AND BELGIUM.

Q. What is Andorra?

A. A small republie on the south side of the Pyrenees. Capital, Andorra.

Q. Name the principal rivers.

A. The Ebro, Guadilquivar, Guadiana, Tagus, and Douro.

Q. What are the chief exports of Spain and Portugal ?
 A. Wine, fruit, lead, iron and copper pyrites, wool, silk, oil, and leather.

Q. Point out and name the capital cities.

A. Madrid, the capital of Spain; and Lisbon, the capital of Portugal.

Q. For what were Spain and Portugal formerly noted?

A. For their commercial greatness.

Lesson 58.

The Republic of France.

Q. Point out and name the boundaries of France.

A. It is bounded on the north-cast by Belgium; on the east by Germany, Switzerland, and Italy; on the south by be Mediterraneau and Spain; on the west by the Atlantic; and on the north-west by the English Channel.

Q. Point out and name its principal gulfs and bays.

Q. Name the largest lake in France.

A. Grand-lieu, which has an area of only twenty square miles.

Q. Point out and name the border mountain ranges of France.

A. The Pyrenees, between France and Spain; the Alps, between France and Italy; the Jura Mountains, between France and Switzerland; and the Vosges Mountains, between Lorraine and Alsace.

Q. Point ont the Côte d'Or, Cevennes, and Anvergne Mountains.

Q. How is France divided ?

A. Into eighty-six departments, but was formerly divided into thirty-four provinces.

Q. What are the chief exports ?

A. Silks, woollens, eereals, butter, sugar, eggs, wine, brandy, and fancy articles.

Q. For what is France chiefly noted?

A. For its compact shape, its silk manufactures, its extensive commerce, and its military power.

Q. Point out and name its chief citics.

A. Paris, the capital, population about 2,000,000; Lyons, Marseilles, Bordeaux, Lille, Toulouse, St. Etienne, Nantes, Ronen, Havre, Roubaix, Rheims, and Toulon.

Q. Point out the position of Corsica.

Q. Point ont and name its capital.

A. Ajaccio, the birthplace of Napoleon I.

LESSON 59.

The Kingdoms of Holland and Belgium.

Q. Point out the boundaries of Holland and Belgium.

Q. What principal river has its outlet on the coast?

A. The Rhine, which rises in Switzerland.

Q. Name the chief inlets on the coast of Holland.

A. The Znider Zee, and the Dollart.

Q. Name the principal island at the entrance of the Zuider Zee.

A. Texel.

Q. What are the chief exports ?

A. Coal, hardware, cheese, gin, sugar, lace, woollens, linens, and clocks.

Q. For what is Holland chiefly noted?

A. For its numerous eanals, and for its dykes, or eoast embankments, to keep out the sen.

Q. For what is Belgium chiefly noted ?

A. For its oil paintings; and for having been one of the principal battle fields of Europe.

Q. Name the chief cities of Holland.

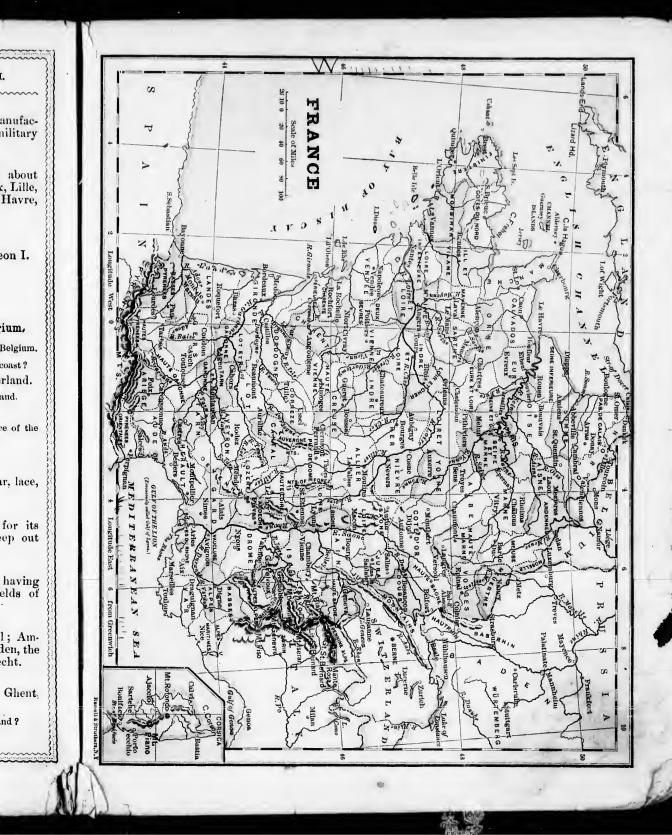
A. The Hague, the political capital; Amsterdam, the commercial capital; Leyden, the literary capital; Rotterdam, and Utreeht.

Q. Name the chief cities of Belginm.

A. Brussels, the capital; Antwerp, Ghent, Liege, and Bruges.

Q. When was Belgium separated from Holland?

• A. In the year 1830.



78 KINGDOM OF DENMARK-REPUBLIC OF SWITZERLAND-KINGDOM OF ITALY.

LESSON 60.

The Kingdom of Denmark.

Q. Point ont and name the boundaries of Denmark.

A. It is bounded on the north by the Skager Rack; on the east by the Cattegat and the Sound; on the south by Schleswig; and on the west by the North Sea.

Q. Name the two provinces of Denmark.

cleca

und march 13.91.

R. Male My are

A. The peninsula of Jutland and the Danish Archipelago.

Q. What cape is the most northerly point of Denmark?

Q. Name the principal islands off its east coast.

A. Zealand, Funen, and Laaland.

Q. What islands midway between Iceland and the Shetland Islands belong to Denmark ?

A. The Faroe Isles, twenty-two in number. Capital, Thorshavn.

Q. How is Denmark divided?

A. Into nineteen amter or districts, of which nine are in the islands, and ten in the peninsula.

Q. What are the chief exports?

A. Fish, cattle, and agricultural products.

 ${\boldsymbol{Q}}$. Name the three passages by which the Cattegat communicates with the Baltic.

A. The Sound, the Great Belt, and the Little Belt,

Q. Name the chief cities.

A. Copenhagen, the capital; Odense, Aarhuus, Aalborg, and Elsinore.

LESSON 61.

The Republic of Switzerland.

Q. Point out the position and boundaries of Switzerland.

A. It is bounded on the north by Germany; on the reast by Austria; on the south by Italy; and on the west by France.

Q. What motimains separate it from Italy ?

A. The Alps.

Q Name two mountain peaks near this boundary.

A. Mont Blanc, the highest summit but one in Europe, 15,781 feet, and the Great St. Beruard.

Q. Name two of the principal lakes.

A. Geneva, in the south-west, between Switzerland and France; and Constance, in the north-cast, between Switzerland and Germany.

Q. By what rivers are these lakes drained?

A. Geneva is drained by the Rhone, and Constance by the Rhine.

Q. What are the chief exports?

A. Jewelry, watches, machinery, silks, cottons, woods of all kinds, charcoal, cattle, and cheese.

Q. For what is Switzerland chiefly noted ?

A. For its beautiful lakes and mountains.

Q. How is Switzerland divided ?

A. Into twenty-two cantons, which comprise twenty-five states, and form a federal republic.

Q. Name the chief cities.

A. Berne, the capital; Geneva, Basle, Lausanne, and Zurich.

LESSON 62.

The Kingdom of Italy.

Q. Point ont and state the boundaries of Italy.

A. It is bounded on the north by the Alps; on the east by Austria, the Adriatic, and the Strait of Otranto; on the south by the Mediterraneau; and on the west by the Mediterranean and France.

Q. Point out and name the principal capes and straits.

Q. Point out and name the principal gulfs and bays.

Q. What large islands lie off its coast?

A. Corsica, Sardinia, and Sieily.

Q. To what country does Corsica belong?

A. To France of which republic it forms a department.

Q. Point out and name the principal mountain ranges.

A. The Alps and the Apennines.

Q. Point out and name the principal rivers.

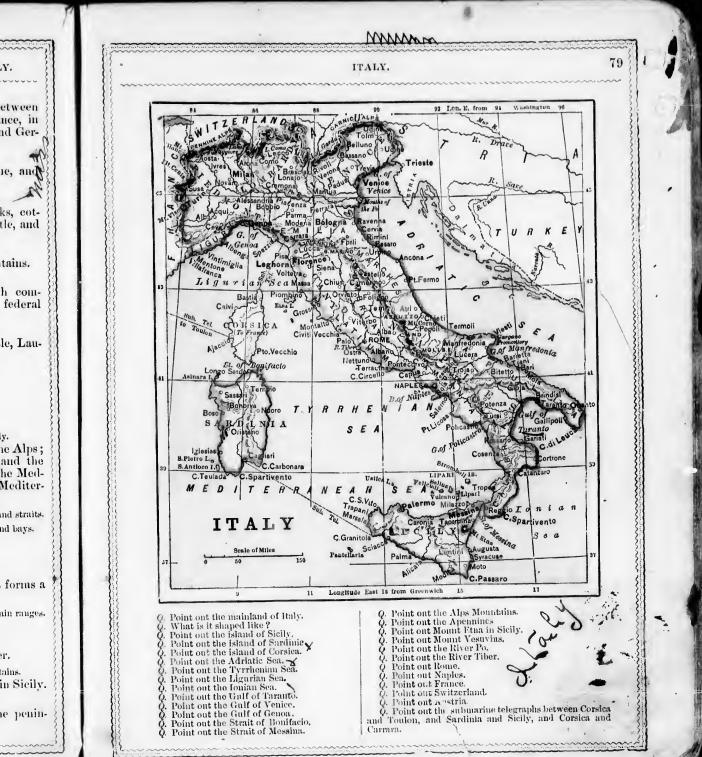
A. The Po, Adige, Arno, and Tiber.

Q. Name the two celebrated volcanic mountains.

A. Vesuvius, at Naples ; and Etna, in Sicily.

Q. How is Italy physically divided?

A. Into the plain of Lombardy, the peninsula, and the islands.



~ ^

nyanyan olan kalan kalan kalan

EMPIRE OF GERMANY-AUSTRO-HUNGARIAN MONARCHY.

immercon

Q. What are the chief exports?

80

A. Raw silk, spirits, oils, fruits, sardines and anchovies, sulphur, and straw hats.

Q. For what is Italy chiefly noted?

A. For its ancient greatness; and for having long been the residence of the Pope, or head of the Roman Catholic Church.

Q. Point out and name its chief cities.

A. Rome, the capital; Naples, Milan, Palermo, Turin, Florence, Genoa, Venice, Bologna, Messina, and Leghorn.

Q. For what Is Rome noted?

A. For its numerous splendid buildings, especially the Pontifical Cathedral of St. Peter, the Vatican (or residence of the Pope), its numerous churches, its art galleries, and its ancient mins, of which the Coliseum is the most celebrated. Population about 250,000.

LESSON 63.

The Empire of Germany,

Q. Point out the boundaries of Germany.

A. It is bounded on the north by the North Sea, Denmark, and the Baltic; on the east by Russia; on the south by Austria and Switzerland ; and on the west by France, Fed. The Danube, flowing through its centre. Belgium, and Holland.

Q. In what year was the German Empire revived? A. In 1871.

Q. What are the two great divisions of the German Empire?

A. North Germany and South Germany.

Q. What river forms the boundary between these divisions?

A. The Main.

Q. Which is the most important state of North Germany and of Sonth Germany?

A. Prussia of the former, and Bavaria of the latter.

Q. How many states are included in North Germany? A. Eighteen, and the three free cities of Hamburg, Bremen, and Lubeck.

Q. How many states are included in S, uth Germany? A. Five.

Q. Point out and name the principal rivers.

A. The Rhine, Elbe, Oder, and Vistnla.

~~~~~~~~~~~~~~~~~~~~~~~~~~~~~~~

Q. What are the chief exports of Germany ?

A. Grain, wine, humber, wool, hardware, and linen.

Q. Point out and name the capital of Germany.

A. Berlin, on the Spree, a tributary of the Elbe. Population about 1,045,000.

Q. Name the other chief cities of Germany.

A. Hamburg, Breslan, Dresden, Mnnich, Cologne, Leipsic, Magdeburg, Konigsberg, Stuttgart, Hanover, Frankfort-on-Main, Dantzie, Strasburg, Nuremberg, and Bremen.

# LESSON 64.

### The Austro-Hungarian Monarchy.

Q. Point out the position and boundaries of Anstria.

Q. Point out and name its principal mountain ranges

A. The Alps and the Carpathians.

Q. Point out and name its chief lakes.

.A. Neusiedler-see (now dry), and Plattensee.

Q. Point out and name its principal river.

Q. Point out and name the principal divisions of Austro-Hungary.

A. Fourteen Austrian and four Hungarian Provinces,

Q. What are the chief exports?

A. Grains, salt, wine, hardware, leather, glass, and wool. gram sall, were

Q. For what is Anstria noted ?


A. For its central position in Europe, and for its rich mines.

Q. Point out and name some of its chief cities.

A. Vienna, the capital, population about 1,020,000; Buda-Pesth, Prague, Trieste, and Cracow,

Q. Point out and name the chief scaport of Austria.

A. Trieste, on the Adriatic.



lunich, gsberg, , Dantn.

ustria. ranges

centre.

latten-

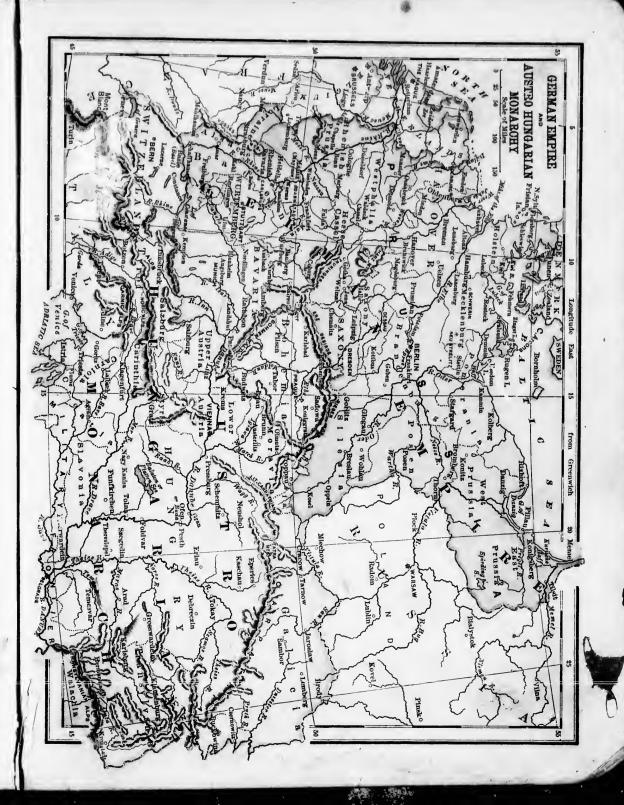
sions of 1garian

eather,

pe, and

about te, and

ustria.



### EMPIRE OF TURKEY-IN-EUROPE-KINGDOM OF GREECE.

# Lesson 65.

### The Empire of Turkey-in-Europe, and the Principalities of Roumania, Servia, and Montenegro.

Q. Point out the boundaries of Turkey-in-Europe.

A. It is bounded on the north by Austria, Servia, and Roumania; on the east by the Black Sea; on the south by the Sea of Marmora, the Ægean, and Greece; and on the west by the Ionian Sea, the Strait of Otranto, the Adriatic, Montenegro, and Austria.

Q. Of what does Turkey-in-Europe consist?

A. Of Turkey proper, the tributary autonomous (self-governing) principality of Bulgaria, and the autonomous province of East Roumelia. Bosnia and Herzegovina are a part of Turkey proper, but are in the occupation of Austria, under the treaty of Berlin of 1878.

Q. Point out aud name the principal chain of moun-

A. The Balkans, between Bulgaria and East Roumelia.

Q. Point out and name the most important European island belonging to Turkey.

A. Crete, or Candia, the ancient Creta, or Idæa.

 $Q_{\star}$  What peninsula do Greece and the southern part of Turkey form ?

A. The Hellenie.

Q. What are the chief exports of Turkey-in-Europe?

A. Agricultural products, opium, ottar of roses, sponge, goat's-hair, carpets, silks, and leather.

Q. Point out and name the capital city.

A. Constantinople, on the Bosphorus. It has one of the finest harbors in the world, ealled "the Golden Horn," from its shape and beauty.

Q. Point out and name the other chief cities.

A. Tirnova, the capital of Bulgaria; Philippopolis, the capital of East Roumelia; Adrianople, Salonica, Sophia, Serajevo, or Bosna-Serai, Gallipoli, and Monastir, or Bitolia.

Q. For what is Turkey-in-Europe noted ?

A. For its ancient history as Maeedonia;

for its having been the seat of the mediæval Greek, Byzantine, or Eastern Empire; and for being now the only Mohammedan power in Europe. Point out Cyprus. Point out Marocco and

> Point out the Balearic and Ionian Point out the Strait of Gibraltar.

> > and the Balks

Q. Point out and name the boundaries of Roumania

Q. How many and what are its divisions?

A. Three: Wallachia, Moldavia, and the Dobrudscha.

Q. Point out and name the chief chies.

A. Bucharest, the capital, and Jassy.

Q. Point out and name the boundaries of Servía

Q. Point out and name its capital.

A. Belgrade, at the confluence of the Save and Danube.

Q. Point ont and name the boundaries of Montenegro.

Q. Point out and name its capital.

A. Cetigne, or Cettinji.

# LESSON 66.

### The Kingdom of Greece.

Q. Point out the position and boundaries of Greece.

Q. Point ont and name its principal capes.

Q. How is Greece physically divided ?

A. Into Continental, Penmsular, and Insular Greece.

Q. Point out the principal islands of Greece.

A. The Ionian Islands, the Island of Eubœa, the Cyclades, and most of the Sporades.

Q. Name the chief town of the Ioman Islands.

A. Zante, on the island of that name, noted for its currants.

Q. For what is Greece chiefly noted?

A. For its beautiful scenery, its fine climate, and its ancient greatness.

Q. What are the chief exports?

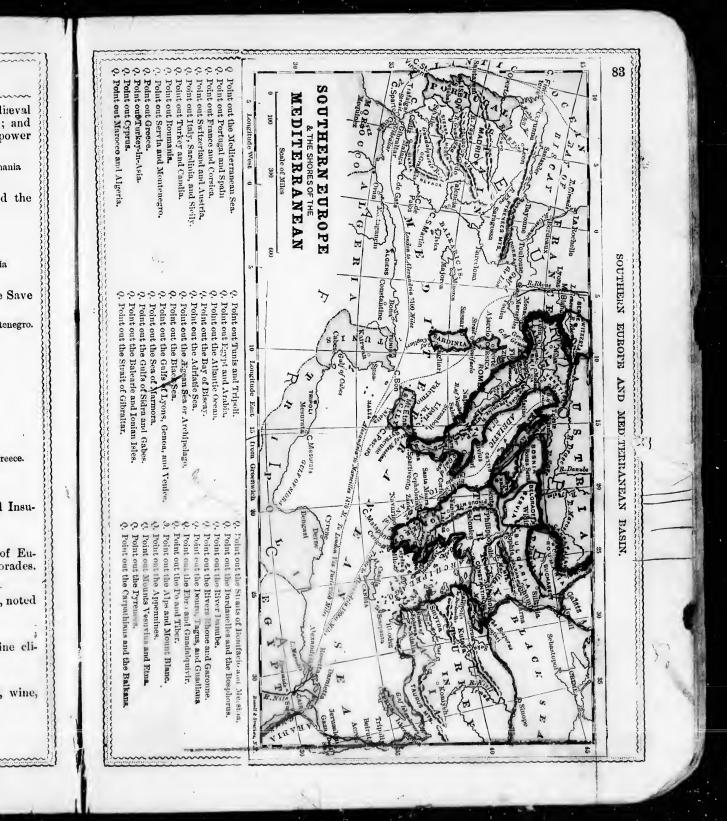
A. Currants, figs, and other fruits, wine, olive oil, honey, and lead.

Q. Point out and name its capital city.

A. Athens, on its eastern coast.

82

CUN



84 EMPIRE OF RUSSIA-IN-EUROPE-UNITED KINGDOM OF NORWAY AND SWEDEN.

# LESSON 67.

### The Empire of Russia-in-Europe.

Q. Point out and name the boundaries of Russia-in-Europe.

A. It is bounded on the north by Norway and the Arctic Ocean; on the east by the Ural Mountains, Ural River, and the Caspian Sea; on the south by the Mountains of Caucasus and the Black Sea; and on the west by Roumania, Austria, Germany, the Baltic, and Sweden and Norway.

Q. Point out and name its principal seas and gulfs.

Q. Point out its principal capes and peninsulas.

Q. Point out and name its principal mountain ranges.

.4. The Ural and the Caucasian Mountains.

Q. Name its principal rivers.

A. The Petchora, Dwina, Duna, Vistula, Dnieper, Don, Volga, and Ural.

Q. What are the chief exports?

A. Tallow, hides, eorn, iron, hemp, furs, and timber.

Q. For what is Russia chiefly noted ?

A. For its great extent, and its steppes.

" That is the established religion of Russia ?

A. The Greek Church.

Q. Name its principal cities.

A. St. Petersburg. the capital, on the River Neva, population 668,000; Moscow, the former capital, near the centre of Russia; Warsaw, Odessa, Kicheneff, and Riga.

Q. Point out the position of Poland.

A. It lies between Russia proper and **Prussia**.

Q. Point out and name its chief town.

A. Warsaw, the former capital, on the River Vistula.

Q. Name the chief ports of Russia on the border seas.

A. Archangel, on the White Sea; Riga, ou the Baltic; Odessa, on the Black Sea; Astrachan, on the Caspiar Sea.

Q. Point out the position of Finland.

1. It lies in the north-west of Russia, to the north of the Gulf of Finland, and west of the White Sea. Its people belong to a different race from the Russians, and speak a different language.

# Lesson 68.

### The United Kingdom of Norway and Sweden.

Q. Point out the boundaries of Norway and Sweden.

A. On the north by the Arctic Ocean; on the east by Finland and the Baltic; on the south by the Baltic and the Skager Rack; and on the west by the Cattegat, the North Sea, and the Atlantic Ocean.

Q. What peninsula do Norway and Sweden form?

A. The Scandinavian peninsula.

Q. Name the principal capes and gulfs.

Q. What chiefly divides these two countries?

A. An extensive mountain range.

Q. What are parts of this range called ?

A. The Kioleu Mountains, between Norway and Sweden; the Dovre Field, and Hardanger Field in Norway.

Q Name the principal lakes.

A. Wener, Wetter, and Malar, in Sweden, and Miosen, in Norway.

Be

Q. How many lakes are there in Norway?

A. About thirty thousand.

Q. How much of the surface of Sweden is covered with lakes ?

A. About one-twelfth.

Q. Name the principal rivers.

A. Tornea, Dal, Gotha, and Glommen.

Q. What are the chief exports?

A. Wood and timber, oats, iron, tar, copper, fish, and horses.

Q. Name the capital of each country.

A. Stoekhohn, the capital of Sweden; and Christiania, the capital of Norway.

Q. Name the other chief cities.

A. Gottenburg, in Sweden, and Bergen, in Norway.

Q. When were Norway and Sweden united?

A. In 1814; but each country retained its own laws and parliament.

Q. Where is Lapland, and to whom does it belong?

A. It lies to the north and north-east of Sweden, and belongs partly to Norway and Sweden and partly to Russia.



PRINCIPAL ANIMALS ON THE CONTINENT OF ASIA.

1, Monkey; 2, Licn; 3, Tiger; 4, Ibex; 5, Camel; 6, Elephant; 7, Rhinoceros; 8, Peacock; 9, Flamingo; 10, Bca Constrictor; and 11, Auaconda.

## Lesson 69.

### The Continent of Asia.

Q. Point out the position and boundaries of Asia.

A. It is bounded on the north by the Arctic Ocean; on the east by the North Pacific Ocean; on the south by the Indian Ocean; and on the west by the Red Sea, Mediterranean, Black Sea, Caspian, and Ural River.

 $Q_{\rm c}$  Point out and name its principal seas, bays, and gradies

3. Point out and name its chief peninsulas.

Asia Minor, Arabia, Hindostan, Further India, with Malay Peninsula, Corea and Kantchatka.

Q. Name the principal islands.

A. Ceylon, Hainan, Formosa, the Japan Isles, Saghalien, and New Siberia.

Q. Point out and name the principal lakes of Asia.

A. The Caspian, the largest lake in the world; Sea of Aral; Baikal, the largest freshwater lake in Asia; and Balkash.

Q. Name the saltest, the lowest, and the highest known lakes in the world.

A. Tuz-Gol, the saltest ; Dead Sea, the low- | lace.

est, being 1,312 feet below the level of the Mediterranean; Sirikol, the highest, being 15,600 feet above the sea.

Q. Name the principal mountain ranges.

A. The Himalayas, Karakorum, Kuen-Lun, Thian-Shan, Altai, Yablonoi and Stannovoi, Hindeo-Koosh, Elburz, Caucasus, and Ural.

Q. Name the great rivers in Asia.

1. Euphrates, Tigris, Indns, Ganges, Tsanpn, Irawady, Mekong, Yang-tse-kiang, Hoangho. Amoor, Lena, Yemisei, and Obi.

Q. Point out and name the principal desert.

A. The great desert of Gobi, in Mongolia.

Into what countries is Asia divided ?

4. Into Russia-in-Asia, Turkey-in-Asia, Arabia, Persia, Afghanistan, Kafiristan, Beluchistan, Hindostan, Further India, Chinese Empire, Independent Turkestan, and Japan.

Q. What countries lie enst of Persia? east of Hindostau? north of Hindostau? east of the Caspian Sea? In what direction is Turkey from Arabia?

Q. Point ont the extreme northern, southern, eastern, and western capes of Asia.

Q. Point out the following straits: Bosphorus, Sangar, Ormuz, Behring, Corea, Bab el Mandeb, Palk, and Ma-

EN.

### veden.

reden. n; on n the Raek;

m ?

North

Norl Har-

eden,

overed

opper,

; and

en, in

ed its

ong? ast of y and RUSSIA-IN-ASIA-TURKEY-IN-ASIA.

# Lesson 70.

### Russia-in-Asia.

Q. Point out the boundaries of Russia-in-Asia.

A. Omitting Transeancasia, it is bounded on the north by the Aretic Ocean; on the east by the Paeifie; on the south by the Chivese Empire and Independent Turkestan; and on the west by the Ural Mountains, Ural River, and Caspian Sea.

Q. Point out the great divisions of Russia-in-Asia.

A. Eastern Siberia, Western Siberia, Russian Turkestan, and Transeaucasia.

Q. Name its principal mountain ranges.

A. The Caucasus, between the Black Sea and the Caspian; the Thian-Shan and the Altai range, at the south; and the Yablonoi and Stannovoi in the east.

Q. Point out its principal rivers.

A. The Obi, Yenisei, Lena, and Amoor.

 $\backslash \ Q.$  Point out and name the principal lakes in Asiatic Russia.

A. Caspian Sea, in part, Sea of Aral, Lake Balkash, and Lake Baikal, the largest freshwater lake in the Old World.

Q. Name the principal capes.

A. Cape Severo, or North East Cape, the most northern point of the continent; East Cape, the most castern point; Cape Lopatka, south of Kamtchatka; Cape Patience, east of Saghalien.

Q. Point out and state the position of the following Islands: Liakhov, or New Siberia, and Saghalien.

Q. Where are the following straits : Behring Strait, and Kurile Strait ?

**Q.** What are the chief exports ?

A. Furs, products of the mine, and fossil ivory.

Q. For what is Russia-in-Asia chiefly noted ?

A. For its extent, its severe climate, and its Siberian penal mines.

Q. Name the chief cities of Russia-in-Asia.

A. Tobolsk, on the Irtish, a branch of the Obi, the eapital of Western Siberia; Irkutsk, on the Angara, of Eastern Siberia; Marghilan, of Russian Turkestan; Tashkend, Samarcand, and Khokan, all in Russian Turkestan; and Tiflis, the eapital of Transcancasia.

# LESSON 71.

### Turkey-in-Asia.

Q. Point ont the boundaries of Turkey-in-Asia.

A. It is bounded on the north by the Sea of Marmora, the Blaek Sea, and Transcaucasia; on the cast by Transcaucasia and Persia; on the south by the Persian Gulf and Arabia; and on the west by the Red Sea, Isthmus of Suez, and the Mediterranean.

Q. Name the principal divisions of Turkey-in-Asia.

A. Asia Minor (or Anatolia); Syria (ineluding Palestine); Armenia and Kurdistan (or Assyria); Al Jezireh (or Mesopotamia); Irak Arabi (or Babylonia); Hedjaz and Yemen.

Q. Name the principal rivers of Turkey-in-Asia.

A. Euphrates, Tigris, Kizil-Irmak, Sakaria, Mendere, Orontes, and Jordan.

Q. Name the principal mountain ranges.

A. Mountains of Armenia, Taurus, Anti-Taurus, and Lebanon.

Q. What are the chief exports?

A. Dried frnit, grain, coffee, silk, valonia, goat's hair, and opium.

Q. For what is Turkey-in-Asia chiefly noted?

A. For having been the place where  $\mathbf{h}_{i} \psi^{3} \mathbf{j}_{i}$ all the events mentioned in Scripture occurred.

Q. For what is Palestine chiefly noted ?

A. For having been the ancient land of the Israelites, and the seene of our SAVIOUR'S life and sufferings on earth.

Q. Point out and name the capital of Turkey-in-Asia.

.4. Smyrna, on the Ægean.

Q. Name the other chief cities.

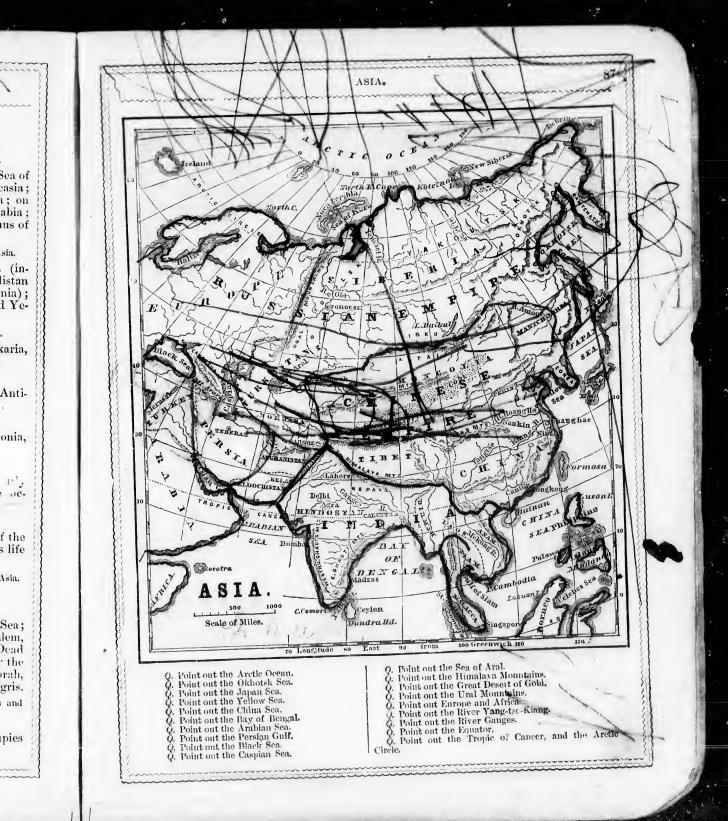
A. Trebizond and Sinope, on the Black Sea; Damascus, east of Anti-Lebanon; Jerusalem, between the Mediterranean and the Dead Sea; Mecca, the capital of Hedjaz, near the Red Sea; Medina, north of Mecca; Bassorah, near the Persian Gulf; Bagdad, on the Tigris.

Q. Point ont and state the position of Cyprus and Rhodes.

Q. By what country is Cyprus governed ?

A. The United Kingdom, which occupies it under treaty with Turkey.

86



#### 88 ARABIA—PERSIA, BELUCHISTAN, AFGHANISTAN, ETC.—HINDOSTAN, OR INDIA.

# LESSON 72.

### Arabia.

Q. Point out the boundaries of Arabia.

A. It is bounded ou the north by Turkeyiu-Asia; on the east by the Persian Gulf and Gulf of Omau; on the south by the Arabian Sea and Gulf of Aden; and on the west by Hedjaz and Yemen.

Q. What is peculiar about Arabia?

A. Though a large country, its rivers are small, as mountains extend all around the coast.

Q. What are the chief exports?

.4. Coffee, guins, spices, and fruits.

Q. For what is Arabia chiefly noted ?

A. For its sundy deserts, and as having been the scene of Mahomet's career.

Q. Name the principal divisions of Arabia.

A. Hadramaut, along the southern coast; Oman, on the Gulf of Omau; Bahrein, on the Persian Gulf; Nedjed, the Central region.

Q. Name the capitals of these divisions.

A. Makallah, on the Gulf of Adeu; Muscat, on the Gulf of Omau; Lachsa, and Riad.

Q. Where is Aden, and to whom does it belong?

A. It is about 100 miles east of the Strait of Bab-el-Mandeb; it belongs to Britain.

# LESSON 73.

# Persia, Beluchistan, Afghanistan, and Kafiristan.

Q. Point ont the position and boundaries of Persia.Q. What seas lie north of Persia and sonth of Belu-

chistan? A. The Caspian, north of Persia; and the

Arabian, south of Beluch tan.

Q. What strait connects the Persian Gulf and Gulf of Oman?

A. The Strait of Organz.

Q. What are the chief exports of Persia?

A. Silks, carpets, shawls, and opium.

Q. What is the native name for Persia ?

A. Iran.

Q. Name the principal lakes in Persia and Afghanistan.

A. Urumiah, in Persia, and Seistan, or Hannoon, partly in Persia and partly in Afghanistan.

Q. Name the chief monntain ranges.

A. The Elburz Monntaius, sonth of the Caspiau; the Suleiman Mountains, between Afghanistan and India; and the Hala Mountains, between Beluchistan and India.

AFGH

Porban

1 1

Q. What are these countries noted for?

A. Persia is noted for its ancient greatness, and the other states for their warlike tribes.

Q. Point out and name the capital cities.

A. Teherau, the capital of Persia; Cabul, the capital of Afghanistan; and Kelat, the capital of Beluchistan.

. Q. Describe Kafiristan and its situation.

A. It is a wild and mountainous, but fertile country, lying between north-eastern Afghanistau and Kashmere.

# LESSON 74.

#### Hindostan, or India.

Q. Point out the boundaries of India.

A. It is bounded on the north by the Himalaya Monutains; on the east by Burmah and the Bay of Bengal; on the south by the Iudian Ocean; and on the west by the Arabiau Sea, Beluchistau, and Afghanistau.

Q. Point ont and name its principal capes, gulfs, and bays.

Q. Point out and name its principal islands.

A. Ceylon, the Maldives, and the Laccadives.

Q. Point out and name its principal mountains.

A. The Himalayas at the north and the Ghauts at the sonth.

Q. Point out the principal rivers and their courses.

A. The Indus, Gauges, Tsaupu, or Bramahputra, Godavery, Krishna, and Nerbudda.

Q. What are the chief export.?

A. Cotton, opium. vice, wheat, hides, skins, indigo, jute, tea, coffee, wool, and raw silk.



an, or iu Af-

of the tween Moun-

itness, ibes.

Cabul, t, the

fertile Ighan-

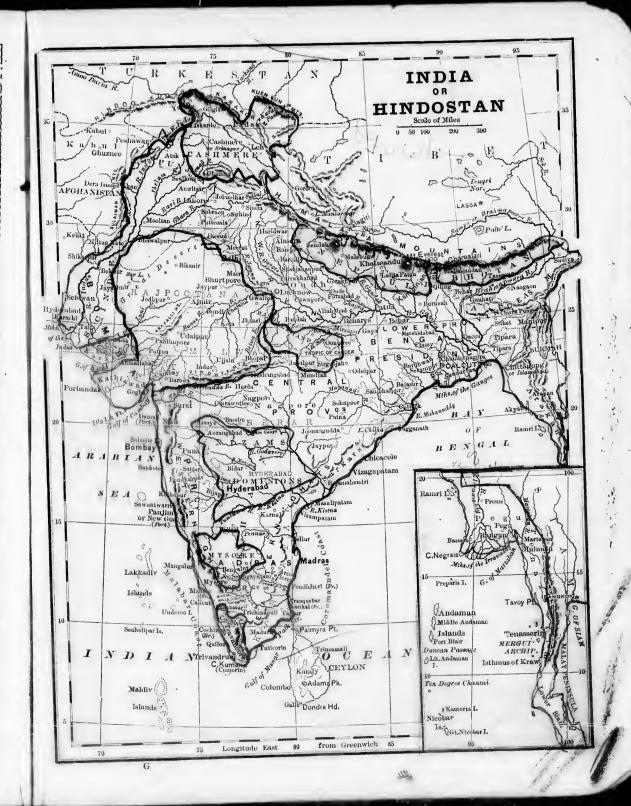
Himirmah oy the e Ara-

fs, and Lacca-

l the

ses.

amaha. skins, ilk.



# HINDOSTAN, OR INDIA-FURTHER INDIA-EMPIRE OF CHINA.

Q. For what is India chiefly noted ?

90

A. As being the largest and most valuable dependency of the British crown.

*Q* How is Hindostan divided ?

A. Into British Territory, Native or Feudatory States, and Independent States.

Q. Point ont and name the principal divisions or provinces of British India and their capitals.

A. 1. Bengal, Calcutta; 2. Assam, Gowhati;
3. North-West Provinces (including Onde), Allahabad; 4. Punjab, Lahore; 5. Central Provinces, Jubbulpur; 6. Bombay (including Sind), Bombay; 7. Madras, Madras; 8. Ceylon, Colombo.

Q. Name the principal Feudatory States.

A. Kashmere, the Rajput States, Indore, Bhopal, Gwalior, Guzerat, Hyderabad, Mysore, Cochin, Travancore, and Sikkim.

Q. Name the Independent States.

A. Nepaul and Bhotan.

Q. Name several of the chief cities of India besides the capitals.

A. Lucknow, Patna, Benares, Delhi, Agra, Bangalore, Umritsar, Surat, and Hyderabad.

Q. Point out and uame the chief uon-British European States of Hindostan.

A. Pondieherry, on the Coromandel coast (French); Goa, on the Malabar coast (Portuguese).

### LESSON 75.

#### Further India.

Q. Point out the boundaries of Further India.

A. It is bounded on the north by Assam and the Chinese Empire; on the east and south by the China Sea; and on the west by the Bay of Bengal and India.

Q. Name the principal divisions of Further India.

A. British Possessions; Burmah and Siam (between which are the Laos or Shan States); Malaya; Anam (including Coehin China); Cambodia; and Lower or French Coehin China.

Q. Name the British possessions in Further India.

A. British Burmah, the Andaman Islands, and Straits Settlements. Q. What does British Burmah Include ?

A. Aracan, Pegu, and Tenasserim, on the east coast of the Bay of Bengal.

ang

and

mos

its

Sh

to

H

SI

k

M

g

M

T

Т

Q. What do the Stralts Settlements include ?

A. Singapore, Malacca, Penang, and Wellesley Province.

Q. Name the capital cities of the States of Further India.

A. British Burnah, Rangoon; Straits Settlements, Singapore; Burnah, Mandalay; Siam, Bangkok; Laos, chief town, Changmai; Malaya, Perak; Anam, Hué; Cambodia, Pnompeng; Lower, or French Cochin China, Saigon.

Q. Name its principal rivers.

A. The Irawady, Saluen, Menam, and Mekong.

Q. Point out Capes Negrais, Romanla, and Cambodia.

# LESSON 76.

### The Empire of China.

 ${\cal Q}$  . Point out the position and boundaries of the Chinese Empire.

A. It is bounded on the north by Russiain-Asia; on the east by the Paeifie; on the south by the China Sea, Further India, and Hindostan; and on the west by Hindostan, Independent Turkestan, and Russiain-Asia.

Q. Point out and name the great divisions of the Chinese Empire.

A. China Proper, Tibet, Kashgaria, or Eastern Turkestan (reconquered and reannexed to the empire in 1877–78), and Mongolia (including Mantchooria and Corea).

Q. Point out and name its principal seas.

Q. Name its principal mountains.

A. The Altai, on the north, and the Hnnalaya, on the south; between these the Thianshan, Knen-hnn, and Karakornm Monntains; the Kinghan Mountains, in the east of Mongolia; Yungling Mountains, between China Proper and Tibet; the Nanling and Peling ranges running east through China.

EMPIRE OF CHINA-INDEPENDENT	TURKESTAN—EMPIRE OF JAPAN. 91
<ul> <li>Q. Name the principal rivers.</li> <li>A. The Tsanpu, or Brahmaputra, Chu-Ki-</li> </ul>	on the south by Afghanistan and Persia; and on the west by the Caspian Sea.
ang, or Cantou, Hoang-ho, Yang-tse-kiang, and the Aunoor (in part).	Q. What platean does the boundary between Inde pendent Turkestan and the Chinese Empire cross?
Q. Point ont and state the position of Hainan For- most, and the Loo Choo Islands.	A. The Pamir Platean, which has a gen eral elevation of about 15,000 feet.
Q. What are the chief exports of China?	Q. How is Independent Turkestan divided ?
A. Tea, rice, silk, porcelain, and nankeen.	A. Into the two khanates of Bokhara and
Q. For what is China chiefly noted?	Khiva.
A. For its vast population, its great wall,	Q. What is the political status of these khanates ?
its tea exports, and its porcelain or china.	A. They are nominally independent, bu really subordinate and tributary to the Rus
Q. Name its principal cities.	sian Empire.
A. Pekin, the capital; Canton, Nankin,	Q. Name the chief cities of Independent Turkestan.
Shanghae, and Ningpo.	A. Bokhara and Karshee, in the khanat
Q. Name the British possessions in China.	of Bokhara; and Khiva and Merv, in that o
A. The Island of Hong-Kong, eapital Vic- toria; Cowloon, a small peninsula opposite	Khiva.
Hong-Kong; and the small Lena Isles	Q. Point ont and name the chief river of Independen Turkestan.
Q. What other Enropeans have Chinese possessions ?	A. The Amu-Darya, or Oxus, which rise
A. The Portuguese have Macao.	in Lake Sirikol, and flows into the Sea of Aral. It formerly flowed into the Caspia
Q. Name the principal cities open to Enropean trade.	Sea, into which it has recently opened a
A. Canton, Amoy, Foo-chow, Ningpo,	outlet along its supposed aneient bed.
Shanohae, Swatow, Tien-tsin, Che-foo, Han-	
kow, Kin-kiang, Newenwang, Wenenow,	
Woo-hoo, and Ichang.	Lesson 78.
Q. Point ont the chief cities of Tibet.	The Empire of Japan.
A. Lhasa, or Lassa, the capital; and Shi-	
gatze.	Q. Name the principal islands of Japan.
Q. Point ont the chief cities of Mongolia. A. King-ki-tao, in Corea; Mookden, in	A. Niphon, Sikok, Kiu-siu, and Yess The southern part of Saghalien, two of the
Mantchooria ; Onrga, in Mongolia Proper.	Kurile Islands, and the Loo Choo Isles a
Q. Point ont the chief cities of Kashgaria, or Chinese Turkestan.	dependencies.
Turkestan.	Q. What are the chief exports ?
A. Kashgar, Yarkand, and Khotan.	A. Tea, silk, laequer-ware, rice, copper, at tobacco.
	Q. For what is Japan chiefly noted ?
	A. For its long seelusion from other 1
Lesson 77.	tions.
Independent Turkestan.	Q. Name its chief cities. A. Tokio, formerly called Yedo, the easter
	capital: Saikio, formerly called Kioto
Q. Point out and name the boundaries of Independent Turkestan.	Miako the western capital; Matsumal, Mat
4. It is bounded on the north by Russia-	gawa, Yokohama, Simoda, Osaha, Nagasa
in-Asia; on the east by the Chinese Empire;	and Hakodadi.

on the

d Wel-

f Further

its Setdalay ; Chang-Cam-Cochin

nd Me-

mbodia.


of the Russia-

c; on India, Hin-Russia-

of the

a, or rean-Mon-).

Hıma-Thiantains ; Mon-China Peling



PRINCIPAL ANIMALS ON THE CONTINENT OF AFRICA.

1, Mandril; 2, Baboon; 3, Lion; 4, Hyena; 5, Camel; 6, Cape Buffalo; 7, Giraffe; 8, Zebra; 9, Elephant; 10, Hippopotamus; 11, Ostrich; 12, Crocodile; 13, Cobra da Capello, a most venemous serpent.

# Lesson 79.

### The Continent of Africa.

Q. Point ont the position and boundaries of Africz.

A. It is bounded on the north by the Mediterranean; on the east by the Isthmus of Suez, the Red Sea, and the Indian Ocean; on the south by the Southern Ocean; and on the west by the Atlantie Ocean.

Q. Point out and name its capes, gulfs, and bays.

Q. Point out and name its principal rivers.

A. The Nile, Rufiji, Zambesi, Orange, Congo, Niger, and Senegal.

Q. Name the principal lakes.

A. Victoria Nyanza, Albert Nyanza, and Dembea; in the Nile Basin; Tanganyika (?) and Bangweolo, in the Congo Basin; Nyanja, or Nyassa, in the Zambesi Basin; Shirwa, south-east of Nyassa, and Ngami, near the centre of Southern Africa, have no outlet; Tchad, near the centre of Africa, has no outlet. It is doubtful whether Tanganyika has an outlet.

Q. Point ont and name the principal divisions of Africa.

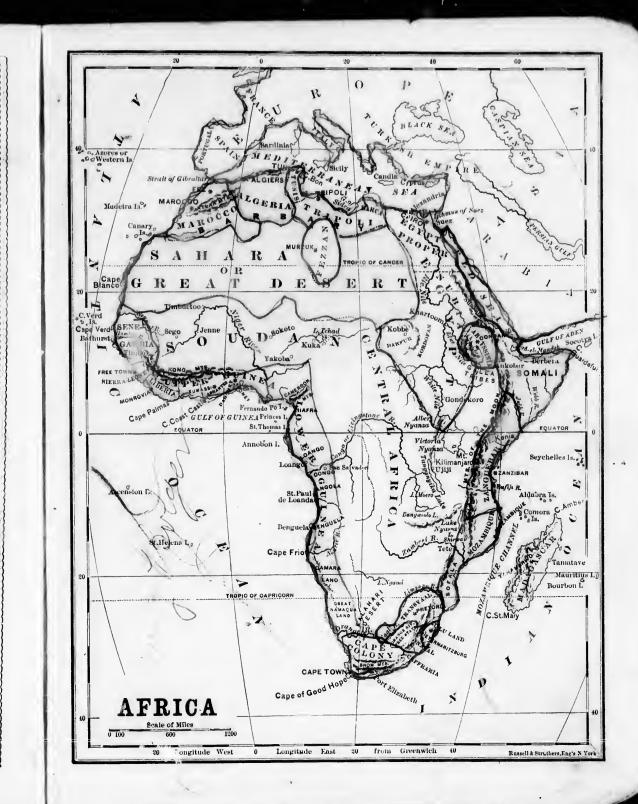
A. Northern Africa, North-Eastern Africa, Eastern Africa, Southern Africa, Western Africa, Central Northern Africa, and Central Southern Africa.

Q. Point out and name the principal islands.

A. Madagascar, Bourbon, Mauritius, Seychelles, and Socotra, to the east; St. Helena, Ascension, the Cape Verde, Canaries, Madeiras, and Azores, to the west.

Q. Point ont and name the principal monntains.

A. Mount Atlas, in the north-west; Kong Mountains, south of Soudan; Mountains of Abyssinia; Kenia and Kilima-njaro, 20,065 feet (the highest mountain in Africa), in Zanguebar; Bluc Mountains, west of Albert Nyanza Lake; Lupata Mountains, west of Mozambique; Drakenburg Mountains, west of



14

; 10,

tlet.

an

ns of

rica,

tern

tral

Sey-

ena,

dei-

ong

s of

065


ın

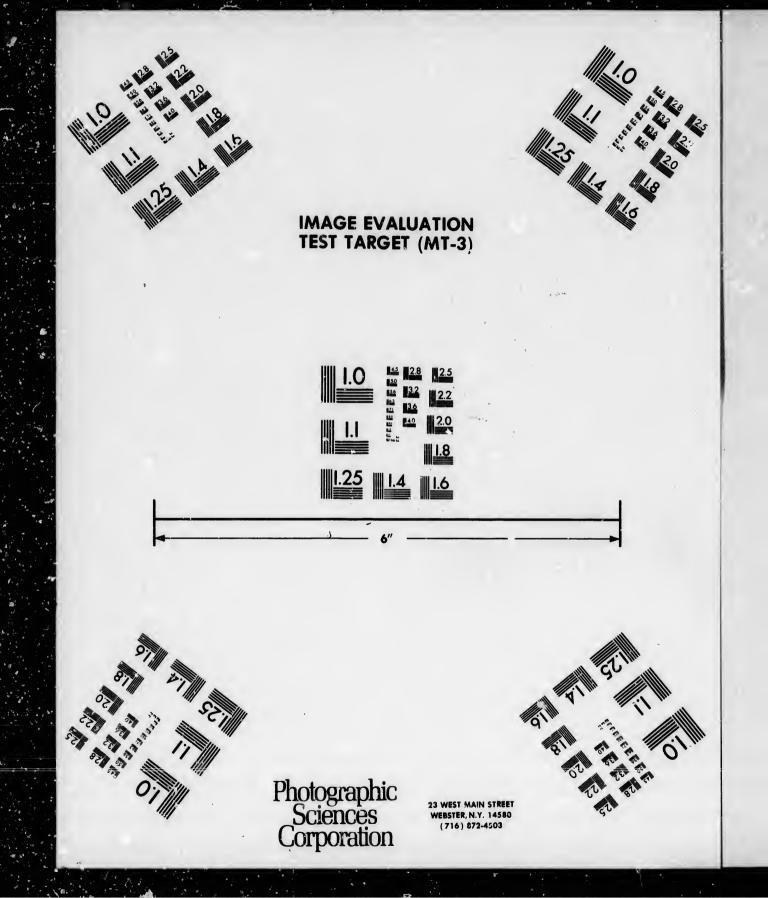
pert

of

t of

. 8%







94 NORTHERN AFRICA-NORTH-EASTERN AND EASTERN AFRICA-SOUTHERN AFRICA.

Natal; Nieuvelt Mountains, in Cape Colony; and the Cameroons in Biafm.

Q. What are the chief exports?

A. Cotton, rice, ground nuts postrich feathers, ebony, and ivory.

Q. For what is Africa chiefly beted?

A. For its vast extent, its almost unbroken coastline, its great River Nile, and its magnificent lakes.

Q. What countries lie north of the Sahara Desert ?

Q. Point out and name the countries which lie between the Sahara Desert and the  $F_{\ell}$  lator.

Q. Point out and name the countries which lie between the Equator and the Tropic of Capricorn.

Q. What countries lie south of the Tropic of Capricorn?

Q. Which are the principal rivers to the west of Africa ?

Q. Which are the principal rivers to the east of Africa?

Q. What sea separates Africa from Arabia?

Q. What large island lies off the south-east coast of Africa ?

# LESSON 80.

#### Northern Africa.

Q. Point out and name the four Barbary States in Northern Africa.

A. Marocco, Algeria, Tunis, and Tripoli, including its dependencies, Barca and Fezzan.

Q. What range of mountains runs through Marocco and Algeria ?

A. The Atlas range; from it the Atlantic Ocean is named.

Q. What islands lie off the Atlantic coast of Marocco?

A. The Madeiras, belonging to Portugal.

Q. What islands lie south of the Madeira Islands?

A. The Canaries, belonging to Spain.

Q. To whom do the Barbary States belong ?

A. Marocco is independent, Algeria belongs to France, Tunis is nominally subject to Turkey, and Tripoli is a pachalic of Turkey.

Q. What are the chief exports ?

A. Olive oil, fine leather, carpets, wool, wax, coral, and indigo.

Q. Point out and name the chief cities. -

A. Marocco, Fez Algiers, Tunis, Tripoli, and Mourzouk.

# Lesson 81.

### North-Eastern and Eastern Africa.

Q. Point out the countries of North-Eastern Africa.

A. Egypt, including Nubia, Kordofan, and Darfur; and the Abyssinian States.

Q. Point out the position and boundaries of each.

Q. What river runs through these countries ?

A. The celebrated River Nile.

Q. What sea lies to the east of Egypt?

A. The Red Sea.

Q. What isthmus lies north of the Red Sea ?

A. The Isthmus of Suez, through which passes the Suez canal, an important highway to India.

Q. Point out and name the capital cities of Egypt, Nubia, and the Abyssinian States.

A. Egypt, capital Cairo; Nubia, capital Khartoom; Abyssinian States, capitals Gondar, Adowa, and Ankobar.

Q. Point out and name the other principal city in Egypt.

A. Alexandria, the chief seaport.

Q. What are the chief exports?

A. Cotton, tice, wheat, indigo, opium, coffee, gums, and linseed.

Q. Point out the countries of Eastern Africa.

A. Country of the Somali and Gallas, Zanguebar, Mozambique, and Sofala.

Q. Point out the position and boundaries of each.

Q. Point out their chief capes.

Q. Point out and name their principal rivers.

A. Webbe, Jubb, Rufiji, Rovuma, and Zambesi.

Q. What are the chief exports?


A. Gold, copper, ivory, and fruits.

# LESSON 82.

#### Southern Africa.

Q. Point out and name the chief divisions of Southern Africa.

A. Cape Colony (including Cape Colony Proper, British Kaffraria, Basutoland, Griqua Land East, Griqua Land West, and Transvaal), Natal, Zulu Land, Orange River Free State, Country of the Bechuanas, and Country of the Hottentots.



? h which

3 ?

highway of Egypt,

capit**al** als *Gon*-

y in Egypt.

um, cof-

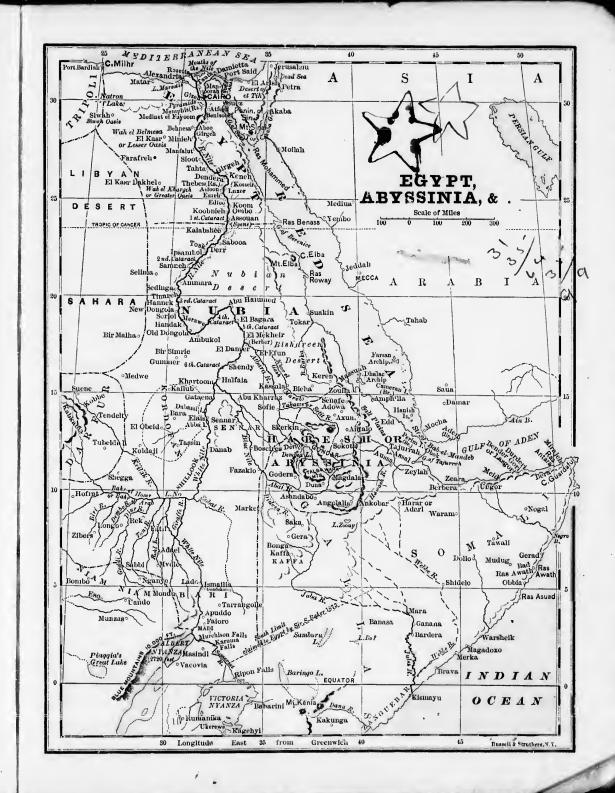
as, Zaneach.

. 1**a, an**d

Southern

Colony Griqua Transer Free Country

~~~~~



SOUTHERN AFRICA-WESTERN AFRICA.

Q. What river separates Zulu Land from Mozambique?

A. The Limpopo.

Q. What river separates Cape Colony from Griqua Land West ?

A. The Orange River.

Q. Where is the country of the Hottentots?

A. It extends from the Orange River to Cape Frio, and eastward from the eoast to the Kalahari desert and Lake Ngami.

 $Q. \ \mbox{Point ont the chief divisions of the country of the Hottentots.}$

A. Ovampo, Damara, and Great Namaqua Land.

Q. What are the chief exports of Sonthern Africa ?

A. Wool, hides and skins, copper ore, ivory diamonds, and ostrich feathers.

Q. Point out and name the capitals of the British colonies.

A. Cape Town is the capital of Cape Colony, and Pietermaritzburg, of Natal.

LESSON 83.

Western Africa.

Q. Point out and name the chief divisions of Western Africa.

A. Senegambia, Upper Guinea, and Lower Guinea.

Q. Point out and state the position of Senegambia.

A. It extends from the Sahara in the north, to Sherboro Island and Upper Guinea on the south, and from the Atlantie in the west, to Soudan in the east.

Q Point out and name the chief divisions of Sene-

A. Native, British, French, and Portuguese Senegambia.

Q. Which are the principal native states ?

A. Those of the Foolahs, Jaloops, and Mandigoes.

Q. Point out and name the British settlements in Senegambia.

A. Sierra Leone, capital Freetown; and Gambia, capital Bathurst.

Q. What are the chief exports of Senegambia ?

A. Timber, hides, ground nuts, wax, ivory, and palm oil.

Q. Point ont and name the principal rivers.

A. The Senegal and the Gambia.

Q. Point out and state the position of Upper Gninea.

A. It extends from Sherboro Island to the Cameroon Mountains, and from the Kong Mountains to the Gulf of Gninea.

Q. Point out and name the chief divisions of Upper Guinea.

A. Liberia (a republic of freed American slaves), Ashantee, Fanti, Dahomey, Yariba, Benin, and Old Calabar.

Q. What names are given to different parts of the coast of Upper Gninea ?

A. Grain Coast, Ivory Coast, Gold Coast, and Slave Coast.

Q. How are these countries governed?

A. The Gold Coast Settlements, the Island of Lagos, and the adjacent territories on the Slave Coast, by the British; the others are independent.

Q. What are the chief exports ?

A. Gold dust, palm oil, ivory, and gum.

Q. Name and point out the chief towns.

A. Cape Coast Castle (British); Monrovia, capital of Liberia; Coomassie, eapital of Ashantee; Abomey, capital of Dahomey.

Q. Point out and state the position of Lower Guinea.

A. It extends from the Cameroon Mountains to Cape Frio, and from the Atlantie on the west to the Unexplored Region on the east.

Q. Point ont and name the chief divisions of Lower Guinea.

A. Biafra, Loango, Congo, Angola, and Benguela.

Q. Which of these divisions are subject to Portugal?

A. Angola and Benguela.

Q. Point ont and name the chief towns in Lower Guinea.

A. Loango, San Salvador, St. Paul de Loanda, and Benguela.

Q. Point out and name the principal rivers.

A. The Congo, or Livingstone, and the Coanza.

96

CENTRAL NORTHERN AFRICA-LESSON 84. , ivory, Central Northern Africa. Q. Point out the chief divisions of Central Northern Africa. A. The Sahara; and Soudan, or Nigritia. Gninea. Q. Point out the position and boundaries of the to the Sahara. Kong A. It is bounded on the north by the Barbary States; on the east by Egypt; on the of Upper south by Soudan; and on the west by the Atlantic. nerican Q. What are fertile tracts in the Sahara called ? Yariba, A. Oases. Q. Name three of the chief oases. s of the A. Gadames, Agades, and Agably. Q. How many great caravan routes cross the Sahara ? Coast, A. Two; one from Marocco to Timbuctoo, and the other from Mourzouk to Agades, where it diverges to Timbuctoo and Sekoto. Island on the Q. Point out and state the position of Sondan. ers are A. It is bounded on the north by the Saha-

ra; on the east by Kordofan; on the south by Central Southern Africa and Guinea; and on the west by Senegambia.

Q. Name the best known cities in Soudan.

A. Tunbuctoo, Sego, Sokoto, Kano, Kouka, and Angornou.

Q. How many known independent states are in Son-dan?

A. About sixteen.

ım.

y.

irovia,

tal of

ulnea.

Moun-

tlantic

on the

Lower

, and

tugal?

Lower

le Lo-

d the

Q. Point out and name the largest lake in Sondan.

A. Lake Tchad, or Tsad, which receives the rivers Shari and Wanbe. It has no outlet.

LESSON 85.

Central Southern Africa.

Q. Point out and name the great divisions of Central Southern Africa.

A. The unexplored region, south of Soudan; the Lake region, west of Zanguebar; and the Zambesi region, west of Mozambique.

Q. Point out and name the great lakes in the Lake region.

A. Victoria Nyanza, discovered by Speke, in 1859; Albert Nyanza, by Baker, in 1864; Tanganyika, by Burton, in 1859. G 1

Q. Point out and name a large kingdom south of Lake Victoria L'yanz.

A. Unyamuezi, & out the size of Sectland.

-97

Q. What countries lie between Victoria and Albert Nyanza?

A. Uzinza, Unyoro, and Uganda.

 $Q_{\rm c}$ Point ont and name the country east of Tanganyika Lake.

A. Ujiji.

in all h

Q. What countries lie south and west of Lake Tanganyika ?

A. Marunga and Manyuema.

Q. What country in the Zambesi region lles between Lake Ngami and the Zambesi ?

A. Mokololo country, capital Linyanti, on the Chobe, a tributary of the Zambesi.

Q. What lake is drained by the Shire into the Zambesi?

A. Lake Nyassa, or Nyanja, discovered by Livingstone, in 1861.

Lesson 86.

The Islands of Africa.

Q. Point out and name the principal islands of Africa.

A. Madagascar, St. Helena, Ascension, Fernandol Po, the Canaries, the Madeiras, and the Azores.

Q. Point out and name the principal British Islands

A. Mauritius, the Seychelles, Amirantes, and Socotra, to the east, and St. Helena and Ascension to the west of Africa.

Q. Point out and name the French Islands.

A. Bourbon, Ste. Marie, Nossibé, and Mayotta.

Q. Point out and name the two principal Spanish Islands.

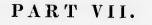
A. The Canaries and Fernando Po.

Q. Point out and name the Portugneso Islands.


A. The Madeiras, the Azores, the Cape Verde (the last lying off Cape Verde), and St. Thomas and Prince's Island, in the Gulf of Guinea.

Q. Is Madagascar independent? Name its capital.

A. It is independent. Tananarivo, in the centre, is its capital.



LESSONS ON AUSTRALIA AND OCEANIA.



PRINCIPAL ANIMALS IN OCEANIA.

1, Kangaroo Rat; 2, Male Kangaroo; 3, Female Kangaroo; 4, Duck-billed Platypus; 5, Sheep; 6, Lyre Bird: 7, Cockatoo; 8, Argue Pheasant; 9, Vulture; 10, Emu; 11, Cassowary; 12, Apteryx, or Wingless Bird; and 13, Black Swan.

Lesson 87.

Oceania.

Q. Point out the four great island groups of Oceania. A. Anstralasia, Malaysia, Micronesia, and Polynesia; these again are subdivided.

LESSON 88.

Australasia.

Q. Point out the position of Australasia.

The Walik a

 $Q\!\!\!\!$. Name the continent and the principal islands in this division.

A. The Continent of Australia; and Tasmania, New Zealand, New Guinea, Saloman Islands, New Hebrides, and New Caledonia.

Q. Name the principal possessions of Great Britain in Australasia.

A. Australia, Tasmania, and New Zealand.

Q. Point out the position and boundarles of Australia.Q. Point out and name its capes and gulfs.

Q. Into what colonies is it divided ?

A. Into West Australia, Sonth Australia, Victoria, New South Wales, and Queensland.

Q. Point out and name the capital cities.

A. Perth, of West Australia; Adelaide, of South Australia; Melbourne (the largest city in Australia, population about 250,000), of Victoria; Sydney, of New South Wales; and Brisbane, of Queensland.

Q. Point out and name its principal mountain range.

A. The Dividing Range, which extends from Cape Wilson, in the south, to Cape York, in the north.

Q What is the southern portion of this chain called ?

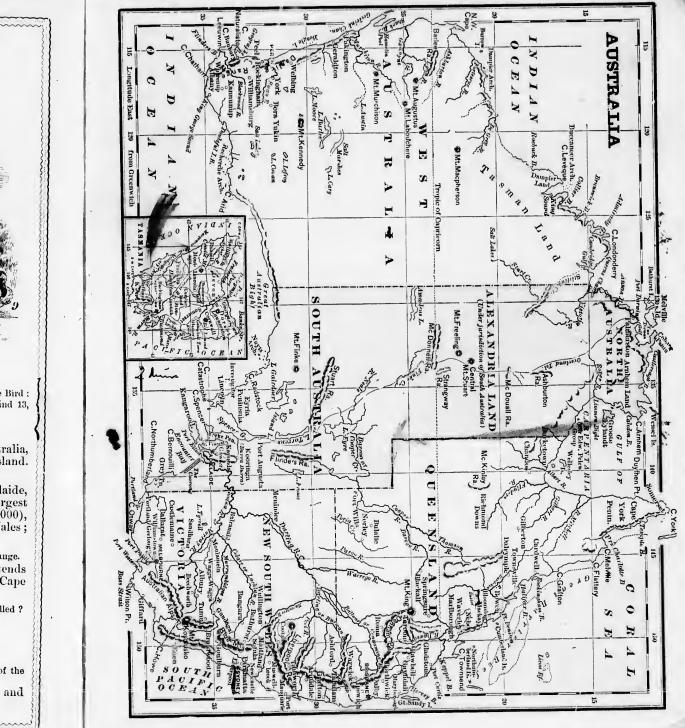
A. The Australian Alps.

Q. What is the range called farther north?

A. The Blue Mountains.

Q. What names are given to this range north of the Blue Mountains ?

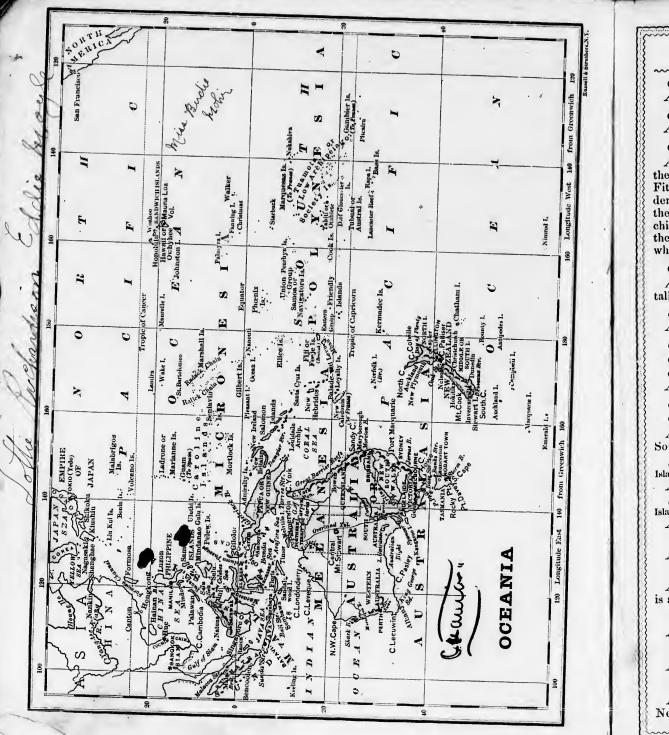
A. The Liverpool, New! England, and Fletcher Ranges.



unge. ends Cape

lled ?

and



the Fit der the chi the wh

 \mathbf{So}

Isla

Isla

is a

Ne

AUSTRALASIA-MALAYSIA.

O. What ranges run along the west coast?

A. Victoria, Herschel, and Darling.

Q. What range east of Spencer Gulf runs north

A. Flinders Range.

5

rota

3

Longi

69

3

Green

lrom

€

Fast

20

100

Q. Point out and name the principal rivers.

A. The Murray, with its chief tributaries, the Darling and the Murrumbidgee; the Fitzroy, which falls into Keppel Bay; the Flinders and Roper into the Gulf of Carpentaria; the Victoria into Queen's Channel; the Murchison and Swan into the Indian Ocean; and the Barcoo, or Victoria, a continental river which falls into Lake Eyre.

Q. What are the chief exports?

A. Wool, gold, copper, tin, preserved meat, tallow, and hides.

Q. For what is Anstralia chiefly noted?

A. For its gold, and its flocks and herds.

Q. Point out the position and boundaries of Tasmania.

Q. Point ont and name the principal capes and straits.

- O. Point out and name the capital city.
- A. Hobart Town.

Q. Point out the position of New Zealand.

Q. Name the principal islands in the group.

A. North Island; Middle Island; and South, or Stewart's Island.

Q. What strait separates North Island from Middle Island ?

A. Cook Strait.

Q. What strait separates Middle Island from Stewart's Island ?

A. Foveaux Strait.

Q. Name the longest river.

A. Waikato, in North Island.

Q. Name the largest lake.

A. Lake Taupo, in. North Island; its area is about 200 square miles.

Q. Point out and name the capital city.

A. Wellington on Port Nicholson.

Q. Point out and name the three other principal ports.

A. Auckland, Dunedin, and Lyttleton.

Q. Name the principal groups of the Papuan Islands.

A. Papua, or New Guinea, Salomon, and New Hebrides.

15 record LESSON 89.

Malaysia.

Q. Point ont the position of the Malaysia group.

Q. By what other name is Malaysia culled ?

A. Eastern, Indian, or Asiatic Archipelago.

Q. Name the five principal groups of Malaysia.

A. The Sunda Islands, Borneo, Celebes the Moluccas, or Spice Islands, and the Philippines.

Q. Name the principal Dutch islands in Malaysia.

A. Java, the Moluccas, and parts of Sumatra, Borneo, Celebes, Papua, and Timor.

Q. Point ont the island of Sumbawa, and state for what it is remarkable.

A. It is one of the Sunda Islands, lying to the cast of Java and to the south of Celebes. It is remarkable for the volcano of Tomboro (9522 feet), which, m 1815, gave vent to perhaps the most terrific volcanic eruption on record.

Q. Name the chief town in Dutch Malaysia.

A. Batavia, in Java, an important seat of commerce; population about 250,000.

Q. Name the Spanish islands in Malaysia.

A. The Philippines, a group of two large and about twelve hundred smaller islands.

Q. Name the capital of the Philippines.

A. Manila, on the Island of Luzon, a great seat of trade; populate about 230,000.

Q. Name the principal Portugues and.

A. Timor, in part.

Q. Name the British islands in Malaysia.

A. Labuan, and part of Borneo.

Q. What are the chief exports of the Malayan Archipelago?

A. Sngar, coffee, rice, indigo, spices, tobacco and eigars, manilla hemp, gutta percha, and the tropang, or sea cucumber, an invertebrate marine animal, largely exported to China as an article of food. MICRONESIA-POLYNESIA, OR SOUTH SEA ISLANDS.



Q. Point out and state the position of Micronesia.

A. It extends from the Equator to 28° N. latitude, and from the Philippine Isles to and including the Sandwich Isles.

Q. Point out and name the principal groups.

N. The Bonin Islands; Ladrone, or Marianne Islands; Caroline and Pelew Islands; Marshall, or Mulgrave Archipelago; and the Sandwich Islands.

Q. Which is the most important of these groups ?

A. The Sandwich Islands, the natives of which have advanced in civilization. Capital Honolulu, on Oahu Island.

Q. Point out and name the largest of the Sandwich Islands.

A. Hawaii, or Owyhee, where Captain Cook was killed, in 1779.

Q. For what is Hawaii remarkable?

A. For its volcanoes, the principal of which are Mauna Rea, 13,950 feet, and Mauna Loa, 13,760 feet.

Lesson 91.

Polynesia, or South Sea Islands.

Q. State the position of Polynesia. /

A. It forms the south-east portion of Oce-

Q. Point out and name the principal groups.

A. Fiji Islands; Samoa, or Navigators Islands; Tonga, or Friendly Islands; Hervey, or Cook's Island; Society Islands; Austral Islands; Low Archipelago; Marquesas; and Easter Island.

Q. Which of these groups belong to Britain ?

A. The Fiji Islands.

Q. What are their chief productions?

A. Cotton, sugar, cocoanuts, and bread fruit.

Q. Point out and name the largest of the Society Islands.

A. Tahiti, or Otaheite, "the gem of the Pacific."

Q. What nation claims a protectorate over these islands?

A. The French, who also claim the Low Archipelago and the Marquesas.

Q. What island in the Low Archipelago is of interest?

A. Pitcairn's Isle, the refuge of the Mutineers of H. M. ship "Bounty," in 1790.

Q. What is there remarkable respecting Easter Island?

A. There exist on it multitudes of rude stone statues, some of them of colossal size, and standing on long platforms of Cyclopean masonry. The present inhabitants have no tradition of the race that made them. Similar ancient monuments exist on many other of the Pacific islands.

102

Bude 1 Onche 3 PD May rs Islervey, 21. ustral ; and nex Cano bread Society f the Hame Lesson these (oral no- I speak. oration, orator, Low 05. a bone assify-ossification ton (b) terest? orisn. an egg. wal, ovary-Muti-Derive - incadeularble, sland? capo. Stake, cons. 9 sing pieces to rude 2) Quyou l size, opean e no En Quelec Impatient, Iretrievakte milar er of Immense. Incense: 4 Impromptie, Incision Iciche, Impassible Interred. magine 1gth History 118 Ht 86 miterow Myowit Euclish 21.-Physiology-VAS A man

