CIHM Microfiche Series (Monographs) ICMH
Collection de
microfiches
(monographies)



Canadian Institute for Historical Microreproductions / Institut canadian de microreproductions historiques

(C) 1995

# Technical and Bibliographic Notes / Notes technique et bibliographiques

The Institute has attempted to obtain the best original L'Institut a microfilmé le meilleur examplaire qu'il lui a copy available for filming. Features of this copy which été possible de se procurer. Les détails de cet exemmay be bibliographically unique, which may alter any of plaire qui sont peut-être uniques du point de vue biblithe images in the reproduction, or which may ographique, qui peuvent modifier une image reproduite, significantly change the usual method of filming are ou qui peuvent exiger une modifications dans la méthchecked below. ode normale de filmage sont indiqués ci-dessous. Coloured covers / Coloured pages / Pages de couleur Couverture de couleur Peges damaged / Peges endommagées Covers damaged / Couverture endommagée Pages restored and/or laminated / Pages restaurées et/ou pelliculées Covers restored and/or laminated / Couverture restaurée et/ou pelliculée Pages discoloured, stained or foxed / Peges décolorées, tachetées ou piquées Cover title missing / Le titre de couverture manque Peges detached / Pages détachées Coloured maps / Certes géographiques en couleur Showthrough / Transparence Coloured ink (I.e. other than blue or black) / Encre de couleur (i.e. eutre que bleue ou noire) Quality of print varies / Qualité inégale de l'impression Coloured pletes and/or illustrations / Planches et/ou illustrations en couleur Includes supplementary materiel / Comprend du matériel supplémentaire Bound with other meterial / Relié avec d'eutres documents Peges wholly or partially obscured by errata slips, tissues, etc., heve been refilmed to Only edition evailable / ensure the best possible image / Les pages Seule édition disponible totalement ou partiellement obscurcles par un feuillet d'errata, une pelure, etc., ont été filmées Tight binding may ceuse shadows or distortion à nouveeu de feçon à obtenir le meilleure along Interior mergin / Le reliure serrée peut Imege possible. causer de l'ombre ou de la distorsion le long de le marge intérieure. Opposing peges with verying colouretion or discolourations ere filmed twice to ensure the Blank leaves edded during restorations may appear best possible imege / Les pages s'opposant within the text. Whenever possible, these heve ayant des colorations veriables ou des décolbeen omitted from filrning / II se peut que certaines orations sont filmées deux fois afin d'obtenir le pages blanches ejoutées lors d'une restauration melleur image possible. apparaissent dans le texte, mais, lorsque cela était possible, ces pages n'ont pas été filmées. Additional comments / Commentaires supplémentaires: This item is filmed at the reduction ratio checked below/ Ce document est filmé au taux de réduction indiqué ci-dessous. 10x 14 X 18X 22X 26 X 30 x

20 X

28X

32 X

The copy filmed here has been reproduced thanks to the generosity of:

National Library of Canada

The images appearing here are the best quality possible considering the condition and legibility of the original copy and in keeping with the filming contract specifications.

Original copies in printed paper covers are filmed beginning with the front cover and ending on the lest page with a printed or illustrated impression, or the back cover when appropriate. All other original copies are filmed beginning on the first page with a printed or illustrated impression, and ending on the lest page with a printed or illustrated impression.

The lest recorded freme on each microfiche shell contain the symbol —— (meening "CONTINUED"), or the symbol  $\nabla$  (meening "END"), whichever epplies.

Mepe, pletes, cherts, etc., mey be filmed et different reduction retios. Those too lerge to be entirely included in one exposure ere filmed beginning in the upper left hend corner, left to right end top to bottom, es meny fremes es required. The following diegrems illustrete the method:

L'exempleire filmé fut reproduit grâce é le générosité de:

Bibliothèque nationale du Canada

Les images suiventes ont été reproduites avec le plus grand soin, compte tanu de le condition et de le nattaté de l'exampleire filmé, et en conformité avec les conditions du contrat de filmage.

Les exempleires originaux dont le couverture en pepier est imprimée sont filmés en commençent par le premier plet et en terminent soit par le dernière pege qui comporte une empreinte d'impression ou d'illustretion, soit per le second plet, selon le cas. Tous les eutres exempleires origineux sont filmés en commençent per le première pege qui comporte une empreinte d'impression ou d'illustretion et en terminent per le dernière pege qui comporte une telle empreinte.

Un des symboles sulvents eppereître sur le dernière image de chaque microfiche, selon le ces: le symbole -- signifie "A SUIVRE", le symbole V signifie "FIN".

Les certes, plenches, tebleeux, etc., peuvent être filmés é des taux de réduction différents. Lorsque le document est trop grend pour être reproduit en un seul cliché, il est filmé à pertir de l'engle supérieur geuche, de geuche à droits, et de heut en bes, en prenent le nombre d'Imeges nécessaire. Les diegremmes suivents Illustrent le méthode.


1	2	3

1	
2	
3	

1	2	3
4	5	6

#### MICROCOPY RESOLUTION TEST CHART

(ANSI and ISO TEST CHART No. 2)





#### APPLIED IMAGE Inc

1653 East Main Street Rochester, New York 14609 (716) 482 - 0300 - Phone

(716) 288 - 5989 - Fax





# **Prospectus**

# OTIMESS... Gold Mining Co. of Ontario, Limited

Rat Portage Mining District

Toronto, Ont.

TN414 C2 P75 19002

# PRINCESS GOLD MINING GO.

## OF ONTARIO, Limited.

NON-PERSONAL LIABILITY.

Incorporated under the Ontario Joint Stock Companies Act and the Mining Act of 1894.

CAPITAL . . . \$500,000

#### DIRECTORS:

EWEN MACKENZIE (Toronto Rallway Co.) President IOHN FLETT, Wholesale Merchant, Vice-President HENRY O'BRIEN, Barrister HENRY LOWNDES, Wholessie Merchant THOMAS SHORTISS, Esq.

#### FINANCIAL AGENTS AND STOCK TRANSFER OFFICE:

THE ANGLO-CANADIAN MINING EXCHANGE, (Ltd.), Room 106, McKinnon Building, Toronto.

#### SOLICITORS:

ROBINSON, O'BRIEN & GIBSON, 74 Church St., Toronto


#### BANKERS:

THE BANK OF TORONTO

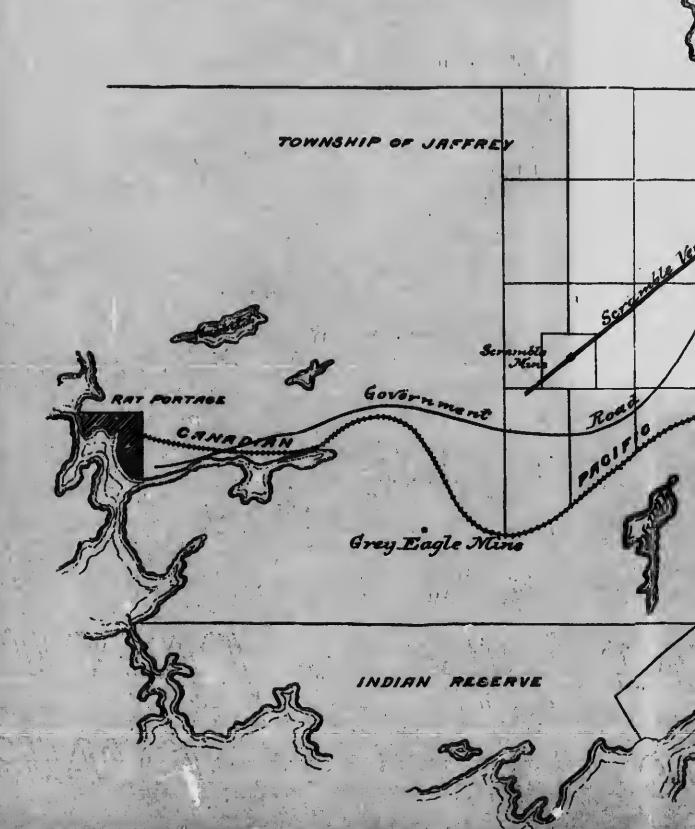
#### SECRETARY:

J. R. McKENZIE, Room 106, McKinnon Building, Toronto





# PLAN SHOWING LOCATION OF THE PRINCESS MINE.



Black Surgeon Lake MAYCOCK ROSSLAINE McHeliar Prince Mines Mine Bad Mine scale 4+ Mile to 1 Inch Morris Mine . Pearson Mine Rat Portage Mines

# PELAN SHOWING LOCATION OF THE PRINCESS MINE.

TOPPINGS OF STANSFORM

Twife

A who a some

and the state of t

# FINANCIAL.

The Capital of \$500,000 consists of 50,000 Shares of NON-ASSESSABLE Stock of \$10.00 each.

15,000 Shares are Treasury Stock, to be used for development, erection of buildings, purchase of machinery, paying balance of purchase money, and for such other purposes as may be in the general interest of the Shareholders.

Of this Treasury Stock 10,000 Shares are now offered to the public for a short time at 25c. on \$1.00.

T will require about \$10,000 to open up the shafts and produce ore for crushing, and about \$10,000 more will be required for machinery, buildings, etc., next spring. When this is done it may reasonably be expected that the mine will be upon a paying basis.

The capitalization has been kept low and the dividend earning power will be correspondingly great. The American plan would have been to capitalize such a property as this at about \$2,000,000 and sell stock 7 to 10c., but the owners preferred to put the price at a sum which may reasonably be supposed to be within its value when developed.

THIS STOCK IS NON-ASSESSASLE BY STATUTE,

# THE LOCATION AND ITS SURROUNDINGS.

THE PRINCESS Mine is situated on Location 118 D, on Black Sturgeon Lake, 2½ miles north of Rossland Station on the C.P.R., and 7½ miles from Rat Portage, to which there is a good road from the Mine, and water communication from Rossland.

Our information as to this property (consisting of 153 acres) is derived from the reports hereinafter appearing.

Accessibility. The accessibility of this and other mines in the Rainy River district, and the Accessibility. richness of the ore and its free milling qualities, which make it so easy of reduction, are now attracting the attention of capitalists to the mines of Ontario, in preference to the more expensive and inaccessible mines of British Columbia.

Adjoining the Princess Mine to the north-east, and only 250 feet distant, is the Benson shaft, 35 feet deep, on the Haycock Mine. This mine has just been sold for a large sum, and a company is being formed for its development.

Immediately to the south-west of the Princess is the El Divir Mine, on which is a shaft 60 feet deep, situated close to the south-western line of the Princess.

These shafts show exactly the same quality of ore as that taken from the famous Scramble Mine, which Mr. Williams (see p. 9) puts at the conservative average of \$30 per ton, but which appears by a report of Mr. Halstead, manager of the Scramble, to show \$64, the lowest grade being \$12.60.

# THE ORE BEDS AND THEIR ASSAYS.

THERE are two parallel veins on this property, one of from four to six feet, and the other tweive to twenty in width. The main vein is a continuation of that which is now being extensively worked with great results by the Scramble Mining Company. This vein is one of the largest in Ontario or British Columbia, being scramble Mine. This mine is now being fully equipped for the production of ore in large quantities.

Eight assays have been made from the Princess and the two adjoining mines, by Mr. J. F. Latimer, Assayer, Toronto, with the following results:

			and results;				
Sı	peoimen	No.	1				
	- 11	- 11	2	<b>\$2,746</b>	00	per	ton.
	••	**	3	52	50	**	44
Donate C	4.	- 11	4	233	00	14	**
Result of Assays.	14	16	5	2	50	**	61
	44	*1	6	3	00	- 0	41
	64	14	7	113	66	- 11	**
	- u	**	8	47	60	**	14
I equipa				26	46	64	14

Leaving out No. 1 specimen, which is phenomenal, the average of the rest of the assays is \$68.38.

Cost of Production.

The cost of mining and milling of this "free milling" ore will not exceed \$5 per ton (Mr. Halstead puts it at \$2.50). In Rossland, B.C., where the ore is "refractory," the cost is said to be from \$18 to \$20 per ton.

#### EXPERT EVIDENCE.

T is interesting to note the history of the discovery of this mine, and the cumulative evidence as to the value of this property.

Discovery of the Location by Mr. Wallace.

It was discovered in 1894 by Mr. Wallace, a well known mining expert, whose reputation at the Ontario Bureau of Mines is of the highest. In his letter, dated October 20th, 1894, he thus speaks of Location 118 D (Princess Mine):—

"I wish to bring to your immediate attention a property adjoining yours to the east, as I have in the above sketch, and would strongly recommend you to have a survey made of it without delay. I traced the vein as I have shown on your property, and discovered a splendid outcropping vein, a true

fissure, about eight feet in width, for upwards of 2,000 feet, and took samples of the vein matter which was rich in free gold, but as I had no tools to put in some work, only a prospecting pick, I could do no work. I have had a very large e: perience in mining over a period

His Prophecy. of forty years, and I do not he sitate to say that I never saw a more promising vein, and I have no doubt but when work has been done will prove a perfect BONANZA GOLD PROPERTY. I am prepared to stake my mining reputation on the result."

Mr. S. V. Halstead, of Rat Portage, now the manager of the Scramble Mine, thus writes of the Princess Location (118 D), in a letter dated June 11th, 1896.

Mr. S. V. Halstead's opinion of the Princess. "Yours of the 8th at hand, and I hasten to reply by to day's mail. Do you know that the vein on 118 D, as you have it marked, is on a straight line and is a continuation of the Scramble vein, of which you must have heard. I mail you a copy of The Colonist, with an article marked relating to the Scramble. This will save at present from giving you an account myself. For the last four months, I think, and it is generally thought, that there is nothing found in the country greater than the Scramble. The vein, though seldom showing on the surface, is straight for miles east and west, and every-

thing is taken up for eight miles on the line of the vein. At every place that it is found it shows a width of from twenty to thirty feet and more, and in some places it is wonderfully rich. It has been found, and is taken up, directly east of 118 D [now the Haycock Mine], and the vein is wonderfully rich there."


The following letter from Mr. Halstead, dated September 18th, 1896, was in answer to one asking as to the ore of the Scramble Mine. He says:

The ore on the Scramble Mine.

"I presume that what you particularly desire to know is the value of the ore as we have found it by the various tests made. I may say that from about 22 tests made from ore taken from the shaft, the average value has been over \$64 per ton. This includes assays and tests by various processes from samples of 5 lbs. up to two-ton shipments, and also includes the richest ore along with the lowest grade. From a 21/2-ton lot treated in Waverley, N.J., exclusive of any of the rich ore, and being what we considered the lowest grade, the result was \$12.60 per ton, and this is the basis upon which we estimate the value of our ore body. These very rich chutes or pockets may or may not be continu-

ous or of frequent occurrence. If they are, the average value will of course be greatly increased, but in my experience I have learned that it is very unsafe to calculate upon anything beyond what development work actually determines."

The assays and the following report of Mr. Williams, which carries conviction with it, are ample justification of the opinions above advanced.



# - PROPOSED PLAN OF DEVELOPEMENT

# ON PRINCESS GOLD MINE 118 D. .

JA 1 Love?

Nº 2 Level

EL DIVIR

Nos Enafe +30:0- 3 Nº 1 Shaft North Boundary BENSON

1 1 2-104711 ---- 11 , WILL C

## REPORT OF MK WILLIAMS, MINING ENGINEER.

THIS property has recently been inspected by Mr. Z. J. S. Williams, Mine gentleman of wide experience in gold mining in all parts of the world mem. hereafter given.)

His report on the Princess dine (118 D) which is given in full, speaks to itself:

"I have carefully examined Mining Location 118 D, and now beg to about the following report:

Description of Property.

This Location, containing 153 acres, is situated north of the C. P. R silven seven and a half miles east of Rat Portage, and distant about two and a half miles north of Rossland station. The property is bordered on the south by the El Divir Mine, on which a shaft has been sunk on one of the veins (as shown on accompanying plan) to the depth of 70 feet, with very satisfactory results, the ore averaging in value \$25 per ton; and to the north by the fear-

son Location, lot 11 in Concession 6, Township of Jaffray.

Veins and Ores. Still farther to the south-west than the El Divir is the famous Scrambe Mine, opened on the same vein that runs through the 118 D property. The they have a shaft down 60 feet, and a cross cut through the vein, proving the 40 feet in width, of an average yield of \$30 ore, some of the sample aying as high as \$1,500 per ton of 2,000 lbs. This Company are now making

preparations to put in a 20-head stamp mill.

I traced the vein formation (which is in the contact between chloretic slate and granite) from the Scramble Mine, through the El Divir to the location 118 D, through which it passes the whole south-east portion of the property (as shown on plan) to the Benson shaft, now down 30 feet with good results. At this point the vein is covered by 30 feet of sand and boulders, but as the vein crops out still further north there is no difficulty in locating the vein at any point on its continuation through the different locations.

Benson's shaft is only 250 feet from the north boundary line of Location 118 D.

Two Parallel Veins. This property has also a parallel vein 250 feet north of the main vein, varying from 4 feet to 6 feet in width of good grade ore, about \$20 per ton, and which will, in all probability, be found to be part of the main vein in depth, but too little has yet been done on either of these veins to correctly determine their true dip.

Facilities for Working. To the north of the Location is Black Sturgeon Lake, where there is a magnificent mill site, with a good grade from the points on plan marked P. S. (viz., proposed shafts), from which an incline tramway can be laid, the full cars of ore bringing up the empties from the mil!.

There is ample wood on the Location for all mining purposes, for several years.

Taking the average width of vein at 12 feet (which is considerably below the average where opened out), two shafts sunk to the depth of 90 feet (which I strongly advise being done), these two shafts being 500 feet apart, would give the following result:—60 ft. x 500 ft. x 12 ft. = 360,000 cubic feet; 20 c. f. gives 18,000 tons of ore [which would be but a beginning of the

enormous quantity of ore contained in a vein half a mile in length and of as yet undiscovered depth.] This small cutting at \$20 per ton would produce \$360,000.

First	The cost of sinking the shaft I estimate at	3,000 00
Lingt	ine drining at \$10 per loot	5,000 00
Year's	rioisting engine, etc	1,000 00
Expense	Incidental expenses	1,000 00
and Profits.	Making a total of	10,000 00
	Total	

This, which is a conservative estimate, will leave, as shown, the splendid profit of, say \$300,000. Allowing for other outside expenses such as buildings, roads, etc., the capital of \$25,000 should be ample to place the mine in the position above mentioned. This work can be deau in nine months, so that if the work is commenced at once, by the first of June next the mine would be in a good paying condition.

The fact of the vein having been opened to the north-east and south-west of the Location, with no visible fault of the vein formation at any point, is convincing proof of its great vame through the Location 118 D, which only requires judicious development to place it in the best of good paying mines. I have been over the district and examined all the richest discoveries for the past three years, and all the mines now at work, and I can assure you this property promises to be one of the best in the district.

The ore on these veins is *perfectly free milling*, being composed of a clear blue quartz, carrying a very moderate percentage of iron pyrites and magnetic iron. So that at least 85 per cent. of the gold contents should be saved on the plates by amalgamation and ten per cent. in the concentrates by frue-vanners.

By using this system of treatment, viz., stamp mill and frue-vanners, the cost of milling should not exceed \$4 per ton. Mining and other expenses after the shafts and line are opened should not exceed \$2.50 per ton, so that with ore of \$20 per ton, which is a very low estimate, there will be a profit of \$13.50 per ton of ore treated. [Mr. Halstead's estimate is a total of \$2.50, which would make the profits \$17.50 per ton, instead of \$13.50]

Promise of In conclusion, I beg to state that in three years' experience in this district, and over thirty years in mining, I have very seldom had the pleasure of examining a property that shows such promise of a lasting success as this does.

The advantages for working are exceptionally good, being near both the railway and the town of Rat Portage, from whence supplies can be had at low prices. There is a good government road from the town to the mine, that for an outlay of about \$200 can be repaired so that a team can take good loads all the year through, while machinery can be taken to the Location by water during the summer months with only one short portage of about three hundred yards.

Samples of the vein sent by express to-day, showing nature and quality of the rock that I took myself.

Yours faithfully,

Z. J. S. WILLIAMS, M.E."

# Reliability of above Report.

Intending subscribers who do not know the qualifications of Mr. Williams might like to see his business record, which is as follows:—

After leaving school he had two years active work at South Tolgs Mine, in Cornwall, where, under his father and other mining engineers, he learned mine surveying as well as practical mining and assaying. He was employed and sent out to Sardinia by the great mining firm of John Taylor & Sons, 6 Queen Street Place, London, as assistant to Mr. R. W. Pickard, their General Manager. He remained in their service from 1863 to 1874. During this time he had charge of several mines, both on the island and main land. From 1874 to 1877 he was at the Monte Pinna Mines as mining engineer and general manager. In 1878 he had charge of the Odevales Mines in Portugal, visiting and reporting, while there, on a good many mines in Spain. Returning to England he was, through the Taylors, sent to Canada by the Canadian Phosphate Co., as their general manager. Since then he opened the Echo Lake Mine, and had charge of the famous Beaver Mine, as mine superintendent, from which, between 1884 and the time it was closed in 1891, he took out \$750,000 of silver. He has had three years experience in the gold district of Rainy River, having been superintendent of the Gold Hill Mine and consulting engineer at the Sultana Mine, etc., etc.

#### CONCLUSION.

## General Result.

HE above accumulation of testimony, and the practical result of the assays as given above, warrant the belief that the property will prove to be one of the most valuable yet placed upon the market.

## Ontario Companies Preferable.

The Mine, its Head Office and its management are all within Ontario, and accessible to shareholders at all times. It is not many of the shareholders of the bulky companies organized for British Columbia in Washington Territory, U.S., that could afford to go across the continent to attend a shareholders' meeting. In such concerns small holders are too much in the hands of large foreign operators.

The present Board of Directors will use their best exertions to manage the company with energy and economy. They remain in office until the first annual meeting. At this meeting the shareholders will be invited to ask any questions, and make any suggestions for the benefit of all concerned, that may occur to them.

We have on file a certificate from the Solicitors of the Company that the title is perfect, being a Crown grant, free of incumbrance. The shares are unassessable, and the holders are free from personal liability, the charter being issued under the Mining Act of 1894.

# PELLATT & PELLATT

MEMBERS OF THE TORONTO STOCK EXCHANGE \*


36 KING STREET EAST, TORONTO, ONT.

AGENTS FOR

# The Princess Gold Mining Company of Ontario, Limited

MINING STOCKS BOUGHT AND SOLD AT CLOSEST QUOTATIONS

CORRESPONDENCE SOLICITED





# Anglo=Canadian Mining Exchange, Itd.

HEAD OFFIDES: 108 MOKINNON BUILDING, TORDINTD, ONT. \*

CABLE Andress. "Aome, Thronto."

RELIABLE ATIENTS IN ENGLAND, AT MINING DAMPS IN BRITISH DOLUMBIA, AND AT RAT PORTAGE, ONT., &c.

### TO MINE OWNERS . . .

The Exchange acts as financial agents and trustees for mining companies.

It assists in the nrganization of companies owning reliable properties.

It effects sales of reliable properties in England, where its agents have special facilities.

#### TO INVESTORS .....

The Exchange has special facilities for ubtaining suitable lucation's from uriginal discoverers, and are therefore able to sell at reasonable figures.

Persons desiring to gn into mining ventures on "the ground floor" will do well to consult the Exchange.

The Exchange acts as a bureau of information on all mining matters, and acts as agents for the purchase and sale of mining stocks in good companies.

54 It offers only such properties and stocks as, after careful examination, may be recommended as safe.

35350 Correspondence solicited.

GEO. GURD, Secretary.



