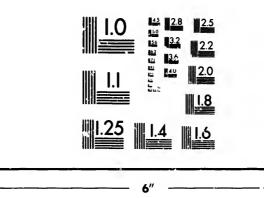



IMAGE EVALUATION TEST TARGET (MT-3)





÷ .



23 WEST MAIN STREET WEBSTER, N.Y. 14580 (716) 872-4503





CIHM/ICMH Collection de microfiches.



Canadian Institute for Historical Microreproductions / Institut canadian de microreproductions historiques





Technical and Bibliographic Notes/Notes techniques et hibliographiques

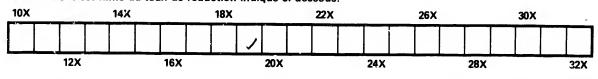
The institute has attempted to obtain the best original copy available for filming. Features of this copy which may be bibliographically unique, which may alter any of the images in the reproduction, or which may significantly change the usual method of filming, are checked below. L'Institut a microfilmé le meilleur exemplaire qu'il lul a été possible de se procurer. Les détails de cet exemplaire qui sont peut-être uniques du point de vue bibliographique, qui peuvent modifier une image reproduite, ou qui peuvent exiger une modification dans le méthode normale de filmage sont indiqués ci-dessous.

X	Colourad covers/ Couverture de couleur		Coloured pages/ Pages de couleur	
	Covers damaged/ Couverture endommagée		Pages damaged/ Pages endommagées	
	Covers restored and/or laminated/ Couverture restaurée et/ou pelliculée		Pages restored and/or laminated/ Pages restaurées et/ou pelliculées	
	Cover title missing/ Le titre de couverture manque	X	Pages discoloured, stained or foxed/ Pages décolorées, tachetées ou piquées	
	Coloured maps/ Cartes géographiques en couleur		Pages detached/ Pages détachées	
	Coloured ink (i.e. other than blue or black)/ Encre de couleur (i.e. autre que bleue ou noire)	\mathbf{X}	Showthrough/ Transparence	
	Coloured plates and/or illustrations/ Planches et/ou illustrations en couleur		Quality of print varies/ Qualité inégale de l'impression	
	Bound with other material/ Relié avec d'autres documents		Includes supplementary material/ Comprend du matériel supplémentaire	
	Tight binding may cause shadows or distortion along interior margin/ Lareliure serrée peut causer de l'ombre ou de la		Only edition available/ Seule édition disponible	
	distortion le long de la marge intérieure Blank leaves added during restoration may appear within the text. Whenever possible, these have been omitted from filming/ Il se peut que certaines pages blanches ejoutées lors d'une restauration apparaissent dans le texte, mais, lorsque cela était possible, ces pages n'ont pas été filmées.	X	Pages wholly or partially obscured by errata slips, tissues, etc., have been refilmed to ensure the best possible image/ Les pages totalement ou partiellement obscurcies par un feuillet d'errata, une pelure, etc., ont été filmées à nouveau de façon à obtenir la meilleure image possible.	
	Additional comments:/			

This item is filmed at the reduction ratio checked below/ Ce document est filmé au taux de réduction indiqué cl-dessous.

Commentaires supplémentaires:

.1



T to

Т

p

o fi

O b t i si o fi si o

> T SI T N

N di ei bi ri re m The copy filmed here has been reproduced thanks to the generosity of:

Library of the Public Archives of Canada

The images appearing here are the best quality possible considering the condition and legibility of the original copy and in keeping with the filming contract specifications.

Original copies in printed paper covers are filmed beginning with the front cover and ending on the last page with a printed or illustrated impression, or the back cover when appropriate. All other original copies are filmed beginning on the first page with a printed or illustrated impression, and ending on the last page with a printed or illustrated impression.

The last recorded frame on each microfiche shall contain the symbol → (meaning "CON-TINUED"), or the symbol ♥ (meaning "END"), whichever applies.

Maps, plates, charts, etc., may be filmed at different reduction ratios. Those too large to be entirely included in one exposure are filmed beginning in the upper left hand corner, left to right and top to bottom, as many frames as required. The following diagrams illustrate the method:

1 2	3
-----	---

L'exemplaire filmé fut reproduit grâce à la générosité de:


La bibliothèque des Archives publiques du Canada

Les images suivantes ont été reproduites avec le plus grand soin, compte tenu de la condition et de la netteté de l'exemplaire filmé, et en conformité avec les conditions du contrat de filmage.

Les exemplaires originaux dont la couverture en papier est imprimée sont filmés en commençant par le premier plat et en terminant soit par la dernière page qui comporte une empreinte d'Impression ou d'illustration, soit par le second plat, selon le cas. Tous les autres exemplaires originaux sont filmés en commençant par la première page qui comporte une empreinte d'impression ou d'illustration et en terminant par la dernière page qui comporte une telle empreinte.

Un des symboles suivants apparaîtra sur la dernière image de chaque microfiche, selon le cas: le symbole —> signifie "A SUIVRE", le symbole V signifie "FIN".

Les cartes, planches, tableaux, etc., peuvent être filmés à des taux de réduction différents. Loraque le document est trop grand pour être reproduit en un seul cliché, il est filmé à partir de l'angle supérieur gauche, de gauche à droite, et de haut en bas, en prenant le nombre d'Images nécessaire. Les diagrammes suivants illustrent la méthode.




1	2	3
4	5	6


ails du odifier une nage

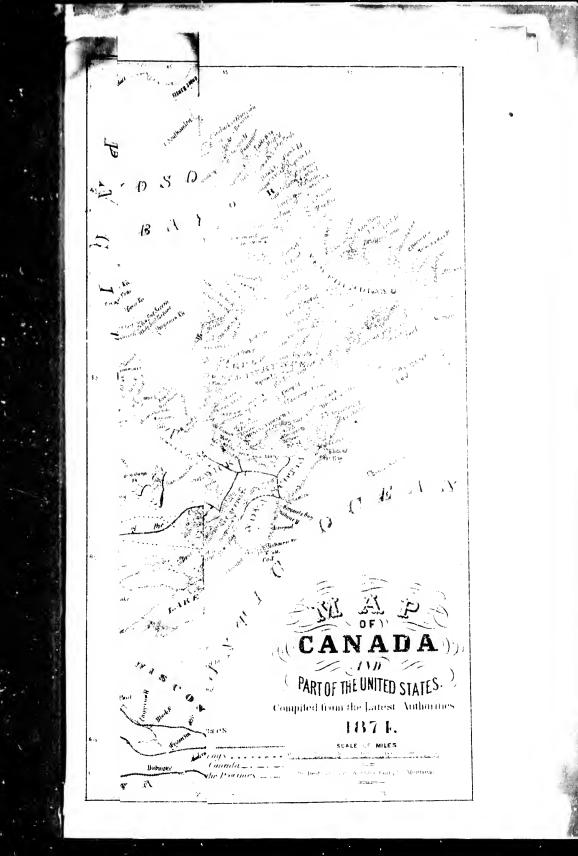
rata D

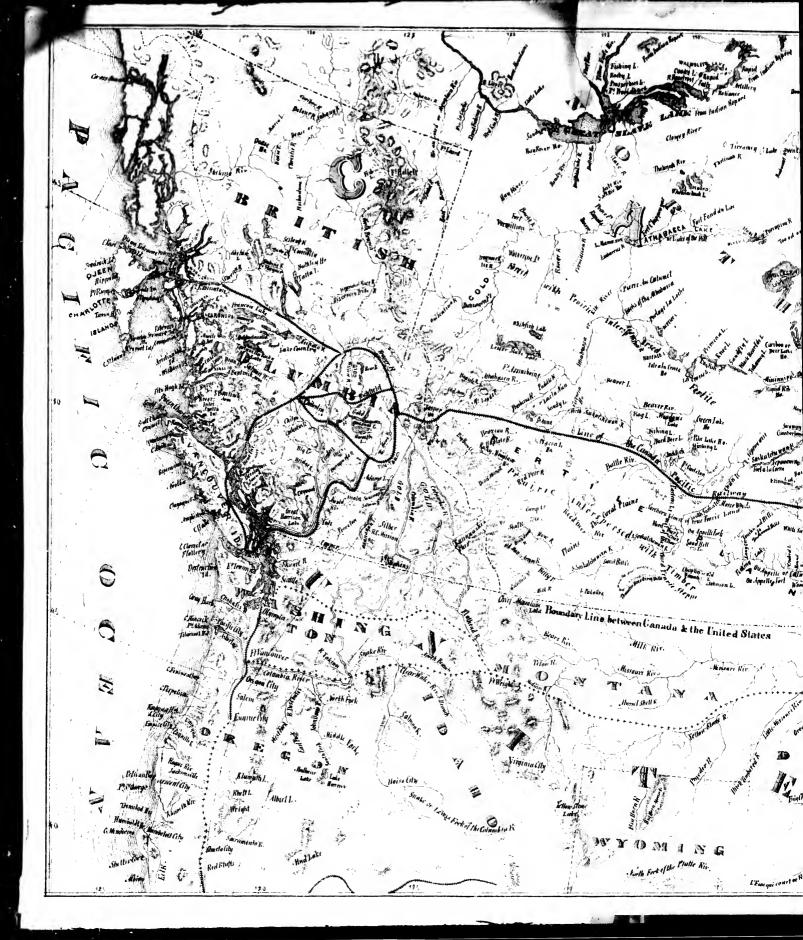
elure, à

32X



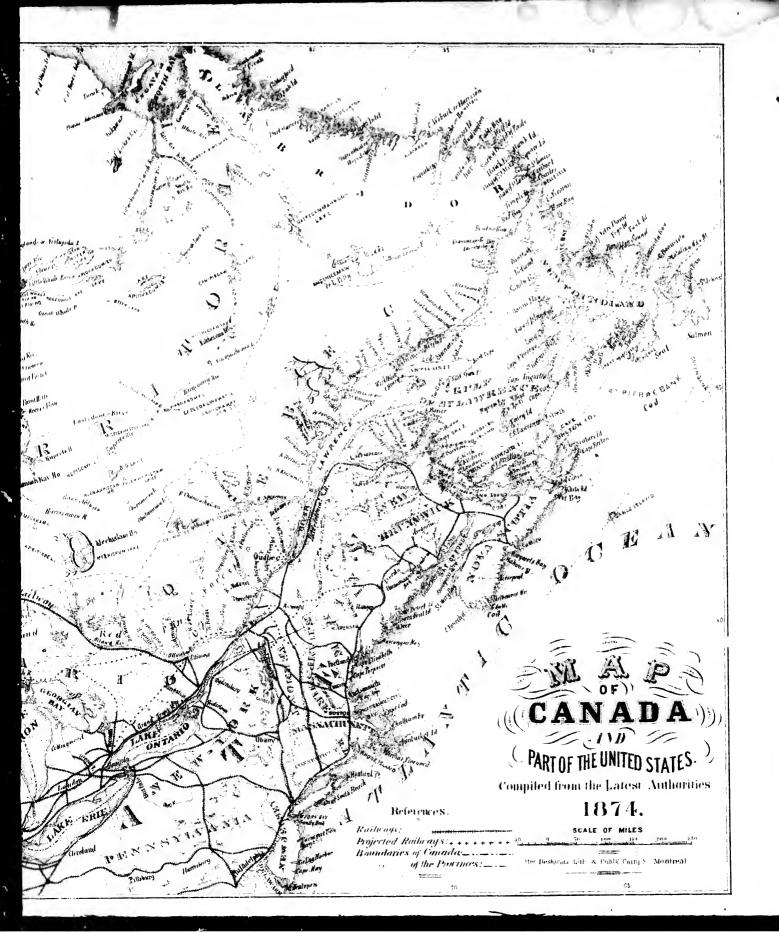









•





THE

SASKATCHEWAN COUNTRY

OF THE

NORTH-WEST OF THE DOMINION OF CANADA.

PRESENTED TO THE WORLD AS A

NEW AND INVITING FIELD OF ENTERPRIS

FOR THE

EMIGRANT AND CAPITALIST,

ITS COMPARISON AS SUCH WITH, THE WESTERN STATE AND TERRITORIES_OF AMERICA;

ITS CLIMATE, SOIL, AGRICULTURE, &C.; MINERALS AND MANUFACTURIN FACILITIES, AND THE ELEMENTS OF ITS FUTURE GREATNESS AN PROSPERITY;

POINTS BEST SUITED FOR IMMEDIATE SETTLEMENT; LATEST INFORM TION, OUTFIT, PRICES, &C.

^t BY THOMAS SPENCE,

Clerk of the Legislative Assen Sly of Manitola.

Montreal :

PRINTED BY LOVELL PRINTING AND PUBLISHING COMPANY.

1877.

OPINION AND REPORT

OF:A

SELECT COMMITTEE ON AGRICULTURE OF THE LEGISLA-TIVE ASSEMBLY OF MANITOBA,

PRESENTED 16TH FEBRUARY, 1977.

COMMITTEE ROOM, 16TH FEBRUARY, 1877.

MR. THOMAS SPENCE, Clerk of the Legislative Assembly, by request, this day appeared before the Committee on Agriculture, and read from the manuscript his new pamphlet, entitled: THE SAEKATCHEWAN COUNTRY OF THE NORTH-WEST OF THE DOMINION OF CANADA, AS A NEW FIELD OF ENTREPRISE FOR THE EMIGRANT AND CAPITALIST, AND ITS VAST SUPERIORITY COMPARED WITH THE WESTERN STATES OF AMERICA.

In the opinion of this Committee the pamphlet is ably written, and evidently with great care, in drawing the comparison with other fields for emigration which have hitherto occupied the attention of the world. It contains a great deal of important and reliable information of a new character, and cannot fail to attract attention to the Saskatchewan Country as a new and yet almost unknown field of enterprise for the emigrant, and for the investment of capital at the present time.

With this view, the Committee beg respectfully to recommend in the interests of the whole Dominion, Mr. Spence's pamphlet to the favorable consideration of the Government of Canada, at a time when the liberal distribution of such an economic medium is so much required to enlighten the press and those interested in emigration in Europe, as well as to draw public attention to the vast resources of that fertile portion of the North-West through which the Canadian Pacific Railway will pass for a thousand miles fed by a large agricultural and industrious population.

The Committee consider that Mr. Spence's efforts are deserving of every encouragement, his former pamphlet on the resources of Manitoba having proved highly beneficial to the interests of the Province, giving entire satisfaction to those who, through its means, were induced to immigrate, and have since had practical opportunities of proving its correctness.

(Signed,) J. NORQUAY,

Chairman and Minister of Public Works.

Attest. (Signed,)

Provincial Secretary.

Entered according to Act of Parliament of the Dominion of Canada, he the year one thousand eight hundred and seventy-seven, by THOMAS SPENCE, in the Office of the Minister of Agriculture and Statistics at Ottawa.

J. ROYAL,

56156

PREFACE.

TO THE INTENDING EMIGRANT.

THE time having arrived when the Government of Canada may fairly invite immigration from all parts of the Old World into that vast and magnificent portion of Canada presently known as the Saskatchewan Country of the North-West Territories, presenting a new and vast field for prosperous settlement and commercial enterprise: the richest prairie lands in the world, within twenty days travels of "home" and twenty minutes communication by telegraph.

No longer is the United States without a competitor; no longer will their prairie lands occupy the attention of the whole world. Canada can now cry aloud in every language, to millions: Ho, every one that wants a farm, come and take one, where you will enjoy the best of health, happiness and freedom under the flag "that's braved a thousand years," and where the industrious will soon attain that end to which all men aspire, INDEPENDENCE.

A careful perusal of this work will amply corroborate this assertion. The ancient maxim has been "Settle up the country, and the people will build railways if they want them;" Canada's new and better maxim is now "Build railways, and the country will soon be settled," and she is now building a railway from the Atlantic to the Pacific, which will run for a thousand miles through this rich and beautiful country.

No longer need the ignorant and unwary emigrant be led astray by the influences of glowing advertisements, and floods of pamphlets in every language, and the *kind ofer* of free railway passages, to induce him to invest his little all in almost valueless railway lands in the far Western States and Territories of the United States—this pamphlet is offered to the intending emigrant that he may pause and consider well, before deciding that momentous question in his life, Where shall I emigrate to ? for his own and his family's best future interests. The information which it embraces will be found generally useful and valuable to the immigrant after his arrival in the new home. If any neighboring intending emigrant friend of the reader wants a copy, or several, let him apply to the address of any of the gentlemen named at the end of this pamphlet—it will be sent to him promptly. In addition to its usefulness, it will be found strictly reliable, correct, and disinterestedly written, beyond that of hoping to benefit the thousands of the writer's fellow-beings of any nationality or creed, who are now toiling for daily bread in the old world, afraid of hard times, sickness, and old age.

Encouraged by the great success which attended his pamphlet on "Manitoba and the North-West," 60,000 of which have been distributed in Europe and the older Provinces of Canada, and which received not only the most flattering notices of the Press, but the grateful thanks of those who have by experience proved its reliability and correctness.

> "When what are wild woods now, be cities then: When lands, as yet scarce known to human ken, Shall be the fertile field, the shaven lawn, Or garden reeking in the dews of dawn, Then shall they bless the hand that guided here Who e'er, or what he be, the sturdy Pioncer."

As an illustration, the writer would only state in conclusion, that at the time of the issue of his first pamphlet in 1872, what was then almost a wild prairie with a few scattered houses, is now one of the fastest rising young cities of America, and the capital and commercial centre of the flourishing Province of Manitoba, as well as the gateway of the Great North-West to the Rocky Mountains.

In this pamphlet there is, for obvious reasons, no attempt at strictly scientific classification.

Its humble, but perhaps more practical, purpose will have been secured if it shall help to make the North-West of the Dominion of Canada better known both at home and abroad.

T. S.

ST. BONIFACE, Manitoba, 16th February, 1877.

INTRODUCTORY.

"Though there are softer airs and brighter skiee, And art despoiled, in splendid ruin lies, Can glittering gems, or polished marble vie With all this fresh and youthful majesty? Broad lakes, bold mountains, prairie, rock and flcol, These nature formed, in wild fantastic mood, Then careless smiling threw away her mould."

n d

d

n,

at

W

ıd

ell

ıs.

at

en

of

THAT vast and magnificent portion of the North-West of the Dominion of Canada, known as the Saskatchewan Country, now presents to the intending emigrant and the capitalist, who desire to reap the reward of industry and enterprise, the most inviting field for immigration in the world, one which, in comparison with that of the Western States of America, or the more distant colonies of Australia and New Zealand, now claims the serious consideration of all who are interested in the important question of Emigration.

With this object in view, and to supply the desired information regarding this vast, but yet scarcely known, garden of the world, this pamphlet is offered for careful perusal.

Its assertions regarding the great agricultural capacity of the country are amply corroborated by the highest known testimony given in another part, and its general correctness and reliability fully attested by the opinion of a Select Committee on Agriculture, of the Legislative Assembly of Manitoba, which will be found preceding the Preface.

The projection and actual commencement of the construction of the Canada Pacific Railway, now being vigorously prosecuted, from the Atlantic to the Pacific, through the very heart of this vast rich valley of the Saskatchewan Country, has caused Canada to make rapid strides within a few years, in claiming her rank as among the first of competitors for the hardy and enterprising emigrants of all nations, offering to millions, free and happy homes, health and prosperity. One of the most eminent of American statesmen, the late Hon. William Seward, at the time Prime Minister of the United States, thus writes his impressions of Canada, twelve years ago, since which time she has developed herself under one Federal Government into a country greater in extent than even the United States. He wrote the following words:

"Hitherto, in common with most of my countrymen, as I suppose, 1 have thought Canada, or, to speak more accurately, British America, a mere strip lying north of the United States, easily detached from the Parent State, but incapable of sustaining itself, and therefore ultimately, nay right soon, to be taken on by the Federal Union, without materially changing or affecting its own development. I have dropped the opinion as a national conceit. I see in British North America, stretching as it does across the continent from the Atlantic to the Pacific, and occupying a belt of the temperate zone * * * * a region grand enough for the seat of a great empire—in its wheat fields in the West, * * * * its invaluable fisheries and its mineral wealth. I find its inhabitants vigorous, hardy, energetic and perfected by British constitutional liberty. Southern political stars must set, though many times they rise again with diminished splendor, but those which illuminate the pole remain for ever shining, for ever increasing in splendor."

No one acquainted with British 'America, and especially with that part now known as the North-West Territories, particularly the portion of which we are now writing, will dispute the justice of the parallel. It is to be a first-class new world power with its Danube of the Saskatchewan, and its Baltic and Black Sea of Lake Winnipeg and Lake Superior. The North-West of Canada demands its development independently, not from one nationality or section, it invites men from all parts of the earth, perfectly well aware that they might find nearer resting places. But they do not occupy Eastern lands, they are Westward bound. Its improved communications have made it easily accessible, within twenty days of Liverpool, and the time has come when it may fairly invite the hand of man to dress it, and to keep it, not as in Illinois, Nebraska, Kansas, and other Western States, where it is the custom to sell lands on four years' credit, a fourth of the cash down and the balance in three annual payments—but to the North-West of Canada, you are invited to become, without purchase, a free holder, and take rank among the lords of the soil.

An American gentleman in St. Paul, Minnesota, who lately visited this country and who was somewhat surprised to find the amount of British go-aheadism in a country he had previously heard of only as a wilderness, thus writes to his old home in the East to remove the erroneous impression, that St. Paul, in Minnesota, is the extreme corner of habitable creation. He says:

"No better grain growing country exists than extends from 500 miles North and 600 miles West, while 1500 miles North-West from this city streams are open and pasturage is green a full month earlier than here. Nor is this vast North-West of Canada unapproachable. You can to-day take cail from here to the Northern Pacific crossing of the Red River, and there take your choice of seven steamboats, of from 300 to 600 tons each, to Fort Garry, Manitoba. At Fort Garry take a lake propeller (like those on Lake Erie and other Eastern lakes) through Lake Winnipeg to its Northern end. 275 to 300 miles, then take a river steamer and go up the Saskatchewan and its Northern branch to Fort Edmonton and beyond, 1400 miles, or within 450 or 500 miles of the waters of the Pacific Ocean, and when you get there (Edmonton) you can go ashore and telegraph the same day to your home in the Connecticut valley, or the Berkshire hills in England. These are facts, the wires are up, and the boats are running."

GEOGRAPHICAL POSITION AND EXTENT.

That section of the North-West Territory known as the Saskatchewan being of primary importance for the extension of settlement and commerce, and the highway of the Inter-Oceanic Railway, now building to the Pacific Ocean, may be briefly described as bounded on the South by the line of latitude 49° North, the Northern boundary of the United States; on the West by the crests of the Rocky Mountains, which divide it from the Province of British Columbia; on the North by the parallel of latitude 55° North, and on the East, by the Province of Manitoba, and Lakes Winnipeg and Manitoba. Its length from its Eastern boundary Westward to the sources of the Saskatchewan is eight hundred miles more or less. Its breadth Northward from latitude 49° to 55° is four hundred and sixty miles. It contains an area of about two hundred and eighty thousand square miles, that is to say, an area equal to that of France and Germany, or about six times that of the State of New York. It is highly important to observe that the greater portion of this section of territory, within the boundaries stated, is as rich in soil as any part of America, and presents the very great advantage of being ready for the plough without the trouble of clearing and taking out stumps and stones, the less favorable portions being well adapted for stock raising, with the exception of a narrow strip running parallel with the United States Northerly boundary line, which is described as a bare and treeless prairie, covered only with short grass and very deficient of water, the soil light and sandy. In so great an extent of country, there is naturally much variety in character and quality of soil. A celebrated traveller, the Rev. Father De-Smet, a Jesuit missionary, many years ago thus summarizes his reflections on the appearance of the Saskatchewan district. He says : "The entire region in the vicinity of the Rocky Mountains, serving as their

"The entire region in the vicinity of the Rocky Mountains, serving as their base for fifty or sixty miles, is extremely fortile, abounding in forests, plains, prairies, lakes, streams, and mineral springs. The rivers and streams are innumerable, and on every side offer situations favorable for the construction of mills."

Peferring to the valley of the great river he further says :

"Are these vast and innumerable fields of hav for ever destined to be consumed by fire or perish in the autumnal snows? And these abundant mines of coal and iron, can it be that they are doomed to remain for ever inactive? Not so. The day will come when some laboring hand will give them value; a strong, active and enterprising people are destined to fill this spacious void. The wild beasts will ere long give place to our domestic animals; flocks and herds will graze in the beautiful meadows that border the numberless hills, valleys and plains of this extensive region."

To-day Canadian enterprise is actively developing this land of promise. Already the electric wire that connects the civilization of the whole world penetrates to its Western limit, and in a few years the iron horse will follow its trail, carrying the food of man to the East and the West, as well as the wealth of India and China.

THE SASKATCHEWAN---ITS TRIBUTARIES AND COUNTRY.

In the present sparsely settled state of the country, the early pioneers of immigration will have great advantages in being able to appropriate the best lands and most eligible situations for wood and water, and from the tendency of population being governed primarily by the direction of the navigable waters, so will the pioneer lay the foundation of thriving towns along their great extent, to the foot of the Rocky Mountains. The North and South branches of the Saskatchewan, or Ki-sis-kah-chewin (the river that rune swift), have their sources in the Rocky Mountains, but a few miles apart. From their nearly common source the North branch diverges North-Eastward, and the South branch, or Bow-River, South-Eastward, till at two hundred and fifty miles due Eastward they attain a distance of three hundred miles from each other, the South branch being there within forty-five miles of the frontier; then gradually approaching, they meet at five hundred and fifty miles Eastward from their source.

The length of the North branch, by the manuscript field notes of a survey of it, is $772\frac{1}{2}$ miles, and that of the South or main branch is about 810 miles.

ſ

8

8

p

n

f

c

a

n

 $\frac{0}{S}$

b

d g

u

a

c

c

N

From their junction the course of the main Saskatchewan to Lake Winnipeg is 282 miles by field notes, this makes the whole length of the Saskatchewan, from the source of the South branch, (which is the main stream) to Lake Winnipeg 1092 miles. Following the North branch the total length to Lake Winnipeg 1054 $\frac{1}{2}$ miles. The foregoing figuresare the result of a careful astronomical survey, made many years ago, by David Thompson, the North-West Company's astronomer, and thisgives occasion to remark that the length of rivers and distances generally are much exaggerated in new countries. Much of the extraordinary length and size attributed to rivers in the United States is dueto this, and errors respecting them from this source have found their way into standard works, such as Johnson's Physical Atlas. Its magnitude will be more fully understood by the following comparison :— The total length being 1864 $\frac{1}{2}$ miles.

> It is 184 miles longer than the Ganges. 1164 " " " Rhine. 1649 " " " Thames. And only 376 miles shorter than the Nile.

In considering the character of the Saskatchewan and its country, it will be advisable to limit this pamphlet to a brief description of the best localities in its country suitable for more immediate settlement. Ascending from its mouth, at Lake Winnipeg, there are over two miles of strong current up to the Grand Rapids, which are nearly three miles in length, with a descent of $43\frac{1}{2}$ feet. The country in the vicinity of the Grand Rapids has a considerable depth of good soil; the banks of the river are high; there is also abundance of timber for fuel and building, and game of all kinds, and between this point and the Lake would be very favorable for the establishment of fisheries. The Pas mission, situated at the mouth of the Pasquia River, is about 85 miles in a direct line from Lake Winnipeg; the banks here are ten or twelve feet high at low water, and the soil a rich dark mould over a drift clay. At this place there is at present a small but prosperous settlement, and a Church of England mission has been established for many years.

The next most favorable section for agriculture commences at a point about 140 miles above this, the soil being rich and the timber of a fair quality. The soil consists of a rich alluvial deposit, ten feet in thickness above the water on both sides of the river, and well wooded with large poplar, balsam, spruce and birch, some of the poplars measuring $2\frac{1}{2}$ feet in diameter. This character of country continues till approaching Fort à la Corne, about 150 miles, and is well watered and

drained by many fine creeks. A few miles West of this is the new and flourishing settlement of PRINCE ALBERT, situated on the Jouth side of the North branch of the Saskatchewan, about 45 miles be by Carleton. This settlement extends for about 30 miles along the Saskatchewan, the farms fronting on the river and extending back two miles. The settlers, though principally Scotch, are composed of English, Irish, German, Norwegians, Americans and Canadians. This settlement has increased rapidly, especially within the last two years, and now numbers about 500 souls, and the people are beginning to farm extensively. Wheat sells there at \$2 per bushel; barley, \$1.50; oats, \$1.50; potatoes, \$1.25; and butter, 37c. per lb. Several of the settlers have commenced stock-raising on a large scale, and the facilities for this branch of industry are of no ordinary kind, inasmuch as there is abundance of hay and pasture. As an evidence of the prosperity of the settlement, it may be mentioned that good horses, waggons, light waggons, and buggies are found everywhere. The settlers have also the most approved agricultural implements, mowers, reapers, threshing machines, &c. Thereare mills and stores and two schools in the settlement, one in connection with the Presbyterian Church, of which there are two, and the other in connection with the Episcopal Church. The North and South Saskatchewan run in a North-Easterly direction for about 120 miles before they unite. The channels are almost parallel, and with an average distance of 20 to 25 miles apart. The land between the rivers is all good. Along the South side of the South branch the land also is good and fertile.

The seasons are much the same as in Manitoba, winter begins about the middle of November, and breaks up about the 10th April. The rivers are generally open about the 20th of April. Snow falls to the depth of about two feet, and continues all winter.

The climate is exceedingly healthy, and, owing to the rolling character of the prairie and the loamy nature of the soil, ploughing can be commenced whenever the snow is off the ground, and especially on land cultivated for any length of time. Summer frost never injures anything. The wheat, barley, oats, roots and vegetables raised at this settlement could scarcely be excelled in any part of the world.

The country drained by the North branch of the Saskatchewan from Prince Albert up to Edmonton—a distance of over five hundred miles by the river—as well as that _y its extensive tributary, the Battle river, (near the mouth of which the town of Battleford, the new capital and seat of the North-West Territorial Government, is located, and afterwards more fully referred to) is of a general uniform character, more or less interspersed with woods sufficient for many years to come, but not sufficient to supply the wants of a large population, however this drawback will be overcome with the gradual development of the country, and opening up of the vast Coal deposits and the Forests Westward on its immediate banks. It is highly probable, as will be pointed out hereafter, that we have the most extensive, perhaps the finest, coal fields in the world.

Regarding this, His Grace Archbishop Taché, in his valuable work on the North-West, and writing from his own practical knowledge and great travelled experience throughout the Territory, says : "The coal fields which cross the different branches of the Saskatchewan are a great source of wealth, and form the settlement of the valley in which nature has" multiplied picturesque scenery that challenges comparison with the most remarkable of its kind in the world, &c., &c.,"

at

nd

T

ei pt

th

W

de

bi

of

at fle

:11

al

be

fn w

in lis

an

ai m

til

ta

tl

h

110

la

w

fil

 $\mathbf{p}_{\mathbf{al}}$

t:

lo

la se

i١

M

 \mathbf{T}^{80}

a,

ď

r

1

b

a tl

1

e b

' A further quotation from His Grace's opinion of the capacity and future of the Saskatchewan country will be found in another part of this pamphlet with that of other eminent testimony.

Edmonton and its neighboring country presents, without doubt, a great field for colonization and commercial enterprise, and must become one of the most important stations of the Canadian Pacific Railway. Gold miners, or washers, range up and down the North Saskatchewan, for about one hundred and thirty miles, Edmonton being the central point of this distance. Those men who wash its bars for gold, make on an average four dollars per day. About thirty miles North of Edmonton, and 20 miles by the course of the river below Fort Edmonton, is a French Canadian settlement named Fort Jarvis where a detachment of the Mounted Police is quartered. This settlement is beautifully situated, the soil generally very rich, wood and water in abundance. It is pretty well settled along the banks of the Saskatchewan to Fort Edmonton, as also along the banks of a beautiful stieam known as Sturgeon Creek, which runs nearly parallel for about forty to fifty miles, where St. Albert near its head is reached, forming a aeck of land, with an average width between the two rivers of about eight miles. Crossing this neck from Fort Edmonton, in a North-Westerly direction, is rather an extensive lake which bears the name of Grand Lac, on the shores of which is situated ST. ALBERT, a very prosperous French Canadian and Half-breed settlement. Here, is a fine Roman Catholic church, and a convent with several Sisters of Charity. This settlement is presided over by a Mission of French Roman Catholic clergymen of the order of Oblats, and the See of a Bishopric, headed by Bishop Grondin, of the same order and nationality, and a gentleman of culture and high mental excellence. Attached to this mission is a large good school, which is at present attended by about eighty children of the settlement, and was established in 1861 by the celebrated author of several valuable works on the Indian languages of the North-West, the Rev. Father LaCombe, St. Albert, the beautiful site for the mission, having been selected by His Grace Archbishop Taché, and named after the Patron Saint of the former zealous missionary. After ascending the Sturgeon Creek, forty-five miles, is met the beautiful and extensive Lake St. Anne. This lake is one of the most lovely in the North-West, and abounding in white fish of the best and largest quality. There are numerous settlers round the lake, principally French Half-breeds, and on the North end of the lake is situated another Roman Catholic mission, established in 1844 by the Rev. Mr. Thibault. The land is equally good here, but for several miles from the lake heavily timbered.

THE FORKS OF THE NORTH AND SOUTH BRANCH.

Immediately above the Forks, the South branch of the Saskatchewan is only one hundred and eighty yards in width, but the current is swift,

and the average depth seven feet and a half; there it is less in volume and not half the width that it is two hundred and twenty miles further up. This important point has every prospect of becoming a large commercial and manufacturing centre, the surrounding country being of unsurpassed fortility, and commanding valuable natural resources, through the immense system of navigation which centres there. Looking Northward, the country beyond the North branch of the Saskatchewan is densely covered with an unusually large growth of spruce, tamarac, birch and poplar timber, in sufficient quantities to supply a settlement of almost any extent for many years, after which, the extensive forests at the base of the Rocky Mountains, manufactured into lumber and floated down the same river, will be available for its needs in building, and the unrivalled coal beds of the Upper Saskatchewan will furnish abundance of cheap fuel. To the South and West sprends the beautiful "Park Country," which has given the Saskatchewan farmers, natural fields of generally the richest land, dotted with lakes and groves. In 1874, an English gentleman, on a hunting tour, attracted by the advantages offered by this location, established, at great cost, in the settlement of Prince Albert, a steam saw and grist mill, the first in the Saskatchewan country. Such enterprises and such men are the mile-stones of a country's progress towards settlement and empire. Hereafter many mills will be established on the fertile banks of the Saskatchewan, through the enterprise of other capitalists to follow. About 60 miles by the river, above its junction with the North branch, is another good settlement called St. Laurent, and here the main high road crosses the river. The two branches run nearly parallel, forming a neck of land about 20 miles in width, the land being of the very best quality, prettily wooded and dotted with numerous small and pretty lakes. All this neck will rapidly fill up with settlers, presenting, as it does, unusual inducements. The present population is also principally French Half-breeds, numbering about 400. A Roman Catholic mission is established here, with two resident priests, and a school. About twenty miles West, following the main highway, is DUCK LAKE, one of the numerous small lakes above referred to. There is the nucleus of a very flourishingsettlement here, which will, no doubt, rapidly increase. The enterprising firm of Kew, Stobart & Co., of London, England, and Winnipeg, in Manitoba, have an extensive store and trading-post established, where settlers will be able to procure everything in the way of necessaries. The character of the country around is very similar to that described at St. Laurent. For about 130 miles up its course, or 100 miles in direct distance, its valley preserves the same character as that of the main river between the Forks and Fort à la Corne, the banks varying from 100 to 40 feet in height, exposing sandstone cliffs, where, cut by the bends of the river, the country on each side having a rich soil, with abundant woods in clumps and groves for a great part of the way. Above this it becomes gradually less wooded. 70 miles further up, or nearly 100 miles by its course, the "Moose Woods" are reached—a rich alluvial expansion of the low valley of the river, partly wooded with rich glades between. It is 25 miles in length and 6 or 8 miles in breadth, and

te

18/

ς-

d

18

a

st

ic

h

m

ts

ıt

of

١t

r-

h,

3

a

эl

ł,

of

h-

 \mathbf{f}

8-

ıe

y.

ie

зđ

m

a

n

or it,

n,

9r

10

٢e

ıd

r.

n

n,

y

ın

Ŧ,

well adapted for stock-raising, 35 miles above this the South branch approaches the Cypress Hills, which extend one hundred and sixty miles. This section is also well adapted for stock-raising, being covered with fine timber, abounding in excellent grass, and well watered. BATTLE RIVER enters the North branch of the Saskatchewan, about one hundred and seventy miles above the Main Forks. It drains a large part of the country between the North and South branches. It has its source about 10 miles from the North branch, 30 miles above Edmonton, but they are 130 miles apart at the middle of its course, and between them the pasturage is very rich. Coal presents itself there in the banks of the stream, 250 miles from its mouth. The rich prairie country which covers the course of the Battle River and the Northerly part of Red Deer River, and includes the North branch from the Forks up to 30 miles above Edmonton, has a breadth of about 100 miles at the Forks; 70 miles at the mouth of Battle River; 150 miles at its middle course, and about 70 at its source, beyond which the belt of fertile prairie becomes gradually narrower, and, turning to the Southward up the course of the Red Deer River, becomes merged in the fortile region on the skirt. of the mountains below Bow Fort on the South branch. It is bounded on the North by the line of the Thick woods, which sweep Northerly parallel to the course of the North branch, at the distance of 40 to 20 miles beyond it, then coursing to the Southward, crosses it about 30 miles above Edmonton, and, continuing in that direction, strikes the mountains near Bow Fort, making a circuit from the Forks of about 700 miles. The climate of this section is decidedly milder than that of Manitoba. Battle River runs, from its junction, nearly parallel with the North branch of the Saskatchewan for about 8 miles, making a tonguo of land between, and on this tongue or point is the new town of Battleford, the site of the new capital and seat of Government, and is also headquarters of the Mounted Police. At this point the Canadian Pacific Railway will cross the river, touching the Saskatchewan again near Edmonton, about 200 miles West. From this, there is direct communication by telegraph to all parts of the world. Public buildings, stores and dwellings are in rapid progress, and it has every prospect of becoming an important commercial centre. Yet, wonderful to relate, two years ago Battleford was a place without a name or even a sign of civilization. Canada may indeed now say a great future beckons us, as a people, onward. She has accomplished one great jump in the march of civilization. The first message by telegraph from this hitherto unknown region to inform the outer world of its existence was despatched on the 6th day of April, 1876.

The Red Deer, Bow and Belly Rivers are tributaries of the South Branch of the Saskatchewan, having their source in the Eastern slope of the Rocky Mountains, between parallel 50° and 52° N., and drain a beautiful and most fertile region, eight times greater in extent than the present Province of Manitoba, and already settlers are flocking into this inviting country.

Fort Calgarry, a station of the Mounted Police, on the Bow River, is situated at the junction of Bow and Elbow Rivers, on a beautiful flat, as level as a cricket ground, and of immense extent. Buffalo in great abundance, and the rivers filled with fine mountain trout of great size, and the climate much milder than in Manitoba or the North Saskatchewan, and, if not quite equal for farming in grain raising, will, from its vast extent of rich nutritious grasses, become the great stock-raising country of the North-West. It takes but little capital to make a commencement by which a man may soon become independent. At Fort McLeod, a few miles further South on the Belly River, where two troops of the Mounted Police are stationed, they have a theatre and billiard table, which proves how civilization is gradually stealing over the "Great Lone Land."

Root or Carrot River rises in rich lands on the South flank of the Lumpy Hill of the Woods, 60 miles South-West from the Forks of the Saskatchewan and 13 miles from the South branch, and flows chiefly through a wooded country with many lakes, generally from 30 to 45 miles South of the Main Saskatchewan, into which it falls after a course of about 240 miles. Prof. Hind estimates that there are there millions of acres of land of the first quality between it and the Saskatchewan. There are several other tributaries of the Saskatchewan, but not of sufficient immediate importance to be enumerated within the limits of this guide book.

Of the rivers not tributary to the Saskatchewan, but running within its country, and which invite settlement to their rich and beautiful valleys, the most important of which is the Assiniboine, by its very winding course, is over 600 miles in length. For 220 miles in direct distance from its mouth, its course is nearly West, and above that its course for upwards of 200 miles in direct distance is North-Westerly, lying nearly parallel to Lake Winnipeg, at a distance of 240 miles West of it. At 220 miles West from its month, where it turns Northward, it receives its tributary, the River Qu'Appelle, which continues directly Westward 250 miles further, having its source near the elbow of the South branch of the Saskatchewan, 470 miles directly Westward from the mouth of the Assiniboine, at the City of Winnipeg in Manitola. Ascending the Assiniboine from its mouth, for upwards of 70 miles, to the Sand Hills, the country through which it flows within the Province of Manitoba is of the same rich alluvial character as the Red River. Beyond that is a sandy tract, 50 miles in length Westward. Then for about 100 miles further West, to where it turns Northward at the mouth of the Qu'Appelle, and for nearly 50 miles North of that, the Assiniboine may be considered the boundary line between the rich prairie region and the inferior and light sandy soil South and West of it.

Between the Sand Hills and the Qu'Appelle, the Assiniboine receives on the North side five considerable tributaries, from fifty to one hundred and fifty miles in length. Their courses being through a very fertile region, one of them, the Rapid River, or Little Saskatchewan, indicates their general character. This stream is beautiful and rapid, navigable for one hundred miles for canoes and bateaux, flowing through a beautiful valley, large open flats frequently occurring on both sides of the river, where the richness of the grass and the beauty of the various flowers prove the great fertility of the soil,—places marked out by nature to be cultivated and inhabited by man. To its junction with the Assiniboine on the out-

ich

les.

ith

TLE

red

the

rce

but.

em

3 of

ich

Red

-30

kn;

rse,

irio

rse cirt

led

rly 20

-30

the

out

; of

tho

rue

tle-

ad-

ific

ear

ca-

und

ing

ìgo

on.

ple,

za-

ion

lay

ith

ppe

n a

the

his

, is

lat,

eat

akirts of the present limits of the Province of Manitoba, there is abundance of good-sized poplar and balsam spruce, sufficiently large for building and farming purposes. The main high road to the Saskatchewan crosses this river at a point about twenty miles, by its course, from its confluence with the Assiniboine, and from thence Westward continues through a beautiful and fertile country, dotted with numerous small lakes, the principal one being Shoal Lake, situated about 35 miles Westward and half way to Fort Ellice. From the Little Saskatchewan, where the road crosses the Assiniboine, this Lnke is distant about one hundred and seventy-five miles from the City of Winnipeg. On reaching it the eye of the traveller is suddenly caught with the view of a magnificent sheet of pure crystal-like water stretching away to his right some four miles, surrounded by gravelly and sandy shores, and fringed here and there with thick belts of timber, mostly poplar. This is said to be only one of a succession of beautiful lakes stretching from the Riding Mountains, some twenty-five miles to the North, to the Assiniboine River, about thirty miles to the South. In Spring and Autumn especially, myriads of wild fowl are to be seen popping over the surface of these waters, which also abound with fish. All of this, in connection with deer hunting, (which can be had within easy distance), affords excellent pastime for the sportsman. The advantages for settlement, particularly for stock raising, although the excellence of the soil for agricultural purposes cannot be doubted, are not only numerous, but strongly inviting. The picturesque and undulating country for many miles around, thickly dotted with bluffs of poplar, with occasional large marshes intervening, * afford abundance of both fuel and hay for the settler. There is also a post office and mail station established here in connection with the mail line between Winnipeg and Edmonton. It is also a station of the Mounted Police, and will no doubt become very soon a place of some importance.

The upper affluent of the Assiniboine, known as the QU'APPELLE or CALLING River, from its mouth at Fort Ellice runs through a delightful valley, and of which the expansion forms eight lakes, where the best kind of white fish abounds, and, although somewhat sparsely wooded, is well fitted for settlement. The lakes and ponds of this country abound with ducks and geese; the hillsides of the valley are deeply ravined and wooded. The wild hop grows very luxuriously on the belt of woods a the South side of the lakes, till the fourth lake is reached, when the prairie becomes absolutely treeless. The Souris or Mouse River enters the Assiniboine from the South in the midst of a very lovely undulating country, near where the Rapid River enters. It was in following up the Souris River for a part of its course that the early explorers of Red River also discovered the head of the great Missouri River, and thence they pushed their exploration to the Rocky Mountains before any civilized man had seen their western slopes, at least in that latitude. For many miles from its mouth it flows through a beautiful undulating untry, and vast prairie of a dark rich green, and well wooded. The lley is narrow, but rich and beautiful; above that, Westward, and uth, where it enters the United States, it in a great measure may be sidered generally of a valueless character, lying on the edge of the t American desert.

The Swan River enters a bay on the North end of Lake Winnipegeos, and is about two hundred miles in length by its course. Near its mouth there are some very valuable salt springs, as also on Lake Winninggoos, the brine of which, taken from the surface, is as strong as any of the celebrated salt works in the United States. The brine is very pure, yielding upwards of a bushel of sult from 30 to 40 gallons of water from the surface, proved by the practical experience of the These springs will prove a valuable source of wealth, when, writer. with the rapid development of the country, extensive fisheries are established and communications improved. Ascending the river from Swan Lake, which is about six miles from its mouth, for two miles or so the banks are rather low; in the succeeding ten miles they gr i.du attain a height of nearly one hundred feet, where landslips o many places; the banks expose an alluvial soil of great depth, 116 on drift clay. About thirty miles above Swan Lake the prairie re fairly commences. There the river winds about in a beautiful val the banks of which rise to the height of eighty or one hundred fee Beyond this an apparently unbroken level extends on one side for distance of fifteen or twenty miles to the Porcupine Hills, and for an equal distance on the other, to the high table land called the Duck Mountain. From this South-Westward to Thunder Mountain, a traveller says: "The country is the finest I have ever seen in a state of *nature*; the prospect is bounded by the blue culline of the hills named; in the plain, alternate wood and prairie present an appearance more pleasing than if ofther entirely prevailed; it seemed as if it wanted, but the presence of human habitations to give it the appearance of a highly cultivated country." The line of the Pacific Railway crosses the Swan River in this region.

LAKES MANITOBA AND WINNIPEGOOS.

These lakes are each one hundred and twenty miles in length, the greatest breadth of Manitoba is twenty-four miles, and of Winnipegoos twenty-nine; t. ken together they extend two hundred and twenty miles from North to South. The head of Winnipegoos being known as the Mossy Portage, which is only about four and a quarter miles in length, through low wet ground, and connects with Cedar Lake on the Main Saskatchewan. This important connection, which is now occupying the attention of the Government of the Dominion, would form a water line of communication of about one thousand five hundred miles in length from the City of Winnipeg, in Manitoba, to the foot of the Rocky Mountains.

BEAUTY, FERTILITY AND CLIMATE. OFFICIAL AND SCIENTIFIC TESTIMONY.

In the capacity of this pamphlet as merely a hand book or guide, affording only such general information of a practical nature as will be useful to the intending pioneer immigrant, and capitalist, in the present state of the country, it merely aims to point out the best and most suitable localities for more immediate settlement throughout that vast region, and the class best suited for success in those localities.

)un-

for

van

con-

ugh

the

and

'oad

ven-

jure

sur-

vith

of a

ome

irty

wild

also

hich

the

tock

oses The

ekly

ing,

80 8

mail

the ome

E or

ntful

be t

d, is

und

ned

pods

the

ters

ting

up

Red

any

ude. ting

The

and 7 be

the

It would be absurd to expect any country of this vast extent to be all equally fit to receive the plough at once. If only one-third is here pointed out as awaiting the industrious hand of man to ensure him independence, the other two-thirds are parts requiring draining or partial clearing. It would also be absurd to suppose it all equally fertile, as there is a considerable difference between the deep beds of black vegetable mould which generally prevail, and of course there are occasional bad spots and poor sandy ground, which must be found in all countries; but prominent among the questions proposed by the emigrant or capitalist seeking a new home in a new country are those concerning the climate, its temperature, adaptation to the culture of the grand staples of food, and its healthfulness. The grand staples of the North-West of Canada will be *Bread*, *Beef*, and *Wooi*.

Many readers of this little work who may be intending to emigrate, and have a longing desire to realize the romance and happiness of a life in the Western States of America, drawn to that, by the glowing and attractive pictures and representations which have been held out throughout Europe, of their riches, should know, that Iowa, and other States, to-day contain thousands who would gladly leave for any where, if not to return to their native land, if they could; fever and ague, poor and unsaleable land, dearly bought, have brought the inevitable end, ruin. The writer, alas, has seen too many letters telling the pitiful tale, and as a serious warning to intending emigrants and capitalists in Europe, desiring to settle upon or invest in United States Railway lands, we select extracts from an official report by General W. B. Hazen, U.S.A., and recently published in the New York Tribune, especially as, on the other hand, the opinions and testimony of the most experienced travellers and authors of the highest standing are given regarding that portion of the North-West of the Dominion of Canada to which the title of this pamphlet is confined. He says, speaking in the first place of the lands of the Northern Pacific Railway: "For two years I have been an observer of the efforts upon the part of the Northern Pacific Railroad Company to make the world believe this section to be a valuable agricultural one, and with many others I have kept silent, although knowing the falsity of their representations, while they have pretty fully carried their point in establishing a popular belief favorable to their wishes.

"When reading such statements of its fertility as appear in the article entitled 'Poetry and Philosophy of Indian Summer,' in that most estimable periodical, *Harper's MontAly* of December, 1873—in which are repeated most of the shameless falsehood, so lavishly published in the last two years, as advertisements in the interests of that company, and perhaps written by the same pen—a feeling of shame and indignation arises that any of our countrymen, especially when so highly favored with the popular good-will and benefits, should deliberately indulge in such wicked deceptions. The theoretical isothermals of Captains Maury and Blodget, which have given rise to so much speculation, and are used so extravagantly by those who have a use for them, although true along the Pacific coast, are not found to have been true by actual experience and observations, in this middle region.

" The past season, as seen by the meteorological report, has been exceptionally rainy and favorable for agriculture here, and the post has with great care, and by utilizing all the available season, made an extensive garden with the following results. The garden is situated immediately on the river bank, about two feet above high water. Potatoes, native corn, cabbage, early sown turnips, early peas, early beans, beets, carrots, parsnips, salsify, cncumbers, lettuce, radishes and asparagus have grown abundantly and have matured; melons, pumpkins and squashes have not matured; tomatoes did not turn red; American corn (early) reached roasting ears; onions, with wheat and oats, matured at Fort Berthold, D. T., one hundred and fifty miles below, in the Missouri River. I am told by those who have been here a long timethat this may be taken as a standard for what may be expected the most favorable seasons in the immediate bottoms of the streams. The native corn matures in about ten weeks from planting. It puts out its ears from six to eight inches from the ground, and has a soft white grain without any flinty portion, and weighs about two-thirds as much as other corn.

"My own quarters are situated on the second bench of the banks of the Missouri, at about fifty feet above that stream, and six hundred yards away from it. And to raise a flower garden ten feet by forty, the past two years, has required a daily sprinkling of three barrels of water, for which we were repaid by about three weeks of flowers.

"The site of this garden is supposed to be exceptionally fruitful, but I have before me a letter from Mr. Joseph Anderson of St. Paul, Minn., who was hay contractor at this post in 1872. His letter states that in order to find places to cut the hay required by his contract that season, some nine hundred tons, he was compelled to search over a space of country on the North-side of the river, twenty-five miles in extent in each direction from the post, or some four hundred square miles, and that there was none thick enough to be cut for as great a distance beyond. Respecting the agricultural value of this country, after leaving the excellent wheat-growing valley of the Red River of the North, following Westward one thousand miles to the Sierras, excepting the very limited bottoms of the small streams, as well as those of the Missouri and Yellowstone, from a few yards in breadth to an occasional water-washed valley of one or two miles, and the narrow valleys of the streams of Montana already settled, and a small area of timbered country in North-West Idaho (probably one-fifteenth of the whole,) this country will not produce the fruits and cereals of the last, for want of moisture, and can in no way be artificially irrigated, and will not, in our day and generation, sell for one penny an acre, except through fraud or ignorance; and most of the here excepted will have to be irrigated artificially. I write this, knowing full well it will meet with contradiction, but the contradicticr. will be a falsehood. The country between the one-hundredth meridian and the Sierras-the Rio Grande to the British possessionswill never develop into populous states because of its want of moisture. Its counterpart is found in the plains of Northern Asia and in Western We look in vain for those expected agricultural settlements Europe. along the Kansas and Union Pacific Railroads, between these two lines,

в

e 🗇

hero

him

g or

ally

ls of.

are

n all

rant

ning

ples

st of

rate,

life

and

out

ther

any

and

e in-

lling

and

tates

ieral

lork

nyot

; are

n of

avs,

vay :

rt of

this

bave

7hil**e**

oular

ı the

most

hich

d in

any,

gna-

 \mathbf{ghly}

itely

ls of

)ecu-

hem,

true

and 20 years hence the search will be quite as fruitless. We have in Nevada and New Mexico fair samples of what these populations will be. My statement is made from the practical experience and observation of 18 years of military service as an officer of the army, much of which has been upon the frontier; and having passed the remainder of my life a farmer. For confirmation of what I have here said, I respectfully refer the reader to General G. K. Warren, of the Engineer Corps of the Army, who made a scientific exploration of this country, extending through several years, and has given us our only accurate map of it; or to Prof. Hayden, for the past several years engaged upon a similar work. The testimony of Gov. Stephens, Gen. Fremont, and Lieut. Mullans, is that of enthusiastic travellers and discoverers, whose descriptions are not fully borne out by more prolonged and intimate knowledge of the country.

"Herr Hass, the agent of the Berlin and Vienna banks, sent out to examine the country, could easily say the country is good so long as he advised his people to invest no money in it; and it is doubtful if that remark was based upon a sufficiently authoritative investigation of the country to merit the credence given it. Certainly it is incorrect; and especially valueless is the testimony of men of distinction of our own country who are not practical agriculturists, but have taken journeys in the fruitful months of the year to the Red River of the North, to the rich valleys of Montana, or to the enchanting scenery of Puget Sound, except upon those particular points.

"I am prepared to substantiate all I have here said, so far as such matters are susceptible of proof, but, from their nature, many things herein referred to must, to many people, wait the action of the great solvent—Time."

In a later report, covering a greater extent of country, he quotes the testimony of persons who have examined the country as "Confirming my repeated statement that the country lying between 100 West longitude and the Sierra Nevada Mountains, all the way from Mexico to the British possessions in the North, is, in an agricultural sense, practically valueless, except in a few exceptional cases, where water can be used for irrigation; and that, even with this process, not much more than one aere in many thousands upon the average, can be made available on account of the scareity of water."

General Hazen proceeds:

"The past season has been one of unusual and somewhat remarkable rains in Dakota, as well as in many other parts of the world. This has given fair crops of roots, vegetables and other grains, without irrigation, and has given the far struggling farmers about Bismarck great hopes for the future; but the officers of the land office told me in November that they are selling very little land, and that, even if the crops of the last very exceptionably favorable year could be taken as a criterion, general agriculture could not be made profitable in that region, remembering the suffering of those who have sought homes to the Westward of the limit of sufficient rainfalls. The great need of correct information upon the subject to enable Congress to dispose intelligently of questions involving the capabilities of this country, the building up of new and populous States, such as Wisconsin, Iowa and Missouri, will no longer be seen on our gresent domain, and all calculations based upon such a thing ar⁻ false, while all extraneous influences brought to bear upon emigration, to carry it West of the one hundredth meridian, excepting in a very few restricted localities, are wicked beyond expression and fraught with misery and failure."

le in

be.

tion

hieh

life

ully

the

; or ilar

ieut.

nose nate

it to g as ul if

tion

ect;

our

iken

the

v oi

such

ings

reat

otes.

irm-

Vest

o to

acti-

n be

nore

nade

ains

fair

ı the

icers and

d be

that

the rma-

tions

lous

our

e all

From this it is not difficult to see that the entire expansive movement of population on the American Continent will be concentrated in the direction of our fertile valleys, of the Saskatchewan and Peace Rivers; and the Canadian Pacific Railway running through a country fertile for more than two-thirds of its whole length, can be fed by an industrious and wealthy population, besides developing its immense mineral wealth, East and West.

Let as now draw a comparison between the resources offered to the emigrant by the new Western States or Territories and that of the fertile regions of the North West of Canada.

In 1858 Capt. Palliser was requested by the Under Secretary of State for the Colonies to state his opinion on the country he was engaged in exploring, and he describes the region drained by the Saskatchewan in the following words:—

"The extent of surface drained by the Saskatchewan and other tributaries to Lake Winnipeg, which we had an opportunity of examining, amounts in round numbers to one hundred and fifty thousand square miles. This region is bounded to the North by what is known as the strong woods, or the Southern limit of the great eircum-arctic zone of forest which occupies these latitudes in the Northern Hemisphere. This line, which is indicated on the map, sweeps to the North-West from the chore of Lake Winnipeg and reaches its most Northerly limit about 54° 30° N. and longitude 119° W, from where it again passes to the South-West, meeting the Rocky Mountains in latitude 51° N., longitude 115° W. Between this line of the strong woods and the Northern limit of the true prairie country there is a belt of land varying in width, which at one period must have been covered by an extension of the Northern forests, but which has been gradually cleared by successive fires.

"It is now a partially wooded country, abounding in lakes and rich natural pasturage, in some parts rivalling the finest park scenery of our own country. Throughout this region of country the climate scenery of our own country. Throughout this region of country the climate scenery of our own country. Throughout this region of country the climate scenes to possess the same character, although it passes through very different latitudes, its form being doubtless determined by the curves of the isothermal line. Its superficial extent embraces about sixty-five thousand square miles, (whether geographical or statute he does not state; if the former, it would be about eighty-five thousand statute), of which more than one-third may be considered as at once available for the purposes of the agriculturist. Its elevation increases from seven hundred to four thousand feet as we approach the Rocky Mountains at Edmonton, which has an altitude of 3000 feet. Wheat is cultivated with success. The least valuable portion of the Prairie Country has an extent of about eighty thousand square miles, and is that lying along the Southern branch of the Saskatchewan, Southward from thence to the boundary line, while its Northern limit is known in the Indian languages as the 'edge of the woods,' the original line of the woods being invaded by fire.

being invaded by fire. "It is a physical reality of the highest importance to the interests of British North America that this continuous belt can be settled and cultivated from a few miles West of Lake of the Woods to the passes of the Rocky Mountains, and any line of communication, whether by waggon or railroad, passing through it, will eventually enjoy the great advantage of being fed by an agricultura' population from one extremity to the other. No other part of the American Continent possesses an approach even to this singularly favorable disposition of soil and climate.

"The natural resources lying within the limits of the Fertile Belt, or on its Eastern borders, are themselves of great value as local elements of future wealth and prosperity; but, in view of a communication across the continent, they acquire paramount importance. Timber, available for fuel and building purposes, coal, iron ore are widely distributed, of great purity and in considerable abundance; salt, in quantity sufficient for a dense population. All these crude elements of wealth lie within the limits or on the borders of a region of great fertility."

His Grace Archbishop Taché, of St. Boniface, whose long residence and travelled experience throughout the North-West, speaking of the Saskatchewan Country, says:

"The coal fields which cross the different branches of the Saskatchewan are a great source of wealth, and favor the settlement of the valley in which nature has multiplied picturesque scenery that challenges comparison with the most remarkable of its kind in the world. I can understand the exclusive attachment of the children of the Saskatchewan for their native place. Having crossed the desert, and having come to so great a distance from civilized comtries, which are occasionally supposed to have a monopoly of good things, one is surprised to find in the extreme West so extensive and so beautiful a region. The Author of the universe has been pleased to spread out, by the side of the grand and wild beauties of the Rocky Mountains, the captivating pleasure grounds of the plains of the Saskatchewan."

Confining his remarks to the capabilities for stock raising, His Grace further adds, referring to the great extent of pasturage:

"The character and richness of its growth equalling the finest clover. It is known that in cold countries grass acquires a nutritive power which its juices have not time to develop in warmer climates."

Captain W. J. S. Pullen, R.N., also speaking of the Saskatchewan, says, comparing with other countries:

"I have been in, viz., Australia, America, North and South Iadia, &c., that I have no hesitation in agreeing with Father de Smet, Mons. Borgeau, Blakiston and many others, that that there is a most extensive portion of the country so long governed by the Hudson's Bay Company ready and offering a good field forcolonization."

Lord Milton, who spent some time in the Saskatchewan Country, says :

"As an agricultural country its advantages can hardly be over-rated. The climate is milder than that of the same portion of Canada which lies within the same latitudes, while the soil is at least equal, if not of greater fertility. Coal of good sound quality is abundant in the Saskatchewan, Battle, Pembina and other Rivers. In some places the beds are of enormous thickness, and may be worked without sinking, as it often crops out along the river banks. Cereals of almost every description flourish even under the rude cultivation of the Half-breeds. The same may be said of all the root crops which are ordinarily grown in England, Canada or the Northern States of America."

Mr. W. B. Cheadle, an English gentleman who accompanied Lord Milton, also says:

"At Edmonton, eight hundred miles distant from Fort Garry, near the Western extremity, wheat grows with equal luxuriance, and yields thirty to fifty bushels to the acre, in some instances even more. The root crops I have never seen equalled in England; potatoes get to an immense size, and yield enormously. Flax, bemp, tobacco, all grow well; all the cereals appear to flourish equally well; pluns, strawberries, raspberries and gooseberries grow wild. The herbage of the prairie is so feeding that corn is rarely given to horses or cattle. They do their hard work, subsist entirely on grass, are most astonishingly fat; the draught oxen resemble prize animals at a cattle show. The horses we took with us were turned adrift at t' e beginning of winter, when snow had already fullen; they had been over-worked and were jaded and thin. In the spring we hunted them up, and found them in the finest condition, or rather too fat. The soil in La Belle Prairie, where we built our hut for the winter, was *four feet deep*, and free from rocks or gravel—the finest loam. The climate is that of Upper Canada, or perhaps rather milder. The summer is long and warm, the weather uniformly bright and fine; with the exception of occasional showers, a wet day is almost unknown. The winter is severe and unbroken by thaw, but pleasant enough to those able to house and clothe themselves warmly."

Prof. John Macoun, M.A., Botanist, who thoroughly explored the Saskatchewan and Peace River Country, says:

"In Crofutt's Trans-Continental Tourists' Guide occurs the passage, speaking of the Prairie West of Antelope, on the line of the Union Pacific Railway, "We now enter on the best grass country in the world,' and further on he says: "The country is destined at no distant day to become the great pasture land of the continent." "Now," says Prof. Macoun, "I have passed over these plains from Laramie to Antelope, which are represented as being the best grazing lands in the world, and which are now supporting thousands of cattle, and they bear no more comparison to our plains (the Saskatchewan) than a stubble field does to a meadow. While they have 1000 miles of sage plains (valueless), for bunch grass soon dies out when pastured, and sage brush takes its place, we have over 1000 miles, from East to West, of land covered at all times of the year with a thick sward of the richest grass, and which is so nutritious as to keep horses in good condition. though travelling, as ours did, at the rate of forty miles per day."

Further on he says of the Saskatchewan :

"That there is a great uniformity respecting soil, humidity and temperature throughout the whole region, is apparent from the unvarying character of its natural productions. Spring flowers were found on the plains April 11th, and the frogs croaking the same evening. During 20 years in Ontario, he never observed our first spring flower (Hepatica triloba) as early as that except twice."

• Again he says :

ce;

bsi-

ng

are ure

ost

ent the

are find

the ties the

His

t is

ices

an,

that

ston

7 80

for

try,

The

the

l of ther

ked

very

ame

ada

ord

the

fifty

ever sly.

ally

age do

ight

vere

"It requires very little prophetical skill to enable any one to foretell, that wery few years will elapse before this region will be teeming with flocks and herds."

The Rev. George M. Grant, in "Ocean to Ocean," recently published, says, from his own experience also of the Saskatchewan country:

"The climatological conditions are favorable for both stock raising and grain producing. The spring is as early as in Ontario, the summer is more humid, and, therefore, the grains, grasses and root crops grow better; the autumn is bright and cloudless; the very weather for harvesting; and the winter has less snow and fewer snowstorms, and, though in many parts colder, it is healthy and pleasant, because of the still dry air, the cloudless sky and bright sun. The soil is almost everywhere a peaty or sandy ¹oam resting in clay. Its only fault is that it is too rich. Crop after crop is raised without fallow or manure."

The concluding and more recent testimony offered is the following extract from the Speech from the Throne of His Excellency the Lieutenant-Governor of Manitoba, at the opening of Parliament, on 30th January last. Speaking of the prosperity of the Province of Manitoba, a part of the North West, he says:

"A harvest was reaped of such an abundant character, as to prove beyond all question that Manitoba is entitled to take the highest rank as an agricultural country."

The foregoing corroborating testimony must be sufficient to carry conviction to the mind of the most ordinarily intelligent intending emigrant or investor, of the great superiority, in point of soil, climateand agricultural capacity, of this vast Saskatchewan Country over that of any portion of the United States, which have risen so rapidly from the condition of a fringe of Provinces along the Atlantic to that of a mighty nation, spreading its arms across the continent.

Minnesota, the best agricultural and healthiest state in America, is not equal to the soil of the Saskatchewan. Its richest part is in the valley of the Red River, and there it contracts to a narrow trough only a few miles wide, beyond which the soil is generally thin and poor; but, notwithstanding all difficulties, most of the emigrants to Minnesota are prospering. What a proud position the United States. once occupied in the eyes of the whole world | "Ho! every one that wants a farm, come and take one," it cried aloud, and in every language. Poor men, toiling for a small daily wage in the Old Country, afraid of hard times, sickness and old age, heard the cry and loved the land that loved them so well and offered so fair. They came in thousands, and found, too, that it kept its word; and then they came in tens and hundreds of thousands, till now less liberal offers have to be made because most of the public domain that is worth any thing has been absorbed, as the testimony of General Hazen amply proves. Poverty and destitution reign everywhere throughout the larger cities of the Atlantic, and thousands of immigrants glad to return, if they have the means, by the ship that brought them out. Now our vast virgin prairies are thrown open to the world, while there is little good land left in the United States available for settlement under the homestead laws, and Railway land which, in the Saskatchewan Country would be considered inferior, can only be purchased at enormous rates, varying from five to twenty dollars an acre, and even more. Any intending emigrant or each male member of his family over twenty-one years of age is to-day invited by Canada to come and take a farm of one hundred and sixty acres free and ready for the plough and which, in many places, would be envied even by the wealthy. Let the emigrant who may read this, do so carefully, and be no longerdeceived by the influences of a vast army of agent paid in proportion to their success. Every principal railway station in Europe is papered with their glowing advertiscments, floods of pamphlets in every language, arrangements perfected in the minutest details for forwarding the ignorant and helpless stranger from New York and Chicago to any point he desires.

They make the doubter believe that it is better to pay their company from \$5 to \$20 an acre for "the best land in the world," "rich in minerals," "with no long winters," accompanied with free passes over the railway and long credits, "one-tenth down, the rest when it suits you," which the chances are, never,—loss of health and discouragement, land him and his family, in the great majority of cases, in irretrievable ruin and misery. These brilliant offers and prophecies, are held. out as better than to take up free grants in the Saskatchewan Country of the North West of the Dominion of Canada.

HOW TO GET THERE, AND WHO SHOULD GO THERE AT PRESENT.

ry ng

to

at

m

` a

is

he

gh.

nd

to

tes.

nts.

or

rd

ed

bo,

þu-

he

sti-

 \mathbf{gn}

of

at

he

ole

he

ur-

re,

his

ne

he

ıy.

to

ith

ze,

he

nÿ

m-

 \mathbf{ch}

3**e**8

it

ze-

€v-

eld.

ry

The emigrant leaving Europe and arriving in Quebec or Halifax, in Canada, may travel direct through by railway to the Red River, where a splendid steamer will carry him down that river to Winnipeg, the capital and commercial centre of Manitoba, and the gateway to his destination, in whatever part of the North-West that may be.

The route from Quebec by railway being as follows: by Grand Trunk via Sarnia and Port Huron to Detroit, in the State of Michigan; thence by Michigan Central to Chicago; Chicago to St. Paul by either of the lines; and from St. Paul to a point on the Red River, from which first-class steamers run down the river to Winnipeg the fare by this route being \$51.85, first class, by immigrant cars \$34.00. The total distance from Quebec being about 2000 miles.

From New York or Boston, by rail, to Chicago and St. Paul, as. above, at about the same rate.

From Quebec by Grand Trunk Railway to Toronto, 505 miles. From Toronto there are two routes to Manitoba by the lakes, and regular lines of splandid steamboats on each: one via Sarnia and theother by the Northern Railway and Collingwood. Both of theseconnect at Duluth at the head of Lake Superior. From Duluth theemigrant goes by the Northern Pacific Railway 225 miles to a point on the Red River; from which the Red River line of Steamers carries. him to Winnipeg, in the Province of Manitoba. The total distancefrom Quebec by this favorite route being about 1520 miles, fare, first class, \$51.85, fare, second class, \$27.50. Information regarding routes and fares should be applied for at any of the Dominion Immigration-Agencies in Europe or Canada. For addresses of which see end of this. pamphlet.

Those going to the Saskatchewan country as farmers or stock-raisers would require to command sufficient capital to make a fair start with, as estimated under the heading of outfit, after landing at Winnipeg. Of course agriculturists with larger capital are the more eligible, and particularly those who desire to go into stock raising, profiting by their experience, and desiring larger and quicker returns for labor bestowed and capital invested.

An English writer has said: "Formerly the richest countries were those in which the products of nature were the most abundant, but now the richest countries are those in which man is the most active." We may justly claim to have both essentials in full measure. Our bountiful soil ensures the first, and our bracing atmosphere the second.

The capitalist and the laboring immigrant are equally invited. The former will find ample inducements for safe and largely remunerative investments. A cordial welcome is extended to all, to partake of the bounties which are offered to the enterprising and industrious who may aid in developing the vast resources with which nature has endowed the Saskatchewan Country. It is here, also, that may be possessed the perfect health requisite for their highest enjoyment; it is not too much to claim that it presents unequalled inducements to those in search of new homes in a new land. What are bountiful harvests of golden grain, rich and mellow fruits, and all the wealth the earth can yield, if disease must annually visit the settler's dwelling, and death take away, one by one, the loved and the young?

It is well known that some of the fairest portions of the Western States are so fruitful of the causes of disease as almost to preclude settlement.

CLIMATE AND ADAPTATION TO AGRICULTURE.

Frequent references are made throughout this pamphlet to the superiority and healthiness of the climate of the Saskatchewan Country. It is almost identical with that of the Province of Manitoba, therefore, the writer cannot do better than quote what he has already stated in a previous pamphlet on Manitoba, as follows: "The dryness of the air, the character of the soil which retains no stagnant pools to send forth poisonous exhalations, and the almost total absence of fog or mist, the brilliancy of its sunlight, the pleasing succession of its seasons, all conspire to make Manitoba and the North-West a climate of unrivalled salubrity, and to make this the home of a joyous, healthy, prosperous people, strong in physical, intellectual, and moral capabilities, and this is sustained by the experience of its inhabitants."

Its distinguishing features in relation to husbandry. The melon growing in open air, and arriving at perfect maturity in August and September, may be briefly explained by reference to the amount of sunlight received during our growing seasons, viz.: whilst at New Orleans in July they have fourteen hours of sunlight, we have sixteen, with much longer twilight than they, consequently our vegetation grows more rapidly than theirs, and matures much sooner. This is a beautiful law in compensation, as what we lack in heat is made up in sunlight during our summers. Changes in our temperature, it must be admitted, are sometimes sudden and violent. We are about half way to the North Pole, and subject to either extremes. This instead of being a disadvantage is rather in our favor, it gives variety, a thing desirable at times. Then again these changes are, for the reasons already given, seldom pernicious. Plants and animals are armed with the proper implements for resistance. I would not infer that we are subject to hurricanes, or other violent commotions of the atmosphere, any more or as much as other places. But we have a touch at times of both extremes, a vibratory movement of the climates of the torrid and frigid zones."

Notwithstanding, there is no place south of us where crops are surer, or where the quality of vegetables is better, attaining enormous sizes. Early Rose potatoes were sent from here in October, 1876, for exhibition at the International Exhibition in Philadelphia, which weighed $2\frac{1}{2}$ to $3\frac{1}{2}$ pounds, each, and received awards, as well as other vegetables and cereals, wheat in particular.

With the progress of the year the supply of heat and moisture slowiy declines until the autumn harvest is closed. The autumnal equinox being passed, and the season of vegetable growth ended, suddenly the fall of rain is arrested, Indian summer is ushered in, and then follows the liveliest month, generally well into November, of all the year; the weather warm, the atmosphere hazy and calm, and every object appearing to wear a tranquil and drowsy aspect. A few days more and the sleeping earth lies quiet and serone, when winter fairly reigns, the most healthful and invigorating of the seasons, and is to many the charm of the year. As a further convincing proof of the great agricultural capacity of the soil, it is only necessary to state that the returns from Prince Albert and other new settlements on the Saskatchewan show a yield of 40 bushels of spring wheat to the acre, in several instances mostly off newly broken land, the average weight being about 63 pounds to the bushel. The average yield of wheat in the Province of Manitoba deduced from the local estimates is 25 bushels to the acre, while the average production in the State of Minnesota as deduced from its own official returns, and which is considered the best wheat growing State in America, is only set down at 20 bushels to the acre.

In this comparison there is certainly food for honest pride in our agricultural capacity in addition to the wheat being of a superior quality, as has been proved by large quantities having been purchased during the past season for exportation to the older Provinces, and even to the United States for seed purposes, at a high price, samples of our wheat having attracted considerable attention at the Centennial Exhibition at Philadelphia, 1876. The fact established by climatologists that "the cultivated plants yield the greatest products near the Northernmost limit at which they will grow " is fully illustrated in our productions. It is a well known fact that, in Southern latitudes, the warm spring develops the juices of the plant too rapidly. They run into the stalk and leaf to the neglect of the seed. Corn-maize, for example, rises 30 feet high in the West Indies; but it produces only a few grains at the bottom of a spongy cob, too coarse for human food.

The cool, late springs of Northern climates restrain the undue luxuriance of the stem or leaf, and throw the chief development of the plant into the ripening period. This remark applies equally to all the cereals, esculent roots and vegetables.

The following important analysis of a sample of soil of the country was made at the instigation of Messrs. Owens of Galashiels and other gentlemen of capital, practical farmers in Scotland, who recently paid a visit to this country and became so favorably impressed as to invest largely in lands, the analysis being made by Dr. Macadam, the well known lecturer on Chemistry in the University of Edinburgh.

ANALYTICAL LABORATORY, SURGEON'S HALL, Edinburgh, 14th Dec., 1876.

•

ANALYSIS OF SAMPLE OF MANITOBA SOIL.

Moisture	21.364
Organic matter containing nitrogen equal to ammonia, 23°	11.223
Saline matter :	
Phosphates 0.4	
Carbonate of lime 1.7	
Carbonate of magnesia 0.9 Alkaline salts 1.2	37
Alkaline salts 1.2	273
Oxide of iron 3.1	15 7.560
Silicious matter :	
Sand and silica 51.7	
Alumina 8.1	32 59 .853
	100.000

ho

r's

?

nrn

ide

tho

ın-

ba,

dy

ry-

ant

nce

ion

t a

us.

ral

8."

on

nd

of

ew

en,

on

s a

in

bo

ay

of

ng

ns

ith

tre

re,

168

rid

re

us

for ch or

iy ox he ws he ir"The above soil is very rich in organic matter, and contains the full amount of the saline fertilizing matters found in all soils of a good bearing quality."

(Signed,) STEVENSON MACADAM, M.D., Lecturer on Chemistry, &c.

THE ADVANTAGES OF PRAIRIE LANDS TO SETTLERS.

The chief peculiar advantage of the Saskatchewan Prairie Country as a field for settlement lies in the combination it offers of prairie and wood lands; the full advantage of which can be appreciated only by those who have had practical experience of the great and continued labor required to clear off and cultivate a new farm in a wooded country, and the obstruction it presents to the making of the roads necessary for the formation of new settlements.

Much is said of the advantage of the superior supply of wood for fuel and fencing afforded by wooded countries; but these are indefinitely over-estimated by many in comparing the facilities for settlement offered by prairie lands and wooded countries respectively. Such a comparison can be best appreciated by reducing the matter to figures as far as possible.

For the benefit of those not familiar with the labor of making a farm in the back woods of the older Provinces, it may be mentioned :

The first and most obvious cause of expeuse, in money or labor, is the necessity of clearing off the wood, before the land can be even imperfectly cultivated, the average cost of which is three pounds five shillings an acre; but as the stumps still remain, an outlay of twentyfive shillings an acre may be set down as to be incurred afterwards, in getting rid of them. Where the stumps are of pine or the land stony, the cost will be much greater. In general, pine stumps if removed at all will cost at least five shillings a piece, and some will cost twenty-five shillings. We have here as one item, at least four pounds ten shillings an acre, of expense to be incurred, on account of the wood, before the land can be brought thoroughly under the plough.

This is the cost of those who can afford to pay for the labor of skilled back-woodsmen, accustomed to the use of the axe, who can do twice as much of that kind of work as the immigrant from Europe even though accustomed to other kind of hard labor.

To the tenant farmer, or farm laborer from Great Britain, whose time and industry, if applied to the cultivation of our rich prairie land, would be even more valuable than that of the back-woodsman, the cost of clearing wood land in money's worth of his labor will be twice as much. If he be very young he may learn the use of the axe perfectly, if not he will never learn to use it so as to be able to do as much work with it as the native back-woodsman.

As by far the greater part of the immigrants who settle in the woods have to clear their farms by their own unskilled labor, admitting even that they become gradually more proficient, the cost to them in their own labor, of clearing their farms, and removing the stumps, may, on a low estimate, be set down at five pounds ten shillings an acre. We do not speak here of the value which their labor in clearing, would command. No one would give them such a price for it. We are speaking of the value of the labor unavoidably lost by them on account of the woods.

Here we have, then, to a family clearing, a farm of a hundred acres in ten or fifteen years, a loss of *five hundred and fifty pounds on*. account of the woods.

The settler expends all this and ten or fifteen years of the best of his life, in toilsome struggles to convert his farm into such proportions of open and wooded land as the settler on our partly wooded prairie landsfinds his when he first goes on it, in other words, he actually receives from the government the free gift of a ready-made farm of the richest kind. He can put as much land under the plough and reap the fruit of it soon after commencing, as the former can do after ton or fifteen years of crushing toil in clearing land, which necessarily consumes much time which he would gladly devote to more extensive cultivation and raising larger crops when the woods are not an obstruction to his doing so.

Besides this relief from heavy toil and time lost in clearing there is another advantage of prairie land that operates strongly in the settler's favor, the full value of which can only be appreciated by a man who has made a beginning in the unbroken forest, an advantage which tells immediately to the personal comfort and benefit of the settler and his. family—that is, the infinite abundance of the rich grass for summer and winter food for cattle, with which he is surrounded.

The new settler on our prairie land can keep as many cows, for the supply of his family with milk and butter and cheese for sale as it may suit his means to purchase from the first day of his settlement; for his pasture and meadows are already in abundance before him, and in most places the cattle can find the chief part of their winter food for themselves, and be fat in spring.

It is not surprising, therefore, that so many European immigrants have hitherto passed through Canada to seek the prairie land of the United States. Even old and successful settlers in Canada have been tempted, and found it to their advantage to do so, although they had nothing like the advantages in point of climate and agricultural capacity which the North-West of Canada can now offer to millions; that wonderfully rapid development which the United States experienced within the last quarter of a century has ceased, its vast expanses of fertile prairie land is nearly all absorbed, what little is left in private hands and railway corporations can only be purchased at enormous prices, while we are now able to offer better land free to immigrants, than the United States, or any of its railway companies can offer.

The grooves worn smooth by the millions tramping westwards will hereafter change in the direction of Canada's boundless prairie lands.

STOCK RAISING AND WOOL GROWING.

Without doubt the Saskatchewan country must become one of the best grazing countries in the world. Prominent among its advantages

12

d

У

d

у

d

1-

У

þr

e-

0-

h

Ъđ

m.

13

n-

10

ÿ-

in

y,

at

70

3H

10

3d

13

ch

se

d,

st

as

y,

·k

ie it-

m s,

e.

are: 1. The richness and luxuriance of the native grasses. 2. The great extent of unoccupied land, affording for many years to come a wide range of free pasturage. 3. The remarkable dryness and healthfulness of the winter. The sleet, slush, mud and the train of diseases, which the damp and variable winters of milder climates inflict upon animals and men, are here nearly unknown. The cold dry air sharpens the appetite, and promotes a rapid secretion of fat, and a vigorous muscular development. Wool grows finer and heavier, and mutton and beef sweeter and more juicy, the effect of climate and rich herbage combined.

According to established laws of nature, cold climates require a larger quantity and finer quality of wool or fur than warmer ones, hence the wool and fur-bearing animals are found in perfection only in northern regions. The thick coating of the sheep especially identifies it with a cold country. The excessive heat to which their wool subjects them in a warm climate, as in Australia, generates disease; the rot and other diseases so ruinous in warm and moist climates are unknown here.

Although the winters are apparently longer the actual number of days which stock has to be fed here is no more than in Ohio, and Southern Illinois and Kansas. The washing, chilling and debilitating rains of these States are far more injurious to out stock than our severest cold.

Any practical man will see that such advantages, for unlimited cattle feeding, without the labor of clearing land and raising hay crops, combined with extreme richness of soil in the valleys, are weighty effects against the coolness of the winter climate.

It may here be well to draw the attention of the capitalist to the fact that this prairie land is the place for steam ploughs, reaping, mowing and threshing machines; with such machinery one family can do the work of a dozen men.

UTILIZING THE BUFFALO.

In connection with stock raising on the Saskatchewan, the attention of the breeder of horned stock is drawn to the opportunities offered of rearing a clear stock whose qualities may become famous.

In Nebraska to-day, and other parts of the West, the buffalo is being utilized for breeding purpose, with an encouraging degree of success.

A western American paper asserts that buffalo cows have been crossod with short-horn bulls, and that the progeny possess superior dairy qualities. Buffalo bulls are also used for crossing with native cows. The male produce of this cross make excellent bulls, and, when crossed with good milkers of any of the milch families, the heifers yield largely of a rich quality of milk from which the finest butter can be made. In certain sections of Nebraska half and quarter bred buffalo stock is quite common.

Notwithstanding the dairy stock in that state crossed originally with the buffalo were of ordinary character the half-bred yield an average of fourteen to fifteen to sixteen quarts per day, the milk being of a rich and fine flavor, making the best butter. These half-bred also take on flesh very rapidly, and make excellent beef. A remarkable feature connected with this cross of the buffalo with domestic cattle is the fact that the color of the bison and the majority of its distinguishing characteristics disappear after successive crossing. Its outward conformation is also, in process of time, in a great degree lost sight of. The hunch or lump of flesh covering the long spinous processes of the dorsal vertebre becomes diminished with each successive cross, and will, doubtless, also disappear entirely as the origina. type becomes merged in the domestic animal.

Further experiments may show that decided advantages will come from these crosses, among which are increased hardiness and improved dairy qualities. Perhaps no animal with which we are acquainted possesses such remarkable properties. His migratory habits and fitness for great extremes of heat and cold are the results of **natural selection and the struggle for existence for untold centuries** by which he has arrived at vigor of constitution, fleetness and muscular strength rarely, if at all, met with in the ox tribe. These are qualities of great value which cannot be disregarded, and particularly when we consider the direct and indirect advantages that judicious crossings of domestic animals have bestowed upon civilization to an extent not to be calculated. A full-grown buffalo will weigh from 1,200 to 2,000 pounds and even more. In winter his whole body is covered with long shaggy hair mixed with much wool. He roams at large throughout the Saskatchewan country, particularly in the rich valleys at the base of the **Rocky Mountains, and annually thousands are slain merely for his robe**, which is esteemed everywhere on this continent and in Europe. It is to be hoped that the enactment of judicious laws will in future put a stop to the past wanton destruction of this valuable animal. A correspondent of the Turf, Field and Farm gives some interesting facts regarding the domestication of the buffalo in Nebraska.

He began with two cows and a bull, which he kept with his tame stock. In the Spring the cows calved, and in three years the calves became mothers, yielding an average of 14 quarts of the richest milk daily, for an average of five months. He adds that sufficient experiments have been made in crossing the buffalo with native and grado short-horn cattle, and have been attended with such successful results, that the most sceptical people cannot fail to be satisfied, as to the advantages and value of the intermingling of breeds.

This information and suggestion will no doubt meet with appreciation by those who desire to become successful stock raisers in our Far West.

DAIRY FARMING

Must also become in a few years an important source of wealth in the Saskatchewan Country. It is now conducted on a very large scale in the older Provinces, in connection with cheese and butter factories for European consumption. In the Province of Ontario alone no less than 200 cheese factories being in operation, that Province deriving an income of nearly two millions of dollars a year from this single article of

at

le

88

h

ls

10

ar

eť

n-

a

38,

ly

68

b-

10

n-

of

h-

ns

st

ed

)8,

ty

he

g,

an

n-

ed

ng

98-

iaile

od ch

in

bn.

th

ge `a

on

produce, and the quality esteemed almost as highly as the best English cheese.

With the progress of improved communications what a vast field is presented for the development of that branch of agricultural enterprise in this great grazing country.

THE BEET ROOT.

Beet root sugar manufacturing will certainly, at no distant day, be a question of much interest in this part of Canada, and occupy the attention of the capitalist, for without doubt the rich deep mould of our soil is immensely superior to anything upon the continent for the production of the sugar beet.

It is the opinion of the Monetary Times that the production of beet root sugar, if prosecuted on a sufficiently large scale, could be made very profitable. A calculation is given, setting forth the estimated results of the manufacture of a thousand tons of sugar beets in the States of New York and Pennsylvania, as made by an American gentleman who has given long consideration to the subject. It is as follows:

EXPENSES.

1000 tons of beets at \$4 per tor 'Estimated cost of manufacture	at \$5 per	ton	 \$4,000 5,000
Total			\$9.000

RESULT.

200 tons palp at \$2 per ton	\$400 600 ,000
Total results	
Leaves a profit of	,000

The sugar beet will grow on our prairie soil to great perfection. Those sent from here to Philadelphia where the surprise and admiration of thousands from all parts of the world.

This fact being established, it next becomes important to have a proper test made of the percentage of saccharine matter the beets grown in our soil will yield, and its suitability for manufacture. It is advisable the beets intended for sugar manufacture, should be grown on old ploughed land, rather than the newly ploughed prairie.

This manufacture which has elsewhere been found so profitable will probably be found the same in the North-West of Canada.

MINERALS.

Referring to the vast and inexhaustible coal beds of the Saskatchewan, Sir William Armstrong, some few years ago, raised the question ish

l is iso

ay, the of the

eet ade ted the enfol-

ion. ira ve a

eets It is own

able

kattion in the Old Country of the possibility of the coal mines of England becoming after a time exhausted. The question was widely discussed at the time, and all became thoroughly convinced of what paramount importance to a country's prosperity were the coal fields.

From Geological reports, and the Engineer's surveys, the Saskatchewan district possesses one of the largest coal fields in the world.

Between the 59th parallel and the North Sea, it has been calculated that there cannot be much less than 500,000 square miles that are underlaid by true coal. The average breadth of this belt is about 280 miles. In addition to the coal, this country contains rich deposits of iron ore.

On the North Saskatchewan River, coal prevails with little interruption in beds two and two and a half feet thick on the bank of the river, from a little below Edmonton, upwards for two hundred miles.

On the Pembina River, 70 miles to the West, there is a seam ton feet thick, of a very superior quality. On the Battle River it is also noted, and in the Red Deer branch of the South Saskatchewan, 170 miles from its mouth, are extensive deposits of coal, and at 100 miles further up it is there in beds so close, that, of 20 feet of strata exposed, 12 feet are coal.

Specimens of coal from various sections of the Saskatchewan Country were recently forwarded for analysis to Professor Haanel of Victoria College, Ontario, with the following result. He says:

"The specimens were the out-crop in each case, and taken from points at least 300 miles apart. The accompanying table of assays of coal from some of the principal mines of the United States and Nova Scotia are highly valuable for comparison, and when it is remembered that their samples were taken from the bed of the mine, and my specimens from the out-crop, the superior quality of the Saskatchewan coal is fully established."

LOCALITY.	Spec. gr.	Moisture.	Vol. Matter.	Fixed. Carbon.	Ash.	
I II Maryland Pennsylvania Virginia Joggins Springhill. District of Pictou Same locality to top bench District of Richmond	1.337	$0.82 \\ 1.64 \\ 2.50 \\ 1.80 \\ 1.750$	$\begin{array}{c} 28.66\\ 29.07\\ 33.70\\ 33.57\\ 15.80\\ 17.01\\ 36.63\\ 36.30\\ 28.40\\ 25.875\\ 24.800\\ 25\end{array}$	$\begin{array}{c} 57.25\\ 56.94\\ 53.25\\ 50.90\\ 73.01\\ 68.82\\ 50.99\\ 56.00\\ 56.60\\ 51.428\\ 56.40\\ \end{array}$	$\begin{array}{c} 2.21\\ 2.58\\ 6.36\\ 8.64\\ 9.74\\ 13.35\\ 10.74\\ 5.20\\ 13.20\\ 10.425\\ 22.272\\ 13.35\end{array}$	100,00 100.00 100.00 100.00 99.80 100.00 100.00 100.00 100.00 100.00 100.00

ANALYSIS OF PROF. HAANEL, VICTORIA COLLEGE.

The numbers I to IV are as follows:— The Pembiua coal, 100 miles N. W. from Edmonton—I. That from near Belly River, South Saskatchewan—II. That from Belly River—III. That from Saskatchewan River, near Fort Edmonton, 900 miles N.N.W. of Fort Garry-IV.

 $i_{m} = 1$ and II are bituminous coals, of a bright lustre, irregular fracture, showing, to judge from the small specimens sent, no distinct lamination, of a high spec. gr. 1.375, comparatively free from sulphur, and giving out little tarry matter upon coking.

III and IV are also bituminous, of a less spec. gr., 1.340 and 1.337 respectively; lustre, dull; distinct lamination, fracture at right angles to lamination, irregular with bright surfaces. Parallel to the plane of lamination, the slabs separated are dull. Gives out considerable tarry matter upon eoking.

Many other seams are found over a wide extent of country, and it is but reasonable to infer that several of these will yield excellent fuel, for even in the richest coal countries there is no such abundant outcrops as here.

Surely with these riches and its vast agricultural resources, there is a great future in store for the Saskatchewan Country. Fortunate, therefore, will be the descendants of those who may now obtain a foothold within its gigantic borders, possessing as it does all the true elements of future greatness and prosperity.

With the completion of the Pacific Railway, its rapid growth and wealth will be unparalleled in the history of civilization.

TREE CULTURE.

As it is a matter of importance that every immigrant in the North West should endeavor to increase instead of decrease the wood he may have on his farm, as it is a fixed fact in Physical Geography that the more the land is clothed with trees, the greater the rainfall. In Palestine and Northern Africa, what were the most fruitful countries in the world 2000 years ago are now barren wastes. The cause is well known : the trees were cut down, none were planted in their place, the sun evaporated the rain. before it had time to permeate the soil, and in course of time the land was giver up to perpetual barrenness.

At the same time it may be well to remark that with us the long rich grass which clothes the prairies must act as a great preventive against the sun's power.

The agent which has caused the destruction of forests that once occupied many parts of the prairies is undoubtedly fire, occasioned by the carelessness of travellers and Indians camping, and the same swift and effectual destroyer prevents the new growth from acquiring dimensions, which would enable it to check their annual progress.

This, however, will soon be arrested with the advance of settlement and governmental care. In the State of Minnesota, forests have sprung up with wonderful rapidity on the prairies, as the country became settled so as to resist and subdue the encroachment of annual fires.

In view of the importance of the subject the following practical hints are offered, and will be found of value to the intending emigrant to the Saskatchewan Country.

Here is the experience of an extensive farmer in the State of Min-

nesota, his example can be equally well followed in any part of the Saskatchewan:

es

re,

on,

ng

37

to cf

rry

l it

lel,

ut-

e is

re-

old

nts

sui.

rth

av

the

les-

the

vn:

sun

in

ong

ive

octhe

and ons,

ent

ing

set-

ical

ant

lin-

In spring he covered seventy-two acres with cuttings of cotton wood, poplar and white willow, which have flourished finely, and, after two years, were from ten to fourteen feet high. At the same time he *planted several bushels of seed*, including two elder, oak, white and red elm, hard and soft maple and bass wood, and the sprouts from this seed in two years were three to five feet high.

DIRECTIONS FROM EXPERIENCE. PREPARATION OF THE SOIL.

A proper and thorough cultivation of the soil is an indisputable pre-requisite to success; without this thorough preparation, failure and disappointment are inovitable.

To secure the best results the ground must have been previously broken and the sod thoroughly decomposed, then, with a common stirring plough, the ground to be planted should be given a thorough ploughing to the depth of ten inches, after which it should be thoroughly harrowed until the ground is completely pulverized. It is recommended that the ground for a single row for a fence or for a hedge should be prepared in the above manner, in a strip eight feet wide, in the centre of which the cuttings should be set in, leaving a margin for cultivation four feet wide on each side of the cuttings.

METHOD OF PLANTING.

Stretch a small rope of suitable length over the exact place where it is desirable to plant the cuttings, each end of the rope to be staked firmly to the ground. The ground immediately beneath the rope should be smoothed off with a small iron rake. The planter should then take up as many cuttings as he can conveniently carry under one at m and proceed to stick them in the ground close up to the rope. They should be stuck deep, leaving not more in any case than two buds out of the ground. If stuck in the full length it is just ... well. It is advised that they should be stuck in standing, say at the angle of from 30 to 45 degrees and invariably butt end first. For a live fence or hedge, they should be stuck as nearly as possible one foot apart, 5280 cuttings will plant a mile of such fence. Two good hands can plant this mile in a day if the ground is partly prepared for them.

METHOD OF CULTIVATION.

As soon after planting as the weeds and grass show themselves, hoeing should be commenced; every cutting should be carefully hoed. All of the four feet margin on each side of the row should be hoed thoroughly, as soon afterwards as the cuttings have started, so that the row may be distinctly seen, the grass and weeds killed, leaving all of the four feet on each side of the row perfectly mellow. This process should be repeated two or three times during the season, as not a weed or a bunch of grass should be allowed to go to seed. Great care should be exercised in hoeing not to disturb the cutting of the young tree. After harvest all the weeds and grass found within the four feet margin should be gathered and burned.

Look out for prairie fires, and, if the plantation is in danger, burn round it.

It cannot be sufficiently impressed upon the tree planter that thorough cultivation the first season will ensure the success of the plantation. The second year the plants will do with half the cultivation, and the third year no further cultivation will be required. By pursuing this treatment the cuttings will be grown in five years to a size and height which will form an impenetrable barrier to horses and cattle, as well as a valuable windbreak. Ten acres planted in this way in rows eight feet apart will in that period (5 years) not only furnish all the fuel and fencing necessary to support a farm, but will also bring a handsome income from the fence poles which may be spared to less fortunate neighbors.

The earlier the cuttings are planted after the frost is out of the ground the better, but the planting may be continued to the 1st of June with success. Cuttings set in spring ploughing time should have the earth pressed on each. — of them as fast as the planting progresses.

The enttings may be recured from the nearest natural groves or belts of woods on the margin of streams or the river sides.

YOUNG TREES AND SEEDS.

Young aspen and poplar, one or two years old, may be gathered in waggon loads on the prairie in the vicinity of groves which fires have not run over. The seeds of the ash-leaved maple, the ash, and the elm (very pretty and suitable for protection round the house and stables) may be found in abundance from these trees along the margins of the streams, and may be gathered to most advantage late in the fall. Forest tree seeds are likely to succeed best if planted just before the ground freezes, the seed should be planted in drills in small furrows previously made by the hoe, and should be liberally sown, then covered with a small iron rake to a depth of from one to two inches. Seed necessary to be kept throughout the winter should be kept in moist sand, in boxes or barrels, two parts of sand to one of seed, and where they will be kept cool, and at about their natural moisture.

POLITICAL INSTITUTIONS.

tl

o T

a

0

GOVERNMENT.

The North West of the Dominion is as yet only under a Territorial form of Government. The Executive consists of the Lieutenant-Governor and a council, appointed by the Governor-General, by and with the advice of the Queen's Privy Council for Ucnada by warrant under his privy seal, holding office during pleasure. gin urn

hat anon, ing and as the g a

the ine the . or

055

red ros ind ind iarthe ore ows red eed oist ero

rial /erthe his 35

The seat of Government is located at a site lately selected on the Battle river, an important tributary of the North Branch of the Saskatchewan, already referred to descriptively. The site of the new capital is named Battleford, and, although only a few months in existence, is already assuming importance as a business centre.

The judicial power is for the present vested in resident stipendiary magistrates also appointed by the Queen's Privy Council for Canada. The Act for the organization of the North West Territories of which the following is a Synopsis provides that the Lieutenant Governor and Council of the North-West Territories, may make, ordain and establish ordinances as to matters coming within the following classes of subjects:

Taxation for local and municipal purposes.

Property and civil rights in the Territories.

The administration of justice in the Territories, including maintenance and organization of courts, both of civil and criminal jurisdiction, and including procedure in civil matters in these courts, but the appointment of any judges of the said courts shall be made by the Governor-General in Council.

PUBLIC HEALTH.

The licensing of inns and places of refreshment; Landmarks and boundaries; Cemeteries; Cruelty to animals; Game and wild animals, and the care and protection thereof; Injury to public morals; Nuisances; Police; Roads, highways, and bridges; The protection of timber;

Jails and lock-up houses;

And generally all matters of a merely local or private nature.

The imposition of punishment by fine or penalty or imprisonment for enforcing any ordinance of the Territories made in relation to any matter coming within any classes of subjects enumerated, provided that it be not inconsistent with certain statutes specified, or that any penalty does not exceed one hundred dollars.

A copy of every ordinance must be mailed to the Governor-General within ten days after passing, and may be disallowed any time within two years after. All such ordinances are to be laid before both Houses of Parliament as soon after their enactment as may be convenient. The Governor-General in Council may by proclamation from time to time, direct that any Act of the Parliament of Canada or any part or parts thereof or any one or more of the sections if any one or more of any such Acts shall be in force in the North-West Territories generally, or in any part or parts thereof to be mentioned in the proclamation for such purposes.

When any electoral district shall be established the Lieutenant-

Governor, by and with the consent of the Council or Assembly, as the case may be, will have power to pass ordinances for raising within such district by direct taxation, or by shop, saloon, tavern or any other such licenses, a revenue for local and for municipal purposes of such district, and for the collection and appropriation of the same in the promotion of such purposes respectively.

Whenever any electoral district shall be found to contain not less than one thousand inhabitants, the Lieutenant-Governor by and with the consent of the Council or Assembly, as the case may be, may pass ordinances erecting the same into a municipal corporation or corporations, as they may think fit; and thenceforth the power of the Licutenant-Governor and Council or Assembly in respect of taxation for municipal purposes shall cease; and every such municipal corporation shall thenceforth have the right to pass by-laws for raising within such municipality, by taxation, a revenue for municipal purposes in such district, and for the collection and appropriation of the same in the promotion thereof; and the Lieutenant-Governor and Council or Assembly, as the case may be, shall pass an ordinance or ordinances prescribing the process and authorities which may be exercised by any such municipal corporation and the mode and extent of such taxation. But it is provided that the power given to the Lieutenant-Governor and Council or Assembly, as the case may be, of taxation for local purposes of such district shall not be prejudiced by the erection of the same into a municipality or municipalities, but such power shall continue vested in them in respect of local purposes not comprised within such municipal purposes, as to which powers may be conferred. When any system of taxation shall be adopted in any district or portion of the North-West Territories, the Lieutonant Governor by and with the consent of the Council or Assembly, as the case may be, shall pass all necessary ordinances in respect to education, but a majority of the ratepayers, of any district or portion of the North-West Territories, or any lesser portion or subdivision thereof, by whatever name the same may be known, may establish such schools therein as they may think fit, and make the necessary assessment and collection of rates therefor; and, further, the minority of the ratepayers therein, whether Protestant or Roman Catholic, may establish separate schools therein, and in such latter case the ratepayers establishing such Protestant or Roman Catholic Schools will be liable only to assessments of such rates as they may impose upon themselves, in respect thereof.

ELECTORAL DISTRICTS.

When the Lieutenant-Governor is satisfied by such proof as he may require, that any district or portion of the North-West Territories, not exceeding an area of one thousand square miles, contains a population of not less than one thousand inhabitants of adult*age, exclusive of aliens or unenfranchised Indians, he is authorized to erect by proclamation such district or portion into an electoral district by a name and with boundaries to be respectively declared in the proclamation, and such electoral district will be thenceforth entitled to elect a member of

the Council or of the Legislative Assembly, as the case may be. The persons qualified to vote at any election are the *bona fide* male residents and householders of adult age not being aliens or unenfranchised Indians, within the electoral district, who may have respectively resided in such electoral district for at least twelve months immediately preceding the issue of the said writ, and any person entitled to vote may be Whenever the Lieutenant-Governor is satisfied as aforesaid, elected. that any electoral district contains a population of two thousand inhabitants of adult age, exclusive of aliens or unenfranchised Indians, he is to issue his writ for the election of a second member for the electoral district. When the number of elected members amounts to twentyone the Council before appointed will become defunct, and the members so elected will be constituted and designated as the Legislative Assembly of the North-West Territories, and all the powers by the Act vested in the Council will be thenceforth vested in and exercisable by the said Legislative Assembly. The number of members so to be elected is limited to twenty-one, at which number the representation is to remain; the members so elected are to hold their seats for a period not exceeding two years.

LAWS OF DESCENT.

The Act goes into minute particulars in defining the succession to real estate, in cases where the owner dies intestate. Relatives of the half blood are to inherit equally with those of the whole blood in the same degree, and the descendants of such relatives to inherit in the same manner as the descendants of the whole blood, unless the inheritance came to the intestate by descent, devise or gift of some one of his ancestors; in which case all those who are not of the blood of such ancestors are excluded from such inheritance. On failure of heirs under the prescribed rules the inheritance descends to the remaining next of kin of the intestate, according to the rules in the English statute of distribution of the personal estate. Children and relatives who are illegitimate are not entitled to inherit under any of the provisions of this Act.

ALIENS.

Aliens may acquire, inherit, grant, lease, and devise real estate within the North-West Territories. The Act provides that all lands, tenements, and hereditaments, and any share or interest therein, shall, as regards the conveyance of the immediate freehold thereof be deemed to lie in grant as well as in livery. Deeds of grant to be executed and delivered in duplicate, attested by one witness, and the execution and delivery thereof duly proved in oath, for the purpose of registration. No deed of bargain and sale of land in the North-West Territories will require enrolment or registration to supply the place of enrolment for the more purpose of rendering such bargain and sale a valid and effect ual conveyance for passing the land thereby intended to be bargained and sold.

hØ

in

er

sh

he

88

 \mathbf{th}

168 '8-

toor

on ch

ch

he

or

ces

by ch nt-

for

on all

ed

ed.

)**r-**

nd

all

of

es, he

ay

tes er in,

or ch

ay

ıot

on

of

าล-

nd

nd of

DISPOSITION OF REAL ESTATE.

Every person may devise, bequeath or dispose of, by will, in manner hereinafter mentioned, all real estate and personal estate which he shall be entitled to, either at law or in equity at the time of his death, and which, if not so devised, bequeathed or disposed of, would devolve upon his heir at law, or upon his executor or administrator.

No will made by any person under age of twenty-one years will be valid. No will will be valid unless in writing and signed at the foot or end thereof by the testator, or by some other person in his presence, and by his direction; and such signature must be made or acknowledged by the testator in the presence of two or more witnesses present at the same time; such witnesses to attest and subscribe the will in the presence of the testator, but no form of attestation is necessary. Every will executed in the above manner shall be valid without any other publication thereof.

PROTECTION TO MARRIED WOMEN.

Due provisions is made for "woman's rights." It is enacted that the real estate of any married woman, which is owned by her at the time of her marriage or acquired in any manner during her coverture, and the rents, issues and profits thereof respectively shall, without prejudice, and subject to the trusts of any settlement affecting the same, be held and enjoyed by her for her separate use, free from any estate or claim of her husband during her lifetime, or as tenant by the courtesy. and her receipt alone shall be a discharge for any rents, issues or profits; and any married woman shall be liable in any contract made by her respecting her real estate as if she were a femme sole. All the wages or personal earnings of a married woman, and any acquisitions therefrom, and all proceeds or profits from any occupation or trade which she carries on separately from her husband, derives from any literary, artistic or scientific skill, and all investments of such wages, earnings, moneys or property shall hereafter be free from the debts or dispositions of her husband, and shall be held and enjoyed by such married woman and disposed of without her husband's consent as fully as if she were a femme sole; and no order for protection shall hereafter be necessary in respect of such earnings or acquisitions; and the possession, whether actual or constructive, of the husband, of any personal property of any married woman, shall not render the same liable for his debts. A husband by reason of marriage does not become liable for the debts of his wife contracted before marriage, but the wife is subjeet to be sued therefor. A married woman may maintain an action in her own name for recovery of wages, earnings, etc., her separate property under the Act and in like manner may be sued or proceeded against, separately from her husband, in respect of the same.

. REGISTRATION.

The 54th section provides for the appointment of a Registrar of deeds at an annual salary not exceeding \$2000.

ADMINISTRATION OF JUSTICE.

Due provision is made for the administration of justice. A sheriff holding office during the pleasure of the Governor is to be appointed at an annual salary of \$1200. Section 36 provides that the Lieutenant-Govornor shall have the local disposition of the Mounted Police, but subject to any orders in that behalf from time to time by the Governor-General. The Lieutenant-Governor is empowered to appoint justices of the peace, and, with the Council or Assembly, may by ordinanco, subject to the provisions of the Act, set apart any portion of the North-West Territories as a judicial district. For every court of civil and criminal jurisdiction a clerk is to be appointed at a salary not exceeding \$500. Each stipendiary magistrate has jurisdiction, and may exercise within the North-West Territories the magisterial, judicial and other functions appertaining to any justice of the peace, or any two justices of the peace under any laws or ordinances which may from time to time be in force in the The Chief Justice or any Judge of the Court of Queen's North-West. Bench of the Province of Manitoba, with any one of the stipendiary magistrates as an associate, is empowered to hold a court to hear and determine any charge preferred against any person for any offence alleged to have been committed within the North-West Territories. In the case in which the maximum punishment for such offence does not exceed five years imprisonment, in a summary way and without the intervention of a jury. In any case in which the maximium punishment for such offence exceeds five years imprisonment but is not punishable with death, then either in a summary way and without the intervention of a jury, if the accused assents thereto, or if the accused demands a jury, then with the intervention of a jury not exceeding six in number. In any case in which the punishment for such offence is death, then with the intervention of a jury not exceeding eight in number.

)

A person convicted of any offence punishable by death may appeal to the Court of Queen's Bench of Manitoba, which shall have jurisdiction to confirm the conviction or order a new trial.

The administration of civil justice summarily and without a jury is limited to cases in which the amount in dispute does not exceed \$500 or in a case of a contract \$1000. Section 73 provides that:

Any person feeling himself aggrieved by the decision of any stipendiary magistrate or presiding judge or court, in a claim, dispute or demand under the second sub-section of the seventy-first section of this Act, may appeal to the Court of Queen's Bench of Manitoba, which shall have jurisdiction to confirm the decision or to order a new trial.

The prohibition of all importation or traffic in intoxicating liquors is to be enforced under a penalty not exceeding \$100 or less than \$50, with costs of prosecution, one half the fine to go to the prosecutor. The penalty for illegal manufacture is limited to \$200. The strictness of the Act is exhibited by the following sub-section :

Any person who knowingly has in his possession any article, chattel, commodity or thing purchased, acquired, exchanged, traded or bartered, either wholly or in part, for any intoxicating liquor or intoxicant, shall forfeit and pay for each offence a penalty not exceeding \$200 nor less than \$50, one half of which shall go to the informer.

Any person wilfully giving false information to the authorities, or neglecting or refusing his aid, is liable to a fine not exceeding \$200 or less than \$50. The custom of making a mild form of grog out of "Davis' Painkiller," "Radway's', Ready Relief," etc., will receive a fatal blow if the following sub-section be acted upon with strictness:

The expression "intoxicating fiquor" shall mean and include all spirits, strong waters, spirituous liquors, wines, fermented or compounded liquors, or intoxicating fluids, and the expression "intoxicant" shall include opinm or any preparation thereof, and any other intoxicating drug or substance, and tobacco or tea mixed, compounded or impregnated with opium or with any other intoxicating drug, spirit or substance, and whether the same or any of them be liquid or solid.

Intoxicating liquors imported or brought into the North-West Territories from any part of Canada by special permit are liable to the general excise law if in excess of one gallon.

OUTFIT.

Immigrants on their arrival at the city of Winnipeg, in Manitoba, can obtain agricultural implements, stoves, iron and tin ware, groceries and dry goods of every description, also necessary articles of furniture and building, nearly as cheap as in the Eastern part of Canada, and save all the trouble of extra baggage, etc., but each family should bring with them a good tent necessary for the journey over the plains after leaving Winnipeg, together with (in addition to bedding) a large water-proof or India rubber blanket, which will be found of great value in wet weather to lay next the ground, and thereby keep the bedding always dry and comfortable; a small medicine chest and carpenter's tools should be added, together with a good stock of ammunition.

The pioneer immigrant going into the Saskatchewan Country should *at least* have sufficient means to carry himself and family over a year in provisions, besides the purchase of

One yoke of oxen and yoke of harness One waggon Breaking plough and harrow Chains, shovel, tools, etc., say Stove (cooking) with furniture Seeds, etc Besides contingencies for building, etc., say	85 to 40 to 20 to 26 to 10	50 90 45 00 30
Total		

equal in sterling money about £65.0.0. This is the lowest estimate, and is merely offered as a guide; of course, the ontfit and stock depends altogether upon the desire, intentions and means at the omigrant's disposal. евы

, or) or vis' w if

n^{||} omnt" oxiimt or

/est the

oba, gros of ada, ould ains arge alue ding tools

ntry over

nd is ends s disThe following is a more detailed list of present prices at Winnipeg

ggons, complete \$90.	່ດ
\sim without box	.0
ra prairie breaking plough 27.	.0
ra prairie breaking plough	.0
ss-plough, 10 inches 13.	.0
tivatora, 5 teeth 10.	0
thes	1
ins, 121 ets. per lb	
were	0
	Õ
	õ
ls, 5 cts, per lb,	Č
······································	
uilding material	
dow sashes from\$1.50 to \$.3	0
" frames 1.25 to 2.0	
r frames, inside 1.00	
" outside 2.00	
el doors 1.80 to 2.3	5(
	- (

Oxen and horses of a superior breed being in great demand in Manitoba by the constant demand would be purchased cheaper in Canada or the State of Minnesota, more particularily as the rapidly increasing immigration must cause a scarcity, and high prices. Parties desiring to become stock raisers would do well to make their selection of breeding stock in Quebec or Ontario, which Provinces took the principal prizes at the Great Centennial Exhibition at Philadelphin.

To the immigrant who has not means sufficient to proceed at once out to the Saskatchewan, the extensive works on the Canadian Pacific Railway now offer immediate employment to large numbers, and will be continually increasing for many years until completed across the continent. This, therefore, should be a great inducement, even to the less fortunate immigrant, who would at first require no further outfit than his ordinary clothing and bedding.

The immigrant who is destined direct for the interior will on his arrival at Winnipeg obtain from a few days experience a thorough knowledge of everything he will require in proportion to his means and intentions. Should he desire to carry more than his own waggons or carts, he can make arrangements with a transportation firm by which freight will be carried to his destination or any other point at the rate of one dollar and twenty-five conts or five shillings sterling per hundred for each hundred miles.

This transportation with guides, natives of the country, will be furnished by the firm referred to, on twelve hours' notice. So that immigrants proceeding on to the Saskatchewan need have no fear of detention at Winnipeg on that account.

In order to give an idea of the amount of freighting to the interior during the season of 1876, it may be stated that between 4,000 and 5,000 carts were loaded at Winnipeg to cross the plains, and this principally provisions and other supplies, each cart carrying on an average 1,000 pcunds and drawn by one animal.

D

THE COLONY SYSTEM.

The system of emigrating in small colonies will be found very advantageous to the pioneers, as well as economical; neighbors in the old land may be neighbors in the new; friends may settle near each other, form communities and the nucleus of new settlements and towns, establish schools and, in short, avoid many of the traditional hardships which have usually attended pioneer life. The colony system is also ealculated to supply the needs of all members of the community, and to furnish employment to every industry. Whenever a colony is established there will soon be near its centre the storekeeper, blacksmith, carpenter, etc., post office, school house and church, and, with the progress of the Pacific Railway and Steamboat navigation, a market. Until then an ample market, commanding high prices, is created by the influx of following settlers, as has been already instanced at the flourishing settlement of Prince Albert on the Saskatchewan and others.

The attention of the capitalist intending to emigrate is drawn to the importance and mutual advantage of this system, in which capital, directed by sagacity and enterprise, possesses such unquestionable advantages, united with industry and a plucky purpose, and, in no place under the sun, could it reap better rewards than under the bright skies and healthful atmosphere of this fair land.

The best and most advantageous time for emigrants destined for the Saskatchewan, to arrive at Winnipeg, is as early after the opening of navigation as possible, say about 1st of May, and should not be later than, say, end of August, in order to have time, after their journey ove the plains and arrival at their destination, to make temporary provision for the winter in building, etc. All necessary further information regarding this can be had on their arrival at Winnipeg, when selecting their necessary outfit.

Doors, sashes, flooring and all kinds of dressed lumber, well seasoned, for fitting up the interior of a temporary log house comfortably, can be had at Winnipeg at the following prices:

Door Panels	\$ 1.80 to \$ 2.00
Sashes	1.50 to 3.00
Frames	1.25 to 2.00
Flooring	35.00 per 1000 ft.

During the winter months the settler may prefitably occupy his whole time, getting out timber for larger buildings, fencing, etc., and generally proparing for an early start on his land in the spring. Before the snow falls, if provided with a mower, he will cut sufficient hay for his cattle during winter to feed when not turned loose.

IN CONCLUSION.

We would again repeat that "the Province of Manitoba" and "the Saskatchewan Country" afford the finest and most inviting fields for emigration in the world to day, which statement is amply corroborated by testimony of the very highest standing and given from practical knowledge; and the inducements presented to those in search of new homes may fairly claim to be unequilled.

d-

 \mathbf{d}

r,

£-

D.S

50

to

b-

h,

o. il

x

g

0

1,

1.

eo

98

r

g

r

11

e-

g

1-

7,

e

The writer of this pamphlet, since the issue of his last on Manitoba, two years ago, has been in the receipt of hundreds of letters of enquiries, and he would take the present opportunity to notify readers of this, that he has no real estate to sell, and is in no wise connected with the land business; and, therefore, hopes that none of his readers will correspond with him on that subject, but rather direct their letters to real estate agents.

My object is to present the facts relative to this portion of the Dominion of Canada, as I believe them, to those who desire to know them, taking conscientions care to willingly deceive no one. Cruel is the writer who draws immigrants to any country by gross misrepresentations. Changing one's home is to all a serious event. Shiftless discontent transforms many a maninto a pioneer, who, finding a new country not a Paradise, send back evil reports of the land. No matter how milk and honey may abound, no matter how large and luscious are the grapes of Eschol, they are nothing to some tall sons of Anak, who becoming, in the face of difficulties, as "grasshoppers in their own sight," soon desire to return into Egypt.

On the contrary, nearly all of those who count the cost before starting, and who convince themselves they are able to overcome those tall sons of Anak, succeed in subduing the land and enter into possession of the milk and honey. All intending emigrants should remember that a new country like this is not the idler's paradise, that all its mines of wealth are surrounded by bustling difficulties. Its great superiority is that it is a land of opportunities.

Here as in no other portions of this continent are openings to-day that yield their wealth to brains, energy, pluck, whether with or without capital, more than is actually necessary to start with fairly. A cordial welcome is extended to all those who desire to emigrate tc come and partake of all the advantages with which lavish nature has endowed us, as well as become freeholders of one hundred and sixty acres of rich arable land to which every man over 21 years of age is entitled, who will be come an actual settler, to take possession of, thanks to the beneficent wisdom of Canada's generous legislatic: to give life and action to the idle richness slumbering in the black soil of her millions of acres of unoccupied lands in her Great North-West.



44

EMIGRATION TO MANITOBA AND NORTH-WEST.

NOTICE.

Emigrants may obtain information respecting Manitoba, Roules and Rates of Passage, from Dominion Government, Department of Agriculture.

GOVERNMENT IMMIGRATION AGENTS IN CANADA.

ADDRESSES :

Halifux, N.S.-E. Clay.

St. John, N.B.-R. Shives.

Quebec-L. Stafford, old Custom House, and Grand Trunk Station, Point Levis, where he is always in attendance on the arrival of the mail steamers, passenger vessels, and on the departure of all immigrant trains.

Montreal-John J. Daley.

Sherbrooke—Henry Hubbard. Ottawa—W. J. Wills, St. Lawrence and Ottawa Railway Station.

Kingston-R. Macpherson, William street.

To. on to-John A. Donaldson, Immigrant depot, corner Strachan avenue. Hamilton-John Smith, Great Western Railway wharf (opposite Station.) London-A. G. Smythe.

Winnipeg, Manitoba-W. Hespeler.

Dufferin, Manitoba-J. E. Tetu.

GOVERNMENT IMMIGRATION AGENTS IN GREAT BRITAIN AND EUROPE.

ADDRESSES:

London-F. J. Dore, Uanadian Government Emigration Agent, 31 Queen Victoria street, London, E.C.

Liverpool.-John Dyke, Alexandria buildings.

Belfast.-Chas. Foy, 11 Claremont st.

Dublin.-H. J. Larkin, 14 Eden Quay.

Limerick-J. Murphy.

Glasgow-A. G. Nicholson.

Paris.-Gustave Bossange, 16 Rue de Quatre Septembre.

Paul de Cazes, 12 Avenue, Lamotine Piquet.

Hamburg -J. G. Klotz, (Klotz Brothers).

Kornthal.-E. Von Koerber.

PROVISIONS RESPECTING

Dominion Public Lands, Homestead Rights, and Forest Tree Culture.

HOMESTEAD RIGHTS.

A LL PERSONS interested in obtaining HOMESTEAD GRANTS or purchasing DOMINON LANDS ... ill give attention to the following provisions respecting the Public Lands of the Dominion:

Unappropriated Dominion Lands, the surveys of which have been duly made and confirmed, shall, except as otherwise hereinafter provided, be open for purchase at the rate of one dollar per acre; but no such purchase of more than a section, or six hundred and forty acres, shall be made by the same person, provided that whenever so ordered by the Minister of the Interior, such unoccupied lands as may be deemed by him expedient from time to time, may be withdrawn from ordinary sale or settlement and offered at public sale (of which sale due and sufficient notice will be given) at the upset price of one dollar per acre, and sold to the highest bidder.

Payment for lands, purchased in the ordinary manner, shall be made in -cas¹, except in the case of payment by scrip, or in military bounty warrants as provided by law.

Any person, male or female, who is the sole head of a family, or any male who has attained the age of eighteen years, shall be entitled to be entered for one quarter section or a less quantity, of unappropriated Dominion Lands, for the purpose of securing a Homestead Right in respect thereof.

The entry of a person for a homestead right shall entitle him to receive at the same time therewith an entry for any adjoining quarter section then unclaimed and such entry shall entitle such person to take and hold possession of and cultivate such quarter section in addition to his homestead, but not to cut wood thereon for sale or barter; and at the expiration of the period of three years, or upon the sooner obtaining a patent for the homestead under the fifteenth sub-section of section thirty-three of "the Dominion Lands Act," shall entitle him to a pre-emption of the said adjoining quarter section at the Government price of one dollar per acre; but the right to claim such pre-emption shall cease and be forfeited, together with all improvements on the land, upon any forfeiture of the homestead right under the Dominion Lands Act.

Provided always, that the right to a pre-emption entry as above given shall not belong to any settler brought in under the provisions of sections fourteen and fifteen of the said Act.

When two or more persons have settled on and seek to obtain a title to the same land, the Homestead Right shall be in him who made the first settle ment.

Every person claiming a Homestead Right on surveyed land must, previously to settlement on such land, be duly entered therefor with the Local Agent within whose District such land may be situate; but in the case of a claim from actual settlement in then unsurveyed lands, the claimant must file

ST.

oules

1.

Point ners,

b**n.)**

een

such application within three months after due notice has been received at the Local Office of such land having been surveyed and the survey thereof confirmed; and proof of settlement and improvement shall be made to the Local Agent at the time of filing such application.

A person applying for leave to be entered for lands with a view of securing a Homestead Right therein, must make affidavit before the Local Agent (Form B.), that he is over eighteen years of age, that he has not previously obtained a Homestead under the provisions of the Dominion Lands Act; that the lend in question belongs to the class open for Homestead entry; that there is no person residing or having improvements thereon; and that his application is made for his exclusive use and benefit and with the intention to reside upon and cultivate the said lands.

Upon making this Affidavit and filing it with the Local Agent (and on payment to him of an office fee of *ten dollars*—for which he shall receive a receipt from the Agent) he shall be permitted to enter the land specified in the application.

No Patent shall be granted for the land until the expiration of *three* years, from the time of entering into possession of it except as hereinafter provided.

At the expiration of three years the settler or his widow, her heirs or devisees—or if the settler leaves no widow, his heirs or devisees—upon proof to the satisfaction of the Local Agent that he or his widow, or his or her representatives as aforesaid, or some of them, have (except in the case of entry upon contiguous lands as hereinbefore provided) resided upon and cultivated the land for the three years next after the fyling of the affidavit for entry, or in the case of a settler on unsurveyed land, who may, upon the same being surveyed, have fyled his application as provided in sub-section five, upon proof as aforesaid, that he or his widow, or his or their representatives, as aforesaid, or some of them, have resided upon and cultivated the land for the three years next preceding the application for patent, shall be entitled to a patent for the land, provided such claimant is then a subject of Her Majesty by birth or naturalization.

Provided always, that the right of the claimant to obtain a patent under the said sub-section as amended shall be subject to the provisions of section fifteen herein lastly quoted.

Provided further, that in case of settlements being formed of immigrants in communities (such for instance as those of Mennonites or Icelanders), the Minister of the Interior may vary or waive, in his discretion, the foregoing requirements as to residence and cultivation on each separate quarter-section entered as a Homestead.

When both parents die, without having devised the land, and leaving a child or children under age, it shall be lawful for the executors (if any) of the last surviving parent, or the guardian or guardians of such child or children, with the approval of a Judge of a Superior Court of the Province or Territory in which the lands lie, to sell the lands for the benefit of the infant or infants, but for no other purpose; and the purchaser in such case shall receive a ratent for the lands so purchased.

The title to lands shall remain in the Crown until the issue of the Patent therefor; and such lands shall not be liable to be taken in execution before the issue of the Patent. In case it is proved to the satisfaction of the Minister of the Interior that the settler has voluntarily relinquished his claim, or has been absent from the land entered by him for more than six months in any one year without leave of absence from the Minister of the Interior, then the right to such land shall be liable to forfeiture, and may be eancelled by the said Minister; and the settler so relinquishing or abandoning his claim shall not be permitted to make more than a second entry.

Any person who has availed himself of the foregoing provisions may, before the expiration of the three years, obtain a patent for the land entered upon by him, including the wood lot, if any, appertaining to the same as hereinafter provided, on paying the Government price thereof, at the date of entry, and making proof of settlement and cultivation for not less than twelve months from the date of entry.

Proof of actual settlement and cultivation shall be made by affidavit of the elaimant before the Local Agent, corroborated on oath by two eredible witnesses.

The Minister of the Interior may at any time order an inspection of any homestead or homesteads in reference to which there may be reason to believe the foregoing provisions, as regards settlement and cultivation, have not been or are not being carried out, and may, on a report of the facts cancel the entry of such Homestead or Homesteads; and in the case of a cancelled Homestead, with or without improvements thereon, the same shall not be considered as of right open for fresh entry, but may be held for sale of the land and of the improvements, or of the improvements thereon, in connection with a fresh Homestead entry thereof, at the discretion of the Minister of the Interior.

All assignments and transfers of Homestead rights before the issue of the patent shall be null and void, but shall be deemed evidence of abandonment of the right; and the person so assigning or transferring shall not be permitted to make a second entry.

Any person who may have obtained a Homestead entry shall be considered, unless and until such entry be cancelled, as having an exclusive right to the land so entered as against any other person or persons whomsoever, and may bring and maintain action for trespass committed on the said land or any part thereof.

The provisions relating to Homesteads shall only apply to agricultural lands; that is to say, they shall not be held to apply to lands set apart as timber limits, or as hay lands, or to lands valuable for stone or marble quarries, or to those having water-power thereon which may be useful for driving machinery.

Any Homestead claimant who, previous to the issue of the patent, shall sell any of the timber on his claim or on the wood lot appertaining to his claim, to saw mill proprietors or to any other than settlers for their own private use, shall be guilty of trespass, and may be prosecuted therefor before a Justice of the Peace; and upon conviction thereof shall be subject to a fine or imprisonment, or both; and further, such person shall forfeit his claim absolutely.

If any person or persons undertake to settle any of the public lands of the Dominion free of expense to the Government, in the proportion of one

al rnt ly at at 19 to n a in еe er or oť er ٢y ۶**d** -0**r** ıg oť d, rs he or er bn its. he ng þn a

of

n,

ry

ts,

a

nt

he

۱e

n-

family to each alternate quarter section, or not less than sixty-four families in any one township, under the Homestead provisions of the Act hereby amended, the Governor in Council may withdraw any such township from public sale and general settlement, and may, if he thinks proper, having reference to the settlement so affected and to the expens incurred by such person or persons in procuring the sam, order the sale of any other and additional lands in such township to such person or persons, at a reduced price, and may make all necessary conditions and agreements for carrying the same into effect.

The expenses, or any part thereof, incurred by any person or person¹⁰, for the passage money or subsistence in bringing out an Immigrant, or for aid in erecting buildings on the homestead or in providing farm implements or seed for such Immigrants, may, if so agreed upon by the parties, be made a charge on the homestead of such Immigrant; and in case of such Immigrant attempting to evade such liability by obtaining a Homestead entry outside of the land withdrawn under the provisions of the next preceding section, then and in such case the expense incurred on behalf of such Immigrant as above small become a charge on the Homestead so entered, which, with interest thereon, must be satisfied before patent shall issue for the land; provided as follows—

(a) That the sum or sums charged for the passage money and subsistence of such Immigrant shall not be in excess of the actual cost of the same as proved to the satisfaction of the Minister of the Interior;

(b) That an acknowledgment by such Immigrant of the debt so incurred shall have been fyled in the Dominion Lands office;

(c) That in no case shall the charge for principal moneys advanced against such Homestead exceed in amount the sum of two hundred dollars;

(d) That no greater rate of interest than six per cent. per annum shall be charged on the debt so incurred by such Immigrant.

FOREST TREE CULTURE.

Any person, male or female being a subject of Her Majesty by birth or naturalization, and having attained the age of eighteen years, shall be entered for one quarter section or less quantity of unappropriated Dominion lands as a claim for forest tree planting.

Application for such entry shall be made (Form F.) for the purpose of cultivating forest trees thereon, and the applicant shall make an affidavit (Form G) that he or she is over eighteen years of age, that he or she has not previously obtained an entry of land for forest tree culture the extent of which, added to that now applied for, will exceed in all one hundred and sixty acres; that the land is open prairie and without timber, and is unoccupied and unclaimed and belongs to the class open for entry for tree culture; and that the application is made for his or her exclusive use and benefit.

The applicant shall pay at the time of applying an office fee of ten dollars, for which he or she shall receive a receipt and also a certificate of entry, and shall thereupon be entitled to enter into possession of the land.

No patent shall issue for the land so entered until the expiration of six years from the date of entering into possession thereof, and any assignment of such land shall be null and void unless permission to make the same shall have been previously obtained from the Minister of the Interior.

At the expiration of six years the person who obtained the entry, or if

not living, his or her legal representative or assigns shall receive a patent for the land so entered on proof to the satisfaction of the Local Agent as follows :

es

y

m

r-

on al

y

ŧ.

br

tu ed

ge t-

ne d n,

st-

ne

lr-

ed

s; all

or

ed

as

of

vit

ias

of

ty

ed

nd

ol-

ry,

ix

of

all

if

1. That eight acres of the land entered had been broken and prepared for tree planting within one year after entry, an equal quantity during the second year, and sixteen additional acres within the third year after_such date:

2. That eight acres of the land entered had been planted with forest trees during the second year, an equal quantity during the third year, and sixteen additional acres within four years from the date of entry, the trees so planted being not less than twelve feet apart each way.

3. That the above area—that is to say, one-fifth of the land—has for the last two years of the term, been planted with timber, and that the latter has been regularly and well cultivated and protected from the time of planting: provided that in cases where the land entered is less in extent than one quarter section or one hundred and sixty acres, then the respective areas required to be broken and planted under this and the two next preceding subsections shall be proportionately less in extent.

If at any time within the period of six years as above, the claimant fails to do the breaking up or planting, or either, as required by this Act or any part thereof, or fails to cultivate, protect and keep in good condition such timber, then and upon such event the land entered shall be liable to forfeiture in the discretion of the Minister of the Interior, and may be dealt with in the same manner as Homesteads which may have been cancelled for non-compliance with the law.

Provided that no person who may have obtained pre-emption entry of a quarter section of land in addition to his Homestead entry under the provisions of sub-section one of section thirty-three of the said "Dominion Lands Acts," as amended by the Act of 1874 and by this Act, shall have the right to enter a third quarter section as a tree planting claim; but such person, if resident upon his Homestead, may have the option of changing the pre-emption entry of the quarter section or of a less quantity of such quarter section for one under the foregoing provisions, and on fulfilling the preliminary conditions as to affidavit and fee, may receive a certificate for such quarter section or for such portion thereof as may have been embraced in the application, and thereupon the land included in such change of entry shall become subject in all respects to the provisions of this Act relating to tree planting.

Any person who may have been entered for a tree planting claim under the foregoing provisions, and whose right may not have been forfeited for non-compliance with the provisions thereof, shall have the same rights of possession, and to eject trespassers from the land entered by him, as are given to persons on homesteads; and the title to land entered for a tree planting claim shall remain in the Government until the issue of a patent therefor, and such land shall not be liable to be taken in execution before the issue of the patent.

For further information apply to

DONALD CODD, Agent of Dominion Lands, WINNIP

IMMIGRANTS

ON ARRIVAL AT

WINNIPEG, MANITOBA,

will find all the necessary outfit required in the way of

PROVISIONS AND GROCERIES,

FOR

LOWEST PRICES,

at the large establishment of

A. G. B. BANNATYNE,

Main Street, Winnipeg near the Post Office, DEALER IN

General Greceries, Provisions,

SPECIALLY ADAPTED FOR SETTLERS' USE,

WINES and LIQUORS.

FOR SALE:

ONE HUNDRED

Choice Quarter Sections (160 acres each) in the most desirable localities of the Province,

ALSO

City Property in Winnipeg and Selkirk, on easy terms.

50

Manitoba! Manitoba! Manitoba!!

51

GRAND TRUNK RAHLWAY.

Great Through Line

TO

Manitoba and North West Perritories.

Through Tickets' to WINNIPEG can be obtained at the very lowest rates on "application to Agents of the Company at QUEBEC, MONTREAL, TORONTO, and all principal points in CANADA and the UNITED STATES.

[•] Special rates for Emigrants from the Eastern States and Lower Provinces.

ALSO,

Arrangements for through Cars connecting with

E d

Red River Transportation Company,

AND RATES FOR

Household Goods, fc.,

ON APPLICATION TO THE

GRAND TRUNK AUTHORITIES.

J. HICKSON, W. WAINWRIGHT, L. J. SEARGEANT,

MOMTREAL.

Manitoba ! Manitoba !! Manitoba

5

Chicago, Milwaukee & St. PaulR'y.

THE GREAT THROUGH LINE.

CHICAGO - - - - - NORTH-WEST,

MANITOBA,

Passing through a finer country, with grander scenery, and connecting more business centres and pleasure resorts than any other North-western Line. Connecting in Chicago with all Eastern and Southern Lines.

CHICAGO DEPOT, corner Canal and West Madison Sts. Horse Cars and Stage Lines for all parts of the city constantly passing.

Chicago City Office, 61 and 63 Clark Street.

THE ONLY THROUGH LINE BETWEEN

CHICAGO, MILWAUKEE, SPARTA, LACROSSE, WINONA, MADISON, MCGREGOR, OWATONNA, ST. PAUL, AND MINNEAPOLIS.

Traversing the Valley of the Upper Mississippi River, and along the shore of Lake Pepin, and through Northern Iowa and Central Minnesota.

Palace Sleeping Cars and Day Conches, with Westinghouse's Improved Automatic Air-Brake on all through trains.

> A. V. H. CARPENTER, Gen. Pass. & Ticket Agent

> > JNO. C. GAULT, Ass't. Gen. Manager.

S. S. MERRILL, General Manager.

THE MANITOBA ROUTE,

53

THE

Chicago, St. Paul and Minneapolis Line,

(Chicago and North Western and West Wisconsin Railways,)

Is the Shortest and Best Route from Chicago to St. Paul, Moorehead, Winnipeg City (Fort Gar \mathbf{y}), and all points in Manitoba. This line connects at Chicago with the Through Trains of the Michigan Central and Grand Trunk Railways, and is the only line between Chicago and St. Paul that runs the world-renowned

PULLMAN PALACE SLEEPING CARS.

All Express Trains on this Route are equipped with Westinghouse Patent Air Brake and Miller's Patent Safety Platform and Couplers—the Most Perfect Protection agains Accidents known.

This popular route is unsurpassed for Speed, Comfort and Safety. The Smooth Well-Ballasted and Perfect Track of Steel Rails, the Celebrated Pullman Palace Sleeping Cars, the Perfect Telegraph System of Moving Trains, the Regularity with which they run, the admirable arrangement for running Through Cars from Chicago to all Points West North and North-West, secure to passengers all the COMFORTS IN MODERN RAILWAY TRAVELLING.

This Line Presents to the Traveller Facilities that Are Not and Cannot be offered by any Competitor.

ALL TICKET AGENTS CAN SELL YOU TICKETS OVER THIS ROUTE

If you wish the Best Travelling Accommodations you will buy your Tickets by this Route and will take none other.

When buying your **Railway Tickets** at Quebec, Montreal, Toronto, Portland or any other point, ask for and insist upon having tickets that are good via the Chicago and North-Western and West Wisconsin Railways. These Roads pass through the finest hunting, shooting and fishing grounds there is in the Western country.

Our Agents will meet you at the Depots at Chicago and render you any desired assistance free of charge.

NEW YORK OFFICE: No. 415 Broadway.
BOSTON OFFICE: No. 5 State Street.
MILWAUKEE CITY TICKET OFFICE: 102 Wisconsin St.
ST. PAUL TICKET OFFICE: Corner Third and Jackson Sts.
CHICAGO TICKET OFFICES: 62 Clark St., under Sherman House.
Kinzie Street Depot, cor. West Kinzle and Canal Sts. Wells Street
Depot, cor. Wells and Kinzle Streets.
OMAHA TICKET OFFICE: 245 Farnham St., corner 14th.
SAN FRANCISCO OFFICE: 121 Montgomery Street.

MARVIN HUGHITT,

ore ne •

nd

et.

А.

of

red

ent

er.

General Manager.

W. H. STENNETT, General Passenger Agent.

HARDWARE, STOVES. TINWARE,

54

AND

AGRICULTURAL IMPLEMENTS, EMIGRANTS' and IMIGRANTS' OUTFITS CONSTANTLY ON HAND.

Everything adapted for the Settlers use in our line, in Manitoba, or the North-West, at

Lowest Prices.

McMICKEN & TAYLOR, Main Street, Winnipeg.

The Red River Transportation Company.

OFFICE, 120, East Third Street,

ST. PAUL, MINN.

N. W. KITT'SON, • General Manager.

C. MI HEL, Secre!ary and Treasurer.

The Line of Steamers of the above Company run daily, in connection with the

Northern Pacific Railway,

from Crookstown in the State of Minnesota to

Winnipeg, Manitoba.

E,

S

ni-

२,

y.

,

rer

tυ

THOMAS LUSTED,

55

MANUFACTURER OF

Carriages, Waggons and Sleighs.

GENERAL JOBBING, HORSE SHOEING, BLACKSMITHING,

AND

REPAIRING

DONE IN THE BEST STYLE.

THE

Manitoba Carriage and Sleigh

MANUFACTORY,

CORNER OF

McDermot Avenue and Arthur St.

WINNIPEG.

Higgins, Young & Jackson,

MAIN STREET, WINNIPEG,

(OPPOSITE POST OFFICE,)

DEALERS IN

Provisions and Groceries

OF THE BEST QUALITY,

Specially Imported for Outfitting Immigrants,

Preserved Meats and Vegetables in Cans.

ALSO, ALWAYS ON HAND A LARGE STOCK OF

FLOUR and SEED WHEAT,

CAREFULLY SELECTED.

Our Prices will be found very low CALL AND EXAMINE THE STOCK.

Immigrants will receive every attention and information.

K EW, STOBART & CO., Main Street, WINNIPEG, DUCK LAKE, SASKATCHEWAN, 28 Fenchurch Street, LONDON, ENGLAND. WHOLESALE AND RETAIL Dry Goods, Clothing, Blankets, Rubber Blankets. TENTS, INDIAN GOODS, GROCERIES, PORK, Powder, Shot, Guns, &c., Settlers' Outfits, ROBES, FURS, SKINS PEMICAN. BOUGHT AND SOLD. THE LATEST ENGLISH AND PARISIAN FASHIONS. ALL THE NOVELTIES OF THE SEASON. The hest and largest assorted Stock in the City.

57

P,

S

S.

on.

J. H. ASHDOWN,

58

WHOLESALE AND RETAIL DEALER IN

SHELF AND HEAVY HARDWARE, ploughs, waggons,

REAPERS AND MOWERS, SULLY HAY RAKES,

AND ALL OTHER

AGRICULTURAL IMPLEMENTS,

ALSO

COOK HEATING STOVES, HOUSE FURNISHINGS, TINWARE, &c., &c., MAIN STREET,

WINNIPEG.

Our Extra Breaking Ploughs are specially manufactured for the Western Prairie Country, the ordinary Canadian Plough not being suitable.

DOMINION LINE.

Eailing between LIVERPOOL and QUEBEC in Summer, and LIVERPOOL, HALIFAX and PHILADELPHIA in Winter.

Calling at BELFAST to embark Passengers.

The following and other first-class, full powered Steamships will perform this service :

	Tons.			Tons.
DOMINION,	3,200	As in	ONTARIO,	3,200
QUEBEC,	2,200	A A A A A A A A A A A A A A A A A A A	TEXAS,	2,350
MEMPH1S,	2,500		MISSISSIPPI,	2,200
BORUSSIA,	2,150	Million Million Million	ST. LOUIS,	1,850
	(0.5	COMONTA OTRO		

TESSTONIA, 2150 tons.

These Vessels have VERY SUPERIOR ACCOMMODATION for both Cabin and Steerage Passengers at REDUCED PRICES.

Tickets issued, available by any Steamer of the Line, to or from the United Kingdom and Canada.

For Rates of Freight and Passage apply, in Liverpool, to the Managing Directors, FLINN, MAIN & MONTGOMERY, Harvey Buildings, 24 James Street; in Belfast, to HENRY GOWAN, Queen Square; in Toronto, to W. H. HOWLAND; in Quebec, to W. M. MACPHERSON.

General Agents in Canada, DAVID TORRANCE & CO., Montreal.

THE MANITOBA FREE PRESS,

DAILY AND WEEKLY,

IS THE LEADING NEWSPAPER OF MANITOBA,

Having a larger Circulation than all other Papers in the Province combined.

The best Newspaper to read to gain information about the Prairie Province.

SUBSCRIPTION RATES :--- Weekly, \$2.50 per year; Daily, 25c. per Week.--- Advance payment.

KENNY & LUXTON, Publishers.

59

1877. IMMIGRATION.

GROCERIES, PROVISIONS, &c. THORNTON & SUTHERLAND,

IMPORTERS,

WHOLESALE AND RETAIL DEALERS IN

Groceries, Provisions & Grain.

IMMIGRANTS WILL FIND THIS

The largest and most complete assortment in the North-West, comprising,

FLOUR, PORK, TEAS, GRAIN, BACON, SUGARS, MILL STUFFS,

Hams, Tobaccos, &c.,

"And everything usually found in a First-Class Establishment.

Office and Salesroom - - - McKENNEY'S BLOK. Wholesale Warehouse - - In rear of OLD MERHANTS BANK. MAIN STREET, - - WINNIPEG.

56156

1877.

