


IMAGE EVALUATION TEST TARGET (MT-3)



Photographic Sciences Corporation

23 WEST MAIN STREET WEBSTER, N.Y. 14580 (716) 872-4503

STATE OF THE STATE



CIHM/ICMH Microfiche Series. CIHM/ICMH Collection de microfiches.



Canadian Institute for Historical Microreproductions / Institut canadian de microreproductions historiques



(C) 1982

#### Technical and Bibliographic Notes/Notes techniques et bibliographiques

T

Ob ti si o fi

Nd ebrire

origination original copy which represents the company of the copy	nstitute has attempted to obtain the best hal copy available for filming. Features of this which may be bibliographically unique, in may alter any of the images in the duction, or which may significantly change sual method of filming, are checked below.  Coloured covers/ Couverture de couleur  Covers damaged/ Couverture endommagée  Covers restored and/or laminated/ Couverture restaurée et/ou pelliculée  Cover title missing/ Le titre de couverture manque  Coloured maps/ Cartes géographiques en couleur  Coloured ink (i.e. other than blue or black)/ Encre de couleur (i.e. autre que bleue ou noire)  Coloured plates and/or illustrations/ Planches et/ou illustrations en couleur  Bound with other material/ Relié avec d'autres documents  Tight binding may lause shadows or distortion along interior margin/ La reliure serrée peut causer de l'ombre ou de la distortion le long de la marge intérieure  Blank leaves added during restoration may appear within the text. Whenever possible, these have been omitted from filming/ Il se peut que certaines pages bianches ajoutée lors d'une restauration apparaissent dans le text mais, lorsque cela était possible, ces pages n'or pas été filmées.  Additional comments:/ Various paging	res of this ique, e y change	qu'il de c poin une mod	L'Institut a microfilmé le meilleur exemp qu'il lui a été possible de se procurer. Le de cet exemplaire qui sont peut-être unic point de vue bibliographique, qui peuver une image reproduite, ou qui peuvent ex modification dans la méthode normale d sont indiqués ci-dessous.							
		<b>o</b> ur			Coloured Pages de						
		nagée			Pages da Pages en	maged/ dommage	ios				
						stored and stauréos d					
						scoloured scolorées,					
		es en couleur			Pages de Pages dé						
					Showthr Transpar	•					
			•			of print va négale de		ion			
				Includes supplementary material/ Comprend du matériel supplémentaire							
	along interior marg La reliure serrée pe distortion le long de Blank leaves added appear within the t have been omitted Il se peut que certa ors d'une restaurat mais, lorsque cela de	in/ ut causer de l'o a la marge intér during restora ext. Whenever from filming/ ines pages bian ion apparaisser	mbre ou de la rieure tion may possible, these siches ajoutées et dans le texte,		Pages wisips, tissensure the Les page obscurcie etc., ont	tion availa ition dispo holly or pa sues, etc., le best po s totalema s par un été filméd a meilleur	artially ob have bec ssible im- ent ou pa feuillet d' es à nouv	en refilm age/ irtielleme 'errata, u eau de fi	ed to ent ne pelure,		
Ø	Additional commen		Various pagings.								
Ce d	item is filmed at the ocument est filmé a	u taux de réduc	tion indiqué ci-d	essous.							
10X	14X	TTT	18X	22X	11	26X	TT	30X			
	12X	16X	20X		24X	\ \	28×		32X		

The copy filmed here has been reproduced thanks to the generosity of:

**National Library of Canada** 

The images appearing here are the best quality possible considering the condition and legibility of the original copy and in keeping with the filming contract specifications.

Original copies in printed paper covers are filmed beginning with the front cover and ending on the last page with a printed or illustrated impression, or the back cover when appropriate. All other original copies are filmed beginning on the first page with a printed or illustrated impression, and ending on the last page with a printed or illustrated impression.

The last recorded frame on each microfiche shall contain the symbol → (meaning "CONTINUED"), or the symbol ▼ (meaning "END"), whichever applies.

Maps, plates, charts, etc., may be filmed at different reduction ratios. Those too large to be entirely included in one exposure are filmed beginning in the upper left hand corner, left to right and top to bottom, as many frames as required. The following diagrams illustrate the method:

L'exemplaire filmé fut reproduit grâce à la générosité de:

Bibliothèque nationale du Canada

Les images suivantes ont été reproduites avec le plus grand soin, compte tenu de la condition et de la netteté de l'exemplaire filmé, et en conformité avec les conditions du contrat de filmage.

Les exemplaires originaux dont la couverture en papier est imprimée sont filmés en commençant par le premier plut et en terminant soit par la dernière page qui comporte une empreinte d'impression ou d'illustration, soit par le second plat, selon le cas. Tous les autres exemplaires originaux sont filmés en commençant par la première page qui comporte une empreinte d'impression ou d'Illustration et en terminant par la dernière page qui comporte une telle empreinte.

Un des symboles suivants apparaîtra sur la dernière image de chaque microfiche, selon le cas: le symbole —> signifie "A SUIVRE", le symbole ▼ signifie "FIN".

Les cartes, planches, tableaux, etc., peuvent être filmés à des taux de réduction différents.

Lorsque le document est trop grand pour être reproduit en un seul cliché, il est filmé à partir de l'angle supérieur gauche, de gauche à droite, et de haut en bas, en prenant le nombre d'images nécessaire. Les diagrammes suivants illustrent la méthode.

1	2	3

1	
2	
3	

1	2	3
4	5	6

rata o

elure,

ails du difler

une

age

32X


P




# VOYAGE ROUND THE WORLD,

PERFORMED IN 1785, 1786, 1787, AND 1788,

BY CAPT. GEO. DIXON.







b

### VOYAGE ROUND THE WORLD;

BUT MORE PARTICULARLY TO THE

### NORTH-WEST COAST OF AMERICA:

PERFORMED IN 1785, 1786, 1787, AND 1788,

IN

THE KING GEORGE AND QUEEN CHARLOTTE,
CAPTAINS PORTLOCK AND DIXON.

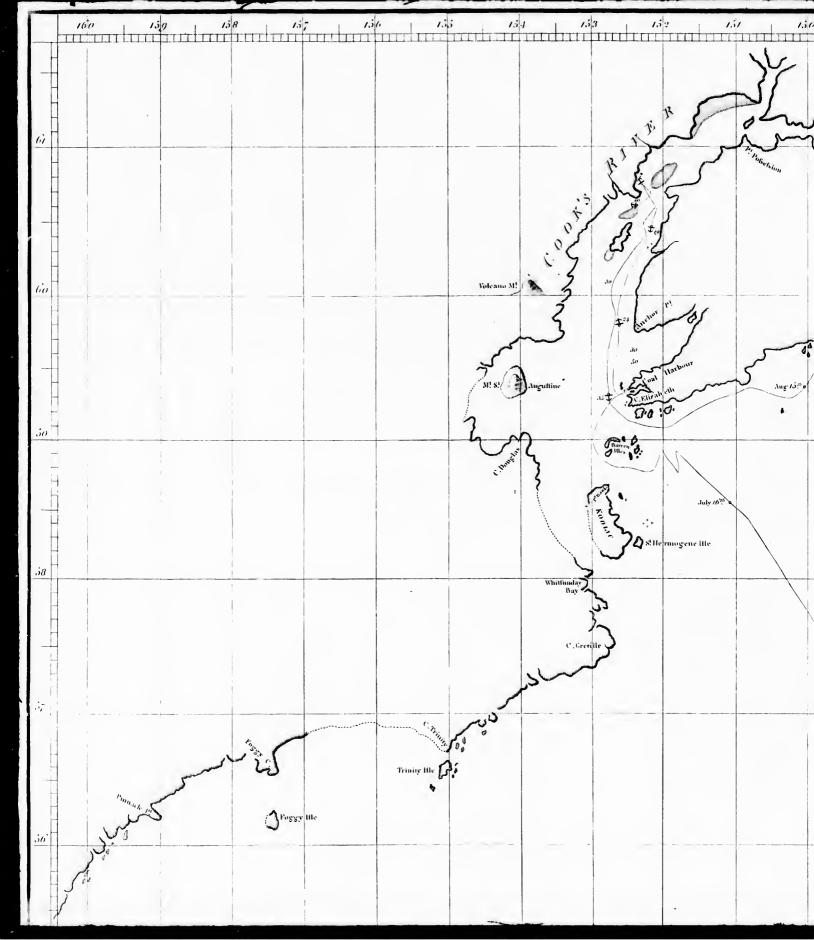
DEDICATED, BY PERMISSION, TO

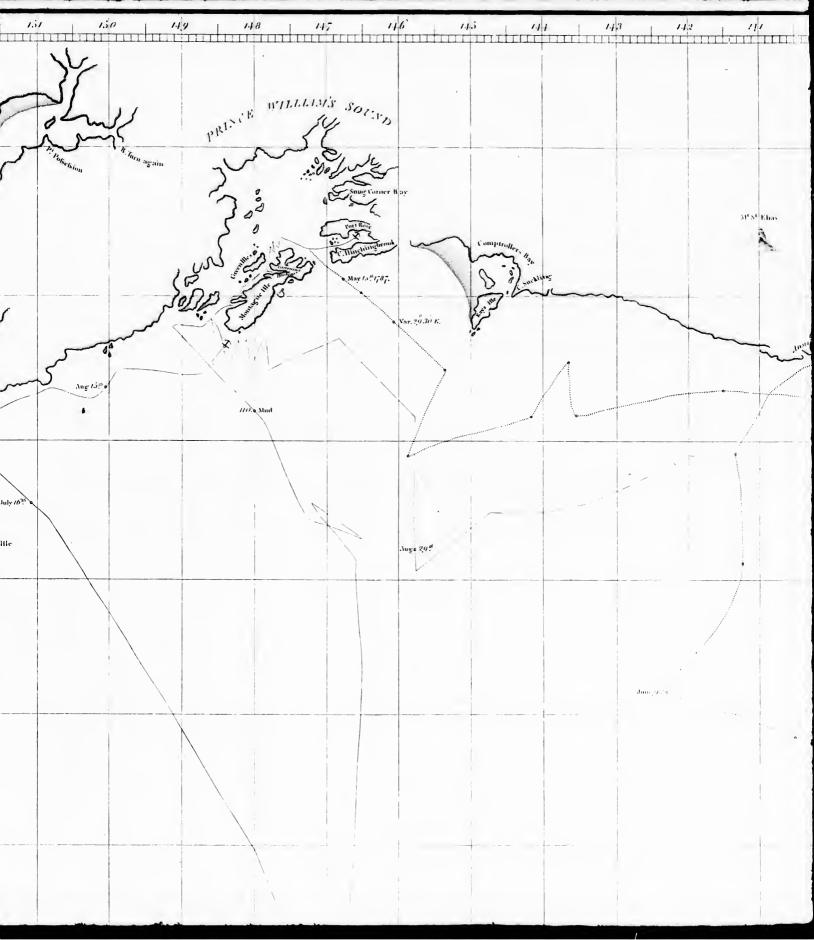
SIR JOSEPH BANKS, BART.

By CAPTAIN GEORGE DIXON.

#### LONDON:

PUBLISHED BY GEO. GOULDING, HAYDN'S HEAD, NO. 6, JAMES STREET, COVENT GARDEN.



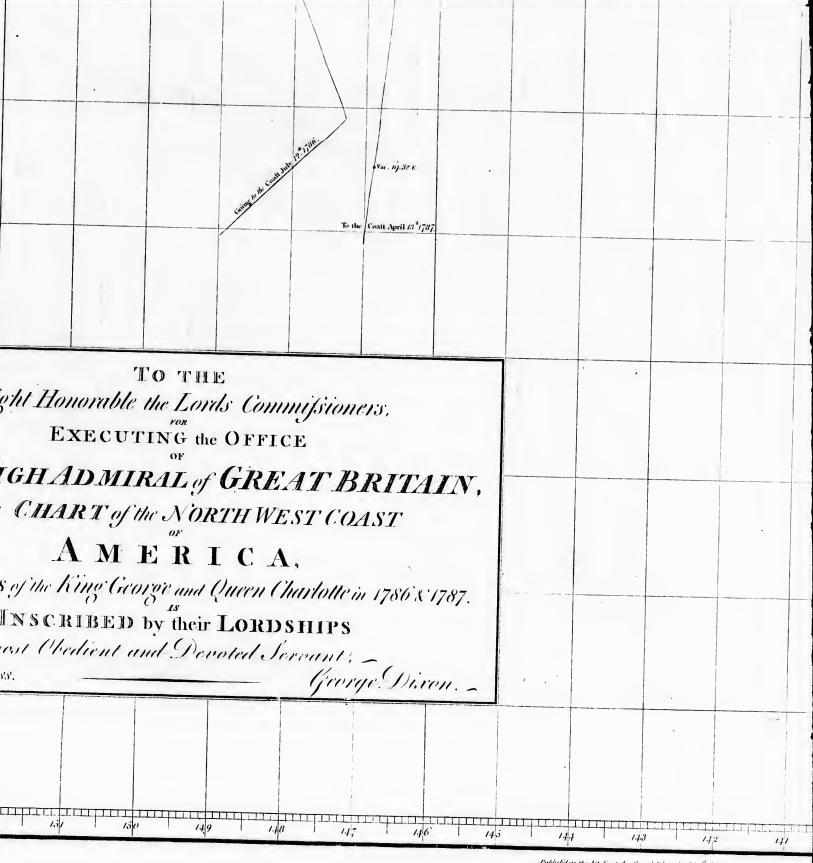


///	140	139	/38	1.3 7	/36	135	1.3 +	/3	3
	dandau							N. Long. from	the
								w. Long. from	ine
									-
1									
M' St Elias									
2									
(									
			_1						
	India. ILTE								
~	_,_	N. Agrave							
	Part	Yilli R.	Necesing.		1				
// ····		~~~	} "";						
. *		10<							
,			)						
	-	6	.Fair Weather						
	+		7		į.			·	This th
			1					1	This <b>th</b>
			?	Cing					
è			1	Constanting Consta					
i	ł			-	Partheck's			High Water I	tult an
				L	2 marine				
	1			Sep! ## o					
					. Merk	110			
					1 1	7.15			
					Service Constitution	5:15			
·			***************************************		, mun	90			
	•			t		1015	. 1-3		
						E V	$p_{ert}$ B $a^{\mu ar{ ext{p}} S}$		
					į į	Plan.	dep.		
					/	1			
							Con .		
							The Im		-
					June	211/11			i
1							0	7	
1							Ling O		
						_		15/	

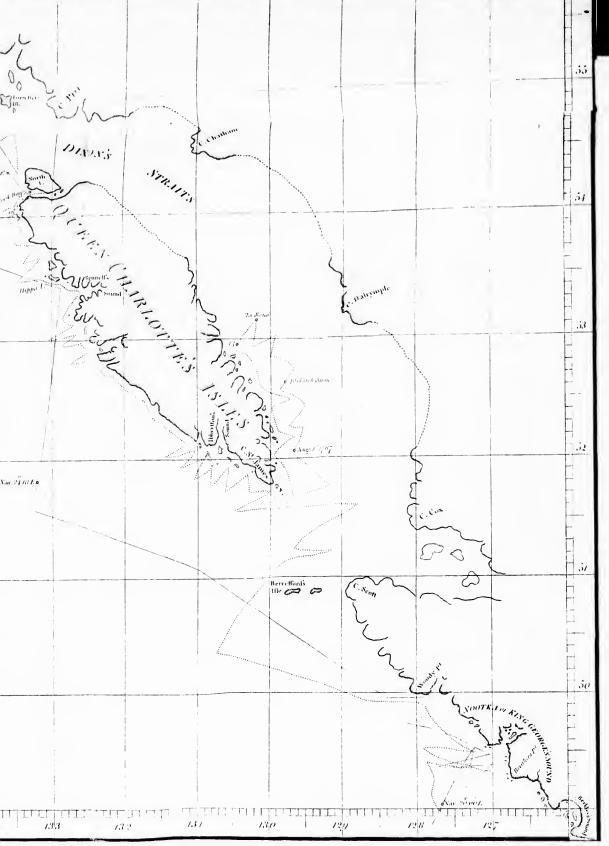
W.

+	/3,3	/3 2	/3		130	120	128	/2 -	126
_	V. Long. from the Me	ndian of	Greenwich .						
						i.			H
									Ħ
									61
-									Н
									Ц
									F
									6
1		1		•					
-									H
-									
-									H
						1			
									A
		EXPLAN							
	This the	sh Track of t on Charlot	both Ships in Con & after parting Co	ipany mpany 15% May i	747				
	,								
			n the Stream off GREad of Montag		10				
		١,	n Port Mulgrave	12,					
	High Water full and di	ange c	At Cape Edgeron		1)				
			In Port Banks	/ **	N I				
		\	In King George's S	ound 12.	. 1'				
						1			
_									
-	-							ATTOCAMO AT	
7									
3	(								,

5.4	DLLC by COOK				,			
5.3		·		i i	,	·		
2						`	ight Ho E	X
						This	IGH A.	1
							ENSCI LNSCI word (16 788.	RI







Propost & Mar Sante. V tohi I though to



## SIR JOSEPH BANKS, BART.

PRESIDENT OF THE ROYAL SOCIETY.

SIR,

A MIDST the doubt and apprehension which naturally attend an author on submitting his publications to the world, I have the pleasure of restecting, that by your permission I prefix to the following Work the name of a Person eminently distinguished in the literary world, and who, not satisfied with theoretical knowledge, has traversed the globe in pursuit of useful science. This permission, Sir, must stamp a value on the Work, and makes me less apprehensive for its success.

I beg leave to present my most grateful acknowledgments for this public testimony of your favour; and am,

With great respect,

SIR,

Your most obedient

Humble Servant,

George Dixon.

London, }

## INTRODUCTION.

TN the early periods of Navigation, it does not feem I that the extension of Commerce was altogether the aim of the enterprizing Adventurer; and though generally patronized by the reigning Powers, where these defigns originated, yet, a thirst after glory, and a boundless ambition of adding to the strength and extent of territory, on one hand, or a rapacious defire of accumulating wealth, or, perhaps the fame of making discoveries, on the other, appear to have been the only objects in view.

There cannot be a greater proof of the truth of this position, than the uniform behaviour of the Spaniards, in the whole course of their almost unbounded acquisitions of discovery, conquest, and wealth. The shocking barbarities practifed by them when they conquered what was then called the New World, cast such an indelible stain on that period of their annals, as time can never obliterate.

To the honour of the British Nation be it said, their conduct has uniformly been the reverse: whatever unknown tracts of land they have explored; wherever they found inhabitants, their attention and humanity towards them have uniformly been such, as to gain their affection, and conciliate their eseem, instead of exciting their resentment, or incurring their hatred.

Indeed, if we regard adventurers from our own Country in a commercial point of view, even so lately as the latter part of the last, or beginning of the present century, we shall find the generality of them little better than free-booters; but on the other hand, were we to take a retrospective view of the several voyages made immediately under the patronage of Government, during the space of the last fifty years, we shall not only find them fet on foot for the benefit of mankind in general, but that their endeavours to improve Navigation, and the different Sciences connected therewith, have been attended with the most brilliant success; and it is not easy to fay, whether that zeal for the general good which first projected these voyages, or the constant wish to have the refult of them made univerfally public, reflects the greatest lustre on their royal and munificent patrons.

Without

Without entering into a particular enumeration of these Voyages here, which would be superfluous, let it suffice to fay, that during the late Captain Cook's last Voyage to the Pacific Ocean, befides every fcientific advantage which might be derived from it, a new and inexhaustible mine of wealth was laid open to future Navigators, by trading for furs of the most valuable kind, on the North West Coast of America.

1-

;y

:ls

t

n-

he

n-

ter

to

.de

ng

nd

al,

the

nd-

to

irst

the

test

out

This discovery, though obviously a source from whence immense riches might be expected, and communicated, no doubt, to numbers in the year 1780, was not immediately attended to. The profecution of any effectual plan to carry on this novel undertaking, required not only patience and perfeverance, but a degree of spirit and enterprize which does not often fall to the lot of individuals: however, in the Spring of 1785, a fet of Gentlemen procured a Charter from the South Sea Company, (to whom the exclusive privilege of trading in the Northern Pacific Ocean belongs) for the fole right of carrying on this traffic to its utmost extent; to facilitate which, two vessels were immediately purchased, and fitted out with all expedition, in order to proceed on a Voyage to the North West Coast of America, an account of which is the fubject of the following theets.

b

So

So laudable a defire of embarking in this new channel of commerce, naturally engaged the attention of the world in general, and the undertaking was approved of, and encouraged by Gentlemen whose names alone were sufficient to bring the Voyage into public notice. The Right Honourable Lord Mulgrave, Sir Joseph Banks, and Mr. Rose, honoured us with a visit on board; and with that degree of goodness which ever diffinguishes their characters, signified their approbation of the plan, and best wishes for its success.

These very flattering encouragements were additional inducements for the Owners to prosecute the undertaking with vigour; and nothing was lest unattempted, that could possibly be thought of, to render it successful. Whatever surs might be procured in our traffic on the American Coast, were to be disposed of in China, subject to the immediate controul of the East India Company's Supercurgoes, and in consequence of this consignment, both valids were to be freighted home on the Company's account.

But pecuniary emolument did not altogether engrofs the attention of the Owners on this occasion; for in addition to the provisions usually allowed in Merchants fervice, (and of which the greatest care was taken to procure the the very best of every kind) a plentiful stock of all the various antiscorbutics was laid in which could be thought of, as preservatives to health. These, and an unremitting attention to the rules observed by Captain Cook, have, under Providence, been the means of preserving the health of the people, in every variety of climate; for during the present Voyage, which has been of more than three years continuance, the Caeen Charlotte, out of thirty-three hands, lost only one person.

Though a knowledge of this circumstance is of the utmost importance to all persons who are engaged in a seafaring life, and therefore can never be made too public,
yet that alone would scarcely have been thought a sufficient inducement to publish the following Work; but it
is presumed that the advantages which both Geography
and Commerce will derive from this Voyage, are neither
uninteresting or unimportant; so that there perhaps will
need no apology for laying the result of it before the
world.

1

d

ľ

n

i-Is

ſs

li-

1.-

re

10

In order that the Reader may form a better idea of the advantages which may be derived from this publication, a brief recapitulation of what has been done by former Navigators on the American Coast, and particularly what b 2 addition

addition we have made to the late Captain Cook's Difcoveries, together with a flort account of the fur trade, may perhaps not be improper in this place.

The Russian Navigator, Beering, seems to have been the first who explored this inhospitable coast to the Northward of King George's Sound: he is said to have fallen in with the land in 58 deg. 28 min. North latitude, and to have anchored in 59 deg. 18 min. Tscherikow, in 1741, anchored about the latitude 56 deg.

That both these Navigators fell in with the Americans Coast, is beyond a doubt; but in what situation they made the land, or where they anchored, is by no means equally The best accounts we have of these Voyages. are very inaccurate; and it should be remembered, that Navigation at that period of time was by no meansbrought to the perfection which it is in at prefent: add to this, the coast in the situation which Beering is said to have anchored in, viz. 59 degrees 18 minutes North latitude, trends nearly East and West; so that in the state Navigation was in at that time, a mistake of fix or eight degrees in longitude might be easily made; and there is great reason to suppose, that though this celebrated Navigator might be correct in his latitude, yet the place he l. actually

actually anchored in is much nearer Cook's River than is usually laid down in the charts.

:0-

ay.

eiv

th-

111

to

1.

an:

de:

lly

es.

iat.

ns. dd

to

ate

ht

'i-

ıe,

But whilft we lament the imperfect state of Navigation, and the still more imperfect accounts given to us of this famous Russian's Voyages, which entirely prevent us to fay what part of the coast, at least within our limits, he surveyed with any degree of precision, it is no less incumbent on me to detect the fallacy of a more modern Navigator on the same coast.

In the Journal of a Voyage to the North West Coast of America, by Don Francisco Antonio Maurelle, published by the Hon. Mr. Daines Barrington, after stating what they had already done, is the following passage:—" We now attempted to find out the Straight of Admiral Fonte, though as yet we had not discovered the Archipelago of St. Lazarus, through which he is said to have sailed. With this intent we fearched every bay and recess on the coast, and sailed round every bead-land, lyingto in the night, that we might not lose sight of this entrance. After these pains taken, and being savoured by a North West wind, it may be pronounced that no such Straights are to be found."

Whv

<sup>\*</sup> See Barrington's Mifeellanies, page 508.

Why Maurelle should fo positively affert a palp ble falfehood, it is not eafy to conceive. Indeed the inconfiftency of this affertion may be eafily feen, if we confider it but for one moment; for if he actually had "fearched every bay and recess on the coast, and failed round every head-land, lying-to in the night," even with the fair wind he speaks of, all this, I say, could not possibly have been done during twice the space of time he was on this part of the coaft. But the discovery of Queen Charlotte's Islands during the present Voyage, incontestibly proves that Don Francisco Maurelle was never near the place which he boafts of having "looked for in vain." The fituation of these Islands, viz. from 54 deg. 20 min. to 51 deg. 56 min. North latitude, and from 130 to 133 deg. 30 min. West longitude, evidently shews that they are the Archipelago of St. Lazarus, and confequently near the Straight of De Fonte, though farther refearches must be made before any degree of credibility can be given to his pompous account of the place.

However, if the Spaniards on this occasion could find no iflar ds where they actually exift, at other times they have discovered land which we now find to be imaginary. The illands Los Majos, La Mafo, and St. Maria la Gorta, laid down by Mr. Roberts, from 18 deg. 30 min. to 28 ole

11-

er

ed

1.1

nd en

ırt

e's

es

.ce

he

to 33

ey

tly

ies

be

nd

ey

ry.

ta, 28

eg.

deg. North latitude, and from 135 deg. to 149 deg. West longitude, and copied by him from a Spanish M.S. chart, were in vain looked for by us, and, to use Maurelle's words, " it may be pronounced that no such Islands are to be found;" so that their intention has uniformly been to mislead rather than be of service to suture Navigators.

To expatiate on the abfurdity, not to call it by a worse name, of such conduct, would be painful; let us then turn from so disagreeable a subject, and say a few words respecting the Discoveries of our immortal countryman, the late Captain Cook.

This celebrated Navigator fell in with the American Coast in 44 deg. North latitude, but had no opportunity of coming to anchor till he arrived at Nootka, which he named King George's Sound. It is situated in 49 deg. 36 min. North latitude; and 126 deg. 42 min. West longitude.

On leaving this harbour, he was prevented by bad weather from keeping in with the coast,\* and did not again see

<sup>\*</sup> At noon on the 23th April, 1778, the latitude by observation was 51 deg. 1 min. North; longitude 229 deg. 26 min. East. I now steered North

fee the land till he was in the latitude of 55 deg. 20 min. North. After this, Captain Cook had generally an opportunity of keeping the coast a-board; he afcertained the fituation of Cape Edgecumbe, discovered Kaye's Island, Prince William's Sound, and Cook's River, in which two last mentioned places he came to anchor.

To fay that these different harbours are laid down with accuracy and precision, would be unnecessary; it is sufficient to observe, that they were surveyed by Captain Cook.

It

North West by North, with a fresh gale at South South East, and fair weather; but at nine in the evening it began again to blow hard and in fqualls, with rain. With fuch weather, and the wind between South South East and South West, I continued the same course till the 30th, at four in the morning, when I fleered North by West, in order to make the land. I regretted very much, indeed, that I could not do it fooner; for this obvious reason, that we were now passing the place where Geog sphers have placed the pretended Straight of Admiral de Fonte. my own part, I give no credit to fuch vague and improbable flories, which carry their own confutation with them. Neverthelefs, I was very defirous of keeping the American Coast a-board, in order to clear up this point beyond diffute. But it would have been highly imprudent in me to have engaged with the land in weather fo exceedingly tempestuous, or to have loft the advantage of a fair wind, by waiting for better weather. This tame day at noon we were in latitude 53 deg. 22 min. North; and longitude 225 deg. 14 min. East. See Cook's Voyage to the Pacific Ocean, Vol. ii. page 343.

It is needless to trace this excellent Navigator's Discoveries any farther to the Northward, as they are unconnected with the present Voyage, and their importance is well known to the world; but it may be necessary to observe, that Captain Cook met with furs only in Cook's River, Prince William's, and King George's Sounds, so that these places were most likely to engage the attention of any persons who should engage in that branch of commerce.

Who the Gentlemen were that first embarked in the fur-trade, is perhaps not generally known, though it is certain they were not hardy enough to fend vessels in that employ directly from England; for we find, that the first vessel which engaged in this new trade was sitted out from China: she was a brig of fixty tons, commanded by a Captain Hanna, who left the Typa in April, 1785. His destination was for King George's Sound, where he arrived the following August.

Soon after his arrival, the natives attempted to board his veffel in open day, but were repulfed with confiderable flaughter: this affair fecured the friendship of the Indians, for they afterwards traded quietly and peaceably. Captain Hanna is said to have procured a valuable cargo

C

of

nake ner; Geo-For hich irous

point

ie to

or to

ther. and

icific

20

ally

cer-

red

Ri-

an-

vith ıffi-

ook.

It

fair

id in outh

i, at

of furs, though the number has never been mentioned.\* He left Nootka the latter end of September, and arrived at Macao the end of December of the fame year. The fame Gentleman failed again from Macao in May, 1786, in the Sea Otter, of one hundred and twenty tons, and arrived at King George's Sound in August. The fuccess he met with in this expedition was never made known, but no doubt it was greatly inferior to that of his former voyage: he arrived at Macao in February, 1787.

The fnow Lark, Captain Peters, of two hundred and twenty tons and forty men, failed from Macao in July, 1786. Captain Peters had orders to make the North West Coast, by way of Kamschatka, and was directed to examine the islands to the Northward of Japan. He arrived at Kamschatka the 20th of August, and left that place the 18th of September. Accounts have fince been received, that this vessel was lost on Copper Island, and that only two of the people were saved.

In the beginning of 1786, the fnow Captain Cook, of three hundred tons, and the fnow Experiment, of one hundred

A particular account of the furs which have been racked on the North West Coast, will be given in the following West.

hundred tons, were fitted out from Bombay. These vest-fels arrived at Nootka the end of June following; from thence they proceeded to Prince William's Sound. After some stay there, they left the coast, and afterwards arrived safe at Macao; but the quantity of surs they procured is supposed to have been very inconsiderable.

ed.

IC

6,

ıd

c-

le of

٧,

id y,

h

to r-

ıt

n

d

d

10

In the Spring of the same year, 1786, two vessels were fitted out from Bengal, viz. the Nootka, of two hundred tons, Captain Meares, and the Sea Otter, of one hundred tons, Captain Tipping.

Captain Meares failed from Bengal in March, and an account of his deftination is given in the following Work, as he was met with by us in Prince William's Sound.

The Sea-Otter, Captain Tipping, left Calcutta a few days after the Nootka. Her destination was for Prince William's Sound, where she arrived in September, whilst the Captain Cook and the Experiment were there. She left the Sound the day after, supposed for Cook's River, but having never since been heard of, there can be but little doubt of her being lost.

The

The Imperial Eagle, Captain Berkley, left Oftend the latter end of November, 1786, and arrived at Nootka the beginning of June, 1787. Some account of his expedition will be met with in the prefent Voyage.

Having given a brief abstract of the different Voyages which have hitherto been made to the North West Coast of America, I cannot help noticing an expedition that was planned prior to any of them, and which, had it been carried into execution, must have proved exceedingly advantageous to the Proprietors, and very probably would have entirely engrossed this lucrative branch of commerce.

So early as 1781, William Bolts, Efq; fitted out the Cobenzell, an armed ship of 700 tons, for the North-West Coast of America. She was to have failed from Trieste (accompanied by a tender of forty-sive tons) under Imperial colours, and was equally fitted out for trade or discovery: men of eminence in every department of science were engaged on board; all the maritime Courts of Europe were written to, in order to secure a good reception for these vessels, at their respective ports, and savourable answers were returned; yet, after all, this expedition, so exceedingly promising in every point of view,

view, was overturned by a fet of interested men, then in power at Vienna.

10

x-

es

ift

at

it

**1**-

a-

:h

1e

m

1-

le

of ts

e-

d

is

э£

This short sketch of what has yet been done in the sur trade, will serve to shew that the attention of every trader for skins on the American Coast has been fixed on Cook's River, Nootka, and Prince William's Sound; but the Reader will find, on perusing this Voyage, that a greater quantity of surs may reasonably be expected in many parts of the coast, than at the harbours just mentioned, and will not, I hope, accuse me of vanity in afferting, that a more spirited undertaking was never set on foot by individuals, on true commercial principles.

What additions we have made to the discoveries of Captain Cook, may easily be seen, by casting an eye on the annexed general chart. However, as the whole of it is not laid down from my own survey, it will be but justice for me to mention the different authorities from which. I have taken the remainder.

From the Kodiac of Captoin Cook, (which is the Weftermost part of the chart) to Whitsunday Bay, is the same as published from Captain Cook's survey; from thence to Cape Douglas I have taken from the track of the show.

Nootka,

Nootka, Captain Meares, which chart was put into my hands by Mr. Rofs, Chief Mate, and the track is marked with a dotted line. From Cape Douglas to Cook's River, and as far to the Southward and Eaftward as Portlock's Harbour, is laid down from Captain Portlock's and my own furvey; and here we differ in feveral places from the general Chart of Captain Cook.

From Portlock's Harbour as far Southward as Beresford's Isle, is entirely laid down from my own furvey.

The unfhaded part of the chart, from Woody Point round to Cape Cox, is taken from two charts which Mr. Cox very obligingly favoured me with; the one by Captain Guife, Commander of the fnow Experiment; the other by Captain Hanna, Commander of the fnow Sea-Otter; and from Point Breakers South, is from a chart by Captain Berkley, Commander of the Imperial Eagle.

It yet remains for me to befpeak the candour and indulgence of the reader, in perufing the following Work, as it was written by a perfon on board the Queen Charlotte, who has been totally unufed to literary purfuits, and equally fo to a fea-faring life. However, to obviate any objection that might poslibly arise from his deficiency in autical nautical knowledge, I have been particularly careful in correcting that part of the Work, and by way of Appendix, have given every thing of the kind which, in my opinion, can be any way interesting to a seaman; as also a short sketch of the few subjects we have met with in Natural History, that are likely to engage the attention of the curious; and I hope that a plain narrative of facts, written at the time when the different occurrences happened, will prove interesting, though deficient in smoothness of language, or elegance of composition.

G. D.

my ked Ri-

ortand rom

res-


oint Mr. Cap-

the Sea-

nart gle.

inork, narand

any : in ical



# CONTENTS.

### INTRODUCTION

LETTER	Page
I. REASONS for writing an account of the Voyage -	r
II. Account of the vessels and their destination -	3
III. Leave the River—anchor at Gravesend—leave that place—	
meet with a heavy gale of wind in the Downs-Arrival of the	
ships at Spithead	8.
IV. Short account of Spithead and Portsmouth -	II
V. Passage from Spithead to Guernsey-In danger off the Casketts	
-arrival at Guernsey-description of it	16
VI. Departure from Guernsey—pick up a cash of wine at sea—	
pass by Madeira, and send letters from thence to London -	19
VII. Pass by Palma, Ferro, and Bonavista—arrival at St.	
Jago, and transactions there	23
VIII. Account of St. Jago and the inhabitants -	27
1X. Departure from St. Jago—an account of crossing the line,	
and fundry other occurrences	31
X. Continuation of the passage from St. Jago to Falkland's	,
Islands—arrival there	36
XI. Employments engaged in whilft at Falkland's Islands—an	
account of them and their productions	43
XII. Poffage from Falkland's Islands round Cape Horn	4.6
XIII. The paffage from Cape Horn to Owhybee -	5 L
XIV. Disappointed in watering at Owhybee-purchase water	
at Whahoo-leave that place-proceed to Onechow, and there	
procure a stock of yams	55

## CONTENTS.

LETTER	Page
XV. Passage from the Sandwich Islands to Cook's River—meet	
there with a party of Russians—come to anchor in Coal Harbour	6 <b>r</b>
XVI. Further account of the proceedings in Cook's River, toge-	
ther with a short description of the adjacent country	65
Ther with a great activition of the tagather Coult	72
XVII. Paffage from Cook's River along the Coast -	, -
XVIII. Continuation of the proceedings along the Coast from	78
Cook's River to King George's Sound	70
XIX. Prevented by bad weather from making King George's	0.
Sound—Reflections thereupon	83
XX. Account of the furs collected in Clock's River-In the paf-	
fage from the Coast to Sandwich Islands, look out for St Maria	
le Gorta—arrival at the Sandwich Islands	90
XXI. Transactions with the natives whilst among the Sandwich	
Islands—Come to anchor at Whahoo	96
XXII. Purchase wood and water at Whahoo—Description of	
the King's Nephews—An attempt to fleal the whale-boat	
tinthrated	102
XXIII. Further account of the transactions at Whahoo-the	
Stips leave that island, and proceed to Atom -	109
XXIV. Provisions, wood, water, &c. purchased at Atoui-	
the skips leave that place and proceed to Oneehow—the King	
George arrives there—is obliged to cut her cables and proceed	!
again to sea	117
XXV. The vessels leave Oneckow and arrive at Atoui-Friend-	
fkip shewn by the Chiefs there—receive a visit from the King	123
XXVI. An excursion on shore at Atom—friendly reception there	,
—dinner prepared by Tykeira—account of the tare plantations.	
	132
and various other transactions -	9
XXVII. The Ships leave Atom and proceed to Onechow—recover	1
the anchors left there by the King George—leave Oncebose, and	
fail again for Atoui	140

# CONTENTS

age

**r** 

7<sup>8</sup>

LETTER	Page
XXVIII. Reasons given for not stopping at Onechow-passage	
from the Sandwich Islands to the North West Coast-mistake	
discovered in Captain Cook's general Chart—come to anchor at	
Montague Island	145
XXIX Indians come into the harbour who speak English—the	
thips proceed towards Prince William's Sound—Captain Dixon	
makes an excursion to Snug Corner Cove—finds a vessel there	
from Bengal—account of the distress they had undergone	158
XXX. The King George's long-boat fent to Cook's River-a	
filling party in danger of being cut off by the Indians—the	
vessels leave Montague Island, and afterwards separate—the	
Gueen Charlotte arrives at Port Mulgrave -	100
XXXI Transactions at Port Mulgrave—account of the infa-	
bitants—their method of fishing—cooking—burial places—ar-	
ticks not liked in traffic -	177
XXXII. Departure from Port Mulgrave—crrival at Norfolk	
Sound, and transactions there	102
XXXIII. Description of Norfolk Sound—the number of inha-	
bitants—their manners, customs, and method of trade	192
XXXIV. Leave Norfolk Sound-proceed along the Coast-ar-	
rival at Port Banks—description of that place, and transaction	5
there-leave Port Banks and proceed along the Coast-mech	f
with Indians who polless some very sine furs	199
XXXV. Trade with various tribes of Indians along the Coaft-	-
great number of excellent furs procured—Hippah Island dif-	
corred—various articles used in barter—a lip-piece pur-	-
chajed	209
XXXVI. Continuation of traffic with the Indians along the	,
Coap-reasons for supposing that the land now cruising along i	s
a groupe of islands not before discovered—description of one of	f*
the Chiefs	219
the chitys	,

	Page
LETTER	u
XXXVII. Attempt of the Indians to fleat furs—in danger off	
Cape St. James-the land now fallen in with, named Queen	
Charlotte's Illands—veneral description of the inhabitants—	
fall in with two English vellels who had been in King George's	
Sound, and found there a ship from Ostend -	234
XXXVIII. General account of the American Coast—the num-	
ber of inhabitants—their temper—disposition—method of traf-	
fic—various specimens of their language	246
XXXIX. Departure from the Coast of America—passage from	
thence to the Sandwich Islands-arrival at Owhyhee-trans-	
actions there-come to anchor at Whahoo-purchase wood and	
water there	254
XI. Depart from Whalson, and proceed to Atoni-transactions	
there—a remarkable instance of feeling in one of the Chiefs—	
general account of the Sandwich Islands	264
XLI. Account of the Sandwich Islands continued—their man-	
ners-customs-drefs-diversions, and a specimen of their lan-	
guage	280
XLII. Departure from the Sandwich Islands—pass by Tinian—	•
Arrival at Macao	288
XLIII. Proceed to Wampo-transactions there-arrival of the	,
King George—death of Mr. M'Lood, Captain Portlock's Chief	r
Mate	298
XLIV. Further account of transactions at Canton—the furs sold	-
-reasons given for their not setching a better price-the ship.	s
leave Wampo and proceed to Macao	305
XLV. General account of Canton—description of the inhabit	
tants—their manners and customs—their commerce—the produc	,,
	314
of the country-religion, &c	314
XLVI. Particular account of the fur-trade -	3

## CONTENTS.

xxix

LETTER	Page
XLVII. The ships leave Macao—death of Mr. Lauder, Surgeon to the Queen Charlotte—proceed through the Straights of Banca and Sunda—anchor at North Island—in danger off	
Yava Head	336
XLVIII. The vessels part company—a heavy gale of wind—the pumps choaked with sand—got up and cleared—double the	•
Cape of Good Hope	348
XLIX. Arrival at St. Helena—find there the King George—departure from thence and arrival in England -	352
NATURAL HISTORY.	
Crab from the Sandwich Islands described	353
New genus of shell from ditto	354
New genus of shells from the Coast of America, with a descrip-	
tion of cach	355
Ditto from Falkland's Islands	356
The Yellow tufted Bee-Eater from Sandwich Islands described	357
The White winged Cross-Fill from Montague Island described	358
The Patagonian Warbler from Falkland's Islands described	359
The Jocofe Shrike from China described	360

<sub>4</sub>6

54

64


80

:88

298

305

314 322 ERRATA.



## E R R A T A.

PAGE 56, line 23, for longitude 152 deg. 14 min. read 150 deg. 10 min.

P. 57, 1. 2, for latitude 51 deg. read 51 deg. 24 min. and longitude 149 deg. 35 min.

Ibid. I. 13, for longitude 147 deg. :8 min. read 143 deg. 34 min.

Ibid. 1. 18, for longitude 149 deg. 50 min. read 149 deg. 22 min.

Ibid. 1. 24, for longitude 151 deg. 13 min. read 151 deg. 4 min. and for latitude 58 deg. 14 min. read 58 deg. 34 min.

P. 73, 1. 22 and 23, for latitude 58 deg. and longitude 137 deg. 38 min. read lat. 57 deg. 35 min. and long. 137 deg. 12 min.

P. 76, l. 14, for longitude 134 deg. 22 min. read 133 deg. 53 min.

P. 86, 1. 25, for longitude 154 deg. 14 min, read 151 deg 24 min.

P. 196, l. 13, for long, ande 134 deg. 54 min. read 135 deg. 12 min.

P. 197, l. 19, for longitude 134 deg. 56 min. read 134 deg. 30 min.

P. 198, l. 20, for long: de 137 deg. 50 min. read 134 deg.

P. 205, l. 10, for latitude 53 deg. 16 min. read 53 deg. 28 min.

P. 212, l. 3, for latitude 51 deg. 46 mm. read 51 deg. 56 min.

P. 214, l. 17, for latitude 51 deg. 56 min. read 51 deg. 48 min.

P. 216, l. 11, for "our foundings leffened," read "our foundings increased."

P. 222, I. 3, for South 5 deg. East, read South 5 deg. West.

P. 247, l. 14, for "animal and vegetable fubstances," read "animal fubstances."

P. 263, l. 25, read " cocoa-palm, banana, and paper-mulberry trees.

# Directions for the Binder.

- Charles force	_		-			T	itle-p	age.
THE Chart to face	·w	halio	10	***			_	e 54
Sketch of a Bay South fide of		manc	-		_		-	55
A View in the Bay of Whaho	00	ъ.	Ī.			_		62
A view of the Volcano in Co	ok's	Kiv	er		1 3	Tant	0.011.0	
Views of Cape St. Hermogene	s, S1	taten	is La	.na, a	na N	ioni	ague	
Island -	-			•		-		12
Sketch of Port Mulgrave	-		-		-		-	170
Ditto of Norfolk Sound		-		-		-		184
The Dish and Daggers	-		-	-	•		-	188
View of Cape Edgecumbe		-		-	-			192
Sketch of Port Banks	-		•	-		•		193
View of Hippah Island		_		_		-		205
View of Hippan Hand			-		-		-	208
The Lip-piece and Spoon	c		_			_		214
View of Cape St. James, &c	t∎ 1. aut		. 10a	c	_			226
The Woman from Queen C	narı	otte	5 III.C	3	-			243
The Indian's Song	-		-	1		-		
Cancer Raninus, upper fide		-		-	•		-	353
Ditto ditto, under side	. ~					-		354
Apex Fulva -		-		-			-	355
Yellow tufted Bee-Eater	-	-	-	•				357
White winged Crofs-Bill		-		-			~	358
Patagonian Warbler	-		-			-		359
Tocofe Shrike -		_					-	360
TOCOLE SHITING		-						_

# VOYAGE, &c.

### LETTER L

DEAR HAMLEN,

nge.

HEN I took leave of thee at my departure from London, thou prefled me with all the warmth of friendship to fend thee not only a description of every country and place I might have an opportunity of seeing, but a minute account of every circumstance (however trivial) that should occur during my naval peregrination. I shall endeavour to fulfill thy request with the greatest pleasure, and that not only for thy amusement, but for the employment of my own leisure hours. As thy nautical excursions (if I mistake not) never reached farther than Deptford or Black-wall, I am less apprehensive of any blunders I may make in the use of terms relating to navigation, as it will not be in thy power to laugh at my expence; and I know thy generosity too well, to think thee capable of exposing my ignorance to the ridicule

1785. August.

1785. Auguit, of professional men. However, what I may fend, whether good or bad, will, I flatter myfelf, be acceptable to thee, if for no other reason but that it comes from assuredly thine,

W. B.

GRAVESEND, 29th August.

#### LETTER II.

DEAR HAMLEN,

BEFORE I proceed to inform thee of any fea occurrences, it will be necessary to mention a few previous particulars, for thy better information. Before I came on board, my idea of the Voyage was so very imperfect, that it was out of my power to give thee any notion of our destination. I now can tell thee, that during the late Captain Cook's last Voyage to the Pacific Ocean, it was found that it would be eafily practicable to establish a valuable Fur Trade on the American Coast, and to dispose of them to great advantage at China. Though this was fo long fince as the year 1780, yet the profecution of any plan lay dormant till Spring lait, when a fet of gentlemen procured a charter from the South Sea Company, and were incorporated for the express purpose of carrying on this trade to the best advantage; to facilitate which, they purchased two vessels, and got them ready for failing with all expedition.

The larger ship is called the King George, and commanded by Captain Portlock (who is commander in chief for the voyage) and the smaller vessel (which I am on board) the Queen Charlotte, commanded by Captain Dixon.

1785. Auguit.

These gentlemen were appointed to the command of this expedition with peculiar propriety, not only as able navigators, but (having been this voyage with Captain Cook) they well knew what parts of the Continent were likely to afford us the best trade; and could also form a tolerable idea of the temper and disposition of the natives: add to this, they are men of feeling and humanity, and pay the most strict attention to the health of their ships companies, a circumstance of the utmost consequence in a voyage of such length as this seems likely to be. Having premised thus far, I shall proceed to acquaint thee of every circumstance relating to the Voyage, but having an opportunity of forwarding this, I have only time to say, that I am well and truly thine,

W. B.

GRAVESEND, 29th August.

## LETTER III.

I GOT on board the Queen on Saturday evening the 27th August, and was received with great civility by my mess-mates, who were the First, Second, and Third Mates, the Surgeon, and the

ralum to s the oring

s, it

for

the

give

that ean,

 $\mathbf{bo}$ 

ıer

outh
ofe of
hich,
with

The

-

### A VOYAGE TO THE

1785. August, the Captain's Clerk. The Doctor (a young Scotchman of two and twenty) very kindly explained to me the nature and acconomy of our mefs, and every other particular as far as time would permit. When bed-time came on, I was in a fad dilemma, for my cot had been fent by miftake on board the King George; but my friend the Doctor very kindly offered me part of his, which I accepted with reluctance, as I was fenfible it would greatly incommode him: however, we made tolerable fhift. About midnight, the cot broke down, and my fituation was truly difagreeable; but I chofe to bear it patiently, rather than difturb my companion; but "the grey morn in ruffet mantle clad" was never more welcome to any one, than the approach of this was to me.

The fituation of life which I am now entering upon, being altogether new to me, I must inform thee of the plan I have laid down for the regulation of my future conduct; and I hope thou wilt join with me in thinking it the most probable method of securing to myself a tolerable share of happiness and tranquillity during my voyage. As I am a perfect stranger to every person on board, and equally so to the manners and customs of a sea-taining life, I am determined to assimilate myself as much as possible to both, or, as Chestersield phrases it, to be "All things to all men." This, I am assaid, will be no easy talk, but surely the object in view is well worth any pains I can take to attain it.

I know thee to be fe fond of characters, that thou art already impatient to be acquainted with those of my ship-mates; but don't be too much in a hurry; at a future opportunity I perhaps may oblige thee with an attempt of the descriptive kind.

wo

my

nit.

had

end

oted

im:

cot

hofe

the

any

eing

laid

thou

d of illity

n on

uring

le to

ien."

et in

ready

haps

Our

1785. August.

Our pilot being come on board, and every thing being ready for failing, we weighed anchor on the 29th, at 9 o'clock in the morning, and stood down the river for Gravefend. The prospect on each fide the river, though not fo enriched with gentlemen's feats, or pleafure grounds, as beyond London the other way, is truly pleafing: it affords many extensive views, which are agreeably variegated, and incontestibly prove, that Nature alone is often fuperior to the utmost refinements of Art. The wind and tide being in our favour, we came to anchor at Gravesend about two o'clock. Near this place is Tilbury Fort, the fight of which reminded me of G. A. Stevens's Politician, in his celebrated Lecture on Heads. After dinner, I went with the Surgeon in one of our boats to Gravefend, to purchase some necessaries for our mess, and to gratify my curiofity with a fight of the place: but I can give thee no farther description of it, than that the streets are narrow and dirty, and the inhabitants chiefly those who gain a livelihood by employment either at fea, or on the river.

Though we were got thus far, yet our voyage had like to have been greatly retarded, on the following account. The articles of agreement being read to the people this evening, they refused to fign them without a greater advance of wages than is usually given; but this Captain Portlock absolutely refused to comply with, and after reasoning with them some time, they chearfully agreed to proceed on the voyage: thus, by the address of Captain Portlock was this hiatus got over, which otherwise would have proved very disagreeable, and possibly have lost us the season.

On the 30th in the morning, the people of both flips were paid what wages were due to them, together with a month's advance, which they prefently laid out in purchasing necessaries of the flop-boats

1785. August. boats that came along-fide us, and who never fail to attend on these occasions, well knowing that a proper failor can never go to sea with a safe conscience, whilst he has any money in his pocket. The tide serving about eleven o'clock, we weighed anchor, and stood for the Downs. The water now began to have a greenish cast, and the ship having a good deal of motion, I began to feel myself rather sick, but it presently went off, and I never selt any thing of it afterwards, which was rather extraordinary, as there are few fresh water sailors who are not troubled with sea-sickness. The perspective might now be said to have rather a nautical appearance, as our distance from shore was considerable, though we never lost sight of land.

The day was agreeable and pleafant, and we came to anchor about eight o'clock in the evening (without any material occurrence) near Margate, that place fo much frequented in the feafon by the wives and daughters of the better fort of London citizens, who refort here for the purpofes of drinking fea-water, washing away the smoke and dust of London, aping the manners of people in high life, pulling to pieces the reputation of their neighbours, and carefully concealing any flaws in their own. The wind being fair, we again weighed anchor early in the morning, and after a pleafant day's fail, brought to a-breast of Deal in the evening.

The fituation of Deal is pleafant enough, and particularly convenient for the contraband trade, which is carried on here to a very great extent, on account of its vicinity to the Downs, and the fhelter it affords for homeward-bound fhips. Add to this, the inhabitants are men of a most enterprizing and undaunted spirit, despising all dangers, and will slick at nothing to accomplish any thing they undertake. Indeed no man can be a compleat smuggler without these characteristics.

1785. September.

The wind being against us, we lay here all the 1st of September; but in the morning of the 2d, a favourable breeze fpringing up, we weighed anchor, and made fail. The adjoining coast feems not to be in a high state of cultivation; yet at times it assords very agreeable profpects, particularly Dover, and its vicinity. I could not behold the Castle without calling to mind that celebrated description of the prospect from it in our immortal Shakespeare's King Lear. The day being pretty clear, we could plainly fee the Coast of France, and were in full view of Albion's chalky cliffs, those objects to pleasing to a failor, after a long voyage, and which I ardently hope to have the fatisfaction of again beholding a few years hence. We had very little variety in our progress, till the 5th, when a very heavy gale of wind fprung up, and our veffel was tofled about at the mercy of the winds and waves. Every thing now was hurry and diforder; and the creaking of the ship's timbers, the noise of the people on deck running backwards and forwards, and the howling of the winds amongst the masts and yards added to the general confusion.

During this fcene, I kept below in the steerage, in a fituation; not very agreeable thou mayest be sure: indeed had I given way to the first impulses of fear, I should have been more dead than alive; but I had recollection enough to reflect, that our First and Second Mates were experienced seamen, and that if we were in any imminent danger, I should know it by their countenances, which were the barometer by which I regulated my seelings; and this prudent step a good deal lessened my anxiety, for I learned from their discourse that they did not apprehend any great danger, except from a lee shore, and we had day-light in our savour, and at a considerable distance from land. Towards the evening the storm abated, which eased my apprehensions, and I ventured on deck; but, good God! how was

The

lon

o to

cket.

and

nifh

feel

any

there

nefs.

1 ap-

h we

ichor

ccur-

cafon

izens,

fhing seople

ours,

being

ifter a

v con-

re to a

nd the

is, the

fpirit,

fh an**y** 

uggler

1785. September. I amazed to fee the fea rolling in billows mountains high, and roaring in a most tremendous manner, every wave sufficient to swallow up our little vessel.

The next day the waters had recovered their usual ferenity, and all Nature seemed to be as it were renovated. How forcible is that simile of the good old Patriarch, when describing the fickleness of his son: "He shall be (says he) unstable as water." Thou wilt forgive me these trisling digressions; when they rise to the end of my pen, (if I may be allowed the expression) I never check them; and thou, perhaps, wilt like them better than the most studied paragraphs.

My letter feems fivelled to an unreasonable length, therefore I shall only observe at present, that we came to anchor at this place on the 8th in the afternoon, after a very agreeable day's fail. Thou mayest expect a further continuation the first opportunity. Thine, &c.

W. B.

Spithead, 9th September.

## LETTER IV.

Wight, and is about eight or ten miles over. It is only a harbour for veffels that drop in occasionally, or such of his Majesty's

and it to

, and

ble is

ckle-

ater.'

ise to

never

1 the

fore I

place

s fail.

unity.

В.

jesty's ships as are destined for immediate service. The place for 1785. veffels that are laid up, or repairing, being up a narrow creek, which divides Portfmouth from Gosport.

One of the first objects that prefented itself to my view, on our first coming to anchor, was the masts of the Royal George, which thip, thou mayest remember, went to the bottom a few years ago. It is a melancholy reflection, that near fifteen hundred poor fouls should perish in a moment, many of whom were of the first families. There are a number of line of battle ships at anchor here, the fight of which is quite a novelty to me; but that which renders the prospect from hence completely charming, is the beautiful landscape which the Isle of Wight affords. Nothing in Nature can present a more delectable appearance, than the enchanting verdure of its fields and meadows. I can fay nothing of its infulated appearance, but am told, that it is at least equal to the coast; if fo, it must be a most desirable residence for those who are fond of a country retirement.

Spithead is a most excellent market for the farmer to dispose of his various produce, the number of ships constantly lying here confuming more than they can possibly furnish them with, and for which they in general obtain good prices, (particularly in time of war) though we laid in both live flock and other necessaries for our mess very reasonable, such as hogs, geese, fowls, rabbits, ducks, and hams; cheefe, butter, onions, potatoes, &c. &c.

Amongst the men of war at anchor here, is the Goliah, of 74 guns, Captain Sir Hyde Parker. Mr. Lauder, (our Surgeon) had been Surgeon's Mate on board her, and having a number of acquaintance there, he very kindly invited me to go on board along WILLE  $\mathbf{B}$ 

Ifle of only a is Majefty's 1785. September.

Thou mayeft be fure that I was greatly pleafed with with him. fuch an opportunity of gratifying my curiofity, and readily accepted his invitation. We were on board feveral hours, but I am too great a novice in sea matters to give thee any tolerable description of a man of war: indeed I had it not in my power, if I had ability, for, being an absolute stranger to every body, (the Doctor totally engrofied by his old ship-mates) I could not with propriety ask any particular questions. Thus far I can tell thee, that the decks, and indeed every passage and gangway, are kept as neat and clean as a good country housewife would her trenchers: they have not near fo many people on board as in time of war, but even then, I am told they are equally attentive in regard to cleanlinefs. This, I believe, was far from being the case formerly, till absolute necessity convinced them of its utility. In absolute governments one, perhaps, might fee inferior ranks of people kept in due subordination, though an Englishman can ill brook it, liberty and freedom being with him innate principles; but the Captain of a man of war is, I understand, more absolute than the most despotic monarch. Prudence may, sometimes, make this exertion of power necessary, as a man of war, (like a common fewer) is the receptacle for the most profligate and abandoned of mankind. We dined on board, along with upwards of twenty Midshipmen, Doctor's Mates, &c. and every thing was conducted with the utmost regularity and decorum, accompanied with a politeness which I was far from expecting at sea, and which, I believe, is not always the case; harmony and decorum, nay, common decency, being pretty often kicked out of doors. In regard to Portsmouth I can say but little, being there only a few hours. I am told it is the best fortified of any place in the kingdom, and I am apt to believe it. Exclusive of the dock-yard, and other public works carried on here, the town is inconfiderable, though it is the the largest in this part of the country. In time of war, the people at inns, and places of public resort, are particularly exorbitant in their charges, finding, I suppose, that proverb verified, that "Sailors get their money like horses, and spend it like asses." This, however, is not always the case, for I supped and spent a very convivial evening with our First Mate, and a relation of Captain Dixon's, at the Star and Garter, which is reckoned one of the dearest houses, and we found every accommodation excellent, and their charges very moderate. Here are a number of Jews, who principally live in one street, called Jews-street, and a great many prostitutes of the lowest class, who always have a plentiful harvest in time of war, from the wages and prize-money of unwary failors.

Our business at this place (such as filling up our water, procuring ship's stores, &c.) being compleated, we shall sail from hence the first sair wind; but thou mayest expect a continuation from Guernsey, at which place we shall touch. Adieu, thine, &c.

W. B.

Spithead, }

## LETTER V.

GREEABLE to my promife, I now fit down to give thee a continuation of our progress, though it blows so very hard, and the ship has so much motion, (notwithstanding our being at double anchor) that I scarcely can write intelligibly. We left

B 2

too tion

vith

iity, ally alk cks,

and they but

lean-

olute kept

ok it, t th**e** n the

n the this

ied of

ucted ith a

ich, I comregard

hours. and I

r pubh it is the 1785. September left Spithead on the 16th inft. at eight o'clock in the morning, and passed by St. Helen's at eleven; but the wind proving contrary, and the weather wet and hazy, we returned to St. Helen's Road, and came to anchor there in the evening. At feven the next morning we weighed, and made fail. The weather during this, and the two following days, was moderate, and the winds variable. On board the King George were feveral ladics, who were going to Guernsey on a jaunt of pleasure; and a cutter, from Gosport, belonging to our owners, accompanied us for the purpose of bringing them back. On the 19th, in the evening, we were at anchor with what is called the kedge, (which is one of the fmall anchors) and the cutter was moored to our stern with a stout rope; but though the weather was very moderate, the tide run fo ftrong, that the rope prefently broke, and the cutter ran adrift : the fluke of our anchor was likewise carried away; this, however, was attended with no great inconveniency. Though I am fo young a failor, yet I had already been in fome danger, as thou mayeft recollect when we had a heavy gale of wind off Beachy; and I was again destined to be in a much worse situation, from quite a contrary cause, viz. a calm. This, to one like thee, will seem a paradox, as you people who never faw falt water must needs think it the best weather when the sky is clear, and the water smooth. On the 20th, in the afternoon, we faw the Cafketts, which are a heap of rocks, fo called by failors, on account, I suppose, of their likenefs. These rocks have been, perhaps, more fatal to mariners, than ever were the famed Scylla and Charibdis of the ancients. The tide drifted us right upon them: we were quite becalmed, fo that our veffel was unmanageable; and at eight in the evening, they were within little more than a mile of us: we had foundings indeed in eighteen or twenty fathom water, but the bottom was nothing but flarp rocks, fo that had we been reduced to the necesfity fity of letting go our anchor; there was fearcely a possibility of its doing us any fervice; but at nine o'clock the tide turned, and September. all our apprehensions were quickly over. This circumstance will at once shew thee, that calms, when near land, are oft times more dangerous than violent gales of wind.

and ary,

oad,

next

this, able.

ig to

port,

ring-

ichor

iors)

but

rong,

fluke was

ung a

recol-I was

con-

em a ink it

On

ı heap

r like-

riners,

cients.

ied, fo

ening,

nding**s** 

m was necef-

fity

On the 21st, about one o'clock, our owners brought us a pilot on board (the harbour of Guernsey being right a-head of us) to take us in; and it was rather a laughable circumstance, that the man pretended he could not fpeak any English, and we had nobody on board who understood French; but we foon found Mensieur knew fomething of English, when he understood, that if he was ignorant of our language, we must provide ourselves with another pilot.

We came to anchor in Guernfey Road about fix o'clock in the evening, the weather wet and hazy. Thou wilt expect me to fay fomething about this place, and I shall give thee every information in my power with the greatest pleasure, though my account will be much more circumfcribed than I could wish; notwithstanding this, thou mayeft be affured, that for the fake of fwelling my narrative, I never will forfake the regions of truth, or overleap the bounds of probability. On a rock entirely furrounded by water, about three quarters of a mile from the town, stands the Castle, but its appearance has nothing of that Gothic cast, which edifices of that kind generally have; it is exceeding low, and I fancy very ancient, the greater part having been recently repaired, which makes it look like a piece of patch-work. It is defended by a number of guns, and a guard of foldiers; but what quantity of each I cannot inform thee. It is likewife the prison for all the island, either in civil, or criminal cases. The only thing to recommend the Road where

1785. September. where we lay, as a place for ships to anchor in is, its excellent bottom; in other respects, the situation is very bad, being very much exposed to the winds; but the inhabitants have an excellent place close to the town, for their own vessels to lay in, well secured against any violent wind or weather whatsoever. Guernsey is fituated on the fide of a pretty steep hill, with a stony, or rather rocky bottom: it confilts of feveral streets, which are dark, narrow, and inconvenient, but always clean, not only on account of their hard bottom, but also their declivity; so that any dirt or filth is always washed away by the last shower of rain.

The houses in general are built of a coarse kind of free-stone, and feldom appear commodious, but never elegant: indeed convenience alone feems to have been principally attended to, even in the most modern ones. The island, I believe, is not very populous, and most of the inhabitants are brought up to a sea-faring life; to that the place, not affording every necessary of life in plenty, may, perhaps, be owing to proper want of cultivation, more than its natural sterility. This inconvenience is little felt, as the Guernfey cruifers being always on the coast of England, (whose fertile plains to amply reward the careful farmer's toil) bring back every thing they want at a cheap rate.

The merchants who refide at Guernsey are pretty numerous, and fome of them confiderable. In time of war, they fit out a number of privateers, and, in general, are pretty fuccessful; but I am inclined to think, that a love of gain prompts them to these undertakings more than love of their country. In regard to their trade, it is chiefly of the contraband kind, and that on a very extenfive plan, not being confined to their neighbours, the French alone, but extending to Spain, Portugal, and the Streights. In their reli-

gion

gion, (which is the Church of England) they are, I am told, very exact, and pay a most strict attention to the observance of the Sabbath: this thou wilt fay but ill agrees with their living in constant violation of laws both divine and human. I am rather of the same opinion; but I endeavour to reconcile these contradictions, by supposing that the text of scripture about "rendering unto Cæsar, &c." is left out of their edition of the bible; and that liberty, property, and no excife, is the fundamental axiom of their Magna Charta. One benefit which they reap from their encounters with the myrmidons from the English customs is, that knowing they are acting contrary to law, their men become totally callous to the feelings of humanity, and being thus entirely divested of the milk of human kindness, they fight like devils; and this may, in a great measure, account for the great success the Guernsey privateers generally meet with. Wines, brandy, &c. &c. are the principal commodities they traffick in. These articles, thou well knowest, pay heavy duties in England, therefore are best worth their attention. Till lately the article of tea was a kind of staple commodity here, but Mr. Pitt's late bill having so greatly lowered the duties, it is no longer an object worth their attention. What few women I faw were very ordinary; indeed it was no eafy matter to tell what complexion hey were of, so liberally were they bedaubed with paint and powder. Their language feems to be a mixture of bad French, with a provincial dialect, which renders it unintelligible jargon to every body but themselves; however, the greater part of the people in town speak pretty good English. Our principal bufinets here was to take fome articles from the King George on board our veilel, and to lay in a flock of liquor for the people during the voyage, both which are compleated, and we only wait for a fair wind to weigh anchor, and proceed on our

voyago.

t out a ; but I to these to their y extenh alone, ieir reli-

llent

very

llent

cured

ey is

ather

nar-

int of

irt or

stone;

l con-

ven in

ulous,

g life;

olenty,

e than

Juern-

fertile

c every

nerous,

gion

1785. f prember. voyage .--- Heigh-ho--- I cannot help fighing to think what a diftance I shall soon be from----but a truce with all melancholy reflections, and whilft I exift, believe me to be, &c.

W. B.

GUERNSEY, 25th September.

## LETTER

T the conclusion of my last I informed thee, that we only waited for a fair wind to leave Guernfey, which fortunately happened the next day, (viz. the 26th September) when we weighed and made fail. On the 27th, we faw feven islands, at about seven leagues distance. On the 28th, falt provisions were ferved out to I already foresee, that in fulfilling thy the ship's company. request of mentioning every occurrence, I shall make my letters nothing but a dull repetition of tirefome and uninterefting circumstances. Here methinks I see thee make a full stop, and with a finile, mutter to thyfelf, "What the devil does the fellow mean? He furely has not the vanity to think that the best of his letters are any thing elfe than a heap of dull, tedious stuff?" Well, if this is thy opinion, I most cordially agree with thee: however, were my abilities greater, it would be out of my power to avoid tautology at all times. On the 30th, grog was ferved out, which made all hands look brifk and chearful: thou art not to imagine that I include our mefs in this observation, as we had a plentiful flock of our own, independent of the ship's allowance. We had a strong gale of wind since our leaving Guernsey: this I was familiar a difcholy

В.

re only mately veighed it feven out to ng thy letters

circum-

with a

mean?

s letters Well, if iowever, to avoid t, which imagine plentiful

We had is I was familiar familiar to. Before I mention a circumstance that happened on Sunday the 2d of October, I must inform thee that we keep the Sabbath day in a decent and orderly manner: all hands appearing as the Spectator fays of country villages on the fame occasion, " with their cleanest looks and best cloaths, clearing away the rust of the week," and employ themselves in reading good books, no duty being carried on that can be avoided.

On the 2d, about noon, one of the people faw fomething at a distance, floating on the water; this immediately excited every one's curiofity, and we wished to have a nearer view of it, but having little or no wind, the ship would not obey the helm: we prepared to hoift out our boat, but the tackles for that purpose were not at hand. In this dilemma, feveral of the people wished to jump over-board, in order to fee what had fo engaged our attention, and to fave it if worth the trouble. At first Captain Dixon objected to this, for fear of sharks, or other accidents; but there was no alternative, as the expected prize drifted from us every moment; fo giving leave, two of the people were in the fea in a moment, and found it to be a large cask, entirely covered with a kind of shell-fish, called barnacles. They presently brought it along fide, and we hoisted it on board. There is no doubt but it had been in the water a long time, as the fifh were with difficulty fcraped off, having nearly eat holes through the calk: on examination, it proved to be a hogshead of claret. This might justly be reckoned an acquifition, yet it is a melancholy reflection to think, that no veffel would part with it but in the greatest exigency, and that we only profited by the diffress of others.

Till the 13th, nothing particular occurred; (we had feen flrange fhips at two or three different times, but not near enough to dif-

1785. October. cern what country they were from) but early in the morning we faw the Island of Porto Santo, at about fix leagues distance; (thou art to understand, that a league at sea is three miles) and Madeira fomething nearer: the day being very fine and clear, we kept flanding along the thore, within a mile of the land. This ifland, fo famous in the commercial, or I might rather fay, voluptuous world, for its wine, appears mountainous, but not difagreeably fo, as the land flopes down by gentle declivities to the water's edge. The numerous vineyards teem with ripe clusters of the juicy grape, which feem to invite the preflure of the careful vintner: these are ever and anon interfected by various plantations of other kinds, together with convents, and other public edifices, dedicated to religious feclusion, which appear to be very numerous here, and put me in mind of Foote's Mother Cole, when the complains of the cruel villains " immuring for life fuch fweet young things, &c." Funchall, the capital of the ifland, appears very full of places dedicated to public worship; and the streets seem regular. With this thou must be contented, for I have no other opportunity of feeing it than through a perspective glass, at three miles distance.

When I first began to write, I was not certain whether fortune would favour me with an opportunity of sending it from Madeira, but on our coming a-breast of this bay, we found here two of his Majesty's ships, bound for England; and we are now laying to, whilst the packets are getting ready.

If I recollect right, when I first gave thee an account of our vessels, and their destination, I did not mention what number of hands we had on board. In our ship we are thirty-two in all, including Captain Daxon. On board the King George, they are nearly (if not quite) double that number; but some of them are

mere

mere children, and belong to people of confequence, who, intending them for the fea, I fuppose, thought they could not do better than embrace this opportunity of initiating them early in their profession; to do which more compleatly, Captain Portlock has on board a youth from the Mathematical School in Christ's Hospital to instruct them in the theoretical, whilst he teaches them the practical part of navigation.

1785. October.

Amongst the "changes and chances of this mortal life," behold thy friend, doomed to spend some years of his, if Providence allows him to exist, entirely secluded from the busy world. To the hermit, this might perhaps be a desirable event: I cannot say that is by any means the case with me. Thou mayest, indeed, say, that I am not entirely divested of the comforts of society;---true---but thou art to understand, that I have very little conversation with any except my mess-mates; and as sailors generally introduce salt-water subjects, and those handled so as to shew they have excluded logic from their studies, my entertainment cannot be great.

I frequently walk the deck for four hours, without speaking as many words: at these times my thoughts are employed on a variety of subjects, and I propose committing them to paper, both for my amusement, and to have the pleasure of thy remarks, which I beg thee always freely to make. Our Captain's letters are ready, and the boat is waiting.—Adieu.—Believe me thine,

W. B.

Funchall-Bay, (Madeira)
14th October.

g we

(thou

ideira

kept

fland,

tuous

oly fo, cdge.

grape,

efe are

kinds,

o reli-

d put

of the

&c."

places

With

iitv of

ortune

adeira,

of his

ing to,

of our

iber of

in all, iey ar**e** em are

mere

ance.

LETTER

1785. October

## LETTER VII.

If anything can exceed the pleasure I have in writing to thee, it is that I have just experienced, viz. the setting my set on terra sirma. By this thou wilt conclude I have been on shore, and consequently expect a description of this Island. As good a one as I can give is at thy service; but let me resume my narrative where I last lest thee.

After fending our letters on board his Majesty's ship, we left Funchall-Bay, and steered for this place, with moderate breezes, and fine weather.

On the 16th we faw Palma and Ferro, (two of the Canary Islands) bearing South by East at about twelve leagues distance. Perhaps thou wilt smile at my mentioning the *bearings* and *distances*; but give me leave to tell thee, that it is methodical and feaman-like: this, I hope, will not only secure me from thy animadversions, but merit thy approbation.

On the 19th, we were in 22 degrees North latitude, and the weather being pretty clear, it was very hot and fuitry. Our decks leaked very bad, and the carpenters were very builty employed in caulking.

Early in the morning of the 24th, we faw the Island Bonavista, at seven leagues distance. If I mistake not this is the mand which the renowned Columbus first saw, when he saled in quest of a n w world.

world. At ten o'clock the Isle of Mayo bore N. N. E. four leagues, and St. Jago, (our intended port) at eight leagues distance.

1785. October.

Thy knowledge in geography will inform thee, that these are part of the Cape de Verde Islands, and are subject to the Portugueze. At noon we came to anchor in Port Praya Bay, St. Jago, in eight fathom water. The extremes of the land which forms the Bay, bore from East by South, to South-West. The Castle and Fort, North-West by West, distance from shore near two miles.

The Island St. Jago is situated in near 14 degrees 54 minutes North latitude, and 23 degrees 29 minutes West longitude: I cannot speak with any degree of certainty in regard to its extent, but I think its utmost circumference cannot be one hundred miles.

It is natural to suppose, from its situation, that the climate is very hot, and this is greatly increased by Easterly winds, which are generally prevalent here; these constantly blowing from the sandy desarts of Africa, greatly add to the natural heat of the climate.

Our business at this place was to water our vessels, procure fresh provisions, and whatever necessaries the place afforded, that could by any means conduce to our present, or future accommodation; in order to do which, our Captains took the first opportunity of going on shore to find out the best and casiest method of facilitating their purpose.

The Commander of the Fort treated them at first in rather a haugisty manner, but on having a trifling present made him, he grew civil, and gave them leave to water the ships; this, it seems, being

thee, et on hore, ood a rative

ve left reezes,

Canary
Itance:
Ind difal and
any ani-

and the ir decks oyed in

onavista, d which of a n w world.

1785. October. being all that is in his power, all other necessaries being furnished by a Portugueze merchant, who resides within a quarter of a mile from the beach.

Every thing for our dispatching business being settled, I had the pleasure of going on shore with our Captains. An old Negro (a native of the Island) received us on the beach; he could speak a little broken English, and on understanding our business, went along with us to the merchant's house, and proved very serviceable, for none of us knew a word of Portugueze, and he could speak no English, so that the old man served as an interpreter.

We were received with great civility and politeness, and treated with some excellent Madeira, Capilaire, oranges, &c. We paid a guinea for each vessel, as a kind of port charge, and entered their names in a book kept for that purpose, together with their destination, and from whence they came.

Captain Portlock agreed with this gentleman for some beef, and a few other necessaries; but our interpreter informed us, that the country people would furnish us with many things we wanted, on cheaper terms than this gentleman.

On going to Praya we found a kind of market held there, a number of people being affembled from various parts of the Island, with different articles to fell, such as hogs, sheep, goats, fowls, turkies, &c. together with oranges, lemons, limes, cocoanuts, bananas, a few pine-apples, and small quantities of clayed sugar, which they make up in parcels like our baskets of falt. The fruit of every kind was fine, and peculiarly acceptable to us, not only because

because they served in a most agreeable manner to quench thirst, but likewise as they are excellent anti-scorbutics.

1785. October.

Of their live stock, the hogs and turkies are by far the best; their goats and fleep being very thin and spare, and their bullocks (for so it seems they call them) not so large as an English year-old caif; yet so poor are the people, that none of them could furnish us with any beef, the merchant, it feems, being the only person here able to carry on that traffic. We found old cloaths and toys in greater estimation than cash amongst these people, especially in exchange for their less valuable articles, such as goats, fowls, fruit, This was a lucky circumstance for us, as English coin is not current here; however, it was necessary to have fome cash, which we got by applying to the merchant, who exchanged our guineas for Spanish dollars, giving us four dollars, equal here to five shillings each, for a guinea; fo that the course of exchange here is nearly fifteen per cent. against us. The best way for any Captain who proposes to touch at this place for a supply of provisions, &c. would be, to bring a few articles of hard-ware, fuch as knives, buckles, razors, &c. &c. these would fetch a good profit, and furnish him with whatever eash he might want.

I have not time to add more at prefent, but will finish my account of this place in my next. Thine, &c.

W. B.

PORT-PRAYA, (St. fago,) }

LETTER

i mile

id the

gro (a

ifhed

along le, for ak no

treated paid a ed their desti-

eef, and that the ited, on

there, a e Ifland, , fowls, oa-nuts, ed fugar, The fruit not only because 1785 October

## LETTER VIII.

SINCE the date of my last several ships have arrived here, viz. three fail from London, and an American brig.

The American's bufiness, it seems, was to pick up horses, or any cattle he could lay hands on; but none being here, he weighed anchor after staying a few hours. The London vessels are employed in the Southern whale fishery; one of them, just come out, belongs to a Mr. Montgomery, in Prescott-street, Goodmans-Fields: the brig I have heard nothing about; and the other ship, to ——— Hamet, Esq; (now Sir Benjamin Hamet.) She is called the Hamet, after her owner, and commanded by a Captain Clarke, who is a good hearty kind of man, and so obliging as to take the charge of our letters.

I shall now proceed to finish what further account I am able to give thee of this place. The Fort and Castle (or rather the paltry places which serve as an apology for them) are situated on an eminence, near half a mile from the water side, and commanded by a Captain, with a detachment of soldiers, sufficient, no doubt, to keep the Island in proper subjugation, but surely unable to repel any foreign armament.

Immediately behind this fortrefs, on a large plain, flands the Town of Praya, confifting of about fifty or fixty huts, flanding at a good diffance from each other, and form a large quadrangle, where the market is held: near the center is a pile of flones, which

which ferve as a cross. These huts (for I can call them no better) are built with stones, without any cement, and are perhaps as poorly constructed, as the most miserable out-house belonging to an English farmer. They consist only of a ground-floor, which is generally divided into two, or at most three rooms.

1785. October.

Beds are a luxury not known in general here, the people fleeping on mats: indeed I faw one at the merchant's before-mentioned, but fearcely a menial fervant in England would fleep in it.

The natives are blacks, and generally fervants to the Portugueze. many of whom refide here. They profess the Roman Catholic religion, of which they feem very tenacious. One day when I was at Praya, the people were going to public worship, and, impelled by curiofity, I was posting to the chapel, in order to fee their method of faying mass; but the Commander of the Fort happening to fee me, fent one of his foldiers to order me back. The Portugueze behave kindly to strangers, but, perhaps, this may proceed from interested motives, as we went to their houses to purchase fruit, &c. A good woman at one of the houses made me a mess of boiled Indian wheat, mixed up with goat's milk, and fweetened with fugar, much like a good English housewife's firmity: this she pressed me to partake of with so much good-nature, that I could not refuse eating, and found it a very agreeable mess. It might be imagined from the warmth of the climate, that the females are naturally amorous; yet both the natives and Portugueze constantly relisted every folicitation of that kind from our gentlemen, though they enforced their rhetoric with very tempting prefents: whether these constant denials proceeded from a real love of chaftity, I shall leave thee to determine.

D

I judge

repel any

re, viz.

fes, or veighed are emit come admansier ship, is called Clarke, take the

n able to
he paltry
an emided by a
t, to keep
repel any

tands the anding at adrangle, of stones, which

0ctober.

I judge the foil to be much the fame with that of tropical islands in general; indeed were it capable of improvement equal to that of England, the people are too lazy to cultivate it. I have before mentioned the principal articles this place produces. These in general require little or no labour, except the cultivation of Indian wheat, and the manufacturing the small quantity of sugar-cane which the island affords: from this they make a kind of spirit, which is here called rum, but by failors aqua dente. This they make into punch, and render it palatable by insusing plenty of lemon, or lime-juice, and sugar.

This island abounds with goats, and their milk seems to be a considerable part of the people's sustenance; for I observed in all the huts I went into, bowls filled with it, and generally a number of cheeses. I am the more apt to believe this, as I could see no preparations for cooking victuals in any of the houses, not even so much as a fire, though I visited many of them at different times of the day.

The heat of the climate requires but little cloathing, and in this refpect fuits the purses of the inhabitants; for the sew cloaths they have (the soldiers excepted) seem to be purchased at second-hand, from ships that touch here for refreshment. I ought not to include the women, however, (the sair sex I had like to have said) in this remark: they wear a loose wrapper, of cotton manufacture, the produce of the island, generally striped with blue, after various patterns, as their sancy suggests; this wrapper, with a light petticoat, and a cap, chiefly constitute the women's dress. By way of ornament, their ears and neck are decorated with beads, or some toy of trisling value, and from the neck a cross is generally suspended. The Portugueze look the picture of ill-health; their countenances

flands
that of
before
the in
Indian
the cane
fpirit,

be a d in all number l fee no even fo imes of

is they

enty of

in this cloaths fecondt not to eve faid) facture, various ht pettiy way of or fome fufpendr countenances tenances are wan, meagre, and fallow: whether or no this is peculiar to the people of that nation, or occasioned by the climate, I cannot say: the natives, however, in general are healthy looking people. Their government I can say nothing about, but I should suppose it in some measure similar to that of Portugal.

1785. October

So much for St. Jago. Our time will not permit us to stay longer than is necessary to complete our water, and let the people have a little recreation on shore, which is very necessary for the preservation of their health: most of this being already done, I expect every minute to hear "All hands up anchor a-hoy" vociferated by the Boatswain, with all the noisy bawl that a good pair of lungs can assord; so that I shall finish with the words of Hamlet's stather, "Farwel!----remember me! Thine ever,

W. B.

ST. JAGO, 28th October.

# LETTER IX.

I HAVE before observed, that I correspond with thee as much for my own am sement as thy information—I beg pardon;—I meant to say the gentification of thy curiosity: so that thou art not to wonder at seeing my letters frequently dated at sea; for, in committing our daily occurrences to paper, I am totally governed by good weather and opportunity. Indeed I know thee to be so ready to make every kind allowance, that this preamble was scarcely necessary.

1785. November. necessary; I shall therefore resume my narrative without further ceremony.

Having compleated every object we had in view at St. Jago, and a favourable breeze foringing up, we weighed anchor at ten o'clock in the morning of the 29th October, after taking leave, with three hearty cheers, of our good friend Captain Clarke, whom we left at anchor. We also left the ship belonging to Mr. Montgomery riding in the bay. The live stock we brought from the Isle of Wight being nearly expended, we had purchased several goats, turkies, and sheep here, in order to make our voyage more comfortable, and to preserve us from the scurvy.

I have already mentioned the great heat of the weather at St. Jago, and endeavoured, in some measure, to account for it. Thou mayest easily imagine, that the nearer we approached the Equinoctial Line, the weather grew more intensely hot; and this is greatly increased by calms, which are very frequent in latitudes near the Line, whilst a fresh breeze always renders the heat more tolerable.

On the 3d November, being in eight degrees North latitude, and the weather most intensely hot, our people were busily employed in scrubbing and cleaning between decks, and every part of the vessel, with care, and afterwards washed it well with vinegar. This method was always used by the late Captain Cooke, in his long voyages, and he ever found it attended with the happiest effects, in regard to the preservation of health. Such kind and humane attentions to the health of people under the care of any Commander, must certainly place his character, as a man and a Christian,

Christian, high in the estimation of every person of seeling and humanity.

rther

, and

clock

three

eft at

mery

Isle of

, tur-

nfort-

at St.

Equi-

this is titudes

t more

ititude,

ly em-

part of

inegar.

in his

appic!t

nd and of an**y** 

n and a *briftian*, 1785. November

Indeed I cannot help confidering this attention as a duty absolutely incumbent on him; for, if the master of a family on shore considers it his duty to take care of his servants during sickness, when they have it in their power to procure relief by various other methods, how much more does it behave the Captain of a ship to bestow every attention in his power on his servants welfare? In the midst of the wide occas, to whom can they seek for succour? They have no kind friend, no tender parent to apply to for relief? No generous Public, whose charity they might implore, and who rarely fail to affish the helpless in their distress! Yet notwithstanding these powerful motives, there are, I am afraid, too many Captains who do not trouble themselves about such (to them) trivial matters, but trust to chance for the health or sickness of their people.

From the 4th to the 12th of November, the weather was very variable; fometimes it was clear, and nearly calm, and prefently it would change to strong squalls and heavy rain, attended with constant thunder and lightning. I had omitted to mention, that on the 9th the ship's company were served with peas, at an allowance of half a pint per man, for three days in the week: this addition to our falt pork, made a very comfortable mess. By the 13th we were in the latitude of 2 degrees North, and the weather grew more settled and savourable: we had a fresh Easterly breeze, with a clear sky, unattended with any sudden squalls, or thunder and lightning. On the 16th we crossed the Line, our latitude being 22 miles South.

1785. November.

It perhaps may be necessary to inform thee, that the method of finding what latitude the ship is in is, to take an altitude of the Sun when he is in the meridian, (which is always twelve o'clock at noon) and this altitude, after being wrought by an easy process, gives the latitude.

Sailors on croffing the Line, have a cuflom of plunging every person on board, who have never been to the Southward of it, over head and ears in a tub of water. This ceremony being but ill relished by some of our people, Captain Dixon promised all hands a double allowance of grog if they would desist: this was very willingly accepted, and harmony was soon restored: but alas! grog and good humour soon were at variance, and some of the people grew so quarressome and turbulent, that they were put in irons: this brought them to reason in a short time, and they were set at liberty on promise of better behaviour.

I was expressing my surprize and forrow to my mess-mates, that so disturbing a circumstance should happen, but they laughed, and said, that things of this fort were so common at sea, that they were not worth taking the least notice of. On this I could not help affecting with Solomon, that "there is nothing new under the Sail.

At two o'clock in the afternoon of the 21st, we saw a fail to the Fails d, but at too great a distance to discern what country she belonged to. On the 24th, vinegar was served out to the ship's compact which male our falt provisions more wholesome and agreed to Fixwise proved a very good ingredient to eat with fish, which we frequently eaught, such as bonettas, albacours, dely him. Sec. On the 25th, the people were served with what slops

thod of of the o'clock process,

ig every it, over but ill II hands vas very ut alas! e of the e put in hey were

ites, that hed, and hey were not help nder the

ail to the intry fie the flup's ome and eat with lbacours, ith what Hops flops they wanted, and fo were rid of the fears they entertained at our first failing, viz. that they should not be able to procure a supply of cloaths when their flock was worn out. On the 26th, tea and fugar were ferved to the ship's company, at an allowance sufficient for breakfast every morning. This made a very comfortable addition to our victuals, and was a very agreeable change: add to this, they are excellent anti-fcorbutics, and as fuch, peculiarly defirable in long voyages. Indeed we had a plentiful flock both of tea, coffee, and fugar for our own mess, of a superior quality to what we had ferved out; but it was a most desirable acquisition to the people, as I believe it is never ferved out, either in the King's ships, or merchants service. On the 30th, we had a spare mainfail fitted over the quarter-deck, as a temporary awning. This not only rendered the heat of the weather more tolerable on deck, but was of great use in preserving it from the sun.

By the 6th of December we were well out of the Tropics, being in 26 deg. 16 min. South latitude. The weather now began to be agreeable and pleafant, with fresh steady Easterly breezes. At nine in the morning of the 7th, the King George made a fignal for feeing a fail to the South-West; but she did not come near enough for us to difcern what country the belonged to.

I believe Captain Portlock propofes touching at Falkland's Islands; if to, thou mayest depend on a further continuation from that place. Thme ever,

W. B.

20th Dec. S

LETTER

1785. 1) cember.

### LETTER X.

HOUGH a fea life is in fome degree become familiar to me, yet the fight of land fills me with a temporary pleasure; I say temporary, because it is soon stopped by reflecting, that some years must elapse before I shall have the heart-felt satisfaction of beholding my native country.

I am ashamed to trouble thee with such trisling digressions; but in future I will endeavour entirely to suppress them, and write nothing that concerns the past, or future, but consine myself to the present time.

On the 11th of December, being in 33 deg. 16 min. North latirude, we had a heavy gale of wind, which obliged us to close-reef
our top-fails and main-fail: however, in a few hours the weather
grew moderate. We have found the variation of the compass to be
11 deg. 16 min. Easterly. The 16th, being moderate and fine, we
had a great quantity of spermaceti whales about the ship, latitude
41 deg. South." On the 21st, we had a very heavy gale of wind,
which obliged us to hand our top-fails, and reef our courses: we
also reeved preventer braces for the top sail yards, and preventer
lashings to secure our boats: the main 20 d fore hatches were batt-ned down, and every precaution taken to keep the vessel sing and
dry. This in all parts to the Southward of the Line, is the longest
day: it would have been a matter of surprize for thee to have seen
the Sun before four o'clock in the morning; and I dare say that

there are numbers in London who will never be perfuaded that the Sun rifes before four o'clock in December.

1785. December.

On the 23d, being in 46 deg. South latitude, the fea had a very muddy, dirty appearance, we faw a feal, and a great quantity of various kinds of fifth playing about the ship.

Early in the morning of the 24th, we had a heavy florm of fnow and fleet: indeed fince the 21ft we had very little intermission from heavy gales of wind and squally weather. This forenoon our last goat died, being literally starved to death with cold, though we had taken every precaution in our power to keep her alive. We felt her loss very sensibly for some time, as she had given milk twice a day, which made our tea drink very agreeably. Latitude at noon 47 deg. 2 min.

On the former part of the 25th we had fresh breezes, and pretty clear weather; but at four in the afternoon a heavy gale of wind obliged us to hand our top-sails and reef the courses. This being Christmas Day, we celebrated it as well as our fituation could afford, and more particularly as it is accounted by sailors a greater festival than even the Sabbath-Day, though their observance of it is not consistent with this opinion, as they generally spend it in noisy mirth, and tumultuous jollity, occasioned by drinking repeated bumpers of grog to the health of their absent friends and sweethearts. Latitude 48 deg. 14 min. South.

From the 26th to the 31th, the weather was variable: fometimes we had moderate breezes, and cloudy; and again, heavy gales of wind with rain. This is the Summer feafon in this part of the world, the latitude we were in (viz. 50 deg. 30 min. South) being feaformers.

re fay that

miliar to pleafure ;

that fome

faction of

greflions;

and write

felf to the

Vorth lati-

close-reef

ie weather

npass to be

id fine, we

p, latitude

le of wind,

ourles: we

1 preventer

s were batel fnug and

the longest

o have feen

1786. January. nearly the fame climate as part of England; yet the weather here is more like March than Midfummer.

On the 1st January, 1786, we had great numbers of feals and penguins about us, and a great variety of birds, which plainly indicated that we were not far from land.

At three o'clock in the morning of the 2d, we faw land, the extremes of which bore from South-East by South to South by West, at about nine leagues distance. At ten o'clock we founded in seventy-eight fathom water, over a fine sandy bottom, intermixed with black specks: the extremes of the land at noon bore from South-East to South-West; the weather thick and hazy with rain. During the afternoon, we had light winds, inclining to calm. In the evening we founded, and had again seventy-eight fathom water, with much the same bottom as before.

At eight in the morning of the 3d, we faw the land bearing East by North; and at ten, the extremes of the land in fight bore from South-East to South-West by South, distant from shore nine or ten leagues: the water appeared very black and muddy. At eleven o'clock we saw a rock, bearing South-East, at about seven leagues distance, which had very much the appearance of a ship under fail, and indeed we at first took it for a vessel. We have since learnt, that this rock is called the Eddystone. Our latitude at noon was 51 deg. 2 min. South, and the longitude 58 deg. 48 min. West.

I mention the latitude more frequently, that thou mayest form an idea of our progress; and also, by that and the longitude, (which I will mention in future at every opportunity) thou mayest find with case the very spot of the globe that we are upon.

During

1786.

During the afternoon we had fresh breezes and cloudy weather, and, not willing to lose fight of the land, we stood in shore, and tacked occasionally. At eight o'clock in the evening, the Westermost land bore West South-West, and the Eddystone North-East. We had fresh breezes, with thick hazy weather; at times a thick fog.

In the forenoon of the 4th we faw two finall islands, bearing South by East and South by West, with high land behind them. At noon, the Westermost land in fight was about four leagues, and the Eastermost near eight leagues distance, latitude 51 deg. 10 min. South. During the afternoon we flood along fhore, as we judged Port Egmont (the harbour we intended to anchor in) not to be far off. About midnight, being within three miles of the Westermost land, Captain Portlock made fignal to stand off shore. I have before observed, that we had very long days; in fact, we had no night, and the weather being moderate, might justly warrant our standing near the land during the night time.

At two o'clock in the morning of the 5th, we wore and made At three Captain Portlock fent his whale-boat with Mr. Macleod, his First Mate, to found a-head, and look out for a harbour. Mr. Macleod left a copy of the various fignals he was to make on board the Queen, as a guide for us, our veffel being a-head of the King George.

At half past seven Mr. Macleod fired a musquet, as a fignal for danger, which occasioned us to thand off the land, and tack occafionally, the better to observe the motions of the boat. Towards nine o'clock, being pretty near the place where Mr. Macleod made the

rest form ongitude,

er here

als and

plainly

nd, the

outh by

ounded

, inter-

on bore

zy with

to calm.

fathom

ing Eaft ore from

nine or

It eleven

leagues

nder fail,

e learnt,

oon was West.

u mayelt

During

1736. January. the fignal for danger, our whale-boat was hoisted out, and fent a-head to found.

About half path nine Mr. Macleod hoisted a flag at the top of the high land, which was a fignal for a harbour: on this, both vessels stood in for the found, and Captain Portland fired a gun as a fignal for his boat to return.

Mr. Macleod informed us, that he had feen a finall reef of rocks which occasioned him to fire the musquet; and that the harbour afforded an excellent place for watering. At eleven o'clock both ships came to anchor in Port Egmont, in seventeen fathom water over a fandy bottom.

I have endeavoured to mention every circumstance, however trivial; and I hope so strict an attention to minutiæ will not only please thee, but in some measure atone for the defects that continually occur in the course of my narration. Thou mayest expect some account of this place, &c. in my next. Thine, &c.

W. B.

FALKLAND'S ISLANDS, 7th January.

## LETTER XI.

AVING handed the fails, and put every thing to rights, we moored with the fiream-anchor and tow-line; but the next day, (the 6th) finding the wind blow fresh, and a heavy swell we took

1786. January

teck the stream-anchor up, and moored with both bowers. The principal object we had in view, was to water the ships; for this we were situated very conveniently, as I have before observed. We had also found during our cruize, that the Queen was not sufficiently deep in the water; so that some hands were employed in fetching stones to put in the hold, by way of ballast. These employments were set about without delay, and both would have been compleated in three or four days at farthest, had we not been frequently interrupted by blowing squally weather: however, by the 14th, both these objects were entirely compleated, besides fresh stowing the hold. During this time all the people had been on shore to recreate themselves, land air being reckoned exceeding salutary and wholesome for sailors.

On the 14th, the people were employed in fetting up the rigging fore and aft, and other necessary business. On the 15th, an English floop came to anchor in the harbour, and her boat going on board the King George, we learnt that she belonged to a ship commanded by a Captain Hussey, called the United States, but British property, which lay in Hussey Harbour, States-Bay, Swan-Island, in company with a ship from America. The United States was the property of Mrs. Hayley, relict of the late George Hay'ey, Esq; and sister to the celebrated Mr. Wilkes.

These vessels had been at Falkland's Islands occasionally for more than a year, and had wintered in Hussey Harbour before-mentioned; so that they were perfectly acquainted with the tides, the currents, and in short every circumstance necessary for the safely navigating a ship in any of the various roads bays, and sounds, so numerous here.

During,

ights, we the next fwell, we took

nd fent

e top of

is, both

i gun as

of rocks

harbour

ock both

n water

however

not only

at conti-

ft expect

V. B.

1786. January, During the time our necessary business was carried on, both our Captains were employed in surveying the port, and various parts of the land. In one of these excursions, they fell in with a birth for the ships, greatly preserable to that we lay in, on the West side of the bay; and as they proposed staying here a few days longer, it was determined to take the vessels there: so early in the morning of the 16th we unmoored, and at eight o'clock made fail: at ten we came to anchor in seven fathom water. We soon found that our situation was changed for the best, being well sheltered from the wind, and no swell to incommode us. 'Tis most probable that this was near the place where Captain Macbride lay in the year 1766, when he wintered here, as we found on the adjacent shore the ruins of several houses, said to be built by him, but destroyed since by the Spaniards.

From the 16th to the 19th, the people of both ships were alternately on shore, to recreate themselves, land air (as I have already observed) being very falutary, and wholesome for people in our fituations: indeed this place affords little refreshment of any other kind, as I shall take notice by and bye.

Having learnt from Mr. Coffin, Mafter of the floop, that there was a good passage for us through the islands, and he kindly undertaking to lead the way as our pilot, our Captains determined to get to fea the first opportunity, as the feason was already too far advanced for us to expect a good passage round Cape Horn. Accordingly we weighed anchor, and made fail early in the morning of the 19th of January. At eight o'clock, the flag-staff on Keppel's Island (the same on which Mr. Macleod hoisted the signal the morning we made Port Egmont) bore East by South; Sandy Bay, South-

South-East by South, and the Westermost point of land, South-West, at about four leagues distance.

both our

parts of birth for

It fide of

er, it was

rning of

t ten we

that our from the

able that

the year

ent shore

deftroyed

ere alter-

e already

le in our

my other

hat thur**c** ie kindly

etermin<mark>ed</mark> ly too far

rn. Acmorning

on Kep-

lignal the


ndy Bay, -South 1786. January:

We came to anchor at half past eight in the evening, without any material occurrence, off the East end of Carcass Island, in twelve fathom water. In the morning of the 20th, we weighed and made fail, and came to anchor at noon in West-Point Harbour, in eight fathom water.

On the 21st, in the morning, we again made sail. Mr. Cossin cautioned us to be on our guard, in rounding West-Point, as the wind would pour upon us from the high land like a torrent. The morning was fine and clear, and the wind moderate; yet luckily, we did not despise his precaution, but had all hands ready to clue up the sails; and well it was that we had, for before we got well round the Point, the wind poured down upon us like a hurricane, and continued to blow with amazing impetuosity for near an hour, during which time we durst not shew a single yard of canvas; but as we got clear of the high land, the wind grew moderate. At one o'clock we saw the two ships before-mentioned, riding at anchor in Hussey Harbour; and at three o'clock we came to anchor in States Bay, Swan Island, off Elephant Point, in seventeen sathom water, and about a mile from the American vessels.

Before I conclude, let me give thee as good an account of these Islands as I am able, from what observations I have made during our stay here.

These Islands were first discovered by Sir Richard Hawkins, in 1594, but Captain Strong probably called them Falkland's Island, or more



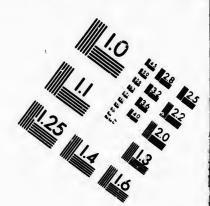
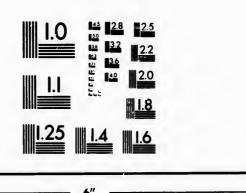



IMAGE EVALUATION TEST TARGET (MT-3)



Photographic Sciences Corporation

23 WEST MAIN STREET WEBSTER, N.Y. 14560 (716) 872-4503

STATE OF THE STATE



1785. January. more properly, Falkland's Islands, as there are a confiderable number of them. It should seem as if the English proposed settling a colony here, by Captain Macbride's staying here a whole season, and erecting several houses: these, however, were destroyed by the Spaniards, who disposlessed us of the place in 1770.

This affair made a great noise in London, and occasioned much clamour amongst the politicians at that time: but I shall say no more on this head, as thou art much better versed in the political history of this place than myself; only just observe, that we need not wonder at the Spaniards envying us the possession of these islands, as their situation commands the passage to the Spanish Settlements in the South Seas.

Port Egmont, (viz. that part of it where we last lay at anchor) is situated in 51 deg. 12 min. South latitude, and 59 deg. 54 min. West longitude, and is a most spacious harbour, perhaps large enough for all the ships belonging to Great Britain to ride at anchor.

How far these islands extend, I cannot pretend to say with any degree of certainty; but I imagine more than one degree in latitude, and two degrees in longitude.

The fituation of Port Egmont seems to be nearly centrical; so by that, and the former conjecture, thou mayest form a pretty good idea of their extent:

Though these islands are universally known by the name of Falkland's, yet many of them are called by different names, just, I presume, as the fancy of different cruisers have suggested: I just

men-

mention this circumstance to prevent thy surprise, on seeing such names as Swan Island, Keppel's Island, &c. &c.

1786. January.

One would naturally suppose from the situation, that the climate here is much the same as that of England: this, however, seems far from being the case. Though this is nearly the height of Summer here, yet the weather is frequently cold and winterly, the thermometer being never higher than 53 deg. The winds have generally been westerly, with frequent squalls and heavy rain.

The foil feems of a light, free nature, and well calculated for meadow or pasture land; indeed in many places it is no easy matter to tell what nature the soil is of, for the vegetation has grown, and rotted, and grown again, till great numbers of large hillocks are formed, from the tops of which grow large blades of grass; these naturally inclining to each other, form a kind of arch, and afford occasional retreats for seals, sea-lions, penguins, &c. &c. which abound here.

Near the ruins of the town are a number of finall pieces of ground, inclosed with turf, which, no doubt, were intended for gardens, as it might easily be perceived that they had been in a cultivated state. In one of them I found several forts of flowers, and some fine horse-reddish. 'Tis something remarkable, that there grows not a tree, or any thing like it, on these islands: our people, after much searching, sound some bruth-wood, but so finall, that it would scarcely serve to make brooms for the ship's use.

There are few or no infects to be met with here, though Mr. Hogan, Surgeon of the King George, who is a confiderable proficient in Natural History, took infinite pains to procure some.

E

1786. January. On the beaches are great numbers of geefe and ducks, but much smaller, and of a different species from our's: they are pretty tame, and easily run down. Our people were greatly clated on seeing them, imagining they should live luxuriously during our stay; but here they were grievously disappointed, for both geese and ducks eat exceedingly rank and fishy, owing, no doubt, to their constantly seeding on marine productions; so that they soon grew heartly tired of them as food, though the exercise of running them down was both agreeable and healthy.

Besides these, here are various other kinds of the seathered tribe, the principal of which are the Port Egmont her, (e) led the skuagull by Pennant) and the albatrofs. Pennant dutinguishes the species found here by the name of the wandering albatross, though at what time of the year they migrate I cannot fay: however, I am certain that this is the time of their incubation, as I saw several hundreds of them fetting on their nests, and great numbers of young scarcely fledged. The Port Egmont hen is a very ravenous bird, fomething like a hawk, only larger; they are very numerous here; indeed fo are many other kinds, though it is not in my power to particularize them. I shall, therefore, conclude this article with observing, that the only bird we caught here, which eat without any rank fifhy tafte, is called by failors a feaple: this bird is not web-footed, but has claws much like our fowls, and fubfifts chiefly on worms, &c. feldom or never going far from the feafide.

Our people frequently attempted to catch fish, but were always disappointed, so that we began to conclude these islands were not blessed with that capital part of the creation; but Captain Hussey making us a present of some sine mullet, convinced us of our mis-

take. It feems these are almost the only kind of fish found here, and they often caught them in large quantities. On many of the beaches are large beds of muscles and limputs, and various other marine productions, some of which serve as food for the penguins, geese, &c. &c. indeed there is no doubt but every one of them has its uses, as we are well assured, that the Almighty Creator of the Universe made nothing in vain.

1786. January.

I have endeavoured to take some notice of every thing that has come within my observation; and thou must attribute my not giving thee a better account of this place not only to want of opportunity, but to a much worse, viz. a want of ability.

Our business is all compleated, and every thing in readiness for us to put to sea, so that the first fair wind carries us from this place, in order to double Cape Horn, that place so much dreaded by many adventurers in the voyage of matrimony, and on which numbers of them sounder: however, it is to be hoped this will never be the fortune of thine, &c.

W. B.

FALKLAND'S ISLANDS, 22d January.

LETTER

44

1786. January.

#### LETTER XII.

ARLY in the morning of the 23d January we weighed anchor and made fail. At nine o'clock the North-West end of New Island bore South-West by South, distance five miles. Our latitude at noon was 51 deg. 35 min. South, and longitude 60 deg. 54 min. West. During the afternoon and evening, the weather was thick and hazy, with small drizzling rain.

At eight o'clock in the morning of the 24th, the West end of Falkland's Islands bore North-East, at ten leagues distance: our latitude at noon 52 deg. 3 min. South. We kept standing to the Southward, it being our intention to get well clear of Cape Horn, that in case of contrary winds, we might double it with safety.

From the 24th to the 26th, we had moderate hazy weather, with North-westerly winds: latitude on the 26th, 53 deg. 39 min. South. We here found the variation of the compass to be 25 deg. to the Eastward. At ten o'clock in the evening of the 26th, we saw Staten's Land, bearing South-East. During the night we had trequent squalls, attended with lightning,

At eight in the morning of the 27th, the extremes of Staten's Land bore from South a quarter West, to West half South, distance from the shore about five miles. Towards nine o'clock we saw a ripling a-head, which occasioned us to shorten fail, and bear up; but soon afterwards we sound it was occasioned by the current, on which we again hauled to the Southward and made fail.

The

L

The North-West side of Staten's Land is very mountainous, and appears extremely barren; but I am informed the East side is woody, and tolerably level. In the evening, the extremes of the land bore from West-North-West to North by West, at nine leagues distance. From the 28th to the 30th, we had heavy gales of wind, and frequent squalls; the wind veering from South by East to West.

1786. January.

The 31ft, and to the 4th of February, was more moderate. We now had made a good offing from Cape Horn, our latitude at noon on the 4th being 60 deg. 14 min. South, and our longitude 67 deg. 30 min. West. Our course now changed to North-West, our Captains wishing to get still further to the Westward, that if we should have Westerly winds, we might keep well clear of the Continent. Since our leaving Falkland's Llands, the weather has been very cold and severe, with frequent storms of rain and sleet; the thermometer generally at 44 deg. Indeed we are later in the season than could have been wished, yet this is the Summer season in this part of the world. During the greatest part of February, we had constant and severe gales of wind from the North and North-West, with very heavy cross seas, which retarded our progress exceedingly, our latitude on the 28th being 52 deg. 14 min. South, and our longitude 84 deg. 34 min. West.

I have often admired that emphatic description of persons in a storm, recorded in the 107th Psalm; but its beauty now strikes me so forcibly, in consequence of our late situation, that I cannot forbear transcribing it.

"They that go down to the fea in fhips, and occupy their business in great waters. These men see the works of the Lord, and his wonders in the deep. For at his word, the stormy wind

1786. Niaich. " wind arifeth, which lifteth up the waves thereof. They are carried up to the Heaven, and down again to the deep. Their

" foul melteth away because of the trouble. They reel to and

" fro, and stagger like a drunken man, and are at their wit's end."

I shall make no apology for troubling thee with this passage from Sacred Writ, not only because I know thou canst be serious upon occasion, but as it describes the seelings of people in distress at sea, better than a volume on the subject.

I forgot to mention, that on the 27th we found the gammoning of our bowsprit gone, on which we shortened fail, and got it secured with a new one.

The weather now grows more moderate, with fresh Westerly breezes, so that we proceed on our voyage a-pace. After I am a little recovered from the satigue of the late tempestuous weather, thou wilt again hear from thine, &c.

W. B.

tı

I

ak

co B fo

tl

AT SEA, 6th March.

## LETTER XIII.

OBSERVED to thee in the conclusion of my last, that the weather grew moderate, and tolerably fine, and every thing feemed now to promise a continuation of it. It being uncertain

how long it would be before we came to anchor, Captain Dixon, on the 7th of March, put the ship's company to an allowance of water, at two quarts a man per day, besides an allowance for peas three times per week. Latitude at noon, 44 deg. 13 min. South, longitude 83 deg. 25 min. West.

1786. April.

On the 23d, at noon, we were in 34 deg. 8 min. South latitude. Though the trade winds can feldom be depended on out of the Tropics, yet we were lucky enough to meet with a pretty regular trade in this latitude: this determined our Captains to steer for Los Majos, (an Island, or rather a group of Islands seen by the Spaniards, and laid down by them in 20 deg. North latitude, and 130 deg. West longitude) as they were likely to afford every kind of refreshment we wanted, and at the same time were very little out of our course.

At fix o'clock in the evening of the 25th, we faw a strange sail to the North-West, and at ten she passed us nearly within hail: we expected she would have spoke us, but this she declined. We could not see her distinctly enough to know what country she came from; but it is very probable she was a Spaniard going to Baldivia. We brought out two casks of cyder, which began to be served out the 3d of April, at an allowance of a pint a day per man. This was a most agreeable beverage, as the weather now grew intensely hot and sultry; the wind from East to North-East.

On the 5th, the armourer's forge was got upon deck, and fixed up. He immediately began to work, in making fundry things for the ship's use, and likewise toes for our future traffic. These toes are long slat pieces of iron, not much unlike a carpenter's plane-iron, only.



only narrower: they are held in great estimation by the Indians, and as such we expect them to be singularly useful in our future trade.

On the 6th, the carpenters were employed in making ports for guns, and fixtures for fwivels; and on the 10th we had two guns (four pounders) and eight fwivels fixed on the quarter-deck.

On the 20th, being in 1 deg. North latitude, and the weather extremely fultry, our allowance of water was increased to three quarts a man per day. The latter end of this month we caught a number of sharks: these are reckoned very coarse, rank food, and they certainly are so; but to us, who had been so long on salt provisions, they were a prize, and by making a mess which sailors call chouder, of them, they eat very palatably. The weather was very hot and sultry, with frequent light airs, sometimes inclining to calm.

From the 1st to the 3d of May, we saw numbers of turtle, which gave us reason to hope that we should fall in with a turtle island, especially as Captain Cook, in his last voyage, sell in with one not many degrees from us; but in this we were disappointed.

With all our endeavours, we only caught one; but Captain Portlock was more lucky, owing to his whale-boat being fixed on the ship's quarter; so that when they saw any turtle, his people could launch the boat, and be after them in a minute; by which means they caught from ten to sourteen per day, part of which was always sent on board us: so that though turtle was a kind of luxury, yet we began to be pretty well satiated with it: this respite from falt provisions must, however, have been of singular service to both ships companies.

Our observation at noon, on the 8th of May, gave 17 deg. 4 min. North latitude, and 129 deg. 57 min. West longitude: in this situation we looked for an Island called by the Spaniards Reco Partida, but in vain; however, we stood to the Northward under an easy sail, and kept a good look out, expecting soon to fall in with the group of islands already mentioned.

1786. May.

From the 11th to the 14th, we lay to every night, and when we made fail in the morning, spread at the distance of eight or ten miles, standing Westerly: it being probable that though the Spaniards might have been pretty correct in the latitude of these islands, yet they might easily be mistaken several degrees in their longitude: but our latitude on the 15th, at noon, being 20 deg. 9 min. North, and 140 deg. 1 min. West longitude, which is considerably to the Westward of any island laid down by the Spaniards, we concluded, and with reason, that there must be some gross mistake in their chart.

Hitherto the people in general on board the Queen had enjoyed a pretty good state of health, except Mr. Turner, our Second Mate, who was taken ill soon after we left St. Jago, and Captain Dixon, who latterly had been attacked by a complication of disorders; but now the scurvy began to make its appearance amongst us, many of the people being affected more or less, and one man entirely laid up with it. Though every anti-scorbutic on board was used with the greatest care and regularity, yet we found all would be ineffectual, without the affistance of fresh air, fresh water, provisions, vegetables, &c. on which it was determined to make Sandwich Islands as soon as possible.

1786. May.

Being already in our proper latitude, we kept standing to the Westward, with a fine leading breeze; and at seven o'clock in the morning of the 24th, we faw Owhyhee, the principal of the Sandwich Islands, bearing West, distance about fourteen leagues. At noon, the North-East point bore North, at three leagues distance. As it was well known that this island afforded every thing we wanted in abundance, the fight of it put every person on board in fresh spirits. After standing along the shore two days, with light winds, frequently inclining to calm, we came to anchor on the West side of the island, in Karakkakooa Bay, at one o'clock on the 26th, in eight fathom water, the West point of the Bay bearing West by North, and the South point, South half West, at about a mile distant from shore. In the afternoon we were surrounded by an innumerable quantity of canoes, and vast numbers of both sexes. in the water; many of these, no doubt, came to see us through curiofity, but numbers brought various commodities to fell, fuch as hogs, fweet potatoes, plaintains, bread, fruit, &c. thefe we purchased with toes, fish-hooks, nails, and other articles of trisling value: the people bought fifthing-lines, mats, and various other curiofities.

Early in the morning of the 27th, we began to prepare for watering, intending to dispatch that with all expedition; but Captain Dixon going on board the King George, was informed, to our very great disappointment, that the inhabitants were growing troublesome, and that they had already tabooed the watering place. This ceremony of tabooing is performed by their pricits, and is done by sticking a number of small wands, tipt with a tust of white hair, round any place they want to keep private, after which, no person presumes to approach the place, and I believe the punishment is death for an offence of this kind. We were

afraid at first, that this treatment might proceed from a remembrance of the losses they sustained after the melancholy death of Captain Cook, who was killed in this harbour; but that was not the case: the reason they gave for this proceeding was, that all their Chiefs being absent, engaged in war with a neighbouring island, they durst not, on any account, suffer strangers to come on shore.

1786. Maj

One of our principal objects being thus frustrated, our Captains are determined to leave this place as soon as possible; mean while, we keep purchasing hogs, sowls, vegetables, &c. in abundance; and I believe every person on board has already began to feel the good effects of fresh victuals, but scarcely any one more than thine, &c.

W. B.

Sandwich Islands, }

## LETTER XIV.

BEFORE I proceed with my narration, give me leave to observe to thee, that the Sandwich Islands were discovered by the late Captain Cooke, in his last Voyage to the Pacific Ocean. Owhyhee, the principal, is the first to the Southward and Eastward; the rest run in a direction nearly North-West. The names of the principals are, Mowee, Moretoy, Ranai, Whahoo, Attooi, and Oncehow. This will, I presume, be sufficient for thy information at present.

At

1786. June. At eight o'clock in the evening of the 27th, we weighed and made fail, tacking occasionally during the night, and the whole of the 28th, having light variable winds. The people were employed in killing hogs, and falting them for the ship's use. A number of canoes still kept following us with hogs, vegetables, &c.

At noon, on the 29th, Karakkakooa bore North-East by East, distance seven or eight leagues; and the high land of Mowee, (the Island we intended next to touch at) in sight. A strong breeze during the whole of the 30th, prevented our touching at Mowee. In the morning the Island of Ranai bore North North-West, at six leagues distance; and at noon a high bluff to the Westward bore North by West, distance one league. We kept standing for Whahoo with a good Easterly breeze.

At eight in the morning of the 31st, the North East end of Moretoy bore North North East, distance about fix leagues. At noon we saw Whahoo; the South East part bore West South West, and the North East part North West; latitude 21 deg. 14 min. North.

On the 1st of June, at one in the afternoon, we came to anchor in a bay on the South side of Whahoo, in eight and half fathom water, or er a sandy bottom; the extremes of the land bearing from East South East to West by South, distance from shore near two miles. We had presently a number of canoes along-side, but hogs and vegetables were much scarcer here than at Owhyhee.

Early in the morning of the 2d, our Captains went on shore, in order to find a watering place, and procure accommodations for the sick: they soon met with good water, but the access to it was

very

tl b

C

n

n

b

p

ti

tl

0

tl

C

1785. June.


very difficult, occasioned by a reef of rocks which run almost the length of the bay, at a confiderable diffance from the shore, and so high, that it was fearcely practicable, and by no means fafe for a loaded boat to venture over: this circumstance made us despair of filling our water at this island; but Captain Dixon taking notice that most of the people in the canoes had several gourds, or calabashes full of water, he directed us to purchase them, which we eafily did for nails, buttons, and fuch like trifles: indeed fo fond were they of this traffic, that every other object was totally abandoned, and the whole Island, at least that part which lay next us, were employed in bringing water: for a fmall, or a middling-fized catabash, containing perhaps two or three gallons, we gave a small nail; and for larger ones in proportion. Thus, in this very fingular, and I may venture to fay, unprecedented manner, were both fhips compleatly supplied with water, not only at a trivial expence, but also faving our boats, casks, and tackling, and preserving the people from wet, and the danger of catching cold. During the time we were taking in water, &c. our people were busied in settling up the rigging fore and aft, fcraping the ship's sides, and other necessary employments. The Surgeon took the fick people on thore on the 2d, expecting the land air would be of fervice to them; but the weather was very fultry, and the inhabitants crowded about them in fuch numbers, that they were obliged to come on board, fatigued instead of being refreshed by their jaunt.


One of our grand objects was now compleated, and our fick people in some measure recovered; but we wished, if possible, to procure a farther supply of hogs, vegetables, &c. and Whahoo affording but little of either, it was determined to make Attoui with all expedition, that island abounding with every thing we wished for.


1786. June. At feven in the morning of the 5th, we weighed anchor, and flood for Attoui, with moderate breezes and cloudy weather. At noon the South point of Whahoo bore East South East, distance fix leagues, latitude 21 deg. 15 min. North.

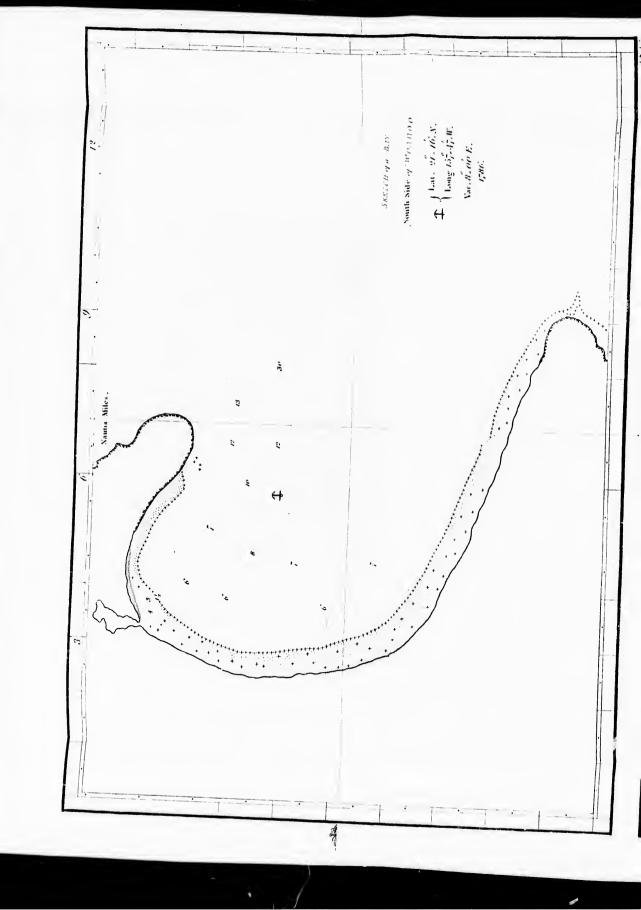
In the morning of the 6th, we faw Attoui; and at noon, the high point upon the South-East end bore West North West, at nine leagues distance, Whahoo still in fight.


. By three o'clock in the afternoon of the 7th, we were a-breast of Wymoa-Bay, Attoui, the place we proposed coming to anchor in; but the wind blowing pretty strong from the South East, and the bay quite open to that quarter, Captain Portlock declined coming to here, and proposed standing for Oneehow, which at four o'clock bore West North West, at about five leagues distance. During the night, we tacked occasionally; and at ten in the morning of the 8th, we came to anchor in Yam Bay, Oneehow, in feventeen fathom water, over a fandy bottom. The North point of the bay bore North North East, and the South point South by East, at one and half mile distance from shore. This Island produces great quantities of excellent yams, and the inhabitants brought us a plentiful fupply, which we purchased for nails, and fuch like trifles: indeed this place produces no great plenty of any thing belides, there being but few inhabitants here, compared with Attoui, Whahoo, &c. &c. Our fick were taken on shore here, and found great benefit from the land air, as they could walk about at their eafe, without being molested by the inhabitants. The principal Chief at this island is called Abbenooe; he feens a very active, intelligent person, and Captain Portlock making him some trifling prefents, was wholly attached to us; to that our fick were much better accommodated on his account. We got very few hogs













. I View in the Bay at Woodloo, Sandwich Hlands.

## NORTH-WEST COAST OF AMERICA.

hogs here, and these were chiefly brought from Attoui: however, as our people are pretty well recovered, and every necessary business on board the ships compleated, we shall lose no time in the prosecution of our voyage, but get to sea as soon as possible. Thou mayest depend on a farther continuation the earliest opportunity, from

W. B.

SANDWICH ISLANDS, 12th June.

## LETTER XV.

THOU mayest see by the place from which this is dated, that we at last are arrived at the busy scene of action, and perhaps thou wilt infer, at the summit of our hopes, wishes, and expectations; but have a little patience, my good friend, and thou wilt perceive, that "all is not gold that glitters."

I informed thee at the conclusion of my last, that we were getting ready for sea with all expedition, our attention being as invariably fixed on the American Coast, as the needle is to the North. Having procured as many hogs as our time would permit, together with an excellent stock of yams, we weighed anchor on the 13th of June, at ten in the forenoon, and made sail, standing to the North-West, with moderate breezes, and fine weather.

As it is probable we shall touch at Sandwich Islands, perhaps more than once during the course of our voyage, I shall defer giving thee any further account of them at present, as in that case I shall 1786. June.

55

shall be able to describe them more particularly than I now have it in my power to do.

No very material occurrence happened during the greatest part of our passage from the Islands to Cook's River: however, as thou art foud of particulars, though ever so trifling, I will endeavour to oblige thee in that respect.

On the 15th, being well clear of the land, we changed our course to North and North by East, and from that to the 22d, had moderate breezes, with fine weather.

From the 23d to the 28th, frequent strong breezes with rain; the wind veering from South West to North West, but more frequently since the trade winds left us, which they did about the latitude 26 deg. North.

From the 29th of June to the 1st of July, we had light variable winds, with thick fogs, and drizzling rain; latitude on the 30th of June 40 deg. 30 min. North, longitude 151 deg. 42 min. West

On the 2d of July, the water changing its colour, and a number of feals being feen playing about us (one of which was ftruck and got on board the King George) we founded with a line of 120 fathom, but got no bottom. On the 3d, we faw a piece of wood floating on the water, with a number of birds on it: we had frequent gales from the North West, with rain. On the 4th, being in 45 deg. 2 min. North latitude, and 152 deg. 14 min. West longitude, we found a strong current setting to the South West.

From the 5th to the 11th, we had variable winds from South East to South West, sometimes strong breezes, with soggy weather and and much rain. On the 10th, our observation at noon gave 49 deg. 51 min. North latitude; and 147 deg. 14 min. West longitude; July. the weather thick and hazy.

We frequently faw large quantities of fea-weed, called by failors fea-leeks, and a species of birds much resembling Cape pigeons. The 11th, in the evening, the moon was totally eclipfed, but the evening and night were fo very thick and foggy, that we could not obtain the least fight of it.

By the 13th, our stock of yams was nearly expended, an inconvenience which we felt very heavily, as they answered every purpose, both of potatoes and bread. We frequently passed pieces of wood and fea-weed, and faw various species of birds. Latitude at noon on the 13th, 54 deg. 55 min. North; longitude 147 deg. 18 min. West.

On the 15th, the colour of the water altering very much, the King George frequently founded with 90 to 120 fathom line, but found no bottom. Latitude at noon, 57 deg. 4 min. North; longitude 149 deg. 50 min. West.

On the 16th, we had a number of puffins, gulls, fea-parrots, and other birds about us; fea-leeks and pieces of wood continually paffing us: on this we founded at ten o'clock in the forenoon, with 120 fathom line, but got no bottom. Our observation at noon gave 58 deg. 14 min. North latitude, and our longitude was 151 deg. 13 min. West. At fix in the afternoon, we founded with 55 fathom line, over a bottom of black rock and fand, intermixed with a kind of black shells. At seven o'clock, being then flanding nearly North, we faw the land to our great jey, bearing North West by West, at about eight leagues distance,

1786. July and which we judged to be near Cook's River. During the evening, we had a number of whales playing about the ship. I forgot to observe before, that our original destination was first to King George's Sound: but as we were considerably later in the season than we once expected to be, our Captains judged it most prudent to make Cook's River first, and stand along the coast to the Southward, as the season advanced.

The wind being right against us, we plied to windward during the 17th and 18th, when we found the land seen on the evening of the 16th, to be a group of islands, called by Captain Cook the Barren Islands, and situated at the entrance of Cook's River.

At four in the afternoon of the 18th, we saw the Island St. Hermogenes, bearing from South South West to West, at three leagues distance. The whales near the land were so numerous, that their blowing resembled a large reef of rocks.

At eleven o'clock in the forenoon of the 19th, we made the entrance of Cook's River, leaving the Barren Isles to the Southward and Eastward. Both wind and tide being now in our favour, we kept standing along the Eastern shore, intending, if possible, to make Anchor Point before we let go our anchor; but at seven in the afternoon we were surprized with the report of a gun, which proceeded from a bay nearly a-breast of us, at about four miles distance. Captain Portlock immediately fired a gun, by way of answering this signal, and there being every appearance of a good harbour, he determined to stand in, and come to anchor, in order that we might know what nation had got the start of us.

Various were our conjectures on this head; fome thinking they might possibly be our own countrymen; others, that they were French,

French; and indeed this latter conjecture had a good deal of weight with us, as we had heard of two French ships sitting out for this coast, at the time we lest England. However, all our surmises were soon changed into certainty, for as we were standing into the bay with a light breeze, a boat came from the shore to the King George, and the people proved to be Russians.

1786. July.

At eight o'clock, being well into the bay, we came to anchor in thirty-five fathom water, Point Bede bearing East North East, at three miles distance; and Mount St. Augustine South West by West.

Soon after our anchor was gone, four or five canoes, with a fingle person in each, came along-side us. We were so elated with this promising appearance, that an assortment of our various articles of trade was immediately got to hand, and abundance of furs were already on board, in our imagination: but these pleasing ideas soon vanished, for we soon found that these people belonged to the Russians.

Though our expectations of finding inhabitants here were difappointed, yet as the place was found very convenient for procuring a fupply of wood and water, every necessary preparation was made for that purpose, and parties sent on shore in the morning of the 20th, to cut wood and fill water: in the mean time, our Captains went in the King George's whale-boat to the Russian Factory, in order to pick up what intelligence they could, respecting their business on this coast.

It from the Ruffiano had no fixed fettlement here, and, in short, no other than a mere temporary one, which they had made



made by hauling their boats on shore, and laying them on their beam-ends, with fkins drawn fore and aft, to shelter them from the inclemency of the weather. All that could be learnt from them was, that they came in a floop from Onalaska, and that the people we had feen in the canoes were Codiac Indians, which they had brought with them, the better to facilitate their traffic with the inhabitants of Cook's River, and the adjacent country; but notwithstanding this, they had frequently quarrelled and fought with the natives, and were at prefent on fuch bad terms with them, that they never went to fleep without their arms ready loaded by their fide. However, the accounts we got feldom agreed, and gave us but an indifferent idea of their proceedings, though this might arife, in a great measure, from our having but a very imperfect knowledge of the Russian language: thus much we were pretty certain of, that they had met with very few, if any tkins, though they had got nankeens, and Perfian filks to traffic with.

The watering place here is fo very convenient, that we compleated our water in one day, viz. the 21st: from that to the 26th, the people were employed in cutting wood, and recreating themfelves on shore.

On the 24th, our Captains went to furvey the bay, and landing on the South-East point they found a vein of coals, some of which were brought on board: the bay from this circumstance obtained the name of Coal Harbour.

Our people frequently tried to catch fifth with a hook and line, but to no purpose: however, Captain Portlock having a seine on board, it was frequently hauled with success, and large quantities of fine salmon caught, which were generally divided between the ships.

The

i:86.

July.

The country here is very mountainous: the hills floping down nearest the shore, are totally covered with pines, intermixed with birch, alder, and various other trees and shrubs, whilst the more distant mountains, whose lofty summits outreach the clouds, are totally covered with snow, and have the appearance of everlasting Winter. But I shall not at present attempt any surther description of a country, which as yet I am so little acquainted with: let it suffice for thee at present to know, that though this is the latter end of July, the weather is in general cold, damp, and disagreeable, with frequent showers of snow or sleet; and the surrounding prospect barren, dreary, and uncomfortable. So much at present for the promised land. Thine ever,

W. B.

Cook's River, }

## LETTER XVI.

AVING compleated our water, and got on board a fufficient quantity of wood for prefent use, we weighed anchor early in the morning of the 26th, and stood out for the main river, as our Captains knew we should find inhabitants farther to the Northward; and there was not the least doubt of meeting with sure wherever we could find people. The tide in the river is very rapid, running at least sour knots per hour; so that there was a necessity of coming to anchor every tide, unless affisted by a fresh savourable breeze; this, however, was looked upon by us as a matter of little consequence, as we expected such plenty of traffic up the river, that our frequent anchoring would be absolutely necessary; but in this we were disappointed.

During

1786. July. During the 26th and 27th, we kept standing up the river with variable winds, and moderate weather: no inhabitants came near us, nor any particular occurrence happened. At noon on the 27th, the Burning Mountain bore South-West by West. A considerable smoke issued from its summit, which is very losty, but we saw no firy cruption; nor did I find, on enquiry of Captain Dixon, that they ever saw any greater appearance of a volcano from this mountain, during their cruize up this river, their last Voyage, at which time it was discovered.

At three o'clock in the afternoon of the 28th, we came to anchor in eleven fathom water, over a fandy bottom, the adjacent coast to the Westward about three miles distance, tolerably level, and likely, in the opinion of our Captains, to produce Furs. In the evening, a fingle canoe, with one man in her, came along-fide us, but brought nothing, except a little dried falmon, which we bought for a few beads, with which he feemed perfectly fatisfied. 'Tis most probable this man came purposely to reconnoitre us, and learn our intentions; for when he understood that we came to trade peaceably, and was thewn various articles we had to traffic with, he was very well pleased, and gave us to understand that the people (pointing to the shore) would bring us plenty of skins by the next day's fun. Early in the morning of the 29th, we had feveral canoes along-fide us; fome fo fmall, that they hold only one or two men. and others with from ten to fourteen people in them: they brought us fkins of various forts, fuch as land and fea otters, bears, racoons, marmotts, &c. &c. for which they took toes and blue beads, but the toes are held in the greatest estimation, a middling fized toe fetching the best ofter skin they had got. During the greatest part of the day, we traded with pretty good fuccefs, the inhabitants behaving in a quiet, orderly manner, and



A View, of the FOLGING, COOK'S RIVER; when from Coal Harbour.

18 1 - " and moved that in the the Me of the section

 we kept up this friendly intercourse by every method in our power, being perfectly convinced, that a kind and mild treatment was the surest means of procuring what we wanted from these savages.

1786. July.

Towards evening, the wind blowing fresh, no canoes ventured to come near us; but the weather proving moderate on the 30th, a number of small canoes, and two large ones, came along-side, from whom we purchased every thing they had worth picking up.

By our observation to-day at noon, the place where we now lay is in 60 deg. 48 min. North latitude; and 152 deg. 11 min. West longitude. From this to the 3d of August, the weather was moderate and fine: cur friends kept bringing us skins of various kinds, but gave us to understand, that their own were all fold, and that they were obliged to trade with tribes in distant parts of the country, in order to supply us. They also brought us great plenty of excellent fresh salmon, which we bought very cheap, giving a single bead for a large fifh; indeed they were fo plentiful, that at any time if we refused to purchase, they would throw the fish on board, fooner than be at the pains to take them back. The falmon come into the river in innumerable shoals, at this scasion of the year, and are caught by the natives in wears, with the greatest ease; they are smoked and dried in their huts, and make a very confiderable part of their food during the Winter. What a fresh instance this of the goodness of Divine Providence towards his creatures! How bountifully he hath provided for these poor wretches, in this barren and inhospitable part of the world! Surely, after this no one can ask with the discontented Ifraclites, " Can God spread a table in the wilderness."

1786. Auguit. On the 4th of August, we had a strong breeze from the South South East, which prevented any canoes coming near us; but the weather, on the 5th, being pretty moderate, several canoes came along-side, but the people had very few skins, and they gave us to understand, that the country was pretty well drained. We were moored with both bowers, but this morning we took up the best, in order to be ready for sea, when Captain Portlock should make the signal.

In the morning of the 6th, we had strong breezes from the South South West, with rain, which continued till noon on the 7th, when the weather turned moderate. In the afternoon, Captain Portlock came on board us, and proposed weighing anchor at four o'clock the next morning. Accordingly, we weighed, and were making fail, when Captain Portlock fent his Third Mate on board us, with a meffage, intimating, that as the weather promifed very unfayourably, we had much better flay where we lay, than run the rifque of getting a bad fituation in a gale of wind; accordingly, we again let go our anchor, and foon found his fuggestion a good one. for in the evening there came on a very heavy gale of wind, which continued the greatest part of the night. We again moored ship, with the best bower; but in the morning of the 9th, the weather growing moderate, we hove it up again, in order to be ready for failing with the first fair wind. For several days past, but few canoes had been near us, and thefe brought us nothing but old tattered pieces, the remnants of dirty tkins which they had wore to defend themselves from the inclemency of the weather: indeed for fome time past, what good skins they brought were cut into strips, probably with a view to obtain better prices; but this practice we discountenanced as much as possible.

1786. August.

Before I proceed farther, let me endeavour to give thee some idea of the country near the place we now lay; and furely a profpect more dreary and uncomfortable can fcarcely be conceived, than that which presented itself to our view to the North West. The land, indeed, close by the sea-side, is tolerably level, affords a few pines, which, together with shrubs and underwoods, intermixed with long grafs, make the landscape not altogether disagreeable; but the adjacent mountains, whose rugged tops far outreach the clouds, absolutely beggar all description: covered with eternal fnow, except where the fierce North wind blows. from their craggy fummits, they entirely chill the blood of the beholder, and their prodigious extent and stupendous precipices, render them equally inaccessible to man or beast. I had forgot, that in my last I promised to attempt no more descriptions of the country at present, but the prospect just mentioned had something in it so awfully dreadful, that I could not avoid faying a few words respecting it, and I know thou wilt readily forgive any little inadvertencies of this fort, as my only wish is, to amuse and entertain--- I wish I could add, and instruct thee. Thou mayest expect a continuation very foon. Adieu. Thine, &c.

W. B.

Cook's River, }

LETTER

I

1786. August.

### LETTER XVII.

OBSERVED in my last, that we held ourselves in readiness to sail with the first sair wind; and at five o'clock in the morning of the 10th of August, we weighed and made sail with moderate breezes and sine weather. At eight o'clock, finding the tide set us strongly in for the land, and very near a long ridge of sand to the Southward, we let go an anchor in ten sathom water, over a stony bottom; an island to the Southward, at little more than a mile's distance. At five in the afternoon, we weighed and made sail, but the breeze not enabling us to stem the tide, at nine we were obliged to come to an anchor in twelve sathom water, over a rocky bottom; the North-West end of the small island to the Southward, bearing West North West; distance off shore to the Northward sive miles; the weather moderate and sine.

At five in the morning of the 11th, we weighed anchor, and kept standing down the river. At eight o'clock we perceived two Russian boats, with eighteen men in each, steering for the island to the Southward. They, no doubt, were the same people we saw in coming up the river. It seems to be their plan to subjugate the poor Indians, and afterwards to exact what skins they can, by way of tribute; but the people are dispersed in so many different parts, that this scheme can surely never answer their purpose. At eleven o'clock we came to in nineteen fathom water, Anchor Point bearing South by East, distance from shore four miles. Our observation at noon gave 60 deg. 9 min. North latitude.

tude. Having but light breezes, we were obliged to wait for the tide in standing down the river.

1786. August.

At noon on the 12th, Cape Bede bore East South East, and Coal Harbour East by South. At two o'clock we came to in thirty-nine fathom water, the Barren Islands bearing South South East; the Burning Mountain West North West; Mount St. Augustine South West; and Coal Harbour East. Our observation gave 59 deg. 28 min. North latitude, and 151 deg. West longitude. The weather was moderate and fine, and we had great reason to hope that the next tide, with a tolerable breeze, would carry us clear of the river.

In regard to the extent of this river, I cannot speak with any degree of certainty; but we know that it reaches considerably farther to the Northward than where we lay at anchor. With respect to its breadth, it is seldom more than twenty miles over.

The inhabitants feem not to have fixed on any particular spot for their residence, but are scattered about here and there, as best suits their convenience or inclination. 'Tis most probable they are divided into clans or tribes, as in every large canoe we saw, there was at least one person of superior authority to the rest, who not only directed their traffic, but kept them in a proper degree of subordination. In their manners they seem harmless and inostensive; but this might probably be occasioned by the different treatment they met with from us, to what the Russians had used them to. The weapons we saw are bows and arrows, and spears; these are very useful in hunting, as well as sighting; the sless of the various beasts they kill serving them for food, as their skins do for cloath-

1786. August. cloathing. One would reasonably suppose, that the skins of large beasts, as bears, wolves, &c. would be held in the greatest estimation as cloaths by these people: this, however, is not the case, the greater part wearing cloaks made of marmot-skins, very neatly sewed together, one cloak containing perhaps more than one hundred skins: it is most likely that their women's time is principally taken up in employments like these. Besides the sea-otter, here are bears, wolves, foxes, racoons, marmots, or field mice, musquash, ermine, &c. &c. but the marmot and fox seem to be in the greatest plenty. The trade these people are fondest of for their skins, is toes, and light blue beads, scarcely any other fort (though we had a very great variety) being taken the least notice of.

In their persons, these people are of a middle size, and well proportioned; their features appear regular, but their faces are fo bedaubed with dirt and filth, that it is impossible to say what fort of complexion they have. That person seems to be reckoned the greatest beau amongst them, whose face is one entire piece of smut and grease, and his hair well daubed with the same composition. Their note and ears are ornamented with beads, or teeth, if they cannot procure any thing else: they have likewise a long slit cut in the under lip, parallel with the mouth, which is ornamented much in the same manner with the nose and ears; but this I could obferve was always in proportion to the person's wealth. We saw only one woman, and the people with her behaved with great civility, and attended her with great respect: her face, contrary to the general custom, was tolerably clean, and her complexion and features far from difagreeable: indeed I have often feen much worse-looking women in England. Their small canoes are so constructed, as to hold but one, or at most two persons; and both these and the large ones are covered with skins. It possibly may

be in my power, before the conclusion of our Voyage, to give thee a farther account of these people; if so, thou mayest depend on it: in the mean time, let me proceed with our transactions.

1786. August.

I have observed, that the afternoon of the 12th was fine, and the weather continuing favourable, we weighed anchor at four o'clock in the morning of the 13th of August, having a fine leading breeze and clear weather. We stood down the river to the East North East, leaving the Barren Islands to the Southward.

Before noon we were clear of Cook's River, and our destination being for Prince William's Sound, we stood to the North East, at about two leagues distance from the shore. At noon, the Northermost part of the Continent bore North East by North and Sugar Loaf Island (one of the Barren Islands) South West. Towards the evening our breeze died away, and during the night, we had light bassling winds.

During the former part of the 14th, we kept standing along the shore, latitude at noon 59 deg. 6 min. North. In the afternoon, the weather grew cloudy and hazy. At four o'clock we tacked, and stood to the North West, but being uncertain how we were situated in regard to the passage into Prince William's Sound, at eight we again tacked, and stood off shore till twelve o'clock.

On the 15th we had light airs, with hazy weather. We had lost fight of the land, but at two o'clock we again saw it, bearing from North North West to West North West. On sounding we found bottom with 103 fathom line, mud and clay.

#### A VOYAGE TO THE

4786. Auguit.

Light airs and hazy on the 16th. We still kept standing along the fliore, at about two leagues diffance; the land bearing from West South West to North. On the 17th, we still had light baffling winds, and cloudy weather. Having had no meridian altitude fince the 14th, we could not be exactly certain as to our tituation, but concluded the land which we now faw to the North East to be Montague Island. It being nearly calm, and our foundings greatly leffened, we came to anchor at three o'clock, in fortythree fathom water, over a fandy bottom; distance from shore about three miles. I should observe, that for some days past our foundings had varied from one hundred and twenty to twentyeight fathom water, generally over a muddy bottom. An island to the Northward bore from North East by East to North North East. Another point of land due North, at fix miles distance. Whilst we lay at anchor, many of our people got out their fishing-lines, thinking we lay on a cod-bank; they caught some sculpins, and a few halibut, but were disappointed in their expectations of catching cod.

The weather continued thick and foggy, but at fix o'clock in the afternoon of the 18th, a breeze springing up from the South West by West, we weighed anchor, and stood in for the shore. At ten o'clock, we sounded with forty-five fathom line, over a bottom of sand mixed with shells; at twelve, we had no bottom with eighty sathom line.

The early part of the morning of the 19th was so foggy, that we lost sight of land, but at eight o'clock we saw land bearing North East by North. We kept plying to windward, in order to make, if possible, the South West passage into Prince William's Sound, which, at four in the afternoon, bore North East by North; the

Eastermost point of land in fight East by North; Foot Island, from North by East, to West North West; Leg Island, West, to North West by North; the Continent South West. The wind blew fresh from the North East, and a heavy swell setting to the Westward, we gained little or nothing. At eight o'clock in the evening, the South West Point of Montague Island bore East North East, at four miles distance. The wind being variable during the night, we tacked occasionally. At ten o'clock we had soundings in forty fathom water, over a fandy bottom.

1786. August.

At eight in the morning of the 20th, the land in fight bore from North North East to North half West; we had no bottom with a line of fifty fathom. Still we kept plying to windward, but with no better success than on the preceding days, owing to fresh North Easterly winds, and a current setting to the Westward.

The former part of the 21st was hazy, with rain. At four in the afternoon, we had great hopes of making a bay near the wishedfor entrance, being in seventeen fathom water, and within a mile
and half of the land; but we found a strong current set us bodily
to leeward, in addition to the swell from the Eastward. In the
evening, and during the night, we shad strong North Easterly
breezes, with much rain; and the former part of the 22d was thick
and rainy, but the wind more moderate. We had a tolerable
observation at noon, which gave 59 deg. 15 min. North latitude,
being the only one we could get for ten days past.

During the afternoon, and the whole of the 23d, the weather was thick and hazy, with fresh variable breezes, though chiefly from the North East, and no land in fight.

1786. Auguit. At four o'clock in the morning of the 24th, the wind vecred to the South East, on which we stood right in for the land, which we saw at three in the afternoon, bearing from North by East to West by North, at ten miles distance. We had soundings in seventy fathom water, over a muddy bottom. At eight in the evening, the wind changed to the North East again, and we stood off the land during the night, it being very uncertain how the currents set. I shall resume the subject very shortly. Thine, &c.

OFF MONTAGUE ISLAND, 27th August.

W. B.

# LETTER XVIII.

DURING the 25th and 26th of August, we had light winds, and hazy weather. At seven in the evening of the 26th, the wind shifted to the Southward, and we were in great hopes of getting in with the land next day. Towards ten o'clock it came on to blow very fresh, so that we hove to till three in the morning of the 27th, when we made sail, and stood to the Northward. At noon we saw the land, bearing due North. Our observation gave 59 deg. North latitude, being the only good one we had been able to make for the past fortnight. Longitude 145 deg. 44 min. West. Finding ourselves much too far to the Eastward, to have any hopes of getting into Prince William's Sound by the South West passage, our Captains determined to try for the entrance by Cape Hinchinbrooke, having a favourable breeze and moderate weather.

I should



o 'e

of y s, ie



 $H \not = X \not \in X^*.$ 

 $\mathcal{SHFFH}$ 





Nation Entrat

Nil Bot History



3311411

Staten Land, when the Body of the Illand is distable

8111811

A STATE OF THE STA

Montague Itland

N hack distolar!

Below Same Landons Augus de la la la



Body of the Hland is dis 13 largues .



Montague Bland



Na pao E dichabout à la

1786. September. Having been at fea a month, when we expected only a cruize of two or three days, thou mayeft imagine we were greatly elated with the prospect of speedily coming to anchor, and beginning to traffic; but all our expectations on this head soon vanished, for on standing in for the shore till sour o'clock, and at less than three miles distance, we could not see any appearance of the sound mentioned by Captain Cook. The coast, indeed, formed a kind of bay, but assorbed no place, in this situation, where a vessel could anchor, with any degree of safety. We sounded with a line of 110 sathom, but sound no bottom, neither was the colour of the water in the least changed; so that there is reason to expect deep water quite close to the shore.

Being disappointed in our expectations of falling in with Cross Sount, it was judged a needless waste of time to look for it in any other situation, especially as Captain Cook never came to anchor there, but only saw it at a considerable distance; and we knew by experience, how deceitful the appearances of land are on this coast, occasioned by a constant haze, which perpetually changes its position, and renders it next to impossible to ascertain land at a dissance, with any degree of certainty.

The Bay of Islands was the next eligible harbour for us to make; this lay about thirty miles to the Southward and Eastward. A favourable breeze springing up towards the evening, we stood under an easy fail during the night, with every prospect of making this harbour soon; but in the morning of the 10th, a very heavy gale of wind came on from the Southward, which continued till evening, when we had a slat calm for a few hours.

At

At heavi miffle and to profound (the noon deter being

Λc from 14th, fourt 60 de 6 mi exped but c Cape fhalle anch We I place to b Sout Capo the ! with

land

El GLG

At two o'clock in the morning of the 11th, the gale came on heavier than before, with much rain, and continued without inter- September. mission till the 13th, at noon, when the weather grew moderate, and tolerably clear. During the gale, we had wore occasionally, to prevent our getting on a lee-shore, and when it subsided, we found ourselves more than ten leagues from Cape Edgecombe, (the nearest point of land to the Bay of Islands) our observation at noon giving 56 deg. 50 min. North latitude. However, it was determined to make this harbour if possible, our fails and rigging being pretty much damaged during the ftorm.

Accordingly, we steered East North East, with a moderate breeze from the Southward; and at ax o'clock in the morning of the 14th, we faw land, bearing from East by North to North West, at fourteen miles distance. At noon, Cape Edgecombe bore South 60 deg. East, at ten miles distance. Our observation gave 57 deg. 6 min. North latitude. We kept steering to the Westward, in expectation of finding the Bay of Islands till five in the afternoon, but could not fall in with any fuch place to the Westward of the Cape. That part of the coast which we examined forms a kind of shallow bay, but affords not the least shelter for any vessel to lay at anchor, neither could we perceive the least fign of inhabitants. We had indeed heard, that the Spaniards anchored very near this place, in 1775, but this account we were afraid was not abilittely to be depended on. At fix o'clock we hauled our wind to the Southward, intending to examine the South East fide of the Cape; but at midnight a very heavy gale of wind fprung up from the South East, which continued during the whole of the 13th, with heavy and continued rain; this made us glad to keep off the land as much as possible, so that in the forenoon of the 16th, we were more than twenty leagues to the Southward of Cape Edgecomba

1786. September. combe. The wind grew more moderate, but variable, and frequently fqually, with rain. The weather was thick, and fo hazy, that we could not fee a mile a-head. The feafon flipping away very fast, all hopes of making the Bay of Islands were given up, and it was determined to steer for King George's Sound, keeping in, however, with the coast, that no opportunity of accidentally meeting with a harbour might be lost.

The weather on the 17th grew moderate, and a fine Westerly breeze came on early in the morning: our latitude at noon was 55 deg. 15 min. North; and our longitude 136 deg. 14 min. West. We still had a fine North Westerly breeze, and at one o'clock on the 18th, being then steering due East, we saw land right a-head, on which we flood directly for it. Our latitude at noon was 53 deg. 46 min. North, and our longitude 134 deg. 22 min. West. At fix o'clock we were well in with the land; but finding no harbour, nor the least fign of any inhabitants, we bore up, and flood to the Southward. The land we faw was high, and bore North 65 deg. East, at four miles distance. The evening was fine, clear, and ferene. We faw a species of bird quite different from any we had hitherto feen: his make was long and flender, yet his flight was very heavy. The tips of his wings and tail were white, and his wings were finely variegated. He was nearly the fize of a fmall gull. We likewise faw wild-geese of various species, in great numbers.

The fresh Northerly breeze continued during the 19th; the land in sight at six in the morning bore from North West to North East; distance off shore about nine leagues. Our observation at noon gave 51 deg. 56 min. North; and our longitude 133 deg. West,

The

kept leagu Nort the a it is the It

T

D١ Soun o'clo difta a ro joine bore form very and : able impo judg it ab hoif poin ing, mor abou

> T may

over

The weather during the 20th and 21st was moderate, and we 1786. September. kept standing to the Eastward; the coast in fight at eight or nine leagues distance. On the 21st, at noon, being in 50 deg. 40 min. North latitude, we faw an ifland, bearing North 53 deg. East. In the afternoon we had a large flark along-fide. I mention this as it is a fifli rarely feen in fuch Northerly latitudes. At fix o'clock the Island, or rather Islands we had feen at noon, bore from North 22 deg. East to North 43 deg. East, at three leagues distance.

During the 22d we stood to the Eastward, for King George's Sound, with a fresh breeze from the North West. o'clock Woody Point bore North West by West, at two miles distance. At some distance to the Westward of the Point is a rock, which obtained the name of Split-Rock, and appears joined by a low reef to the coast. The Eastermost point of land bore North North East, and from that to Woody Point, the coast forms a kind of bay, covered with pines, fome of which have a very beautiful appearance, the land next the fea being pretty low, and tolerably level. The day being thick and hazy, we were not able to get any observation to determine our latitude, and it being impossible for us to make the found by day-light, Captain Dixon judged it most prudent to stand off the shore during the night, as it abounds with rocks and breakers. Captain Portlock, however, hoisted out his boat, and sent his Third Mate round the Eastermost point of land, to look for an anchoring birth, but he not fucceed. ing, we hauled to the South West, and stood off shore till the morning of the 23d. At fun-fet, the nearest point of land was about fix miles distant. We founded in forty-five fathom water, over a hard rocky bottom.

This harbour being our dernier resource for this season, thou mayest imagine we are extremely anxious to make it: what suc1786. September.

cefs we may meet with, will be the fubject of my next. Adieu. Thine ever,

W. B.

Off King George's Sound. 24th September.

## LETTER XIX.

T the conclusion of my last, we were flattered with hopes of speedily making our long withed for port: these hopes, I am sincerely forry to tell thee, are now all over, for this year at least: however, anticipation apart---let me proceed to give thee a regular account of our ill fortune.

I observed before, that we were within fix miles of the land in the evening of the 22d, and that we hauled to the Southward during the night. At fix in the morning of the 23d, we made fail, and stood nearly North East, with a fresh breeze from the North West. At eight o'clock Split-Rock bore North 40 deg. West, at fix leagues distance. Our observation at noon gave 49 deg. 50 min. North latitude, and our longitude was 127 deg. 52 min. West; so that we were near twenty miles to the Northward, and fifty miles to the Westward of our harbour. The Bluss Head to the Westward bore North 69 deg. West, and the Eastermost land South 60 deg. Dast, at fix miles distance. During the afternoon, the breeze grew lighter, and towards five o'clock it was nearly calm, so that it was impossible to make the found, on which

which
at no
the h
bore
eight
botte
fome

In ing I by E quen Our The at fo diffar fathe Nort of th

with more frequence there were the control of the c

toun

which we hauled our wind to the Southward. Our observation, 1786. at noon had, however, enabled us to determine the entrance into the harbour to a certainty. At fix o'clock, the point of the found bore North 60 deg. East; distance fixteen or seventeen miles. At eight we founded with a line of fifty-feven fathom, over a muddy bottom. During the night, we had light, variable winds, and fometimes fqually, with rain.

In the morning of the 24th, we again stood for the land, steering North East by East, with a moderate breeze from South East by East, but we soon had light, baffling, variable winds, and frequently calm; fo that we could not possibly make the harbour. Our observation at noon gave 49 deg. 28 min. North latitude. The point of land at the entrance of the found bore North East, at four leagues distance, and Point Breakers East 6 deg. South; distance fix miles. At two o'clock we founded, with a line of 65 fathom, over a rocky bottom. At four o'clock the harbour bore North 55 deg. East; distance four leagues; and at fix, the extremes of the land bore from East o deg. South to North, 25 deg. West. Nootka Point, North East by North; distance ten miles. We had foundings with a line of fifty-five fathoms, over a muddy bottom.

During the forenoon of the 25th, we had light variable airs, with frequent thowers of rain. At noon, though we were not more than ten miles distant from the entrance into the found, yet frequent calms, with light baffling winds in every direction, together with a heavy rolling fwell fetting in right on the land, rendered it impracticable for us to fland in for the shore; so that at five o'clock we wore, and stood to the Southward. At fix o'clock the extremes of the land bore from East by South to West North West, distant about eight miles. In the evening, the wind blew freth 1736. September.

fresh at South East; and by ten at night, increased to a violent gale, attended with very heavy rain

About three in the morning of the 26th, a most tempessuous storm of thunder and lightning came on, the rain still continuing. The claps of thunder were astonishingly loud, and the lightning so very fierce, that it blinded the people on deck for a considerable time, and every stash left a strong sulphurous stench behind.

I was upon deck during the greatest part of the storm; and I must own to thee, that the awful and tremendous appearance of the elements (if I may be allowed the expression) affected me greatly. How often have I thought, that nothing in nature could equal the thunder storm so beautifully described by Thomson, in his Seasons: but here, every awful situation in Thomson's picture was brought on the canvass in the most conspicuous point of view, and the majesty of the whole still heightened by the roaring of the wind, the raging of the sea, and a more than common darkness, which overspread the surrounding atmosphere.

Towards fix in the morning the ftorm abated, and we again had light baffling winds, and a very heavy cross sea, which prevented us from standing in for the shore, especially as the morning was thick and hazy. At ten o'clock we saw the land, bearing from North West to East, about nine miles distant; but frequent calms, and a heavy swell setting right in shore, made us glad to keep from the land as much as possible, and more especially, as from the point of the harbour, and at least two miles from shore, there runs a reef of breakers, for two miles to the Northward. During the afternoon and night, we had light variable winds, with rain.

Αt

A

fron but

with

the

was

pret

ware

the

land

and

o'cle

twel

airs.

A

for t

fwel pofl

Sou

deg.

beir

to t

and

imn

to f

mit

leag

with of At four in the morning of the 27th, a fresh breeze springing up from South South West, we made sail, and stood for the harbour; but by ten o'clock the breeze died away, and we had bassling winds, with a heavy swell from the Southward, which set us directly on the breakers just mentioned; so that our situation, for some time, was rather alarming. However, soon after eleven o'clock, we were pretty clear of the danger. The King George was to the Southward of us, so that Captain Portlock was under no great degree of apprehension on his own account. At noon, the West point of the harbour bore North 60 deg. East; and the extremes of the land, from West North West to East by South. The afternoon and evening were squally, with heavy storms of hail. At six o'clock, the entrance into Nootka Sound bore North, 55 deg. East; twelve miles distant. During the night, we had light variable airs.

1786. eptember.

At half past five in the morning of the 28th, we again bore up for the found, but unfortunately had the fame light airs, and heavy fwell to encounter, as on the preceding day; fo that finding it impossible to make the harbour, at eleven o'clock we hauled to the Southward. At noon, the point of the harbour bore North, 65 deg. East, seven miles distant. The wind, during the afternoon, being still light and variable, with a heavy swell, we kept standing to the Southward. At feven o'clock, Captain Portlock spoke us, and informed us, that he intended to quit the coast, and stand immediately for Sandwich Islands, directing us at the same time to steer South South West, or South by West, if the Wind permitted. The harbour at that time bore East North East, seven leagues distant. During the night we had light variable winds, with frequent showers of hail and rain; but at five in the morning of the 29th, a fresh breeze sprung up from the Westward, which enabled 1786. September. chabled us to shape our course agreeably to Captain Portlock's direction, though I must own we left the coast reluctantly, and the more so, as the present wind was what we wanted to carry us into the sound. Indeed it should be remembered, that the wind for some days past had been as savourable as we could wish, when at a distance from the shore, but always grew light and variable, as we drew near the land; and there is every reason to imagine this would have been the case at present: so that on the whole, we probably may have cause to rejoice at this unexpected determination. At noon, the harbour bore North 40 deg. East, distant about twelve leagues; our latitude was 49 deg. 15 min. North; and the longitude 127 deg. 35 min. West. Before night we had entirely lost sight of the coast. Thus ended all our hopes of making King George's Sound this season.

If we take a retrospect view of occurrences since our leaving Cook's River, we seem to have been peculiarly unsuccessful in all our attempts to gain a second harbour on this inhospitable coast. Twice indeed, (viz. at Cross Sound, and the Bay of Islands) our miscarriage was owing, in a great measure, to misinformation; and that we did not make either Prince William's, or Nootka Sound, may justly be attributed to unsavourable winds, and bad weather, things which must ever bassle the strongest efforts of human wisdom; and, though we were unacquainted with Captain Portlock's motives for leaving the coast, yet he no doubt was convinced, that every attempt had been made that prudence could suggest, consistent with the safety of the vessels, or the lives of the people.

Thus ends our first trading campaign, and though not absolutely unsuccessful, yet it affords a most useful lesson for many situations

in l on t &c. ruft at o

> Ат 2d С

thor Egy hop good

tho not that abo mar fill t

nea

in life, and would furnish me with an ample field for haranguing on the uncertainty and unstability of all worldly expectations, &c. &c. but thou wilt 'uspect me of an attempt to palm a pack of rusty thread-bare moral sentences on thee; so that I shall conclude at once. Thine ever,

1786. September.

W. B.

AT SEA, 2d October.

## LETTER XX.

HAVING pretty well reconciled ourselves to the unavoidable disappointments we met with on the American Coast, our thoughts, like the Israelites of old, were fixed on the slessh-pots of Egypt; or, to drop the metaphor, we comforted ourselves with the hope of many a delicious regale among the hogs, yams, and other good chear of Sandwich Islands.

Perhaps from what I said in my last, respecting our bad success, thou wilt conclude we lest the coast without any thing worth notice. To set thee right in that particular, I shall just observe, that we collected in Cook's River near sixty prime otter-skins; about the same quantity of an inferior kind; about twenty sine marmot cloaks, together with racoons, foxes, &c. &c. sufficient to sill three puncheons; so that our purchases, if not very great, were far from despicable. Captain Portlock's success was, I believe, nearly similar to our's.

We

1786. October. We left King George's Sound, as I have already observed, on the 29th of September, with a fine Westerly breeze; but it shifted to the Eastward on the 30th, with moderate weather.

On the 31st, the wind again blew from the Westward, the weather was clear and fine. On the 4th of October, we had close foggy weather, with frequent squalls. On the 7th, at noon, our latitude was 43 deg. 8 min. and our longitude 131 deg. 59 min. West: we had variable winds, the weather still foggy. During the night the wind blew a strong gale from the Westward; but towards the morning of the 8th, it grew moderate.

About eight o'clock in the evening of the 11th, there was a kind of fiery meteor feen playing about the ship. As failors have tolerable share of superstition, an appearance of this kind is much dreaded by them, and is universally known by the appellation of Davy Jones. Davy's power is very great, but he is supposed to preside more immediately over the winds and waves, though he seldom or ever appears for any good purpose; and this I presume makes the honest tars assaid of his Worship.

'Tis fomewhat strange, that a set of men, who despise real dangers, which might appall the floutest heart, should be terrified with ideal fears of their own creating, and those raised by an objeΩ fit only for a bug-bear to children.

During the night we had a strong gale of wind from the Southward, with heavy rain. A circumstance of this fort happening so soon after the appearance of Davy Jones, serves greatly to strengthen the superstitious opinion which sailors already entertain of him.

In o'clo

and o

accep could ging noth wind

Southad ated peop

0

Fi gene Our 148

O whice tude direct place In the morning of the 12th, the weather moderated; and at ten o'clock the wind shifted to the Northward, blowing a fine fresh breeze.

1786. October.

At noon on the 13th, our latitude was 37 deg. 2 min. North; and our longitude, being the mean of feveral fets of lunar observations, 134 deg. 47 min. West. In this situation we perceived a current setting pretty strong to the Eastward.

On the 14th, we caught three large sharks, which were very acceptable, on account of the oil they afforded us, and which we could use, not only for the binnacle, but to pay our masts, rigging, &c. our oil running short. From the 14th to the 24th, nothing occurred worth notice. During this time we had variable winds, and pretty moderate weather.

On the 25th, our latitude was 33 deg. North; and the longitude 143 deg. 36 min. West. We had a moderate breeze from South South East, with frequent showers of rain. This afternoon we had a species of birds about the ship, which I take to be the striated sand-piper of Pennant, two of which were so tame, that our people had nearly caught them.

From this to the 31st, we had little variety. The weather in general was tolerably fine, though sometimes squally, with rain. Our observation at noon gave 29 deg. 5 min. North latitude; and 148 deg. West longitude.

On the 1st of November, we looked out for St. Maria Le Gorta, which is laid down in Gook's Chart, in 27 deg. 50 min. North latitude; and 149 deg. West longitude; and the same afternoon, sailed directly over it. Indeed we scarcely expected to meet with any such place, as it is copied by Mr. Roberts into the above Chart, from the

1786. November.

fame authority which we had already found to be erroneous, respecting Los Majos, and Roco Partida.

On the 5th of November, at noon, we were in 24 deg. 32 min. North latitude; and the wind blowing from the Eastward for some days past, gave us some hopes of a steady trade; but in this we were disappointed, for in the afternoon the wind hauled to the Southward, and we had a very material alteration in the weather, which was continually squally, with rain. This time of the year seems to be the stormy season near the Sandwich Islands; for though we had often strong gales of wind, yet they were never steady or lasting, but came on us suddenly, attended with impetuous torrents of rain.

The weather on the 8th and 9th, was extremely fultry, with lightning almost in every direction, particularly in the evening of the 9th. About four o'clock in the morning of the 10th, we had a violent gust of wind, which lasted about half an hour, attended with exceeding heavy rain, which greatly contributed to render the atmosphere cool and pleasant.

The scarcity of birds for many days past, was rather remarkable; and more particlarly so, as the Tropic birds are peculiar to the latitude we were in: indeed on the 9th, we saw one solitary man of war bird, and the same day caught two dolphins, with hook and line, which were the only sish we had been able to lay hold of since our leaving the Continent. Our latitude at noon was 22 deg. 54 min. North; and the longitude 154 deg. 14 min West.

In the forenoon of the 11th, the wind veered to the Northward, and the weather grew moderate and fine.

Or in hi land; lec. c tude; 4 mir clear

about South this e South were

On and fi first i

or and a min. specie &c. shark latitut past we between matter

the 1

On the 12th, we caught a shark, with a fowl, and part of a turtle 1786. in his belly: this plainly indicated that we were not far from November. land; and indeed we knew that the Island of Atoui was under our lee, our observation at noon giving 21 deg. 30 min. North latitude; and the mean of feveral fets of lunar observations, 152 deg. 4 min. West longitude. We had a fine North Easterly breeze, with clear weather.

Towards the evening, feveral flocks of fand-pipers were flying about the ship. For some time past we had steered well to the Southward, having been greatly retarded by Southerly winds; but this evening Captain Portlock spoke us, and directed us to steer South South West, as it appeared by our observations, that we were well to windward of all the islands.

On the 13th, at noon, our latitude was 20 deg. 36 min. North; and finding ourselves well to windward of Owhyhee, the island we first intended to touch at, we steered more to the Westward, with a moderate Easterly breeze, and fine weather.

On the 14th, at noon, we were in 20 deg. 6 min. North latitude; and the mean of feveral lunar observations giving 152 deg. 30 min. West longitude: we steered West by South. We had various species of birds flying about us, as fand-larks, man of war birds, The dolphin were pretty numerous, and we caught feveral fharks, one of which had a large turtle entire in his belly. Our latitude on the 15th was 20 deg. 7 min. North. For some days past we had suspected a strong current to set to the Northward, between Owhyhee and Mowee; and this circumstance put the matter beyond a doubt, as our course from the 14th, at noon, to the 15th, gave a number of miles to the Southward. About five in the afternoon, we faw high land above the clouds, bearing South 1786. November. South West, ten or twelve leagues distant, which we immediately knew to be Monakaah, a high mountain on Owhyhee. During the night, we stood to the West North West, under an easy said; and at seven in the morning of the 16th, Monakaah bore South 25 deg. West. A considerable space on its summit was covered with snow; and I have every reason to think, that this mountain is never totally free.

During the forenoon, we steered nearly West by South, about three miles distant from shore, with a fine Easterly breeze; but the sea running pretty high, no canoes ventured off to us. At two o'clock we saw Mowee, bearing North 70 deg. West, about seven leagues distant. The day being now very clear, we had an uninterrupted view of Monakaah, the highest land in Owhyhee. This mountain, though undoubtedly very lofty, has nothing stupendous in its appearance, the ascent to it on all sides appearing gradual and easy.

That part of the island which we now coasted along, is very beautiful. The land appears to be laid out in distinct plantations, every one of which seemed in a high state of cultivation. The higher grounds are covered with trees, which yield a never-sailing verdure; and in three or four places, there are abrupt breaks in the land. These chasms being well supplied with plentiful streams of fine water, render the landscape truly delightful.

As Karakakooa Bay had been found, on feveral accounts, an improper place to anchor in, it was determined to examine another bay, which lay round the South West. This bay had been looked into during Captain Cook's stay here, and we expected it would afford a good harbour; but about four in the afternoon the breeze died away, and several canoes coming from shore, we hove to, in order

orde
breac
our j
fcury
fince
fresh
is alr
as w
fure,
plent
dead
light

South ever, Capt boat, to transition and the entire intended eter wind

Conv ling

order to trade with the natives, who brought hogs, plantains, 1786. bread-fruit, potatoes, &c. which were a most seasonable supply in our present situation, many of our people being affected with the fcurvy: indeed, when we confider how much time had elapfed fince our leaving these islands last, and how small a quantity of fresh provisions we had been able to procure during that time, it is almost a wonder that we should enjoy so good a state of health as we did; but this, under Providence, was owing, in some meafure, to a free use of various antisceptics which we had in great plenty on board. In the evening, and during the night, we had a dead calm, with hot fultry weather, attended with a good deal of lightning.

In the morning of the 17th, a light breeze fprung up at South South West, and we stood for the bay before-mentioned. However, being willing to purchase as many necessaries as possible, Captain Portlock fent his First Mate (Mr. Macleod) in the whale boat, to examine the bay; mean while, the ships lay to, in order to trade with the natives. At five in the afternoon, Mr. Macleod returned, and reported, that there was no fafe anchorage in the bay; and that not only from a bad bottom, but as the harbour was entirely exposed to South-Westerly winds. This being the case, our intention of anchoring at Owhyhee was laid afide: however, it was determined to keep near this part of the island some time, if the wind would permit, as it was known to afford hogs in abundance.

During the 18th we lay to, and plied occasionally, as suited our conveniency, for trade. The people were bufily employed in killing and falting logs for fea-store.



This part of the island affords but few cocoa-nuts, or plantains; vegetables in the greatest plenty are bread-fruit, and sweet potatoes.

Among the various curiofities brought by the natives to fell, were a kind of backets, about eighteen inches high, and five or fix inches in diameter, of a circular form, and exceeding neatly made. The wicker work of which they were made was frequently variegated with twigs of a red colour, and had a pretty effect. These backets were quite new to us, having seen nothing of this fort when at the islands before.

The morning of the 19th being very fine, and the weather promising, Captain Portlock paid us a visit, and proposed staying the greatest part of the day; but a strong breeze springing up from South West, he went on board his own ship early in the afternoon. Mowee at this time bearing West of us, it was determined to make the Eastermost point, and come to anchor there.

I fhall conclude for the present; but notwithstanding the variety which surrounds us, will resume my pen very soon. Adieu. Thine, &c.

W. B.

OFF SANDWICH ISLANDS, 20th November.

LETTER

difa

Sour atter lay to occa chie

Sour Move and calm was toes Move wea

kep mer

deg

1786. November.

#### LETTER XXI.

ONTRARY winds, and unfettled weather, frustrated our defign of anchoring at Mowee; but let me lead thee to this disappointment in course.

In the afternoon of the 19th November, the wind blew fresh at South West; and towards evening, increased to a strong gale, attended with thunder, lightning, and heavy rain; on which we lay to during the night under a close-reesed main top-sail, wearing occasionally, and taking every method to guard against any mischief we might receive from sudden gusts of wind, which frequently are selt amongst these islands.

The morning of the 20th being pretty moderate, the wind still South West, we made sail, and stood for the Eastermost point of Mowee, steering West North West; but about noon, as we got under the lee of the land, the breeze lessened, and we had nearly a calm. Several canoes came off to us, but what they brought to sell was very trisling, being only three or four small pigs, a few potatoes, and a little bread-fruit. At noon, the North West end of Mowee bore West North West, sive or six leagues distant; the weather was extremely hot and sultry; the thermometer being 90 degrees. Having light basiling winds during the afternoon, we kept standing along shore, in order to purchase whatever refreshments the inhabitants brought to us.

1786. November. The Island Mowee has nothing peculiarly striking in its appearance. The East end of the island is very high, but does not appear mountainous, as it descends in a pretty regular slope to the water's edge. The handscape is prettily diversified with trees of various kinds, plantations, &c. but these seem greatly inferior to those I saw at Owhyhee.

About five in the afternoon, we had a strong breeze at South West, and the weather grew very squally, on which we shortened fail, and stood to the North West. At eight o'clock the West end of Mowee bore South West, five leagues distant. During the night the weather was pretty moderate.

At fix in the morning of the 21st, we wore and stood to the Southward. At eight, the East end of Mowee bore South 20 deg. East; and the Island Morotoy West South West. Our observation at noon gave 21 deg. 12 min. North latitude; the extremes of Mowee bore from South 15 deg. East to South 60 deg. West; the center of Morotoy South 76 deg. West. The weather during the afternoon and night was hot and sultry, with light variable winds.

In the morning of the 22d, we had a number of canoes alongfide, from whom we purchased potatoes, taro, plantains, sugarcane, and many other articles for the ship's use. The wind continued light and variable, the ship's head frequently round the compass. At noon, the main land of Morotoy bore West by South, eight or nine miles distant.

I should observe, that the people who came to us from Mowee and Morotoy, seemed to admire our vessels more than any we had hitherto

hithe feen a

South floore toy be 21 de South tant in hight the m

variation problems to problems

and th

The point time

the v

hitherto met with: 'tis probable that many of them had never feen any ships before.

November.

During the 23d, we had light winds, fometimes at East, or East South East, but frequently variable. Being a good distance from fhore, no canoes came near us. At noon, the South end of Morotoy bore South 8 deg. East, five leagues distant; our latitude was 21 deg. 30 min. North. At fix o'clock the body of Morotoy bore-South three-quarters West; and Mowee South East by South; diftant from shore about six leagues. During the greatest part of the night, we had a fresh breeze at South East; and at four o'clock in. the morning of the 24th, we wore, and stood to the South South West. At noon, the East end of Mowee bore South 25 deg. East; but we were fo far from land, that no canoes came near us. At five o'clock we faw Owhyhee, which bore South 25 deg. East; and the West end of Mowee South; distant about seven leagues.

During the night, and greatest part of the 25th, we had light variable winds. Most of our hogs and vegetables being expended, it was our intention to make Owhyhee as foon as possible, in order to procure a fresh supply. In the evening of the 25th, a fresh breeze fprung up from the Southward, which continued with very little alteration during the 26th and 27th. Our latitude at noon, on the 26th, was 21 deg. 25 min. North. The East end of Mowee then bore South three quarters East. At noon on the 27th, Mowee bore South by East, and Morotoy South 24 deg. West; the weather tolerably fine, and the wind at South South West.

The wind amongst these Islands scems never to blow from one point for any length of time; nor can a steady trade wind, at this time of the year, by any means be depended on: fometimes we had

1780. November.

Easterly winds, then Southerly, South West, West, North-West, North, and, in short, all round the compass, just as we opened different points of land.

The wind still hanging to the Southward, all intentions of making Owhyhee were given up.

On the 28th, being within four miles of Morotoy, we had feveral canoes along-fide, which brought us a few small hogs, together with some taro and potatoes, but far from sufficient to supply us, so that it was determined to steer for Whahoo. It unluckily happened, that any fresh breezes we met with came on generally in the night, when prudence did not permit us to make much fail; and in the day-time we had generally light bassling winds.

At noon, on the 28th, the Bluff end of Morotoy bore South West by West, about twelve miles distant. In the afternoon, we had some sine cooling showers of rain, which made the weather much cooler, and more agreeable than it had been for some time past.

At eight o'clock in the morning of the 29th, we faw Whahoo, and at noon, the East Hummock bore West South West, about eight leagues distant. Our observation gave 21 deg. 26 min. North latitude. During the afternoon, we kept standing along the Coast of Morotoy. At eight o'clock the Round Hummock on Whahoo bore West South West, and the West end of Morotoy, South by East. We tacked, and stood to the North East till twelve o'clock, when we again tacked, and steered South West by West.

In a fine deg. 2 South league

At water ation, Wester tant for ancho

thou into a vegeta eafily Again we we be next

If thad lather a ter, go

Ho fituati tered part c

In the forenoon of the 30th, we kept standing South West, with a fine breeze at South East. Our observation at noon gave 21 November. deg. 20 min. North latitude. The West end of Morotoy bore South 45 deg. East; and Whahoo South West, distant about two leagues.

At five in the afternoon we came to anchor in eight fathom water, in the bay we lay in before, and pretty near our old fituation, the East extreme of the bay bearing East by South; and the Westermost land West by South, half South, about two miles distant from fhore. In the evening we moored ship, with the stream anchor and cable.

As it is more than a fortnight fince we first made the islands, thou mayeft think it fomewhat extraordinary that we did not get into a harbour before; but thou must consider, that hogs and vegetables, being what we chiefly wanted, could in general be as eafily procured, by plying off and on, as coming to anchor. Again, having a confiderable time to fpend among these itlands, we were loth to leave those to windward, as in that case it would be next to impossible to fetch them again.

If these reasons, joined to the contrary and light winds we have had lately, are not fufficient for thee, it is out of my power to give thee any better: indeed I give myfelf little concern about the matter, generally thinking with Pope, that "whatever is, is right."

However, I cannot help congratulating myfelf on our prefent fituation, compared with what it would have been, had we wintered in King George's Sound: perhaps by this time the greatest part of us -- but I will trouble thee with no perhaps's; let it fuffice, 1786. December.

fuffice, that we are, to a man, in tolerable health, and excellent fpirits.

I shall take the earliest opportunity to communicate our tranfactions at this place. Mean while believe me ever thine,

W. B.

Whahoo, }

## LETTER XXII.

E ARLY in the morning of the 1st of December, the people began to overhaul our rigging, fore and aft, it being very much out of order. By day-light we had a number of canoes along-side, chiesly loaded with water, which we purchased on the same easy terms as before, viz. a large calabash for an eight-penny or ten-penny nail, and smaller ones in proportion.

Many of these gourds, or calabashes, are very wide at the top, and used by the natives for various purposes, and particularly to hold a kind of pudding made of taro. So eagerly did they pursue this profitable traffic, that they seldom washed their vessels, and we unavoidably got taro pudding mixed among the water; but we found it of little or no prejudice, though the fight would perhaps not have been altogether pleasing to an epicure. The people brought some hogs, potatoes, and taro, but not a sufficient quantity to supply us from day to day: on our enquiring the reason,

taboo exped I men now regar life.

In with

By have the g confi only

Be these on the differ roun and hent ferre traffinot coles,

In He c

we were given to understand, that the hogs and vegetables were tabooed, till the King had been on board the ships, and that they December, expected him to pay us a vifit very fhortly. If I remember right, I mentioned the taboo when we were last at the Islands. I shall now only just observe, that its operation is very extensive, and regards not only places, but food, and, in short, every action of life.

1786.

In the afternoon of the 1st, we had frequent squalls, attendedwith a good deal of rain.

By noon on the 3d, we had compleated our water, and could have procured a great deal more, the natives still bringing it with the greatest avidity. Indeed this is not to be wondered at, if we confider the great value they fet on iron, and that water costs them only the trouble of fetching from fliore.

Befides nails, we found buttons very useful in our traffic with these people. To the credit of the men be it spoken, they looked on them as things of no value; but the females faw them in a very different point of view, and were exceedingly fond of wearing them round their wrifts and ancles as bracerets, calling them Booboo, and fometimes Porcema. As gallantry is perhaps equally prevalent here, as in more civilized nations, the men frequently preferred buttons to nails (concrary to their better judgment) in their traffic. This is an incontestible proof, that the power of beauty is not confined within the narrow limits of our polite European circles, but has equal influence all over the world.

In the forenoon of the 4th, Teereteere, the King, paid us a vific. He came in a large double canoe, attended by two young men, who 1785. December. who we understood were his nephews, and a number of other Chiefs. The King is a good-looking man, and appears about forty-five or fifty years old: he is tall, straight, and well-made, but his eyes feem rather weak, and affected with a kind of rheum; but whether this is owing to disease, or a temporary cold, I cannot fay. None of the Chiefs had any thing striking in their appearance, though it was easy to see that they were above the common rank.

The King's nephews were by far the finest men we had yet seen at any of the islands: they are not brother. Piapia, the elder, being, if we understood right, son to the King of Atoui; and Myaro, the younger, son to a fister of Tecreteere.

Piapia is about five feet nine inches high, straight, and well proportioned; his legs and thighs very muscular, his step firm, and rather graceful; and there is a dignity in his deportment which shews him to be a person of the first consequence. His countenance is free and open, but rather disfigured by the loss of three fore teeth, which, as I understood, were broke for the loss of a relation, it being the custom here for the Arees, or Chiefs, to part with a tooth at the death of a friend; his legs, thighs, arms, and various parts of his body, are tattooed in a very curious manner.

Myaro is nearly as tall as his coufin, but cast, (if I may be allowed the expression) in a more delicate mould: he walks erect and stately, and his step is very graceful and majestic. It would, I think, bassle the united powers of a Wilton, Bacon, and Roubiliac, to equal the exact symmetry and fine turn of his legs and thighs,

OI

or i

€XC

Ca

left

effe

mu

the ove

tak

to :

plie

wei

the

tou

Sot

rela

one

affo

def

agr

or indeed his whole body; in fhort, his figure has fomething in it exceedingly prepofferling.

Teereteere, having fatisfied his curiofity for the prefent, and Captain Dixon prefenting him with some beads, and other trifles, left us about two in the afternoon; and we foon felt the good effects of his vifit, the inhabitants bringing hogs and vegetables in much greater plenty than before, though from the little respect they feemed to pay him, we were led to suppose, that his influence over them was not great; in this point, however, we were miftaken.

To lead thee regularly to a circumstance, which I am now going to mention, it will be necessary to refer so far back as our fitting out.

When we left England, the quantity of coals our veffel was fupplied with was very inadequate to a voyage like our's, though they were constantly used with the most scrupulous care.

As Falkland's Islands afforded no wood, the Coast of America was the only place where we could procure any Fully expecting to touch at feveral harbours, and perhaps winter in King George's Sound, what wood we got in Cook's River was foon expended.

It cannot be forgot, under what circumstances, and with what reluctance, we left the American Coast; and the more, as fuel was one of our greatest wants; for though we knew Sandwich Islands afforded most of the necessaries of life in great plenty, yet we almost despaired of getting a supply of fuel; but in this respect were most agreeably disappointed; for we no sooner made the natives under-

December.

ftand what we wanted, than they brought us plenty of wood, fuch as answered our purpose extremely well, and which we purchased on the same easy terms as the water.

During the 5th and 6th, we were all very bufily employed; fome taking in wood from the natives; others over-hauling the rigging, &c. and the rest killing and falting hogs for sea-store. The weather since the 1st has been sine and settled, with a steady breeze at North North East.

From the 7th to the 10th the wind blew fresh, at East North East; and the sea running pretty high, very few canoes came near us. This weather, however, did not prevent the King and his attendants from paying us frequent vifits; but it was very apparent that interest, more than curiofity, induced him to come on board so often; for though he always brought something, by way of a Matano, or prefent, yet it was generally very trivial, fuch as a fmall hog, a few cocoa-nuts, and fometimes a few fmall barbel; and Captain Dixon always gave him ten times the value. Indeed it would have been extremely impolitic not to have paid him this mark of our respect and attention, as he could, by tabooing the inhabitants, have eafily prevented a fingle canoe from coming near us; but by thus feeding his avarice, and gratifying his ambition, he not only allowed, but encouraged the people to bring us whatever the ifland afforded. The wind ftill continued at East North East; the weather moderate and fine.

Soon after we came to anchor, our whale-boat was hoisted out, to be in readiness whenever occasion required; and was generally secured by her painter to the ship's stern. A boy was ordered to look after her in the day-time, and in the night, the watch always kept

try for tunit 13th and

kept

had l

had f

tlis.

made

next

In ing it

fent

the k

in a

muel

our 1

to his

Tl

Atou

whic

T

ward Whi

MI

that

kept a good look out; and having moon-light, the boat hitherto 1786. had been fafe; but in the evening of the 11th, some of the natives December. had formed a defign to steal her, (the moon not rifing till past midnight) and we faw feveral canoes bufy about her painter. On this, Captain Dixon fired two musquets over their heads, which made them theer off with precipitation, and we got her on board next day, for fear of a second visit of the like nature.

In the forenoon of the 12th, we caught a large fliark, and knowing it would be a very acceptable prefent to the King, Captain Dixon fent to inform some of his people who happened to be on board the King George of it.

Tecreteere presently sent his son, with several attendants, in a large canoe, for the fhark, which feemed to pleafe them very much. The King fent a fine hog by his fon, as an equivalent for our present; but the young man, with a degree of honesty peculiar to his country, fold us the hog for a large toe.

The last time we were at Whahoo, in failing from thence to Atoui, we passed a bay to the Westward of our present situation, which promifed to afford a good harbour; the furrounding country fertile, and full of inhabitants. At that time we had no opportunity of examining it, but now, having fufficient leifure, on the 13th Captain Portlock fent his long boat, (which had been decked, and schooner-rigged, fince we came to Whahoo) with Mr. Hayward, his Third Mate, accompanied by our Third Mate, Mr. White, to furvey the bay accurately.

Mr. Hayward returned in the morning of the 15th, and reported, that there was no convenient anchorage in any part of the bay; 1786. December. and that there was from fixty-fix to feventy fathom water close in shore. We now learnt, that Tecreteere generally resided in this bay, which is called by the natives Whitette Bay.

Except the affair of the whale-boat, we had discovered very few thefts; but this, doubtless, has been owing to our keeping the vessel as clear of the natives as possible, more than their honest disposition, which we are assured is not at all to be depended on.

I shall embrace every opportunity of acquainting thee with our future proceedings; mean while, believe me thine, &c.

W. B.

WHAHOO, 16th Dec.

# LETTER XXIII.

A MONGST the few visitors we admitted on board, (besides the King, and his attendants) was an old priest, who seemed to have considerable authority amongst the natives. He always brought two attendants with him; one purposely to prepare his Ava, and the other to be always near his person, whenever he should be wanted. The Ava is a root, somewhat resembling our liquorice in shape and colour, but totally different in taste. None but the Arees, or Chiefs, are permitted to use it, and they never prepare it themselves, but always keep a servant, whose sole business is

(Gany-

(Gan to his till it made over, a piec drank

rather
if we
and h
ance
North
into t

Th

the h the r differ was v both had n allow failed pest, be rig peared

new (

On

(Ganymede like) to prepare and anminister this nelicious potation to his master. He first begins by chewing a sufficient quantity, till it is well masticated; this is put into a neat wooden bowl, made for the purpose, and a small quantity of water being poured over, it is well squeezed, and the liquor afterwards strained through a piece of cloth. The delicious beverage is now compleat, and is drank with the highest relish.

1786. December.

This root is of an intoxicating nature, but seems to stupify, rather than exhilirate the spirits. Its effects are very pernicious, if we may judge by the old priest, who appeared greatly emaciated, and his body was covered with a white seurs, which had the appearance of the leprofy. The wind still kept at North East, and East North East; but from the 13th to the 16th, a very heavy swell set into the bay from the South East, which caused the vessel to roll very much.

On the 14th, we perceived the natives very bufily employed on the hill, at the South East extreme of the island; and by noon on the 15th, their work was so far advanced, that we could plainly discern they were crecting a house, though the distance from us was very considerable. The same afternoon, all the cances lest both ships, and not one returned in the evening, which, till now, had never been the case; for, as an intercourse with women was allowed, (indeed it could not easily be prevented) our people never failed to have a number on board every night. This made us suspected, that the people were tabooed; and our conjectures proved to be right, for during the whole of the 16th, not a single cance appeared in the bay; but the summit of the mountain round the new crected edifice, was perfectly crowded with people the whole

1786. December. day; and in the evening, a number of fires were lighted as near the place as the wind would permit.

In the morning of the 17th, we were in the same quiet situation; not a canoe to be feen, but the hill feemed pretty well cleared of its vifitants. About ten o'clock in the forenoon, a man who was a thanger to us, came on board, bringing with him a very small pig, as a prefent, and a branch of the cocoa-palm to fix at the mast head. This made us hope that the taboo was taken off, and the more, as all our hogs and vegetables were confumed. Soon afterwards our old acquaintance the priest paid us a visit, bringing a few trifles, as usual, by way of present, and for which he always got five times the value. We had strongly suspected this old man to be the cause of the taboo, as he left the ship on the 15th, seemingly much diffatisfied with fomething or other, and had not been near us till now; but we were convinced, that our conjectures were ill-founded, though he gave no fatisfactory account of the recent transactions on shore; but kept repeating with great vociferation, and for a confiderable length of time, "Teereteere poonepoone, Teereteere arreoura," or that the King was a liar, fcoundrel, and deceitful person; Poonepoone and arreoura, being terms of reproach. From this it was evident, that fomething had been tranfacting contrary to established custom, or the rules of the country. About noon, Teereteere came on board, bringing his usual prefent of a hog, fome fifth, and a few cocoa-nuts. A number of canoes now came along-fide, from whom we bought a few hogs and vegetables, but could obtain no fatisfactory account from any of them why the taboo was laid on. Some of them gave us to understand, that there had been a folemn festival at the top of the mountain; and, if we understood right, a human sacrifice offered, but whether

cable by tl

a ma

were

A

T

anch

No t

of w

in the least that as the weak more

plen the eatin are thro mag a vice

as a

hein

a man

a man or woman, we could not learn. The women, however, December. were still tabooed, and none suffered to come near the ships.

About midnight, our fmall bower-cable parted in a fudden gust of wind, on which we let go the best bower. On heaving in the cable, we found it very much hurt, which we suspected to be done by the foulness of the bottom.

The former part of the 18th was spent in searching for our anchor, which we did not find till noon, the buoy being funk. No time was lost in attempting to get it on board; and about fix in the afternoon, we had nearly effected our purpose, when a sudden fquall coming on, fnapt the haufer which we had bent to that part of the cable remaining to the anchor, when it was almost at the bows. This was a vexatious circumstance, and we were afraid that the recovering our anchor would be attended with difficulty, as the evening was lowering, and feemed to forebode tempefuous weather; but as night came on, the sky cleared up, and the next morning proved fine, with little or no wind, fo that we got the anchor on board by eleven o'clock.

We now were supplied with hogs and vegetables, in tolerable plenty, but no women were fuffered to come on board the ships: the reason for this, we understood was, a woman had been detected eating pork on board one of the veffels. It feems the women are always tabooed from eating pork on shore, and breaking through restrictions of this fort, is reckoned a crime of the first magnitude; nay, we were affured, that the poor wretch had fallen a victim to the laws of her country, and had actually been offered as a facrifice, to appeale, I suppose, the wrath of their gods, for so heinous a crime. But besides this affair of the sacrifice, there was another

1786. December. another motive, it feems, for the large concourse of people we had so lately seen at the top of the mountain, and which accounts for the strict taboo laid on the natives, during the time of this general assembly.

Teereteere had caused the house I have mentioned at the top of the hill, to be built as a kind of repository, or store-house, for such articles as the natives might obtain in the course of their traffic with our vessels: when this was compleated, he caused the bay to be tabooed, and convened a general assembly of the inhabitants at the top of this mountain, directing them at the same time, to bring whatever trade they had got, that it might be deposited in his newerected edifice. This being effected, he found means, on some pretext or other, to appropriate one-half of these stores to his own use. We now no longer wondered at the old priest venting his reproaches so very liberally, as it was pretty evident Teereteere had exerted his authority contrary to the rules of justice and equity.

Though the little we faw of these transactions, or what information we got respecting them, is insufficient for me to draw any conclusive determination as to their laws; yet of this we are certain, that the horrid custom of offering up human sacrifices, on certain occasions, actually exists amongst these islands, and that the King's authority is absolute.

It was evident, from our late misfortune, that we could not keep our prefent fituation without damaging the cables; fo that it was determined to leave this island, and steer for Attoui the first opportunity.

Αt

2

At made time, After Georg the bather time, till partial partia

us to

Ab being with ten n the In delay had F man ' excee to go beare The frien fidera of th most bitte

> neith coun

At five o'clock in the afternoon of the 19th, Captain Portlock 1786. made the fignal for weighing anchor, which we did in a fhort December, time, and stood out of the bay with a moderate easterly breeze. After standing on for some time, we could see nothing of the King George following us, on which we wore, and stretched again into the bay. On fpeaking Captain Portlock, we were informed that they had not yet purchased their anchor, and were doubtful whether they should be able to accomplish it in the course of the evening. However, we kept under an eafy fail, making short boards, till past eight o'clock, when Captain Portlock made the fignal for us to anchor.

About ten o'clock in the morning of the 20th, the King George being a-weigh, we weighed and made fail, standing out of the bay, with a moderate breeze at North East. By noon we were about ten miles from the bay. We learnt from Captain Portlock, that the Indians had cut his best bower-cable which had occasioned his delay the preceding evening, and this morning. Captain Portlock had Piapia, the King's nephew, on board, accompanied with the man who used to chew Ava for Teereteere. It seems Piapia was so exceedingly attached to Captain Portlock, that he was determined to go with him to Pritane, as they call England; and the cupbearer was inclined to follow the fortunes of his young mafter. The day being fine, feveral canoes, filled with the relations and friends of these new voyagers, followed the King George to a confiderable distance from Whahoo; and when they took their leave of them for ever, as they thought, their grief was expressed in the most audible manner, wringing their hands, and making the most bitter lamentations all the time they were in eight of the veffel: neither did Piapia, and his fervant take leave of their friends and country, without expressing some degree of concern; but their regret 1786. December. regret was less at present, as their attention was, in a great meafure, taken up with the novelty of their fituation.

We had light baffling winds, till the evening of the 21st, when a strong breeze came on at North East, which brought us in sight of Atoui, in the morning of the 22d. At noon our latitude was 22 deg. 12 min. North; the East point of land bore East North East, about six miles distant from shore. The Island Onehow West South West; Wymoa Bay, the place where we proposed to anchor, being to the Southward and Westward. About two o'clock, being as yet considerably to the Eastward of our proposed anchoring place, we passed over a good deal of shoal water, having feldom more than five fathom, over a fandy bottom; the adjacent shore, which was not more than two miles distant, appeared level and well cultivated.

About three o'clock, Captain Portlock let go his anchor, and we having bottom in twenty-five fathom, and at a convenient distance from the King George, prepared to do the fame, which, though we did with all expedition, and veered out fifty fathom cable, the anchor did not bring us up: this made us conjecture that we had drove off the bank, and our opinion was confirmed on heaving the lead over, as we found no bottom with eighty fathom line. Whilst our anchor was purchasing, we unavoidably drifted to leeward, fo that it was impracticable to make the fituation we first intended. On this we made feveral boards, and about five o'clock came to in a very good fituation, near three miles North West of the King George, in eighteen and half fathom water, over a fandy bottom, inclining to mud. A long, low, fandy point to the South West, bearing West by South; the Eastermost point of the bay East South East; the mouth of a fresh water river North East by East,

East, Oneh

> Ou Thin

ATO

A to a want leavi

by a toes, This for a ingly than hogs

prop

### NORTH-WEST COAST OF AMERICA.

109

East, rather more than a mile distant from shore. The Island 1786. December Onehow South South West.

Our transactions at this place shall be the subject of my next. Thine,

Атои**і, }** 22d Dec. **}**  W. B.

## LETTER XXIV.

TOUI was the first place Captain Cook anchored at, when these islands were discovered by him; so that it was known to afford great plenty of hogs and vegetables: the former we wanted to cure for sea-store, as the hogs we had bought since our leaving Owhyhee afforded us little more than a daily supply.

Early in the morning of the 23d December, we were furrounded by a number of canoes, most of them well loaded with taro, potatoes, sugar-cane, and cocoa-nuts, and a good number of fine hogs. This plainly shewed us, that the inhabitants knew we were come for a supply of provisions, and had prepared themselves accordingly. We found the roots much cheaper, and in greater plenty than at Whahoo; but finding we were desirous of buying large hogs, they were at first exorbitant in their demands, at least in proportion to what we had given at the other islands, on which we seemed

1786. December. feemed indifferent about the matter, and by this means foon bought the largest hogs for one large, or two middling-fized toes.

On our asking for water, they presently brought us some very excellent, indeed the best by far we had hitherto met with. This kind of traffic was entirely new to them, and they very gladly supplied us on the same easy terms we bought it for at Whahoo. Cocoa-nuts we found in the greatest plenty; the settled price for them was five for an eightpenny nail. The sugar-cane was exceeding sine, and equally cheap. The taro here is by far the sinest of any we met with, and very plentiful; we commonly got sive sine roots for an eightpenny or tenpenny nail. This island produces no yams, and very little, if any bread-fruit.

The weather till the 27th was moderate and fine; but on that day, a firong breeze sprung up at East North East, and a heavy swell set in from East South East, right along shore: we were moored with the stream-anchor, and rode much easier than at Whahoo; besides, the bottom here being free from rocks, we were under less anxiety in regard to our cables.

The 28th, and part of the 29th, were wet and dirty; but towards evening, the sky brightened up, and the weather grew moderate and fine.

This being Christmas, that season of the year so universally convivial throughout the civilized world, we spent our time as agreeably, and with plenty of as good chear as we could procure, such as reast pig, sea-pie, &c. &c. and to shew our refined taste, even in our liquor, we no longer drank grog mixed with simple water, but offered our Christmas libations in punch, mixed with

the j bum of its

ther fwell

pund not a or of visit fence had

> was Capt at pr

from bree who

B tives

the

the juice of the cocoa-nut, toasting our friends and mistresses in bumpers of this liquor, which, perhaps, pleased more on account January. of its novelty, than from any other circumstance.

The weather feldom continued fettled for more than a day together; strong breezes at East North East, with a heavy South East fwell, frequently intervening.

By the 4th of January, 1787, we had falted and packed five puncheons of pork for fea-store; but hogs now grew rather scarce, not that we supposed the scarcity real, but owing to some scheme or other of the petty Chiefs. We had for some time expected a visit from the King, and been given to understand, that his prefence, like a cornucopia, would teem with plenty; but his Majesty had not as yet thought proper to favour us fo far.

Abbenoue, the Chief, whom we met with at Onchow last year, was generally on board the King George, and being attached to Captain Portlock, caused plenty of fine hogs to be sent him; but at present we found very little of his influence reach on board our veflel.

From the 5th to the 9th, the weather was in an unfettled state, the wind frequently shifting to the Westward, but seldom blew from that quarter twelve hours together, and then only a moderate breeze. During this time, we were daily visited by the natives, who kept bringing us a few hogs, with taro, cocoa-nuts, &c. but barely sufficient to supply us from hand to mouth.

Besides this traffic, which was carried on for necessaries, the natives had a brisk trade for curiofities of various kinds, such as cloaks. 1787. January. cloaks, caps, mats, fifthing-lines and hooks, necklaces, &c. &c. I probably may attempt to describe them at a future opportunity They likewife brought great numbers of beautiful bird-fkins, in excellent prefervation: these were generally made up in parcels of ten each, by a wooden skewer run through their beaks. On our wishing to procure some of them alive, we soon found plenty of bird-catchers, and the living birds were fold nearly as cheap as the preferved ones: they are near the fize of a robin, the breaft and throat of a most beautiful lively red, with a long beak, the wings and back a deep brown. I am informed by Mr. Hogan, Surgeon of the King George, who I before observed to thee, has studied Natural History, that they are a species of the humming-bird. These birds being purchased by us with great avidity, the natives were induced to bring every thing of the kind they could lay hold of, among which was a species of wild-duck. Captain Dixon, on feeing them, concluded the island afforded plenty of game, and being fond of fhooting, took two or three opportunities of going on shore with his gun, attended only by a fervant, in one of the Indian canoes. The man to whom the canoe belonged had been very affiduous in bringing off water, and fuch other articles for our use, as were in his power; indeed he had been greatly noticed by many of us, and treated kindly, particularly by Captain Dixon. on account of the great refemblance he bore to one of our people: the man feemed highly fenfible of the preference given to him before his neighbours, and was not a little proud of his new office.

The first time our Captain went on shore, he was apprehensive that the natives, by crowding about him, would spoil his diversion; but he found himself agreeably mistaken. Curiosity was excited in a much less degree here than at Whahoo; instead of being surrounded by crowds of idle, inquisitive gazers, the people generally stuck

the contyet national states of the contyet national states of

fhortheati we a hope the v any the 1 bring evide had 1 perh may

Once toth nch we do the figure

eafily

T

ftuck close to whatever employments they were engaged in, such as manufacturing cloth, making lines, ropes, &c. fo that he traverfed the country with as much eafe, as he could have done in England. Contrary to his expectation, he did not find game very plentiful, yet never returned without fome spoils of the field, such as ducks, terns, a species like our water-hen, and various other kinds.

By this time, the wood we procured at Whahoo began to grow fhort, on account of the conflant fires we were obliged to keep for heating water to feald hogs, and various other purpofes. On this we applied to the natives for fome, though without any fanguine hopes of our application being fuccefsful, as the mountains where the woods grow are farther up the country on this island, than at any of the others; however, our application was very fuccefsful, the natives to a man engaging in this traffic, and every individual bringing us more or less of the article we wanted, though it was evident, from many poles and rafters brought for fale, and which had been recently pulled out of the ground, that their fences, and perhaps houses, had been demolished for our accommodation, and I may fay, their profit; yet this proceeding ferves to shew, that any thing whatever this ifland, or indeed any of the group affords, may eafily be obtained, fo great is the value they fet on iron.

The weather continuing unfettled, and the fupply of vegetables being infufficient to ferve us daily, it was determined to make Oncehow the first opportunity: so early in the morning of the 10th January, Captain Portlock made the fignal for weighing nchor. I have before observed, that he lay farther out at sea than we did, fo that he was favoured with a good Easterly breeze, at the fame time we were becalmed, and could not possibly answer his fignal. After making a fhort board, finding the wind light and

1787. January. baffling, Captain Portlock came to anchor pretty near his old fituation.

At five o'clock in the morning of the 11th, a ftrong breeze fpringing up at East South East, we weighted and made sail, standing directly for Onechow; the breeze continued during the foremoon, with thunder, lightning, and rain. At noon, the West end of Atoui bore North 21 deg. East, seven leagues distant; and the high land on the South end of Onechow, South 70 deg. West. We fully expected to have anchored at Onechow by three o'clock, but before that time, the wind veered to the Westward, which made it impossible for us to attempt it.

From the 11th to the 18th, we had fresh Westerly and Northerly breezes, light baffling winds intervening at times.

On the 15th, the King George weathered the South point of Oneehow; and on the 16th, we loft fight of her, which made us conclude the had come to an anchor: our veffel being very foul, could not work to windward equal to the King George, fo that we contented ourfelves in plying between the iflands, making longer or thorter boards, as circumflances required; however, we could not help repining at our fituation, when compared with that of our fellow-voyagers; but the went shewed, that they were far from being in an enviable fituation. During this time we took care to stretch well to the Southward and Eastward, a precaution which I oved exceedingly necessary; for on the 19th, a strong gale of wind came on at South West, with a very heavy cross sea, which continued tell noon on the 21st

[n

we 22d We

tain tica a So faw Nor

One the The Eaf vou floor in Market a in deg

fo to pri of kee ver ing

1

In the afternoon of the 20th, the weather being thick and hazy, we lost fight of land, and did not see it again till near noon on the 22d, when Atoui bore from North 15 deg. East, to North 55 deg. West; distant about four leagues.

January.

During this gale, we were under great apprehensions for Captain Portlock's fafety, as his fituation we knew must be a very critical one, no harbour at Oncehow affording the least shelter from a Southerly or Westerly wind. But at one o'clock on the 22d, we saw the King George, to our great satisfaction, bearing West by North, about three leagues distant.

From her fituation, it was evident, that fhe had failed round Onechow, and we did not doubt but that fhe had been obliged, by the violence of the gale, to flip, or cut her cables, and run to fea. The wind continued wefterly till the 25th, when it veered to South East, and soon afterwards to North North East; this being favourable for us, and likely to continue from that quarter, we again stood for Onechow, and in the evening of the 26th, came to anchor in Yam Bay, in twenty-nine fathom water, over a sandy bottom; the extremes of Onechow bore from South East to North by West, a mile and half distant from shore; the Island Tahoora South 48 deg. West.

During the 27th, the wind kept at North North East, but blew so fresh, that our situation was by no means an eligible one. Our principal motive in coming to Oneehow was, to procure a supply of yams, they being the only root this island affords, which will keep for any time; but the surface of high, that very sew canoes ventured off to us. The same reason operated against our attempting to learch for the anchors left here by Captain Portlock. The

King

1787. January King George laying near two miles from us, we hove up our anchor in the morning of the 28th, and after making a few boards, came to with our best bower, in twenty-seven fathom water, over a bottom of fand, mixed with coral, about two miles distant from shore, and at a convenient distance from the King George. Our fears for Captain Portlock during the gale, were but too well founded; he had been reduced to the necessity of cutting his cables, and running to fea; and though he embraced the most favourable opportunity of doing this, yet he had barely room to weather the breakers at the North point of the bay. This was a most striking lesson for us, in regard to our future conduct, and pointed to us the manifest impropriety of murmuring at---may I be allowed to say?--the dispensations of Providence !----Had we been fortunate enough to have made Yam-Bay at the time the King George did, 'tis impossible to fay what our fituation would have been, or where we might have drove, when necessity forced us to quit it: but few of us were philosophers enough to acknowledge with the Poet, that

- " The ways of Heaven are dark and intricate,
- " Puzzl'd in mazes and perplex'd in errors,
- " Our understanding traces 'em in vain,
- " Loft and bewilder'd in the fruitless search;
- " Nor fees with how much art the windings run,
- " Nor where the regular confusion ends."

"Tis impossible for me, when circumstances of this fort are immediately before my eyes, to avoid moralizing in some degree, especially when I meet with a set of men who attribute any supposed evil that besals them to misconduct; any temporary success to good-fortune, entirely forgetting, that 'tis a gracious Providence who "directs, impels, and rules the whole."

2

I fhall

I fions
I am
fecti

ONE.

hene us, dete

Por fail, Sou

fhif Ato abo

I

I shall therefore, in future, make no kind of apology for digreffions of this fort, however foreign they may be to my narration, as I am sensible thou wilt make every kind allowance for the imperfections of thy assured friend,

January.

W. B.

Oneellow, }

# LETTER XXV.

In the afternoon of the 28th of January, the wind veered to the Westward, blowing a fresh breeze; this made us apprehend a return of unsettled weather, and experience having taughtrus, that there was no laying here with a Westerly wind, it was determined to get to sea, should the breeze continue from that quarter.

On the 29th, about two o'clock, the wind still Westerly, Captain Portlock made the signal for weighing anchor: by three we made sail, and stood along the coast, intending to stretch well to the Southward and Eastward, that at all events, we might keep clear of the land

During the 30th, the weather was tolerably fine, and the wind shifting to North West, it was judged proper to make Wymoa-Bay, Atoui, which we did, and came to anchor about eleven o'clock, about two miles to the Eastward of our old fituation, in twenty-

five

1787. Vebruary. five fathom water, over a fandy bottom; the extremes of the land from South East by East to West three quarters North.

On the 31st, we moored with both bowers, determining to stay here whilst the weather permitted, this bay being greatly preferable to the road at Onechow; and as it was yet too soon by six weeks for us to think of profecuting our Voyage to the Northward, the objects of our present concern were to station the vessels where they could lie with most fasety, and at the same time, where the best supply of provisions and water could be procured; on these latter accounts, if we except the article of yams, Atoui was by far the most desirable situation now within our reach.

From the 1ft to the 8th of February, we had light variable winds, with fine moderate weather. The veffels now laying much nearer to each other than before, we frequently were favoured with Abbenoue's company; with the help of a few prefents, he became our very good friend, and we frequently found the good effects of his influence, which was not a little, in getting our various wants supplied.

Abbenoue is of a middle fize, and appears to be about fifty years old: when we first faw him at Oneehow, his body was almost covered with a white feurf, and his eyes seemed weak, oceasioned by an immoderate use of the Ava; but he then discontinued the drinking it at our request. The good effects of this moderation were visibly seen, for his skin began to resume its former colour, his eyes looked fresh and lively, and he had altogether the appearance of health and vigour. He has a son named Tyheira, whose authority seemed pretty extensive, and who seemed equally solicitous to render us friendly offices; but he was far from

from was actio and t to ha even frien from veget latte fhan thigh in yo Ava, off. and i the c

1

and or T thou in hi way quer fine but, know difper

was

from possessing the activity or intelligent powers of his father, nor was his friendship of the same free, disinterested kind, all his actions evidently being influenced by mercenary, interested views; and to effectually fecure his attachment, it was fometimes necessary to have recourse to a bribe, and he would accept of a small toe, or even a nail, fooner than mifs a Matano, or prefent. Besides the friendly offices of Abbenoue and Tyheira, we had frequent vifits from two other Chiefs, who frequently supplied us with hogs and vegetables; their names were Toetoe, and Nomaitahaite; but the latter was always known by us under the denomination of Longshanks, from his being remarkably tall and thin, and his legs and thighs appearing too long for his body. Toetoe is well advanced in years, and appears greatly debilitated by the immoderate use of Ava, but unlike Abbenoue, he cannot form a refolution to leave it off. He appears to possess a very large portion of taro plantations, and supplied us with larger quantities of that root, than any of the other Chiefs, and was always perfectly fatisfied with whatever was offered him in return.

Long-shanks also, was very affiduous in supplying our wants; and though his authority is greatly inferior to that of Abbenoue, or Toetoe, yet we found him extremely useful on many occasions; though it must be confessed, that like Tyheira, he was mercenary in his demands, and continually begging something or other, by way of Matano. I had forgot to observe, that we had been frequently visited by a brother of the King, who always came in a fine large double canoe, attended by a number of inserior Chiefs; but, whether traffic was reckoned beneath his dignity, or from I know not what motive, he seldom brought any thing with him to dispose of; so that curiosity, no doubt, principally induced him to effit us. His daughter, a fine child about seven years old. g nerally

1787. February. 1787. February along with him; he treated her with a fondness truly paternal, carrying her for the most part in his arms, and when satigued, his attendants anxiously strove which should have the honour of bearing little Miss, till the father again reassumed his pretty charge. On expressing a desire to come on board, she was handed over the side with the utmost care, and when on board, was never suffered to stand on the deck, but always kept in the arms of her father, or one of the attendants, who, we understood, was a relation. Captain Dixon made her a present of a bead *Eraie*, or necklace, with which she was wonderfully pleased.

The attention and tenderness shown to this little girl, so totally different from what we had hitherto seen, gave us an idea of the manner in which the semale children of the Arces are treated, and may serve to throw some light on the general character of these people.

For fome days we were supplied by the Chiefs I have just mentioned, with a few hogs, taro, &c. sufficient, as they thought, for our daily consumption; none of the petty Chiefs, or common people coming near us. Abbenous informed us, that the people were tabooed, and that nobody durst bring any thing to fell, not even water, till the King had paid us a visit, which he proposed to do very shortly.

We never could learn the true cause of this taboo being laid on, and which it seems did not extend to the principal Chiefs; though if we compare it to the same situation at Whahoo, under similar circumstances, there is good reason to suppose, that it is done in order to exact some tribute or acknowledgment from the people, for the privilege of trading with us.

On

O
He could tende to his cuting the real thing the real thing real tribe real

we a foun had at all his reto ta

moft

right Teer muc a be In w He a

ricul

fs, February.
ntck
ng

On the 5th of February, the King paid us his promifed vifit. He came in a large double canoe, attended by a number of Chiefs, exclusive of the men who paddled the canoe. Amongst the attendants was Piapia, who, I informed thee, Captain Portlock brought from Whahoo. It seems Piapia had taken such a liking to his situation, that he was determined to stay at Atoui, and had entirely given up his intention of going to Pritane. Indeed Captain Portlock guessed this would be the case, and on that account the more readily brought him from Whahoo. His desire to leave his native country originated, no doubt, from a love of novelty; and this love of novelty, or variety, call it which thou wilt, shews itself amongst young people, in a greater or less degree, in the most civilized part of the world.

The keen edge of this novelty was a good deal wore off, before we anchored at Atoui, and when Piapia went on fhore there, and found himfelf in the midft of his friends and relations, whom he had not feen for a confiderable time, fome of them perhaps not at all, 'tis no wonder that the little predilection he now had for his new voyage, was entirely destroyed; and that he should resolve to take up his abode with his former friends.

But to return to his Majefty:---his name, if I understood him right, is Tiara; he is a good-looking middle aged man, and favours Teereteere, King of Whahoo, whose brother, it seems, he is very much, but he appears to be a man of superior knowledge, and a better capacity. He asked many questions about the vessel: In what manner we steered her? How we managed the sails? &c. He admired the compass very much, and seemed to comprehend, that it was our guide to various parts of the world: he was particularly anxious to know which part of the compass pointed towards

February.

wards Pritane, and how far it was off: in short, he was very inquisitive; many of his questions were remarkably pertinent, and so far from being asked merely to gratify an idle curiosity, (though even then they would have been natural enough) that they manifested an eager desire of information, and evidently shewed, that the questioner was possessed of strong natural abilities.

Before his Majefty left the veffel, Captain Dixon made him a prefent of a few toes, and some beads, which pleased very much, and he told us the taboo should be taken off, and the people suffered to trade with us as before. He was as good as his word, and in a day or two, things were in their former channel, the natives bringing us hogs, taro, sugar-cane, cocoa-nuts, plantains, water, curiosities, &c. as usual.

I have before observed, that the weather was moderate and fine; and that this opportunity might be improved to the best advantage, the carpenters of both vessels were very busily employed in caulking the decks, sides, and wherever occasion required; the stern, and quarter-boards were fresh painted, and the sides paid with a composition of pitch, tar, and oil. The rigging was over-hauled, and any occasional repairs made that were found necessary; and that nothing might be omitted which could possibly conduce towards perfectly establishing the health of our ships companies, and enable us to prosecute the approaching season with vigour, an agreement was made with Abbenoue for our people to recreate themselves on shore, without being molested by the natives; he also was to provide sufficient refreshments for them, when there.

I was

which Abb

Aro 9th I

fhormy thin ende

T

I we

day' ran leng prov read muc Stai I was on shore in one of these parties of pleasure; an account of which excursion, and the sumptuous dinner provided for us by Abbenoue, shall be the subject of my next. Mean while believe me to be sincerely thine,

1787. February


W. B.

Arous, }

## LETTER XXVI.


If my memory ferves me right, I promifed thee, at the conclufion of my last, some account of an excursion I had made on shore at Atoui, and the reception I met with there. Promises, in my humble opinion, whatever the generality of the world may think, should ever be held facred and inviolable; therefore I shall endeavour to fulfil mine, in the best manner I am able.

The weather, in the morning of the 9th of February, being fine, I went along with Mr. White, and feveral of our people, to take a day's recreation on shore. When we got near the beach, the surface ran so high, that we brought our boat to an anchor two cables length from it; but our good friend Abbenoue had taken care to provide against this inconvenience, and got a number of his people ready with canoes to land us, which they did as safely, and with as much expedition, as a London Waterman could do at Tower Stairs.



M1.25 M1.4 M1.6

IMAGE EVALUATION TEST TARGET (MT-3)




STANDAM SETTINGS OF THE SETTIN

Photographic Sciences Corporation

23 WEST MAIN STREET WEBSTER, N.Y. 14580 (716) 872-4503

SIM SELECTION OF THE SE





We landed close by the fresh water river I mentioned when we suffirst came to anchor at this island, and which bore nearly North East from the ships. Before we walked into the country, Albenoue took us to a place hard by, in order to shew us what was preparing for our dinner. We here found some of his servants cleaning a very sine hog, which he told us was to be baked, together with some taro; and that he hoped there would be arcuarou, or, great plenty. We assured him there would be quite sufficient for us all, which seemed to please him greatly; and he cautioned us not to walk too far, as dinner would be ready by twelve o'clock: this he explained by pointing to the sun; after which, Abbenoue left the management of the feast to Tyheira, as he wanted to be on board the ships.

Having frequently heard our people who had been on shore speak of a village, called by the natives A Toppa, where a great number of people were commonly employed in manufacturing cloth, curiofity prompted me to walk to that place first, as I found it was not more than three miles diffant, fo that I could eafily get back by Tyhcira's dinner-time. Great numbers of the inhabitants crouded about us, when we first landed, but our people walking different ways, just as fancy or inclination led them, the natives were divided into different parties, and I was very little incommoded in my walk. One man was particularly affiduous in rendering me any little services; he not only offered to shew me the way to A Tappa, but to attend me the whole day, for a large nail: though I fully expected him to run away from me after he got his nail, which he flipulated to receive before we fet out, yet I determined to try him, and at the fame time endeavoured to fecure his fidelity, by promifing him a Matano in the evening.

The

toler here ducc prefetant mor fpac mile narr alres

cocc ter f cocc laid

> clot ed b whe eage fhac to t man the

> > ılra

The country, from the place where we landed to A Tappa, is tolerably level, and for the space of two miles, very dry. The soil here is a light red earth, and with proper cultivation, would produce excellent potatoes, or any thing that suits a dry soil; but at present, it is entirely covered with long coarse grass: the inhabitants, I suppose, finding plenty of ground near their habitations, more conveniently situated for their various purposes. So far, the space from the beach to the foot of the mountains, is about two miles in breadth; but from hence to A Tappa, it grows gradually narrower, till it terminates in a long sandy point, which I have already observed, is the West extreme of Wymoa Bay.

1787. February.

A Tappa is a pretty large village, fituated behind a long row of cocoa-nut trees, which afford the inhabitants a most excellent shelter from the scorching heat of the noon-day sun. Amongst these cocoa-trees is a good deal of wet swampy ground, which is well laid out in plantations of taro and sugar-cane.

I had laid my account in feeing their method of manufacturing cloth; but here I was miftaken; a number of our people, prompted by the fame curiofity as myfelf, were got to A Tappa before me, where "Labour stood suspended as we passed." The people slocked eagerly about us; some asking us to repose ourselves under the shady branches of trees planted about their doors; others running to the trees for cocoa-nuts, and presenting them to us with every mark of kindness and good-nature; in short, every inhabitant of the village was fully employed, either in relieving our wants, or gratifying their curiosity in looking at us.

Whilft a party of us were busied at the door of one of these kind drangers, I heard a rattling of stones, as if thrown with violence;

r-Sy. Felmary. and at the same moment all the natives ran away from us with precipitation. On turning about, I saw Tyheira coming towards us; it seems he was afraid that the people would be troublesome by crouding about us, and on that account he took this method of driving them away. This was the most convincing proof I had hitherto seen, of the very great power the Arees have over the common people. Any of the stones thrown by Tyheira were at least sufficient to have lamed any one they might happen to hit; yet the natives bore it with the most patient submission.

Tyheira informed us, that by the time we gor back to our landing-place, dinner would be ready. For this piece of intelligence, we were obliged to him; but he prefently fpoiled all, by foliciting very carneflly for a Matano: however, it was not worth while to refuse him, so he collected fix or eight nails, which fatisfied him very well for the present.

The day being very fultry, we walked leifurely back, and I returned by a different path from that I had taken, in going to A Tappa. On examining the grafs, which in most places is higher than the knee, I found it not altogether of a rough coarse fort, but intermixed with various forts of flowers, together with different grasses, of the meadow kind; so that I have no doubt, with proper management, it would make excellent hay. By the time I got on the beach, dinner was nearly ready, and a large house, which Abbenoue had for stowing away his canoes, was appropriated for our reception.

During this time, Tyheira was bufily employed in collecting our people together, which having done, he ordered dinner to be ferved up. It would have excited the laughter of a tavern-cook, in no finall

fmall thee,

refs;
of con
ufher
on a
appear
and r
mean
mony
avoid
this t
an ex
lowed
to op

I wherea cooks bly dof ma linefs refine the u

had v

Af feren fmall degree, had he feen our dinner brought in; and I can affure thee, the fight added greatly to my entertainment.

1787. February.

There were no less than four servants concerned in this business; one brought in a large calabath of water; another, a parcel of cocoa-nuts; a third, a bowl full of fine baked taro; and the last, ushered in by Tyheira himself, brought the hog, laid very decently on a large circular wooden dish. This done, the last man, who appeared to be the head cook, poured fome water over the hog, and rubbed it with his hands, letting us understand, that by this means he should make excellent gravy. This part of the ceremony we could well have difpenfed with, but it could not be avoided, without offending our hoft; and indeed our appetites, at this time, were not remarkably delicate; for my own part, I eat an exceeding hearty dinner, and I believe most of the party followed my example. All this time, Tyheira's attendants were ready to open cocoa-nuts for us, whenever we required to quench our thirst, and in short, paid every attention we could have expected, had we dined at a guinea ordinary.

I will take an opportunity of describing their method of cooking hereafter; this I can tell thee, that the hog was done to a turn, as cooks phrase it: the taro much better baked than we could possibly do it on board; and the whole repast, (if we except the method of making gravy) was managed with a degree of decency and clean-lines, little to be expected in a place so very remote from civilized refinements, and where nature and necessity alone have furnished the utensils for preparations of this fort.

After dinner I was determined to make an excustion in a different part of the country to that where I had been in the morning; and



and the valley along the river fide feeming to promife the greatest variety of any part within my reach, I fixed on that for my afternoon's ramble.

When I got on the banks of the river, one of the natives was paddling backwards and forwards in a finall canoe, feemingly for his amufement: on this it occurred to me, that a cruize by water would be an agreeable variety, and perhaps give me an opportunity of feeing part of the country on the opposite shore, and more especially, as on the side of the hill directly facing me, there was a high wooden pile, seemingly of a quadrangular form, which I withed to examine. A couple of nails engaged my new waterman, and he took me with pleasure for a passenger.

I could not prevail on the man to land me near the place I have just been speaking of; he gave me to understand, that the pile I was desirous to see was a *Morai*, or place where they buried their dead, and that he durst not go near it.

Being disappointed in my expectation of examining this burying place, I directed the man to paddle leifurely up the river, that I might have an opportunity of viewing the furrounding prospects which presented themselves to me, though these are very confined, the valley being not more than a mile over, in its widest part, and narrowing gradually as you advance higher up.

The river is not one hundred yards over, in the widest part, but in many places much narrower; it glides along in a smooth pellucid stream, scarcely perceptible, though this, I should imagine, is not the case in rainy weather, as the Eastern shore is steep and rocky.

Thefe

fti

do

of its

fay

try

jui

by

cir

rat

I h

me

II

wa

pro

ren

my

car ed faft

the

ing

pro

These rocks seem to be in a great measure covered with a thin strata of the light red earth I have before spoke of, and which, I doubt not, is washed into the river beneath by every hasty shower of rain; so that the water of this river is frequently muddy, and its stream rapid; how far it branches out into the island, I cannot say, but there is reason to suppose, from the appearance of the country, that its source is derived nearly from the center of the island.

1787. Februry.

After we had proceeded about half a mile up the river, my man jumped hastily out of the canoe, without giving me the least notice, by which means it was near being upset. I was not alarmed at this circumstance, as the water was not out of my depth; but I was rather surprised to hear Berre, Berre, called aloud, by a voice which I had some knowledge of: on looking round, I saw one of the natives making hastily towards us, through the water, and the same moment recognized the man I engaged to attend me in the morning. I had missed him during dinner time, and not seeing him afterwards, concluded he had left me; but it seems the Matano I had promised him, operated so powerfully, that he had watched my motions the whole afternoon, and now took an opportunity to remind me of his diligence in attending me, and his concern for my welfare whilst on the water.

My waterman (if I may fo call the man who belonged to the canoe) now got into her, and we proceeded up the river; he jumped out only to bale the water, which, being leaky, she made pretty fast. By the time we had cruized about two miles up the river, the afternoon was pretty far spent; this made me think of returning, especially as the valley which lies to the West of the river, and through which I must pass in my way to the beach, seemed to promise a good deal of variety.

R

The

1787. Feoruary. The land on the East fide of the river is here much easier of access, than down at the Morai; so that I might have taken a walk into that part of the country, had time permitted. This, however, not being the case, I was obliged not only to relinquish that, but also my original intention, of tracing the river to its source, though from what I could discern, the passage is not sufficiently level for canoes much farther up the country than where I was at present, and which may be called about two miles from the sea-side.

Having difinified the canoe, I went towards a firaggling village, at a finall distance from the river; here I met several of our people, who had walked up the valley amongst the plantations.

Some of them had been a confiderable distance farther up, but none so far as the river head; they confirmed me, however, in my conjecture, that it was not navigable for canoes more than half a mile higher up.

We learnt that this village was the place of Abbenoue's refidence, and were shewn several houses which belonged to him; but that he had not been on shore since the morning, having been all the day with Popote, or Captain Portlock.

There are a number of houses scattered here and there all the way, from this village to the beach; and as we walked leifurely along, the inhabitants were continually pressing us to stop a while, and repose ourselves under the trees, which generally grow about their habitations. It was evident that this was not done merely to gratify a wild impatient curiosity, but proceeded from a kindness and good-natured hospitality, which did them infinite credit. A heart-felt joy was visibly seen in the countenance of any one whose house

horabo of dea

> pla dea

> ed eitl Th the mo tan tha

the

the

the by had

cul:

out

boa

house we happened to stop at, and the whole family would croud about us, bringing cocoa-nuts to quench our thirst, fanning such of us as seemed satigued with walking, and in short, sedulously endeavouring to render us every kind office in their power.

1787. February.

The valley all the way we walked along to the beach, is entirely planted with taro; and these plantations are laid out with a great deal of judgment.

The ground is very low, and the taro grounds are entirely covered with water, and furrounded with trenches, so that they can either be drained, or fresh watered, from the river at pleasure. They are laid out in a variety of forms, according to the fancy of the different owners, whose various shares are marked with the most scrupulous exactness: these are intersected at convenient distances by raised foot-paths, about two seet wide. I should observe, that these plantations range entirely along the river-side, and the houses I have been speaking of are situated to the Westward of the extreme path. The trees, which are pretty numerous about the houses, are generally the cloth mulberry.

The houses, and whatever else I saw worthy of notice, shall be the subject of a future letter; at present I shall close the subject, by observing, that whether we regard the sound judgment and (I had almost said scientisic) skill with which these grounds are laid out, or the close attention and unremitting diligence shewn in their cultivation, in either of these points of view, they would restect credit even on a *British* husbandman.

By the time we got to the beach, the day was far fpent; our boat was already come for us, and lay at anchor much in the fame fituation

1787. February. fituation as in the morning. Great numbers of the natives were collected together on the beach; many to take their leave of us, and others were very importunate for a Matano, amongst whom was the man I engaged to attend me in the morning: he got two nails from me, with which he was perfectly satisfied, a poor reward, thou wilt say, for a long, wearisome day's attendance! However, it served to remind me of those good old English times, when the diligent labourer had the alternative of a penny, or a peck of wheat for his day's hire.

Abbenoue's people attended with their canoes, to paddle us through the furf to our boat, as in the morning, and we got fafe on board foon after fun-fet.

The pleasure I experienced during this day's excursion, is infinitely superior to any thing of the kind I ever met with; and if this imperfect account gives thee the least satisfaction, it will still heighten that of thy assured friend,

W. B.

7

atte

fref

the fath

V

fo the

buo

whi

very ligh and our

Ir and the

Atoui, }

LETTER

1787. February.

## LETTER XXVII.

HAVING given thee an account of my excursion at Atoui, I shall now return to our transactions on board.

Towards the 8th of February, the weather grew close and sultry, attended with a good deal of lightning. In the night of the 9th, a fresh breeze sprung up from the Southward; and at five o'clock the next morning, we parted our small bower cable twenty-one sathom from the anchor.

We still had a strong Southerly breeze, and an increasing swell, so that any efforts to recover our anchor would have been ineffectual; all that we could do at present was to leave two or three buoys as near as we could guess where the anchor say, the buoy which was streamed when we came to anchor being sunk.

During the afternoon and evening of the 10th, our fituation was very difagreeable: the weather was very fqually, with thunder, lightning, and heavy rain, the wind blowing strong at South West and South South West; so that if necessity had forced us to slip our cable, there was no probability of clearing the land.

In the afternoon of the 11th, the wind veered to the Westward, and grew more moderate, which lowered the swell greatly. Though the sea ran very high, our friend Long-shanks came off to us this afternoon, bringing some taro along with him; he did not fail to magnify

1787. February. magnify this piece of fervice, and was rewarded accordingly, though we were not without roots, having luckily bought a large quantity of taro before the bad weather came on.

The weather being so exceedingly unpromising, it was determined to leave this place; so at three o'clock in the morning of the 12th, Captain Portlock making signal, we weighed anchor, and made sail, stretching to the Southward with a light breeze at North West.

From the 12th to the 15th, we kept plying towards Onechow, but were prevented from making it, by light variable winds. During this time, we had close, fultry, cloudy weather.

In the forenoon of the 16th, a fresh breeze springing up at North East, we stood right for Oneehow; and in the afternoon, came to anchor in Yam Bay, in twenty-nine fathom water, over a sandy bottom; the extremes of the bay bore from South 20 deg. East to North 15 deg. East; the body of Oreehoura North 40 deg. East; and Tahoura South 30 deg. West, about two miles distant from shore.

Our grand object at this place was to recover the anchors which Captain Portlock left here; so at day-break in the morning of the 17th, the boats from both ships were sent to search for them: fortunately the weather was moderate, and the sea tolerably smooth, so that by two o'clock in the afternoon, the King George had got both her anchors on board, which was a most lucky circumstance, and more especially, as the anchor we had left at Atoui might almost be given over for lost.

2

During

cha: pret pro

Sou We thro but iflar ligh ftan boar Sou

tuni
iflan
ter's
coul
iflan
ple;
iflan

rally inte

In bety During this time, we were builty employed on board, in purchasing yams and water from the natives, who had attended us pretty numerously, and brought a good quantity of yams, which proved a very feasonable supply, most of our roots being expended.

1787. February.

About three o'clock in the afternoon, the wind shifting to the Southward, we weighed anchor, and stretched towards the North West, intending, should Southerly winds continue, to make Atoui, through the passage by Orechoura, and try to recover our anchor; but we now had fresh reason to suppose, that the wind near these islands is always variable; for from the 17th to the 23d, we had light variable winds, frequent calms intervening, so that we kept standing to the Northward and Eastward, making longer or shorter boards, as occasion required. Atoui generally bore about South South East, and Onechow, South West.

Whilst we were plying in this uncertain state, we had an opportunity of viewing the North Coast of Atoui, or that part of the island directly opposite Wymoa Bay. The shore down to the water's edge, is in general mountainous, and difficult of access: I could not see any level ground, or the least sign of this part of the island being inhabited, at least by any considerable number of people; so that there is every reason to suppose the South side of the island contains nearly the whole of the inhabitants.

During the 24th and 25th, we had moderate weather, and generally light winds; a fresh breeze at East North East sometimes intervening.

In the morning of the 26th, we worked through the passage between Oreehoura and Atoui. At noon, the extremes of the

latter island bore from North to North 58 deg. East; and Once-how West, 8 deg. South.

In the afternoon, and the whole of the 27th, we had fresh variable breezes; but the forenoon of the 28th, being fine, and the wind blowing a moderate breeze from the Eastward, we came to anchor in Wymoa Bay, in thirty-seven fathom water, over a fandy bottom.

Our motive for coming to this place was to fearch for our anchor, and the whale-boat was immediately hoisted out for that purpose; but all our endeavours were ineffectual, though we had taken exact bearings of the place where it was lost, and the water was tolerably smooth: the buoys we had left were either drifted away, or stolen by the natives.

The weather during the 1st of March was moderate and fine, so that we hoped to procure a supply of hogs and vegetables; but the inhabitants we found were tabooed, and nobody came near us except a few of the inferior Chiefs, who brought us a small quantity of taro.

We had reason to suppose, from every information we were able to procure, that the King grew tired of us, and had tabooed the people, in order to prevent any refreshments being brought on board the vessels, thinking from our frequent visits, that we intended to settle at Atoui: indeed appearances might warrant a supposition of this kind. We had repeatedly anchored on their coast; cruized backwards and forwards, in sight of their island; anchored there again; and, in short, been long enough amongst

thenr

th

at

fai

re

op

fo

fq

At Or

lea

fig

ftr ve

as

fta

W

T

pl

be wa them to encourage a suppolition, that we wished to fix our abode at this defirable fpot.

If these motives actually induced Tiara to taboo the inhabitants, and I make no doubt but they did, it confirms what I have already faid, respecting his good sense and penetration; nay, the most refined politician could not take a better method to drive away any unwelcome intruders, and whom at the same time he could not openly quarrel with, than by flarving them out---But to return:

The wind on the 2d shifting to the Westward, we weighed anchor at eight o'clock in the evening, and stood out to sea; it was very fortunate for us that we did fo, for the next day proved very fqually, with heavy rain; the wind nearly South West. At noon, Atoui bore from North North East to North 25 deg. West; and Oneehow from North 60 deg. West to 80 deg. West; about six leagues distant. The afternoon proving thick and foggy, we lost fight of both islands.

The fame foggy weather continued during the 4th and 5th, with firong Westerly gales of wind, and heavy rain, attended with a very heavy cross sea: this made us judge it most prudent to lay to, as we were not certain how the currents fet, and were unwilling to stand out far from the land.

In the morning of the 5th, we faw Atoui, which bore from West to West South West; and Whahoo, South South East. Towards the afternoon, the weather grew moderate, and the people were employed in getting in a new jigger-maft, the old one being carried away: fome iron work being required, the armourer was bufily employed about it, when a fudden roll of the thip threw

threw his anvil over-board. This was looked on as a very bad accident, as we had few toes ready made, and we knew they would be fingularly useful in our future traffic.

During the 6th and 7th, we had fresh Westerly breezes. In the morning of the 7th, Captain Dixon went on board the King George, and on his return, we steered East South East, our Captains having determined, if the wind kept to the Southward and Westward, to make Owhyhce; but all hopes of this fort quickly vanished, for in the forenoon of the 8th, the wind veered to East North East.

During the 9th and 10th, we plied to windward, expecting to find the wind still variable; but it now seemed set in for a constant steady trade, so that in the forenoon of the 11th, we gave up any intention of making Owhyhee, and stretched again to the South West.

Being favoured with a brifk, steady, Easterly breeze, early in the afternoon, we were within two miles of the North West side of Whahoo. On seeing a small village a little to the Westward, we lay to about three hours, expecting the inhabitants would bring us some hogs and vegetables, and more especially, as this was a part of the island we had not been near before, but we had only two small canoes came near us, and they bringing little or nothing, at sive o'clock we made sail, and stood to the Westward.

The extremes of Whahoo now bore from South 50 deg. East, to South 35 deg. West; distant about three leagues. Excepting the small village I have just mentioned, the North side of Whahoo appears to be uninhabited; neither is there any good shelter for a

eff.d

vel

and

at

W

crl

WC

in

Ki

the 56

W

an

ou ho

wi

eve

clo

he

air

14 up

wa

Or

fhi

€O:

veffel to anchor in; the shore is generally steep and mountainous, and in that respect a good deal resembles the North side of Atoui.

1787. March.

At seven o'clock in the morning of the 12th, we saw Atoui, and at noon, we were within a few miles of our anchoring birth, in Wymoa Bay. The weather was very fine, with a moderate East-crly breeze. We stood on under an easy sail, expecting the natives would bring us some resreshments, but not a single canoe appeared in the bay: this sufficiently confirmed our former opinion, that the King was determined to starve us from the island. At six o'clock, the extremes of Atoui bore from North 10 deg. West, to North 56 deg. East; and the North end of Oneehow, from West to West by South.

All hopes of procuring any quantity of hogs were now given up, and the only thing we waited for, previous to the profecution of our Voyage to the Northward, was a fupply of yams from Oneehow, which entirely depended on our meeting with a fleady Eafterly wind.

During the 13th, we had light variable winds; towards the evening, the fky grew black and lowering; the air was exceeding close and sultry, and the night was almost one continued storm of heavy rain, attended with violent thunder and lightning. Light airs, and intervening calms, attended us the greatest part of the 14th; but about fix o'clock in the afternoon, a fresh breeze sprung up at East North East, on which we hauled our wind to the Southward during the night, expecting at day-break to bear away for Onechow; but at fix o'clock in the morning of the 15th, the wind shifting to East South East, Captain Portlock hauled his wind, contrary to our expectation, and steered North East. At noon,

the extremes of Atoui bore from North to North 35 deg. West. During the day, we had a fine breeze at South East, and clear weather. Our latitude at noon was 21 deg. 29 min. North, and 159 deg. West longitude. At six o'clock, the North East end of Atoui bore North 42 deg. West, thirteen leagues distant; and the body of Whahoo East. The breeze continued steady all night; and in the morning of the 16th, being quite clear of all the islands, we steered due North, with a brisk Southerly gale.

Thus have we left these islands a second time, and are now standing for the American Coast, on the pinnacle of expectation. My next shall be an account of our passage thither. Adieu.

W. B.

Off Atoui, 16th March.

## LETTER XXVIII.

BEFORE I proceed with my account of our passage to the North West Coast, let me say a few words respecting our departure from Oneehow, at a time when what we had been striving for weeks to obtain, was apparently within our reach.

As the weather in the night of the 14th, and during the 15th of March, was moderate and clear, attended with a favourable Easterly breeze, which would have enabled us to come to at Onec-

าดพ

how cer may want the agr want feaf be a to 1

bree gree thu

Sou was
The
whi
more

158

I

how with ease; and as a supply of yams, which we were morally certain of procuring there, would have been highly serviceable, it may seem strange that Captain Portlock should stand to the Northward at the moment when his every wish appeared easy to be accomplished: but it should be remembered, that the weather previous to this time, had been very unsettled, and indeed we had ever found it so at Oneehow; that should we not meet with contrary winds, there was every probability of our being becalmed under the land, which would be attended with consequences equally disagreeable, as it began to be high time for us to fail to the Northward, in order to make up, if possible, for the deficiencies of last season: however, be all this as it may, the event proved this step to be extremely judicious, for the wind veering to the Southward, as I have already related, would have rendered it impracticable for us to lay at Oneehow. To return now to our Voyage.

During the former part of the 17th, we had a ftrong Southerly breeze, with frequent showers of rain. In the afternoon, the wind grew light and variable. The night was squally, attended with thunder, lightning, and constant rain.

In the morning of the 18th, we had a heavy gale of wind at South South East, with a heavy swell, and constant rain. This was the first fair gale we had met with since our leaving England. The gale continued during the day and greatest part of the night, which being very dark, we lay to, and made sail at five o'clock in the morning of the 19th, the weather being pretty moderate. Our latitude at noon was 27 deg. 24 min. North; and the longitude 158 deg. 17 min. West.

From

From this to the 23d, we had little variety, the wind fresh and variable, with cloudy weather. Our latitude at noon on the 22d, was 29 deg. 10 min. North; and the longitude being the mean of several sets of lunar observations, 158 deg. 27 min. West.

On the 24th and 25th, we had frequent fqualls, attended with rain; the wind shifting from East South East to South South West; the weather thick and foggy.

The 26th was moderate. Our latitude at noon was 34 deg. 59 min. North; and our longitude 159 deg. 30 min. West. Contrary to our expectation, the fog cleared up on the 27th, and we had clear, moderate weather, with a fine Southerly breeze, which continued till the 29th, in the evening, when a fresh gale of wind came on from the Westward, with frequent showers of rain, and thick foggy weather. We have constantly remarked, that South Westerly winds, in these latitudes, viz. from 30 to 60 deg. North, never fail to bring thick fogs along with them.

In the morning of the 30ft, the weather grew moderate. Our latitude at noon was 39 deg. 23 min. North; and the longitude 154 deg. 23 min. West. During the afternoon, we had light variable airs, and cloudy weather. Towards the evening we saw several pussins, and a young seal came along-side, which clearly indicated, that land could not be far off: indeed when we sailed last to the Northward, and nearly in the same situation, we were convinced, from similar circumstances, that there must be land not many leagues from us; but it was our misfortune, both at that time, and the present, to have such thick, foggy weather, that had we sailed within ten miles of high land, we should have passed it unseen.

From

gen wea deg Th the

and dive

1

the to to for deg

the fever is t

and the an From the 1st to the 4th of April, we had little variety; the wind generally blew fresh from South South East to South West; the weather wet and hazy. Our latitude at noon, on the 3d, was 44 deg. 4 min. North; and the longitude 151 deg. 59 min. West. The nights being very dark, we generally lay to, and made sail in the morning at day-break.

f

1787. April.

On the 7th, at noon, our latitude was 47 deg. 21 min. North; and the longitude 148 deg. 39 min. West; we saw several gulls, divers, and various other species of birds; sea-weeds also frequently passed us.

In the afternoon of the 8th, we had a fea-lion playing about the vessel. From the 5th to the 9th, the wind was light, and chiefly to the Northward; but in the morning of the 9th, it shifted to South West, with moderate weather, squalls of hail and sleet sometimes intervening. Our latitude at noon, on the 12th, was 52 deg. 46 min. North; and the longitude, being the mean of some lunar observations, 145 deg. 43 min. West.

From this to the 16th, we had little variety; fresh variable winds and frequent squalls of snow and sleet intervening. We here found the variation of the compass 19 deg. Easterly. The weather was severely cold,, the thermometer on the 16th being at 25 deg. which is two and half lower than it ever was during Captain Cook's last Voyage, though he sailed as far as 72 deg. North latitude.

On the 16th, at noon, our latitude was 58 deg. 9 min. North; and the longitude 149 deg. 23 min. West. From this to the 18th, the weather was so thick and hazy, that we were not able to get an observation; and as it was impossible to see land at any distance,

1787.

tance, we plied occasionally, it being uncertain how far we were from the American Coast.

In the afternoon of the 18th, we had a sudden squall from the Westward; but our fails being handed in time, we did not receive the least damage. The wind blew a fresh gale the greatest part of the night; but in the forenoon of the 19th, it moderated, and the weather grew clear enough for us to get a meridian altitude, which gave 57 deg. 41 min. North latitude.

From the 20th to the 22d, we had thick hazy weather, with frequent squalls, and almost constant snow and sleet, the wind generally blowing fresh at South East, and South South East. Our latitude, by account at noon on the 22d, was 59 deg. 1 min. North. This made us ply with caution, as we were certain the coast could not be far off; and the weather was so very hazy, that we could not fee land a league from the veffel.

In the morning of the 23d, the weather grew tolerably clear. Our latitude at noon was 59 deg. 9 min. and the longitude 147 deg. 55 min. West, being the mean of two sets of lunar observations. At one o'clock we faw land, bearing from North East by North to West, ten leagues distant. At seven in the evening, we perceived the land to the Westward to be Foot Island, and that to the Eastward, Montague Island; so that we were standing well for the paffage into Prince William's Sound, which we in vain attempted to make, when last on this coast. At sun-set, the entrance bore North 14 deg. East; and the South East part of Montague Island North 32 deg. East, about five leagues distant. The wind being light and variable, we firetched to the Eastward during the night; and in the morning of the 24th, a moderate breeze fpringing up from

fre

fa ! Ot

lor

deg

wa

pa wi

1110

in

tuc

alt

No po

the

So

wa

wa

frc

Ιv

tha

Sco

Mo

from the Westward, we set all sail, and stood right in for the passage. At noon we were right in the entrance of the channel. Our observation gave 59 deg. 47 min. North latitude; and the longitude was 147 deg. 52 min. West.

1787. April.

This place is laid down in Captain Cook's general chart, in 59 deg. 36 min. North latitude, which is eleven miles to the Southward of our observation, on which account, our gentlemen were particularly correct in taking their altitudes, and being favoured with a remarkably clear horizon, were able to determine the latitude to a certainty. This convinced Captain Dixon of the error in the chart above-mentioned, and evidently shewed, that the latitude had been fettled by angles carried on from the sun's meridian altitude at a distance.

The land in this fituation bore from North 34 deg. West to North by East; Green Islands North; distant from the South East point of Montague Island two miles. The breeze dying away in the afternoon, and there being no probability of our reaching the Sound, we stood into a deep bay, which now opened to the Eastward, and let go an anchor about five o'clock, in twenty-four fathom water, over a muddy bottom; the extremes of the land bearing from North West to South West.

Once more are we arrived at the bufy feene of action; and here I will take my leave of thee for the prefent, with a fincere wish, that we may not verify the old adage, "The mountains labour," &c. Thine ever,

Т

W. B.

Montague Island, 3

e

c f

1

ŀ

LET-

1787 April.

## LETTER XXIX.

LEFT thee at the conclusion of my last, immediately on our coming to anchor, and I doubt not by this time, thou art impatient to be acquainted with our proceedings. As I know nothing more disagreeable than a state of suspence, I will immediately endeavour to relieve thee from it, in the best manner I can.

It feems, Captain Portlock's motive for coming to anchor, as already mentioned, was a fight of two canoes, at fome diffance up the bay, which gave him reason to expect meeting with inhabitants, and consequently that some business might be done; a thing we were most particularly anxious about, as this, our last season, was already flipping away.

In the evening of the 24th, five canoes came along-fide us, but brought no furs, or traffic of any kind. They faluted us by extending their arms, and a frequent repetition of the word Lauleigh, generally laying a great emphasis on the latter fyllable. This we understood as a friendly falutation, and returned it by fimilar gefticulations, and a repetition of the word Lauleigh. On our enquiry for Notooneskuck, which is the name they use for sea otter's f in, they immediately pointed towards Prince William's Sound, repeating the words "Nootka Notooneskuck," plenty, very frequently, and in the most earnest manner. Some dogs we had on board, hearing strangers about the ship, ran upon the gun-wale, and began to bark at them, on which the Indians directly called oit, "Towzer, Towzer, here, here," whiftling at the fame time, after

the

th

ve id at

of

th

la ca

Ы

fr

ſh

fo

m

ev

tra

th

Sc

th

co

100

th

11

the manner used to coax dogs in England. We were pretty much puzzled to account for these circumstances, though it appeared very evident, from these people speaking English, and having some idea of our manners, that an English vessel either lay in the sound at the present moment, or had been there very recently; but none of us could guess at the meaning of Noetka, though they repeated that word much oftener than any of the rest.



These canoes were covered with skins, the same as we had seen last season in Cook's River: three of them were built for two men each, and the two others held only a single person.

The ears of these Indians were ornamented with plenty of small blue beads, but these, we had reason to suppose, were procured from the Russians, as some knives and iron weapons which they shewed us, were evidently of Russian manufacture.

Early in the morning of the 25th, our boats were fent on shore for wood and water, both which were very easily procured. In the mean time, our Captains went all round the bay, and examined every adjacent creek and inlet, but found no inhabitants, nor any traces of recent habitations in this part, which made us conclude, that our visitors were only a hunting party from Prince William's Sound; however, we made them some trisling presents, hoping, that it might induce them not only to bring us furs, but also encourage their neighbours to follow their example: they seemed perfectly satisfied with the trisles we gave them, and told us, that they would return soon and bring Notonesshuck, plenty.

We waited till the 28th, with the greatest anxiety, in hopes that the Indians would return to trade with us; but in this we were diap-

1787. April. disappointed, so that it was determined to leave this bay the first fair wind,

At four o'clock in the morning of the 29th, a breeze fpringing up at South West, we unmoored, and stood out of the bay, but had scarcely reached the channel, which leads up into the found, when we were becalmed, and the tide being against us, we were obliged to get the boats a-head, in order to tow the vessels in again, taking care, however, to come to as near mid-channel as was consistent with our fafety. At ten o'clock we let go an anchor, in twenty-three fathom water, over a muddy bottom, the extremes of the bay bearing from North 40 deg. West to South 39 deg. West, a mile distant from shore.

The weather during the 30th, was moderate, the wind light and variable; no Indians came near us, so that what faint hopes we had hitherto entertained of their return, now entirely vanished.

This bay abounds with wild geefe and ducks, but they were fo very fly, that we could rarely come within musquet shot of them. There are also great numbers of gulls; some eagles of the whiteheaded species, and great plenty of smaller birds, of various kinds, such as fand-pipers, snipes, plovers, &c. &c.

Our hooks and lines were generally over-board, but the only kind of fith we caught was a fort greatly refembling a flounder, and called by the failors fand-dabs. The other marine productions found here, are muscles, cockles, clams, crabs, and star-fish. I should not omit, that one of our people, in fishing with hook and line, caught a very remarkable subject, which I suppose to be a species of polypus: it seemed to be both of an animal and vege-

lo

A re W

Ol

a bo

uj

th th

an M Ifi

m

fo to in

177

table substance, and adhered to a small switch about three feet long.

1787. May.

The wind still continuing light and variable, early in the morning of the 1st of May, both our Captains went in the whole-boats, on a survey, and Captain Portlock left orders with Mr. Macleod to weigh anchor during his absence, if the wind proved savourable. A number of the people from both vessels had liberty given to recreate themselves on shore; but a breeze coming on at South West, at eleven o'clock a signal was made for the people to come on board. At two o'clock we unmoored, and made sail, standing up the channel towards Prince William's Sound. At fix o'clock, being close in shore, and the wind lessening, we came to anchor in a bay to the Eastward, in twenty-one sathom water, over a muddy bottom. At ten o'clock in the evening, our Captains returned; they had met with no surs, and seen but very sew Indians, and those at a considerable distance from the place where we lay.

During the night we had light variable airs; but at ten in the morning of the 2d, a breeze coming on at South West, we weighed and made sail, standing for the channel, betwixt the Green and Montague Islands. By six o'clock in the afternoon, the Green Islands were on our larboard beam. This passage is dangerous in the night, or in bad weather, the channel not being a mile in the broadest part free from sunken rocks. In this situation we had soundings from twenty-sive to six fathom water, over a sandy bottom. Our breeze dying away, at seven o'clock we let go an auchor, in thirteen fathom water; but sinding we were situated very near a sunk rock, we hove it up again, and a light breeze springing up, we were enabled to get into a bay in Montague Island. At nine o'clock



o'clock we again came to, in thirteen fathom water, over a muddy bottom, mooring the ship with the kedge and stream cable.

During the greatest part of the 3d, the weather was moderate; but in the night, a strong gale of wind came on, at North West, which making the vessel ride very heavy, and labour much, we unmoored ship at fix o'clock in the morning of the 4th, and began to warp towards the head of the bay. In the afternoon we came to with the best bower, in eight fathom water, and moored the vessel with the stream cable, to a tree on shore.

ſ

b

S

f

V

h

11

t]

h

tl

It was the intention of our Captains, the first secure harbour we came into, to haul the vessels on shore, in order that their bottoms might be thoroughly scrubbed, and a fresh coat laid on. This place being peculiarly fit for the purpose, ear's in the morning of the 5th, the King George was hauled on shore, and the people immediately set to work in scrubbing and cleaning her bottom; the carpenters were employed in repairing the damaged sheathing. Mean while, it not being prudent for both vessels to be on shore at the same time, our people were busily employed; some in clearing the hold, and over-hauling the provisions; others were sent on shore to fill water; and the coopers were employed in repairing some butts, and other casks that were faulty.

Whilif all this business was going forward, with every exertion in our power, in order that nothing might be left unattempted, nor any opportunity lost that we could possibly lay hold of, towards facilitating our grand object, early in the morning of the 5th, Captain Dixon took our whale boat, together with the King George's long boat and whale boat, all well manned and armed, in order to trade

trade in the adjacent found, or wherever he judged it likely to meet with inhabitants.

1787. May.

On the 6th, our cooper was employed in making fpruce beer: as we expected to have frequent opportunities of supplying ourfelves with this wholesome beverage on the American Coast, we brought out a quantity of yeast in bottles, prepared by a Mrs. Stainsby, of London; and it would be doing her injustice not to say, that the yeast was now found to answer our most sanguine expectations, in working the spruce, being equally good as when first brought from England. The people were busied in bringing water from shore, and stowing it away in the hold, which, by this time, was compleatly over-hauled.

On the 7th, the King George's bottom being nearly compleated, we firuck our top-masts, and got every thing clear for hauming our vessel on shore.

The tide ferving at four o'clock in the morning of the 8th, we hauled on the graving bank. At eight o'clock we began to ferape her, and having cleaned one fide, we breamed her, paying her afterwards with a composition of bil, tar, flush, and chalk, this being the best coat we had in our power to lay on. At five in the afternoon, being nearly high water we swung her, in order to clean the other fide: we scraped it on the 9th, but the weather proving wet and unfavourable, the could not be completed; so that what hands could be spared, were sent on shore to cut wood.

Early in the morning of the 10th, Captain Dixon returned with the boats. As this excursion was attended with several interesting circum1187. May circumstances, I shall give thee an account of it in the Captain's own words, as copied from his journal:

"This morning, the 5th, I went with the two whale boats, and the King George's long boat, in order to fearch for Indians, and, if possible, to purchase some furs. My intention was to make Hinchinbrooke Cove first, and from thence proceed to Snug Corner Cove, as I knew they were the most likely places to meet with inhabitants. Bad-weather coming on, as eight o'clock I put into a cove in Montague Island; but towards nine o'clock, the weather clearing up, I proceeded round the North East end of the island into a large bay: here I found some Indians on a hunting party, who gave me to understand, that they belonged to Cape Illinchinbrooke. It being late in the afternoon, I came to an anchor for the night in the long boat, and made the whale-boats fast, one on each side.

" As the Indians did not leave us when night came on, I ordered fix hands to keep watch, and the remainder to have their arms ready, so that I might call them at a moment's notice. The Indians sculked about us till near two o'clock, waiting, no doubt, for an opportunity to cut the boats off, but finding us attentive to all their motions, they then left us.

"At four o'clock in the morning of the 6th, I weighed, and stood over for Cape Hinchinbrooke, where I came to anchor at half past ten. At this place I found several Indians, and purchased a few sea otter skins. The Indians frequently pointed towards Snug Corner Cove, and endeavoured to make me understand, that a vessel lay at anchor there. Though this circumstance strongly excited my curiosity, and made me particularly anxious to know when

ther

tl

ti:

ſŧ

be

if

w

di

en

in

lea

bυ

th

ho th

 $\mathbf{C}$ 

loı

tal

arı my

cei

far

 $D_{l}$ 

Ca

at

ther this piece of intelligence was true, yet the day being by this time far fpent, I determined to keep my present situation during the night, as the weather was very unpromising; so that our standing for Snug Corner Cove, under such circumstances, would be attended with some degree of danger and difficulty.

1787. May.

- "A strict and vigilant look-out was more necessary this night, if possible, than we had found it the preceding one. The Indians whom I had traded with for furs, during the afternoon, were a different tribe from that I met with in the bay at the North East end of Montague Island: their behaviour was very daring and insolent, though they did not directly attack us, and they did not leave the boats till day-light the next morning. I make no doubt but that a sight of the various articles I had brought to trade with these people, occasioned them to lurk about us the whole night, in hopes of obtaining a booty, but finding themselves disappointed, they paddled away, seemingly much discontented.
- "Early in the morning of the 7th, I fet off for Snug Corner Cove; but the wind during the whole day being very light, the long boat made little way, fo that the whale boats were obliged to take her in tow: this retarded my passage so much, that I did not arrive in the cove till eleven o'clock in the evening. Contrary to my expectation, I found no vessel in the cove, neither did I perceive any of the inhabitants; notwithstanding which, I ordered the same strict watch to be kept as before, well remembering, that the Discovery was boarded by the natives in this very cove, during Captain Cook's last Voyage, in open day.
- " During the night, none of the inhabitants came near us; but at day-light in the morning of the 8th, two Indians came along-

fide in a canoe, and gave me to understand, that there was a ship at no great distance; at the same time they offered to conduct me to her for a string of beads. Glad to accept this proposal, I willingly embraced their offer, and set off with the whale-boats, leaving the long boat at anchor, as I was assaid she would only retard my progress, and I was exceedingly anxious to know, whether there really was a vessel in this part, or that the Indians had been amusing me with a salse report.

"I had not got far before the weather grew very bad, and my guides gave me the flip: however, I continued the fearch along fhore till twelve o'clock, by which time I had got into the entrance of a large bay, and the weather growing very fqually, with heavy florms of fnow and fleet, I thought it most adviseable to return to the long boat, where I arrived about three o'clock.

"At half past fix o'clock, fix canoes came into the cove where we lay, and told me there was a ship not far off, to which they were going, and offered to shew me the way: the weather was then very bad, but as they were going up the inlet, and not out to sea, as my guides had done in the morning, I set out with them in my own whale-boat, leaving the other whale-boat, and the long boat, in the cove.

"At ten o'clock in the evening, we arrived in the creek where the vessel I so much wished to see lay. I sound her to be a snow called the *Nootka*, from Bengal, commanded by a Captain Meares, under English colours.

"I learnt from Captain Meares, that he had failed from Bengal in March, 1786, and that he touched at Oonalalka in August.

From he a p Ea a f

Fr

m

be

Co W

his

am the nu rer Ca

> cor fat

the

no ing

an

From thence he proceeded to Cook's River, which he intended to make by way of the Barren Islands; but the weather at that time being thic! and hazy, he got into Whitfuntide Bay, through which he found a passage into Cook's River. In this straight he met with a party of Russian settlers, who informed him, that the land to the Eastward of the straight is called by them Codiac, and that they had a settlement there; likewise that two European vessels were then at anchor at Codiac, and that they had lately seen two other ships in Cook's River. This intelligence induced him to steer for Prince William's Sound, where he arrived the latter end of September.

"He had wintered in the creek where I now found him, and his vessel was still fast in the ice. The scurvy had made sad havock amongst his people, he having lost his Second and Third Mates, the Surgeon, Boatswain, Carpenter, Cooper, Sail-maker, and a great number of the foremast men, by that dreadful disorder; and the remaining part of his crew were so enseebled at one time, that Captain Meares himself was the only person on board able to walk the deck.

"It gave him very great pleasure to find two vessels so near, who could affift him in some measure in his distress; and I had no less satisfaction in assuring him, that he should be furnished with every necessary we could possibly spare. As Captain Meares's people were now getting better, he defired me not to take the trouble of sending any refreshments to him, as he would come on board us very thortly in his own boat.

"I left the Nootka at three o'clock in the morning of the 9th, and got to my boats about eight: at ten o'clock I weighed, and flood down for our fhips, being now convinced, that there was no profpect

1787. May. 1787. May prospect of my meeting with any furs of consequence. Towards noon it grew nearly calm, and the whale boats were obliged to take the long boat in tow.

"Whilst we were proceeding in this manner across the sound, fome canoes joined us, and one of the Indians had a few sea-otter skins, which he offered to sell. Happening to cast his eyes on a frying-pan, which my people in the long boat had to dress their victuals with, he requested to have it in barter; accordingly, it was offered him, but he absolutely refused to take it entire, and desired us to break off the handle, which he seemed to regard as a thing of inestimable value, and rejected the bottom part with contempt.

"Towards fix o'clock, the wind freshening, the whale boats were cast off, and soon afterwards the weather grew very rough, with constant snow and sleet, which occasioned the boats to separate. The night was very stormy, and I did not get on board my own vessel till four o'clock in the morning of the 10th. The King George's boats arrived nearly about the same time."

About eleven o'clock in the forenoon of the 10th, Captain Meares, accompanied by Mr. Rofs, his First Mate, came in their own boat on board the King George, bringing feveral bags of rice along with them, to exchange for various refreshments, which they stood greatly in need of.

From them we learnt, that the Fur-trade on this coast had been carried on from different parts of the East Indies for some years.

They

bu

and pu:

fev

pro

if r

age

exp

wii

rela Me

wei

gre

(

con

ing ule

ext

Chi

nig

kin

fuel mit

MIe:

am lute this They told us various ftories respecting their success in trade, but on these much reliance was not to be placed, as the Captain and Mate seldom agreed in their accounts: at one time, they had pure assed two thousand sea-otter skins; at another, not more than seven hundred. This, however, is pretty certain, that they had procured a considerable quantity of valuable furs, and these chiefly, if not altogether, in Prince William's Sound.



It was Captain Meares's intention to have compleated his Voyage in twelve months; but the frost setting in sooner than they expected, had unavoidably detained them in the sound during the winter. The great loss they sustained by sickness has already been related; unfortunately when the remaining part of Captain Meares's crew were weak and enseebled to the last degree, they were greatly distressed for such and for some time it was with the greatest difficulty that they got wood on board for their daily use.

On our enquiring whether the feurvy, unattended with any other complaint, had made fuch fatal havock amongst the people belonging to the Nootka, we were informed, that a free and unrestrained use of spirits had been indiscriminately allowed them during the extreme cold weather, which they had drank to such excess about. Christmas, that numbers of them kept their hammocks for a fortnight together; add to this, their liquor was of a very pernicious kind, so that there is reason to suppose its effects, when drank to such an extreme, were not less fatal than the scurvy itself. Admitting this to be the case, it surely was ill-judged in Captain Meares to suffer such hurtful excesses amongst his people; and I am afraid that a scanty supply of the various antiscorbuties absolutely necessary for these voyages, put it out of their power to check, this cruel disorder, so often fatal to sea-faring people.

In the forenoon of the 11th, Captain Meares and Mr. Rofs left us. They were supplied with what flour, fugar, molasses, brandy, &c. we could possibly spare; and in order to render them every affistance in our power, Captain Portlock spared Captain Meares two seamen, to affist in carrying his vessel to Sandwich Islands, where he proposed going as soon as the weather permitted.

We now were no longer at a lofs to know what the Indians we faw in the first bay meant by pointing towards Prince William's Sound, and repeating the word Nootka; neither did we any longer wonder at their coaxing our dogs, and speaking English, as they are exceedingly articulate in their pronunciation, and one of them it seems. had been on board the Nootka several weeks. But to return to our business on board.

Towards noon on the 10th, the weather growing pretty moderate, we compleated our bottom, and in the afternoon, hove to our moorings. We were busied on the 11th in stowing the hold, and getting in wood and water. The armourers of both ships had a tent on shore, and were busily employed in making toes, our anvil being lost; we likewise got in about a ton of stones for ballast, swayed up our top-masts, and set up the rigging. The 12th was taken up in compleating our water, and getting every thing ready for sea.

Here I shall leave thee for the present. Happy shall I be to fend thee a more favourable account of our good fortune in my next, than I have been hitherto able to do. Thine affuredly,

Montague Island, }

W. B.

LETTER

mo it we directly boat the of of the there ips

fet of per Soo ther thin trad

fam

plea

T ligh

1787.

# LETTER XXX.

Our last feason on the coast being now advancing very fast, a separation was agreed on as the most likely means of promoting our success for the remaining part of the year; accordingly, it was determined to send Captain Portlock's long boat, under the direction of Messirs. Hayward and Hill, to trade in Cook's River. The King George was to stay in Prince William's Sound, till the boat's return, and our vessel was to fail for King George's Sound, at the same time, keeping well in with the coast, that no opportunity of collecting Furs might be lost: this distribution of ourselves, then wilt perhaps say, was judicious; and indeed it was high time for us to strain every nerve; for what with finding ourse' es anticipated at this place, and the great probability of being served the same at King George's Sound, our best prospects were far from pleasing.

In the afternoon of the 12th of May, Messrs. Hayward and Hill set out in the long boat for Cook's River, taking with them a proper assortment of articles necessary for trading with the natives. Soon after they were gone, two canoes came along-side us, one of them with eight people in her, the other three, but brought nothing; however, they promised to come next day, with plenty of trade, accompanied by their Chief.

The morning of the 13th was fine and clear, but the wind being light and variable, and there being a possibility of the Indians returning,

turning, five of our people were fent, with the Boatswain in the whale boat, on a fishing party, having orders not to lose fight of the ships, and others had liberty to recreate themselves on shore.

About one o'clock, we had the pleasure of seeing two large canoes, and several small ones, full of Indians, come round the North East point of the bay. When they came in sight of the vessels, they began to sing, keeping regular time with the strokes of their paddles in the water: their singing seemed to be in a great measure directed by the Chief, and the cadence was not without some degree of harmony.

When they came along-fide the King George, they were profuse in their friendly salutations; at the same time their Chief, whose name was Shanway, shewed a letter for Captain Portlock, which came, he said, from the Nootka, on which he was admitted on board, together with a number of his people.

It feems the hunting party we faw at our first coming in, on the 24th of April, belonged to old Shanway's tribe; these people lived near Snug Corner Cove, and on their return had acquainted Captain Meares, that they had seen two ships at anchor a great distance down the channel; on which he immediately wrote the above-mentioned letter, without knowing whom particularly to address it to, and gave it to the Indians, who promised to return back to us immediately; but these trusty messengers never found their way till now, when the letter was of no consequence.

Captain Portlock's motive for admitting Sharway's people on board, was from a supposition that such an indulgence would encourage them to trade more freely; but to his great mortification,

2

la

W

b

fe

fa

fo

p

ai

ni

hi

av

ft

ca

ed

W

va fle

be

af

ın th

di:

dia

pl

ke foon found that traffic did not induce them to come near him, what little trade they brought being mere refuse, and that their bringing the letter now was only for an opportunity to get on board, in order to fleal every thing which lay in their way. I could fee most of their transactions from our quarter-deck, and must fay, they were managed with a good deal of art. Shanway, and fome of his attendants endeavoured to amufe the King George's people with finging and dancing, whilft others traverfed the decks, and threw every thing which came in their way to their companions in the canoes. Captain Portlock was presently aware of his guests thievish disposition; but being unwilling to drive them away by force, he stationed his people in different parts of the veffel to watch their motions: notwithstanding this precaution, they stole a number of articles, and got them unperceived into their canoes. Whenever they were detected in a theft, they relinquished their booty with the utmost unconcern; but when any thing was once in their possession, it was with difficulty they were prevailed on to restore it. At first, the only articles they attempted to fical, were iron and cloaths; but finding themselves watched, they became indifcriminate plunderers, and feized on every thing in their power.

C

S

t

Having fatisfied their curiofity, and found their depredations put a ftop to, old Shanway and his people left us about five in the afternoon. Our whale-boat, at this time, lay at anchor about two miles diffant from the veffels, the people in her bufy fifthing, which the Indians happening to fee, as they puddled out of the bay, they directly made up to them. This alarmed Captain Portlock, who all along had been attentive to Shanway's motions, and he immediately manned his whale-boat and yawl, and went off to our people's affiftance, being apprehensive not only for the boat, but that

1787. Nlay.

their lives would be in danger, as the Indians were well armed with knives and spears: our yawl was also dispatched to assist, if necessary; and Captain Dixon, at the same moment, fired a swivel, the report of which, we could see, alarmed the Indians, who immediately paddled off with precipitation.

When our people came on board, we found our fears for their fafety were not groundlefs. The Indians had attempted to fteal their anchor, and had actually taken feveral of their fifthing-lines; nay, one of them attempted to run his spear through a young fellow, because he refused to give up his line, but was prevented by Shanway, who, fortunately for the people, was, it feems, of a pacific disposition, and contented himself with plundering in quiet.

These were sufficient cautions to us in future, not to trust any Indians, even to come on board: indeed Captain Meares had informed us, that a ship from China had a quarrel with the inhabitants of King George's Sound, in which several of the Indians lost their lives; and that the natives afterwards traded with as much unconcern as if nothing had happened.

Our fifling party had tolerable fuccess; they caught a large quantity of fand-dabs, and a few rock-fish.

The birds and marine productions here are much the fame as in the first bay we anchored in; and it is probable there may be falmon farther on in the season, when the heat of the sun, by melting the show, causes fresh water rivulets; but at this time, it had searcely made any impression on that dreary element; and the surrounding prospect teemed with all the horrors of winter. The night-

night-tides flow here much higher than in the day-time, though I cannot fay, with any degree of certainty, how high they rife.

1737. May.

We now waited with an anxiety bordering on impatience, for a fair wind to carry us from this place, and a light breeze fpringing up at South Eaft, at four o'clock in the morning of the 14th, we weighed anchor and stood out of the bay. Towards noon, the wind veered to South West, which was quite favourable for our standing up the channel into Prince William's Sound. By noon, we had the North point of Montague Island in fight, bearing North East: our observation gave 60 deg. 23 min. North latitude; and we found the variation of the compass 29 deg. 46 min. Easterly.

In the afternoon, the breeze freshening, Captain Dixon went on board the King George, to take leave of Captain Portlock, as we were drawing near the place where it was agreed for us to separate. At seven o'clock he returned on board, and we hoisted in our boats, parting company with our colours slying, and three hearty cheers. Captain Portlock steered for Hinchinbrooke Cove, and we kept standing for the passage between Cape Hinchinbrooke and Montague Island. During the night we had the wind at North West, still blowing a moderate breeze.

At four o'clock in the morning of the 15th, Cape Hinchin-brooke bore North West half West, about eight leagues distant, and the land to the Northward North 35 deg. East; the extremes of Montague Island bore from South 55 deg. West, to West North West. We sounded in thirty five fathom water, over a fandy bottom. At eight, Cape Hinchinbrooke bore North 63 deg. West. During the former part of the day, the wind lessened, and at noon

#### A VOYAGE TO THE

1787. May. we had light variable airs. Great numbers of whales were feen in almost every direction, but particularly towards the land. Our meridian altitude gave 59 deg. 48 min. North latitude. Cape Hinchinbrooke bore North 65 deg. West, about twelve leagues distant, and the South West point of Montague Island South 63 deg. West.

ſp

en

tro

th

tic

14

wi N

fre

di

ni

O:

ha

N

ar

as fo

 $\mathbf{a}$ :

bi

er

At feven in the afternoon we saw Kaye's Island, which bore North 40 deg. East; we still had light airs, with intervening calms. Our latitude on the 16th, at noon, was 59 deg. 28 min. North; and the longitude 145 deg. 20 min. West. Kaye's Island bore North 12 deg. East. We had soundings from fifty to eighty sathom water, over a muddy bottom. In the evening, the wind shifting to the Eastward, we tacked at ten o'clock, and stretched to the Southward during the night. We sounded at midnight, with a line of 140 fathom, but sound no bettom.

During the 17th and 18th, we had light variable winds, with intervening calms; the weather tolerably fine. In the afternoon of the 18th, we faw Mount St. Elias, which at eight o'clock bore North 29 deg. East; and the South point of Kaye's Island West.

In the afternoon of the 19th a strong breeze came on at East North East, and a heavy swell set in from the Southward. This occasioned us to double-reef the top-sails; but towards evening, the weather grew moderate.

The greatest part of the 20th, we had light bassling winds, with frequent calms; our latitude at noon was 50 deg. 9 nm. North; and our longitude 143 deg. 34 min. West. Mount St. Elias bore North by East. At eight o'clock in the evening, a breeze luckily sprung

fprung up from the Westward, attended with clear weather, which enabled us again to stand in for the coast, which in this situation trends nearly East and West.

1787. May.

The weather in the forenoon of the 21st was thick and hazy; the wind still blowing a moderate Westerly breeze. Our observation at noon gave 59 deg. 21 min. North latitude; and longitude 141 deg. 34 min. West. At eight in the evening we hauled our wind to the Northward, on seeing a low point of land, which bore North 40 deg. East; and the extremes of the land in sight bore from North 32 deg. West, to North 76 deg. East, about four miles distant. It not being prudent to stand for the shore during the night, at nine o'clock we tacked, and stretched to the Southward. On sounding, we had sixty sathom water, over a muddy bottom.

Early in the morning of the 22d, we tacked and stood to the Northward, but unfortunately had light variable airs, and thick hazy weather; however, at nine o'clock we saw land bearing from North West by North to East North East; and there being every appearance of an inlet, Captain Dixon determined to examine it, as there was a probability of finding inhabitants, and consequently some trade might be expected.

Light airs, and intervening calms the whole day, prevented our getting in with the land; the weather at the fame time being thick and hazy. We had foundings from feventy to eighty-five fathom; water, over a muddy bottom.

At half past two o'clock in the morning of the 23d, a light breeze springing up from the Eastward, we stood in for the Westermost point of land, which was then about five miles distant. At four

four o'clock, being within two miles of fhore, we founded in forty-two fathom water, over a bottom of foft mud. 'The morning proving very thick and hazy, at fix o'clock the whale-boat was hoisted out, and Mr. Turner, our Second Mate, fent into a bay, which bore North North East, to look for anchoring ground. Soon after the boat was gone, we perceived a fingle canoe with one person in her, who seemed to be fishing at the entrance of the bay. We were greatly elated with this fight, as there was now a certainty of finding inhabitants in the adjacent harbour.

At eight o'clock Mr. Turner returned, and reported that he had found an excellent harbour, and feen a number of inhabitants. The breeze dying away, our yawl was hoifted out, and fent a-head with the whale boat, in order to tow the veffel into the bay; but by ten o'clock we found that all our towing was to no purpofe, the tide running ftrongly againft us. On this we immediately began to warp up the bay, but this got us a-head very flowly, as we had from forty-five to fifty fathom water, and as we advanced further into the bay, our foundings increased.

The fituation Mr. Turner had pitched on for us to anchor in, was round a low point to the Northward, about three miles up the bay; but finding it impracticable to get there by day-light, though every possible exertion was made to effect it, we came to at eight o'clock, with the finall bower, in fixty-five fathom water, over a muddy bottom.

Our prospects now seem to brighten. Thou mayest depend on having an account of our success at this place the earliest opportunity. Thine, &c.

PORT MULGRAVE, 24th May.

W. B.

LET-

and deg the fide am

whi wid

I

firf

ftru

fini

for from this thin chief

fitu Tu ten

# LETTER XXXI.

 $\mathfrak{a}s$ 

d. ie

d

s.

d

ıt

e

n

HE extremes of the bay we came to anchor in, the evening of the 23d of May, bore from West to North 42 deg. West; and the point round which our intended harbour lay, North 20 deg. East; our distance from the shore less than a mile. During the time we were warping into the bay, several canoes came alongside us. We accosted the people with some of the words in use amongst the natives of Prince William's Sound, but they had not the least idea of their meaning: indeed it was pretty evident at first sight, that these people were a different nation, from the construction of their canoes, which were altogether of wood, neatly sinished, and in shape not very much unlike our whale-boats.

To the Southward of our present situation was a narrow creek, which appeared to lead a great distance into the country, and widened as it advanced in shore.

Early in the morning of the 24th, we saw a number of the natives on the beach, near the entrance of this creek, making signals for us to come on shore: a smoke was also seen, which proceeded from behind some pines, at a small distance round the point. On this Captain Dixon went in the whale-boat to survey the place, thinking it probable, from these circumstances, that the Indians chiefly resided here; and should there be convenient anchorage, the situation would be a more eligible one than that found out by Mr. Furner. He found a number of inhabitants, and two or three temporary huts; but the entrance into the creek was too shallow

to admit our vessel; so at eight o'clock, having a fresh Easterly breeze, we weighed anchor, and began to ply into the harbour to the Northward. At two o'clock we came to anchor in eight fathom water, over a bottom of soft mud, within pistol shot of the shore, and very near two large Indian huts.

We were now compleatly land-locked, being entirely furrounded by low flat islands, where scarcely any snow could be seen, and well sheltered from any wind or weather whatever.

The people feemed very well pleafed at our arrival, and a number of them prefently came along-fide us. They foon understood what we wanted, and an old man brought us eight or ten excellent fea otter skins. This circumstance, together with our having as yet feen no beads, or other ornaments, or any iron implements, gave us reason to conclude, that no trading party had ever been here, and consequently that we should reap a plentiful harvest; but our conjectures on this head were built on a fandy soundation; for on a further acquaintance with our neighbours, they shewed us plenty of beads, and the same kind of knives and spears we had seen in Prince William's Sound; and as a melancholy proof that we only gleaned after more fortunate traders, what furs they brought to fell, exclusive of the small quantity just mentioned, were of a very infersor kind.

From the 25th of May to the 1st of June, our trade was inconfiderable: we were frequently visited by the people who lived in the creek I just now spoke of, but they belonged to the same tribe with our neighbours, and possessed very few furs of any consequence.

I have

of

ta

a of ha

de

pi in th

ra

fc

 $f_0$ 

al

tľ

W

a

v

C

oi p

ir

11

n la

p

1787. June.


I have already observed, that we were surrounded by a number of small islands; these forming various creeks and harbours, Captain Dixon proposed surveying the whole, hoping that so extensive a sound as this appeared to be, contained a much greater number of inhabitants than we had hitherto seen; but as yet the weather had been so thick and hazy, attended with constant rain, that this design was frustrated. However, the morning of the 1st of June proving tolerably clear, he went in the whale-boat at ten o'clock, in order to examine the adjacent harbours, taking with him one of the Indians who had frequently been on board, and who was a tolerably intelligent fellow, as a guide.


At five in the afternoon, Captain Dixon returned from his furvey, which had by no means answered his expectations. He had found feveral huts feattered here and there, in various parts of the found, but they were mostly inhabited by people whom we had already feen; and there was not a fingle skin of any value amongst them: indeed our fuccess at this place fell greatly short of what we had reason to expect, from its promising situation, and the first appearance of inhabitants; but this poverty was not to be discovered on a fudden, for though the whole that we purchased here confifted only of about fixteen good fea otter skins, two fine cloaks of the earless marmot, a few racoons, and a parcel of very inferior pieces and flips of beaver, fufficient to fill one fingle puncheon; yet it was not till the 3d of June, (ten days from the time of our coming into the harbour) that we found the natives feanty stock of furs not only exhausted, but that they had stripped themselves almost naked, to spin out their trade as far as possible. This tedious delay was occasioned by the slow, deliberate manner in which these people conduct their traffic. Four or fix people come along-fide in a canoe, and wait perhaps an hour before they give the least intimation

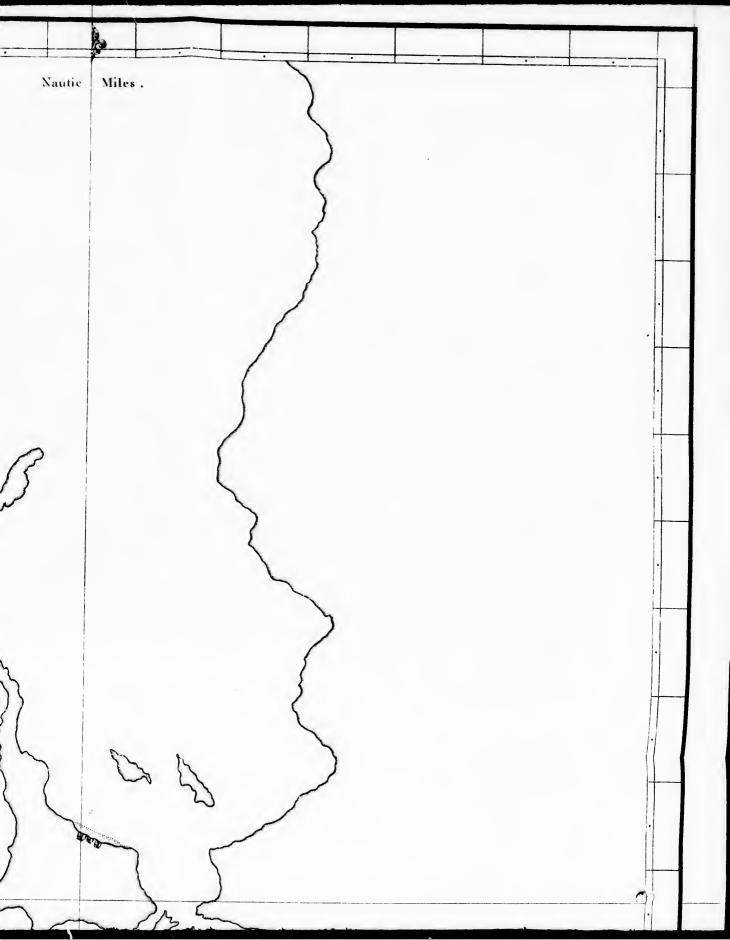
1-87. June. mation of having any thing to fell; they then, by fignificant shrugs and gestures, hint at having brought something valuable to dispose of, and wish to see what will be given in exchange, even before their commodity is exposed to view, for they are particularly careful in concealing every thing they bring to fell. Should this manœuvre not succeed, after much deliberation, their cargo is produced, and generally confifts of a few trifling pieces of old sea otter skins, and even then, a considerable time is taken up before the bargain is concluded; fo that a whole day would frequently be fpent in picking up a few trifles. Such, however, was our present fituation, in regard to trade, that we patiently submitted to the tantalizing method of these people, in hopes that something better might possibly be brought us; but finding they were stripped almost naked, and not the most distant probability of any better succefs, Captain Dixon determined to leave this place the first opportunity.

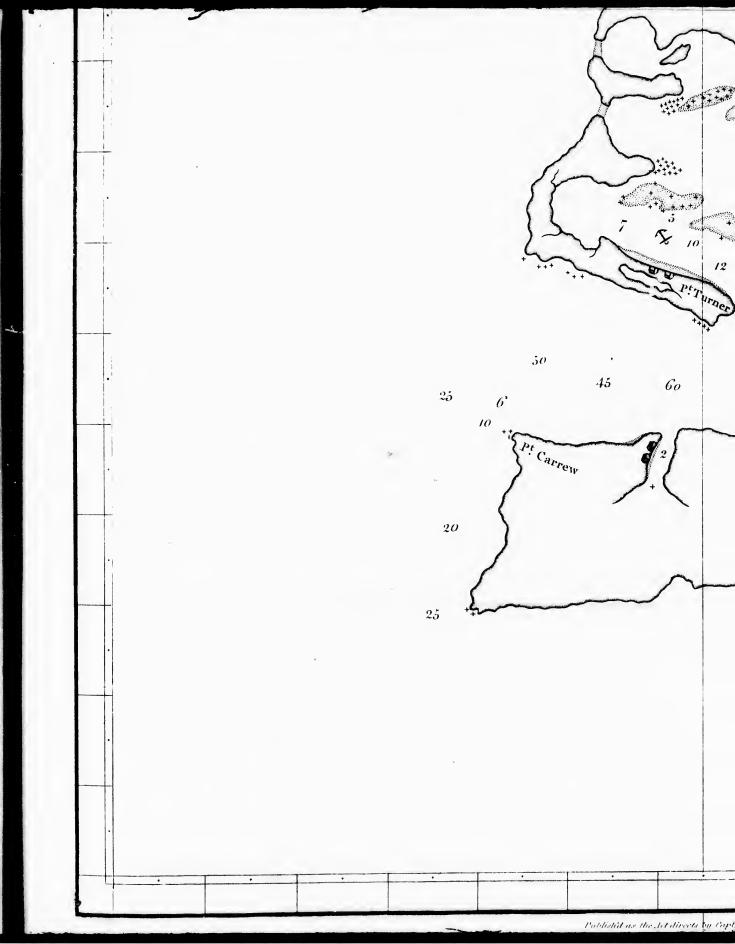
I shall now endeavour to give thee some account of this place, and its inhabitants. As there is good reason to suppose that we were the first discoverers of this harbour, Captain Dixon named it Port Mulgrave, in honour of the Right Honourable Lord Mulgrave. Our anchoring place is situated in 59 deg. 32 min. North latitude, and 140 deg. West longitude. How extensive the sound is, I cannot say; it contains a number of small low islands, but at intervals, when the sog cleared up, we could discern high mountainous land, to the Northward and Westward, at about ten leagues distant, entirely covered with snow, and which we judged to be part of the continent. These islands, in common with the rest of the coast, are entirely covered with pines, of two or three different species, intermixed here and there with witch hazle, and various kinds of brush-wood.

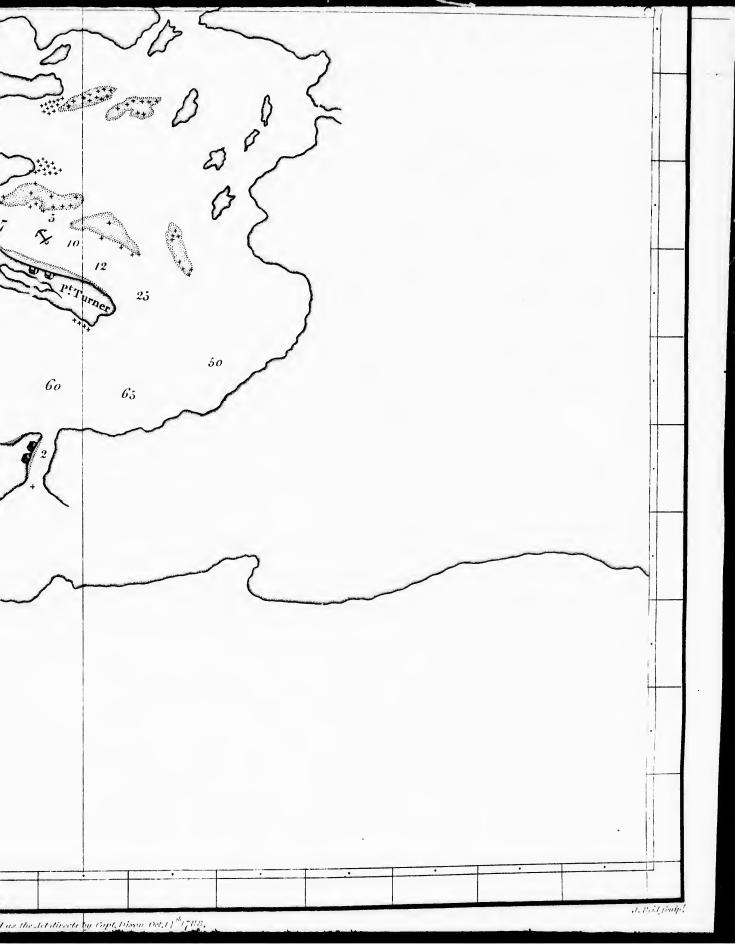
Shrubs











ve th th

for at oil oil feel le

ne we the bit the bit

Shrubs of different forts appeared to be springing up, but their vegetation was not sufficiently advanced for us to distinguish what they were; yet the weather was tolerably mild, the mean of the thermometer being 46 deg.

1787. June.

We found fome wild geefe and ducks here, and though not near fo numerous as at Montague Island, yet they were more easily come at. Captain Dixon frequently went on shore, to take the diversion of shooting, and seldom returned without some game, which not only proved an excellent treat for us, but at the same time gave the Indians such an idea of sire-arms, that their behaviour was perfectly quiet and inosfensive, and they never attempted to molest us.

The number of inhabitants contained in the whole found, as near as I could calculate, amounted to about feventy, including women and children; they in general are about the middle fize, their limbs straight and well shaped, but like the rest of the inhabitants we have feen on the coast, are particularly fond of painting their faces with a variety of colours, fo that it is no easy matter to discover their real complexion; however, we prevailed on one woman, by perfuation, and a trifling prefent, to wash her face and hands, and the alteration it made in her appearance abfolutely furprised us; her countenance had all the chearful glow of an English milk-maid; and the healthy red which slushed her cheek, was even beautifully contrasted with the whiteness of her neck; her eyes were black and fparkling; her eye-brows the fame colour, and most beautifully arched; her forehead so remarkably clear, that the transflucent veins were feen meandering even in their minutest branches---in fhort, fhe was what would be reckoned handfome even in England: but this fynumetry of features is entirely deftroved

1787. June. ftroyed by a custom extremely fingular, and what we had never met with before, neither do I recollect having seen it mentioned by any Voyagers whatever.

An aperture is made in the thick part of the under lip, and increased by degrees in a line parallel with the mouth, and equally long: in this aperture, a piece of wood is constantly wore, of an eliptical form, about half an inch thick; the superficies not flat, but hollowed out on each side like a spoon, though not quite so deep; the edges are likewise hollowed in the form of a pully, in order to fix this precious ornament more firmly in the lip, which by this means is frequently extended at least three inches horizontally, and consequently distorts every feature in the lower part of the face. This curious piece of wood is wore only by the women, and seems to be considered as a mark of distinction, it not being wore by all indiscriminately, but only those who appeared in a superior station to the rest.

The language here is different from that of Prince William's Sound, or Cook's River; it appears barbarous, uncouth, and difficult to pronounce: they frequently used the word Ameou, which fignifies a Friend, or Chief, and their numerals reckon to ten; but I was not able to procure any farther specimen of their language, as they are very close and uncommunicative in their dispositions.

Their habitations are the most wretched hovels that can possibly be conceived; a few poles stuck in the ground, without order or regularity, enclosed and covered with loose boards, constitute an Indian hut, and so little care is taken in their construction, that they are quite insufficient to keep out the snow or rain: the nume-

rous

rou par

bor and in a poi ten por

the

and

gre fitu trib exp can var dw

the ent tic and W hal

of S

rous chinks and crannies serve, however, to let out the smoke, no particular aperture being left for that purpose.

1787. June.

The infide of these dwellings exhibits a compleat picture of dirt and silth, indolence and laziness; in one corner are thrown the bones, and remaining fragments of victuals left at their meals; in another are heaps of fish, pieces of stinking sless, grease, oil, &c. in short, the whole served to shew us, in how wretched a state it is possible for human beings to exist; and yet these people appear contented with their situation, and probably enjoy a much greater portion of happiness and tranquillity, than is to be found under the gilded roofs of the most despotic monarch.

'Tis probable, that the chief reason why these Indians take no greater pains in the structure of their habitations is, that their situation is merely temporary: no sooner does the master of a tribe find game begin to grow scarce, or fish not so plentiful as he expected, then he takes down his hut, puts the boards into his cance, and paddles away to seek out for a spot better adapted to his various purposes, which, having found, he presently erects his dwelling in the same careleless manner as before.

I before took notice, that their finall canoes were neatly finished;\*
the very reverse is the case with their large ones; they are made
entirely of one large tree, rudely excavated and reduced to no particular shape, but each end has the resemblance of a butcher's tray,
and generally are large enough to hold twelve or fourteen people.
Whilst we lay here, these people supplied us very plentifully with
halibut, which we bought of them for beads and small toes. The
place

<sup>\*</sup> One of these was brought home by Captain Dixon, and is now in the possession of Sir Joseph Banks.

1787. June. place where these halibut were caught, is in the offing round the point of land we first made in the morning of the 23d of May. Our whale-boat was one day sent with seven hands to this place, on a fishing party; but their success was greatly inferior to that of two Indians, who were fishing at the same time, which is rather extraordinary, if we consider the apparent inferiority of their tackle to our's. Their hook is a large simple piece of wood, the shank at least half an inch in diameter; that part which turns up, and which forms an acute angle, is considerably smaller, and brought gradually to a point: a flat piece of wood, about six inches long, and near two inches wide, is neatly lashed to the shank, on the back of which is rudely carved the representation of an human face.

I cannot think that this was altogether defigned as an ornament to their hooks, but that it has some religious allusion, and possibly is intended as a kind of Deity, to ensure their success in fishing, which is conducted in a singular manner. They bait their hook with a kind of fish, called by the failors squids, and having sunk it to the bottom, they six a bladder to the end of the line as a buoy, and should that not watch sufficiently, they add another. Their lines are very strong, being made of the sinews or intestines of animals.

One man is fufficient to look after five or fix of these buoys; when he perceives a fish bite, he is in no great hurry to haul up his line, but gives him time to be well hooked; and when he has handed the fish up to the surface of the water, he knocks him on the head with a short club, provided for that purpose, and afterwards stows his prize away at his leisure: this is done to prevent the halbut (which sometimes are very large) from damaging, or perhaps upsetting his cance in their dying struggles. Thus were we

fairly

fair ing war

of vere fam gave

pearing and rofin

V

tent rails have rails that that and Cap an four

to c The they ıe

у.

e,

at er

le

at

ch

11-

ıd

of

nt

ok it

y,

eir

ıi-

s;

115

11-

he

ds

he

] <u>.</u>...

UC

rly

fairly beat at our own weapons, and the natives constantly bringing us plenty of fish, our boat was never sent on this business afterwards.

1787. June.

They dress their victuals by putting heated stones into a kind of wicker basket, amongst pieces of fish, seal, porpoise, &c. and covered up close; sometimes they make broth and fish soup by the same method, which they always preferred to boiling, though we gave them some brass pans, and pointed out the mode of using them.

The Indians are particularly fond of chewing a plant, which appears to be a species of tobacco; not content, however, with chewing it in its simple state, they generally mix hime along with it, and sometimes the inner rind of the pine-tree, together with a rosinous substance extracted from it.

When we came into this harbour, on the 23d of May, our attention was a good deal engaged by the fight of a number of white rails, on a level piece of ground, not far from the creek which I have already observed was fituated to the Southward of us. These rails were about a mile and half from the vessel, and appeared, at that distance, to be constructed with such order and regularity, that we concluded them beyond the reach of Indian contrivance, and consequently that they were erected by some civilized nation. Captain Dixon, willing to be fatisfied in this particular, took an opportunity of going to the spot, and to his great surprize, found it to be a kind of burying-place, if I may be allowed to call that so, where dead bodies are not deposited in the earth. The manner in which they dispose of their dead is very remarkable: they separate the head from the body, and wrapping them in surs,

the

the head is put into a fquare box, the body in a kind of oblong cheft. At each end of the cheft which contains the body, a thick pole, about ten feet long, is drove into the earth in a flanting pofition, fo that the upper ends meet together, and are very firmly lashed with a kind of rope prepared for the purpose.

About two feet from the top of this arch, a small piece of timber goes across, and is very neatly fitted to each pole: on this piece of timber the box which contains the head is fixed, and very ftrongly fecured with rope; the box is frequently decorated with two or three rows of small shells, and sometimes teeth, which are let into the wood with great neatness and ingenuity; and as an additional ornament, is painted with a variety of colours; but the poles are uniformly painted white. Sometimes these poles are fixed upright in the earth, and on each fide the body, but the head is always fecured in the position already described.

What ceremony is used by these people, in depositing their dead in this manner, we never could learn, as nothing of the kind happened during our flay in the harbour.

Besides the skins I have mentioned already, we purchased a few bears, and some land beaver; but I rather think, that the marmot cloaks were procured by these people from some neighbouring tribe.

Toes were the article of trade held in the first estimation here, and next to these, pewter basons were best liked.

Beads ferved to purchase pieces of skins that were of little value; but the deep blue, and fmall green, were the only forts that would

be

cι

ai

tl di

tŀ

h

A

P

### NORTH-WEST COAST OF AMERICA.

177

be taken in barter: indeed our traffic at this place was fo very circumscribed, that there was not the least occasion to shew the people any great variety of articles, as it only ferved to distract them in their choice, and made their flow method of trading still more tedious.

I have now given thee fuch an account of this place, and its inhabitants, as my observations from time to time furnished me with: thou art not to expect them methodical, or well digested; however, the perufal may ferve thee for a momentary amufement, and I perhaps may have an opportunity of adding a kind of supplement previous to our leaving the coast. We are now getting ready for sea. Adieu.

W. B.

PORT MULGRAVE, ? 3d June.

'n

0:

re

ad p-

W ot

re,

ie;

uld

be

#### XXXII. LETTER

HERE being no farther prospect of any trade in Port Mulgrave, Captain Dixon determined to leave it the first opportunity; and a breeze at South East springing up at four o'clock in the morning of the 4th of June, we carried a finall anchor a-head, and warped out of the harbour. At eight we made fail, and stood out of the found. At noon, the South point of the entrance into Port Mulgrave bore South East, and the North point North 85 deg. Weil; the Southern bluff about five miles diffant. During

1787. june. During this afternoon, and the whole of the 5th, we had light variable winds, with calms by turns.

In the morning of the 6th, the land in fight bore from North 78 deg. West, to North 50 deg. East; and the West point of the bay we had left North 10 deg. West, about five leagues distant. Our observation at noon gave 59 deg. 13 min. North latitude; and the longitude was 140 deg. 40 min. West. A fresh Easterly breeze now sprung up, and the day being tolerably clear, at four o'clock in the afternoon, we saw Mount St. Elias, which bore North West three quarters North, more than 20 leagues distant.

From the 7th to the 9th, the wind kept to the Eastward, withwet, hazy weather, during which time we plied to the Southward, and consequently stretched farther from the land than we could have wished; the coast in this part trending nearly from East South East to West North West. Our observation at noon, on the 8th, gave 57 deg. 59 n in. North latitude; and 141 deg. 25 min. West longitude.

At one o'clock in the morning of the 10th, the wind shifted to South West, which enabled us to stand in for the coast, to our great satisfaction. Our meridian altitude at noon gave 56 deg. 49 min. North latitude; and the longitude 140 deg. 11 min. West.

During the remainder of the day, and the whole of the 11th, we had a fresh breeze from the Westward, and kept standing for the coast, which, however, we could not see at any considerable distance, the forenoon being thick and hazy. Our latitude at noon, 7 deg. 13 min. North; longitude 136 deg. 26 min. West. At half

1787. June.

half past two in the afternoon, we saw land, bearing from West North West to East South East, about four miles distant. The Southermost point of land appeared to be Cape Edgecombe, which we stood in for, and presently found we were not mistaken. At fix o'clock the cape bore North North West, and our distance from shore about a mile. We now opened a very large and extensive bay, which had every appearance of an excellent harbour. About a mile to the Southward of the cape is a small island, and we steered right for the passage betwixt that and the cape; but at seven o'clock, seeing a quantity of rock-weed right a-head, Captain Dixon judged it prudent to haul off shore to the Southward, during the night.

At one o'clock in the morning of the 12th, we tacked, and flood in for the bay, leaving the fmall island just mentioned to the Westward, with a light breeze from North West by West. At four o'clock our whale-boat was hoifted out, and fent a-head to found. About fix o'clock we faw a large boat full of people, at a very confiderable distance out at sea, making towards us as fast as possible; the hoifted fomething which had the appearance of a white flag, but we could not diffinguish, with the help of our glasses, what nation the belonged to; and various were our conjectures on this head. Some of us judged them to be Russians; and others thought they possibly might be Spaniards, who had been left here ever since the year 1775, at which time two Spanish vessels were at anchor near this place; or that they belonged to some ship, which probably lay here at prefent: however, as they came nearer, we perceived it to be an Indian canoe, and on their coming up with us, we had the pleafure to find, that they belonged to the found we were steering for. They had seen our vessel the preceding evening,

and



and on our standing out to sea, had followed us, but lost sight of the ship during the night.

Soon after fix o'clock, the breeze dying away, our whale-boat came on board, the yawl was hoisted out, and both boats sent a-head, in order to tow the veffel into the bay. During this time, we bought a few furs of trifling value, from our new acquaintance; and they gave us to understand, that we should find a number of inhabitants, and plenty of furs, in the adjacent harbour. This piece of intelligence, though not absolutely to be depended on, elated us not a little. What we had taken for a white flag, on our first seeing the canoe, was a tuft of white feathers which they had hoisted at the top of a long pole, and which I understand to be an emblem of peace and friendship. At ten o'clock we faw a bay to the Northward, which appeared to be well sheltered from the wind; and a breeze springing up, we stood right in for it. Mr. Turner was fent in the whale-boat up the found, to look for a harbour; and Mr. White, our Third Mate, was fent in the yawl, into the bay a-head, in order to examine the foundings. Soon after eleven o'clock Mr. White returned, and reported, that the bay appeared to be an excellent place for the veffel to lay in, there being good anchorage from eight to twelve fathom water, over a fandy bottom.

After making a few fhort boards, we came to anchor at twelve o'clock, in eight fathom water, over a fandy bottom; the extremes of the land forming the bay to the Northward, bore from South 3 deg. West to North 3 deg. East; the point of land to the South East, South East by South; about three quarters of a mile distant from shore. The harbour to the Southward, and South East by East, is well sheltered by great quantities of rock-weed.

About

fur

ter

Ca

pea

hal

to

to

wl

in

be

alı

Oi'

ve fee

th

 $\epsilon a$ 

Ca

fp a

li

61

tl

About four in the afternoon, Mr. Turner returned from his furvey in the whale-boat: he had found feveral harbours well sheltered from any wind, but the bottom in general rocky; so that Captain Dixon determined to keep his present situation, as it appeared well sheltered from bad weather, and convenient for the inhabitants to visit us.

1787. June.

Whilft Mr. Turner was out in the whale-boat, he faw a large cave, formed by nature in the fide of a mountain, about four miles to the Northward of our anchoring birth: curiofity prompted him to go on shore, in order to examine it, as there appeared something which, at a distance, looked bright and sparkling. On getting into the cave, he found the object which attracted his attention to be a square box, with a human head in it, deposited in the manner already described at Port Mulgrave; the box was very beautifully ornamented with small shells, and seemed to have been left there very recently, being the only one in the place. This circumstance seems to shew, that the natives of this place dispose of their dead in the same manner as at Port Mulgrave, but probably make choice of caves for that purpose, in preference to the open air.

At day-light in the morning of the 13th, we had a number of canoes full of inhabitants along-fide; after a confiderable time fpent in finging, a pretty brifk trade commenced, and we bought a number of excellent otter fkins; the people feemed far more lively and alert than those we had left at Port Mulgrave; and from every appearance, we had reason to expect an excellent trade at this place.

From this to the 16th, our trade went brifkly forward, but afterwards it began to decline, and feveral of the Indians left us, in order to bring a further fupply of skins from their neighbours.

Toes

1787. June. Toes are the article of traffic held in the first estimation at this place; but they always refused small ones, wanting them in general from eight to fourteen inches long. Besides these, we traded with pewter basons, hatchets, howels, buckles, rings, &c. Of these the basons were best liked; for though the hatchets and howels were obviously the most useful tools these people could possibly have, yet they were only taken in exchange for surs of inferior value. Beads of every fort were constantly resused with contempt, when offered by way of barter, and would scarcely be accepted as presents.

In the evening of the 16th, a fresh gale of wind came on from the Southward, which caused a very heavy sea to set into the bay. We were preparing to strike the top-masts, when fortunately, about midnight, the weather moderated. This circumstance, however, served to shew us, that the bay was not so securely sheltered from bad weather as we at first imagined.

From the 17th to the 21ft, our trade gradually fell off; and towards the last, they brought us scarcely any thing but rubbish, being pieces of old cloaths nearly wore out; however, we had no reason to complain of their backwardness in parting with what little trade they had left; their conduct in this particular being quite the reverse to that of our old friends in Port Mulgrave.

Amongst the people who came to trade with us, was an old man, who seemed remarkably intelligent: he gave us to understand, that a good while ago there had been two vessels at anchor near this place, one of which was considerably larger than our's; that they carried a great number of guns, and that the people resembled us in colour and dress. He shewed us a white shirt they

had on e imm Spar year

In rablin 5 Nor the whi ed be to Eur ed t

tion wer firefpar ter dift

unit

peo foo and had given him, and which he feemed to regard as a great curiofity: on examining it, we found it made after the Spanish fathion, and immediately judged these vessels described by this Indian to the Spaniards who (as I have already related) were on this coart in the year 1775.

у

11

m

le


te

1787. June,

In the Journal of the Spanish Voyage, published by the Honourable Daines Barrington, the Spaniards are said to have anchored in 57 deg. 18 min. North latitude: we now lay in 57 deg. 3 min. North latitude; and the old man, when describing the situation of the above ships, always pointed up the sound, to the Northward, which helped to confirm us in our opinion, that the people described by him must have been the Spaniards. Should this conjecture be right, it sufficiently proves, that this place is seldom visited by Europeans; for in that case, a variety of ships would have rendered the accounts of our new acquaintance confused and impersect: on the contrary, his remarks were always clear and pertinent, and uniformly tended to describe the same object.

During this time, though trade principally engaged our attention, yet a number of subordinate, though necessary employments, were carried on; parties were frequently sent on shore, some to cut fire-wood, others to fill up our water, and the carpenters cut a spare top-mast, and several spars, for variou purposes. The water was procured from a small river round a point of land, at the distance of a mile from the ship.

At first, the natives behaved civilly enough, and suffered our people to rollow their various employments unmolested; but they foon grew very troublesome, and attempted to pick their pockets, and even to steal their saws and axes in the most open, daring manner;



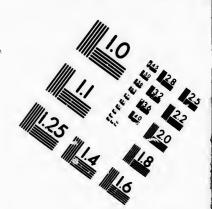




IMAGE EVALUATION TEST TARGET (MT-3)



Photographic Sciences Corporation

23 WEST MAIN STREET WEBSTER, N.Y. 14580 (716) 872-4503

STATE OF THE STATE



manner; indeed they could fearcely be reftrained from these proceedings without violence; but this it was neither our interest or inclination to offer, if it could possibly be avoided. Our people were never fent on shore without being well armed; and luckily, the sight of a few musquets kept them in a kind of awe, as they had frequently seen Captain Dixon shoot birds, which had given them an idea of the satal essential ess

In my next I may, perhaps, give thee some further account of this place, which Captain Dixon distinguished by the name of Norfolk Sound, in honour of his Grace the Duke of Norfolk; and I sincerely wish, that what little I have already said, respecting our success, may give thee half the pleasure it has given to thinc assuredly,

W. B.

Norfolk Sound, 22d June.


## LETTER XXXIII.

ORFOLK Sound, at least that part where we lay at an chor, is situated in 57 deg. 3 min. North latitude; and 135 deg. 36 min. West longitude. In that situation, Mount Edgecombe bore from us West by South, a very few miles distant. It is a very extensive place, but how far it stretches to the Northward, I cannot say; though I have no doubt of there being a passage through

orot or ople illy, had nem on with

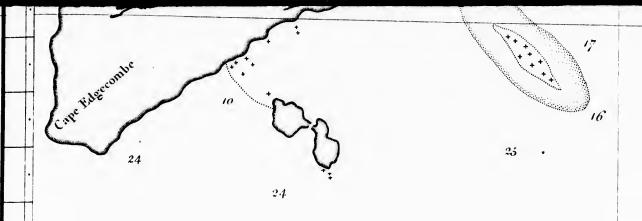
of orid I ing

an-135 geliird, itge



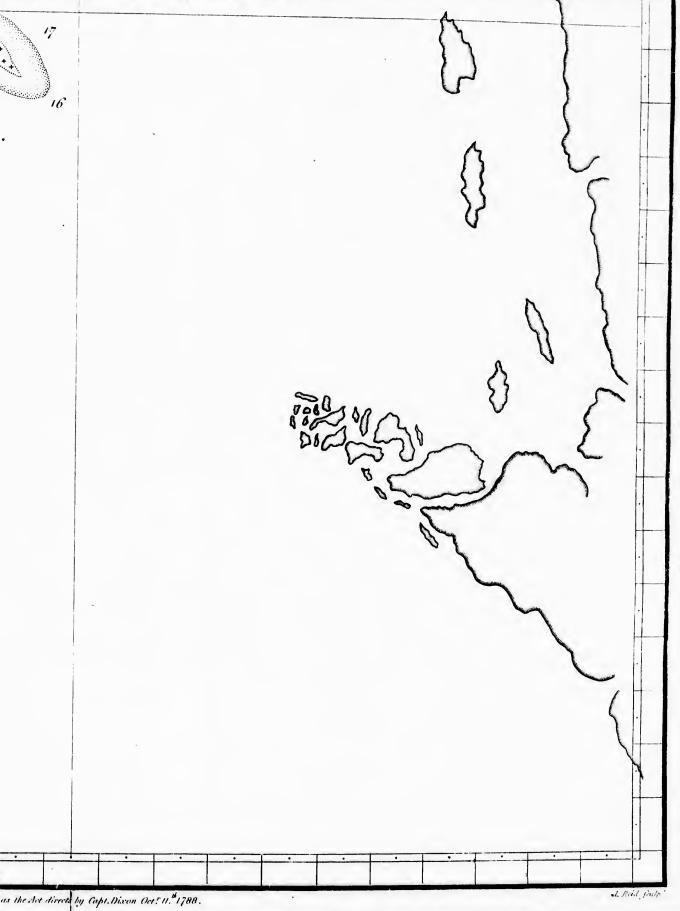






# SKETCH by Compass of NORFOLK SOUND

 $\begin{array}{c}
\uparrow \\ \text{Lat. } 57.03.V. \\
\text{Long. } 135.38 W. \\
\text{Var. } 24.00 E. \\
1787.
\end{array}$ 



the ed co

tl en ra w fa

> a v t r g

> V

through to the Bay of Illands, which, thou mayest remember, we looked for in vain to the Westward of Cape Edgecombe, when on the coast last year. Had the wind permitted us, to have looked round the South East point of the cape, agreeable to our intention in the morning of the 15th of September last, we without doubt should have found our present harbour. During the greatest part of the time we key here, the weather was pretty moderate, the mean of the thermometer 48 deg. the wind generally light, and varying from South East to South West.

1787. June.

The shore here, in common with the rest of the coast, abounds with pines; there is also greater quantities of the witch hazle here, than we had hitherto met with. We found various kinds of slowering trees and shrubs, amongst which were wild gooseberries, currants, and rasberries; wild parsley is found here in great plenty; we picked great quantities of it, and it eats excellently, either as a sallad, or boiled amongst soup. The faranne, or wild lilly-root, grows here in great plenty and persection.

There are very few wild geefe or ducks feen here, and those shy and difficult of approach. Captain Dixon, as I before observed, was frequently on shore with his fowling-piece; but he shot any thing that came in his way indiscriminately, his chief motive being rather to shew the Indians the effects of sire-arms, than to pursue game; and the event shewed that his intention was compleatly answered.

The inhabitants frequently eaught halibut, and we faw large quantities of falmon frequently hung up on fhore to dry, but they were not very willing to fell it, which fliews, that fish is a principal and favourite article of food here: we indeed purchased a few A a



falmon, but they were of a very inferior kind to those we met with in Cook's River. Fish, however, being the only fresh provision in our power to obtain, our whale-boat was frequently sent out with six hands to catch fish for the ship's company; they were always tolerably successful, catching great numbers of fine rock-fish, and some hake, but very few halibut.

Whether the method of fishing here is the same with that at Port Mulgrave, I cannot say, as we never had an opportunity of seeing them at that employment. There are great quantities of muscles in some parts of the sound, together with a few crabs, star-fish, &c.

I endeavoured to make a calculation of the number of inhabitants who refide in the found, and its environs; the greatest number I ever saw about the ship at one time, was 175, including women and children. Were I to estimate these at half the number who live here, it would perhaps not be far from the truth; but supposing an allowance to be made for the aged and infirm, and for those who were absent, engaged in hunting, sishing, &c. I think 450 people will be the whole of the natives found here, taking the computation in its utmost extent, and including men, women, and children.

These people in their make, shape, and features, are pretty much the same with those we saw in Port Mulgrave; their faces are also painted with a variety of colours; the women, too, ornament, or rather distort rheir lips in the same manner as I have already described; and it should seem, that the semale who is ornamented with the largest piece of wood, is generally most respected by her friends, and by the community in general.

This

This curious operation of cutting the under lip of the females, never takes place during their infancy, but from every observation I was able to make, seems confined to a peculiar period of life. When the girls arrive to the age of fourteen or fifteen, the center of the under lip, in the thick part near the mouth, is simply perforated, and a piece of copper wire introduced to prevent the aperture from closing, the aperture afterwards is lengthened, from time to time, in a line parallel with the mouth, and the wooden ornaments are enlarged in proportion, till they are frequently increased to three, or even four inches in length, and nearly as wide, but this generally happens, when the matron is advanced in years, and confequently the muscles are relaxed; so that possibly old age may obtain greater respect than this very singular ornament.

The manners and disposition of the people here, approach nearer to those in Cook's River, and Prince William's Sound, than our friends in Port Mulgrave; but this may, perhaps, in some measure, be accounted for from their enlarged society, and their constant intercourse with each other.

Their traffic, and indeed all their concerns, fo far as fell under my observation, appear to be conducted with great order and regularity; they constantly came along-side to trade with us at daylight in the morning, and never failed to spend more than half an hour in singing before the traffic commenced. The Chief of the tribe has always the entire management of all the trade belonging to his people, and takes infinite pains to dispose of their survantageously.

Should a different tribe come along-fide to trade, whilst he is trading, they wait with patience till he has done, and if in their A a 2 opinion

#### A VOYAGE TO THE

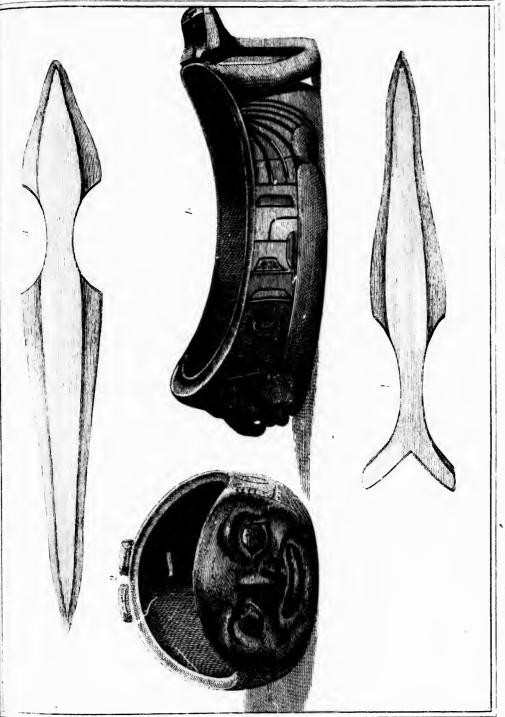


opinion he has made a good market, they frequently employ him to fell their tkins: fometimes, indeed, they are extremely jealous of each other, and use every precaution to prevent their neighbours from observing what articles they obtain in exchange for their commodities.

About twelve o'clock they constantly left the ship, and went on thore, where they staid about an hour, which time, as we had frequent opportunities of observing, was taken up in eating. This evidently shews, that they have at least one fixed meal in the day, and that it is regulated by the sun. They likewise frequently left us about four in the asternoon; but this time was not so exactly observed as at noon. Towards the evening we in general had far the greatest number of visitants; but by this time the trade of the day was pretty well over, and numbers came only by way of relaxation, after the satigue of their various employments, though sometimes we had excellent skins brought us in the evening, by traders who had been out during the day amongst their neighbours in the adjacent harbours.

It was one fine evening, when we were furrounded both by traders and people brought by curiofity, that I counted 175 people, as I have before observed; and I am pretty confident, that the conclusion I drew from that estimate, will be the extreme number of inhabitants living in this found.

When the traffic of the day is pretty well over, they begin to fing, and never leave off till the approach of night; thus beginning and ending the day in the fame manner.



1...I Carved Diffy from Quen Chartour's Isles. 2...I Front Tien of De nom in the Popission of Six-dole on Banks Hus.".

3.1 Dagger fine led Milgran .

1.1 D.

bec rep and not in p

few defid from the was he pad gen frie Hla of the cephis fuit ing wer a defined a definition of the cephis fuit ing were a definition of the cephis fuit in the

I thei One peculiar custom I took notice of here, which as yet we had been strangers to. The moment a Chief has concluded a bargain, he repeats the word Coccoo thrice, with quickness, and is immediately answered by all the people in his canoe with the word Wheels, pronounced in a tone of exclamation, but with greater or less energy, in proportion as the bargain he has made is approved of.

1737. June.

The cloaths were universally on the coast are made of skins fewed together in various forms, and which I will endeavour to describe more particularly by and bye; I just mention them now from a remarkable eircumitance. One of the Chiefs who came to trade with us, happening one day to cast his eyes on a piece of Sandwich Island cloth, which hung up in the shrouds to dry, became very importunate to have it given him. The man to whom the cloth belonged, parted with it very willingly, and the Indian was perfectly overjoyed with his prefent. After felling what furs he had brought with great dispatch, he immediately left us, and paddled on shore, without favouring us with a parting fong, as is generally the cuffom. Soon after day-light the next morning, our friend appeared along-fide, dreffed in a coat made of the Sandwich Island cloth given him the day before, and cut exactly in the form of their skin-coats, which greatly resemble a waggoner's frock, except the collar and wrift-bands. The Indian was more proud of his new acquired drefs than ever London beau was of a birth-day fuit, and we were greatly pleased with this proof of these people's ingenuity and dispatch; the coat fitted exceedingly well; the seams were fewed with all the ffrength the cloth would admit of, and with a degree of neatness equal to that of an English mantua-maker.

I was one day endeavouring to get the meaning of fome words in their language from one of the Chiefs, and on pointing to the Sun,

he took great pains to make me understand, that notwithstanding our apparent superiority in possessing various useful articles, which they did not, yet that our origin was the same with their's, that they came from above as well as we, and that the Sun animated and kept alive every creature in the universe. These notions of the Chief immediately brought to my recollection those beautifus lines of Pope, in his Essay on Man.

- " Lo! the poor Indian whose untutor'd mind,
- " Sees God in clouds, or hears him in the wind,
- " His foul, proud science never taught to stray,
- " Far as the folar walk or milky way,
- " Yet fimple nature to his hope has giv'n
- "Behind the cloud-topt hill an humble Heav'n;
- " Some fafer world in depth of woods embrac'd,
- " Some happier island in the watry waste,
- " Where flaves once more their native land behold,
- " No fiends torment, no Christians thirst for gold.
- " To be, contents his natural defire,
- " He asks no angel's wing, no feraph's fire,
- " But thinks admitted to that equal fky,
- " His faithful dog shall bear him company."

The Indians here alluded to by Pope, are undoubtedly those of South America; yet many of these lines are applicable to the people on this side of the continent. The man I have just been speaking of had, no doubt, some idea of a Supreme Being; and if we admit the probability of their morning and evening songs being intended as a kind of adoration to that Supreme Being, it will serve to give us no very inadequate idea of their religion.

The canoes here are constructed in much the same manner as those at Port Mulgrave; but the large ones are sinished in a more

cont-

compleat and workman-like manner, and hold from fixteen to twenty people.

1787. June.

Besides their ordinary dress, the natives at this place have a peculiar kind of cloaks made purposely to defend them from the inclemency of the weather. I had no opportunity of examining them minutely, but they appear to be made of reeds sewed very closely together, and I was told by one of our gentlemen who was with Captain Cook during his last Voyage, that they are exactly the same with those wore by the inhabitants of New Zealand.

In regard to the language here, I have some reason to think it is nearly the same with that at Port Mulgrave; however, as it may perhaps be in my power to obtain some further information respecting this article before we leave the coast, I will resume the subject at a future opportunity.

I have already mentioned, that our trade feemed nearly over by the 21st June, and we perceived on the 22d the natives were stripped of every thing worth carrying away, so that it was determined to leave this place the first fair wind.

Our fuccess at this place, if it did not answer our most fanguine expectations, was nevertheless by far the most encouraging we had hitherto met with. We purchased about two hundred excellent sea otter skins, a good quantity of inferior pieces of sea otter, together with a large parcel of indifferent pieces and slips; about one hundred good seals, and a great number of sine beaver tails.

The various articles used by us in barter, I have already specified; as also the different degrees of estimation they are held in; iron,

fe of peoking dmit nded

ling

nich that

ated

s of

tifui

er as

give

iron, however, may justly be reckoned the staple commodity, every thing else depending, in a great measure, on fancy and caprice. Seals and beaver tails we brought to a regular standard price, a ring being uniformly given for a tail or a feal-skin; so that that part of our traffic was quickly dispatched.

We now wait only for a fair wind to carry us from this place. Flushed with our late success, we are willing to hope, that the coast will yet afford us things of far greater consequence. Be this as it may, thou mayest expect at every opportunity to hear from thine ever,

W. B.

Norfolk Sound, 3

### LETTER XXXIV.

E ARLY in the morning of the 23d of June, a light Westerly breeze springing up, we unmoored, and at fix o'clock weighed anchor, and made sail. On getting in our small bower, we found about twenty sathom of the cable cut by the rocks, and being unsit for service, it was condemned.

At noon, Cape Edgcombe bore North 65 deg. West, about three miles distant from shore, and our meridian altitude gave 56 deg. 48 min. North latitude. Captain Dixon's intention was to keep

 $v_{[0]}$ 




y a a

ft it ie

ly ed id fit

g.




A View of MOUNT EDGCOMBE; taken from the Ship at A


Published on the best beach by Captellinear lan . 27,80 .

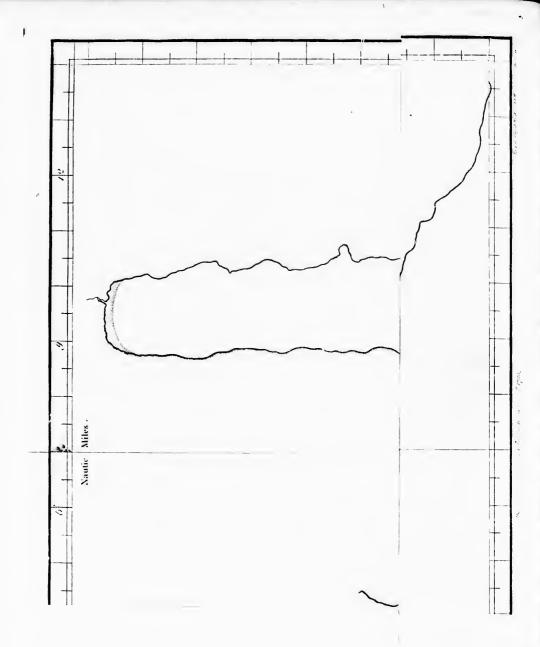


ken from the Ship at Anchor in Norfolk Sound.

Sects by Cart theen ton - 5700 .







pla after the the fix the on wii

up po the

feed weed boo franchistant The theo of on fun

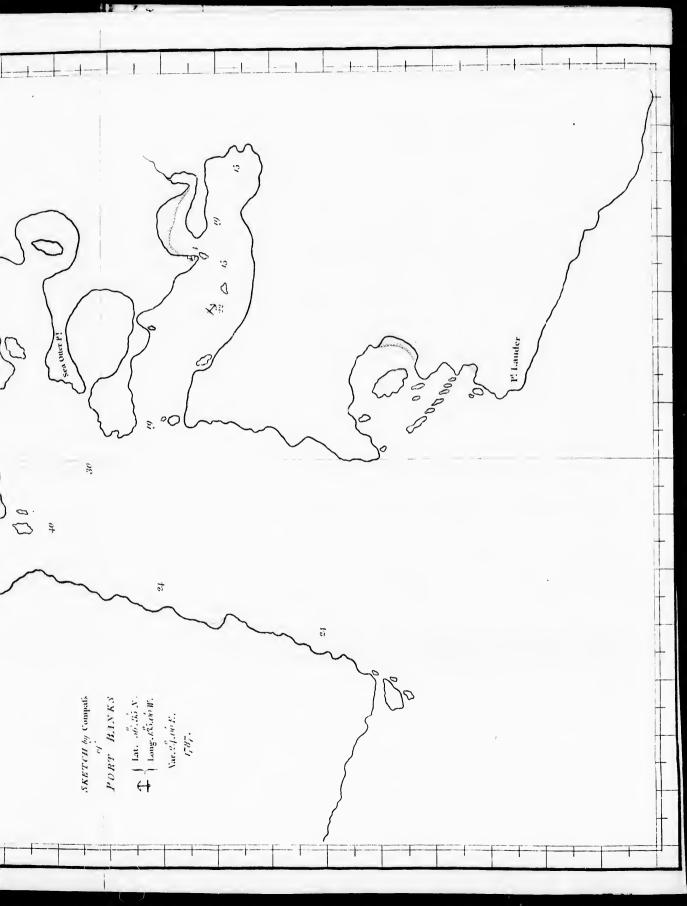
well in with the land all along the coast, in order to examine every place where there was a probability of finding inhabitants. In the afternoon the breeze freshened, and at fix o'clock we saw a sine entrance, bearing East North East, on which we shortened sail, and stood in for it. On our approaching nearer in with the land, the channel a-head had the appearance of a river from the North; but the tide setting strongly out of it, and the wind shifting to the Northward; we stood into a sine harbour, which now opened to the South East. At the entrance we had soundings from sifty to sixty fathom water, over a rocky bottom; but as we advanced farther in, the soundings lessened to twenty-one fathom, with mud, on which we came to an anchor, being compleatly land-locked, and within musquet shot of the shore, both to the Southward and Northward.

Though this appeared a most eligible spot for the natives to take up their abode in, yet no people were to be seen. On this, a four pounder was fired in the evening, in order to excite the curiosity of the inhabitants, if there should be any within hearing.

The morning of the 24th was very fine, but no Indians to be feen, on which the whale-boat was hoifted out, and Captain Dixon went in her to look for inhabitants, in the adjacent creeks and harbours. A passage up a corner of the bay, to the Eastward of our station, was the place which first engaged his attention: he returned from thence about twelve o'clock, but without success. The creek run a considerable distance in land, and terminated at the foot of a mountain, from whence it received a copious supply of fresh water, occasioned by the heat of the sun melting the show on the tops of the mountains, and which now had such power as to supply a constant rivulet.

ВЬ

Near



1"87.

Near this place were the vestiges of an Indian hut, which seemed to have been recently taken away, and probably had been the temporary habitation of fome hunting party. Various kinds of flowers and flowering flirubs, were fpringing up in the valley near the rivulet, and though no inhabitants were found here, yet the place feems peculiarly eligible for a fummer refidence, and more fo, as there is a probability of meeting with plenty of fine falmon; fo that I have little doubt of its being constantly frequented by the natives, farther on in the feafon.

After dinner, Captain Dixon went to examine the passage to the Northward. The afternoon being very fine, our furs were got upon deck, and spread out to air; they had not received the least damage by being packed in puncheons; fome of the inferior ones were grown mouldy, but that, when dry, was eafily rubbed off. Captain Dixon not returning when the evening came on, we began to feel a good deal of anxiety for his fafety, though he had feven people in the boat well armed; however, about eleven o'clock we were relieved from our fears by the boat's return; they had not met with the least vestige of any inhabitants, though they had been at least fix leagues distant from the vessel.

Several of our powder-barrels being unhooped, and the powder grown wet and damp, this harbour was judged a most eligible spot to dry the powder, and get the barrels repaired, especially as the weather was remarkably clear and ferenc; fo at eight in the morning of the 25th, the gunner took the powder on shore, and the cooper was fent to repair the casks. In the mean time, Captain Dixon went in the boat to examine about the entrance into this harbour, as we had taken notice, in the afternoon of the 23d, of tome inlets to the Southward and Westward. The day proved remark-

b

fl

fie

le

1

ho

ra

th

ar

of

ye

he

ba  $\mathbf{E}$ 

gı bi

tì

remarkably fine. The powder was got into very good order, and 1787. brought on board early in the afternoon. The carpenters were on fhore, and cut a top-mast, and some spars for various uses.

About seven o'clock Captain Dixon returned, having met with no better fuccess than before; he had been in several bays at a confiderable distance from the harbour, but could not perceive the least traces of people or habitations.

This harbour is fituated in 56 deg. 35 min. North latitude; and 135 deg. West longitude: it obtained the name of Port Banks, in honour of Sir Joseph Banks. The prospect at Port Banks, though rather confined, yet has fomething in it more pleasing and romantic than any we had feen on the coast. The land to the Northward and Southward rifes to an elevation fufficient to convey every idea of winter; and though its fides are perpetually covered with fnow, yet the numerous pines which ever and anon pop out their bushy heads, entirely divest it of that dreary and horrisic cast with the barren mountains to the North West of Cook's River. To the Eastward, the land is considerably lower, and the pines appear to grow in the most regular and exact order: these, together with the brufh-wood and fhrubs on the furrounding beaches, form a most beautiful contrast to the higher land, and render the appearance of the whole truly pleafing and delightful.

As our flaying here any longer was only a needless waste of time, at half past three o'clock in the morning of the 26th, we weighed anchor, and, it being calm, fent the boats a-head to tow the veffel out of the bay. The weather had been very fine during the thort time we lay here, and generally calm; the mean of the thermometer 50 deg.

B b 2

About

#### A VOYAGE TO THE

1787. June. About ten o'clock we were got well into the entrance we came in by, but the wind set right in, with a thick fog, so that we were obliged to make several boards before we could get clear of the land. Our meridian altitude gave 56 deg. 30 min. North latitude; and the longitude was 135 deg. 35 min. West.

The afternoon and evening continuing foggy, we stood to the Southward during the night, and at day-light in the morning of the 27th, stood again to the Eastward. At eleven in the forenoon, the day being tolerably clear, we saw land, which had the appearance of two rocky islands, bearing North East, on which we steered directly for them. At noon the land in sight bore from North 18 deg. East, to North 50 deg. East, four miles distant. Our latitude was 55 deg. 52 min. North; and our longitude 134 deg. 54 min. West.

On our approaching still nearer the land, there was every appearance of a fine bay, the furthest point to the Eastward bearing North 35 deg. East; and the Westermost point, which was very rocky, North 45 deg. West, two miles distant.

At three o'clock the whale-boat was hoisted out, and Mr. Turner sent to sound the entrance into the bay, and look for a harbour. He returned at five o'clock, and reported, that the greater part of the bay was shoal water, and that there was no probability of meeting with a convenient birth to anchor in.

At fix o'clock the weather turned hazy, with frequent fqualls, which caused us to double reef the top-fails, and haul by the wind to the Southward. At eight o'clock the land bore from North 60 deg.

deg. : 6 deg

The attenthe four that

A view East ance

> but bold rema

fions
was
Wes
land
by 1

vari us t the deg. East to West; and the extremes of a large island from North 6 deg. East, to North 26 deg. West.

1787. June.

The weather in the morning of the 28th, was thick and hazy, attended with a fresh breeze from the Westward. In the course of the forenoon, we saw land to the Northward and Westward, about four miles distant; but the weather still continued so very hazy, that it was by no means prudent to stand close in with it.

About three in the afternoon, the day clearing up, we L. da good view of the land, the extremes of which bore from North 12 deg. East to South 65 deg. East, and an opening, which had the appearance of a deep bay, North 47 deg. East, about three leagues distant.

We steered directly for this bay, expecting to find a harbour, but on approaching quite close to the land, we found it a straight bold shore, without the least shelter. The Northermost point is a remarkably high barren rock, and was covered with an innumerable quantity of various kinds of birds.

During the night, and the forenoon of the 29th, we plied occafionally, the weather being thick and hazy. Our latitude at noon, was 55 deg. 18 min. North; and the longitude 134 deg. 56 min. West. At three o'clock in the afternoon, we had a fight of the land, the extremes of which bore from North West to South East by East.

During the night, and the forenoon of the 30th, we had light variable winds, the weather still thick and hazy, which occasioned us to make frequent boards, always endeavouring to keep as near the coast as was consistent with prudence. At noon we saw land

to the Northward and Eastward, about four leagues distant; our meridian altitude gave 55 deg. 13 min. North latitude. We saw the appearance of an inlet, bearing North 58 deg. East; but light variable winds prevented us from making ang great progress towards it; however, a fresh Westerly breeze springing up at sive o'clock, we were enabled to stand right in for the passage; but this was of short continuance, the breeze soon dying away, and was succeeded with light winds, in almost every direction.

At eight o'clock we saw an island to the Northward, which bore from North East by East, to East by North, about four leagues distant; the weather during the night was moderate and hazy.

At seven o'clock in the morning of the 1st of July, having a fresh Westerly breeze, we stretched to the South East, the land in sight bearing from North 22 deg. West, to South East half East, and the body of an island seen the preceding evening, North 30 deg. East, six miles distant. At noon, we saw a deep bay, which bore North East by East; the extreme point to the Northward North East by North; and the Eastermost land South East, about seven leagues distant. Our latitude was 54 deg. 22 min. North; and the longitude 133 deg. 50 min. West.

During the afternoon, we had light variable winds, on which we stood to the Northward, for fear we should get to leeward of the bay in fight, and we were determined to make it if possible, as there was every probability of meeting with inhabitants.

During the night we had light variable airs in every direction, together with a heavy swell from the South West; so that in the morning of the 2d, we found our every effort to reach the bay ineffectual;

effects we flo on bo canoe makin found lent b

OFF C

whe to make to make the transfer of the transf

did vou as t

1787. July.

effectual; however, a moderate breeze fpringing up at North East, we stood in for the land close by the wind with our starboard tacks on board. At seven o'clock, to our very great joy, we saw several canoes full of Indians, who appeared to have been out at sea, making towards us. On their coming up with the vessel, we found them to be a fishing party; but some of them wore excellent beaver cloaks, the sight of which----but at present I must lay down my pen, with a promise to resume it soon. Thine assuredly,

W. P.

Off Queen Charlotte's Islands, July 4th.

#### LETTER XXXV.

I DOUBT not but thou hast censured me in "good, set, holiday terms," for the abrupt conclusion of my last, at a time when we were becoming the favourites of fortune; but I hope now to make thee ample amends for this biatus, by an account of the success we have met with, and which equals our most fanguine expectations.

The Indians we fell in with in the morning of the 2d of July, did not feem inclined to dispose of their cloaks, though we endeavoured to tempt them by exhibiting various articles of trade, such as toes, hatchets, adzes, howels, tin kettles, pans, &c. their attention feemed entirely taken up with viewing the vessel, which they appa-



apparently did with marks of wonder and furprize. This we looked on as a good omen, and the event shewed, that for once we were not mistaken.

After their curiofity, in some measure, subsided, they began to trade, and we presently bought what cloaks and skins they had got, in exchange for toes, which they seemed to like very much.

They made figns for us to go in towards the shore, and gave us to understand, that we should find more inhabitants, and plenty of furs.

By ten o'clock we were within a mile of the shore, and saw the village where these Indians dwelt right a-breast of us: it consisted of about six huts, which appeared to be built in a more regular form than any we had yet seen, and the situation very pleasant, but the shore was rocky, and afforded no place for us to anchor in. A bay now opened to the Eastward, on which we hauled by the wind, which blew pretty fresh from the Northward and Eastward, and steered directly for it. During this time, several of the people whom we traded with in the morning, had been on shore, probably to shew their newly acquired bargains; but on seeing us steer for the bay, they presently pushed after us, joined by several other canoes.

As we advanced up the bay, there appeared to be an excellent harbour, well land-locked, about a league a-head; we had foundings from ten to twenty-five fathom water, over a rocky bottom, but unluckily, the harbour trended right in the wind, and at one o'clock the tide fet fo strongly against us, that we found it impossible to make the harbour, as we lost ground every board, on which

Indi

wć l

A tion belie fliip mar lent dity plea fhor boa cula the wer offe 300 grea furs vine on atic idea gen two a fc

the.

aga

NC.

we have the main top-fail to the mast, in order to trade with the Indians.

1787. July.

A feene now commenced, which absolutely beggars all description, and with which we were fo overjoyed, that we could fearcely believe the evidence of our fenses. There were ten canoes about the ship, which contained, as nearly as I could estimate, 120 people; many of these brought most beautiful beaver cloaks; others excellent skins, and, in short, none came empty handed, and the rapidity with which they fold them, was a circumftance additionally pleafing; they fairly quarrelled with each other about which should fell his cloak first; and some actually threw their furs on board, if nobody was at hand to receive them; but we took particular care to let none go from the veffel unpaid. Toes were almost the only article we bartered with on this occasion, and indeed they were taken fo very eagerly, that there was not the least occasion to offer any thing elfe. In lefs than half an hour we purchased near 300 beaver skins, of an excellent quality; a circumstance which greatly raifed our spirits, and the more, as both the plenty of fine furs, and the avidity of the natives in parting with them, were convincing proofs, that no traffic whatever had recently been carried on near this place, and confequently we might expect a continuation of this plentiful commerce. That thou mayeft form fome idea of the cloaks we purchased here, I shall just observe, that they generally contain three good sea otter skins, one of which is cut in two pieces, afterwards they are neatly fewed together, so as to form a fquare, and are loofely tied about the shoulders with final leather strings fastened on each side.

At three o'clock, our trade being entirely over, and the wind fiill against us, we made fail, and stood out of the bay, intending to C c

try again for the harbour in the morning. At eight o'clock the points of the bay we had lately left, bore from North 19 deg. East to East, about three leagues distant. During the night we stretched to the Southward and Westward, plying as occasion required.

In the morning of the 3d, we had a fresh Easterly breeze, and fqually weather, with rain; but as we approached the land, it grew calm; and at ten o'clock, being not more than a mile diffant from shore, the tide set us strongly on a rocky point to the Northward of the bay, on which the whale-boat and yawl were hoifted out and fent a-head, to tow the veffel clear of the rocks.

Several canoes came along-fide, but we knew them to be our friends whom we had traded with the day before, and found that they were stripped of every thing worth purchasing, which made us less anxious of getting into our proposed harbour, as there was a greater probability of our meeting with fresh supplies of furs to the Eastward. At three o'clock a fresh breeze springing up, we hoisted in the boats, and the weather turning hazy, we stretched to the South West, tacking occasionally during the night.

In the morning of the 4th the land in fight bore from North 75 deg. East to South 48 deg. East, about four leagues distant. At noon the head of the bay we first made, and which I shall distinguish by the name of Cleak Bay, bore nearly East, about four leagues distant. Our meridian alitude gave 54 deg. 14 min. North latitude; and the longitude was 133 deg. 23 min. West. We found the variation of the compass to be 24 deg. 28 min. Easterly.

During the afternoon we had a fresh Northerly breeze, and cloudy weather. At three o'clock we fay a bay to the Eastward,

110 8 two At o tren Eaf

on v

E caln the mal gro 58 thre lati ing but pew the:

> jud ftai rea foc. pro  $\circ f$ deg

> > mi

on which we hauled on a wind, and flood towards it; but finding no appearance of a harbour, nor any fign of inhabitants, when at two miles diffance from the land, we bore away to the Southward. At eight o'clock we tacked and flood to the Westward; the extremes of the land at that time bore from North to South 48 deg. East, about four miles diffant from shore.

1787. July.

During the night we had light baffling winds, with intervening calms; but in the morning of the 5th, a breeze fprung up from the North West. During the forenoon we stood in for the shore, making occasional boards, in order that we might lose as little ground as possible. At noon the land in sight bore from South 58 deg. East to North 11 deg. West, distance from shore about three miles. Our meridian altitude gave 53 deg. 4° min. North latitude. In the afternoon several canoes came along-side, bringing a number of good cloaks, which they disposed of very eegerly; but trade seemed now to have taken a different turn; brass pans, pewter basons, and tin kettles, being the articles most esteemed by these people.

The wind continuing steady at North West, Captain Dixon judged it more advantageous for us to ply along shore, as circumstances required, than come to anchor, especially as we had every reason to conclude, that the natives did not live together in one social community, but were scattered about in distrent tribus, and probably at enmity with each other. At eight o'clock the extremes of the land in sight bore from North and to the Scoth 60 deg. East, and a kind of inlet or bay North 70 deg. East; sour miles distant from shore.

The




The Indians did not leave us till evening came on, and gave us to understand, that they would return in the morning with more furs.

During the night, the weather was moderate, with a steady North Westerly breeze; so that in the morning of the 6th, we were well in with the land. In the forenoon our new friends returned, according to their promise, with some excellent sea otter cloaks, which they disposed of with the same facility as before. Our latitude at noon was 53 deg. 34 min. North; the extremes of the land bore from South 58 deg. East to North 25 deg. West. The breeze freshening, we hove to in order to give the Indians a better opportunity of trading, and by two o'clock we had entirely stripped them.

These people were evidently a different tribe from that we met with in Cloak Bay, and not so numerous; I could not reckon up more than seventy-sive or eighty persons along-side at one time. The furs in each canoe seemed to be a distinct property, and the people were particularly careful to prevent their neighbours from seeing what articles they bartered for. Soon after two o'clock the Indians left us; on which we made sail, and stood along shore, tacking as occasion required.

Since the 2d, we had coasted along shore more than thirty miles, and now meeting with a fresh tribe of Indians, we were convinced that this plan was attended with better and speedier success than our laying at anchor could possibly be. At eight o'clock the extremes of the land in sight bore from North 10 deg. East to South 75 deg. East; our distance from shore about six miles. The wea-

ther





ther ward

o'clo on a be ir no a away from fhore min.

fever for the came narrobuilt hipper of H

ture a from are w which of raany ther during the night was moderate, and we plied to the Southward and Westward, making boards as occasion required.

1787. July.

In the morning of the 7th we stood in for the land, and at ten o'clock, seeing a deep bay which bore North North West, we hauled on a wind, and steered directly for it, thinking it probably might be inhabited; but on approaching well in with the land, there was no appearance of a harbour, or any inhabitants, on which we bore away to the Southward. At noon the extremes of the land bore from South East to North 60 deg. West, four miles distant from shore. The latitude 53 deg. 16 min. and longitude 133 deg. 19 min. West.

About two o'clock in the afternoon, being close in shore, we saw several canoes putting off, on which we shortened fail, and lay to for them, as the wind blew pretty fresh. The place these people came from had a very singular appearance, and on examining it narrowly, we plainly perceived that they lived in a very large hut, built on a small island, and well fortisted after the manner of an hippah, on which account we distinguished this place by the name of Hippab Island.

The tribe who inhabit this hippah, feem well defended by nature from any fudden affault of their enemies; for the afcent to it from the beach is steep, and difficult of access; and the other sides are well barricadoed with pines and brush-wood; notwithstanding which, they have been at infinite pains in raising additional sences of rails and boards; so that I should think they cannot fail to repel any tribe that should dare to attack their fortification.

A num-

1787. July A number of circumflances had occurred, fince our first trade in Cloak Bay, which convinced us, that the natives at this place here of a more savage disposition, and had less intercourse with each other, than any Indians we had met with on the coast, and we began to suspect that they were cannibals in some degree. Captain Dixon no sooner saw the fortisted hut just mentioned, than this suspicion was strengthened, as it was, he said, built exactly on the plan of the hippah of the savages at New Zealand. The people, on coming along-side, traded very quietly, and strongly importuned us by signs, to come on shore; at the same time giving us to understand (pointing towards the East) that if we visited that part of the coast, the inhabitants there would cut off our heads. This was an unquestionable proof, that they were at variance with their neighbours, and their hostile appearance sufficiently confirmed it, being well armed with knives and spears.

I am not fond of hazarding conjectures, yet I cannot help remarking, that though the behaviour of these people was harmless and inossensive, yet their attempt to persuade us to go on those, is an additional proof in favour of our suspicion; they certainly wanted to decoy us to the hippah, and there, no doubt, we should have been instantly butchered.

We purchased a number of excellent cloaks, and some good skins from these Indians, for which we gave a variety of articles, some chusing toes, and others pewter basons, tin kettles, knives, &c. This tribe appeared the least we had yet seen; I could not reckon more than thirty-four or thirty-fix people in the whole party; but then it should be considered, that these were probably chosen men, who perhaps expected to meet with their enemies, as they were equally prepared for war or trade.

Having

1

West eight order them now prim being ferva

occa: pali Sout

D keep dayever

> In taini fed f

Having purchased every thing these savages had to dispose of, and no more canoes coming near us, at eight o'clock we made fail. The extremes of the land in fight bore from East South East to North West by North; distance from shore about seven miles.

1787. July.

During the night we flood off and on, with the wind at North-West, and in the morning of the 8th, we stood in for the land; at eight o'clock, seeing some canoes coming from shore, we lay to, in order to trade with them. On their coming along-side, we found them to be our friends from Hippah Island; but what furs they now brought were of an inferior kind, they having sold us their prime skins the preceding asternoon. By ten o'clock, the Indians being entirely stripped, left us; on which we made sail. Our observation at noon gave 53 deg. 2 min. North latitude. Hippah Island bore North 28 deg. West; a little island North 11 deg. West, and the Southermost land in sight South 68 deg. East; the nearest shore about three leagues distant.

During the afternoon we kept close in with the land, tacking occasionally, but no canoes came near us. At eight o'clock, Hippah Island bore North West, and the Southermost land in fight South 73 deg. East; our distance from shore about four leagues.

During the night we flood off and on; our chief care being to keep fo near the land, that we could be well in with it foon after day-light, and by that means, have an opportunity of inspecting every mile of the coast.

In the forenoon of the 9th, we had five canoes along-fide, containing about thirty-eight or forty people, from whom we purchafed fonce very good closs, and a few good fkins; they too were fond



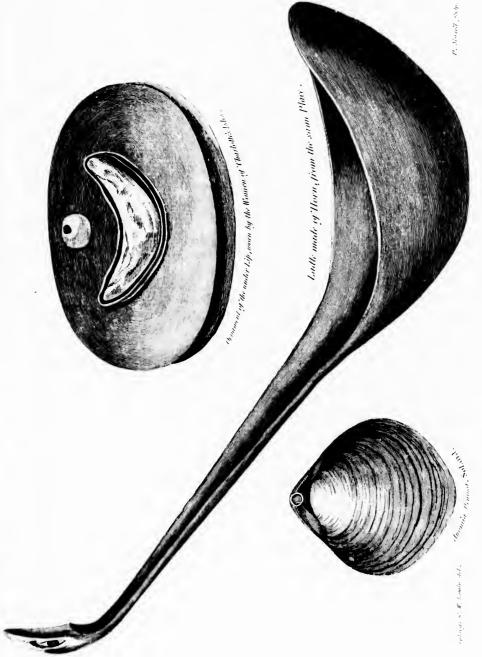
fond of variety, and did not fix on any particular article; but tin kettles and pewter basons seemed to have the preference to any thing we could shew them.

In one of the cances was an old man, who appeared to have fome authority over the rest, though he had nothing to dispose of the gave us to understand, that in another part of these islands, pointing to the Eastward) he could procure plenty of surs for us, on which Captain Dixon gave him a light horseman's cap: this present added greatly to his consequence, and procured him the envy of his companions in the other cances, who beheld the cap with a longing cyc, and seemed to wish it in their possession.

There were likewise a few women amongst them, who all seemed pretty well advanced in years; their under lips were distorted in the fame manner as those of the women at Port Mulgrave, and Norfolk Sound, and the pieces of wood were particularly large. One of these lip-pieces appearing to be peculiarly ornamented, Captain Dixon wished to purchase it, and offered the old woman to whom it belonged a hatchet; but this she refused with contempt; toes, basons, and several other articles were afterwards thewn to her, and as conflantly rejected. Our Captain began now to defpair of making his wifhed-for purchase, and had nearly given it up, when one of our people happening to flew the old lady a few buttons, which looked remarkably bright, the eagerly embraced the offer, and was now altogether as ready to part with her wooden ornament, as before the was defirous of keeping it. This curious lip-piece measured three and seven-eighth inches long, and two and five-eighth inches in the widest part: it was inlaid with a small pearly shell, round which was a rim of copper.\*

Thefe

<sup>\*</sup> This lip-piece is now in the possession of Sir Joseph Banks, Bart.



Published as the 3st streets by Capt. Dison Sant Killyy.

ing ditp ever bane fed of at n by 1 of t

alor cloa By us,

with who Out fix to I four blo We

as the buff

These people were evidently a different tribe from that inhabiting Hippah Island, but appeared equally savage and sierce in their dispositions, and were well provided with offensive weapons; however, they traded very quietly, and did not give us the least disturbance. When the furs which they brought for barter were disposed of, they left us, and paddled in for the shore. Our observation at noon gave 52 deg. 54 min. North latitude; and the longitude by lunar observation was 132 deg. 23 min. West. The extremes of the land bore from South 75 deg. East, to North 42 deg. West; and our distance from shore about six miles.

1787. July.

In the afternoon, four canoes, containing about 32 people, came along-fide, but they belonged to our morning vifitants, and what cloaks they brought us were indifferent, being pretty much wore. By four o'clock the Indians, (having disposed of all their trade) left us, and made for the land.

During the night we had a strong breeze from the Westward, with constant rain, which continued till the forenoon of the 10th, when the wind grew light and variable, with thick hazy weather. Our observation at noon gave 52 deg. 48 min. North latitude. At fix o'clock the extremes of the land bore from North East by North to North 75 deg. West; a small island North 22 deg. East, distant four leagues. In the night the wind again settled at North West, blowing a fresh breeze, the weather cloudy; we stood to the South West as usual.

I may now lay down the pen for a moment, with a good grace, as that plea fo often used by wou'd be great men, viz. "Hurry of bufiness," will come with some degree of decency at this time, from thy sincere triend.

W. B.

OFF QUEEN CHARLOTTE'S ISLANDS, 12th July.

D d

L 15 T-

1787. July.

## LETTER XXXVI.

HOU mayeft fee by the whole tenor of my last, that our coasting along these islands was the best and most expeditious method of trading we could possibly have hit on.

In the morning of the 11th of July, having a steady breeze at North West, we stood in for the land, which at noon bore from North 55 deg. West to South 74 deg. East. Our meridian altitude gave 52 deg. 50 min. North latitude, and our distance from shore was about two miles. During the afternoon we kept close along shore, expecting some Indians would come off to us; but at six o'clock none appearing, we hauled our wind to the South West. At eight o'clock the land bore from East South East to North West by West, about three miles distant from shore. During the night we had a gale of wind at North West, attended with frequent heavy squalls, which occasioned us to hand the fore-topsail, and close-reef the main top-sail.

In the morning of the 12th, the weather growing more moderate, we made fail, and flood towards the land. Our latitude at noon was 52 deg. 3 min. North. During the afternoon, the wind blew very fresh, so that no Indians came near us. At eight in the evening, the extremes of the land bore from East by North to North North West; distant from shore four leagues.

In the morning of the 13th, the weather was moderate, but very hazy; the land at noon bore from South 65 deg. East, to North 60 deg. West, about two miles distant from shore. Our observation gave 52 deg. 17 min. North latitude. We kept close in with the shore during the afternoon, though the weather was still very hazy. A little before seven o'clock, the fog clearing up, we saw several canoes making towards us, on which we hauled by the wind, and hove to, in order to give them an opportunity of coming up with us: they were a different tribe from our last traders, and brought us several excellent cloaks, and some very good skins, which we purchased on much the same terms as before. This party consisted of about thirty-six people and, like the tribes we had recently

Before the day closed in, we had purchased every article the Indians had got to sell; yet they could not be prevailed on to quit the ship, though we made fail, and gave them to understand, that we should return the next day; yet they still kept up with the vessel. At length, about ten o'clock, a very thick fog coming on, they left us, and paddled towards the shore: we were now at least eight miles distant from the coast, and it was a matter of doubt with many of us, whether these poor sellows would ever be able to find their way on shore, it being impossible to distinguish any object twenty fathoms a-head of the vessel. During the night we hauled on a wind to the South West as usual.

traded with, were prepared for the reception of their adversaries.

From the 14th to the 20th, we had generally thick foggy weather, with a conftant firong breeze at North Weft, and frequent intervening fqualls. As we had reason to expect more trade from this quarter, it was judged most prudent to stand oil and on occa-fionally, in order to prevent our getting too far to the Eastward;

D d 2 and

1787. July. 1787. July. and at the same time to be well in with the land, whenever the fog should clear up.

We had a meridian altitude on the 18th, which gave 51 deg. 46 min. North latitude; and the mean of several sets of lunar observations gave 131 deg. 22 min. West longitude. The weather was not so constantly foggy, but that we frequently saw the land, and twice or thrice were close in with the shore, so that the natives might easily have come to us, but none appearing, we began seriously to think, that the Indians who left us in the evening of the 13th were lost at sea, and consequently no more would come near the vessel, as they might possibly conclude that we had destroyed their companions.

Our latitude at noon on the 20th was 52 deg. 1 min. North; fo that we were only fixteen miles to the Southward of our observation on the 13th. The day being moderate and clear, we stood in for the land, and seeing several canoes making towards us, about one o'clock we have to. When the canoes came along-side, we found the people to be the same that traded with us last, a circumstance which gave us great pleasure, our fears for their safety being groundless.

What furs they now brought were of an inferior kind, confifting chiefly of old cloaks, pretty much wore; these were generally purchased with brass pans, knives, and buckles. The Indians being stripped of all their furs, left the vessel immediately, and at four o'clock we made sail, stretching to the South West as usual.

During the night, and greatest part of the 21st, we had a strong North Westerly breeze, with frequent squalls. Our observation at noon

noo a ve tide

tion afte

haz afte vera tane can bee close buc ing

> ver to ; an wo pec the

rea

noon gave 51 deg. 54 min. North latitude. In the evening we had a very heavy fwell from West South West, which being met by the July. tide, caused the heaviest cross sea we had seen during the Voyage.

The weather on the 22d was moderate and hazy; our observation at noon gave 52 deg. 10 min. North latitude. During the afternoon we made short boards, in order to keep well in with the coast.

In the morning of the 23d we had light winds, the weather still hazy. Our latitude at noon was 52 deg. 13 min. North. The afternoon proving tolerably clear, about feven o'clock we faw feveral canoes making towards us, on which we have to; our diftance from shore was then about five miles. There were eight canoes, containing near one hundred people, many of whom had been with us on the 13th and 20th: they brought some pretty good cloaks, and a few good skins, which we purchased for toes and buckles. During the night we hauled by the wind as usual, tacking occasionally, so as to keep near the land; the weather moderate and hazy.

Towards noon on the 24th, the fog clearing up, we perceived feveral canoes putting off from fhore, on which we lay to, in order to give them an opportunity of coming up with us. In lefs than an hour we had eleven canoes along-fide, containing near 180 men, women, and children, which was by far the greatest concourse of people we had feen at any one time, fince we had fallen in with these fortunate islands; but we soon found that curiosity had chiefly induced the natives to pay us this vifit, what they now brought to fell being merely the gleanings of the harvest we had plentifully reaped before: indeed till now, we had feldom feen any women or children



children in the trading parties; for the men probably expecting to meet with their enemies, for the most part left the women and children behind, as an useless incumbrance. The Indians having disposed of every trifling piece of rubbish they had got to fell by three o'clock, left us, and paddled for the shore, on which we made fail, and stood to the Eastward. At eight o'clock the Eastermost point of land bore North 40 deg. East, about four miles distant. From this point is a range of broken rocks, which run out more than a mile from the land.

It being evident that we could expect no more trade on this fide the islands, Captain Dixon purposed standing round the point, in order to try what the opposite side afforded. During the night we made occasional boards, as it was judged most prudent to double the rocky point in the day-time.

The morning of the 25th was cloudy, with a moderate breeze at West North West. At noon the rocky point bore North 27 deg. West, about three miles distant. It is situated in 51 deg. 56 min. North latitude; and 130 deg. West longitude; and this being St. James's day, we distinguished the land off which these rocks lay, by the name of Cape St. James. In the afternoon we were visited by a single canoe, but the people in her were some of the friends we had lately lest, and brought very little worth notice. During the night we had light variable winds, and moderate weather.

At noon on the 26th, the land bore from South 5 deg. West, to North 54 deg. West; the point to the Southward confists of several broken rocks, which extend to some distance from the shore, but not near so far as those off Cape St. James. The weather now was constantly thick and hazy, morning and evening, but generally cleared

for the first tender of te

de in ve ole

at eg. in. St. by by we the

to veout vas ully red FIEWS of three Illands on the NW. Coalt of . ISTERICA

mith

CAPE STAINES.

Berretfords Ille.

Lat . Joseph N. 3.4.00 Edis! to miles



CIPE STAIMES

NE b Edis! 4 miles

instrument of the same and the same

-ALEDANA

Lat .  $\delta \int_{0}^{\theta} \partial \theta | N_s$ Lang. 133, 30  $H_s$  NN E. dis [3] miles



Forreiters Ille .

 $\begin{array}{ll} \text{Lat. } \widetilde{oo}, \mathcal{L}^{2}\mathcal{N}, \\ \text{Long.} \mathscr{E}_{oo}^{\#}, \mathcal{L}^{n}\mathcal{M}, \\ \mathcal{N}, fe\mathcal{M}^{*}dis^{*} condes. \end{array}$ 



clear varia

It roun of th infor

controur our offhew exhaing for u

our axes

tacke in the a mooforer

cleared up towards noon; the wind for the greatest part, light and variable.

1787. July.

It was Captain Dixon's intention, if the wind permitted, to go round these islands, that we might not only clear the inhabitants of their furs, but be able exactly to determine their extent, for the information of future navigators; at present, however, our progress was very slow.

About eleven o'clock on the 27th, we had four canoes along-fide, containing about thirty people, feveral of whom we knew to be our old friends; they brought feveral good cloaks and skins, which shewed that the trade on this side of these islands was far from being exhausted. In the afternoon three other canoes came to us, bringing several excellent skins, which was an additional encouragement for us to proceed. Our latitude at noon was 52 deg. 18 min. North, about three miles distant from shore.

These people disposed of their furs in the same ready manner as our former traders, and preferred tin kettles and pewter basons to axes or howels.

Towards the evening we had a moderate Easterly breeze, with cloudy weather. At eight o'clock the Southermost point of land bore South 43 deg. East, and the land to the Northward North 56 deg. West; seven miles distant from shore. During the night we tacked occasionally, in order to keep well in with the shore, which, in the morning of the 28th, was about five miles distant. Having a moderate Easterly breeze, we stood towards the land, and in the forenoon several canoes came along-side us; many of these people

MCLC.



were entire ftrangers, but what furs they brought were in genera indifferent, and were chiefly purchased with knives and buckles.

The day clearing up, we faw land to the Eastward, about ten fengues distant, on which we founded with a line of thirty fathom, over a shingly bottom; our latitude at noon was 52 deg. 57 min. North. In the afternoon we had light bassling winds, with constant drizzing rain. The tide setting us to the Eastward, we had foundings from twenty-four to fourteen sathom water, over a bottom of sand and small pebble stones. The land in sight to the Eastward we judged to be the Continent, and the nearer we approached it, our foundings lessend.

Towards fix o'clock the tide turned, and now fetting from that land which we supposed to be the Continent, it frequently drove large patches of sea-weed, long grass, and pieces of wood, by the vessel, which made us conclude, that there is a large river setting out from that part of the coast. The river called Los keys, by Du Fonte, is near this place;\* and though what he says about it is almost incredible, yet, from the above circumstance, it appears very probable, that there are deep inlets into the country; and it is to be lamented, that we had not an opportunity of examining that part of the coast.

c

c

t

tl

0

b

lo tl

tl

fe

Ci

W

hi

be

The morning of the 29th was moderate and cloudy; the wind being light and variable, we tacked occasionally, in order to stand well in with the shore, that no opportunity of trading might be lost. Towards noon the weather cleared up; our meridian observation gave 52 deg. 59 min. North latitude; so that we were near the middle

<sup>\*</sup> See Admiral de Fonte's letter in Dobbs's Account of the Countries adjoining to Hudton's Pay, page 124.

middle of the island towards the Northward and Eastward. In this situation we saw high land to the North West, near thirty leagues distant, and which evidently was the same we had seen on the 1st of July. This circumstance clearly proved, the land we had been coasting along for near a month, to be a group of islands.

1787. July.

Early in the afternoon we faw feveral canoes coming from shore, and by three o'clock we had no less than eighteen along-side, containing more than 200 people, chiefly men: this was not only the greatest concourse of traders we had seen, but what rendered the circumstance additionally pleasing, was the quantity of excellent furs they brought us, our trade now being equal, if not superior to that we met with in Cloak Bay, both in number of skins, and the facility with which the natives traded, so that all of us were busily employed, and our articles of traffic exhibited in the greatest variety; toes, hatchets, howels, tin kettles, pewter basons, brass pans, buckles, knives, rings, &c. being preferred by turns, according to the fancy of our numerous visitants.

at

٧c

he

ng

by it

ırs

iat

nd

 $_{\mathrm{nd}}$ 

11.

on

he

He

bis

Amongst these traders was the old Chief, whom we had seen on the other side these islands, and who now appearing to be a person of the sirst consequence, G: tain Dixon permitted him to come on board. The moment he got on the quarter deck he began to tell a long story, the purport of which was, that he had lost in battle the cap which we had given him; and to convince us how true this story was, he shewed us several wounds he had received in defending his property; notwithstanding this, he begged for another cap, intimating at the same time, that he would never lose it but with his life. Our Captain, willing to gratify his ambition, made him a present of another cap, and we presently sound it was not bestowed in vain, for he became extremely useful to us in our tras-

Εc

tic

1787. July. fic; whenever any dispute or mistake arose in the unavoidable hurry occasioned by so great a number of traders, they always referred the matter to him, and were constantly satisfied with his determination.

On our pointing to the Eastward, and asking the old man whether we should meet with any furs there, he gave us to understand, that it was a different nation from his, and that he did not even understand their language, but was always at war with them; that he had killed great numbers, and had many of their heads in his possession.

The old fellow feemed to take particular pleasure in relating these circumstances, and took uncommon pains to make us comprehend his meaning; he closed his relation with advising us not to come near that part of the coast, for that the inhabitants would certainly destroy us. I endeavoured to learn how they disposed of the bodies of their enemies who were slain in battle; and though I could not understand the Chief clearly enough positively to assert, that they are feasted on by the victors; yet there is too much reason to fear, that this horrid custom is practised on this part of the coast; the heads are always preserved, as standing trophies of victory.

C

F

Of all the Indians we had feen, this Chief had the most favage aspect, and his whole appearance sufficiently marked him as a proper person to lead a tribe of cannibals. His stature was above the common size; his body spare and thin, and though at first sight he appeared lank and emaciated, yet his step was bold and firm, and his limbs apparently strong and muscular; his eyes were large and gogling, and seemed ready to start out of their sockets; his forehead deeply wrinkled,

wrinkled, not merely by age, but from a continual frown; all this, joined to a long vifage, hollow cheeks, high elevated cheek bones, and a natural ferocity of temper, formed a countenance not eafily beheld without fome degree of emotion: however, he proved very useful in conducting our traffic with his people, and the intelligence he gave us, and the methods he took to make himself underflood, shewed him to possess a strong natural capacity.

1787. July.

Besides the large quantity of surs we got from this party, (at least 350 skins) they brought several racoon cloaks, each cloak consisting of seven racoon skins, neatly sewed together; they had also a good quantity of oil in bladders of various sizes, from a pint to near a gallon, which we purchased for rings and buttons: this oil appeared to be of a most excellent kind for the lamp, was perfectly sweet, and chiefly collected from the sat of animals.

By feven o'clock we had entirely stripped our numerous traders of every saleable article, on which they left us, and paddled for the shore. The wind during the night being variable, we tacked occasionally, in order to keep as near the coast as was consistent with prudence.

Every person on board is greatly elated with our present charming prospects, but no one more so than thy assured friend,

W. B.

OFF QUEEN CHARLOTTE'S ISLANDS, July 30th.

11

١t

ot d

١f

I

l –

ie

Ec2

LET.

1787. Tuly.

## LETTER XXXVII.

HAVE frequently observed, that people in general, when reading a history, whether real or fictitious, and whether the hero of it is fortunate or overwhelmed with misfortunes, are ever anxious to come at the catastrophe. Should this be thy case at present, and thou really art impatient to know the extent of our good fortune, the present epistle will serve to relieve thee in that particular.

In the morning of the 30th July, we had a moderate breeze at South, the weather tolerably fine. Our latitude at noon was 52 deg. 30 min. North; the shore about four miles distant. In the afternoon we had eight canoes along-side, but they brought very few skins, and those of an inferior quality; at the same time giving us to understand, that their stock was nearly exhausted: they were part of the traders who had been with us the day before; some of them had been on a fishing party, and caught a number of halibut, which proved a very seasonable supply, our fish having been expended some time.

Hitherto all the people we had met with at those islands, though evidently of a savage disposition, had behaved in a quiet orderly manner, but this evening they gave us a convincing proof of their mischievous disposition, and that in a manner which shewed a considerable degree of cunning.

The

f

fa

The people who had got the halibut to fell, artfully prolonged their traffic more than was cultomary, and endeavoured by various methods, to engage our attention; in the mean time, feveral canoes paddled flily a-stern, and seeing some skins piled against one of the cabin windows, one of the Indians thrust his spear through it, in order to steal the surs, but perceiving the noise alarmed us, they paddled away with precipitation; however, to make them sensible that we were able to punish attempts of this fort, even at a distance, we fired several musquets after them, but did not perceive that they were attended with any satal effects. At eight o'clock, the extremes of the land bore from North 53 deg. West to South 52 deg. East, about three miles distant from shore. During the night we had light winds, and cloudy weather.

d

łt

e

1787. July.

It being pretty evident from our last traders, that few more sursecould be expected from this part, and the time being nearly elapsed when we were to join the King George, at Nootka Sound, Captain Dixon judged it most prudent to make the best of his way thisther, especially as the light variable winds, with frequent intervening calms, which now constantly attended us, made it very probable, that we should be some time in effecting our purpose; the same reason equally operated against our making any surther progress to the Northward.

In the forenoon of the 31st, we stood to the South East; on founding we struck the ground with a line of fixty fathom over a sandy bottom. At noon the Southermost land bore South by East, about ten leagues distant. Our latitude was 52 deg. 36 min North. During the afternoon and night we had light airs, the weather tolerably fine.



In the forenoon of the 1st of August, we had a heavy swell from the Southward. At noon we saw Cape St. James, which bore South 5 deg. East. Our latitude was 52 deg. 10 min. North; the nearest land three leagues distant. At eight in the evening, the extremes of the land bore from South 14 deg. West, to North 54 deg. West, two leagues distant.

Towards the close of the day, a canoe with fourteen people came along-fide, but they had fearcely any thing to fell; they gave us to understand, that one of their companions was dead of the wounds he received from our musquets; and at the same time endeavoured to make us sensible, that they were not at variance with us on that account: indeed they came along-side the vessel without the least fear, and it is probable that the design of their visit was to inform us of the above eircumstance.

During the night we had conftant heavy rain, the weather thick and hazy.

In the morning of the 2dwe had a light breeze from the Eastward, the weather still thick and hazy. At noon, Cape St. James bord South South West, about four leagues distant. At five in the afternoon the rocks off the Cape bore South 36 deg. West, two leagues distant; the weather was thick and hazy, the wind light and variable, and soon afterwards it fell calm, with a heavy swell from the South East. Our situation was now dangerous, for we had every reason to think, that the vessel was drifting directly upon the rocks, and the weather was so very hazy, that we could not discern any object a cable's length from the ship. A little after nine o'clock the fog rather dispersing, we saw the rocks off Cape St. James, bearing South West, within less than a mile of us; on this, the whale-

b

5

b

11

1;

ne

ds

ed

iat alt

m

ck

rđ,

orc

ies

d-

he

гy

S,

ny ck

:5,

10

1787. August

whale-boat and jolly-boat were hoisted out, and sent a-head to tow the vessel. Providentially about this time, the swell abated, and the sea grew tolerably smooth, so that the boats were of great service. At ten o'clock we had soundings with 100 fathom line, over a rocky bottom: at eleven we struck bottom with eighty-sive fathom, and at twelve, with seventy-sive fathom; afterwards we got no bottom with a line of 120 fathom, which gave us reason to hope that we were safely past the rocks

At one o'clock in the morning of the 3d, a light breeze fpringing up at North East, the boats were hoisted in, and all the people, except the watch on deck, sent to their hammocks; but at two o'clock, we plainly heard the surf beat against the rocks, on which, the people were immediately turned up, the boats again hoisted out, and sent to tow the vessel a-head; the weather was thick and hazy, attended with constant drizzling rain.

At four o'clock, a fresh breeze coming on from the Southwards the boats were again hoisted in. At five, we tacked and stood to the South West. At seven, we saw the rocks bearing West North West, about a mile distant. The forenoon was thick and hazy; but rather clearing at eleven o'clock, we saw the rocks bearing West by South, sive miles distant. Our latitude at noon was 51 deg. 50 min. North. During the afternoon and evening, we had fresh breezes at South and South West, with hazy weather. At eight o'clock, Cape St. James bore West half South, distant five leagues; so that we now concluded ourselves well clear of that once formidable place.

As the islands we have just left proved so uncommonly fortunate to us, a few remarks concerning them will, perhaps, not be unaccep-

1787. Auguit. acceptable to thee. There is every reason to suppose, not only from the number of inlets we met with in coasting along the shore, but from our meeting the same inhabitants on the opposite sides of the coast, that this is not one continued land, but rather forms a group of islands; and as such, we distinguished them by the name of *Queen Charicte's Islands*. They are situated from 51 deg. 42 min. to 54 deg. 24 min. North latitude; and from 130 deg. to 133 deg. 30 min. West longitude. The land, in some places, is considerably elevated, but not mountainous, and is totally covered with pines, which in many places afford a pleasing contrast to the snow that perpetually covers the higher grounds.

The weather, whilft we were cruizing here, was generally mild and temperate, the mean of the thermometer 54 deg. The whole time we coafted along from Cloak Bay to Cape St. James, the wind was generally fleady, at North West and West North West; but no sooner had we doubled the Cape, and got to the North East side of the land, than we fell in with light variable winds and intervening calms.

1

fe

11

C

D

11

The number of people we faw during the whole of our traffic, was about eight hundred and fifty; and if we suppose an equal number to be left on thore, it will amount to one thousand seven hundred inhabitants, which, I have reason to think, will be found the extreme number of people inhabiting these islands, including women and children. The great plenty of surs we met with here, sufficiently indicated that these people have had no intercourse whatever with any civilized nation; and I doubt not, but we may justly claim the honour of adding these islands to the geography of this part of the coast. The ornaments seen amongst them were very sew, and 'tis probable that their knives and spears have been obtained

tained by war rather than traffic, as there feems to be an univerfal variance amongst the different tribes; however, be all this as it may, they undoubtedly approach much nearer to a state of savage brutality than any Indians we have seen on the coast.

lу

10

tc

er.

0 y 5 I

U-

uŁ

ld

ole

nd

ut

 $\mathfrak{M}$ 

11+

c, al

(1)

id

15

ť, t-

ly is

d

1787. Auguíl.

The women diffort the under lip in the fame manner with those at Norfolk Sound, but with this difference, that here, this wooden ornament feems to be wore by all the sex indiscriminately, whereas at Norfolk Sound it is confined to those of superior rank.

The Indians in general are very jealous of their women, and would feldom permit them to come on board; but this was not altogether the case with these savages, many of whom not only permitted, but urged their semales to come on board, whenever invited by our people; but we soon found that they were not instigated to pay these visits from any amorous disposition, but merely for the sake of plunder, as they were by far the most rapacious thieves we had seen, stealing every thing indiscriminately which they could lay their hands on, and that with a degree of dexterity which would not disgrace a disciple of the Justitia bulk.

Notwithstanding the general tenor of these women's behaviour, we met with one instance of feeling and sensibility amongst them which perfectly assonished us, and is not, perhaps, *always* to be seen amongst the sex in civilized countries.


It was on the 24th of July, (as I have already related) when the natives visited us principally through curiosity, that a Chief and his wife were very desirous to see the ship; Captain Dixon, willing to gratify them in this particular, and thinking that a sight of the vessel would be a standing subject for them to

F f

E.I.

1787. August. talk about, permitted them to come on board: they had a little child along with them of which they feemed particularly fond, and not caring to trust it with the people in their canoe, the Chief came on board by himself, leaving their tender charge with his wife. When the poor fellow first came on deck he was a good deal frightened, and began to sing and make a number of humiliating gestures, the intent of which was to impress us with a favourable opinion of him. By degrees he grew easy, and was prevailed on to go down into the cabin; having staid there some time, he came upon deck, and after fatisfying his curiosity with looking at various things, went into his canoe very well pleased.

The woman, after giving her infant a maternal kifs, came over the fide without the least hesitation, and when she got on the quarter deck gave us to understand that she was only come to see the veffel, and with a modest diffidence in her looks endeavoured to befpeak our indulgence and permission for that purpose. She was neatly dreffed after their fashion; her under garment, which was made of fine tanned leather, fat close to her body, and reached from her neck to the calf of her leg: her cloak or upper garment was rather coarier, and fat loofe like a petticoat, and tied with leather strings. Having taken notice of every thing which seemed to attract her attention, Captain Dixon made her a prefent of a thring of beads for an ornament to each ear, and a number of buttons, with which she was highly pleased, and made her acknowledgments in the best manner she was able. She was scarcely got into the canoe before a number of women flocked about her, and feeing the beads in her ears began to talk very earnestly; most probably to tax her with incontinency, for the immediately classed her infant to her breast with unspeakable fondness, burst into a flood of tears, and it was a confiderable time before the foothings



de d, lef lis od li- a re- ne th

rer he fee ed he ch ed nt th ed a

> ly r,

a rs

A POTAG WOMEN OF QUEEN CHARLOTTE'S ASLANDS.

Les ton Buthoker arms to dente by Captain Gover farmarges 1,309

lie

up eq the re a to an pr

its plo the

its
wl
ver
tri
ba
a r
pli
on

bu I n of her hushand and the apologies of her friends could bring back her former chearfulness and tranquility.

1787. August.

Harmony being at length reftored in the canoe, the Chief held up his child, and endeavoured to make us fensible that it was equally dear to him as his wife; intimating at the same time, that though he had received no present, yet he hoped we should remember his little one; on this Captain Dixon gave the child a couple of toes, which pleased the chief wonderfully; a few buttons were also distributed amongst the other women in the canoe, and they left us soon afterwards, perfectly satisfied with their presents.

To those who are fond of tracing human nature through all its various stages, a circumstance of this fort would be peculiarly pleasing, but I shall forbear to expaniate on the subject, and leave thee to make thy own comments on it.

Though every tribe we met with at these islands is governed by its respective Chief, yet they are divided into families, each of which appears to have regulations and a kind of subordinate government of its own: the Chief usually trades for the whole tribe; but I have sometimes observed that when his method of barter has been disapproved of, each separate samily has claimed a right to dispose of their own surs, and the Chief always complied with this request; whether or no he receives any emolument on these occasions I cannot determine.

I often endeavoured to gain some knowledge of their language, but I never could so much as learn the numerals: every attempt I made of the kind either caused a farcastic laugh amongst the In-



dians, or was treated by them with filent contempt; indeed many of the tribes who vifited us, were bufied in trading the moment they came along fide, and hurried away as foon as their traffic was over: others, again, who staid with us for any length of time, were never of a communicative disposition, but certainly skulked about the vessel for some evil purpose, though they never attempted to board us, as we always kept the greatest part of our people on deck when a number of canoes were near us. If these circumstances are duly considered, I trust thou wilt not accuse me of inattention, though it is not in my power to give thee any specimen of the language spoken by these people; however, from what observations I was able to make, it seems something similar to that of the inhabitants in Norsolk Sound.

In addition to what I have occasionally said, respecting the savage temper and brutal disposition of the people at these islands, I cannot help remarking, that there is a kind of ferocity even in their manner of singing. It must be allowed, that their songs are performed with regularity, and in good time, but they are entirely destitute of that pleasing modulation and harmony of cadence, which we had invariably been accustomed to hear in the songs at other parts of the coast.

The number of fea-otter fkins purchased by us at Queen Charlotte's Islands, was no less than 1,821, many of them very fine; other furs are found in less variety here than in many other parts of the coast, the few racoons before mentioned, a few pine martin, and some seals, being the only kinds we saw. Toes, at first, we a quite a leading article in barter; but so great a number of traders required a variety of trade, and we were frequently obliged to produce every article in our possession, before we could please our nu-

merous

ΠŸ

int

118

ae,

ted

on

n-

.11-

en

ıb-

iat

ů-

ls,

111

11-

11-

he

1,-

c;

ts

n,

merous friends. Thus in one fortunate month, has our fuccefs been much greater than that probably of both veffels during the rest of the voyage.---So uncertain is the fur trade on this inhospitable coast.

1787. Auguil.

I shall now return to our proceedings. On the morning of the 4th we had a moderate breeze at South West, and cloudy weather. At noon we faw land, which we judged to be the main, bearing South 40 deg. East, about five leagues distant. In the afternoon, the wind veered to the Westward, and a heavy swell set in from the fame quarter, the weather thick and hazy. During the night we hauled our wind, in order to clear the point of land to the Eastward. In the forenoon of the 5th, having still a fresh Westerly breeze, we hore away to the South East; and at four in the afternoon changed our course to East by North. The weather being thick and hazy, we tacked occasionally during the night. Early in the morning of the 6th, we made fail, and fleered our courfe, with a fresh breeze at North-West. Our latitude at noon was 49 deg. 48 min. North, which was only twelve miles to the Northward of King George's Sound, but we were a confiderable diffance to the Westward of it. The afternoon being tolerably clear, at fix o'clock, we faw Woody Point bearing North West by West, about four leagues distant, and a split rock off the point, North 28 deg. West. At eight o'clock, we hauled by the wind to the South West: during the night we had light airs, with calms by turns. The morning of the 7th was thick and foggy, with a heavy swell from the Westward, and quite calm. At ten o'clock a light breeze fprung up at South Eaft, and the fog cleared The land at noon bore from North West to East South East, about two leagues diffant: the latitude was 49 deg. 39 min. North. The breeze continuing very light during the afternoon,

our



our progress towards the found was very flow, and during the night, we plied to the South West, making boards as occasion required.

The morning of the Sth was moderate and cloudy, a light breeze still at South East.

A ten o'clock we faw a fail to the South East, and presently afterwards, a smaller vessel in company. This gave us some hopes that they might possibly be the King George and her long boat. We were steering East North East, and kept on our course, as we plainly saw the vessels were bearing down upon us: on the their nearer approach, we found that it could not be Captain Portlock, as the small sail was much too large for his long boat. Various now were our conjectures who they could be, or what country they came from; and Captain Dixon withing to be faris ied in this particular, gave orders to tack, and fire a gun to leeward. The small vessel immediately answered this signal, and boisted our Company's colours: by twelve o'clock they signal, and boisted our Company's colours: by twelve o'clock they signal, and so learned, to our great joy, that they were from London, and firted out by our Owners. The ship was called the Prince of Wales, Captain Collinett; and the sloop, the Princes's Royal, Captain Duncan.

We had the pleasure of hearing in general, that our friends in England were in good health; but few of us had such particulars as could have been withed for, as (by some mistake or other) we were expected to arrive in London river the latter end of this season.

These vessels left England in September, 1786, and had settled a factory at Statens land, for the purpose of collecting seal skin and oil, from thence they had made the best of their way to King George's Sound, without touching at any other place. During

to long a passage, the scurvy had got a great height among them, and though providentially no lives had been lost, yet many of their people recovered very flowly.

1787. Auguit.

On our enquiry what course they steered after doubling Cape Horn, we were informed that they crossed the line about 116 deg. West longitude. In this situation they fell in with light basiling winds and frequent calms, attended with close gloomy suitry weather, and much rain, which certainly occasioned the very severe sickness that had prevailed amongst them.

We croffed the line in April, 1786, nearly in the fame longitude, and met with light variable winds and gloomy weather, 'till we firetched confiderably to the Westward, when we again had a regular trade-wind. These circumstances evidently shew that such a course ought to be avoided; and Captain Dixon observed that it would be by far the best for all vessels bound to the North-West coast of America, after doubling Cape Horn, to steer directly for the Marquesas; there they might obtain refreshments, and at the same time would be so well to the Westward, that in the farther prosecution of their voyage, he had every reason to think, they would escape those climates which we had experimentally found to be so very unhealthy.

Mr. John Etches, brother to our managing owner, (who was on board the Prince of Wales) informed me that they had been near a month in King George's Sound, but had done very little butinefs, having found a thip there called the Imperial Eagle, commanded by a Captain Berkley. She failed from Orlend the latter end of November, 1786, and arrived at King George's Sound near a month before the Prince of Wales and Prince's Roy L.

Chi fam



Captain Eerkely frequently boafted to Mr. Etches what an excellent cargo of thins he had purchased, and indeed there is some reason to suppose that he had been tolerably successful from the following circumstance.

Two vessels from Bombay were at King George's Sound in the fummer of 1786, and left one of their people behind; this man was found here by Captain Berkely, who gave the following account of him.

" His name is John M'Key; he was born in Ireland, and went to Bombay in the East India Company's fervice. (viz. the Captain Cook, Captain Loriè; and the Experiment, Captain Guife) were fitting out in 1785, on an expedition to the North West coast of America; that he engaged on board the Captain Cook as Surgeon. They failed from Bombay the 28th of November, 1785, and arrived at King George's Sound the 27th of June, 1786. That being very ill of a purple fever he was 1 ft behind for the recovery of his health, at the request of Mr, Strange, the Supercargo to both veilels. Mr. Strange defired him to learn the language and to ingratiate himself with the natives, to that if any other veffels should touch there he might prevent them from purchasing any furs, promising at the same time to return for him the enfuing fpring. That the two veffels procured 625 prime fea ofter fkins during their flay here, and left the Sound the 27th of July, intending to fail for Cook's River. That the Sa Otter, Capt in Hanna, from China, arrived at King Georges Sound in August, 1736, and that Captain Hanna offered to take him on board, which he refused, alledging, that he began to relia dried fifth and whale oil, was fatisfied with his way of life, and perie t'y contented to flay 'till next year, when he had no dou't

of Mr. Strange fending for him: that Captain Hanna left the Sound in September. That the natives had stripped him of his cloaths, and obliged him to adopt their mode of dress and filthiness of manners; and that he was now a perfect master of their language, and well acquainted with their temper and disposition. He had made frequent incursions into the interior parts of the country about King George's Sound, and did not think any part of it was the Continent of America, but a chain of detached islands.

178\*. Augud.

Mr. Etches (from whom I had this intelligence) affured me that no great dependance could be placed on M'Key's ftory, he being a very ignorant young fellow, and frequently contradicting himfelf; but that entire credit might be given to that part of it refpecting his adopting the manners of the natives, as he was equally flovenly and dirty with the filthieft of them all. His knowledge of the language was greatly short of what he boasted; neither was he very contented in his fituation, for he gladly embraced Captain Berkley's offer of taking him on board, and feemed delighted to think he was going to leave fo uncomfortable a place: however, admitting him to be possessed of but an ordinary capacity, he certainly must be better acquainted with the people here, from more than a year's refidence amongst them, than any occasional visitor could possibly be; and there can be no doubt but that Captain Berkley found him extremely ufeful in managing his traffic with the natives.

ls

)-

1C

10

ρ£

lli

11

1

Our meeting with these vessels was very fortunate, both on their account and our own. What we learnt from them rendered it entirely useless for us to make King George's Sound, and Prince William's Sound being their next destination, we not only could G g inform



inform them that nothing could be expected from that quarter, but at the same time point out the likeliest situations where furs might be procured; and Captain Dixon urged them by all means to make the N. E. side of Queen Charlotte's Islands, and the opposite land, which we judged to be the main.

In the evening of the 8th, Mr. Etches and both the Captains came on board us, and staid all night; in order to lose no time in procuring a chart of the coast, and in procuring every information in our power. During the afternoon and night we lay to, and at times made occasional boards, as suited our conveniency for keeping company, and to be at a proper distance from the land.

At nine o'clock in the morning of the 9th, we parted company with our new brothers in trade, faluting them with three hearty cheers, and wishing them success at least equal to our own. My next shall be a few general remarks concerning the coast. Adieu. Thine,

OFF KING GEORGE'S SOUND, August 9th.

W.B.

## LETTER XXXVIII.

A s we are now taking our final leave of the American coast a few remarks concerning it, in addition to what I have occasionally said, will, perhaps, not be unacceptable to thee.

Before

lt

ıt

13

ne

ο,

1c

17

ty

Iу

1787. August.

Before Captain Cook's last voyage to the Pacific Ocean, this part of the coast was little known. The celebrated Russian navigator, Beering, in the year 1741, fell in with the land in the latitude 58 deg. 28 min. North, and anchored in 59 deg. 18 min. But the account which is published of his voyage is very imperfect and inaccurate.

The Spaniards too, are probably well acquainted with the coast a little to the Southward of King George's Sound, and about Cape Edgcombe, at both which places they anchored in 1775; and I have reason to think that their knowledge of this part of the continent is confined to those particular situations.

What has been already faid will shew that the principal places afcertained with accuracy by Captain Cook, were King George's and Prince William's Sounds, and the river named after him; and no doubt it was from the plenty of furs he found in those harbours that this trade was first set on foot. Our rivals from the Indies certainly drew their informat on from the same source; and this, in some respects, has not been unlucky on our side; for they, not expecting to meet with sure in any other places than those mentioned by Cook, quietly sat down with what they could get in those harbours, and consequently we had to seek for other resources, or return home empty handed. By this means we fell in with Queen Charlotte's Islands, which (as I have already shewn) surpassed our most sanguine expectations, and afforded a greater quantity of furs than, perhaps, any place hitherto known.

That we have made confiderable additions to the geography of this coast, cannot be denied, yet much remains to be done; indeed, so imperfectly do we still know it, that it is in some measure



to be doubted whether we have yet feen the main land; certain 12 is that the coast abounds with islands, but whether any land we have been near is really the continent, remains to be determined by future navigators: Thus much we can venture to affirm, (and which is of the first consequence to this undertaking) that the fur trade is inexhaustible wherever there are inhabitants, and they (experience tells us) are not confined to any particular situation, but are scattered in tribes all along the coast, which (as far as concerns future traders to examine) extends from 40 to 61 deg. North latitude; and from 126 to 155 deg. West longitude.

This vaft country (with very little deviation) has the appearance of one continued forest, being covered with pines of different species, and these intermixed with alder, birch, witch-hazle, &c. besides various kinds of brush-wood; and the vallies and low grounds, which are exposed to the sun, and sheltered from the wind, assord wild currants, gooseberries, rasherries, and various other slowery shrubs. The soil on the hills is a kind of compost, consisting of rotten moss and old decayed trees. This is frequently washed down into the vallies by the sudden melting of the snow, and there incorporating with a light sand, forms a soil in which most of our garden preductions might be cultivated with success.

The climate, as may be expected, is various but; I do not think it to temperate even in King George's Sound as in England, for the hills of a moderate height are perpetually covered with thow.

I have already enumerated the various kinds of birds and marme productions we have met with. What account I can give of the quadrupeds thou mayest collect from the various skins purched

1.

bγ

nd

ur

11,

1-

nt

c.

W

10

115

ł,

ly

:li

5.

chafed by us. The only animals we faw amongst the natives, were dogs, they are of the wolf kind, very large, and appear quite domesticated. There is little doubt of variety of metals and minerals being found here. I have already observed, that we found a vein of coals in Cook's River. The paint used by the natives in daubing their faces and bodies, appears chiefly to be black lead and red oker; and we frequently saw large circular wreaths of copper both at Norfolk Sound and Queen Charlotte's Islands, which did not appear to be foreign manufacture, but twisted into that shape by the natives themselves, to wear as an ornament about the neck.

What number of inhabitants this extent of coast may contain, is not easy to determine with any degree of certainty; but from a moderate computation, there cannot be less than 10,000; indeed, appearances might warrant the conjecture of their being confiderably more, as the women appear very prolific, (every tribe we faw having numbers of young children) and the people are totally free from that long catalogue of difeates, which luxury and intemperance have introduced amongst more civilized nations. But then it must be remembered, that neighbouring tribes are generally at war with each other, and these commotions, both from the nature of their weapons, and the favage difpolition of the people, must be attended with fatal confequences; besides, there is reason to suppose that numbers are lost at sea, as they go out to a very confiderable distance a fishing, and should bad weather fuddenly come on, it is impossible for their canoes to live. These circumstances certainly tend to depopulate the country, and in some measure account for its being so thinly inhabited.

1787. August. The people in general are about the middle fize, their limbs ftraight, and tolerably well-fhaped; many of the older people are rather lean, but I never faw one perfon who could be called corpulent amongst them: both fexes are remarkably distinguished by high prominent cheek bones and small eyes. A love of dirt and filth is universally predominant all over the coast. In regard to their complexion, it is no easy matter to determine what cast that is; but if I may judge from the few people I saw tolerably clean, these Indians are very little darker than the Europeans in general.

The hair of both fexes is long and black, and would be an ornament to them, were it not for the large quantities of greafe and red oker constantly rubbed into it, which not only gives it a difgusting appearance, but affords a never-failing harbour for vermin. Sometimes, indeed, the women keep their hair in decent order, parting it from the forchead to the crown, and tying it behind after the manner of a club.

The young men have no beards, and I was at first inclined to think that this arose from a natural want of hair on that part, but I was soon undeceived in this particular, for all the men we saw, who were advanced in years, had beards all over the chin, and some of them whiskers on each side the upper lip.

As this supposed defect amongst the natives of America has occasioned much speculative enquiry amongst the learned and ingenious, I took every opportunity of learning how it was occasioned, and was given to understand, that the young men got rid of their beards by plucking them out, but that as they advance in years, the hair is suffered to grow.

r

li P

t

l

c

ihs

are

)1'-

ied

lirt

ard

aft

bly

in

01-

 $\operatorname{ind}$ 

lif-

er-

int

oe-

to rt,

WC

in.

C-

e-


d,

ii

1787. August.

In their drefs, there is little variety; the men generally wearing coats (fuch as I have already deferibed) made of fuch tkins as fancy fuggefts, or their fuccess in hunting furnishes them with, and fometimes the loofe cloak thrown over the shoulders, and tied with fmall leather ftrings. Befides this, fome of the more civilized fort, particularly those in Cook's River, wear a small piece of fur tied round the waift, when the heat of the day causes them to throw their coat afide, or they are disposed to sell it. The dress of the women differs in some respects from that of the men: their under garment is made of fine tanned leather, and covers the body from the neck to the ancle, being tied in different parts to make it fit close: over this is tied a piece of tanned leather like an apron, and which reaches no higher than the waift; the upper garment is made in much the fame manner as the men's coats, and generally of tanned leather, the women not caring to wear furs, as they were always unwilling to be stripped of their garments, which, should they happen to be worth purchasing, their husbands alway infifted on their being fold; indeed, the deportment of the women in general was decent, modest, and becoming.

It might be imagined, that the children of these savages would enjoy the free and unrestrained use of their limbs from their earliest infancy; this, however, is not altogether the case: three pieces of bark are fastened together, so as to form a kind of chair, the infant, after being wrapped in surs, is put into this chair, and lashed so close, that it cannot alter its posture even with struggling; and the chair is so contrived, that when a mother wants to feed her child, or give it the breast, there is no occasion to release it from its shackles. Soft moss is used by the Indian nurse to keep her child clean; but little regard is paid to this article, and the poor infants



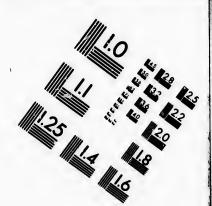



IMAGE EVALUATION TEST TARGET (MT-3)



Photographic Sciences Corporation

23 WEST MAIN STREET WEBSTER, N.Y. 14580 (716) 872-4503

STATE OF THE STATE



•



infants are often terribly excoriated, nay, I have frequently feen boys of fix or feven years old, whose posteriors have born evident marks of this neglect in their infancy.

Ornaments feem to differ in particular places more than drefs; for inflance---the aperture, or fecond mouth, a little above the chin, feems confined to the men of Cook's River and Prince William's Sound; whilft the wooden ornament in the under lip is wore by the women only, in that part of the coast from Port Mulgrave to Queen Charlotte's Islands.

Beads are held in much greater estimation in the harbours first mentioned than any where else within our observation. These ornaments were undoubtely introduced here by the Ruslians, who have constantly traded with these people for many years past, and beads have been generally used in barter, so that if we make this a rule for judging how far the Ruslians have had a direct intercourse on the coast, it will appear that they have not been to the Eastward of Cape Hinchinbrook: and I think this conjecture far from improbable.

There is at least two or three different languages spoken on the coast, and yet probably they are all pretty generally understood; though if we may credit the old Chief at Queen Charlotte's Islands, his people were totally ignorant of that spoke by the inhabitants to the Eastward, and which we judged to be the continent: they all appear uncouth and difficult to pronounce; yet though they abound in consonants, the words have rather a labial and dental, than a guttural pronunciation: however, I shall subjoin the numerals used by the natives of Prince William's Sound, Norfolk Sound, and King George's Sound, which will give thee a better

idea

cr

int

ſs;

lip ort

irst orho and his erthe far

the

od;

ids,

nts

licy

hey tal,

nu-

olk

tter

dea

idea of these different languages than any description of mine can possibly do; at the same time let me observe, that those used at King George's Sound ware furnished me by a friend whom I met with on board the Prince of Wales, otherwise thou mightest wonder at my presumption in sending thee the language of a place I never saw.

1787. August.

	Prince William's Sound and Cook's River.	Norfolk Sound.	King George's Sound.
One	Afhlenach	Tlaasch	Sorwock
Two	Malchnach	Taasch	Athlac
Three	Pinglulin	Noofch	Catfa
Four	Staachman	Tackoon	Moo
Five	Talchman	Keichin	Soutcha
Six	Inglulin	Ctletuschush	Noctpoo
Seven	Jacobs not	Takatuschush	Athlapoo
Eight	could not be afcertained.	Noofchatufchufh	Athlaquell
Nine	) be alcertained.	Koofchuth	Sarvacqueil
Ten	Coolin.	Chincart.	Highhoo.

These numerals are spelt as near the mode of pronunciation as I possibly can, and yet it is not in my power to speak them any thing like the natives. In regard to pronunciation, the inhabitants of Cook's River are the most perfect I ever met with or heard of; they will repeat the most difficult English words with great ease, and particularly those that begin or end with th, though Europeans in general are unable to do it.

I have already given thee fome description of the canoes in general, and I shall just add, that the finall ones in Cook's River are about eighteen or nineteen feet long, and curved at each end, II h




fomething like the neck of a violin; they are constructed of ribs of slender lath, and covered with seal skins. Their hunting and sishing implements are fastened with straps on the outside of the cance, so as to be laid hold of the moment the hunter sees his prey. The single cances are rowed with small double bladed paddles, and are managed by these people with great dexterity.

Besides the ornaments already mentioned, the Indians are very fond of masks or visors, and various kinds of caps, all of which are painted with different devices, such as birds, beasts, sishes, and sometimes representations of the human face; they have likewise many of these devices carved in wood, case some of them far from being ill executed.

These curiosities seem to be greatly valued, and are carefully packed in neat square boxes, that they may the more conveniently be carried about.

Whenever any large party came to trade, these treasures were first produced, and the principal persons dressed out in all their sinery before the singing commenced. In addition to this, the Chief (who always conducts the vocal concert) puts on a large coat, made of the elk skin, tanned, round the lower part of which is one, or sometimes two rows of dried berries, or the beaks of birds, which make a rattling noise whenever he moves. In his hand he has a rattle, or more commonly a contrivance to answer the same end, which is of a circular form, about nine inches in diameter, and made of three small sticks bent round at different distances from each other: great numbers of birds beaks and dried berries are tied to this curious instrument, which is shook by the Chief with great glee, and in his opinion makes no small addition



Indian Song as generally Sung by the Natives of NORFOLK SOUND previous to commencing trade



to the concert. Their fongs generally confift of feveral stanzas, to each of which is added a chorus. The beginning of each stanza is given out by the Chief alone, after which both men and women join and sing in octaves, beating time regularly with their hands, or paddles: meanwhile the Chief shakes his rattle, and makes a thousand ridiculous gesticulations, singing at intervals in different notes from the rest; and this mirth generally continues near half an hour without intermission.

1787. August.

I shall here write down, in notes, a song which I often heard whilst we lay in Norfolk Sound: my knowledge of the science is so very superficial that I can say but very little as to its accuracy; however, it will serve to convey a better idea of the music used on the American coast than any other mode of description can do; at the same time it should be observed, that they have a great variety of tunes, but the method of performing them is universally the same.

Whether or no they make use of any hieroglyphics to perpetuate the memory of events, I cannot say, though their numerous drawings of birds and sishes, and their carved representations of animals and human saces, might, perhaps, warrant a supposition of the kind. Many of these carvings are well proportioned, and executed with a considerable degree of ingenuity, which appears rather extraordinary amongst a people so remote from civilized refinement. But then we must consider that this art is far from being in its infancy; a fondness for carving and sculpture was discovered amongst these people by Captain Cook: iron implements were then also in use; and their knives are so very thin that they bend them into a variety of forms, which answer their every purpose nearly as well as if they had recourse to a carpenter's tool.

Hh 2

co

So

po

cu fin

wl

ing ing

ab

rec

wo

tic

Il

kn

the his

tie

m

ot

wa

ta

OF

re

of

Au ait.

cheft. At what period iron was introduced on this coast is very uncertain, but it must doubtless be a considerable time ago; and I may venture to affert that their implements are not of English manufacture, so that their is little doubt of their being obtained from the Ruslians. The only implement I saw, (iron excepted) was a toe made of jasper, the same as those used by the New Zealanders.

The ingenuity of these people is not confined to devices in wood, or drawings on bark; they manufacture a kind of variegated blanket or cloak, something like our horse cloths; they do not appear to be wove, but made entirely by hand, and are neatly sinished: I imagine these cloaks are made of wool collected from the skins of beasts killed in the chace; they are held in great estimation, and only wore on extraordinary occasions.

Befides the skin coats and cloaks wore in common, they have large coats purposely for war, made of the elk skin, tanned, and wore double, sometimes threefold. Their weapons are spears fixed to a pole six or eight feet long, and a kind of short dagger, which is wore in a leather case, and tied round the body: to this dagger a leather thong is sastened, at the end of which is a hole for the middle singer, the leather is afterwards twisted round the wrist, in order to fix the dagger firm in the hand; so that the warrior loses his weapon only with his life.

Food in the winter feason consists chiefly of dried fish, but when the time of hunting comes on, they have greater variety, amongst which broiled seal seems to be reckoned a most delicious repast; they sometimes offered us pieces of it, and on our refusing this dainty, always looked at us with a mixture of astonishment and contempt.

contempt. In the fpring, or rather fummer, here are variety of herbs' which the natives eat with great relish; and in Norfolk Sound, we faw the wild lilly root in abundance. Though these poor favages are in their general manners truly in a state of uncultivated barbarisia, yet in one instance they can boast of a refinement equal to that of more polite nations, and that is gaming, which is carried on here to as great a pitch (comparatively speaking) as at any of our moderate fashionable clubs. The only gaming implements I faw, were fifty-two fmall round bits of wood, about the fize of your middle finger, and differently marked with red paint. A game is played by two persons with these pieces of wood, and chiefly confifts in placing them in a variety of positions, but I am unable to describe it minutely. The man whom I before mentioned our having on board at Port Mulgrave, loft a knife, a spear, and several toes at this game in less than an hour: though this lofs was at least equal to an English gamester losing his estate, yet the poor fellow bore his ill-fortune with great patience and equanimity of temper.

Time is calculated by moons, and remarkable events are remembered with ease for one generation, but whether for any longer period is very doubtful.

Sea otter skins are the staple commodity in the fur trade, the other varieties we have met with I have before enumerated, and I was informed by Mr. Etches, that King George's Sound produced as many different forts of ikins as Cook's River: I have also taken notice of the articles most acceptable in barter, and shall only add on that head, that copper is almost the only article in request at King George's Sound; and though faws are obviously of the greatest use to the Indians, yet we found them so little valued,

## A VOYAGE TO THE

1787. Angust. lued, that they would scarcely take a saw for a seal skin; but time and use will no doubt teach them the value both of these and other utensils left by us on the coast.

I have now taken notice of every circumstance respecting these people that fell within my immediate observation. I might indeed spin my letter into a volume, with notions merely conjectural; such as the origin of these people, from what country they first emigrated, &c. &c. but as conjectures are sometimes partial, often uncertain, and therefore inconclusive, I am sure thou wilt be pleased that I do not trouble thee with any thing of the kind, and wilt perhaps think me sufficiently tedious already—so that I shall conclude, with persect assurances of unalterable esteem and attachment, thine, &c.

W. B.

DATED AT SEA, August 15th.

## LETTER XXXIX.

HAVING already given thee every information in my power respecting the dreary and inhospitable American coast, I shall return to our proceedings on board. I have already observed, that we parted with our new friends in the morning of the 9th of August, they steering for Queen Charlotte's Islands, and we shaping our course for Sandwich Islands, in far better spirits

Po wa

> wa tuo

> bre no

> > cui cal two

the lat lor

by our by pro

an

thrn when we left the coast last year. At 10 o'clock, Woody Point bore North by East 7 leagues distant; our latitude at noon was 49 deg. 30 min. and the longitude 128 deg. 10 min. West.

time

ther

thefe

deed

iral;

first

rtial, wilt

sind,

iat I

and

IVCI

lt, 1

erv-

the

and

irits .han 1787. August.

From this to the 12th, we had a fresh steady breeze at North West, with moderate weather. Our latitude at noon on the 12th, was 44 deg. 22 min. North; and 131 deg. 59 min. West longitude.

From the 12th to the 15th, we had chiefly light variable winds, with calms by turns. Early in the morning of the 16th, a fresh breeze again sprung up at North North West. Our latitude at noon was 41 deg. 41 min. and the longitude by lunar observation, 131 deg. West.

For some days past, we had seen an innumerable quantity of curious animal and vegetable substances floating on the water, called by failors, Portugueze men of war; the bottom part is about two inches long, oval, and of a purple colour; the upper part is quite thin and expanded, nearly in the shape of a fan. We found the variation of the compass here 16 deg. 16 min. Easterly. Our latitude at noon on the 17th, was 40 deg. 8 min. North; and the longitude 133 deg. 26 min. West.

The wind hauled gradually to the Northward and Eastward, and by the 21st we might be said to have a regular North East trade: our latitude at noon was 34 deg. 28 min. North; and the longitude by lunar observation 136 deg. 20 min. West. The wind continued pretty constant at North-East, and the weather in general moderate and fine.



On the 2d of September, being in 20 deg. 1 min. North latitude and 150 deg. 3 min. West longitude, we steered due West, in order to make Owhyhee, the principal of the Sandwich Islands.

Our latitude at noon on the 3d was 19 deg. 55 min. North, and our longitude, being the mean of several sets lunar observations, 152 deg. 9 min. West.

At fix o'clock in the morning of the 5th we faw Owhyhee, which bore from South South West to West, one-fourth North, about four-teen leagues distant; the latitude at noon was 20 deg. 4 min. and the longitude, by lunar observation, 154 deg. 41 min. West. The breeze growing light, we could not fetch the land by day-light, so that at fix o'clock we hauled our wind to the Northward, making occasional boards during the night.

This paffage, from the American coast to Owhyhee, has been by far the most favourable of any we have experienced during the voyage; we have performed it in less than a month, whereas we expected to have been at least five weeks: however, we had fresh reason to admire the goodness of Providence, which had been with us during the whole of our voyage, and more particularly in this instance, for the scurvy had already made a rapid progress amongst the ship's company, scarcely a person on board being free from its baneful influence, and several of our people rendered incapable of doing their duty, so that had the passage hither been long and tedious, it doubless would have proved fatal to many of us, notwithstanding every antiscorbutic on board was administered in the most liberal manner; but the hope of speedily procuring fresh pork and vegetables now insufed new life and vigour into every person.

I thall

I shall just observe here, that our people, while on the coast, had falted large quantities of halibut, and always eat it in preference to the ship's beef and pork. Whether or no their devouring this falt fish, at no kind of allowance, might accelerate the scorbutic complaint, I leave to the faculty to determine.

lati-

t, in

orth, erva-

hich

four-

and

The

t, fo king

been

z the

e cx-

freth

with

this

mgit

n its

le of

and

not-

i the

freth

very

fhall

But to return .--- At feven o'clock in the morning of the 6th we bore away to the Westward, and seeing a number of canoes coming from the land, we hove to in order to trade with them: the people brought great plenty of fmall hogs and potatoes, and were as fond as ever of iron, though we were afraid that the Imperial Eagle, and feveral of the Bengal ships, touching here, would have been prejudicial to the trade.

By ten o'clock a vast number of canoes were along-side us, and the Indians traded very eagerly, many of them climbing up the ship's fide for that purpose, and numbers merely to gratify their curiofity, and look for any thing they could run away with. One of this last description, watching his opportunity whilst all of us were bufily engaged with the traders, fnatched a poker from the Armourer's forge and jumped over board with it. We called to him repeatedly to bring it back, but all in vain, the fellow fwam off with it, and feemed remarkably well pleafed with his acquifition: prefently one of the canoes picked him up, and they paddled away for the shore. On this our Captain determined to make an example of him, and the more fo, as if he was fuffered to escape with impunity, we should find it impossible to trade with such a multiplicity of people, without being continually subject to their depredations: on which feveral muskets were fired at the thief, and we prefently faw that he was very feverely wounded, by his bleeding profusely. After some time, his companions were per-

fuaded

1787. September. fuaded to bring him along-fide, and we got him on board. The ball had struck his under-jaw, and hurt part of the upper-lip. Our Surgeon dressed the wound in the best manner he was able, and we fent the poor fellow away; but before he left us, he petitioned the Captain for a toe, and received it.

The Indians were not in the least intimidated by this circumflance, but traded with us presently afterwards, as if nothing had happened.

It was not our Captain's intention to anchor at this island, but ply off and on occasionally, in order to procure a good supply of hogs and vegetables, and all the line we could meet with, this part of Owhyhee affording great plenty of fishing-lines, which we had found, by experience, to be particularly useful in making ropes for various purposes.

At noon we saw Mowee, the East end of which bore North 56 deg. West, about twelve leagues distant, and the extremes of Owhyhee, from South 76 deg. West to North 30 deg. East, about eight miles distant from shore: our latitude was 20 deg. 17 min. North.

The weather during the 7th being moderate, we plied occasionally, as best suited our conveniency for trading with the people, who kept supplying us with hogs and vegetables; so that by the evening we had got an ample supply of provisions.

At fix o'clock in the morning of the 8th, having a fresh Easterly breeze and fine weather, we stood along the shore, for the Westermost point of the island, which at noon bore South, about sive leagues

So in fin

le

nı

ft

in

gi ta

of

ρι

o'o

th

di

th

no us ch

W

fer In clo

ing W ele

leagues distant, and our distance from shore about four miles: a number of canoes followed us, but being favoured with a fresh steady breeze, we foon left them behind. About one o'cleck, being well in with the South-West point, we have to, in order to give the people an opportunity of trading for curiofities, our Captain having given them liberty for that purpole. A vast number of canoes came along-fide us from this part of the island, and we purchased a good quantity of line for the ship's use. At three o'clock we made fail, and bore up for Whahoo, that being the place Captain Dixon intended to wood and water at. At fix o'clock the fmall island Tahoura, bore North 60 deg. West, about 8 leagues distant. In the evening the breeze freshening, we double-reefed the topfails and mainfail, and at ten o'clock hauled our wind to the Southward, it not being prudent to run in the night. At five o'clock in the morning of the 9th we wore and made fail; the weather was fine, with a fresh Easterly breeze, which continued during the former part of the day, but afterwards we had light baffing winds, with calms by turns. At noon, the West end of Ranai bore North 10 deg. West, about ten miles distant. During the after-

noon we had feveral canoes from Ranai along-fide, which brought us a number of fishing-lines, but little besides: these we pur-

At fix o'clock a bluff-head on the West side of Ranai, much refembling Beachy-Head, bore North 6 deg. East, five miles distant. In the evening we had feveral heavy fqualls, which caused us to close-reef the topsails, and fingle-reef the mainfail; but about midnight the weather grew moderate, and at day-light in the morning of the 10th, we fet all fail on feeing Whahoo right a-head. We were favoured with a fresh Easterly breeze, and by half past eleven o'clock, being well into the bay we formerly ancho ed in,

Ii 2

chased with small toes.

1787. September. we came to with the best bower, in eight and a half sathom water, over a sandy bottom interspersed with rocks. The extremes of the bay bore from South 80 deg. East, to South 68 deg. West, about two miles distant from shore.

Our intention was to flay here no longer than was necessary to procure wood and water, as we knew from sad experience that it was scarcely possible to lay here for any length of time without injuring our cables, not only on account of the soul bottom, but from the heavy swell constantly setting into the bay at South East.

There was feveral canoes along-fide, fome of which we fent on fhore for water; but few of the people brought any, faying that every thing was tabooed.

During the afternoon our people were employed in fetting up the rigging fore and aft. Towards the evening our vifitants were pretty numerous, but they confifted chiefly of females who came along-fide, expecting to get hufbands for the night, fo that though we at prefent were refricted from necessary articles, yet those who were disposed to solace themselves with the chearful Whahoo damfels, had no reason to repine. In the morning of the 11th our old friend the Priest, with his usual attendants, paid us a visit. From him we learnt that the King proposed paying us a visit, before the natives were allowed to furnish us with water or provisions. Accordingly, about noon Teereteere came on board, attended by a number of Chiefs, and his nephew Myaro, whose shape and sigure I had so greatly admired when last at this place. He was grown trather stouter than when I saw him last, but his skin was covered n several places with a kind of white scurf, which at first I ima-

gined

gined to be the effect of his drinking ava. On asking him about it, he told me that it was a breaking out very common amongst them; and so far from being occasioned by drinking ava, that it was a crime for so young a person as himself to touch it.

e

0

it

ıt

n

h

10

1-

lľ

t.

2-

S.

 $\mathfrak{a}$ 

re

d

1787. September.

The King brought a fine hog and some cocoa-nuts as a present: but it was evident that he meant to regulate his conduct towards us by the reception we gave him, and that we might expect our wants supplied in proportion as he approved of our presents: he enquired repeatedly after Captain Portlock, and appeared very anxious to see him. Myaro, and several of the Chiefs asked after Piapia, and seemed well pleased to hear of his being at Atoui.

After Teereteere had fatisfied his curiofity, and Captain Dixonmade him a present of some toes and other trifling articles, he went on shore; and we presently sound the good effects of our bounty, great numbers of the natives slocking to us with water, so that by sun-set we had filled sources butts.

By day-light in the morning of the 12th, we were furrounded by canoes full of water, fo that the remainder of our empty casks were presently filled, and many of the poor Indians emptied their gourds into the sea, when they found we had no occasion for any more. Our next object was to procure wood, which our friends no sooner knew than they paddled away for the shore, and in less than an hour began to supply us very briskly. They also brought a great quantity of fruit, somewhat resembling a nectarine, and which I had not noticed when last at this island: they eat very agreeably, and are cool, juicy, and refreshing. The natives supplied us but sparingly with hogs and vegetables, but we had not the least want of either, the supply we got at Owhyhee being far from expended.

1787 September About noon Tecreteere and his attendants paid us another visit, bringing two hogs and some cocoa-nuts as a present. The Armourer being at work, Captain Dixon ordered him to make a pahou for the King, which pleased him wonderfully, and he expressed his friendship for us in the most unreserved manner, promising to accommodate Po Pote, when he came, with every thing the island afforded.

By three in the afternoon we had got a sufficient quantity of wood on board, and our Captain determining to leave this place as soon as possible, the people were employed in clearing the decks, and getting every thing ready for sea. Thou wilt probably hear from me at Atoui. Thine,

W. B.

h fe n a iii tl

li

b

Ί

17

WHAHOO, September 13th.

## LETTER XL.

AVING a fresh Easterly breeze, we weighed anchor at five o'clock in the morning of the 13th, and made sail for Atoui. During our stay at Whahoo, the Wind had been steady at E. N. E. and the weather very moderate. The mean of the thermometer 79 deg. and the latitude of our anchoring birth 21 deg. 16 min. North.

Ι

We had been favoured with the company of the old Priest and his attendants since the morning of the 12th; and no canoe now comng for him, we made several boards in the bay, being unwilling to take the old man to Atoui, if we could avoid it.

1787. September

Towards feven o'clock the Priest's canoe came along-side; and presently afterwards we saw that of the King putting off in a great hurry, on which we backed the main-topsail, and soon found it to be Tereteeree and his attendants.

When the King came on board, he seemed to be forry that we should leave Whahoo so soon, and endeavoured to persuade us that his only motive in paying this visit was to bid us farewell: but it was easy to perceive that interest principally brought him on board; and that he was unwilling we should leave the island, and have all our wants supplied so very expeditiously, without making some addition to our former presents; though, to do him justice, no demand of the kind was directly made; but he frequently infinuated, that our being so speedily supplied with wood and water, was in consequence of his immediate orders for that purpose; and that the same respectful attention should be shewn to Po Pote, whenever he arrived. As Tereteere seemed to lay great stress on this last circumstance, our Captain made him a present of a sew axes and saws, with which he was pleased to the highest degree imaginable.

Our course being near that part of the island where the King usually resided, he staid on board some time, and was much delighted to see the ship under sail. As we were steering nearly before the wind, Captain Dixon ordered the man at the helm to suff up and bear away occasionally, a circumstance which engaged Tereteeree's attention very much, and excited his surprize and admiration.

Towards

1787. September. Towards eleven o'clock, being nearly abreast Whititte Bay, the King's refidence, he left us, with many professions of friendship, frequently repeating the word proba; or, I wish you a good voyage and a fair wind.

In the afternoon, and during the night, we had light variable winds, the weather close and fultry. In the morning of the 14th, a moderate breeze fprung up at N. N. E. At noon, the South West point of Whahoo bore South 75 degrees East; and the North West point North 83 degrees East, about eight leagues distant.

During the afternoon and night, we had light baffling winds, with intervening calms. At eight o'clock in the morning of the 15th, we faw King's Mount, Atoui, which bore North West by West haif West, nine leagues distant. At noon we had a light Easterly breeze and clear weather. The meridian altitude gave 21 deg. 43 min. North latitude. At fix in the afternoon, the extremes of Atoui bore from North 20 deg. West, to South 85 deg. West; distant from shore four or five leagues.

The evening being cloudy and dark, at feven o'clock we hauled by the wind to the Southward, and tacked occasionally during the night. At five in the morning of the 16th, we bore up and made fail, with a light Easterly breeze. By nine o'clock we were within two miles of the East side of Atoui. A number of the natives presently came along-side, bringing us potatoes and taro, which we purchased for nails. Our latitude at noon was 21 deg. 52 min. North. Workept standing along shore for Wymoa Bay; but the wind being light and variable, it was doubtful whether we should be able to effect our purpose. Great numbers of canoes now came along-side the vessel; and many of the people were rejoiced to see

us again: numbers of them asked after Po Pote, and seemed concerned that he was not in our company. On our asking after Abbenooe and his fon Tyheira, the people told us they were both at Onechow.

¢

d

١,

h

h

ŝ,

ıc

y it

X-

35

ıt.

th

es

١v

cd

h.

ιd

be

110

cc

us

1787. September.

About five o'clock, our old friend Long-shanks came on board; he was so rejoiced to see his former acquaintance, that tears ran down his cheeks, and it was some time before he became perfectly calm and collected. From him we learned that Abbenooe was on shore at Attoui, and not at Oneshow, as we had been informed.

The little breeze we had during the afternoon dying away, at fix o'clock we came to with the finall bower, in nineteen fathom water, over a fandy bottom, about two miles to the Eaftward of our former fituation.

Soon after this Tyheira came on board, and (on our asking after Abbenooe) began to tell us a very lamentable ftory, the purport of which was, that fince we left Atoni, a ship had been there; that the Captain used the inhabitants very ill, and even killed several of them; that on this account his father durst not come to us, not knowing our vessel at so great a distance. Captain Dixon told him, that no trade whatever should be carried on until Abbenooe had been on board; on which Tyheira immediately fent a canoe to fetch his father, and at the same time hoisted a signal, to let him know that he might come fafely. This had the defired effect, for in less than half an hour we had the pleasure of seeing our good friend Abbenooe on board, and he was no less pleased to fee his old acquaintance again; but feemed forry that Captain Portlock (or Po Pote, as he called him) was not with us. From what Tyheira had told us respecting the strange vessel, we were inclined to think that it was Captain Meares who had quarrelled K kwith 1787. September. with the natives, especially as our Captain had recommended him to touch at Atoui in preference to any of the islands. On our asking Abbenooe about this circumstance, he informed us that the Nootka had left Atoui twenty days, and that the Captain was enou, or a bad man, and had not given any present whatever, though he had been plentifully supplied with every refreshment the island assorbed.

Our Captain's intention was not to stay here any longer than was necessary to procure a good supply of hogs, and as many vegetables as would serve the ship's company whilst they kept good, and indeed this seemed likely to detain us but a very short time, for early in the morning of the 17th we were surrounded with canoes, filled with taro, potatoes, cocoa-nuts, and sugar-cane: many of them had sine large hogs, particularly Abbenooe, Tyheita, Long-shanks, and old Toe-Toe, the Chief who used formerly to supply us so plentifully with taro. We presently purchased more hogs than we could conveniently carry away alive: on this our Captain ordered the people to kill and salt as many for seather as were sufficient to fill two puncheons.

Early in the morning of the 18th our decks were crouded with vifitors; for, although it had been our conftant cuftom when at these islands before, to admit very sew people on board, yet at this time it could scarcely be avoided, especially as Captain Portlock was absent, and we were willing to shew every attention in our power to all those who had rendered any little services to either vessel.

Amongst the rest of our new guests, Tyheira introduced his wife and two little boys: the eldest is a sharp little fellow, about

four

four years old; the younger, still in his mother's arms. She is a very pretty modest looking woman, and seems to regard her children with a fondness truly maternal: Tyheira, by way of paying a compliment to our Captain, has named his eldest boy Po Pote, after Capt. Portlock, and the younger Ditteana, after Capt. Dixon.

1787. September

Abbenooe informed us, that the King proposed coming on board in the course of the forenoon, and about ten o'clock *Tiara* made his appearance in a large double canoe, accompanied by another, in which were his daughter and two nieces. The attendants on these great persons were very numerous, and joined in a bevoa, or song, on their coming on board, superior to any thing of the kind I ever heard at these islands.

n.

lı

y

d

is

l-

lı

ıt

is

k

ır

is

The king was greatly pleased to see us again, and enquired particularly after Po Pote. On being told that we should stay no longer than to procure a supply of provisions, he seemed folicitous to accommodate us with every thing the island afforded, and indeed all the Chiess vied with each other in speedily supplying our various wants; even interest seemed to be forgot in the good natured bustle of kind and friendly offices.

Amongst the many instances of kindness and good natured attention we met with at this time from the Chiefs in general, I cannot omit mentioning an action of Long-shanks, as it does him the greatest honour, and would reflect credit even on a person of education and refined sensibility.

Long-shanks had been often on board when we were last at Atoui, and by that means was personally acquainted with all our people. Being naturally curious and inquisitive, he now K k 2

took an opportunity of going amongst them to ask a number of questions about the voyage. On going down between decks, he met with the Carpenter, who had been troubled with a lingering disorder for a considerable time, and at present was very weak and poorly. His pale countenance and emaciated figure affected poor Long-thanks very fenfibly; a tear of pity stole unheeded down his cheek, and he began to enquire about his complaint in a tone of tenderness and compassion: seeing him very weak and infirm, he gently chafed and preffed the finews and mufcles of his legs and thighs, and gave him all the confolation in his power. Prefently afterwards he came upon deck, called his canoe, and went on fhore in a hurry, without taking leave of any person on the quarterdeck, which was contrary to his usual custom; but he returned very thortly, bringing a fine fowl along with him, which he immediately carried down to the Carpenter, told him to have it dreffed directly, and he hoped it would make him better in a day or two.

This circumstance shews, that these peopl: are far from being destitute of the fine feelings of human nature, and at the same time may lead one to imagine that diseases are not very uncommon amongst them.

About noon a fresh breeze springing up from the Northward, Captain Dixon wished to embrace this opportunity of weighing anchor; but on looking over our stock of vegetables, it was judged necessary to procure a further supply, as we not early wasted them for the ship's use, but also to feed the hegs, of which we had near eighty on board, large and small. No sooner was the king informed of what we wanted, than he immediately went on shore, together with Abbenooe, Toe-Toe, Tyheira, and Long-shanks, all of them promising to come back very soon with

arou arou, or great plenty of taro. In the mean time we un-moored, and got every thing ready for fea.

C

ď

٦.

is )[

10

d

У

e.

ď

, ...

d

S

ÿ

1787. September.

About three o'clock the King and Chiefs returned, each bringing a large double canoe loaded with taro and fugar-cane, fo that we were now completely furnished with every necessary article the island afforded.

The expedition and dispatch with which we got this last taro, and their free and generous manner in bringing it on board, both furprized and pleased us; and our Captain was not flow in making suitable returns. To the King he gave a pahou, a large baize cloak edged with ribbon, and a very large toe, which pleased him so much, that he began to think himself the greatest monarch in the universe. The other Chiefs were rewarded with toes, axes, and saws, entirely to their satisfaction. The ladies, too, (of whom we had no small number of considerable rank on board) were liberally ornamented with buttons and beads. In short, all parties were perfectly pleased, and were profuse in their professions of kindness and acknowledgment.

Before we finally leave these islands, thou, perhaps, wilt expects a kind of supplementary account in addition to what I have occafionally said respecting them and their inhabitants. What sew remarks I am able to make, are now very much at thy service.

These islands were discovered by the late Captain Cook, during his last voyage to the Pacific Ocean. He named them Sandwich Islands, in honour of the Earl of Sandwich, his particular patron, and who at that time presided at the Admiralty Board.

This discovery, sufficient alone to render his name immortal, may be said to have brought him to an untimely end, as he lost his life at Owhyhee, in consequence of a dispute with the natives.

\*They are fituated from 18 deg. 54 min. to 22 deg. 15 min. North latitude; and from 154 deg. 56 min. to 160 deg. 24 min. West longitude, and are eleven in number; viz. Owhyhee, Mowee, Ranai, Morokinne, Tahoaroa, Moretoi, Whahoo, Atoui, Onechoura, Nehow, or Onechow, and Tahoura. The particular extent of each island I cannot give thee, as thou mayest know from the tenor of my former letters that our acquaintance with the major part of them is very superficial: on this head I shall just observe, that Owhyhee is the farthest to the Southward and Eastward, the south point being in 18 deg. 54 min. North latitude; and the Eastermost part 154 deg. 56 min. West longitude. The rest trend in a direction nearly North West, and in the order already mentioned; the North point of Atoui being 22 deg. 15 min. North latitude; and the West part of Tahoura in 160 deg. 24 min. West longitude.

Mowee is fituated next to Owhyhee, and appears to be about twenty miles long. According to Captain Cook's account there is a fine bay to the East fide of this island, which we proposed making in November last, but were prevented by contrary winds. Tahoaroa and Morokinne are situated betwixt Mowee and Ranai; they are mere garden spots, and I cannot say whether they are inhabited. Ranai is considerably smaller than Mowee; its produce is much the same with that of the islands in general. Moretoi

<sup>\*</sup> See a chart of the itland in Cook's last Voyage to the Pacific Ocean, vol. iii.

al,

oft

25.

111.

in.

ec,

ui, lar

WO

ith

all

 $_{
m hn}$ 

iti-

de. der

15

eg.

out

ere

fed

ıds.

ai;

ro-Io-

toi

zetoi is the next to the Northward and Westward: its extent appears much the same as Mowee.

1787. September.

Whahoo I am inclined to think is next to Owhyhee in point of extent, it being more than thirty miles long, and at least twenty miles over in the broadest part. The latitude of the bay in which we anchored is 21 deg. 15 min. North.

Atoui is rather more than a degree to the North West of Whahoo; it is about thirty miles long, and sisten miles over in the broadest part. Onechoura is very small, and is situated between Atoui and Onechow; its chief produce is yams. Onechow is considerably larger, being about ten miles over. Tahoura is the Westermost island of the groupe, and I believe is uninhabited.

These islands in general are mountainous, and some of them remarkably so. Captain King \* estimates Monakaah and Monaroa, two mountains of Owhyhee, to be considerably higher than the samous Picque of Tenerisse and the high land on Mowee seems little inserior in height to either of them. I have before observed that the summits of the two former are perpetually covered with snow, and yet the numerous and well cultivated plantations round their base, and the exuberant foilage of the trees with which their sides are covered, totally destroy every idea of Winter. Nor is the prospect of the islands in general less variegated or pleasing; the country next the sea is generally crouded with villages, which are shaded from the scorching heat of the sun by the spreading branches of the cocoa, palm, clove, pepper, mulberry tree, &c. As your eye advances further into the country, numerous plantations

<sup>\*</sup> See Cook's last Voyage to the Pacific Ocean, vol. iii. p. 104.

tations, laid out in the most regular manner, engage your attention, 'till the landscape is finally closed by the mountains, which are cloathed to the very summit with all the verdure of everlasting spring.

Though these islands are fituated within the tropics, yet experience has shewn us that trade winds are far from being constant here, particularly to the Westward of Whahoo: the weather teo is frequently unsettled; and another very great inconvenience attending these islands, is the want of a good harbour; though in the summer months I doubt not but vessels may lay either in Karakakoa Bay, Owhyhee; or Wymoa Bay, Atoui, with great safety.

I imagine the climate is much the fame as that of tropical islands in general. The mean of the thermometer during our stay here was 80 degrees.

Owhyhee is by far the most plentiful island of the whole; we may indeed assign as one reason for this, that it is larger than any two of the rest, but then its inhabitants are equally numerous in proportion to its extent, and I am inclined to think they are much more so, consequently the land is more universally cultivated than at any of the other islands, which at once accounts for the great plenty of vegetables, &c. met with here.

In my next thou wilt have what few remaining particulars I can furnish thee with respecting these islands; and thou mayest depend on their being such as have fallen within my immediate observation. Adieu. Thine, &c.

W.B.

Atoui, September 18th.

LETTER

'n,

ne g.

re, is

111

111

ty.

cal

ur

we

.11V

in

ich

an

cat

s I eft

atc

1787. September.

## LETTER XLI.

HE circumstance which renders Owhyhee peculiarly eligible to touch at, is the great number of fine hogs it affords: fowls too are in great plenty here. In regard to vegetables, breadfruit, potatoes, and plantains, are the most plentiful; taro is more scarce, and rather indifferent, and there are very few yams to be met with.

Atoui is certainly the second island for refreshments, and is in some respects superior to Owhyhee: it produces many fine hogs, the greatest abundance of excellent taro, together with potatoes and plantains. Cocoa-nuts are met with here in greater abundance than, perhaps, at all the other islands together; and there is plenty of fine salt, which is peculiarly useful in curing pork for sea-store: add to this, plenty of excellent water is easily procured, and at least a temporary supply of wood. The Chiefs are easily attached to your interest, and by that means every business is carried on with the greatest order and regularity.

Whahoo, though greatly inferior to either of the islands just mentioned in regard to hogs or vegetables, yet it confessedly claims a first place for supplying those most necessary articles, wood and water; and I have reason to think that in a few years it will equal Atoui in point of fertility. A spirit of improvement seems to animate the people to a very great degree; and it is really associated by the confishing that the people was a very great degree; and it is really associated by the confishing that the people was a very great degree; and it is really associated by the confishing that the people was a very great degree; and it is really associated by the confishing that the people was a very great degree; and it is really associated by the confishing that the people was a very great degree in the confishing that the people was a very great degree in the confishing that the confishing that

1787.

nishing to see the different aspect many parts of the island now September, wear to what they did the first time we anchored there. The bay we lay in, and Whititte bay in particular, are crouded with new plantations, laid out in the most regular order, and which feem to be in a very flourishing state of cultivation.

> Oneehow is remarkable for the great quantity of excellent yams it produces; there is also a sweet root called tee, or tea, found here: it is generally about the thickness of a person's wrist, but fometimes much larger, and is generally baked by the natives previous to their bringing it for barter. This root is of a wet, clammy nature, and with proper management makes excellent beer.—The other islands in general produce a few hogs, together with potatoes, bread-fruit, taro, plantains, and falt; which last article renders these islands superior to Otaheite, or any of the beautiful islands in the Southern Pacific Ocean, none of them producing any of this very useful article.

> Hogs and dogs are the only quadrupeds we faw here. The dogs appear to be of the cur kind, dull and heavy; they have fliarp pointed ears projecting towards the nofe.

> Birds are not in any great variety here: the humming-bird already mentioned, are by far the most numerous, and of which there are two species; viz. the red-bird before described, and another, the breast of a pale green, the back and wings of a light brown. There are also ducks, terms, owls, &c. Great numbers of the tropic bird and man of war bird breed at Tahoura, (which is uninhabited) and are frequenly caught there by the natives. The fifh most frequently met with here are dolphins, cavallies, tharks, &c. Sharks are much esteemed, probably on account of their

their teeth, and the food they afford to the Towtows or menial fervants, who are restrained from eating the better kinds of fish.

ιy

m

18

ıd

y

s,

rs

ls

Σf

h

l

S

lı

1787. September.

The wood at these islands is very plentiful on the mountains, and of various kinds; but the principal are chiefly two, one refembling mahogany, the other ebony.

What number of inhabitants these islands contain, is impossible for me to fay with any degree of certainty. aptain King computes them at four hundred thousand, but, with all deference to fuch respectable authority, I cannot help thinking this account greatly exaggerated, and indeed this is pretty evident from fimilar paffages in the fame voyage. Captain Cook, when at Atoui in the beginning of the voyage, estimates that island to contain thirty thousand inhabitants, and this from a supposition that there are fixty villages on the island, each containing five hundred people. This calculation is certainly in the extreme, but Captain King makes it still greater, and concludes Atoui to contain fifty-four thousand inhabitants, which is furely too many by at least one half. If therefore we deduct from the remainder of his calculations in the fame proportion, and reckon the whole number of inhabitants at two hundred thousand, I am persuaded it will be much nearer the truth than Captain King's calculation, which feems to be founded on opinion merely speculative, rather than the refult of close observation.

These people in their temper and disposition are harmless, inoffensive, and friendly; not subject to passion, or easily provoked;
in their manners they are lively and chearful, ever ready to render any little service in their power even to strangers, and putfue every thing they undertake with unremitting diligence and ap
L 1 2

plication.

plication. When attached to any person, they are steady in their friendship, and are not casily tempted to neglect the interest of those for whom they have once professed a regard. In opposition to these good qualities, it must be confessed that they are guilty of thest, and will not scruple to plunder whenever they have an opportunity; but this is most frequently practised by the Towtows; and from the impersect knowledge we have of their customs, it is impossible to say how far thest is reckoned a crime. Yet with all this propensity to thieving, we never met with an instance of dishonesty whenever any thing was committed to their charge, however valuable it might be to them.

Their language is foft, smooth, and abounds with vowels. In their conversation with each other it appears very copious, and they speak with great volubility; but when conversing with us, they only make use of those words which are most expressive and significant, purposely omitting the many articles and conjunctions made use of when speaking to each other. But as a specimen will give thee a much better idea of the language than any description can possibly do, I shall here subjoin a vocabulary of words which I collected the meaning of during our stay here.

Tanie, a hufband.
Whaheene, a wife or woman.
Madooa tanie, father.
Madooa whaheene, mother.
Titu nanie, brother.
Titu whaheene, fifter.
Titu, child.
Myre, a king.
Aree, a chief.

Towtow, 

a flave or menial fervant.

Tata, a man or Mr.

Boa, a hog.

Manu, a fowl.

Ei ha, fish in general.

Wharra, potatoes.

Neehu, cocoa nuts.

To, sugar cane.

Vy,

Vy, water. Taro, a large root fo called. Poe, taro pudding. Maia, plantains. Mano, a shark. Patai, falt. Oofe, or ooughe, yams. Malama, the fun. Maheina, the moon. Booboo, a button. 🕻 a number of buttons Poreema, on a string. Hou, a nail. Mattou, a fish-book. Araia, a feather necklace. Taheidy, a fan or fly-flap. Pahou, a spear. Tooheihe, wood. Ava, an intoxicating root. Matano, a present. Avaha, a canoe. Toa, a paddle. Tibo, a gourd or calabash. Hi dirro, go below. Tabahou, a pail or bucket. Taboo, an interdiction. Touro, rope or line of any lind. ( a flone in the skape of an adze, a flat piece Toe, of iron. Marow, cloth were by the men.

ir

of

li-

re

ey

by

:11

ıc.

ın

ir

In

 $^{\mathrm{1d}}$ 

ts,

ıd

ns

en

e-

of

a piece of cloth wore by 1787.
September. the avomen round the Ahou, Enou, bad. Myty, goood, pretty, fine, right. Areea, prefently, by and bye. Pe emy, come here, bring it here. Mere mere, shew me. Arre, get away, march off. Areuta, on shore. Abbobo, to-morrow. Heeva, a fong in chorus. Ete, finall. Nooe, large. Oe, you. Moe, to fleep. Porore, bungry. Pooninne, fick. Meme, to make water. Tooti, to ease nature. Hone hone, to falute. Paha, may be, perhaps. Arou arou, great plenty. Emotoo, old, broke, much wore. Matte matte, dead, to kill. Oure, a denial of any kind. Owhytoenoa, what is your name. Poota poota, a hole. Poone poone,  $\begin{cases} a \text{ liar or deceitful} \\ \text{ perfon.} \end{cases}$ Tihi, one.

2

Earna,

September. Earna, two.
Toro, three.
Hah, four.

Arcema, five.
Ahono, fix.

Aheto, feven. Ahanou, eight. Heeva, nine. Hoome, ten.

In writing these words, I have spelt them as near the pronunciation as I possibly could; and yet it is probable many of them might strike the ear of another person very differently. The same may be said in regard to the names of their Chiefs. I shall just observe, that where the accent salls on the letter a, it is generally pronounced broad.

These people in general are about the middle fize, rather slender, their limbs straight and well proportioned. Some of the Arees are inclined to corpulency, particularly the Aree women, and their skin is smoother and softer than those of the common rank, but this is owing to want of exercise, and an unlimited indulgence in the article of food. They are in general of a nut colour, though some of the women are fairer, and their hands and singers are remarkably small and delicate.

Both sexes go naked, except about the waist. The men wear a narrow piece of cloth, called a *marow*, barely sufficient to cover the adjacent parts: the *abou*, or women's dress, is much larger, and generally reaches from the waist to the middle of the thigh.

The beards of the men are fuffered to grow; their hair is cut close on each fide the head, but grows long from the forehead to the back of the neck, fomewhat refembling a helmet. The women cut theirs quite close behind, and on the top of the head;

the

the front is turned up like the toupee of an English beau, and is 1787. frequently daubed with cocoa-nut oil, and lime made from shells, which often gives it a fandy difagreeable colour. Sometimes, by way of ornament, they wear a wreath of flowers i neifully difposed about the head; instead of a bracelet, a shell is tied round the wrift, and a fondness for this ornament has rendered buttons fo much efteemed by these gay damsels in general; the neck, too, is adorned with various forts of shells, fastened on strings, after the manner of a necklace. But the most be utiful ornament wore by the women is a necklace or araia, made from the varicgated feathers of the humming-bird, which are fixed on ftrings fo regular and even, as to have a furface equally smooth as velvet;

and the rich colours of the feathers gives it an appearance equally

rich and elegant.

1-

m

ne

иt

11-

he n,

211

11 -()-

nd

· a

er.

ut

0-

d;

The caps and cloaks wore by the men are still superior in beauty and elegance. The cloaks are in general about the fize of those wore by the Spaniards; the ground is net-work, and the feathers are fewed on in alternate fquares, or triangular forms of red and yellow, which have a most brilliant appearance. The ground of the caps is wicker-work, in the form of a helmet; the elevated part from the forehead to the hind part of the neck, is about a hand's breadth, and generally covered with yellow feathers, the fides of the cap with red. This cap, together with the cloak, has an appearance equally fplendid, if not superior to any fearlet and gold whatever.

These truly elegant ornaments are scarce, and only possessed by Chiefs of the highest rank, who wear them on extraordinary occafions. There are cloaks of an inferior kind, which have only a narrow

a narrow border of red and yellow feathers, the rest being covered with feathers of the tropic and man of war bird.

Nor are these caps and cloaks, though confessedly elegant in a superior degree, the only proofs of invention and ingenuity shewn by these people in matters of ornament. Their mats are made with a degree of neatness equal to any of European manufacture, and prettily diversified with a variety of figures stained with red. Those used to sleep on are plain, and of a coarser kind, but made with an equal degree of neatness and regularity.

Cloth is another article which gives these Indians equal scope for fancy and invention. It is made from the Chinese paper mulberry-tree, and when wet, (being of a soft, malleable substance) is beat out with small square pieces of wood, to from twelve to eighteen inches wide, and afterwards stamped with various colours and a diversity of patterns, the neatness and elegance of which would not disgrace the window of a London linen-draper.

How this cloth is stamped I never could learn; the different colours are extracted from vegetables found in the woods. There is another kind of cloth much finer than the above, and beat out to a greater extent: it is of a white colour, and finguently wore by the Aree women, in addition to the abou. Fans and fly-flaps are used by both sexes.

The fans are usually made of the cocoa-nut fibres, neatly wove; the mounting is of a square form, and the handle frequently decorated with hair. The fly-flaps are very curious; the handles are decorated with alternate pieces of wood and bone, which at a diffance

distance has the appearance of finiered work; the upper part or slap is the feathers of the man of war bird.

cd

1. a

wn ade

ire,

ed.

ade

ope

ul-

) is

to

urs ich

coiere

out

OIC

aps

ve;

de-

lles .t a

nce

1787. September.

Fish-hooks are made of the pearl oyster-shell, and so contrived as to serve for both hook and bait. Those intended for sharks are considerably larger, and made of wood.

Besides the variety of fishing-lines already mentioned, they have various other kinds of cordage, and made of different materials. The worst forts were found useful in rounding our cables; that of a better kind was appropriated to other purposes; and the fishing-lines made excellent tackle-falls, top-gallant haulyards, &cc. I have already taken notice of the baskets we saw at Owhyhee: at the same place we saw some square pillows, made nearly of the same materials as the mats, and which I am informed resemble those used in China.

Nets are made here with great ingenuity, and very large. I cannot inform thee what use they make of them, but they certainly are not altogether for ornament.

The form of their gourds or calabashes is so very various, that they certainly make use of art to give them different shapes. Some are of a globular form, with a long narrow neck, like a bottle; others are tall and circular, but of equal width from top to bottom. Others again, though narrower towards the mouth, yet are sufficiently wide to admit the hand: many of these are very prettily stained in undulated lines, which at a distance appear like paint.

M m

What



What little account I can give thee of their plantations thou hast already had, and I had no opportunity of seeing any other cultivation than taro; but every thing else, I doubt not, is managed with equal care and attention.

Their houses greatly resemble an hay-stack in shape, and are neatly thatched with slags, or rushes; the door place is so very low that you are almost obliged to enter on all fours. They have no better contrivance for a door than a few temporary boards. The inside of their dwellings are kept neat and clean; a coarse mat is spread on the floor; and as they have no separate apartments, that part of the room appropriated for repose is rather elevated, and covered with mats of a finer fort. The houshold utensils are placed on a wooden bench, and consist of gourds, and wooden bowls and dishes, which in general constitute the whole of their furniture. Those who are possessed for that purpose.

The method univerfally practified to drefs their victuals is baking, which is done in the following maner: a hole is dug in the ground fufficiently deep to answer the purpose of an oven, at the bottom of which a number of hot stones are laid; these being covered with leaves, whatever they want dressed is laid on them; more leaves are now laid on, and another layer of hot stones being added, the oven is covered. If a hog is baked, the belly is always filled with hot stones. Custom has rendered this mode of dressing victuals so very fammiar, that they can tell the exact time when any thing is sufficiently done; and I must own that in baking taro or yams, they far excelled our people: they also drefs the young tops of taro so as to be an excellent substitute for greens, though we never could boil them so as to eat palatably

The better forts of food, fuch as hogs and fowls, are confined entirely to the Arces; but baked dog is reckoned a peculiar delicacy.

u

·e

W

o

C

at id

re

:11

ir.

is

in

at

ıg

 $\Omega$ 

ľO

1787. September.

The Towtows, and the women in general, live on fish and vegetables. A kind of pudding made of taro constitutes a principal part of their food. The fish most esteemed is dolphin, and they have an excellent method of curing them, so as to keep good for any length of time. Why the women should be tabooed from sless I never could learn; but it cannot surely proceed from scarcity; and the Aree women are sometimes indulged with it.

The knives used in killing and dressing hogs are made of shark's teeth, and so contrived as to be used in this business with equal dexterity and dispatch.

The canoes are not only finished with neatness and ingenuity, but at the fame time are lasting proofs of perseverance and induftry. They are made of a fingle tree, and are from twelve feet to forty or fifty feet long. The hollowing these trees, and bringing each end to a proper point with their rude unfashioned tools, must be a work of time and unremitting attention: they are in general about an inch thick, and heightened with additional boards neatly fitted round the fides. The fingle canoes are fteadied by an outrigger, and the double ones are held together by femi-circular poles, firmly lashed to each part of the canoe; over these, and parallel with the canoe, is a kind of platform, which ferves to carry hogs, vegetables, or any thing they want to convey from one place to another, and at the same time is a convenient scat for the principal persons of both sexes, whilst the Towtows, who Mm 2 padalis,

paddle, always fit in the body of the canoe. Their paddles are about four or five feet long, and greatly refemble a baker's pail.

These people are very dexterous in catching fish, two instances of which I had an opportunity of seeing. One day, when a number of Indians were along-side the vessel, one of our people, who was sishing with a small hook and line, had his bait taken by a large sish; being unwilling to lose his line (which being a Sandwich Island one, was regarded as a curiosity) he veered it away, but was afraid to haul it again; on this an Indian requested to have the management of it, which being granted, he played the fish with case, and in a short time got it safe into his canoe. It proved to be a large cavallie, and weighed one hundred pounds. Another time, a large shark laid hold of a small line, which was immediately given to an Indian who happened to be along-side; he played the shark for at least two miles, without hurting the line, and he only got away at last by drawing the hook straight as wire.

Another species of ingenuity met with amongst these people is carving: they have a number of wooden images representing human sigures, which they esteem as their gods; but I greatly doubt whether religion is held in any great estimation amongst them, for I could purchase every god amongst the islands for a few toes. Sometimes their ava dishes are supported by three of these little wooden images, and this I reckon a master-piece in their carving. The bowls and dishes are made of a kind of wood resembling abony, and are sinished with a proportion and polish equal, if not superior, to any thing made by our turners:

The inhabitants of these islands appear subject to very few diseases; and though they doubtless have been injured by their connection with

Euro-

Europeans, yet so simple is their manner of living, that they pay little regard to this circumstance, and seem to think it an affair of september, no consequence.

I am inclined to think that most of their disorders proceed from an immoderate use of ava; it weakens the eyes, covers the body with a kind of leprofy, debilitates and emaciates the whole frame, makes the body paralytic, hastens old age, and no doubt brings on death itself.

s

ıs

e h

0

er.

ly.

ne Iy

dy gib

;W.

efe

eir reifh

es;

ith

10-

The taboo I have before taken notice of: this is generally laid on by the pricits, and fometimes by a perfon appointed particularly for that purpose, who is called *Tonata* (or the taboo) man. When any particular spot of ground is tabooed, the wands used in marking the bounds resemble our gun-rods, and are tipped with a tust of dog's hair.

The heevas, or fongs, cannot be defcribed by notes, as they rather refemble a quick energetic mannner of speaking, than singing; and the performers feem to pay more attention to the motions of the body than the modulations of the voice. The women are the most frequent performers in this kind of merriment; they begin their performance slow and regular, but by degrees it grows brisker and more animated, 'till it terminates in convulsions of laughter.

It is very evident that these people have not the least idea of melody, as the tones and modulation in all their songs are invariably the same; however, there seems to be some degree of invention (I had almost said poetry) in the composition of the words, which are often on temporary subjects; and the frequent peeds

1787. peals of laughter are no doubt excited by fome witty allusion or other contained in them.

The warlike implements in use among these people are spears, slings, and bows and arrows.

The spears are made of a kind of mahogany, about fix seet long; one end is barbed, the other tapered nearly to a point: they throw them at each other, and those that are expert oft-times wound their adversary at a considerable distance. The slings too are used with equal dexterity and effect. The bows and arrows are made of reeds, and so slender, that I cannot think they are of any great use. however, as I had no opportunity of seeing their engagements, I can say little on that head; what information I got being collected from the impersect accounts of the natives.

They have drums which are beat by way of addition to their heevas; these are about twelve or fixteen inches high; several holes are cut in the sides, and a hog's skin is strained over one end, but they produce but a very heavy dull sound.

The bodies of both fexes are tatooed; but this custom is more generally practised by the men, whose bodies are frequently punctured in a very curious manner. Whether or no this serves as any distinguishing mark, or is done merely for ornament, I never could learn. The method of faluting here is by joining noces together, and is looked on as a certain token and assurance of friendship.

Both fexes are exceeding expert in fwimming; and what is very remarkable, are not the least intimidated at the fight of a shark when

when in the water. I have frequently feen Indians jump out of their canoes and fnatch hogs entrails, which have been thrown September, overboard by our people, at the very moment when a shark has been endeavouring to feize them.

S,

et

зy

es

OC

VS

of

eu.

nc

ir

al

ne

nc

IC-

as 'CI

lis

of

ΊV

ırk

icn

1787.

That these people have some idea of a Supreme Being, or rather of a multiplicity of beings, superior to themselves, there is not the least doubt. The business of their priests is chiefly to superintend and regulate the worship to their gods; to direct the ceremonies at their funerals, and probably to repeat orations or prayers upon these occasions: but the very short time any of us were on fliore, gave us no opportunities of feeing these ceremonies performed, and therefore I shall not attempt to describe them; as any account I could give would be equally partial and uncertain.

I have before mentioned the circumstance of a human facrifice being offered; and we are perfectly affured this hogrid custom still exists among these people, though their dispositions are kind, friendly, and humane, and they undoubtedly approach many degrees nearer to civilization than the poor wretches we met with on the inhospitable coast of America. On this head I shall make no remarks, but leave thee to draw thy own conclusions; and shall (by way of clofing my account) lay open a still larger field for speculative enquiry.

Capt. Cook, in his last voyage to the Pacific Ocean, has shewn, from that most indubitable of all proofs, affinity of language, that the Sandwich Islanders are descended from the Malayans, and are the same race of people as those who inhabit New Zealand, the New Hebrides, the Marquefas, &c. which extend from 20 deg. North to 47 deg. South Latitude, and from 100 to 176 deg. West Longitude.

How many people are there in the learned world, who have employed a confiderable portion of their time, and made use of many ingenious arguments to point out in what manner the remote parts of the world have been peopled? The continent of America, for instance, has puzzled most of our learned historians ever since it was discovered, to account for it's population; and yet, now the geography of that part of the globe is so well known, how much easier is that to be accounted for than the tract of Islands so amazingly distant from each other as those just mentioned?

I shall conclude with a full conviction that "the ways of Providence are unsearchable and past finding out." Thine ever,

W. B.

Атоиі, September 18th.

## LETTER XLII.

Before observed that our very good friends at Atoui had furnished us with a most plentiful supply of hogs, taro, and sugarcane, in the afternoon of the 18th of September.

Having every thing ready for fea, we weighed anchor, and made fail. By the time we had cleared Wymoa Bay, our friends wished to leave us, on which we hove to whilst they got into their canoes. They took their leave with a universal *proba*, or a wish for a good voyage, and the most unreserved marks of friendship and attachment.

m-

ny

rts

for

vas

20 ea-

12-

10-

ur-

ide

ıcd

es.

od

nt.

Αħ

At fix o'clock King's Mount bore North, 66 deg. East, distant eight leagues; and the South end of Onechow, West. During September. the night we steered South by East, with a fresh breeze at East North East. At fix in the morning of the 19th we changed our course to South South West.

China was the place of our next deftination, and we were already in the same latitude, and consequently had only the longitude to run dewn; but our Captain judged it most prudent to steer to the Southward, 'till we were in about 13 deg. 30 min. North latitude, and then bear away to the Westward; as that track was the most likely for a true trade, and it had been found in Captain Cook's last voyage, that in the latitude 20 and 21 deg. to leeward of these islands, the winds are at best but light, and often variable.

During the 19th and 20th we had a fine steady Easterly breeze. During the night we hauled our wind to South, and at day-light again steered South South West.

The night of the 20th was fqually, with rain; and during the 21st we had light breezes and cloudy weather: our latitude at moon was 18 deg. 23 min. North; and the longitude 161 deg. 13 min. West. The variation of the compass is here 8 deg. Eafterly.

From the 21st to the 25th we had a fresh Easterly breeze: our latitude at noon on the 25th was 13 deg. 22 min. which being as far as we intended to fail to the Southward, our course was changed to West by South; the variation of the compass being near 12 deg. Eafterly:

N n

From

1787. October. From this to the 8th of October we had little variety. The weather was intenfely hot, the thermometer being from 88 to 91 degrees. We had frequent heavy squalls, particularly in the night-time, attended with lightning. Our latitude at noon on the 8th, was 13 deg. 24 min. North; and the longitude 187 deg. 37 min. West. At nine o'clock in the evening we had a very hard squall, attended with heavy rain, which obliged us to clue all up and run right before it; but towards eleven o'clock the weather moderated. As this part of the ocean seemed particularly subject to squalls, especially in the night-time, we every day at sunset had the precaution to reef our topsails and make every thing sinus, so that we might be ready for these sudden gusts, and run no danger of carrying any thing away.

In the night of the 12th, we had two very severe squalls, but fortunately they did us no damage. They were attended with much thunder, lightning, and violent rain.

I cannot help thinking part of the celebrated simile in the ingenious Mr. Addison's "Campaign," particularly applicable to circumstances of this sort. Such sudden and impetuous torrents of wind must certainly bassle the utmost efforts of human skill to guard against their dire effects, were they not guided by an Almighty power; and surely we may say of the ministering Angel, that

"Calm and ferene he drives the furious blaft, And pleas'd th' Almighty's orders to perform, Rides in the whirlwind, and directs the ftorm."

From the 12th to the 20th, we had a steady Easterly breeze and cloudy weather. The nights were frequently squally, but not

fo violent as before. Our latitude at noon on the 20th, was 41 deg. 1 min. North, and the longitude 210 deg. 24 min. West-The variation of the compass about 7 deg. Easterly.

1787. October.

At noon, on the 21st, our latitude was 14 deg. 11 min. and the longitude 212 deg. 16 min. We lay to during the night, with the ship's head to the Northward, as we expected to fall in with some of the Ladrone Islands; and it was necessary to take every precaution in our power to avoid danger.

At day-light in the morning of the 22d, we bore up and made fail, steering West by North. We still had a constant steady Easterly breeze, with fine settled weather. At half past ten o'clock we saw land, bearing North 58 deg. West. During the forenoon we had great quantities of small bonetta about the ship, and our people caught several with hook and line. There were vast numbers of ganetts slying near the land, and indeed they were the only birds we saw. These birds feed on the small bonetta, as we frequently saw them dart into the water with astonishing rapidity, and they generally devoured their prey on the surface before they took wing again. At noon we saw two islands, one bearing North, 55 deg. West; the other North, 80 deg. West, about sour leagues distant. Our latitude was 14 deg. 46 min. North.

ıt

e

ts

0

ot

On coming near the land, we faw three islands which we took to be Tinian, Aguigan, and Saypan, according to the description of them by Anson. At four o'clock the East end of Tinian bore North 30 deg. East, distant four leagues; the peak of Saypan, North North East; and the West end of Aguigan, North West by North, about four miles distant.

Nn 2

At the West end of Aguigan is a very small island, or rather a large rock, not more than a cable's length from it.

According to our observations, Tinian is situated in 15 deg. North latitude; and 214 deg. 30 min. West longitude.

These islands are remarkably free from rocks or shoals, so that vessels may safely run by them in the night-time with moderate weather. Tinian is far the largest, and trends nearly from South-East to North-West. Saypan seems the next in point of extent, but lying the farthest from our course, I can give thee very little idea of it. Aguigan does not appear to be more than fix miles long, and is very narrow. They are all tolerably level except the peak on Saypan before mentioned.

The author of Anson's Voyage round the World gives a most enchanting description of Tinian, not only from its beautiful appearance, but from the plenty and variety of refreshments it affords. 'Tis possible that this account may be exaggerated, as those navigators were in the greatest distress for want of refreshments, and falling in with an island where all their necessities were plentifully supplied, the place would appear to them little less than a terrestrial paradise. However, be this as it may, we, thank God, had no occasion to touch here, having upwards of thirty live hogs on board, and all our people in high health and spirits, with every prospect of a speedy passage to China.

At fix in the afternoon, the center of Aguigan bore North, 33 deg. East, about five leagues distant; and the weather being fine, we shood on during the night, steering West and by North.

From this to the 31st we had little variety. A constant Easterly trade caused a heavy swell to set in from East North East, and we had frequent fqualls with heavy rain. On the 31st at noon, our latitude was 19 deg. 52 min. and the longitude, by lunar observation, 232 deg. The variation of the compass is here little or nothing.

On the 1st of November we had a moderate breeze and fine weather. Our latitude at noon was 20 deg. 18 min. and the longitude 233 deg. 12 min. West. The variation of the compass about I deg. Westerly.

The weather growing fqually towards the evening, we doublereefed the topfails, and reefed the mainfail: a very heavy fwell fet in from the Northward, and we had much lightning all round the compass. In the night, the wind increased to a strong gale, which continued with very little intermission during the whole of the 2d. Our observation at noon gave 21 deg. 2 min. latitude. Being now pretty near the latitude of the Bashee Islands, at eight o'clock we hauled our wind to the Eastward, not thinking it prudent to run in the night. At midnight we wore to the North North West, and at day-light in the morning of the 3d, the weather being pretty moderate, we made fail and bore up to the Westward. The latitude at noon was 21 deg. 5 min. North; and the longitude 237 deg. 24 min. West. During the afternoon we had a strong Eafterly breeze. Some of our people imagined they faw land towards North West, but this was very doubtful. At nine in the evening we shortened fail and hauled our wind to the Northward, wearing occasionally during the night. At day-light in the morning of the 4th, we made fail and bore up to the Westward. The

forencon

e

S ¢

it

l-

:S

¢

forenoon was moderate, the weather thick and hazy, with a very November. heavy swell from the North North East.

> At two o'clock we faw a small island bearing North 40 deg. West, about five leagues diftant; and prefently afterwards higher land appeared behind it, which we foon found to be an island, but confiderably larger than the first. As we had no observation at noon to determine the latitude, we had various conjectures at first what land this could be, fome thinking the large island to be the South point of Formofa, and the smaller one Villa-Rete, but we foon found these islands to be Botel Tobago Xima.

> At fix o'clock the land bore North 24 deg. West, 12 miles distant, the weather still thick and hazy. Towards nine o'clock we hauled by the wind to the Southward, making occasional boards during the night, as we judged Villa-Rete to be to the Westward, and confequently it was not prudent to stand on.

> In the forenoon of the 5th, we had frequent fqualls with rain, a heavy fwell fetting in from the Northward. Our latitude at noon was 21 deg. 35 min. North; and the longitude 239 deg. 37 min. West. The wind blowing a fresh gale towards evening, we close-reesed the topsails, and apprehending ourselves clear of any danger, we stood on during the night, steering West North West, with a fresh breeze at North North East.

> At day-light in the morning of the 6th, we made fail, the weather being pretty moderate, the wind still hauling to the Northward. Our latitude at noon was 21 deg. 37 min. and the Impitude 241 deg. 55 min. West. During the afternoon we for throng breeze and cloudy weather, a heavy fwell still setting

frent

ſq

ft

at

gı

В

b ei

b ta

tŀ

a

C

n

u

aı fo

В

W

r

ery

eft,

ap-

on-

oon

irit

the

W.C.

ınt,

iled ing

and

ain,

e at

37

we

any

'cít,

the

the

the

we ting

rent

from the Northward. The nights being dark, and generally 1727. fqually, in the evening we close-reefed the topsails and reefed the November. mainfail.

At eight o'clock in the morning of the 7th, we faw land, bearing North West, four or five leagues distant. On sounding, we struck the bottom with a line of twenty-five fathom, grey sand. In the forenoon we passed fix Chinese sithing-boats. Our latitude at noon was 22 deg. 22 min. North. In the asternoon we saw a great number of sishing-boats, and at five o'clock saw Pedro Blanco, a large rock, which has the appearance of a hay-stack, bearing West, about ten miles distant. In the evening we shortened sail, and hauled by the wind to the Southward, making occasional boards during the night.

At fix o'clock in the morning of the 8th, we made fail. The land in fight proved to be the Lema Islands, the extremes of which bore from North East to West North West, about five leagues distant. On sounding, we had a sandy bottom with twenty-four fathom line. Though there was a great number of Chinese boats at a small distance from us, yet no pilot coming on board, at eleven o'clock we made a signal for one, and presently afterwards an old Chinaman came on board as a pilot, bringing certificates from a number of Captains whom he had taken to Macao. He gave us to understand that he could take the vessel no farther than Macao, and demanded fifty dollars to carry us there, but at length agreed for thirty dollars. Our latitude at noon was 22 deg. 7 min. North. By this time we were near the entrance of the Lema Islands, which are very numerous, and have a most uncomfortable, barren, and dreary appearance.

During

1787. November.

During the afternoon feveral pilots came on board. One of them who could fpeak English informed us, that we must come to anchor at Macao, and get a choppe or permit from the Custom-house there, before we could proceed to Canton. Our breeze grew light and variable, yet we kept standing on, and near midnight came to anchor in Macao Roads, in six fathom water, over a fost muddy bottom. Our soundings amongst the Lema Islands were, from sisteen to sive fathom, over a fost bottom.

In my next I hope to give thee an account of our arrival at Canton, and our proceedings there. Adieu.

Thine ever,

W. B.

Macao,. November 9th.

## L E T T E R XLIII.

HE fituation of our anchoring birth in Macao Road, was 22 deg. 9 min. North latitude, Macao bearing West one-half South, about eight miles distant, the grand Ladrone South by East, and the peak of Lintin nearly East.

At day-light in the morning of the 9th, we saw a large ship at anchor, about three miles off our lee-quarter. On hoisting our colours, she shewed English ones in return, so that we took her

for an East Indiaman just arrived. At eight o'clock our Captain 1787. November. went in the whale-boat to Macao, in order to procure a choppe for our passage to Canton, and to learn the best method of expediting our butinefs. Towards afternoon the wind blew very fresh from North North East and North East, and in the evening increased to a gale, on which we let go the best bower.

1-

ze

1.

at

ìt.

21

During the night, and former part of the 10th, the wind continued to blow very fresh from the same quarter, which caused the vessel to pitch very much, but growing moderate towards the afternoon, we took up the best bower.

At ten o'clock in the evening a Chinese boat came along-side, bringing a Mr. Folger on board; he was Chief Mate of the veffel we had feen in the Roads, and which proved to be the Imperial Eagle, Captain Berkley, who, thou mayest remember, was seen by Captain Colinett in King George's Sound. In consequence of a quarrel with Captain Berkley, he had left him and been at Macao, where, meeting with Captain Dixon, he had procured a paffage with us to Canton.

We learnt from Mr. Folger, that the Imperial Eagle left Oftend the 23d of November, 1786, and that King George's Sound was the farthest they had been to the Northward on the coast. They procured a good many valuable skins a degree or two to the Southward of King George's Sound; and their cargo confifted of nearly feven hundred prime fkins, and many of inferior value. In the course of their trade they met with a most melancholy accident. Captain Berkley frequently fent his long boat with his Second Mate, Mr. Mackie, and ten or twelve of his people, to trade with the Indians in places on the coast where the ship had not access. 00

1787. November. accefs. In one of these excursions, Mr. Miller, Second Mate, Mr. Beale, Purser, and two of the people, left the boat, and went in an Indian canoe to trade with the inhabitants on shore, taking with them a sheet of copper for that purpose, but were never seen afterwards. Some of the Imperial Eagle's people landed at the place next day, and found some pieces of their cloaths and linen mangled and bloody, but no part of their bodies, so that they doubtless had been murdered, and their bodies either eat or burnt.

This fad catastrophe sufficiently evinces the crucky of these people, and at the same time may teach all future navigators never to put too much considence in these Savages, however friendly they may seem to be.

It feems the Nootka received confiderable damage on first coming into Macao Roads in a gale of wind, in consequence of which their furs had been sent to Canton in another vessel.

The tide being in our favour, we weighed anchor at one o'clock, and made fail, with light variable winds and fine weather. November. From Macao koads to Wampo, the place of our destination, the course is nearly North North West, and the distance about twentythree leagues.

n

:13

11:

;y

it.

fe.

e-

lly

10,

ch

ler ıb-

ıſ-

ut

ıfs,

beınd

af-

irst

of

The

Near the midway is a narrow passage called the Bocca Tigris, defended by a paltry fort on each fide the river.

From the 11th to the 14th we were employed in working up to this passage, the wind being constantly against us, so that we were obliged to anchor every tide.

At four in the afternoon of the 14th, we passed the Bocca Tygris, and foon after, the tide being done, came to anchor in five fathom and a half water. The foundings up the river from Macao are from eight to four fathom, over a foft bottom.

A Mandarine boat now came along-fide us, with a person sent by Government to attend our vellel, much of the fame nature as the Custom-house Officers in England, as we were informed his business was to prevent any illicit trade from being carried on.

At one o'clock in the morning of the 15th, we weighed and made fail. Having light variable airs, our boats were hoifted out and fent a-head to tow the veffel. We kept working up the river in this manner during the whole of the 15th, and at fix o'clock in the morning of the 16th, came to anchor at the bottom of Wampo Roads, in four fathom and a half water. Soon afterwards our passengers left us; and towards noon, after giving orders for the veilel to proceed to the upper end of the fleet, Captain  $O \circ 2$ 

1787. November.

Captain Dixon went in a Chinese passage-boat to Canton, in order to learn from the East India Company's Supercargoes the best method of facilitating our business.

At eleven o'clock we weighed and began to warp through the fleet up the river. At three in the afternoon we anchored with the small bower, in four fathom and a half water, over a muddy bottom, mooring with the stream anchor; the village of Wampo bore West North West. Canton is about four-teen miles higher up the river, but the ships of the different countries who trade to China are not admitted farther than Wampo. Indeed I believe the river is not navigable for large vessels fo far as Canton.

As it was Captain Dixon's wish to procure fresh provisions for the ship's company as soon as possible, no time was lost in making every necessary enquiry for that purpose, and we soon learnt, that in spite of our utmost care it would be impossible to avoid a number of impositions: that every vessel was supplied with whatever provisions they wanted by an officer, called a Comprador, who always demanded a cumskau, or gratuity of three hundred dollars, exclusive of the profit which would accrue to him from serving us with provisions.

A demand of this nature appeared fo very exorbitant, that we determined, if possible, to avoid it; and a Captain Tasker, from Bombay, whose vessel lay near ours, kindly offered to furnish us with beef for the present. This, however, could not be done without caution; for we had a *Hoppo* or Custom-house boat on each side the vessel, with officers on board, who made it a point

to prevent any beef coming on board unless furnished by a Comprador.

1787. November.

During this time our people were employed in unbending the fails, unreeving the running rigging, and doing whatever jobbs were immediately necessary.

d

er

r-

nt

or

k-

ıt,

 $\operatorname{id}$ 

th

or,

m

SVC

m

ne

on

nt

In the forenoon of the 17th the Captain returned from Canton. He was informed by the Company's Supercargoes that no steps could be taken respecting the disposal of our furs, till the Superintendant of the Chinese Customs had been on board to measure our vessel; and as the King George was expected from, he would not come till after her arrival.

The *Hoppo*, as he is generally called, is a perfon of very great authority, and next in rank to the Viceroy of Canton. Having procured some beef from Captain Tasker, the ship's Company were allowed two pounds per man, each day, with a proportionate quantity of greens, the man in the hoppo boat undertaking to supply us with every thing of the vegetable kind we might want.

All the fpirits on board being expended, on the 19th we purchased a leger of arrack from a Dutchman, for forty-five dollars. In the afternoon we took up the stream anchor, and moored with both bowers, a mooring junk being bent to the small bower. The Hoppo officer having found out by some means or other, that we were supplied with beef by Captain Tasker, put a stop to it; and we again bid fair to live on salt provisions, or pay a Comprador's extravagant cumskau. In this dilemna, Mr. Moore, First Mate of the Royal Admiral, Captain Huddart, happening to call on board, and hearing our situation, kindly undertook to furnish us with

1787. November. beef, on condition that we fent our boat for it every morning, and always took care not to let the beef be feen. We willingly accepted his offer, and our boat was fent to the Royal Admiral regularly every morning, and had generally the good fortune to get the beef on board unperceived.

On the 23d our Captain went to Canton, and returned the same evening, having heard that the King George was arrived at Macao, which was a most agreeable piece of intelligence.

At noon on the 24th Captain Dixon went in the whale-boat, with feven hands, to meet the King George, in order to affift in towing her up the river, should they not have a favourable breeze.

On over-hauling our stock of provisions it appeared that we had some to dispote of; and this afternoon we sold three tierces of beef to a Leghorneze vessel which lay in the river, at twenty-four dollars per tierce.

About noon on the 25th, our confort, the King George, arrived in the river, and anchored near us; bringing all her people in good health and spirits, to our very great satisfaction.

Captain Portlock's fuccess on the coast, after we left him, had been nothing equal to our's; indeed it was not to be expected that he could procure many furs in Prince William's Sound, though no effort was left untried for that purpose; the boats being constantly out in the adjacent creeks and inlets, at a distance from the ship.

ıg,

me

at

at,

in

ble

we

s of

our

ved

in:

had

that

ugh

:011-

ront

The

The long-boat had been pretty fuccessful in Cook's River, and had made two trips; being obliged to come back the first time for a tresh affortment of trade.

1787. November,

After leaving Prince William's Sound, Captain Portlock had fallen in with a harbour betwixt Cross Sound and the Bay of Islands. The passage into it is rather dangerous, and it affords no great quantity of furs; so that it will be no object for future traders. His long-boat had found a passage from thence into Norfolk Sound; at which place the inhabitants shewed his people tin kettles, pewter basons, &c. which they immediately knew had been bartered by us.

From this place Captain Portlock steered directly for Sandwich-Islands, where he arrived about a week after we left them; so that our meeting the Prince of Wales off King George's Sound, was particularly fortunate, as our waiting for Captain Portlock there would have been so much time entirely lost. But to return.---

In the morning of the 26th both our Captains went to Canton, and returned in the afternoon of the 27th. Mr. Browne (Prefident of the Supercargoes) affured them that the Superintendant of the Customs (or John Tuck, as the Chinese commonly call him) would come to measure both vessels very shortly, and that immediately afterwards, our business should be expedited without delay. During this time our people were employed in overhauling the rigging, and doing every other necessary work that was required.

On the 29th, at three o'clock in the afternoon, Mr. William Macleod, First Mate of the King George, departed this life. His death

1787. November.

death was not occasioned by any disorder caught during the present voyage, but from an old complaint in the urethra, which frequently occasioned a suppression of urine, and other alarming symptoms, during the latter part of the voyage. At the time of his being taken ill (which was on the 28th) he was on a visit on board the Locko Indiaman; and his drinking some stale porter after dinner brought on so violent a relapse of his disorder, as was supposed to be the immediate cause of his death. He died universally lamented by his friends and acquaintance, and was interred, in the forenoon of the 30th, on Frenchman's Island.

At ten o'clock in the morning of the 2d of December we were honoured with the presence of John Tuck on board. He was attended by a numerous retinue, who paid him a princely respect, faluting him at his coming upon deck with a bent knee.

This visit seems to be a mere matter of form, as they only measure from the foremast to the taffrel, and then athwart near the gangway, which certainly can give them but a very imperfect idea of a vessel's burthen: however they demand (I am informed) no less than a thousand pounds sterling, as a port charge, for this piece of mummery. His Excellency made us a present of two poor busfaloes, eight jars of samshu, (a spirit so bad that we threw it overboard) and eight bags of ground rice, about forty pounds each.

This necessary piece of business being over, proper measures were taken to get our furs to Canton. We learnt, on enquiry, that a choppe, or Cuttom-house boat must be procured at Canton for the eargo of each vessel, the expence of which would be sisteen dollars each: however, as the King George's cargo was confiderably

fiderably less than our's, we judged that by taking their furs on board our vessel, the expence of a boat might be faved: accordingly, this afternoon we received from the King George seven puncheons and two slop-chests of furs.

ent

fre-

ing

to s

rter

was

ıni-

red,

vere

at-

ect,

only

near

fect

ned)

this

**t**1/1()

Li,G

orty

intes

airy, aton

: fif-

conably 1787. December.

On the 4th Captain Dixon went to Canton, to get every thing in readiness at our factory for stowing the furs, and to fend a boat to carry them up. In the morning of the 5th a choppe boat came along-side for our cargo; Captain Portlock likewise sent a small chest, and a bundle of surs on board.

We fent to Canton twenty-three puncheons, two chefts, and two casks, containing the whole of our furs; and seven puncheons, three chefts, and one bundle, belonging to the King George; the particular contents of all which, I shall, perhaps, have occasion to mention hereafter.

From our first arrival 'till now, the people had been employed in overhauling the rigging and repairing whatever was defective; our main yard had been condemned, and another substituted in its room, with fundry other necessary jobs. On the 6th we began to clear the hold, and fent our empty casks on shore to be repaired: the fail-makers were employed in making fundry new fails, and repairing the old ones. These different employments engrossed the greatest part of this month; and indeed we were in no particular hurry, as none of our furs were yet disposed of, and till then we could not take in any cargo for the East-India Company.

On the 26th the Carpenters began to caulk between decks. Captain Portlock purchased a number of rattans, for the purpose P p

of dunnaging the hold; and this afternoon we received 897 bundles from the Rose, and on the 27th, 563 bundles more.

We are in daily expectation of hearing good news from Canton, fo that our preparations on board for a cargo of tea go on britkly. Adieu.

Thine, ever,

W. B.

VAMPO, December 28th.

### LETTER XLIV.

S we were now anxious to have the veffel ready for a cargo, and the weather was rather precarious, we engaged two Caulkers from the Houghton Indiaman, on the 28th of December, to affift our Carpenters, it being abfolutely necessary to have the fhip tight, before we could pretend to take any teas on board.

On the 29th an American veffel called the Alliance, Captain Read, anchored in the river. This veffel is frigate built, and had been employed againft us with fome degree of fuccess during our late unhappy contest with the Americans; but now it seems that

fpears are turned to pruning-books, and their frigates to merchant-men.

1787. Decemb**er**,

For some days past our supply of beef from the Royal Admiral had been by no means regular, and we had been obliged to use falt provisions more than once; this occasioned us to apply to Captain Portlock, (who had engaged a Comprador on his first arrival in the river) and on the 31st we began to receive our beef from the King George.

By this time our after-hold was clear, and the casks on the ground tier ready for water; on this the long-boat was sent to Canton, that being the nearest place where water can be procured fit for use.

Whilst every thing on board our vessel was getting forward with the utmost dispatch, in order to be ready for a cargo whenever the Council of Supercargoes should think proper to send one, our business at Canton was totally at a stand, none of our furs being as yet disposed of.

0, (0

la ad In order to form some idea of the probable reasons for this delay, it perhaps may be necessary to say a sew words respecting the confignment of our skins, the methods taken by the persons they were configned to for the disposal of them, and the various impediments raised by the Chinese to prevent their being sold to advantage.

At the time our voyage was first set on foot, China was the market fixed on for the disposal of whatever surs we might procure; and at the same time it was judged of no small consequence



to procure a freight from thence. An agreement with the East-India Company was accordingly made; our furs were to be fold to their Supercargoes at a fair price, or left in their hands for them to dispose of at a future opportunity, and they were to have a certain per centage on whatever sum of money they might fetcly.

No fooner were the tkins landed at our factory, than a particular account of them was taken by a fet of Merchants belonging to the Cufloms, and who (I understand) give fecurity to the Emperor for the duty being paid: another account was taken by people employed by Mr. Browne for that purpose.

Our fkins being properly afforted, the quantity fixed on to be disposed of by Mr. Browne was 2,552 fea-otter skins, 434 cub, and 34 fox skins.

The remainder of our cargo, which confifted of 1,080 beaver tails, fundry indifferent pieces of beaver fkins and cloaks, 110 fur feals, about 150 land beaver, fixty fine cloaks of the earlefs marmot; together with fundry racoon, fox, lynx, &c. were left to be disposed of by our Captains in the best manner they were able; probably for no other reason than to furnish them with money for their current expences, and no doubt expecting what they had left would be barely sufficient for that purpose.

In regard to the fale of our furs, I should first observe, that there is at Canton a Company of wealthy Merchants, called the Hong-Merchants, with whom our East India Company transact all their business, and purchase from them the whole of the tea and China-ware sent to Great Britain. To these people our sure were offered, with an expectation of their immediately taking them

)1

J.C

to

C-

lc

be

Ь,

Cl

10 :fs

eft

эте

th

at

he

ıct.

tea

me

off

1787. December

off our hands at an advantageous price; but here we were woefully disappointed, and we found, to our cost, the sad mistake of our Owners, in appointing the Supercargoes to have the fole difpofal of their property, for the moment these Hong-Merchants had looked the skins over, and fixed a value or them, no other Merchant durst interfere in the purchase: indeed as the quantity above-mentioned was not fuffered to be divided, there were not many people except these Hong-Merchants who had it in their power to buy so large a parcel, and advance the money immediately: add to this, the duty on merchandize in the Port of Canton feems not to be regulated by any fixed rule, but rests in a great measure in the breasts of those appointed by the Hoppo to lay it on, and who fix it higher or lower at pleasure. With these people the Hong-Merchants have great influence; fo that had any indifferent perfon been at liberty to purchase our skins, and disposed to give us an advantageous price for them, the fear of having an enormous duty to pay, would at once deter him from any attempt of the kind; this we found strictly verified more than once.

In this poor fituation were we with respect to the sale of our cargo, during the month of December, and the greatest part of January: either we must close with the paltry offers which the Hong-Merchants had made to the Supercargoes, or be under the necessity of leaving our furs in their hands undisposed of; this both parties knew we wished to avoid, if possible. Mean while, some of the resuse which they had left for us to dispose of, sold to considerable advantage; the 1,080 tails fold for two dollars each; the sur seals for sive dollars each, and a small parcel of rubbish for sifty-sive dollars.

On

1788. January. On the 7th of January, 1788, we fent to Canton 130 pekel of flints, a parcel of blankets, and feveral grofs of buckles; a Hoppo boat was also loaded with flints from the King George. The blankets and buckles were brought out to trade with the Americans; and we were given to understand they were a very faleable article amongst the Chinese.

By the 1.4th, our quarter-deck being completely caulked, we paid it over with a composition of damar and oil; the main and foremasts were also paid with the same composition.

On the 20th, two East India Captains came to survey our vessel, by the direction of the Supercargoes, previous to their sending any teas on board; they sound several defects in our lower deck, and gave directions for having it properly secured; at the same time they sent us a carpenter and a caulker, to assist our people in expediting this business.

In the afternoon a boat came along-fide, with 100 chefts behea tea. At eleven o'clock in the evening we parted our mooring jank, on which we got out the large kedge and stream cable to steady the ship.

The Surveyors having ordered our lower deck to be floated, on the 23d the Carpenters got the dams ready for that purpose and at eleven o'clock, the Surveyors again coming on board, found the vessel completely fit for a cargo.

On the 25th we had the good fortune to recover our finall bower, together with nine fathom of the junk.

On the 26th, our principal furs, viz. the 2,552 otter; 434 cub, and 34 fox, were fold and delivered to the East India Company's Supercargoes, for 50,000 dollars.

1738. January.

It should feem, that our Captains had only a mere negative in this bufiness; but finding it impossible to obtain a better price, and it being high time to think of failing, they were glad to close with this offer though very far thort of what we at one time had reason to expect: indeed there now were other reasons, and those very weighty ones, besides what I have already mentioned, for concluding this business. The furs brought by the Nootka had recently been fold for 9,750 dollars :---700 fine sea-otter skins, (the cargo of the Imperial Eagle, Captain Berkley) were in the hands of Mr. Beale, a principal Owner, and refident at Canton:---1,000 otterskins were fent by the Spanish Missionaries from California, and that part of the coast towards King George's Sound, to Mamilla, and from thence were lately arrived at Canton :---two French velfels which had been upon the American coast on discovery, and lately arrived at Macao, had picked up 200 fine sea otter-skins; add to this, a great number of black rabbit-tkins and fur-feals, which are held in tolerable estimation here, had lately been brought from England: all these being in the market at once, quite glutted it, and had fuch an effect on the Chinese, that they scarcely thought furs worth taking away. These circumstances being duly confidered, it certainly was the most prudent step our Captains could possibly take to close with the Supercargoes, as (exclusive of other confiderations) by this means we were enabled to remit bills of exchange to our Owners, and our departure was great'y facilitated.

Ca

On

ver,

of

po

11)-15 ;

cle

aid

1'6-

Tel,

ing

ck,

iine

: in

hea

nk,

ady

on

and

the

1788. January. On the 30th, we received on board the remaining part of our cargo of teas.

I have before observed, that there were fundry parcels of inferior furs, together with the marmot cloaks, which we were permitted to sell; a sew of these had been disposed of, but the greatest part still lay on our hands, and they being the only thing which now detained us at China, we at last fold the whole, together with the slints, buckles, and blankets, to Chichinqua, for 1,000 dollars; the old man at the same time observing, that he had no other motive for making this purchase, than a wish to hasten our departure, it being a pity, he said, that two such small vessels as our's should be detained at a heavy expence for such a trifle. I am inclined to think, that old Chichinqua was sincere in this affertion, for when the surs were delivered to his people, they seemed to regard them as mere rubbish, though a month before, they would certainly have fetched at least four times the money; but at that time we were not at liberty to sell any thing whatever.

By this time our cargo was properly flowed, our water compleated, and every thing ready for fea. At ten o'clock in the morning of the 5th of February we unmoored, and at twelve weighed anchor and made fail, having a breeze at North North West. At three in the afternoon we came to with the small bower, at the bottom of the fleet, in six sathom water. In the evening our Captains arrived from Canton, having discharged the factory, and finally settled all our business there.

In the morning of the 6th the King George unmoored, but having little or no wind, the warped down the fleet, and came up with us about four o'clock. Having the wind generally contrary,

we came to every tide, and did not arrive in fight of Macao till the morning of the 9th, when we anchored in Macao Roads; Macao bearing West South West, and the Peak of Lintin East about four leagues distant.

1788. February.

Our grand object being now compleated, thou mayest easily imagine we are anxious for a speedy and safe passage to Old England, but no one more than thine, &c.

W. B.

MACAO, Feb. 10th.

#### LETTER XLV.

HINA is a place fo much frequented by Englishmen, on account of the very extensive commerce carried on there by the East India Company, and on that account so universally known, that it will perhaps be ridiculous for me to make any remarks concerning it; however, as thou art fond of novelty, and perhaps art no farther acquainted with China than by perusing Du Halde, I shall trouble thee with what sew observations I have been able to make concerning this place and its inhabitants.

Were we to form our opinion of this country, from the impreffions its first appearance makes, it would be of the most unfavourable kind, as fearcely any thing in nature can have a more barren, dreary, and uncomfortable aspect, than the Lema Islands, or in-Qq deed

our

rior tted part now the

the ars; ther par-

our's inion, re-

ould that

the velve orth

า เมือ

I the

but ie up

rary, we 1788. February. deed the face of the country, after we arrive in Macao Roads; but by the time we reach the Bocca Tigris, the profpect brightens: from thence to Canton the river assumes a serpentine form, and every turn presents to your view a different branch of the river, many of which are natural, and others the effects of labour and art. Numerous villages are seen in these different vistos, and they abound with a pleasing variety of beautiful landscapes, agreeably diversified with plains, and gently rising grounds: the summits of the hills are adorned with lofty Pagedas; the rising grounds are ornamented with trees of various forts, whose verdure is in constant succession, and resembles an everlasting spring, whilst the plains afford large quantities of sugar-cane and rice.

Yet with all these combined advantages of nature and art, these prospects, so truly pleasing at a distance, lose much of their effect on a nearer approach. The soil is generally of a loose sandy nature, and the surface of the earth is far from possessing that beautiful verdure for which the British plains are so remarkable, and seems but ill adapted either for pasturage, or the cultivation of grain in general. The villages, though numerous, and extremely populous, are with some sew exceptions, oppressed with poverty and want; and I believe the quantity of rice produced here, is quite insufficient for the consumption of the inhabitants, great quantities being yearly imported from Manilla, and the East Indies.

The climate at Wampo is extremely unhealthful, and fuch great and fudden variations are there in the temperature of the air, that I have frequently known the thermometer to change from 41 deg. to 86 deg. in twenty-four hours. The country to the North East is low and marshy, and the heavy damp fogs exhaled from thence, frequently bring on agues, intermitting fevers, and

fluxes; though probably this last disorder is accelerated by the quantity of arrack which the failors frequently drink to excess.

ut

s : nd

er,

 $^{\rm nd}$ 

ey

ılγ

of

ire

11-

he

efe

on

 $\mathbf{n}^{\mathrm{d}}$ 

:r-

ut 1e-

uе

Ы

or

rly

ch

he

m

he

cd

nd

25 5

1788. February

Wampo, as I have already observed, is the rendezvous for ships of all nations, trading to China. Here you see English, French, Dutch, Danes, Swedes, Italians, and Prussians: the Americans, too, have, it seems, overcome their distaste against tea, and have opened a trade for that commodity with the Chinese. Till these few years the Germans had a factory at Canton, but at present the Imperial Company is insolvent, and they dare not send any vessels to China, for fear of having them seized in part of payment for the debt already incurred.

I greatly question, whether the trade carried on by our East India Company to China, is not of more consequence, than that of all other nations put together, if indeed we except that carried on by the Chinese Merchants to Manilla and Batavia, which is very extensive.

The Captains of ships, during their stay here, hire temporary warehouses of the Chinese, situated near the river side, for the purpose of landing their stores or carp, whilst their vessels are repairing, or carrying on any employment that can be done more conveniently here than on board: in this respect, the French have greatly the advantage over us, for their warehouses are situated on a dry comfortable island, where they have not only every convenience for carrying on their respective employments, but have likewise a comfortable hospital for the reception of their sick; whereas the English warehouses, being chiesly on the low marshy ground before-mentioned, are in some measure procluded from these advantages.

Qq2

Canton

1788. February. Canton is fituated on the Tigris, about four leagues from Wampo. Here the different nations who trade with the Chinese have factories for the residence of their Consuls or Supercargoes. These form a tolerably handsome range of buildings, situated on a kind of quay, near the river-side, about, a quarter of a mile in length; but that belonging to the English is incomparably the most elegant and commodious. None of these Factors are allowed to stay at Canton after the ships leave the country, but always go in the last vessel to Macao, where they reside till the shipping returns next season.

Adjoining to these public factories are a number of private ones, which are occupied by the Captains of different vessels, who hire them during their stay here from the Hong-Merchants, as they generally reside at Canton for the greater conveniency of transacting their business with the Supercargoes, or any private concerns of their own.

Behind these factories, are the city and suburbs of Canton. Of the city I can form but very little idea, as no stranger is admitted within its gates. The streets of the suburbs in general are exceedingly narrow and inconvenient, but are tolerably clean, being paved with broad flag-stones. They consist entirely of the shops and warehouses of different trades and manufactures carried on here, which are sometimes very extensive, but seldom consist of more than one story.

Canton is extremely populous; but nothing can better fliew how difficult it is to form a competent idea of the number of its inhabitants, than the different opinions of various authors who have professedly wrote on the subject, some reckoning more than a million,

113

િ

s.

a

in

1e

ut

ne

te

10

as

ef

.te

Эf

ed

Y.<del>-</del>

ehe

ift

...λ

its

10

11,

a million, and others again eighty thousand. Without taking notice of such absurd disproportions, I shall just observe, that the calculation made by Captain King, is, in my humble opinion, by far nearest to the truth: he computes the number of inhabitants to be one hundred and fifty thousand, which is certainly a very moderate calculation.

1788. February.

Besides these, there are an amazing number of people who live altogether on the water, in boats, called sampans, and amount, according to the lowest calculation, to forty thousand; but I am inclined to think they considerably exceed that number. The greater part of these poor wretches obtain a precarious livelihood by fishing, and perhaps some trivial employments occasionally picked up on the river. Others again ply as constant passage-boats from place to place, after the manner of our watermen: for two dollars you may hire a handsome sampan, with good accommodations for eight or ten people, to take you from Wampo to Canton. These boats are sitted up in the inside almost like a parlour, with a table and chairs for the passagers. They have lattices made of pearl, and covered with a neat arched roof of bamboo.

The lower kind of people live entirely on rice, with perhaps a little fish, barely sufficient to give it a relish, whilst the Mandarines, and in short all those whose circumstances will afford it, pamper themselves with every kind of luxury, and are remarkably fond of relishing sauces and highly seasoned dishes.

The common produce of the kitchen-garden, fuch as cabbages, earrots, greens, turnips, potatoes, &c. are in great plenty here, and

1788.

and yet, fuch is the poverty of the common people, that very few of these fall to their share.

The artificers in various manufactures here, are very ingenious and expert. To fay any thing about the excellence of their china-ware, would be abfurd, as every female gossip in England can harangue by the hour about the neatnefs and elegance of her last " long fet," though, to be fure, it did not cost near so much as her neighbours; but---" indeed the wonders how fome people can have so little taste!"

Their numerous patterns in filk and velvet are certainly ingenious and well-fancied; but for goodness of fabric, and lasting beauty, they undoubtedly must give place to our looms in Spital-Fields.

Many of their artificers shew a great degree of dexterity and ingenuity, particularly in their cabinet and lacquered work; many of these things are, however, merely ornamental, and but little calculated for real utility.

The Chinese method of wearing their hair is something singular, though I believe the fame custom prevails all over the East. They shave the head close, except a small circular place on the crown; this being frequently thaved when they are mere infants, the hair afterwards grows remarkably long, and is wore in a neat triple plait.

The women fuffer their hair to grow long, and drefs it in neat circular folds on the top of the head, in a conical form; in this curious fold a number of ornaments are wore by the better fort.

Small

ery

eniheir

land

her

h as

can

nge-

lting

ital-

and

ork; . but

ngu-

Eath.

i the

ants, neat

neat

i this

fort.

Small

Small feet are reckoned extremely handsome amongst the females, fo that they are cramped up from their infancy; and by this means many of them are little better than cripples.

In regard to their Government, I can fay but little. The Emperor is of Tartarian extraction, and may, I believe, be called a despotic monarch; at least, the subordinate parts of Government, fuch as the Customs, &c. we can experimentally say, are strictly fo. However, we have undoubted proofs that their police is in fome respects better regulated than that of any country in the. world; for the English Supercargoes, on their leaving Canton, frequently leave at least one hundred thousand pounds in specie behind them, under no better fecurity than the feal of the Hong-Merchants and Mandarines. The Captains at the different private factories trust their property, without the least scruple, to the care of Chinese servants, and, I believe, an instance of dishonesty was scarcely ever heard of.

I have before observed, that the Chinese are fond of high-seafoned diffies, yet they are very moderate in their meals, never making more than two in the day; the first about ten in the morning, the fecond about five in the afternoon; the intermediate time is employed, by those not engaged in business, in smoaking drinking tea, and paying vifits to their neighbours.

The Chinese language is exceedingly difficult to be understood; and this does not proceed from its being copious, but quite the reverfe, the fame word having a great variety of fignifications, according to the different modes of pronunciation, and this variety of emphasis is oft diffinguished by a land of ringing tone; so that I am inclined to think a party of Chinese obliged to converse to-

1788.

gether in whifpers, would be able to understand each other but imperfectly.

Nor is this capital defect in their language likely to be remedied. The Mandarines affect to write in arbitrary characters, fo as not to be understood by the common people; this must ever prevent the Chinese language from being brought to a proper flandard, fo as to be understood by the world in general.

Their method of writing is in columns, from the top to the bottom, in the fame order as we make figures of pounds, shillings, and pence; and they always begin at the right-hand margin and conclude on the left.

Their arithmetic is decimal, every thing being reckoned by They have not any idea of addition by figures, but are very expert in casting up any sums, by the help of wooden balls, which run on fmall spindles in a kind of open box.

The money in circulation here is chiefly Spanish dollars; the only money coined in this extensive empire, is a base kind of copper, called cafe, eighty of which are about the value of eightpence sterling.

Their religion is rank Paganifin, every family having its household god, which is an image, generally fixed in fome confpicuous place, and decorated with a number of fantastical ornaments; a light is kept conflantly burning near this image in the nighttime. All the boats on the river have got a place in the ftern appropriated for " yos," as they call their image or god, and always take care to have the mantion of his worship illuminated in

the night feason; yet many, even amongst the common people, have sufficient discernment to perceive the fallacy of such an absurd worship, and readily acknowledge a Supreme Being, unseen, invisible, and who exists to all eternity.

u.

e-

'er

CI.

he

il-

gin

by

ery

lls,

the

-qc

ht-

ric-

ott∍

; a ht-

ern

al-

l in

the

1788. February.

Polygamy is allowed here in its utmost extent, and the people of rank in general keep a number of wives; yet this indulgence is frequently insufficient to gratify their unnatural desires. They are particularly careful to prevent foreigners from having any connection with their women; and whenever any thing of the kind is discovered, the party is sure to suffer imprisonment, or pay a heavy fine.

It is somewhat remarkable, that a people who carry on an extensive commerce with the most civilized nations, and have made so great a pregross in the polite arts, such as painting, architecture, &c. should be totally ignorant of music; and yet this is absolutely the case. The band which accompanied his Excellency the Hoppo, when he came to measure our vessels, and which, no doubt, was composed of the best performers, to be in the suit of so great a personage, consisted of two brass conchs, beat like the English tabor, and three or four pipes, not very much unlike a bag-pipe; the whole forming a harmony resembling a sow-gelder's horn and the cackling of geese. However, joking apart, they certainly have not the most distant idea of melody, and in this particular are very greatly excelled by the Savages on the North West coast of America.

China produces beef, mutton, pork, goats, geefe, ducks, fowls, &cc. in tolerable plenty. The beef is pretty good, but very small, weighing not more than from fifty to seventy pounds per quarker.

314

1788. February. ter. The hogs are of a peculiar breed, remarkably fat, and their bellies frequently sweep the ground. The poultry are greatly inferior to the English.

Every thing in China is fold by weight, which is diffinguished by caddies and pekels, the caddy weighing near twenty ounces and a quarter English, and one hundred caddies make a pekel. The Compradors, who, as I before observed, furnish the different ships here, weigh every thing alive, and make use of every art to make their hogs, geese, ducks, &c. weigh heavy. They often cram them with stones, and give them salt and water to make them thirsty, and in short use every method in their power to defraud and over-reach their employers. And I shall conclude this imperfect account of the Chinese, by observing, that a sharping, cheating disposition, with some very sew exceptions, is generally prevalent amongst them.

I am just now furnished with a very particular account of the Fur Trade, which shall be the subject of my next. Meanwhile, believe me to be sincerely thine, &c.

Off Macao, Fcb. 16th.

W.B.

1788. February.

#### LETTER XLVI.

HILST Captain Dixon was at Canton, a Gentleman, refident there, very obligingly favoured him with a particular account of every transaction in the Fur Trade since its commencement. As thou art a commercial man, any thing relating to that subject must be peculiarly interesting to thee; so that I shall here furnish thee with this account as I have collected it from our Captain's minutes.

King George's Sound being pointed out by the late Captain Cook, as the most eligible spot where a valuable cargo of surs might be collected, the first vessel which engaged in this new employ was destined for that place. She was a brig of sixty tons and thirty men, commanded by James Hanna. Captain Hanna left the Typa in April, 1785, and arrived at King George's Sound the August following. Here, in about sive weeks, he precured sive hundred and sixty sea-otter skins. He left the coast in September, and arrived at Macao in December the same year.

The

Rra

T-

feir

in-

hed ind

The sips ake am sem

aud

er-

at-

va-

the ile, 1788. The above skins were sold at Canton the 21st March, 1786, February. and valued as under, viz.

	140	prime skins, fold at 60 dollars each							
	175	2d ditto, . 45 ditto							
		3d ditto, 30 ditto							
	55	4th ditto, . 15 ditto							
		5th ditto, 10 ditto							
500 whole skins, 240 slips and pieces, estimated at									
	60	skins, fold for . 600 ditto							
	<b>5</b> 60	fea-otter sking,							
		Total amount as has dollars							

Total amount 20,600 dollars.

Encouraged by fo fuccefsful a beginning, the Gentlemen engaged in this undertaking dispatched Captain Hanna a second time. He sailed from Macao in May, 1786, in the Sea-Otter snow, of one hundred and twenty tons and thirty men. Having before succeeded so well in King George's Sound, his orders were to proceed to the same place, pursuing his former track. He arrived at the Sound in August, but the complexion of things was now greatly altered: Cumakeela, an Indian Chief, whom he became acquainted with during his former visit to this place, informed him, that two ships had lately been there who had bought all the sur, and John M'Key, whom he found here as has already been related, confirmed this circumstance. Wishing however to refresh his people, many of whom were ill of the scurvy, he lay in the Sound about a fortnight, during which time he purchased about

about fifty good sea-otter skins, which were brought him by the natives from distant parts. Captain Hanna afterwards traced the coast to near 53 degrees North latitude. He anchored in St. Patrick's Bay, in the latitude 50 degrees 42 minutes North, and met with some inhabitants there, but got few surs of any confequence. He left the coast on the 1st of October, and arrived at Macao the 8th of February, 1787.

1788. ebruary.

The furs Captain Hanna procured this voyage were fold et. Canton the 12th of March, 1787, and confifted only of

100 fea-otter skins, fold at 50 dollars each, and 300 different fized slips and pieces of fea-otter, some of them indifferent, at 10 ditto ditto.

Total amount 8,000 dollars.

The fnow Captain Cook, Captain Lorie, of 300 tons, and the fnow Experiment, Captain Guife, of 100 tons, were fitted out at Bombay, and left that place the beginning of 1786. They arrived at King George's Sound in June, at which place they procured near 600 fea-otter fkins. On leaving this place they proceeded along the coaft, and discovered an extensive found in about 51 deg. North latitude, which they called Queen Charlotte's Sound; from thence they proceeded in a direct course to Prince William's Sound.

What

en-

tter ing vere arwas be-

ady r to lay ifed

out

inght 1788. February. What time they left the Coast I cannot say, but the cargoes of both vessels were sold at Canton the 4th of April, 1787, and consisted of the following surs, viz.

Prime sea-or		55					
2d ditto	ditto			•	134		
3d .					142		
4th .	•			•	63		
In halves	46						
Smaller pieces							
Pieces of yellow and inferior .							

604 sea-otter skins

Sold on an average at forty dollars each. Total amount, 24,000 dollars; the remaing four skins being included in the bargain.

From this account (as it corresponds with that given by Mr. M'Key) it should seem that these vessels procured the whole of their furs in King George's Sound, and that no other part of the coast afforded them a single skin.

The fnow Nootka, Captain John Meares, was fitted out at Bengal by a fet of Gentlemen, who stilled themselves the Bengal Fur Society, and failed from thence in March, 1786. I have already given thee an account of this vessel's destination, and her arrival at Macao. The cargo of the Nootka was sold at Canton the 4th of last month, and consisted of the sollowing furs, viz.

50 prime

# NORTH-WEST COAST OF AMERICA.

s of 011-

ıs 000

Mr. e of the

en-Fuready al at h of

rime

ry.

319

D	ollars.	Dollars.	1788.
50 prime fea-otter skins fold for 70	each.		February
52 2d ditto 50	do.		
58 3d ditto 35	do.		
31 4th ditto large, half worn 20	do.		
50 5th ditto, worn skins 15	do.		
26 old and very bad 5	do.		
267		9,030	
12 large pieces and flips fea-otter 10	do.		
17 fmaller ditto 5		ű.	
,	•		
		205	
37 fea-otter tails : 2	do.		
31 inferior ditto 39	do.		
- Allerando		113	
48 land otter, bad and good . 6	do.	J .	
	•	- 00	
1.11	1_	288	
14 very bad beaver skins . 3			
27 martens 14			
		56	
Besides the above, Captain Meares		9,692	
fold 50 prime fea-otter fkins at			
	each	4 550	
Canton, at 91	cacit	4,550	
So that the total amount wi	ll be	14,242	
nd may be called 357 sea-otter skins besse		ſe.	
77/ 11-1			

Every

1788. February. Every particular respecting the destination of the Imperial Eagle, Captain Berkley, has already been mentioned; so that it will be needless for me to repeat them here: her cargo consisted of 800 sea-otter skins, chiefly of a superior quality; they were not fold when our Captain lest Canton, but the price sixed on them was 50,000 dollars.

The Spaniards within these two years have imported the sca-otter to China: they collect their skins near their settlements of Montrery and San Francisco, and they are all of a very inferior quality. The Padres are the principal conductors of this traffic.

In 1787 they imported about 200 skins, and the beginning of this year near 1,500. These furs were not sold when we left Canton; they are sent from the settlements before-mentioned to Acapulco, and from thence by the annual galleon to Manilla; but they have not as yet attempted to sit out vessels from any of their settlements to the Northward.

The L'Astrolabe and Boussale, two French ships, commanded by M. Peyrouse, and De Langle, sailed from France in 1785; they are said to have traced the North West Coast of America from the Spanish settlement of Montrery, to 60 deg. North latitude; but this seems rather improbable, for though these vessels were professedly sitted out on discovery, yet the Commanders did not forget that surs were a valuable article, and accordingly, whilst on the American coast, they procured about 600 sea-otter skins, chiesly in pieces, of a very inferior quality, and evidently the same as those imported by the Spaniards; whereas had these gentlemen been well in with the coast to the Northward, they undoubtedly

must

must have met with sea-otter skins, of a quality far superior to what they procured.

agle,

ll be

800 fold

was

otter

Aon-

ality.

ng of

Can-

Aca-

but

their

inded

785;

from

:ude ;

were d not

It on

hiefly

ne as

emen

tedly

must

1788. February.

These thips arrived at Macao in January, 1787, and their furs were fold at Canton by the Swedish Supercargoes, for 10,000 dollars.

I have already furnished thee with most of the particulars respecting the sale of our furs, and mentioned the places where we collected them; it only remains for me to observe, that the total amount was 54,857 dollars.

By comparing the fale of our furs with those already mentioned, thou mayest at once perceive how very fluctuating this article is in the China market: out of 2,552 fea-otter skins, which we brought to Canton, at least 2,000 of them ought to have fetched fifty dollars each, and the remainder a price in proportion.

What furs the Ruffians procure on the American coast, it is imposlible to ascertain, as they never bring them to the Canton mar-Let. We are pretty certain, that their traffic extends very little to the Eastward of Cook's River, and that place certainly does not produce fo many fea-otter as King George's Sound; fo that I thould imagine they do not collect 500 fkins annually.

From this thort fketch of the fur-trade, thou mayeft eafily perceive, that very great advantages would be derived from it, if placed on a permanent footing, to effect which, I should conceive the most eligible plan would be, to chablish a factory on the coast, and the North end of Queen Charlotte's Itlands feems peculiarly well adapted for that purpose; the fituation is nearly central, between

Ss

1788. February. Cook's River and King George's Sound; and we are well affured, that the furs to the Southward are of a very inferior quality. Two small vessels would not only collect all the skins in what harbours are hitherto known, but likewise explore such parts of the coast as are yet undiscovered; besides, there are other valuable articles to be procured here, such as ginseng, copper, oil, spars, &c. and vast quantities of salmon might be cured, which could not fail being a valuable commodity. These, however, are suggestions which I submit to thy superior judgment, though I am perfectly convinced that a trade might be established on this coast, that would equal the most sanguine expectations of those who undertook it.

Adieu. Thine, &c.

W. B.

OFF MACAO, Feb. 10th.

## LETTER XLVII.

A T one o'clock on the 9th of February, we weighed, and flood down Macao Roads to the Southward, with light baffling winds. At five o'clock we discharged our pilot. At sunfet the Typa bore North 65 deg. West, about three leagues distant; the Grand Ladrone South 35 deg. East; the Peak of Lintin North 55 deg. East, At half past seven, the tide being done, we

ed,

WO

ırs

as

to

aft

z a

I ced

ual

ind

ght

111-

lii-

tin we

me

came to with the finall bower, in fix fathom water, over a muddy bottom.

1783. February

I shall just observe, that Macao is subject to the Portuguese, but being supplied with all the necessaries of life by the Chinese, they dare do nothing in opposition to the Viceroy of Canton; so that though they are not immediately under the Chinese Government, yet they are obliged to connive at, and submit to all their impositions, however arbitrary they may be.

At four o'clock in the morning of the 10th, we weighed and made fail, with a moderate North Westerly breeze, and clear weather, steering South a little Easterly. At ten o'clock, the Peak of the Grand Ladrone bore North 40 deg. East, seven leagues distant; our latitude at noon was 21 deg. 35 min. North; and the longitude 246 deg. 4 min. West.

From the 10th to the 13th, we had generally a moderate Easterly breeze, and fine weather. In the morning of the 13th we saw a strange sail to the North West. Our latitude at noon was 18 deg. 1 min. North. In the afternoon, the sail seen by us in the morning passed close by the King George, and we learnt from Captain Portlock that it was the Imperial Eagle, Captain Berkley, and and that he was bound to the Mauritius.

From the 17th to the 20th, we had a steady trade breeze, with fine clear weather. At eleven in the morning of the 20th, we saw the Island Pulo Sapata bearing South West, about four leagues distant. This Island, at a distance, has very much the resemblance of a Chinese shoc.

178**3.** February. At noon the Island bore South 67 deg. West, three miles distant, and a small rock to the Westward, South 85 deg. West. Our latitude was 10 deg. 4 min. North; and the longitude 250 deg. 36 min. West. From the 16th, in latitude 15 deg. 33 min. we had steered nearly South West.

On the 21st, being in latitude 8 deg. 44 min. North, we found a strong current setting to the South West. In the asternoon of the 23d, being in 5 deg. 31 min. North latitude, and 254 deg. 56 min. longitude, we hauled our wind to the South South East.

At fix in the morning of the 25th, we saw a range of islands, called the Anambas in the charts, extending from East North East to South East by East, distant sour leagues; and soon afterwards, a simall rocky island, called Pulo Domar, bearing South. At noon, the rocky island bore North 37 deg. East, distant sour or sive leagues. Our latitude was 2 deg. 36 min. North; and the longitude 255 deg. 3 min. West; the weather extremely hot and sultry. We found a current still setting strongly to the South West.

At eleven in the forenoon of the 26th, the land bore South 40 deg. West, about seven leagues distant; the latitude at noon 1 deg. 11 min. North. At fix o'clock in the afternoon, the Island Pausang bore North West by West sive leagues distant. During the night we had very heavy lightning all round the compass.

In the morning of the 27th, we faw the Island Domina, bearing South West. Our latitude at noon was 8 min. South; we had light winds and fine weather. At fix o'clock we saw Pulaturya, which bore South 49 degrees West, the Peak of Linguist North 64 degrees West. Our founding was fourteen fathous.

At seven o'clock we shortened fail, and at ten brought to under our topfails. We had foundings from eight to fixteen fathom, over a fandy bottom.

dif-

eff.

250

uin.

und

ı of

deg. ıſt.

nds,

t to

s, a

on,

fivs

ngitry.

140

11 1

land

ring

car-

WB

277 F

1.

1788.

During the night we wore occasionally; and at five in the morning of the 28th, made fail, standing to the Southward, with a moderate Eafterly breeze. At eight o'clock, Pula 'Faya bore North 50 degrees West.

At eleven o'clock, Mr. William Lauder, our Surgeon, departed this life; he was taken ill fome time before we left Wampo. For a confiderable time we had great hopes of his recovery, being young, and of a found conflitution, unhurt by debauchery or excefs. Indeed he himself entertained the same hopes till very near the last; but his disorder bassled the power of medicine, and he refigned himself to the Divine will, with the greatest composure, being perfectly fensible to the last moment.

At noon we faw a range of islands, which extended from South by East to East North East, the nearest about three miles distant; Pula Taya bore North 30 degrees West, distant seven leagues: our latitude was 1 deg. 13 min. South. At four in the afternoon the body of Monopin-bill, on the Banca shore, bore South 50 deg. East. At fix o'clock we had foundings from eleven to fixteen fathom, over a muddy bottom, and foon afterwards we faw a strange fail to the North West.

At feven o'clock we shortened fail and hauled by the wind, wearing occasionally during the night: we had foundings from fixteen to twenty-three fathom water. At five in the morning of

the

1788. the 29th, we made fail. At eight o'clock Monopin-hill bore East, distant fix leagues.

This afternoon we committed the body of Mr. Lauder to the deep. He was the first person we had lost during the voyage.

At noon Monopin-hill bore North 10 degrees West, about five leagues distant: our latitude was 2 degrees 14 minutes South. At one o'clock we saw several rocks bearing East South East, sour miles distant, on which we shortened sail, and hauled our wind to the Eastward; the strange sail in sight to the North North West. We had soundings from eight to sourteen fathom water, over a muddy bottom. At three o'clock we saw the Sumatra shore, bearing South 40 degrees East; the weather was moderate and hazy, with frequent showers of rain. At seven o'clock we let go an anchor in eleven sathom water, over a muddy bottom. During the night we had very sierce lightning all round the compass. We here sound the tide setting East South East, at the rate of three knots per hour.

At five in the morning of the 1st of March, we weighed and made fail. During the forenoon we had squally weather, with thunder, lightning, and heavy rain. At noon the strange fail bore North by West, about six miles distant, some high land on the Banca shore East North East, and part of the Sumatra shore South by West, about three miles distant; we had soundings in twelve fathom water. The afternoon was very squally, accompanied with a violent storm of thunder, lightning, and heavy rain.

At three o'clock we shortened fail, and passed by a Dutch man of war lying at anchor. At five o'clock, the strange fail which ft,

lie

out th.

1116

nd

rth

er,

tra

ate

we

m.

the

at

ind ith

fail

OIL

ore in

m-

in.

an

ich

1788. March.

we had feen for feveral days past, joined us, and proved to be the Lansdowne Indiaman, Captain Storey. At half past fix o'clock we anchored in nine fathom and a half water, over a muddy bottom, the Sumatra shore bearing South South West, four miles distant. During the night we had constant sierce lightning, the weather exceeding close and fultry.

At five in the morning of the 2d, we weighed and made fail in company with the Lansdowne. The foundings here vary from eight or ten fathom, to less than three fathom water, the bottom fand and mud. The wind being light and variable, we hauled to the Northward, and stood well over to the Sumatra shore, by which means we got clear of the shoal water. At six o'clock the Lansdowne made a signal of distress, on which we let go an anchor in six fathom and a half water, and hoisted out our whale-boat in order to go to the assistance of Captain Storey; but our boat was scarcely in the water before she silled. On this we hoisted her in again, and the carpenters gave her a temporary repair. At seven o'clock Captain Dixon went in the boat to assist the Lansdowne.

At three in the morning of the 3d, Captain Dixon returned on board. The Lanfdowne, it feems, had grounded on the small shoals off Lusepara, but was soon hove off without any damage.

At five o'clock we hove fhort, in order to be ready whenever 'Captain Portlock fhould make the fignal for weighing; but during the forenoon we had only light airs and intervening calms. Our latitude at noon was 3 degrees 9 minutes South, the first point North 20 deg. West, distant three leagues. Soon after twelve o'clock we weathed and made fail; the soundings were from four

and

1788. March. and a half to fix fathom. At four o'clock the Island Lusepara bore North 88 deg. East, distant fix miles, and the extremes of the land to the Southward, South 65 deg. West. At eight o'clock Lusepara bore North 14 deg. West. We had foundings in four fathom water, over a muddy bottom.

Being clear of the Straights of Banca, we flood on during the right, the weather cloudy, with confant lightning.

During the forenoon of the 4th, we had foundings from fix to nine fathom water, over a muddy bottom. From this to the 6th we had little variety; the weather was extremely close and fultry, the thermometer frequently 92 deg. Light baffling winds, with intervening calms, frequently obliged us to let go an anchor. Our latitude at noon on the 6th, was 4 degrees 17 minutes South.

At fix o'clock in the afternoon of the 7th, we faw the Sifters, bearing South West by West, four leagues distant; foundings eleven fathom over a muddy bottom. At noon on the 8th, the Sifters bore South 40 deg. West, fix miles distant, and the high land on the Sumatra shore, South 41 deg. West; the latitude 4 deg. 55 min. South. Soundings from eleven to thirteen fathom water, over a muddy bottom.

At fix in the afternoon we came to with the finall bower in ten fathon water, over a muddy bottom, the Sifters bearing South 17 degrees West. During the night we had some heavy squa'rs of wind at South South West, with much thunder and lightning, and a very heavy sea. At four in the morning of the 9th, we found the vessel dragged her anchor, on which we hove it up and made sail. At eight o'clock the weather moderated, and

by

by ten we had nearly a calm, on which we let go the best bower in eleven fathom water; the Sisters bore South 25 degrees West, latitude 4 degrees 57 minutes South.

1788. March.

From this to the 12th we had little variety, light baffling winds, with intervening calms, obliging us frequently to let go an anchor, fo that we made very little progress.

On the 12th at noon our latitude was 5 degrees 22 minutes South. The extremes of the land in fight bore from South 20 deg. East, to North 20 deg. West, distant from the Sumatra shore about three miles. This forenoon we had the pleasure to pass the Sisters, which are two very small islands, and had been in sight ever since the 7th. At two o'clock we let go the best bower in eleven fathom water.

During the afternoon, and greatest part of the night, we had squally weather, with constant rain.

Early in the morning of the 13th, we weighed and made fail. The wind growing light, and inclining to calm, at ten o'clock the whale-boat was hoifted out, and fent to tow the veffel a-head; North Island, where we intended to anchor, in order to fill up our water, being right a-head, about eight miles distant.

At eleven o'clock, having no wind, and the tide against us, we let go an anchor nearly opposite North Island; our latitude at noon being 5 degrees 35 minutes.

A breeze fpringing up about one o'clock, we weighed and flood farther on. By three o'clock, being pretty well into the Roads,

Tt

11.

ock our

the

ara

s of

the and

anutes

thers, lings the high de 4 hom

r in ring neavy and the ove it

by

1788. March. we came to with the best bower, in nine fathom water, over a muddy bottom, mooring the ship with the large kedge and stream cable. North Island bore North East by North, three miles distant.

In the Roads lay three Dutch veffels belonging to Batavia.

At five o'clock in the morning of the 14th, the long-boat was hoisted out and sent on shore for water. Our people found excellent water on the Sumatra shore, about five hundred yards from the beach; so that by noon on the 15th, our water-casks were all filled. We wanted a small supply of wood for firing, but as there were numbers of inhabitants on the Sumatra coast, we apprehended that cutting wood there might be attended with difficulty; so, in the afternoon of the 15th parties were sent from both vessels to cut wood on North Island, there being no inhabitants or other obstruction to cutting any quantity we wanted. At six o'clock the people returned on board, having procured a sufficient quanity of sucl.

North Island is very small, being perhaps not more than two miles in circumference. It is totally covered with trees of various forts, many of which I believe are found in our West India islands. These being eternally clothed with a fine green verdure, afford an excellent asylum for the feathered tribe, of which there is great variety. I believe there is no water on the island, so that wood is the only article which the place affords for ships which lay at anchor in the adjacent Road.

The people who inhabit Sumatra are Malays, and many or them inhabit this part of the island in order to reap what advan-

tage they can from wrecks, or veffels in diffrefs, as well as to trade with the fhips which occasionally anchor here.

er a

canı iiles

was ex-

ards

aiks

but

we

with

rom 1ha-

ited.

ed a

two

ious

ndia

lure,

here

that

hich

y or

vantage 1788. March.


I have before observed, that the Sandwich Islanders are in all probability descended from these people, and there is, in my opinion, an evident similarity between them in respect to person and feature. The Malayans, 'tis true, are of a deeper hue, but this may possibly be owing to the extreme heat of the climate.

We purchased some turtle from one of the Malay boats, for the ship's use. They deal likewise in Geneva, arrack, sowls, pumpkins, plantains, &c. twelve forry sowls they sell for a dollar, and their other articles in proportion. The Dutch are frequently concerned with these boats, and a Dutchman was principally concerned in that we traded with.

Having compleated our wood and water, at fix o'clock in the morning of the 16th we unmoored, and at feven weighed and made fail, flanding for the Straights of Sunda, with a fresh breeze at West. North West, and cloudy weather. Towards noon we had frequent squalls, with heavy rain; and the wind growing light and variable, about one o'clock we let go an anchor in twenty fathom water, the ships in North Island Roads bearing North, about fix miles distant, and Mid-channel Island South 7 degrees East. The weather, during the afternoon, was moderate and cloudy, but in the night we had frequent squalls and heavy rain, attended with thunder and lightning.

At feven o'clock in the morning of the 17th, we weighed and made fail, having a moderate Wefferly breeze. At noon the Peak

Tt2 of



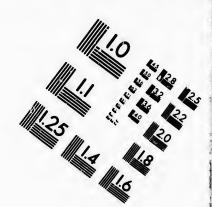



IMAGE EVALUATION TEST TARGET (MT-3)



Photographic Sciences Corporation

23 WEST MAIN STREET WEBSTER, N.Y. 14560 (716) 872-4503



1788. March. of Cracatoa bore West South West, about nine miles distant: our latitude was 5 degrees 59 minutes South.

Towards evening, the wind veering to the Southward, at fix o'clock we came to, in thirty-two fathom water, over a muddy bottom, the center of Mid-channel Island bearing North 58 deg. East, the Peak of Cracatoa West one-half South, and Prince's Island South 42 degrees West.

From the 17th to the 21ft, we plied in the Straights without making fearcely any progress. During the forenoons we had calms, and sometimes light winds at South West. About noon a tolerable breeze generally sprung up at North West, which, towards evening, constantly shifted to the Southward. The nights were generally squally, with heavy rain and constant thunder and lightning, a strong current generally setting to the North East.

At fix o'clock in the afternoon of the 20th, after standing some hours to the North West, we came to in thirty-two fathom water, over a bottom of soft mud. The extremes of Cracatoa bore from South 65 deg. West to North 65 degrees West, six miles distant. The weather being squally, we fent down the top-gallant yards.

During the whole of the 21st, we had light unfavourable winds. In the forenoon the people were employed in setting up the foretop-mast rigging. A Dutch snow had anchored within a mile of us in the evening of the 20th, and Captain Dixon being desirous to procure some rice from her, and a few necessaries we stood in need of to repair the rigging, the whale-boat was hoisted out this afternoon, and Mr. Carew, our First Mate, sent on board

the fnow to enquire whether the Dutchman could fupply us with any of these particulars, but Mynheer was equally bare with our-felves.

Х

ut

ad

m

0-

ts

nd

ne

a-

ore

les

int

ble

up n a

шg

we

lted ard

the

1788. March.

At five o'clock in the morning of the 22d we weighed, and made fail, but the wind growing light and variable, and the current against us, we came to a little before noon, with the small bower, in twenty-fix fathom water, over a muddy bottom: the Peak of Cracatoa bearing West by South, about five miles distant. The weather being fine and calm, Captain Dixon embraced this opportunity of filling up our water; and at one o'clock the whale-boat and jolly-boat were hoisted out, and our Captain took ten hands on shore for that purpose. The boats returned at fix o'clock, bringing three puncheons of water, being all the empty casks we had. Our people had purchased a good quantity of cocoanuts and pumpkins: they got forty cocoanuts for a dollar, and infeen pumpkins for the same money.

Though the Island of Cracatoa is undoubtedly the most healthy of any one near the same situation, yet I do not find that there are many inhabitants here, and these seem to be Malays. The principal reason that most people do not six their residence here probably is, that sew ships stop at this island for refreshment, but generally proceed to Prince's Island, which produces every thing peculiar to this place, in equal abundance, and the watering place is much more convenient.

The produce of this place is much the fame as Sumatra; fowls, cocoa-nuts, pumpkins, &c. A number of turtles were purchased for the ship's use.

During



During the whole of the 23d we had foutherly winds, which prevented our weighing anchor. We were favoured with Captain Portlock's company on board during the greatest part of the day.

At four o'clock in the morning of the 24th we answered the king George's figual for weighing anchor, and by five we weighed and made fail, standing to the Southward, with a fresh breeze at South West. Hitherto we had attempted to get clear of the Straights, by the passage between Prince's Island and Cracatoa; but this was now given up, and it was determined to try for the passage between Prince's Island and Java Head.

At noon the Peak of Cracatoa bore North 18 deg. West, the extremes of Prince's Island from South 50 deg. West to West South West, a high point on the Java shore bearing South, distance from the nearest land about five leagues: the latitude was 6 deg. 21 min. South. During the afternoon we made occasional boards, between Prince's Island and Java, a heavy swell fetting in from the Westward: we had foundings from forty-three to thirty-fix sathom, over a muddy bottom. At nine in the evening we let go an anchor in forty-two sathom water, the high land on Prince's tiland bearing South 76 deg. West.

At four o'clock in the morning of the 25th we weighed and made fail, with a fresh Westerly breeze and cloudy weather. At moon, the extremes of Prince's Island bore from West North West to South 65 deg. West; a blust point on Java bearing South West by South, about four leagues distant; the latitude 6 deg. 33 min. In the afternoon the wind hauled to the Southward, so that (sinding we lost ground) at six o'clock we let go an anchor in forty fathom water, over a muddy bottom,

At nine in the morning of the 26th we weighed, being favoured with a strong Westerly breeze, which gave us great hopes of clearing the land.

1788. March.

During the forenoon we were employed in working through the passage between Prince's Island and Java Head. At noon, the extremes of Prince's Island bore from South 65 deg. West to North; Java Head South West by South, distance off four miles. Our latitude was 6 deg. 36 min. South.

About two o'clock, being right in the passage between Java Head and the Coblers, (a parcel of rocks off Prince's Island) the breeze failed us, and the current fet us right upon the Java shore. Our situation for some time was very dangerous, as it was impossible for us to wear; and what was still worse, there is no ground in less than sifty fathom water close in shore, and that is sharp rocks, so that little service could be expected from our anchor: however, in less than half an hour, to our great joy, the breeze freshened, and by four in the afternoon we were entirely out of danger, the rocks off Java Head bearing North 85 deg. East, and the peak of Prince's Island North 5 deg. East, sive miles distant from the Java shore. At six o'clock, Java Head bore North East by North, distant six leagues.

Being now clear of the land, our anchors were got on the gunwales, and fecured.

ì

During the night we had fqually weather, with rain, and in the morning of the 27th, a fresh North Westerly breeze and cloudy weather. Our latitude at noon was 7 deg. 49 min. South. 1788. March. All our withes now are for a fpeedy and fafe voyage to St. Helena; and from thence to Old England, is added by thine ever,

OFF JAVA HEAD, Muich 27th.

W. B.

## LETTER XLVIII.

OUR passage during the month of March has been the most tedious, and by far the most unhealthy of any we have experienced during the voyage, and particularly in passing the Straights of Banca. The land, both on the Banca and Sumatra coast, is low, stat and marshy; and as we in general had light winds, the weather was extremely hot and fultry. A faint sickly heat seized the greatest part of our people, indeed the strongest on board selt its influence more or less: we luckily had a good quantity of Peruvian bark on board, which was regularly given to all the sickly people, and its good effects were soon perceptible; we also had the good fortune not to have the least appearance of the scurvy amongst us.

Captain Portlock had loft two of his people with the flux firece our leaving China, and feveral more were in a fickly state; however, our getting out to sea raised every one's spirits.

During

1788. March.

During the 28th of March we had a fresh breeze at North West, with frequent squal's attended with rain. At five o'clock in the afternoon we saw a strange sail to the Northward. In the night, and during the forenoon of the 29th, the breeze moderated; about ten o'clock the strange sail being pretty near us, we found her to be the Queen East-Indiaman, Captain Douglas. Our latitude at noon was 10 deg. 17 min. South; and the longitude 255 deg. 8 min. West. During the afternoon, and the whole of the 30th, we had light variable winds, frequently inclining to calm. At eleven in the forenoon, Captain Portlock's boat came on board us, and Captain Dixon went on board the King George; the day was clear and fine, but exceeding sultry, the thermometer being 89 deg. Latitude at noon 11 deg. 13 min.

At fix o'clock in the evening Captern Dixon returned on board, and informed us that it was determined for the vessels to separate, each making the quickest passage in their power to St. Helena: on this all our people held themselves in readiness to salute their fellow voyagers with three cheers at parting, but light bassling winds prevented the vessels from coming near enough for that purpose.

ft

e-

ts

is

he

ed elt

e-

:ly

he

vу

CC

\V'-

ing

During the 31st we had a fresh breeze at South East and East South East, and our course was North West. In the forenoon of the 1st of April we had entirely lost fight of our consort: our latitude at noon was 12 deg. 44 min. South; and the longitude 257 deg. 48 min West.

From the 1st to the 9th we had a fresh Easterly breeze, the weather rather squally at times, with rain. Our latitude at noon on the 8th was 17 deg. 50 min. South; and the longitude 271 deg. 16 min. West. Our course for some days past had been West U u South

1788. April. South West, and West by South: we found a heavy swell from the Southward.

From the 9th to the 16th we had a constant fresh Easterly breeze, the weather rather wet and squally at times, though in general it was fine and pleasant. Our latitude at noon on the 16th was 20 deg. 48 min. South; and the longitude 284 deg. 33 min. West.

In the evening we had a good deal of lightning from the Southward, and in the night a very heavy fquall attended with rain, the wind at South: towards morning the weather moderated, but the wind still blew from the Southward. Our latitude at moon on the 17th was 21 deg. 14 min. South; and the longitude 286 deg. 41 min. West.

Till the 21st we had very little variety, but at two o'clock in the afternoon we had a squall with very heavy rain, which shifted the wind to the Northward, sometimes blowing a fresh breeze, and frequently light, inclining to calm: in the sorenoon of the 22d the wind again shifted to the Southward, the weather moderate and cloudy. Our latitude at noon was 23 deg. 9 min. South; and the longitude 298 deg. 20 min. West.

At five o'clock in the afternoon of the 23d, being then steering West, with the wind at South and by West, we saw two strange sail in the South East quarter, standing North East.

On the 24th the ship's company were put to an allowance of two quarts of water a man per day, exclusive of what was used for pease. Our latitude at noon was 23 deg. 27 min. South; and the longitude

longitude 300 deg. 22 min. West; a heavy swell setting in from the Southward.

1788. May.

From this to the 30th no particular occurrence happened; we were still favoured with a pretty steady Easterly breeze, and the weather in general fine and pleasant. Our latitude at noon on the 30th was 28 deg. 9 min. South; and the longitude 310 deg. 30 min. West. The variation of the compass is here 21 deg. Westerly.

y

ie

3

1-

18

ne

1 I

in

ed

ec,

he

lc-

h;

ng

ge

of for

he ide On the 1st of May the wind shifted to the Northward and West-ward; indeed being now in 28 deg. 55 min. South latitude, we had reason to expect the trade-winds would leave us, especially at this season of the year.

In the morning of the 4th of May we had vaft quantities of bonetta about the ship; our hooks and lines were presently put overboard, and we had tolerable success: these bonetta proved an excellent dish for us, and were a most agreeable variety at this time, as our falt provisions began to grow old, and consequently unwholesome, though as yet we had not (thank God) any appearance of the scurvy amongst us, which perhaps might in some measure be owing to the bark before-mentioned, the use of which was not entirely discontinued.

We had also a vast number of gulls, egg-birds, sheer-waters, &c. about the vessel: I judge these birds and and are drawn hither by a species of the fardine, great numbers of which we saw in the water, and generally found some in the sinks we caught. "The very probable they are on their passage to some particular spot. Our U u 2 latitude

1788. May. latitude at noon was 28 deg. 8 min. and the longitude 316 deg. 44 min. West.

From this to the 7th we had Southerly winds and moderate weather: the latitude at noon was 30 deg. 11 min. South; and the longitude 321 deg. 58 min. West. In the afternoon the wind blew fresh from the Eastward, and the former part of the night was squally, with thunder, lightning, and heavy rain, which caused us to double-reef the topsails and reef the mainsail; under this sail we thought ourselves well secured for the night, but about two o'clock in the morning of the 8th, a most violent squall took us from the South West; on which we handed the topsails, and providentially received no damage: by day-light the weather grew more moderate; the wind still to the Southward. Our latitude at noon was 30 deg. 54 min. South.

In the forenoon of the 9th we had a ftrong breeze at North East, and towards the evening the wind hauled to the Northward, still blowing very fresh; in the evening it lightened very much to the South West, which caused us to close-reef the topsails, remembering the severe squall we so lately met with; fortunately, however, the night continued moderate, and the 10th and 11th we had light Southerly winds, and fine weather. Our latitude at noon on the 11th was 32 deg. 45 min. South; and the longitude by lunar observations, 327 deg. 6 min. West.

During the 12th and 13th the wind blew fresh at North East; the weather tolerably fine. Our latitude at noon on the 13th was 34 deg. 22 min. South,

During

788. May

During the 14th, and greatest part of the 15th, we had little variety, the wind and weather being nearly the same as on the preceding days, with a heavy swell from the Westward. In the afternoon of the 15th the weather grew hazy, and the wind variable, with a lowering threatening fky; about feven o'clock the wind fettled at North West, and blew a strong gale, on which we close-reefed the topsails, reefed the mainfail, and fent down the top gallant yards. At eight o'clock we wore and stood to the Eastward. During the former part of the night we had a good deal of lightning from the Northward. At two o'clock in the morning of the 16th, we again wore and stood to the Westward: the gale still increasing, at fix o'clock we reefed the foresail and handed the topfails. In the forenoon the top-gallant masts were struck, and the jibb-boom got in. Our latitude at noon was 36 deg. 10 min. South, the gale still continuing with unceasing violence, attended with frequent fqualls, and an exceeding heavy Westerly swell.

Ì.

ł

ľ

it

k

đ

ıt

th d,

to

e-

ly,

th

at

de

ft;

ing

At four o'clock in the afternoon we found the pumps choaked up. This, in our present situation, was a most unfortunate circumstance, and more particularly, as the vessel, when on the starboard tack, made a good deal of water: however, the starboard pump was immediately hoisted up, and, on examination, found choaked with fand, which had been used as a stooring for the teas, and which, no doubt, the present tempestuous weather had occasioned to work through the ceiling. The pump being cleared, nine inches were cut from the bottom, and it was immediately got down again.

The ship's company had been for some time at an allowance of water, as before mentioned; but the weather being now too stormy

to

1

1788. May.

to have it ferved out, every perfon helped himself to what he wanted, as usual.

During the night the gale still continued with unceasing violence. At fix o'clock in the morning of the 17th, the main stayfail sheet gave way, and the fail blew to pieces in a moment: at seven o'clock the starboard pump again choaked, on which it was got up, cleared of the sand, and immediately put down again.

There being great reason to suppose that all the water which the vessel made, did not find its way to the pumps, but was stopped in the fore part of the ship by the sand, Captain Dixon came to a determination (with the advice of his Officers) to open the forehold, in order to examine that part: at eight o'clock the forehatch was broke open, and about forty chests of tea taken out of the hold: the ten was found dry, and in very good order, and (to our great satisfaction) there was not the least appearance of any water being lodged in this part of the vessel.

At eleven o'clock we hoisted up the larboard pump, and cleared it of sand, but it it was not put down again, as we were obliged to keep a person constantly in the pump-well to clear it of sand, which was 'sauded up in buckets, and if not constantly attended, presently choaked the pump.

The gale continued during the afternoon with unabating violence; the velict labouted very hard, and made a great deal of water, fo that it required every exertion to keep the pump-well clear of fand.

Hitherto

Hitherto our people had been in three watches; but the tempeftuous weather, together with the unlucky accident of our pumps choaking up, requiring a constant and unremitting attendance, Captain Dixon judged proper to put the ship's company to watch and watch.

1788. ! lay.

In the night, the gale rather abated; and about feven o'clock in the morning of the 18th, the weather grew moderate, with light winds, and a very heavy fea from the Southward, on which we fet the topfails, clofe-reefed.

at

as

he in

a

·e-

e-

of

to

ny

ed

ged

ıd,

ed,

io-

of

vell

rto

About 8 o'clock, found a leak under the counter, on which we got up a number of articles that were flowed in the run, (being in a manner useless to us) and hove them overboard; our observation at noon gave 36 deg. 30 min. South latitude. During the afternoon we had light airs inclining to calm, a very heavy cross sea still running, which caused the vessel to strain and labour exceedingly: at eight in the evening a fresh breeze sprung up from the Northward, and in the night it increased to a gale, a heavy sea still setting from the Southward.

In the morning of the 19th, we had a fresh gale at North West, with frequent squalls; the pump-well still required constant attendance, for the labouring of the ship caused the sand continually to work through the ceiling, and it was of the utmost consequence to keep the well clear, as by that means, the water was prevented from lodging in any other part of the vessel. Our latitude at noon was 37 deg. 36 min. South; and the longitude 326 deg. 50 min. West, but the longitude could not by any means be depended upon; it was evident by our latitude of to-day, that there was a strong current setting to the Southward, and it was very uncertain whether

1788. May whether or no it did not fet us to the Eastward at the same time; however, Captain Dixon determined at all events to stand to the Northward, the wind blowing fresh at North West. This afternoon our powder was found to be loose and damaged, on which four barrels were thrown overboard, reserving only as much as we might possibly want for signals or other temporary purposes.

From this till noon on the 20th, we had very little alteration; the wind still blew fresh at North West with frequent squalls; our latitude was 36 deg. 57 min. South. As we had made nearly a North course for the last twenty-sour hours, this observation confirmed our opinion of a Southerly current, but whether to the Eastward or Westward, it was not easy to determine, though we had some reason to think it set about South South East. In the afternoon, the wind shifted to the Westward, and during the night it changed to South and South East, but grew light as it came from the Southward.

Early in the morning of the 21st, we had a fresh breeze at East North East, on which we set all the sail we could, being glad to embrace every opportunity of getting to the Northward and Westward. Our latitude at noon was 36 deg. 40 min. and the langitude 337 deg. 20 min. West. In the afternoon the breeze freshened, and the wind hauled to the Northward towards evening, blowing very hard with frequent heavy squalls, which caused us to hand the topsails and reef the courses.——Towards morning on the 22d, the weather grew more moderate, and at day-light we made sail, still standing to the Northward, the weather hazy with rain; our latitude at noon was 36 deg. South.

The forenoon of the 23d was very fqually, attended with rain; on which we close-reefed the topfails, and struck top-gallant masts;

masts: about ten o'clock we were taken with a most violent squall, but as we had timely taken in sail, it fortunately did us no other damage than splitting our fore stay-sail. Our observation at noon gave 35 deg. 48 min. South latitude.

In the afternoon the weather grew more fettled, the wind still hanging to the North West. Our pump-well still required close attendance, a good quantity of fand constantly working into it.

At three o'clock in the morning of the 24th, we founded with feventy fathom line over a foft bottom, which shewed that we were on the banks of Lagullus, on which we wore ship, the wind light and variable. At day-light, the weather being pretty moderate, we made fail; at seven o'clock we saw a large ship bearing North East, and standing to the Northward. Our latitude at noon was 35 deg. 36 min. South.

I should observe that ever fince the bad weather came on, the wind had been generally at North West, and that whenever it shifted to the Southward or Eastward, it grew light and very variable. This had occasioned us to wear as often as was judged consistent with our getting to the Westward, and it is probable that the current already mentioned had in some measure retarded our progress.

During the afternoon and night we had firong North Westerly breezes and squally weather, which kept us under an easy fail, and we made occasional boards as suited our conveniency.

At day-light in the morning of the 25th, the weather being moderate, we made fail, the wind still hanging at North West.

Xx

About

he erich

we

e ;

on; lls; irly ion

the we the ght

ame

East glad and and the ards hich

rards

id at

the

outh.

rain; illant afts; 1788. May. About eight o'clock the vessel we had seen on the 24th came within hail and spoke us. She proved to be the Lansslowne, Captain Storey, who, as has been already mentioned, got a-ground in the Straights of Banca, but got clear of the Straights of Sunda a week before us. As this vessel is esteemed a prime failer, it cannot be denied but that the sight of her at this time insused fresh spirits into every person on board, especially when we compared our bad failing vessel to her, and found that with all her boasted superiority, and the time she had before gained on us, we were yet on a far in regard to the voyage. This incident brought that observation of Solomon fresh into my memory, "The race is not to the fwist," &c. for we here had an incontestible proof, that "time and chance happeneth to all."

Captain Storey informed us, that he had been beating about the Cape ever fince the 15th, which was the fame time we met with the gale, but did not affign any reason for his not getting here sooner. Our observation at noon gave 35 deg. 32 min. South latitude; and the mean of some lunar observations 337 deg. 48 min. West longitude.

On the 26th, the wind continuing at North West, our Captain determined to stand to the South West, hoping to meet with a change of wind: the weather being now moderate, and tolerably settled, the people were put to their former allowance of water. Our latitude at noon was 36 deg. 17 min. South. In the night the wind shifted to North North East, and in the forenoon of the 27th, increased to a fresh breeze, on which we set all the sail we could carry, and steered North West by West: our latitude at noon was 36 deg. 12 min. South, and the longitude 339 deg. 39 min. West: we were destined to enjoy this favourable breeze but a short

1788. May.

fhort time, for in the afternoon the wind shifted to the North West, blowing very fresh: and towards evening increased to a strong gale, which continued all night with unceasing violence, attended with heavy squalls, much rain and lightning, with a heavy head-sea: towards morning the gale abated, and in the forenoon we had light winds and a heavy cross sea, which caused the vessel to labour very much.

For some days previous to this gale we had got scarcely any fand out of the well, and the pump was fixed in its place, but now, the motion of the vessel obliged us to take it up again, and we got up nearly as much fand as when this unlucky accident first happened. Our latitude at noon was 37 deg. 11 min. South, the weather squally, with rain, the wind still at North West. At eight o'clock in the evening, to our great joy, a fresh gale came on at South West, and during the night it blew very heavy, with frequent squalls, constant rain, and much lightning: we carried all the sail we could with prudence, being exceedingly anxious to double this Cape. During the whole of the 29th, the wind blew strong from the same favourable quarter, and we steered North West, and North West by North, as best suited our purpose, there being about two points Westerly variation.

t

h

lу

r.

of

ül

at 39

. a

TI

The wind on the 30th, was equally favourable to us: in the forenoon of the 31st, the wind vecred to South East, still blowing a fine steady breeze, with moderate weather; our land at noon was 33 deg. 44 min. South; and the longitude by lunar obfervation, 347 deg. 50 West: so that to our great comfort we now had doubled this hitherto formidable Cape, the charts placing the South West point of land in 34 deg. 26 min. South land and 341 deg. 37 min. West longitude.

X x 2

I fhall

I shall lay down the pen at present, but, if Providence permit, thou shalt have a continuation from

Thine, &c.

W. B.

AT SEA. May 31ft.

## LETTER XLIX.

HAVING reason to think that there was a current setting strongly to the Westward, in the asternoon of the 31st of May, we hauled by the wind, seering North and North by East.

On the 1st of June, we had a fine breeze at East, with clear settled weather, our latitude at noon was 32 deg. 4 min. South.

The pump-well having for some time been pretty clear of sand, the starboard pump was got into its place, but so fixed that it could be got up with ease from time to time, as occasion required.

The weather, during the time we were doubling this Southern promontory, had not been fo feverely cold as we were taught to expect, the mean of the thermometer being about 54 deg. though this mildness probably has been occasioned by the wind seldom blowing from the Southward for any length of time.

From.

1788. Iune.

From the 1st, to the 3d of June, we were favoured with a fresh breeze from the Eastward and Southward. Our latitude at noon on the 3d, was 29 deg. 54 min. South; in the afternoon the wind shifted to North North West, blowing fresh with frequent squalls: as we yet depended on a Westerly current, we steered North East, and East North East, as the wind permitted. In the morning of the 6th, the wind gradually shifted to the Westward and Southward, which proved very fortunate, for the mean of several sets of lunar observations taken on the 6th: our latitude (being then 27 deg. 17 min. South) gave only 346 deg. 24 min. West longitude. This plainly shewed that our depending on a current setting to the Westward was extremely fallacious, and that in fact, we had met with nothing of the kind.

The weather now grew moderate and fettled, with a fine steady breeze at South South East.

Though the veffel had now very little motion, yet we frequently got up the ftarboard pump, and always found a quantity of fand in the well.

r

n

O

h

11

On the 9th, our allowance of water was increased to five pints per day, and the people were again put into three watches. Our latitude at noon was 23 deg. 44 min. South; and the longitude 352 deg. 5 min. West.

From this to the 14th, nothing particular occurred. Our latitude at noon was 17 deg. 6 min. South, and the longitude upwards of 360 deg. A cit, to that we had completely circumnavigated the Globe; on which account, having loft a day in our reckoning, we borrowed a day; calling this (initead of the 14th) Sunday the Nothing

1788. June. Nothing material happened from this to the 18th: we kept flanding for St. Helena, with a fresh South Easterly breeze and sine weather. This island is placed in the charts in 15 deg. 55 min. South latitude, and 5 deg. 49 West longitude. At half past three o'clock in the morning of the 18th, we saw St. Helena, bearing North West about six leagues distant: at six o'clock the whale-boat was housed out, and Mr. White sent on shore with dispatches to the Governor.

On standing into the road we had foundings from twenty-nine to nineteen fathoms water, over a muddy bottom.

At eleven o'clock we anchored with the best bower in nineteen fathom water; the extreme of the island bore from North 71 deg. East to South 65 deg. West: the church South 6 deg. West.

We had the pieafure of finding our confort the King George here and every person on board in good health. Many of Captain Parack's people had been in of the scurvy, since they parted from us; but by a regular use of the various antiscorbutics, which he had on board, their health was pretty well re-established before he arrived at St. Heiena.

In doubling the Cape of Good Hope, Captain Portlock kept much neader the land than we had done, and had not to long a continuance of bad weather, fo that he arrived here fix days before us, and noting compleated his water, &c. he intended to have failed this morning, but on our arrival he deferred it till the morrow.

Befides the King George, we found here, the Lanfdowne, Captain

tain Storey, the Queen, Captain Douglas, three other East-India ships, and a Tuscan vessel.

nd 55

ait

ar-

the

ith

inc

cen

71 st.

orge

tain

rom he

e he

kept

ng a

fore:

ailed

Captam

٧.

1788. June.

Our business at this island being principally to fill up our water, no time was lost in making every necessary preparation for that purpose; it was no sess necessary for us to procure whatever refreshments the island afforded, but we were given to understand, that fresh provisions were dealt out very sparingly, owing to the number of ships touching here.

On the 19th, we received three quarters of fresh beef, which was all that could possibly be spared us: to make amends however for this deficiency, a quantity of rice, potatoes and pumpkins were purchased, and distributed amongst the ship's company.

From this to the 23d, the people were bufied in watering, fetting up the rigging and other necessary employments: fome of them were daily fent on shore to gather water-cresses, cellery, and mint, which grow here in great plenty.

At five o'clock in the afternoon of the 24th, we unmoored, and at feven weighed and made fail, ftanding out of the road with a light Eafterly breeze, and clear weather. At noon on the 25th, James-Town bore South 40 deg. Eaft, ten leagues diftant. Our paffage from St. Helena to this place afforded little variety, except that about the latitude of 6 deg. North, we fell in with light variable winds, and close fultry rainy weather; our longitude at the fame time was about 27 deg. West. The pilot (who is just come on board) informs me that Captain Portlock arrived in the river about a fortnight ago, all his people in good health. As

con-


conclude my narrative, with returning my grateful thanks to that kind Providence which has fafely conducted us to our native country, after a long and tedious voyage.

OFF Dover, Sept. 17th.

nat

÷

in-



Canter Ranmus.

Lumer Systema Nature, Page 1039 Nº2, From Sandwich Lebands.

Upper Side.

## APPENDIX.

No. I.

## NATURAL HISTORY.

A T Sandwich Islands there is a great variety of crabs and cray-fish: one of the former was of so singular a make, that I caused a drawing to be made from one that I brought home, in two views, from which the annexed plates were engraved.

It is of a pale brown colour, but was much darker when alive; the back is fet with small conical protuberances, pointing towards the front. It has four legs, and four swimmers or palmated legs, the bases of which last are not on a sine with those of the legs, but placed, two of them on the side of the tail, and two within it, which, as well as the swimmers and the edges of the body, are bordered with hair. The eyes are placed on tabes, and command the whole hemisphere: it is a male, and I take it to be the Cancer Raninus of Linnaus, p. 1039 of his Systema Nature, No. 2.

It is in the Collection of Isaac Swainson, Esq. of London.

At the same islands are great plenty of beautiful shells, such as Cypræa Tigrina, Mauritiana, Talpa, and others of that genus; and numberless species of the smaller kinds, of which last the natives form necklaces, bracelets, and other ornaments: one of thefe necklaces afforded a fingular species of the *Helix* genus of Linnaus, which I was informed is a fresh-water shell. It is outwardly fmooth, has feven spires, and is of a black-brown colour, except the tip, which is pale-yellow: the infide is fmooth and white, and the mouth is marginated within. It is remarkable for a knob or tooth on the columella, but which does not wind round it, confequently excludes it from the Voluta genus of Linnaus, to which at first fight it appears to be related. As I presume it to be a species hitherto undescribed, I have taken the liberty to give it the the trivial name of Apex Fulva, or the Yellow Tip. A figure of it, in two views, is given in one of the following plates.

Specimens of this kind are in the Leverian Museum.

At the mouth of Cook's River are many species of shell-sish, most of them, I presume, non descript; and of all which I should have endeavoured to have got specimens, had business permitted. Among the bivalves we noticed some of a large species, of the cardium, or cockle genus; half a dozen of which would have afforded a good supper for one person; but for a repast of that kind, our men preserved a large species of the Solen genus, which they got in quantity, and were easily discovered by their spouting up the water as the men walked over the sands where they inhabited: as I suppose it to be a new kind I have given a figure of it in the annexed plate. 'Tis a thin brittle shell, smooth within and without;


as s; a-fic is, lly pt ind or in-ch is a


fh, ald ed. the twe nat ch it it:

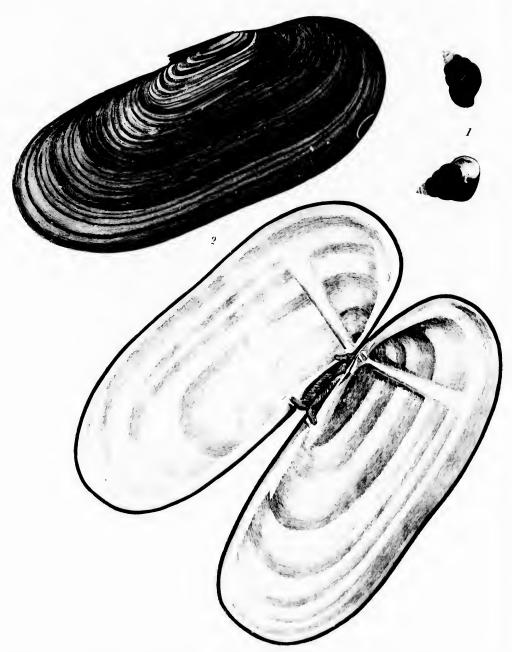
Cancer Raninus.

 $\label{eq:linear_linear} I. name i Systema Sandwich (Islands) \\ - Under (Side).$ 

the second section of the second







/ Turbo Apex Fulva, from Sandwich Illands, 2, Solen Patulus, from Cooks River, A.M. Coall of America.

Published as the date to be start Brown Prof. is #1700.

Published as the date to be start Brown Prof. is #1700.

without: One valve is furnished with two front, and two lateral teeth; the other has one front and one fide tooth, which slip in between the others in the opposite valve: from the teeth, in each valve, proceeds a strong rib, which extends to above half-way across the shell, and gradually loses itself towards the edge, which is smooth and sharp. The colour of the outside is white, circularly, but faintly, zoned with violet, and is covered with a smooth yellowish-brown epidermis, which appears darkest where the zones are: the inside is white, slightly zoned, and tinged with violet and pink. The animal, as in all species of this genus, protrudes beyond the ends of the shell very much, and is exceeding good food,

A fine specimen of this kind is in the Collection of John Swainson, Esq. of the Curtom-House, London.

We faw also, on this coast, a kind of muscle, in colour and shape much like the common eatable muscle of Europe, but differed in being circularly wrinkled, and a great deal larger. One valve I saw at Queen Charlotte's Islands, measured above nine inches and an half in length.

With pieces of these muscles, sharpened to an exquisite edge and point, the Indians head their harpoons, and other instruments for fishing. They fasten them on with a kind of resinous substance.

At Falkland's Islands we met with a curious kind of shell of the Anomiae genus of Linnæus, of which, though the species are numerous in a fossil state in most parts of the globe, sew have been discovered recent, or fresh from the sea. One only of this fort was before known in Europe, which was brought over by my Yy 2


late worthy Commander, the much regretted Captain Cook, in his first Voyage round the World: it was in the Portland Museum, and was named by the late celebrated Dr. Solander in his MSS. description of the shells of that splendid cabinet *Anomia venosa*, which specimen is now in the collection of M. Calonne, of London.

This kind (as do all that are properly of this genus) adheres to coral rocks, by a ligament that comes from the animal through the hole in the larger valve.

The internal ftructure (peculiar to shells of this genus) is very fingular, and consists of two testaceous rays, which commence near the hinge in the lesser valve, where they adhere; from whence, leaving the shell, they proceed to near the edge, then bend towards the other valve, and turn back to their commencement, where they unite: this internal part is very delicate, and breaks upon the smallest touch, but is thicker in the part nearest to the larger valve. The shell takes its name from certain parts of the animal, which run in a branched form along the inside of the shell, which being held to a strong light, or a candle, gives it a beautifully veined appearance. The outside is smooth, and of a pale brown colour.

The specimen from which the engraving was made, is in the private collection of Mr. George Humphrey, dealer in natural curiofities, Albion-street, near Black-friars Bridge, London.

Understanding, after I came home, that some of the bir is I brought with me had not been engraved, though described by authors, particularly the new species by Mr. Latham, and prefuming





Yellow Tuffed Bee Eater, prem Sandwich Islands, Lathams synopsis Not. 2. Pv63. Nº 10.

fuming that plates of them, done from correct drawings, would be no small embellishment to this work, I have therefore given the figures of four of the most curious, and with Mr. Latham's permission have annexed their descriptions, as printed in his Synopfis of Birds.

#### YELLOW TUFTED BEE-EATER.

Latham's Synopsis, vol. ii. p. 683. No. 18.

" Size of a lark: length from bill to tail fourteen inches. Bill an inch and an half long, pretty much bent, and fharp at the tip; the noftrils covered with a membrane: tongue divided into threads at the end: the general colour of the plumage is gloffy black: the feathers about the head and throat fhort and pointed: beneath each wing is a large tuft of yellow feathers, which do not appear when the wing is closed: on the vent is another patch of the fame colour: the tail is greatly cuneated; the two middle feathers are feven inches in length, and the outer ones only two inches; both the outer feathers are white on the outer webs and tips, the others black; the ends are pointed: the legs are black: the outer and middle toes connected to the first joint.

"These birds are met with in plenty at O-wby-bee, and others of the Sandwich Isles; at which place the natives catch the birds alive, and, after plucking out the yellow feathers, give them their liberty again, making use of the feathers in their various ornaments and dreffes; beautiful specimens of which may be seen in the 1.cverian Mufeum."

Thus far Mr. Latham; to which I take the liberty to add, that the specimen from which the annexed engraving was made, differred ferred from that described by him in having all the tail feathers spotted with white at the ends; probably his was either a hen or a young bird.

The fize is a little reduced in the engraving, in order to get it within the compass of the plate.

#### WHITE WINGED CROSS-BILL.

Latham's Synopsis, vol. iii. p. 108. No. 2.

"The fize of a goldfinch: the bill is of a dufky horn colour: noftrils covered with briftles of a pale buff colour; at the bafe of the bill, from eye to eye, a streak of brown: the feathers on the head, neck, back, and under parts, are whitish, deeply margined with crimson; and, as some parts of the white appears not fully covered with the crimson, gives the bird a mottled appearance: the rump is pale crimson: the vent dirty white: the wing is black, marked with a bar of white from the shoulder, passing obliquely backwards, and a second bar, or rather spot, of the same below that, but only the inner half: the second quills are each of them tipped with white: the tail black: legs brown.

" I have received this both from Hudfon's-Bay and New-York."

The bird I have figured differs from Mr. Latham's in some particulars; it wants the crimson colour, and the brown bar between the eyes, so that it is certainly a hen, differing from the cock exactly as in the common cross-bill kind.


Mine was shot at Montague-Island, on the North-West Coast of America.


PATA-



White Winged Crofs Bill from the NW Coast of America ,

Lochan's Synoge Sel 3 P. 106 N. 2.







Patagonian Warbler, from Fulklands Islands, Lathan's Synepsis Vol. 1. P.13 1. Nº 26.

Partial of I to be for super Description 2 1749.

# PATAGONIAN WARBLER.

Latham's Synopsis, vol. iv. p. 434. No. 26.

"This is a large species: length nine inches: bill one inch and a quarter, a little bent at the tip; colour black, with cinereous edges: the upper part of the body, and tail, cinereous; beneath paler, marked with white streaks: chin and throat white: over the eye a streak of the same: the wings dark ash colour, marked with pale brown, and a bar of the same across the coverts: the quills have brown edges: outer tail feathers white: legs black: toes long: hind toe and claw long and stout. The female, or what is supposed such, has sewer streaks of white on the breast.

" Inhabits Terra del Fuego. Met with on the fea-beach, and is supposed to live on shell-fish or fea-worms.

" It is apt to vary both in fize and length of bill."

Mr. Latham is of opinion, that the bird I have figured is the female. It differs from the above account in being cinereous throughout, except the throat, which is dirty-white, fpotted with a cinereous colour, and that it is a native of Falkland's Isles.

#### JOCOSE SHRIKE.

Latham's Synopsis, vol. i. p. 175.—Lanius jocosus Linnæi Systema Naturæ, i. p. 138.

"Size of a Lark: length feven inches and a half. 'The bill is blackish, rather straighter than in most of the genus, and surnished only with a very sine notch near the tip: the crown of the head is black, except some long brown-black feathers, which form a crest:

a crest: sides of the head, throat, and fore-part of the neck, white: from each corner of the mouth is a black line, continued backwards: under each eye is a small spot of lively red: the upper parts of the body are brown; the under parts dirty-white vent red: on the lower part of the neck and breast a kind of a brown band: quills brown: the tail is much cuneiform in shape; in colour brown, but the four outer feathers on each side have white tips: legs and claws black.

"This is a Chinese bird, and called in those parts by the name of Kowkaicon."

I had a pair of these birds, which I bought in Canton, and kept alive till I got off the Cape of Good Hope. They would eat rice, but were fonded of Cockroaches, with which I principally fed them. I believe their death was owing to neglect, occasioned by the bad weather we experienced at that time.



$$\begin{split} & \text{Lanius Jocofus}, \, Lin, \mathcal{S}_{gst}, \, Nat, \, P, B38, \, N_c^p t, \\ & \text{Jocofe Shrike}, \, from \, \text{China}, \, Lathanns, \, Symopsis, \, P, \tau_f^{-\frac{1}{2}} s_{s_f} \end{split}$$

Published so the de divers by Gy 1, to ve, D. 15. 1788.


1. M. . 7. . 1/1.

.14

it n

of

pt ut n. ad



# APPENDIX. No. II.

TABLES of the ROUTE of the KING GEORGE and QUEEN CHARLOTTE, the Variation of the Compass, and Meteorological Observations during the Voyage.

N. B. In these Tables, the Situation of the Ships at Noon is set down, and the Variation, as observed some Time the same Day.

		From			L E I. Falkland's Islands.
Time.	Latitude North.	Longitude West.	Variations West.	Therm.	Winds, Weather, and Remarks.
Noon. \$  Nov. 1  2  30  31  Nov. 1	8 46 8 00 7 42 7 38	23 06 22 40 22 15 22 14 22 05	10 16	8014 80 81 83 82 83 84	North East. Moderate wind, and cloudy weather.  E. b. S. Moderate and clear. From E. to E. b. N. Ditto.  East. Pleasant weather; at night, lightning.  E. S. E. Moderate and cloudy, with ditto.  Variable and squally.  Ditto, with thunder, lightning, and rain.  Variable and squally, with rain.  Ditto, with thunder, lightning, and rain.

TABLE I. Continued.

Route of the King George and Queen Charlotte from St. Jago to Falkland's Islands.

Time.	Latitude North.	Longitude West.	Variat Wef	ions t.	Therm.	Winds, Weather, and Remarks.
+	6 21 5 26 5 28 5 2- 4 35 2 2. 4 35 1 2 2. 1 0 3. 1 outh.	22 26 1.	9	30	80 81 81 82 81 82 81 80 80 80	S. E. b. S. Ditto weather. S. E. b. S. Moderate and cloudy,
2 2 2 2 2 2 2 2 2 2 2 2 2 2 2 2 2 2 2 2	3 6 3 7 5 2 9 4 3 3 1 1 3 0 0 5 1 4 4 6 1 6 3 3 1 1 4 9 2 1 1 3 0 0 0 1 2 1 1 2 1 3 3 1 1 2 1 3 3 1 1 2 1 3 1 3	9 28 0 5 29 2 0 30 1	3 2 0 5 0 5 5 0 0 2 15 0 3 7 F		78 78½ 75 79 78	E. S. E. Fresh breezes, and clear. Ditto. Ditto weather. E. N. E. Fresh breezes and clear. Ditto. Ditto, and cloudy. Variable. A fresh gale, under double- recfed topfails.

TABLE I. Continued.

Route of the King George and Queen Charlotte from St. Jago to Falkland's Islands.

Time.	Latiti Sout	ide ih.	Longi We	itude 1t.	Vari E	ations atl.	Therm.	Winds, Weather, and Remarks.
1785.	v	,	o		٠	,	0 1	
Dec. 3, } Noon. }	ĺ	46	45	26			75	Variable. Freth breezes, and cloudy,
	25	13	3S	21			76	Ditto. Ditto, and hazy.
	25	26		40		25	72	S. S. E. Light winds, and cloudy.
	i .	16		02			75.	S. E. Moderate and pleafant weather.
	•	46	40	27				Ditto. Ditto, and cloudy.
		39	42	35	6	15	$7^{1\frac{1}{2}}$	(E. S. E. Fresh breezes, and cloudy. A swell from E. S. E.
9		33	44			1	71	Ditto. Fresh breezes, and clear.
10		56	4.5			1	72	Variable. Ditto weather.
1 1	33	16	44	36			70	Ditto. A ftrong gale.
1 2	3+	36	45	- 1	1 1	16	67	Variable. Moderate and clear. A head fea from the S. S. W.
13		09	46			1	75	N. W. Strong breezes, and clear.
14		36	47			1	70	W. N. W. Light winds, and cloudy.
15	3 <b>7</b> -	43	48	07			72	N. E. Ditto winds, and clear.
16	38 .	35	48	49	14	ρι	71	N. N. E. Moderate and hazy, A great number of whales round the fhip.
17	39 .	53	50	03			$7^{\frac{1}{2}}$	Variable. Fresh breezes, and thick weather.
1 S	to :	26	5 I	20			74	Ditto. Ditto, and a heavy fea from the S. E.
19		01	52	07			63	Moderate and clear. Saw fea birds.
20		30	53			1	66	W. N. W. Fresh breezes, and clear.
21,-	++ (	00	54	17			63	Variable. A heavy gale, and high fea.
2.2	15	28	53	36			57	S. W. to West. A strong gale, and cloudy. Some whales in fight.
23	46 ±	2.4	53	36	1 5	35	57 }	Variable. A heavy gale, and crofs fea.  Saw a feal.
2.4	+7	02	53	42			48½	S. W. to West. A strong gale, and hazy, with small rain.
25.	18	14	53	40			51	Variable. A fresh gale, and cloudy.

ld

to

le-

A 2

Route of the King George and Queen Charlotte from St. Jago to Falkland's Islands.

Time.	Latitu Soutl	de	Longit Well	ude	Variatio Eatt.	ns	Therm.	Winds, Weather, and Remarks.
28 29 39 31 1786. Jan.	49 48 49 50 50	35 37 18 31 04 34 40	54 55 55 56 57 58 58 59	55 26 42 52 55 50 10	19 3	44 44 44 44 44 44 44 44 44 44 44 44 44	49½ 47 47	W. S. W. A fresh breeze, with rain at times.  Variable. A fresh gale, and cloudy. Some whales in sight.  West to South. Thick squally weather.  Variable. Fresh breezes, and cloudy. A heavy head sea.  Ditto. Squally cloudy weather.  Variable. Heavy squalls, with hail.  Ditto. Fresh breezes, and thick hazy weather. Great numbers of seals and penguins round the ship.  At three A. M. saw the land S. E. b. S. to S. b. W. Fresh breezes, and hazy, wind variable.  Variable. Light winds, and cloudy, with rain.  Ditto. Fresh breezes, and cloudy.  At eleven o'clock this day came to anchor in Port Egmont.  N. B. The mean of the Thermometer, when among these islands, 54 degrees.
	ŧ		1		т	•		. 51 - 5

TABLE II.

	Tasi			. 1	V	. }	H	
Time.	Son	th.	Longi	itude ft.	V aria Ea	itions ift.	Therm.	Winds, Weather, and Remarks.
1786.	v	<del>,</del> -	0		0	<del></del>	o ,	
Jan. 23, \ Noon. \	5 I	35	60	54			54	South. Light winds, and fine weather.  New Island in fight, S. E. Distant three leagues.
24	5,2	03	62	49			53	(N. W. Fresh breezes and cloudy. No land in sight.
25	5 <b>2</b>	40	63	39	25	00	50	Ditto. Light breezes, and foggy.
26	53	39	64	29			5 I	W. S. W. Fresh breezes, and cloudy. Seals and penguins round the ship.
27	54	51	63	40			50	Variable. Strong gales, and fqually, with lightning to the S. W. Staten's Land, W. S. W. Diffant fix or eight miles.
28	55	28	63	19			47	(S. S. W. Strong gales, and fqually. A heavy fea.
29	56	00	62	39			43	Variable. Ditto, ditto.
	56	•	62	-			43	West. Fresh gales, and hazy. S. W. to N. W. Moderate and hazy.
31	57	52	62	20			44	A heavy fea.
Feb. 1	58	7	63	40			43	SW. N. W. to S. S. E. A fresh breeze, and hazy.
2	58	09	64	55	25	36	43	Variable. A fresh breeze, and cloudy.
3	59	24	66	13			45	Ditto. Fresh gales, and fqually, with rain.
4	60	14	67	30			43	N. N. W. to S. W. b. W. Strong gales,
	59		67				42	and a heavy fea from the westward. Variable. Fresh gales, and cloudy.
	60		69			10		W. b. N. Fresh breezes, and fine weather.
7	60	15	71	30			45	Variable. Ditto, with rain. A heavy fwell from the S. W.
8	59	44	71	50			45½	Ditto. Freth breezes, and fqually, with a rain.

S. y,

у,

n-

e-

TABLE II. Continued.

Time.	Latitude South.	Longitude West.	Variations Eaft.	Therm.	Winds, Weather, and Remarks.
Feb. 9	50 00	73 13	27 14	44	Variable. Fresh breezes. A heavy swell from S. W.
1.00000		73 44		40	South to W. S. W. Strong breezes, and fnow.
	56 32	75 09	1	42	S. W. Strong gales, with hail. S. S. W. to W. N. W. Fresh breezes,
12	56 37	75 37		43	and cloudy. N.W. Freth breezes, and squally, with
•	56 46			41 44 <sup>1</sup> / <sub>2</sub>	rain.
	55 44 56 19			46	W. N. W. Ditto, ditto, faw fome
16	56 11 55 56	82 19		45 45	W. b. S. Light winds, and cloudy. W. to S. W. b. S. Ditto, ditto.
1	55 31 55 28			44 <sup>1</sup> / <sub>2</sub> 46	West. Fresh breezes, and cloudy, with
20	55 20 55 40	81 54		46 45	Variable. Strong gales, and fqually. West. Ditto, ditto.
22 23	54 °5 53 15			44½ 45 46	Ditto. Fresh breezes, and clear. Ditto. Ditto, ditto. W. N. W. Fresh gales, and hazy.
2.5	53 17 53 17 52 49	83 34 84 50		47 47	N.W. Strong gales, and hazy. West. Heavy gales, and fqually.
27 28	52 12 852 12	8+ 34		$47^{\frac{1}{2}}$ $48$ $47$	N. W. Strong gales, and cloudy. Ditto. Fresh breezes, and clear. N. N. W. Squally, and cloudy.
	30 10 348 3		17 02		W. N. W. Ditto, with hall. Weft. Squally, with rain.
1	+6 5:	S2 43	!	5°	W.N.W. Fresh gales, and hazy, with rain. West. Fresh and clear.

TABLE II. Continued.

Time.	Latit Sou	ude th.	Longi Wei	tude R.	Vari E	ations	Therm.	Winds, Weather, and Remarks.
1786. March 6 )	o	,	0	,	0	•	· ·	
Noon.	45	09	18	-			52	W. S. W. Light breezes, and hazy.
	44	13	8 t <sub>.</sub>	40			53	Ditto. Ditto, ditto.
S	44	44	81	43			$55\frac{1}{2}$	W. N. W. Fresh breezes, and cloudy. A swell from the N. W.
	14	17	82	56			56	W. S. W. Hard fqualls.
	43	24			1	1	53	W. N. W. Fresh breezes, and cloudy. W. S. W. Moderate and cloudy, with
	43		83				57	lightning.
	42 43	26 07		1 5 5 1			$\frac{56\frac{1}{2}}{58}$	Variable. Hazy, with rain. N. N. W. Ditto, ditto.
14.	12	46	84	43	13	50	57	Variable. Foggy, with ra'n.
	42	01	85		1		58	Ditto. A fresh gale, and hazy.
16	40	35	86	07			$51\frac{1}{2}$	S. S. W. Ditto, ditto. A fwell from
17	39	36	87	15			57	West. Fresh breezes, and cloudy.
18	37	58	88	30			00	Variable. Ditto, ditto. A heavy fwell from the S. W.
19	36	51	88	44			$59^{\frac{1}{2}}$	S. S. W. to S. S. E. Light breezes, and
20	36	34	89	00			61	S. S. W. Ditto, ditto, and fine wea-
	36		89				62	W. S. W. Light winds, and cloudy.
	35 34	10	89 95			17	$62\frac{1}{2}$	W. b. S. Moderate, ditto, ditto. S. b. W. Ditto, ditto.
	33	25	91	-	9	1 / (	$6\overline{5}$	S. S. W. to S. S. E. Moderate and cloudy, with rain.
25	32	27	92	40			67	East. Light winds, and cloudy. Saw a fail to the N. W. but did not speak her.
	31	48						E. S. E. Moderate and clear.
	30 29	21	/	35 35			73 72	S. E. to Eaft. A fine breeze, and clear. Eaft. Freth breezes, and cloudy.

th

ne,

tlı

Time.	Latitude South.	Longitude Weil,	Variations Eatl.	Theim.	Winds, Weather, and Remarks.
1740.	0	,	3 ,	٥ ,	
Mar. 29 \\ Noon.	28 02	98 33	6 30	$7^{1\frac{1}{2}}$	E. N. E. Fresh breezes, and clear.
39 31 April 1	25 08 23 28	100 02 100 51 102 08 103 34	5 00	72 71 $\frac{1}{2}$ 73 73	East. Fresh breezes, and cloudy. Ditto. Pleasant weather. E. b. S. Fresh breezes, and cloudy. E. N. E. Ditto, ditto, rain.
34	19 19 18 07 17 32	104 48 105 00 106 31 107 00	3 44	72½ 74 73 73	Ditto. Pleafant weather. N. E. Ditto, ditto. E. b. N. Fresh breezes, and clear. N. N. E. Ditto, and cloudy. Ditto. Light winds, and clear. N. E. Ditto. Saw dolphins and birds. Ditto. Light winds, and cloudy. A
1 1 1 1 1 1 1 1 1	15 03 13 53 12 12 12 12 13 53 10 23 14 8 44 7 03 8 1 2 2	108 43 109 30 110 00 111 11 112 00 1112 5- 113 40 7 114 4; 7 116 10 5 116 00	4 4 27	75 74 76 77 78½ 79 79½ 80 81 79½	N. E. Light winds, and clear. Variable. Ditto. Saw birds and sharks. E. S. E. Fresh breezes, and clear. E. b. N. Ditto, ditto. S. E. Fresh breezes, and cloudy. Variable. Ditto, and clear. E. N. E. Fresh breezes. Saw fish and birds. East. Ditto. Saw several turtle. S. E. Squally, with rain.
2 2	1 2 3.	0 116 2. 5 116 3. 7 116 4 4 117 2	0 5 00	$ \begin{array}{ c c c c c } \hline 78 \\ 79 \\ 81\frac{1}{2} \\ 78 \\ \end{array} $	(Ditto Ditto and cloudy, Great duan-

TABLE II. Continued.

			1.		ī		1 -1	1
Time.	No	itude orth.	Long	itude :ít.	Vari E:	ations aft.	Therm.	Winds, Weather, and Remarks.
1786.	ç	•	o	·	Q	,	0 '	
April 24 \\ Noon.	5	33	117	50			781	Variable. Fresh breezes, and hazy.
- 1	6	1	118					
25 26	6		117				$\frac{79}{78\frac{1}{2}}$	S.W. to West. Light wind, and rain.
	_	_					• -	West to N. W. Ditto, and cloudy. W. S. W. Light winds, with lightning
27	7	00	117	30			80	and rain.
28	7	20	118	19	5	15	$81\frac{1}{2}$	Variable. Ditto, with lightning.
29	7	43	119	09			$80\frac{1}{2}$	N. E. Moderate breezes, and cloudy.
30	8	20	120	20			81	N. N. E. Squally, with rain. Saw
	8			- 1		- 1	(	dolphins and birds round the ship.
May 1	0	53	121	40			(	N. E. A fine breeze, and clear.
2	9	44	I 22	42			80 }	N. N. E. Ditto weather. Saw feveral turtle.
3	0	45	1 24	08		- 1	79	N. E. b. N. Fresh breezes, and cloudy
4			125				77	Ditto. Ditto weather.
5 1			126				775	N. E. b. N. Moderate, and clear.
6	4	25	127	47			81	Ditto. Squally, with rain.
7 1		50	128	45			72 }	N. E. Ditto, and cloudy. Saw fome turtle.
$8_i^i$ 1		04	129	57	5	50	7:1	Ditto. Fresh breezes, and squally.
9 1			130				72	N. E. b. E. Fresh weather.
101			131				70.	N. E. b. N. A fresh gale, and rain.
111			33		,		$7^{\frac{1}{2}}$	N. E. Fresh breezes and cloudy.
1 2 2	:0	031	134	37	6	17		Ditto. Ditto, and clear. East. A fine breeze and cloudy. As
		-						yet we faw nothing of Los, Majos,
1 3 2	.0	00	36	17		1	71 }	or any other of the islands as laid
			J -	1			′ ]	down in this latitude and longitude by
							Į	the Spaniards.
142	0.		38				71	East. Fresh breezes, and cloudy.
152		1	40	- 1				Ditto. Squally, with rain.
161	9	591	42	10			72	E. b. N. Ditto, ditto.

ıs.

nd

w

ın-

Route of the King George and Queen Charlotte from Falkland's Islands to the Sandwich Islands.

Time.	Latitu Sout	de h.	Longit Wes	ude V	Variations East.	Therm.	Winds, Weather, and Remarks.
10 20 2 2 2 2 2	3 1 9 4 1 9 5 1 8	57 57 05 44 18	144 145 146 148 149 151 153	52 44 02 30 40 15		73 74 \frac{1}{2} 75 \frac{1}{2} 74 75 74 75 76 \frac{1}{2} 74 75 77	E. N. E. A fine breeze, and clear.  E. b. N. Moderate, and cloudy. Ditto. Light breezes, and clear. East. Moderate, and ditto. E. N. E. Light breezes, with rain. Ditto. Moderate, and cloudy. E. N. E. Fresh breezes, with rain. E. b. N. Ditto, and hazy. At noon the N. E. point of Owhyhee, bear N. ½ W. three, or four leagues. E. N. E. Moderate, and cloudy. South point of Owhyhee E. b. S. nine miles. Variable, and light. Close in shore. W. S. W. Light breezes, and cloudy. At one P. M. came to anchor in Karakakooa Bay, Owhyhee.

TABLE III.

Route of the King George and Queen Charlotte whilst at the Sandwich Islands.

Time.	Lati No		Longi We		Varia Ea		Therm.	Winds, Weather, and Remarks.
June 1 5 6	21	14 16 15 33	156	45	8	00	80	Variable. Light breezes, and cloudy. Karakakooa Bay N. E. b. E. From S. W. to N. E. Light winds. The bluff head on Ranai N. b. W. distant three miles. Variable. Light breezes, and cloudy. The S. E. part of Woahoo W. S. W. E. N. E. Fresh breezes, and clear. At anchor in Woahoo. East. Ditto, ditto. South point of Woahoo East six leagues. Ditto. Fresh breezes, and cloudy. South end of Woahoo W. N. W. nine or ten leagues. E. N. E. Light winds, and cloudy. South point of Onechow E. b. N. ½ North. E. S. E. Fresh breezes, and clear. At anchor in Yam Bay, Onechow.

วท

y. .**2-**

# TABLE IV.

Route of the King George and Queen Charlotte from Sandwich
Islands to Cook's River.

Time.	Latitude North.	Longitude Weft.	Variations East.	Therm.	Winds, Weather, and Remarks.
1786.  June 14, \ Noon. \ \ 15 16 17 18 19 20 21 22 23 24 25 26 27 3 July	23 10 24 29 25 27 26 32 27 49 28 53 30 06 31 04 32 02 33 34 34 21 35 56 36 53 38 12 39 3 40 3 40 3 41 41 3 242 4	160 45 160 02 160 57 161 07 161 00 160 41 160 10 159 41 158 50 158 35 157 32 155 34 155 34 155 34 155 34 155 34 155 34	10 09	78 77 76 \frac{1}{2} 77 76 \frac{1}{2} 76 79 76 77 78 72 \frac{1}{2} 69 63 62 \frac{1}{2} 57 57 \frac{1}{2} 57	E. N. E. Light breezes, and cloudy. The high land on the South part of Onechow bore S. E.  E. N. E. Fresh breezes, and cloudy. Ditto. Moderate breezes, and clear. Ditto. Ditto, with rain. E. b. N. Moderate breezes, and cloudy. East. Ditto, ditto, with rain. E. b. N. Moderate breezes, and clear. Variable. Ditto, ditto weather. S. S. E. Moderate breezes, with rain. S. S. W. Fresh breezes, and squally. A heavy swell from the Westward. Variable. Squally, with rain. West. Strong gales and squally, with rain. W. N. W. Ditto, ditto. A heavy swell from W. N. W. West. Fresh breezes, and hazy. N. W. Ditto, ditto. A heavy N. W. fwell. Ditto. Fresh breezes, and ditto. W. N. W. A fresh gale, and thick weather. Ditto. Ditto. S. W. Fresh breezes, and foggy. Saw a seal, and a log of wood. South to W. b. S. A fresh gale, with
	445 0	1 152 0. 2150 19 7 149 2 9 148 0	2	50 49 47!	

TABLE IV. Continued.

Route of the King George and Queen Charlotte from Sandwich
Islands to Cook's River.

Time.	Latitude North.	Longit Wei	tude   lt.	Variations East.	Therm.	Winds, Weather, and Remarks.
9 10 11	47 31 49 38 51 24 53 11 54 21 54 55 55 52 57 04 58 34 58 45	148	53 55 35 35 35 36 34 00 22	9 30	46 46 47 45 47 48 47 48	N. W. to S. b. W. Light winds, and hazy. Variable. Fresh gales, and hazy. Ditto. Ditto, and foggy. S. W. to S. E. Fresh breezes, and hazy Passed a log of wood. S. S. W. A fresh gale, and foggy Passed several pieces of wood, and some rock-weed. W. N. W. Strong breezes. Saw several flocks of birds. N. W. to West. Ditto. Passed a log of wood. W. S. W. A light breeze, and thick fog. S. W. Moderate, and foggy. Ditto. Fresh breezes, and foggy. As seven o'clock saw the land, bearing N. W. b. W. seven or eight leagues distant. Variable. Fresh breezes, and foggy. Ditto. Fresh breezes, with rain. The barren islands N. W. Variable. Fresh breezes, with rain. At anchor off Coal Harbour in Cook's River.  N. B. Mean of the Thermometer in Cook's River 58½ deg.

y. ır.

ı. y.

th

vy

V.

ck

aw ith

# TABLE V.

Time.	Latit Nor	ude th.	Longit Wei	ude ł.	Varia Ea	tions it.	Therm.	Winds, Weather, and Remarks.
1786. Aug. 13 } Noon.	58	59	S	•	q	,	57	Variable. Light airs. The Sugar Load on one of the barren islands bearing S. W. distant three leagues. Cape Elizabeth W. 3/4 N. seven or eight miles.
14	<b>59</b>	06	150	11			54	(W.S.W. to W.b. N. Moderate breezes and thick weather.
15	59	23	149	59	24	30	<b>5</b> 8	Variable. Thick, hazy weather. N. W. b. N. to W. S. W. Light winds
16	59	27	149	19			57½	and hazy. Sounded in 52 fathoms Small stones and shells.
17	<i>5</i> 9	48	148	30			54	Variable. Light winds. Saw the land N. b. E. ½ E. distant three or four miles.
18	59	42	148	24			53 <sup>1</sup> / <sub>2</sub>	S. S. W. Light winds, and hazy. A anchor off the S. W. end of Montagu Isle in 43 fathoms, Variable. Light winds. At half par
19	59	1 2					59	fix weighed and made fail, the lan N. E. b. N. distant seven or eigh miles.
20	59	00					57½	East to N. E. Squally, with rain.
21	59	10	148	24			55	N. E. Fresh breezes, and thick rain weather.
22	59	15	148	00			531/2	Ditto. Ditto, fqually, and a heavy feat Ditto. Strong gales and cloudy, with
2.3	58	57	148	00			53	rain.
i .	1		148		1		52	East. Moderate. Saw Montague Islan N. W. ½ W. five or fix leagues.
20	559 558 759	26	147	35	1	10	53 54 <sup>1</sup> / <sub>2</sub> 57 <sup>1</sup> / <sub>2</sub>	E. N. E. Light winds, and cloudy.

TABLE V. Continued.

Route of the King George and Queen Charlotte from Cook's River along the Coast, and from thence to the Sandwich Islands.

f g it

s, s. id ur

ift id ht

ıy

th

 $\mathbf{n}\mathbf{d}$ 

Time.	Lati So	itude uth.	Long We	itude :(t•	Variations East.	Therm.	Winds, Weather, and Remarks.
1786.	Q	•	Q	<del>,</del>	9 ,	0,	
Aug.28, ) Noon. }	59	09	145	17		58 -	N. E. Fresh breezes, and squally. Saw the land bearing W. ½ N. distant 11 or 12 miles.
29			145			55	(E. N. E. Fresh breezes, and hazy. A heavy head sea.
30			144			54	Variable. Fresh breezes, with rain.
31	58		143			$53\frac{1}{2}$	Ditto. Light winds, and cloudy.
Sept. 1	58	54	142	10		54	S. E. Freth breezes, and cloudy.
2	58	49	140	44		53	Variable. Fresh breezes and squally, with rain.
3	58	23	139	08		$53\frac{1}{2}$	North to S. W. b. S. Ditto, ditto. A heavy fwell from the Eaftward.
4	58	32	139	03		$53\frac{1}{2}$	Variable. Moderate, and cloudy.
5	58	15	138	44		54	Ditto. ditto, with rain.
6	58		138			$53\frac{1}{2}$	E. b. S. Light winds, and rain.
7	58		137		24 00	53	Variable. Fresh gales, and squally.
8	57	35	1 37	12		53	Ditto. Ditto, ditto.
9	57	53	138	00		54	S. b. W. Fresh breezes, and hazy. Saw the land, bearing N. N. E.
1.0			137			54	Variable. Strong gales, and fqually.
1 1	56	46	137	07		$52\frac{1}{2}$	Ditto. Heavy gales, and thick weather.
1.2	56	50	1 36	39		$53\frac{1}{2}$	E. N. E. A fresh gale. Saw the land N. E. b. E.
13	56	50	136	41		52	South. Strong gales, and rain.
1.4	5 <b>7</b>	06	136	09		$52\frac{1}{2}$	Ditto. Fresh breezes, and cloudy. Cape Edgecombe N. 60 deg. E. distant 11 or 12 miles.
15	57	13	136	23		58	Variable. A heavy gale, and hazy.
16	56	50	136	10		51	Ditto. Fresh breezes, and hazy.
17	55	15	136	14		501	W. S. W. Ditto, ditto, and cloudy.
18	53	46	133	53		51 {	N. W. Freth breezes, and clear. Saw the land.

Time.	Latitude North.	Longitt West	ude •	Variat Eas		Therm.	Winds, Weather, and Remarks.
1786.	9 ,	9	'	0		0 , 1	
Sept.19, \\ Noon. \		6 133			18	(	N. W. Fresh breezes, and hazy.
20	51	6 131	25			59	Ditto. Fresh breezes and cloudy. N.W. Light winds, and clear. Saw
21	50 4	5 129	50			$57^{\frac{1}{2}}$	two Islands, bearing N. 53 deg. E.
2.2	50 0	3 128	30			56	N. N. W. Moderate breezes, and cloudy. The land in fight.
23	49 5	1 127	52			56	(N. W. Fresh breezes, and hazy. Woody Point N. 69 deg. W. Variable. Squally, with rain. King
24	49 2	.8				57	George's Sound bearing N. E. three or four leagues.
2.5	49 3	4				53	Variable. Light airs, and cloudy.  North point of the Sound North, 63 deg. East, distant nine or ten miles.
20	5 49 2	19				611/2	from N. W. to East.
2.	749	20				53	Variable. Squally, with heavy showers of hail and rain. Extremes of the land from W. N. W. to E. b. S. A heavy swell from S. S. W.
2	S					57	Variable. Squally, with rain and hail.  The point of the Sound North, 65 East, distant seven or eight miles.
20	2149	15 127	3.	5 20	cc	62	W. N. W. Fresh breezes, and fine weather. The entrance of the Sound N. 40 deg. E. 11 leagues.
3	17 .	53128	30	0		531/2	South. Light airs. A heavy swell from N. W.
oa.	177	53129	4	4		571/2	S. W. Fresh breezes, and hazy. A heavy head sea.

TABLE V. Continued.

Route of the King George and Queen Charlotte from Cook's River along the Coast, and from thence to the Sandwich Islands.

	0		,				ience to the Sandwich Mands.
Time.	Latitude North.	Longii Wei	tude it.	Varia Eat		Therm.	Winds, Weather, and Remarks.
1786.	0 '	0	'	0	,	0 '	
Oct. 2, } Noon. }	46 50	130	10			56 <u>1</u>	S. S. W. Moderate breezes, and clear.
3	45 41	1 30	02			59	S. W. Fresh breezes, and cloudy.
4	44 5C	130	46			61	N. W. Moderate breezes, with rain
1		131	1	19	27		North to S.S.W. Light winds, and cloudy. A heavy fwell from the Westward.
0		130			- {	57	South. Fresh breezes, with rain.
7	43 08		59			$56\frac{1}{2}$	Variable. Strong breezes, and foggy.
,	-	131	- 1			56	S.W.b.S. Squally, with lightning & rain.
1		131	06			59	S. S. W. Ditto, with rain. A heavy fwell from the Westward.
10		131	14			$59\frac{1}{2}$	Ditto. Fresh gales, and squally.
1 [		, ,,	22			$60\frac{1}{2}$	Variable. Fresh breezes, and cloudy.
1 2	38 43	131	00			64	S. S. W. A fresh gale, with rain.
1 3	37 02	134	47			63	W. N. W. Ditto, ditto. A fwell from W. S. W.
1.4	36 32	133	52			$62\frac{1}{2}$	W. N. W. Fresh breezes. Several tharks round the ship.
15	35 57	133	20			67	S. S. E. Light winds.
16						$67\frac{1}{2}$	South. Moderate breezes, and cloudy.
1 -	3 <i>5</i> 54	135				69	Variable. Light winds, and rain.
18	34 49	136				68	North. Moderate and hazy, with rain.
19		1.36			1	67	variable. Freth breezes, and clear.
20		138			1	68	S. b. E. Ditto, ditto, and cloudy.
21 22		141	00			71	South. Fresh breezes, and squally. Ditto. Ditto, ditto.
23		142	,			$7^{2}$ $7^{1\frac{1}{2}}$	S.S.E. Fresh breezes and cloudy, with rain.
24		143				$7^{1}\frac{1}{2}$	S. E. Moderate and hazy.
2.5		143				71	S. S. E. A fine breeze, and cloudy, with rain.
26	32 39	143	50			71	Ditto. Ditto, ditto.

ıd

y. 53

nd

rs he A

65

m]

Λ

Time. Latitude Longitude Variations Eatt. Wett. Wett. Wett. Washington Winds, Weather, and Remark	. 1
North. West. East.	rks.
1786.   Oct. 27,	ady. ning. th rain. pleafant udy. in. fqually. ghtning, lly, with A fwell ine wea- Caught a ear. At land W.

er

a-

in.

ant

lly.

ng, rith

vell

rea-

it a

At W.

re.

	,				
Time.	Latitude North.	Longitude West.	Variations Eaft.	Therin.	Winds, Weather, and Remarks.
1786. Nov.17.)	North.  20 14  20 08  20 52  21 10  21 12  21 30  21 33  21 28	West.		91 80 84 75 74 78 79 78 1 79	Variable. Light airs. Off shore three miles.  S. E. to S. W. Light airs. Mowee bore North.  Variable. Strong gales, and cloudy. The S.W. end of Owhyhee, S. b. W. Lightning, thunder, and rain.  From W. S. W. to N. W. Fresh breezes, and squally. Lightning all round.  W. S. W. Strong breezes, and squally. The extremes of Mowee from S. 15 deg. E. to S. 60 deg. W.  Variable. Squally rainy weather. West End of Mowee S. 65 deg. W.  E. N. E. Light winds, and cloudy. South end of Morotoi S. 8 deg. E. 5 or 6 leagues.  S. S. W. Fresh breezes, and cloudy. The East end of Mowee S. 25 deg. E. Variable. Light winds, and clear. East end of Mowee S. E. 5 leagues.  S. S. W. Moderate and hazy. The East end of Mowee S. 20 deg. E. 8 or 10 leagues.
27	21 32			$78\frac{1}{2}$	S. W. Squally, with lightning and rain. The S. E. end of Morotoi S. 24 deg. W. Variable. Moderate breezes, and fine
28	21 21			77 {	weather. The bluff head on Morotoi S. W. by. W. 13 or 14 miles.

Time.	Latitude North.	Longitude West.	Varation Eaft.	Therm.	Winds, Weather, and Remarks.
1786. Nov. 29 } Noon. }	21 26			79 < 79½<	East. Light winds, and cloudy. The East end of Wahoo W. S. W. 9 or 10 leagues.  Variable. The West end of Morotoi S. 45 deg. E. At five this afternoon came to anchor at Wahoo.  N.B. From this to the 15th of March, 1787, the mean of the Thermometer, 75 deg.

TABLE VI.

er

he or

toi :r-

ch, ieRoute of the King George and Queen Charlotte from Sandwich Islands to Prince William's Sound.

	1		1		1		
Time.	Latitu Nort	ude h.	Longi We	tude st.	Variations East.	Therm	Winds, Weather, and Remarks.
1787.	·	,	v	·	0 '	0 1	1
Mar. 15 } Noon. }	21	29	159	00		80½	E. S. E. Moderate breezes, and plea- fant weather. Extremes of Atom from N. to N. 35 deg. W.
16	22	40	158	26		77	S.S.E. Fresh breezes, and fine weather.
17	24	25	158	I 1		$77^{\frac{1}{2}}$	South to W. N. W. Fresh gales and cloudy, with rain.
18			158	- 1		75	Variable. Heavy gales and squally, with rain.
19			158			70	S. S. W. Fresh breezes, and squally.
20 21			158			69	S. W. Moderate and cloudy, with rain.
22	20 20	59	158 158	53		$\frac{71\frac{1}{2}}{68\frac{1}{2}}$	N. N. E. Light winds, and cloudy. N. b. W. Ditto, ditto.
23		26	. 30 1 59	38		$\frac{60^{\frac{1}{2}}}{67}$	N.E. Light winds, and pleafant weather.
24	-	ļ	159	1		$6i\frac{1}{2}$	E. N. E. Strong gales and fqually, with fogs.
25	3.3	17	160	17	]	65	South. Ditto, ditto.
26	-	٠,	159			63	S. b. W. Fresh breezes, and thick hazy weather.
27	36		159		ļ	59	S. S. W. Ditto, ditto.
28			158		ł	64	Ditto. Fresh breezes, and fine weather.
29.			156			$65\frac{1}{2}$	S. S. W. Ditto, ditto, ditto.
30	39	32	54	52		52	Variable. Strong gales, and fqually.
31	39	231	54	25		45	N. W. Ditto, ditto. Saw a feal, and fome birds.
April 1	10	12	53	58		481	S. S. E. Strong gales, and cloudy.
2 4			52			54	South. Fresh gales and squally, with rain.
3 4		1	51	1		2721	
4 4	16 0	05 1	51	10		$55^{\frac{1}{2}}$	S. S. W. Fresh breezes, and cloudy.
5 4		50 1	50	20 1	8 10	$43^{\frac{1}{2}}$	Variable. Freth gales and fquality, with hail.
6,4	7 3	23,1	49	57		48	Variable. A heavy gale, and thick weather.

Route of the King George and Queen Charlotte from Sandwich Islands to Prince William's Sound.

Time.	Latitude North.	Longitude West.	Variations East.	Therm.	Winds, Weather, and Remarks.
11 12 1, 14 11 11 11 12 2 2 2 2	48 35 50 02 51 23 52 46 554 02 558 09 558 09 559 03 559 03 559 03 559 03 559 04	148 39 147 23 147 26 147 16 147 16 146 36 146 28 146 28 146 28 146 30 146 13 148 01 3148 4 1149 0	34 35 19 34 66 26 5	$ \begin{array}{c} 42\frac{1}{2} \\ 41\frac{1}{2} \\ 40\frac{1}{2} \\ 37 \\ 42 \\ 35\frac{1}{2} \\ 33 \end{array} $	Variable. Fresh breezes, and fine weather. Variable. Fresh breezes, with snow. West. Fresh breezes, and sine weather. W. S. W. Ditto, ditto, and cloudy. N. N. W. Strong gales and squally with snow.  N. b. W. Fresh breezes, and squally. Variable. Fresh gales, and snow. From South to West. A heavy gale with snow.  Variable. Fresh breezes, with snow. East. Strong gales, with snow.  E. N. E., Squally, with snow. Variable. Ditto, ditto.

### TABLE VII.

Route of the Queen Charlotte (after parting Company) from Prince William's Sound to Port Mulgrave.

il.

th

ıack

er.

er.

ly.

ıle,

٠.

Saw N. m's

[ay.

154

Time.	Latitude North.	Longitude West.	Variations East.	Therm.	Winds, Weather, and Remarks.
17 18 19 20	59 28 58 52 59 09 59 34 59 09 59 21	145 20 145 54 144 08 143 38		43 \\ 43 \\ 47 \\ 41 \\ 42 \\ 43 \\ 44 \\ 45 \\ 45 \\ 46 \\ 47 \\ 48 \\	First part variable, latter S. W. Ligh winds, and clear. Cape Hinchinbrool N. 65 deg. W. Great numbers o whales in fight.  S. S. W. Light winds. Kaye's Island N. b. E. 50 fathoms water.  Variable. Moderate, and cloudy. Se veral whales in fight.  East to S. E. Ditto, and hazy.  E. N. E. Light winds, and hazy.  Ditto. Fresh breezes and cloudy, with rain.  Variable. Fresh breezes, and hazy weather.  W. S. W. Light winds. Land from N. N. W. to E. b. N. ½ N.  East. Light and variable. Warping the ship into the harbour.  East. At anchor in Port Mulgrave.  N. B. From this to the 4th of June the mean of the Thermometer 46 degrees.

TABLE VIII.

Route of the Queen Charlotte from Port Mulgrave to Norfolk Sound.

Time.	Latitude North.	Longitu West.	de Variatio East.	Therm.	Winds, Weather, and Remarks.
1787. June 4, ] Noon.		7 2	, 0	46	S. E. Moderate and cloudy. The North point of Port Mulgrave North, 85 deg. West. Off shore five or fix miles.
	5			43	Variable. Light winds. Land from E. N. E. to W. b. N. Off shore four or five leagues. Numbers of whales round the ship.  E. N. E. Light winds, and cloudy.
	6 59	3 140	40	47	Land from North to W. N. W. Seaft to E. N. E. Fresh breezes, and
	7 58	05 141	06	44	hazy, with rain.
	8 57 9 57	59 141 09 142 49 140	12	42 45 44	East to S. E. Light airs, and hazy. East. Moderate and hazy, with rain. Variable. Fresh breezes, and hazy. N. W. to West. Ditto, and cloudy
1	1 57	13136	26 27	59 45	At two o'clock this afternoon fav Cape Edgecombe. (W. N. W. Moderate and hazy. A
3	2 57	03 1 35	36	49	anchor in Norfolk Sound.
					N. B. Mean of the Thermometer whilst in this Sound, 48 deg.
	·	·			

'Γ A B L E IX.

Route of the Queen Charlotte from Norfolk Sound along the Coast, and thence to the Sandwich Islands.

he h, fix

om ore of

ly. ind

١.

dy. aw

Αt

ter,

Time.	Latitude North.		Longitude West.		Variations Eaft.		Therm.	Winds, Weather, and Remarks.
1787.	·	,	¥	<del>,</del>	•	<del>,</del>	0 /	(N. W. FroColomorus and alauda and
June 23, ) Noon.	56	48	1 35	35			50 •	N. W. Fresh breezes, and cloudy weather; Cape Edgecombe N. 15 deg. West; the nearest shore three or four miles off. At six o'clock this afternoon came to anchor in Port Banks.
	1	35	1 3 5	00			49	W. N. W. Fresh breezes, and cloudy. At anchor.
25							50	S. S. W. Ditto weather. At anchor.
26	56	30					50½	Variable. Light winds, and foggy at times. The entrance of Port Banks N. E. distant five or fix leagues.
27	55	52	1 35	12			49	W. N. W. Fresh breezes, and cloudy. Hazy Islands N. 4 E.
28							47	Variable. Squally, and foggy. Off thore four or five miles.
29	55	18	134	30			$47\frac{3}{4}$	Ditto. Fresh breezes, and thick hazy weather.
30	55	12	134	23			50	South to S. W. Light winds. 'The ap- pearance of an inlet N. 58 deg. E. W. to W. S. W. Fresh breezes, and
July 1	54	22	134	00	24	27	50 <	clear weather. A deep bay East, and land to the Eastward in the same at 15 or 20 leagues distance.
2	54	14	133	1 2			51	Variable. Freth breezes. A number of canoes alongfide.
3	54	19					$\pm 9^{\frac{1}{2}}$	Variable. Light winds. Close in shore.
	54	14	133	23			52	Ditto. Ditto. Ditto, trading with the Indians.
5	53	<b>4</b> 8			2.4	28	50½	N. W. to W. S. W. Light winds, and rain. Distance off shore three or four miles.
					<u> </u>		i	

Route of the Queen Charlotte from Norfolk Sound along the Coast, and thence to the Sandwich Islands.

Time.	Latitude North.	Longitude Weit.	Variations East.	Therm.	Winds, Weather, and Remarks.
1 1 1 1 1 1 1 1 1 1 1 1 1 1 1 1 1 1 1	353 28 353 0 353 0 352 5 352 1 451 4 551 4 551 4 652 6 752 1 1951 2052 2151	1 3 3 3 3 3 3 3 3 3 3 3 3 3 3 3 3 3 3 3	S 0 6 6 2	51½ 52½ 53 50½ 52½ 53 50½ 51½ 53 54 51½ 56	N. W. b. W. Ditto, and ditto.  Ditto. Fresh breezes, and foggy. Off thore two miles.  N. W. Ditto weather. Off shore three or four miles.  N. W. Fresh gales, and foggy. Of shore three or four leagues.  N. W. Fresh gales, and squally, Of thore three leagues.  Ditto. Ditto. A heavy sea.  N. W. Fresh breezes, and hazy. Se veral canoes alongside.  N. W. Moderate, and hazy. Off shore

TABLE IX. Continued.

Route of the Queen Charlotte from Norfolk Sound along the Coast, and thence to the Sandwich Islands.

				,	
Time.	Latitude North.	Longitude West.	Variations East.	Therm.	Winds, Weather, and Remarks.
July 24, Noon. \$	51 47	129 50	, u	52½ 53	N. W. Moderate, and clear. Several canoes alongfide. W. N. W. Light breezes, and cloudy.
26					Off thore four or five miles. W. N. W. Light breezes, and hazy. Off thore three or four miles. Variable. Light winds. Saw land to
27	52 18			58½.	the East. Several canoes alongside. Off shore eight or ten miles. (Variable. Light winds. In general we
<b>2</b> 8				57 <sup>1</sup> / <sub>2</sub> 4	find the current fetting to the South, with pieces of wood, grafs, and weeds floating paft.  Variable. Moderate, and clear. Saw land at four o'clock this afternoon,
29	53 00			51½<	bearing N. N. W. at 19 or 20 leagues distance, which is the same land seen from the North end of these islands. So indings this day from 14 to 25 fathoms, sand and simall black stones. Several canoes alongside.  S. W. Light winds, and hazy. Great quantities of drift-wood and weeds
30	52 30			57 <	floating past the ship. Off shore three or four leagues. Several canoes round the ship.
31	52 36			54	Variable. Light winds. Off shore 12 or 13 miles. N. to N. W. Light winds, and hazy.
Aug. 1	52 10	129 42		53½°	Off thore two or three leagues. Cape St. James S. ½ W.

ee

ıc

re

re le. gy.

Эff

ree

Off

Off

Se-

ore

Route of the Queen Charlotte from Norfolk Sound along the Coast, and thence to the Sandwich Islands.

Time.	Latitude North.	Longitude West.	Variations Eatt.	Therm.	Winds, Weather, and Remarks.
1787. Aug. 2, \ Noon. \			0 ,	57 <	Variable, with light winds and foggy weather. A heavy fwell from the Southward. Cape St. James S. S. W. three or four leagues.  Variable. Light winds, and hazy. At
	351 50			55	James W. b. S. four or five miles dift. South to S. W. Moderate, and cloudy.
1	5	9129 10		$\begin{array}{c c} 55\frac{1}{2} \\ 56\frac{1}{2} \end{array}$	Saw land bearing S. 40 deg. E. W. S. W. Fresh breezes, with fog. A heavy swell from the Westward.
Į.	6 +9 4 7 49 3	8 128 00 9	5	56 <del>1</del> 57	Variable. Light airs. Woody Point North fix leagues.
	8 49 3	3.5		6512	Ditto. Ditto. King George's Sound N. 77 deg. E. distant 14 or 15 miles. Spoke the ship Prince of Wales, Capt. Colinett; and the floop Princes Royal, Capt. Duncan, from London, belonging to our owners, all well.
	949	30 128 1	0	60	to be met with; fo at half past nine A. M. we parted with them, they steering for Queen Charlotte's Islands,
		50 129 2		57 56	and we home by way of China. N. W. Fresh breezes, and cloudy. W. N. W. Ditto, and pleasant weather.

TABLE IX. Continued.

Route of the Queen Charlotte from Norfolk Sound along the Coast, and thence to the Sandwich Islands.

Time.	Latitude North.	Longitude West,	Variations East.	Therm.	Winds, Weather, and Remarks.
14 15 16 17 18 19 20 21 22 23 24 25 26 27 28	43 33 43 02 42 30 41 40 40 08 38 53 37 35 36 07 34 28 33 99 31 39 32 35 27 37 26 12 24 57 24 04 23 21 22 26 21 44	131 59 131 59 131 59 132 06 132 16 133 10 135 26 136 50 136 50 137 20 138 28 139 27 140 08 141 08 141 55 143 06 144 06 145 09 146 13 147 36	9 18 8 37 6 06	59 64 62½ 65 64½ 65 66 69 67½ 69 67½ 68 67½ 68	N. W. Fresh breezes, and fine weather. A swell from the Westward. Variable. Moderate, and fine weather. Ditto. Ditto, and cloudy. A heavy swell from the West. West. Moderate, and cloudy. Variable. Light winds, and hazy. N. E. to North. Fresh breezes, and cloudy. N. W. to North. Ditto, and fine weather. N. N. E. Moderate, and cloudy. Ditto. Ditto, and ditto. N. E. Fresh breezes, and cloudy. N. E. Ditto, and ditto. Ditto. Fresh breezes, with rain. E. N. E. Ditto, ditto, and cloudy. N. E. Tresh breezes, and cloudy. N. E. to E. N. E. Ditto, and ditto. E. N. E. to East. Moderate breezes, and cloudy. N. E. to East. Moderate, with rain. N. E. Moderate breezes, and fine weather. Ditto. Fresh breezes, and pleasant weather.
2	20 01	150 03		74½	N. N. E. Squally, with rain at times.

d

y. p, id ck re

ne ey ls,

:1-

Route of the Queen Charlotte from Norfolk Sound along the Coast, and thence to the Sandwich Islands.

Time.	Latitude North.	Longitude West.	Variations Eatt.	Therm.	Winds, Weather, and Remarks.
1787. Sept. 3, ? Noon. \$	19 56	152 69 153 43 154 41		132	N. E. Moderate breezes, and cloudy.

### TABLE X.

Route of the Queen Charlotte while amongst the Sandwich Islands, and from thence to China.

Time.	Latitude North.	Longitude West.	Variations East.	Therm.	Winds, Weather, and Remarks.
	20 17	3	0 '	81 · 82 80	Variable. Squally, with rain at times. At two P. M. feveral canoes with hogs and bread-fruit alongfide. Off fhore feven or eight miles. East. Moderate, and cloudy. Standing off and on trading with the natives. East point of Owhyhee S. 50 deg. E. Ditto. Fresh breezes, and clear. Standing off and on. South point of Owhyhee South two or three miles.

TABLE X. Continued.

Route of the Queen Charlotte while amongst the Sandwich Islands, and from thence to China.

Time.	Lati No	tude rth.	Longi Wei	tude ł.	Variatio East.	ons	Therm.	Winds, Weather, and Remarks.
1787.	U	,	o	,	Q	7	0 '	1
Sept. 9, } Noon. }	20	30					8 t .	E. N. E. First part, fresh breezes; latter, light winds. West end of Ranai N. 10 deg. W. 14 or 15 miles.
10	21	16					8112	N. E. Moderate breezes, and cloudy. At 11 A. M. anchored in the Bay, South fide of Woahoo, in eight fathoms water.
11				,			So	E. N. E. Strong breezes, and cloudy. Getting in water.
12							81	Ditto. Strong breezes. Compleated the
13	2.1	21		,			83	water, and employed in getting wood. E. N. E. Fresh gales, and cloudy. At five A. M. under fail for Atoui.
14	21	34					$77^{\frac{1}{2}}$	N. N. E. Light breezes, and cloudy. N. W. point of Woahoo N. 83 deg. E. diftant eight leagues.
15	21	43					81 -	Variable. Light breezes. King's Mount, Atoui, N. W. b. W. ½ W. eight or nine leagues.
16	21	52						(N. N. E. Light winds, and fine wen-
17	21	55					821	E. N. E. Light winds. At anchor in Wymoa Bay, Atoui.
18							83	(S. E. Freth breezes, and cloudy. The king, with his attendants, on board.
19	20	55	159	59			82	E. N. E. Fresh breezes, and cloudy. Under fail for China.
	1		160				78½	Eaft. Freth breezes, and clear. A fwell from the Eaftward.
21	18	23	101	1,3	8 6	00	77	Eaft. Squally, with rain.
22	17	13	161	25			79	N. E. Freth breezes, and fine pleafant weather.

ls,

ics. ith Off

ling ves. . E.

ndof s.

Route of the Queen Charlotte while amongst the Sandwich Islands, and from thence to China.

		an	u Hom	LIII	
Time.	Latitude North.	Longitude West.	Variations Eaft.	Therm.	Winds, Weather, and Remarks.
Sept. 23 } Noon. }	15 28	162 57	· ,	$78\frac{t}{2}$	East. Fresh breezes and squally, with
	13 56	164 02	S 10	77	Ditto. Strong breezes, and clear wea-
25	13 22	166 14		So	East. Fresh breezes, and pleasant weather.
27	13 3	167 48 7168 20		$79^{\frac{1}{2}}$ 82 81 $\frac{1}{3}$	N. E. to E. b. S. Ditto, with ditto. E. N. E. A ftrong gale, and fqually.
20	13 30	5173 28 3175 28		$\begin{array}{c} \text{So}^{\frac{1}{2}} \\ \text{Si}^{\frac{1}{2}} \end{array}$	Ditto. A ftrong gale, with heavy rain.  E. N. E. to E. S. E. Fresh breezes,  with lightning and rain.
Oct. 1	13 40	76 20		82	(E. S. E. to E. b. N. Light winds, and cloudy. A fwell from the Northward. (E. N. E. Light breezes, and fine wea-
2	2 13 3	6 177 4-	+	831	ther. (Ditto. Fresh breezes and squally, with
		4 179 3		83	{ lightning.
1	!	7 181 10	ì	$\begin{array}{ c c c }\hline 82\frac{1}{2}\\ 84\\ \end{array}$	S. E. Light winds. Lightning in the
	613 4	9 183 5 1 185 0	1	$\begin{vmatrix} 81\frac{1}{2} \\ 84 \end{vmatrix}$	E. S. E. Squally, with heavy rain. East. Fresh breezes, and fine weather.
i		+ 187 3		82	E. N. E. Fresh breezes and squally, with rain.
	9 3 1	2 189 3	I	82	Onto Ditto and heavy fqualls, with
1	0 13 1	8 190 3	6	83	S. S. E. to E. b. N. Light winds, and cloudy. A heavy fwell from the S. E.
ı	1	1	6 12 10	1	E. b. N. Squally. A fwell from the Northward.
1	213 0	8194 2	12!	83	East. Fresh breezes, and fine weather.

TABLE X. Continued.

Route of the Queen Charlotte while amongst the Sandwich Islands, and from thence to China.

s,

th

a-

a•

in. es,

nd rd. caith

the

er. ly,

ind E. the

er.

Time.	Lati No	tude orth.	Longi We	tude st.	Varia Ea	itions	Therm.	Winds, Weather, and Remarks.
1787.	o	,	v	,	٥	<u> </u>	0 /	
Oct. 13, } Noon. }	13	04	196	20			$83\frac{1}{2}$	from the Eastward.
14	12	51	198	28			8112	E. N. E. Squally, with thunder, light- ning, and rain. A heavy fea from the Eaftward.
15	13		200				77	S. E. Squally, with rain.
16	13	04	202	02			$82\frac{1}{2}$	Variable. Fresh breezes, and cloudy.
17	13	22	203	47			80	N. E. Fresh breezes and squally, with
18	13	22	206	04	8	21	82	Ditto. Strong breezes, and lightning.
19	13	25	208	10			80	E. N. E. Squally, with rain.
20	14	01	210	32	7	15	$82\frac{1}{2}$	(E. b. N. Ditto, ditto. A heavy fwell)  from the N. E.
21	14	11	112	16			83	E. N. E. Moderate, and clear. Saw feveral birds and fifh round the ship.  [E. N. E. Fresh breezes, and clear.
22	14	47	214	16			84 <	Saw the land bearing N. 80 deg. W. five or fix leagues. At fix, P. M. the center of Aguigan bore N. 83 deg. E. diffant five leagues.
23		25	216	27	5	34	83	E. N. E. Fresh breezes, and cloudy.
24		10	218	34			83	N. E. b. E. Squally, with rain.
25 26			220				$\frac{83^{\frac{1}{2}}}{0}$	Eaft. Fresh breezes, and cloudy. E. N. E. Ditto, ditto.
27			222 225				$\frac{84}{83^{\frac{1}{2}}}$	N. E. A fresh gale, with rain.
28	18		227				$82\frac{1}{2}$	E. S. E. Squally, with rain.
29			229			25	82	Ditto. A fresh breeze, and fine weather.
	-		231				$84\frac{1}{2}$	E. N. E. Moderate breezes, and fine weather.
31	19	52	232	00			84	Ditto. Moderate breezes. Numbers of fish and birds round the ship.

Route of the Queen Charlotte while amongst the Sandwich Islands, and from thence to China.

Time.	Laritude North.	Longitude West.	Variations East.	Therm.	Winds, Weather, and Remarks.
1787. Nov. 1, } Noon. }	North.	West.  8 233 12 2 236 00 6 237 24 24 238 50	Fait.	85 82 78 80 <	E. N. E. Moderate breezes, and fine weather. Variable. Fresh breezes and squally, with thunder, lightning, and rain. N. E. Strong gales. A heavy swell from the N. W  East. Fresh breezes, and dark cloudy weather. At two, P. M. saw a small island bearing N. 40 deg. W. four or five leagues; and soon afterwards another island to the Northward of the first. At eight, P. M. stood to the Southward, under an easy sail.  Variable. Squally, rainy weather. At two, P. M. saw two of the Bashee Islands bearing South 37 deg. E. six or seven leagues distant.  N. E. to North. Strong gales, and cloudy. A heavy swell from the Northward.  N. N. E. Fresh gales, and hazy. At eight, A. M. saw the land bearing N. W. distant four or five leagues.
	722	22 244 5	6	75	Sounded 25 fathoms, grey and with black fpecks. At one, P. M. faw feveral Chinese fishing-boats.  N. E. Fresh breezes. Got a pilot for Macao, and at 11 P. M. came to in
	S 22	07		791	

### TABLE XI.

Route of the King George and Queen Charlotte from China to parting Company off Java Head.

s,

ne

y, ell

dy all or no-:he :he

At nee fix

nd the

At ing es.

ſċ-

for in the city

Time.	Latitude North.	Longitude West.	Variations West.	Therm.	Winds, Weather, and Remarks.
1758. Feb. 10, \ Noon. \ \ \ \ \ \ \ \ \ \ \ \ \ \ \ \ \ \ \	18 54 18 01 17 44 16 33 15 33 14 24	246 00 246 05 246 02 246 30 246 12 246 04 247 10 247 49 248 30		$76\frac{1}{2}$	N. E. Moderate breezes, and clear. E. N. E. A fine breeze, and pleafant weather. N. E. Ditto, ditto. N. E. b. N. Fresh breezes, and fine
20 21 22 23 24	8 44 7 04 5 31 4 1:	250 36 252 42 253 55 254 56 255 00 255 00	0 22	77 78 79 $\frac{1}{2}$ 79 80 81 81 $\frac{1}{2}$ 82	weather. (North to N. E. Fresh breezes. Pulca Sapata S. 67 deg. W. distant four miles. N. E. Fresh breezes, and pleasant weather. Ditto. Moderate, and hazy. East. Ditto and cloudy, with lightning. East to E. N. E. Moderate, with lightning and rain. E. N. E. to N. N. E. Moderate, ditto. Pulo D'Omar N. 37 deg. E. distant four leagues. N. N. E. Moderate breezes. Land from S. 38 deg. W. to S. 65 deg. W. distant seven or eight leagues.

Route of the King George and Queen Charlotte from China to parting Company off Java Head.

		parc	ing Co	mpan	y on Java Head.
Time.	Latitude South.	Longitude West.	Variations Wett.	Therm.	Winds, Weather, and Remarks.
Feb. 27, \\\ Noon. \	0 08	3254 10	o ,	85	North to N. N. E. Moderate, and cloudy. The Island Dominis W. b. S. feven or eight leagues. N. N. E. Moderate, with lightning and
28	1 1	3 254 32	2	82 <	rain. At 11, A. M. departed this life Mr. William Lauder, furgeon. At noon, the three islands from S. b. E. to E. N. E. distant from the nearest three or four miles.
20	2 1	4		8312	N. N. E. Moderate, and cloudy. At 10, A. M. committed the body of our late furgeon to the deep. At noon, Monopin Hill N. 10 deg. W. five or fix leagues. At one, P. M. faw a dry bank of fand and rocks. At half paid one, the middle of the bank bore S. E. b. S. \(\frac{3}{4}\) of a mile diftant; depth of water eight and nine fathoms; Monopin Hill at the fame time bearing N. W. b. N. Paffed the bank to the Eaftward; and at feven, P. M. an-
March	I			81	chored in 11 fathoms, muddy bottom.  Variable. At five, A M. weighed and made fail. Squally, with thunder, lightning, and rain. Mount Permafang E. b. N. A point on the Sumatra fhore S. b. W. diftant three or four miles. At three, P. M. paffed a Dutch mar of war lying at anchor. At half paffive, the Lanfdown Eaft-Indiamai joined company. At feven, anchored in 9½ fathoms, muddy bottom.

Route of the King George and Queen Charlotte from China to parting Company off Java Head.

Time.	Latitude South.	Longitude Variation West.	Therm.	Winds, Weather, and Remarks.
178s.  Mar. 2,  Noon.	3 08		79	Variable. Lightning, thunder, and rain. At five, A. M. weighed and made fail. At nine anchored, the Island of Lusepara bearing N. 43 deg. E. fix or eight miles; first point on the Sumatra shore N. W. At half past one, P. M. weighed and made fail. At half past five, the Lansdown got aground, stood more to the Westward, and let go the anchor in 6½ fathoms water; the Island of Lusepara S. 49 deg. E. five or fix miles; first point on the Sumatra shore N. W. b. N. Hoisted out the whale-boat, and went on board the Lansdown with seven hands to affist in getting her off.
3	3 09		821/2.	Variable. Light winds, with thunder, lightning, and rain. At three, A. M. got the Lanfdown into deep water without any damage. At noon, weigh ed and failed in company; foundings from fix to four fathoms. At four, P. M. the Island Lusepara N. 88 deg. E. distant fix or feven miles.
4			85.	Variable. Squally, with rain. By noon increased our soundings to eight fathoms. At three, P. M. anchored in 11 fathoms water; tide setting E.S.E. one mile per hour.
5	3 56		87	South. Light breezes, with thunder. lightning, and rain. During this 24 hours, feveral times under weigh.

d is At E. It

ur n, or ry uft

ore the ong he inm, ind er, ing ore es. in an eaft

Route of the King George and Queen Charlotte from China to parting Company off Java Head.

Time.	Latitude South.	Longitude West.	Variations West.	Therm.	Winds, Weather, and Remarks.
1788. Mar. 6, Noon.	4 17		0 ,	90	Variable. Moderate, and cloudy. At feven, P. M. weighed and made fail. At <sup>1</sup> / <sub>2</sub> past 10, came to in eight fathoms.
7				87 <	Variable. Moderate, with rain and light- ning. At half past three, A. M. came to fail. At one, P. M. anchored in 11 fathoms water, muddy bottom. Variable. Light airs. At half past one,
S	4 5.	3		85½.	A. M. failed. At noon, the Sitters S. 40 deg. W. fix or feven miles. At fix, P. M. came to in 10 fathoms water; the Sifters S. 17 deg. W.
Ś	0 4 5	7		83½	Variable. Squally, with rain. At four, A. M. finding the ship dragged her anchor, hove it up and made fail. At ten, light winds. Came to, with the
ī	5 0	04		82	Variable. At three, P. M. weighed and made fail. At five, anchored in ten fathoms; the Northermost o the Sisters S. 40 deg. E. From S. E. b. S. to S. S. W. Ligh
1	1 5	56		85	breezes, and cloudy. At feven, A. M weighed and made fail. At 10, A. M anchored in 12 fathoms; Northermot of the Sifters S. 50 deg. E. four mile diftance.

TABLE XI. Continued.

Route of the King George and Queen Charlotte from China to parting Company off Java Head.

0

ne in

ers

is. ia-V.

ir, her At he he he he int in ar-

ght M. M.

iost iles

Time.	Latitude	Longitude	Variations	j	W' 1 W 1
	South.	Weit.	West.	Therm.	Winds, Weather, and Remarks.
1788.  Mar. 12 }  Noon.	5 22	,	,	87 <	Variable. Squally, with rain, thunder and lightning. At five, A. M. weigh ed and made fail. At noon, moderat and cloudy. At two, P. M. anchor ed in 11 fathoms water.  N. W. Squally, with rain. At four A. M. weighed and made fail. At 11 came to in five fathoms water. A noon, weighed and flood through be
13	5 35			87	twixt North Island and the Sumatr shore, and anchored in nine fathom water, muddy bottom; North Island bearing N. E. b. N. distant thre miles; the watering-place S. W. four miles. Found riding here several Dutch vessels.
14, 15				3 (	N. W. Light breezes, and cloudy. A anchor, wooding and watering. Variable and cloudy weather, with much
16				84   Mean   82	nightning. At leven, A. M. weighed and came to fail in company with the King George. From this to the 23c getting to Cracatoa, where we filled up our water.
24				83	Variable, with rain. At four, A. M weighed and made fail in company with the King George. At noon, the Peak on Cracatoa bore N. 18 deg. W. At nine, P. M. anchored in 42 fathoms, muddy bottom; Prince's Island S. 76 de v. 14

Route of the King George and Queen Charlotte from China, to parting Company off Java Head.

Time.	Latitude South.	Longitude West.	Variations Weft.	Therm.	Winds, Weather, and Remarks.
2 2	6 33 7 7 4 9 0		9 8	8 <sub>4</sub> <sup>1</sup> / <sub>2</sub> 8 <sub>3</sub> 8 <sub>4</sub> <sup>1</sup> / <sub>2</sub> 8 <sub>4</sub>	thoms, mud and fand. Extremes of Prince's Island from N. N. W. to S. W. ½ W.  Variable. Fresh breezes, and squally At nine, A. M. weighed and made fail. At four, P. M. the rocks of Java Head bore N. 85 deg. E. distanc off shore four or five miles.  W. N. W. Fresh breezes, and cloudy N. N. W. to W. N. W. Squally, with rain.  N. W. to N. E. Ditto, ditto. Passes the Queen Indiaman.  Variable. Moderate, and cloudy. The day agreed to part company with the

### TABLE XII.

Route of the Queen Charlotte, after parting Company with the King George, to St. Helena.

28. ide e's

eg. faof to

lly. ade off nce

dy. vith

ffed

This the man

					,
Time.	Latitude South.	Longitude West.	Variations West.	Therm.	Winds, Weather, and Remarks.
April 1	117 38 114 03 115 29 116 30 116 30 117 100 117 100 118 14 119 09 129 36 139 39 149 39 149 36 159 37 169 37 179 38 189 37 189 38 189	256 43 257 48 259 19 261 11 263 14 265 01 267 07 269 10 271 16 273 04 274 44 276 58 278 23 279 24 281 20 283 12 284 33 286 41 289 18 291 24		85½ 82 83 79½ 80 79½ 80 78½ 76 77 79 81 77 76 76½ 77	Variable. Squally, with rain; the King George in fight.  N. E. to S. E. Light breezes. Loft fight of the King George.  E. N. E. Fresh breezes and squally, with rain.  East to S. E. Fresh breezes, and clear.  S. E. Ditto, ditto.  E. N. E. Moderate, and fine weather.  E. S. E. Squally, with rain.  S. E. Fresh breezes. A swell from S. E.  E. S. E. Ditto. Ditto.  East to E. N. E. Moderate, with rain.  E. b. S. Ditto, ditto.  E. S. E. Fresh breezes and squally, with rain.  S. E. Fresh breezes, and fine weather.  E. S. E. Fresh breezes, and fine weather.  E. S. E. Ditto, ditto.  E. S. E. Fresh breezes, and fine weather.  Ditto. Moderate breezes, and fine weather.  Ditto. Moderate breezes, and species, and squally.  S. b. E. Strong breezes, and clear. A cross sea.  E. S. E. to E. N. E. Moderate breezes, and cloudy.  E. N. E. Moderate, and cloudy. A heavy swell from the Southward.

Route of the Queen Charlotte, after parting Company with the King George, to St. Helena.

		KII	ig Geo	rge,	to bt. Hereim
Time.	Latitude South.	Longitude V	Sariations West.	Therm.	Winds, Weather, and Remarks.
2; Apr. 21 \\ Noon. \\ 22 2; 2.2 2.2	22 2 223 0 322 5 322 5 423 2 524 6 624 2 726 6 827 1 8028 1 28 2 29 3 28 4 28 5 28 5	7296 20 9298 20 14299 00 14302 00 14303 40 103304 20 103305 54 51307 20 109310 30 55313 66	30 30 30 30 30 30 30 30 30 30 30 30 30 3	So $76\frac{1}{2}$ $73$ $72$ $71$ $72$ $74$ $74\frac{1}{2}$ $74$ $72\frac{1}{2}$ $74$ $72\frac{1}{2}$ $74$ $72\frac{1}{2}$ $74$ $72\frac{1}{2}$ $74$	Ditto. Fresh breezes, and fine weather. Fish and birds round the ship. E. S. E. Fresh breezes, and sine weather. East. Ditto, ditto. Lightning to the S. W. Ditto. Fresh breezes, and squally. E. S. E. to N. E. Ditto, duto, with thunder and lightning. N. b. W. to West. Fresh breezes, and clear. S. W. to S. S. E. Ditto, with rain. Ditto to ditto. Fresh breezes. Great quantities of bonetta round the ship, several of which our people caught with look and line. South. Fresh breezes. Numbers of birds and sith round the ship. South to S. E. Fresh breezes, and
	7/30	11 321 5	8	70	E. S. E. to E. N. E. Ditto, ditto, ditto

Route of the Queen Charlotte, after parting Company with the King George, to St. Helena.

ıc

Αt Ε.

dy.

ind

icr.

ea-

the

viele!

and

reat hip, ught

s of

and: fhip. litto.

		1			
Time.	Latitude South.	Longitude West.	Variations West.	Therm.	Winds, Weather, and Remarks.
1788.	9	0 /	J ,	9 ,	
May 8, } Noon. }	30 5.	323 28	e depende	69	S. S. W. Fresh breezes, and squally.
9	31 30	324 31		64	{ East to N. N. E. Fresh breezes, and hazy.
10	32 08	325 13		71	E. N.E. to S. W. b. S. Squally, wit lightning and rain.
	1	327 06	1	69	South to S. S. W. Light winds, an
12	33 26	329 08		68	S. S. E. to N. E. Ditto, ditto.
1,3	34 22	331 23		72	N. E. Fresh breezes. A heavy swell from S. W.
14	35 26	334 40		$71\frac{1}{2}$	N. N. E. Ditto, ditto. At 11, A. M. paffed an empty cafk.
15	36 07	336 21	24 12	75 -	N. E. Moderate, and cloudy.
		336 53	1	70	Variable. A heavy gale, and crofs fea Saw a large fhip flanding to the S. E. Variable. A heavy gale. Found bot
17	35   24	336 53		6214	pumps choaked with fand; got then up and cleared them; broke up the fore-hold to examine if there was any water lodged—found all dry; flowed the teas again, and fecured the hold.  W. to S. W. A heavy gale. Obliged
18	36 30	336 40		60 {	to keep one pump on deck, and a hand in the well, to keep the other clear of fand. Found a leak abaft Got feveral things out of the run, and hove them overboard to lighten the fhip abaft.
19	37 36	336 50		58 {	N. E. to N. W. b. N. A heavy gale and crofs fea.

Route of the Queen Charlotte, after parting Company with the King George, to St. Helena.

Time.	Latitude South.	Longitude West.	Variations West.	Therm.	Winds, Weather, and Remarks.
1788. May 20, } Noon. \$	36 57	336 40	,	60 <	N. W. to W. b. N. A fresh gale, and cloudy. Hove four barrels of powder overboard. Saw a large ship standing to the Eastward.
21	36 40	337 20		59	Variable. A freth gale, and cloudy, with a crofs fea; the pump flill on deck. Variable. A heavy gale, and high fea.
22	36 00	338 1		60	Saw a large ship standing to the Eastward. N. W. to North. A heavy gale. Under
23	35 48	338 0		58 <	reefed courfes and foretopmast stay- fail. In a heavy squall split the fore- topmast stayfail, unbent it, and bent another. [W. N. W. to West. Strong breezes,
24	35 36	338 10		59½	and cloudy. A heavy crofs fea. Got ground 70 fathoms. At feven, A. M. faw a fhip flanding to the Northward. (W. b. N. to W. b. S. Fresh breezes,
25	35 32	337 4	8	59	and cloudy. At eight, A. M. fpoke the Lanfdown Eaft-Indiaman, all well.
26	36 17	339 0	0	$59\frac{1}{2}$	Variable. Moderate, and clear. A heavy  fwell from the W. S. W.
27		339 3	9	56	(N. W. b. N. to N. b. E. Fresh breezes, and squally at times.
28	37 12	340 0	3	59	North to N. W. Fresh breezes, and f fqually. Variable. Ditto, ditto. A heavy fea
29		342 1		581	from S. W. (S. S. W. 19 S, b, E. A fresh gale, and
30	34 50	345 3	2	54	fqually,

Route of the Queen Charlotte, after parting Company with the King George, to St. Helena.

Time.	Lar	itude	Long	itude	Varia W	tions	Therm.	Winds, Weather, and Remarks.
							B.	
May 31 \	v	•	Q	,	0	,	0 '	(W. 11 Y. d. 1
Noon.	33	44	347	50			59	Wariable. Fresh breezes, and cloudy Saw a fail.
June 1	32	04	348	I 1			60	S. S. E. to E. S. E. Moderate breeze:
2	30	48	348	1 S	21	13	1	East to S. E. Moderate breezes, an
3	29	54	348	27			$61\frac{1}{2}$	Variable. Light winds, and clear. Say
4	29	18	347	39			٠.	Ditto. Fresh breezes, and squally. Sav
5	28	26	346	36			-	Variable. Fresh gales and cloudy, with rain.
6	27	17	346	24			$62\frac{1}{2}$	Ditto. Fresh breezes, with a heave fwell from the N. W.
7	26	19	347	27			62	S. W. to S. S. E. Light winds, a heav crofs fea.
8	24	51	350	04			~3 (	S. S. E. to S. S. W. Strong breezes, and hazy.
9	23	44	352	05			$65\frac{1}{2}$	S E Frath browns and alouder
10	22	27	354	19			$66\frac{1}{2}$	S. E. b. S. Ditto, ditto, and hazy. A following fea.
11			356				67	Ditto. Fresh breezes, and cloudy.
12	19	34	358	47			68	S. E. b. S. A fresh gale, and ditto.
1 3	18	23	00	30			$68\frac{1}{2}$	Variable. Fresh breezes, and cloudy. S. E. A fine breeze, and cloudy. Hav-
15	7	06	2	1.3			68	ing made 360 deg. West, and lost one day, we call this the 15th.
16.	6	18	3	581	6	02	71	S. E. b. S. Moderate, and cloudy.
17	6	0.4	4	30			$71\frac{1}{2}$	S. S. E. Ditto, ditto.

d er ig

a. A-

ycnt

cr

os, lot M.

rd. es,

ell.

avy

zes,

fea

and

Route of the Queen Charlotte, after parting Company with the King George, to St. Helena.

Time.	Latitude South.	Longitude Weft.	Variations West.	Therm.	Winds, Weather, and Remarks.
June 18, }	0 /	. ,	,	72	South to E. S. E. Moderate, and fine weather. At half past three, A. M. faw St. Helena bearing N. W. At 11, anchored in the road in 19 fathoms. Found here the King George, and several more ships.

### TABLE XIII.

Shews the Difference between the Watch, Lunar Observations, and Longitude, by Account at Noon on several Days during the Passage from St. Jago to the Sandwich Islands.

N. B. The Watch is one of Mr. Arnold's small Pocket Time-keepers.

								•		
Tin	Time.		Watch West. Lunar Observations West.			Acc	ount eit.	Remarks.		
Nov.	18		03		09		54			
Dec	28	3+	45 25 46		35 10 21	29 33	30 34 56	rate of going in different degrees of heat and cold before we left St. Jago I made a fmall table of the altera		
	13	46	40	42 no ob 53	36	38 43 51	41 43 58	tions by which the was always cal culated during our passage to th		
Jan.	. 1	57	10	no ob ditt	o.	51 54	35 25	•		
Feb	· /	64 62 71 80	30	10 obf ditt	o.	63 63 74	18 30 59	At the time we left St. Jago, the watel loft on mean time oh. oom. o2". pe		
	18	82 81	30 40	ditt 82 82	50	86 87 85	39	On our leaving the Falkland Islands		
Tarch	27 6 15	82 81 85	311	o obfi 8 i o obfi	38	87 83 90	26 25 03	fhe loft on mean time oh, oom. 05" per day.		
pril	20 25	89 92	00 <sup>1</sup>	89 92 109	20	94 99	44 17 24			
Iay	26,	116 117 125	00 40 n	$\frac{11}{5}$ 0 obfe	40 rv.	118	55	N		
,	19	146	40	II S L	45 I	147	32 <sub>1</sub>	May 24th, at noon, the N. E. point of Owhyhee bearing N. 4 W. three or four leagues diffant, I found the		
White the same of		153	16	o obfe ditto	rv. i	53 54	33	watch to be out in longitude 38 miles.		

