# RESURTS in the CANADIAN PACIFIC ROCKIES

Canadian Pacific Railway

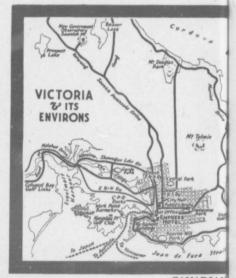
Ruly aixentease

# HOTELS

Name of Hotel, Plan, Distance from Station and Transfer Charge.	Alti- tude	Season	No. Rooms	Recreations		
St. Andrews, N. B. The Algonquin— 1 mile—50 cents.	150	June 20- Sept. 15	219	Golf, Bathing, Boat ing, Yachting (Passamaquoddy Bay, St. Croix River).		
McAdam, N. B.  McAdam Hotel— A At Station.	445	All year	15	Hunting in Season.		
Quebec, Que. Chateau Frontenac— E 1 mile—50 cents.	300	All year	328	Scenic and Historica interest, Golf Motoring (Plains of Abraham, St. Ann de Beaupre).		
Montreal, Que. Place Viger Hotel— E At Place Viger Station. 1½ miles from Windsor Station— 50 cents.	57	All year	114	Historical and Sceni interest. Mt. Roya and St. Lawrence River.		
Winnipeg, Man. The Royal Alexandra—E At Station.	760	All year	389	Golf, Motoring, cen tre of Canadian West. (Site of old Fort Garry).		
Calgary, Alta.  Hotel Palliser— E  At Station.	3425	All year	298	Golf, Motoring, Fishing, (Trout).		
Banff, Alta. Banff Springs Hotel— E 1½ miles—25 cents.	4625	May 15- Sept. 30	285	Mountain drives and climbs, Golf, Bath ing, Fishing (Trout Boating, Riding (Rocky Mountain Park).		
Lake Louise, Alta. Chateau Lake Louise—E. 3½ miles—50 cents. NarrowGauge Railway	5670	June 1- Sept. 30	256	Boating, Mountain climbs, Pony trails Fishing (Trout) Riding.		
Emerald Lake (near Field), B. C Emerald Lake Chalet—A. 7 miles—\$1.00.	4066	July 1- Sept. 15	16	Boating, Fishing (Trout), Pony trail to Yoho Valley Takakkaw Falls Riding.		
Glacier, B. C. Glacier House— 11/2 miles—50 cents.	1086	July 1- Sept. 15	76	Pony trails, Climbs Exploring Glaciers Riding.		
Sicamous, B. C. Hotel Sicamous— A At Station.	1146	All year	59	Boating, Fishing (Trout). (Sicamous Lake).		
Penticton, B. C. Hotel Incola— A Near Steamer Wharf.		All year	62	Boating Okanagar Lake, Fishing (Lake Trout).		
Cameron Lake, B. C. Cameron Lake Chalet—A Vancouver Island.		May 1- Sept. 30		Fishing(Trout), Boat ing, Splendid for ests. (Salmon fish ing adjacent).		
Vancouver, B. C. Hotel Vancouver— ½ mile—25 cents.	100	All year	488	Golf, Motoring, Fish ing, Steamboat ex cursions.		
	Sea Level	All year	278	Golf, Motoring, Yacht ing, Sea and stream fishing.		

A-American Plan. E-European Plan.


F. L. HUTCHINSON, Manager-in-Chief, Canadian Pacific Hotels, Montreal.



# CANADIAN OFFICERS OF T

W. H. SNELL. General Passenger Agent Mos G. A. WALFON. General Passenger Agent Win H. W. BRODIE. General Passenger Agent Vance H. G. Dring. European Passenger Manager London,
PASSE
AntwerpBELGIUMW. D. Grosset, Agent
AucklandN. Z Union B. S. Co. of New Zentand, Ltd. Banff
Beifast IERLAND Wm. McCalla, Agent. 41 Victoria Si Birmingham, ENG. W. T. Treadaway, Agent. 4 Victoria Sc Boston. Mass. L. R. Hart, Gen'i Agent Pass'r Dept., 322 Washingto Brandon. Man. P. Dawson, District Passenger Agent. 8mith S
Brisbane. AUS. isodonald, Hamilton & Co. Bristol. ENG. A. S. Ray, Agent. 18 St. Augustine's Pe Brockvills. ONT. Geo. E. McGlade, City Passes;2er Agent. Cor. King St. and Court House Sci.
BrusselsBELGIUMC. Dey, Agent
CaigaryALTA J. E. Proetor, District Passenger Agent, C. P. R. Str ChicagoLL T. J. Wall, General Agent Pass'r Dept
CincinnatiORIO. M. E. Maione, General Agt. Pass'r Dept. 430 Walnu ClevelandORIO. G. Bruce Burpee, General Agent Pass'r Dept.,
DetroitMichM. G. Murphy, General Agent Paser Depth
EdmontonALTA C. S. Fyte, City Ticket Agent, 10012 Jasper Avenue, Fort William, ONT A. J. Boreham, City Passenger Agent 404 Victoria Olassow, SCOTLAND, M. I. Duffy, Agent, 120, 81, Vincent &
HalifaxN. S. R. U. Parker, Asst. District Pass'r Agent, 117 Hollis S. J. D. Chipman, City Pass'r Agent,
HamiltonONTA. Craig, City Passenger Agent, Cor. King and James 8 Hong Kong. ChinaP. D. Sutherland, General Agent Passenger 1
Honolulu H. I Theo. H. Davies & Co
Katchikan, Alaska, F. E. Ryus, Agent

Katelikan, Alaska, F. E. Ryus, Ageni 614-615 Raliway Exchange Kingston. ONT. F. Conway, City Preight and Passenger Agent Kobe. Japan, A. E. H. Burn, Passenger Agent C. P. O. S. Liverpool ENO. Thos. McNell, Agent Pass; Agent G. Water: Lendon. ENG. H. G. Dring, European Pass; Agent Cross, Condon. ONT. H. J. McCallum, City Pass'r Agent, 161 Dundas i Page Thirty-two



# RESORTS IN THE

glaciers, rugged precipices, waterfalls, foaming torrents, canyons, lakes like vast sapphires and amethysts set in the pine-clad mountains—these have been flung together in unparalleled profusion on a scale which Europe has never known.

From the coof garden of the Hotel Palliser, in Calgary, you can see to foothills of the Rockies—dull blue, with shining peaks against the horizon. As the train glides westward up the long transverse valleys—old grooves down which the spent glaciers came from the higher mountains—the prospect grows more awe-inspiring with every mile, till the train leaves the foothills for the real Rockies—peaks that touch heaven for coldness.

The coloring is intense in the foregrounds; filled with soft suggestion, with unguessed witchery of semi-tonal shade, as the prospect dips and fades away from you. The skies are raw blue, the snow on the summits is whiter than sea-foam whiter than summer cloud, white with a glistening untouched whiteness that cannot be named.

The still valleys are full of jade pine trees that fade into amethyst and pearl distances. The spray of a 300-foot catract is like spun glass. The huge bulk of a tireless and age-old glacier is milky green. The rocks are of every shade and subtle blending that the palette of the First Artist could produce. And the perspective effects are like nothing that can be caught with the camera, or even splashed on canvas.

Here in this wonder world, this bit of the raw glacial era let down into neat and finished North America, the Canadian Government has preserved four National Parks which dwarf into insignificance any other parks in the world. There is Rocky Mountains Park, with headquarters at Banff; there is Yoho Park, reached from Field and Emerald Lake; there is Glacier Park, on the slopes of the Selkirk Mountains, farther west; and Revelstoke Park, overlooking the Columbia Valley Altogether there are nearly 220 miles of the most wonderful carriage roads in the world; there are pony trails innumerable where you can see, between straight pine trunks, blue valleys that yawn to mid-most depths; and there are automobile roads in being or under construction, such as the Highway of the Great Divide, from Banff, over Vermilion Pass by way of the Sinclair Canyon to the Lake Windermere District of the Columbia Valley. The Dominion Government is thus opening up spectacular country which hitherto has been less accessible to the regular tourist.

There are few achievements in history to parallel the laying of the Canadian Pacific steel across untouched wilderness and prairie to Calgary (which appeared like the magician's pillar when the road tapped the plain) and from Calgary to the coast over the Kicking Horse and through the Connaught Tunnel. The track was laid despite almost insuperable engineering difficulties, and has undergone one improvement after another ever since.

In the old days the Royal train containing the present King of England as a passenger was hauled from Field to Hector through the Kicking Horse Pass by five huge locomotives. Today that old 4.5 grade has been reduced, by means of tunnels, to 2.2 per cent.

These "Spiral Tunnels" form one of the most notable engineering feats in existence. From the east the track enters the first tunnel under Cathedral Mountain, 3,255 feet in length, and after turning a complete circle and passing under itself, emerges into daylight 54 feet lower. The track then turns easterly and, crossing the river, enters the second tunnel, 2,291 feet long, under Mount Ogden. Again turning a complete circle and passing under itself, it comes out 50 feet lower and continues to Field. The traveller can therefore witness the strange phenomenon of a railroad traversing the valley by three lines at different elevations, crossing and recrossing the river by four bridges. Two engines on the easy grade thus attained can do the same work that used to call for four.

Until the end of 1916, the railway climbed over the top of Rogers Pass through a gorge, subject in winter to heavy snowslides, against which the track was protected by four miles of snowsheds. These are now evaded by the double-track Connaught Tunnel, the longest railway tunnel in America, which pierces its way through Mount Macdonald From portal to portal this tunnel measures exactly five miles in length, but so straight is the line that the exits are never out of sight.

So much for what the traveler sees en route. The stopping places are even more unique than the main-line sights.

Banff, Lake Louise, Emerald Lake, Glacier, Sicamousthese have their hotels whose windows open on fairyland where music or other entertaine ant helps to pass the evening after a glorious day. Banff an excellent golf course near the hotel, with an unrivally scenic setting. Fishing, hunting, climbing, riding, driving, exploring, Alpine flower gathering, wonder-photo taking—these are the "frill" doings in the Rockies. The biggest and most solid pleasure is just living—living where the air has never been contaminated with soot where you can go from summer to snow any time you want to, where you don't need any alarm clock to get you up, any cordial to put you to sleep, any dinner bell to tell you when it's time to eat.

The dining room of the Banff Hotel seats 600 guests at a time, and the cuisine is the Canadian Pacific standard—to say which is to say all. The Hot Springs provide for ideal swimming even on the coolest day, the Zoo is perennially interesting, the boating and fishing will live in the memory of everyone who tries them.

The Chateau Lake Louise, that smiles at you from the dining car menu before you get to it, is no less enchanting when you arrive. Whatever the visitor hits or misses, lie must arrange to stay over at Emerald Lake. Never were there such carriage drives, such pony trails, such two and three-day trips into the impenetrable silences. The chalet at Emerald Lake, seven miles distant from Field, is always ready with a real mountain welcome.

Nothing could be a more unique experience than to take the two-day ride via Yoho Pass and thence the high line trail to Twin Falls. When the trail bends north toward the Falls, you climb into another world. Across, on a sky-high meadow, mountain goats browse on the close grass that is the sole form of verdure at that altitude. You pass over the torn and chiselle bed. A sight of Now ar Strange spoken

The of spray turns in The temerald

Laughin be-forgo The C script. « line. B tradition tion. T land sho main line Central

Kootena

BR



# CANADIAN PACIFIC ROCKIES



chiselled path of a primeval glacier, like a vast, dry torrent bed. A marmot whistles eerily, and perhaps you catch a sight of his rock-grey head against the door of his house. Now and then a porcupine scuttles quillfully ahead of you. Strange birds flare across the snow-silences, as sudden as a spoken word.

The Twin Falls themselves are two huge roaring curtains of spray, their feet hidden in perpetual mist that the sunshine turns into rainbow dust.

The trail bends homeward here. You pass solemn little emerald lakes in the nests of old cliff glaciers; you reach Laughing Falls in eight miles: and later sight the never-to-be-forgotten silver thread of Takakkaw.

The Crows Nest Route of the Canadian Pacific is a postscript, crossing the Rockies farther south than the main line. But many folks think that it lives up to postscript traditions by carrying some of the most important information. The visitor who would fully and faithfully see Rockyland should go by way of Banff and Lake Louise, on the main line, then dip southward via Golden and the Kootenay Central Railway, or via Revelstoke and the Arrow lakes to the Kootenays, or by the Okanagan Valley or the new Kettle Valley Railway to Southern British Columbia. There are wonderfully beautiful waters and mountains all the way.

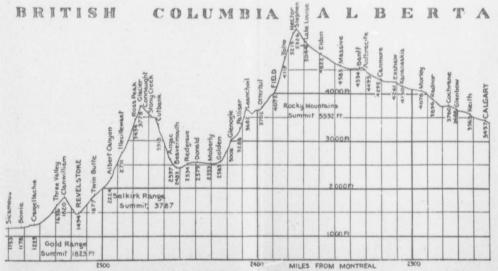
At Lake Windermere, south of Golden, a log cabin camp will be opened this summer on the shores of one of the loveliest warm water lakes in British Columbia, with every facility for bathing, boating, riding and motoring in a country of exceptional beauty.

The Kettle Valley Railway is the youngest twig on the Canadian Pacific tree. It opens up the charming big-fruit country of the Okanagan.

# MOUNTAIN TEMPERATURES

Is the temperature in the Canadian Pacific Rockies pleasant in summer? That question is answered by the following statistics, covering a period of eight years, of maximum and minimum temperatures at Canadian Pacific Rocky mountain hotels:

notels.	June		July		August		September	
	Max.	Min.	Max.	Min.	Max.	Min.	Max.	Min.
Banff Springs Hotel	66	39	72	42	68	41	60	35
Chateau Lake Louise	59	38	63	41	64	40	56	33
Emerald Lake Chale	t 58*	48*	69	53	70	49	58x	39x
Glacier House	63	40	67	46	68	45	56x	38x
*7 days only	+15	dave	mla					





# BANFF

SITUATED in the heart of the Rocky Mountains Park of Canada, a great national playground covering an area of over 2,750 square miles and plentifully supplied with trails in every direction.

At Banff the Canadian Pacific has erected a first-class mountain hotel—the Banff Springs Hotel—with dining room capable of seating 600 people at one time. (Open May 15 to September 30.)

### SWIMMING

Excellent swimming in warm sulphur water is afforded at the Hot Sulphur Springs, the Cave and Basin Bath House, and at the Banff Springs Hotel. The first-named, situated on the wooded slopes of Sulphur Mountain, at an altitude of 5,500 feet, is accessible by an excellent road from the Bow River bridge (2<sup>3</sup>/<sub>4</sub> miles) or by trail from the Banff Springs Hotel. The Cave and Basin is one mile from the bridge, and here the Government has erected a handsome \$150,000 swimming bath. The Banff Springs Hotel has its own beautiful sulphur pool, with fresh water pool adjoining and with expert masseurs in attendance at the Turkish baths attached. The temperature of this sulphur water averages 90 degrees Fahrenheit (at the Hot Springs 100 degrees).

# GOLF AND TENNIS

A nine-hole golf course (now being enlarged to eighteen holes), situated on the banks of the Bow River at the base of Mt. Rundle, is open to all visitors to Banff for a small fee. A professional player is in attendance. A tennis court is free to guests at the Banff Springs Hotel.

# BOATING

Boating facilities—rowing, canoeing and motor-boating—are available one hundred yards from the bridge. A paddle up the Bow brings one to mirror-like Lake Vermilion—one of the most beautiful lakes in the Park. A ten-mile motor-boat trip into the heart of the mountains is also offered. Another trip is up the Echo River, with two miles of excellent paddling and rowing through clear water and sylvan shade. An exciting and interesting trip can be taken by running the rapids of the Bow from Castle, sending the canoe to Castle by train. Lake Minnewanka, eight miles from Banff, affords splendid boating amidst unexcelled scenery, steam launches being also available.

# RECREATION GROUNDS-

On the shore of the Bow River, 500 yards west of the bridge, is the Government Recreation Grounds and building, with special picnic, baseball, tennis, football and cricket grounds.

# WALKING AND CLIMBING TRIPS

There are a large number of beautiful walks, trails and roads leading from Banff, offering excellent tramping outings. Bow Falls, at the junction of the Spray and Bow Rivers, and three minutes' walk from the Banff Springs Hotel, is one of the most beautiful spots in Banff. A lovely pine-canopied avenue also runs from the Bow bridge to the foot of the falls below the hotel, passing en route the fish hatchery of the Department of Fisheries. On the east side of the Bow Falls is the road which switchbacks up Tunnel Mountain, the highest point being reached by a series of short switches called the Corkscrew. It affords splendid views of the Bow Valley and the surrounding mountains.

Sulphur Mountain, a long wooded ridge rising to an elevation of 7,455 feet, at the summit of which is an observatory, and on the slopes of which is the clubhouse of the Alpine Club of Canada; Cascade Mountain, a massive giant facing the station; Mount Rundle, the sharp, pointed edge of which forms one of the most striking features of the landscape; Mount Edith, Stony Squaw, are all within easy walking distance, and afford climbs not exceeding one day.

The Animal Paddock, 11/2 miles from the town towards Lake Minnewanka, and containing buffalo, elk, moose, mountain goat and mountain sheep, the Zoo and Museum, and Sun Dance Canyon should not be omitted.

# DRIVES OR AUTOMOBILE TRIPS

Some of the walking trips mentioned may be taken by carriage or automobile. In addition, there are others that are too far for the ordinary walker. The Hoodoos (curious giant-like forms of glacial clay and gravel formed by the weathering of the rocks), Lake Minnewanka, a lake of somewhat stern beauty with a plentiful supply of fish, Bankhead and its anthracite mines, Johnston Canyon, with a fine waterfall, westward sixteen miles from Banff, and situated in the midst of a panorama of snowy peaks, and the "loop deive"—are some of these splendid driving trips.

# SADDLE-PONY TRIPS

There are over 300 miles of trail in Rocky Mountains Park, and many worth-while trips, from a day's to a fortnight's duration, can be made from Banff or Lake Louise. In addition to those which come under the head of walking or driving, the visitor may find his way, by pony, to Mystic Lake, in the heart of the Sawback range, to Ghost River and through the Indian Reservation to the town of Morley, the Kananaskis Lakes, forty-five miles south, Panther River, etc.

A particularly fine pony trip from Banff and one on which several days can profitably be spent, is that to Mount Assiniboine—the "Matterhorn of the Rockies." This can be reached via White Man's Pass and the Spray Lakes, and the return made by traversing the beautiful summit country in the vicinity of the mountain through the flowers of Simpson

Pass and along the pools and waterfalls of Healy Creek. Some of the best trout fishing in Canada may be had at the Spray Lakes.

# IND'AN POW-POW

There are a number of Indians in various reservations near Banff. An annual "pow-pow" of sports, races, etc., is held during the month of July.

# CARRIAGE, PONY AND AUTOMOBILE TARIFF AT BANFF

TO LAKE MINNEWANKA AND RETURN-

Carriage, team and driver—2 or 3 persons, 4 hours, \$8.50: 9 hours, \$11.25; 4 or 5 persons, 4 hours, \$11.25; 4 or 5 persons, 4 hours, \$11.00; 9 hours, \$18.75.

Tally-ho ceach—6 hours, 8 or more persons—from village, \$2.50 each; from Banff Springs Hotel, \$3.00 each;
Automobile—from village, \$2.25 each; from Banff Springs Hotel, \$3.00 each; \$2.75 each.

TO TUNNEL MOUNTAIN, BUFFALO PARK, CAVE AND BASIN, AND RETURN—

AND RETURN—
Carriare, team and driver—4 hours, 2 or 3 persons, \$8.50; 4 or 5 persons, \$11.00.
Tally-ho coach—4 hours, 8 or more persons, \$2.50 each.
Automobile (when open to motors)—\$2.25 each; minimum 4 persons.

TO LOOP, CAVE AND BASIN, SUNDANCE CANYON, AND RETURN-Carriage, team and driver—4 hours, 2 or 3 persons, \$8.50; 4 or 5 persons, \$11.00.
Automobile—Loop drive only, per person, \$1.25.

TO MOUNT EDITH PASS, SAWBACK, AND RETURN— Carriage, team and driver—4 hours, 2 or 3 persons, \$8 50; 4 or 5 persons, \$11.00.

Automobile-Hotel, \$3.00 each mobile-from village, \$2.50 per person; from Banff Springs

TO CAVE AND BASIN-

nd

of

ed lls

he lls he

ies

ry.

ne

ch se: ng ds n nd

by

iat

he 1e ad er-

he

In or

ke.

gh

kis ich

nibe

in ion TO CAYE AND BASIN— Livery—each way per person, 30c. Return trip, carriage, team and driver—I hour, 3 or more persons, each \$1.00. Automobile—each way per person, 30c; minimum, \$1.10.

TO UPPER HOT SPRINGS-

TO UPPER HOT SPRINGS—
Livery—one way only. Banff to Hot Springs, \$1.25 each. Hot
Springs to Banff, 75c. Return trip, carria\_e, team and driver—2 hours,
3 or more persons, \$1.50 each.
Automobile—one way, per person, \$1.10; minimum, \$3.25. Return
trip, with 15 minutes wait, per person, \$1.75; minimum, \$3.25. Special
trip to Hot Springs for party, same as one way.

TO OBSERVATORY, TOP OF SULPHUR MOUNTAIN-Saddle horse only, \$3.75.

TO BREWSTER CREEK-

18 miles by new trail; 3 days, which include one day in camp. Rates include guide, cook, pack horses; saidle horses, cooking utensile, tents and provisions. One person. \$25.00 per day; 2 persons, \$20.00 each per day; 3 or more persons, \$17.50 each per day.

OTHER AUTOMOBILE TRIPS-

Village to Bankhead and return, \$1.25 each.
From Railway Depot to any part of village north of river, 30c; south
of river, 60c. Minimum, \$1.10 in each case.
Banff Springs Hotel or village to golf links (two special trips per day)

Banff Springs Hotel or village to golf links (two special trips per day)

-each way per person, 30c.

Banff to Canmore—5-passenger car, \$9.00; round trip, \$12.00; 7
passenger car, \$12.00; round trip, \$15.00.

Banff to Johnston Creek—same as to Canmore.

Banff to Johnston Creek—same as to Canmore.

Banff to Castle and return—5-passenger car, \$6.00 per hour; 7-pas
senger car, \$7.50 per hour.

Johnston Canyon and return—Motor tally-ho, per person, \$3.50.

Any drive without specifie I destination—3-passenger car, \$6.00 per hour; 7-passenger car, \$7.50 per hour.

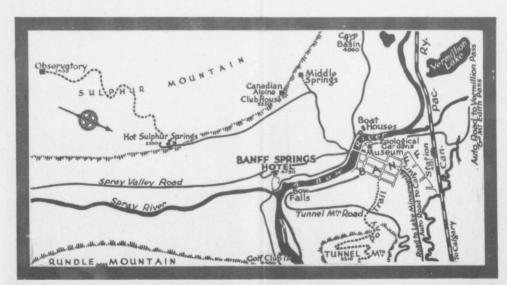
Waiting time all automobile trips—5-passenger car, \$2.25 per hour;
7-passenger car, \$2.75. Five-passenger cars with fewer than 3 persons unless otherwise mentioned, nor 7-passenger cars with fewer than 4 persons. fewer than 4 persons.


GENERAL TARIFF-

GENERAL TAKIFF—
Saddle pony rate—for first hour, \$1.25; each subsequent hour, 75c;
\$3.75 per day. Guides, 75c per hour; all day, \$5.50.
Single rigs, without driver—first hour, \$1.75; second hour, \$1.25;
each additional hour, 75c.
Single rigs, with driver—first hour or part thereof, \$2.50; second hour, \$1.75; each additional hour, \$1.25.
Two-seated carriage and driver—first hour, \$2.75; each additional hour, \$1.75; per day, 9 hours, \$1.15.

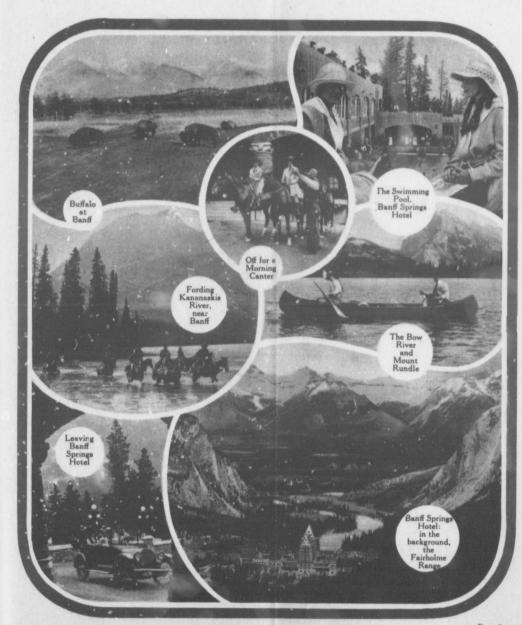
hour, \$1.75; per day, 9 hours, \$11.15.
Three-seate carria e and driver—first hour, \$4.75; second hour, \$3.00;
each additional hour, \$1.50; all day, 9 hours, \$18.75.
One day consists of 9 hours and not more than 20 miles, unless otherwise provided.
Bus between station and C. P. R. Hotel, each way, 50c. Special trap to station, 2 persons, \$1.50; 3 persons, \$2.50.
Tordinary hand bargase (not exceeding 2 pieces per person), free.
Trunks and heavy baggage, each way, 25c per piece.

The above rates (subject to alteration) are established by the Dominion Parks Branch of the Department of the Interior. Attempted overcharges should be reported to the Superintendent of Rocky Mountains Park, Banft.





Page Six



# 

# WHAT TO DO AT LAKE LOUISE

# LAKE LOUISE

THE Pearl of the Canadian Rockies (altitude 5,670 feet). "Probably the most perfect bit of scenery in the known world. A lake of the deepest and most exquisite coloring, ever changing, defying analysis, mirroring in its wonderful depths the sombre forests and cliffs that rise from its shores on either side, the gleaming white glacier and tremendous snow-crowned peaks that fill the background of the picture, and the blue sky and fleezy clouds overhead."

On the shores of the lake the Canadian Pacific operates a magnificent Chateau hotel—open from June 1st to Septem-

ber 30th.

Some there are who are satisfied to sit on the verandah of the hotel watching the marvellous kaleidoscope of color, while others are eager to be out on the trail either on foot, or on the back of a sure-footed pony. These trails are being constantly improved and extended, so that there is a wide selection from which to choose. The hotel itself occupies a very large area and has recently been greatly enlarged. No more beautiful spot and no more comfortable hotel could be chosen by anyone wishing to make either a short or long stay in the Canadian Pacific Rockies. The hotel has 260 bedrooms.

# LAKE LOUISE PROMENADE

Along the westerly shores of Lake Louise to the boat landing (distance, 11/4 miles), a delightful walk along a level trail with splendid views of Castle Crags, Mount Lefroy and Mount Victoria.

# LAKES IN THE CLOUDS AND BIG BEEHIVE

The trail leaves the west end of the Chateau and rises gradually to Mirror Lake (altitude, 6,650 feet), thence upward to Lake Agnes (altitude, 6,875 feet). There are beautiful views on the way up, and the trail is excellent. (Round-trip distance is five miles; time, two and one-half hours.) A charming tea house has recently been established on the shore of Lake Agnes. The trail is now continued around Lake Agnes and up a zigzag path to the Observation House on the Big Beehive.

# LITTLE BEEHIVE AND MOUNT ST. PIRAN

After reaching Lake Agnes by the trail described above, follow the path behind the Shelter Cabin for a quarter of a mile. Here the trail forks, and the left branch may be followed to the summit of Mount St. Piran (altitude, 8,681 feet), or the right branch to the summit of the Little Beehive. From either summit splendid views of the Bow Valley are obtained. Round trip, ten miles (time, six hours).

# UPPER GLACIER TRAIL

This leaves the trail to the Lakes in the Clouds at Mirror Lake, and continues along the side of the mountain to Looknout Point, situated about one thousand feet above Lake Louise. The trail then descends gently to the level of the Lower Glacier trail and the visitor may continue on towards the wall of Victoria or return to the Chateau. Distance from the wall of Victoria to the Chateau, four miles.

# SADDLEBACK CABIN

Crossing the bridge over Lake Louise Creek, the trail rises rapidly on the slopes of Mount Fairview to the Saddle-back. From this point Mount Saddleback and Mount Fairview (altitude, 9,001 feet) are easy of access. Round-trip distance to the cabin is six miles (time, four hours). The view of Paradise Valley and Mount Temple, from the Saddle-back, is one of the finest in the Rockies. The return trip may be varied by going by a steep, zigzag trail via Sheol Valley to the Paradise Valley trail and thence to Lake Louise.

# VICTORIA AND LEFROY GLACIERS

The path along the shore of Lake Louise may be taken to the Victoria and Lefroy glaciers, distant four miles. Parties should not venture out on the ice unless properly equipped, and, indeed, the services of a guide are recommended to point out the peculiar ice formations. The hanging glaciers of Mounts Lefroy and Victoria are impressive in their grandeur. The glacier is 200 to 250 feet thick. The summit of Mount Victoria is five miles in an air line from the Chateau.

# MORAINE LAKE AND VALLEY OF THE TEN PEAKS

Automobiles run daily to Moraine Lake (distant nine miles), situated in the deeply impressive Valley of the Ten Peaks. From the road one sees an interesting rock formation known as the Tower of Babel. For the past few summers a small permanent tea house and camp for anglers has been maintained on the shores of Moraine Lake.

# PARADISE VALLEY

Ponies may be taken up Paradise Valley, via either the Saddleback and Sheol Valley, or via the low trail. The journey is continued up the valley to a short branch trail leading to the Giant's Steps, a step-like rock formation over which the water glides in silver sheets. The journey may then be continued across the valley to Lake Annette (altitude, 6,500 feet), a tiny emerald sheet of water on the side of Mount Temple, and thence back to Lake Louise—distance, thirteen miles; and the journey, eight hours.

# SENTINEL PASS

Via either the high or low route, Paradise Valley, thence to the Giant's Steps and across the valley to Sentinel Pass (altitude, 8,556 feet). The descent is then made through Lodge Valley, past the Minnestimma Lakes, to the Valley of the Ten Peaks. Return to the Chateau by the carriage road.

# CONSOLATION LAKE

Leave the Chateau in the morning by automobile or carriage for Moraine Lake. From here the journey may be continued to Consolation Lake, distant about three miles. The waters of the lake contain a plentiful supply of cut-throat trout, a vigorous fish which takes the fly in July and August. The waters of these regions are re-stocked from the hatchery at Banff.

# LAKE O'HARA

was considered so beautiful by the great artist, John S. Sargent, that he spent ten days painting, one recent summer. By sending ponies ahead from Lake Louise to Hector and taking train to that station, the trip to this lake may be made in a day. But so beautiful is this Alpine region that two days are little enough. There are several excellent camping grounds, and arrangements for camping outfit and guides can be made at the Chateau.

# ALONG THE PIPESTONE

An excellent trail north of the Bow River from Lake Louise-along the valley of the Pipestone River, leads to an Alpine Lake discovered three years ago to be full of trout eager for the fly. The camping ground is nineteen miles from Lake Louise station, so that guides, ponies and outfit are recom-mended for those who wish to fish. The season opens on July lst. The lake is in an Alpine meadow amid high glacial surroundings of spectacular grandeur and beauty. On the return journey a magnificent view is afforded of the group of peaks which form a chalice for Lake Louise itself.

# SWISS GUIDES

are attached to the Chateau Lake Louise for those who wish to visit the glaciers, climb mountains, or make some of the more strenuous trips through the passes. As they are greatly in demand, it is advisable to make arrangements well in advance. Rates, \$6.00 per day.

# CARRIAGE AND PONY TARIFF AT LAKE LOUISE

CARRIAGE DRIVES— To Moraine Lake—half day, \$3.00. Between Lake Louise Station and Lake Louise, 75c each way. SADDLE TRIPS— DADDLE TRIPS—
Pony to Lakes Mirror and Agnes and return—3 hours, \$1.75,
To Lakes Mirror and Agnes and Glacier via Grandview Trail—round
trip, \$2.50 to \$1.75,
To Lakes Mirror and Agnes and Glacier via Grandview Trail—round

trip, 32.50.

To Lakes Mirror and Agnes, thence to Glacier and return to hotel, \$2.50, additional time of ponies at rate of 75c per hour.

To Lakes Mirror and Agnes and top of Mount St. Piran—6 hours,

Te Lakes Mirror and Agnes and top of Mount St. Piran—o nours, 53.75.
To Victoria Glacier—4 hours, \$2.50.
To Saddleback—5 hours, 33.00.
To Saddleback—5 hours, 33.00 Lakes and Lower Paradise Valley, returning by trail or carriage road—1 day, \$3.75.
The same trip as the last, including Giant Step Falls, Horseshoe Guar and Lake Annetts, returning by trail or carriage road—2 days, 47.

37.50.

The same trip as the last, but including Sentinel Pass, Larch Valley, Moraine Lake, returning by trail or carriage road—3 days, \$11.25.

To Moraine Lake—I day, \$3.75.

To Moraine Lake—I day, \$3.75.

To Moraine Lake—Valley of the Ten Peaks, Wenkchemna Pass and Lake—2 days, \$7.50.

To Lake O'Hara and return from Hector—i day, \$3.75.

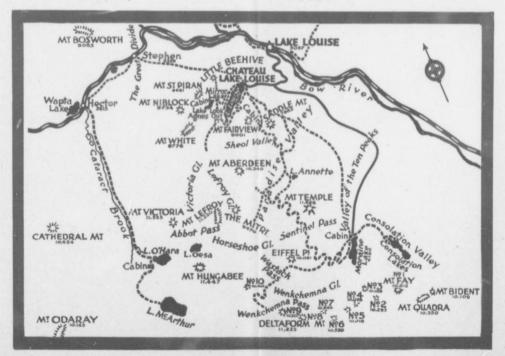
To Fratruigan Lake—I day, \$3.75.


To Pitarnigan Lake—I day, \$3.75.

GENERAL TARIFF—
Two-seated carriags, team and deligence to the carriage of the carri


GENERAL TARIFF—
Two-seated carriage, team and driver—per hour, \$2.75; each additional hour, \$1.75; all day, 9 hours, \$11.15.
Three-seated carriage, team and driver—per hour, \$4.75; second hour, \$3.00; each additional hour, \$1.50; per day, 9 hours, \$18.75.
Guide with horse, \$5.50 per day. Pack horse per day, \$3.00.
Motor car line between station and C. P. R. Hotel—each way, 50c.
Trunks and heavy bagagae—each way, 25c per piece.
Small hand bags (not exceeding two per person), free.

The above rates subject to alteration. See foot-note under Banff, page 5.













# FIELD

ESTLING at the foot of Mount Stephen, a giant that towers 6,500 feet above the railway and the Kicking Horse River, Field is the stopping-off point for Emerald Lake, the famous Yoho Valley, and Yoho Park (area 560 square miles.)

# EMERALD LAKE

An excellent carriage road crosses the Kicking Horse River at Field to the base of Mount Burgess, and leads through a forest of balsam and spruce to Emerald Lake, seven miles distant. This beautiful lake, of most exquisite coloring and sublimity of surroundings, lies placid under the protection of Mount Wapta, Mount Burgess and Mount President. It is well stocked with fish and its vicinity affords many charming excursions on foot. A picturesque two-story log chalet has been erected on the shores of the lake, and is operated by the Canadian Pacific. Here the tourist may break his journey en route to the Yoho Valley. (Open July 1st to September 15th. American plan.)

# TAKAKKAW FALLS

From Emerald Lake an excellent trail leads up through forests to the Yoho Pass (altitude, 6,000 feet), where it is joined by the trail from Field over Mount Burgess. Reaching the summit by pony, a wonderful view is obtained. Summit Lake, a small but beautifully colored lake, is passed, and thence descent is made into the Yoho Valley, the objective being Takakkaw Falls. These wonderful falls have a sheer drop of 1,200 feet, forming one high ribbon of water descending from precipitous cliffs in clouds of foam. (Distance, Emerald Lake to Takakkaw, six miles.)

(It is probable that beginning this summer a permanent camp will be operated in the Yoho Valley by the Brewster

Transport Company.)

# YOHO GLACIER

From Takakkaw a trail can be taken into the upper part of the valley, past Laughing Falls and the Twin Falls (two vast columns of water that drop almost perpendicularly) to the Yoho and President glaciers and the Waputik ice field. The Yoho Glacier is one of the most interesting in the Canadian Rockies, and is highly picturesque. It usually ends in a very beautiful ice arch, from which a stream gushes with great violence. A splendid side trip can be made up the Little Yoho to one of the former camps of the Alpine Club of Canada. The return can be made by a higher trail, which goes part way up Yoho Peak, and a wonderful panorama is afforded of the entire Yoho Valley, the Cathedral Range across the Kicking Horse Valley, and the Wapta and Daly glaciers.

# YOHO ROAD

An alternative route from Field to the Yoho Valley is by carriage road. This is one of the finest long drives in the Rockies (round-trip distance, twenty-two miles). The road crossing the Kicking Horse River follows the milky glacierfed stream to where it joins the Yoho River, near the entrance of the valley at Mount Field, round which it swings and up the valley until some precipitous cliffs are reached. Up these it zigzags to a higher level, ending a short distance past the Takakkaw Falls. The sthrou Balfo mas I Bow stream most Glacia CARI FIELL Tivia N. head. Of \$3.75; 4 or 5 R.

minute

person R

via Na day, 9 To

Natura

MI

# **BURGESS PASS**

Yet another route to the Yoho Valley is over the Burgess Pass. The pony trail from Field rises up the wooded slopes of Mount Burgess to the pass (altitude, 7,150 feet), from which a magnificent panoramic view of the surrounding mountain ranges may be obtained. Continuing along the slopes of Mount Wapta the trail is almost level until the Yoho Pass is reached, whence descent is made to either Takakkaw Falls or to Emerald Lake.

# OTTERTAIL ROAD

A delightful drive from Field along the old grade, the round-trip distance being sixteen miles to the Ottertail Valley, up which a magnificent view of the triple-headed Mount Goodsir may be had.

# FOSSIL BEDS

The famous Mount Stephen fossil beds are reached from Field by a pony trail which rises to an elevation of 6,000 feet above the sea level. The fossil beds are over 2,000 feet in thickness.

# DENNIS AND DUCHESNAY PASSES

A very fine one-day climbing trip, commencing at Field, and traversing the gap (Dennis Pass) between Mount Stephen and Mount Dennis, and from there to Duchesnay Pass. The descent is made to a beautiful valley under the shadow of the precipitous crags of Mount Odaray, the valley being followed until the Lake O'Hara trail is reached. The climber should not fail to pay a visit to the lake, one of the most beautiful in the Rocky Mountains. The return to the railway (distant eight miles) from Lake O'Hara, is made by way of an excellent trail to Hector Station. From here, Field may be reached by train or, better still, by walking down the old grade until the Yoho Road connection is reached.

# UPPER BOW LAKE

One trip that will especially appeal to the enthusiastic Alpine climber is that from the Yoho Valley to Upper Bow Lake. This lake is a source of the Bow River, and lies at a distance of about nineteen miles northwest from Lake Louise as the crow flies, at an altitude of 6,400 feet above sea level. This trip, however, should not be undertaken by anyone unacquainted with glacier-climbing conditions. There are a number of crevasses to be crossed, especially if the trip is made late in the season, and a Swiss guide should be taken:

Page Fourteen

The route from the Yoho Valley is roughly northeast. The valley is followed up to the forefoot of the Yoho Glacier, through the meadows above the left side, and then up the Balfour Glacier. The Vulture Col is then crossed to Christmas Peak, or St. Nicholas, to the right-hand branch of the Bow Glacier, from which descent is made by canyon and stream to the upper end of Upper Bow Lake. This makes a most interesting and delightful trip, the time from Yoho Glacier to the lake occupying about one day's tramp and climb.

# CARRIAGE AND PONY TARIFF IN YOHO PARK FIELD TO EMERALD LAKE-

Transfer (train time only), per person, each way—direct route, \$1.00; via Natural Bridge, \$1.25. Hand baggage free; extra, two pieces per head. 22c. Trunks, 30c each.
One-way trip, carrises, team and driver—direct route. 2 or 3 persons, 33.75; 4 or 5 persons, \$6.25. Via Natural Bridge—2 or 3 persons, \$4.50; 4 or 5 persons, \$7.50

4 or 5 persons, \$7.50

Round frip, carriage, team and driver—via direct route, with 20minute stop at Emerald Lake, \$6.50. Automobile, direct route, per
person, \$2.55. Return via Natural Bridge, \$2.50.

Round trip, carriage, team and driver—half-day, 4 hours, one way
via Natural Bridge, 2 or 3 persons, \$7.00. 4 or 5 persons, \$10.50. Full
day, 9 hours, 2 or 3 persons, \$12.00; 4 or 5 persons, \$15.00.

Tally-ho coach—Field to Emerald Lake and return. one way via
Natural Bridge, 4 hours, each person, \$2.20.

Field to Ottertail Bridge and return, carriage, team and driver—
3 hours, 2 or 3 persons, 36.25; 4 or 5 persons, 99.00.
Field to Takakkaw Falls, carriage, team and driver—9 hours, 2 or
3 persons, \$12.00; 4 or 5 persons, \$15.00.
Field to Takakkaw Falls—taily-ho coach, 9 hours, each, \$3.00.
Field to Monarch Cabins—1, 2 or 3 persons, \$3.00; 4 or more, \$1.00

sach.
Field to Look-Out via Emerald Lake and return—Carriage to Emerald
Lake, pony beyond, each person, \$6.00. To Look Out via Burgess and
return—Carriage to Emerald Lake, pony beyond, each person, \$6.50.
Guiće accompanies each trip, but no charge is made when accompanying
3 or more persons.

Field to Natural Bridge and return—two hours, 2 or 3 persons, \$4.50; 4 or 5 persons, \$7.50.

SADDLE PONY TRIPS-

SADDLE PONY TRIPS—
Field to Fossil Beds and return—4 hours, \$2.25.
Field to Emerald Lake, via Burgess Paise and return by road—one day, \$3.75. Stopping overnight at Chalet, \$5.00.
Field to Takakkaw Falls and return—all day, \$3.50.
Field to Takakkaw Falls and return—all day, \$3.50.
Emerald Lake to Takakkaw Falls and return—one day, via trail, \$3.50. Two days, one way via trail, \$7.00.
Takakkaw Falls to Twin Falls and return—1 day, \$3.50.
Takakkaw Falls to Twin Falls and Emerald Lake —2 days, \$7.00.
Emerald to Twin Falls and return—2 days, wix trail, \$7.00.
Emerald take to Lock-Out Point and return trail, \$7.00.

Emerald to Twin Falls and return—2 days, via trail, \$7.00.
Emerald Lake to Look-Out Point and return to Field via Burgess
Pass and Yoho Road—1 day, \$3.50.
Field to Lake McArthur and Lake O'Hara via Ottertail trail, and
return via Hector trail—2 days, \$7.00, same trip. 3 days, \$10.50. Field to
Lake O'Hara and return wis Hector—2 days, \$7.00.
Hector to Lake O'Hara and return—1 day, \$3.50. Ponies going
light from Field to Hector and return, \$1.65 each.
Field to Leanchoil and return—2 days, \$7.00.
Field to Emerald via road—one way only, \$1.50. Via Natural
Bridge and return via road, \$3.00.
Emerald Lake to Fossil Beds and return—all day, \$3.50.
Field to Shebrook Lake and return—1 day, \$3.25.

GENERAL TARIFF-

Saddle pony—first hour, \$1.25; each additional hour, 75c; per day of 9 hours, \$3.75. Guides, with pony, \$1.00 per hour; \$6.00 per day of

of 9 hours, \$3.75. Guides, with pony, \$1.00 per hour; \$0.00 per usy 50 hours.

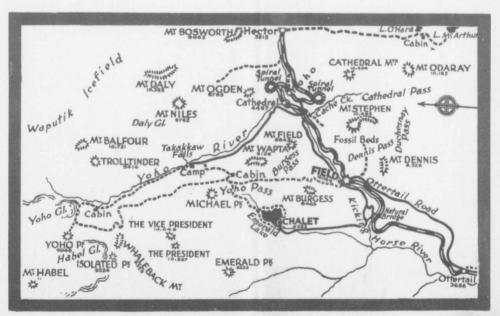
Single rigs without driver—first hour, \$2.00; second hour, \$1.25; each additional hour, \$1.50; all day, 9 hours, \$6.00. With driver, first hour, \$2.50; second hour, \$1.50; each additional hour, \$1.90. All day, 9 hours, \$9.90.

Two-seated carriage with driver—first hour, \$2.75; each additional hour, \$1.75; all day, 9 hours, \$12.00.

Three-seated carriage with driver—first hour, \$4.50; second hour, \$1.50; all day, 9 hours, \$15.00.


St. Automobiles—per hour, \$1.90, all day, 9 hours, \$15.00 per hour, \$1.00; each additional hour, \$1.50; all day, 9 hours, \$1.50 per hour, \$1.50; all day, 9 hours, \$1.50 per hour, \$1.50; all day, 9 hours, \$1.50 per hour, \$1.50; all day, 9 hours, \$1.50; per hour, \$1.50; per hour

The above rates subject to alteration. See foot note under Banff, page 5.





Page Sixteen



John

# 安軍 化化工工作的 不 軍 化 化工工工作 不 WHAT TO DO AT GLACIER

# GLACIER

N the heart of the Selkirks, an admirable centre for Alpine climbing. There are two very fine glaciers within easy reach of the hotel—one, indeed, the Illecillewaet Glacier, may be said to be in the yard of the Canadian Pacific Hotel. Clacier Park covers 468 square miles and is a Paradise for those in search of Alpine flowers—over 500 varieties blooming every summer. Glacier House, the Canadian Pacific Hotel, is open July 1st to September 15th. (American plan). Sir Donald (10,808 feet) rises, a naked and abrupt pyramid.

to a height of a mile and a quarter above the railway. This stately monolith was named after the late Sir Donald Smith (Lord Strathcona), one of the promoters of the Canadian Pacific Railway. Farther to the left are sharp peaks—Uto, Eagle, Avalanche and Macdonald-second only to Sir Donald Rogers Pass and the snowy Hermit Range, the most prominent peaks of which are called the Swiss Peaks, are in full view. Again, to the left, at the west end of the Hermit Range on the south side of Bear Creek, comes Cheops, so named after the Great Pyramid, the tomb of the Pharaoh Shufu (Cheops), who lived about 3,700 B. C.; and in the foreground, and far down among the trees, the Illecillewaet glistens across the valley.

# GREAT ILLECILLEWAET GLACIER

Less than two miles from the hotel and tumbling from an altitude of 9,000 feet on the sky line, to 4,800 feet at the forefoot, this glacier covers ten square miles and is easily reached in one hour by way of an excellent trail. The return trip may be taken along the alternative trail on the east bank of the Illecillewaet River.

# ASULKAN VALLEY AND GLACIER

(Altitude, 4,100 to 6,000 feet.) The trail branches off the main great glacier trail one-quarter of a mile from the hotel, and crossing the Asulkan Brook, climbs up the east side of the valley to the forefoot of the Asulkan Glacier, distant four miles from the hotel. This is one of the most beautiful valleys in the Selkirks

# MARION LAKE, OBSERVATION POINT AND THE ABBOTT ALP

The trail leaves the rear of the hotel (altitude, 4.093 feet) and climbe gradually up the alopes of Mount Abbott to Marion Lake (altitude, 5,666 feet). The lake can be reached in less than an hour and a half. In the early morning a beautiful reflection of the Hermit Range is to be seen on the surface of the lake. At Marion Lake the trail forks, the right trail going to Observation Point (altitude, 5,750 feet), distant about one hundred yards away, from which a splendid panorama of Rogers Pass is to be had. The trail branching to the left leads to the Abbott Alp, a beautiful grassy upland. From here a splendid view of the Dawson Range can be had.

# GLACIER CREST

A path branches from the Asulkan trail, a short distance from the first bridge, and climbs, corkscrew fashion, to Glacier Crest (altitude, 7,419 feet), commanding the Illecillewaet Glacier, with its crevasses, seracs, and moraines.

# CASCADE SUMMERHOUSE

Starting from the Swiss guides' Chalet, a path leads up the lower slopes of Mount Avalanche to the Cascade Summerhouse, perched at an altitude of 5,252 feet.

From this point the cascade tumbles in a series of leaps to a distance of 1,200 feet. Still higher up one may go to Avalanche Crest (altitude, 7,855 feet). A magnificent view of the Bonney Ridge and glacier may be had from this point.

# ROGERS PASS

The summit of the Selkirk Range as formerly crossed by the railway (altitude, 4,351 feet), is reached by a pony trail. Here the stupendous precipices of Mount Tupper (altitude, 9,229 feet) may be seen to advantage. The trail to the Rogers amphitheatre may be taken from this point, and the cabin there used as a base for exploring and climbing.

# BEAR CREEK

This beautiful little valley is directly opposite Rogers Pass Summit and cnds in the Baloo Pass, distant three miles. Beautiful waterfalls deck the sides of the valley, the upper reaches of which are carpeted with flowers. The journey may be continued over the Baloo Pass to the Nakimu Caves, the Cougar Valley trail and road to the hotel, which is distant five and one-half miles from the Baloo Pass.

# NAKIMU CAVES

With beautiful interior marble markings, situated on the lower slopes of Mount Cheops, in the Cougar Valley, are reached by an excellent carriage road and pony trail, the distance from Glacier House being five miles. Parties may arrange to take lunch and have same at the cabin, situated at the caves. Energetic walkers will find it worth while to continue on the trail over the Baloo Pass, returning to the hotel by Rogers Pass.

ASULKAN VALLEY AND GLACIER TO ASULKAN PASS The Asulkan Pass (altitude, 7,710 feet) may be reached by an easy one-day trip across the glacier. The view of the Dawson Range from the pass is beautiful.

# A DAY ON THE GREAT GLACIER

The formation of crevasses, seracs, moulins, etc., may best be studied by spending a day with a Swiss guide on the great glacier. Perley Rock may also be visited and the great crags of Mount Sir Donald viewed from this vantage point.

# THE DOG TOOTH MOUNTAINS AND CANYON CREEK VALLEY The opening of a trail from Glacier House to the Beaver

The opening of a trail from Glacier House to the Beaver River, and the erection of bridges over the Beaver River and Grizzly Creek, has made possible the ascent of the Dog Tooth Mountains, a beautiful range to the west of Golden. The route along the bottom of Grizzly Creek is easy; thence it ascends by gentle gradients to the pass over the Dog Tooth Range, which, though above the timber line, is low and cuite accessible. Open park lands extend from the pass to Canyon Creek Valley, where the beautiful meadows make an ideal camping ground. From the peaks on one side there is a

fine view of the Columbia Valley towards Golden; from those on the other, of the Spillimacheen Mountains, while back across the Beaver Valley are seen the more familiar snow-clad giants of the Selkirks. The trip from Glacier House to Canyon Creek Valley and back can be made in three days. It is expected that the extension of the trail to Golden will shortly be carried through by the British Columbia Government.

ASULKAN PASS
And return, via Swanzy Glacier and Lily Pass (altitude, 8,228 feet), a long, but splendid trip, traversing many glaciers. The route may be reversed by making the trip via the summit of Mount Abbott and rear slope of the Rampart.

UTO AND EAGLE PASSES

A circuit of Eagle Peak, making the trip via the pass between Uto Peak and Mount Sir Donald, and the return by the pass between Eagle Peak and Mount Avalanche. Imposing views of the northwest ridge of Mount Sir Donald and of the whole Beaver Valley.

MOUNTS ABBOTT AND AFTON

(Altitudes, 8.081 and 8.425 feet.) A delightful one-day climb, with splendid views of the Mount Bonney Region.

CASTOR AND POLLUX

(Altitudes, 9,108 and 9,176 feet.) The twin peaks may be climbed via Asulkan Valley and Glacier. They present no difficulty to a well-equipped party.

MOUNT GRIZZLY

The trail may be taken to Rogers Pass Summit and from there a short walk via Bear Creek Valley leads to the actual climb. From the summit the view northward reveals the monarch of the Selkirks, Mount Sir Sanford (altitude, 11,590 feet), while to the northeast may be seen the gigantic escarpment of the Rocky Mountains.

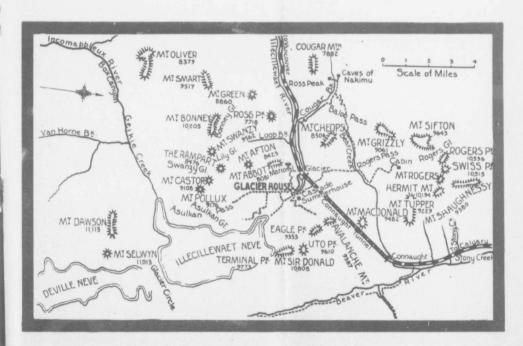
Note:—Swiss Guides are stationed at the Hotel and are available for the service of tourists for the fee of \$6.00 per day. The guides provide rope, ice axes, etc., and visitors intending to climb should be equipped with stout boots, well natled.


# GLACIER CARRIAGE, PONY AND AUTOMOBILE TARIFF

AUTOMOBILE TARIFF


Transfer, station to hotel (train times only)—each way, 50e.
Heavy baggage, 25e: hand baggage (two pieces per person), free
Transfer fourse to end of road to Caves, and return—carriage,
tean-200 and driver, 2 or 3 persons, 37.00.4 or 5 persons, \$10.50. Automobile,
25.30 and driver, 2 or 3 persons, 2 fr.00.4 or 5 persons, \$10.50. Automobile,
25.30 and 25.30 persons per 3-passenger car and 5
persons per 7-passenger car.
Great Glacier and return—time 2 hours, \$2.50.
Assilian Glacier and return—time 4 hours, \$2.50.
Marion Lake and return—time 4 hours, \$2.50.
Overlook and Mount Abbott and return—all day, \$3.50.
To Nakimu Caves—All day, \$3.50.
Riding skirts or rain coats rented at 50e per day.
Saddle ponies—first hour, \$1.25; succeeding hours, 75c each; per day
of 9 hours, \$3.50.
Guide with pony—per hour, \$1.00; per day, \$6.00.
General Automobile Tariff—same as at Field.

The above rates subject to alteration. See foot-note under Banff, page 5.





Page Twenty





Mou Big





# FISHING IN THE CANADIAN PACIFIC ROCKIES

THERE are many spots in the Canadian Pacific Rockies where the angler is assured of excellent fishing. Some of the principal fishing waters are indicated in the following brief survey.

# BANFF

Six game fish have their habitat in the waters of the Banff National Park—the Cut-Throat Trout, the Lake Trout, the Dolly Varden, the Bull Trout, Brook Trout and the Rocky Mountain Whitefish. Any point on the Bow River upstream for several miles from the bridge at Banff affords Dolly Varden and Bull Trout. The Vermilion Lakes, half a mile from the boat house, and Forty-Mile Creek, a beautiful stream that joins the Bow River at Banff, can be profitably fished. A little farther afield, the Bow River offers capital fishing.

A favorite and delightful trip is by cance from Castle station, down this lovely river to Banff, fishing the various pools for Cut-Throat Trout, etc. Castle is seventeen miles by rail west of Banff and can also be conveniently reached over the splendid new motor highway. There are fine camping sites along the route. Canoes can be taken by train from Banff and easily carried the short distance necessary to the river at Castle.

In the opposite direction, on the Bow River from Banff to its junction with the Kananaskis River at Seebe, are deep pools and eddies, where good fishing is obtainable, but only good cance men should attempt this trip.

Lake Minnewanka, or Devil's Lake, eight miles from Banff and easily reached by auto or driving over a good road, affords fine fishing for Lake Trout, which reach an uncommon size. The usual method of taking these fish is by trolling. A comfortable chalet is located on the shore of the lake at the end of the road.

Mystic Lake, seventeen miles from Banff, drains into Forty-Mile Creek. It is reached by pony trail via Mount Edith Pass. The best fishing is usually found near the mouth of the glacial spring which enters the lake. While the varieties of fish offered do not run to any large size, they will blite greedily.

Seven miles beyond Mystic Lake are the Sawback Lakes, where there is also very good fishing to be had for Cut-Throat and Dolly Varden Trout.

Spray River joins the Bow at Banff. At the Falls, about eight miles up stream, the fishing begins and continues right to the Spray Lakes, twenty miles further. August is the best time to fish this water. Fly and spinner will prove successful lures for fine sport.

The Spray Lakes are twenty-eight miles from Banff, over a good pony trail, which for a great part of the distance follows closely the windings of the enchanting Spray River. Cut-Throat, Silver and Dolly Varden Trout run to a large size both in the lakes and in the several streams entering into and running out of them. July and August are the best

fly-fishing months. Rocky Mountain Whitefish are also plentiful. Very large trout are caught in the Lower Kananaskis Lake, reached by way of the Spray Lakes from Banff or up through the Kananaskis River Valley from Morley.

Information in detail in regard to fishing at Banff can be obtained from the Fishing Inspector at the office of the Super-intendent of the Park.

### LAKE LOUISE

In the upper waters of the Pipestone River, reached by pack trail from Lake Louise, there are many pools and several lakes yielding fine sport for the fly fisherman. At times there is also reasonably good fishing in this stream quite close to Lake Louise station.

There is good fishing to be had in Consolation Lake, three miles beyond Moraine Lake, where some English ladies maintain a summer camp. Here there are plenty of Cut-Throat Trout, which take the fly freely.

Upper Bow Lake is up in the Glacial Belt, and the largest fish of their kind are to be found here—Cut-Throat, Dolly Varden and Silver Trout. Spinner, minnow or beef will tempt the big fellows, though in the Bow River fly can be used for the Cut-Throat. After the Spring freshets are over is the only time worth trying. It takes about two days from Lake Louise over pony trail to reach this lake.

A splendid trip, occupying about a week and combining excellent fishing with rare scenic attractions, can be made by following the trail up the Ptarmigan Valley to the foot of Mount Richardson, a distance of about nine miles from Chateau Lake Louise. Cross from there over to head of the Little Pipestone River, about seven miles, where the fishing really commences. Continue along to camp on the main Pipestone River—six miles. The Pipestone can then be followed up fifteen miles to its head waters, which gives access to a chain of beautiful lakes abounding with large, gamy Cut-Throat Trout, ranging up to five pounds in weight. They will take the fly quite readily.

If a more extended outing than the foregoing is desired, follow up Molar Creek, which runs into the Pipestone River from the west at junction of Little Pipestone with the main river, skirt Mount Hector, viewing the Hector Glacier and return by way of the Bow River to Lake Louise. This extension covers an additional thirty-five miles of incomparably grand and beautiful scenery with further good fishing possibilities. Hector, or Lower Bow Lake, may also be visited as an offshoot of this trip.

# FIELD, B. C.

Emerald Lake (seven miles from Field over a good road) should not be overlooked by the angler. The fishing there at times affords very good sport. Accommodation at Emerald Lake Chalet. Skiffs available.

# REVELSTOKE, B. C.

The fishing in this district is best in the Spring and Fall, especially the latter. While there are one or two fishing grounds only a short distance from the city, the best are

about ha locally, a ing the runs thro the north In Cherry or by tra Jordan F the home and Cut-

and the same of the last

Halfwa from the flow into found he miles wes on these from the available. a so-calle

Columl Revelstol up the riv red fish, v to be the come up

At the of Lake I for the a Canadian

Shuswa varieties Columbia Cut-Thro locked Sa

Skiffs a rates. G There a Lakes in

During fish do no deep troll high as to to about

Another The fishin in this vic accommod be hired fi

A numl

Shuswaj lith Lake, from eight lakes are t small creek

Practice various w wagon tra Dolly Var about half a day's journey. Pack horses, readily obtained locally, are the usual and most satisfactory method of reaching the fishing haunts. In the Illecillewaet River, which runs through the east end of the city and then strikes towards the northeast, there are Brook, Mountain and Rainbow Trout. In Cherry Creek, five miles east of the city, over a good trail or by train, Mountain and Rainbow Trout are found. The Jordan River, some six miles from the city, is particularly the home of the Dolly Varden, but there are also Rainbow and Cut-Throat Trout.

Halfway Creek and Goose Creek are about fourteen miles from the city, over a very good trail. Both these creeks flow into the Jordan River. The same kind of fish are found here. Lake Griffin and Three Valley Lake are a few miles west of the city, reached by train. There are no boats on these lakes for hire, but they can generally be borrowed from the local railway hands. There are rafts, too, usually available. The fishing includes Cut-Throat, Gray Trout and a so-called Nipigon Trout, which is in reality a Rainbow.

Columbia River—This river runs through the city of Revelstoke from the north. In the fall Salmon Trout come up the river and can be taken by using live bait with a small red fish, which runs up from the Arrow Lakes. This appears to be the only method used. The trout, however, having come up the river to spawn, are generally in poor condition.

# SICAMOUS, B. C.

At the head of the celebrated Shuswap I akes and the foot of Lake Mara is a fine fishing centre, affording wide scope for the activities of the angler. Make headquarters at the Canadian Pacific Railway's hotel, adjoining station.

Shuswap Lake has the reputation of containing more varieties of trout and other fish than any water in British Columbia. There are Lake, Silver, Gray, Salmon, Rainbow, Cut-Throat and Dolly Varden Trout and Steelhead and Land-locked Salmon.

Skiffs and small motor launches can be hired at reasonable rates. Guides are also available.

There are several rivers and creeks running into the Shuswap Lakes in which the fishing is good. It is best, however, to fish at the mouth of these streams.

During the hot summer months, July and August. when is do not take a fly readily, the best method to follow is deep trolling. The Steelheads are very gamy and run as high as twenty pounds. The Grey and Silver Trout run up to about fifteen pounds.

# SALMON ARM, B. C.

Another point from which one may fish the Shuswap Lakes. The fishing is similar to that at Sicamous. The fly fishing in this vicinity is good only during the month of June. Hotel accommodation available. Motor launches and skiffs can be hired from private parties at reasonable rates.

# CHASE, B. C.

A number of good fishing waters can be readily reached from this point, the chief of which are:

Shuswap Lake, one mile; Adams Lake, seven miles; Nincolith Lake, four miles; as well as several small unnamed lakes from eight to ten miles away. Emptying into the different lakes are the Adams and South Thompson Rivers and several small creeks.

Practically the same varieties of fish are found in the various waters mentioned, all of which can be reached by wagon trail. These varieties are: Kamloops Trout, Silver, Dolly Varden, Cut-Throat and Rainbow Trout. The Kam-

loops Trout run as high as seven or eight pounds and the Silver and Dolly Varden up to fourteen or fifteen pounds.

# KAMLOOPS, B. C.

One of the best centres that there are for the fly fisherman. There are several fine fishing waters within convenient reach by automobile.

Fish Lake, twenty-two miles to the south, is reached by an excellent motor road which runs directly to the lake at point where "Rainbow Lodge" is located. Here comfortable rooms and good board and use of boat can be obtained at a moderate rate. It is advisable to write in advance to proprietor of the Lodge, Mr. Robt. Cowan, Fish Lake, Kamloops, B, C., for reservation, as there are only a limited number of boats on the lake.

In Fish Lake there are Rainbow and Cut-Throat Trout. The fishing is best in June and July and again in September and October. It is not as good in August except in the late evening. There is a limit of twenty fish per day for each person and a size limit of ten inches.

Paul Lake lies about twelve miles northeast of Kamloops and is reached by automobile. Conditions are very similar to Fish Lake, but the fish do not take a fly as freely. They can, however, always be taken on a troll or by spinning. Rainbow, Cut-Throat and Lake Trout are found in Paul Lake.

Penanton Lake lies about eighteen miles southwest of Kamloops and is reached by a good motor road. Boats can be hired at the lake. The varieties of fish are the same as in Fish and Paul Lakes.

Thompson River—this river flows through the city, but the fishing is not good until one gets a little way out, either to the east or west.

Fish to be had are sea-run Rainbows, Cut-Throat, Dolly Varden and the Celebrated Thompson River or Kamloops Trout.

There are a number of hotels in Kamloops, and usual needs of the angler in the way of equipment, etc., can be met locally. Automobiles can be hired on reasonable terms and motor-boats rented.

There are no regular local guides, but automobile drivers are nearly all keen fishermen and usually know where the fish are taking best.

# SAVONA, B. C.

Situated at the junction of Tranquille or Kamloops Lake and the Thompson River. The same kinds of fish are to be found as at Kamloops. There is particularly good trolling where the lake flows into the river.

# WALLACHIN, B. C.

Seven miles west of Savona, is perhaps the best point from which to fish the Thompson River. The town is about three quarters of a mile from the river. Hotel accommodation available.

Fishing is the same as at Savona and other places along the river.

As the river is very rapid here it will be found necessary to wade. There are innumerable pools, but the best fishing is to be had in the very swift water on the north side of the river.

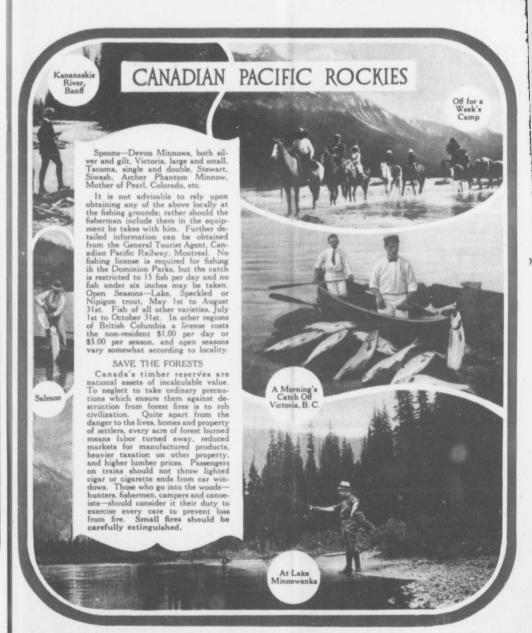
The Thompson River can be fished from several places where conditions are favorable and there is accommodation to be had, the principal of which are:

### ASHCROFT, SPENCE'S BRIDGE AND LYTTON, B. C.

In from Ashcroft, along the old Cariboo trail, there are several lakes and streams in which the fishing is extremely good. Automobiles to reach fishing waters can be obtained at Ashcroft.



Salmo





# VANCOUVER

Vancouver, the terminal of the Canadian Pacific transcontinental rail lines and its trans-Pacific steamship routes, is the largest commercial centre in British Columbia. It has an excellent harbor nearly land-locked and fully sheltered, facing a beautiful range of mountains that are tipped with snow the year around. Two peaks, silhouetted against the sky, and remarkably resembling two couchant lions, are visible from almost any point in the city or harbor, which has been appropriately called "The Lion's Gate."

In and around Vancouver are immense lumber and shingle mills. Mining, lumbering, farming, shipbuilding and shipping, with a vast Oriental business, form the reason of the city's phenomenal growth and prosperity. From a forest clearing thirty-five years ago it has become one of the principal cities and most important searports of the North Parisin County

cities and most important seaports of the North Pacific Coast.

The magnificent Hotel Vancouver is the finest hotel of the North Pacific, with 490 guests' bedrooms. Wonderful views of the Strait of Georgia can be obtained from the roof garden of this hotel.

Vancouver is most picturesquely situated on Burrard Inlet. Surrounding it are beautiful environs of varied character. All kinds of water sports are available, and are encouraged through a mild climate and extensive bodies of water. There are many bathing beaches, parks, boulevards, automobile roads and paved streets.

# MOTORING

The roads around the city are famous for their excellence, and there are many fine drives, varying from an hour to a day in time. Amongst them may be mentioned Stanley Park—one of the largest natural parks in the world, a primeval forest right within the city limits and containing thousands of Douglas firs and giant cedars of a most amazing size and age. The park is encircled by a perfect road. The "Marine Drive" takes the visitor through the best residential parts of the city, including Shaughnessy Heights and Point Grey, thence to the mouth of the Fraser River, with its fleets of salmon trawlers, and back along the coast. Capilano Canyon, a gorge of great natural beauty, in North Vancouver, is reached by a recently completed road. The Pacific Highway, including Kingsway, runs through Vancouver, connecting up with the main American roads of the Northwest.

# **GOLF AND TENNIS**

Vancouver has three good golf courses. Guests of the Hotel Vancouver have special privileges at the Shaughnessy Heights Golf Club.

Shaughnessy Heights Golf Club is an 18-hole course within fifteen minutes' drive from the Hotel Vancouver, recognized as one of the best links on the Pacific Coast. The Pacific Northwest championships have been held here.

Jericho Golf and Country Club is a 9-hole seashore course, with good greens and fairways. There are four tennis courts, five bowling greens, and splendid bathing in connection with the club.

Vancouver Golf and Country Club is an 18-hole course, some fifteen miles from the hotel by automobile road. This course is beautifully situated.

There are a number of good tennis clubs, all with grass courts. Members of any recognized tennis club have the privilege of membership in the Vancouver Tennis Club, which has eight courts and a beautiful clubhouse.

# BATHING AND BOATING

There are numerous fine bathing beaches around Vancouver, the most easily reached of which are English Bay and Kitsilano—both on street-car line. The scene at English Bay, which lies at one entrance to Stanley Park, on a sunny afternoon, is one of great animation. Burrard Inlet, English Bay and the North Arm are excellent places also for boating. Vancouver boasts of one of the finest yacht clubs on the Pacific Coast, which extends a hearty welcome to members of recognized yacht clubs. The North Arm is an ideal place for picnics and moonlight excursions.

# STEAMER TRIPS

Sailing of any kind along the Pacific Coast is one of the chief pleasures of the residents and is therefore easily accessible to visitors. The trip from Vancouver across the Straits of Georgia to Nanaimo is particularly fine. Call is made at Comox and other points. An excellent circle tour may be made by taking a Canadian Pacific "Princess" steamer to Victoria, the E. & N. train from Victoria to Nanaimo, thence back to Vancouver by steamer.

# SHOOTING

Within easy reach of Vancouver there is wonderful shooting to be had. Grouse, duck, teal, mallard, snipe, pheasants, and partridges are plentiful in season. Lulu Island, Sea Island, the North Shore and Seymour Flats are all within an hour of the hotel.

# FISHING

It is extremely doubtful whether there is another city on the Pacific Coast where such a variety of fishing could be obtained. In season, salmon, spring, cohoe and tyee, steelheads, Dolly Varden, rainbow, cut-throat and sea trout are plentiful. Arrangements have been made by the Hotel Vancouver with the Vancouver Fishing Association to obtain daily reports as to the runs, and the services of an experienced fisherman can be obtained by guests of the hotel to conduct them to the various fishing centres. Fishing tackle, bait and flies are easily obtainable in the city.

3

Park Trace

arse, arts, with arse, This

rass the hich

> ver. Citlay, ter-Bay ng. the s of for

> > the esits at be to ce

> > > ng ts, d, of

> > > > ie i. yl. h is n e e



Page Twenty-nine



# VICTORIA

Victoria, charmingly situated at the southern end of Vancouver Island, overlooking the Straits of Juan de Fuca across the blue waters to the snow-capped Olympic Mountains on the mainland, is the Garden City of Canada. Its delightfully mild climate makes it a favorite resort for both summer and winter. It is the provincial capital of British Columbia, and owing to the characteristic beauty of its residential district has often been called "A bit of England on the shores of the Pacific." It is distinctively a home city, with fine roads and beautiful gardens, although its enterprising business district, composed of imposing stores and tall office buildings, speak of a rich commerce drawn from the fishing, lumber and agricultural industries of Vancouver Island. Victoria's beauty lies in its residential districts, its boulevards, parks, public buildings, numerous bathing beaches, and semi-tropical foliage. Its Parliament buildings rank amongst the handsomest in America.

The Empress Hotel, last in the chain of Canadian Pacific hotels, overlooks the inner harbor, within a stone's throw of the Parliament buildings.

# BEACON HILL PARK

One of the city's public parks, contains 300 acres laid out as recreation grounds and pleasure gardens, fifteen minutes' walk from hotel and included in tally-ho trip and in all sight-seeing trips in the city. Magnificent views can be obtained from Beacon Hill across the Straits and of Olympic Mountains.

# PARLIAMENT BUILDINGS

Victoria is the seat of the British Columbia Provincial Government. The Parliament Building is a handsome structure, overlooking the inner harbor. Adjoining it is the Provincial Museum, very complete and interesting, and containing a large assortment of specimens of natural history, native woods, Indian curios and prehistoric instruments. It is open to visitors daily. The Provincial Library, in the Provincial Buildings, is one of the finest in exist that Its historical prints, documents, and other works are of great value and interest.

# GOLF

Golf can be enjoyed every day of the year at Victoria. Two IAshole courses, which are very convenient, are open to visitors. They are well kept and of fine location. Application for a day's play should be made to Hotel Manager. The Victoria Golf Club Links are reached in twenty minutes by street car, and the Colwood Bay Links are reached by E. & N. train or automobile. Green fees for either club, \$1.00 week days; \$2.00 Saturday and Sunday. The United Service Golf Club (9 holes) is situated at Esquimault, on Macaulay Plains, two miles from centre of city by street car. Green fees 50 cents week days; \$1.00 Sundays.

# BRENTWOOD

A charming resort, fifteen miles from city, reached by street car or automobile. Situated on Saanich Inlet. There is a modern country hotel, beautifully finished in Old English style, and excellent facilities for boating, bathing, tennis, billiards, pool and other recreations.

# **ESQUIMAULT**

Four miles from Nanaimo, Esquimault was for many years Great Britain's only naval station on the Pacific Coast. The Dock Yard has now been handed over to the Canadian Government, and is the base on the Pacific Coast for the Canadian and Imperial navies.

# SAANICH MOUNTAIN OBSERVATORY

Reached by splendid auto road or interurban car, and selected as observatory site, owing to Vancouver Island's equable climate. The new telescope, which has a 72-inch reflector, has just been installed and is the largest in the world. The observatory, in addition to being of interest itself, commands from its site one of the finest views on the Pacific Coast

# STRATHCONA PARK


A new National Park of 785 square miles. Reached over the Island Highway or by E. & N. Railway to Courtenay. The lakes and streams abound with trout and salmon, and the motoring is excellent.

# FISHING AND SHOOTING

The fishing and shooting in the vicinity of Victoria is of the best—trout, salmon, pheasant, grouse, cougar, bear, deer and moose being the prizes of the sportsman. Trout are to be had at Prospect Lake, reached by interurban or automobile; Shawinigan Lake, E. & N. train or auto; Cowichan Lake or River, Koksilah River, Cameron Lake, Great Central Lake, Campbell River and Strathcona Park. There is salmon flyfishing, also, on Cowichan River and Campbell River, and salmon trolling off Dallas Road and Beacon Hill, Oak Bay and Saanich Inlet. There is excellent bird shooting and big game hunting on the Island. Sportsmen should communicate with Vancouver Island Development League, Victoria.

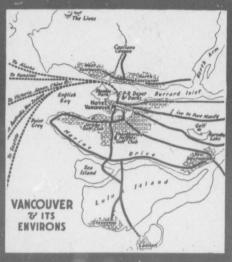
# MOTORING

Considering the size of the Island, there are possibly more good motor trips radiating from Victoria than any other place in America. The motor roads are excellent, the drives North to Campbell River, Port Alberni, Sproatt and Great Central Lakes being among the most spectacular in the world. Auto owners from United States who wish to tour Vancouver Island can bring their cars into Canada for one month without any formalities beyond the signing of registration card at point of entry, and if it is desired that longer stay be made, the usual bond is easily arranged. Among the most popular trips are: Victoria. Marine Drive and Mount Douglas Park, 25 miles; Little Saanich Mountain Observatory and Brentwood, 33 miles; tour of Saanich Peninsula, 45 miles; the famous Malahat Drive to Shawnigan and Duncan, Island Highway, 41 miles; Nanaimo, via Parksville to Cameron Lake, 40 miles, over Alberni Summit, 57 miles; the Grand Island Highway Tour—Victoria, Duncan, Nanaimo, 'Cameron Lake, Port Alberni, Qualicum and Campbell River, and the entire Georgian Circuit International Tour, the greatest and most complete scenic tour on the Continent.



Page Thirty-one





# CANADIAN PACIFIC RAILWAY OFFICERS OF THE TRAFFIC DEPARTMENT

C. E. E. USRIERI. PASSEGRET TITHE MARINES. VICE-PTES dent in CI. W. B. LANGAN. Preblet Traffic Manager. Montecial W. B. LANGAN. Preblet Traffic Manager. Montecial Sin G. McLaken Bisows, K. B. E. European General Mar-ger. London. Edg. C. B. FOOTER. Assistant Passenger Traffic Manager. Montreal Wintlines C. B. FOOTER. Montreal Communication of the Communication of t	harge of Traffic . Montreal GRD. C. WELDHELL. Assistant to Passenger Traffic Manager . Montreal H. E. M.C.DOSHELL. Assistant Freight Traffic Manager . Montreal H. E. M.C.DOSHELL. Assistant Freight Traffic Manager . Montreal E. E. T. TODD . General Foreight Agent . Montreal H. E. LARMOUR . General Foreight Agent . Montreal H. C. BOWLER General Freight Agent . Montreal J. O. Apps . General Freight Agent . Montreal J. O. Apps . General Agent Mall. Baggage and Milk Traffic . Montreal J. M. GIBBON . General Agent Mall. Baggage and Milk Traffic . Montreal
Transfer of the second of the	


					PASSENGER	AGENCI
ntwerpBELGIUM	BELGIUM.	W.	D.	Grosaet, Agent	Qual Jordhons	Los Ange
cianta	UA	· Elita		Chesorough, Gen i Agent Pass i L	20 Healey Bidg.	Manches

AucklandN. Z Union S. S. Co. of New Zealand, Ltd.
Banff ALTA G. D. Brophy, District Passenger Agent.
Belfast IRELAND Wm. McCalla, Agent
Birmingham, Eng., W. T. Treadaway, Agent, 4 Victoria Square
Boston Mass L. R. Hart, Gen'l Agent Pass'r Dept., 332 Washington St.
Brandon MAN P. Dawson, District Passenger Agent, Smith Block
BrisbaneAus facdonald, Hamilton & Co.
the state of the s

Brandon. MAN. 7. Dawron. Darrier 1 partier 1 partier 1 partier 1 partier 1 partier 1 partier 2 p

Ketchikan, ALARKA, F. E. Ryus, Agent.
Ketchikan, ALARKA, F. E. Ryus, Agent.
Kingston. ONT. F. Conway, City Freight and Passenger Agent.
Kobe. JAPAN, A. E. H. Burn, Passenger Agent. C. P. O. S., Ltd.
Liverpool. Eno. Thos. McNell Agent Passer Mgr. d. Water Street
London. Eno. Eno.
G. Savon Jones, Agent. 67-98 King William St. E. C.
London. ONT. H. J. McCallum, City Pass'r Agent, 161 Dundon Street

Spokass. Wass. E. L. Cardie, Traffic Manager,
Spokass International Railway
Tacoma. Wass. D. C. O'Koefe. City Passenger Agent, 113 Patific Ave.
Toronto. O'RT. W. B. Doward. District Pass? Agri. 113 Raific Ave.
Toronto. O'RT. W. B. Doward. District Pass? Agri. 1 King Street, East
Vancouver B. C. J. Moe, City Passenger Agent, 48 Hastings Street, West
Victoria. B. C. L. D. Chetham, City Pass? Agent, 1192 Government St.
Washington, D. C. C. E. Phelps, City Pass? Agent, 419 New York Avenue
Winnippe. Man. A. G. Richardon, Dist. Pass? Agent, 419 New York Avenue
Winnippe. Man. T. R. Percy, General Agent Passenger Dept.,
C. P. O. S., Ltd.





TO EUROPE

MONTREAL VIA QUEBEC

ERPOOL, LONDON, GLASGOW HAVRE, ANTWERP

TO THE ORIENT VANCOUVER VIA VICTORIA

A

KOHAMA

KOBE

NAGASAKI HONGKONG

FOR RATES AND INFORMATION APPLY TO ANY AGENT OR TO

Asst. Gen. Pass. Agent W. G. ANN.

W. G. ANNABLE, Gen. Pass. Agent Pass. Traffic Manager

NADIAN PACIFIC OCEAN SERVICES, LTD.

141 ST. JAMES STREET, MONTREAL

OLONIZATION AND DEVELOPMENT

CANADIAN PACIFIC RAILWAY

as been organized to assist in settling vacant agricultural lands and developing the latent raw resources of Canada.

4% Million Acres of choice farm lands for sale in Western landa. Low prices and long terms.

Irrigated Lands in Southern Alberta on 20 year terms. Under certain conditions loans for improvements to settlers on irrigated and up to \$2,000.

Lists of Selected Farms in Eastern Canada on hand at all Departmental Offices.

Information on Industrial Opportunities and Business Openings of growing towns furnished upon request.

Investigations in the utilization of undeveloped natural reporters are carried on by Resarch Section. Inquiries as to promisulields invited.

Bureaus of Canadian Information with well-equipped libraare established at Montreal; Marquette Building, Chicago; Broadway, New York; and at London, Eng. Inquiries will be mady dealt with.

pokane; 384 Stark Street, Portland, Ore.; 645 Market Street, ancisco; Industrial Agent, Winnipeg, and Supt. U.S. Agencies,

B. DENNIS, Chief Commissioner of Colonization and Development.

CANADIAN PACIFIC RAILWAY

MONTREAL, QUE.

Canadian Pacific Railway

The Bow Valley and Banff Springs Hotel