CIHM Microfiche Series (Monographs) ICMH Collection de microfiches (monographies)



Canadian Institute for Historical Microreproductions / Institut canadien de microreproductions historiques



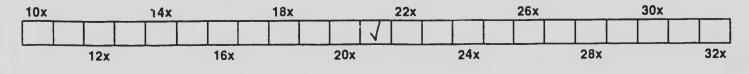
## Technical and Bibliographic Notes / Notes techniques et bibliographiques

The Institute has attempted to obtain the best original copy available for filming. Features of this copy which may be bibliographically unique, which may alter any of the images in the reproduction, or which may significantly change the usual method of fiiming are checked below. L'Institut a microfilmé le meilleur exemplaire qu'il lui a été possible de se procurer. Les détails de cet exemplaire qui sont peut-être uniques du point de vue bibliographique, qui peuvent modifier une image reproduite, ou qui peuvent exiger une modification dans la méthode normale de filmage sont indiqués ci-dessous.

	Coloured covers /	Coloured pages / Pages de couleur
	Coloured covers /	Colonieu pages / l'ages de coniedi
	Conventire de conical	Pages damaged / Pages endommagées
	Covers damaged /	
	Couverture endommagée	Pages restored and/or laminated /
		Pages restaurées et/ou pelliculées
	Covers restored and/or laminated /	
	Couverture restaurée et/ou pelliculée	Pages discoloured, stained or foxed /
		Pages décolorées, tachetées ou piquées
	Cover title missing / Le titre de couverture manque	Desse detected / Desse détectées
	Onlowed more / Coston sécurentiques on coulour	Pages detached / Pages détachées
	Coloured maps / Cartes géographiques en couleur	Showthrough / Transparence
<u> </u>	Coloured ink (i.e. other than blue or black) /	
	Encre de couleur (i.e. autre que bleue ou noire)	Quality of print varies /
		Qualité inégale de l'impression
	Coloured plates and/or illustrations /	
	Planches et/ou illustrations en couleur	Includes supplementary material /
		Comprend du matériel supplémentaire
	Bound with other material /	Descentially as anticity abasymptic by protection
	Relié avec d'autres documents	Pages wholly or partially obscured by errata slips, tissues, etc., have been refilmed to ensure the best
	Only edition available /	 possible image / Les pages totalement ou
	Seule édition disponible	partiellement obscurcies par un feuillet d'errata, une
		pelure, etc., ont été filmées à nouveau de façon à
	Tight binding may cause shadows or distortion along	obtenir la meilleure image possible.
	interior margin / La reliure serrée peut causer de	
	l'ombre ou de la distorsion le long de la marge	Opposing pages with varying colouration or
	intérieure.	discolourations are filmed twice to ensure the best
	Disate is such added during protocoligns may appear	possible image / Les pages s'opposant ayant des colorations variables ou des décolorations sont
	Blank leaves added during restorations may appear within the text. Whenever possible, these have been	filmées deux fois afin d'obtenir la meilleure image
	omitted from filming / II se peut que certaines pages	possible.
	blanches ajoutées lors d'une restauration	
	apparaissent dans le texte, mais, lorsque cela était	
	possible, ces pages n'ont pas été filmées.	

Additional comments / Commentaires supplémentaires:

This item is filmed at the reduction ratio checked below / Ce document est filmé au taux de réduction Indiqué cl-dessous.



The copy filmed here has been reproduced thanks to the generosity of:

Library of the National Archives of Canada

The images eppearing here are the best quelity possible considering the condition and legibility of the original copy and in keeping with the filming contract specifications.

Originel coples in printed paper covers are filmed beginning with the front cover and ending on the last page with a printed or illustrated impression, or the beck cover when appropriate. All other original copies are filmed beginning on the first page with a printed or illustrated impression, and ending on the last page with a printed or illustrated impression.

The last recorded frame on each microfiche shell contein the symbol → (meaning "CON-TINUED"), or the symbol V (meaning "END"), whichever epplies.

Meps, pletes, charts, etc., mey be filmed et different reduction ratios. Those too large to be entirely included in one exposure ere filmed beginning in the upper left hend corner, left to right and top to bottom, es meny frames as required. The following diegrams illustrete the method: L'exampleire filmé fut raproduit grâca à la générosité de:

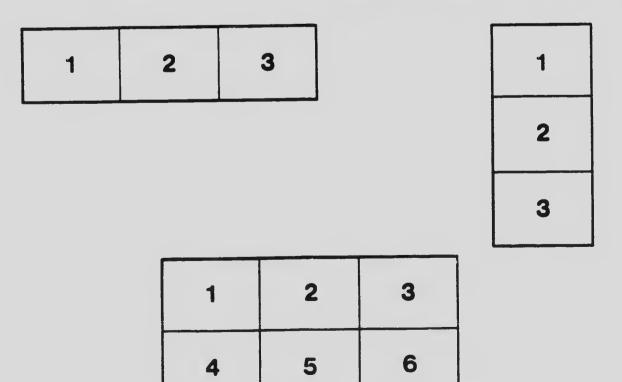
La bibliothèque des Archives nationales du Canada


Les images suivantes ont été reproduites avec le plus grand soin, compte tenu de la condition at de le netteté de l'exempleire filmé, et an conformité avec les conditions du contrat de filmage.


Les exemplaires originaux dont le couverture en papiar est imprimée sont filmés en commençant par le premier plet et en terminent soit par la dernière page qui comporte une empreinte d'Impression ou d'Illustration, soit par le second plat, selon le cas. Tous les autres exemplaires origineux sont filmés en commençent par la pramière page qui comporte une empreinte d'impression ou d'Illustration et en terminant par le dernière page qui comporte une telle empreinte.

Un des symboles suivents appareitra sur la dernière image de cheque microfiche, selon le cas: le symbole —> signifie "A SUIVRE", le symbole  $\forall$  signifie "FIN".

Les certes, planches, tebleeux, etc., peuvent être filmés é des taux de réduction différents. Lorsque le document est trop grand pour être reproduit en un seul cliché, il est filmé à partir de l'engle supérieur gauche, de geuche à droite, et de haut en bas, en prenant le nombre d'imeges nécessaire. Les diegremmes suivants Illustrent la méthode.



















# ABRAHAM LINCOLN EDITION


## VOLUME 1 THE CHRONICLES OF AMERICA SERIES ALLEN JOHNSON EDITOR


ł

ł

GERHARD R. LOMER CHARLES W. JEFFERYS ASSISTANT EDITORS







## NOTABLE OFFICE FALLY AD ADDRESS AND ADDRESS

(i) a cuery up in *Incont Citics* Citic New It 22, the rechain strandated by J. Genino and Belen S. Consul, publich 4 a Chain and Pedle London, 1887.

### THE GREAT PALACE OF MITLA, OAXACA, MEXICO

1.7%

į.

Wood engraving in Ancient Cities of the New World, by Désiré Charnay, translated by J. Gonino and Helen S. Conant, published by Chapman and Hall, London, 1887.

14

40

A CHRONICLE OF ABORIGINAL AMERICA BY ELLSWORTH HUNTINGTON



NEW HAVEN: YALE UNIVERSITY PRESS TORONTO: GLASGOW, BROOK & CO. LONDON: HUMPHREY MILFORD OXFORD UNIVERSITY PRESS 1919 Copyright, 1919, by Yale University Press

#### PREFACE

In writing this book the author has aimed first to present in readable form the main facts about the geographical environment of American history. Many important facts have been omitted or have been touched upon only lightly because they are generally familiar. On the other hand, special stress has been laid on certain broad phases of geography which are comparatively unfamiliar. One of these is the similarity of form between the Old World and the New, and between North and South America; another is the distribution of indigenous types of vegetation in North America; and a third is the relation of climate to health and In addition to these subjects, the inenergy. fluence of geographical conditions upon the life of the primitive Indians has been emphasized. This factor is especially important because people without iron tools and beasts of burden, and without any cereal crops except corn, must respond to their environment very differently from civilized vii

#### PREFACE

people of today. Limits of space and the desire to make this book readable have led to the omission of the detailed proof of some of the conclusions here set forth. The special student will recognize such cases and will not judge them until he has read the author's fuller statements elsewhere. The general reader, for whom this book is designed, will be thankful for the omission of such purely technical details.

## CONTENTS

2

	THE APPROACHES TO AMERICA	Page	1
II.	THE FORM OF THE CONTINENT	64	36
<b>II.</b>	THE GEOGRAPHIC PROVINCES OF NORTH AMERICA	••	
		••	51
IV.	THE GARMENT OF VEGETATION	**	88
V.	THE RED MAN IN AMERICA	4.6	118
	BIBLIOGRAPHICAL NC.	<b>6 6 6</b>	173
	INDEX	**	177

ix



## ILLUSTRATIONS

MEXICO	,		
Wood engraving in Ancient Cities of the New World, by Désiré Charnay, translated by J Gonino and Helen S. Conant, published by Chapman and Hall, London, 1887.		pie re	
RESTORATION OF THE INNER WING OF THE PALACE AT PALENQUE, MEXICO Wood engraving in Ancient Cities of the New	N		
World, by Désiré Charnay.	Facing	page	32
PHYSICAL MAP OF NORTH AMERICA Prepared by W. L. G. Joerg, American Geo-			
graphical Society.	<b>6 %</b>	66	52
VEGETATION OF NORTH AMERICA			
Map by W. L. G. Joerg, American Geographical Society. (After Unstead and Taylor.)	**	**	88
AZTEC CALENDAR STONE, UNEARTHED IN EXCAVATIONS IN THE CITY OF MEXICO IN 1790, AND BUILT INTO THE BASE OF THE OUTER WALL OF THE CATHEDRAL, WHERE IT IS NOW EXPOSED TO VIEW			
Drawing in volume 1v, Hubert Howe Bancroft's Works.	**	66	118
CULTURE AREAS OF THE INDIANS			
Map by W. L. G. Joerg, American Geographical Society. (After Wissler.)	٠.		120
xi			

## ILLUSTRATIONS

٠

THE WORLD, DISTRIBUTION OF HUMAN ENERGY THE WORLD, DISTRIBUTION OF CIVILIZA- TION			
Maps by W. L. G. Joerg, American Geographica Society. (After Huntington.)	l Facing	page	124
HAIDA INDIAN HOUSES AND TOTEM POLES, QUEEN CHARLOTTE ISLANDS From a photograph.		"	182
IROQUOIS FORT			10%
Engraving after a drawing by Champlain, in his Voyages et Descouvertures faites en la Nouvelle France, published in 1619.		**	160
THE GOVERNOR'S PALACE AT UXMAL, YUCATAN, MEXICO			
Wood engraving in Ancient Cities of the New World, by Désiré Charnay.	**		168

l

xii

### CHAPTER I

### THE APPROACHES TO AMERICA

Across the twilight lawn at Hampton Institute straggles a group of sturdy young men with copper-hued complexions. Their day has been devoted to farming, carpentry, blacksmithing, or some other trade. Their evening will be given to study. Those silent dignified Indians with straight black hair and broad, strong features are training their hands and minds in the hope that some day they may stand beside the white man as equals. Behind them, laughing gayly and chattering as if without a care in the world, comes a larger group of kinky-haired, thick-lipped youths with black skins and African features. They, too, have been working with the hands to train the mind. Those two diverse races, red and black, sit down together

in a elassroom, and to them comes another race. The faces that were expressionless or merely mirthful a minute ago light up with serious interest as the teacher comes into the room. She stands there a slender, golden-haired, blue-eved Anglo-Saxon girl just out of eollege - a mere child compared with the seore of swarthy, stalwart men as old as herself who sit before her. Her mobile features seem to mirror a hundred thoughts while their impassive faces are moved by only one. Her quick speech almost trips in its eagerness not to waste the short, precious hour. Only a strong effort holds her back while she waits for the slow answers of the young men whom she drills over and over again in simple problems of arithmetic. The class and the teacher are an epitome of American history. They are more than that. They are an epitome of all history.

History in its broadest aspect is a record of man's migrations from one environment to another. America is the last great goal of these migrations. He who would understand its history must know its mountains and plains, its elimate, its products, and its relation to the sea and to other parts of the world. He must know more than this, however, for he must appreciate how various environments

### THE APPROACHES TO AMERICA

alter man's energy and capacity and give his character a slant in one direction or another. He must also know the paths by which the inhabitants have reached their present homes, for the influence of former environments upon them may be more important than their immediate surroundings. In fact, the history of North America has been perhaps more profoundly influenced by man's inheritance from his past homes than by the physical features of his present home. It is indeed of vast importance that trade can move freely through such natural channels as New York Harbor, the Mohawk Valley, and the Great Lakes. It is equally important that the eastern highlands of the United States are full of the world's finest coal, while the central plains raise some of the world's most lavish crops. Yet 't is probably even more important that because of his inheritance from a remote ancestral environment man is energetic, inventive, and long-lived in certain parts of the American continent, while elsewhere he has not the strength and mental vigor to maintain even the degree of civilization to which he seems to have risen.

Three streams of migration have mainly determined the history of America. One was an ancient

4

and comparatively insignificant stream from As It brought the Indian to the two great contine which the white man has now practically wrest from him. A second and later stream was the gro tide which rolled in from Europe. It is as different from the other as West is from East. Thus far has not wholly obliterated the native people, if between the southern border of the United Stat on the one hand, and the northern borders of A gentina, Chile, and Uruguay on the other, the va proportion of the blood is still Indian. The Eur pean tide may in time dominate even this regio but for centuries to come the poor, disinherite Indians will continue to form the bulk of the popu lation. The third stream flowed from Africa an was as different from either of the others as Sout is from North.

The differences between one and another of these three streams of population and the antagonism which they have involved have greatly colored American history. The Indian, the European, and the Negro apparently differ not only in outward appearance but in the much more important matter of mentality. According to Brinton<sup>1</sup> the average brain capacity of Parisians, including <sup>1</sup>D. G. Brinton, *The American Race*.

### THE APPROACHES TO AMERICA

rom Asia. ontinents y wrested the great different hus far it eople, for ed States rs of Arthe vast he Euros region, nherited he popurica and as South

Т

of these gonisms colored an, and outward portant on<sup>1</sup> the cluding

adults of both sexes, is 1448 cubic centimeters. That of the American Indian is 1376, and that of the Negro 1344 cubic centimeters. With this difference in size there appears to be a corresponding difference in function. Thus far not enough accurate tests have been made upon Indians to enable us to draw reliable conclusions. The Negro, however, has been tested on an extensive scale. The results seem to leave little doubt that there are real and measurable differences in the mental powers of races, just as we know to be the case among individuals. The matter is so important that we may well dwell on it a moment before turning to the cause of the differences in the three streams of American immigrants. If there is a measurable difference between the inherent brain power of the white race and the black, it is practically certain that there are also measurable differences between the white and the red.

Numerous tests indicate that in the lower mental powers there is no great difference between the black and the white. In physical reactions one is as quick as the other. In the capacity of the senses and in the power to perceive and to discriminate between different kinds of objects there is also practical equality. When it comes to the higher

6

faculties, however, such as judgment, inventiv ness, and the power of organization, a different begins to be apparent. These, as Ferguson' say are the traits that "divide mankind into the at and the mediocre, the brilliant and the dull, and they determine the progress of civilization mo directly than do the simple fundamental powe which man has in common with the lower animals. On the basis of the most exhaustive study ye made, Ferguson believes that, apart from all diffe ences due to home training and environment, th average intellectual power of the colored people of this eountry is only about three-fourths as great a that of white persons of the same amount of train He believes it probable, indeed, that thi ing. estimate is too high rather than too low. As to the Indian, his past achievements and present condition indicate that intellectually he stands between the white man and the Negro in about the position that would be expected from the capacity of his brain. If this is so, the mental differences in the three streams of migration to America are fully as great as the outward and manifest physical differences and far more important.

Why does the American Indian differ from the G. O. Ferguson, The Psychology of the Negro, New York, 1916.

#### THE APPROACHES TO AMERICA

nventivelifference on' says, the able dull, and on more powers nimals." udy yet ll differcnt, the eople of great as of trainat this s to the condietween osition of his in the ully as differ-

Г

m ihe 1916.

Negro, and the European from both? This is a question on which we can only speculate. But we shall find it profitable to study the paths by which these diverse races found their way to America from man's primeval home. According to the now almost universally accepted theory, all the races of mankind had a common origin. But where did man make the change from a four-handed, treedwelling little ape to a much larger, upright creature with two hands and two feet? It is a mistake to suppose that because he is hairless he must have originated in a warm climate. In fact quite the opposite seems to be the case, for apparently he lost his hair because he took to wearing the skins of slain beasts in order that he might have not only his own hair but that of other animals as a protection from the cold.

In our search for the starting-place of man's slow migration to America our first step should be to ascertain what responses to physical environment are common to all men. If we find that all men live and thrive best under certain climatic conditions, it is fair to assume that those conditions prevailed in man's original home, and this conclusion will enable us to cast out of the reckoning the regions where they do not prevail. A study

#### 8

# THE RED MAN'S CONTINENT

of the relations of millions of deaths to weath conditions indicates that the white race is phy cally at its best when the average temperature f night and day ranges from about 50° to 73° F. an when the air is neither extremely moist nor e tremely dry. In addition to these conditions the must be not only seasonal changes but frequen changes from day to day. Such changes an possible only where there is a distinct winter an where storms are of frequent occurrence. The best climate is, therefore, one where the temperatur ranges from not much below the freezing-point a night in winter to about 80° F. by day in summer and where the storms which bring daily changes are frequent at all seasons.

Surprising as it may seem, this study indicates that similar conditions are best for all sorts of races. Finns from the Arctic Circle and Italians of sunny Sicily have the best health and greatest energy under practically the same conditions; so too with Frenchmen, Japanese, and Americans. Most surprising of all, the African black man in the United States is likewise at his best in essentially the same kind of weather that is most favorable for his white fellow-citizens, and for Finns, Italians, and other races. For the red race, no

### THE APPROACHES TO AMERICA

9

weather is physiature for 3° F. and nor exons there frequent ges are iter and The best perature point at ummer, changes

dicates orts of ians of ceatest ons; so ricans. ian in essencavorlinns, c, no exact figures are available, but general observation of the Indian's health and activity suggests that in this respect he is at one with the rest of mankind.

For the source of any characteristic so widespread and uniform as this adaptation to environment we must go back to the very beginning of the human race. Such a characteristic must have become firmly fixed in the human constitution before primitive man became divided into races, or at least before any of the races had left their original home and started on their long journey to America. On the way 10 this continent one race took on a dark reddish or brownish hue and its hair grew straight and black; another became blackskinned and crinkly-haired, while a third developed a white skin and wavy blonde hair. Yet throughout the thousands of years which brought about these changes, all the races apparently retained the indelible constitutional impress of the climate of their common birthplace. Man's physical adaptation to climate seems to be a deep-seated physiological fact like the uniformity of the temperature of the blood in all races. Just as a change in the temperature of the blood brings distress to the individual, so a charge of climate apparently brings distress to a race. Again and again, to be surc, on

Г

the way to America, and under many other circumstances, man has passed through the most adverse climates and has survived, but he has flourished and waxed strong only in certain zones.

Curiously enough man's body and his mind appear to differ in their climatic adaptations. Moreover, in this respect the black race, and perhaps the red, appears to be diverse from the white. In America an investigation of the marks of students at West Point and Annapolis indicates that the best mental work is done when the temperature averages not much above 40° F. for night and day Tests of school children in Denmark together. point to a similar conclusion. On the other hand, daily tests of twenty-two Negroes at Hampton Institute for sixteen months suggest that their mental ability may be greatest at a temperature only a little lower than that which is best for the most efficient physical activity. No tests of this sort have ever been made upon Indians, but such facts as the inventiveness of the Eskimo, the artistic development of the people of northern British Columbia and southern Alaska, and the relatively high civilization of the cold regions of the Peruvian plateau suggest that the Indian in this respect is more like the white race than the black. Perhaps

11

man's mental powers underwent their chief evolution after the various races had left the aboriginal home in which the physical characteristics became fixed. Thus the races, though alike in their physical response to climate, may possibly be different in their mental response because they have approached America by different paths.

Before we can understand how man may have been modified on his way from his original home to America, we must inquire as to the geographical situation of that home. Judging by the climate which mankind now finds most favorable, the human race must have originated in the temperate regions of Europe, Asia, or North America. We are not entirely without evidence to guide to a choice of one of the three continents. There is a scarcity of indications of preglacial man in the New World and an abundance of such indications To be sure, several skulls found in in the Old. America have been supposed to belong to a time before the last glacial epoch. In every case, however, there has been something to throw doubt on the conclusion. For instance, some human bones found at Vero in Florida in 1915 seem to be very old. Certain circumstances, however, suggest that possibly they may not really belong to the layers

er cirmost e has zones. id ap-Morerhaps e. In dents t the ature d dav mark hand. n Inmenonly most sort facts tistie itish ively vian ct is haps

of gravel in which they were discovered but may have been inserted at some later time. In the Old World, on the contrary, no one doubts that many human skulls and other parts of skeletons belong to the interglacial epoch preceding the last glacial epoch, while some appear to date from still more remote periods. Therefore no matter at what date that he existed in the Old World much earlier. This leaves us to choose between Europe and Asia. The evidence points to central Asia as man's original home, for the general movement of human migrations has been outward from that region and not inward. So, too, with the great families of mammals, as we know from fossil remains. From the earliest geological times the vast interior of Asia has been the great mother of the world, the source from which the most important families of living things have come.

Suppose, then, that we place in central Asia the primitive home of the thin-skinned, hairless human race with its adaptation to a highly variable climate with temperatures ranging from freezing to eighty degrees. Man could not stay there forever. He was bound to spread to new regions, partly because of his innate migratory tendency and partly

13

because of Nature's stern urgency. Geologists are rapidly becoming convinced that the mammals spread from their central Asian point of origin largely because of great variations in climate.<sup>4</sup> Such variations have taken place on an enormous seale during geological times. They seem, indeed, to be one of the most important factors in evolution. Since early man lived through the successive epochs of the glacial period, he must have been subject to the urgency of vast climatic changes. During the half million years more or less of his existence, cold, stormy, glacial epochs lasting tens of thousands of years have again and again been succeeded by warm, dry, interglacial epochs of equal duration.

During the glaeial epochs the interior of Asia was well watered and full of game which supplied the primitive human hunters. With the advent of each interglacial epoch the rains diminished, grass and trees disappeared, and the desert spread over enormous tracts. Both men and animals must have been driven to sore straits for lack of food. Migration to better regions was the only recourse. Thus for hundreds of thousands of years there appears to have been a constantly recurring 'W. D. Matthew, *Climate and Evolution*, N. Y. Acad. Sci., 1915.

it may he Old many belong glacial more t date clear arlier. Asia. man's uman n and es of From or of , the nilies

a the man nate ghty He ause rtly

outward push from the center of the world's greatest land mass. That push, with the eonsequent overerowding of other regions, seems to have been one of the chief forces impelling people to migrate and eover the earth.

Among the primitive men who were pushed outward from the Asian deserts during a period of aridity, one group migrated northeastward toward the Kamehatkan eorner of Asia. Whether they reached Bering Sea and the Kamchatkan shore before the next epoch of glaciation we do not know. Doubtless they moved slowly, perhaps averaging only a few score or a hundred miles per generation, for that is generally the way with migrations of primitive people advancing into unoccupied territory. Yet sometimes they may have moved with comparative rapidity. I have seen a tribe of herdsmen in eentral Asia abandon its aneestral home and start on a zigzag mareh of a thousand niles because of a great drought. The grass was so scanty that there was not enough to support the animals. The tribe left a trail of blood, for wherever it moved it infringed upon the rights of others and so with eonflict was driven onward. In some such way the primitive wanderers were kept in movement until at last they reached the bleak

5

rld's onsehave e to out-

d of ard hey ore ow. ing on, of riith dsne les SO he

rrs le n

k

shores of the North Pacific. Even there something -- perhaps sheer curiosity -- still urged them on. The green island across the bay may have been so enticing that at last a raft of logs was knotted together with stout withes. Perhaps at first the men paddled themselves across alone, but the hunting and fishing proved so good that at length they took the women and children with them, and so advanced another step along the route toward America. At other times distress, strife, or the search for game may have led the primitive nomads on and on along the coast until a day came when the Asian home was left and the New World was entered.

The route by which primitive man entered America is important because it determined the surroundings among which the first Americans lived for many generations. It has sometimes been thought that the red men came to America by way of the Kurile Islands, Kamchatka, and the Aleutian Islands. If this was their route, they avoided a migration of two or three thousand miles through one of the coldest and most inhospitable of regions. This, however, is far from probable. The distance from Kamchatka to the first of the Aleutian Islands is over one hundred miles. As the island is not in

sight from the mainland, there is little chance that a band of savages, including women, would d liberately sail thither. There is equally little probability that they walked to the island on the ice, for the sea is never frozen across the whole width. Nevertheless the climate may at that time have been colder than now. There is also a chance that a party of savages may have been blown across to the island in a storm. Suppose that they succeeded in reaching Bering Island, as the most Asiatic of the Aleutians is called, the next step to Copper Island would be easy. Then, however, there comes a stretch of more than two hundred miles. The chances that a family would ever cross this waste of ocean are much smaller than in the first case. Still another possibility remains. Was there once a bridge of land from Asia to America in this region? There is no evidence of such a link between the two continents, for a few raised beaches indicate that during recent geological times the Aleutian Islands have been uplifted rather than depressed.

The passage from Asia to America at Bering Strait, on the other hand, is comparatively easy. The Strait itself is fifty-six miles wide, but in the middle there are two small islands so that the longest stretch of water is only about thirty-five

miles. Moreover the Strait is usually full of iee, which frequently becomes a solid mass from shore to shore. Therefore it would be no strange thing if some primitive savages, in hunting for seals or polar bears, erossed the Strait, even though they had no boats. Today the people on both sides of the Strait belong to the American race. They still retain traditions of a time when their ancestors erossed this narrow strip of water. The Thilanottines have a legend that two giants onee fought fiereely on the Aretic Ocean. One would have been defeated had not a man whom he had befriended cut the tendon of his adversary's leg. The wounded giant fell into Bering Strait and formed a bridge across which the reindeer entered America. Later eame a strange woman bringing iron and copper. She repeated Ler visits until the natives insulted her, whereupon she went underground with her fire-made treasures and came back no more. Whatever may have been the eireumstanees that led the earliest families to cross from Asia to America, they little recked that they had found a new continent and that they were the first of the red raee.

Unless the first Americans came to the new continent by way of the Kurile and Aleutian Islands,

that d robiee. lth. ave hat to to led of ber les he te se. ce 12

.

**'**0

ıt

s

g

18

it was probably th<sup>in</sup> misfortune to spend many generations in th<sup>in</sup> old regions of northeastern Asia and northwestern America. Even if they reached Alaska by the Alcutian route but came to the islands by way of the northern end of the Kamchatkan Peninsula, they must have dwelt in a place where the January temperature averages  $-10^{\circ}$  F. and where there are frosts every month in the year. If they came across Bering Strait, they encountered a still more severe climate. The winters there are scarcely worse than in northern Kamchatka, but the summers are as cold as the month of March in New York or Chicago.

Perhaps a prolonged sojourn in such a climatc is one reason for the stolid character of the Indians. Of course we cannot speak with certainty, but we must, in our search for an explanation, consider the conditions of life in the far north. Food is scanty at all times, and starvation is a frequent visitor, especially in winter when game is hard to get. The long periods of cold and darkness are terribly enervating. The nervous white man goes erazy if he stays too long in Alaska. Every spring the first boats returning to civilization carry an unduly large proportion of men who have lost their minds because they have endured too many dark, cold

winters. His companions say of such a man, "The North has got him." Almost every Alaskan recognizes the danger. As one man said to a friend, "It is time I got out of here."

ny

rn

ey

to

n-

a

es th

lt,

ıe

'n

le

is

s. re ie

У

r,

t.

y

у

e

у

S

d

"Why?" said the friend, "you seem all right. What's the matter?"

"Well," said the other, "you see I begin to like the smell of skunk cabbage, and, when a man gets that way, it's time he went somewhere else."

The skunk cabbage, by the way, grows in Alaska in great thickets ten feet high. The man was perfectly serious, for he meant that his mind was beginning to act in ways that were not normal. Nowhere is the strain of life in the far north better described than in the poems of Robert W. Service.

- Oh, the awful hush that seemed to crush me down on every hand,
  - As I blundered blind with a trail to find through that blank and bitter land;
- Half dazed, half crazed in the winter wild, with its grim heart-breaking woes,
- And the ruthless strife for a g:ip on life that only the sourdough knows!

North by the compass, North I pressed; river and peak and plain

Passed like a dream I slept to lose and waked to dream again.

20

River and plain and mighty peak — and who could stand unawed?

- As their summits blazed, he could stand undazed at the foot of the throne of God.
- North, aye, North, through a land accurst, shunned by the scouring brutes,
- And all I heard was my own harsh word and the whine of the malamutes,
- Till at last I came to a cabin squat, built in the side of a hill,
- And I burst in the door, and there on the floor, frozen to death, lay Bill.<sup>1</sup>

The human organism inherits so delicate an adjustment to climate that, in spite of man's boasted ability to live anywhere, the strain of the frozen North eliminates the more nervous and active types of mind. Only those can endure whose nerves lack sensitiveness and who are able to bear long privation and the strain of hunger and cold and darkness. Though the Indian may differ from the white man in many respects, such conditions are probably as bad for him as for any race. For this reason it is not improbable that long sojourns at way stations on the cold, Alaskan route from central Asia may have weeded out certain types of minds. Perhaps that is why the Indian, though

<sup>1</sup> From Ballads of a Checchako.

brave, stoical, and hardy, does not possess the alert, nervous temperament which leads to invention and progress.

The ancestors of the red man unwittingly chose the easiest path to America and so entered the continent first, but this was their misfortune. They could not inherit the land because they chose a path whose unfavorable influence, exerted throughout centuries, left them unable to cope with later arrivals from other directions. The parts of America most favorable for the Indian arc also best for the white man and Negro. There the alerter minds of the Europeans who migrated in the other direction have quickly eliminated the Indian. His long northern sojourn may be the reason why farther south in tropical lands he is even now at a disadvantage compared with the Negro or with the coolie from the East Indies. In Central America, for instance, it is generally recognized that Negroes stand the heat and moisture of the lowlands better than Indians. According to a competent authority: "The American Indians cannot bear the heat of the tropics even as well as the European, not to speak of the African race. They perspire little, their skin becomes hot, and they are easily prostrated by exertion in an elevated temperature.

They are peculiarly subject to diseases of hot climates, as hepatic disorders, showing none of the immunity of the African. Furthermore, the finest physical specimens of the race are found in the colder regions of the temperate zones, the Pampas and Patagonian Indians in the south, the Iroquois and Algonkins in the north; whereas, in the tropics they are generally undersized, short-lived, of inferior muscular force and with slight tolerance of disease."" "No one," adds another observer, "could live among the Indians of the Upper Amazon without being struck with their constitutional dislike to heat. The impression forced itself upon my mind that the Indian lives as a stranger or immigrant in these hot regions."2 Thus when compared with the other inhabitants of America, from every point of view the Indian seems to be at a disadvantage, much of which may be due to the path which he took from the Old World to the New.

Before the red man lost his American heritage, he must have enjoyed it for thousands upon thousands of years. Otherwise he never could have become so different from his nearest relative, the Mongol. The two are as truly distinct races

D. G. Brinton, The American Race, pp. 34, 35.

<sup>2</sup> H. W. Bates, The Naturalist or the River Amazons, vol. 11, pp. 200, 201.

as are the white man and the Malay. Nor could the Indians themselves have become so extraordinarily diverse except during the lapse of thousands of years. The Quichua of the cold highlands of Peru is as different from the Maya of Yucatan or the Huron of southern Canada as the Swede is from the Armenian or the Jew. The separation of one stock from another has gone so far that almost countless languages have been developed. In the United States alone the Indians have fiftyfive "families" of languages and in the whole of America there are nearly two hundred such groups. These comprise over one thousand distinct languages which are mutually unintelligible and at least as different as Spanish and Italian. Sueh differences might arise in a day at the Tower of Babel, but in the processes of evolution they take thousands of years.

During those thousands of years the red man, in spite of his Aretie handieap, by no means showed himself wholly lacking in originality and inventive ability. In Yueatan two or three thousand years ago the Mayas were such good scientists and reeorded their observations of the stars so accurately that they framed a calendar more exact than any except the one that we have used for the last two

centuries. They showed still greater powers of mind in inventing the art of writing and in their architecture. Later we shall depict the environment under which these things occurred; it is enough to suggest in passing that perhaps at this period the ancestors of the Indians had capacities as great as those of any people. Today they might possibly hold their own against the white man, were it not for the great handicap which they once suffered because Asia approaches America only in the cold, depressing north.

The Indians were not the only primitive people who were driven from central Asia by aridity. Another group pushed westward toward Europe. They fared far better than their Indian cousins who went to the northeast. These prospective Europeans never encountered benumbing physical conditions like those of northeastern Asia and northwestern America. Even when ice shrouded the northern part of Europe, the rest of the continent was apparently favored with a stimulating climate. Then as now, Europe was probably one of the regions where storms are most frequent. Hence it was free from the monotony which is so deadly in other regions. When the ice retreated our European ancestors doubtless followed slowly in its

wake. Thus their racial character was evolved in one of the world's most stimulating regions. Privation they must have suffered, and hardihood and boldness were absolutely essential in the combat with storms, cold, wild beasts, fierce winds, and raging waves. But under the spur of constant variety and change, these difficulties were merely incentives to progress. When the time came for the people of the west of Europe to cross to America, they were of a different caliber from the pre-'vious immigrants.

Two facts of physical geography brought Europe into contact with America. One of these was the islands of the North, the other the trade-winds of the South. Each seems to have caused a preliminary contact which failed to produce important results. As in the northern Pacific, so in the northern Atlantic, islands are stepping-stones from the Old World to the New. Yet because in the latter case the islands are far apart, it is harder to cross the water from Norway and the Lofoten Islands to Iceland and Greenland than it is to cross from Asia by way of the Aleutian Islands or Bering Strait. Nevertheless in the tenth century of the Christian era bold Norse vikings made the passage in the face of storm and wind. In their slender

open ships they braved the elements on voyage after voyage. We think of the vikings as pirates, and so they were. But they were also diligent colonists who tilled the ground wherever it would yield even the scantiest living. In Iceland and Greenland they must have labored mightily to carry on the farms of which the Sagas tell us. When they made their voyages, honest commerce was generally in their minds quite as much as was plunder. Leif, the son of that rough Red Eric who first settled Greenland, made a famous voyage to Vinland, the mainland of America. Like so many other voyagers he was bent on finding a region where men could live happily and on filling his boats with grapes, wood, or other commodities worth carrying home.

In view of the energy of the Norsemen, the traces of their presence in the Western Hemisphere are amazingly slight. In Greenland a few insignificant heaps of stones are supposed to show where some of them built small villages. Far in the north Stefansson found fair-haired, blue-eyed Eskimos. These may be descendants of the Norsemen, although they have migrated thousands of miles from Greenland. In Maine the Micmac Indians are said to have had a curious custom which they

may have learned from the vikings. When a chief died, they ehose his largest canoe. On it they piled dry wood, and on the wood they placed the body. Then they set fire to the pile and sent the blazing boat out to sea. Perhaps in earlier times the Miemacs onee watched the flaming funeral pyre of a fair-haired viking. As the ruddy flames leaped skyward and were reflected in the shimmering waves of the great waters the tribesmen must have felt that the Great Spirit would gladly welcome a chief who eame in such a blaze of glory.<sup>1</sup>

It seems strange that almost no other traces of the strong vikings are found in America. The explanation lies partly in the length and difficulty of the ocean voyage, and partly in the inhospitable character of the two great islands that served as stepping-stones from the Old World to the New. Iceland with its glaciers, storms, and long dreary winters is bad enough. Greenland is worse. Merely the tip of that island was known to the Norse — and small wonder, for then as now most of Greenland was shrouded in ice. Various Scandinavian authors, however, have thought that during the most prosperous days of the vikings the conditions in Greenland were not quite so bad as

\* For this information I am indebted to Mr. Stansbury Hagar.

at the present day. One settlement, Osterbyden, numbered 190 farms, 12 churches, 2 monasteries, and 1 bishopric. It is even stated that apple-trees bore fruit and that some wheat was raised. "Cattleraising and fishing," says Pettersson, "appear to have procured a good living. . . . At present the whole stock of cattle in Greenland does not amount to 100 animals."<sup>1</sup> In those days the ice which borders all the east coast and much of the west seems to have been less troublesome than now. In the earliest accounts nothing is said of this ice as a danger to navigation. We are told that the best sailing route was through the strait north of Cape Farewell Island, where today no ships can pass because of the ice. Since the days of the Norsemen the glaciers have increased in size, for the natives say that certain ruins are now buried beneath the ice, while elsewhere ruins can be seen which have been cut off from the rest of the country by advancing glacial tongues.

Why the Norsemen disappeared from the Western Hemisphere we do not exactly know, but there are interesting hints of an explanation. It appears

<sup>&</sup>lt;sup>1</sup>O. Pettersson, Climatic Variations in Historic and Prehistoric Times. Svenska Hydrogrifisk — Biologiska Kommissioneur Skrifter, Haft v. Stockholm.

that the fourteenth century was a time of great distress. In Norway the crops failed year after year because of cold and storms. Provinces which were formerly able to support themselves by agriculture were obliged to import food. The people at home were no longer able to keep in touch with the struggling colony in Greenland. No supplies came from the home land, no reënforcements to strengthen the colonists and make them feel that they were a part of the great world. Moreover in the late Norse sagas much is said about the ice along the Greenland coast, which seems to have been more abundant than formerly. Even the Eskimos seem to have been causing trouble, though formerly they had been a friendly, peaceable people who lived far to the north and did not disturb the settlers. In the fourteenth century, however, they began to make raids such as are common when primitive people fall into distress. Perhaps the storms and the advancing ice drove away the seals and other animals, so that the Eskimos were left hungry. They consequently migrated south and, in the fifteenth century, finally wiped out the last of the old Norse settlers. If the Norse had established permanent settlements on the mainland of North America, they might have

30

persisted to this day. As it was, the cold, bleak climate of the northern route across the Atlantic checked their progress. Like the Indians, they had the misfortune of finding a route to America through regions that are not good for man.

Though islands may be stepping-stones between the Old World and the New, they have not been the bringers of civilization. That function in the history of man has been left to the winds. The westerlies, however, which are the prevailing winds in the latitude of the United States and Europe, have not been of much importance. On the Atlantie side they were for many centuries a barrier to eontaet between the Old World and the New. On the Paeific side they have been known to blow Japanese vessels to the shores of America contrary to the will of the mariners. Perhaps the same thing may have happened in earlier times. Asia may thus have made some slight contribution to primitive America, but no important elements of civilization ean be traced to this source.

From la<sup>4</sup>itude 30° N. to 30° S. the trade-winds prevail. As they blow from the east, they make it easy for boats to come from Africa to America. In comparatively recent times they brought the slave ships from the Guinea coast to our Southern States.

The African, like the Indian, has passed through a most unfavorable environment on his way from central Asia to America. For ages he was doomed to live in a climate where high temperature and humidity weed out the active type of human being. Since activity like that of Europe means death in a tropical climate, the route by way of Africa has been if anything worse than by Bering Strait.

By far the most important occurrence which can be laid at the door of the trade-winds is the bringing of the civilization of Europe and the Mediterranean to the New World. Twice this may have happened, but the fir. ) occurrence is doubtful and left only a slight impress. For thousands of years the people around the Mediterranean Sea have been bold sailors. Before 600 B.C. Pharaoh Necho, so Herodotus says, had sent Phenician ships on a three-year cruise entirely around Africa. The Phenicians also sailed by way of Gibraltar to England to bring tin from Cornwall, and by 500 B.C. the Carthaginians were well acquainted with the Atlantic coast of northern Africa.

At some time or other, long before the Christian era, a ship belonging to one of the peoples of the eastern Mediterranean was probably blown to the shores of America by the steady trade-winds. Of

32

course, no one can say positively that such a voyage occurred. Yet certain curious similarities between the Old World and the New enable us to infer with a great deal of probability that it actually happened. The mere fact, for example, that the adobe houses of the Pueblo Indians of New Mexico are strikingly like the houses of northern Africa and Persia is no proof that the civilization of the Old World and the New are related. A similar physical environment might readily cause the same type of house to be evolved in both places. When we find striking similarities of other kinds, however, the case becomes quite different. The constellations of the zodiac, for instance, are typified by twelve living creatures, such as the twins, the bull, the lion, the virgin, the crab, and the goat. Only one of the constellations, the scorpion, presents any real resemblance to the animal for which it is named. Yet the signs of the zodiac in Mediterranean lands and in pre-Columbian America from Peru to southern Mexico are almost identical. Here is a list showing the Latin and English names of the constellations and their equivalents in the calendars of the Peruvians, Mexicans, and Mayas."

<sup>1</sup>See S. Hagar, The Bearing of Astronomy on the Problems of the Unity or Plurality and the Probable Place of Origin of the American Aborigines, in American Anthropologist, vol. x1v (1912), pp. 43-48.


#### RESTORATION OF THE INNER WING OF THE PALACE AT PALENQUE, MEXICO

Wood engraving in Ancient Cities of the New World, by Désiré Charnay.

#### RESTORATION OF THE INNER RIVE OF THE PALACE AF P.4.ENQCE, MEXICO

Wood environment for and the New World, by Désire Charman

3 .





33

Sign	English	Peruvian	Mexican	Maya
Aries	Ram	Llama	Flayer	
Taurus	Bull (originally Stag)	Stag	Stag or Deer	Stag
Gemini	Twins	Man and Woman		Two Generals
Cancer	Crab	Cuttlefish	Cuttlefish	Cuttlefish
Leo	Lion	Puma	Ocelot	Ocelot
Virgo	Virgin (Mother Goddess of Cereals)	Maize Mother	Maize Mother	Maize Mother
Libra	Scales (originally part of Scorpio)		Scorpion	Scorpion
Scorpio	Scorpion	Mummy	Scorpion	Scorpion
Sagit- tarius	Bowman		Hunter and War God	Hunter and War God
Capri- cornus	Sea Goat	Beard	Bearded God	
Aquarius	Water Pourer	Water	Water	Water
Pisces	Fishes(and Knot)	Knot	Twisted Reeds	

Notice how closely these lists are alike. The ram does not appear in America because no such animal was known there. The nearest substitute was the llama. In the Old World the second constellation is now called the bull, but curiously enough in earlier days it was called the stag in Mesopotamia. The twins, instead of being Castor and Pollux, may equally well be a man and a woman or two generals. To landsmen not familiar with creatures of the deep, the crab and the cuttlefish would not seem greatly different. The lion is unknown in America, but the creature which most nearly takes

his place is the puma or ocelot. So it goes with all the signs of the zodiac. There are little differences between the Old World and the New, but they only emphasize the resemblance. Mathematically there is not one chance in thousands or even millions that such a resemblance could grow up by accident. Other similarities between ceremonies or religious words in the Old World and the New might be pointed out, but the zodiac is illustration enough.

Such resemblances, however, do not indicate a permanent connection between Mediterranean civilization and that of Central America. They do not even indicate that any one ever returned from the Western Hemisphere to the Eastern previous to Columbus. Nor do they indicate that the civilization of the New World arose from that of the Old. They simply suggest that after the people of the Mediterrancan regions had become well civilized and after those of America were also sufficiently civilized to assimilate new ideas, a stray ship or two was blown by the trade-winds across the Atlantic. That hypothetical voyage was the precursor of the great journey of Columbus. Without the tradewinds this historic discoverer never could have found the West Indies. Suppose that a strong west wind had blown him backward on his course

when his men were mutinous. Suppose that he had been forced to beat against head winds week after week. Is there one chance in a thousand that even his indomitable spirit could have kept his craft headed steadily into the west? But because there were the trade-winds to bring him, the way was opened for the energetic people of Europe to possess the new continent. Thus the greatest stream of immigration commenced to flow, and the New World began to take on a European aspect.

### CHAPTER II

#### THE FORM OF THE CONTINENT

AMERICA forms the longest and straightest bone in the earth's skeleton. The skeleton consists of six great bones, which may be said to form a spheroidal tetrahedron, or pyramid with a triangular base, for when a globe with a fairly rigid surface collapses because of shrinkage, it tends to assume this form. That is what has happened to the earth. Geologists tell us that during the thousand million years, more or less, since geological history began, the earth has grown cooler and hence has contracted. Moreover some of the chemical compounds of the interior have been transformed into other compounds which occupy less space. For these reasons the earth appears to have diminished in size until now its diameter is from two hundred to four hundred miles less than formerly. During the process of contraction the crust has collapsed in four main areas, roughly triangular in **S6** 

#### THE FORM OF THE CONTINENT 37

shape. Between these stand the six ridges which we have called the bones. Each of the four depressed areas forms a side of our tetrahedron and is occupied by an ocean. The ridges and the areas immediately flanking the oceans for a the continents. The side which we may think of as the base contains the Arctic Ocean. The ridges surrounding it are broad and flat. Large parts of them stand above sea-level and form the northern portions of North America, Europe, and Asia. A second side is the Pacific Ocean with the great ridge of the two Americas on one hand and Asia and Australia on the other. Next comes the side containing the Indian Ocean in the hollow and the ridges of Africa and Australia on either hand. The last of the four sides contains the Atlantic Ocean and is bounded by Africa and Europe on one hand and North and South America on the other. Finally the tip of the pyramid projects above the surrounding waters, and forms the continent of Antarctica.

It may seem a mere accident that this tip lies near the South Pole, while the center of the  $op_{P}o$ site face lies near the North Pole. Yet this has been of almost infinite importance in the evolution not only of plants and animals but of men. The

38

reason is that this arrangement gives rise to a vast and almost continuous land mass in comparatively high latitudes. Only in such places does evolution appear to make rapid progress.<sup>1</sup>

Evolution is especially stimulated by two con-The first is that there shall be marked ditions. changes in the environment so that the process of natural selection has full opportunity to do its work. The second is that numerous new forms or mutants, as the biologists call them, shall be produced. Both of these conditions are most fully met in large continents in the temperate zone, for in such places climatic variations are most extreme. Such variations may take the form of extreme changes either from day to night, from season to season, or from one century to another. In any case, as Darwin long ago pointed out, they cause some forms of life to perish while others survive. Thus climatic variations are among the most powerful factors in causing natural selection and hence in stimulating evolution. Moreover it has lately been shown that variations in temperature are one of the chief causes of organic variation. Morgan and Plough,<sup>2</sup> for example, have discovered that

<sup>4</sup> Unpublished manuscript.

<sup>&</sup>lt;sup>1</sup> W. D. Matthew, Climate and Evolution, N. Y. Acad. Sci., 1915.

#### THE FORM OF THE CONTINENT 39

when a certain fly, called the drosophila, is subjected to extremes of heat or cold, the offspring show an unusually strong tendency to differ from the parents. Hence the climatic variability of the interior of large continents in temperate latitudes provides new forms of life and then selects some of them for preservation. The fossils found in the rocks of the earth's crust support this view. They indicate that most of the great families of higher animals originated in the central part of the great land mass of Europe and Asia. A second but much smaller area of evolution was situated in the similar part of North America. From these two centers new forms of life spread outward to other continents. Their movements were helped by the fact that the tetrahedral form of the earth causes almost all the continents to be united by bridges of land.

If any one doubts the importance of the tetrahedral form, let him consider how evolution would have been hampered if the land of the globe were arranged as isolated masses in low latitudes, while oceans took the place of the present northern continents. The backwardness of the indigenous life of Africa shows how an equatorial position retards evolution. The still more marked backwardness of Australia with its kangaroos and duck-billed

platypuses shows how much greater is the retardation when a continent is also small and isolated. Today, no less than in the past, the tetrahedral form of the earth and the relation of the tetrahedron to the poles and to the equator preserve the conditions that favor rapid evolution. They are the dominant factors in determining that America shall be one of the two great centers of civilization.

If North and South America be counted as one major land mass, and Europe, Asia, and Africa as another, the two present the same general features. Yet their mountains, plains, and coastal indentations are so arranged that what is on the east in one is on the west in the other. Their similarity is somewhat like that of a man's two hands placed palms down on a table.

On a map of the world place a finger of one hand on the western end of Alaska and a finger of the other on the northeastern tip of Asia and follow the main bones of the two continents. See how the chief mountain systems, the Pacific "cordilleras," trend away from one another, southeastward and southwestward. In the centers of the continents they expand into vast plateaus. That of America in the Rocky Mountain region of the United States reaches a width of over a thousand miles, while

#### THE FORM OF THE CONTINENT 41

that of Asia in Tibet and western China expands to far greater proportions.

From the plateaus the two eordilleras swing abruptly Atlanticward. The Eurasian eordillera extends through the Hindu Kush, Caueasus, and Asia Minor ranges to southern Europe and the Alps. Then it passes on into Spain and ends in the volcanoes of the Canary Islands. The American cordillera swings eastward in Mexico and eontinues as the isolated ranges of the West Indies until it ends in the volcanoes of Martinique. Central America appears at first sight to be a continuation of the great cordillera, but really it is something quite different - a mass of volcanie material poured out in the gap where the main chain of mountains breaks down for a space. In neither hemisphere, however, is the main southward sweep of the mountains really lost. In the Old World the cordillera revives in the mountains of Syria and southern Arabia and then runs southward along the whole length of eastern Africa. In America it likewise revives in the mighty Andes, which take their rise fifteen hundred miles east of the broken end of the northern cordillera in Mexico. In the Andes even more distinctly than in Africa the eordillera forms a mighty wall running north and

south. It expands into the plateau of Pern and Bolivia, just as its African compeer expands into that of Abyssinia, but this is a mere incident. The main bone, so to speak, keeps on in each case till it disappears in the great southern ocean. Even there, however, it is not wholly lost, for it revives in the cold, lofty continent of Antarctica, where it coalesces once more with the other great tetrahedral ridges of Africa and Australia.

It is easy to see that these great cordilleras have turned most of the earth's chief rivers toward the Atlantic and the Arctic Oceans. That is why these two oceans with an area of only forty-three million square miles receive the drainage from twenty million square miles of land, while the far larger Indian and Pacific Oceans with an area of ninetyone million square miles receive the rivers of only ten million square miles. The world's streams of civilization, like the rivers of water, have flowed from the great cordilleras toward the Atlantic. Half of the world's people, to be sure, are lodged in the relatively small areas known as China and India on the Pacific side of the Old World cordillera. Nevertheless the active streams of civilization have flowed mainly on the other side - the side where man apparently originated. From the

#### THE FORM OF THE CONTINENT 43

earliest times the mountains have served to determine man's chief migrations. Their rugged fastnesses hinder human movements and thereby give rise to a strong tendency to move parallel to their bases. During the days of primitive man the trend of the mountains apparently directed his migrations northeastward to Bering Strait and then southeastward and southward from one end of America to the other. In the same way the migrations to Europe and Africa which ultimately reached America moved mainly parallel to the mountains.

From end to end of America the great mountains form a sharp dividing line. The aboriginal tribes on the Pacific slope are markedly different from those farther east across the mountains. Brinton sums the case up admirably:

As a rule the tribes of the western coast are not connected with any east of the mountains. What is more singular, although they differ surprisingly among themselves in language, they have marked anthropologic similarities, physical and psychical. Virchow has emphasized the fact that the skulls from the northern point of Vancouver's Island reveal an unmistakable analogy to those from the southern coast of California; and this is to a degree true of many intermediate points. Not that the crania have the same indices. On

44

the contrary, they present great and constant differences within the same tribe; but these differences are analogous one to the other, and on fixed lines.

There are many other physical similarities which mark the Pacific Indians and contrast them with those east of the mountains. The eyes are less oblique, the nose flatter, the lips fuller, the chin more pointed, the face wider. There is more hair on the face and in the axilla, and the difference between the sexes is much more obvious.

The mental character is also in contrast. The Pacific tribes are more quiet, submissive, and docile; they have less courage, and less of that untamable independence which is so constant a feature in the history of the Algonquins and Iroquois.<sup>1</sup>

Although mountains may guide migrations, the plains are the regions where people dwell in greatest numbers. The plains in the two great land masses of the Old World and the New have the same inverse or right- and left-handed symmetry as the mountains. In the north the vast stretches from the Mackenzie River to the Gulf of Mexico correspond to the plains of Siberia and Russia from the Lena to the Black Sea. Both regions have a vast sweep of monotonous tundras at the north and both become fertile granaries in the center. Before the white man introduced the horse, the ox, and

D. G. Brinton, The American Race, pp. 103-4.

### THE FORM OF THE CONTINENT 45

iron ploughs, there prevailed an extraordinary similarity in the habits of the plains Indians from Texas to Alberta. All alike depended on the buffalo; all hunted him in much the same way; all used his skins for tents and robes, his bones for tools, and his horns for utensils. All alike made him the center of their elaborate rituals and danees. Because the plains of North America were easy to traverse, the relatively high culture of the ancient people of the South spread into the Mississippi Valley. Hence the Natchez tribe of Mississippi had a highly developed form of sun-worship and a well-defined easte system with three grades of nobility in addition to the common people. Even farther north, almost to the Ohio River, traces of the sun-worship of Mexico had penetrated along the easy pathway of the plains.

South of the great granaries of North America and Eurasia the plains are broken, but occur again in the Orinoco region of South America and the Sahara of Africa. Thenee they stretch almost unbroken toward the southern end of the continents. In view of the fertility of the plains it is strange that the centers of civilization have so rarely been formed in these vast level expanses.

The most striking of the inverse resemblances

between America and the Old World are found along the Atlantic border. In the north of Europe the White Sea corresponds to Hudson Bay in America. Farther toward the Atlantic Ocean Seandinavia with its mountains, glaeiers, and fiords is similar to Labrador, although more favored because warmer. Next the islands of Great Britain occupy a position similar to that of Newfoundland and Prinee Edward Island. But here again the eastern elimate is much more favorable than the western. Although practically all of Newfoundland is south of England, the American island has only six inhabitants per square mile, while the European country has six hundred. To the east of the British Isles the North Sea, the Baltie, and Lakes Ladoga and Onega correspond in striking fashion to the Gulf of St. Lawrence, the river of the same name, and the Great Lakes from Ontario to Superior. Next the indented shores of western France and the peninsula of Spain resemble our own indented coast and the peninsula of Florida. Here at last the American regions are as favored as the European. Farther south the Mediterranean and Black seas penetrate far into the interior just as does the Gulf of Mexico, and each continent is nearly cut in two where the

#### THE FORM OF THE CONTINENT 47

canals of Suez and Panama respectively have been trenched. Finally in the southern continents a long swing eastward in America balances a similar swing westward in Africa. Thus Cape Saint Roque and Cape Verde are separated by scarcely 16° of longitude, although the extreme points of the Gulf of Mexico and the Black Sea are 140° apart. Finally to the south of the equator the continents swing away from one another once more, preserving everywhere the same curious inverse relationship.

Even more striking than the inverse resemblance of the New World to the Old is the direct similarity of North and South America. In physical form the two continents are astonishingly alike. Not only does each have the typical triangular form which would naturally arise from tetrahedral shrinking of the globe, but there are four other cardinal points of resemblance. First, in the northeast each possesses an area of extremely ancient rocks, the Laurentian highlands of Quebec and Labrador in North America and the highlands of Guiana in South America. Second, in the southeast lie highlands of old but not the most ancient rocks stretching from northeast to southwest in the Appulachian region of North America and in

48

the Brazilian mountains of the southern continent. Third, along the western side of eae<sup>1</sup> continent recent crustal movements supplemented by voleanic action on a magnificent scale have given rise to a complex series of younger mountains, the two great cordilleras. Finally, the spaces between the three mountain masses are occupied by a series of vast confluent plains which in each case extend from the northern ocean to the southern and bend around the southeastern highlands. These plains are the newest part of America, for many of them have emerged from the sea only in recent geological times. Taken as a whole the resemblance between the two continents is striking.

If these four physiographic provinces of North and South America lay in similar latitudes in the respective continents we might expect each pair to have a closely similar effect on life. In fauna, flora, and even in human history they would present broad and important resemblances. As a matter of fact, however, they are as different as can well be imagined. Where North America is bathed by icy waters full of seals and floating ice South America is bathed by warm seas full of flying-fish and coral reefs. The northern continent is broadest in the cool latitudes that are most

### THE FORM OF THE CONTINENT 4

favorable for human activity. The southern expands most widely in latitudes whose debilitating monotony of heat and moisture is the worst of handicaps to human progress. The great rivers of the northern continent correspond very closely to those of the southern. The Mackenzie, however, is bound in the rigid bands of winter for eight months each year, while the Orinoco, the corresponding South American river, lies sweltering under a tropical sun which burns its grassy plains to bitter dust even as the sharp cold reduced the Mackenzie region to barren tundra. The St. Lawrence flows through fertile grain fields and the homes of an active people of the temperate zone. but the Amazon winds its slow way amid the malarious languor of vast tropical forests in which the trees shut out the sky and the few natives are apathetic with the eternal inertia of the hot, damp tropics.

Only when we come to the Mississippi in the northern continent and the Rio de la Plata in the southern do we find a pair of rivers which correspond to any degree in the character of the life surrounding them, as well as in their physiographic character. Yet even here there is a vast difference, especially in the upper courses of the river. Each at its mouth flows through a rich, fertile plain occupied

50

by a progressive, prosperous people. But the Rio de la Plata takes its rise in one of the world's most backward plains, the home of uncivilized Indians, heartless rubber adventurers, and the most rapacious of officials. Not infrequently, the degenerate white men of these regions, yielding to the subtle and insidious influence of the tropics, inflict the most outrageous abuses upon the natives, and even kill them on slight provocation. The natives in turn hate their oppressors, and when the chance comes betray them or leave them to perish in sickness and misery. The upper Mississippi, on the other hand, comes from a plain where agriculture is carried on with more labor-saving devices than are found anywhere else in the world. There States like Wisconsin and Minnesota stand in the forefront of educational and social progress. The contrasts between the corresponding rivers of the two Americas are typical of the contrasts in the history of the two continents.

# CHAPTER III

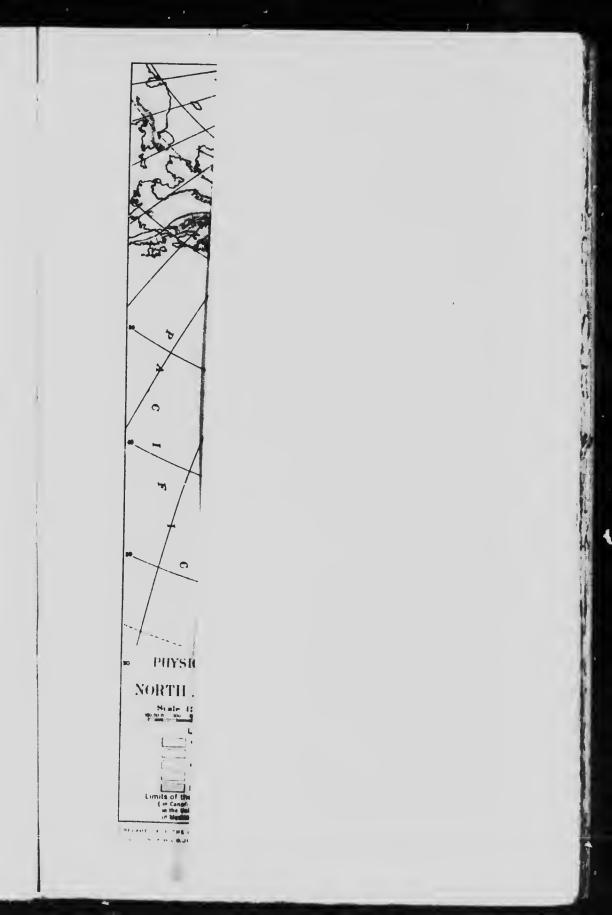
#### THE GEOGRAPHIC PROVINCES OF NORTH AMERICA

THE four great physical divisions of North America - the Laurentian highland, the Appalachian highland, the plains, and the western cordillera - are strikingly different in form and structure. The Laurentian highland presents a monotonous waste of rough hills, irregular valleys, picturesque lakes, and crooked rivers. Most of it is thinly clothed with pine trees and bushes such as the blueberry and huckleberry. Yet everywhere the ancient rock crops out. No one can travel there without becoming tiresomely familiar with finegrained, shattered schists, coarse granites, and their curiously banded relatives, the gneisses. This rocky highland stretches from a little north of the St. Lawrence River to Hudson Bay, around which it laps in the form of a V, and so is known as the Archæan V or shield.

Everywhere this oldest part of the Western

52

Hemisphere presents unmistakable signs of great age. The schists by their fine crumpling and scaly flakes of mineral show that they were formed deep in the bowels of the earth, for only there could they be subjected to the enormous pressure needed to transform their minerals into sheets as thin as paper. The coarse granites and gneisses proclaim still more clearly that they must have originated far down in the depths of the earth; their huge crystals of mica, quartz, hornblende, feldspar, and other minerals could never have been formed except under a blanket of rock which almost prevented the original magmas from cooling. The thousands or tens of thousands of feet of rock which once overlay the schists and still more the granites and gneisses must have been slowly removed by erosion, for there was no other way to get rid of them. This process must have taken tens of millions of years, and yet the whole work must have been practically completed a hundred or perhaps several hundred million years ago. We know this because the self-same ancient eroded surface which is exposed in the Laurentian highland is found dipping down under the oldest known fossiliferous rocks. Traces of that primitive land surface are found over a large part of the American continent.





.



Elsewhere they are usually buried under later strata laid down when the continent sank in part below sea-level. Only in Laurentia has the land remained steadily above the reach of the ocean throughout the millions of years.

Today this old, old land might be as rich as many others if climate had been kind to it. Its soil, to be sure, would in many parts be sandy because of the large amount of quartz in the rocks. That would be a small handicap, however, provided the soil were scores of feet deep like the red soil of the corresponding highland in the Guiana region of South America. But today the North American Laurentia has no soil worth mentioning. For some reason not yet understood this was the part of America where snow accumulated most deeply and where the largest glaciers were formed during the last great glacial period. Not once but many times its granite surface was shrouded for tens of thousands of years in ice a mile or more thick. As the ice spread outward in almost every direction, it scraped away the soil and gouged innumerable hollows in the softer parts of the underlying rock. It left the Laurentian highland a land of rocky ribs rising between clear lakes that fill the hollows. The lakes are drained by rapid rivers

which wind this way and that in hopeless confusion as they strive to move seaward over the strangely uneven surface left by the ice. Such a land is good for the hunter and trapper. It is also good for the summer pleasure-seeker who would fain grow strong by paddling a canoe. For the man who would make a permanent home it is a rough, inscrutable region where one has need of more than most men's share of courage and persistence. Not only did the climate of the past cause the ice to scrape away the soil, but the climate of the present is so eold that even where new soil has accumulated the farmer can scarcely make a living.

Around the borders of the Laurentian highland the ice accomplished a work quite different from the devastation of the interior. One of its chief activities was the scouring of a series of vast hollows which now hold the world's largest series of lakes. Even the lakes of Central Africa cannot compare with our own Great Lakes and the other smaller lakes which belong to the same series. These additional lakes begin in the far north with Great Bear Lake and continue through Great Slave Lake, Lake Athabasea, and Lake Winnipeg to the Lake of the Woods, which drains into Lake Superior. All these lakes lie on the edge of the great Laurenn

y

d

)Г

w

0

1-

n

)t

0

ıt

d

d

n

f

-

of

t

r

5.

h

e

e

۲.

-

tian shield, where the ice, crowding down from the highland to the north and east, was compressed into certain already existent hollows which it widened, deepened, and left as vast bowls ready to be filled with lakes.

South and southwest of the Laurentian highland the great ice sheet proved beneficial to man. There, instead of leaving the rock naked, as in the Laurentian region, it merely smoothed off many of the irregularities of the surface and covered large areas with the most fertile soil.

In doing this, to be sure, the ice-cap scoured some hollows and left a vastly larger number of basins surrounded in whole or in part by glacial débris. These have given rise to the innumerable lakes, large and small, whose beauty so enhances the charms of Canada, New England. New York, Minnesota, and other States. They serve as reservoirs for the water supply of towns and power plants and as sources of ice and fish. Though they take land from agriculture, they probably add to the life of the community as much in other ways as they detract in this. Moreover glaciation diverted countless streams from their old courses and made them flow over falls and rapids from which water-power can easily be developed. That is one

reason why glaciated New England contains over forty per cent of all the developed water-power in the United States.

Far more important, however, than the glacial lakes and rivers is the fertile glacial soil. It comes fresh from the original rocks and has not yet been exhausted by hundreds of thousands of years of weathering. It also has the advantage of being well mixed, for generally it is the product of scrapings from many kinds of rocks, each of which contributes its own particular excellence to the general Take Wisconsin as an example.<sup>1</sup> composition. Most parts of that State have been glaciated, but in the southwest there lies what is known as the "driftless area" because it is not covered with the "drift" or glacial débris which is thickly strewn over the rest of the State. A comparison of otherwise similar counties lying within and without the driftless area shows an astonishing contrast. In 1910 the average value of all the farm land in twenty counties covered with drift amounted to \$56.90 per acre. In six counties partly covered with drift and partly driftless the value was \$59.80

<sup>&</sup>lt;sup>1</sup> R. H. Whitbeck, Economic Aspects of Glaciation in Wisconsin, in Annals of the Association of American Geographers, vol. 111 (1913), pp. 62-67.

per acre, while in thirteen counties in the driftless area it was only \$33.30 per acre. In spite of the fact that glaciation causes swamps and lakes, the proportion of land cultivated in the glaciated areas is larger than in the driftless. In the glaciated area 61 per cent of the land is improved and in the driftless area only 43.5 per cent. Moreover, even though the underlying rock and the original topography be of the same kind in both cases, the average yield of crops per acre is greater where the ice has done its work. Where the country rock consists of limestone, which naturally forms a rich soil, the difference in favor of the glaciated area amounts to only 1 or 2 per cent. Where the country rock is sandy, the soil is so much improved by a mixture of fertilizing limestone or even of clay and other materials that the average yield of crops per acre in the glaciated areas is a third larger than in the driftless. Taking everything into consideration it appears that the ancient glaciation of Wisconsin increases the present agricultural output by from 20 to 40 per cent. Upwards of 10,000,000 acres of glaciated land have already been developed in the most populous parts of the State. If the average value of all products on this area is reckoned at \$15 per acre and if the increased value of agricul-

tural products due to glaciation amounts to 30 per cent, then the net value of glaciation per year to the farmers of Wisconsin is \$45,000,000. This means about \$300 for each farmer in the glaciated area.

Wiseonsin is by no means unique. In Ohio, for instance, there is also a driftless area.' It lies in the southeast along the Ohio River. The difference in the value of the farm land there and in the glaciated region is extraordinary. In the driftless area the average value per acre in 1910 was less than \$24, while in the glaciated area it was nearly \$64. Year by year the proportion of the population of the State in the unglaeiated area is steadily decreasing. The difference between the two parts of the State is not due to the underlying rock structure or to the rainfall except to a slight degree. Some of the difference is due to the faet that important cities such as Cleveland and Toledo lie on the fertile level strip of land along the lake shore, but this strip itself, as well as the lake, owes much of its character to glaciation. It appears, therefore, that in Ohio. perhaps even more than in Wisconsin, man prospers most in the parts where the ice has done its work

<sup>1</sup> William H. Hess, The Influence of Glaciation in Ohio, in Bulletin of the Geographical Society of Philadelphia, vol. xv (1917), pp. 19-42.

r

e

S

r

n

e


S

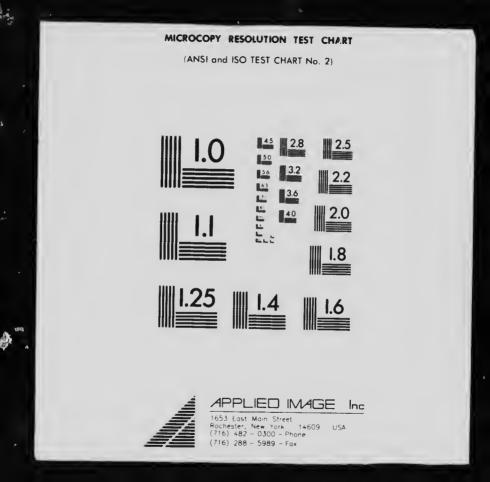
s

5

We have taken Wisconsin and Ohio as examples, but the effect of glaciation in those States doe, not differ materially from its effect all over southern Canada and the northern United States from New England to Kansas and Minnesota. Each year the people of these regions are richer by perhaps a billion dollars because the ice scraped its way down from Laurentia and spread out over the borders of the great plains on the west and of the Appalachian region on the east.

We have eonsidered the Laurentian highland and the glaciation which centered there. Let us now turn to another highland only the northern part of which was glaciated. The Appalachian highland, the second great division of North America, eonsists of three parallel bands which extend southwestward from Newfoundland and the St. Lawrence River to Georgia and Alabama. The eastern and most important band consists of hills and mountains of ancient crystalline rocks, somewhat resembling those of the Laurentian highland but by no means so old. West of this comes a broad valley eroded for the most part in the softer portions of a highly folded series of sedimentary rocks which are of great age but younger than the





60

crystalline rocks to the east. The third band is the Alleghany plateau, composed of almost horizontal rocks which lie so high and have been so deeply dissected that they are often called mountains.

The three Appalachian bands by no means preserve a uniform character throughout their entire length. The eastern crystalline band has its chief development in the northeast. There it comprises the whole of New England and a large part of the maritime provinces of Canada as well as Newfoundland. Its broad development in New England causes that region to be one of the most clearly defined natural units of the United States. Ancient igneous rocks such as granite lie intricately mingled with old and highly metamorphosed sediments. Since some of the rocks are hard and others soft and since all have been exposed to extremely long erosion, the topography of New England consists typically of irregular masses of rounded hills free from precipices. Here and there hard masses of unusually resistant rock stand up as isolated rounded heights, like Mount Katahdin in Maine. They are known as "monadnocks" from the mountain of that name in southern New Hampshire. In other places larger and more irregular masses of hard rock form mountain groups like the White

Mountains, the Green Mountains, and the Berkshires, each of which is merely a great series of monadnocks.

e

ıl

y

e f

t

S

v t

5

In the latitude of southern New York the crystalline rocks are compressed into narrow compass and lose their mountainous character. They form the irregular hills on which New York City itself is built and which make the suburbs of Westchester County along the eastern Hudson so diverse and beautiful. To the southeast the topography of the old crystalline band becomes still less pronounced, as may be seen in the rolling, fertile hills around Philadelphia. Farther south the band divides into two parts, the mountains proper and the Piedmont plateau. The mountains begin at the Blue Ridge, which in Virginia raises its even-topped heights mile after mile across the length of that State. In North Carolina, however, they lose their character as a single ridge and expand into the broad mass of the southern Appalachians. There Mount Mitchell cominates the eastern part of the American continent and is surrounded by over thirty other mountains rising to a height of at least six thousand feet. The Piedmont plateau, which lies at the eastern foot of the Blue Ridge, is not really a plateau but a peneplain or ancient lowland worn

almost to a plain. It expands to a width of one hundred miles in Virginia and the Carolinas and forms the part of those States where most of the larger towns are situated. Among its low gentle heights there rises an oceasional little monadnock like Chapel Hill, where the University of North Carolina lies on a rugged eminence which strikingly reealls New England. For the most part, however, the hills of the Piedmont region are lower and more rounded than those in the neighborhood of Philadelphia. The country thus formed has many advantages, for it is flat enough to be used for agriculture and yet varied enough to be free from the monotony of the level plains.

The prolonged and broken inner valley forming the seeond band of the Appalachians was of some importance as a highway in the days of the Indians. Today the main highways of traffic touch it only to cross it as quickly as possible. From Lake Champlain it trends straight southward in the Hudson Valley until the Catskills have been passed. Then, while the railroads and all the traffic go on down the gorge of the Hudson to New York, the valley swings off into Pennsylvania past Seranton, Wilkesbarre, and Harrisburg. There the underlying rock consists of a series of alternately hard

ne

nd

he

le

k

h

y

г,

'e

l-

e

)

and soft layers which have been crumpled up much as one might wrinkle a rug with one's foot. The pressure involved in the process changed and hardened the rocks so much that the eoal which they contain was converted into anthracite, the finest coal in all the world and the only example of its kind. Even the famous Welsh eoal has not been so thoroughly hardened. During a long period of erosion the tops of the folded layers were worn off to a depth of thousands of feet and the whole country was converted into an almost level plain. Then in the late geological period known as the early Tertiary the land was lifted up again, and onee more erosion went on. The soft rocks were thus etched away until broad valleys were formed. The hard layers were left as a bewildering succession of ridges with flat tops. A single ridge may double back and forth so often that the region well deserves the old Indian name of the "Endless Mountains." Southwestward the valley grows narrower, and the ridges which break its surface become straighter. Everywhere they are flat-topped, steep-sided, and narrow, while between them lie parts of the main valley floor, flat and fertile. Here in the south, even more elearly than in the north, the valley is bordered on the east by the sharply upstanding

range of the crystalline Appalachians, while on the west with equal regularity it comes to an end in an escarpment which rises to the Alleghany plateau.

This plateau, the third great band of the Appalachians, begins on the south side of the Mohawk Valley. To the north its place is taken by the Adirondacks, which are an outlier of the great Laurentian area of Canada. The fact that the outlier and the plateau are separated by the low strip of the Mohawk Valley makes this the one place where the highly complex Appalachian system can easily be crossed. If the Alleghany plateau joined the Adirondacks, Philadelphia instead of New York would be the greatest city of America. Where the plateau first rises on the south side of the Mohawk, it attains heights of four thousand feet in the Catskill Mountains. We think of the Catskills as mountains, but their steep cliffs and tabletopped heights show that they are really the remnants of a plateau, the nearly horizontal strata of which have not yet been worn away. Westward from the Catskills the plateau continues through central New York to western Pennsylvania. Those who have traveled on the Pennsylvania Railroad may remember how the railroad climbs the escarpment at Altoona. Farther east the train

the

an

u.

Da-

wk

he

at

ıt-

ip

ce

ın

ed

k

le

)-

n

S

f

ł

has passed alternately through gorges cut in the parallel ridges and through fcrtile open valleys forming the main floor of the inner valley. Then it winds up the long ascent of the Alleghany front in a splendid horseshoe curve. At the top, after a short tunnel, the train emerges in a wholly different country. The vallcys are without order or system. They wind this way and that. The hills are not long ridges but isolated bits left between the winding valleys. Here and there beds of coal blacken the surface, for here we are among the rocks from which the world's largest coal supply is derived. Since the layers lie horizontally and have never been compressed, the same material which in the inner valley has been changed to hard, cleanburning anthracite here remains soft and smoky.

In its southwestern continuation through West Virginia and Kentucky to Tennessee the plateau maintains many of its Pennsylvanian characteristics, but it now rises higher and becomes more inaccessible. The only habitable portions are the bottoms of the valleys, but they are only wide enough to support a most scanty population. Between them most of the land is too rough for anything except forests. Hence the people who live at the bottoms of the valleys are strangely isolated.

They see little or nothing of the world at large or even of their neighbors. The roads are so few and the trails so difficult that the farmers cannot easily take their produce to market. Their only recourse has been to convert their bulky corn into whisky, which occupied little space in proportion to its value. Since the mountaineer has no other means of getting ready money, it is not strange that he has bccome a moonshiner and has fought bitterly for what he genuinely believed to be his rights in that occupation. Education has not prospered on the plateau because the narrowness of the valleys causes the population to be too poor and too scattered to support schools. For the same reason feuds grow up. When people live by themselves they become suspicious. Not being used to dealing with their neighbors, they suspect the motives of all but their intimate friends. Moreover, in those deep valleys, with their steep sides and their general inaccessibility, laws cannot easily be enforced, and therefore each family takes the law into its own hands.

Today the more rugged parts of the Appalachian system are chiefly important as a hindrance to communication. On the Atlantic slope of the old crystalline band there are great  $3^{\circ}$  eas of gentle relief where an abundant popu' lon can dwell. or

ınd

sily

rse

ky,

its

ans

has

for

hat

the

ses

l to

wo

me

leir

ıeir

ys,

bil-

ore

ian

to

old

tlc

ell.

Westward on the edges of the plateau and the plains beyond a still greater population ean find a living, but in the intervening space there is opportunity for only a few. The great problem is to cross the mountains as easily as possible. Each accessible crossing-place is associated with a city. Boston, as well as New York, owes much to the low Mohawk-Hudson route, but is badly handicapped because it has no easy means of crossing the eastern crystalline band. Philadelphia, on the other hand, benefits from the faet that in its vicinity the erystallines are low and can readily be erossed even without the aid of the valleys of the Delaware and Schuylkill rivers. It is handicapped, however, by the Alleghany escarpment at Altoona, even though this is lower there than farther south. Baltimore, in the same way, owes much of its growth to the easy pathways of the Susquehanna on the north and the Potomac on the south. Farther south both the crystalline band and the Alleghany plateau become more difficult to traverse, so that communication between the Atlantic coast and the Mississippi Valley is reduced to small proportions. Happy is New York in its situation where no one of the three bands of the Appalachians opposes any obstacle.

The plains of North America form the third of the four main physical divisions of the continent. For the most part they lie between the great western cordillera on one side and the Laurentian and Appalachian highlands on the other. Yet they lap around the southern end of the Appalachians and run far up the Atlantic coast to New York. They remained beneath the sea till a late date, much later than the other three divisions. They were not, however, covered with deep water like that of the abysmal oceans, but only with shallow seas from which the land at times emerged. In spite of the old belief to the contrary, the continents appear to be so permanent that they have occupied practically their present positions from the remotest geological times. They have moved slowly up and down, however, so that some parts have frequently been submerged, and the plains are the parts that remained longest under water.

The plainc of North America may be divided into four parts according to the character of their surface: the Atlantic coastal plain, the prairies, the northwestern peneplain, and the southwestern high plains. The Atlantic coastal plain lies along the Atlantic coast from New York southward to Florida and Alabama. It also forms a great em-

bayment up the Mississippi Valley as far as the Ohio River, and it extends along the shore of the Gulf of Mexico to the Rio Grande. The chief characteristic of this Atlantic and Gulf coastal plain is its belted nature. One layer of rocks is sandy, another consists of limestone, and a third of clay. When uplifted and eroded each assumes its own special topography and is covered with its own special type of vegetation. Thus in South Carolina and Georgia the crystalline Piedmont band of the Appalachian province is bordered on the southeast by a belt of sandstone. This rock is so far from the sea and has been raised so high above it that erosion has converted it into a region of gentle hills, whose tops are six hundred or seven hundred feet above sea-level. Its sandy soil is so poor that farming is difficult. The hills are largely covered with pine, yielding tar and turpentine. Farther seaward comes a broad band of younger rock which forms a clayey soil or else a yellow sandy loam. These soils are so rich that splendid cotton crops can be raised, and hence the region is thickly populated. Again there comes a belt of sand, the so-called "pine barrens," which form a poor section about fifty miles inland from the coast. Finally the coastal belt itself has emerged from

rd of nent. westand y lap and They nuch were at of seas te of pear oracotest and ntly that

ided heir ries, tern long d to em-

beneath the sea so recently and lies so nearly at sea-level that it has not been greatly eroded, and is still covered with numerous marshes and swamps. The rich soil and the moisture are good for rice, but the region is so unhealthy and so hard to drain that only small parts are inhabited.

Everywhere in the coastal plain this same belted character is more or less evident. It has much to do with all sor activities from farming to politics. On consulting the map showing the cotton production of the United States in 1914, one notices the two dark bands in the southeast. One of them, extending from the northwestern part of South Carolina across Georgia and Alabama, is due to the fertile soil of the Piedmont region. The other, lying nearer the sea, begins in North Carolina and extends well into Alabama before it swings around to the northwest toward the area of heavy production along the Mississippi. It is due to the fertile soil of that part of the co stal plain known as the "cotton belt." Portions of it are called the "black belt," not because of the colored population, but because of the darkness of the soil. Since this land has always been prosperous, it has regularly been conservative in politics.

The Atlantic coastal plain is by no means the

ly at .nd is mps. , but lrain elted ch to

poliotton tices hem, outh o the ther, and bund dueertile s the lack but land been

the

only part of the United States where the fertility of the soil is the dominant fact in the life of the people. Because of their rich soil the prairies which extend from western Ohio to the Missouri River and northward into Canada are fast becoming the most steadily prosperous part of America. They owe their surpassing riehness largely to glaciation. We have already seen how the coming of the ice-sheet benefited the regions on the borders of the old Laurentian highland. This same benefit extended over practically the whole of what are now the prairies. Before the advent of the iee the whole section consisted of a broadly banded coastal plain much older than that of the Atlantic coast. When the iee with its burden of material seraped from the hills of the north passed over the coastal plain, it filled the hollows with rich new soil. The iey streams that flowed out from the glaciers were full of fine sediment, which they deposited over enormous flood plains. During dry seasons the winds picked up this dust and spread it out still more widely, forming the great banks of yellow loess whose fertile soil mantles the sides of many a valley in the Mississippi basin. Thus glaciers, streams. and winds laid down ten, twenty, fifty, or even one hundred feet of the finest, most fertile soil.

We have already seen how much the soil was improved by glaciation in Wisconsin and Ohio. It was in the prairie States that this improvement reached a maximum. The soil there is not only fine grained and free from rocks, but it consists of particles brought from widely different sources and is therefore full of all kinds of plant foods. In most parts of the world a fine-grained soil is formed only after a prolonged period of weathering which leaches out many valuable chemical elements. In the prairies, however, the soil consists largely of materials that were mechanically ground to dust by the ice without bang exposed to the action of weathering. Thus they have reached their present resting-places without the loss of any of their original plant foods. When such a soil is found with a climate which is good for crops and which is also highly stimulating to man, the combination is almost ideal. There is some justification for those who say that the north central portion of the United States is more fortunate than any other part of the carth. Nowhere else, unless in western Europe, is there such a combination of fertile soil, fine climate, easy communication, and possibilities for manufacturing and commerce. Iron from that outlier of the I aurentian highland which

forms the peninsula of northern Michigan can easily be brought by water almost to the center of the prairie region. Coal in vast quantities lies directly under the surface of this region, for the rock of the ancient coastal plain belongs to the same Pennsylvanian series which yields most of the world's coal. Here man is, indeed, blessed with resources and opportunities scarcely equaled in any other part of the world, and finds the only drawbacks to be the extremes of temperature in both winter and summer and the remoteness of the region from the sea. Because of the richness of their heritage and because they live safely protected from threats of foreign aggression, the people who live in this part of the world are in danger of being slow to feel the currents of great world movements.

The western half of the plains of North America consists of two parts unlike either the Atlantic coastal plain or the prairies. From South Dakota and Nebraska northward far into Canada and westward to the Rocky Mountains there extends an ancient peneplain worn down to gentle relief by the erosion of millions of years. It is not so level as the plains farther east nor so low. Its western margin reaches heights of four or five

was hio. lent only s of and lost only nich In ∕ of lust ı of ent igih a ilso alose the her esttile ssion ich

 $\mathbf{73}$ 

thousand feet. Here and there, especially on the western side, it rises to the crest of a rugged escarpment where some resistant layer of rocks still holds itself up against the forces of erosion. Elsewhere its smooth surfaces are broken by lavacapped mesas or by ridges where some ancient volcanic dike is so hard that it has not yet been worn away. The soil, though excellent, is thinner and less fertile than in the prairies. Nevertheless the population might in time become as dense and prosperous as almost any in the world if only the rainfall were more abundant and good supplies of coal were not quite so far away. Yet in spite of these handicaps the northwestern peneplain with its vast open stretches, its cattle, its wheat, and its opportunities is a most attractive land.

South of Nebraska and Wyoming the "high plains," the last of the four great divisions of the plains, extend as far as western Texas. These, like the prairies, have been built up by deposits brought from other regions. In this case, however, the deposits consist of gravel, sand, and silt which the rivers have gradually washed out from the Rocky Mountains. As the rivers have changed their courses from one bed to another, layer after layer has been laid down to form a vast plain like a

gently sloping beach hundreds of miles wide. In most places the streams are no longer building this up. Frequently they have carved narrow valleys hundreds of feet deep in the materials which they formerly deposited. Elsewhere, however, as in western Kansas, most of the country is so flat that the horizon is like that of the ocean. It seems almost incredible that at heights of four or five thousand feet the plains can still be so wonderfully level. When the grass is green, when the spring flowers are at their best, it would be hard to find a picture of greater beauty. Here the buffalo wandered in the days before the white man destroyed them. Here today is the great cattle region of America. Here is the region where the soul of man is filled with the feeling of infinite space.

To the student of land forms there is an everpresent contrast between those due directly to the processes which build up the earth's surface and those due to the erosive forces which destroy what the others have built. In the great plains of North America two of the divisions, that is, the Atlantic coastal plain of the southeast and the peneplain of the northwest, owe their present form to the forces of erosion. The other two, that is, the

the escks on.. varolorn and the of ith its

igh the ike ght dethe ky eir ver

76

prairies and the high plains, still bear the impress of the original processes of deposition and have been modified to only a slight extent by erosion.

A similar but greater contrast separates the mountains of eastern North America and those of the wester cordillera - the fourth and last of the main physical divisions of the continent. In both the Laurentian and the Appalachian highlands the eastern mountains show no trace of the original forms produced by the faulting of the crust or by volcanic movements. All the original distinctive topography has been removed. What we see today is the product of erosion working upon rocks that were thousands of feet beneath the surface when they were brought to their present positions. In the western cordillera, on the contrary, although much of the present form of the land is due to erosion, a vast amount is due directly to socalled "tectonic" activities such as the breaking of the crust, the pouring out of molten lavas, and the bursting forth of explosive eruptions.

The character of these tectonic activities has differed widely in different parts of the cordillera. A broad upheaval of great blocks of the earth's crust without tilting or disturbance has produced the plateaus of Arizona and Utah. The gorges that

ess

ave

the

e of

of

In

ıds

nal

by

ive

to-

eks

ice

ns.

al-

ue

**SO-**

ng

nd

as

ra.

h's

ed

at

have been rapidly cut into such great upheaved blocks form part of the world's most striking scenery. The Grand Canyon of the Colorado with its tremendous platforms, mesas, and awe-inspiring cliffs could have been formed in no other way. Equally wonderful are some of the narrow canyons in the broadly upheaved plateaus of southern Utah where the tributaries of the Virgin and other rivers have cut red or white chasms thousands of feet deep and so narrow that at their bottoms perpetual twilight reigns. It is a curious proof of the fallibility of human judgment that these great gorges are often cited as the most striking examples of the power of erosion. Wonderful as these gorges certain! r are, the Piedmont plain or the northwestern peneplain is far more wonderful. Those regions had their grand canyons once upon a time, but now erosion has gone so far that it has reduced the whole area to the level of the bottoms of the gorges. Though such a fate is in store for all the marvelous scenery of the western cordillera, we have it, for the present at least, as one of the most stimulating panoramas of our American environment. No man worthy of the name can sit on the brink of a great canyon or gaze up from the dark depths of a gorge without a sense of awe and

78

wonder. There, as in few other places, Nature shows with unmistakable grandeur the marvelous power and certainty with which her laws work out the destiny of the universe.

In other parts of the great American cordillera some of the simplest and youngest mountain ridges in the world are found. In southern Oregon, for example, lava blocks have been broken and uplifted and now stand with steep fresh faces on one side and with the old surface inclining more gently on the other. Tilted blocks on a larger scale and much more deeply carved by erosion are found in the lofty St. Elias Mountain of Alaska, where much of the erosion has been done by some of the world's greatest glaciers. The western slope of the Wasatch Mountains facing the desert of Utah is the wall of a huge fracture, as is the eastern face of the Sierra Nevadas facing the deserts of Nevada. Each of these great faces has been deeply eroded. At the base, however, recent breaking and upheaval of the crust have given rise to fresh uncroded slopes. Some take the form of triangular facets, where a series of ridges has been sliced across and lifted up by a great fault. Others assume the shape of terraces which sometimes continue along the base of the mountains for scores of

miles. In places they seem like bluffs cut by an ancient lake, but suddenly they change their altitude or pass from one drainage area to another as no lake-formed strand could possibly do.

In other parts of the cordillera, mountains have been formed by a single arching of the crust without any breaking. Such is the case in the Uinta Mountains of northwestern Utah and in some of the ranges of the Rocky Mountains in Colorado. The Black Hills of South Dakota, although lying out in the plains, are an example of the same kind of structure and really belong to the cordillera. In them the layers of the earth's crust have been bent up in the form of a great dome. The dome structure, to be sure, has now been largely destroyed. for erosion has long been active. The result is that the harder strata form a series of concentric ridges, while between them are ring-shaped valleys, one of which is so level and unbroken that it is known to the Indians as the "race-course." In other parts of the cordillera great masses of rock have been pushed horizontally upon the tops of others. In Montana, for example, the strata of the plains have been bent down and overridden by those of the mountains. These are only a few of the countless forms of breaking, faulting, and crumpling which

ure ous out

era

ges for ıpne tly nd nd ere he he is ce la. ed. pnar ed ls-

n-

of

80

have given to the cordillera an almost infinite variety of scenery.

The work of mountain building is still active in the western cordillera, as is evident from such an event as the San Francisco earthquake. In the Owens Valley region in southern California the gravelly beaches of old lakes are rent by fissures made within a few years by earthquakes. In other places fresh terraces on the sides of the valley mark the lines of recent earth movements, while newly formed lakes lie in troughs at their base. These Owens Valley movements of the crust are parts of the stupendous uplift which has raised the Sierra Nevada to heights of over 14,000 feet a few miles to the west. Along the fault line at the base of the mountains there runs for over 250 miles the world's longest aqueduct, which was built to relieve Los Angeles from the danger of drought. It is a strange irony of fate that so delicate and so vital an artery of civilization should be forced to lie where a renewal of earthquake movements may break it at any time. Yet there was no other place to put it, for in spite of man's growing control of nature he was forced to follow the topography of the region in which he lived and labored.

On the southern side of the Mohave Desert a

little to the east of where the Los Angeles aqueduct crosses the mountains in its southward course, the record of an earthquake is preserved in unique fashion. The steep face of a terrace is covered with trees forty or fifty years old. Near the base the trees are bent in peculiar fashion. Their lower portions stand at right angles to the steeply sloping face of the terrace, but after a few feet the trunks bend upward and stand vertically. Clearly when these trees were young the terrace was not there. Then an earthquake came. One block of the earth's crust was dropped down while another was raised up. Along the dividing line a terrace was formed. The trees that happened to stand along the line were tilted and left in a slanting position on the sloping surface between the two parts of the earth's crust. They saw no reason to stop growing, but, turning their tips toward the sky, they bravely pushed upward. Thus they preserve in a striking way the record of this recent movement of the earth's crust.

Volcanoes as well as earth movements have occurred on a grand scale within a few hundred years in the cordillera. Even where there is today no visible volcanic activity, recent eruptions have left traces as fresh as if they had occurred but

#### nite

e in an the the res her ırk vly ese rts ra les of he ·e-It SO lie ıy ce of of

a

81

1

yesterday. On the borders of the Grand Canyon of the Colorado one can see not only fresh cones of volcanic ash but lava which has poured over the edges of the cliffs and hardened while in the act of flowing. From Orizaba and Popocatepetl in Mexico through Mount San Francisco in Arizona, Lassen Peak and Mount Shasta in California, Mount Rainier with its glaciers in the Cascade Range of Washington, and Mount Wrangell in Alaska, the cordillera contains an almost unbroken chain of great volcanoes. All are either active at present or have been active within very recent times. In 1912 Mount Katınai, near the northwestern end of the volcanic chain, erupted so violently that it sent dust around the whole world. The presence of the dust caused brilliant sunsets second only to those due to Krakatoa in 1883. It also cut off so much sunlight that the effect was felt in measurements made by the Smithsonian Institution in the French provinces of North Africa. In earlier times, throughout the length of the cordillera great masses of volcanic material were poured out to form high plateaus like those of southern Mexico or of the Columbia River in Oregon. In Utah some of these have been lifted up so that heavy caps of lava now form isolated sheets

topping lofty plateaus. There the lowland shepherds drive their sheep in summer and live in absolute isolation for months at a time. There, as everywhere, the cordillera bears the marks of mountains in the making, while the mountains of eastern America bear the marks of those that were made when the world was young.

The geysers and hot springs of the Yellowstone are another proof of recent volcanic activity. They owe their existence to hot rocks which lie only a little way below the surface and which not long ago were molten lava. The terraces and platforms built by the geysers are another evidence that the cordillera is a region where the surface of the earth is still being shaped into new forms by forces acting from within. The physi — eatures of the country are still in process of con. cuction.

In spite of the importance of the constructive forces which are still building up the mountains, much of the finest scenery of the cordillera is due to the destructive forces of erosion. The majestic Columbia Canyon, like others of its kind, is the work of running water. Glaciers also have done their part. During the glacial period the forces which control the paths of storms did not give to the cordillera region such an abundance of snow

yon s of the act | in ona, nia, ade in ken e at ent rth-SO rld. sets It was Inica. the /ere e of )reo so eets

84

as was sifted down upon Laurentia. Therefore no such huge continental glaciers have flowed out over millions of square miles of lower country. Nevertheless among the mountains themselves the ice gouged and scraped and smoothed and at its lower edges deposited great moraines. Its work today makes the cliffs and falls of the Yosemite one of the world's most famous bits of scenery. This scenery is young and its beauty will pass in a short time as geology counts the years, for in natural scenery as in human life it is youth that makes beauty. The canyons, waterfalls, and geysers of the cordillera share their youth with the lakes, waterfalls, and rapids due to recent glaciation in the east. Nevertheless, though youth is the condition of most striking beauty, maturity and old age are the condition of greatest usefulness. The young cordillera with its mountains still in the making can support only a scanty population, whereas the old eastern mountains, with the lines of long life engraved upon every feature, open their arms to man and let him live and prosper.

It is not enough that we should picture merely the four divisions of the land of our continent. We must see how the land meets the sea. In low

latitudes in both the Old World and the New, the continents have tended to emerge farther and farther from the sea during recent geological times. Henee on the eastern side of both North and South America from New Jersey to Brazil the ocean is bordered for the most part by coastal plains, uplifted from the sea only a short time ago. On the mountainous western side of both continents, however, the sea bottom shelves downward so steeply that its emergence does not give rise to a plain but merely to a steep slope on which lie a series of old beaches several hundred and even one thousand feet above the present shore line. Such conditions are not favorable to human progress. The coastal plains produced by uplift of the land may be fertile and may furnish happy homes for man, but they do not permit ready access to the sea because they have no harbors. The chief harbor of Mexico at Vera Cruz is merely a little nick in the eoast-line and could never protect a great fleet, even with the help of its breakwater. Where an enterprising city like Los Angeles lies on the uplifted Pacific coast, it must spend millions in wresting a harbor from the very jaws of the sea.

In high latitudes in all parts of the world the land has recently been submerged beneath the sea.

fore wed try. the t its toone This hort ural akes s of kes, n in conold The ıakreas ong rms

rely ent. low

In some places, especially those like the coasts of Virginia and central California which lie in middle latitudes, a recent slight submergence has succeeded a previous large cmergence. Wherever such sinking of the land has taken place, it has given rise to countless bays, gulfs, capes, islands, The ocean water has entered the and fiords. valleys and has drowned their lower parts. It has surrounded the bases of hills and left them as islands; it has covered low valleys and has created long sounds where traffic may pass with safety even in great storms. Though much land has thus been lost which would be good for agriculture, conmerce has been wonderfully stimulated. Through Long Island Sound there pass each day hundreds of boats which again and again would suffer distress and loss if they were not protected from the open sea. It is no accident that of the eight largest metropolitan districts in the United States five have grown up on the shores of deep inlets which are due to the drowning of valleys.

Nor must the value of scenery be forgotten in a survey such as this. Year by year we are learning that in this restless, strenuous American life of ours vacations are essential. We are learning, too, that the love of beauty is one of Nature's greatest

87

healers. Regions like the coast of Maine and Puget Sound, where rugged land and life-giving ocean interlock, are worth untold million. because of their inspiring beauty. It is indeed marvelous that in the latitude of the northern United States and southern Canada so many eircumstances favorable to human happiness are combined. Fertile soil, level plains, easy passage across the mountains, coal, iron, and other metals imbedded in the rocks, and a stin ulating climate, all shower their blessings upon man. And with all these blessings goes the advantage of a coast which welcomes the mariner and brings the stimulus of foreign lands, while at the same time it affords rest and inspiration to the toilers here at home.

e in has ever has ıds, the has isted ety has culed. lay uld ted the

asts

n a ing

ted eep

urs

hat


est

### CHAPTER IV

#### THE GARMENT OF VEGETATION

No part of the world can be truly understood without a knowledge of its garment of vegetation, for this determines not only the nature of the animal inhabitants but also the occupations of the majority of human beings. Although the soil has much to do with the character of vegetation, climate has infinitely more. It is temperature which causes the moss and lichens of the barren tundras in the far north to be replaced by orchids, twining vines, and mahogany trees near the equator. It is rainfall which determines that vigorous forests shall grow in the Appalachians in latitudes where grasslands prevail in the plains and deserts in the western cordillera.

Forests, grass-lands, deserts, represent the three ehief types of vegetation on the surface of the earth. Each is a response to eertain well-defined conditions of climate. Forests demand an abundance of





DREAMENT WITH A CONTRACT ENTER

5 B 5 . -

individuality. In reality, however, the short turfy grass of the far north differs from the four-foot fronds of the bunchy saecaton grass of Arizona, and from the far taller tufts of the plumed pampas grass, much more than the pine tree differs from the palm. Deserts vary even more than either forests or grass-lands. The traveler in the Arizona desert, for example, has been jogging aeross a gravelly plain studded at intervals of a few yards with little bushes a foot high. The seenery is so monotonous and the noon sunshine so warm that he almost falls asleep. When he wakes from his day-dream, so weird are his surroundings that he thinks he must be in one of the places to which Sindbad was carried by the roe. The trail has entered an open forest of joshuas, as the big tree yuccas are ealled in Arizona. Their shaggy trunks and uncouth branches are rendered doubly unkempt by swordlike, ashy-yellow dead leaves that double back on the trunk but refuse to fall to the ground. At a height of from twelve to twenty feet each arm of the many-branehed eandelabrum ends in a stiff rosette of gray-green spiky leaves as tough as hemp. Equally bizarre and much more imposing is a desert "stand" of giant suhuaros, great fluted treecaeti thirty feet or more high. In spite of their

size the suhuaros are desert types as truly as is sagebrush.

In America the most widespread type of forest is the evergreen coniferous woodland of the north. Its pines, firs, spruces, hemlocks, and cedars which are really junipers, cover most of Canada together with northern New England and the region south of Lakes Huron and Superior. At its northern limit the forest looks thoroughly forlorn. The gnarled and stunted trees are thickly studded with half-dead branches bent down by the weight of snow, so that the lower ones sweep the ground, while the upper look tired and discouraged from their struggle with an inclement climate. Farther south, however, the forest loses this aspect of terrific struggle. In Maine, for example, it gives a pleasant impression of comfortable prosperity. Wherever the trees have room to grow, they are full and stocky, and even where they are crowded together their slender upspringing trunks look alert and energetic. The signs of death and decay, indeed, appear everywhere in fallen trunks, dead branches, and decayed masses of wood, but moss and lichens, twinflowers and bunchberries so quickly mantle the prostrate trees that they do not seem like tokens of weakness. Then, too, in every

1

ł

1

1

3.

r

open space thousands of young trees bank their soft green masses so gracefully that one has an ever-present sense of pleased surprise as he comes upon this younger foliage out of the dim aisles among the bigger trees.

Except on their southern borders the great northern forests are not good as a permanent home for man. The snow lies so late in the spring and the summers are so short and cool that agriculture does not prosper. As a home for the fox, marten, weasel, beaver, and many other fur-bearing animals, however, the coniferous forests are almost ideal. That is why the Hudson's Bay Company is one of the few great organizations which have persisted and prospered from colonial times to the present. As long ago as 1670 Charles II granted to Prince Rupert and seventeen noblemen and gentlemen a charter so sweeping that, aside from their own powers of assimilation, there was almost no limit to what the "Governor and Company of Adventurers of England trading into Hudson's Bay" might acquire. By 1749, nearly eighty years after the granting of the charter, however, the Company had only four or five forts on the coast of Hudson Bay, with about 120 regular employees. Nevertheless the poor Indians were

so ignorant of the value of their furs and the consequent profits were so large that, after Canada had been ceded to Great Britain in 1763, a rival organization, the Northwest Fur Company of Montreal, was established. Then there began an era that was truly terrible for the Indians of the northern forest. In their eagerness to get the valuable furs the companies offered the Indians strong liquors in an abundance that ruined the poor red man, body and soul. Moreover the fur-bearing animals were killed not only in winter but during the breeding season. Many mother animals were shot and their little ones were left to die. Hence in a short time the wild creatures of the great northern forest were so scarce that the Indians well-nigh starved.

In spite of this slaughter of fur-bearing animals, the same Company still draws fat dividends from the northern forest and its furry inhabitants. If the forest had been more habitable, it would long ago have been occupied by settlers, as have its warmer, southern portions, and the Company would have ceased to exist. Aside from the regions too cold or too dry to support any vegetation whatever, fex parts of the world are more deadening to civilization than the forests of the far north. Near

the northern limit of the great evergreen forest of North America wild animals are so rare that a family of hunting Indians can scarcely find a living in a thousand square miles. Today the voracious maw of the daily newspaper is eating the spruee and hemlock by means of relentless saws and rattling pulp-mills. In the wake of the lumbermen settlers are tardily spreading northward from the more favored tracts in northern New England and southern Canada. Nevertheless most of the evergreen forests of the north must always remain the home of wild animals and trappers, a backward region in which it is easy for a great fur company to maintain a practical monopoly.

Outliers of the pine forest extend far down into the United States. The easternmost lies in part along the Appalachians and in part along the coastal plain from souther. New Jersey to Texas. The coastal forest is unlike the other coniferous forests in two respects, for its distribution and growth are not limited by long winters but by sandy soil which quickly becomes dry. This drier southern pine forest lacks the beauty of its northern companion. Its trees are often tall and stately, but they are usually much scattered and are surrounded by stretches of scanty grass. There is no

of

a

۱g

lS

ce

ıd

r-

m

d

le

n

d

У

0

٠t

e

5.

۰...

h

ił

-

n

,

)

trace of the mossy carpet and dense copses of undergrowth that add so much to the pieturesqueness of the forests farther north. The unkempt half-breed or Indian hunter is replaced by the prosaic gatherer of turpentine. As the man of the southern forests shuffles along in blue or khaki overalls and carries his buckets from tree to tree, he seems a dull figure contrasted with the active northern hunter who glides swiftly and silently from trap to trap on his rawhide snowshoes. Yet though the southern pine forest may be less pieturesque than the northern, it is more useful to man. In spite of its sandy soil, much of this forest land is being reclaimed, and all will some day probably be eovered by farms.

Two other outliers of the northern evergreen forest extend southward along the eool heights of the Rocky Mountains and of the Paeific coast ranges of the United States. In the Olympie and Sierra Nevada ranges the most western outlier of this northern band of vegetation probably contains the most inspiring forests of the world. There grow the vigorous Oregon pines, firs, and spruces, and the still more famous Big Trees or sequoias. High on the sides of the Sierra above the yuccas, the live oaks, and the deciduous forest of the lower slopes, one meets these Big Trees. To come upon

them suddenly after a long, rough tramp over the sunny lower slopes is the experience of a lifetime. Upward the great trees rise sheer one hundred feet without a branch. The huge fluted trunks eneased in soft, red bark six inches or a foot thick are more impressive than the columns of the grandest cathedral. It seems irreverent to speak whisper. Each tree is a new wonder. One abo. has to walk around it and study it to appreciate its enormous size. Where a tree chanees to stand isolated so that one ean see its full majesty, the sense of awe is tempered by the feeling that in spite of their size the trees have a beauty all their own. Lifted to such heights, the branches appear to be covered with masses of peculiarly soft and rounded foliage like the piled-up banks of a white eumulus eloud before a thunderstorm. At the base i sur a tree the eye is eaught by the sharp, triangular outline of one of its young progeny. The lower branches sweep the ground. The foliage is harsh and rough. In almost no other species of trees is there such a change from comparatively ungraeeful youth to a superbly beautiful old age.

The second great type of American forest is deciduous. The trees have broad leaves quite unlike the slender needles or overlapping scales of

the northern evergreens. Each winter such forests shed their leaves. Among the mountains where the frosts come suddenly, the blaze of glory and brilliance of color which herald the shedding of the leaves are surpassed in no other part of the world. Even the colors of the Painted Desert in northern Arizona and the wonderful flowers of the California plains are less pleasing. In the Painted Desert the patches of red, yellow, gray-blue, white, pale green, and black have a garish, almost repellent appearance. In California the flame-colored acres of poppies in some places, of white or yellow daisylike flowers in others, or of purple blossoms elsewhere have a softer expression than the bare soil of the desert. Yet they laek the delicate blending and harmony of colors which is the greatest charm of the autumn foliage in the deciduous forests. Even where the forests consist of such trees as birches, beeches, aspens, or sycamores, whose leaves merely turn yellow in the fall, the contrast between this eolor and the green tint of summer or the bare branches of winter adds a spiee of variety which is lacking in other and more monotonous forests.

From still other points of view the deciduous forest has an almost unequaled degree of variety.

he le. ed ks ck he ak ne te ıd he in eir ar ıd te se nhe is of ly e. is nof

98

In one place it eonsists of graceful little birehes whose white trunks shimmering in the twilight form just the background for ghosts. Contrast them with the oak forest half a mile away. There the sense of gracefulness gives place to a feeling of strength. The lines are no longer vertical ut horizontal. The knotted elbows of the branches recall the keels of sturdy merehantmen of bygone days. The aeorns under foot suggest food for the herds of half-wild pigs which roam among the trees in many a southern county. Of quite another type are the stately forests of the Appalachians where splendid magnolia and tulip trees spread their brend limbs aloft at heights of one hundred feet or more.

Deciduous forests grow in the well-balanced regions where summer and winter approach equality, where neither is unduly long, and where neither is subject to prolonged drought. They extend southward from central New England, the Great Lakes, and Minnesota, to Mississippi, Arkansas, and eastern Texas. They predominate even in parts of such prairie States as Michigan, Indiana, southern Illinois, and southeastern Missouri. No part of the continent is more populous or more progressive than the regions once covered

by deciduous forests. In the United States nearly sixty per cent of the inhabitants live in areas reclaimed from such forests. Yet the area of the forests is less than a quarter of the three million square miles that make up the United States.

S

t

t

e

ŧ

S

e

e

S

e

e

r

t

1

1

e

7

e

5

ł

In their relation to human life the forests of America differ far more than do either grass-lands or deserts. In the far north, as we have seen, the pine forests furnish one of the least favorable environments. In middle latitudes the deciduous forests go to the opposite extreme and furnish the most highly favored of the homes of man. Still farther southward the increasing luxuriance of the forests, especially along the Atlantic coast, renders them less and less favorable to mankind. In southern Mexico and Yueatan the stately equatorial rain forest, the most exuberant of all types of vegetation and the most unconquerable by man, makes its appearance. It forms a discontinuous belt along the wet east coast and on the lower slopes of the mountains from southern Yucatan to Venezuela. Then it is interrupted by the grasslands of the Orinoco, but revives again in still greater magnificence in the Guianas. Thence it stretches not only along the coast but far into the little known interior of the Great Amazon basin,

while southward it borders all the coast as far as southern Brazil. In the Amazon basin it reaches its highest development and becomes the crowning glory of the vegetable world, the most baffling obstacle to human progress.

Except in its evil effects on man, the equatorial rain forest is the antithesis of the forests of the extreme north. The equatorial trees are hardwood giants, broad leaved, bright flowered, and often fruit-bearing. The northern trees are softwood dwarfs, needle-leaved, flowerless, and cone-bearing. The equatorial trees are often branchless for one hundred feet, but spread at the top into a broad overarching canopy which shuts out the sun perpetually. The northern trees form sharp little pyramids with low, widely spreading branches at the base and only short twigs at the top. In the equatorial forests there is almost no underbrush. The animals, such as monkeys, snakes, parrots, and brilliant insects, live chiefly in the lofty treetops. In the northern forests there is almost nothing except underbrush, and the foxes, rabbits, weasels, ptarmigans, and mosquitoes live close to the ground in the shelter of the branches. Both forests are alike, however, in being practically uninhabited by man. Each is peopled only by primi-

tive nomadic hunters who stand at the very bottom in the scale of civilization.

5

3

3

l

3

ł

1

ł

9

ł

1

9

e

t

)

1

-

-

Aside from the rain forest there are two other types in tropical countries - jungle and scrub. The distinction between rain forest, jungle, and scrub is due to the amount and the season of rainfall. An understanding of this distinction not only explains many things in the present condition of Latin America but also in the history of pre-Columbian Contral America. Forests, as we have seen, require that the ground be moist throughout practically the whole of the season that is warm enough for growth. Since the warm season lasts throughout the year within the tropics, dense forests composed of uniformly large trees corresponding to our oaks, maples, and beeches will not thrive unless the ground is wet most of the time. Of course there may be no rain for a few weeks, but there must be no long and regularly recurrent periods of drought. Smaller trees and such species as the cocoanut palm are much less exacting and will flourish even if there is a dry period of several months. Still smaller, bushy species will thrive even when the rainfall lasts only two or three months. Hence where the rainy season lasts most of the year, rain forest prevails; where the rainy

and dry seasons do not differ greatly in length, tropica agle is the dominant growth; and where the rainy season is short and the dry season long, the jungle degenerates into scrub or bush.

The relation of serub, jungle, and rain forest is well illustrated in Yucatan, where the ancient Mayas reared their stately temples. On the northern coast the annual rainfall is only ten or fifteen inches and is concentrated largely in our summer months. There the eountry is covered with scrubby bushes six to ten feet high. These are beautifully green during the rainy season from June to Oetober, but later in the year lose almost all their leaves. The landscape would be much like that of a thick, bushy pasture in the United States at the same season, were it not that in the late winter and early spring some of the bushes bear brilliant red, yellow, or white flowers. As one goes inland from the north eoast of Yucatan the rainfall increases. The bushes become taller and denser, trees twenty feet high become numerous, and many rise thirty or forty feet or even higher. This is the jungle. Its smaller portions suggest a second growth of timber in the deciduous forests of the United States fifteen or twenty years after the cutting of the original forest, but here there

is much more evidence of rapid growth. A few species of bushes and trees may remain green throughout the year, but during the dry season most of the jungle plants lose their leaves, at least in part.

h.

re

g,

is

nt

le

or

ur

ed

se

m

 $\mathbf{st}$ 

h

d

1e

es

le

**i**e

ıd

s,

r.

a

ts

er

•e

With every mile that one advances into the more rainy interior, the jungle becomes greener and fresher, the density of the lower growths increases, and the proportion of large trees becomes greater until finally jungle gives place to genuine forest. There many of the trees remain green throughout the year. They rise to heights of fifty or sixty feet even on the borders of their province, and at the top form a canopy so thick that the ground is shady most of the time. Even in the drier part of the year when some of the leaves have fallen, the rays of the sun scarcely reach the ground until nine or ten o'clock in the morning. Even at high noon the sunlight straggles through only in small patches. Long, sinuous lianas, often queerly braided, hang down from the trees; epiphytes and various parasitic growths add their strange green and red to the complex variety of vegetation. Young palms grow up almost in a day and block a trail which was hewn out with much labor only a few months before. Wherever the death of old trees forms

an opening, a thousand seedlings begin a fierce race to reach the light. Everywhere the dominant note is intensely vigorous life, rapid growth, and quick decay.

In their effect on man, the three forms of tropical forest are very different. In the genuine rain forest agriculture is almost impossible. Not only does the poor native find himself baffled in the face of Nature, but the white man is equally at a loss. Many things combine to produce this result. Chief among them are malaria and other tropical diseases. When a few miles of railroad were being built through a strip of tropical forest along the coast of eastern Guatemala, it was impossible to keep the laborers more than twenty days at a time; indeed, unless they were sent away at the end of three weeks, they were almost sure to be stricken with virulent malarial fevers from which many died. An equally potent enemy of agriculture is the vegetation itself. Imagine the difficulty of cultivating a garden in a place where the weeds grow all the time and where many of them reach a height of ten or twenty feet in a single year. Perhaps there are people in the world who might cultivate such a region and raise marvelous crops, but they are not the indolent people of tropical Amer-

e

ıt

d

al

n

y

e

5.

ŧ.

ł

g

e

0

;;

f

n

y

S

f

S

3

-

ica; and it is in fact doubtful whether any kind of people could live permanently in the tropical forest and retain energy enough to carry on cultivation. Nowhere in the world is there such steady, damp heat as in these shadowy, windless depths far below the lofty tops of the rain forest. Nowhere is there greater disinclination to work than among the people who dwell in this region. Consequently in the vast rain forests of the Amazon basin and in similar small forests as far north as Central America, there are today practically no inhabitants except a mere handful of the poorest and most degraded people in the world. Yet in ancient times the northern border of the rain forest was the scat of America's most advanced civilization. The explanation of this contradiction will appear later.<sup>1</sup>

Tropical jungle borders the rain forest all the way from southern Mexico to southern Brazil. It treats man far better than does the rain forest. In marked contrast to its more stately neighbor, it contains abundant game. Wild fruits ripen at almost all seasons. A few banana plants and palm trees will well-nigh support a family. If corn is planted in a clearing, the return is large in proportion to the labor. So long as the population is not "See pp. 169-171.

too dense, life is so easy that there is little to stimulate progress. Hence, although the people of the jungle are fairly numerous, they have never played much part in history. Far more important is the rôle of those living in the tropical lands where scrub is the prevailing growth. In our day, for example, few tropical lowlands are more progressive than the narrow coastal strip of northern Yucatan. There on the border between jungle and scrub the vegetation does not thrive sufficiently to make life easy for the chocolate-colored natives. Effort is required if they would make a living, yet the effort is not so great as to be beyond the capacity of the indolent people of the tropics.

Leaving the forests, let us step out into the broad, breezy grass-lands. One would scarcely expect that a journ\_y poleward out of the forest of northern Canada would lead to an improvement in the conditions of human life, yet such is the case. Where the growing season becomes so short that even the hardiest trees disappear, grassy tundras replace the forest. By furnishing food for such animals as the musk-ox, they are a great help to the handful of scattered Indians who dwell on the northern edge of the forest. In summer, when the

animals grow fat on the short nutritious grass, the Indians follow them out into the open eountry and hunt them vigorously for food and skins to sustain life through the long dreary winter. In many cases the hunters would advance much farther into the grass-lands were it not that the abundant musk-oxen tempt the Eskimo of the seacoast also to leave their homes and both sides fear bloody encounters.

1-

e d

e

e

r

e

ł

With the growth of eivilization the advantage of the northern grass-lands over the northern forests becomes still more apparent. The domestic reindeer is beginning to replace the wild musk-ox. The reindeer people, like the Indian and Eskimo hunters, must be nomadic. Nevertheless their mode of life permits them to live in much greater numbers and on a much higher plane of eivilization than the hunters. Since they hunt the furbearing animals in the neighboring forests during the winter, they diminish the food supply of the hunters who dwell permanently in the forest, and thus make their life still more difficult. The northern forests bid fair to decline in population rather than increase. In this New World of ours, strange as it may seem, the almost uninhabited forest regions of the far north and of the equator are

probably more than twice as large as the desert areas with equally sparse population.

South of the tundras the grass-lands have a still greater advantage over the forests. In the forest region of the Laurentian highland abundant snow lasts far into the spring and keeps the ground so wet and cold that no crops can be taised. Moreover, because of the still greater abundance of snow in former times, the largest of ice sheets, as we have seen, accumulated there during the Glacial Period and scraped away most of the soil. The grassy plains, on the contrary, are favored not only by a deep, rich soil, much of which was laid down by the ice, but by the relative absence of snow in winter and the consequent rapidity with which the ground becomes warm in the spring. Hence the Canadian plains from the United States boundary northward to latitude 57° contain a prosperous agricultural population of over a million people, while the far larger forested areas in the same latitude support only a few thousand.

The question is often asked why, in a state of nature, trees are so scarce on the prairies — in Iowa, for instance — although they thrive when planted. In answer we are often told that up to the middle of the nineteenth century such vast

## THE GARMENT OF VEGETATION 109

l

herds of buffaloes roamed the prairies that seedling trees could never get a chance to grow. It is also said that prairie fires sweeping across the plains destroyed the little trees whenever they sprouted. Doubtless the buffaloes and the fires helped to prevent forest growth, but another factor appears to be still more important. All the States between the Mississippi River and the Rocky Mountains receive much more rain in summer than in winter. But as the soil is comparatively dry in the spring when the trees begin their growth, they are handieapped. They could grow if nothing else interfered with them, just as peas will grow in a garden if the weeds are kept out. If peas, however, are left uneared for, the weeds gain the upper hand and there are no peas the second year. If the weeds are left to contend with grass, the grass in the end prevails. In the eastern forest region, if the grass be left to itself, small trees soon spring up in its midst. In half a century a field of grass goes back to forest because trees are especially favored by the climate. In the same way in the prairies, grass is especially favored, for it is not weakened by the spring drought, and it grows abundantly until it forms the wonderful stretches of waving green where the buffalo once grew fat. Moreover the

fine glacial soil of the prairies is so clayey and compact that the roots of trees eannot easily penetrate it. Since grasses send their roots only into the more friable upper layers of soil, they possess another great advantage over the trees.

Far to the south of the prairies lie the grass-lands of tropical America, of which the llanos of the Orinoeo furnish a good example. Almost everywhere their plumed grasses have been left to grow undisturbed by the plough, and even grazing aniinals are searce. These extremely flat plains are flooded for months in the rainy season from May to Oetober and are parched in the dry season that follows. As trees cannot endure such extremes. grasses are the prevailing growth. Elsewhere the nature of the soil causes many other grassy tracts to be seattered among the tropical jungle and forest. Trees are at a disadvantage both in porous, sandy soils, where the water drains away too rapidly, and in clayey soil, where it is held so long that the ground is saturated for weeks or South of the tropical portion months at a time. of South America the vast pampas of Argentina elosely resemble the North American prairies and the drier plains to the west of them. Grain in the east and cattle in the west are fast eausing the

## THE GARMENT OF VEGETATION 111

disappearance of those great tussocks of tufted grasses eight or nine feet high which hold among grasses a position analogous to that of the Big Trees of California among trees of lower growth.

It is often said that America has no real deserts. This is true in the sense that there are no regions such as are found in Asia and Africa where one can travel a hundred miles at a stretch and scarcely see a sign of vegetation - nothing but barren gravel, graceful wavy sand dunes, hard wind-swept elay, or still harder rock salt broken into rough blocks with upturned edges. In the broader sense of the term, however, America has an abundance of deserts - regions which bear a thin cover of bushy vegetation but are too dry for agriculture without irrigation. On the north such deserts begin in southern Canada where a dry region abounding in small salt lakes lies at the eastern base of the Rocky Mountains. In the United States the deserts lie almost wholly between the Sierra Nevada and the Roeky Mountain ranges, which keep out any moisture that might eome from either the west or the east. Beginning on the north with the sage-brush plateau of southern Washington, the desert expands to a width of seven hundred miles in the

gray, sage-covered basins of Nevada and Utah. In southern California and Arizona the sage-brush gives place to smaller forms like the salt-bush, and the desert assumes a sterner aspect. Next comes the caetus desert extending from Arizona far south into Mexico. One of the notable features of the desert is the extreme heat of certain portions. Close to the Nevada border in southern California. Death Valley, 250 feet below sea-level, is the hottest place in America. There alone among the American regions familiar to the writer does one have that feeling of intense, overpowering aridity which prevails so often in the deserts of Arabia and Central Asia. Some years ago a Weather Bureau thermometer was installed in Death Valley at Furnaee Creek, where the only flowing water in more than a hundred miles supports a depressing little ranch. There one or two white men, helped by a few Indians, raise alfalfa, which they sell at exorbitant prices to deluded prospectors searching for riches which they never find. Though the terrible heat ruins the health of the white men in a year or two, so that they have to move away, they have succeeded in keeping a thermometer record for some years. No other properly exposed, out-ofdoor thermometer in the United States, or perhaps

#### THE GARMENT OF VEGETATION 113

in the world, is so familiar with a temperature of 100° F. or more. During the period of not quite fifteen hundred days from the spring of 1911 to May, 1915, a maximum temperature of 100° F. or more was reached on five hundred and fortyeight days, or more than one-third of the time. On July 10, 1913, the mercury rose to 134° F. and touched the top of the tube. How much higher it might have gone no one can tell. That day marks the limit of temperature yet reached in this country according to official records. In the summer of 1914 there was one night when the thermometer dropped only to 114° F., having been 128° F. at The branches of a pepper-tree whose roots noon. had been freshly watered wilted as a flower wilts when broken from the stalk.

East and south of Death Valley lies the most interesting section of the American desert, the socalled succulent desert of southern Arizona and northern Mexico. There in greatest profusion grow the cacti, perhaps the latest and most highly specialized of all the great families of plants. There occur such strange scenes as the "forests" of suhuaros, whose giant columns have already been described. Their beautiful crowns of large white flowers produce a fruit which is one of the

mainstays of the Papagos and other Indians of the regions. In this same region the yucca is highly developed, and its tall stalks of white or greenish flowers make the desert appear like a flower garden. In fact this whole desert, thanks to light rains in summer as well as winter, appears extraordinarily green and prosperous. Its fair appearance has deceived many a poor settler who has vainly tried to cultivate it.

Farther south the deserts of America are largely confined to plateaus like those of Mexico and Peru or to basins sheltered on all sides from rain-bearing winds. In such basins the suddenness of the transition from one type of vegetation to another is astonishing. In Guatemala, for instance, the coast is bordered by thick jungle which quickly gives place to magnificent rain forest a few miles inland. This continues two or three score miles from the coast until a point is reached where mountains begin to obstruct the rain-bearing trade-winds. At once the rain forest gives place to jungle; in a few miles jungle in its turn is replaced by scrub; and shortly the scrub degenerates to mere desert bush. Then in another fifty miles one rises to the main plateau passing once more through scrub. This time the scrub gives place to grass-lands

#### THE GARMENT OF VEGETATION 115

diversified by deciduous trees and pines which give the country a distinctly temperate aspect. On such plateaus the chief civilization of the tropical Latin-American countries now centers. In the past, however, the plateaus were far surpassed by the Maya lowlands of Yucatan and Guatemala.

We are wont to think of deserts as places where the plants are of few kinds and not much crowded. As a matter of fact, an ordinary desert supports a much greater variety of plants than does either a forest or a prairie. The reason is simple. Every desert contains wet spots near springs or in swamps. Such places abound with all sorts of water-loving The deserts also contain a few valleys plants. where the larger streams keep the ground moist at all seasons. In such places the variety of trees is as great as in many forests. Moreover almost all deserts have short periods of abundant moisture. At such times the seeds of all sorts of little annual plants, including grasses, daisies, lupines, and a host of others, sprout quickly, and give rise to a carpet of vegetation as varied and beautiful as that of the prairie. Thus the desert has not only its own peculiar bushes and succulents but many of the products of vegetation in swamps, grass-lands, and forests.

Though much of the ground is bare in the desert, the plants are actually crowded together as closely as possible. The showers of such regions are usually so brief that they merely wet the surface. At a depth of a foot or more the soil of many deserts never becomes moist from year's end to year's end. It is useless for plants to send their roots deep down under such circumstances, for they might not reach water for a hundred feet. Their only recourse is to spread horizontally. The farther they spread, the more water they can absorb after the scanty showers. Hence the plants of the desert throttle one another by extending their roots horizontally, just as those of the forest kill one another by springing rapidly upward and shutting out the light.

Vegetation, whether in forests, grass-lands, or deserts, is the primary source of human sustenance. Without it man would perish miserably; and where it is deficient, he cannot rise to great heights in the scale of civilization. Yet strangely enough the scantiness of the vegetation of the deserts was a great help in the ascent of man. Only in dry regions could primitive man compete with nature in fostering the right kind of vegetation. In such regions arose the nations which

# THE GARMENT OF VEGETATION 117

first practised agriculture. There man became comparatively civilized while his contemporaries were still nomadic hunters in the grass-lands and the forests.

## CHAPTER V

#### THE RED MAN IN AMERICA

WHEN the white man first explored America, the parts of the continent that had made most progress were by no means those that are most advanced today.<sup>1</sup> None of the inhabitants, to be sure, had risen above barbarism. Yet certain nations or tribes had advanced much higher than others. There was a great contrast, for example, between the well-organized barbarians of Peru and the almost completely unorganized Athapascan savages near Hudson Bay.


In the northern continent aboriginal America reached its highest development in three typical


<sup>1</sup> In the present chapter most of the facts as to the Indians north of Mexico are taken from the admirable *Handbook of American Indians* North of Mexico, edited by F. W. Hodge, Smithsonian Institution, Bureau of Ethnology, Bulletin 30, Washington, 1907, two volumes. In summing up the character and achievements of the Indians I have drawn also on other sources, but have everywhere taken pains to make no statements which are not abundantly supported by this authoritative publication. In some cases I have not hesitated to paraphrase considerable portions of its articles.

AZTEC CALENDAR STONE, UNEARTHED IN EXCAVA-TIONS IN THE CITY OF MEXICO IN 1790, AND BUILT INTO THE BASE OF THE OUTER WALL OF THE CATHE-DRAL, WHERE IT IS NOW EXPOSED TO VIEW.

Drawing in volume 1v, Hubert Howe Bancroft's Works.

## (ALC CALENDAR STONE INFORMAD AND A USE AND BERT (AONS IN THE CIT) OF WEVEO IN 1296, AND BERT INTO THE BASE OF THE OUTER WALL OF THE CALIFIC DRAFT WALLET TETS NOR TAYOSED TO UTER






environments. The first of these regions centered in the valley of Mexico where dwelt the Aztecs, but it extended as far north as the Pueblos in Arizona and New Mexico. The special feature of the environment was the relatively dry, warm climate with the chief rainfall in summer. The Indians living in this environment were notable for their comparatively high social organization and for religious ceremonials whose elaborateness has rarely been surpassed. On the whole, the people of this summer rain or Mexican type were not warlike and offered little resistance to European conquest. Some tribes, to be sure, fought fiercely at first, but yielded within a few years; the rest submitted to the lordly Spaniards almost without a murmur. Their civilization, if such we may call it, had long ago seen its best days. The period of energy and progress had passed, and a time of inertia and decay had set in.

A century after the Spaniards had overcome the aborigines of Mexico, other Europeans - French, English, and Dutch-came into contact with a sturdier type of red man, best represented by the Iroquois or Five Nations of central New York. This more active type dwelt in a physical environment notable for two features - the abundance of

cyclonic storms bringing rain or snow at all seasons and the deciduous forest which thickly covered the whole region. Unlike the Mexican, the civilization of the Iroquois was young, vigorous, and growing. It had not learned to express itself in durable architectural forms like those of Mexico. nor could it rival the older type in social and religious organization. In political organization, however, the Five Nations had surpassed the other aboriginal peoples of North America. When the white man became acquainted with the Iroquois in the seventeenth century, he found five of their tribes organized into a remarkable confederation whose avowed object was to abolish war among themselves and to secure to all the members the peaceful exercise ci their rights and privileges. So well was the confederation organized that, in spite of war with its enemies, it persisted for at least two hundred years.

One of the chief characteristics of the Iroquois was their tremendous energy. They were so energetic that they pursued their enemies with an implacable relentlessness similar to the restless eagerness with which the people of the region from New York to Chicago now pursue their business enterprises. This led the Iroquois to torture their





UTHELTION F & G DERG AMERI AN FEDERAMILALS .....

JULIUS REEN LITH N.Y



prisoners with the utmost ingenuity and cruelty. Not only did the savages burn and mutilate their captives, but they sometimes added the last refinement of torture by compelling the suffering wretches to eat pieces of flesh cut from their own bodies. Energy may lead to high civilization, but it may also lead to excesses of evil.

The third prominent aboriginal type was that of the fishermen of the coast of British Columbia, especially the Haidas of the Queen Charlotte Islands. The most important features of their environment were the submerged coast with its easy navigation, the mild oceanic climate, and the dense pine forests. The Haidas, like the Iroquois, appear to have been a people who were still advancing. Such as it was, their greatness was apparently the product of their own ingenuity and not, like that of the Mexicans, an inheritance from a greater past. The Haidas lacked the relentless energy of the Iroquois and shared the comparatively gentle character which prevailed among all the Indians along the Pacific Coast. They were by no means weaklings, however. Commercially, for instance, they seem to have been more advanced than any North American tribe except those in the Mexican area. In architecture they stood equally


high. We are prone to think of the Mexicans as the best architects among the aborigines, but when the white man came even the Aztecs were merely imitating the work of their predecessors. The Haidas, on the contrary, were showing real originality. They had no stone with which to build, for their country is so densely forested that stone is rarely visible. They were remarkably skillful, however, in hewing great beams from the forest. With these they constructed houses whose carved totem poles and graceful façades gave promise of an architecture of great beauty. Taking into account the difficulties presented by a material which was not durable and by tools which were nothing but bits of stone, we must regard their totem poles and mural decorations as real contributions to primitive architecture.

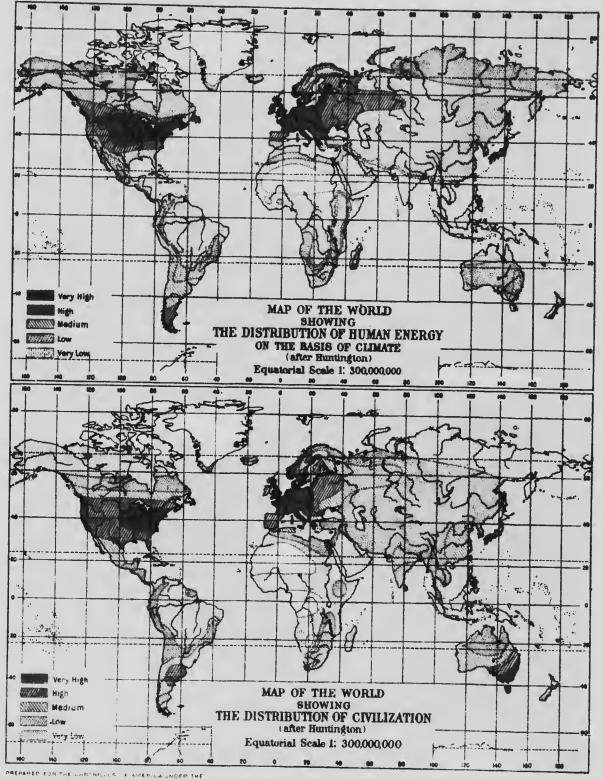
In addition to these three highest types of the red man there were many others. Each, as we shall see, owed its peculiarities largely to the physical surroundings in which it lived. Of course different tribes possessed different degrees of innate ability, but the chief differences in their habits and mode of life arose from the topography, the climate, the plants, and the animals which formed the geographical setting of their homes.

In previous chapters we have gained some idea of the topography of the New World and of the climate in its relation to plants and animals. We have also seen that climate has much to do with human energy. We have not, however, gained a sufficiently clear idea of the distribution of climatic energy. A map of the world showing how energy would be distributed if it depended entirely upon climate clarifies the subject. The dark shading of the map indicates those regions where energy is highest. It is based upon measurements of the strength of scores of individuals, upon the scholastic records of hundreds of college students, upon the piecework of thousands of factory operatives, and upon millions of deaths and births in a score of different countries. It takes account of three chief climatic conditions - temperature, humidity, and variability. It also takes account of mental as well as physical ability. Underneath it is a map of the distribution of civilization on the basis of the opinion of fifty authorities in fifteen different countries. The similarity of the two maps is so striking that there can be little question that today the distribution of civilization agrees closely with the distribution of climatic energy. When Egypt, Babylonia, Greece, and Rome were at the height of

their power this agreement was presumably the same, for the storm belt which now gives variability and hence energy to the thickly shaded regions in our two maps then apparently lay farther south.

It is generally considered that no race has been more closely dependent upon physical environment than were the Indians. Why, then, did the energizing effect of climate apparently have less effect upon them than upon the other great races? Why were not the most advanced Indian tribes found in the same places where white civilization is today most advanced? Climatic changes might in part account for the difference, but, although such changes apparently took place on a large scale in earlier times, there is no evidence of anything except minor fluctuations since the days of the first Racial inheritance likewise white settlements. may account for some of the differences among the various tribes, but it was probably not the That factor was apparently the chief factor. condition of agriculture among people who had neither iron tools nor beasts of burden. Civilization has never made much progress except when there has been a permanent cultivation of the ground. It has been said that "the history of agriculture is the history of man in his most primi-





CHRECTION OF WILS DERU AMERILAN AFOSHAPHI AL SOMETY

JULIUS RIEN LITH NY



tive and most permanent aspect." If we examine the achievements and manner of life of the Indians in relation to the effect of climate upon agriculture and human energy, as well as in relation to the more obvious features of topography and vegetation, we shall understand why the people of aboriginal America in one part of the continent differed so greatly from those in another part.

In the far north the state of the inhabitants today is scarcely different from what it was in the days of Columbus. Then, as now, the Eskimos had practically no political or social organization beyond the family or the little group of relatives who lived in a single camp. They had no permanent villages, but moved from place to place according to the season in search of fish, game, and birds. They lived this simple life not because they lacked ability but because of their surroundings. Their kayaks or canoes are marvels of ingenuity. With no materials except bones, driftwood, and skins they made boats which fulfilled their purpose with extraordinary perfection. Seated in the small. round hole which is the only opening in the deck of his canoe, the Eskimo hunter ties his skin jacket tightly outside the eircular gunwale and is thus shut into a practically water-tight compartment.

Though the waves dash over him, scarcely a drop enters the craft as he skims along with his double paddle among cakes of floating ice. So, too, the snowhouse with its anterooms and curved entrance passage is as clever an adaptation to the needs of wanderers in a land of ice and snow as is the skyscraper to the needs of a busy commercial people crowded into great cities. The fact that the oilburning, soapstone lamps of the Eskinio were the only means of producing artificial light in aboriginal America, except by ordinary fires, is another tribute to the ingenuity of these northerners. So, too, is the fire-drill by which they alone devised a means of increasing the speed with which one stick could be twirled against another to produce fire. In view of these clever inventions it seems safe to say that the Eskimo has remained a nomadic savage not because he lacks inventive skill but partly because the climate deadens his energies and still more because it forbids him to practice agriculture.

Southward and inland from the coastal homes of the Eskimo lies the great region of the northern pine forests. It extends from the interior of Alaska southeastward in such a way as to include most of the Canadian Rockies, the northern plains from

Great Bear Lake almost to Lake Winnipeg, and most of the great Laurentian shield around Hudson Bay and in the peninsula of Labrador. Except among the inhabitants of the narrow Pacific slope and those of the shores of Labrador and the St. Lawrence Valley, a single type of barbarism prevailed among the Indians of all the vast pine forest area. Only in a small section of the wheat-raising plains of Alberta and Saskatchewan have their habits greatly changed because of the arrival of the white man. Now as always the Indians in these northern regions are held back by the long, benumbing winters. They cannot practice agriculture, for no crops will grow. They cannot depend to any great extent upon natural vegetation, for aside from blueberries, a few lichens, and one or two other equally insignificant products, the forests furnish no food except animals. These lowly people seem to have been so occupied with the severe struggle with the elements that they could not even advance out of savagery into barbarism. They were homeless nomails whose movements were determined largely by the food supply.

Among the Athapascans who occupied all the western part of the northern pine forests, clothing was made of deerskins with the hair left on. The

lodges were likewise of deer or caribou skins, & though farther south these were sometimes replaced by bark. The food of these tribes consisted of caribou, deer, moose, and musk-ox together with smaller animals such as the beaver and hare. They also ate various kinds of birds and the fish found in the numerous lakes and rivers. Thev killed deer by driving them into an angle formed by two converging rows of stakes, where they were shot by hunters lying in wait. Among the Kawchodinne tribe near Great Bear Lake hares were the chief source of both food and clothing. When an unusually severe winter or some other disaster diminished the supply, the Indians believed that the animals had mounted to the sky by means of the trees and would return by the same way. In 1841 owing to scarcity of hares many of this tribe died of starvation, and numerous acts of cannibalism are said to have occurred. Small wonder that civilization was low and that infanticide, especially of female children, was common. Among such people women were naturally treated with a minimum of respect. Since they were not skilled as hunters, there was relatively little which they could contribute toward the sustenance of the family. Hence they were held in low esteem, for

among most primitive people woman is valued largely in proportion to her economic contribution. Her low position is illustrated by the peculiar funeral custom of the Takulli, an Athapascan tribe on the Upper Frazer River. A widow was obliged to remain upon the funeral pyre of her husband till the flames reached her own body. When the fire had died down she collected the ashes of her dead and placed them in a basket, which she was obliged to carry with her during three years of servitude in the family of her husband. At the end of that time a feast was held, when she was released from thraldom and permitted to remarry if she desired.

Poor and degraded as the people of the northern forests may have been, they had their good traits. The Kutchins of the Yukon and Lower Mackenzie regions, though they killed their female children, were exceedingly hospitable and kept guests for months. Each head of a family took his turn in feasting the whole band. On such occasions etiquette required the host to fast until the guests had departed. At such feasts an interesting wrestling game was played. First the smallest boys began to wrestle. The victors wrestled with those next in strength and so on until finally the strongest and freshest man in the band remained the final

victor. Then the girls and women went through the same progressive contest. It is hard to determine whether the people of the northern pine forest were more or less competent than their Eskimo neighbors. It perhaps makes little difference, for it is doubtful whether even a race with brilliant natural endowments could rise far in the scale of civilization under conditions so highly adverse.

The Eskimos of the northern coasts and the people of the pine forests were not the only aborigines whose development was greatly retarded beeause they eould not practice agriculture. All the people of the Pacific coast from Alaska to Lower California were in similar circumstances. Nevertheless those living along the northern part of this coast rose to a much higher level than did those of California. This has sometimes been supposed to show that geographical environment has little influence upon eivilization, but in reality it proves exactly the opposite.

The eoast of British Columbia was one of the three chief centers of aboriginal America. As *The Encyclopadia Britannica*' puts it: "The Haida people constituted with little doubt the finest race

11th Edition, vol. xxtt. p. 730.

and that most advanced in the arts of the entire west coast of North America." They and their almost equally advanced Tlingit and Tsimshian neighbors on the mainland displayed much meehanical skill, especially in canoe-building, woodearving, and the working of stone and copper, as well as in making blankets and baskets. To this day they earn a considerable amount of money by selling their carved objects of wood and slate to traders and tourists. Their canoes were hollowed out of logs of cedar and were often very large. Houses which were sometimes 40 by 100 feet were built of huge eedar beams and planks, which were first worked with stone and were then put together at great feasts. These correspond to the "raising bees" at which the neighbors gathered to erect the frames of houses in early New England. Each Haida house ordinarily had a single carved totem pole in the middle of the gable end which faced toward the beach. Often the end posts in front were also earved and the whole house was painted. Another evidence of the fairly advanced state of the Haidas was their active commercial intercourse with regions hundreds of miles away. At their "potlatehes," as the raising bees were ealled by the whites, traffic went on vigorously.

Carved copper plates were among the articles which they esteemed of highest value. Standing in the tribe depended on the possession of property rather than on ability in war, in which respect the Haidas were more like the people of today than were any of the other Indian tribes.

Slavery was common among the Haidas. Even as late as 1861, 7800 Tlingits held 828 slaves. Slavery may not be a good institution in itself, but it indicates that people are well-to-do, that they dwell in permanent abodes, and that they have a well-established social order. Among the more backward Iroquois, captives rarely became genuine slaves, for the social and economic organization was not sufficiently developed to admit of this. The few captives who were retained after a fight were adopted into the tribe of the captors or else were allowed to live with them and shift for themselves — a practice very different from that of the Haidas.

Another feature of the Haidas' life which showed comparative progress was the social distinctions which existed among them. One of the ways in which individuals maintained their social position was by giving away quantities of goods of all kinds at the potlatenes which they organized. A man cles ling erty the nan لير

ven

es.

elf,

at

ey

he 1e

iof

a

r r

t

樹

## HAIDA INDIAN HOUSES AND TOTEM POLES, QUEEN CHARLOTTE ISLANDS

From a photograph.

# HADE CONTRACTOR STREET OF FORE CONTRACTOR

. . 1

11.117 the the plan 1:03



sometimes went so far as to strip himself of nearly every possession except his house. In return for this, however, he obtained what seemed to him an abundant reward in the respect with which his fellow-tribesmen afterward regarded him. At subsequent potlatches he received in his turn a measure of their goods in proportion to his own gifts, so that he was sometimes richer than before. These potlatches were social as well as industrial functions, and dancing and singing were interspersed with the feasting. One of the amusements was a musical contest in which singers from one tribe or band would contend with one another as to which could remember the greatest number of songs or accurately repeat a new song after hearing it for the first time. At the potlatches the children of chiefs were initiated into secret societies. They had their noses, ears, and lips pierced for ornaments, and some of them were tattooed. This great respect for social position which the Haidas manifested is doubtless far from ideal, but it at least indicates that a part of the tribe was sufficiently advanced to accumulate property and to pass it on to its descendants — a custom that is almost impossible among tribes which move from place to place.

The question suggests itself why these coast barbarians were so much in advance of their neighbors a few hundred miles away in the pine woods of the mountains. The climate was probably one reason for this superiority. Instead of being in a region like the center of the pine forests of British Columbia where human energy is sapped by six or eight months of winter, the Haidas enjoyed conditions like those of Seotland. Although snow fell oceasionally, severe cold was unknown. Nor was there great heat in summer. The Haidas dwelt where both bodily strength and mental activity were stimulated. In addition to this advantage of a favorable climate these Indians had a large and steady supply of food elose at hand. Most of their sustenance was obtained from the sea and from the rivers, in which the runs of salmon furnished abundant provisions, which rarely failed. In Hecate Strait, between the Queen Charlotte Islands and the mainland, there were wonderfully productive halibut fisheries, from which a supply of fish was dried and packed away for the winter, so that there was always a store of provisions on hand. The forests in their turn furnished berries and seeds, as well as bears, mountain goats, and other game.

st

ir

1e

b-

of

ts

ed

**8**S

1-

as

er.

nd

to

ins

nd.

the

non

.ed.

Is-

illy

y of

, so


on


ber-

ats,

Moreover the people of the northwest coast had the advantage of not being forced to move from place to place in order to follow the fish. They lived on a drowned shore where bays, straits, and sounds are extraordinarily numerous. The great waves of the Pacifie are shut out by the islands so that the waterways are almost always safe for canoes. Instead of moving their dwellings in order to follow the food supply, as the Eskimo and the people of the pine forest were forced to do, the Haidas and their neighbors were able without difficulty to bring their food home. At all seasons the eanoes made it easy to transport large supplies of fish from places even a hundred miles away. Having settled dwellings, the Haidas could accumulate property and acquire that feeling of permanence which is one of the most important conditions for the development of civilization. Doubtless the Haidas were intellectually superior to many other tribes, but even if they had not been greatly superior, their surroundings would probably have made them stand relatively high in the scale of civilization.

Southward from the Haidas, around Puget Sound and in Washington and Oregon, there was a gradual decline in civilization. The Chinook





Indians of the lower Columbia. I eyond the limits of the great northern archipelago, had large communal houses occupied by three or four families of twenty or more individuals. Their villages were thus fairly permanent, although there was much moving about in summer owing to the nature of the food supply, which consisted chiefly of salmon, with roots and berries indigenous to the region. The people were noted as traders not only among themselves but with surrounding tribes. They were extremely skillful in handling their canoes, which were well made, hollowed out of single logs, and often of great size. In disposition they are described as treacherous and deceitful, especially when their cupidity was aroused. Slaves were common and were usually obtained by barter from surrounding tribes, though occasionally by successful raids. These Indians of Oregon by no means rivaled the Haidas, for their food supply was less certain and they did not have the advantage of easy water communication, which did so much to raise the Haidas to a high level of development.

Of the tribes farther south an observer says: "In general rudeness of culture the California Indians are scarcely above the Eskimo, and whereas the lack of development of the Eskimo on many

ts

**n-**

es

re

ch

of

n,

n.

ng

ey

es,

gs,

are

lly

ere

om

ess-

ans

less

e of 1 t**o** 

t.

ays:

rnia

iere-

lany

sides of their nature is reasonably attributable in part to their difficult and limiting environment, the Indians of California inhabit a country naturally as favorable, it would seem, as it might be. If the degree of civilization attained by a people depends in any large measure on their habitat, as does not seem likely, it might be concluded from the case of the California Indians that natural advantages were an impediment rather than an incentive to progress." In some of the tribes, such as the Hupa, for example, there existed no organization and no formalities in the government of the village. Formal councils were unknown, although the chief might and often did ask advice of his men in a collected body. In general the social structure of the California Indians was so simple and loose that it is hardly correct to speak of their tribes. Whatever solidarity there was among these people was due in part to family ties and in part to the fact that they lived in the same village and spoke the same dialect. Between different groups of these Indians, the common bond was similarity of language as well as frequency and cordiality of intercourse. In so primitive a condition of society there was neither necessity nor opportunity for differences of rank. The influence

138

of chiefs was small and no distinct classes of slaves were known.

Extreme poverty was the chief eause of the low social and political organization of these Indians. The Maidus in the Sacramento Valley were so poor that, in addition to consuming every possible vegetable product, they not only devoured all birds except the buzzard, but ate badgers, skunks, wildcats, and mountain lions, and even consumed salmon bones and deer vertebræ. They gathered grasshoppers and loeusts by digging large shallow pits in a meadow or flat. Then, setting fire to the grass on all sides, they drove the insects into the Their wings being burned off by the flames, pit. the grasshoppers were helpless and were thus collected by the bushel. Again of the Moquelumne, one of the largest tribes in central California, it is said that their houses were simply frameworks of poles and brush which in winter were eovered with earth. In summer they erected eone-shaped lodges of poles among the mountains. In favorable years they gathered large quantities of acorns, which formed their principal food, and stored them for winter use in granaries raised above the ground. Often, however, the crop was poor, and the Indians were left on the verge of starvation.

139

Finally in the far south, in the peninsula of Lower California, the tribes were "probably the lowest in culture of any Indians in North America, for their inhospitable environment which made them wanderers, was unfavorable to the foundation of government even of the rude and unstable kind found elsewhere." The Yuman tribes of the mountains east of Santiago wore sandals of maguey fiber and descended from their own territory among the mountains "to eat calabash and other fruits" that grew beside the Colorado River. They were described as "very dirty on account of the much mescal they eat." Others speak of them as "very filthy in their habits. To overcome vermin they coat their heads with mud with which they also paint their bodies. On a hot day it is by no means unusual to see them wallowing in the mud like pigs." They were "exceedingly poor, having no animals except foxes of which they had a few skins. The dress of the women in summer was a shirt and a bark skirt. The men appear to have been practically unclothed during this season. The practice of selling children seems to have been Their sustenance was fish, fruits, vegecommon. tables, and seeds of grass, and many of the tribes were said to have been dreadfully scorbutic."

7es

OW

ns. SO ble all ıks, ned ered llow the the mes, colmne, it is vorks vered aped rable corns, them ound. ndians

dr.

A little to the east of these degraded savages the much more advanced Mohave tribe had its home on the lower Colorado River. The contrast between these neighboring tribes throws much light on the reason for the low estate of the California Indians. "No better example of the power of environment to better man's condition can be found than that shown as the lower Colorado is reached. Here are tribes of the same family (as those of Lower California) remarkable not only for their fine physical development, but living in settled villages with well-defined tribal lines, practising a rude, but effective, agriculture, and well advanced in many primitive Indian arts. The usual Indian staples were raised except tobacco, these tribes preferring a wild tobacco of their region to the cultivated."1

This quotation is highly significant. With it should be compared the fact that there is no evidence that corn or anything else was cultivated in California west of the Rio Colorado Valley. California is a region famous throughout America for its agriculture, but its crops are European in origin. Even in the case of fruits, such as the grape, which have American counterparts, the varieties actually

<sup>1</sup>Hodge, Handbook of American Indians.

141

cultivated were brought from Europe. Wheat and barley, the chief foodstuffs for which California and similar subtropical regions are noted, were unknown in the New World before the coming of the white man. In pre-Columbian America corn was the only cultivated cereal. The other great staples of early American agriculture were beans and pumpkins. All three are preëminently summer crops and need much water in July and August. In California there is no rain at this season. Though the fall rains, which begin to be abundant in October and November, do not aid these summer crops, they favor wheat and barley. The winter rains and the comparatively warm winter weather permit these grains to grow slowly but continuously. When the warm spring arrives, there is still enough rain to permit wheat and barley to make a rapid growth and to mature their seeds long before the long, dry summer begins. The comparatively dry weather of May and June is just what these cereals need to ripen the crop, but it is fatal to any kind of agriculture which depends on summer rain.

Crops can of course be grown during the summer in California by means of irrigation, but this is rarely a simple process. If irrigation is to be

the ome beight rnia enound hed. e of their ttled ng a nced idian ribes b the

th it evied in Calica for rigin. which tually

effective in California, it cannot depend on the small streams which practically dry up during the long, rainless summer, but it must depend on comparatively large streams which flow in welldefined channels. With our modern knowledge and machinery it is easy for us to make canals and ditches and to prepare the level fields needed to utilize this water. A people with no knowledge of agriculture, however, and with no iron tools cannot suddenly begin to practice a complex and highly developed system of agriculture. In California there is little or none of the natural summer irrigation which, in certain parts of America, appears to have been the most important factor leading to the first steps in tilling the ground. The lower Colorado, however, floods broad areas every summer. Here, as on the Nile, the retiring floods leave the land so moist that crops can easily be raised. Hence the Mohave Indians were able to practice agriculture and to rise well above their kinsmen not only in Lower California but throughout the whole State.

In the Rocky Mountain region of the United States, just as on the Pacific \_\_st, the condition of the tribes deteriorated \_\_ ore and more the farther they lived to the south. In the regions where

143

ŧ

the rainfall comes in summer, however, and hence favors primitive agriculture, there was a marked improvement. The Kutenai tribes lived near the corner where Idaho, Montana, and British Columbia now meet. They appear to have been of rather high grade, noteworthy for their morality, kindness, and hospitality. More than any other Indians of the Roeky Mountain region, they avoided drunkenness and lewd intercourse with the whites. Their mental ability was comparatively high, as appears from their skill in buffalo-hunting, in making dugouts and bark canoes, and in constructing sweat-houses and lodges of both skins and rushes. Even today the lower Kutenai are noted for their water-tight baskets of split roots. Moreover the degree to which they used the plants that grew about them for food, medicine, and economical purposes was noteworthy. They also had an esthetic appreciation of several plants and flowers — a gift rare among Indians. These people lived in the zone of most stimulating elimate and, although they did not practice agriculture and had little else in their surroundings to help them to rise above the common level, they dwelt in a region where there was rain enough in summer to prevent their being on the verge of starvation, as

the the on elldge and l to e of eanand 'alimer ica, ctor ind. reas ring sily able heir ughnited

ondie the chere

the Indians of California usually were. Moreover they were near enough to the haunts of the buffalo to depend on that great beast for food. Since one buffalo supplies as much food as a hundred rabbits, these Indians were vastly better off than the people of the drier parts of the western coast.

South of the home of the Kutenai, in eastern Oregon, southern Idaho, Nevada, Utah, and neighboring regions dwelt the Utes and other Shoshoni tribes. In this region the rainfall, which is no greater than that of California, occurs chiefly in winter. The long summer is so dry that, except by highly developed methods of irrigation, agriculture is impossible. Hence it is not surprising to find a traveler in 1850 describing one tribe of the Ute family as "without exception the most miserable looking set of human beings I ever saw. They have hitherto subsisted principally on snakes, lizards, roots." The lowest of all the Ute tribes were those who lived in the sage-brush. The early explorer, Bonneville, found the tribes of Snake River wintering in brush shelters without roofs merely heaps of brush piled high, behind which the Indians crouched for protection from wind and snow. Crude as such shelters may seem, they were

the best that could be constructed by people who dwelt where there was no vegetation except little bushes, and where the soil was for the most part sandy or so salty that it could not easily be made into adobe bricks.

The food of these Utes and Shoshonis was no better than their shelters. There were no large animals for them to hunt; rabbits were the best that they could find. Farther to the east, where the buffalo wandered during part of the year and where there are some forests, the food was better, the shelters were more effective, and, in general, the standard of living was higher, although racially the two groups of people were alike. In this case, as in others, the people whose condition was lowest were apparently as competent as those whose material conditions were much better. Today, although the Ute Indians, like most of their race, are rather slow, some tribes, such as the Payutes, are described as not only "peaceful and moral," but also "industrious." They are highly commended for their good qualities by those who have had the best opportunities for judging. While not as bright in intellect as some of the prairie tribes whom we shall soon consider, they appear to possess more solidity of character. By their 10

over the ood. as a betthe

tern and ther hieh iefly cept iculg to the iser-[hey , lizwere exnake fs ı the and were

willingness and efficiency as workers they have made themselves necessary to the white farmers and have thus supplied themselves with good clothing and many of the comforts of life. They have resisted, too, many of the evils coming from the advance of civilization, so that one agent speaks of these India — is presenting the singular anomaly of improving any contact with the whites. Apparently their extremely low condition in former times was due merely to that same handicap of environment which kept back the Indians of California.

Compare these backward but not wholly ungifted Utes with the Hopi who belonged to the same stock. The relatively high social organization of the latter people and the intricacy and significance of their religious ceremonials are well known. Mentally the Hopi seem to be the equal of any tribe, but it is doubtful whether they have much more innate capacity than many of their more backward neighbors. Nevertheless they made much more progress before the days of the white man, as can easily be seen in their artistic development. Every one who has crossed the continent by the Santa Fé rou'e knows how interesting and beautiful are their pottery, basketry.

ave ners othave the eaks naly Aprmer p of is of · uno the nizaand e well equal have their they of the rtistic d the interketry.

and weaving. Not only in art but also in government the Hopi are highly advanced. Their governing body is a council of hereditary elders together with the chiefs of religious fraternities. Among these officials there is a speaker chief and a war chief, but there seems never to have been any supreme chief of all the Hopi. Each pueblo has an hereditary chief who directs all the communal work, such as the cleaning of the springs and the general care of the village. Crimes are rare. This at first sight seens strange in view of the fact that no penalty was inflicted for any crime except soreery, but under Hopi law all transgressions could be reduced to sorcery. One of the most striking features of Hopi life was its rich religious development. The Hopi recognized a large number of supernatural beings and had a great store of most interesting and poetie mythological tales. The home of the Hopi would seem at first sight as unfavorable to progress as that of their Ute cousins, but the Hopi have the advantage of being the most northwesterly representatives of the Indians who dwell within the regions of summer rain. Fortunately for them, their country is too desert and unforested for them to subsist to any great degree by the chase. They are thus forced to devote all

their energy to agriculture, through which they have developed a relatively high standard of living. They dwell far enough south to have their heaviest rainfall in summer and not in winter, as is the case in Utah, so that they are able to cultivate crops of corn and beans. Where such an intensive system of agriculture prevails, the work of women is as valuable as that of men. The position of woman is thus relatively high among the Hopi, for she is useful not only for her assistance in the labors of the field but also for her skill in preserving the crops, grinding the flour, and otherwise preparing the comparatively varied food which this tribe fortunately possesses.

From northern New Mexico and Arizona to Mexico City summer rains, dry winters, and still drier springs, are the rule. Forests are few, and much of the country is desert. The more abundant the rains, the greater the number of people and the greater the opportunities for the accumulation of wealth, and thus for that leisure which is necessary to part of a community if civilization is to make progress. That is one reason why the civilization of the summer rain people becomes more highly developed as they go from north to south. The fact that the altitude of the country increases

from the United States border southward also tends in the same direction, for it causes the climate to be cooler and more bracing at Mexico City than at places farther north.

The importance of summer rains in stimulating growth and in facilitating the early stages of agriculture is noteworthy. Every one familiar with Arizona and New Mexico knows how the sudden summer showers fill the mountain valleys with floods which flow down upon the plain and rapidly spread out into broad, thin sheets, often known as playas. There the water stands a short time and then either sinks into the ground or evaporates. Such places are favored with the best kind of natural irrigation, and after the first shower it is an easy matter for the primitive farmer to go out and drop grains of corn into holes punched with a stick. Thereafter he can count on other showers to water his field while the corn sprouts and grows to maturity. All that he needs to do is to watch the field to protect it from the rare depredations of wild animals. As time goes on the primitive farmer realizes the advantage of leading the water to particularly favorable spots and thus begins to develop a system of artificial irrigation. In regions where such advantageous conditions

they ving. viest case os of stem s as an is an is rs of the uring tribe

still and dant and and and tion eccesis to civilnore outh. eases

prevail, the people who live permanently in one place succeed best, for the work that they do one They are not greatly year helps them the next. troubled by weeds, for, though grasses grow as well as corn in the places where the water spreads out, the grasses take the form of little clumps which can easily be pulled up. In the drier parts of the area of summer rain, it becomes necessary to conserve the water supply to the utmost. The Hopi consider sandy fields the best, for the loose sand on top acts as a natural blanket to prevent evaporation from the underlying layers. Sometimes in dry seasons the Hopi use extraordinary methods to help their sceds to sprout. For instance, they place a seed in a ball of saturated mud which they bury beneath several inches of sand. As the sand prevents evaporation, practically all the water is retained for the use of the seed, which thereupon sprouts and grows some inches by the time the first summer floods arrive.

The Indians of the Great Plains lived a very different life from that of the natives of either the mountains or the Pacific coast. In the far north, to be sure, the rigorous climate caused all the Indians to live practically alike, whether in the Rockies, the plains, or the Laurentian highland.

South of them, in that great central expanse stretching from the latitude of Lake Winnipeg to the Rio Grande River, the Indians of the plains possessed a relatively uniform type of life peculiar to themselves. This individuality was due partly to the luxuriant earpet of grass which covered the plains and partly to the supply of animal food afforded by the vast herds of buffaloes which roamed in tens of thousands throughout the whole territory. The grass was important chiefly because it prevented the Indians from engaging in agriculture, for it must never be forgotten that the Indians had neither iron tools nor beasts of burden to aid them in overcoming the natural difficulties in the way of agriculture. To be sure, they did occasionally pound meteoric iron into useful implements, but this substance was so rare that probably not one Indian in a hundred had ever seen a piece. The Indians were quite familiar with copper, but there is not the slightest evidence that they had discovered any means of hardening it. Metals played no real part in the life of any of the Indians of America, and without such tools as iron spades and hoes it was impossible for them to cultivate grassland. If they burned the prairie and dropped seeds into holes, the corn or beans which they thus

l one o one eatly w as reads vhieh of the con-Hopi nd on porain dry ds to place bury d preis reeupon ie the

a very ner the north, all the in the chland.

planted were sure to be choked by the quickly springing grass. To dig away the tough sod around the hole for each seed would require an almost incredible amount of work even with iron tools. To accomp...sh this with wooden spades, rude hoes made of large flakes of flint, or the shoulder blades of the buffalo, was impossible on any large scale. Now and then in some river bottom where the grass grew in clumps and could be easily pulled up, a little agriculture was possible. That is all that seems to have been attempted on the great grassy plains.

The Indians could not undertake any widespread cultivation of the plains not only because they lacked iron tools but also because they had no draft animals. The buffalo was too big, too fieree, and too stupid to be domesticated. In all the length and breadth of the two Americas there was no animal to take the place of the useful horse, donkey, or ox. The llama was too small to do anything but carry light loads, and it could live only in a most limited area among the cold Andean highlands. Even if the aboriginal Americans could have made iron ploughs, they could not have ploughed the tough sod without the aid of animals. Moreover, even if the possession of

ickly ound most cools. rude ulder large vhere oulled is all great

widecause y had g, too In all there horse, to do d live d Anmerild not aid of on of metal tools and beasts of burden had made agriculture possible in the grass-lands, it would have been difficult, in the absence of wood for fences, to prevent the buffalo from eating up the crops or at least from tramping through them and spoiling them. Thus the fertile land of the great plains remained largely unused until the white man came to the New World bringing the iron tools and domestic animals that were necessary to successful agriculture.

Although farming of any sort was almost as impossible in the plains as in the dry regions of winter rains farther west, the abundance of buffaloes made li' much easier in many respects. It is astonish ng to see how many purposes these animals served. An early traveler who dwelt among one of the buffalo-hunting tribes, the Tonkawa of central Texas, says: "Besides their meat it [the buffalo] furnishes them liberally what they desire for conveniences. The brains are used to soften skins, the horns for spoons and drinking cups, the shoulder blades to dig up and clear off the ground, the tendons for threads and bow strings, the hoofs to glue the arrow-feath-From the tail-hair they make ropes ering. and girths, from the wool, belts and various

ornaments. The hide furnishes . . . shields, tents, shirts, footwear, and blankets to protect them from the cold."<sup>1</sup>

The buffalo is a surprisingly stupid animal. When a herd is feeding it is possible for a man to walk into the midst of it and shoot down an animal. Even when one of their companions falls dead, the buffaloes pay no attention to the lunter provided he remains perfectly still. The wounded animals are not at first dangerous but seek to flee. Only when pursued and brought to bay do they turn on their pursuers. When the Indians of an encampment united their forces, as was their regular habit, they were able to slaughter hundreds of animals in a few days. The more delicate parts of the meat they ate first, often without cooking them. The rest they dried and packed away for future use, while they prepared the hides as coverings for the tents or as rugs in which to sleep.

Wherever the buffaloes were present in large numbers, the habits of the Indians were much the same. They could not live in settled villages, for there was no assurance that the buffalo would come to any particular place each year. The plains tribes were therefore more thoroughly nomadic than al-

<sup>1</sup> See Hodge, Handbook of American Indians, vol. 11, p. 781.

155

tents, them

imal. an to imal. d, the vided imals Only man on eamphabit, imals meat The e use, or the

large ch the es, for come tribes an almost any others, especially after the introduction of horses. Because they wandered so much, they came into contact with other tribes to an unusual degree, and much of the contact was friendly. Gradually the Indians developed a sign language by which tribes of different tongues could communicate with one another. At first these signs were like pictographs, for the speaker pointed as nearly as possible to the thing that he desired to indicate, but later they became more and more conventional. For example, man, the erect animal, was indicated by throwing up the hand, with its back outward and the index finger extending upward. Woman was indicated by a sweeping downward movement of the hand at the side of the head with fingers extended to denote long hair or the combing of flowing locks.

Among the plains Indians, the Dakotas, the main tribe of the Sioux family, are universally considered to have stood highest not only physically but mentally, and probably morally. Their bravery was never questioned, and they conquered or drove out every rival except the Chippewas. Their superiority was clearly seen in their system of government. Personal fitness and popularity determined chieftainship more than did

heredity. The authority of the chief was limited by the Band Council, without whose approbation little or nothing could be accomplished. In one of the Dakota tribes, the Tetons, the policing of a village was confided to two or three officers who were appointed by the chief and who remained in power until their successors were appointed. Day and night they were always on the watch, and so arduous were their labors that their term of service was necessarily short. The brevity of their term, however, was atoned for by the greatness of their authority, for in the suppression of disturbances no resistance was suffered. Their persons were sacred. and if in the execution of their duty they struck even a chief of the second class they could not be punished.

The Dakotas, who lived in the region where their name is still preserved, inhabited that part of the great plain which is climatically most favorable to great activity. It is perhaps because of their response to the influence of this factor of geographical environment that they and their neighbors are the best known of the plains tribes. Their activity in later times is evident from the fact that the Tetons were called "the plundering Arabs of America." If their activities had been more wisely

directed, they might have made a great name for themselves in Indian history. In the arts they stood as high as could be expected in view of the wandering life which they led and the limited materials with which they had to work. In the art of making pictographs, for instance, they excelled all other tribes, except perhaps the Kiowas, a plains tribe of Colorado and western Kansas. On the hides of buffalo, deer, and antelope which formed their tents, the Dakotas painted calendars, which had a picture for each year, or rather for each winter, while those of the Kiowas had a summer symbol and a winter symbol. Probably these calendars reveal the influence of the whites, but they at least show that these people of the plains were quick-witted.

Farther south the tribes of the plains stood on a much lower level than the Dakotas. The Spanish explorer, Cabeza de Vaca, describes the Yguases in Texas, among whom he lived for several years, in these words: "Their support is principally roots which require roasting two days. Many are very bitter. Occasionally they take deer and at times fish, but the quantity is so small and the famine so great that they eat spiders and eggs of ants, worms, lizards, salamanders, snakes, and

ited tion e of of a who d in Day d so vice erm, heir s no red, uck t be

heir the able heir geoighheir hat s of sely

vipers that kill whom they strike, and they eat earth and all that there is, the dung of deer, things I omit to mention and I earnestly believe that were there stones in that land they would eat them. They save the bones of the fish they consume, the snakes and other animals, that they may afterward beat them together and eat the powder." During these painful periods, they bade Cabeza de Vaca "not to be sad. There would soon be prickly pears, although the season of this fruit of the eactus might be months distant. When the pears were ripe, the people feasted and danced and forgot their former privations. They destroyed their female infants to prevent them being taken by their enemies and thus becoming the means of increasing the latter's number."

East of the Great Plains there dwelt still another important type of Indians, the people of the deciduous forests. Their home extended from the Great Lakes to the Gulf of Mexico. As we have already seen, the Iroquois who inhabited the northern part of this region were in many respects the highest product of aboriginal America. The northern Iroquois tribes, especially those known as the Five Nations, were second to no other Indian people north of Mexico in political organization, state-

159

craft, and military prowess. Their leaders were genuine diplomats, as the wily French and English statesmen with whom they treated soon discov-One of their most notable traits was the ered. reverence which they had for the tribal law. The wars that they waged were primarily for political independence, for the fundamental principle of their confederation was that by uniting with one another they would secure the peace and welfare of all with whom they were connected by ties of blood. They prevented blood feuds by decreeing that there should be a price for the killing of a cotribesman, and they abstained from eating the flesh of their enemies in order to avoid future strife. So thoroughly did they b. e in the rights of the individual that women were accorded a high position. Among some of the tribes the consent of all the women who had borne children was required before any important measure could be taken. Candidates for a chiefship were nominated by the votes of the mothers, and, as lands and houses were the property of the women, their power in the tribe was great.

The Iroquois were sedentary and agricultural, and depended on the chase for only a small part of their existence. The northern tribes were

eat ings hat em. the terer." a de ekly ctus vere rgot heir by s of

ther ecidreat ady part hest Iro-Five ople ate-

especially noted for their skill in building fortifications and houses. Their so-called castles were solid wooden structures with platforms running around the top on the inside. From the platforms stones and other missiles could be hurled down upon besiegers. According to our standards such dwellings were very primitive, but they were almost as great an advance upon the brush piles of the Utes as our skyscrapers are upon them.

Farther south in the Carolinas, the Cherokees, another Iroquoian tribe, stand out prominently by reason of their unusual mental ability. Under the influence of the white man, the Cherokees were the first to adopt a constitutional form of government embodied in a code of laws written in their own language. Their language was reduced to writing by means of an alphabet which one of their number named Sequoya had devised. Sequoya and other leaders, however, may not have been pure Indians, for by that time much white blood had been mixed with the tribe. Yet even before the coming of the white man the Cherokees were apparently more advanced in agriculture than the Iroquois were, but less advanced in their form of government, in their treatment of women, and in n any other respects.

icaolid und ones pon vellt as Jtes

ees, y by the vere ernheir l to heir ioya been lood fore were the n of d in

### IROQUOIS FORT

Engraving after a drawing by Champlain, in his Voyages et Descouvertures faites en la Nouselle France, published in 1619.

:1

### thogt ofs toff)

Fugurying after – drawing by Champhan, in his Cograps (CPCwon contros fulls in 27 N and a Psano, published in 1619





161

In general, as we go from north to south in the region of deciduous forests, we find that among the early Indians agriculture became more and more important and the people more sedentary, though not always more progressive in other ways. The Catawbas, for instance, in South Carolina were sedentary agriculturists and seem to have differed little in general customs from their neighbors. Their men were brave and honest but lacking in energy. In the Muskhogean family of Indians, comprising the Creeks, Choctaws, Chickasaws, and Seminoles, who occupied the Gulf States from Georgia to Mississippi, all the tribes were agricultural and sedentary and occupied villages of substantial The towns near the tribal frontiers were houses. usually palisaded, but the e more remote from invasion were unprotected. All these Indians were brave but not warlike in the violent fashion of the Five Nations. The Choctaws would fight only in self-defense, it was said, but the Creeks and especially the Chickasaws were more aggressive. In their government these Muskhogean tribes appear to have attained a position corresponding to their somewhat advanced culture in other respects. Yet their confederacies were loose and flimsy compared with that of the Five Nations.

Another phase of the life of the tribes in the southern part of the region of deciduous forests is illustrated by the Natchez of Mississippi. These people were strictly sedentary and depended chiefly upon agriculture for a livelihood. They possessed considerable skill in the arts. For instance, they wove a cloth from the inner bark of the mulberry tree and made excellent pottery. They also constructed great mounds of earth upon which to erect their dwellings and temples. Like a good many of the other southern tribes, they fought when it was necessary, but they were peaceable compared with the Five Nations. They had a form of sun-worship resembling that of Mexico, and in other ways their ideas were like those of the people farther south. For instance, when a chief diea, his wives were killed. In times of distress the parents frequently offered their children as sacrifice.

Many characteristics of the Natchez and other southern tribes seem to indicate that they had formerly possessed a civilization higher than that which prevailed when the white man came. The Five Nations, on the contrary, apparently represent an energetic people who were on the upward path and who might have achieved great things if

163

the whites had not interrupted them. The southern Indians resemble people whose best days were past, for the mounds which abound in the Gulf States appear to have been built chiefly in pre-Columbian days. Their objects of art, such as the remarkable wooden mortars found at Key Marco and the embossed copper plates found clsewhere in Florida, point to a highly developed artistic sense which was no longer in evidence at the coming of the white man.

It is interesting to see the way in which climatic energy tended to give the Five Nations a marked superiority over the tribesmen of the South, while agriculture tended in the opposite direction. There has been much discussion as to the part played by agriculture among the primitive Americans, especially in the northeast. Corn, beans, and squashes were an important element in the diet of the Indians of the New England region, while farther south potatoes, sunflower seeds, and melons were also articles of food. The New England tribes knew enough about agriculture to use fish and shells for fertilizer. They had wooden mattocks and hoes made from the shoulder blades of deer, from tortoise shells, or from conch shells set in handles. They also had stone hoes and spades,

the ts is hese ided hey ink of ery. pon Like hey acehad tico, e of n a dislren

ther had that The preard gs if

while the women used short piekers or parers about a foot long and five inehes wide. Seated on the ground they used these to break the upper part of the soil and to grub out weeds, grass, and old cornstalks. They had the regular custom of burning over an old patch each year and then replanting it. Sometimes they merely put the seeds in holes and sometimes they dug up and loosened the ground for each seed. Clearings they made by girdling the trees, that is, by eutting off the bark in a circle at the bottom and thus causing the tree to die. The brush they hacked or broke down and burned when it was dry enough.

There is much danger of confusing the agricultural condition of the Indian after the European had modified his life with his condition before the European eame to America. For instance, in the excellent article on agriculture in the *Handbook of American Indians*, conditions prevailing as late as 1794 in the States south of the Great Lakes are spoken of as if typical of aboriginal America. But at that time the white man had long been in contact with the Indian, and iron tools had largely taken the place of stone. The rapidity with which European importations spread may be judged by the fact that as early as 1736 the Iroquois in

New York not only had obtained horses but were regularly breeding them. The use of the iron axe of course spread with vastly greater rapidity than that of the horse, for an axe or a knife was the first thing that an Indian sought from the white man. In the eighteenth century agriculture had thus become immeasurably easier than before, yet even then the Indians still kept up their old habit of cultivating the same fields only a short time. The regular practice was to cultivate a field five, ten, and sometimes even twenty or more years, and then abandon it.<sup>1</sup>

What hindered agriculture most in the northern part of the deciduous forest was the grass. Any one who has cultivated a garden knows how rapidly the weeds grow. He also knows that there is no weed so hard to exterminate as grass. When once it gets a foothold mere hoeing seems only to make

<sup>1</sup>Ordinarily it is stated that this practice was due to the exhaustion of the soil. That, however, is open to question, for five or ten years' desultory cultivation on the part of the Indian would scarcely exhaust the soil so much that people would go to the great labor of making new clearings and moving their villages. Moreover, in the Southern States it is well known today that the soil is exhausted much more rapidly than farther north because it contains less humus. Nevertheless the southern tribes cultivated the land about their villages for long periods. Tribes like the Creeks, the Cherokees, and the Natchez appear to have been decidedly less prone to move than the Iroquois, in spite of the relatively high development of `ese northern nations.

bout the rt of ornning g it. and und the e at The chen

culbean the the k of e as are But congely hich lged s in

it grow the faster. The only way to get rid of grass when once it has become well established is to plow the field and start over again, but this the Indians could not do. When first a clearing was made in the midst of the forest, there was no grass to be contended with. Little by little, however, it was sure to come in, until at length what had been a garden was in a fair way to become a meadow. Then the Indians would decide that it was necessary to seek new fields.

One might suppose that under such circumstances the Indians would merely clear another patch of forest not far from the village and so continue to live in the old place. This, however, they did not do because the labor of making a clearing with stone axes and by the slow process of girdling and burning the trees was so great that it was possible only in certain favored spots where by accident the growth was less dense than usual. When once a clearing became grassy, the only thing to do was to hunt for a new site, prepare a clearing, and then move the village. This was apparently the reason why the Iroquois, although successful in other ways, failed to establish permanent towns like those of the Pueblos and the Haidas. Their advancement not only in architecture but in many

of the most important elements of civilization was for this reason greatly delayed. There was little to stimulate them to improve the land to which they were attached, for they knew that soon they would have to move.

Farther south the character of the grassy vegetation changes, and the condition of agriculture alters with it. The grass ceases to have that thick, close, turfy quality which we admire so much in the fields of the north, and it begins to grow in bunches. Often a southern hillside may appear from a distance to be as densely covered with grass as a New England hayfield. On closer examination, however, the growth is seen to consist of individual bunches which can easily be pulled up, so that among the southern tribes the fields did not become filled with grass as they did in the north, for the women had relatively little difficulty in keeping out this kind of weed as well as others.

In this survey of aboriginal America we have been impressed by the contrast between two diverse aspects of the control of human activities by physical environment. We saw, in the first place, that in our own Jay the distribution of culture in America is more closely related to climatic energy

grass is to s the was grass er, it been dow. eces-

cumother id so ever, ng a ess of nat it vhere isual. thing ring, ently essful owns Their nany

than to any other factor, because man is now so advanced in the arts and crafts that agricultural difficulties do not impede him, except in the far north and in tropical forests.

Secondly, we have found that, although all the geographical factors acted upon the Indian as they do today, the absence of metals and beasts of burden compelled man to be nomadic, and hence to remain in a low stage of civilization in many places where he now can thrive.

In the days long before Columbus the distribution of civilization in the Red Man's Continent offered still a third aspect, strikingly different both from that of today and from that of the age of discovery. In that earlier period the great centers of civilization were south of their present situation. In the southern part of North America from Arizona to Florida there are abundat evidences that the Indians whom the white man found were less advanced than their predecessors. The abundant ruins of Arizona and New Mexico, their widespread distribution, and the highly artistic character of the pottery and other products of handicraft found in them seem to indicate that the ancient population was both denser and more highly cultured than that which the Europeans finally ousted. In the

v so ural far

the hey of ence any

buentoth e of ters ion. Arihat less ant ead of ind ılahan the

#### THE GOVERNOR'S PALACE AT UXMAL, YUCATAN, MEXICO

Wood engraving in Anoient Cities of the New World, by Désiré Charnay.

#### THE GOLLENORS PALACE AT CENTE, JECOLON MEXICO

Wood engraving in Income Cities of the Near World, by Device Chains a



n111



Gulf States there is perhaps not much evidence that there was a denser population at an earlier period, but the excellence of the pre-Columbian handierafts and the existence of a decadent sun worship illustrate the way in which the eivilization of the past was higher than that of later days.

The Aztecs, who figure so largely in the history of the exploration and conquest of Mexico, were merely a warlike tribe which had been fortunate in the inheritance of a relatively high civilization from the past. So, too, the civilization found by the Spaniards at places such as Mitla, in the extreme south of Mexico. could not compare with that of which evidence is found in the ruins. Most remarkable of all is the condition of Yucatan and Guatemala. In northern Yueatan the Spaniards found a race of mild, decadent Mayas living among the relics of former grandeur. Although they used the old temples as shrines, they knew little of those who had built these temples and showed still less capacity to imitate the aneient architeets. Farther south in the forested region of southern Yueatan and northern Guatemala the eonditions are still more surprising, for today these regions are almost uninhabitable and are occupied by only a few siekly, degraded natives who live

largely by the chase. Yet in the past this region was the scene of by far the highest eulture that ever developed in America. There alone in this great continent did men develop an architecture which, not only in massiveness but in wealth of arehitectural detail and sculptural adornment, vies with that of early Egypt or Chaldea. There alone did the art of writing develop. Yet today in those regions the density of the forest, the prevalence of deadly fevers, the extremely enervating temperature, and the steady humidity are as hostile to civilization as are the eold of the far north and the dryness of the desert.

The only explanation of this anomaly seems to be that in the past the elimatic zones of the world have at certain periods been shifted farther toward the equator than they are at present. Practically all the geographers of America now believe that within the past two or three thousand years elimatic pulsations have taken place whereby places like the dry Southwest have alternately experienced centuries of greater moisture than at present and centuries as dry as today or even drier. During the moist centuries greater storminess prevailed, so that the climate was apparently better not only for agriculture but for human

n

at

iis

re

of

es

ne

se

of

ra-

to

nd

ms

the

her

nt.

be-

ind

eby

ex-

at

ven

mi-

oar-

nan

energy. At such times the standard of living was higher than now not only in the Southwest but in the Gulf States and in Mexico. In periods when the deserts of the southwestern United States were wet, the Maya region of Yucatan and Guatemala appears to have been relatively dry. Then the dry belt which now extends from northern Mexico to the northern tip of Yueatan apparently shifted southward. Such conditions would cause the forests of Yucatan and Guatemala to become much less dense than at present. This comparative deforestation would make agriculture easily possible where today it is out of the question. At the same time the relatively dry elimate and the elearing away of the vegetation would to a large degree eliminate the malarial fevers and other diseases which are now such a terrible seourge in wet tropical eountries. Then, too, the storms which at the present time give such variability to the climate of the United States would follow more southerly courses. In its stimulating qualities the climate of the home of the Mayas in the days of their prime was much more nearly like that which now prevails where eivilization rises highest.

From first to last the eivilization of America has been bound up with its physical environment. It

matters little whether we are dealing with the red race, the black, or the white. Nor does it matter whether we deal with one part of the continent or another. Wherever we turn we can trace the influence of mountains and plains, of rocks and metals from which tools are made, of water and its finny inhabitants, of the beasts of the chase from the hare to the buffalo, of domestic animals, of the native forests, grass-lands, and deserts, and, last but not least, of temperature, moisture, and wind in their direct effects upon the human body. At one stage of human development the possibilities of agriculture may be the dominant factor in man's life in early America. At another, domestic animals may be more important, and at still another, iron or waterways or some other factor may be predominant. It is the part of the later history of the American Continent to trace the effect of these various factors and to chronicle the influence that they have had upon man's progress.

## BI :LIOGRAPHICAL > JTE

ר -1

s a

e

t

d

t

S

s

i-

r,

2-

le

i-

y

ALTHOUGH many books deal with the physical features of the Western Hemisphere and many others with the Indians, few deal with the two in relation to one another. One book, however, stands out preëminent in this respect, namely, Edward John Payne's *History of the New World Called America*, 2 vols. (1892-99). This book, which has never been finished, attempts to explain the conditions of life among the American aborigines as the result of geographical conditions, especially of the food supply. Where the author carries this attempt into the field of special customs and religious rites, he goes too far. Nevertheless his work is uncommonly stimulating and deserves the careful attention of the reader who would gain a broad grasp of the relation of geography to the history of the New World.

Two other good books which deal with the relation of geography to American history are Miss Ellen C. Semple's American History and its Geographical Conditions (1903) and A. P. Brigham's Geographic Influences in American History (1903). Both of these books interpret geography as if it included little except the form of the land. While they bring out elearly the effect of mountain barriers. indented coasts, and easy routes whether by land or water, they searcely touch on the more subtle relationships between man on the one hand

## 174 BIBLIOGRAPHICAL NOTE

and the climate, plants, and animals which form the dominant features of his physical environment on the other hand.

In their emphasis on the form of the land both Semple and Brigham follow the lead of W. M. Davis. In his admirable articles on America and the United States in *The Encyclopædia Britannica* (11th edition) and in *The International Geography* edited by H. R. Mill (1901), Davis has given an uncommonly clear and vivid description of the main physical features of the New World. Living beings, however, play little part in this description, so that the reader is not led to an understanding of how physical geography affects human actions.

Other good descriptions of the North American continent are found in the following books: I. C. Russell's North America (1904), Stanford's Compendium of Modern Geography and Travel, including the volumes on Canada, the United States, and Central America, and the great volumes on America in The Earth and its Inhabitants by Éliséc Reclus, 19 vols. (1876-1894). Russell's book is largely physiographic but contains some good chapters on the Indians. In Stanford's Compendium the purpose is to treat man and nature in their relation to one another, but the relationships are not clearly brought out, and there is too much emphasis on purely descriptive and encyclopedic matter. So far as interest is concerned, the famous work by Élisée Reclus he'ds high rank. It is an encyclopedia of geographical facts arranged and edited in such a way that it has all the interest of a finc book of travel. Like most of the other books, however, it fails to bring out relationships.

As sources of information on the Indians, two books stand out with special prominence. The American Race,

#### BIBLIOGRAPHICAL NOTE

by D. G. Brinton (1891), is a most scholarly volume devoted largely to a study of the Indians on a linguistic basis. It contains some general chapters, however, on the Indians and their environment, and these are most illuminating. The other book is the Handbook of American Indians North of Mexico, edited by F. W. Hodge, and published by the United States Bureau of Ethnology (Washington, 1897, 1910, 1911). Its two large volumes are arranged in encyclopedic form. The various articles are written by a large number of scholars, including practically all the students who were at work on Indian ethnology at the time of publication. Many of the articles are the best that have been written and will not only interest the general reader but will contribute to an understanding of what America was when the Indians came here and what it still is today.

he he

ple

his in *he* 1), ipld. iping

ntill's ern da, eat by s is ers urone  $\mathbf{ght}$ det is igh arinher

oks ace,



## INDEX

Adirondack Mountains, 64

- Africa, migration from, 4; position on earth, 37; backwardness of indigenous life in, 39
- Agriculture, cotton production, 70; in tropical forests, 104– 106; advantages of desert for, 116–17; influence on civilization, 124–25; in California, 140–42; of Hopi Indians, 147– 148, 149–50; difficulties on the plains, 151–52; Catawba, 161; Muskhogean, 161; Iroquois, 163–67
- Alabama, "cotton belt" in. 70
- Alaska, probable migrations by way of, 15-21; climate, 18; effect of climate on white men. 18-20; probable effect on Indians, 20-21
- Aleutian Islands supposed route of red men, 15-16, 17-18
- Alleghany plateau, 64-66
- Altoona, escarpment at, 64, 67
- Amazon River, 22, 49
- America, migrations to, 2-4; inverse resemblances to Old World, 40 et seq.; see also Cordillera, North America, South America

Andes Mountains, 41-42

- Animal life, of Asia, 12–13; in northern forests, 92, 128; musk-ox, 106–07; no draft animals, 152; buffalo, 153– 154
- Annapolis, tests of mentality at, 10

Antarctica, 37, 42

Appalachian highland, 3; one of physical divisions of North America, 51; character and extent, 59-60; eastern crystalline band, 60-62; second band, valley, 62-64; third band, Alleghany plateau, 64-66; routes over, 67

Archæan V, 51

- Archeology, indications of preglacial man. 11-12; ruins of Arizona and New Mexico, 168
- Arctic Ocean, position on earth, 37; drainage into, 42
- Arizona, plateaus of, 76; Painted Descrt, 97; desert, 113–14; climate, 148–50; ruins in, 168
- Asia, migrations from, 4, 12–14; man's original home, 11–12; climatic variation in, 13; position on earth, 37; cordillera in, 41
- Athabasca, Lake, 54
- Athapascan Indians, 118, 127-129
- Atlantic coast, resemblances between that of America and Old World, 45-47
- Atlantic coastal plain, 68–70
- Atlantic Ocean, position on earth, 37; drainage into, 42
- Australia, position on earth, 37; backwardness of indigenous life in, 39-40

Aztecs, 119, 169

12

Bates, H. W., The Naturalist on the River Amazons quoted, 22 Bering Island on supposed route of red men. 16 Bering Strait as possible passage to America, 16-17 Berkshires, 61 'Black belt," 70 Black Hills of South Dakota, 79 Black Sea, 46, 47 Blue Ridge, 61 Bonneville, Captain B. L. E., 144 Boston, debt to Mohawk-Hudson route, 67 Brains, race differences, 4-6 Brinton, D. G., The American Race eited, 4; quoted, 21-22, 43 - 44Buffaloes, use to Indians, 45, 153 - 54Cabeza de Vaca, Nuñez, describes Yguases, 157-58 California, color in fields of, 97; Indians of, 136-38; agriculture, 140-42; climate, 141 Canary Islands, 41 Cape Farewell Island, sailing route north of, 28 Carthaginians familiar with Atlantic coast of northern Africa, 31

Baltimore, routes over moun-

Catawba Indians, 161

Catskill Mountains, 64

Central America, negroes and Indians in, 21; formation of, 41

Cherokee Indians (Iroquoian), 160

Chickasaw Indians (Muskhogean), 161

China, population of, 42

Chinook Indians, 135-36

Choctaw Indians (Muskhogean), 161

Climate, best conditions for man,

7-9; physical adaptation to, 9-10; mental response to, 10-11; variation as cause for migration, 13-14; of Alaska, 18-20; stolid character of Indian explained by, 18, 20-21; in Central America, 21; of Europe, 24-25; effect on evolution, 38; effect on vegetation, 88; typic environments of aboriginal America. 118-22; distribution of elimatie energy, 123-24; of California, 141; of Arizona and New Mexico, 148-50; influence on present distribution of culture, 167-68; shifting of elimatie zones, 170-71

Coal, 3, 63, 65, 73

Colorado River, 140, 142

Columbia River, 82, 136

Columbus, Christopher, 34-35

Continents, formation of the, 37

- Copper Island on supposed route to America, 16
- Cordillera, American, 40–42; Eurasian, 41–42; effect on rivers, 42; effect on civilization, 42–43; formation of western, 76–84; volcanic, 81–83

"Cotton belt," 70

- Cotton production of United States (1914), 70
- Creek Indians (Muskhogean), 161

Dakota Indians, 155-57

Darwin, C. R., theory of survival of fittest, 38

Death Valley, 112-13

Deserts, Sahara, 45; representative type of vegetation, 88; kind of vegetation, 89; Arizona, 90-91, 112, 113-14; in United States, 111-14; heat of, 112-13; in Guatemala, 114-115; variety of vegetation, 115; manner of growth of vegetation, 116; as aid to growth of eivilization, 116-17

178

Baltie Sea. 46

tains near, 67

INDEX

- Earth, contraction of, 36; tetrahedral form of, 36-37, 39-40 Earthquakes, 80-81
- Encyclopædia Britannica quoted, 130 - 31
- "Endless Mountains," 63
- England, Phenicians sail to, 31
- Erosion, 63, 75-76, 77, 78, 83-84 Eskimos, inventiveness, 10, 125 126; fair-haired, probable descendants of Norsemen, 26; in Greenland, 29; social organization, 125; boats, 125-26; houses, 126; lamps, 126; prog-1 3s retarded, 126, 130
- Europc, climate, 24-25; physical contact with America, 25; position on earth, 37
- Europeans, migration to America, 4; effect on Indians, 4; brain capacity of, 4-5; migration from Central Asia, 24-25; sec also Norsemen
- Evolution, 7; stimulants to, 38-39; importance of form of earth to, 39-40
- Ferguson, G. O., The Psychology of the Negro cited, 6
- Five Nations, see Iroquois Indians
- Florida, 46
- Forests, conditions demanded by, 88-89; northern evergreen, 91-94; relation to human life, 92-93, 95, 99, 100-01. 104-06; southern pine, 94-95; of Pacific coast, 95-96; deciduous, 96-99; equatorial rain, 99-100, 101-02, 103-05; jungle, 101-03, 105-06; scrub, 101-102, 106; prevention of growth on prairie, 108-09; Indians of the northern, 126-27 Fur trade with Indians, 92-94 Furnace Creek, 112
- Georgia, topography of, 69; cotton production in, 70

- Glaciation, in Laurentian highland, 53-54; formation of lakes, 54-55; beneficial to man, 55-56, 59; in Wisconsin, 56-58; in Ohio, 58; in cordillera region, 83-84
- Grand Canyon of the Colorado, 77, 82
- Grass-lands, 88, 89-90, 106-11; sce also Llanos, Plains, Prairies, Tundras
- Great Bcar Lake, 54
- Great Britain, position of, 46
- Great Lakes, 46, 54
- Great Plain, see Plains
- Great Slave Lake, 54
- Green Mountains, 61
- Greenland, on route of vikings, 25-26; Red Eric first settles, 26; traces of Norsemen in, 26; early scttlement, 27-28, 29
- Guatemala, malaria in, 104; vegetation in, 114-15; ancient culture in, 169-70
- Hagar, S., 27; The Bearing of Astronomy on the Unity or Plurality and the Probable Place of **Urigin of the American Aborigi**nes cited, 32
- Haida Indians, 121-22, 130-35 Hair, Human, 7, 9
- Hampton Institute, races represented at, 1-2; tests of mental ability at, 10
- Herodotus cited, 31
- Hess, W. H., The Influence of Glaciation in Ohio cited, 58
- History, definition of, 2
- Hodge, F. W., ed., Handbook of American Indians North of Mexico, 118 (note), 164; quot-
- ed, 140, 154 Hopi Indians, 146-50
- Hudson Bay, 46
- Hudson Valley, traffic in, 62
- Hudson's Bay Company, 92-93
- Hupa Indians, 137
- Huron Indians, 23

ika, of 20-21; on :geonica, clialinnd inion ; of

to,

10-

for

5 37 ute

Euers, 43: 84;

ted 161

-111-

ent-88; Ariin of, 14-

15: gewth Iceland, on route of vikings, 25; unfavorable to settlement, 26, 27

- India, population of, 42
- Indian Ocean, position on earth, 37; drainage into, 42
- Indians, at Hampton Institute, 1; migration from Asia, 3-4; brains of, 5-6; effect of elimate on mentality of, 10; supposed route to America, 15-17; effect of sojourn in Alaska, 18, 20-21; effect of heat on, 21-22; a distinet race, 22-23; diversity among, 23; similarities between eustoms of Old World and, 32-34; differences between Pacific coast tribes and others, 43-44; of the plains, 45, 150-158; types, 118-22; dependent on physical environment, 124; of the far north, 125-30; of the Pacific eoast, 130-42; of Rocky Mountain region, 142-50; sign language, 155; of the deciduous forests, 158-67; see also names of families and tribes

Intellect, race differences, 4-6 Iron, 72-73

Iroquois Indians, 119-21, 158-160

Kamchatka, migration toward, 14; supposed route of red men, 15-16; elimate, 18 Katahdin, Mount, 60 Katmai, Mount, eruption (1912), 82 Kawehodinne Indians, 128 Kentucky, plateau in, 65-66 Kiowa Indians, 157 Krakatoa eruption (1883), 82 Kurile Islands on supposed route of red men, 15-16 Kutchin Indians, 129-30 Kutenai Indians, 143-44

Labrador, 46, 47 Ladoga, Lake, 46

- Lassen Peak, 82
- Laurentian highland, 47, 51-55, 108
- Leif voyages to Vinland, 26
- Lianos of the Orinoco, 45, 49, 110
- Lofoten Islands on route of vikings, 25 Long Island Sound, 80
- Long Island Sound, ou
- Los Angeles, aqueduet, 80; harbor, 85
- Lower California, Indians of, 139
- Mackenzie River, 49
- Maidu Indians, 138
- Maine, scenery of, 87
- Mammals of Asia, 12-13
- Martinique, 41
- Matthew, W. D., Climate and Evolution cited, 13, 38
- Mayas of Yucatan, 23-24; zodiac signs of, 32-33; decadent, 169
- Mediterrancan Sea, 31, 46
- Mental differences in races, 4-6
- Mexicans, zodiae signs of, 32-33; conquered, 119
- Mexico, rain forests in, 99
- Mexico, Gulf of, 46, 47
- Miemae Indians, 26-27
- Migrations, to America, 2-4; caused by elimate variation, 13-14; slowness, 14-15; supposed route of red men to America, 15-17; to Europe, 24-25; determined by mountains, 43-44
- Minnesota, progress in, 50
- Mississippi River, 49-50
- Mitchell, Mount, 61
- Mitla, evidence of early civilization at, 169
- Mohave Desert, 80-81
- Mohave Indians, 140. 142
- Mohawk Valley, 64
- "Monadnoeks," 60
- Mongol nearest relative of Indian, 22-23
- Montana, topography of, 79

Moquelumne Indians, 138 Morgan and Plough cited, 38 39

Mountain systems, cordilleras, 40 43, 76-84; Appalachian, 59-67

Muskhogeau Indians, 161

Natchez Indians, 45, 162

- Negroes, at Hampton Institute. 1; migration from Africa, 4; brains of, 5-6; best climate for, 8; unfavorable environment in Africa, 31
- New England, water-power in, 56; topography, 60-61
- Newfoundland, 46, 60
- New Mexico, Pueblo Indians of. 32; climate, 148-50; mins of, 168
- New York, topography of, 61
- New York City, advantageous situation of, 67
- Norsemen, 25-30
- North America, pre-glacial man in, 11-12; position on earth. 37; compared with South America, 47-50; physical divisions of, 51-87; see also America
- North Carolina, mountains in, 61; eotton production in. 70
- North Pole, 37
- North Sea, 46
- Northwest Fur Company – of Montreal, 93
- Northwestern peneplain, 68, 73-74, 77
  - Norway in fourteenth century, 29
- Nuñez Cabeza de Vaca, Alvaro, describes Y guases, 157-58

Ohio, glaciation in, 58 Onega, Lake, 46

Oregon, mountain ridges in, 78: Indians of, 135-36 Origin of man, 7, 11-12

Orinoco River, 45, 49, 110 Orizaba, 82 Osterbyden (Greenland), 28

**Owens Valley**, 80

- Pacific coast, Indians of, 43-44 Pacific Ocean, position on earth,
- 37; drainage into, 42
- Painted Desert of Arizona, 97
- Pampas of Argentina, 110–11

Panania Canal, 47

- Paynte Indians, 145-46
- Pennsylvania, topography of. 61
- Pernvians, zodiac signs of, 32-33; advancement of, 118
- Pettersson, O., Climatic Variations in Historic and Pre-Historic Times quoted, 28
- Pharaoh Necho sends ships around Africa, 31
- Phenicians, early cruises of, 31
- Philadelphia, crossing place of mountains near, 67
- Physiography, aid to understanding of history, 2; Europe. 24; islands of the North, 25; trade-winds, 25, 30, 31, 34; form of American continent, 36-40; comparison with Old World, 40-47; comparison of North and South America, 47-50; of North America, 51 87; see also Climate, Deserts, Forests, Grass-lands, Mountain systems, Rainfall
- Piedmont plateau of the Appalachians, 61–62, 69, 70, 77 "Pine barrens," 69

- Plains, of North America, 44-45, 68-75; of Old World, 44-45; Indians of, 45, 150-58; of South America, 45, 49; of Africa, 45; vegetation of, 106-11 Plata, Rio de la, 49-50
- Plough, Morgan and, cited, 38-39

Popocatepetl, 82

"Potlatches," 131

10 of

ar-

of,

55,

nd

20ыt,

-6 12-

-4: m, ipto pe, in-

ili-

ŀn

#### INDEX

Prairies, 68, 71-73, 108-10; see also Grass-lands Prince Edward Island, 46 Pueblo Indians, 32 Puget Sound, 87; Indians near, 135 Queen Charlotte Islands, Haidas

of, 121, 134 Quichua Indians, 23

Races, brain differences, 4-6; common origin of, 7; differentiation of, 9; place of origin, 11
Rainfall, 88, 89, 98, 99, 100, 101, 102, 103, 104, 148-50; see also Climate
Rainier, Mount, 82
Red Eric settles Greenland, 26
Religion, sun-worship, 45, 162; of Hopi Indians, 147
Rio de la Plata, 49-50
Rocky Mountains, 79, 142-50; see also Cordillera

Sahara Desert, 45 St. Elias Mountain, 78 St. Lawrence, Gulf of, 46 St. Lawrence River, 46, 49 Saint Roque, Cape, 47 San Francisco earthquake, 80 San Francisco, Mount, 82 Scandinavia, 46 Scenery, value of, 86-87 Seminole Indians (Muskhogean), 161 Sequoya devises alphabet for Cherokee language, 160 Service, R. W., Ballads of a Cheechako quoted, 19-20 Shasta, Mount, 82 Shoshoni Indians, 144, 145 Sierra Nevada Mountains, erosion in, 78; effect of earthquakes, 80 Sign language, 155 Sioux Indians, 155-57

Slavery among the Haidas and

Tlingits, 132; among Chinooks, 186 Slave-trade, African, 30 South America, position on earth, 37; compared with North America, 47-50; forests of, 99-100. 105; grasslands of, 110-11; see also America South Carolina, topography of, 69; cotton production in, 70 South Pole, 37 Southwestern High Plains, 68, 74-75, 76 Spain, 46 Stefansson, Vilhjálmur, finds fairhaired Eskimos, 26 Suez Canal, 47 Takulli Indians, 129 Temperature, effect on mental work, 10 Tennessee, plateau in, 65-66 Teton Indians (Dakotas), 156-157 Thilanottines, legend of, 17 Tlingit Indians, 131, 132 Trade-winds, 25, 30, 31, 34 Trees. see Forests Tsimshian Indians, 131 Tundras, 44: see also Grasslands Uinta Mountains, 79 Utah, plateaus of, 76, 77, 82-83 Ute Indians, 144-45 Vaca, Nuñez Caheza de, describes the Yguases, 157-58 Vegetation, 88 et seq.

Vera Cruz, harbor at, 85

Verde, Cape, 47

Vero (Fla.), bones found at,

- 11-12
- Vikings, see Norsemen
- Vinland, mainland of America, 26

INDEX

Virgin River, 77 Virginia, Blue Ridge in, 61 Volcanoes, 81-83

i-

n

h

r--

g...

10

f,

٦,

8,

r-

al

3-

s-

₹-

es

ıt,

a,

- Wasatch Mountains, 78 Washington, Indians of, 135-136
- West Point, tests of mental ability at, 10

West Virginia, plateau in, 65-66

Whitbeck, R. H., Economic Aspects of Glaciation in Wisconsin cited, 56 White Mountains, 60-61 White Sea, 46 Winnipeg, Lake, 54

Wisconsin, progress in, 50; glaciation in, 56-58 Woods, Lake of the, 54 Wrangell, Mount, 82 Writing, Sequoya devises Cherokee. 160; among Mayas, 170

Yellowstone National Park, geysers aud hot springs in, 83 Yguases Indians, 157-58

Yose nite Valley, 84 Yucatan, forests of, 99, 102-04; progressive, 106; Mayas of, 169

Yuman Indians, 139

Zodiac, signs of. 32-34

