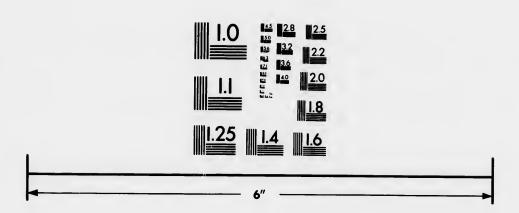


IMAGE EVALUATION TEST TARGET (MT-3)



Photographic Sciences Corporation

23 WEST MAIN STREET WEBSTER, N.Y. 14580 (716) 872-4503 STATE OF THE PARTY OF THE PARTY

CIHM/ICMH Microfiche Series.

CIHM/ICMH Collection de microfiches.



Canadian Institute for Historical Microreproductions / Institut canadien de microreproductions historiques



(C) 1982

Technical and Bibliographic Notes/Notes techniques et bibliographiques

The Institute has attempted original copy available for fi copy which may be bibliograwhich may alter any of the reproduction, or which may the usual method of filming.	Iming. Features of the aphically unique, images in the significantly change	9	qu'il de ce poin une mod	titut a mic lui a été p at exempla t de vue bi image rep ification d indiqués c	ossible d aire qui se ibliograph roduite, c ans la mé	e se procu ont peut-ê hique, qui ou qui peu éthode noi	arer. Les d tre unique peuvent r vent exige	étails es du nodifier er une
Coloured covers/ Couverture de couleur				Coloured Pages de				
Covers damaged/ Couverture endommag	jée			Pages da Pages en		ées		
Covers restored and/o				Pages res Pages res	tored and	d/or lamin et/ou pelli	ated/ culées	
Cover title missing/ Le titre de couverture	manque		V			, stained o tachetées		es
Coloured maps/ Cartes géographiques	en couleur			Pages der Pages dé				
Coloured ink (i.e. other Encre de couleur (i.e. a			V	Showthro Transpare	•			
Coloured plates and/or Planches et/ou illustration				Quality of Qualité in		ries/ l'impressi	on	
Bound with other mate Relié avec d'autres doc						entary mat ériel suppl		
Tight binding may cause shadows or distortion along interior margin/ Lare liure serrée peut causer de l'ombre ou de la distortion le long de la marge intérieure Blank leaves added during restoration may appear within the text. Whenever possible, these have been omitted from filming/ Il se peut que certaines pages blanches ajoutées lors d'une restauration apparaissent dans le texte, mais, lorsque cela était possible, ces pages n'ont pas été filmées.		de la , , these putées e texte,		Only edition available/ Seule édition disponible Pages wholly or partially obscured by errata slips, tissues, etc., have been refilmed to ensure the best possible mage/ Les pages totalement ou partiellement obscurcies par un feuillet d'errata, une pelure, etc., ont été filmées à nouveau de façon à obtenir la meilleure image possible.				
Additional comments:/ Commentaires supplén								
This item is filmed at the rec								
10X 14X	ux de réduction ind 18X	•	us. 2X		26X		30X	
12X	16X	20X		24X		28X		

The cop

The impossible of the confilming

Origina beginni the last sion, or other o first pa sion, ar or illust

The las shall co TINUEL whiche

Maps, different entirely beginninght au require method

aire détails ues du t modifier ger une tilmage

/ iées

ire

ed to int ne pelure,

içon à

y errata

32X

The copy filmed here has been reproduced thanks to the generosity of:

Library of the Public Archives of Canada

The images appearing here are the best quality possible considering the condition and legibility of the original copy and in keeping with the filming contract specifications.

Original copies in printed paper covers are filmed beginning with the front cover and ending on the last page with a printed or illustrated impression, or the back cover when appropriate. All other original copies are filmed beginning on the first page with a printed or illustrated impression, and ending on the last page with a printed or illustrated impression.

The last recorded frame on each microfiche shall contain the symbol → (meaning "CONTINUED"), or the symbol ▼ (meaning "END"), whichever applies.

Maps, plates, charts, etc., may be filmed at different reduction ratios. Those too large to be entirely included in one exposure are filmed beginning in the upper left hand corner, left to right and top to bottom, as many frames as required. The following diagrams illustrate the method:

L'exemplaire filmé fut reproduit grâce à la générosité de:

La bibliothèque des Archives publiques du Canada

Les images suivantes ont été reproduites avec le plus grand soin, compte tenu de la condition et de la netteté de l'exemplaire filmé, et en conformité avec les conditions du contrat de filmage.

Les exemplaires originaux dont la couverture en papier est imprimée sont filmés en commençant par le premier plat et en terminant soit par la dernière page qui comporte une empreinte d'impression ou d'illustration, soit par le second plat, selon le cas. Tous les autres exemplaires originaux sont filmés en commençant par la première page qui comporte une empreinte d'impression ou d'illustration et en terminant par la dernière page qui comporte une telle empreinte.

Un des symboles suivants apparaîtra sur la dernière image de chaque microfiche, selon le cas: le symbole → signifie "A SUIVRE", le symbole ▼ signifie "FIN".

Les cartes, planches, tableaux, etc., peuvent être filmés à des taux de réduction différents.

Lorsque le document est trop grand pour être reproduit en un seul cliché, il est filmé à partir de l'angle supérieur gauche, de gauche à droite, et de haut en bas, en prenant le nombre d'images nécessaire. Les diagrammes suivants illustrent la méthode.

1	2	3

1	
2	
3	

1	2	3
4	5	6

ТН

UNDER

Omene Hoise Mice

THE EXPLORING EXPEDITION

TO

THE ROCKY MOUNTAINS

IN THE YEAR 1842,

AND TO

OREGON AND NORTH CALIFORNIA

IN '1 HE YEARS 1843-'44.

B

BREVET CAPTAIN J. C. FRÉMONT,

OF THE TOPOGRAPHICAL ENGINEERS,

UNDER THE ORDERS OF COL. J. J. ABERT, CHIEF OF THE TOPOGRAPHICAL BUREAU.

PRINTED BY ORDER OF THE SENATE OF THE UNITED STATES.

WASHINGTON:

GALES AND SEATON, PRINTERS.

IN SENATE OF THE UNITED STATES.

MARCH 3, 1845.

Resolved, That the Secretary of War be requested to communicate to the Senate, if it be prepared, and if not, to the Secretary of the Senate during the recess, Brevet Captain Frémont's report of his late expedition to Oregon, in the years 1843-'44; and that there be printed for the use of the Senate ten thousand extra copies of that report, together with the report of his expedition to the Rocky mountains in 1842, which is hereby directed to be reprinted with the report of the last expedition.

Attest:

ASBURY DICKINS, Secretary of the Senate.

F 592 F7

The having ploring deemed of publi time, an naturally two cons now con tains, an South Pa of the m latter the their rise sun. Th connects great the Oregon 1 mencing, gives rise of Califo to exami communi

The matrate the will be prappearance or tual operating and the Missouri in the street of the matratal operations.

complete gion whi

NOTICE TO THE READER.

The Senate of the United States, and the House of Representatives having each ordered ten thousand copies of the reports of the two exploring expeditions conducted by me, to be printed together, I have deemed it regular and natural to place the report of 1842 first in the order of publication, although heretofore printed; it being first in the order of time, and first in the progress of actual exploration. The two reports naturally go together, the second being a continuation of the first, and the two constituting parts of a whole, which will require a third expedition, now commencing, to complete. The first terminated at the Rocky mountains, and at the two points of greatest interest in that ridge-namely, the South Pass, and Frémont's Peak; the former being the lowest depression of the mountains, through which the road to Oregon now passes, and the latter the highest elevation, from the base of which four great rivers take their rise, and flow in opposite directions, toward the rising and the setting sun. The second, after approaching the mountains by a different route, connects with the first expedition at the South Pass, and thence finds the great theatre of its labors west of the Rocky mountains, and between the Oregon river and North California. The third expedition, now commencing, will be directed to that section of the Rocky mountains which gives rise to the Arkansas, the Rio Grande del Norte, and the Rio Colorado of California; and will extend west and southwest of that section, so as to examine the country towards the Pacific ocean, ascertain the lines of communication between the mountains and the ocean in that latitude, and complete the examination of the Great Salt lake and of the interesting region which embosoms it.

The map which illustrated the report of 1842 is now extended to illustrate the entire expedition of 1843-'44, so that a view of both expeditions will be presented together. This map may have a meager and skeleton appearance to the general eye, but is expected to be more valuable to science on that account, being wholly founded upon positive data and actual operations in the field. About ten thousand miles of actual travelling and traversing in the wilderness which lies between the frontiers of Missouri and the shores of the Pacific, almost every camping station being

it be pre-Frémont's printed for port of his I with the

Senate.

the scene of astronomical or barometrical observations, furnish the materials out of which this map has been constructed. Nothing supposititious has been admitted upon it; so that, connecting with Captain Wilkes's survey of the mouth of the Columbia, and with the authentic surveys of the State of Missonri, it fills up the vast geographical chasm between these two remote points, and presents a connected and accurate view of our continent from the Mississippi river to the Pacific ocean.

To this geographical map, delineating the face of the country over which we travelled, there is added another in profile, showing the elevations, or the rise and fall of the country from the Mississippi to the Pacific. East of the Rocky mountains, two of these profile views are given-one from St. Louis to the South Pass, the other from the mouth of the Great Platte to the same point. The latter is the shortest; and following, as it does, the regular descent of the river, and being seven hundred miles west of the Mississippi, it may be that the eastern terminus of this line may furnish the point at which the steamboat and the steam car may hereafter meet and exchange cargoes in their magic flight across this continent. These profile views, following the travelling routes, of course follow the lowest and levellest lines, and pass the mountain at the point of its greatest depression; but to complete the view, and to show the highest points as well as the lowest levels, many lofty peaks are sketched at their proper elevations, towering many thousands of feet above the travelling line. It may here be excusable to suggest that these profile maps here exhibited are, perhaps, the most extended work of the kind ever constructed, being from St. Louis (according to the route we travelled) near sixteen hundred miles to the South Pass; from the mouth of the Great Platte to the same Pass, about one thousand more; and then another sixteen hundred from that Pass to the tide water of the Oregon; in all, about four thousand miles of profile mapping, founded upon nearly four hundred barometrical positions, with views sketched and facts noted in the field as we went.

In the departments of geological and botanical science, I have not ventured to advance any opinions on my own imperfect knowledge of those branches, but have submitted all my specimens to the enlightened judgment of Dr. Torrey, of New Jersey, and Dr. Hall, of New York, who have kindly classified and arranged all that I was able to submit to them. The botanical observations of Dr. Torrey will be furnished in full hereafter, there not being time to complete them now. The remarks of Dr. Hall, on the geological specimens furnished to him, will be found in an appendix to the report; and to his palæontological skill I am indebted for the discovery of an oolitic formation in the region west of the Rocky

mou of th befo of w ours ridge and less lecte our d whic Misse rema which able d Torre the p found

> tested by Progreat; tician the los

come.

In a science had be supported which fatigues

The with g deviati

means in itsel which

The which is nece

mountains, which further examination may prove to assimilate the geo.ogy of the New to that of the Old World in a rare particular, which had not before been discovered in either of the two Americas. Unhappily, much of what we had collected was lost by accidents of serious import to ourselves, as well as to our animals and collections. In the gorges and ridges of the Sierra Nevada, of the Alta California, we lost fourteen horses and mules, falling from rocks or precipices into chasms or rivers, bottomless to us and to them, and one of them loaded with bales of plants collected on a line of two thousand miles of travel; and, when almost home, our camp on the banks of the Kansas was deluged by the great flood which, lower down, spread terror and desolation on the borders of the Missouri and Mississippi, and by which great damage was done to our remaining perishable specimens, all wet and saturated with water, and which we had no time to dry. Still, what is saved will be some respectable contribution to botanical science, thanks to the skill and care of Dr. Torrey; and both in geology and botany the maps will be of great value, the profile view showing the elevations at which the specimens were found, and the geographical map showing the localities from which they come.

The astronomical observations, taken with good instruments, have been tested, where they were most important, by a three-fold computation: one by Professor Walker, of Philadelphia, whose astronomical reputation is so great; another by Mr. Joseph C. Hubbard, a promising young mathematician from Connecticut; the third by myself; so that the correctness of the longitudes and latitudes may well be relied upon.

In sketching the topographical features of the country, a branch of science in which he had been professionally educated, Mr. Charles Preuss had been my assistant in both expeditions; and to his extraordinary skill, supported by the pleasure he felt in the execution of his duties, I am indebted for the continuous topographical sketches of the regions through which we passed, and which were never interrupted by any extremity of fatigue or privation.

The barometrical and meteorological observations were carefully made with good instruments, and admit of no material error beyond the minute deviations inseparable from such operations.

The third expedition, now commencing, is undertaken with more ample means than the two former; and, being directed to a region so interesting in itself, and so new to science, can hardly fail to requite the enterprise which explores it.

The report, or narrative, of this extended expedition, like the maps which illustrate it, will be strictly confined to what was seen, and to what is necessary to show the face and character of the country, and to add

over elevaacific.

-one

mate-

itious

's sur-

of the

these

ir con-

Great, g, as it is west e may reafter

tinent.
ow lie
greatpoints
proper

ne. It hibited , being undred e same

d from ousand netrical ent.

ot venthose ljudgo have them-

l hereof Dr. l in an ted for

led for Rocky something to science while fulfilling the instructions of the Government, which chiefly contemplated a military topographical survey. A greater degree of popular interest might have been imparted to it by admitting a greater latitude of detail, but it was deemed best to adhere to the rigorous character of a *report*, and to present nothing, either in the narrative or in the maps, which was not the result of positive observation.

J. C. FREMONT,

Brevet Captain Topographical Engineers.

WASHINGTON CITY, March, 1845.

MIS

rnment, greater litting a ligorous we or in

reers.

A REPORT

ON

AN EXPLORATION OF THE COUNTRY

LTING BETWEEN THE

MISSOURI RIVER AND THE ROCKY MOUNTAINS,

ON THE LINE OF

THE KANSAS AND GREAT PLATTE RIVERS.

To Col

Sin: betwee tains, a Washin way of comple Choute

and nemiles to final and us seven bank of your can and late our can verge of comfort months horses,

ready t scriptio I had cipally prairie Charles cal part hunter,

St. Louis Colem Louis Conducte Baptiste Louis I phael I

the mo

REPORT.

WASHINGTON, March 1, 1843.

To Colonel J. J. ABERT,

Chief of the Corps of Topographical Engineers:

Sin: Agreeably to your orders to explore and report upon the country between the frontiers of Missouri and the South Pass in the Rocky mountains, and on the line of the Kansas and Great Platte rivers, I sat out from Washington city on the 2d day of May, 1842, and arrived at St. Louis, by way of New York, the 22d of May, where the necessary preparations were completed, and the expedition commenced. I proceeded in a steamboat to Chouteau's landing, about four hundred miles by water from St. Louis, and near the mouth of the Kansas river, whence we proceeded twelve miles to Mr. Cyprian Chouteau's trading house, where we completed our

final arrangements for the expedition.

Bad weather, which interfered with astronomical observations, delayed us several days in the early part of June at this post, which is on the right bank of the Kansas river, about ten miles above the mouth, and six peyond the western boundary of Missouri. The sky cleared off at length, and we were enabled to determine our position, in longitude 94° 25′ 46″, and latitude 39° 5′ 57″. The elevation above the sea is about 700 feet. Our camp, in the mean time, presented an animated and bustling scene. All were busily occupied in completing the necessary arrangements for our campaign in the wilderness, and profiting by this short delay on the verge of civilization, to provide ourselves with all the little essentials to comfort in the nomadic life we were to lead for the ensuing summer months. Gradually, however, every thing—the materiel of the camp, men, horses, and even mules—settled into its place, and by the 10th we were ready to depart; but, before we mount our horses, I will give a short description of the party with which I performed this service.

I had collected in the neighborhood of St. Louis twenty-one men, principally Creole and Canadian voyageurs, who had become familiar with prairie life in the service of the fur companies in the Indian country. Mr. Charles Preuss, a native of Germany, was my assistant in the topographical part of the survey. L. Maxwell, of Kaskaskia, had been engaged as hunter, and Christopher Carson (more familiarly known, for his exploits in the mountains, as Kit Carson) was our guide. The persons engaged in

St. Louis were:

Clément Lambert, J. B. L'Esperance, J. B. Lefèvre, Benjamin Potra, Louis Gouin, J. B. Dumés, Basil Lajeunesse, François Tessier, Benjamin Cadotte, Joseph Clément, Daniel Simonds, Leonard Benoit, Michel Morly, Baptiste Bernier, Honoré Ayot, François Latulippe, François Badeau, Louis Ménard, Joseph Ruelle, Moise Chardonnais, Auguste Janisse, Raphael Proue.

In addition to these, Henry Brant, son of Col. J. B. Brant, of St. Louis, a young man of nineteen years of age, and Raudolph, a lively boy of twelve, son of the Hon. Thomas H. Benton, accompanied me, for the development of mind and body which such an expedition would give. We were all well armed and mounted, with the exception of eight men, who conducted as many carts, in which were packed our stores, with the baggage and instruments, and which were each drawn by two mules. A few loose horses, and four oxen, which had been added to our stock of provisions, completed the train. We sat out on the morning of the 10th. which happened to be Friday-a circumstance which our men did not fail to remember and recall during the hardships and vexations of the ensuing journey. Mr. Cyprian Chouteau, to whose kindness, during our stay at his house, we were much indebted, accompanied us several miles on our way, until we met an Indian, whom he had engaged to conduct us on the first thirty or forty miles, where he was to consign us to the ocean of prairie, which, we were told, stretched without interruption almost to the

base of the Rocky mountains.

From the belt of wood which borders the Kansas, in which we had passed several good-looking Indian farms, we suddenly emerged on the prairies, which received us at the outset with some of their striking characteristics; for here and there rode an Indian, and but a few miles distant heavy clouds of smoke were rolling before the fire. In about ten miles we reached the Santa Fe road, along which we continued for a short time, and encamped early on a small stream; having travelled about eleven miles. During our journey, it was the customary practice to encamp an hour or two before sunset, when the carts were disposed so as to form a sort of barricade around a circle some eighty yards in diameter. The tents were pitched, and the horses hobbled and turned loose to graze; and but a few minutes elapsed before the cooks of the messes, of which there were four, were busily engaged in preparing the evening meal. At nightfall, the horses, mules, and oxen, were driven in and picketedthat is, secured by a halter, of which one end was tied to a small steel shod picket, and driven into the ground; the halter being twenty or thirty feet long, which enabled them to obtain a little food during the night. When we had reached a part of the country where such a precaution became necessary, the carts being regularly arrange for defending the camp, guard was mounted at eight o'clock, consisting of three men, who were relieved every two hours; the morning watch being horse guard for the day. At daybreak, the camp was roused, the animals turned loose to graze, and breakfast generally over between six and seven o'clock, when we resumed our march, making regularly a halt at noon for one or two hours. Such was usually the order of the day, except when accident of country forced a variation; which, however, happened but rarely. We travelled the next day along the Santa Fé road, which we left in the afternoon, and encamped late in the evening on a small creek, called by the Indians Mishmagwi. Just as we arrived at camp, one of the horses set off at full speed on his return, and was followed by others. Several men were sent in pursuit, and returned with the fugitives about midnight, with the exception of one man, who did not make his appearance until morning. He had lost his way in the darkness of the night, and slept on the prairie. Shortly after midnight it began to rain heavily, and, as our tents were of light and thin cloth, they offered but little obstruction to

rain; we rainy mare We encam which commiles wide timber, an of the oxe

We read where the immediatel fordable; with an an point, the r and levelone hundre men led tl driven in a bank in sa tance down until the no and disman for the surv twenty fee wheels of a

The velo difficult to lin his teeth a footing as ner, six pas contents, as but night vertheir accomin his alarma moment shore jum swim, and was recovered.

Two of all the sugmuddy witained nea in a strang when exceweariness Carson an consequencamp. A of the groun with as might who were

f St. Louis. ively boy of for the degive. We t men, who th the bagles. A few ock of proof the 10th. did not fail the ensuing our stay at iles on our at us on the e ocean of

most to the

ch we had ed on the iking charles distant ten miles short time, out eleven ncamp an to form a. ter. The to graze; of which neal. icketednall steel or thirty he night. ution beding the nen, who guard for loose to k, when or two ident of y. We the afl by the rses set al men

idnight.

ce until

lept on

as our

tion to

rain; we were all well soaked, and glad when morning came. We had a rainy march on the 12th, but the weather grew fine as the day advanced. We encamped in a remarkably beautiful situation on the Kansas bluffs. which commanded a fine view of the river valley, here from three to four miles wide. The central portion was occupied by a broad belt of heavy timber, and nearer the hills the prairies were of the richest verdure. One

of the oxen was killed here for food

We reached the ford of the Kansus late in the afternoon of the 14th, where the river was two hundred and thirty yards wide, and commenced immediately preparations for crossing. I had expected to find the river fordable; but it had been swollen by the late rains, and was sweeping by with an angry current, yellow and turbid as the Missouri. Up to this point, the road we had travelled was a remarkably fine one, well beaten, and level—the usual road of a prairie country. By our route, the ford was one hundred miles from the mouth of the Kansas river. Several mounted men led the way into the stream, to swim across. The animals were driven in after them, and in a few minutes all had reached the opposite bank in safety, with the exception of the oxen, which swam some distance down the river, and, returning to the right bank, were not got over until the next morning. In the mean time, the carts had been unloaded and dismantled, and an India-rubber boat, which I had brought with me for the survey of the Platte river, placed in the water. The boat was twenty feet long and five broad, and on it were placed the body and wheels of a cart, with the load belonging to it, and three men with paddles.

The velocity of the current, and the inconvenient freight, rendering it difficult to be managed, Basil Lajeunesse, one of our best swimmers, took in his teeth a line attached to the boat, and swam ahead in order to reach a footing as soon as possible, and assist in drawing her over. In this manner, six passages had been successfully made, and as many carts with their contents, and a greater portion of the party, deposited on the left bank; but night was drawing near, and, in our anxiety to have all over before the darkness closed in, I put upon the boat the remaining two carts, with their accompanying load. The man at the helm was timid on water, and, in his alarm, capsized the boat. Cants, barrels, boxes, and bales, were in a moment floating down the current; but all the men who were on the shore jumped into the water, without stopping to think if they could swim, and almost everything—even heavy articles, such as guns and lead—

was recovered.

Two of the men, who could not swim, came nigh being drowned, and all the sugar belonging to one of the messes wasted its sweets on the muddy waters; but our heaviest loss was a bag of coffee, which contained nearly all our provision. It was a loss which none but a traveller in a strange and inhospitable country can appreciate; and often afterward, when excessive toil and long marching had overcome us with fatigue and weariness, we remembered and mourned over our loss in the Kansas. Carson and Maxwell had been much in the water yesterday, and both, in consequence, were taken ill. The former continuing so, I remained in camp. A number of Kansas Indians visited us to-day. Going up to one of the groups who were scattered among the trees, I found one sitting on the ground, among some of the men, gravely and fluently speaking French, with as much facility and as little embarrassment as any of my own party, who were nearly all of French origin.

On all sides was heard the strange language of his own people, wild, and harmonizing well with their appearance. I listened to him for some time with feelings of strange curiosity and interest. He was now apparently thirty-five years of age; and, on inquiry, I learned that he had been at St. Louis when a boy, and there had learned the French language. From one of the Indian women I obtained a fine cow and calf in exchange for a yoke of oxen. Several of them brought us vegetables, pumpkins. onions, beans, and lettuce. One of them brought butter, and from a halfbreed near the river I had the good fortune to obtain some twenty or thirty pounds of coffee. The dense timber in which we had encamped interfered with astronomical observations, and our wet and damaged stores required exposure to the sun. Accordingly, the tents were struck early the next morning, and, leaving camp at six o'clock, we moved about seven miles up the river, to a handsome, open prairie, some twenty feet above the water, where the fine grass afforded a luxurious repast to our horses.

During the day we occupied ourselves in making astronomical observations, in order to lay down the country to this place; it being our custom to keep up our map regularly in the field, which we found attended with many advantages. The men were kept busy in drying the provisions, painting the cart covers, and otherwise completing our equipage, until the afternoon, when powder was distributed to them, and they spent some hours in firing at a mark. We were now fairly in the Indian country, and

it began to be time to prepare for the chances of the wilderness.

Friday, June 17.—The weather yesterday had not permitted us to make the observations I was desirous to obtain here, and I therefore did not move to-day. The people continued their target firing. In the steep bank of the river here, were nests of innumerable swallows, into one of which a large prairie snake had got about half his body, and was occupied in eating the young birds. The old ones were flying about in great distress, darting at him, and vainly endeavoring to drive him off. A shot wounded him, and, being killed, he was cut open, and eighteen young swallows were found in his body. A sudden storm, that burst upon us in the afternoon, cleared away in a brilliant sunset, followed by a clear night, which enabled us to determine our position in longitude 95° 38' 05", and in latitude 39° 06' 40".

A party of emigrants to the Columbia river, under the charge of Dr. White, an agent of the Government in Oregon Territory, were about three weeks in advance of us. They consisted of men, women, and children. There were sixty-four men, and sixteen or seventeen families. They had a considerable number of cattle, and were transporting their household furniture in large heavy wagons. I understood that there had been much sickness among them, and that they had lost several children. One of the party, who had lost his child, and whose wife was very ill, had left them about one hundred miles hence on the prairies; and as a hunter, who had accompanied them, visited our camp this evening, we availed ourselves of his return to the States to write to our friends.

The morning of the 18th was very unpleasant. A fine rain was falling, with cold wind from the north, and mists made the river hills look dark and gloomy. We left our camp at seven, journeying along the foot of the hills which border the Kansas valley, generally about three miles wide, and extremely rich. We halted for dinner, after a march of about thir-

teen mile sas, which After crost the appear was a large the margi fondness spring. Sand weed up the Vecrossing, ethermome clear for a 07", and thermome

ment early ting the riv generally i large bould of them fo many bear was a char the ravines common w our tents at but having considerabl the sea-ar influence up the thermo position wa

We bree

The more sky; and a rather more of siliceous and thickly situations g protected fr slopes, they taining its cl which has a is occupied march of the the uplands large spring about one h through a over the hill of the camp 75°. A plea gale, with i eople, wild, m for some now appahe had been h language. in exchange, pumpkins, from a halfe twenty or d encamped and damaged were struck moved about twenty feet epast to our

ical observag our custom ttended with e provisions, age, until the spent some country, and

ed us to make fore did not ne steep bank one of which occupied in treat distress, shot wounding swallows in the afternight, which and in lati-

large of Dr.
e about three
Ind children.
They had
r household
l been much
One of the
d left them
er, who had
ourselves of

was falling, s look dark e foot of the miles wide, about thirteen miles, on the banks of one of the many little tributaries to the Kansas, which look like trenches in the prairie, and are usually well timbered. After crossing this stream, I rode off some miles to the left, attracted by the appearance of a cluster of huts near the mouth of the Vermillion. It was a large but deserted Kansas village, scattered in an open wood, along the margin of the stream, on a spot chosen with the customary Indian fondness for beauty of scenery. The Pawnees had attacked it in the early spring. Some of the houses were burnt, and others blackened with smoke, and weeds were already getting possession of the cleared places. Riding up the Vermillion river, I reached the ford in time to meet the carts, and, crossing, encamped on its western side. The weather continued cool, the thermometer being this evening as low as 49°; but the night was sufficiently clear for astronomical observations, which placed us in longitude 96° 04' 07", and latitude 39° 15' 19". At sunset, the barometer was at 28.845, thermometer 64°.

We breakfasted the next morning at half past five, and left our encampment early. The morning was cool, the thermometer being at 45°. Quitting the river bottom, the road ran along the uplands, over a rolling country. generally in view of the Kansas, from eight to twelve miles distant. Many large boulders, of a very compact sandstone, of various shades of red, some of them four or five tons in weight, were scattered along the hills; and many beautiful plants in flower, among which the amorpha canescens was a characteristic, enlivened the green of the prairie. At the heads of the ravines I remarked, occasionally, thickets of salix longifolia, the most common willow of the country. We travelled nineteen miles, and pitched our tents at evening on the head waters of a small creek, now nearly dry, but having in its bed several fine springs. The harometer indicated a considerable rise in the country-here about fourteen hundred feet above the sea-and the increased elevation appeared already to have some slight influence upon the vegetation. The night was cold, with a heavy dew; the thermometer at 10 p. m. standing at 46°, barometer 28,483, Our position was in longitude 96° 14' 49", and latitude 39° 30' 40".

The morning of the 20th was fine, with a southerly breeze and a bright sky; and at 7 o'clock we were on the march. The country to-day was rather more broken, rising still, and covered every where with fragments of siliceous limestone, particularly on the summits, where they were small, and thickly strewed as pebbles on the shore of the sea. In these exposed situations grew but few plants; though, whenever the soil was good and protected from the winds, in the creek bottoms and ravines, and on the slopes, they flourished abundantly; among them the amorphu, still retaining its characteristic place. We crossed, at 10 a. m., the Big Vermillion. which has a rich bottom of about one mile in breadth, one-third of which is occupied by timber. Making our usual halt at noon, after a day's march of twenty four miles, we reached the Big Blue, and encamped on the uplands of the western side, near a small creek, where was a fine large spring of very cold water. This is a clear and handsome stream, about one hundred and twenty feet wide, running, with a rapid current, through a well-timbered valley. To-day antelope were seen running over the hills, and at evening Carson brought us a fine deer. Longitude of the camp 96° 32' 35", latitude 39° 45' 08". Thermometer at sunset 75°. A pleasant southerly breeze and fine morning had given place to a gale, with indications of bad weather; when, after a march of ten miles.

we halted to noon on a small creek, where the water stood in deep pools. In the bank of the creek limestone made its appearance in a stratum about one foot thick. In the afternoon, the people seemed to suffer for want of water. The road led along a high dry ridge; dark lines of timber indicated the heads of streams in the plains below; but there was no water near, and the day was very oppressive, with a hot wind, and the thermometer at 90°. Along our route the amorpha has been in very abundant but variable bloom—in some places bending beneath the weight of purple clusters; in others without a flower. It seems to love best the sunny slopes, with a dark soil and southern exposure. Every where the rose is met with, and reminds us of cultivated gardens and civilization. It is scattered over the prairies in small bouquets, and, when glittering in the dews and waving in the pleasant breeze of the early morning, is the most beautiful of the prairie flowers. The artemisia, absinthe, or prairie sage, as it is variously called, is increasing in size, and glitters like silver, as the southern breeze turns up its leaves to the sun. All these plants have their insect inhabitants, variously colored; taking generally the hue of the flower on which they live. The artemisia has its small fly accompanying it through every change of elevation and latitude; and wherever I have seen the asclepias tuberosa, I have always remarked, too, on the flower a large butterfly, so nearly resembling it in color as to be distinguishable at a little distance only by the motion of its wings. Travelling on the fresh traces of the Oregon emigrants relieves a little the loneliness of the road; and to-night, after a march of twenty-two miles, we halted on a small creek, which had been one of their encampments. As we advance westward, the soil appears to be getting more sandy, and the surface rock, an erratic deposite of sand and gravel, rests here on a bed of coarse yellow and gray and very friable sandstone. Evening closed over with rain and its usual attendant, hordes of musquitoes, with which we were annoyed for the first time.

June 22.—We enjoyed at breakfast this morning a luxury, very unusual in this country, in a cup of excellent coffee, with cream from our cow. Being milked at night, cream was thus had in the morning. Our mid-day halt was at Wyeth's creek, in the bed of which were numerous boulders of dark ferruginous sandstone, mingled with others of the red sandstone, already mentioned. Here a pack of cards, lying loose on the grass, marked an encampment of our Oregon emigrants; and it was at the close of the day when we made our bivouac in the midst of some well-timbered ravines near the Little Blue, twenty-four miles from our camp of the preceding night. Crossing the next morning a number of handsome creeks, with clear water and sandy beds, we reached, at 10 a.m., a very beautiful wooded stream, about thirty-five feet wide, called Sandy creek, and sometimes, as the Ottoes frequently winter there, the Ottoe fork. The country has become very sandy, and the plants less varied and abundant, with the exception of the amorpha, which rivals the grass in quantity, though not so forward as it has been found to the eastward.

At the Big Trees, where we had intended to noon, no water was to be found. The bed of the little creek was perfectly dry, and, on the adjacent sandy bottom, cacti, for the first time, made their appearance. We made here a short delay in search of water; and, after a hard day's march of twenty-eight miles, encamped, at 5 o'clock, on the Little Blue, where our arrival made a scene of the Arabian desert. As fast as they arrived,

men and gether in nees, wh horses fro cient for to various ed to-nigi dered by tiful. Th fringed by by flocks plenty. I telope bou road in the river, and an abunda mals. W in the wes violent wir facing the tremulous succeeded night, and Messrs. Bra such an int the expedit fortable; st camp; our hollows, an rily the gua as if relieved sergeant of but they sto

The next parties in the jects were secould be brown in the rear, of He had been and had ma amined and springing up off into the comovements.

Mounted over the prai ever seen. party of twen at our carava This was our notony of the and in the ev

pools. n about want of idicated er near, nometer but vaple clusy slopes, e is met is scathe dews st beausage, as er, as the ints have ue of the ompanyherever I o, on the be distin-Cravelling loneliness we halted As we add the surn a bed of losed over

ry unusual our cow. r mid-day s boulders sandstone, ass, markne close of l-timbered of the preme creeks, v beautiful and somehe country t, with the hough not

which we

was to be e adjacent We made s march of ne, where ey arrived, men and horses rushed into the stream, where they bathed and drank together in common enjoyment. We were now in the range of the Pawnees, who were accustomed to infest this part of the country, stealing horses from companies on their way to the mountains, and, when in sufficient force, openly attacking and plundering them, and subjecting them to various kinds of insult. For the first time, therefore, guard was mounted to-night. Our route the next morning lay up the valley, which, bordered by hills with graceful slopes, looked uncommonly green and beautiful. The stream was about fifty feet wide, and three or four deep, fringed by cotton wood and willow, with frequent groves of oak tenanted by flocks of turkeys. Game here, too, made its appearance in greater plenty. Elk were frequently seen on the hills, and now and then an antelope bounded across our path, or a deer broke from the groves. The road in the afternoon was over the upper prairies, several miles from the river, and we encamped at sunset on one of its small tributaries, where an abundance of prêle (equisetum) afforded fine forage to our tired animals. We had travelled thirty-one miles. A heavy bank of black clouds in the west came on us in a storm between nine and ten, preceded by a violent wind. The rain fell in such torrents that it was difficult to breathe facing the wind, the thunder rolled incessantly, and the whole sky was tremulous with lightning; now and then illuminated by a blinding flash, succeeded by pitchy darkness. Carson had the watch from ten to midnight, and to him had been assigned our young compagnons de voyage, Messrs. Brant and R. Benton. This was their first night on guard, and such an introduction did not augur very auspiciously of the pleasures of the expedition. Many things conspired to render their situation uncomfortable; stories of desperate and bloody Indian fights were rife in the camp; our position was badly chosen, surrounded on all sides by timbered hollows, and occupying an area of several hundred feet, so that necessarily the guards were far apart; and now and then I could hear Randolph, as if relieved by the sound of a voice in the darkness, calling out to the sergeant of the guard, to direct his attention to some imaginary alarm; but they stood it out, and took their turn regularly afterward.

The next morning we had a specimen of the false alarms to which all parties in these wild regions are subject. Proceeding up the valley, objects were seen on the opposite hills, which disappeared before a glass could be brought to bear upon them. A man, who was a short distance in the rear, came spurring up in great haste, shouting Indians! Indians! He had been near enough to see and count them, according to his report, and had made out twenty-seven. I immediately halted; arms were examined and put in order; the usual preparations made; and Kit Carson, springing upon one of the hunting horses, crossed the river, and galloped off into the opposite prairies, to obtain some certain intelligence of their

movements.

Mounted on a fine horse, without a saddle, and scouring bareheaded over the prairies, Kit was one of the finest pictures of a horseman I have ever seen. A short time enabled him to discover that the Indian war party of twenty-seven consisted of six elk, who had been gazing curiously at our caravan as it passed by, and were now scampering off at full speed. This was our first alarm, and its excitement broke agreeably on the monotony of the day. At our noon halt, the men were exercised at a target; and in the evening we pitched our tents at a Pawnee encampment of last July. They had apparently killed buffalo here, as many bones were lying about, and the frames where the hides had been stretched were yet standing. The road of the day had kept the valley, which is sometimes rich and well timbered, though the country is generally sandy. Mingled with the usual plants, a thistle (carduus leucógraphus) had for the last day or two made its appearance; and along the river bottom, tradescantia (virginica) and milk plant (usclepias syriaca*) in considerable quantities.

Our march to-day had been twenty-one miles, and the astronomical observations gave us a chronometric longitude of 98° 22' 12", and latitude 40° 26' 50". We were moving forward at seven in the morning, and in about five miles reached a fork of the Blue, where the road leaves that river, and crosses over to the Platte. No water was to be found on the dividing ridge, and the casks were filled, and the animals here allowed a short repose. The road led across a high and level prairie ridge, where were but few plants, and those principally thistle (carduus leucógraphus,) and a kind of dwarf artemisia. Antelope were seen frequently during the morning, which was very stormy. Squalls of rain, with thunder and lightning, were around us in every direction; and while we were enveloped in one of them, a flash, which seemed to scorch our eyes as it passed, struck in the prairie within a few hundred feet, sending up a column of dust.

Crossing on the way several Pawnee roads to the Arkansas, we reached, in about twenty-one miles from our halt on the Blue, what is called the coast of the Nebraska, or Platte river. This had seemed in the distance a range of high and broken hills; but on a nearer approach were found to be elevations of forty to sixty feet, into which the wind had worked the sand. They were covered with the usual fine grasses of the country, and bordered the eastern side of the ridge on a breadth of about two miles. Change of soil and country appeared here to have produced some change in the vegetation. Cacti were numerous, and all the plants of the region appeared to flourish among the warm hills. Among them the amorpha, in full bloom, was remarkable for its large and luxuriant purple clusters. From the foot of the coast, a distance of two miles across the level bottom brought us to our encampment on the shore of the river, about twenty miles below the head of Grand island, which lay extended before us, covered with dense and heavy woods. From the mouth of the Kansas, according to our reckoning, we had travelled three hundred and twenty-eight miles; and the geological formation of the country we had passed over consisted of lime and sandstone, covered by the same erratic deposite of sand and gravel which forms the surface rock of the prairies between the Missouri and Mississippi rivers. Except in some occasional limestone boulders, I had met with no fossils. The elevation of the Platte valley above the sea is here about two thousand feet. The astronomical observations of the night placed us in longitude 98° 45′ 49″, latitude 40° 41' 06".

The Sioux Indians of the Upper Platte eat the young pods of this plant, boiling them with the meat of the buffalo.

June terday, I encan 99° 05' in some along th nilifera tirely to

June cupies r broad. horses g sitting c startling his hand were ga and yell the lead horseme des coup under th provision frontier. tion in th amie's fo furs of th and, drav perous ve selves on They can began. over a g deavoring miles in a where the for eight of pelled to and at our getting ou and the n length, an charged th below For a few mer some light more strug and forty if furs and peach man them, their

We laug turn, a mo

^{* &}quot;This plant is very odoriferous, and in Canada charms the traveller, especially when passing through woods in the evening. The French there eat the tender shoots in the spring, as we do asparagus. The natives make a sugar of the flowers, gathering them in the morning when they are covered with dew, and collect the cotton from the pods to fill their beds. On account of the silkiness of this cotton, Parkinson calls the plant Virginian silk."—Loudon's Encyclopedia of Plants.

June 27.—The animals were somewhat fatigued by their march of yesterday, and, after a short journey of eighteen miles along the river bottom, I encamped near the head of Grand island, in longitude, by observation, 99° 05′ 24″, latitude 40° 39′ 32″. The soil here was light but rich, though in some places rather sandy; and, with the exception of a scattered fringe along the bank, the timber, consisting principally of poplar, (populus monilifera,) elm, and hackberry, (celtis crassifolia,) is confined almost entirely to the islands.

June 28.—We halted to noon at an open reach of the river, which occupies rather more than a fourth of the valley, here only about four miles The camp had been disposed with the usual precaution, the horses grazing at a little distance, attended by the guard, and we were all sitting quietly at our dinner on the grass, when suddenly we heard the startling cry "du monde!" In an instant, every man's weapon was in his hand, the horses were driven in, hobbled and picketed, and horsemen were galloping at full speed in the direction of the new comers, screaming and yelling with the wildest excitement. "Get ready, my lads!" said the leader of the approaching party to his men, when our wild-looking horsemen were discovered bearing down upon them; "nous allons attraper des coups de baguette." They proved to be a small party of fourteen, under the charge of a man named John Lee, and, with their baggage and provisions strapped to their backs, were making their way on foot to the frontier. A brief account of their fortunes will give some idea of navigation in the Nebraska. Sixty days since, they had left the mouth of Laramie's fork, some three hundred miles above, in barges laden with the furs of the American Fur Company. They started with the annual flood, and, drawing but nine inches water, hoped to make a speedy and prosperous voyage to St. Louis; but, after a lapse of forty days, found themselves only one hundred and thirty miles from their point of departure. They came down rapidly as far as Scott's bluffs, where their difficulties began. Sometimes they came upon places where the water was spread over a great extent, and here they toiled from morning until night, endeavoring to drag their boat through the sands, making only two or three miles in as many days. Sometimes they would enter an arm of the river, where there appeared a fine channel, and, after descending prosperously for eight or ten miles, would come suddenly upon dry sands, and be compelled to return, dragging their boat for days against the rapid current; and at others, they came upon places where the water lay in holes, and, getting out to float off their boat, would fall into water up to their necks, and the next moment tumble over against a sandbar. Discouraged, at length, and finding the Platte growing every day more shallow, they discharged the principal part of their cargoes one hundred and thirty miles below Fort Laramie, which they seemed as well as possible, and, leaving a few men to guard them, attempted to continue their voyage, laden with some light furs and their personal baggage. After fifteen or twenty days more struggling in the sands, during which they made but one hundred and forty miles, they sunk their barges, made a cuche of their remaining furs and property, in trees on the bank, and, packing on his back what each man could carry, had commenced, the day before we encountered them, their journey on foot to St. Louis.

We laughed then at their forlorn and vagabond appearance, and, in our turn, a month, or two afterwards, furnished the same occasion for merri-

ies were

were yet

metimes Mingled

r the last

descantiu

nantities.

mical ob-

l latitude

g, and in

aves that

nd on the

allowed a

ge, where

graphus,)

lly during

under and

ere envel-

eyes as it ding up a

we reach.

it is called

in the dis-

oach were

wind had

sses of the

th of about

e produced

the plants

nong them

luxuriant.

miles across

f the river,

y extended

outh of the

undred and

ry we had

ame erratic

he prairies

oceasional

f the Platte

astronomi-

9", latitude

y when passing pring, as we do g when they are unt of the silkidia of Plants. them with the

ment to others. Even their stock of tobacco, that sine qua non of a voyageur, without which the night fire is gloomy, was entirely exhausted. However, we shortened their homeward journey by a small supply from our own provision. They gave us the welcome intelligence that the buffalo were abundant some two days' march in advance, and made us a present of some choice pieces, which were a very acceptable change from our salt pork. In the interchange of news, and the renewal of old acquaintanceships, we found wherewithal to fill a busy hour; then we mounted our horses, and they shouldered their packs, and we shook hands and parted. Among them, I had found an old companion on the northern prairie, a hardened and hardly served veteran of the mountains, who had been as much hacked and scarred as an old moustache of Napoleon's "old guard." He flourished in the sobriquet of La Tulipe, and his real name I never knew. Finding that he was going to the States only because his company was bound in that direction, and that he was rather more willing to return with me, I took him again into my service. We trav-

elled this day but seventeen miles.

At our evening camp, about sunset, three figures were discovered approaching, which our glasses made out to be Indians. They proved to be Cheyennes-two men, and a boy of thirteen. About a month since, they had left their people on the south fork of the river, some three hundred miles to the westward, and a party of only four in number had been to the Pawnee villages on a horse-stealing excursion, from which they were returning unsuccessful. They were miserably mounted on wild horses from the Arkansas plains, and had no other weapons than bows and long spears; and had they been discovered by the Pawnees, could not, by any possibility, have escaped. They were mortified by their ill success, and said the Pawnees were cowards, who shut up their horses in their lodges at night. I invited them to supper with me, and Randolph and the young Cheyenne, who had been eyeing each other suspiciously and curiously, soon became intimate friends. After supper, we sat down on the grass, and I placed a sheet of paper between us, on which they traced rudely, but with a certain degree of relative truth, the watercourses of the country which lay between us and their villages, and of which I desired to have some information. Their companions, they told us, had taken a nearer route over the hills; but they had mounted one of the summits to spy out the country, whence they had caught a glimpse of our party, and, confident of good treatment at the hands of the whites, hastened to join company. Latitude of the camp 40° 39' 51".

We made the next morning sixteen miles. I remarked that the ground was covered in many places with an efflorescence of salt, and the plants were not numerous. In the bottoms was frequently seen tradescantia, and on the dry lenches were carduus, cactus, and amorpha. A high wind during the morning had increased to a violent gale from the northwest, which made our afternoon ride cold and unpleasant. We had the welcome sight of two buffaloes on one of the large islands, and encamped at a clump of timber about seven miles from our noon halt, after a day's march

of twenty-two miles.

The air was keen the next morning at sunrise, the thermometer standing at 44°, and it was sufficiently cold to make overcoats very comfortable. A few miles brought us into the midst of the buffalo, swarming in immense numbers over the plains, where they had left scarcely a blade of

gras rear such We whe us w day, Here dust some the p and a from mend follov most fire, and r scarci life. contin headl hurt, moun was o somel come necess the m One o boring severa him; Astron 40° 49

July and dr more ter tim buffalo the riv plain s of the the distinity to too fine the hui I, starte

I, starte tant, ar when a fro of s f a voynausted. ly from the bufde us a ge from old achen we k hands northern who had n's "old al name because er more We trav-

rered approved to th since, ree hunhad been ich they on wild ian bows ees, could their ill horses in Randolph piciously sat down hich they ercourses which I d us, had the sumour party, stened to

ne ground
he plants
escantia,
nigh wind
orthwest,
the welnped at a
7's march

er standnfortable. g in imblade of

grass standing. Mr. Preuss, who was sketching at a little distance in the rear, had at first noted them as large groves of timber. In the sight of such a mass of life, the traveller feels a strange emotion of grandeur. We had heard from a distance a dull and confused murmuring, and, when we came in view of their dark masses, there was not one among us who did not feel his heart beat quicker. It was the early part of the day, when the herds are feeding; and every where they were in motion. Here and there a huge old bull was rolling in the grass, and clouds of dust rose in the air from various parts of the bands, each the scene of some obstinate fight. Indians and buffalo make the poetry and life of the prairie, and our camp was full of their exhibaration. In place of the quiet monotony of the march, relieved only by the cracking of the whip, and an "avance donc! enfant de garce!" shouts and songs resounded from every part of the line, and our evening camp was always the commencement of a feast, which terminated only with our departure on the following morning. At any time of the night might be seen pieces of the most delicate and choicest meat, roasting en appolas, on sticks around the fire, and the guard were never without company. With pleasant weather and no enemy to fear, an abundance of the most excellent meat, and no scarcity of bread or tobacco, they were enjoying the oasis of a voyageur's life. Three cows were killed to-day. Kit Carson had shot one, and was continuing the chase in the midst of another herd, when his horse fell headlong, but sprang up and joined the flying band. Though considerably hurt, he had the good fortune to break no bones; and Maxwell, who was mounted on a fleet hunter, captured the runaway after a hard chase. He was on the point of shooting him, to avoid the loss of his bridle, (a handsomely mounted Spanish one,) when he found that his horse was able to come up with him. Animals are frequently lost in this way; and it is necessary to keep close watch over them, in the vicinity of the buffalo, in the midst of which they scour off to the plains, and are rarely retaken. One of our mules took a sudden freak into his head, and joined a neighboring band to-day. As we were not in a condition to lose horses, I sent several men in pursuit, and remained in camp, in the hope of recovering him; but lost the afternoon to no purpose, as we did not see him again. Astronomical observations placed us in longitude 100° 05' 47", latitude 40° 49′ 55″.

July 1.—Along our road to-day the prairie bottom was more elevated and dry, and the hills which border the right side of the river higher, and more broken and picturesque in the outline. The country, too, was better timbered. As we were riding quietly along the bank, a grand here of buffalo, some seven or eight hundred in number, came crowding up from the river, where they had been to drink, and commenced crossing it is plain slowly, eating as they went. The wind was favorable; the contess of the morning invited to exercise; the ground was appearently good, and the distance across the prairie (two or three miles) gave us a fine opportunity to charge them before they could get among the river hills. It was too fine a prospect for a chase to be lost; and, halting for a lew moments, the hunters were brought up and saddled, and Kit Carson, Maxwell, and I, started together. They were now somewhat less than half a mile distant, and we rode easily along until within about three hundred yards, when a sudden agitation, a wavering in the band, and a galloping to and fro of some which were scattered along the skirts, gave us the intimation

that we were discovered. We started together at a hand gallop, riding steadily abreast of each other, and here the interest of the chase became so engrossingly intense, that we were sensible to nothing else. We were now closing upon them rapidly, and the front of the mass was already in rapid motion for the hills, and in a few seconds the movement had communicated itself to the whole herd.

A crowd of bulls, as usual, then some of them faced about, a hen dashed on after the band a short distance, and turned and looked again, as if more than half inclined to stand and fight. In a few moments, however, during which we had been quickening our pace, the rout was universal, and we were going over the ground like a hurricane. When at about thirty yards, we gave the usual shout, (the hunter's pas de charge,) and broke into the herd. We entered on the side, the mass giving way in every direction in their heedless course. Many of the bulls, less active and less fleet than the cows, paying no attention to the ground, and occupied solely with the hunter, were precipitated to the earth with great force, rolling over and over with the violence of the shock, and hardly distinguishable in the dust. We sepa-

rated on entering, each singling out his game.

My horse was a trained hunter, famous in the west under the name of Proveau, and, with his eyes flashing, and the foam flying from his mouth, sprang on after the cow like a tiger. In a few moments he brought me alongside of her, and, rising in the stirrups, I fired at the distance of a yard, the ball entering at the termination of the long hair, and passing near the heart. She fell headlong at the report of the gun, and, checking my horse, I looked around for my companions. At a little distance, Kit was on the ground, engaged in tying his horse to the horns of a cow which he was preparing to cut up. Among the scattered bands, at some distance below, I caught a glimpse of Maxwell; and while I was looking, a light wreath of white smoke curled away from his gun, from which I was too far to hear the report. Nearer, and between me and the hills, towards which they were directing their course, was the body of the herd, and, giving my horse the rein, we dashed after them. A thick cloud of dust hung upon their rear, which filled my mouth and eyes, and nearly smothered me. In the midst of this I could see nothing, and the buffalo were not distinguishable until within thirty feet. They crowded together more densely still as I came upor them, and rushed along in such a compact body, that I could not obtain an entrance—the horse almost leaping upon them. In a few moments the mass divided to the right and left, the horns clattering with a noise heard above every thing else, and my horse darted into the opening. Five or six bulls charged on us as we dashed along the line, but were left far behind; and, singling out a cow, I gave her my fire, but struck too high. She gave a tremendous leap, and scoured on swifter than before. I reined up my horse, and the band swept on like a torrent, and left the place quiet and clear. Our chase had led us into dangerous ground. A prairie-dog village, so thickly settled that there were three or four holes in every twenty yards square, occupied the whole bottom for nearly two miles in length. Looking around, I saw only one of the liunters, nearly out of sight, and the long dark line of our caravan crawling along, three or four miles distant. After a march of twenty-four miles, we encamped at nightfall, one mile and a half above the lower end of Brady's island. The breadth of this arm of the river was eight hun

fre an on bo we ru me we

hi

pe

isl

pa of

pin W pa we ge ine da pre

ter

rec

sei

the int ha ex in the

the drop of two eights ale

ou

w ut pl th

o, riding became Ve were already ent had

ow and a short lined to ad been over the ne usual e enterneedless es, payer, were with the Ve sepa-

came of mouth, ight me ce of a passing hecking nce, Kit a cow at some ooking, h I was owards rd, and, of dust smotho were er more ompact g upon e horn**s** darted dalong her my red on like a us into t there whole nly one aravan

ty-four

er end

ht hun

dred and eighty yards, and the water nowhere two feet in depth. The island bears the name of a man killed on this spot some years ago. His party had encamped here, three in company, and one of the number went off to hunt, leaving Brady and his companion together. These two had frequently quarrelled, and on the hunter's return he found Brady dead, and was told that he had shot himself accidentally. He was buried here on the bank; but, as usual, the wolves had torn him out, and some human bones that were lying on the ground we supposed were his. Troops of wolves, that were hanging on the skirts of the buffalo, kept up an uninterrupted howling during the night, venturing almost into camp. In the morning, they were sitting at a short distance, barking, and impatiently

waiting our departure, to fall upon the bones.

July 2.—The morning was cool and smoky. Our road led closer to the hills, which here increased in elevation, presenting an outline of conical peaks three hundred to five hundred feet high. Some timber, apparently pine, grows in the ravines, and streaks of clay or sand whiten their slopes. We crossed during the morning a number of hollows, timbered principally with box elder, (ucer negundo,) poplar, and elm. Brady's island is well wooded, and all the river along which our road led to-day may, in general, be called tolerably well timbered. We passed near an encampment of the Oregon emigrants, where they appear to have reposed several days. A variety of household articles were scattered about, and they had probably disburdened themselves here of many things not absolutely necessary. I had left the usual road before the mid-day halt, and in the afternoon, having sent several men in advance to reconnoitre, marched directly for the mouth of the South fork. On our arrival, the horsemen were sent in and scattered about the river to search the best fording places, and the carts followed immediately. The stream is here divided by an island into two channels. The southern is four hundred and fifty feet wide, having eighteen or twenty inches water in the deepest places. With the exception of a few dry bars, the bed of the river is generally quicksands, in which the carts began to sink rapidly so soon as the mules halted, so that it was necessary to keep them constantly in motion.

The northern channel, two thousand two hundred and fifty feet wide, was somewhat deeper, having frequently three feet water in the numerous small channels, with a bed of coarse gravel. The whole breadth of the Nebraska, immediately below the junction, is five thousand three hundred and fifty feet. All our equipage had reached theleft bank safely at 6 o'clock, having to-day made twenty miles. We encampted at the point of land immediately at the junction of the North and South forks. Between the streams is a low rich prairie, extending from their confluence eighteen miles westwardly to the bordering hills, where it is five and a half miles wide. It is covered with a luxuriant growth of grass, and along the banks is a slight and scattered fringe of cottonwood and willow. In the buffalo trails and wallows, I remarked saline efflorescences, to which a rapid evaporation in the great heat of the sun probably contributes, as the soil is entirely unprotected by timber. In the vicinity of these places there was a bluish grass, which the cattle refuse to eat, called by the voyageurs "herbe salle," (salt grass.) The latitude of the junction is 41° 04' 47", and longitude, by chronometer and lunar distances, 100° 49' 43". The elevation above the sea is about two thousand seven hundred feet. The hunters came in with a fat cow; and, as we had labored hard, we enjoyed well a supper of roasted ribs and boudins, the chef d'œuvre of a prairie cook. Mosquitoes thronged about us this evening; but, by 10 o'clock, when the thermometer had fallen to 47°, they had all disappeared.

July 3.—As this was to be a point in our homeward journey, I made a cache (a term used in all this country for what is hidden in the ground) of a barrel of pork. It was impossible to conceal such a proceeding from the sharp eyes of our Cheyenne companions, and I therefore told them to go and see what it was they were burying. They would otherwise have not failed to return and destroy our cache, in expectation of some rich booty; but pork they dislike, and never cat. We left our camp at 9, continuing up the South fork, the prairie bottom affording us a fair road; but in the long grass we roused myriads of mosquitoes and flies, from which our horses suffered severely. The day was smoky, with a pleasant breeze from the south, and the plains on the opposite side were covered with buffalo. Having travelled twenty five miles, we encamped at 6 in the evening; and the men were sent across the river for wood, as there is none here on the left bank. Our fires were partially made of the bois de vache, the dry excrement of the buffalo, which, like that of the camel in the Arabian deserts, furnishes to the traveller a very good substitute for wood, burning like turf. Wolves in great numbers surrounded us during the night, crossing and recrossing from the opposite herds to our camp, and

howling and trotting about in the river until morning.

July 4.—The morning was very smoky, the sun shining dimly and red, as in a thick fog. The camp was roused with a salute at daybreak, and from our scanty store a portion of what our Indian friends called the "red fire water" served out to the men. While we were at breakfast, a buffalo calf broke through the camp, followed by a couple of wolves. In its fright, it had probably mistaken us for a band of buffalo. The wolves were obliged to make a circuit around the camp, so that the calf got a little the start, and strained every nerve to reach a large herd at the feet of the hills, about two miles distant; but first one, and then another, and another wolf joined in the chase, until his pursuers amounted to twenty or thirty, and they ran him down before he could reach his friends. There were a few bulls near the place, and one of them attacked the wolves, and tried to rescue him; but was driven off immediately, and the little animal fell an easy prey, half devoured before he was dead. We watched the chase with the interest always felt for the weak; and had there been a saddled horse at hand, he would have fared better. Leaving camp, our road soon approached the hills, in which strata of a marl like that of the Chimney rock, hereafter described, make their appearance. It is probably of this rock that the hills on the right bank of the Platte, a little below the junction, are composed, and which are worked by the winds and rains into sharp peaks and cones, giving them, in contrast to the sur-rounding level region, something of a picturesque appearance. We crossed this morning numerous beds of the small creeks which, in the time of rains and melting snow, pour down from the ridge, bringing down with them always great quantities of sand and gravel, which have gradually raised their beds four to ten feet above the level of the prairie, which they cross, making each one of them a miniature Po. Raised in this way above the surrounding prairie, without any bank, the long yellow and winding line of their beds resembles a causeway from the hills to the river. Many spots on the prairie are yellow with sunflower, (helianthus.)

As ravine in a fe makin the w before unbrol opposi From wide: line, th be for a shor in the as we moven North

hands
The ki
supply
added touffalo
petite,
on the
his peri
who, in
our "m
pitable
made h

Our

I hal

crosses at this I was d astrono far as S the rive which point o to the the Sor South wardly of Lar head in the ne: Bernie up this of Cle conver

thing i

From

1 prairie As we were riding slowly along this afternoon, clouds of dust in the o'clock. ravines, among the hills to the right, suddenly attracted our attention, and in a few minutes column after column of buffalo came galloping down, made a making directly to the river. By the time the leading herds had reached und) of the water, the prairie was darkened with the dense masses. Immediately before us, when the bands first came down into the valley, stretched an unbroken line, the head of which was lost among the river hills on the opposite side; and still they poured down from the ridge on our right. From hill to hill, the prairie bottom was certainly not less than two miles wide; and, allowing the animals to be ten feet apart, and only ten in a line, there were already eleven thousand in view. Some idea may thus be formed of their number when they had occupied the whole plain. In a short time they surrounded us on every side; extending for several miles in the rear, and forward as far as the eye could reach; leaving around us, as we advanced, an open space of only two or three hundred yards. This movement of the buffalo indicated to us the presence of Indians on the vache, North fork. ie Ara-

I halted earlier than usual, about forty miles from the junction, and all hands were soon busily engaged in preparing a feast to celebrate the day. The kindness of our friends at St. Louis had provided us with a large supply of excellent preserves and rich fruit cake; and when these were added to a maccaroni soup, and variously prepared dishes of the choicest buffalo meat, crowned with a cup of coffee, and enjoyed with prairie appetite, we felt, as we sat in barbaric luxury around our smoking supper on the grass, a greater sensation of enjoyment than the Roman epicure at his perfumed feast. But most of all it seemed to please our Indian friends, who, in the unrestrained enjoyment of the moment, demanded to know if our "medicine days came often." No restraint was exercised at the hospitable board, and, to the great delight of his elders, our young Indian lad

made himself extremely drunk.

Our encampment was within a few miles of the place where the road crosses to the North fork, and various reasons led me to divide my party at this point. The North fork was the principal object of my survey; but I was desirous to ascend the South branch, with a view of obtaining some astronomical positions, and determining the mouths of its tributaries as far as St. Vrain's fort, estimated to be some two hundred miles further up the river, and near to Long's peak. There I hoped to obtain some mules, which I found would be necessary to relieve my horses. In a military point of view, I was desirous to form some opinion of the country relative to the establishment of posts on a line connecting the settlements with the South pass of the Rocky mountains, by way of the Arkansas and the South and Laramie forks of the Platte. Crossing the country northwestwardly from St. Vrain's fort, to the American company's fort at the mouth of Laramie, would give me some acquaintance with the affluents which head in the mountains between the two; I therefore determined to set out the next morning, accompanied by Mr. Preuss and four men, Maxwell, Bernier, Ayot, and Basil Lajeunesse. Our Cheyennes, whose village lay up this river, also decided to accompany us. The party I left in charge of Clement Lambert, with orders to cross to the North fork; and at some convenient place, near to the Coulée des Frênes, make a cache of every thing not absolutely necessary to the further progress of our expedition. From this point, using the most guarded precaution in his march through

rom the a to go e have ne rich 9, cond; but which breeze ith bufe evens none

ip, and nd red. ik, and e "red buffalo In its wolves ta litcot of

wood.

ng the

wenty iends. d the nd the We l had

er, and

aving e that It is little vinds. sur-

We the own aduhich

way and the us.) the country, he was to proceed to the American company's fort at the mouth of Laramie's fork, and await my arrival, which would be prior to the 16th, as on that and the following night would occur some occultations

which I was desirous to obtain at that place.

July 5.—Before breakfast, all was ready. We had one led horse in addition to those we rode, and a pack mule, destined to carry our instruments, provisions, and baggage; the last two articles not being of very great weight. The instruments consisted of a sextant, artificial horizon, &c., a barometer, spy glass, and compass. The chronometer I of course kept on my person. I had ordered the cook to put up for us some flour, coffee, and sugar, and our rifles were to furnish the rest. One blanket, in addition to his saddle and saddle blanket, furnished the materials for each man's bed, and every one was provided with a change of linen. All were armed with rifles or double barrelled guns; and, in addition to these, Maxwell and myself were furnished with excellent pistols. Thus accounted, we

took a parting breakfast with our friends, and set forth.

Our journey the first day afforded nothing of any interest. We shot a buffalc toward sunset, and, having obtained some meat for our evening meal, encamped where a little timber afforded us the means of making a fire. Having dispose? our meat on roasting sticks, we proceeded to unpack our bales in search of coffee and sugar, and flour for bread. With the exception of a little parched coffee, unground, we found nothing. Our cook had neglected to put it up, or it had been somehow forgotten. Tired and hungry, with tough bull meat without salt, (for we had not been able to kill a cow,) and a little bitter coffee, we sat down in silence to our miserable fare, a very disconsolate party; for yesterday's feast was yet fresh in our memories, and this was our first brush with misfortune. Each man took his blanket, and laid himself down silently; for the worst part of these mishaps is, that they make people ill-humored. To-day we had travelled about thirty-six miles.

July 5.—Finding that our present excursion would be attended with considerable hardship, and unwilling to expose more persons than necessary, I determined to send Mr. Preuss back to the party. His horse, too, appeared in no condition to support the journey; and accordingly, after breakfast, he took the road across the hills, attended by one of my most trusty men, Bernier. The ridge between the rivers is here about fifteen miles broad, and I expected he would probably strike the fork near their evening camp. At all events, he would not fail to find their trail, and re-

join them the next day.

We continued our journey, seven in number, including the three Cheyennes. Our general course was southwest, up the valley of the river, which was sandy, bordered on the northern side of the valley by a low ridge; and on the south, after seven or eight miles, the river hills became higher. Six miles from our resting place we crossed the bed of a considerable stream, now entirely dry—a bed of sand. In a grove of willows, near the mouth, were the remains of a considerable fort, constructed of trunks of large trees. It was apparently very old, and had probably been the scene of some hostile encounter among the roving tribes. Its solitude formed an impressive contrast to the picture which our imaginations involuntarily drew of the busy scene which had been enacted here. The timber appeared to have been much more extensive formerly than now. There were but few trees, a kind of long-leaved willow, standing; and

numer many cay in Pole co feet, an antly o sands.

The anthus to love day wa noon, s thermo the hei sky wa journey and our rose su ning, at the win over. former them; and enc

We a health, sun refl blankets place g gether 1 on the 1 kind of cover o of my b careful sensatio patter c tainly, thermo the set sky. nomica longitu

> July 26.183 The padrops of early, dreary soil, whene

fort at the be prior to occultations

norse in adnstruments, very great zon, &c., a rse kept on coffee, and addition to man's bed, ere armed by Maxwell coutred, we

We shot ur evening making a eded to unad. With hing. Our ten. Tired been able to our missyet fresh Each man art of these d travelled

nded with nan neceshorse, too, ngly, after f my most out fifteen hear their il, and re-

ree Cheyhe river,
by a low
s became
a considwillows,
ucted of
bly been
Its soliginations
e. The
an now.
Ig; and

numerous trunks of large trees were scattered about on the ground. In many similar places I had occasion to remark an apparent progressive decay in the timber. Ten miles farther we reached the mouth of Lodge Pole creek, a clear and handsome stream, running through a broad valley. In its course through the bottom it has a uniform breadth of twenty-two feet, and six inches in depth. A few willows on the banks strike pleasantly on the eye, by their greenness, in the midst of the hot and barren sands.

The amorpha was frequent among the ravines, but the sunflower (helianthus) was the characteristic; and flowers of deep warm colors seem most to love the sandy soil. The impression of the country travelled over today was one of dry and barren sands. We turned in towards the river at noon, and gave our horses two hours for food and rest. I had no other thermometer than the one attached to the barometer, which stood at 89°, the height of the column in the barometer being 26.235 at meridian. sky was clear, with a high wind from the south. At 2, we continued our journey; the wind had moderated, and it became almost unendurably hot, and our animals suffered severely. In the course of the afternoon, the wind rose suddenly, and blew hard from the southwest, with thunder and lightning, and squalls of rain; these were blown against us with violence by the wind; and, halting, we turned our backs to the storm until it blew over. Antelope were tolerably frequent, with a large gray hare; but the former were shy, and the latter hardly worth the delay of stopping to shoot them; so, as the evening drew near, we again had recourse to an old bull, and encamped at sunset on an island in the Platte.

We are our meat with a good relish this evening, for we were all in fine health, and had ridden nearly all of a long summer's day, with a burning sun reflected from the sands. My companions slept rolled up in their blankets, and the Indians lay in the grass near the fire; but my sleeping place generally had an air of more pretension. Our rifles were tied together near the muzzle, the butts resting on the ground, and a knife laid on the rope, to cut away in case of an alarm. Over this, which made a kind of frame, was thrown a large India rubber cloth, which we used to cover our packs. This made a tent sufficiently large to receive about half of my bed, and was a place of shelter for my instruments; and as I was careful always to put this part against the wind, I could lie here with a sensation of satisfied enjoyment, and hear the wind blow, and the rain patter close to my head, and know that I should be at least half dry. Certainly, I never slept more soundly. The barometer at sunset was 26.010, thermometer 81°, and cloudy; but a gale from the west sprang up with the setting sun, and in a few minutes swept away every cloud from the sky. The evening was very fine, and I remained up to take some astronomical observations, which made our position in latitude 40° 51' 17", and longitude 103° 07' 00".

July 7.—At our camp this morning, at 6 o'clock, the barometer was at 26.183, thermometer 69°, and clear, with a light wind from the southwest. The past night had been squally, with high winds, and occasionally a few drops of rain. Our cooking did not occupy much time, and we left camp early. Nothing of interest occurred during the morning. The same dreary barrenness, except that a hard marly clay had replaced the sandy soil. Buffalo absolutely covered the plain on both sides the river, and whenever we ascended the hills, scattered herds gave life to the view

in every direction. A small drove of wild horses made their appearance on the low river bottoms, a mile or two to the left, and I sent off one of the Indians (who seemed very eager to catch one) on my led horse, a spirited and fleet animal. The savage manœuvred a little to get the wind of the horses, in which he succeeded—approaching within a hundred yards without being discovered. The chase for a few minutes was animated and interesting. My hunter easily overtook and passed the hindmost of the wild drove, which the Indian did not attempt to lasso; all his efforts being directed to the capture of the leader. But the strength of the horse, weakened by the insufficient nourishment of grass, failed in a race, and all the drove escaped. We halted at noon on the bank of the river, the barometer at that time being 26.192, and the thermometer 103°, with a light air from the south, and clear weather.

In the course of the afternoon, dust rising among the hills at a particular place, attracted our attention; and, riding up, we found a band of eighteen or twenty buffalo bulls engaged in a desperate fight. Though butting and goring were bestowed liberally, and without distinction, yet their efforts were evidently directed against one-a huge gaunt old bull, very lean, while his adversaries were all fat and in good order. He appeared very weak, and had already received some wounds, and, while we were looking on, was several times knocked down and badly hurt, and a very few moments would have put an end to him. Of course, we took the side of the weaker party, and attacked the herd; but they were so blind with rage, that they fought on, utterly regardless of our presence, although on foot and on horseback we were firing in open view within twenty yards of them. But this did not last long. In a very few seconds, we created a commotion among them. One or two, which were knocked over by the balls, jumped up and ran off into the hills; and they began to retreat slowly along a broad ravine to the river, fighting furiously as they went. By the time they had reached the bottom, we had pretty well dispersed them, and the old bull hobbled off, to lie down somewhere. One of his enemies remained on the ground where we had first fired upon them, and we stopped there for a short time to cut from him some meat for our supper. We had neglected to secure our horses, thinking it an unnecessary precaution in their fatigued condition; but our mule took it into his head to start, and away he went, followed at full speed by the pack horse, with all the baggage and instruments on his back. They were recovered and brought back, after a chase of a mile. Fortunately, every thing was well secured, so that nothing, not even the barometer, was in the least injured.

The sun was getting low, and some narrow lines of timber four or five miles distant promised us a pleasant camp, where, with plenty of wood for fire, and confortable shelter, and rich grass for our animals, we should find clear cool springs, instead of the warm water of the Platte. On our arrival, we found the bed of a stream fifty to one hundred feet wide, sunk some thirty feet below the level of the prairie, with perpendicular banks, bordered by a fringe of green cottonwood, but not a drop of water. There were several small forks to the stream, all in the same condition. With the exception of the Platte bottom, the country seemed to be of a clay formation, dry, and perfectly devoid of any moisture, and baked hard by the sun. Turning off towards the river, we reached the bank in about a mile, and were delighted to find an old tree, with thick foliage and spreading branches, where we encamped. At sunset, the barometer was at 25.950,

thermome covered v horizon b servations 30' 37".

July 8.
S. 50° E.
and the th
over a con
waste. C
in which
which we
the river

Journey

was cover

indicated buffalo, to sight—an discovered We scann to be seen carcasses, were in co the river interruption of our hol finally ref fore dismo slow way advance, rear, rema the hills, had seen but, happ furiously be India

Had verified that the might had so four he were gar fifteen of the few mired dred, not few hunto make the ban

I am and pe we had pearance on the of the Inspirited and f the horses, without beand interestwild drove, directed to ened by the ove escaped. nat time besouth, and

particular of eighteen outting and heir efforts very lean, eared very vere lookvery few he side of blind with hough on nty yards ve created er by the to retreat ney went. dispersed of his enn, and we r supper. precaul to start, h all the brought

or five
of wood
should
On our
le, sunk
banks,
There
With
y formby the
a mile,
leading

25.950,

thermometer \$1°, with a strong wind from S. 20° E., and the sky partially covered with heavy masses of cloud, which settled a little towards the horizon by 10 o'clock, leaving it sufficiently clear for astronomical observations, which placed us in latitude 40° 33′ 26″, and longitude 103° 30′ 37″.

July 8.—The morning was very pleasant. The breeze was fresh from S. 50° E. with few clouds; the barometer at 6 o'clock standing at 25.970, and the thermometer at 70°. Since leaving the forks, our route had passed over a country alternately clay and sand, each presenting the same naked waste. On leaving camp this morning, we struck again a sandy region, in which the vegetation appeared somewhat more vigorous than that which we had observed for the last few days; and on the opposite side of

the river were some tolerably large groves of timber.

Journeying along, we came suddenly upon a place where the ground was covered with horses' tracks, which had been made since the rain, and indicated the immediate presence of Indians in our neighborhood. The buffalo, too, which the day before had been so numerous, were nowhere in sight—another sure indication that there were people near. Riding on, we discovered the carcass of a buffalo recently killed—perhaps the day before. We scanned the horizon carefully with the glass, but no living object was to be seen. For the next mile or two, the ground was dotted with buffalo carcasses, which showed that the Indians had made a surround here, and were in considerable force. We went on quickly and cautiously, keeping the river bottom, and carefully avoiding the hills; but we met with no interruption, and began to grow careless again. We had already lost one of our horses, and here Basil's mule showed symptoms of giving out, and finally refused to advance, being what the Canadians call resté. He therefore dismounted, and drove her along before him; but this was a very slow way of travelling. We had inadvertently got about half a mile in advance, but our Cheyennes, who were generally a mile or two in the rear, remained with him. There were some dark-looking objects among the hills, about two miles to the left, here low and undulating, which we had seen for a little time, and supposed to be buffalo coming in to water; but, happening to look behind, Maxwell saw the Cheyennes whipping up furiously, and another glance at the dark objects showed them at once to be Indians coming up at speed.

Had we been well mounted, and disencumbered of instruments, we might have set them at defiance; but as it was, we were fairly caught. It was too late to rejoin our friends, and we endeavored to gain a clump of timber about half a mile ahead; but the instruments and the tired state of our horses did not allow us to go faster than a steady canter, and they were gaining on us fast. At first, they did not appear to be more than fifteen or twenty in number, but group after group darted into view at the top of the hills, until all the little eminences seemed in motion, and, in a few minutes from the time they were first discovered, two or three hundred, naked to the breech cloth, were sweeping across the prairie. In a few hundred yards we discovered that the timber we were endeavoring to make was on the opposite side of the river; and before we could reach

the bank, down came the Indians upon us.

I am inclined to think that in a few seconds more the leading man, and perhaps some of his companions, would have rolled in the dust; for we had jerked the covers from our guns, and our fingers were on the

triggers; men in such cases generally act from instinct, and a charge from three hundred naked savages is a circumstance not well calculated to promote a cool exercise of judgment. Just as he was about to fire, Maxwell recognised the leading Indian, and shouted to him in the Indian language, "You're a fool, God damn you, don't you know me?" The sound of his own language seemed to shock the savage, and, swerving his horse a little, he passed us like an arrow. He wheeled, as I rode out toward him, and gave me his hand, striking his breast and exclaiming "Arapahó!" They proved to be a village of that nation, among whom Maxwell had resided as a trader a year or two previously, and recognised him accordingly. We were soon in the midst of the band, answering as well as we could a multitude of questions; of which the very first was, of what tribe were our Indian companions who were coming in the rear? They seemed disappointed to know that they were Cheyennes, for they had fully anticipated a grand dance around a Pawnee scalp that night.

The chief showed us his village at a grove on the river six miles ahead, and pointed out a band of buffalo on the other side of the Platte, immediately opposite us, which he said they were going to surround. They had seen the band early in the morning from their village, and had been making a large circuit, to avoid giving them the wind, when they discovered us. In a few minutes the women came galloping up, astride on their horses, and naked from their knees down, and the hips up. They followed the men, to assist in cutting up and carrying off the meat.

The wind was blowing directly across the river, and the chief requested us to halt where we were for a while, in order to avoid raising the herd. We therefore unsaddled our horses, and sat down on the bank to view the scene; and our new acquaintances rode a few hundred yards lower down, and began crossing the river. Scores of wild-looking dogs followed, looking like troops of wolves, and having, in fact, but very little of the dog in their composition. Some of them remained with us, and I checked one of the men, whom I found aiming at one, which he was about to kill for a wolf. The day had become very hot. The air was clear, with a very slight breeze; and now, at 12 o'clock, while the barometer stood at 25.920, the attached thermometer was at 108°. Our Cheyennes had learned that with the Arapaho village were about twenty lodges of their own, including their own families; they therefore immediately commenced making their toilette. After bathing in the river, they invested themselves in some handsome calico shirts, which I afterward learned they had stolen from my own men, and spent some time in arranging their hair and painting themselves with some vermilion I had given them. While they were engaged in this satisfactory manner, one of their half-wild horses, to which the crowd of prancing animals which had just passed had recalled the freedom of her existence among the wild droves on the prairie, suddenly dashed into the hills at the top of her speed. She was their pack horse, and had on her back all the worldly wealth of our poor Cheyennes, all their accourrements, and all the little articles which they had picked up among us, with some few presents I had given them. The loss which they seemed to regret most were their spears and shields, and some tobacco which they had received from me. However, they bore it all with the philosophy of an Indian, and laughingly continued their toilette. They appeared, however, a little mortified at the thought of returning to the village in such a sorry plight. "Our people will laugh stead of dr if I loved object of n myself in had valua slaughter reached it directly ac other wen herd, the intercepte direction. us from h pearance were too instant, 1 could see hind then again the flitting by more like when the but, thou fatal clou ing here

> village. Gradu laden wi ward roa contrast compan; lage con twenty hoes. broad in along th kind of clean, 1 ons of ed brig days of impuls gun, I my cha upon, He ha around ually, When the o

> > simply

nd a charge from ell calculated to out to fire, Max. n in the Indian ow me?" The e, and, swerving ed, as I rode out and exclaiming n, among whom , and recognised d, answering as ery first was, of ig in the rear? rennes, for they p that night. six miles ahead, e Platte, imme-irround. They , and had been en they discovup, astride on hips up. They he meat.

chief requested uising the herd. bank to view ed yards lower dogs followed, ry little of **t**he , and I checked as about to kill s clear, with a neter stood at heyennes had lodges of their ediately comthey invested ward learned in arranging I had given r, one of their hich had just e wild droves of her speed. dly wealth of little articles s I had given ir spears and However, ghingly con-

tified at the

Our people

will laugh at us," said one of them, "returning to the village on foot, instead of driving back a drove of Pawnee horses." He demanded to know if I loved my sorrel hunter very much; to which I replied, he was the object of my most intense affection. Far from being able to give, I was myself in want of horses; and any suggestion of parting with the few I had valuable, was met with a peremptory refusal. In the mean time, the slaughter was about to commence on the other side. So soon as they reached it, the Indians separated into two bodies. One party proceeded directly across the prairie, toward the hills, in an extended line, while the other went up the river; and instantly as they had given the wind to the herd, the chase commenced. The buffalo started for the hills, but were intercepted and driven back toward the river, broken and running in every direction. The clouds of dust soon covered the whole scene, preventing us from having any but an occasional view. It had a very singular appearance to us at a distance, especially when looking with the glass. were too far to hear the report of the guns, or any sound; and at every instant, through the clouds of dust which the sun made luminous, we could see for a moment two or three buffalo dashing along, and close behind them an Indian with his long spear, or other weapon, and instantly again they disappeared. The apparent silence, and the dimly seen figures flitting by with such rapidity, gave it a kind of dreamy effect, and seemed more like a picture than a scene of real life. It had been a large herd when the cerne commenced, probably three or four hundred in number; but, though I watched them closely, I did not see one emerge from the fatal cloud where the work of destruction was going on. After remaining here about an hour, we resumed our journey in the direction of the village.

Gradually, as we rode on, Indian after Indian came dropping along, laden with meat; and by the time we had neared the lodges, the backward road was covered with the returning horsemen. It was a pleasant contrast with the desert road we had been travelling. Several had joined company with us, and one of the chiefs invited us to his lodge. The village consisted of about one hundred and twenty-five lodges, of which twenty were Cheyennes; the latter pitched a little apart from the Arapahoes. They were disposed in a scattering manner on both sides of a broad irregular street, about one hundred and fifty feet wide, and running along the river. As we rode along, I remarked near some of the lodges a kind of tripod frame, formed of three slender poles of birch, scraped very clean, to which were affixed the shield and spear, with some other weapons of a chief. All were scrupulously clean, the spear head was burnished bright, and the shield white and stainless. It reminded me of the days of feudal chivalry; and when, as I rode by, I yielded to the passing impulse, and touched one of the spotless shields with the muzzle of my gun, I almost expected a grim warrior to start from the lodge and resent my challenge. The master of the lodge spread out a robe for me to sit upon, and the squaws set before us a large wooden dish of buffalo meat. He had lit his pipe in the mean while, and when it had been passed around, we commenced our dinner while he continued to smoke. ually, five or six other chiefs came in, and took their seats in silence. When we had finished, our host asked a number of questions relative to the object of our journey, of which I made no concealment; telling him simply that I had made a visit to see the country, preparatory to the establishment of military posts on the way to the mountains. Although this was information of the highest interest to them, and by no means calculated to please them, it excited no expression of surprise, and in no way altered the grave courtesy of their demeanor. The others listened and smoked. I remarked, that in taking the pipe for the first time, each had turned the stem upward, with a rapid glance, as in offering to the Great Spirit, before he put it in his mouth. A storm had been gathering for the past hour, and some pattering drops on the lodge warned us that we had some miles to our camp. Some Indian had given Maxwell a bundle of dried meat, which was very acceptable, as we had nothing; and, springing upon our horses, we rode off at dusk in the face of a cold shower and driving wind. We found our companions under some densely foliaged old trees, about three miles up the river. Under one of them lay the trunk of a large cottonwood, to leeward of which the men had kindled a fire, and we sat here and roasted our meat in tolerable shelter. Nearly opposite was the mouth of one of the most considerable affluents of the South fork, lu Fourche aux Custors, (Beaver fork,) heading off in

the ridge to the southeast.

July 9.—This morning we caught the first faint glimpse of the Rocky mountains, about sixty miles distant. Though a tolerably bright day, there was a slight mist, and we were just able to discern the snowy summit of "Long's peak," ("les deux oreilles" of the Canadians.) showing like a small cloud near the horizon. I found it easily distinguishable, there being a perceptible difference in its appearance from the white clouds that were floating about the sky. I was pleased to find that among the traders and voyageurs the name of "Long's peak" had been adopted and become familiar in the country. In the ravines near this place, a light brown sandstone made its first appearance. About 8, we discerned several persons on horseback a mile or two ahead, on the opposite side of the river. They turned in towards the river, and we rode down to meet them. We found them to be two white men, and a mulatto named Jim Beckwith, who had left St. Louis when a boy, and gone to live with the Crow Indians. He had distinguished himself among them by some acts of daring bravery, and had risen to the rank of a chief, but had now, for some years, left them. They were in search of a band of horses that had gone off from a camp some miles above, in charge of Mr. Chabonard. Two of them continued down the river, in search of the horses, and the American turned back with us, and we rode on towards the camp. About eight miles from our sleeping place we reached Bijou's fork, an affluent of the right bank. Where we crossed it, a short distance from the Platte, it has a sandy bed about four hundred yards broad; the water in various small streams, a few inches deep. Seven miles further brought us to a camp of some four or five whites, (New Englanders, I believe,) who had accompanied Captain Wyeth to the Columbia river, and were independent trappers. All had their squaws with them, and I was really surprised at the number of little fat buffalo-fed boys that were tumbling about the camp, all apparently of the same age, about three or four years old. They were encamped on a rich bottom, covered with a profusion of fine grass, and had a large number of fine-looking horses and mules. We rested with them a few minutes, and in about two miles arrived at Chabonard's camp, on an island in the Platte. On the heights above, we met the first Spaniard I had seen in the country. Mr. Chabonard wa their for with the the voya taken up Helena. the Platt ably clea ally brok was at a was not was very

From had been fine grov were pite bottom; had quite people w good jule of sugar, rally Spar Taos, wh July 10 morning, na, late in immediate eak. It orty feet red yard slands, a sand ar ream. darls wh lack hil itter a ived u st two was a

search
ney use
ods.
ules; a
d was
re is f
ountain
as gen
n, I re
dista
I regu

ject of

ward

s. Although y no means se, and in no thers listened st time, each fering to the en gathering rned us that Maxwell a nothing; and, ce of a cold some densely e of them lay men had kinrable shelter. able affluents eading off in

of the Rocky bright day, snowy sumus.) showing stinguishable, m the white to find that k" had been hes near this About 8, we on the oppoand we rode , and a mu-by, and gone nself among k of a chief, of a band of arge of Mr. arch of the on towards ched Bijou's ort distance broad; the iles further nders, I beriver, and and I was were tumree or four with a prohorses and miles arhe heights Ir. Chabonard was in the service of Bent and St. Vrain's company, and had left their fort some forty or fifty miles above, in the spring, with boats laden with the furs of the last year's trade. He had met the same fortune as the voyageurs on the North fork, and, finding it impossible to proceed, had taken up his summer's residence on this island, which he had named St. Helena. The river hills appeared to be composed entirely of sand, and the Platte had lost the muddy character of its waters, and here was tolerably clear. From the mouth of the South fork, I had found it occasionally broken up by small islands; and at the time of our journey, which was at a season of the year when the waters were at a favorable stage, it was not navigable for any thing drawing six inches water. The current was very swift—the bed of the stream a coarse gravel.

From the place at which we had encountered the Arapahoes, the Platte had been tolerably well fringed with timber, and the island here had a fine grove of very large cottonwoods, under whose broad shade the tents were pitched. There was a large drove of horses in the opposite prairie bottom; smoke was rising from the scattered fires, and the encampment had quite a patriarchal air. Mr. C. received us hospitably. One of the people was sent to gather mint, with the aid of which he concocted very good julep; and some boiled buffalo tongue, and coffee with the luxury of sugar, were soon set before us. The people in his employ were generally Spaniards, and among them I saw a young Spanish woman from

Taos, whom I found to be Beckwith's wife.

July 10.—We parted with our hospitable host after breakfast the next morning, and reached St. Vrain's fort, about forty-five miles from St. Helena, late in the evening. This post is situated on the South fork of the Platte, mmediately under the mountains, about seventeen miles east of Long's eak. It is on the right bank, on the verge of the upland prairie, about orty feet above the river, of which the immediate valley is about six hunred yards wide. The stream is divided into various branches by small lands, among which it runs with a swift current. The bed of the river sand and gravel, the water very clear, and here may be called a mountain fream. This region appears to be entirely free from the limestones and darls which give to the Lower Platte its yellow and dirty color. The lack hills lie between the stream and the mountains, whose snowy peaks litter a few miles beyond. At the fort we found Mr. St. Vrain, who reived us with much kindness and hospitality. Maxwell had spent the st two or three years between this post and the village of Taos; and here was at home, and among his friends. Spaniards frequently come over search of employment; and several came in shortly after our arrival. hey usually obtain about six dollars a month, generally paid to them in ods. They are very useful in a camp, in taking care of horses and ules; and I engaged one, who proved to be an active, laborious man, d was of very considerable service to me. The elevation of the Platte re is five thousand four hundred feet above the sea. The neighboring ountains did not appear to enter far the region of perpetual snow, which as generally confined to the northern side of the peaks. On the southn, I remarked very little. Here it appeared, so far as I could judge in e distance, to descend but a few hundred feet below the summits.

I regretted that time did not permit me to visit them; but the proper ject of my survey lay among the mountains further north; and I looked ward to an exploration of their snowy recesses with great pleasure.

The piney region of the mountains to the south was enveloped in smoke, and I was informed had been on fire for several months. Pike's peak is said to be visible from this place, about one hundred miles to the southward; but the smoky state of the atmosphere prevented my seeing it. The weather continued overcast during my stay here, so that I failed in determining the latitude, but obtained good observations for time on the mornings of the 11th and 12th. An assumed latitude of 40° 22′ 30″ from the evening position of the 12th, enabled me to obtain, for a tolerably cor-

32

rect longitude, 105° 12' 12".

July 12.—The kindness of Mr. St. Vrain had enabled me to obtain a couple of horses and three good mules; and, with a further addition to our party of the Spaniard whom I had hired, and two others, who were going to obtain service at Laramie's fork, we resumed our journey at 10, on the morning of the 12th. We had been able to procure nothing at the post, in the way of provision. An expected supply from Taos had not yet arrived, and a few pounds of coffee was all that could be spared to us. In addition to this, we had dried meat enough for the first day; on the next, we expected to find buffalo. From this post, according to the estimate of the country, the fort at the mouth of Laramie's fork, which was our next point of destination, was nearly due north, distant about one hundred and

twenty-five miles.

For a short distance, our road lay down the valley of the Platte, which resembled a garden in the splendor of fields of varied flowers, which filled the air with fragrance. The only timber I noticed consisted of poplar, birch, cottonwood, and willow. In something less than three miles, we crossed Thompson's creek, one of the affluents to the left bank of the South fork—a fine stream about sixty-five feet wide, and three feet deep. Journeying on, the low dark line of the Black hills lying between us and the mountains to the left, in about ten miles from the fort, we reached Cuche à la Poudre, where we halted to noon. This is a very beautiful mountain stream, about one hundred feet wide, flowing with a full swift current over a rocky bed. We halted under the shade of some cottonwoods, with which the stream is wooded scatteringly. In the upper part of its course, it runs amid the wildest mountain scenery, and, breaking through the Black hills, falls into the Platte about ten miles below this place. In the course of our late journey, I had managed to become the possessor of a very untractable mule—a perfect vixen—and her I had turned over to my Spaniard. It occupied us about half an hour to-day to get the saddle upon her; but, once on her back, José could not be dismounted, realizing the accounts given of Mexican horses and horsemanship; and we continued our route in the afternoon.

At evening, we encamped on Crow (?) creek, having travelled about twenty-eight miles. None of the party were well acquainted with the country, and I had great difficulty in ascertaining what were the names of the streams we crossed between the North and South forks of the Platte. This I supposed to be Crow creek. It is what is called a salt stream, and the water stands in pools, having no continuous course. A fine-grained sandstone made its appearance in the banks. The observations of the night placed us in latitude 40° 42′, longitude 104° 57′ 49″. The barometer at sunset was 25.231; attached thermometer at 66°. Sky clear, except in the east, with a light wind from the north.

July 13.—There being no wood here, we used last night the bois de

was at through of twel merable water, ravines ing alor consists left risin In five broken i in heaps east, the miles to resembli rock, on rains, an the north by frequ dicular 1 was per of remar six miles ride over upon a b prise by parched of and horse terrupted thirst.

vache,

"Las dingly; "3 of good a herd of b a hunter's for supper and I amu

It will it the constitute to strength servation, tirely to the had seemed tion of the sea.

The ever east. The showing 6 I could de cal observatude 41° 0 in smoke, is peak is the south-seeing it. I failed in me on the '30" from erably cor-

to obtain a tion to our who were rney at 10, hing at the had not yet to us. In on the next, estimate of as our next undred and

latte, which which filled d of poplar, e miles, we oank of the ee feet deep. veen us and iched Cuche niful mounall swift curottonwoods, r part of its s place. In possessor of rned over to et the saddle ed, realizing we contin-

relled about
ed with the
the names
f the Platte.
stream, and
fine-grained
tions of the
The baromclear, except

the bois de

vache, which is very plentiful. At our camp this morning, the barometer was at 25.235; the attached thermometer 60°. A few clouds were moving through a deep blue sky, with a light wind from the west. After a ride of twelve miles, in a northerly direction, over a plain covered with innumerable quantities of cacti, we reached a small creek in which there was water, and where several herds of buffalo were scattered about among the ravines, which always afford good pasturage. We seem now to be passing along the base of a plateau of the Black hills, in which the formation consists of marls, some of them white and laminated; the country to the left rising suddenly, and falling off gradually and uniformly to the right. In five or six miles of a northeasterly course, we struck a high ridge, broken into conical peaks, on whose summits large boulders were gathered in heaps. The magnetic direction of the ridge is northwest and southeast, the glittering white of its precipitous sides making it visible for many miles to the south. It is composed of a soft earthy limestone and marls, resembling that, hereafter described, in the neighborhood of the Chimney rock, on the North fork of the Platte, easily worked by the winds and rains, and sometimes moulded into very fantastic shapes. At the foot of the northern slope was the bed of a creek, some forty feet wide, coming, by frequent falls, from the bench above. It was shut in by high perpendicular banks, in which were strata of white laminated marl. Its bed was perfectly dry, and the leading feature of the whole region is one of remarkable aridity, and perfect freedom from moisture. In about six miles we crossed the bed of another dry creck; and, continuing our ride over a high level prairie, a little before sundown we came suddenly upon a beautiful creek, which revived us with a feeling of delighted surprise by the pleasant contrast of the deep verdure of its banks with the parched desert we had passed. We had suffered much to-day, both men and horses, for want of water; having met with it but once in our uninterrupted march of forty miles, and an exclusive meat diet creates much

"Las bestias tienen mucha hambre," said the young Spaniard, inquiringly; "y la gente tambien," said I, "amigo, we'll camp here." A stream of good and clear water ran winding about through the little valley, and a herd of buffalo were quietly feeding a little distance below. It was quite a hunter's paradise; and while some ran down toward the band to kill one for supper, others collected bois de vache for a fire, there being no wood; and I amused myself with hunting for plants among the grass.

It will be seen, by occasional remarks on the geological formation, that the constituents of the soil in these regions are good, and every day served to strengthen the impression in my mind, confirmed by subsequent observation, that the barren appearance of the country is due almost entirely to the extreme dryness of the climate. Along our route, the country had seemed to increase constantly in elevation. According to the indication of the barometer, we were at our encampment 5,440 feet above the

The evening was very clear, with a fresh breeze from the south, 50° east. The barometer at sunset was 24.862, the thermometer attached showing 68°. I supposed this to be a fork of Lodge Pole creek, so far as I could determine from our uncertain means of information. Astronomical observations gave for the camp a longitude of 104° 39′ 37″, and latitude 41° 08′ 31″.

July 14.—The wind continued fresh from the same quarter in the morning; the day being clear, with the exception of a few clouds in the horizon. At our camp at 6 o'clock, the height of the barometer was 24.830, the attached thermometer 61°. Our course this morning was directly north by compass, the variation being 15° or 16° easterly. A ride of four miles brought us to Lodge Pole creek, which we had seen at its mouth on the South fork; crossing on the way two dry streams, in eighteen miles from our encampment of the past night, we reached a high bleak ridge, composed entirely of the same earthy limestone and marl previously described. I had never seen any thing which impressed so strongly on my mind a feeling of desolation. The valley, through which ran the waters of Horse creek, lay in view to the north, but too far to have any influence on the immediate view. On the peak of the ridge where I was standing, some six or seven hundred feet above the river, the wind was high and bleak; the barren and arid country seemed as if it had been swept by fires, and in every direction the same dull ash-colored hue, derived from the formation, met the eye. On the summits were some stunted pines, many of them dead, all wearing the same ashen hue of desolation. We left the place with pleasure; and, after we had descended several hundred feet, halted in one of the ravines, which, at the distance of every mile or two, cut the flanks of the ridge with little rushing streams, wearing something of a mountain character. We had already begun to exchange the comparatively barren lands for those of a more fertile character. Though the sandstone formed the broken banks of the creek, yet they were covered with a thin grass; and the fifty or sixty feet which formed the bottom land of the little stream were clothed with very luxuriant grass, among which I remarked willow and cherry, (cerasus virginiana;) and a quantity of gooseberry and currant bushes occupied the greater part.

The creek was three or four feet broad, and about six inches deep, with a swift current of clear water, and tolerably cool. We had struck it too low down to find the cold water, which we should have enjoyed nearer to its sources. At 2, p. m., the barometer was at 25.050, the attached thermometer 104°. A day of hot sunshine, with clouds, and a moderate breeze from the south. Continuing down the stream, in about four miles we reached its mouth, at one of the main branches of Horse creek. Looking back upon the ridge, whose direction appeared to be a little to the north of east, we saw it seamed at frequent intervals with the dark lines of wooded streams, affluents of the river that flowed so far as we could see along its base. We crossed, in the space of twelve miles from our noon halt, three or four forks of Horse creek, and encamped at sunset on the most easterly.

The fork on which we encamped appeared to have followed an easterly direction up to this place; but here it makes a very sudden bend to the north, passing between two ranges of precipitous hills, called, as I was informed, Goshen's hole. There is somewhere in or near this locality a place so called, but I am not certain that it was the place of our encampment. Looking back upon the spot, at the distance of a few miles to the northward, the hills appear to shut in the prairie, through which runs the creek, with a semi-circular sweep, which might very naturally be called a hole in the hills. The geological composition of the ridge is the same which constitutes the rock of the Court-house and Chimney, on the North fork, which appeared to me a continuation of this ridge. The winds and rains work this formation into a variety of singular forms. The pass into

Goshei imitate marka withou at a lit hundre on eith parape it ever river, which theme Someti numero never 1 tary ho at nigh tack of crossing volved with a rise thi discolor was 25. 38° E. in obtai 41° 40'

July
eter 72°
a fresh
the cou
ingly, v
struck t
extreme
from ar
hard; a
Platte;
we four
two sin

After resume Larami Fort P immed Platte. earth, a three o yards t ed For militar left ban its loft

r in the mornin the horir was 24.830, was directly A ride of four at its mouth eighteen miles ı bleak ridge, reviously deongly on my in the waters any influence was standing, was high and cen swept by derived from stunted pines, solation. We veral hundred every mile or vearing someexchange the ter. Though ey were covned the bottom grass, among ;) and a quan-

part. nes deep, with struck it too njoyed nearer the attached d a moderate out four miles eek. Looking to the north of ies of wooded see along its on halt, three most easterly. ed an easterly bend to the , as I was inhis locality a our encampmiles to the hich runs the y be called a is the same on the North e winds and

The pass into

Goshen's hole is about two miles wide, and the hill on the western side imitates, in an extraordinary manner, a massive fortified place, with a remarkable fulness of detail. The rock is marl and earthy limestone, white. without the least appearance of vegetation, and much resembles masonry at a little distance; and here it sweeps around a level area two or three hundred yards in diameter, and in the form of a half moon, terminating on either extremity in enormous bastions. Along the whole line of the parapets appear domes and slender minarets, forty or fifty feet high, giving it every appearance of an old fortified town. On the waters of White river, where this formation exists in great extent, it presents appearances which excite the admiration of the solitary voyageur, and form a frequent theme of their conversation when speaking of the wonders of the country. Sometimes it offers the perfectly illusive appearance of a large city, with numerous streets and magnificent buildings, among which the Canadians never fail to see their cabaret; and sometimes it takes the form of a solitary house, with many large chambers, into which they drive their horses at night, and sleep in these natural defences perfectly secure from any attack of prowling savages. Before reaching our camp at Goshen's hole, in crossing the immense detritus at the foot of the Castle rock, we were involved amidst winding passages cut by the waters of the hill; and where, with a breadth scarcely large enough for the passage of a horse, the walls rise thirty and forty feet perpendicularly. This formation supplies the discoloration of the Platte. At sunset, the height of the mercurial column was 25.500, the attached thermometer 80°, and wind moderate from S. 38° E. Clouds covered the sky with the rise of the moon, but I succeeded in obtaining the usual astronomical observations, which placed us in latitude 41° 40′ 13″, and longitude 104° 24′ 36″.

July 15.—At 6 this morning, the barometer was at 25.515, the thermometer 72°; the day was fine, with some clouds looking dark on the south, with a fresh breeze from the same quarter. We found that in our journey across the country we had kept too much to the eastward. This morning, accordingly, we travelled by compass some 15 or 20° to the west of north, and struck the Platte some thirteen miles below Fort Laramic. The day was extremely hot, and among the hills the wind seemed to have just issued from an oven. Our horses were much distressed, as we had travelled hard; and it was with some difficulty that they were all brought to the Platte; which we reached at 1 o'clock. In riding in towards the river, we found the trail of our carts, which appeared to have passed a day or

two since

After having allowed our animals two hours for food and repose, we resumed our journey, and towards the close of the day came in sight of Laramie's fork. Issuing from the river hills, we came first in view of Fort Platte, a post belonging to Messrs. Sybille, Adams, & Co., situated immediately in the point of land at the junction of Laramie with the Platte. Like the post we had visited on the South fork, it was built of earth, and still unfinished, being enclosed with walls (or rather houses) on three of the sides, and open on the fourth to the river. A few hundred yards brought us in view of the post of the American Fur Company, called Fort John, or Laramie. This was a large post, having more the air of military construction than the fort at the mouth of the river. It is on the left bank, on a rising ground some twenty five feet above the water; and its lofty walls, white washed and picketed, with the large bastions at the

angles, gave it quite an imposing appearance in the uncertain light of evening. A cluster of lodges, which the language told us belonged to Sioux Indians, was pitched under the walls, and, with the fine back ground of the Black hills and the prominent peak of Laramie mountain, strongly drawn in the clear light of the western sky, where the sun had already set, the whole formed at the moment a strikingly beautiful picture. From the company at St. Louis I had letters for Mr. Boudeau, the gentleman in charge of the post, by whom I was received with great hospitality and an efficient kindness, which was invaluable to me during my stay in the country. I found our people encamped on the bank, a short distance above the fort. All were well; and, in the enjoyment of a bountiful supper, which coffee and bread made luxurious to us, we soon forgot the fatigues of the last ten days.

July 16.—I found that, during my absence, the situation of affairs had undergone some change; and the usual quiet and somewhat monotonous regularity of the camp had given place to excitement and alarm. The circumstances which occasioned this change will be found narrated in the following extract from the journal of Mr. Preuss, which commences with

the day of our separation on the South fork of the Platte.

Extract from the journal of Mr. Preuss.

"July 6.—We crossed the plateau or highland between the two forks in about six hours. I let my horse go as slow as he liked, to indemnify us both for the previous hardship; and about noon we reached the North fork. There was no sign that our party had passed; we rode, therefore, to some pine trees, unsaddled the horses, and stretched our limbs on the grass, awaiting the arrival of our company. After remaining here two hours, my companion became impatient, mounted his horse again, and rode off down the river to see if he could discover our people. I felt so marode yet, that it was a horrible idea to me to bestride that saddle again; so I lay still. I know they could not come any other way, and then my companion, one of the best men of the company, would not abandon me. The sun went down; he did not come. Uneasy I did not feel, but very hungry; I had no provisions, but I could make a fire; and as I espied two doves in a tree, I tried to kill one; but it needs a better marksman than myself to kill a little bird with a rifle. I made a large fire, however, lighted my pipe—this true friend of mine in every emergency—lay down, and let my thoughts wander to the far east. It was not many minutes after when I heard the tramp of a horse, and my faithful companion was by my side. He had found the party, who had been delayed by making their cache, about seven miles below. To the good supper which he brought with him I did ample justice. He had forgotten salt, and I tried the soldier's substitute in time of war, and used gunpowder; but it answered badly—bitter enough, but no flavor of kitchen salt. I slept well; and was only disturbed by two owls, which were attracted by the fire, and took their place in the tree under which we slept. Their music seemed as disagreeable to my companion as to myself; he fired his rifle twice, and then they let us alone.

"July 7.—At about 10 o'clock, the party arrived; and we continued our journey through a country which offered but little to interest the traveller. The soil was much more sandy than in the valley below the confluence

of the f ing gree found o the stre the upp with a t ders it e the fork sists of I formatio ber, whe the Platt and so li make its fires of t tree or tv whatever

"July ance—no

the mono

There wa rying to a bullet pou again. I made but cited, the of traders the history patch not us. Mr. removed, What they had befalle their life a the count been badly ing autum which a nu Cheyenne in war par the Red 1 They had westward camp of w Water vall he had read avoided con tleman offe Water; bu all, rendere camp consi

pected to fi

tin light of pelonged to fine back mountain, he sun had ful picture. the gentle-hospitality my stay in ort distance untiful supergot the fa-

affairs had monotonous larm. The rated in the nences with

two forks in ndemnify us d the North le, therefore, limbs on the ng here two ngain, and le. I felt so addle again; ind then my bandon me. el, but very as I espied r marksman re, however, —lay down, ninutes after on was by by making r which he and I tried but it anslept well; by the fire, heir music red his rifle

> ntinued our e traveller. confluence

of the forks, and the face of the country no longer presented the refreshing green which had hitherto characterized it. The rich grass was now found only in dispersed spots, on low grounds, and on the bottom land of the streams. • A long drought, joined to extreme heat, had so parched up the upper prairies, that they were in many places bald, or covered only with a thin growth of yellow and poor grass. The nature of the soil renders it extremely susceptible to the vicissitudes of the climate. Between the forks, and from their junction to the Black hills, the formation consists of marl and a soft earthy limestone, with granitic sandstone. Such a formation cannot give rise to a sterile soil; and, on our return in September, when the country had been watered by frequent rains, the valley of the Platte looked like a garden; so rich was the verdure of the grasses, and so luxuriant the bloom of abundant flowers. The wild sage begins to make its appearance, and timber is so scarce that we generally made our fires of the bois de vache. With the exception of now and then an isolated tree or two, standing like a light-house on the river bank, there is none whatever to be seen.

"July 8.—Our road to-day was a solitary one. No game made its appearance—not even a buffalo or a stray antelope; and nothing occurred to break the monotony until about 5 o'clock, when the caravan made a sudden halt. There was a galloping in of scouts and horsemen from every side—a hurrying to and fro in noisy confusion; rifles were taken from their cover; bullet pouches examined: in short, there was the cry of 'Indians,' heard again. I had become so much accustomed to these alarms, that now they made but little impression on me; and before I had time to become excited, the new comers were ascertained to be whites. It was a large party of traders and trappers, conducted by Mr. Bridger, a man well known in the history of the country. As the sun was low, and there was a fine grass patch not far ahead, they turned back and encamped for the night with us. Mr. Bridger was invited to supper; and, after the table cloth was removed, we listened with eager interest to an account of their adventures. What they had met, we would be likely to encounter; the chances which had befallen them, would probably happen to us; and we looked upon their life as a picture of our own. He informed us that the condition of the country had become exceedingly dangerous. The Sioux, who had been badly disposed, had broken out into open histility, and in the preceding autumn his party had encountered them in a severe engagement, in which a number of lives had been lost on both sides. United with the Cheyenne and Gros Ventre Indians, they were scouring the upper country in war parties of great force, and were at this time in the neighborhood of the Red Buttes, a famous landmark, which was directly on our path. They had declared war upon every living thing which should be found westward of that point; though their main object was to attack a large camp of whites and Snake Indians, who had a rendezvous in the Sweet Water valley. Availing himself of his intimate knowledge of the country, he had reached Laramie by an unusual route through the Black hills, and avoided coming into contact with any of the scattered parties. This genileman offered his services to accompany us so far as the head of the Sweet Water; but the absence of our leader, which was deeply regretted by us all, rendered it impossible for us to enter upon such arrangement. In a camp consisting of men whose lives had been spent in this country, I expected to find every one prepared for occurrences of this nature; but, to

my great surprise, I found, on the contrary, that this news had thrown them all into the greatest consternation; and, on every side, I heard only one exclamation, 'Il n'y aura pas de vie pour nous.' All the night, scattered groups were assembled around the fires, smoking their pipes, and listening with the greatest eagerness to exaggerated details of Indian hostilities; and in the morning I found the camp dispirited, and agitated by a variety of conflicting opinions. A majority of the people were strongly disposed to return; but Clément Lambert, with some five or six others, professed their determination to follow Mr. Frémont to the uttermost limit of his journey. The others yielded to their remonstrances, and, somewhat ashamed of their cowardice, concluded to advance at least so far as Laramie fork, eastward of which they were aware no danger was to be apprehended. Notwithstanding the confusion and excitement, we were very early on the road, as the days were extremely hot, and we were anxious to profit by the freshness of the morning. The soft marly formation, over which we were now journeying, frequently offers to the traveller views of remarkable and picturesque beauty. To several of these localities, where the winds and the rain have worked the bluffs into curious shapes, the voyageurs have given names according to some fancied resemblance. One of these, called the Court-house, we passed about six miles from our encampment of last night, and toward noon came in sight of the celebrated Chimney rock. It looks, at this distance of about thirty miles, like what it is called—the long chimney of a steam factory establishment, or a shot tower in Baltimore. Nothing occurred to interrupt the quiet of the day, and we encamped on the river, after a march of twenty-four miles. Buffalo had become very scarce, and but one cow had been killed, of which the meat had been cut into thin slices, and hung around the carts to dry.

"July 10.—We continued along the same fine plainly beaten road, which the smooth surface of the country afforded us, for a distance of six hundred and thirty miles, from the frontiers of Missouri to the Laramie fork. In the course of the day we met some whites, who were following along in the train of Mr. Bridger; and, after a day's journey of twenty-four miles, encamped about sunset at the Chimney rock, of which the annexed drawing will render any description unnecessary. It consists of marl and earthy limestone, and the weather is rapidly diminishing its height, which is now not more than two hundred feet above the river. Travellers who visited it some years since placed its height at upwards of

five hundred feet.

"July 11.—The valley of the North fork is of a variable breadth, from one to four, and sometimes six miles. Fifteen miles from the Chimney rock we reached one of those places where the river strikes the bluffs, and forces the road to make a considerable circuit over the uplands. This presented an escarpment on the river of about nine hundred yards in length, and is familiarly known as Scott's bluffs. We had made a journey of thirty miles before we again struck the river, at a place where some scanty grass afforded an insufficient pasturage to our animals. About twenty miles from the Chimney rock we had found a very beautiful spring of excellent and cold water; but it was in such a deep ravine, and so small, that the animals could not profit by it, and we therefore halted only a few minutes, and found a resting place ten miles further on. The plain between Scott's bluffs and Chimney rock was almost

CHIMNEY ROCK

had thrown , I heard only ne night, scateir pipes, and of Indian hosd agitated by were strongly or six others, ttermost limit s, and, someleast so far as er was to be ent, we were and we were t marly forms to the travreral of these ne bluffs into to some fanpassed about noon came in ance of about am factory esd to interrupt arch of twencow had been hung around

beaten road, istance of six Laramie fork. lowing along twenty-four thich the anticonsists of minishing its ove the river. It upwards of

breadth, from the Chimney tes the bluffs, the uplands. undred yards had made a place where our animals. a very beaudeep ravine, we therefore niles further was almost



ROCK

entirely we were "July
Horse co
falling i
great qu
supplied we enca

Buffalo | which is constitut

day into ing horn strata in consistin resembli "July we were on the bar mountain the middle and in the

the mudd

I walk structure, rally emp surmount houses, w feet squar opening e midway smaller a is a squarearth. A square ba

This po visit, was Galpin ar men. As with the appearan ment is t generally with a sr trade con other, of naments : bacco, an into the cosold. W Company

them stre

entirely covered with drift wood, consisting principally of cedar, which, we were informed, had been supplied from the Black hills, in a flood five

G six years since.

"July 12.—Nine miles from our encampment of yesterday we crossed Horse creek, a shallow stream of clear water, about seventy yards wide, falling into the Platte on the right bank. It was lightly timbered, and great quantities of drift wood were piled up on the banks, appearing to be supplied by the creek from above. After a journey of twenty-six miles, we encamped on a rich bottom, which afforded fine grass to our animals. Buffalo have entirely disappeared, and we live now upon the dried meat, which is exceedingly poor food. The marl and earthy limestone, which constituted the formation for several days past, had changed during the day into a compact white or grayish white limestone, sometimes containing hornstone; and at the place of our encampment this evening, some strata in the river hills cropped out to the height of thirty or forty feet, consisting of a fine-grained granitic sandstone; one of the strata closely resembling gneiss.

"July 13.—To-day, about 4 o'clock, we reached Fort Laramie, where we've cordially received; we pitched our camp a little above the fort, on the bank of Laramie river, in which the pure and clear water of the mountain stream looked refreshingly cool, and made a pleasant contrast to

the muddy, yellow waters of the Platte."

I walked up to visit our friends at the fort, which is a quadrangular structure, built of clay, after the fashion of the Mexicans, who are generally employed in building them. The walls are about fifteen feet high, surmounted with a wooden palisade, and form a portion of ranges of houses, which entirely surround a yard of about one hundred and thirty feet square. Every apartment has its door and window—all, of course, opening on the inside. There are two entrances, opposite each other, and midway the wall, one of which is a large and public entrance; the other smaller and more private—a sort of postern gate. Over the great entrance is a square tower with loopholes, and, like the rest of the work, built of earth. At two of the angles, and diagonally opposite each other, are large square bastions, so arranged as to sweep the four faces of the walls.

This post belongs to the American Fur Company, and, at the time of our visit, was in charge of Mr. Boudeau. Two of the company's clerks, Messrs. Galpin and Kellogg, were with him, and he had in the fort about sixteen men. As usual, these had found wives among the Indian squaws; and, with the usual accompaniment of children, the place had quite a populous! appearance. It is hardly necessary to say, that the object of the establishment is trade with the neighboring tribes, who, in the course of the year, generally make two or three visits to the fort. In addition to this, traders, with a small outfit, are constantly kept amongst them. The articles of trade consist, on the one side, almost entirely of buffalo robes; and, on the other, of blankets, calicoes, guns, powder, and lead, with such cheap crnaments as glass beads, looking-glasses, rings, vermilion for painting, tobacco, and principally, and in spite of the prohibition, of spirits, brought into the country in the form of alcohol, and diluted with water before sold. While mentioning this fact, it is but justice to the American Fur Company to state, that, throughout the country, I have always found them strenuously opposed to the introduction of spirituous liquors. But,

in the present state of things, when the country is supplied with alcohol, when a keg of it will purchase from an Indian every thing he possesses his furs, his lodge, his horses, and even his wife and children-and when any vagabond who has money enough to purchase a mule can go into a village and trade against them successfully, without withdrawing entirely from the trade, it is impossible for them to discontinue its use. In their opposition to this practice, the company is sustained, not only by their obligation to the laws of the country and the welfare of the Indians, but clearly, also, on grounds of policy; for, with heavy and expensive outfits, they contend at manifestly great disadvantage against the numerous independent and unlicensed traders, who enter the country from various avenues, from the United States and from Mexico, having no other stock in trade than some kegs of liquor, which they sell at the modest price of thirty-six dollars per gallon. The difference between the regular trader and the coureur des bois, (as the French call the itinerant or peddling traders,) with respect to the sale of spirits, is here, as it always has been, fixed and permanent, and growing out of the nature of their trade. The regular trader looks ahead, and has an interest in the preservation of the Indians, and in the regular pursuit of their business, and the preservation of their arms, horses, and every thing necessary to their future and permaneut success in hunting: the coureur des bois has no permanent interest, and gets what he can, and for what he can, from every Indian he meets, even at the risk of disabling him from doing any thing more at hunting.

The fort had a very cool and clean appearance. The great entrance, in which I found the gentlemen assembled, and which was floored, and about fifteen feet long, made a pleasant, shaded seat, through which the breeze swept constantly; for this country is famous for high winds. In the course of conversation, I learned the following particulars, which will explain the condition of the country: For several years the Chevennes and Sioux had gradually become more and more hostile to the whites, and in the latter part of August, 1841, had had a rather severe engagement with a party of sixty men, under the command of Mr. Frapp, of St. Louis. The Indians lost eight or ten warriors, and the whites had their leader and four men killed. This fight took place on the waters of Snake river; and it was this party, on their return under Mr. Bridger, which had spread so much alarm among my people. In the course of the spring, two other small parties had been cut off by the Sioux—one on their return from the Crow nation, and the other among the Black hills. The emigrants to Oregon and Mr. Bridger's party met here, a few days before our arrival. Division and misunderstandings had grown up among them; they were already somewhat disheartened by the fatigue of their long and wearisome journey, and the feet of their cattle had become so much worn as to be scarcely able to travel. In this situation, they were not likely to find encouragement in the hostile attitude of the Indians, and the new and unexpected difficulties which sprang up before them. They were told that the country was entirely swept of grass, and that few or no buffalo were to be found on their line of route; and, with their weakened animals, it would be impossible for them to transport their heavy wagons over the mountain. Under these circumstances, they disposed of their wagons and cattle at the forts; selling them at the prices they had paid in the States, and taking in exchange coffee and sugar at one dollar a pound, and miserable worn-out horses, which died before they reached

FORT LARAMIE

vith alcohol, possesses--and when in go into a ing entirely se. In their ly by their Indians, but sive outfits, nerous indevarious avether stock in lest price of gular trader eddling traas been, fixtrade. The ation of the preservation and permanent interest, an he meets, t hunting. entrance, in d, and about h the breeze

nds. In the hich will exeyennes and whites, and gement with Louis. The leader and e river; and had spread g, two other urn from the migrants to our arrival. ; they were and weariich worn as ot likely to nd the new They were or no buffaakened aniavy wagons sed of their ey had paid

ne dollar a ley reached



Con Contractory

J

>

3

the mot and the breed. all who Laramic enough Fort Ha the mou immedia braves s lost som on his p should a cipal ob stealing days pre The e tate the event, the

tate the event, the ennes, a amount on a can whites, or on the the neight to the Grand the S Mr. Bot Sweet Wrick were valley of surprise, openly. up the withey met ance had and a pot the great the whol of them, but the in (one of h

whites w destruction that the of Thus i war parts and exage not surpr of the b

prevailed assured the mountains. Mr. Boudeau informed me that he had purchased thirty, and the lower fort eighty head of fine cattle, some of them of the Durham breed. Mr. Fitzpatrick, whose name and high reputation are familiar to all who interest themselves in the history of this country, had reached Laramie in company with Mr. Bridger; and the emigrants were fortunate enough to obtain his services to guide them as far as the British post of Fort Hall, about two hundred and fifty miles beyond the South Pass of the mountains. They had started for this post on the 4th of July, and, immediately after their departure, a war party of three hundred and fifty braves sat out upon their trail. As their principal chief or partisan had lost some relations in the recent fight, and had sworn to kill the first whites on his path, it was supposed that their intention was to attack the party, should a favorable opportunity offer; or, if they were foiled in their principal object by the vigilance of Mr. Fitzpatrick, content themselves with stealing horses and cutting off stragglers. These had been gone but a few

days previous to our arrival.

The effect of the engagement with Mr. Frapp had been greatly to irritate the hostile spirit of the savages; and immediately subsequent to that event, the Gros Ventre Indians had united with the Oglallahs and Cheyennes, and taken the field in great force—so far as I could ascertain, to the amount of eight hundred lodges. Their object was to make an attack on a camp of Snake and Crow Indians, and a body of about one hundred whites, who had made a rendezvous somewhere in the Green river valley, or on the Sweet Water. After spending some time in buffalo hunting in the neighborhood of the Medicine Bow mountain, they were to cross over to the Green river waters, and return to Laramie by way of the South Pass and the Sweet Water valley. According to the calculation of the Indians, Mr. Boudeau informed me they were somewhere near the head of the Sweet Water. I subsequently learned that the party led by Mr. Fitzpatrick were overtaken by their pursuers near Rock Independence, in the valley of the Sweet Water; but his skill and resolution saved them from surprise, and, small as his force was, they did not venture to attack him openly. Here they lost one of their party by an accident, and, continuing up the valley, they came suddenly upon the large village. From these they met with a doubtful reception. Long residence and familiar acquaintance had given to Mr. Fitzpatrick great personal influence among them, and a portion of them were disposed to let him pass quietly; but by far the greater number were inclined to hostile measures; and the chiefs spent the whole of one night, during which they kept the little party in the midst of them, in council, debating the question of attacking them the next day; but the influence of "the Broken Hand," as they called Mr. Fitzpatrick, (one of his hands having been shattered by the bursting of a gun,) at length prevailed, and obtained for them an unmolested passage; but they sternly assured him that this path was no longer open, and that any party of whites which should hereafter be found upon it would meet with certain destruction. From all that I have been able to learn, I have no doubt that the emigrants owe their lives to Mr. Fitzpatrick.

Thus it would appear that the country was swarming with scattered war parties; and when I heard, during the day, the various contradictory and exaggerated rumors which were incessantly repeated to them, I was not surprised that so much alarm prevailed among my men. Carson, one of the best and most experienced mountaineers, fully supported the

opinion given by Bridger of the dangerous state of the country, and openly expressed his conviction that we could not escape without some sharp encounters with the Indians. In addition to this, he made his will; and among the circumstances which were constantly occurring to increase their alarm, this was the most unfortunate; and I found that a number of my party had become so much intimidated, that they had requested to be discharged at this place. I dined to-day at Fort Platte, which has been mentioned as situated at the junction of Laramie river with the Nebraska. Here I heard a confirmation of the statements given above. The party of warriors, which had started a few days since on the trail of the emigrants, was expected back in fourteen days, to join the village with which their families and the old men had remained. The arrival of the latter was hourly expected; and some Indians have just come in who had left them on the Laramie fork, about twenty miles above. Mr. Bissonette, one of the traders belonging to Fort Platte, urged the propriety of taking with me an interpreter and two or three old men of the village; in which case, he thought there would be little or no hazard in encountering any of the war parties. The principal danger was in being attacked before they should know who we were.

They had a confused idea of the numbers and power of our people, and dreaded to bring upon themselves the military force of the United States. This gentleman, who spoke the language fluently, offered his services to accompany me so far as the Red Buttes. He was desirous to join the large party on its return, for purposes of trade, and it would suit his views, as well as my own, to go with us to the Buttes; beyond which point it would be impossible to prevail on a Sioux to venture, on account of their fear of the Crows. From Fort Laramie to the Red Buttes, by the ordinary road, is one hundred and thirty-five miles; and, though only on the threshold of danger, it seemed better to secure the services of an inter-

preter for the partial distance, than to have none at all.

So far as frequent interruption from the Indians would allow, we occupied ourselves in making some astronomical calculations, and bringing up the general map to this stage of our journey; but the tent was generally occupied by a succession of our ceremonious visiters. Some came for presents, and others for information of our object in coming to the country; now and then, one would dart up to the tent on horseback, jerk off his trappings, and stand silently at the door, holding his horse by the halter, signifying his desire to trade. Occasionally a savage would stalk in with an invitation to a feast of honor, a dog feast, and deliberately sit down and wait quietly until I was ready to accompany him. I went to one; the women and children were sitting outside the lodge, and we took our seats on buffalo robes spread around. The dog was in a large pot over the fire, in the middle of the lodge, and immediately on our arrival was dished up in large wooden bowls, one of which was handed to each. The flesh appeared very glutinous, with something of the flavor and appearance of mutton. Feeling something move behind me, I looked round, and found that I had taken my seat among a litter of fat young puppies. Had I been nice in such matters, the prejudices of civilization might have interfered with my tranquillity; but, fortunately, I am not of delicate nerves, and continued quietly to empty my platter.

The weather was cloudy at evening, with a moderate south wind, and the thermometer at 6 o'clock 85°. I was disappointed in my hope of ob-

The moscarcely

The m o'clock a rain cam about ar principal number o near the sizes, from erally ca place wh tinction, and child uses, exc in talking ence, as I which I h out of or an operat tions to large ther ascertain myself so remaining was too s been enga otherwise All things evening, They we: as interpr to insure much exa life and occurrence They had St. Louis gagemen certain d that there anxious t desire, an the time among th permission the ridicu engaged Missouri

taking or

In case o

taining an observation of an occultation, which took place about midnight.

The moon brought with her heavy banks of clouds, through which she

scarcely made her appearance during the night.

The morning of the 18th was cloudy and calm, the thermometer at 6 o'clock at 64°. About 9, with a moderate wind from the west, a storm of rain came on, accompanied by sharp thunder and lightning, which lasted about an hour. During the day the expected village arrived, consisting principally of old men, women, and children. They had a considerable number of horses, and large troops of dogs. Their lodges were pitched near the fort, and our camp was constantly crowded with Indians of all sizes, from morning until night; at which time some of the soldiers generally came to drive them all off to the village. My tent was the only place which they respected. Here only came the chiefs and men of distinction, and generally one of them remained to rive away the women and children. The numerous strange instruments, applied to still stranger uses, excited awe and admiration among them, and those which I used in talking with the sun and stars they looked upon with especial reverence, as mysterious things of "great medicine." Of the three barometers which I had brought with me thus far successfully. I found that two were out of order, and spent the greater part of the 19th in repairing theman operation of no small difficulty in the midst of the incessant interruptions to which I was subjected. We had the misfortune to break here a large thermometer, graduated to show fifths of a degree, which I used to ascertain the temperature of boiling water, and with which I had promised myself some interesting experiments in the mountains. We had but one remaining, on which the graduation extended sufficiently high; and this was too small for exact observations. During our stay here, the men had been engaged in making numerous repairs, arranging pack saddles, and otherwise preparing for the chances of a rough road and mountain travel. All things of this nature being ready, I gathered them around me in the evening, and told them that "I had determined to proceed the next day. They were all well armed. I had engaged the services of Mr. Bissonette as interpreter, and had taken, in the circumstances, every possible means to insure our safety. In the rumors we had heard, I believed there was much exaggeration, and then they were men accustomed to this kind of life and to the country; and that these were the dangers of every day occurrence, and to be expected in the ordinary course of their service. They had heard of the unsettled condition of the country before leaving St. Louis, and therefore could not make it a reason for breaking their engagements. Still, I was unwilling to take with me, on a service of some certain danger, men on whom I could not rely; and as I had understood that there were among them some who were disposed to cowardice, and anxious to return, they had but to come forward at once, and state their desire, and they would be discharged with the amount due to them for the time they had served." To their honor be it said, there was but one among them who had the face to come forward and avail himself of the permission. I asked him some few questions, in order to expose him to the ridicule of the men, and let him go. The day after our departure, he engaged himself to one of the forts, and set off with a party for the Upper Missouri. I did not think that the situation of the country justified me in taking our young companions, Messrs. Brant and Benton, along with us. In case of misfortune, it would have been thought, at the least, an act of

w, we occubringing up as generally ne came for the country; jerk off his y the halter, talk in with y sir down

country, and

vithout some

ade his will;

ng to increase

nat a number

requestea to

, which has

with the Ne-

given above. on the trail of

the village

The arrival

just come in

above. Mr.

the propriety

the village;

in encounter-

eing attacked

r people, and

nited States.

is services to us to join the

nit his views.

hich point it

ount of their

by the ordi-

only on the

of an inter-

talk in with y sit down ent to one; we took our ge pot over arrival was ed to each. vor and apoked round.

ng puppies. might have of delicate

wind, and hope of obgreat imprudence; and therefore, though reluctantly, I determined to leave them. Randolph had been the life of the camp, and the "petit garçon" was much regretted by the men, to whom his buoyant spirits had afforded great amusement. They all, however, agreed in the propriety of leaving him at the fort, because, as they said, he might cost the lives of some of the

men in a fight with the Indians.

July 21.—A portion of our baggage, with our field notes and observations, and several instrumants, were left at the fort. One of the gentlemen, Mr. Galpin, took charge of a barometer, which he engaged to observe during my absence; and I intrusted to Randolph, by way of occupation, the regular winding up of two of my chronometers, which were among the instruments left. Our observations showed that the chronometer which I retained for the continuation of our voyage had preserved its rate in a most satisfactory manner. As deduced from it, the longitude of Fort Laramie is 7h. 01' 21", and from lunar distance 7h. 01' 29"; giving for the adopted longitude 104° 47' 43". Comparing the barometrical observations made during our stay here, with those of Dr. G. Engelman at St. Louis, we find for the elevation of the fort above the Gulf of Mexico 4,470 feet. winter climate here is remarkably mild for the latitude; but rainy weather is frequent, and the place is celebrated for winds, of which the prevailing one is west. An east wind in summer, and a south wind in winter, are said to be always accompanied with rain.

We were ready to depart; the tents were struck, the mules geared up, and our horses saddled, and we walked up to the fort to take the stirrup cup with our friends in an excellent home-brewed preparation. While thus pleasantly engaged, seated in one of the little cool chambers, at the door of which a man had been stationed to prevent all intrusion from the Indians, a number of chiefs, several of them powerful fine-looking men, forced their way into the room in spite of all opposition. Handing me the

following letter, they took their seats in silence:

"FORT PLATTE, Juillet 1, 1842.

"Mr. Fremont: Les ches s'étant assemblés présentement me disent de vous avertir de ne point vous mettre en route, avant que le parti de jeunes gens, qui est en dehors, soient de retour. De plus, ils me disent qu'ils sont trè certains qu'ils feront feu à la première rencontre. Ils doivent être de retour dans sept à huit jours. Excusez si je vous fais cos observations, mais il me semble qu'il est mon devoir de vous avertir du danger. Même de plus, les chefs sont les porteurs de ce billet, qui vous defendent de partir avant le retour des guerriers.

"Je suis votre obeissant serviteur,

"JOSEPH BISSONETTE,
"Par L. B. CHARTRAIN.

"Les noms de quelques chefs.—Le Chapeau de Loutre, le Casseur de Flêches, la Nuit Noir, la Queue de Bœuf."

[Translation.]

"FORT PLATTE, July 1, 1842.

"Mr. Fremont: The chiefs, having assembled in council, have just told me to warn you not to set out before the party of young men which

is now overy surexpected servation chiefs with the bear

" Nam

After r

ing that up, and, " You ! been kill eager to a whites. that you a fire upon our great have our ing of all warriors r and we ex guns, and coming as ather that pothing to by the other The obs that they l

hrough the number to pread the would give aying that were too o moke their desides, there with the whites; but you los; but you ave our lien to you.

Ve are the

ome here

unwilling

rmined to leave 'petit garçon' its had afforded riety of leaving es of some of the

es and observaf the gentlemen,
ged to observe
of occupation,
were among the
ometer which I
ts rate in a most
Fort Laramie is
for the adopted
ervations made
. Louis, we find
.,470 feet. The
it rainy weather
the prevailing
I in winter, are

ules geared up,
ake the stirrup
aration. While
hambers, at the
rusion from the
he-looking men,
Handing me the

nent me disent que le parti de 1s, ils me disent rencontre. Ils je vous fais cos vous avertir du billet, qui vous

TTE, ARTRAIN.

, le Casseur de

uly 1, 1842. ncil, have just ng men which is now out shall have returned. Furthermore, they tell me that they are very sure they will fire upon you as soon as they meet you. They are expected back in seven or eight days. Excuse me for making these observations, but it seems my duty to warn you of danger. Moreover, the chiefs who prohibit your setting out before the return of the warriors are the bearers of this note.

"I am your obedient servant,

"JOSEPH BISSONETTE, "By L. B. CHARTRAIN.

"Names of some of the chiefs.—The Otter Hat, the Breaker of Arrows, the Black Night, the Bull's Tail."

After reading this, I mentioned its purport to my companions; and, seeing that all were fully possessed of its contents, one of the Indians rose up, and, having first shaken hands with me, spoke as follows:

"You have come among us at a bad time. Some of our people have been killed, and our young men, who are gone to the mountains, are eager to avenge the blood of their relations, which has been shed by the whites. Our young men are bad, and, if they meet you, they will believe that you are carrying goods and ammunition to their enemies, and will fire upon you. You have told us that this will make war. We know that our great father has many soldiers and big guns, and we are anxious to have our lives. We love the whites, and are desirous of peace. Thinking of all these things, we have determined to keep you here until our warriors return. We are glad to see you among us. Our father is rich, and we expected that you would have brought presents to us—horses, and guns, and blankets. But we are glad to see you. We look upon your coming as the light which goes before the sun; for you will tell our great father that you have seen us, and that we are naked and poor, and have nothing to eat; and he will send us all these things." He was followed by the others, to the same effect.

The observations of the savage appeared reasonable; but I was aware That they had in view only the present object of detaining me, and were unwilling I should go further into the country. In reply, I asked them, brough the interpretation of Mr. Boudeau, to select two or three of their number to accompany us until we should meet their people—they should pread their robes in my tent and eat at my table, and on our return I would give them presents in reward of their services. They declined, aying that there were no young men left in the village, and that they were too old to travel so many days on horseback, and preferred now to moke their pipes in the lodge, and let the warriors go on the war path. besides, they had no power over the young men, and were afraid to interere with them. In my turn I addressed them: "You say that you love he whites; why have you killed so many already this spring? You say hat you love the whites, and are full of many expressions of friendship to is; but you are not willing to undergo the fatigue of a few days' ride to ave our lives. We do not believe what you have said, and will not lisen to you. Whatever a chief among us tells his soldiers to do, is done. Ve are the soldiers of the great chief, your father. He has told us to ome here and see this country, and all the Indians, his children.

should we not go? Before we came, we heard that you had killed his people, and ceased to be his children; but we came among you peaceably. holding out our hands. Now we find that the stories we heard are not lies, and that you are no longer his friends and children. We have thrown away our bodies, and will not turn back. When you told us that your young men would kill us, you did not know that our hearts were strong. and you did not see the rifles which my young men carry in their hands. We are few, and you are many, and may kill us all; but there will be much crying in your villages, for many of your young men will stay behind, and forget to return with your warriors from the mountains. Do you think that our great chief will let his soldiers die, and forget to cover their graves? Before the snows melt again, his warriors will sweep away your villages as the fire does the prairie in the autumn. See! I have pulled down my white houses, and my people are ready: when the sunk ten paces higher, we shall be on the march. If you have any thing to tell us, you will say it soon." I broke up the conference, as I could do nothing with these people; and, being resolved to proceed, nothing was to be gained by delay. Accompanied by our hospitable friends, we returned to the camp. We had mounted our horses, and our parting salutations had been exchanged, when one of the chiefs (the Bull's Tail) arrived to tell me that they had determined to send a young man with us; and if I would point out the place of our evening camp, he should join us there. "The young man is poor," said he; "he has no horse, and expects young give him one." I described to him the place where I intended to encamp, and, shaking hands, in a few minutes we were among the hills, and this last habitation of whites shut out from our view.

The road led over an interesting plateau between the North fork of the Platte on the right, and Laramie river on the left. At the distance of ten miles from the fort, we entered the sandy bed of a creek, a kind of defile, shaded by precipitous rocks, down which we wound our way for several hundred yards, to a place where, on the left bank, a very large spring gushes with considerable noise and force out of the limestone rock. It is called "the Warm Spring," and furnishes to the hitherto dry bed of the creek a considerable rivulet. On the opposite side, a little below the spring, is a lofty limestone escarpment, partially shaded by a grove of large trees, whose green foliage, in contrast with the whiteness of the rock renders this a picturesque locality. The rock is fossiliferous, and, so fars I was able to determine the character of the fossils, belongs to the carboniferous limestone of the Missouri river, and is probably the western limited that formation. Beyond this point I met with no fossils of any descrip-

tion.

I was desirous to visit the Platte near the point where it leaves the Black hills, and therefore followed this stream, for two or three miles, the mouth; where I encamped on a spot which afforded good grass and prêle (equisetum) for our animals. Our tents having been found too that to protect ourselves and the instruments from the rains, which in the elevated country are attended with cold and unpleasant weather, I have procured from the Indians at Laramie a tolerably large lodge, about eighteen feet in diameter, and twenty feet in height. Such a lodge, what properly pitched, is, from its conical form, almost perfectly secure agains the violent winds which are frequent in this region, and, with a fire in the centre, is a dry and warm shelter in bad weather. By raising the lower

part, so ant sum free from While was Mr. Bis laughed frequent sufficien had a finchanging plains.

open; attrough pice of h

tween us July 2 this place there wa continue river had beautiful that of it rent, occa either sic two and which we detritus, f here, and currants, shine of a mantic be and the v approachi the expect tion, did n geological with great compact c Below wa the river in some open river, which open grove in at this

If it is in territory, a and a comb mie the mo of a militar Upper Miss not in any

abundant.

1 had killed his g you peaceably, e heard are not We have thrown ld us that your rts were strong, in their hands. ut there will be en will stay bemountains. Do d forget to cover will sweep a way n. See! I have when the sun is e any thing to tell I could do noth othing was to be ls, we returned to g salutations had il) arrived to tell with us; and if I uld join us there. and expects you to tended to encamp, the hills, and this

North fork of the he distance of tent, a kind of defile, way for several very large spring estone rock. It is to dry bed of the a little below the ed by a grove of iteness of the rock rous, and, so farmings to the carbonishe western limit of sils of any description.

here it leaves the or three miles, to a good grass and the found too the ins, which in the int weather, I had lodge, about eight a lodge, who tally secure agains, with a fire interaising the lower

part, so as to permit the breeze to pass freely, it is converted into a pleasant summer residence, with the extraordinary advantage of being entirely free from mosquitoes, one of which I have never seen in an Indian lodge. While we were engaged very unskilfully in erecting this, the interpreter, Mr. Bissonette, arrived, accompanied by the Indian and his wife. She laughed at our awkwardness, and offered her assistance, of which we were frequently afterward obliged to avail ourselves, before the men acquired sufficient expertness to pitch it without difficulty. From this place had a fine view of the gorge where the Platte issues from the Black have changing its character abruptly from a mountain stream into a river of plains. Immediately around us the valley of the stream was tolerally open; and at the distance of a few miles, where the river had cut its way through the hills, was the narrow cleft, on one side of which a lofty precipice of bright red rock rose vertically above the low hills which lay between us

July 22.—In the morning, while breakfast was being prepared, I visited this place with my favorite man, Basil Lajeunesse. Entering so far as there was footing for the mules, we dismounted, and, tying our animals, continued our way on foot. Like the whole country, the scenery of the river had undergone an entire change, and was in this place the most beautiful I have ever seen. The breadth of the stream, generally near that of its valley, was from two to three hundred feet, with a swift current, occasionally broken by rapids, and the water perfectly clear. On either side rese the red precipices, vertical, and sometimes overhanging, two and four hundred feet in height, crowned with green summits, on which were scattered a few pines. At the foot of the rocks was the usual detritus, formed of masses fallen from above. Among the pines that grew here, and on the occasional banks, were the cherry, (cerasus virginiana,) currants, and grains de bouf (shepherdia argentea.) Viewed in the sunshine of a pleasant morning, the scenery was of a most striking and romantic beauty, which arose from the picturesque disposition of the objects, and the vivid contrast of colors. I thought with much pleasure of our approaching descent in the canoe through such interesting places; and, in the expectation of being able at that time to give to them a full examination, did not now dwell so much as might have been desirable upon the geological formations along the line of the river, where they are developed with great clearness. The upper portion of the red strata consists of very compact clay, in which are occasionally seen imbedded large pebbles. Below was a stratum of compact red sandstone, changing a little above the river into a very hard siliceous limestone. There is a small but handsome open prairie immediately below this place, on the left bank of the river, which would be a good locality for a military post. There are some open groves of cottonwood on the Platte. The small stream which comes in at this place is well timbered with pine, and good building rock is abundant.

If it is in contemplation to keep open the communications with Oregon territory, a show of military force in this country is absolutely necessary; and a combination of advantages renders the neighborhood of Fort Laramie the most suitable place, on the line of the Platte, for the establishment of a military post. It is connected with the mouth of the Platte and the Upper Missouri by excellent roads, which are in frequent use, and would not in any way interfere with the range of the buffalo, on which the

neighboring Indians mainly depend for support. It would render any posts on the Lower Platte unnecessary; the ordinary communication be. tween it and the Missouri being sufficient to control the intermediate In. dians. It would operate effectually to prevent any such coalitions as are now formed among the Gros Ventres, Sioux, Cheyennes, and other Indians, and would keer the Oregon road through the valley of the Sweet Water and the South Pass of the mountains constantly open. A glance at the map which accompanies this report will show that it lies at the foot of a broken and mountainous region, along which, by the establishment of small posts in the neighborhood of St. Vrain's fort, on the South fork of the Platte, and Bent's fort, on the Arkansas, a line of communication would be formed, hy good wagon roads, with our southern military posts, which would entirely command the mountain passes, hold some of the most troublesome tribes in check, and protect and facilitate our intercourse with the neighboring Spanish settlements. The valleys of the rivers on which they would be situated are fertile; the country, which supports immense herds of buffalo, is admirably adapted to grazing; and herds of cattle might be maintained by the posts, or obtained from the Spanish country, which already supplies a portion of their provisions to the trading posts mentioned above.

Just as we were leaving the camp this morning, our Indian came up, and stated his intention of not proceeding any further until he had seen the house which I intended to give him. I felt strongly tempted to drive him out of the camp; but his presence appeared to give confidence to my men, and the interpreter thought it absolutely necessary. I was therefore obliged to do what he requested, and pointed out the animal, with which he seemed satisfied, and we continued our journey. I had imagined that Mr. Bissonette's long residence had made him acquainted with the country, and, according to his advice, proceeded directly forward, without attempting to regain the usual road. He afterward informed me that he had rarely ever lost sight of the fort; but the effect of the mistake was to involve us for a day or two among the hills, where, although we

lost no time, we encountered an exceedingly rough road.

To the south, along our line of march to-day, the main chain of the Black or Laramie hills rises precipitously. Time did not permit me to visit them; but, from comparative information, the ridge is composed of the coarse sandstone or conglomerate hereafter described. It appears to enter the region of clouds, which are arrested in their course, and lie in masses along the summits. An inverted cone of black cloud (cumulus) rested during all the forenoon on the lofty peak of Laramie mountain, which I estimated to be about two thousand feet above the fort, or six thousand five hundred above the sea. We halted to noon on the Fourch. Amère, so called from being timbered principally with the liard amère, (a species of poplar,) with which the valley of the little stream is tolerably well wooded, and which, with large expansive summits, grows to the height of sixty or seventy feet.

The bed of the creek is sand and gravel, the water dispersed over the broad bed in several shallow streams. We found here, on the right bank, in the shade of the trees, a fine spring of very cold water. It will be remarked that I do not mention, in this portion of the journey, the temperature of the air, sand, springs, &c.—an omission which will be explained in

the cour at this p With

With the who ward of ler are the with the ever the give and sandy, a artemisi and dry

One of traordina the hills, wherever rough and to the we nated and which be to the ressibly the have som

Our dri one of the relief, alth at night, a campment good grass our tired amère, an ed, is the mouth of a

July 23 throughout themselves carrying the mentioned greater nuthalting pla looked parand even it necessar an elevate unprotecte of the counefflorescenthe case.

I was in never met and now it of grass, sa ould render any nmunication beintermediate Incoalitions as are nd other Indians, he Sweet Water A glance at the es at the foot of establishment of

ary posts, which me of the most intercourse with erivers on which

he South fork of nunication would

upports immense ds of cattle might h country, which posts mentioned

Indian came up, intil he had seen tempted to drive confidence to my y. I was therethe animal, with the y. I had imahim acquainted directly forward, ard informed me ct of the mistake ere, although we

ain chain of the ot permit me to is composed of i. It appears to burse, and lie in cloud (cumulus) amie mountain, e the fort, or six on the Fourch he liard amère, eam is tolerably s, grows to the

persed over the the right bank, ... It will be reey, the temperabe explained in

the course of the narrative. In my search for plants, I was well rewarded

With the change in the geological formation on leaving Fort Laramie, the whole face of the country has entirely altered its appearance. Eastward of that meridian, the principal objects which strike the eye of a traveller are the absence of timber, and the immense expanse of prairie, covered with the verdure of rich grasses, and highly adapted for pasturage. Wherever they are not disturbed by the vicinity of man, large herds of buffalo give animation to this country. Westward of Laramie river, the region is sandy, and apparently sterile; and the place of the grass is usurped by the artemisia and other odoriferous plants, to whose growth the sandy soil and dry air of this elevated region seem highly favorable.

One of the prominent characteristics in the face of the country is the extraordinary abundance of the artemisias. They grow every where—on the hills, and over the river bottoms, in tough, twisted, wiry clumps; and, wherever the beaten track was left, they rendered the progress of the carts rough and slow. As the country increased in elevation on our advance to the west, they increased in size; and the whole air is strongly impregnated and saturated with the odor of camphor and spirits of turpentine which belongs to this plant. This climate has been found very favorable to the restoration of health, particularly in cases of consumption; and possibly the respiration of air so highly impregnated by aromatic plants may have some influence.

Our dried meat had given out, and we began to be in want of food; but one of the hunters killed an antelope this evening, which afforded some relief, although it did not go far among so many hungry men. At 8 o'clock at night, after a march of twenty-seven miles, we reached our proposed encampment on the Fer-à-Cheval, or Horse-shoe creek. Here we found good grass, with a great quantity of prêle, which furnished good food for our tired animals. This creek is well timbered, principally with liard amère, and, with the exception of Deer creek, which we had not yet reached, is the largest affluent of the right bank between Laramie and the mouth of the Sweet Water.

July 23.—The present year had been one of unparalleled drought, and throughout the country the water had been almost dried up. By availing themselves of the annual rise, the traders had invariably succeeded in carrying their furs to the Missouri; but this season, as has already been mentioned, on both forks of the Platte they had entirely failed. The greater number of the springs, and many of the streams, which made halting places for the voyageurs, had been dried up. Every where the soil looked parched and burnt; the scanty yellow grass crisped under the foot, and even the hardiest plants were destroyed by want of moisture. I think it necessary to mention this fact, because to the rapid evaporation in such an elevated region, nearly five thousand feet above the sea, almost wholly unprotected by timber, should be attributed much of the sterile appearance of the country, in the destruction of vegetation, and the numerous saline efflorescences which covered the ground. Such I afterward found to be the case,

I was informed that the roving villages of Indians and travellers had never met with difficulty in finding an abundance of grass for their horses; and now it was after great search that we were able to find a scanty patch of grass, sufficient to keep them from sinking; and in the course of a day

or two they began to suffer very much. We found none to-day at noon, and, in the course of our search on the Platte, came to a grove of cotton-wood, where some Indian village had recently encamped. Boughs of the cottonwood yet green covered the ground, which the Indians had cut down to feed their horses upon. It is only in the winter that recourse is had to this means of sustaining them; and their resort to it at this time was a striking evidence of the state of the country. We followed their example, and turned our horses into a grove of young poplars. This began to present itself as a very serious evil, for on our animals depended altogether

the further prosecution of our journey.

Shortly after we had left this place, the scouts came galloping in with the alarm of Indians. We turned in immediately toward the river, which here had a steep high bank, where we formed with the carts a very close barricade, resting on the river, within which the animals were strongly hobbled and picketed. The guns were discharged and reloaded, and men thrown forward, under cover of the bank, in the direction by which the Indians were expected. Our interpreter, who, with the Indian, had gone to meet them, came in, in about ten minutes, accompanied by two Sioux. They looked sulky, and we could obtain from them only some confused information. We learned that they belonged to the party which had been on the trail of the emigrants, whom they had overtaken at Rock Independence, on the Sweet Water. Here the party had disagreed, and came nigh fighting among themselves. One portion were desirous of attacking the whites, but the others were opposed to it; and finally they had broken up into small bands, and dispersed over the country. The greater portion of them had gone over into the territory of the Crows, and intended to return by way of the Wind river valley, in the hope of being able to fall upon some small parties of Crow Indians. The remainder were returning down the Platte, in scattered parties of ten and twenty; and those whom we had encountered belonged to those who had advocated an attack on the emi-Several of the men suggested shooting them on the spot; but I promptly discountenanced any such proceeding. They further informed me that buffalo were very scarce, and little or no grass to be found. There had been no rain, and imnumerable quantities of grasshoppers had destroyed the grass. This insect had been so numerous since leaving Fort Laramie, that the ground scomed alive with them; and in walking, a little moving cloud preceded our footsteps. This was bad news. No grass, no buffalo-food for neither horse nor man. I gave them some plugs of tobacco, and they went off, apparently well satisfied to be clear of us; for my men did not look upon them very lovingly, and they glanced suspiciously at our warlike preparations, and the little ring of rifles which surrounded them. They were evidently in a bad humor, and shot one of their horses when they had left us a short distance.

We continued our march, and, after a journey of about twenty-one miles encamped on the Platte. During the day, I had occasionally remarked among the hills the psoralea esculenta, the bread root of the Indians. The Sioux use this root very extensively, and I have frequently met with it among them, cut into thin slices and dried. In the course of the evening we were visited by six Indians, who told us that a larger party was encamped a few miles above. Astronomical observations placed us in longi-

tude 104° 59' 59", and latitude 42° 39' 25".

We made the next day twenty-two miles, and encamped on the right

bank o grass. sudden ferrugi scattere ance the ed, with the lating the lating the state of the s

July noon in upon w kindled lay in a afternod kept bu guard a and the camp. one of the tude, an used the on the o I was re This I d and by a

July stock of this I rest to procur were in miles fro Dried M Boisée. I remark

adopted

Five 1 in the shalong the They we tia of N make a limit

By a a lit was mand why we reach abundant tions. To with cot Platte, by tronomic 106° 08'

July !

to-day at noon; grove of cotton. Boughs of the Indians had cut that recourse is t at this time was ed their example, his began to pre. ended altogether

alloping in with the river, which arts a very close ls were strongly eloaded, and men ion by which the ndian, had gone d by two Sioux. y some confused which had been Rock Independd, and came nigh of attacking the y had broken up greater portion of ntended to return able to fall upon e returning down se whom we had ack on the emithe spot; but l further informed be found. There pers had destroyving Fort Larawalking, a little s. No grass, 110 me plugs of toclear of us; for glanced suspirifles which surnd shot one of

venty-one miles, onally remarked ne Indians. The ly met with it se of the evener party was enced us in longi-

d on the right

bank of the Platte, where a handsome meadow afforded tolerably good grass. There were the remains of an old fort here, thrown up in some sudden emergency, and on the opposite side was a picturesque bluff of ferruginous sandstone. There was a handsome grove a little above, and scattered groups of trees bordered the river. Buffalo made their appearance this afternoon, and the hunters came in, shortly after we had encamp-The night was fine, and observations gave for ed, with three fine cows.

the latitude of the camp, 42° 47' 40".

July 25.—We made but thirteen miles this day, and encamped about noon in a pleasant grove on the right bank. Low scaffolds were erected, upon which the meat was laid, cut up into thin strips, and small fires kindled below. Our object was to profit by the vicinity of the buffalo, to lay in a stock of provisions for ten or fifteen days. In the course of the afternoon the hunters brought in five or six cows, and all hands were kept busily employed in preparing the meat, to the drying of which the guard attended during the night. Our people had recovered their gayety, and the busy figures around the blazing fires gave a picturesque air to the camp. A very serious accident occurred this morning, in the breaking of one of the barometers. These had been the object of my constant solicitude, and, as I had intended them principally for mountain service, I had used them as seldom as possible; taking them always down at night, and on the occurrence of storms, in order to lessen the chances of being broken. I was reduced to one, a standard barometer of Troughton's construction. This I determined to preserve, if possible. The latitude is 42° 51' 35", and by a mean of the results from chronometer and lunar distances, the adopted longitude of this camp is 105° 50' 45".

July 26.—Early this morning we were again in motion. We had a stock of provisions for fifteen days carefully stored away in the carts, and this I resolved should only be encroached upon when our rifles should fail to procure us present support. I determined to reach the mountains, if it were in any way possible. In the mean time, buffalo were plenty. In six miles from our encampment, (which, by way of distinction, we shall call Dried Meat camp,) we crossed a handsome stream, called La Fourche Boisée. It is well timbered, and, among the flowers in bloom on its banks,

I remarked several asters.

Five miles further, we made our noon halt, on the banks of the Platte, in the shade of some cottonwoods. There were here, as generally now along the river, thickets of hippophax, the grains de bauf of the country. They were of two kinds—one bearing a red berry, (the shepherdia argentia of Nuttall;) the other a vellow berry, of which the Tartars are said to make a kind of rob.

By a meridian observation, the latitude of the place was 42° 50' 08". It was my daily practice to take observations of the sun's meridian altitude; and why they are not given, will appear in the sequel. Eight miles further we reached the mouth of Deer creek, where we encamped. Here was an abundance of rich grass, and our animals were compensated for past privations. This stream was at this time twenty feet broad, and well timbered with cottonwood of an uncommon size. It is the largest tributary of the Platte, between the mouth of the Sweet Water and the Laramie Our astronomical observations gave for the mouth of the stream a longitude of 106° 08' 24", and latitude 42° 52' 24".

July 27.—Nothing worthy of mention occurred on this day; we trav-

elled later than usual, having spent some time in searching for grass, crossing and recrossing the river before we could find a sufficient quantity for our animals. Toward dusk, we encamped among some artemisia bushes, two and three feet in height, where some scattered patches of short tough grass afforded a scanty supply. In crossing, we had occasion to observe that the river was frequently too deep to be forded, though we always succeeded in finding a place where the water did not enter the carts. The stream continued very clear, with two or three hundred feet breadth of water, and the sandy bed and banks were frequently covered with large round pebbles. We had travelled this day twenty seven miles. The main chain of the Black hills was here only about seven miles to the south, on the right bank of the river, rising abruptly to the height of eight and twelve hundred feet. Patches of green grass in the ravines on the steep sides marked the presence of springs, and the summits were clad with pines.

July 28.—In two miles from our encampment, we reached the place where the regular road crosses the Platte. There was two hundred feet breadth of water at this time in the bed, which has a variable width of eight to fifteen hundred feet. The channels were generally three feet deep, and there were large angular rocks on the bottom, which made the ford in some places a little difficul. Even at its low stages, this river cannot be crossed at random, and this is as always been used as the best ford. The low stage of the waters the present year had made it fordable in almost any

part of its course, where access could be had to its bed.

For the satisfaction of travellers, I wil! endeavor to give some description of the nature of the road from Laramie to this point. The nature of the soil may be inferred from its geological formation. The limestone at the eastern limit of this section is succeeded by limestone without fossils, a great variety of sandstone, consisting principally of red sandstone and fine conglomerates. The red sandstone is argillaceous, with compact white gypsum or alabaster, very beautiful. The other sandstones are gray, yellow, and ferruginous, sometimes very coarse. The apparent sterility of the country must therefore be sought for in other causes than the nature of the soil. The face of the country cannot with propriety be called hilly. It is a succession of long ridges, made by the numerous streams which come down from the neighboring mountain range. The ridges have an undulating surface, with some such appearance as the ocean presents in an ordinary breeze,

The road which is now generally followed through this region is therefore a very good one, without any difficult ascents to overcome. The principal obstructions are near the river, where the transient waters of heavy rains have made deep ravines with steep banks, which renders frequent circuits necessary. It will be remembered that wagons pass this road only once or twice a year, which is by no means sufficient to break down the stubborn roots of the innumerable artemisia bushes. A partial absence of these is often the only indication of the track; and the roughness produced by their roots in many places gives the road the character of one newly spened in a wooded country. This is usually considered the worst part of the road east of the mountains; and, as it passes through an open prairie region, may be much improved, so as to avoid the greater part

of the inequalities it now presents.

From the mouth of the Kansas to the Green river valley, west of the

Rocky commu

Wed discove who th of Indi interest they in part of had cro Water, to regai route in picture pers, ha there wi they fur their ros move m or whiel

When immedia abandon ue je po can give turn, as me. In informati terminati sent; bu hend tha I would

Amony had still stock was when out the under thereupo parted. of an old on foot, solved to futely ne river, and council hable spot

The ca off, and, and conc iron wor In the si large hol Rocky mountains, there is no such thing as a mountain road on the line of communication.

We continued our way, and four miles beyond the ford Indians were

discovered again; and I halted while a party were sent forward to ascertain who they were. In a short time they returned, accompanied by a number of Indians of the Oglallah band of Sioux. From them we received some interesting information. They had formed part of the great village, which they informed us had broken up, and was on its way home. The greater part of 'he village, including the Arapahoes, Cheyennes, and Oglallahs, had crossed the Platte eight or ten miles below the mouth of the Sweet Water, and were now behind the mountains to the south of us, intending to regain the Platte by way of Deer creek. They had taken this unusual route in search of grass and game. They gave us a very discouraging picture of the country. The great drought, and the plague of grasshoppers, had swept it so that scarce a blade of grass was to be seen, and there was not a buffalo to be found in the whole region. Their people, they further said, had been nearly starved to death, and we would find their road marked by lodges which they had thrown away in order to move more rapidly, and by the carcasses of the horses which they had eaten, or which had perished by starvation. Such was the prospect before us.

When he had finished the interpretation of these things, Mr. Bissonette immediately rode up to me, and urgently advised that I should entirely abandon the further prosecution of my exploration. "Le meilleure avis ue je pourrais vous donner c'est de virer de suite." "The best advice I can give you, is to turn back at once." It was his own intention to return, as we had now reached the point to which he had engaged to attend me. In reply, I called up my men, and communicated to them fully the information I had just received. I then expressed to them my fixed determination to proceed to the end of the enterprise on which I had been sent; but as the situation of the country gave me some reason to apprehend that it mig ' be attended with an unfortunate result to some of us, I would leave it optional with them to continue with me or to return.

Among them were some five or six who I knew would remain. We had still ten days' provisions; and, should no game be found, when this stock was expended, we had our horses and mules, which we could eat when other means of subsistence failed. But not a man flinched from the undertaking. "We'll eat the mules," said Basil Lajennesse; and thereupon we shook hands with our interpreter and his Indians, and parted. With them I sent back one of my men, Dumés, whom the effects of an old wound in the leg rendered incapable of continuing the journey on foot, and his horse seemed on the point of giving out. Having resolved to disencumber ourselves immediately of every thing not absolutely necessary to our future operations, I turned directly in toward the river, and encamped on the left bank, a little above the place where our council had been held, and where a thick grove of willows offered a suitable spot for the object I had in view.

The carts having been discharged, the covers and wheels were taken, off, and, with the frames, carried into some low places among the willows, and concealed in the dense foliage in such a manner that the glitter of the iron work might not attract the observation of some straggling Indian. In the sand, which had been blown up into waves among the willows, a large hole was then dug, ten feet square, and six deep. In the mean time,

ng for grass, ient quantity me artemisia of patches of had occasion d, though we not enter the hundred feet ently covered y seven miles, even miles to the height of he ravines on hits were clad

hed the place hundred feet hundred feet here feet deep, de the ford in ver cannot be set ford. The in almost any

The nature of a limestone at vithout fossils, andstone and compact white are gray, yellot sterility of the nature of called hilly. It is which come ave an undusents in an or-

gion is thereprome. The ent waters of h renders freons pass this cient to break es. A partial of the roughthe character onsidered the es through an e greater part

west of the

all our effects had been spread out upon the ground, and whatever was designed to be carried along with us separated and laid aside, and the remaining part carried to the hole and carefully covered up. As much as possible, all traces of our proceedings were obliterated, and it wanted but a rain to render our cache safe beyond discovery. All the men were now

set at work to arrange the pack saddles and make up the packs.

The day was very warm and calm, and the sky entirely clear, except where, as usual along the summits of the mountainous ridge opposite, the clouds had congregated in masses. Our lodge had been planted, and, on account of the heat, the ground pins had been taken out, and the lower part slightly raised. Near to it was standing the barometer, which swung in a tripod frame; and within the lodge, where a small fire had been built, Mr. Preuss was occupied in observing the temperature of boiling water. At this instant, and without any warning until it was within fifty yards, a violent gust of wind dashed down the lodge, burying under it Mr. Preuss and about a dozen men, who had attempted to keep it from being carried away. I succeeded in saving the barometer, which the lodge was carrying off with itself, but the thermometer was broken. We had no others of a high graduation, none of those which remained going higher than 135° Fahrenheit. Our astronomical observations gave to this place, which we named Cuche camp, a longitude of 106° 38' 26", latitude 42° 50' 53".

July 29.—All our arrangements having been completed, we left the encampment at 7 o'clock this morning. In this vicinity the ordinary road leaves the Platte, and crosses over to the Sweet Water river, which it strikes near Rock Independence. Instead of following this road, I had determined to keep the immediate valley of the Platte so far as the mouth of the Sweet Water, in the expectation of finding better grass. To this I was further prompted by the nature of my instructions. To Mr. Carson was assigned the office of guide, as we had now reached a part of the country with which, or a great part of which, long residence had made him familiar. In a few miles we reached the Red Buttes, a famous landmark in this country, whose geological composition is red sandstone, lime-


stone, and calcareous sandstone and pudding stone.

The river here cuts its way through a ridge; on the eastern side of it are the lofty escarpments of red argillaceous sandstone, which are called the Red Buttes. In this passage the stream is not much compressed or pent up, there being a bank of considerable though variable breadth on either side. Immediately on entering, we discovered a band of buffalo. The hunters failed to kill any of them; the leading hunter being thrown into a ravine, which occasioned some delay, and in the mean time the herd clambered up the steep face of the ridge. It is sometimes wonderful to see these apparently clumsy animals make their way up and down the most rugged and broken precipices. We halted to noon before we had cleared this passage, at a spot twelve miles distant from Cache camp, where we found an abundance of grass. So far, the account of the Indians was found to be false. On the banks were willow and cherry trees. The cherries were not yet ripe, but in the thickets were numerous fresh tracks of the grizzly bear, which are very fond of this fruit. The soil here is red, the composition being derived from the red sandstone. About seven miles brought us through the ridge, in which the course of the river is north and south. Here the valley opens out broadly, and high walls of the red formation present then selves among the hills to the east. We crossed

whatever was de, and the re-As much as it wanted but nen were now cks.

cks. y clear, except e opposite, the anted, and, on and the lower which swung nad been built, boiling water. nin fifty yards, it Mr. Preuss being carried ge was carry-had no others g higher than s place, which de 42° 50′ 53″. we left the enordinary road river, which it is road, I had r as the mouth ass. To this I I'o Mr. Carson a part of the nce had made ı famous land-ındstone, lime-

tern side of it ich are called compressed or le breadth on nd of buffalo. being thrown nean time the nes wonderful and down the pefore we had camp, where Indians was trees. The s fresh tracks he soil here is About seven river is north lls of the red We crossed



here a p ed with ike cha sometim we mad Our anin bed is in conglom L.remark mixed c

position July 3 a place v poles of who had character thought i taining g river to a with a l interestin rugged h of spurs prairillo low, and tween tw with thin posed en strata inc large as a cline to t conglome of country I found it 109° 00'. is compos which se

away.
These
am incline
the great
prairie co

Crossin lies to the which we pearance of a whit four hund this place and is at

here a pretty little creek, an affluent of the right bank. It is well timbered with cottonwood in this vicinity, and the absinthe has lost its shrublike character, and becomes small trees six and eight feet in height, and sometimes eight inches in diameter. Two or three miles above this creek we made our encampment, having travelled to-day twenty-five miles. Our animals fared well here, as there is an abundance of grass. The river bed is made up of pebbles, and in the bank, at the level of the water, is a conglomerate of coarse pebbles about the size of ostrich eggs, and which I remarked in the banks of the Laramie fork. It is overlaid by a soil of mixed clay and sand, six feet thick. By astronomical observations, our

position is in longitude 106° 54' 32", and latitude 42° 38'.

July 30.—After travelling about twelve miles this morning, we reached a place where the Indian village had crossed the river. Here were the poles of discarded lodges and skeletons of horses lying about. Mr. Carson, who had never been higher up than this point on the river, which has the character of being exceedingly rugged, and walled in by precipices above, thought it advisable to camp near this place, where we were certain of obtaining grass, and to-morrow make our crossing among the rugged hills to the Sweet Water river. Accordingly we turned back and descended the river to an island near by, which was about twenty acres in size, covered with a luxuriant growth of grass. The formation here I found highly interesting. Immediately at this island the river is again shut up in the rugged hills, which come down to it from the main ridge in a succession of spurs three or four hundred feet high, and alternated with green level prairillons or meadows, bordered on the river banks with thickets of willow, and having many plants to interest the traveller. The island lies between two of these ridges, three or four hundred yards apart, of which that on the right bank is composed entirely of red argillaceous sandstone, with thin layers of fibrous gypsum. On the left bank, the ridge is composed entirely of siliceous pudding stone, the pebbles in the numerous strata increasing in size from the top to the bottom, where they are as large as a man's head. So far as I was able to determine, these strata incline to the northeast, with a dip of about 15°. This pudding stone, or conglomerate formation, I was enabled to trace through an extended range of country, from a few miles east of the meridian of Fort Laramie to where I found it superposed on the granite of the Rocky mountains, in longitude 109° 00'. From its appearance, the main chain of the Laramie mountain is composed of this rock; and in a number of places I found isolated hills,. which served to mark a former level, which had been probably swept away.

These conglomerates are very friable, and easily decomposed; and I am inclined to think this formation is the source from which was derived the great deposite of sand and gravel which forms the surface rock of the

prairie country west of the Mississippi.

Crossing the ridge of red sandstone, and traversing the little prairie which lies to the southward of it, we made in the afternoon an excursion to a place which we have called the Hot Spring Gate. This place has much the appearance of a gate, by which the Platte passes through a ridge composed of a white and calcareous sandstone. The length of the passage is about four hundred yards, with a smooth green prairie on either side. Through this place, the stream flows with a quiet current, unbroken by any rapid, and is about seventy yards wide between the walls, which rise perpen-

dicularly from the water. To that on the right bank, which is the lower, the barometer gave a height of three hundred and sixty feet. Annexed is a view of this place, which will be more particularly described here.

after, as we passed through it on our return.

We saw here numerous herds of mountain sheep, and frequently heard the volley of rattling stones which accompanied their rapid descent down the steep hills. This was the first place at which we had killed any of these animals; and, in consequence of this circumstance, and of the abundance of these sheep or goats, (for they are called by each name,) we gave to our encampment the name of Goat Island. Their flesh is much esteemed by the hunters, and has very much the flavor of the Allegany mountain sheep. I have frequently seen the horns of this animal three feet long and seventeen inches in circumference at the base, weighing cleven pounds. But two or three of these were killed by our party at this place, and of these the horns were small. The use of these horns seems to be to protect the animal's head in pitching down precipices to avoid pursuing wolves—their only safety being in places where they cannot be followed. The bones are very strong and solid, the marrow occupying but a very small portion of the bone in the leg, about the thickness of a rye straw. The hair is short, resembling the winter color of our common deer, which it nearly approaches in size and appearance. Except in the horns, it has no resemblance whatever to the goat. The longitude of this place, resulting from chronometer and lunar distances, and an occultation of Arietis, is 107° 13' 29", and the latitude 42° 33' 27". One of our horses, which had given out, we left to receive strength on the island, intending to take her, perhaps, on our return.

July 31.—This morning we left the course of the Platte, to cross over to the Sweet Water. Our way, for a few miles, lay up the sandy bed of a dry creek, in which I found several interesting plants. Leaving this, we wound our way to the summit of the hills, of which the peaks are here eight hundred feet above the Platte, bare and rocky. A long and gradual slope led from these hills to the Sweet Water, which we reached in fifteen miles from Goat Island. I made an early encampment here, in order to give the hunters an opportunity to procure a supply from several bands of buffalo, which made their appearance in the valley near by. The stream here is about sixty feet wide, and at this time twelve to eighteen inches

deep, with a very moderate current.

The adjoining prairies are sandy, but the immediate river bottom is a good soil, which afforded an abundance of soft green grass to our horses, and where I found a variety of interesting plants, which made their appearance for the first time. A rain to-night made it unpleasantly cold; and there was no tree here, to enable us to pitch our single tent, the poles of which had been left at Cache camp. We had, therefore, no shelter except what was to be found under cover of the absinthe bushes, which grew in many thick patches, one or two and sometimes three feet high

August 1.—The hunters went ahead this morning, as buffalo appeared tolerably abundant, and I was desirous to secure a small stock of provisions; and we moved about seven miles up the valley, and encamped one mile below Rock Independence. This is an isolated granite rock, about six hundred and fifty yards long, and forty in height. Except in a depression of the summit, where a little soil supports a scanty growth

ch is the lower, feet. Annexed described here-

requently heard l descent down ad killed any of ce, and of the each name,) we ir flesh is much of the Allegany is animal three base, weighing of these horns n precipices to there they canmarrow occuit the thickness or of our comce. Except in he longitude of and an occulta. ". One of our e island, intend-

e, to cross over le sandy bed of eaving this, we peaks are here ng and gradual iched in fifteen ere, in order to weral bands of

. The stream ighteen inches

er bottom is a to our horses, hade their apcasantly cold; tent, the poles re, no shelter bushes, which es three feet

falo appeared stock of prond encamped granite rock, . Except in canty growth



of shrub within a smooth, with the country, those of sionaries the rain, this roc our cam meat. 42° 29' 5

Augus
called th
a granite
and the
four hun
choked u
right ban
ite. Nes
tion, com
glomerat
of which
any kind
bois de v
We ha

GATE

squalls of turesque. the mount thousand to-night is masses rishine of band there have clustation.

Among ridges, gr these more profusion grandeur the right its souther elevated and shine vation.

Augus, along the Scattered these whi marl, in n

of shrubs, with a solitary dwarf pine, it is entirely bare. Every where within six or eight feet of the ground, where the surface is sufficiently smooth, and in some places sixty or eighty feet above, the rock is inscribed with the names of travellers. Many a name famous in the history of this country, and some well known to science, are to be found mixed among those of the traders and of travellers for pleasure and curiosity, and of missionaries among the savages. Some of these have been washed away by the rain, but the greater number are still very legible. The position of this rock is in longitude 107° 56', latitude 42° 29' 36". We remained at our camp of August 1st until noon of the next day, occupied in drying meat. By observation, the longitude of the place is 107° 25' 23", latitude 42° 29' 56".

August 2.—Five miles above Rock Independence we came to a place called the Devil's Gate, where the Sweet Water cuts through the point of a granite ridge. The length of the passage is about three hundred yards, and the width thirty-five yards. The walls of rock are vertical, and about four hundred feet in height; and the stream in the gate is almost entirely choked up by masses which have fallen from above. In the wall, on the right bank, is a dike of trap rock, cutting through a fine-grained gray granite. Near the point of this ridge crop out some strata of the valley formation, consisting of a grayish micaceous sandstone, and fine-grained conglomerate, and marl. We encamped eight miles above the Devil's Gate. of which a view is given in the annexed plate. There was no timber of any kind on the river, but good fires were made of drift wood, aided by the

bois de vache.

We had to-night no shelter from the rain, which commenced with squalls of wind about sunset. The country here is exceedingly picturesque. On either side of the valley, which is four or five miles broad, the mountains rise to the height of twelve and fifteen hundred or two thousand feet. On the south side, the range appears to be timbered, and to-night is luminous with fires—probably the work of the Indians, who have just passed through the valley. On the north, broken and granite masses rise abruptly from the green sward of the river, terminating in a line of broken summits. Except in the crevices of the rock, and here and there on a ledge or bench of the mountain, where a few hardy pines have clustered together, these are perfectly bare and destitute of vegetation.

Among these masses, where there are sometimes isolated hills and ridges, green valleys open in upon the river, which sweeps the base of these mountains for thirty-six miles. Every where its deep verdure and profusion of beautiful flowers is in pleasing contrast with the sterile grandeur of the rock and the barrenness of the sandy plain, which, from the right bank of the river, sweeps up to the mountain range that forms its southern boundary. The great evaporation on the sandy soil of this elevated plain, and the saline efflorescences which whiten the ground, and shine like lakes reflecting the sun, make a soil wholly unfit for culti-

August 3.—We were early on the road the next morning, travelling along the upland part of the valley, which is overgrown with artemisia. Scattered about on the plain are occasional small isolated hills. One of these which I examined, about fifty feet high, consisted of white clay and marl, in nearly horizontal strata. Several bands of buffalo made their appearance to-day, with herds of antelope; and a grizzly bear—the only one we encountered during the journey—was seen scrambling up among the rocks. As we passed over a slight rise near the river, we caught the first view of the Wind river mountains, appearing, at this distance of about seventy miles, to be a low and dark mountainous ridge. The view dissipated in a moment the pictures which had been created in our minds, by many descriptions of travellers, who have compared these mountains to the Alps in Switzerland, and speak of the glittering peaks which rise in icy majesty amidst the eternal glaciers nine or ten thousand feet into the region of eternal snows. The nakedness of the river was relieved by groves of willows, where we encamped at night, after a march of twenty-six miles; and numerous bright-colored flowers had made the river bottom look gay as a garden. We found here a horse, which had been abandoned by the Indians, because his hoofs had been so much worn that he was unable to travel; and, during the night, a dog came into the camp.

August 4.—Our camp was at the foot of the granite mountains, which we climbed this morning to take some barometrical heights; and here among the rocks was seen the first magpie. On our return, we saw one at the mouth of the Platte river. We left here one of our horses, which was unable to proceed farther. A few miles from the encampment we left the river, which makes a bend to the south, and, traversing an undulating country, consisting of a grayish micaceous sandstone and fine-grained conglomerates, struck it again, and encamped, after a journey of twenty-five miles. Astronomical observations placed us in latitude 42° 32′ 30″, and

longitude 108° 30' 13".

August 5.—The morning was dark, with a driving rain, and disagreeably cold. We continued our route as usual; but the weather became so bad, that we were glad to avail ourselves of the shelter offered by a small island, about ten miles above our last encampment, which was covered with a dense growth of willows. There was fine grass for our animals, and the timber afforded us comfortable protection and good fires. In the afternoon, the sun broke through the clouds for a short time, and the barometer at 5, p. m., was at 23.713, the thermometer 60°, with the wind strong from the northwest. We availed ourselves of the fine weather to make excursions in the neighborhood. The river, at this place, is bordered by hills of the valley formation. They are of moderate height; one of the highest peaks on the right bank being, according to the barometer, one hundred and eighty feet above the river. On the left bank they are higher. They consist of a fine white clayey sandstone, a white calcareous sandstone, and coarse sandstone or pudding stone.

August 6.—It continued steadily raining all the day; but, notwithstanding, we left our encampment in the afternoon. Our animals had been much refreshed by their repose, and an abundance of rich, soft grass, which had been much improved by the rains. In about three miles, we reached the entrance of a kanyon, where the Sweet Water issues upon the more open valley we had passed over. Immediately at the entrance, and superimposed directly upon the granite, are strata of compact calcareous sandstone and chert, alternating with fine white and reddish white, and fine gray and red sandstones. These strata dip to the eastward at an angle of about 18°, and form the western limit of the sandstone and limestone formations on the line of our route. Here we entered an angle the primitive rocks. The usual road passes to the right of this place; but we wound,

or rather Wildnes been swd current, valley w into little The stret tall pines granite r hradred ments of mica slat were ma which w diameter. miles, an be the ge there is a at the he quartz pr in occasio and left t was very nightfall two miles camp of forded the Our fires misia, wh and make

slate, with

August
from the l
before us,
in the dar
while it r
Sweet W
timbered
many sma
stream ur
on a smal
opening.
of large l

The aft came fine in a few, passed to out on all escarpme colored a from two

previously

r—the only one g up among the caught the first stance of about a view dissipatminds, by many ains to the Alps in icy majesty a region of eteroves of willows, miles; and nun look gay as a ned by the Inc. was unable to

untains, which ghts; and here rn, we saw one r horses, which npment we left; an undulating ne-grained conf twenty-five? 32' 30", and

, and disagreether became so
red by a small
ch was covered
or our animals,
I fires. In the
ne, and the bawith the wind
ine weather to
lace, is borderheight; one of
parometer, one
hey are higher.
ous sandstone,

notwithstandnals had been
t grass, which
s, we reached
pon the more
ce, and supercareous sandhite, and fine
at an angle of
estone formathe primitive
at we wound,

or rather scrambled, our way up the narrow valley for several hours. Wildness and disorder were the character of this scenery. The river had been swollen by the late rains, and came rushing through with an impetuous current, three or four feet deep, and generally twenty yards broad. The valley was sometimes the breadth of the stream, and sometimes opened into little green meadows, sixt , yards wide, with open groves of aspen. The stream was bordered throughout with aspen, beech, and willow; and tall pines grew on the sides and summits of the crags. On both sides, the granite rocks rose precipitously to the height of three hundred and five fundred feet, terminating in jagged and broken pointed peaks; and fragments of fallen rock lay piled up at the foot of the precipices. mica slate, and a white granite, were among the varieties I noticed. Here were many old traces of beaver on the stream; remnants of dams, near which were lying trees, which they had cut down, one and two feet in diameter. The hills entirely shut up the river at the end of about five miles, and we turned up a ravine that led to a high prairie, which seemed to be the general level of the country. Hence, to the summit of the ridge, there is a regular and very gradual rise. Blocks of granite were piled up at the heads of the ravine, and small bare knolls of mica slate and milky quartz protruded at frequent intervals on the prairie, which was whitened in occasional spots with small salt lakes, where the water had evaporated, and left the bed covered with a shining incrustation of salt. The evening was very cold, a northwest wind driving a fine rain in our faces; and at nightfall we descended to a little stream, on which we encamped, about two miles from the Sweet Water. Here had recently been a very large camp of Snake and Crow Indians; and some large poles lying about afforded the means of pitching a tent, and making other places of shelter. Our fires to-night were made principally of the dry branches of the artemisia, which covered the slopes. It burns quickly, with a clear oily flame, and makes a hot fire. The hills here are composed of hard, compact mica slate, with veins of quartz.

August 7.—We left cur encampment with the rising sun. As we rose from the bed of the creek, the snow line of the mountains stretched grandly before us, the white peaks glittering in the sun. They had been hidden in the dark weather of the last few days, and it had been snowing on them, while it rained in the plains. We crossed a ridge, and again struck the Sweet Water—here a beautiful, swift stream, with a more open valley, timbered with beech and cottonwood. It now began to lose itself in the many small forks which make its head; and we continued up the main stream until near noon, when we left it a few miles, to make our noon halt on a small creek among the hills, from which the stream issues by a small opening. Within was a beautiful grassy spot, covered with an open grove of large beech trees, among which I found several plants that I had not

previously seen.

The afternoon was cloudy, with squalls of rain; but the weather became fine at sunset, when we again encamped on the Sweet Water, within a few miles of the South Pass. The country over which we have passed to day consists principally of the compact mica slate, which crops out on all the ridges, making the uplands very rocky and slaty. In the escarpments which border the creeks, it is seen alternating with a light-colored granite, at an inclination of 45°; the beds varying in thickness from two or three feet to six or eight hundred. At a distance, the granite

frequently has the appearance of irregular lumps of clay, hardened by exposure. A variety of asters may now be numbered among the characteristic plants, and the artemisia continues in full glory; but cacti have become rare, and mosses begin to dispute the hills with them. The evening was damp and unpleasant; the thermometer, at 10 o'clock, being at 36°, and the grass wet with a heavy dew. Our astronomical observations placed this encamptment in longitude 109° 21′ 32″, and latitude 42° 27′ 15″.

Early in the morning we resumed our journey, the weather still cloudy, with occasional rain. Our general course was west, as I had determined to cross the dividing ridge by a bridle path among the broken country more immediately at the foot of the mountains, and return by the wagon road, two and a half miles to the south of the point where the trail crosses.

About six miles from our encampment brought us to the summit. ascent had been so gradual, that, with all the intimate knowledge possessed by Carson, who had made this country his home for seventeen years, we were obliged to watch very closely to find the place at which we had reached the culminating point. This was between two low hills, rising on either hand fifty or sixty feet. When I looked back at them, from the foot of the immediate slope on the western plain, their summits appeared to be about one hundred and twenty feet above. From the impression on my mind at this time, and subsequently on our return, I should compare the elevation which we surmounted immediately at the Pass, to the ascent of the Capitol hill from the avenue, at Washington. It is difficult for me to fix positively the breadth of this pass. From the broken ground where it commences, at the foot of the Wind river chain, the view to the southeast is over a champaign country, broken, at the distance of nineteen miles, by the Table rock; which, with the other isolated hills in its vicinity, seems to stand on a comparative plain. This I judged to be its termination, the ridge recovering its rugged character with the Table It will be seen that it in no manner resembles the places to which the term is commonly applied—nothing of the gorge-like character and winding ascents of the Allegheny passes in America: nothing of the Great St. Bernard and Simplon passes in Europe. Approaching it from the mouth of the Sweet Water, a sandy plain, one hundred and twenty miles long, conducts, by a gradual and regular ascent, to the summit, about seven thousand feet above the sea; and the traveller, without being reminded of any change by toilsome ascents, suddenly finds himself on the waters which flow to the Pacific ocean. By the route we had travelled, the distance from Fort Laramie is three hundred and twenty miles, or nine hundred and fifty from the mouth of the Kansas.

Continuing our march, we reached, in eight miles from the Pass, the Little Sandy, one of the tributaries of the Colorado, or Green river of the Gulf of California. The weather had grown fine during the morning, and we remained here the rest of the day, to dry our baggage and take some astronomical observations. The stream was about forty feet wide, and two or three deep, with clear water and a full swift current, over a sandy bed. It was timbered with a growth of low bushy and dense willows, among which were little verdant spots, which gave our animals fine grass, and where I found a number of interesting plants. Among the neighboring hills I noticed fragments of granite containing magnetic iron. Longi-

tude of the camp was 109° 37' 59", and latitude 42° 27' 34".

August 9.—We made our noon halt to day on Big Sandy, another

tributary sand of Strata of tered abou of parti-co the aftern the first N tains supp New For them suffi the Two which the and latitud large hill, which sup posed to a

August

tremely co ing in the mountain ! plain, behi the glowin the mounts sunrise 33° scer ary bed truly magn rie journey and makes and all the mountains and magnif justice. In The pines was agreea the ridge. I find bold. rent. The wide, timb approachin lev a few 1 tains as far very broke Winding o most beaut lay transve ing the stee followed it magnificen us and the snow-capp

bright ligh

between t

ardened by ex. the character. cacti have be.

The evening , being at 36° rvations placed 27' 15".

er still cloudy, ad determined roken country by the wagon e trail crosses. summit. The nowledge posfor seventeen lace at which two low hills, back at them, their summits From the imeturn, I should at the Pass, to on. It is diffiom the broken nain, the view he distance of isolated hills I judged to vith the Table aces to which character and g of the Great it from the twenty miles immit, about out being reimself on the

he Pass, the river of the norning, and d take some et wide, and ver a sandy ise willows, s fine grass, ne neighboron. Longi-

ad travelled,

miles, or nine

dy, another

tributary of Green river. The face of the country traversed was of a brown sand of granite materials, the detritus of the neighboring mountains. Strata of the milky quartz cropped out, and blocks of granite were scattered about, containing magnetic iron. On Sandy creek the formation was of parti-colored sand, exhibited in escarpments fifty to eighty feet high. In the afternoon we had a severe storm of hail, and encamped at sunset on the first New Fork. Within the space of a few miles, the Wind mountains supply a number of tributaries to Green river, which are all called the New Forks. Near our camp were two remarkable isolated hills, one of them sufficiently large to merit the name of mountain. They are called the Two Buttes, and will serve to identify the place of our encampment, which the observations of the evening placed in longitude 109° 58' 11" and latitude 42° 42' 46". On the right bank of the stream, opposite to the large hill, the strata which are displayed consist of decomposing granite, which supplies the brown sand of which the face of the country is com-

posed to a considerable depth.

August 10.—The air at sunrise is clear and pure, and the morning extremely cold, but beautiful. A lofty snow peak of the mountain is glittering in the first rays of the sun, which has not yet reached us. The long mountain wall to the east, rising two thousand feet abruptly from the plain, behind which we see the peaks, is still dark, and cuts clear against the glowing sky. A fog, just risen from the river, lies along the base of the mountain. A little before sunrise, the thermometer was at 35°, and at sunrise 33°. Water froze last night, and fires are very comfortable. The scerery becomes hourly more interesting and grand, and the view here is truly magnificent; but, indeed, it needs something to repay the ing prairie journey of a thousand miles. The sun has just shot above the wall, and makes a magical change. The whole valley is glowing and bright, and all the mountain peaks are gleaming like silver. Though these snow mountains are not the Alps, they have their own character of grandeur and magnificence, and will doubtless find pens and pencils to do them justice. In the scene before us, we feel how much wood improves a view. The pines on the mountain seemed to give it much additional beauty. I was agreeably disappointed in the character of the streams on this side of the ridge. Instead of the creeks, which description had led me to expect, I find bold, broad streams, with three or four feet water, and a rapid cur. rent. The fork on which we are encamped is upwards of a hundred feet wide, timbered with groves or thickets of the low willow. We were now approaching the loftiest part of the Wind river chain; and I left the valley a few miles from our encampment, intending to penetrate the mountains as far as possible with the whole party. We were soon involved in very broken ground, among long ridges covered with fragments of granite. Winding our way up a long ravine, we came unexpectedly in view of a most beautiful lake, set like a gem in the mountains. The sheet of water lay transversely across the direction we had been pursuing; and, descending the steep, rocky ridge, where it was necessary to lead our horses, we followed its banks to the southern extremity. Here a view of the utmost magnificence and grandeur burst upon our eyes. With nothing between us and their feet to lessen the effect of the whole height, a grand bed of snow-capped mountains rose before us, pile upon pile, glowing in the bright light of an August day. Immediately below them lay the lake, between two ridges, covered with dark pines, which swept down from

the main chain to the spot where we stood. Here, where the lake glittered in the open sunlight, its banks of yellow sand and the light foliage of aspen groves contrasted well with the gloomy pines. "Never before," said Mr. Preuss, "in this country or in Europe, have I seen such magnificent. grand rocks." I was so much pleased with the beauty of the place, that I determined to make the main camp here, where our animals would find good pasturage, and explore the mountains with a small party of men. Proceeding a little further, we came suddenly upon the outlet of the lake, where it found its way through a narrow passage between low hills. Dark pines, which overhung the stream, and masses of rock, where the water foamed along, gave it much romantic beauty. Where we crossed, which was immediately at the outlet, it is two hundred and fifty feet wide and so deep, that with difficulty we were able to ford it. Its bed was an accumulation of rocks, boulders, and broad slabs, and large angular frag-

ments, among which the animals fell repeatedly.

The current was very swift, and the water cold, and of a crystal purity. In crossing this stream, I met with a great misfortune in having my barometer broken. It was the only one. A great part of the interest of the journey for me was in the exploration of these mountains, of which so much had been said that was doubtful and contradictory; and now their snowy peaks rose majestically before me, and the only means of giving them authentically to science, the object of my anxious solicitude by night and day, was destroyed. We had brought this barometer in safety a thousand miles, and broke it almost among the snow of the mountains. The loss was felt by the whole camp—all had seen my anxiety, and aided me in preserving it. The height of these mountains, considered by the hunters and traders the highest in the whole range, had been a theme of constant discussion among them; and all had looked forward with pleasure to the moment when the instrument, which they believed to be true as the sun, should stand upon the summits, and decide their disputes. Their grief was only inferior to my own.

This lake is about three miles long, and of very irregular width, and apparently great depth, and is the head water of the third New Fork, a tributary to Green river, the Colorado of the west. On the map and in the narrative, I have called it Mountain lake. I encamped on the north side, about three hundred and fifty yards from the outlet. This was the most western point at which I obtained astronomical observations, by which this place, called Bernier's encampment, is made in 110° 08' 03" west longitude from Greenwich, and latitude 43° 49' 49". The mountain peaks, as laid down, were fixed by bearings from this and other astronomical points. We had no other compass than the small ones used in sketching the country; but from an azimuth, in which one of them was used, the variation of the compass is 18° east. The correction made in our field work by the astronomical observations indicates that this is a very correct

observation.

As soon as the camp was formed, I set about endeavoring to repair my barometer. As I have already said, this was a standard cistern barometer, of Troughton's construction. The glass cistern had been broken alou midway; but as the instrument had been kept in a proper position, no an had found its way into the tube, the end of which had always remained covered. I had with me a number of vials of tolerably thick glass, some of which were of the same diameter as the cistern, and I spent the day in slowly w but, as m groove w the night. I commer which wa seen as th the requis utmost its ment, wit properly I furnished glue, and was left so the satisfa same as of cess in thi immediate

As will are the he orado, Col ter having side of the the chain, eastern slo line to our this way, I rous water reluctantly

I was de would hav of this obje of the jour the course dents not d men had b they had I Bread had maining tw which had we were a meat, cook part of it v having mu of this, ou of consumi had entirel with them

Our arra a hostile co tion necess infested by e lake glittered bliage of aspen before," said magnificent, he place, that als would find party of men et of the lake, ow hills. Dark ere the water crossed, which feet wide and d was an acangular frag-

crystal purity.
The aving my base interest of the control of which so and now their eans of giving solicitude by noter in safety the mountains. The interest in the control of ard with pleasived to be true their disputes.

lar width, and
New Fork, a
map and in the
he north side,
was the most
ions, by which
'03" west lonountain peaks,
r astronomical
d in sketching
was used, the
e in our field
a very correct

g to repair my tern barometer, broken about position, no sit vays remained ick glass, some pent the day in slowly working on these, endeavoring to cut them of the requisite length; but, as my instrument was a very rough file, I invariably broke them. A groove was cut in one of the trees, where the barometer was placed during the night, to be out of the way of any possible danger, and in the morning I commenced again. Among the powder horns in the camp, I found one which was very transparent, so that its contents could be almost as plainly seen as through glass. This I boiled and stretched on a piece of wood to the requisite diameter, and scraped it very thin, in order to increase to the utmost its transparency. I then secured it firmly in its place on the instrument, with strong glue made from a buffalo, and filled it with mercury, properly heated. A piece of skin, which had covered one of the vials, furnished a good pocket, which was well secured with strong thread and glue, and then the brass cover was screwed to its place. The instrument was left some time to dry; and when I reversed it, a few hours after, I had the satisfaction to find it in perfect order; its indications being about the same as on the other side of the lake before it had been broken. Our success in this little incident diffused pleasure throughout the camp; and we immediately set about our preparations for ascending the mountains.

As will be seen on reference to a map, on this short mountain chain are the head waters of four great rivers of the continent; namely, the Colorado, Columbia, Missouri, and Platte rivers. It had been my design, after having ascended the mountains, to continue our route on the western side of the range, and crossing through a pass at the northwestern end of the chain, about thirty miles from our present camp, return along the eastern slope, across the heads of the Yellowstone river, and join on the line to our station of August 7, immediately at the foot of the ridge. In this way, I should be chabled to include the whole chain, and its numerous waters, in my survey; but various considerations induced me, very

reluctantly, to abandon this plan. I was desirous to keep strictly within the scope of my instructions; and it would have required ten of fifteen additional days for the accomplishment of this object; our animals had become very much worn out with the length of the journey; game was very scarce; and, though it does not appear in the course of the narative, (as I have avoided dwelling upon trifling incidents not connected with the objects of the expedition,) the spirits of the men had been much exhausted by the hardships and privations to which they had been subjected. Our provisions had wellnigh all disappeared. Bread had been long out of the question; and of all our stock, we had remaining two or three pounds of coffee, and a small quantity of maccaroni, which had been husbanded with great care for the mountain expedition we were about to undertake. Our daily meal consisted of dry buffalo meat, cooked in tallow; and, as we had not dried this with Indian skill, part of it was spoiled; and what remained of good, was as hard as wood, having much the taste and appearance of so many pieces of bark. Even of this, our stock was rapidly diminishing in a camp which was capable of consuming two buffaloes in every twenty-four hours. These animals had entirely disappeared; and it was not probable that we should fall in with them again until we returned to the Sweet Water.

Our arrangements for the ascent were rapidly completed. We were in a hostile country, which rendered the greatest vigilance and circumspection necessary. The pass at the north end of the mountain was generally infested by Blackfeet; and immediately opposite was one of their forts, on

the edge of a little thicket, two or three hundred feet from our encamp-We were posted in a grove of beech, on the margin of the lake, and a few hundred feet long, with a narrow prairillon on the inner side, bordered by the rocky ridge. In the upper end of this grove we cleared a circular space about forty feet in diameter, and, with the felled timber and interwoven branches, surrounded it with a breastwork five feet in height. A gap was left for a gate on the inner side, by which the animals were to be driven in and secured, while the men slept around the little work. It was half hidden by the foliage; and, garrisoned by twelve resolute men, would have set at defiance any band of savages which might chance to discover them in the interval of our absence. Fifteen of the best mules, with fourteen men, were selected for the mountain party. Our provisions consisted of dried meat for two days, with our little stock of coffee and some maccaroni. In addition to the barometer and a thermometer, I took with me a sextant and spy glass, and we had of course our compasses. In charge of the camp I left Bernier, one of my most trustworthy men,

who possessed the most determined courage.

August 12.—Early in the morning we left the camp, fifteen in number, well armed, of course, and mounted on our best mules. A pack animal carried our provisions, with a coffee pot and kettle, and three or four tin cups. Every man had a blanket strapped over his saddle, to serve for his bed, and the instruments were carried by turns on their backs. We entered directly on rough and rocky ground; and, just after crossing the ridge, had the good fortune to shoot an antelope. We heard the roar, and had a glimpse of a waterfall as we rode along; and, crossing in our way two fine streams, tributary to the Colorado, in about two hours' ride we reached the top of the first row or range of the mountains. Here, again, a view of the most romantic beauty met our eyes. It seemed as if, from the vast expanse of uninteresting prairie we had passed over, Nature had collected all her beauties together in one chosen place. We were overlooking a deep valley, which was entirely occupied by three lakes, and from the brink the surrounding ridges rose precipitously five hundred and a thousand fect, covered with the dark green of the balsam pine, relieved on the border of the lake with the light foliage of the aspen. They all communicated with each other; and the green of the waters, common to mountain lakes of great depth, showed that it would be impossible to cross them. The surprise manifested by our guides when these impassable obstacles suddenly barred our progress proved that they were among the hidden treasures of the place, unknown even to the wandering trappers of the region. Descending the hill, we proceeded to make our way along the margin to the southern extremity. A narrow strip of angular fragments of rock sometimes afforded a rough pathway for our mules, but generally we rode along the shelving side, occasionally scrambling up, at a considerable risk of tumbling back into the lake.

The slope was frequently 60°; the pines grow densely together, and the ground was covered with the branches and trunks of trees. The air was fragrant with the odor of the pines; and I realized this delightful morning the pleasure of breathing that mountain air which makes a constant theme of the hunter's praise, and which now made us feel as if we had all been drinking some exhibitanting gas. The depths of this unexplored forest were a place to delight the heart of a botanist. There was a rich undergrowth of plants, and numerous gay-colored flowers in bril-

liant bloon willows th There wer couple of I The hills

mimic sea, breeze. T we made of locks. We way up the ground, we found ourse the summit

We had in among the lathree hundring torrents, and we coul scene of bus where we ro grass, having a time, amon and crevices, reached a depine-covered A small str

level bottom
with water.
nor picketed
tion to stray;
masses were
on an excurs
We wandered
or our walk
Ascending a
lefile in which
tream, which
ound its way
Looking al
radual slope,
we approache

ange. Pleas
lastened down
bur table serv
ind clean rock
mong all the
ur long journ
he camp of the
s; the little h
ines where w
hade a night if
Mugant 13.

liant bloom. We reached the outlet at length, where some freshly barked willows that lay in the water showed that beaver had been recently at work. There were some small brown squirrels jumping about in the pines, and a couple of large mallard ducks swimming about in the stream.

The hills on this southern end were low, and the lake looked like a mimic sea, as the waves broke on the sandy beach in the force of a strong breeze. There was a pretty open spot, with fine grass for our mules; and we made our noon halt on the beach, under the shade of some large hemlocks. We resumed our journey after a halt of about an hour, making our way up the ridge on the western side of the lake. In search of smoother ground, we rode a little inland; and, passing through groves of aspen, soon found ourselves again among the pines. Emerging from these, we struck the summit of the ridge above the upper end of the lake.

We had reached a very elevated point; and in the valley below, and among the hills, were a number of lakes at different levels; some two or three hundred feet above others, with which they communicated by foaming torrents. Even to our great height, the roar of the cataracts came up, and we could see them leaping down in lines of snowy foam. From this scene of busy waters, we turned abruptly into the stillness of a forest, where we rode among the open bolls of the pines, over a lawn of verdant grass, having strikingly the air of cultivated grounds. This led us, after a time, among masses of rock which had no vegetable earth but in hollows and crevices, though still the pine forest continued. Toward evening, we reached a defile, or rather a hole in the mountains, entirely shut in by dark pine-covered rocks.

A small stream, with a scarcely perceptible current, flowed through a level bottom of perhaps eighty yards width, where the grass was saturated with water. Into this the mules were turned, and were neither hobbled nor picketed during the night, as the fine pasturage took away all temptation to stray; and we made our bivouac in the pines. The surrounding masses were all of granite. While supper was being prepared, I set out on an excursion in the neighborhood, accompanied by one of my men. We wandered about among the crags and ravines until dark, richly repaid or our walk by a fine collection of plants, many of them in full bloom. Ascending a peak to find the place of our camp, we saw that the little lefile in which we lay communicated with the long green valley of some tream, which, here locked up in the mountains, far away to the south, ound its way in a dense forest to the plains.

Looking along its upward course, it seemed to conduct, by a smooth radual slope, directly toward the peak, which, from long consultation as a approached the mountain, we had decided to be the highest of the ange. Pleased with the discovery of so fine a road for the next day, we astened down to the camp, where we arrived just in time for supper. Our table service was rather scant; and we held the meat in our hands, and clean rocks made good plates, on which we spread our maccaronic among all the strange places on which we had occasion to encamp during ur long journey, none have left so vivid an impression on my mind as the camp of this evening. The disorder of the masses which surrounded so the little hole through which we saw the stars overhead; the dark ines where we slept; and the rocks lit up with the glow of our fires, hade a night picture of very wild beauty.

August 13.—The morning was bright and pleasant, just cool enough

ce or four tine o serve for his acks. We entre crossing the day the roar, and ng in our way tours' ride we here, again.

ur encamp-

of the lake,

e inner side,

we cleared a

1 timber and

et in height.

nimals were

e little work.

elve resolute

might chance

of the best

ty. Our pro-

ock of coffee

iermometer, l

ur compasses.

worthy men,

en in number,

pack animal

Here, again, med as if, from r, Nature had Ve were overree lakes, and e hundred and pine, relieved ben. They all rs, common 10 impossible to ese impassable ere among the ing trappers of our way along angular fragur mules, but nbling up, at a

> together, and rees. The air this delightful makes a cons feel as if we of this unext. There was owers in bril

[174] 66

to make exercise agreeable, and we soon entered the defile I had seen the preceding day. It was smoothly carpeted with a soft grass, and scattered over with groups of flowers, of which 'yellow was the predominant color. Sometimes we were forced, by an occasional difficult pass, to pick our way on a narrow ledge along the side of the defile, and the mules were frequently on their knees; but these obstructions were rare, and we journeyed on in the sweet morning air, delighted at our good fortune in having found such a beautiful entrance to the mountains. This road continued for about three miles, when we suddenly reached its termination in one of the grand views which, at every turn, meet the traveller in this magnificent region. Here the defile up which we had travelled opened out into a small lawn, where, in a little lake, the stream had its source.

There were some fine asters in bloom, but all the flowering plants appeared to seek the shelter of the rocks, and to be of lower growth than below, as if they loved the warmth of the soil, and kept out of the way of the winds. It is not be to a precipitous descent led to a confusion of defiles, and be to us rose the mountains as we have represented them in the annexed view. It is not by the splendor of far-off views, which have lent such a glory to the Alps, that these impress the mind; but by a gigantic disorder of enormous masses, and a savage sublimity of naked rock, in wonderful contrast with innumerable green spots of a rich floral beauty, shut up in their stern recesses. Their wildness seems well suited

to the character of the people who inhabit the country.

I determined to leave our animals here, and make the rest of our way on The peak appeared so near, that there was no doubt of our returning before night; and a few men were left in charge of the mules, with our provisions and blankets. We took with us nothing but our arms and instruments, and, as the day had become warm, the greater part left our coals. Having made an early dinuer, we started again. We were soon involved in the most ragged precipices, nearing the central chain very slowly, and rising but little. The first ridge hid a succession of others; and when, with great fatigue and difficulty, we had climbed up five hundred feet, it was but to make an equal descent on the other side; all these intervening places were filled with small deep lakes, which met the eye in every direction, descending from one level to another, sometimes under bridges formed by huge fragments of granite, beneath which was heard the roar of the water These constantly obstructed our path, forcing us to make long detours; frequently obliged to retrace our steps, and frequently falling among the rocks. Maxwell was precipitated toward the face of a precipice, and saved himself from going over by throwing himself flat on the ground. We clambered on, always expecting, with every ridge that we crossed, to read the foot of the peaks, and always disappointed, until about 4 o'clock, when pretty well worn out, we reached the shore of a little lake, in which there was a rocky island, and from which we obtained the view given in the frontispiece. We remained here a short time to rest, and continued of around the lake, which had in some places a beach of white sand, and in others was bound with rocks, over which the way was difficult and dangerous, as the water from innumerable springs made them very slippery.

By the time we had reached the further side of the lake, we found our selves all exceedingly fatigued, and, much to the satisfaction of the whole party, we encamped. The spot we had chosen was a broad flat rock, is some measure protected from the winds by the surrounding crage and its

nad seen the nd scattered ninant color. way les were freve journeyed naving found and for about of the grand ificent region. a small lawn,

plants appearh than below,
he way of the
to a confusion
resented them
views, which
hind; but by a
imity of naked
of a rich floral
ems well suited

st of our way on of our returning with our prorms and instrurt left our coals. e soon involved ery slowly, and and when, with d feet, it was but tervening places every direction, ridges formed by oar of the water. ke long détourt; alling among the cipice, and saved ne ground. We crossed, to reach 4 o'clock, when, e, in which there view given in the and continued on thite sand, and in difficult and dante, we found out tion of the whole broad flat rock, it ing craga and the



trunks of rent, whi below us We had no tree w leaving of the scarle in great a encamped From bar this place, the day, wheard whe ed for wit gray color saw a con like a spar tains. On goat. We took their ful. At su 50°. Here only that a encamped, and vomiti undergone, rarity of th sprung up a glad to see

on every torrent, whi about one n ice, or rathe guide into t valley, and and where y among which the peak. these fields, feet slipped which he lar received no bert and Des distance belo

sible, and tal

ness, accompable to proce two or three trunks of fallen pines afforded us bright fires. Near by was a foaming torrent, which tumbled into the little lake about one hundred and fifty feet below us, and which, by way of distinction, we have called Island lake. We had reached the upper limit of the piney region; as, above this point,. no tree was to be seen; and patches of snow lay every where around us on the cold sides of the rocks. The flora of the region we had traversed since leaving our mules was extremely rich, and, among the characteristic plants. the scarlet flowers of the dodecatheon dentatum every where met the eye in great abundance. A small green ravine, on the edge of which we were encamped, was filled with a profusion of alpine plants in brilliant bloom. From barometrical observations, made during our three days' sojourn at this place, its elevation above the Gulf of Mexico is 10,000 feet. During the day, we had seen no sign of animal life; but among the rocks here, we heard what was supposed to be the bleat of a young goat, which we searched for with hungry activity, and found to proceed from a small animal of a gray color, with short ears and no tail-probably the Siberian squirrel. We: saw a considerable number of them, and, with the exception of a small bird like a sparrow, it is the only inhabitant of this elevated part of the mountains. On our return, we saw, below this lake, large flocks of the mountain goat. We had nothing to eat to-night. Lajennesse, with several others. took their guns, and sallied out in search of a goat; but returned unsuccessful. At sunset, the barometer stood at 20,522; the attached thermometer 50°. Here we had the misfortune to break our thermometer, having now only that attached to the barometer. I was taken ill shortly after we had encamped, and continued so until late in the night, with violent headache and vomiting. This was probably caused by the excessive fatigue I had undergone, and want of food, and perhaps, also, in some measure, by the rarity of the air. The night was cold, as a violent gale from the north had . sprung up at sunset, which entirely blew away the heat of the fires. The cold, and our granite beds, had not been favorable to sleep, and we were glad to see the face of the sun in the morning. Not being delayed by any preparation for breakfast, we set out immediately.

On every side as we advanced was heard the roar of waters, and of a . torrent, which we followed up a short distance, until it expanded into a lake about one mile in length. On the northern side of the lake was a bank of ice, or rather of snow covered with a crust of ice. Carson had been our guide into the mountains, and, agreeably to his advice, we left this little valley, and took to the ridges again; which we found extremely broken, and where we were again involved among precipices. Here were ice fields; among which we were all dispersed, seeking each the best path to ascend the peak. Mr. Preuss attempted to walk along the upper edge of one of these fields, which sloped away at an angle of about twenty degrees; but his feet slipped from under him, and he went plunging down the plane. A few hundred feet below, at the bottom, were some fragments of sharp rock, on which he landed; and though he turned a couple of somersets, fortunately received no injury beyond a few bruises. Two of the men, Clement Lambert and Descoteaux, had been taken ill, and lay down on the rocks a short distance below; and at this point I was attacked with headache and giddiness, accompanied by vomiting, as on the day before... Finding myself unable to proceed, I sent the barometer over to Mr. Preuss, who was in a gap two or three hundred yards distant, desiring him to reach the peak, if possible, and take an observation there. He found himself unable to proceed

There is a point of the property of themselve to

further in that direction, and took an observation, where the barometer stood at 19.401; attached thermometer 50°, in the gap. Carson, who had gone over to him, succeeded in reaching one of the snowy summits of the main ridge, whence he saw the peak towards which all our efforts had been directed, towering eight or ten hundred feet into the air above him. In the mean time, finding myself grow rather worse than better, and doubtful how far my strength would carry me, I sent Basil Lajeunesse, with four men,

back to the place where the mules had been left.

We were now better acquainted with the topography of the country, and I directed him to bring back with him, if it were in any way possible, four or five mules, with provisions and blankets. With me were Maxwell and Ayer; and after we had remained nearly an hour on the rock, it became so unpleasantly cold, though the day was bright, that we set out on our return to the camp, at which we all arrived safely, struggling in one after the other. I continued ill during the afternoon, but became better towards sundown, when my recovery was completed by the appearance of Basil and four men, all mounted. The men who had gone with him had been too much fatigued to return, and were relieved by those in charge of the horses; but in his powers of endurance Basil resembled more a mountain goat than a man. They brought blankets and provisions, and we enjoyed well our dried meat and a cup of good coffee. We rolled ourselves up in our blankets, and, with our feet turned to a blazing fire, slept soundly until morning.

August 15.—It had been supposed that we had finished with the mountains; and the evening before, it had been arranged that Carson should set out at daylight, and return to breakfast at the Camp of the Mules, taking with him all but four or five men, who were to stay with me and bring back the mules and instruments. Accordingly, at the break of day they set out. With Mr. Preuss and myself remained Basil Lajeunesse, Clément Lambert, Janisse, and Descoteaux. When we had secured strength for the day by a hearty breakfast, we covered what remained, which was enough for one meal, with rocks, in order that it might be safe from any marauding bird; and, saddling our mules, turned our faces once more towards the peaks. This time we determined to proceed quietly and cautiously, deliberately resolved to accomplish our object if it were within the compass of human We were of opinion that a long defile which lay to the left of yesterday's route would lead us to the foot of the main peak. Our mules had been refreshed by the fine grass in the little ravine at the Island camp, and we intended to ride up the defile as far as possible, in order to husband out strength for the main ascent. Though this was a fine passage, still it was a defile of the most rugged mountains known, and we had many a rough and steep slippery place to cross before reaching the end. In this place the sun rarely shone; snow lay along the border of the small stream which flowed through it, and occasional icy passages made the footing of the mules very insecure, and the rocks and ground were moist with the trickling waters in this spring of mighty rivers. We soon had the satisfaction to find ourselves riding along the huge wall which forms the central summits of the chain. There at last it rose by our sides, a nearly perpendicular wall of granite, terminating 2,000 to 3,000 feet above our heads in a serrated line of broken, jagged cones. We rode on until we came almost immediately below the main peak, which I denominated the Snow peak, as it exhibited more snow to the eye than any of the neighboring summits. Here were three small lakes of a green color, each of perhaps a thousand yards in diameter, according the Island ter 70°.

We ma above the loose to g wonderft sharp fra these the rarely ma divested o ascent. but climb to fail. : 4 from the From this worn a pa a light thi our toes t of comb which the rock, had rapidly. strength; no remain

mounting the face o Putting in getting small vall a short til step would feet below with a gra foot of and width, wit fied the fir his turn; precarious We mount in a crevi flag waved animal life ness the m on the mir.

the stillnes

plete, we t

we were s

winging hi

men.

where the

meter stood no had gone of the main nad been diim. In the oubtful how four men,

country, and ossible, four faxwell and it became so n our return ter the other. ds sundown, sil and four en too much horses; but goat than a well our dried our blankets, morning.

th the mounon should set Aufes, taking nd bring back they set out. ent Lambert, r the day by ough for one rauding bird; ds the peaks. , deliberately ass of human he left of yes-Dur mules had nd camp, and b husband our ge, still it was many a rough this place the stream which g of the mules the trickling satisfaction 10 ntral summits endicular wall a serrated line t immediately as it exhibited

. Here were sand yards in

diameter, and apparently very deep. These lay in a kind of chasm; and, according to the barometer, we had attained but a few hundred feet above the Island lake. The barometer here stood at 20.450, attached thermometer 70°.

We managed to get our mules up to a little bench about a hundred feet above the lakes, where there was a patch of good grass, and turned them loose to graze. During our rough ride to this place, they had exhibited a wonderful surefootedness. Parts of the defile were filled with angular, sharp fragments of rock, three or four and eight or ten feet cube; and among these they had worked their way, leaping from one narrow point to another. rarely making a false step, and giving us no occasion to dismount. Having divested ourselves of every unnecessary encumbrance, we commenced the ascent. This time, like experienced travellers, we did not press ourselves, but climbed leisurely, sitting down so soon as we found breath beginning to fail. At intervals we reached places where a number of springs gushed from the rocks, and about 1,800 feet above the lakes came to the snow line. From this point our progress was uninterrupted climbing. Hitherto I had worn a pair of thick moccasins, with soles of purfleche; but here I put on a light thin pair, which I had brought for the purpose, as now the use of our toes became necessary to a further advance. I availed myself of a sort of comb of the mountain, which stood against the wall like a buttress, and which the wind and the solar radiation, joined to the steepness of the smooth rock, had kept almost entirely free from snow. Up this I made my way rapidly. Our cautious method of advancing in the outset had spared my streagth; and, with the exception of a slight disposition to headache, I felt no remains of vesterday's illness. In a few minutes we reached a point where the buttress was overhanging, and there was no other way of surmounting the difficulty than by passing around one side of it, which was the face of a vertical precipice of several hundred feet.

Putting hands and feet in the crevices between the blocks, I succeeded in getting over it, and, when I reached the top, found my companions in a small valley below. Descending to them, we continued climbing, and in a short time reached the crest. I sprang upon the summit, and another step would have precipitated me into an immense snow field five hundred feet below. To the edge of this field was a sheer icy precipice.; and then, with a gradual fall, the field sloped off for about a mile, until it struck the foot of another lower ridge. I stood on a narrow crest, about three feet in . width, with an inclination of about 20° N. 51° E. As soon as I had gratified the first feelings of curiosity, I descended, and each man ascended in his turn; for I would only allow one at a time to mount the unstable and precarious slab, which it seemed a breath would hurl into the abyss below. We mounted the barometer in the snow of the summit, and, fixing a ramrod in a crevice, unfurled the national flag to wave in the breeze where never flag waved before: During our morning's ascent, we had met no sign of animal life, except the small sparrow-like bird already mentioned. A stillness the most profound and a terrible solitude forced themselves constantly on the mind as the great features of the place. Here, on the summit, where the stillness was absolute, unbroken by any sound, and the solitude complete, we thought ourselves beyond the region of animated life; but while we were sitting on the rock, a solitary bee (bromus, the humble bee) cam winging his flight from the eastern valley, and lit on the knee of one of the

A DESCRIPTION IN LOS TO ST

It was a strange place, the icy rock and the highest peak of the Rocky

the tent of the second that without

mountains, for a lover of warm sunshine and flowers; and we pleased ourselves with the idea that he was the first of his species to cross the mountain barrier—a solitary pioneer to foretell the advance of civilization. I believe that a moment's thought would have made us let him continue his way unharmed; but we carried out the law of this country, where all animated nature seems at war; and, seizing him immediately, put him in at least a fit place—in the leaves of a large book, among the flowers we had collected on our way. The barometer stood at 18.293, the attached thermometer at 44°: giving for the elevation of this summit 13.570 feet above the Gulf of Mexico, which may be called the highest flight of the bee. It is certainly the highest known flight of that insect. From the description given by Mackenzie of the mountains where he crossed them, with that of a French officer still farther to the north, and Colonel Long's measurements to the south, joined to the opinion of the oldest traders of the country, it is presumed that this is the highest peak of the Rocky mountains. The day was sunny and bright, but a slight shining mist hung over the lower plains, which interfered with our view of the surrounding country. On one side we overlooked innumerable lakes and streams, the spring of the Colorado of the Gulf of California; and on the other was the Wind river valley, where were the heads of the Vellowstone branch of the Missouri; far to the north, we just could discover the snowy heads of the Trois Tetons, where were the sources of the Missouri and Columbia rivers; and at the southern extremity of the ridge, the peaks were plainly visible, among which were some of the springs of the Nebraska or Platte river. Around us, the whole scene had one main striking feature, which was that of terrible convulsion. Parallel to its length, the ridge was split into chasms and fissures; between which rose the thin lofty walls, terminated with slender minarets and columns, which is correctly represented in the view from the camp on Island lake. According to the barometer, the little crest of the wall on which we stood was three thousand five hundred and seventy feet above that place, and two thousand seven hundred and eighty above the little lakes at the bottom, immediately at our feet. Our camp at the Two Hills (an astronomical station) bore south 3° east, which, with a bearing afterward obdined from a fixed position, enabled us to locate the peak. The bearing of the Trois Tetons was north 50° west, and the direction of the central ridge of the Wind river mountains south 39° east. The summit rock was gneiss, succeeded by signific gneiss. Signific and feldspar succeeded in our descent to the snow line, where we found a feldspathic granite. I had remarked that the noise produced by the explosion of our pistols had the usual degree of loudness, but was not in the least prolonged, expiring almost instantaneously. Having now made what observations our means afforded, we proceeded to descend. We had accomplished an object of laudable ambition, and beyond the strict order of our instructions. We had climbed the loftiest peak of the Rocky mountains, and looked down upon the snow a thousand feet below, and, standing where never human foot had stood before, felt the exultation of first explorers. It was about 2 o'clock when we left the summit; and when we reached the bottom, the sun had already sunk behind the wall, and the day was drawing to a close. It

would have been pleasant to have lingered here and on the summit longer; but we hurried away as rapidly as the ground would permit, for it was an TRAL CHAI z 0 ₹ z o B J 3 0 c z > of the Rocky e pleased ourthe mountain n. I believe e his way unanimated nan at least a fit had collected ermometer at e the Gulf of It is certainly ion given by t of a French ements to the itry, it is pre-The day was lower plains, On one side e Colorado of valley, where to the north, , where were southern exwhich were us, the whole e convulsion. es; between minarets and he camp on vall on which ve that place, lakes at the lls (an astrofterward ob-The bearing the central nit rock was succeeded in anite: I had tols had the expiring als our means an object of ctions. We oked down ever human was about 2 tom, the sun a close. It nmit longer;

or it was an



object to rehe next he we read inn which orange grogrant air; turbed. Ithe fatigue of rejoining cold stent

cold, slept
August
our way le in a few m or a thous
of the cou
rough as i
A concour destitute o all kept gr brilliant flo nincent sce selves vivi we reached tempted the found a pi furnished 1 on, and rea well. No

In the coremedy. I gelman's be done its pa August

and the fi our anima homeward Two Butte

morning, a in bloom, a of the plai where the Water, ha

In the chalt on the around the restored to kind of te August

'Independe

object to regain our party as soon as possible, not knowing what accident

the next hour might bring forth.

We reached our deposite of provisions at nightfall. Here was not the inn which awaits the tired traveller on his return from Mont Blanc, or the orange groves of South America, with their refreshing juices and soft fragrant air; but we found our little cache of dried meat and coffee undisturbed. Though the moon was bright, the road was full of precipices, and the fatigue of the day had been great. We therefore abandoned the idea of rejoining our friends, and lay down on the rock, and, in spin of the

cold, slept soundly.

August 16.—We left our encampment with the daylight. We saw on our way large flocks of the mountain goat looking down on us from the cliffs. At the crack of a rifle, they would bound off among the rocks, and in a few minutes make their appearance on some lofty peak, some hundred or a thousand feet above. It is needless to attempt any further description of the country; the portion over which we travelled this morning was rough as imagination could picture it, and to us seemed equally beautiful. A concourse of lakes and rushing waters, mountains of rocks naked and destitute of vegetable earth, dells and ravines of the most exquisite beauty, all kept green and fresh by the great moisture in the air, and sown with brilliant flowers, and every where thrown around all the glory of most magnincent scenes: these constitute the features of the place, and impress themselves vividly on the mind of the traveller. It was not until 11 o'clock that we reached the place where our animals had been left, when we first attempted the mountains on foot. Near one of the still burning fires we found a piece of meat, which our friends had thrown away, and which furnished us a mouthful—a very scanty breakfast. We continued directly on, and reached our camp on the mountain lake at dusk. We found all well. Nothing had occurred to interrupt the quiet since our departure, and the fine grass and good cool water had done much to re-establish our animals. All heard with great delight the order to turn our faces homeward; and toward sundown of the 17th, we encamped again at the Two Buttes.

In the course of this afternoon's march, the barometer was broken past remedy. I regretted it, as I was desirous to compare it again with Dr. Engelman's barometers at St. Louis, to which mine were referred; but it

done its part well, and my objects were mainly fulfilled.

August 19.—We left our camp on Little Sandy river about 7 in the morning, and traversed the same sandy, undulating country. The air was filled with the turpentine scent of the various artemisias, which are now in bloom, and, numerous as they are, give much gayety to the landscape of the plains. At 10 o'clock, we stood exactly on the divide in the pass, where the wagon road crosses, and, descending immediately upon the Sweet Water, halted to take a meridian observation of the sun. The latitude was 42° 24′ 32″.

In the course of the afternoon we saw buffalo again, and at our evening halt on the Sweet Water the roasted ribs again made their appearance around the fires; and, with them, good humor, and laughter, and song, were restored to the camp. Our coffee had been expended, but we now made a kind of tea from the roots of the wild cherry tree.

August 23.—Yesterday evening we reached our encampment at Rock Independence, where I took some astronomical observations. Here, not

unmindful of the custom of early travellers and explorers in our country. I engraved on this rock of the Far West a symbol of the Christian faith. Among the thickly inscribed nan es, I made on the hard granite the impression of a large cross, which I covered with a black preparation of India rubber, well calculated to resist the influence of wind and rain. It stands amidst the names of many who have long since found their way to the

grave, and for whom the huge rock is a giant gravestone.

One George Weymouth was sent out to Maine by the Earl of Southampton, Lord Arundel, and others; and in the narrative of their discoveries, he says: "The next day, we ascended in our pinnace that part of the river which lies more to the westward, carrying with us a cross-a thing never omitted by any Christian traveller-which we erected at the ultimate end of our route." This was in the year 1605; and in 1842 I obeyed the feeling of early travellers, and left the impression of the cross deeply engraved on the vast rock one thousand miles beyond the Mississippi, to which discoverers have given the national name of Rock Independence.

In obedience to my instructions to survey the river Platte, if possible, I had determined to make an attempt at this place. The India-rubber boat was filled with air, placed in the water, and loaded with what was necessary for our operations; and I embarked with Mr. Preuss and a party of When we had dragged our boat for a mile or two over the sands, I abandoned the impossible undertaking, and waited for the arrival of the party, when we packed up our boat and equipage, and at 9 o'clock were again moving along on our land journey. We continued along the valley on the right bank of the Sweet Water, where the formation, as already described, consists of a grayish micaceous sandstone, and fine-grained con-glomerate, and marl. We passed over a ridge which borders or constitutes the river hills of the Platte, consisting of huge blocks, sixty or eighty feet cube, of decomposing granite. The cement which united them was probably of easier decomposition, and has disappeared and left them isolate, and separated by small spaces. Numerous horns of the mountain goat were lying among the rocks; and in the ravines were cedars, whose trunks were of extraordinary size. From this ridge we descended to a small open plain at the mouth of the Sweet Water, which rushed with a rapid current into the Platte, here flowing along in broad, tranquil, and apparently deep tream, which seemed, from its suroid appearance, to be considerably swollen. I obtained here some autronomical observations, and the afternoon was spent in getting our boat ready for navigation the next day.

August 24.—We started before sunrise, intending to breakfast at Goat island. I had directed the land party, in charge of Bernier, to proceed to this place, where they were to remain, should they find no note to apprize them of our having passed. In the event of receiving this information, they were to continue their route, passing by certain places which had been designated. Mr. Preuss accompanied me, and with us were five of my best men, viz: C. Lambert, Basil Lajennesse, Honoré Ayot, Benoist, and Descoteaux. Here appeared no scarcity of water, and we took on board, with various instruments and baggage, provisions for ten or twelve days. We paddled down the river rapidly, for our little craft was light as a duck on the water; and the sun had been some time risen, when we heard before as a hollow roar, which we supposed to be that of a fall, of which we had heard a vague rumor, but whose exact locality no one had been able to describe to us. We were approaching a ridge, through which the river passes

hy a place ing a piece which, in t between pe each other which foan the mouth 300 feet, an out them, tl the river m walls of the to the eye, this, the me soon in wat bringing her cañon. Hei backed by tl Trunks of tr marks, show The ridge w the water ha ridges and h from the sun over many o nowhere a fa 20 or 25 feet season of floo great rise, an passage in a teen years pr self, Mr. Fitz valuable carg lieved would this cañon, w have been a ridge, and I d first attempte with so much obliged to let the boatmen. had fallen fro river to an or raised the war in a fall; and the contracte made of wood her elasticity

In this way feet of smooth our success, i. so delighted

to leap over t

ur country, istian faith. ite the imon of India It stands way to the

l of Southdiscoveries, part of the ss—a thing he ultimate obeyed the deeply en-Mississippi, dependence. possible, I rubber boat was necesl a party of the sands, I rival of the 'clock were the valley already degrained conconstitutes eighty feet was probaisolate, and goat were runks were open plain current into rently deep onsiderably the afteret day.

ast at Goat proceed to apprize iformation, in had been five of my enoist, and on board, reive days, as a duck eard before the we had able to deliver passes

hy a place called "cañon," (pronounced kanyon,) a Spanish word, signifying a piece of artillery, the barrel of a gun, or any kind of tube; and which, in this country, has been adopted to describe the passage of a river between perpendicular rocks of great height, which frequently approach each other so closely overhead as to form a kind of tunnel over the stream, which foams along below, half choked up by fallen fragments. Between the mouth of the Sweet Water and Goat island, there is probably a fall of 300 feet, and that was principally made in the cañons before us; as, without them, the water was comparatively smooth. As we neared the ridge, the river made a sudden turn, and swept squarely down against one of the walls of the canon with a great velocity, and so steep a descent, that it had, to the eye, the appearance of an inclined plane. When we launched into this, the men jumped overboard, to check the velocity of the boat, but were soon in water up to their necks, and our boat ran on; but we succeeded in bringing her to a small point of rocks on the right, at the mouth of the cañon. Here was a kind of elevated sand beach, not many yards square, backed by the rocks, and around the point the river swept at a right angle. Trunks of trees deposited on jutting points 20 or 30 feet above, and other marks, showed that the water here frequently rose to a considerable height. The ridge was of the same decomposing granite already mentioned, and the water had worked the surface, in many places, into a wavy surface of ridges and holes.' We ascended the rocks to reconnoitre the ground, and from the summit the passage appeared to be a continued cataract foaming over many obstructions, and broken by a number of small falls. We saw nowhere a fall answering to that which had been described to us as having 20 or 25 feet; but still concluded this to be the place in question, as, in the season of floods, the rush of the river against the wall would produce a great rise, and the waters, reflected squarely off, would descend through the passage in a sheet of foam, having every appearance of a large fall. Eighteen years previous to this time, as I have subsequently learned from himself, Mr. Fitzpatrick, somewhere above on this river, had embarked with a valuable cargo of beaver. Unacquainted with the stream, which he believed would conduct him safely to the Missouri, he came unexpectedly into this cañon, where he was wrecked, with the total loss of his furs. It vould have been a work of great time and labor to pack our baggage across the ridge, and I determined to run the cañon. We all again embarked, and at first attempted to check the way of the boat; but the water swept through with so much violence that we narrowly escaped being swamped, and were obliged to let her go in the full force of the current, and trust to the skill of the boatmen. The dangerous places in this canon were where huge rocks had fallen from above, and hemmed in the already narrow pass of the river to an open space of three or four and five feet. These obstructions raised the water considerably above, which was sometimes precipitated over in a fall; and at other places, where this dam was too high, rushed through the contracted opening with tremendous violence. Had our boat been made of wood, in passing the narrows she would have been staved; but her elasticity preserved her unhurt from every shock, and she seemed fairly to leap over the falls.

In this way we passed three cataracts in succession, where, perhaps 100 feet of smooth water intervened; and, finally, with a shout of pleasure at our success, issued from our tunnel into the open day beyond. We were so delighted with the performance of our boat, and so confident in her

powers, that we would not have hesitated to leap a fall of ten feet with her. We put to shore for breakfast at some willows on the right bank, immediately below the mouth of the canon; for it was now 8 o'clock, and we had been working since daylight, and were all wet, fatigued, and hungry. While the men were preparing breakfast, I went out to reconnoitre. The view was very limited. The course of the river was smooth, so far as I could see; on both sides were broken hills; and but a mile or two below was another high ridge. The rock at the mouth of the canon was still the decomposing granite, with great quantities of mica, which made a very

glittering sand.

We re-embarked at 9 o'clock, and in about twenty minutes reached the next cañon. Landing on a rocky shore at its commencement, we ascended the ridge to reconnoitre. Portage was out of the question. So far as we could see, the jagged rocks pointed out the course of the cañon, on a winding line of seven or eight miles. It was simply a narrow, dark chasm in the rock; and here the perpendicular faces were much higher than in the previous pass, being at this end two to three hundred, and further down, as we afterwards ascertained, five hundred feet in vertical height. vious success had made us bold, and we determined again to run the cañon. Every thing was secured as firmly as possible; and having divested our selves of the greater part of our clothing, we pushed into the stream. save our chronometer from accident, Mr. Preuss took it, and attempted to proceed along the shore on the masses of rock, which in places were piled up on either side; but, after he had walked about five minutes, every thing like shore disappeared, and the vertical wall came squarely down into the water. He therefore waited until we came up. An ugly pass lay before us. We had made fast to the stern of the boat a strong rope about fifty feet long; and three of the men clambered along among the rocks, and with this rope let her down slowly through the pass. In several places high rocks lay scattered about in the channel; and in the narrows it required all our strength and skill to avoid staving the boat on the sharp points. In one of these, the boat proved a little too broad, and stuck fast for an instant, while the water flew over us; fortunately, it was but for an instant, as our united strength forced her immediately through. The water swept overboard only a sextant and a pair of saddlebags. I caught the sextant as it passed by me; but the saddlebags became the prey of the whirlpools. We reached the place where Mr. Preuss was standing, took him on board, and, with the aid of the boat, put the men with the rope on the succeeding pile of rocks. We found this passage much worse than the previous one, and our position was rather a bad one. To go back, was impossible; before us, the cataract was a sheet of foam; and shut up in the chasm by the rocks, which, in some places, seemed almost to meet overhead, the roar of the water was deafening. We pushed off again; but, after making a little distance, the force of the current became too great for the men on shore, and two of them let go the rope. Lajeunesse, the third man, hung on, and was jerked headforemost into the river from a rock about twelve feet high; and down the boat shot like an arrow, Basil following us in the rapid current, and exerting all his strength to keep in mid channel—his head only seen occasionally like a black spot in the white foam. How far we went, I do not exactly know; but we succeeded in turning the boat into an eddy below. "'Cré Dieu," said Basil Lajeunesse, as he arrived immediately after us, "Jacrois bien que j'ai nagé un demi mile." He had owed his life to his skill as a swimmer; and I determined to take

him and the ty other end in s paddles in our again we com shot past fall a We became fly ing to the exci boat song. believe, in the immediately at Three of my n and save some that I had not and I landed or Mr. Preuss had below; and a l On the opposite was in the act and who could " lache pas, che mourir avant generosity in thi ered with floati of clothing; and instruments, wh circle, and the l a moment, I.fel record of the jo ometrical observ indulge in regre thing from the w signs, (for nothi operations. Of was my double withdrowning to Mr. Preuss and with a paddle in the cañon. She difficulty. In a continued for al

proceed in the p
Here the wal
rocks from above
feet above the su
ter found its way
been recovered, withe notes and inciscattered astrono
sun, and our baro
journals containe
tious which had I
notes, were all the

et with her,
hk, immediand we had
nd hungry,
joitre. The
so far as I
two below
was still the
ade a very

reached the we ascended So far as we , on a windrk chasm in than in the her down, as . Our prein the cañon. ivested ourstream. To attempted to es were piled s, every thing own into the lay before us. fty feet long; vith this rope ocks lay scatour strength of these, the nile the water ited strength nly a sextant me; but the place where of the boat, Ve found this s rather a bad as a sheet of

aces, seemed
We pushed
rrent became
Lajeunesse,
river from a
arrow, Basil
h to keep in
in the white
eded in tumajeunesse, as
demi mile."
nined to take

him and the two others on board, and trust to skill and fortune to reach the other end in safety. We placed ourselves on our knees, with the short paddles in our hands, the most ekilful boatman being at the bow; and again we commenced our rapid descent. We cleared rock after rock, and shot past fall after fall, our little boat seeming to play with the cataract. We became flushed with success, and familiar with the danger; and, yielding to the excitement of the occasion, broke forth together into a Canadian boat song. Singing, or rather shouting, we dashed along; and were, I believe, in the midst of the chorus, when the boat struck a concealed rock immediately at the foot of a fall, which whirled her over in an instant. Three of my men could not swim, and my first feeling was to assist them, and save some of our effects; but a sharp concussion or two convinced me that I had not yet saved myself. A few strokes brought me into an eddy, and I landed on a pile of rocks on the left side. Looking around, I saw that Mr. Preuss had gained the shore on the same side, about twenty yards below; and a little climbing and swimming soon brought him to my side. On the opposite side, against the wall, lay the boat bottom up; and Lambert was in the act of saving Descoteaux, whom he had grasped by the hair, and who could not swim; "Luche pas," said he, as I afterward learned, "luche pas, cher frère.." "Crains pas," was the reply, "Je m'en vais mourir avant que de te lâcher." Such was the reply of courage and generosity in this danger. For a hundred yards below, the current was covered with floating books and boxes, bales of blankets, and scattered articles of clothing; and so strong and boiling was the stream, that even our heavy instruments, which were all in cases, kept on the surface, and the sextant, circle, and the long black box of the telescope, were in view at once. For a moment, I felt somewhat disheartened. All our books-almost every record of the journey-our journals and registers of astronomical and barometrical observations—had been lost in a moment. But it was no time to indulge in regrets; and I immediately set about endeavoring to save something from the wreck. Making ourselves understood as well as possible by signs, (for nothing could be heard in the roar of waters,) we commenced our operations. Of every thing on board, the only article that had been saved was my double barrelled gun, which Descoteaux had caught, and clung to withdrowning tenacity. The men continued down the river on the left bank. Mr. Preuss and myself descended on the side we were on; and Lajeunesse, with a paddle in his hand, jumped on the boat alone, and continued down the cañon. She was now light, and cleared every bad place with much less difficulty. In a short time, he was joined by Lambert; and the search was continued for about a mile and a half, which was as far as the boat could proceed in the pass.

Here the walls were about five hundred feet high, and the fragments of rocks from above had choked the riverinto a hollow pass, but one or two feet above the surface. Through this and the interstices of the rock, the water found its way. Favored beyond our expectations, all of our registers had been recovered, with the exception of one of my journals, which contained the notes and incidents of travel, and topographical descriptions, a number of scattered astronomical observations, principally meridian altitudes of the sun, and our barometrical register west of Laramie. Fortunately, our other journals contained duplicates of the most important barometrical observations which had been taken in the mountains. These, with a few scattered notes, were all that had been preserved of our meteorological observations.

In addition to these, we saved the circle; and these, with a few blankers,

constituted every thing that had been rescued from the waters.

The day was running rapidly away, and it was necessary to reach Goat island, whither the party had preceded us, before night. In this uncertain country, the traveller is so much in the power of chance, that we became somewhat uneasy in regard to them. Should any thing have occurred, in the brief interval of our separation, to prevent our rejoining them, our situation would be rather a desperate one. We had not a morsel of provisionsour arms and ammunition were gone-and we were entirely at the mercy of any straggling party of savages, and not a little in danger of starvation, We therefore set out at once in two parties. Mr. Preuss and myself on the left, and the men on the opposite side of the river. Climbing out of the cañon, we found ourselves in a very broken country, where we were not yet able to recognise any locality. In the course of our descent through the canon, the rock, which at the upper end was of the decomposing granite. changed into a varied sandstone formation. The hills and points of the ridges were covered with fragments of a yellow sandstone, of which the strata were sometimes displayed in the broken ravines which interrupted our course, and made our walk extremely fatiguing. At one point of the cañon the red argillaceous sandstone rose in a wall of five hundred feet, surmounted by a stratum of white sandstone; and in an opposite ravine a column of red sandstone rose, in form like a steeple, about one hundred and fifty feet high. The scenery was extremely picturesque, and, notwithstanding our forlorn condition, we were frequently obliged to stop and admireit Our progress was not very rapid. We had emerged from the water half naked, and, on arriving at the top of the precipice, I found myself with only one moccasin. The fragments of rock made walking painful, and I was frequently obliged to stop and pull out the thorns of the cactus, here the prevailing plant, and with which a few minutes' walk covered the bottom of my feet. From this ridge the river emerged into a smiling prairie, and, descending to the bank for water, we were joined by Benoist. The rest of the party were out of sight, having taken a more inland route. We crossed the river repeatedly—sometimes able to ford it, and sometimes swimming climbed over the ridges of two more cañons, and towards evening reached the cut, which we here named the Hot Spring gate. On our previous visit in July, we had not entered this pass, reserving it for our descent in the boat; and when we entered it this evening, Mr. Preuss was a few hundred feet in advance. Heated with the long march, he came suddenly upon a fine bold spring gushing from the rock, about ten feet above the river Eager to enjoy the crystal water, he threw himself down for a hasty draught, and took a mouthful of water almost boiling hot. He said nothing to Benoist, who laid himself down to drink; but the steam from the water arrested his eagerness, and he escaped the hot draught. We had no thermometer to ascertain the temperature, but I could hold my hand in the water just long enough to count two seconds. There are eight or ten of these springs, discharging themselves by streams large enough to be called runs. A loud hollow noise was heard from the rock, which I supposed to be produced by the fall of the water. The strata immediately where they issue is a fine white and calcareous sandstone, covered with an incrustation of common salt. Leaving this Thermopylæ of the west, in a short walk we reached the red ridge which has been described as lying just above Goat Island. Ascending this, we found some fresh tracks and a button, which showed that the other men had already arr the ridge, respo on the island; buffalo standing among the peop we could find, days I have eve

August 25.—
the articles whi
mare which we
she served us w
subsequent part
reached Cache
terred our depo
way out, and,
night at the force

August 27.—
ner on the 27th as if the hard w face, so much of the Platte was bars. We reac sence of forty-t The fortieth day Indians, which was mong the hills, piece, which we the joy of a ho seemed so far of

On the morni at the fort, and was glorious wi brilliant bloom. characteristic pl or six were kil proving our proastronomical ob

We halted fo Sioux Indians, in the Platte w sands, with som the seacoast; the among which We crossed and, whenever bluffs that came our way along quent quicksan way the cache river, we reach ber, our old end Our cache of the

ew blankets.

o reach Goat his uncertain we became occurred, in em, our situprovisionsat the mercy of starvation. myself on the g out of the ve were not cent through osing granite. points of the

of which the 1 interrupted point of the nundred feet, osite ravine a hundred and otwithstand. and admire it e water half self with only and I was frehere the prehe bottom of

irie, and, de-The rest of We crossed swimmingning reached previous visit scent in the few hundred enly upon a e the river. asty draught, thing to Bewater arrestthermometer ater just long

springs, dis-A loud holduced by the ne white and salt. Leav. the red ridge cending this, ne other men had already arrived. A shout from the man who first reached the top of the ridge, responded to from below, informed us that our friends were all on the island; and we were soon among them. We found some pieces of buffalo standing around the fire for us, and managed to get some dry clothes among the people. A sudden storm of rain drove us into the best shelter we could find, where we slept soundly, after one of the most fatiguing days I have ever experienced.

August 25.—Early this morning Lajeunesse was sent to the wreck for the articles which had been saved, and about noon we left the island. The mare which we had left here in July had much improved in condition, and she served us well again for some time, but was finally abandoned at a subsequent part of the journey. At 10 in the morning of the 26th we reached Cache camp, where we found every thing undisturbed. We disinterred our deposite, arranged our carts which had been left here on the way out, and, travelling a few miles in the afternoon, encamped for the

night at the ford of the Platte.

August 27 .- At midday we halted at the place where we had taken dinner on the 27th of July. The country which, when we passed up, looked as if the hard winter frosts had passed over it, had now assumed a new face, so much of vernal freshness had been given to it by the late rains. The Platte was exceedingly low-a mere line of water among the sandbars. We reached Laramie fort on the last day of August, after an absence of forty-two days, and had the pleasure to find our friends all well. The fortieth day had been fixed for our return; and the quick eyes of the Indians, who were on the lookout for us, discovered our flag as we wound among the hills. The fort saluted us with repeated discharges of its single piece, which we returned with scattered volleys of our small arms, and felt the joy of a home reception in getting back to this remote station, which seemed so far off as we went out.

On the morning of the 3d of September we bade adieu to our kind friends at the fort, and continued our homeward journey down the Platte, which was glorious with the autumnal splendor of innumerable flowers in full and brilliant bloom. On the warm sands, among the helianthi, one of the characteristic plants, we saw great numbers of rattlesnakes, of which five or six were killed in the morning's ride. We occupied ourselves in improving our previous survey of the river; and, as the weather was fine, astronomical observations were generally made at night and at noon.

"We halted for a short time on the afternoon of the 5th with a village of Sioux Indians, some of whose chiefs we had met at Laramie. The water in the Platte was extremely low; in many places, the large expanse of sands, with some occasional stunted trees on the banks, gave it the air of the seacoast; the bed of the river being merely a succession of sandbars, among which the channel was divided into rivulets a few inches deep. We crossed and recrossed with our carts repeatedly and at our pleast re; and, whenever an obstruction barred our way, in the shape of precipitous bluffs that came down upon the river, we turned directly into it, and made our way along the stindy bed, with no other inconvenience than the frequent quicksands, which greatly fatigued our animals. Disinterring on the way the cache which had been made by our party when they ascended the river, we reached without accident, on the evening of the 12th of September, our old encampment of the 2d of July, at the junction of the forks. Our cache of the barrel of pork was found undisturbed, and proved a seasonable addition to our stock of provisions. At this place I had determined to make another attempt to descend the Platte by water, and accordingly spent two days in the construction of a bull boat. Men were sent out on the evening of our arrival, the necessary number of bulls killed, and their skins brought to the camp. Four of the best of them were strongly sewed together with buffalo sinew, and stretched over a basket frame of willow. The seams were then covered with ashes and tallow, and the boat left ex. posed to the sun for the greater part of one day, which was sufficient to dry and contract the skin, and make the whole, work solid and strong. It had a rounded bow, was eight feet long and five broad, and drew with four men about four inches water. On the morning of the 15th we embarked in our hide boat, Mr. Preuss and myself, with two men. We dragged her over the sands for three or four miles, and then left her on a bar, and abandoned entirely all further attempts to navigate this river. The names given by the Indians are always remarkably appropriate; and certainly none was ever more so than that which they have given to this stream-"the Nebraska, or Shallow river." Walking stoadily the remainder of the day, a little before dark we overtook our people at their evening camp, about twenty-one miles below the junction. The next morning we crossed the Platte, and continued our way down the river bottom on the left bank, where we found an excellent plainly beaten road.

On the 18th we reached Grand island, which is fifty-two miles long, with an average breadth of one mile and three-quarters. It has on it some small eminences, and is sufficiently elevated to be secure from the annual floods of the river. As has been already remarked, it is well timbered, with an excellent soil, and recommends itself to notice as the best point for a mili-

tary position on the Lower Platte.

On the 22d we arrived at the village of the Grand Pawnees, on the right bank of the river, about thirty miles above the mouth of the Loup fork. They were gathering in their corn, and we obtained from them a very wel-

come supply of vegetables.

The morning of the 24th we reached the Loup fork of the Platte. At the place where we forded it, this stream was four hundred and thirty yards broad, with a swift current of clear water; in this respect, differing from the Platte, which has a yellow muddy color, derived from the limestone and marl formation, of which we have previously spoken. The ford was difficult, as the water was so deep that it ceme into the body of the carts, and we reached the opposite bank after repeated attempts, ascending and descending the bed of the river in order to avail ourselves of the bars. We encamped on the left bank of the fork, in the point of land at its junction with the Platte. During the two days that we remained here for astronomical observations, the bad weather permitted us to obtain but one good observation for the latitude—a meridian altitude of the sun, which gave for the latitude of the mouth of the Loup fork, 41° 22′ 11″.

Five or six days previously, I had sent forward C. Lambert, with two mento Bellevue, with directions to ask from Mr. P. Sarpy the gentleman in charge of the American Company's establishment at that place, the aid of his carpenters in constructing a boat, in which I proposed to descend the Missouri. On the afternoon of the 27th we met one of the men, who had been despatched by Mr. Sarpy with a welcome supply of provisions and a very kind note, which gave us the very gratifying intelligence that our boat was in rapid progress. On the evening of the 30th we encamped in an almost impense

trable undergro confluence with to our reckoni twenty from F

From the jun merous islands, ing, as well as the exception of erally without with a profusion the remaining the floods. The except where is occupied by of two and a holdents of grouning to traveller which accompa

October 1 .feeling of pleas posite side of residence; und the pleasure of boat on the sto ternoon of the horses, carts, at tion at Bellevu with ten oars, I the morning of tions at the mo the trading pos above. On on veying and ske ularly at night operations on t Louis, Missour ults, on the m St. Louis, the city by steamb of Washington

Very respec

trable undergrowth on the left bank of the Platte, in the point of land at its confluence with the Missouri-three hundred and fifteen miles, according to our reckoning, from the junction of the forks, and five hundred and twenty from Fort Laramie.

From the junction we had found the bed of the Platte occupied with numerous islands, many of them very large, and all well timbered; possessing, as well as the bottom lands of the river, a very excellent soil. With the exception of some scattered groves on the banks, the bottoms are generally without timber. A portion of these consist of low grounds, covered with a profusion of fine grasses, and are probably inundated in the spring; the remaining part is high river prairie, entirely beyond the influence of the floods. The breadth of the river is usually three-quarters of a mile, except where it is enlarged by islands. That portion of its course which is occupied by Grand island has an average breadth, from shore to shore, of two and a half miles. The breadth of the valley, with the various accidents of ground-springs, timber, and whatever I have thought interesting to travellers and settlers—you will find indicated on the larger map which accompanies this report.

October 1.—I rose this morning long before daylight, and heard with a feeling of pleasure the tinkling of cow bells at the settlements on the opposite side of the Missouri. Early in the day we reached Mr. Sarpy's residence; and, in the security and comfort of his hospitable mansion, felt the pleasure of being again within the pale of civilization. We found our boat on the stocks; a few days sufficed to complete her; and, in the afternoon of the 4th, we embarked on the Missouri. All our equipagehorses, carts, and the materiel of the camp-had been sold at public auction at Bellevue. The strength of my party enabled me to man the boat with ten oars, relieved every hour; and we descended rapidly. Early on the morning of the 10th, we halted to make some astronomical observations at the mouth of the Kansas, exactly four months since we had left the trading post of Mr. Cyprian Chouteau, on the same river, ten miles above. On our descent to this place, we had employed ourselves in surveying and sketching the Missouri, making astronomical observations regularly at night and at midday, whenever the weather permitted. These operations on the river were continued until our arrival at the city of St. Louis, Missouri, on the 17th; and will be found, imbodied with other reults, on the map and in the appendices which accompany this report. At St. Louis, the sale of our remaining effects was made; and, leaving that city by steamboat on the 18th, I had the honor to report to you at the city of Washington on the 29th of October.

Very respectfully, sir, your obedient servant,

J. C. FREMONT. 2d Lieut. Corps of Topographical Engineers.

e sent out on led, and their rongly sewed ne of willow, boat left exsufficient to d strong. It d drew with 15th we em. o men. We left her on a is river. The ate; and cergiven to this the remaint their evenlext morning er bottom on d. es long, with it some small

d determined

d accordingly


nt for a milion the right B Loup fork. a very wel-

innual floods

ered, with an

Platte. At ed and thirty ect, differing om the limen. The ford body of the s, ascending the bars. d at its juneed here for tain but one sun, which

ith two men, an in charge f his carpen-Aissouri. On despatched kind note, vas in rapid ost impene-



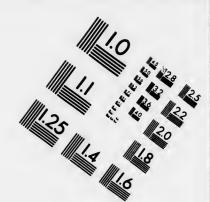
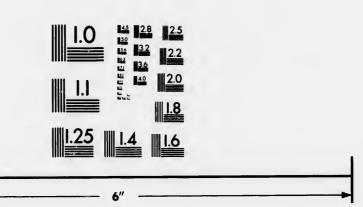



IMAGE EVALUATION TEST TARGET (MT-3)



Photographic Sciences Corporation

23 WEST MAIN STREET WEBSTER, N.Y. 14580 (716) 872-4503

STATE OF THE STATE



EXPED

CATALOGUE OF PLANTS

COLLECTED

BY LIEUTENANT FRÉMONT,

IN HIS

EXPEDITION TO THE ROCKY MOUNTAINS.

BY JOHN TORREY.

The colle circumstance the Kansas r effected in ca horseback, ar of the expedi mens. Besid pressing dutie large a collect Frémont, I re the Kansas on continued its over the upper though the wh deposite of san on reaching th sandy. The r was the charac

Crossing over two hundred a mouth to the g is rich, well tir asters, were he specimens colle ago in my acco Mr. Geyer also figured by Sir way to the Swe to Laramic rive The valley of th abundant. On country resembl (sunflower.) fork, the format latter place, that and then occurr Frémont arrived Above Laramie' with a variety of ter, and fine con

PREFACE.

The collection of plants submitted to me for examination, though made under unfavorable circumstances, is a very interesting contribution to North American botany. From the mouth of the Kansas river to the "Red Buttes," on the North fork of the Platte, the transportation was effected in carts; but from that place to and from the mountains, the explorations were made on horseback, and by such rapid movements, (which were necessary, in order to accomplish the objects of the expedition,) that but little opportunity was afforded for collecting und drying botanical specimens. Besides, the party was in a savage and inhospitable country, sometimes annoyed by Indians. and frequently in great distress from want of provisions; from which circumstances, and the many pressing duties that constantly engaged the attention of the commander, he was not able to make so large a collection as he desired. To give some general idea of the country explored by Lieutenant Frémont, I recapitulate, from his report, a brief sketch of his route. The expedition left the mouth of the Kansas on the 10th of June, 1842, and, proceeding up that river about one hundred miles, then continued its course generally along the "bottoms" of the Kansas tributaries, but sometimes passing over the upper prairies. The soil of the river t ttoms is always rich, and generally well timbered: though the whole region is what is called a prairie country. The upper prairies are an immense deposite of sand and gravel, covered with a good, and, very generally, a rich soil. Along the road, on reaching the little stream called Sandy creek, (a tributary of the Kansas,) the soil became more sandy. The rock formations of this region are limestone and sandstone. The amorpha canescens was the characteristic plant; it being in many places as abundant as the grass.

Crossing over from the waters of the Kansas, Lieutenant Frémont arrived at the Great Platte, two hundred and ten miles from its junction with the Missouri. The valley of this river, from its mouth to the great forks, is about four miles broad, and three hundred and fifteen miles jong. It is rich, well timbered, and covered with luxuriant grasses. The purple liatris scariosa, and several asters, were here conspicuous features of the vegetation. I was pleased to recognise, among the specimens collected near the forks, the fine large-flowered asclepias, that I described many years ago in my account of James's Rocky Mountain Plants, under the name of A. speciosa, and which Mr. Geyer also found in Nicollet's expedition. It seems to be the plant subsequently described and figured by Sir W. Hooker, under the name of A. Douglasii. On the Lower Platte, and all the way to the Sweet Water, the showy cleome integrifolia occurred in abundance. From the Forks to Laramic river, a distance of about two hundred miles, the country may be called a sandy one. The valley of the North fork is without timber; but the grasses are fine, and the herbaceous plants abundant. On the return of the expedition in September, Lieutenant Fremont says the whole country resembled a vast garden; but the prevailing plants were two or three species of helianthus, (sunflower.) Between the main forks of the Platte, from the junction, as high up as Laramie's fork, the formation consisted of marl, a soft earthy limestone, and a granite sandstone. At the latter place, that singular leguminous plant, the kentrophyta montana of Nuttall was first seen. and then occurred at intervals to the Sweet Water river. Following up the North fork, Lieutenant Fremont arrived at the mouth of the Sweet Water river, one of the head waters of the Platte. Above Laramie's fork to this place, the soil is generally sandy. The rocks consist of limestone. with a variety of sandstones, (yellow, gray, and red argillaceous,) with compact gypsum or alabaster, and fine conglomerates.

The route along the North fork of the Platte afforded some of the best plants in the collection. The senecio rapifolia, Nutt., occurred in many places, quite to the Sweet Weter; lippia (zapania) cuneifolia (Tort. in James's plants, only known before from Dr. James's collection:) cercocarpus parvifolius, Nutt.; criogonum parvifolium, and cospitosum, Nutt.; shepherdia argentea, Nutt., and geranium Fremontii, a new species, (near the Red Buttes,) were found in this part of the journey. In saline soils, on the Upper Platte, near the mouth of the Sweet Water, were collected several interesting Chenopoliaces, one of which was first discovered by Dr. James, in Long's expedition; and although it was considered as a new genus, I did not describe it, owing to the want of the ripe fruit. It is the plant doubtfully referred by Hooker, in his Flora Boreali Americana, to Batis. He had seen the male flowers only. As it is certainly a new genus, I have dedicated it to the excellent commander of the expedition, as a well-merited compliment for the services he has rendered North American botany.

The Sweet Water valley is a sandy plain, about one hundred and twenty miles long, and generally about five miles broad; bounded by ranges of granitic mountains, between which the valley formation consists, near the Devil's gate, of a grayish micaceous sandstone, with marl and white clay. At the encampment of August 5th-6th, there occurred a fine white argillaceous sandstone, a course sandstone or pudding-stone, and a white calcareous sandstone. A few miles to the west of that position, Lieutenant Frémont reached a point where the sandstone rested immediately upon the granite, which, thenceforward, along his line of route, alternated with a compact mica slate.

Along the Sweet Water, many interesting plants were collected, as may be seen by an examination of the catalogue; I would, however, mention the curious anothera Nuttaliii, Torr. and Gr.; eurotia lanata, Mocq.; (Diotis lanata, Pursha,) which seems to be distinct from E. ceratoides; thermopsis montana, Nutt.; gilia pulchella, Dougl.; senecio spartioides, Torr. and Gr.; a new species, and four or five species of wild currants, (ribes irriguum, Dougl., &c.) Near the mouth of the Sweet Water was found the plantago eriophora, Torr., a species first described in my Dr. James's Rocky Mountain Plants. On the upper part, and near the dividing ridge, were collected several species of castilleja; pentetemon micrantha, Nutt.; several gentians; the pretty little androsace occidentalis, Nutt.; solidago incana, Torr. and Gr.; and two species of eriogonum, one of which was new.

On the 8th of August, the exploring party crossed the dividing ridge or pass, and found the soil of the plains at the foot of the mountains, on the western side, to be sandy. From Laramic's fork to this point, different species of artemisia were the prevailing and characteristic plants; occupying the place of the grasses, and filling the air with the odor of camphor and turpentine. Along Little Sandy, a tributary of the Colorado of the West, were collected a new species of phace (P. digitala,) and parnassia fimbriata.

On the morning of the 10th of August, they entered the defiles of the Wind river mountains, a spur of the Rocky mountains, or northern Andes, and among which they spent about eight days. On the borders of a lake, embosomed in one of the defiles, were collected sedum rhodiola, DC., (which had been found before, south of Kotzebue's sound, only by Dr. James;) senecio hydrophilus, Nutt.; Vaccinium uliginosum; betula glandulosa, and B. occidentalis, Hook.; eleagnus argenteu, and shepherdia Cunadensis. Some of the higher peaks of the Wind river mountains rise one thousand feet above the limits of perpetual snow. Lieutenant Frémont, attended by four of his men, ascended one of the loftiest peaks on the 15th of August. On this he found the snow line twelve thousand five hundred feet above the level of the sea. The vegetation of the mountains is truly alpine, embracing a considerable number of species common to both hemispheres, as well as some that are peculiar to North America. Of the former, Lieutenant Frémont collected pleum alpinum; oxyria reniformis; Veronica alpina; several species of salix; carex atrata; C. panicea; and, immediately below the line of perpetual congelation, silene acaulis, and polemonium carulcum, β Hook. Among the alpine plants peculiar to the western hemisphere, there were found oreophila myrtifulia, Nutt.; aquil gia cœrulea, Torr.; pedicularis surrecta, Benth.; pulmonaria ciliata, James; silene Drummondii, Hook.; menzicsia empetriformis, potentilla gracilis, Dougl.; several species of Nutt.; senecie Mx.; the last arnica angust troximoides, T Hook.

The expediti route as that by the Lower Plan

As the plant
North America
in that work.
report of the ex
and comparison
which I have ju

NEW YORK,

collection.
(zapania)
arpus partea, Nutt.,
part of the
re collected
in Long's
to the want
Americana,
dedicated it

vices he has

and genh the valley
l and white
s sandstone,
to the west
diately upon
nica slate.
an examinarr. and Gr.;
. cerutoides;
Gr.; a new
ar the mouth
d in my Dr.
yere collected

ound the soil aramie's fork; occupying Along Little ca' (P. digi-

pretty little eriogonum,

mountains, a eight days. odiola, DC., io hydrophiz.; eleagnus er mountains nded by four nd the snow ne mountains eres, as well lected pleum C. panicea; n cœruleum, nd oreophila aria ciliata, Dougl. ; several species of pinus; frasera speciosa, Hook.; dodecatheon dentatum, Hook.; phlox muscoides, Nutt.; senecio Fremontii, n. sp., Torr. and Gr.; four or five asters, and vaccinium myrtilloides, Mx.; the last seven or eight very near the snow line. Lower down the mountain were found arnica angustifulia, Vahl.; senecio triangularis, Hook.; S. subnudus, DC.; macrorhynchus troximoides, Torr. and Gr.; helianthella uniflora, Torr. and Gr.; and linosyris viscidiflora, Hook.

The expedition !eft the Wind river mountains about the 18th of August, returning by the same route as that by which it ascended, except that it continued its course through the whole length of the Lower Platte, arriving at its junction with the Missouri on the 1st of October.

As the plants of Lieutenant Frémont were under examination while the last part of the Flora of North America was in the press, nearly all the new matter relating to the Composite was inserted in that work. Descriptions of a few of the new species were necessarily omitted, owing to the report of the expedition having been called for by Congress before I could finish the necessary analyses and comparisons. These, however, will be inserted in the successive numbers of the work to which I have just alluded.

JOHN TORREY.

New York, March, 1843.

Clematis Virginiane Ranunculus scelerats R. cymbalaria, (Pur Aquilegia exrulea, (Actea rubra, (Bigel Thalictrum Cornuti T. megacarpum, n.

Menispermum Cana

Berberis aquifolium,

Argemone Mexicana

Nasturtium palustre, Erysimum cheiranthe E. asperum, (Nutt.) Pachypodium, (Thely Platte. September Vesicaria didymocarp July 30.

Braya, n. sp. Wind Lepidium ruderale, (

Cleome integrifolia, (July 2, August 21. Polanisia trachyspern

Polygala alba, (Nutt.

Parnassia fimbriata, (

Arenavia congesta, (N Silene Drummondii, (S. acaulis, (Linn.)

CATALOGUE OF PLANTS.

CLASS I .- EXOGENOUS PLANTS.

RANUNCULACEÆ.

Clematis Virginiana, (Linn.) Valley of the Platte. June, July.
Ranunculus sceleratus, (Linn.) Valley of the Sweet Water river. August 18-20.
R. cymbalaria, (Pursh.) Upper Platte. July 31, August.
Aquilegia carulea, (Torr.) Wind river mountains. August 18-16.
Acta rubra, (Bigel.) Upper Platte. August 26-31.
Thalictrum Cornuti, (Linn.) Platte.
T. megacarpum, n. sp. Upper Platte. August 26-31.

MENISPERMACEÆ.

. .1

- 11

Menispermum Canadense, (Linn.) Leaves only. On the Platte.

BERBERIDACEÆ.

Berberis aquifolium, (Torr. and Gr.) Wind xiver mountains. August 13-16.

PAPAVERACEÆ.

Argemone Mexicana & albiflora, (DC.) Forks of the Platte. July 2.

CRUCIFERÆ.

Nasturtium palustre, (DC.) Black hills of the Platte. July 26, August. Erysimum cheiranthoides, (Linn.) Black hills. July 23.

E. asperum, (Nutt.) South fork of the Platte. July 4.

Pachypodium, (Thelypodium, Endl. Gen. p. 876,) integrifolium, (Nutt.) North fork of the Platte. September 4. Var. with longer pods. With the preceding.

Venearia didymocarpa, (Hook.) Leaves only. North fork of the Platte, above the Red Buttes. July 30.

Braya, n. sp. Wind river mountains, near the limits of perpetual snow. August 15.

Lepidium ruderale, (Linn.) On the Platte. June 29.

CAPPARIDACEÆ.

Cleone integrifolia, (Torr. and Gr.) From the Lower Platte nearly to the mountains. June 29, July 2, August 21.
 Polanisia trachysperma, β (Torr. and Gr.) Black hills of the Platte. July 23.

POLYGALACEÆ.

Polygala alba, (Nutt.) P. Beyrichii, (Torr. and Gr.) Forks of the Platte. July 2.

DROSERACE Æ.

Parnassia fimbriata, (Banks.) Little Sandy creek, defiles of the Windriver mountains. Aug. 8.

CARYOPHYLLACE Æ.

Arenavia congesta, (Nutt.) Highest parts of the Wind river mountains. August 13-16.

Silene Drummondii, (Hook.) With the preceding.

S. acaulis, (Linn.) Wind river mountains, at the limits of perpetual snow.

PORTULACACEÆ.

Jalinum parviflorum, (Nutt.) Little Blue river of the Kansas. June 26

CATALLINACEZE

Linum rigidum, (Pursh.) North fork of the Platte. July 8.

L. perenne, (Linn.) Black hills to the Sweet Water of the Platte. August 2-31.

GERANIACEÆ.

Geranium Fremontii, n. sp. Black hills. August 26-31.

OXALIDACEÆ.

Oxalis stricta, (Linn.) On the Kansas. June.

ANACARDIACEÆ.

Rhus trilobata, (Nutt.) Red Buttes. July 29.

MALVACEÆ.

Malva pedata, (Torr. and Gr.) Big Blue river of the Kansas. June 21.

M. involucrata, (Torr. and Gr) Little Blue river of the Kansas. June 23.

Sida coccinea, (DC.) Little Blue river to the south fork of the Platte. June 22, July 4.

VITACE.

Vitis riparia, (Michx.) Grand island of the Platte. September 19.

ACERACEÆ.

Negundo aceroides, (Monch.) On the lower part of the Platte.

CELASTRACEÆ.

Oreophila myrtifolia, (Nutt.) Summit of the Wind river mountains. August 13-14.

RHAMNACEÆ.

Ceanothus velutinus, (Dougl.) With the preceding.

C. Americanus, var. sanguineus. C. sanguineus, (Pursh.) On the Platte.

C. mollissimus, n. sp. Near the Kansas river. June 19.

LEGUMINOSÆ.

Lathyrus linearis, (Nutt.) On the Platte, from its confluence with the Missouri to Fort Larame.

September 2-30.

Amphicarpæa monoica, (Torr. and Gr.) North fork of the Platte. September 4.

Apios tuberosa, (Mœnch.) Forks of the Platte. September 13.

Glycyrhiza lepidota, (Pursh.) From near the Kansas river to the Black hills of the Platte. June 21, July 25.

Psoralea floribunda, (Nutt.) Forks of the Platte. July 2.

P. campestris, (Nutt.?) and a more glabrous variety. With the preceding. July 2.

P. lanceolata, (Pursh.) Black hills of the Platte. July 24.

P. argophylla, (Pursh.) Little Blue river. June 23.

P. tenuiflora, (Pursh.) (no flowers.) Forks of the Platte. September 12.

Petalostemon violaceum, (Michx.) Big Blue river of the Kansas, &c. June 21.

P. candidum, (Michx.) Red Buttes. July 29.

Amorpha fruticosa, (Linn.) From the Lower Platte to the mountains. August 8, September 19.

A. canescens, (Nutt.) Kansas and Lower Platte rivers. June 19, September 20.

Lespedeza capitata, (Michx.) Mouth of the Platte. September 30.

Desmodium acuminatum, (DC.) Little Blue river of the Kansas. June 22.

Astragalus gracili A. mollissimus, ('

A. hypoglottis, (L. Oxytropis Lamber 20, July 2.

O. Plattensis, (Nu Phaca astragalina

P. clegans, (Hook)
P. (Orophaca) dig

P. lovgifolia, (Nu

Kentrophyta mont

Lupinus leucophys 4-21.

L. ornatus, (Doug Baptisia leucantha Thermopsis montar

Cassia chamæcrista Schrankia uncinata

Darlingtonia brach

Cerasus Virginian Cercocarpus purvif Purshia tridentata, Geum Virginianum Sibbaldia procumbe Potentilla gracilis,

P. diversifolia, (L.
P. sericea, B glavra

P. fruticosa, (Line P. anserina, (Linn

P. arguta, (Pursh. August 28.

Rubus strigosus, (1 Amclanchier diversi Rosa blanda, (Ait.) R. foliolosa, (Nutt.

Epilobium coloratu E. spicatum, (Lan

Enothera albicauli.

E. Missouriensis,

E. trichocalyx, (N

C. serrulata, (Nut

Œ. rhombibetala, (

E. biennis, (Linn.

E. (Taraxia) Nut

Œ. Drummondii,

Gaura coccinca, (N June 26, July 4. Astragalus gracilis, (Nutt.) Forks of the Platte. July 2.

A. moll'ssimus, (Torr.) Valley of the Platte. June 29.

A. hypoglottis, (Linn.) Sweet Water of the Platte. August 5.

Oxytropis Lumbertii, (Pursh.) Big Blue river of the Kansas to the forks of the Platte. June 20, July 2.

O. Plattensis, (Nutt) (no flowers.) Goat island of the Upper Platte. July 31.

Phyca astragalina, (DC.) Highest summits of the Wind river mountain. August 15.

P. clerans, (Hook.) var. ? Gont island of the Upper Platte. July 31.

P. (Orophaca) digitata, n. sp. Little Sandy river. August 8.

P. longifolia, (Nutt.) (leaves only.) Wind river mountains. August 12-17.

Kentrophyta montanu, (Nutt.) Laramie river to the Sweet Water. July 14, August 5.

Lapinus leucophyllus, (Lindt.) Wind river mountains, and Sweet Water of the Platte. August 4-21.

L. ornatus, (Dougl.) L. leucopsis, (Agardh.) With the preceding.

Baptisia leucantha, (Torr. and Gr.) Kansas river.

Thermopsis montana, (Nutt.) Sweet Water river. August 5.

C. ssia chamæcrista, (Linn.) Mouth of the Platte. September 30.

Schrankia uncinata, (Willd.) Kansas and Platte rivers. June 19, September.

Darlingtonia brachypoda, (DC.) On the Platte. September 17.

ROSACEÆ

Cerasus Virginianu, (Torr. and Gr.) Upper north fork of the Platte. July 30.

Cercocarpus parvifolius, (Nutt.) Bitter creek, north fork of the Platte. July 22.

Parshia tridentata, (DC.) Sweet Water river, &c. August 12, September.

Geum Virginianum, (Linn.) Kansas river. June 20.

Sibbaldia procumbens, (Linn.) Wind river mountains, near perpetual snow. August 13-14.

Potentilla gracilis, (Dougl.) With the preceding.

P. diversifolia, (Lehm.) Sweet Water of the Platte to the mountains. August 4-15.

P. sericea, & glabrata, (Lehin.) With the preceding.

P. fraticosa, (Linn.) With the preceding.

P. anserina, (Linn.) Black hills of the Platte. July 26-31.

P. arguta, (Pursh.) Little Blue river of the Kansas, and Black hills of the Platte. June 23, August 28.

Rubus strigosus, (Michx.) Defiles of the Wind river mountains. August 12-17.

Amelanchier diversifolia, var. alnifelia, (Torr. and Gr.) Sweet Water of the Platte. August 5.

Rosa blanda, (Ait.) Lower Platte.

R. foliolosa, (Nutt.) var. leiocurpa. With the preceding.

ONAGRACEÆ.

Epilobium coloratum, (Muhl.) Black hills of the Platte to the Sweet Water river. Aug. 4-31.

E. spicatum, (Lam.) From the Red Buttes to the Wlnd river mountains. August 13-31.

Enothera albicaulis, (Nutt.) North fork of the Platte. July 14.

E. Missouriensis, (Sims.) Big Blue river of the Kansas. June 19-20.

E. trichocalyx, (Nutt.) North fork of the Platte. July 30.

E. serrulata, (Nutt.) On the Kansas and Platte. June, July 14.

E. rhombibetala, (Nutt.) On the Platte. September 18-20.

E. biennis, (Linn.) Black hills to the Sweet Water river. July 23, August 4.

E. (Turaxia) Nuttullii, (Torr. and Gr.) Upper part of the Sweet Water.

C. speciosa, (Nutt) Big Blue river of the Kansus. June 19-20.

C. Drummondii, (Hook. ?) Black hills. July 26.

Gaura coccinca, (Nutt.) Var. ! Little Blue river of the Kansas, and south fork of the Platte.

June 26, July 4.

July 4.

3-14.

Fort Laranie.

e Platte. June

September 19.

LOASAGEÆ.

Mentzelia nuda, (Torr. and Gr.) North fork of the Platte. July 14.

GROSSULACEÆ.

Ribes cereum, (Lindl.) Sweet Water of the Platte. August 2-4.

R. lacustre, (Poir.) With the preceding. β leaves deeply lobed. R. echinatum, (Dougl.) Perhaps a distinct species.

R. irriguum, (Dougl.) With the preceding.

CAUTACEÆ.

Opuntia Missouriensis, (DC.) Forks of the Platte. July 2.

CRASSULACEÆ.

Sedum rhodiolo, (DC.) On a lake in Wind river mountains. August 12-17.

UMBELLIFERÆ.

Heracleum lanatum, (Michx.?) Leaves only. The leaves are more glabrous than in the ordinary form of the plant. Alpine region of the Wind river mountains.

Polytania Nuttallii, (DC.) On the Kansas. June 20.

Sium? incisum, n. sp. Stem sulcate; segments of the leaves distant, deeply incised or pinnatified; the lower teeth or divisions often elongated and linear. North fork of the Platte. July 12.

Edosmia Gardineri, (Torr. and Gr.) Without fruit.

Cicuta maculuta, (Linn.) Lower Platte.

Musenium tenuifolium, (Nutt.) Alpine region of the Wind river mountains.

CORNACEÆ.

Cornus stolonifera, (Michx.) On a lake in the Windriver mountains. August 12-17. C. circinata, (L'Her.) On the Platte.

CAPRIFOLIACEÆ.

Symphoricarpus occidentalis, (R. Brown.) North fork of the Platte. July 10, August 31. S. vulgaris, (Michx.) Defiles of the Wind river mountains. August 18-14.

RUBIACEÆ.

Galium boreals, (Linn.) Upper part of the North fork of the Platte. August 12-31. COMPOSITÆ.

Vernonia fasciculuta, (Michx.) On the Platte.

Liatris scariosa, (Willd.) Lower part of the Platte. September 27.

L. spicala, (Willd.) North fork of the Platte. September 4.

L. squarrosa, var. intermedia, (DC.) A small form of the plant. On the Platte.

L. punctata, (Hook.) Black hills of the Platte. August 29.

Brickellia grandiflora, (Nutt.) North fork of the Platte.

Aster integrifolius, (Nutt.) Base of the Wind river mountains.

A. adscendens, (Lindl.) Wind river mountains. Var. Fremontii, with the preceding. The highest summits to the limits of perpetual snow. August 16.

A. lævis, (Linn.) North fork of the Platte.

A. Novi-Belgii, (Linn.) Sweet Water of the Platte. August 22.

A. cordifolius, (Linn.) Lower Platte.

A. multiflorus, β (Torr. and Gr.) Upper Platte, &c.

A. falcatus, (Lindl.) Black hills to the Sweet Water. July 30, August.

A. laxifolius; (Nees.) On the Platte, from its mouth to the forks. September 12-30.

oblongifolius, (Nut Novæ-Angliæ, (Lin andinus, (Nutt.) glacialis, (Nutt.) salsuginostis, (Rich elegans, (Torr. and glaucus, (Torr. and ieteria viscosa, (Nutt. coronopifolia, (Nutt pulverulenta, (Nutt. rigeron Canadense, (part of September to J bellidiastrum, (Nut nacranthum, (Nutt. glubellum, (Nutt.) strigosum, (Muhl.) utierrezia euthamia, blidago rigida, (Linn. Missouriensis, (Nutt. speciosa (Nutt.) U rirga-aureo, (Linn.) height of 7,000 feet to incana, (Torr. and G gigantea, (Linn.) va Linosyris graveolens, (1 . viscidiflora, (Hook.) plopappus spinulosus, Prindelia squarrosa, (D 22-Aug. 21. Chrysopsis hispida, (H . mollis, (Nutt.) Wi a axillaris, (Pursh.) ranseria discolor, (Nu epachys columnaris, (ukamorrhiza sagittata chanthus petiolaris, (Maximiliani, (Schre elianthella uni flora, (orcopsis tinctoria, (Nu osmidium gracile, (To idens connuta, (Muhl. ymenopappus corimbo ctinella grandi flora, (

chillea millefolium, (1

Irlemisia biennis, (Wi

cana, (Pursh.) W

tridentata, (Nutt.)

filifolia, (Torr.) S

Canadensis, (Michx

Ludoviciana, (Nutt.

frigida, (Willd.)

Dougi.) Per-

the ordinary

or pinnatified;

July 12.

-17.

gust 81.

ding. The

allongifolius, (Nutt.) Lower Platte, &c. Nova-Anglia, (Linn.) Lower Platte to the Wind river mountains. Aug. 18-Sept. 24. andinus, (Nutt.) Near the snow fine of the Wind river mountains. Aug. 18. glacialis, (Nutt.) With the preceding. sulsuginosus, (Richards.) With the preceding. elegans, (Torr. and Gr.) Wind river mountains. glaucus, (Torr. and Gr.) With the preceding. Bieleria viscosa, (Nutt.) On the Platte. coronopifolia, (Nutt.) With the preceding. pulverulenta, (Nutt.) Near D. sessiliflora. With the preceding. rigeron Canadense, (Linn.) On the Platte, from near its mouth to the Red Battes. Jaktes part of September to July 30. bellidiastrum, (Nutt.) On the Platte. macranthum, (Nutt.) With the preceding. glubellum, (Nutt.) With the preceding. strigosum, (Muhl.) With the preceding. ulierrezia euthamiæ, (Torr. and Gr.) Laramio river, Upper North fork of the Platte. Sept 3. lidago rigida, (Linn.) North fork of the Platte. Missouriensis, (Nutt.) Fort Laramie, North fork of the Platte. July 22, to the mountains. speciosa (Nutt.) Upper Platte. rirga-aurea, (Linn.) var. multiradiato, (Torr. and Gr.) Wind river mountain, "from the height of 7,000 feet to perpetual snow. incana, (Torr. and Gr.) Sweet Water river. gigantea, (Linn.) var. β. From the Platte to the mountains. inosyris graveolens, (Torr. and Gr.) Sweet Water river. Aug. 20. viscidiflora, (Hook.) Upper Platte. . plopappus spinulosus, (DC.) Fort Laramie, North fork of the Platte. Sept. 3. Frindelia squarrosa, (Dunal.) Upper North fork of the Platte, and on the Sweet Water. July 22-Aug. 21. thrysopsis hispida, (Hook.) On the Platte. 6. mollie, (Nutt.) With the preceding. Too near C. folioso, (Nutt.) a axillaris, (Pursh.) Sweet Water river. Aug. 3. ranseria discolor, (Nutt.) Near the Wind river mountains. epachys columnaris, (Torr. and Gr.) Little Blue river of the Kansas. June 26. ukamorrhiza sagittata, (Nutt.) Wind river mountains. chanthus petiolaris, (Nutt.) Black hills of the Platte. July 26. Maximiliani, (Schrad.) With the preceding. lelianthella uni flora, (Torr. and Gr.) Wind river mountains. Corcopsis tinctoria, (Nutt.) On the Platte. osmidium gracile, (Torr. and Gr.) Upper Platte. lidens connuta, (Muhl.) With the preceding. lymenopuppus corimbosus, (Torr. and Gr.) With the preceding. dinella grandi flora, (Torr. and Gr.) n. sp. Wind river mountains. chillea millefolium, (Linn.) A. lanosa, (Nutt.) Upper Platte to the mountains. Irlemisia biennis, (Willd.) On the Platte. d. cana, (Pursh.) Without flowers. With the preceding. tridentata, (Nutt.) On the Sweet Water, near the mountains. filifolia, (Torr.) South fork of the Platte, and North fork, to Laramie river. July 4-Sept. 3. Canadensis, (Michx.) With the preceding. Ludoviciana, (Nutt.) Black hills of the Platte. July 26.

frigida, (Willd.) Black hills to the mountains.

A. Lewisii, (Torr. and Gr ?) No flowers. On the Platte.

Stephanomeria runcinaln, (Nutt.) Upper Platte.

Gnaphalium uliginosum, (Linn.) Var. foliin angustioribus. Sweet Water river.

G. palustre, (Nutt.) β. (Torr. and Gr.) With the preceding.

Arnica angustifidia, (Vahl.) A. fulgens, (Pursh.) Defiles of the Wind river mountains, from 7,000 feet and upwards. August 13-14.

Senecio triangularis, (Hook.) B. (Torr. and Gr.) With the preceding.

S. subnudus, (DC.) With the preceding.

S. Fremontii, (Torr. and Gr.) n. sp. Highest parts of the mountains, to the region of perpetual snow. Aug. 15.

S. rapifolius, (Nutt.) North fork of the Platte and Sweet Water.

S. lanceolatus, (Torr. and Gr.) n. sp. With the preceding.

S. hydrophilus, (Nutt.) On a lake in the Wind river mountains. Aug. 12-17.

S. spartivides, (Torr. and Gr.) n. sp. Sweet Water river. Aug. 21.

S. filifolius, (Nutt.) & Fremontii, (Torr. and Gr.) Lower Platte.

Cacalia tuberose, (Nutt.) Upper Platte.

Tetrudymia inermis, (Nutt) Sweet Water river, from its mouth to the highest parts of the Will river mountains

Cirsium altissimum, (Spreng.) Lower Platte.

Crepis glauca, (Hook.) Upper Platte.

Macrorhynchus (stylopappus) troximoides, (Terr. and Gr.) Defiles of the Wind river mountains
Aug. 13-14.

Mulgedium pulchellum, (Torr. and Gr.) Black hills of the Platte. July 25 31.

Lygodesmia juncea, (Don.) Upper Platte.

Troximon parviflorum, (Nutt.) Sweet Water river, near the mountains.

LOBELIACEÆ.

Lobelia spicata, (Lam.) On the Lower Platte. June 28.

L. siphilitica, (Linn.) North fork of the Platte. Sept. 4.

CAMPANULACEÆ.

Campanula rotundifolia, (Linn.) Lower Platte.

Specularia amplexicaulus, (DC.) Little Blue river of the Kansas.

ERICACEÆ.

Phyllodoce empetriformis, (D. Don.) Defiles of the Wind river r untains. Aug. 13-16.

Vaccinium myrtilloides, (Hook.) Wind river mountains, in the vicinity of perpetual saw.

Aug. 15.

V. uliginosum, (Linn.) With the preceding.

Arion aphylos uva-ursi, (Spreng.) On a lake in the mountains. Aug. 12-17.

PRIMULACEÆ.

Dodecntheon dentatum, (Hook.) Defiles of the Wind river mountains. Aug. 13-16.

Androsace occidentalis, (Nutt.) Sweet Water river. Aug. 5.

Lysimachia ciliata, (Linn.) Forks of the Platte. July 2.

Glaux maritima, (Linn.) Upper No.th fork of the Platte. July 31.

SCROPHULARIACE Æ.

Orthocarpus luteus, (Nutt.) Sweet Water river. Aug. 5.

Minulus alsinoides, (Benth.) Defiles of the Wind river mountains. Aug. 13-16.

M. Lewisii, (Pursh.) With the preceding,

Castilteja pallida, (Kunth.) Sweet Water river. Aug 8.

c. miniata, (Benti species of this ge Veronica alpinu β, Pentstemon albidu r. cæruleum, (Nu P. micranthum, (Pedicularis surrecte Gerardia longifolia

Orobanche fascicul

t marda fistulosa, Teucrium Canader Lycopus sinuatus, Stachys aspera, (M Scutellaria galericu Mentha Canadonsi Salvia uzurea, (La

Lippia cuncifolia, North fork of the Verbena strictu, (V V. hastata, (Linn.) V. bracteuta, (Micl

Pulmonaria ciliato tiver mountains. Onosmodium molle Batschia Gmelini, Myosotis glomerato

Eutoca sericea, (I

Phacelia leucophyi racemes numero July 30. Peren 8 lines wide; raforming a termi strongly hispid. much exserted; hispid, incomple sced oblong, streleaves being perf whitish strigose

Phlox muscoides, mountains. At P. Hoodii, (Richs P. pilosa, (Nutt.) ter river.

river mountains, from

the region of perpetual

hest parts of the Wind

Wind river mountains

25 31.

Aug. 13-16.

y of perpetual snow.

ug. 13-16.

13-16.

miniata, (Benth.) Wind river mountains. August 13-16. There are two or three other species of this genus in the collection, which I have not been able to determine.

Veronica alpina &, (Hook.) Alpine region of the Wind river mountains.

Pentstemon albidum, (Nutt.) Forks of the Platte. July 2.

P. ceruleum, (Nutt.) South fork of the Platte. July 4.

P. micranthum, (Nutt.) Sources of the Sweet Water, near the mountains. August 7.

Pedicularis surrecta, (Benth.) Defiles of the Wind river mountains. August 13-16. Gerardia longifolia, (Nutt.) Lower Platte. July 22.

OROBANCHACEÆ.

Orobanche fasciculata, (Nutt.) South fork of the Platte. July 4.

LABIATÆ.

Mmarda fistulosa, (Linn.) On the Platte.

Teucrium Canadense, (Linn.) With the preceding.

Lucopus sinuatus, (Ell.) With the preceding.

Stachys aspera, (Michx.) Forks of the Platte. July 2.

Scutellaria galericulata, (Linn.) North of the Platte. July 10.

Mentha Canadensis, (Linn.) With the preceding.

Salvia uzurea, (Lam.) Kansas river and forks of the Platte. June 19-29, July 2.

VERBENACEÆ.

Lippia cuneifolia, Zapania cuncifolia, (Torr., in Ann. Lyc. Nat. Hist. N. York, ii, page 234.) North fork of the Platte. July 12.

Verbena stricta, (Vent.) With the preceding.

V. hastata, (Linn.) With the preceding.

V. bracteata, (Michx.) With the preceding.

BORAGINACEÆ.

Pulmonaria ciliata, (James; Torr. in Ann. Lyc. N. York, ii, page 224.) Defiles in the Wind river mountains. August 13-15.

Onosmodium molle, (Michx.) On the Platte. June 29.

Batschia Gmelini, (Michx.) Little Blue river of the Kansas. June 22.

Myosotis glomerata, (Nutt.) Forks of the Platte. July 2.

HYDROPHYLLACE E.

Eutoca sericea, (Lehm.) Wind river mountains.

Phacelia leucophyllu, n. sp. Whole plant strigosely canescent; leaves elliptical, petiolate entires racemes numerous, scorpioid, densely flowered .- Goat island, upper North fork of the Platte. July 30. Perennial.—Stems branching from the base. Leaves about two inches long, and 6 to 8 lines wide; radical and lower cauline ones on long petioles; the others nearly sessile. Spikes forming a terminal crowded sort of panicle. Flowers sessile, about 3 lines long. Sepals strongly hispid. Corolla one-third longer than the calyx; the lobes short and entire. Stament much exserted; filaments glabrous. Style 2 parted to the middle, the lower part hairy. Ovary hispid, incompletely 2-celled, with 2 ovules in each cell. Capsule, by abortion, one-seededs seed oblong, strongly punctate. Nearly related to P. integrifolia, (Torr;) but differs in the leaves being perfectly entire, the more numerous spikes, one-seeded capsules, as well as in the whitish strigose pubescence of the whole plant.

POLEMONIACEÆ.

Phlox muscoides, (Nutt.) Immediately below the region of perpetual snow, on the Wind river mountains. August 15.

P. Hoodii, (Richards.) North fork of the Platte. July 8.

P. pilosa, (Nutt.) Big Blue river of the Kansas. June 20.

Polemonium carulcum, (Linn., Hook.) Red Buttes on the Upper North fork of the Plate, in mile. (Hook.) Highest parts of the mountains, near perpetual snow. August 13-15.

Gilia (Cantua) longiflora, (Torr.) Sand hills of the Platte. September 16.

G. pulchella, (Dougl.) Upper part of the Sweet Water, near the mountains. August 7-20, G. inconspicua, (Dougl.) Goat island, Upper North fork of the Platte. July 30. This is from the Oregon plant in its fleshy, simply pinnatified leaves, with ovate, obtuse acgments.

CONVOLVULACEZE.

Calystegia sepium, (R. Br.) Forks of the Platte. July 2.

Ipomæa leptophylla, n. sp. Stems branching from the base, prostrate, glabrous, angular, ker lanceolate-linear, very acute, entire, attenuate at the base into a petiole; peduncles I to 34 cred; sepals roundish-ovate, obtuse with a minute mucro.—Forks of the Platte to Lamriver. July 4-September 3. Imperfect specimens of this plant were collected about the source the Canadian, by Dr. James, in Long's expedition; but they were not described in my and of his plants. The root, according to Dr. James, is annual, producing numerous thick trate, but not twining stems, which are two feet or more in length. The leaves are from to four inches long, acute at each end, strongly veined and somewhat coriaceous. Polar an inch or more in length; those towards the extremity of the branches only 1-flowards lower ones bearing 2, 3, and sometimes 4 flowers, which are nearly the size of these of a tegia sepium; and of a purplish color. Sepals appressed, about five lines long. Corollar panulate—funnel form, the tube much longer than the calyx. Stamens inserted near the of the corolla; filaments villous at the base; anthers oblong-linear, large. Style as long a stamens; stigma 2-lobed; the lobes capitate. Overy 2-celled, with two ovules in each cell.

SOLANACEÆ.

Nycterium luteum, (Donn cat.) South fork of the Platte. July 4.

Physalis pubescens, (Willd.) Upper North fork of the Platte. July 23.

P. pumila, (Nutt.) With the preceding.

GENTIANACEÆ.

Gentiana arctophila β densiflora, (Griseb.? in Hook. Fl. Bor. Am. ii, page 61.) Sweet We of the Platte. August 4.

G. affinis, (Griseb.) North fork of the Platte. September 9.

G. pneumonanthe, (Linn.) Luramie river to Little Sandy creek, in the mountains. July August 8.

G. Fremontii, n. sp. Stem branched at the base; branches 1-flowered; leaves ovate, cuspic cartilaginous on the margin, erect; corolla funnel-form; plice small, slightly 2-toothed; stile ovate, at length entirely exserted on its thick stipe.—Wind river mountains.—And Branches several, 2 to 3 inches long, or nearly equal length. Leaves about three lines long, a strong whitish cartilaginous border, shorter than the internodes. Flowers as large as the of G. prestrata, pentamerous. Calyx two-thirds the longth of the corolla; the teeth about third the length of the tube. Plice of the corolla scarcely one-third as long as the lanced lobes. Stamens included; anthers oblong, somewhat cordate at the base. Capsule in middle corolla, and, with its long stipe, resembling a style with a large bilamellate significant of the capsules contained any needs. This species is nearly related to G. protific (Haenk,) and G. humilis, (Stev.,) but the former has spatulate obtuse recurved leaves, and latter entire plice, which are nearly the length of the corolla. In G. humilis, and in the G. squarrosa, (Ledeb.,) the capsule is exserted after discharging the seeds.

Swertia perennis, 3 obtusa, (Hook.) From Laramie river to the Big Buttes.

Frasera speciosa, (Hook.) Defiles of the Wind river mountains. August 13-14.

Lisianthus Russelianus, (Hook.) Lower Platte to the forks. July-September.

Apocynum canna

Asclepias speciosa,
ii, p. 53, t. 142
western expediti
lected by Dr. Ja
A verticillata, (Lin
A. tuberosa, (Linn
Anantherix viridis
Accrates longifolia,
A. angustifolius.

Frazinus platycar

Plantago eriopoda, P. gnaphaloides, (

Chenopodium zoste C. album, (Linn.) Olione canescens, (I the Platte. July Cycloloma platypil, Platte. Septembe Sueda maritima, (M Eurotia Innata, (M August 18-25.

Fremontia, n. gen. terminal aments. ward. Stamens 2, axillary. Périgon obsolete, but in fr ovate; styles thic with the indurated (2 to 3 turns,) gre F. vermicularis. (B the Platte, near th shrub, clothed with 12 lines long and indrical, at first of thers. Anthers v closely adherent, a 3 to 4 lines in dias Lieutenant Fréme Long's expedition

the Lyceum of N

collected on the ba

only the staminate

APOCYNACEÆ.

Apocynum cannabinum, (Linn.) On the Platte.

ASCLEPIADACEÆ.

Asclepias speciosa, (Torr, in Ann. Lyc. N. York, ii, p. 218.—A Douglasii, Hook. Fl. Bor. Amii, p. 53, t. 142.) Forks of the Platte. July 2. Collected also by Mr. Nicollet in his Northwestern expedition. Hooker's plant differs in no essential characters from my A. speciosa, collected by Dr. James in Long's first expedition.

A verticillata, (Linn.) Small variety. With the preceding.

A. tuberosa, (Linn.) Kansas river. June 19.

Anantherix viridis, (Nutt.) Big Blue river of the Kansas. June 20.

Acerates longifolia, (Ell.) Polyotus longifolia. (Nutt.) With the preceding.

A. angustifolius. Polyotus angustifolius. (Nutt) With the preceding.

OLEACEÆ.

Frazinus platycarpa, (Michx.) Leaves only. Lower Platte.

PLANTAGINACEÆ.

Phintago criopoda, (Torr., in Ann. Lyc. N. York, ii, p. 237.) Mouth of the Sweet Water. July 31. P. gnaphaloides, (Nutt.) Little Blue river of the Kansas. June 24.

CHENOPODIACEÆ.

Chenopodium zosterifolium, (Hook,) Platte. ?

C. album, (Linn.) North fork of the Platte. July 12.

Olione canescens, (Mocq. Chenop., p. 74.) Atriplex canescens. (Nutt.) Upper North fork of the Platte. July 26.

Cycloloma platyphylla, (Mocq., l. c. p. 18) Kochia dentata, (Willd.) North fork of the Platte. September 4.

Sueda maritima, (Mocq., l. c. p. 127.) With the preceding.

Eurotia lanata, (Mocq., l. c. p. 81.) Diotis lanata, (Pursh.) Red Buttos to the mountains.

August 18-25.

Fremontial, n. gen. Flowers dictinous, monoccious and? dioicous, heteromorphous. Stam: Fl. in terminal aments. Scales eccentrically peltate, on a short stipe, angular, somewhat cuspidate upward. Stamens 2, 3, and 4 under each scale, naked, assile; anthers oblong. Pist. Fl. solitary, axillary. Perigonium closely adhering to the lower half of the ovary, the border entire, nearly obsolete, but in fruit enlarging into a broad horizontal angular and undulate wing. Ovary ovate; styles thick, divaricate; stigmas linear. Fruit a utriele, the lower two-thirds covered with the indurated callyx, compressed. Seed vertical; integument double. Embryo flat-spiral, (2 to 3 turns,) green; radicle inferior; albumen none.

F. vermicularis. (Batis? vermicularis, Hook.) Fl. Bor. Amer. ii, p. 128. Upper North fork of the Platte, near the mouth of the Sweet Water. July 30. A low glabrous, diffusely branched shrub, clothed with a whitish bark. Leaves alternate, linear, fleshy, and almost semiterete, 6 to 12 lines long and 1 to 2 lines wide. Staminate aments about three-fourths of an including, cylindrical, at first dense, and composed of closely compacted angular scales, covering naked anthers. Anthers very deciduous. Fertile flowers in the axils of the rancal leaves. Calyx closely adherent, and at first with only an obscure border or limb, but at length forming a wing 3 to 4 lines in diameter, resembling that of Salsola. This remarkable plant, which I dedicate to Lieutenant Frémont, was first collected by Dr. James about the sources of the Canadian, (in Long's expedition,) but it was omitted in my account of his plants, published in the Annals of the Lyceum of Natural History. It is undoubtedly the batis? vermicularis of Hooker, (l. c.,) collected on the barren grounds of the Oregon river by the late Mr. Douglas, who found it with only the staminate flowers. We have it now from a third locality, so that the plant must be

k of the Plate, she gust 13-15.

. August 7-20.

aly 30. This dis

rous, angular; les

eduncles 1 to 34

e Platte to Lara

ed about the source

scribed in my acon

numerous thick p

e leaves are from

only 1-flowered;

ze of those of a

long. Corolla or inserted near the

Style as long as

ules in each cell

tuse acgments.

e 61.) Sweet Wi

nountains. July

aves ovate, cusping they 2-toothed; of mountains.—Assume three lines long, were as large as in the teeth about a long as the lanced e. Capsule in med.) exserted quite ge bilamellate signated to G. protte curved leaves, and in the interpretation of the signature of the signature

3. 13–14. widely diffused in the barren regions towards the Rocky mountains. It belongs to the sub-order spirulobeæ of Meyer and Mocquin, but can hardly be referred to either the tribe suædinæ or to salsolæ, differing from both in its diclinous heteromorphous flowers, and also from the latter in its flat-spiral, not cochleate embryo. I I have the way.

"NYCTAGINACE.E. IC. II. III AND INC. INC.

Oxybaphus nyctaginea, (Torr. in James's Rocky Mountain Plants.) Calymenia nyctaginea, (Nutt.) Kansas river, June 20.

Abronia mellifera, (Dougl.) North fork of the Platte, July 7-12.

A. (tripterocalyx) micranthum, n. sp. Viscid and glandularly pubescent; leaves ovate, undulate, obtuse, acute at the base, petiolate; perianth funnel form, 4-lobed at the summit, 3 to 4 androus: achenium broadly 3-winged .- Near the mouth of Sweet Water river. August 1. Annual, Stem diffusely branched from the base, beginning to flower when only an inch high; the branches of the mature plant above a foot long. Leaves 1 to 14 inch in length; petioles about as long as the lamina. Heads axillary. Involucro 5-leaved, 8 to 14-flowered; leaflets ovate, acuminate. Perianth colored, (purplish,) 3 to 4 lines long; lobes semi-ovate, obtuse. Stamens insend in the middle of the tube, unequal; anthers evate, sagittate at the base. Ovary oblong, clothed with the 3-winged base of the calyx; style filiform; stigma filiform-clavate, incurved. Mater achenium about 7 lines long and 4 wide; the wings broad, nearly equal, membranaceous and strongly reticulated. Seed oblong. Embryo conduplicate, involving the deeply 2-parted medy albumen; radicle linear-terete; inner cotyledon abortive! outer one oblong, foliaceous, concare, as long as the radicle. This interesting plant differs from its congeners in its funnel-form pe rianth, 3 to 4 androus flowers, and broadly 3-winged fruit, but I have not been able to compan it critically with other species of abronia. It may prove to be a distinct genus.

POLYGONACEÆ.

Polygonum Persicaria, (Linn.) North fork of the Platte. September ...

P. aviculare, (Linn.) With the preceding.

P. amphibium, (Linn.) Sweet Water river. August 4.

P. viviparum, (Linn.) Black hills. July 26.

Rumex salicifolius, (Weinn.) With the preceding.

Oxyria reniformis, (Hill.) Alpine region of the Wind river mountains. August 13-16.

Eriogonum ovalifolium, (Nutt.) Horse-shoe creek, Upper North fork of the Platte. July 2.

E. cæspitosum, (Nutt.) With the preceding.

E. umbellatum, (Torr.,) in Ann. Lyc. N. Hist. N. York, ii, p. 241. Sweet Water river. Aug. I.

E. Fremontii, n. sp., With the preceding.

E. annuum, (Nutt.) North fork of the Platte. September 4.

'ELEAGNACEÆ.

Shepherdia argentea, (Nutt.) "Grains de bœuf." Upper North fork of the Platte, from the Red Buttes to the mouth of the Sweet Water. August 21-28.

S. Canadensis, (Nutt.) On a lake in the Wind river mountains. August 12-17.

Eleagnus argenteus, (Pursh.) With the preceding.

EUPHORBIACE Æ.

Euphorbia marginata, (Pursh.) Forks of the Platte. September 11.

E. polygonifolia, (Linn.) South fork of the Platte. July 4.

E. corollata, (Linn.) On the Kansas.

E. obtusata, (Pursh.) Little Blue river of the Kansas. July 23.

Pilinophytum capitatum, (Klotsch in Wiegem. Arch., April, 1842.) Croton capitatum, (Michi. Forks of the Platte.

Hendecandra? (Esch.,) multiflora, n. sp.; annual canescent, with stellate pubescence, diceins

stem somewhat dif staminate flowers of the Platte. Se larger leaves. For mond's Texan Col

Salix longifolia, (S. Muhlenbergii, (some from the Pl satisfactorily. Populus tremutoide

P. angustifolia, (T Aug. 21.

P. monilifera, (Ait

Ulmus fulva, (Mich Seltis crassifolia, (N

Betula glandulosa, (B. occidentalis, (Hoo

Pinus rigida, (Linn.) P. undetermined. De P. Lambertiana. L P. (Abies) alba, (Mic P. near balsamea. W Juniperus Virginiana,

Sagittaria sagittifolia,

Platanthera leucophaa, P. hyperborea, (R. Br.) Spiranthes cernua, (Ricl Aplectrum hyemale, (Nu

isyrinchium anceps, (L is Missouriensis, (Nutt. Rhizoma very thick. I ered, terete, 10 inches h the sub-order suædinæ or to the latter in its

-111 nia nyctaginea,

ovate, undulate, 3 to 4 androus; st 1. Annual. igh; the branches les about as long ets ovate, acumi-Stamens inserted y oblong, clothed neurved. Mature embranaceous and ly 2-parted mealy liaceous, concare, its funnel-form pe-

en able to compan

igust 13-16. Platte. July 2.

ater river. Aug. 1.

ne Platte, from the

2-17.

apitatum, (Michr.)

bescence, diecion

stem somewhat diffusely and trichotomously branched; leaves ovate-oblong; petiolate obtuse. entire: staminate flowers on crowded axillary and terminal compound spikes .- Laramic river, North fork of the Platte. September 3-11.-About a foot high. Fructiferous plant unknown. With larger leaves. Forks of the Platte. July 2. This seems to be the same as the plant of Drummond's Texan Collection, III, No. 266.

SALICIACEÆ.

Salix longifolia, (Willd.) On the Platte.

S. Muhlenbergii, (Willd.) With the preceding. Several other species exist in the collectionsome from the Platte, others from the mountains; but I have had no time to determine them satisfactorily.

Populus tremutoides, (Michx.) Lake in the Wind river mountains.

P. angustifolia, (Torr. in Ann. Lyc. N. Hist. of New York, ii, p. 249.) Sweet Water river. Aug. 21.

P. monilifera, (Ait.) Lower Platte.

ULMACEÆ.

Ulmus fulva, (Michx.) Lower Platte. Seltis crassifolia, (Nutt.) With the preceding.

BETULACEÆ.

Betula glandulosa, (Michx.) On a lake in the Wind river mountains. Aug. 12-17. B. occidentalis, (Hook.) With the preceding.

CONIFER.E.

Pinus rigidu, (Linn.) Lower Platte. Without cones. Leaves in threes, about 3 inches long. P. undetermined. Defiles of the Wind river mountains. Aug. 13-14. Between P. strobus and P. Lambertiana. Leaves in 5's, 11 to 2 inches long, rigid. No cones. P. (Abies) alba, (Michx.) With the preceding.

P. near balsamea. With the preceding. Leaves only. Juniperus Virginiana, (Linn.) Lower Platte.

ENDOGENOUS PLANTS.

ALISMACEÆ.

Sagittaria sagittifolia, (Linn.) On the Kansas.

ORCHIDACE Æ.

Platanthera leucophaa, (Lindl.) Black hills. July 27. P. hyperborea, (R. Br.) Laramie river to the Red Buttes. Spiranthes cernua, (Rich.) Sweet Water river. Aug. 6. plectrum hyemale, (Nutt.) On the Platte. June 29.

IRIDACE.E.

syrinchium anceps, (Linn.) North fork of the Platte. July 12. is Missouriensis, (Nutt., in Jour. Acad. Phil. vii, p. 58.) In fruit. Sweet Water river. Aug. 3. Rhizoma very thick. Leaves narrow, rigid, as long as the scape. Scape nearly naked, 2-flowered, terete, 10 inches high. Capsules oblong, obtusely triangular. Flowers not seen.

LILIACEÆ.

Yucca angustifolia, (Sims.) Laramie river. July 14.

Allium reticulatum, (Fras.) Defiles in the Wind river mountains. Aug. 12-17.

Smilacina stellata, (Desf.) From the Laranie river to the Red Buttes. Aug. 26-31

MELANTHACE Æ

Zigadenus glaucus, (Nutt.) Sweet Water river. Aug.

JUNCACEÆ.

Juncus echinatus, (Muhl.) North fork of the Platte. Sept. 4.

COMMELYNACE.E.

Tradescantia Virginica, (Linn.,) and a narrow-leaved variety. Kansas and Platte.

CYPERACEÆ.

Carex festucacea, (Schk.) On the Kansas. June.

C. aurea, (Nutt.) Little Blue river of the Kansas. June 22.

C. panicea, (Linn.) Alpine region of the Wind river mountains, near perpetual snow. Aug. 15.

C. atrata, (Linn.) With the preceding.

GRAMINEÆ.

Spartina cynosuroides, (Willd.) Little Blue river of the Kansas. June 22:

Aristida pallens, (Pursh.) On the Platte. June 29.

Agrostis Michauxiana, (Trin.) Little Blue river of the Kansas. June 23.

Phleum alpinum, (Linn.) Alpine region of the Wind river mountains. Aug. 13-14.

Bromus ciliatus, (Linn.) On the Platte. June-Aug.

Pestuca ovina, (Linn.) Alpine region of the Wind river mountains. Aug. 13-14.

Festuca nutans, (Willd.) On the Kansas.

Poa laxa, (Haenke.) With the preceding.

P. crocata, (Michx.) With the preceding. Spikelets 2-flowered.

P. nervata, (Willd.) On the Kansas.

Koeleria cristata, (Pers.) Big Blue river of the Kansas, and on the Platte as high as Lerams river. June 20—July 22.

Deschampsia cœspitosa, (Beauv.) Alpine region of the Wind river mountains. Aug. 13-14.

Andropogon scoparius, (Michx.) Lower Platte.

A. nutans, (Linn.) Laramie river, North fork of the Platte. Sept. 3-4.

Hordeum jubatum, (Ait.) Forks of the Platte. July 2.

Elymus Virginicus, (Linn.) Big Blue river of the Kansas. June 20.

E. Canadensis, (Linn.) Little Blue river of the Kansas. June 22.

Beckmannia cruciformis, (Jacq.) North fork of the Platte. July 22.

EQUISETACEÆ.

Equisetum arvense, (Linn.) On a lake in the Wind river mountains. Aug. 12-17.

FILICES.

Hypopeltis obtusa, (Torr. Compend. Bot. N. States, p. 380, 1826.) Aspidium obtusum, (Willd) Woodsia Perriniana, (Hook. and Grev. Icon. Fil. I. t. 68.) Physematium (Kaulf.) obtusum (Hook. Fl. Bor. Am. ii, p. 259.) On the Platte.

The maps jection, and the For the det

the following
One tel

One cir One ser One ser

One box

One small

The rate of ment:

"Chronomete

" Slow " Fast

" Lose

An accident a sas river straine dered it useless June to the 24th Brockbank pock was fourteen sec 14".05, has been

From the 24th (of which the rat of this watch wa longitudes which judging, they app

ASTRONOMICAL OBSERVATIONS.

The maps which accompany this report are on Flamsteed's modified projection, and the longitudes are referred to the meridian of Greenwich.

For the determination of astronomical positions, we were provided with the following instruments:

One telescope, magnifying power 120.

One circle, by Gambey, Paris. One sextant, by Gambey, Paris.

One sextant, by Troughton.

One box chronometer, No. 7,810, by French.

One Brockbank pocket chronometer.

One small watch with a light chronometer balance, No. 4,632, by Arnold & Dent.

The rate of the chronometer 7,810, is exhibited in the following state-

"NEW YORK, May 5, 1842.

"Chronometer No. 7,010, by French, is this day at noon-

11' 4" " Slow of Greenwich mean time -

" Fast of New York mean time -- 4h. 45' 1"

"Loses per day "ARTHUR STEWART.

" 74 Merchants' Exchange."

An accident among some rough ground in the neighborhood of the Kansas river strained the balance of this chronometer, (No. 7,810,) and rendered it useless during the remainder of the campaign. From the 9th of June to the 24th of August, inclusively, the longitudes depend upon the Brockbank pocket chronometer; the rate of which, on leaving St. Louis, was fourteen seconds. The rate obtained by observations at Fort Laramie, 14".05, has been used in calculation.

From the 24th of August until the termination of the journey, No. 4,632 (of which the rate was 35".79) was used for the same purposes. The rate of this watch was irregular, and I place but little confidence in the few longitudes which depend upon it, though, so far as we have any means of

judging, they appear tolerably correct.

12-17.

31

snow. Aug. 15.

13-14.

s high as Laramie

Aug. 13-14.

obtusum, (Willd) (Kaulf.) obtusum

Table of latitudes and longitudes, deduced from observations made during the journey.

Date.			Lutitude.			Longitude.		
		Station.						
		The state of the s				-	_	_
184		St. Land. and Land. of Calonal Board		min.		Deg.	min.	sec.
May June	8	St. Louis, residence of Colonel Brant Chouteau's lower trading post, Kansas river -	38	37 05	34 57	94	25	46
June	16	Left bank of the Kunsas river, seven miles above the	39	UO	.,,	3.1	43	40
		ford	39	06	40	95	38	05
	18	Vermillion creek	39	15	19	96	04	07
	19	Cold Springs, near the road to Laramie	39	30	40	96	14	49
	20	Big Blue river	39	45	08	96	32	35
	25	Little Blue river	40	26	50	98	22	12
	26	Right bank of Platte river	40	41	06	98	45	49
	27	Right bank of Platte river	40	39	32	99	05	24
	28 30	Right bank of Platte river	40	39 39	51 55	100	05	47
July	2	Junction of North and South forks of the Nebraska	40	99	90	100	00	21
u u j	~	or Platte river	41	05	05	100	49	43
	4	South fork of Platte river, left bank.	1					
	6	South fork of Platte river, island	40	51	17	103	07	
	7	South fork of Platte river, left bank	40	53	26	103	30	37
	11	South fork of Platte river, St. Vrain's fort	40	22	35	105	12	12
	12	Crow creek	40	41	59	104	57	49
	13	On a stream, name unknown	41	08	30	104	39	37
	14	Horse creek, Goshen's hole	41	40	13	104	24 47	36 43
	16 23	Fort Laramie, near the mouth of Laramie's fork North fork of Platte river	42	12	1t) 25	104	59	59
	24	North fork of Platte river	42	$\frac{39}{47}$	40	104	00	00
	25	North fork of Platte river, Dried Meat camp -	42	51	35	105	50	45
	26	North fork of Platte river, noon halt -	42	50	08	1.00	_	
	26	North fork of Platte river, mouth of Deer creek -	42	52	24	106	08	24
	28	North fork of Platte river, Cache camp	42	50	53	106	38	26
	29	North fork of Platte river, left bank	42	38	01	106	54	32
	30	North fork of Platte river, Goat island	42	33	27	107	13	29
Aug.	. 1	Sweet Water river, one mile below Rock Independ-					0.5	-00
		ence	42	29	56	107	25	23
	4	Sweet Water river	42	32	31	108	30 21	13 32
	8	Sweet Water river	42	27	15	109	21	0-
	0	West	42	27	34	109	37	59
	9	New fork, tributary to the Colorado	42	42	46	109	58	11
	10	Mountain lake	42	49	49	110	08	03
	15	Highest peak of the Wind river mountains.	1	• •				
	19	Sweet Water, noon halt	42	24	32			
	19	Sweet Water river	42	22	22			
	20	Sweet Water river	42		46			
	22	Sweet Water river, noon halt	42		10			
	22 23	Sweet Water river, at Rock Independence -	42		36			
	30	North fork of Platte river, mouth of Sweet Water - Horse-shoe creek, noon halt	42		18 24			
Sept		North fork of Platte river, right bank	42		40			
cope	4	North fork of Platte river, near Scott's bluffs	41		38	1		
	5	North fork of Platte river, right bank, six miles above	4.	94	90			
		Chimney rock	41	43	36	1		
	8	North fork of Platte river, mouth of Ash creek -	41		19			
	9	North fork of Platte river, right bank	41		30			
	10				16			
	16	1						
	16	Platte river, left bank	40					
	17	Platte river, left bank	40	42	38	(

D	ate.	
18	42.	
Sept	. 18	Platte r
	19	Platte r
	20	Platte r
	20	Platte r
	21	Platte r
	23	Platte r
	23	Platte r
	25	Platte ri
	28	Platte ri
	29	Platte ri
Oct.	2	Bellevue
		right
	4	Left ban
	i	of the
	5	Missouri
	6	Berthole
	6	Missouri
	8	Missouri
	10	Missouri


Table of latitudes and longitudes-Continued.

Date.	Station.	L	Latitude.			Longitude.			
1842.		Deg.	min	. sec.	Deg.	min. sec			
Sept. 18	Platte river, left bank	- 40	40	21					
19	Platte river, left bank	40		44					
20	Platte river, noon halt, left bank	40	48	19					
20	Platte river, left bank	40	54	02	1				
21	Platte river, left bank	41	05	37	1				
23	Platte river, noon halt, left bank	41	20	20	1				
23	Platte river, left bank	41	22	52	1				
25	Platte river, mouth of Loup fork	41	22	11	1				
28	Platte river, mouth of Elk Horn river -	41	09	34	1				
29	Platte river, left bank	41	02	15	ì				
Oct. 2	Bellevue, at the post of the American Fur Company,								
	right bank of the Missouri river	41	08	24	95	20			
4	Left bank of the Missouri, opposite to the right bank								
-	of the mouth of the Platte	41	02	11					
5	Missouri river	40	34	08	1				
6	Bertholet's island, noon halt	40	27	08					
6	Missouri river, mouth of Nishnabatona river	40	16	40	1				
8	Missouri river, left bank	39	36	02	1				
10	Missouri river, mouth of the Kansas river	39	06	93	1				

> 107 25 23 108 30 13 109 21 32

109 37 59 109 58 11 110 08 03

ons made



A REPORT

OF THE

EXPLORING EXPEDITION

то

OREGON AND NORTH CALIFORNIA,

IN THE YEARS 1843-'44.

Colonel J. J. A Chief of Sir: In purs 1842, which I Wilkes on the dof the interior of spring of 1843, sas, on the Miss the Missouri ri the necessary pi My party co Americans, amo several of those been favorably Fitzpatrick, who territories had risigned to explor who had been n with me in the s directions, Mr. 7 the party, with I had been joine Massachusetts, v Sandwich island The men enga Alexis A Oliver Be Baptiste I John A. (
John G. (
Manuel C Ransom (Philibert (Michel Cr William (Clinton De Baptiste I Basil Laje François

Henry Le

REPORT.

WASHINGTON CITY, March 1, 1845.

Colonel J. J. ABERT,

Chief of the Corps of Topographical Engineers:

Sir: In pursuance of your instructions, to connect the reconnoissance of 1842, which I had the honor to conduct, with the surveys of Commander Wilkes on the coast of the Pacific ocean, so as to give a connected survey of the interior of our continent, I proceeded to the Great West early in the spring of 1843, and arrived, on the 17th of May, at the little town of Kansas, on the Missouri frontier, near the junction of the Kansas river with the Missouri river, where I was detained near two weeks in completing the necessary preparations for the extended explorations which my instruc-

tions contemplated.

My party consisted principally of Creole and Canadian French, and Americans, amounting in all to 39 men; among whom you will recognise several of those who were with me in my first expedition, and who have been favorably brought to your notice in a former report. Mr. Thomas Fitzpatrick, whom many years of hardship and exposure in the western territories had rendered familiar with a portion of the country it was designed to explore, had been selected as our guide; and Mr. Charles Preuss, who had been my assistant in the previous journey, was again associated with me in the same capacity on the present expedition. Agreeably to your directions, Mr. Theodore Talbot, of Washington city, had been attached to the party, with a view to advancement in his profession; and at St. Louis I had been joined by Mr. Frederick Dwight, a gentleman of Springfield, Massachusetts, who availed himself of our overland journey to visit the Sandwich islands and China, by way of Fort Vancouver.

The men engaged for the service were:

Alexis Ayot, François Badeau, Oliver Beaulieu, Baptiste Bernier, John A. Campbell, John G. Campbell, Manuel Chapman, Ransom Clark, Philibert Courteau, Michel Crélis, William Creuss, Clinton Deforest, Baptiste Derosier, Basil Lajeunesse, François Lajeunesse, Henry Lee,

Louis Ménard, Louis Montreuil. Samuel Neal, Alexis Pera, François Pera, James Power, Raphael Proue, Oscar Sarpy, Baptiste Tabeau, Charles Taplin, Baptiste Tesson, Auguste Vasquez, Joseph Verrot, Patrick White, Tiery Wright, Louis Zindel, and

Jacob Dodson, a free young colored man of Washington city, who volunteered to accompany the expedition, and performed his duty manfully throughout the voyage. Two Delaware Indians—a fine-looking old man and hisson—were engaged to accompany the expedition as hunters, through the kindness of Major Cummins, the excellent Indian agent. L. Maxwell, who had accompanied the expedition as one of the hunters in 1842, being on his way to Taos, in New Mexico, also joined us at this place.

The party was armed generally with Hall's carbines, which, with a brass 12-lb. howitzer, had been furnished to me from the United States arsenal at St. Louis, agreeably to the orders of Colonel S. W. Kearney, commanding the 3d military division. Three men were especially detailed for the management of this piece, under the charge of Louis Zindel, a native of Germany, who had been 19 years a non-commissioned officer of artillery in the Prussian army, and regularly instructed in the duties of his profession. The camp equipage and provisions were transported in twelve carts, drawn each by two mules; and a light covered wagon, mounted on good springs, had been provided for the safer carriage of the instruments. These were:

One refracting telescope, by Frauenhofer.
One reflecting circle, by Gambey.
Two sextants, by Troughton.
One pocket chronometer, No. 837, by Goffe, Falmouth.
One pocket chronometer, No. 739, by Brockbank.
One syphon barometer, by Bunten, Paris.
One cistern barometer, by Frye & Shaw, New York.
Six thermometers, and a number of small compasses.

To make the exploration as useful as possible, I determined, in conformity to your general instructions, to vary the route to the Rocky mountains from that followed in the year 1842. The route then was up the valley of the Great Platte river to the South Pass, in north latitude 42°; the route now determined on was up the valley of the Kansas river, and to the head of the Arkansas, and to some pass in the mountains, if any could be found, at the sources of that river.

By making this deviation from the former route, the problem of a new road to Oregon and California, in a climate more genial, might be solved; and a better knowledge obtained of an important river, and the country is drained, while the great object of the expedition would find its point of commencement at the termination of the former, which was at that great gate in the ridge of the Rocky mountains called the South Pass, and on the lofty peak of the mountain which overlooks it, deemed the highest peakin the ridge, and from the opposite sides of which four great rivers take their rise, and flow to the Pacific or the Mississippi.

Various obstacles delayed our departure until the morning of the 29th when we commenced our long voyage; and at the close of a day, rendered disagreeably cold by incessant rain, encamped about four miles beyond the frontier, on the verge of the great prairies.

Resuming our journey on the 31st, after the delay of a day to complete our equipment and furnish ourselves with some of the comforts of civilized life, we encamped in the evening at Elm Grove, in company with several emigrant wagons, constituting a party which was proceeding to Upper California, under the direction of Mr. J. B. Childs, of Missouri. The wagons were variously freighted with goods, furniture, and farming utensils.

taining among Childs designed into the bay of

We were join this year to visi us, and proved campment, our scribed to you i giving to the roer portion of the

Leaving at th will find delines maps,) we couti we found the co river, and wher streams, which the 4th, we cros about 130 feet v bed, made an er Delaware India dition on the u five or six Kan esculenta.) On a wooded stream rival of Maxwe party of Osage scalp lock. The on which we ha turned in search taken the home pistols. The Os they charged int were fortunately miles, succeeded delay and troubl good horses at th fruit of having g are not trained to expedition requi attention and ex hill fork, which here, by its junc Kansas river. I a raft, together v the 11th; when our observations tude 96° 24' 56" For several days country beautifu

and rarely an inc

one day on the p

ity, who voluty manfully king old man nters, through L. Maxwell, n 1842, being

lace. , with a brass ates arsenal at commanding l for the man. ive of Germa. rtillery in the ofession. The s, drawn each

1 springs, had

ese were:

ed, in conform ky mountains p the valley of 2°; the route nd to the head buld be found,

lem of a new ght be solved: the country it d its point of at that great iss, and on the ighest peakin ers take their

g of the 29th day, rendered es beyond the

y to complete rts of civilized with several to Upper Cal-The wagons utensils, con-

taining among other things an entire set of machinery for a mill which Mr. Childs designed erecting on the waters of the Sacramento river emptying

into the bay of San Francisco.

We were joined here by Mr. William Gilpin, of Missouri, who, intending this year to visit the settlements in Oregon, had been invited to accompany us, and proved a useful and agreeable addition to the party. From this encampment, our route until the 3d of June was nearly the same as that described to you in 1842. Trains of wagons were almost constantly in sight; giving to the road a populous and animated appearance, although the greater portion of the emigrants were collected at the crossing, or already on

their march beyond the Kansas river.

Leaving at the ford the usual emigrant road to the mountains, (which you will find delineated with considerable detail on one of the accompanying maps,) we continued our route along the southern side of the Kansas, where we found the country much more broken than on the northern side of the river, and where our progress was much delayed by the numerous small streams, which obliged us to make frequent bridges. On the morning of the 4th, we crossed a handsome stream, called by the Indians Otter creek, about 130 feet wide, where a flat stratum of limestone, which forms the bed, made an excellent ford. We met here a small party of Kansas and Delaware Indians, the latter returning from a hunting and trapping expedition on the upper waters of the river; and on the heights above were five or six Kansas women, engaged in digging prairie potatoes, (psoralea esculenta.) On the afternoon of the 6th, while busily engaged in crossing a wooded stream, we were thrown into a little confusion by the sudden arrival of Maxwell, who entered the camp at full speed at the head of a war party of Osage Indians, with gay red blankets, and heads shaved to the scalp lock. They had run him a distance of about nine miles, from a creek on which we had encamped the day previous, and to which he had returned in search of a runaway horse belonging to Mr. Dwight, which had taken the homeward road, carrying with him saddle, bridle, and holster pistols. The Osages were probably ignorant of our strength, and, when they charged into the camp, drove off a number of our best horses; but we were fortunately well mounted, and, after a hard chase of seven or eight miles, succeeded in recovering them all. This accident, which occasioned delay and trouble, and threatened danger and loss, and broke down some good horses at the start, and actually endangered the expedition, was a first fruit of having gentlemen in company—very estimable, to be sure, but who are not trained to the care and vigilance and self-dependence which such an expedition required, and who are not subject to the orders which enforce attention and exertion. We arrived on the 8th at the mouth of the Smokyhill fork, which is the principal southern branch of the Kansas; forming here, by its junction with the Republican, or northern branch, the main Kansas river. Neither stream was fordable, and the necessity of making a raft, together with bad weather, detained us here until the morning of the 11th; when we resumed our journey along the Republican fork. By our observations, the junction of the streams is in latitude 39° 03' 38", longitude 96° 24' 56", and at an elevation of 926 feet above the gulf of Mexico. For several days we continued to travel along the Republican, through a country beautifully watered with numerous streams, handsomely timbered; and rarely an incident occurred to vary the monotonous resemblance which one day on the prairies here bears to another, and which scarcely require

Γ 174] 108

a particular description. Now and then, we caught a glimpse of a small herd of elk; and occasionally a band of antelopes, whose curiosity some. times brought them within rifle range, would circle round us, and then scour off into the prairies. As we advanced on our road, these became more frequent; but as we journeyed on the line usually followed by the trapping and hunting parties of the Kansas and Delaware Indians, game of every kind continued very shy and wild. The bottoms which form the immediate valley of the main river were generally about three miles wide: having a rich soil of black vegetable mould, and, for a prairie country, well interspersed with wood. The country was every where covered with a considerable variety of grasses—occasionally poor and thin, but far more frequently luxuriant and rich. We had been gradually and regularly ascending in our progress westward, and on the evening of the 14th, when we encamped on a little creek in the valley of the Republican, 265 miles by our travelling road from the mouth of the Kansas, we were at an elevation of 1,520 feet. That part of the river where we were now encamped is called by the Indians the Big Timber. Hitherto our route had been laborious and extremely slow, the unusually wet spring and constant rain having so saturated the whole country that it was necessary to bridge every watercourse, and, for days together, our usual march averaged only five or six miles. Finding that at such a rate of travel it would be imposible to comply with your instructions, I determined at this place to divide the party, and, leaving Mr. Fitzpatrick with 25 men in charge of the provisions and heavier baggage of the camp, to proceed myself in advance, with a light party of 15 men, taking with me the howitzer and the light wagon which carried the instruments.

Accordingly, on the morning of the 16th, the parties separated; and, bearing a little out from the river, with a view of heading some of the numerous affluents, after a few hours' travel over somewhat broken ground, we entered upon an extensive and high level prairie, on which we encamped towards evening at a little stream, where a single dry cottonwood afforded the necessary fuel for preparing supper. Among a variety of grasses which today made their first appearance, I noticed bunch grass, (festuca,) and buffalo grass, (sesleria dactyloides.) Amorpha canescens (lead plant) continued the characteristic plant of the country, and a narrow-leaved lathyrus occurred during the morning in beautiful patches. Sida coccinea occurred frequently, with a psoralia near psoralia floribunda, and a number of plants not hitherto met, just verging into bloom. The water on which we had encamped belonged to Solomon's fork of the Smoky-hill river, along

whose tributaries we continued to travel for several days.

The country afforded us an excellent road, the route being generally over high and very level prairies; and we met with no other delay than being frequently obliged to bridge one of the numerous streams, which were well timbered with ash, elm, cottonwood, and a very large oak—the latter being, occasionally, five and six feet in diameter, with a spreading summit. Sida coccinea is very frequent in vermilion-colored patches on the high and low prairie; and I remarked that it has a very pleasant perfume.

The wild sensitive plant (schrankia angustata) occurs frequently, generally on the dry prairies, in valleys of streams, and frequently on the broken prairie bank. I remark that the leaflets close instantly to a very light touch. Amorpha, with the same psoralea, and a dwarf species of lupinus, are the

characteristic plants.

On the 19th, kansas, and, tr was suddenly ing a vanguard days afterward and we had the tion had now on the creek be parts of the rid

June 21.—D which we had endes always short sward of to the prairies patches of a be pearance only

We halted to killed the first b

Antelope app
of the Republic
foot deep, flowir
with ash-leaved
few white oaks
accompanied by
According to th

At noon, on t the Republican, principally of va sical with the n prairie around, the afternoon o dogs, (the botto the evening enc ash, (fraxinus, were fraxinus to this stream th road on the 25 buffalo in great evening we ence tle creek, where which we here after leaving ou ture of the coun rounded us in t the plants pecul few miles furthe to be the Repu depth of only a sand 600 yards tached groves, 1 the country assi

gling for existe

se of a small riosity some. is, and then hese became owed by the idians, game iich form the miles wide: country, well vered with a but far more regularly ase 14th, when an, 265 miles e at an elevaencamped is een laborious tin having so every waterly five or six

sible to com-

ide the party,

rovisions and

, with a light

wagon which

ed; and, bearthe numerous ound, we enencamped todafforded the sees which today) and buffalout) continued lathyrus ocinea occurred a number of on which we river, along

ng generally
elay than be,
which were
k—the latter
ling summit,
on the high
erfume.
uently, gen-

quently, genn the broken y light touch. inus, are the On the 19th, in the afternoon, we crossed the Pawnee road to the Arkansas, and, travelling a few miles onward, the monotony of the prairies was suddenly dispelled by the appearance of five or six buffalo bulls, forming a vanguard of immense herds, among which we were travelling a few days afterwards. Prairie dogs were seen for the first time during the day; and we had the good fortune to obtain an antelope for supper. Our elevation had now increased to 1,900 feet. Sida coccinea was a characteristic on the creek bottoms, and buffalo grass is becoming abundant on the higher parts of the ridges.

June 21.—During the forenoon we travelled up a branch of the creek on which we had encamped, in a broken country, where, however, the dividing ridges always afforded a good read. Plants were few; and with the short sward of the buffalo grass, which now prevailed every where, giving to the prairies a smooth and mossy appearance, were mingled frequent patches of a beautiful red grass, (aristida pallens,) which had made its appearance only within the last few days.

We halted to noon at a solitary cottonwood in a hollow, near which was

killed the first buffalo, a large old bull.

Antelope appeared in bands during the day. Crossing here to the affluents of the Republican, we encamped on a fork, about forty feet wide and one foot deep, flowing with a swift current over a sandy bed, and well wooded with ash-leaved maple, (negundo fraxinifolium,) elm, cottonwood, and a few white oaks. We were visited in the evening by a very violent storm, accompanied by wind, lightning, and thunder; a cold rain falling in torrents. According to the barometer, our elevation was 2,130 feet above the gulf.

At noon, on the 23d, we descended into the valley of a principal fork of the Republican, a beautiful stream with a dense border of wood, consisting principally of varieties of ash, forty feet wide and four feet deep. It was musical with the notes of many birds, which, from the vast expanse of silent prairie around, seemed all to have collected here. We continued during the afternoon our route along the river, which was populous with prairie dogs, (the bottoms being entirely occupied with their villages,) and late in the evening encamped on its banks. The prevailing timber is a blue-foliaged ash, (fraxinus, near F. Americana,) and ash-leaved maple. With these were fraxinus Americana, cottonwood, and long-leaved willow. We gave to this stream the name of Prairie Dog river. Elevation 2,350 feet. Our road on the 25th lay over high smooth ridges, 3,100 feet above the sea; buffalo in great numbers, absolutely covering the face of the country. At evening we encamped within a few miles of the main Republican, on a litdecreek, where the air was fragrant with the perfume of artemisia filifolia, which we here saw for the first time, and which was now in bloom. Shortly after leaving our encampment on the 26th, we found suddenly that the nature of the country had entirely changed. Bare sand hills every where surrounded us in the undulating ground along which we were moving; and the plants peculiar to a sandy soil made their appearance in abundance. A few miles further we entered the valley of a large stream, afterwards known to be the Republican fork of the Kansas, whose shallow waters, with a depth of only a few inches, were spread out over a bed of yellowish white sand 600 yards wide. With the exception of one or two distant and detached groves, no timber of any kind was to be seen; and the features of the country assumed a desert character, with which the broad river, struggling for existence among quicksands along the treeless banks, was strik-

ingly in keeping. On the opposite side, the broken ridges assumed almost a mountainous appearance; and, fording the stream, we continued on our course among these ridges, and encamped late in the evening at a little pond of very bad water, from which we drove away a herd of buffalo that were standing in and about it. Our encampment this evening was 3,500 feet above the sea. We travelled now for several days through a broken and dry sandy region, about 4,000 feet above the sea, where there were no running streams; and some anxiety was constantly felt on account of the uncertainty of water, which was only to be found in small lakes that occur. red occasionally among the hills. The discovery of these always brought pleasure to the camp, as around them were generally green flats, which afforded abundant pasturage for our animals; and here were usually collected herds of the buffalo, which now were scattered over all the country in countless numbers.

The soil of bare and hot sands supported a varied and exuberant growth of plants, which were much farther advanced than we had previously found them, and whose showy bloom somewhat relieved the appearance of general sterility. Crossing the summit of an elevated and continuous range of rolling hills, on the afternoon of the 30th of June we found ourselves overlooking a broad and misty valley, where, about ten miles distant, and 1,000 feet below us, the South fork of the Platte was rolling magnificently along, swollen with the waters of the melting snows. It was in strong and refreshing contrast with the parched country from which we had just issued; and when, at night, the broad expanse of water grew indistinct, it almost seemed that we had pitched our tents on the shore of the sea.

Travelling along up the valley of the river, here 4,000 feet above the sea. in the afternoon of July 1 we caught a far and uncertain view of a fain blue mass in the west, as the sun sank behind it; and from our camp in the morning, at the mouth of Bijou, Long's peak and the neighboring mountains stood out into the sky, grand and luminously white, covered to their

bases with glittering snow.

On the evening of the 3d, as we were journeying along the partially overflowed bottoms of the Platte, where our passage stirred up swarms of mosquitoes, we came unexpectedly upon an Indian, who was perched on a bluff, curiously watching the movements of our caravan. He belonged to a village of Oglallah Sioux, who had lost all their animals in the severity of the preceding winter, and were now on their way up the Bijou fork to beg horses from the Arapahoes, who were hunting buffalo at the head of that river. Several came into our camp at noon; and, as they were hungry, as usual, they were provided with buffalo meat, of which the hunters had brought in an abundant supply.

About noon, on the 4th of July, we arrived at the fort, where Mr. St. Vrain received us with his customary kindness, and invited us to join him

in a feast which had been prepared in honor of the day.

Our animals were very much worn out, and our stock of provisions entirely exhausted when we arrived at the fort; but I was disappointed in my hope of obtaining relief, as I found it in a very impoverished condition; and we were able to procure only a little unbolted Mexican flour, and some salt, with a few pounds of powder and lead.

As regarded provisions, it did not much matter in a country where rarely the day passed without seeing some kind of game, and where it was frequently abundant. It was a rare thing to lie down hungry, and we had al-

ready learned animals, and o the mountains

I had been at Taos, from about to contiresided, I engaderstanding thries, and meet sas river, to w

Agreeably t life and educa ageur, I discha him with arms would be in th

At daybreal a few hours af which was cor erally sandy s forts, (one of v 10 miles, Fort I was beginning and cattle, wer of poultry; an considerable va it had been aln to spend with which was acc immediately of on their way to passed by the and cold, with

July 7.—W the Platte; an ed for several village, which about 160 lodg of children; a of subsistence. of the village, whom they des our necks and

It required s formance of th same fear they goods with me for the poverty the wagons in the White Hes an Arapaho v tripods of whit to be a regular sumed almost atinued on our at a little pond falo that were vas 3,500 feet a broken and were no runant of the unes that occurways brought ats, which af-

ually collected

the country in

perant growth eviously found rance of geneuous range of urselves overant, and 1,000 ficently along, strong and read just issued; inct, it almost

above the sea, ew of a faint or camp in the boring mounvered to their

artially overarms of mosperched on a e belonged to 1 the severity Bijou fork to 1 the head of were hungry, hunters had

kere Mr. St. s to join him

rovisions enointed in my ndition; and ar, and some

where rarely e it was freld we had already learned to think bread a luxury; but we could not proceed without animals, and our own were not capable of prosecuting the journey beyond the mountains without relief.

I had been informed that a large number of mules had recently arrived at Taos, from Upper California; and as our friend, Mr. Maxwell, was about to continue his journey to that place, where a portion of his family resided, I engaged him to purchase for me 10 or 12 mules, with the understanding that he should pack them with provisions and other necessaries, and meet me at the mouth of the Fontaine qui bouit, on the Arkansas river, to which point I would be led in the course of the survey.

Agreeably to his own request, and in the conviction that his habits of life and education had not qualified him to endure the hard life of a voyageur, I discharged here one of my party, Mr. Oscar Sarpy, having furnished him with arms and means of transportation to Fort Laramie, where he

would be in the line of caravans returning to the States.

At daybreak, on the 6th of July, Maxwell was on his way to Taos; and a few hours after we also had recommenced our journey up the Platte, which was continuously timbered with cottonwood and willow, on a generally sandy soil. Passing on the way the remains of two abandoned forts, (one of which, however, was still in good condition,) we reached, in 10 miles, Fort Lancaster, the trading establishment of Mr. Lupton. His post was beginning to assume the appearance of a comfortable farm: stock, hogs, and cattle, were ranging about on the prairie; there were different kinds of poultry; and there was the wreck of a promising garden, in which a considerable variety of vegetables had been in a flourishing condition, but it had been almost entirely ruined by the recent high waters. I remained to spend with him an agreeable hour, and sat off in a cold storm of rain, which was accompanied with violent thunder and lightning. We encamped immediately on the river, 16 miles from St. Vrain's. Several Arapahoes, on their way to the village which was encamped a few miles above us, passed by the camp in the course of the afternoon. Night sat in stormy and cold, with heavy and continuous rain, which lasted until morning.

July 7.—We made this morning an early start, continuing to travel up the Platte; and in a few miles frequent bands of horses and mules, scattered for several miles round about, indicated our approach to the Arapaho village, which we found encamped in a beautiful bottom, and consisting of about 160 lodges. It appeared extremely populous, with a great number of children; a circumstance which indicated a regular supply of the means of subsistence. The chiefs, who were gathered together at the farther end of the village, received us (as probably strangers are always received to whom they desire to show respect or regard) by throwing their arms around.

our necks and embracing us.

It required some skill in horsemanship to keep the saddle during the performance of this ceremony, as our American horses exhibited for them the same fear they have for a bear or any other wild animal. Having very few goods with me, I was only able to make them a meager present, accounting for the poverty of the gift by explaining that my goods had been left with the wagons in charge of Mr. Fitzpatrick, who was well known to them as the White Head, or the Broken Hand. I saw here, as I had remarked in an Arapaho village the preceding year, near the lodges of the chiefs, tall tripods of white poles supporting their spears and shields, which showed it to be a regular custom.

Though disappointed in obtaining the presents which had been evidently expected, they behaved very courteously, and, after a little conversation, I left them, and, continuing on up the river, halted to noon on the bluff, as the bottoms are almost inundated; continuing in the afternoon our route along the mountains, which were dark, misty, and shrouded—threatening a storm; the snow peaks sometimes glittering through the clouds beyond the first ridge.

We surprised a grizzly bear sauntering along the river; which, raising himself upon his hind legs, took a deliberate survey of us, that did not appear very satisfactory to him, and he scrambled into the river and swam to the opposite side. We halted for the night a little above Cherry creek; the evening cloudy, with many mosquitoes. Some indifferent observations placed the camp in latitude 39° 43′ 53″, and chronometric longitude 105°

24' 34".

July 8.—We continued to day to travel up the Platte; the morning pleas. ant, with a prospect of fairer weather. During the forenoon our way lay over a more broken country, with a gravelly and sandy surface; although the immediate bottom of the river was a good soil, of a dark sandy mould, resting upon a stratum of large pebbles, or rolled stones, as at Laramie fork. On our right, and apparently very near, but probably 8 or 10 miles distant, and two or three thousand feet above us, ran the first range of the mountains, like a dark corniced line, in clear contrast with the great snowy chain which, immediately beyond, rose glittering five thousand feet above them. We caught this morning a view of Pike's peak: but it appeared for a moment only, as clouds rose early over the mountains, and shrouded them in mist and rain all the day. In the first range were visible, as at the Red Buttes on the North fork, very lofty escarpments of red rock. While travelling through this region, I remarked that always in the morning the lofty peaks were visible and bright, but very soon small white clouds began to settle around them-brewing thicker and darker as the day advanced, until the afternoon, when the thunder began to roll; and invariably at evening we had more or less of a thunder storm. At 11 o'clock, and 21 miles from St. Vrain's fort, we reached a point in this southern fork of the Platte, where the stream is divided into three forks; two of these (one of them being much the largest) issuing directly from the mountains on the west, and forming with the easternmost branch, a river of the plains. The elevation of this point is about 5,500 feet above the sea; this river falling 2,800 feet in a distance of 316 miles, to its junction with the North fork of the Platte. In this estimate, the elevation of the junction is assumed as given by our barometrical observations in 1842.

On the easternmost branch, up which we took our way, we first came among the pines growing on the top of a very high bank, and where we halted on it to noon; quaking asp (populus tremuloides) was mixed with the cottonwood, and there were excellent grass and rushes for the animals.

During the morning there occurred many beautiful flowers, which we had not hitherto met. Among them, the common blue flowering flax made its first appearance; and a tall and handsome species of gilia, with slender scarlet flowers, which appeared yesterday for the first time, was very frequent to-day.

We had found very little game since leaving the fort, and provisions began to get unpleasantly scant, as we had had no meat for several days; but towards sundown, when we had already made up our minds to sleep another

night withou which he for threatening in the timb

To-night cheerful in

July 9. of game, I d eastward, it dividing grd would also a therefore, w on which w scenery; bro pure crystal sands; green different kin one of these flat rock two name of Pot people seem a buffalo bul road which r

July 10.—

Pike's peak as low down ment at 6 o'c near to the h conglomerate very friable, derive their s water of the had been bui the river. D mixed with s brychis salir Germany for waste ground riantly, requi Its abundance species of an and the creel Bijou's fork, crossed, is of clay. There to unearth or clay until das gone the dep another direct an ascending their little ha een evident. conversation. on the bluff. ternoon our ded—threat. ne clouds be.

hich, raising t did not aper and swam herry creek: observations ngitude 105

orning pleas. our way lay ce; although sandy mould, _aramie fork. miles distant, of the mounsnowy chain above them. red for a mouded them in is at the Red

While travning the lofty uds began to vanced, until y at evening 1 miles from Platte, where n being much and forming, ation of this 800 feet in a e Platte. In by our bar-

e first came d where we mixed with the animals. s, which we g flax made with slender ras very fre-

ovisions beıl days; but leep another night without supper, Lajeunesse had the good fortune to kill a fine deer, which he found feeding in a hollow near by; and as the rain began to fall, threatening an unpleasant night, we hurried to secure a comfortable camp

To-night the camp fires, girdled with appolas of fine venison, looked

cheerful in spite of the stormy weather.

July 9.—On account of the low state of our provisions and the scarcity of game, I determined to vary our route, and proceed several camps to the eastward, in the hope of falling in with the buffalo. This route along the dividing grounds between the South fork of the Platte and the Arkansas, would also afford some additional geographical information. This morning, therefore, we turned to the eastward, along the upper waters of the stream on which we had encamped, entering a country of picturesque and varied scenery; broken into rocky hills of singular shapes; little valleys, with pure crystal water, here leaping swiftly along, and there losing itself in the sands; green spots of luxuriant grass, flowers of all colors, and timber of different kinds—every thing to give it a varied beauty, except game. To one of these remarkably shaped hills, having on the summit a circular flat rock two or three hundred yards in circumference, some one gave the name of Poundcake, which it has been permitted to retain, as our hungry people seemed to think it a very agreeable comparison. In the afternoon a buffalo bult was killed, and we encamped on a small stream, near the

road which runs from St. Vrain's fort to the Arkansas.

July 10.—Snow fell heavily on the mountains during the night, and Pike's peak this morning is luminous and grand, covered from the summit, as low down as we can see, with glittering white. Leaving the encampment at 6 o'clock, we continued our easterly course over a rolling country, near to the high ridges, which are generally rough and rocky, with a coarse conglomerate displayed in masses, and covered with pines. This rock is very friable, and it is undoubtedly from its decomposition that the prairies derive their sandy and gravelly formation. In 6 miles we crossed a head water of the Kioway river, on which we found a strong fort and corál that had been built in the spring, and halted to noon on the principal branch of the river. During the morning our route led over a dark vegetable mould, mixed with sand and gravel, the characteristic plant being esparcette, (onobrychis sativa,) a species of clover which is much used in certain parts of Germany for pasturage of stock-principally hogs. It is sown on rocky waste ground, which would otherwise be useless, and grows very luxuriantly, requiring only a renewal of the seed about once in fifteen years. Its abundance here greatly adds to the pastoral value of this region. A species of antennaria in flower was very common along the line of road, and the creeks were timbered with willow and pine. We encamped on Bijou's fork, the water of which, unlike the clear streams we had previously crossed, is of a whitish color, and the soil of the bottom a very hard, tough clay. There was a prairie dog village on the bottom, and, in the endeavor to unearth one of the little animals, we labored ineffectually in the tough clay until dark. After descending, with a slight inclination, until it had gone the depth of two feet, the hole suddenly turned at a sharp angle in another direction for one more foot in depth, when it again turned, taking an ascending direction to the next nearest hole. I have no doubt that all their little habitations communicate with each other. The greater part of the people were sick to-day, and I was inclined to attribute their indisposition to the meat of the bull which had been killed the previous day.

July 11.—There were no indications of buffalo having been recently in the neighborhood; and, unwilling to travel farther eastward, I turned this morning to the southward, up the valley of Bijou. Esparcette occurred universally, and among the plants on the river I noticed, for the first time during this journey, a few small bushes of the absinthe of the voyageurs, which is commonly used for fire wood, (artemisia tridentata.) Yesterday and to-day the road has been ornamented with the showy bloom of a beautiful lupinus, a characteristic in many parts of the mountain region, on which were generally great numbers of an insect with very bright colors,

(litta vesicatoria.)

As we were riding quietly along, eagerly searching every hollow in search of game, we discovered, at a little distance in the prairie, a large grizzly bear, so busily engaged in digging roots that he did not perceive us until we were galloping down a little hill fifty yards from him, when he charged upon us with such sudden energy, that several of us came near losing our saddles. Being wounded, he commenced retreating to a rocky piney ridge near by, from which we were not able to cut him off, and we entered the timber with him. The way was very much blocked up with fallen timber; and we kept up a running fight for some time, animated by the bear charging among the horses. He did not fall until after he had received six rifle balls. He was miserably poor, and added nothing to our stock of provisions.

We followed the stream to its head in a broken ridge, which, according to the barometer, was about 7,500 feet above the sea. This is a piney elevation, into which the prairies are gathered, and from which the waters flow, in almost every direction, to the Arkansas, Platte, and Kansas rivers; the latter stream having here its remotest sources. Although somewhat rocky and broken, and covered with pines, in comparison with the neighboring mountains, it scarcely forms an interruption to the great prairie

plains which sweep up to their bases.

The annexed view of Pike's peak from this camp, at the distance of 40 miles, represents very correctly the manner in which this mountain barrier presents itself to travellers on the plains, which sweep almost directly to its bases; an immense and comparatively smooth and grassy prairie, in very strong contrast with the black masses of timber, and the glittering snow above them. This is the picture which has been left upon my mind; and I annex this sketch, to convey to you the same impression. With occasional exceptions, comparatively so very small as not to require mention, these prairies are every where covered with a close and vigorous growth of a great variety of grasses, among which the most abundant is the buffalo grass, (sesleria dactyloides.) Between the Platte and Arkansas rivers, that part of this region which forms the basin drained by the waters of the Kansas, with which our operations made us more particularly acquainted, is based upon a formation of calcareous rocks. The soil of all this country is excellent, admirably adapted to agricultural purposes, and would support a Targe agricultural and pastoral population. A glance at the map accompamying this report, along our several lines of travel, will show you that this plain is watered by many streams. Throughout the western half of the plain, these are shallow, with sandy beds, becoming deeper as they reach the richer lands approaching the Missouri river; they generally have bottom

ir indisposes day.
recently inturned this coccurred first time voyageurs, Yesterday of a beauregion, on ight colors,

hollow in ie, a large perceive us in, when he came near g to a rocky off, and we ed up with animated by fter he had thing to our

h, according s a piney elethe waters ansas rivers; a somewhat h the neighgreat prairie

stance of 40 ntain barrier lirectly to its irie, in very tering snow y mind; and h occasional ntion, these growth of a puffalo grass, ers, that part the Kansas, ted, is based untry is ex-ld support a ap accompayou that this half of the they reach



lands, bo
region th
where th
ure, it is
the west
deserves
no other
to the tra
border of
tions, and
for whon
ably corr
scending
rarely ap
there wes
one of the
place the
in the sou
encamped
on myself

On the which in tected by ing was to the camp

Turning the morning the morning encamped river, when that the spicing gas is cold. Dustower, we ety of esp. We had a moon, with sunset, we

sunset, was
July 13
thermome
tains, and

We rest tremely go bayou Sal the road we to noon understand the road we to noon understand the resembling hitherto seement of a suit of but

lands, bordered by bluffs varying from 50 to 500 feet in height. In all this region the timber is entirely confined to the streams. In the eastern half, where the soil is a deep, rich, vegetable mould, retentive of rain and moisture, it is of vigorous growth, and of many different kinds; and throughout the western half it consists entirely of various species of cottonwood, which deserves to be called the tree of the desert—growing in sandy soils, where no other tree will grow; pointing out the existence of water, and furnishing to the traveller fuel, and food for his animals. Add to this, that the western border of the plain is occupied by the Sioux, Arapaho, and Chevenne nations, and the Pawnees and other half-civilized tribes in its eastern limits, for whom the intermediate country is a war ground, you will have a tolerably correct idea of the appearance and condition of the country. Descending a somewhat precipious and rocky hill side among the pines, which rarely appear elsewhere than on the ridge, we encamped at its foot, where there were several springs, which you will find laid down upon the map as one of the extreme sources of the Smoky Hill fork of the Kansas. From this place the view extended over the Arkansas valley, and the Spanish peaks in the south beyond. As the greater part of the men continued sick. I encamped here for the day, and ascertained conclusively, from experiments on myself, that their illness was caused by the meat of the buffalo bull.

On the summit of the ridge, near the camp, were several rock-built forts, which in front were very difficult of approach, and in the rear were protected by a precipice entirely beyond the reach of a rifle ball. The evening was tolerably clear, with a temperature at sunset of 63°. Elevation of

the camp 7,300 feet.

Turning the next day to the southwest, we reached, in the course of the morning, the wagon road to the settlements on the Arkansas river, and encamped in the afternoon on the Fontaine-qui-bouit (or Boiling Spring) river, where it was 50 feet wide, with a swift current. I afterwards found that the spring and river owe their names to the bubbling of the effervescing gas in the former, and not to the temperature of the water, which is cold. During the morning, a tall species of gilia, with a slender white flower, was characteristic; and, in the latter part of the day, another variety of esparcette, (wild clover,) having the flower white, was equally so. We had a fine sunset of golden brown; and, in the evening, a very bright moon, with the near mountains, made a beautiful scene. Thermometer, at sunset, was 69°, and our elevation above the sea 5,800 feet.

July 13.—The morning was clear, with a northwesterly breeze, and the thermometer at sunrise at 46°. There were no clouds along the mountains, and the morning sun showed very clearly their rugged character.

We resumed our journey very early down the river, following an extremely good lodge trail, which issues by the head of this stream from the bayou Salade, a high mountain valley behind Pike's peak. The soil along the road was sandy and gravelly, and the river well timbered. We halted to noon under the shade of some fine large cottonwoods, our animals high uriating on rushes (equisetum hyemale) which, along this river, were remarkably abundant. A variety of cactus made its appearance, and among several strange plants were numerous and beautiful clusters of a plant resembling mirabilis jalapa, with a handsome convolvulus I had not hitherto seen, (calystegia.) In the afternoon we passed near the encampment of a hunter named Maurice, who had been out into the plains in pursuit of buffalo calves, a number of which I saw among some domestic cat-

tle near his lodge. Shortly afterwards, a party of mountaineers galloped up to us—fine-looking and hardy men, dressed in skins and mounted on good fat horses; among them were several Connecticut men, a portion of Wyeth's party, whom I had seen the year before, and others were men

from the western States.

Continuing down the river, we encamped at noon on the 14th at its mouth, on the Arkansas river. A short distance above our encampment, on the left bank of the Arkansas, is a pueblo, (as the Mexicans call their civilized Indian villages,) where a number of mountaineers, who had married Spanish women in the valley of Taos, had collected together, and occupied themselves in farming, carrying on at the same time a desultory Indian trade. They were principally Americans, and treated us with all the rude hospitality their situation admitted; but as all commercial intercourse with New Mexico was now interrupted, in consequence of Mexican decrees to that effect, there was nothing to be had in the way of provisions. They had, however, a fine stock of cattle, and furnished us an abundance of excellent milk. I learned here that Maxwell, in company with two other men, had started for Taos on the morning of the 9th, but that 'le would probably fall into the hands of the Utah Indians, commonly called the Spanish Yutes. As Maxwell had no knowledge of their being in the vicinity when he crossed the Arkansas, his chance of escape was very doubtful; but I did not entertain much apprehension for his life, having great confidence in his prudence and courage. I was further informed that there had been a popular tumult among the pueblos, or civilized Indians, residing near Taos, against the "foreigners" of that place, in which they had plundered their houses and ill-treated their families. Among those whose property had been destroyed, was Mr. Beaubier, father-in-law of Maxwell, from whom I had expected to obtain supplies, and who had been obliged to make his escape to Santa Fé.

By this position of affairs, our expectation of obtaining supplies from Taos was cut off. I had here the satisfaction to meet our good buffalo hunter of 1842, Christopher Carson, whose services I considered myself fortunate to secure again; and as a reinforcement of mules was absolutely necessary, I despatched him immediately, with an account of our necessities, to Mr. Charles Bent, whose principal post is on the Arkansas river, about 75 miles below Fontaine-qui-bouit. He was directed to proceed from that post by the nearest route across the country, and meet me with what animals he should be able to obtain at St. Vrain's fort. I also admitted into the party Charles Towns—a native of St. Louis, a serviceable man, with many of the qualities of a good voyageur. According to our observations, the latitude of the mouth of the river is 38° 15' 23"; its longi-

tude 104° 58' 30"; and its elevation above the sea 4,880 feet.

On the morning of the 16th, the time for Maxwell's arrival having expired, we resumed our journey, leaving for him a note, in which it was stated that I would wait for him at St. Vrain's fort until the morning of the 26th, in the event that he should succeed in his commission. Our direction was up the Boiling Spring river, it being my intention to visit the celebrated springs from which the river takes its name, and which are on its upper waters, at the foot of Pike's peak. Our animals fared well while we were on this stream, there being every where a great abundance of prêle. Ipomea leptophylla, in bloom, was a characteristic plant along the river, generally in large bunches, with two to five flowers on each. Beautiful clus-

cyrrhizaripe were a very lu
On the

foot of th camp to f In the me the moun upon me. storms. and was day, whe in diamet up in the of the roc hunters, I way up th dering the which the fall. A d approach, In the up sition, wa the cold cl gas, and o a smooth ing, reserv than the r and drank rude one. scenery ar tains, beau little valle

being anx at the spri of the rive nature. The much to re Nassau, a entirely of famous Being is an a piece of w

quickly do

The mo

Carbo Carbo Sulph Chlor Chlor ters of the plant resembling mirabilis jalapa were numerous, and glycyrrhiza lepidota was a characteristic of the bottoms. Currants nearly ripe were abundant, and among the shrubs which covered the bottom was a very luxuriant growth of chenopodiaceous shrubs, four to six feet high.

alloped

nted on

rtion of

re men

th at its

applient.

all their

ad mar-

and oc-

tory In-

h all the

ercourse

ican de-

ovisions.

undance

ith two

that 'ie

ly called

ig in the

as very

, having

med that

Indians,

iich they

ng those

n-law of

vho had

ies from

buffalo

d myself

psolutely

necessi-

as river,

proceed

me with

also ad-

viceable

our ob-

ts longi-

ving ex-

it was

ng of the

direction

lebrated

ts upper

ve were

e. Ipo-

rer, gen-

ful clus-

On the afternoon of the 17th we entered among the broken ridges at the foot of the mountains, where the river made several forks. Leaving the camp to follow slowly, I rode alread in the afternoon in search of the springs. In the mean time, the clouds, which had been gathered all the afternoon over the mountains, began to roll down their sides; and a storm so violent burst upon me, that it appeared I had entered the storehouse of the thunder storms. I continued, however, to ride along up the river until about sunset, and was beginning to be doubtful of finding the springs before the next day, when I came suddenly upon a large smooth rock about twenty yards in diameter, where the water from several springs was bubbling and boiling up in the midst of a white incrustation with which it had covered a portion of the rock. As this did not correspond with a description given me by the hunters, I did not stop to taste the water, but, dismounting, walked a little way up the river, and, passing through a narrow thicket of shrubbery bordering the stream, stepped directly upon a huge white rock, at the foot of which the river, already become a torrent, foamed along, broken by a small fall. A deer which had been drinking at the spring was startled by my approach, and, springing across the river, bounded off up the mountain. In the upper part of the rock, which had apparently been formed by deposition, was a beautiful white basin, overhung by current bushes, in which the cold clear water bubbled up, kept in constant motion by the escaping gas, and overflowing the rock, which it had almost entirely covered with a smooth crust of glistening white. I had all day refrained from drinking, reserving myself for the spring; and as I could not well be more wet than the rain had already made me, I lay down by the side of the basin, and drank heartily of the delightful water. The annexed sketch is only a rude one, but it will enable you to form some idea of the character of the scenery and the beauty of this spot, immediately at the foot of lofty mountains, beautifully timbered, which sweep closely round, shutting up the little valley in a kind of cove. As it was beginning to grow dark, I rode quickly down the river, on which I found the camp a few miles below.

The morning of the 18th was beautiful and clear, and, all the people being anxious to drink of these famous waters, we encamped immediately at the springs, and spent there a very pleasant day. On the opposite side of the river is another locality of springs, which are entirely of the same nature. The water has a very agreeable taste, which Mr. Preuss found very much to resemble that of the famous Selter springs in the grand duchy of Nassau, a country famous for wine and mineral waters; and it is almost entirely of the same character, though still more agreeable than that of the famous Bear springs, near Bear river of the Great Salt lake. The following is an analysis of an incrustation with which the water had covered a piece of wood lying on the rock:

Carbonate of lime - - - 92.25
Carbonate of magnesia - - - 1.21
Sulphate of lime
Chloride of calcium
Chloride of magnesia

Silica	-	-	•	•	•	1.50
Vegetable matter -	•	-	-	• ,	•	.20
Moisture and loss	•	-	•	•	,-	4.61
					-	100.00

At 11 o'clock, when the temperature of the air was 73°, that of the water in this was 60.5°; and that of the upper spring, which issued from the flat rock, more exposed to the sun, was 69°. At sunset, when the temperature of the air was 66°, that of the lower springs was 58°, and that of the upper 61°.

July 19.—A beautiful and clear morning, with a slight breeze from the northwest; the temperature of air at sunrise being 57.5°. At this time the temperature of the lower spring was 57.8°, and that of the upper 54.3°.

The trees in the neighborhood were birch, willow, pine, and an oak resembling quercus alba. In the shrubbery along the river are currant bushes, (ribes,) of which the fruit has a singular piney flavor; and on the mountain side, in a red gravelly soil, is a remarkable coniferous tree, (perhaps an abies,) having the leaves singulary long, broad, and scattered, with bushes of spiræa ariæfolia. By our observations, this place is 6,350 feet above the sea, in latitude 38° 52′ 10″, and longitude 105° 22′ 45″.

Resuming our journey on this morning, we descended the river, in order to reach the mouth of the eastern fork, which I proposed to ascend. The left bank of the river here is very much broken. There is a handsome little bottom on the right, and both banks are exceedingly picturesque—strata of red rock, in nearly perpendicular walls, crossing the valley from north to south. About three miles below the springs, on the right bank of the river, is a nearly perpendicular limestone rock, presenting a uniformly unbroken surface, twenty to forty feet high, containing very great numbers of a large univalve shell, which appears to belong to the genus inocerumus, and in the appendix is designated by the No. 42.

In contact with this, to the westward, was another stratum of limestone, containing fossil shells of a different character; and still higher up on the stream were parallel strata, consisting of a compact somewhat crystalline limestone, and argillaceous bituminous limestone in thin layers. During the morning, we travelled up the eastern fork of the Fontaine-qui-bouit river, our road being roughened by frequent deep gullies timbered with pine, and halted to noon on a small branch of this stream, timbered principally with the narrow-leaved cottonwood, (populus angustifolia,) called by the Canadians liard amère. On a hill, near by, were two remarkable columns of a grayish-white conglomerate rock, one of which was about twenty feet nigh, and two feet in diameter. They are surmounted by slabs of a dark ferruginous conglomerate, forming black caps, and adding very much to their columnar effect at a distance. This rock is very destructible by the action of the weather, and the hill, of which they formerly constituted a part, is entirely abraded.

A shaft of the gun carriage was broken in the afternoon; and we made an early halt, the stream being from twelve to twenty feet wide, with clear water. As usual, the clouds had gathered to a storm over the mountains, and we had a showery evening. At sunset the thermometer stood at 62°, and our elevation above the sea was 6,530 feet.

July 20 these mou ant, with along a gr main Blad of the Pla ridge, the scarlet, an of the hig uristata) to day wa portion of of blue fla occasional rarely saw tinuing do hills, cove piney regi fork of the enjoyed th the pines evening; red clouds

Achilled the river I the whole I noticed i near to the

During cipal bran completed of that pobroken hil That portiwas hope

Reachin patrick an reliable from the necess extremity the value jealous vicoffee, in the very scare not go fai ing which repose hably good

I had he ter of the always be of which 00.00

at of the sued from the tem-

1.50

4.61

.20

from the this time he upper

nd that of

in oak rent bushes, mountain erhaps an th bushes eet above

in order nd. The nandsome aresque—alley from at bank of uniformly numbers occumus,

imestone, ap on the rystalline During

qui-bouit ered with red prina,) called markable vas about I hy slabs ling very structible ly consti-

we made vith clear ountains, od at 62°,

July 20.-This morning (as we generally found the mornings under these mountains) was very clear and beautiful, and the air cool and pleasant, with the thermometer at 44°. We continued our march up the stream, along a green sloping bottom, between pine hills on the one hand, and the main Black hills on the other, towards the ridge which separates the waters of the Platte from those of the Arkansas. As we approached the lividing ridge, the whole valley was radiant with flowers; blue, yellow, pink, white, scarlet, and purple, vied with each other in splendor. Esparcette was one of the highly characteristic plants, and a bright-looking flower (gaillardia uristata) was very frequent; but the most abundant plant along our road to day was geranium maculatum, which is the characteristic plant on this portion of the dividing grounds. Crossing to the waters of the Platte, fields of blue flax added to the magnificence of this mountain garden; this was occasionally four feet in height, which was a luxuriance of growth that I rarely saw this almost universal plant attain throughout the journey. Continuing down a branch of the Platte, among high and very steep timbered hills, covered with fragments of rock, towards evening we issued from the piney region, and made a late encampment near Poundcake rock, on that fork of the river which we had ascended on the 8th of July. Our animals enjoyed the abundant rushes this evening, as the flies were so bad among the pines that they had been much harassed. A deer was killed here this evening; and again the evening was overcast, and a collection of brilliant red clouds in the west was followed by the customary squall of rain.

Achillea millefolium (milfoil) was among the characteristic plants of the river bottoms to-day. This was one of the most common plants during the whole of our journey, occurring in almost every variety of situation. I noticed it on the lowlands of the rivers, near the coast of the Pacific, and near to the snow among the mountains of the Sierra Nevada.

During this excursion, we had surveyed to its head one of the two principal branches of the upper Arkansas, 75 miles in length, and entirely completed our survey of the South fork of the Platte, to the extreme sources of that portion of the river which belongs to the plains, and heads in the broken hills of the Arkansas dividing ridge, at the foot of the mountains. That portion of its waters which were collected among these mountains, it

was hoped to explore on our homeward voyage.

Reaching St. Vrain's fort on the morning of the 23d, we found Mr. Fitzpatrick and his party in good order and excellent health, and my true and reliable friend, Kit Carson, who had brought with him ten good mules, with the necessary pack saddles. Mr. Fitzpatrick, who had often endured every extremity of want during the course of his mountain life, and knew well the value of provisions in this country, had watched over our stock with jealous vigilance, and there was an abundance of flour, rice, sugar, and coffee, in the camp; and again we fared luxuriously. Meat was, however, very scarce; and two very small pigs, which we obtained at the fort, did not go far among forty men. Mr. Fitzpatrick had been here a week, during which time his men had been occupied in refitting the camp; and the repose had been very beneficial to his animals, which were now in tolerably good condition.

I had been able to obtain no certain information in regard to the character of the passes in this portion of the Rocky mountain range, which had always been represented as impracticable for carriages, but the exploration of which was incidentally contemplated by my instructions, with the view

of finding some convenient point of passage for the road of emigration, which would enable it to reach, on a more direct line, the usual ford of the Great Colorado—a place considered as determined by the nature of the country beyond that river. It is singular that, immediately at the foot of the mountains, I could find no one sufficiently acquainted with them to guide us to the plains at their western base; but the race of trappers, who formerly lived in their recesses, has almost entirely disappeared—dwindled to a few scattered individuals—some one or two of whom are regularly killed in the course of each year by the Indians. You will remember that, in the previous year, I brought with me to their village near this post, and hospitably treated on the way, several Cheyenne Indians, whom I had met on the Lower Platte. Shortly after their arrival here, these were out with a party of Indians, (themselves the principal men,) which discovered a few trappers in the neighboring mountains, whom they immediately murdered, although one of them had been nearly thirty years in the country, and was perfectly well known, as he had grown gray among them.

Through this portion of the mountains, also, are the customary roads of the war parties going out against the Utah and Shoshonee Indians; and occasionally parties from the Crow nation make their way down to the southward along this chain, in the expectation of surprising some straggling lodges of their enemies. Shortly before our arrival, one of their parties had attacked an Arapaho village in the vicinity, which they had found unexpectedly strong; and their assault was turned into a rapid flight and a hot pursuit, in which they had been compelled to abandon the animals

they had rode, and escape on their war horses.

Into this uncertain and dangerous region, small parties of three or four trappers, who now could collect together, rarely ventured; and consequently it was seldom visited and little known. Having determined to try the passage by a pass through a spur of the mountains made by the Câche-à-la-Poudre river, which rises in the high bed of mountains around Long's peak, I thought i advisable to avoid any encumbrance which would occasion detention, and accordingly again separated the party into two divisions—one of which, under the command of Mr. Fitzpatrick, was directed to cross the plains to the mouth of Laramie river, and, continuing thence its route along the usual emigrant road, meet me at Fort Hall, a post belonging to the Hudson Bay Company, and situated on Snake river, as it is commonly called in the Oregon Territory, although better known to us as Lewis's fork of the Columbia. The latter name is there restricted to one of the upper forks of the river.

Our Delaware Indians having determined to return to their homes, it became necessary to provide this party with a good hunter; and I accordingly engaged in that capacity Alexander Godey, a young man about 25 years of age, who had been in this country six or seven years, all of which time had been actively employed in hunting for the support of the posts, or in solitary trading expeditions among the Indians. In courage and professional skill he was a formidable rival to Carson, and constantly afterwards was among the best and most efficient of the party, and in difficult situations was of incalculable value. Hiram Powers, one of the men belonging

to Mr. Fitzpatrick's party, was discharged at this place.

A French engage, at Lupton's fort, had been shot in the back on the 4th of July, and died during our absence to the Arkansas. The wife of the murdered man, an Indian woman of the Snake nation, desirous, like Naomi

old, to return ith my party t eet with some rried with her le liveliness of orses; and I ga had procured a For my own p sociations rend Charles Preuss B. Bernier, Lo enry Lee, J. B. By observation 05° 12′ 23′′, dep e line, upon a ley are referred the road we tr ong the lower H etermined by ob aring this month nange during th e remainder of referring to St. outh of the For Our various bar lence than the e fort above the etter one, and les At the end of tv pose, all the arre e 26th we resu rienced in cross ins and melting camped in the surbed by mus The following of ains, and, fording red the Black h em. Passing o ace where the de a laborious er again about lty, and render osed in dark wit July 29.—Lear til 3 in the afte miles, runs dir We were comp nine times, at eat force, swolle y feet wide. hasm; and the nigration,
al ford of
ure of the
e foot of
them to
ers, who
dwindled
regularly
mber that,
post, and
I had met
out with
red a few

r roads of ans; and ro the me stragtheir parmad found flight and animals

nurdered.

, and was

e or four sequently o ry the Câche-àd Long's yould ocwo dividirected g thence post ber, as it is to us as I to one

es, it beordingly 25 years ich time sts, or in profeserwards lt situaslonging

the 4th of the Naomi fold, to return to her people, requested and obtained permission to travel rith my party to the neighborhood of Bear river, where she expected to seet with some of their villages. Happier than the Jewish widow, she arried with her two children, pretty little half-breeds, who added much to he liveliness of the camp. Her baggage was carried on five or six pack orses; and I gave her a small tent, for which I no longer had any use, as had procured a lodge at the fort.

For my own party I selected the following men, a number of whom old

sociations rendered agreeable to me:

Charles Preuss, Christopher Carson, Basil Lajeunesse, François Badeau, B. Bernier, Louis Menard, Raphael Proue, Jacob Dodson, Louis Zindel, Jenry Lee, J. B. Derosiér, François Lajeunesse, and Auguste Vasquez.

By observation, the latitude of the post is 40° 16′ 33″, and its longitude 55° 12′ 23″, depending, with all the other longitudes along this portion of le line, upon a subsequent occultation of September 13, 1843, to which hey are referred by the chronometer. Its distance from Kansas landing, with the road we travelled, (which, it will be remembered, was very winding long the lower Kansas river,) was 750 miles. The rate of the chronometer, atermined by observations at this place for the interval of our absence, bring this month, was 33.72″, which you will hereafter see did not sensibly lange during the ensuing month, and remained nearly constant during the remainder of our journey across the continent. This was the rate used referring to St. Vrain's fort, the longitude between that place and the onth of the Fontaine-qui-bouit.

Our various barometrical observations, which are better worthy of condence than the isolated determination of 1842, give, for the elevation of e fort above the sea, 4,930 feet. The barometer here used was also a

etter one, and less liable to derangement.

At the end of two days, which was allowed to my animals for necessary pose, all the arrangements had been completed, and on the afternoon of e 26th we resumed our respective routes. Some little trouble was exprenced in crossing the Platte, the waters of which were still kept up by ins and melting snow; and having travelled only about four miles, we camped in the evening on Thompson's creek, where we were very much sturbed by musquitoes.

The following days we continued our march westward over comparative ains, and, fording the Câche-â-la-Poudre on the morning of the 28th, enred the Black hills, and nooned on this stream in the mountains beyond em. Passing over a fine large bottom in the afternoon, we reached a ace where the river was shut up in the hills; and, ascending a ravine, ade a laborious and very difficult passage around by a gap, striking the rer again about dusk. A little labor, however, would remove this diffilty, and render the road to this point a very excellent one. The evening used in dark with rain, and the mountains looked gloomy.

July 29.—Leaving our encampment about 7 in the morning, we travelled itil 3 in the afternoon along the river, which, for this distance of about

miles, runs directly through a spur of the main mountains.

We were compelled by the nature of the ground to cross the river eight nine times, at difficult, deep, and rocky fords, the stream running with eat force, swollen by the rains—a true mountain torrent, only forty or ty feet wide. It was a mountain valley of the narrowest kind—almost hasm; and the scenery very wild and beautiful. Towering mountains rose

round about; their sides sometimes dark with forests of pine, and sometime with lofty precipices, washed by the river; while below, as if they indemnified themselves in luxuriance for the scanty space, the green river bottom was covered with a wilderness of flowers, their tall spikes sometime rising above our heads as we rode among them. A profusion of blossom on a white flowering vine, (clematis lasianthi,) which was abundant along the river, contrasted handsomely with the green foliage of the trees. The mountain appeared to be composed of a greenish gray and red granite, which in some places appeared to be in a state of decomposition, making a red soil

The stream was wooded with cottonwood, box elder, and cherry, with currant and serviceberry bushes. After a somewhat laborious day, during which it had rained incessantly, we encamped near the end of the pass if the mouth of a small creek, in sight of the great Laramie plains. It continued to rain heavily, and at evening the mountains were hid in mist, but there was no lack of wood, and the large fires we made to dry our clothes were very comfortable; and at night the hunters came in with fine deer. Rough and difficult as we found the pass to-day, an excellent road may be made with a little labor. Elevation of the camp 5,540 feet, and distance from St. Vrain's fort 56 miles.

July 30.—The day was bright again; the thermometer at sunrise 52 and leaving our encampment at 8 o'clock, in about half a mile we can the Câche-à-la-Poudre river for the last time; and, entering a smooth country, we travelled along a kind of vallon, bounded on the right by butter and precipices, while to the left a high rolling country extended to range of the Black hills, beyond which rose the great mountains around Long's peak.

By the great quantity of snow visible among them, it had probably snow ed heavily there the previous day, while it had rained on us in the vallet

We halted at noon on a small branch; and in the afternoon travely over a high country, gradually ascending towards a range of buttes, which hills covered with pines, which forms the dividing ridge between a waters we had left and those of Laramie river.

Late in the evening we encamped at a spring of cold water, near the summit of the ridge, having increased our elevation to 7,020 feet. Duty the day we had travelled 24 miles. By some indifferent observations, a latitude is 41° 02′ 19″. A species of hedeome was characteristic along the whole day's route.

Emerging from the mountains, we entered a region of bright, weather. In my experience in this country, I was forcibly impressed with the different character of the climate on opposite sides of the Rocky mountain range. The vast prairie plain on the east is like the ocean; the rail and clouds from the constantly evaporating snow of the mountains rushing down into the heated air of the plains, on which you will have occasionaremark the frequent storms of rain we encountered during our journey.

July 31.—The morning was clear; temperature 48°. A fine rolling roll among piney and grassy hills, brought us this morning into a large in where an Indian village had recently passed. The weather was please and cool; we were disturbed by neither musquitoes nor flies; and the country was certainly extremely beautiful. The slopes and broad raving were absolutely covered with fields of flowers of the most exquisitely beautiful colors. Among those which had not hitherto made their appearance, all which here were characteristic, was a new delphinium, of a green in

trous metallic lored varieties d ofusion. This bered creek, ul ssive wall of d dspathic granite the soil of all nears to be of a As we emerged ht of its princip congratulated d substituted th d the Sweet Wa akfast this mor ood antelope. A meridian obse evening, we en bered with sca om our camp, w ountain, toward on, has been in itude was 41° 1. ra continued till th the red soil, v ening was tolera y was 30 miles. August 1.—The 42°. We trave ot of the Medici th fragments o pached closer to e beautiful plan curred during th aracteristic of th lo a little exciten th a war party d antelope were e Laramie per ar, with scattere

August 2.—Ter r road to-day de ith pines, intermi is like lawns be d there on the h vered with the sa tly cool. During d broad grassy of ountains, and pro a red willow and oached the moun

, and sometime if they indem. reen river bot. ikes sometime sion of blossoms abundant alone the trees. The d granite, which aking a red soil nd cherry, with ous day, during l of the pass u plains. It con e hid in mists: rade to dry ou came in with y, an excellen

at sunrise 52°, mile we (1884 ing a smooth the right by 18 ry extended to ountains around

amp 5,540 feet

l probably snow us in the valle, ernoon travelled ge of buttes, a lge between the

water, near the 20 feet. During bservations, on eristic along the

of bright, far impressed with e Rocky mous ocean; the raisountains rushing nave occasion to our journey, fine rolling road it o a large traiser was pleasant flies; and the distribution of a green and of a green and of a green and impressed with the state of a green and of a g

trous metallic blue color, mingled with compact fields of several brightlored varieties of astragulus, which were crowded together in splendid ofusion. This trail conducted us through a remarkable defile, to a little abered creek, up which we wound our way, passing by a singular and assive wall of dark-red granite. The formation of the country is a red dspathic granite, overlying a decomposing mass of the same rock, formthe soil of all this region, which every where is red and gravelly, and pears to be of a great floral fertility.

As we emerged on a small tributary of the Laramie river, coming in ht of its principal stream, the flora became perfectly magnificent; and congratulated ourselves, as we rode along our pleasant road, that we d substituted this for the uninteresting country between Laramie hills d the Sweet Water valley. We had no meat for supper last night or eakfast this morning, and were glad to see Carson come in at noon with

A meridian observation of the sun placed us in latitude 41°04'06". In evening, we encamped on the Laramie river, which is here very thinly abered with scattered groups of cottonwood at considerable intervals, om our camp, we are able to distinguish the gorges, in which are the arces of Câche-à-la-Poudre and Laramie rivers; and the Medicine Bow ountain, toward the point of which we are directing our course this afteron, has been in sight the greater part of the day. By observation, the itude was 41° 15′ 02″, and longitude 100° 16′ 54″. The same beautiful ra continued till about 4 in the afternoon, when it suddenly disappeared, the tred soil, which became sandy and of a whitish-gray color. The ening was tolerably clear; temperature at sunset 64°. The day's jourve was 30 miles.

August 1.—The morning was calm and clarr, with sunrise temperature 42°. We travelled to-day over a plain, or open rolling country, at the ot of the Medicine Bow mountain; the soil in the morning being sandy, the fragments of rock abundant; and in the afternoon, when we appeached closer to the mountain, so stony that we made but little way, he beautiful plants of yesterday reappeared occasionally; flax in bloom curred during the morning, and esparcette in luxuriant abundance was a aracteristic of the stony ground in the afternoon. The camp was roused to a little excitement by a chase after a buffalo bull, and an encounter ith a war party of Sioux and Cheyenne Indians about 30 strong. Hares d antelope were seen during the day, and one of the latter was killed. The Laramie peak was in sight this afternoon. The evening was ar, with scattered clouds: temperature 62°. The day's journey was 26 ites.

August 2.—Temperature at sunrise 52°, and scenery and weather made it road to-day delightful. The neighboring mountain is thickly studded ith pines, intermingled with the brighter foliage of aspens, and occasional cis like lawns between the patches of snow among the pines, and here d there on the heights. Our route below lay over a comparative plain, vered with the same brilliant vegetation, and the day was clear and pleastly cool. During the morning, we crossed many streams, clear and rocky, d broad grassy valleys, of a strong black soil, washed down from the countains, and producing excellent pasturage. These were timbered with e red willow and long-leaved cottenwood, mingled with aspen, as we appoached the mountain more nearly towards noon. Esparcette was a char-

acteristic, and flax occurred frequently in bloom. We halted at noon the most western fork of Laramie river—a handsome stream about sin feet wide and two feet deep, with clear water and a swift current, over bed composed entirely of boulders or roll stones. There was a large op bottom here, on which were many lodge poles lying about; and in edge of the surrounding timber were three strong forts, that appeared have been recently occupied. At this place I became first acquainted the yampah, (anethum'graveolens,) which I found our Snake woman gaged in digging in the low timbered bottom of the creek. Among the dians along the Rocky mountains, and more particularly among the shonee or Snake Indians, in whose territory it is very abundant, this considered the best among the roots used for food. To us, it was an teresting plant—a little link between the savage and civilized life. He among the Indians, its root is a common article of food, which they pleasure in offering to strangers; while with us, in a considerable post of America and Europe, the seeds are used to flavor soup. It grows abundantly, and in greater luxuriance, on one of the neighboring trib ries of the Colorado than in any other part of this region; and on h stream, to which the Snakes are accustomed to resort every year to proa supply of their favorite plant, they have bestowed the name of Yam river. Among the trappers, it is generally known as Little Snake in but in this and other instances, where it illustrated the history of the ple inhabiting the country, I have preferred to retain on the map the riginal name. By a meridional observation, the latitude is 41° 45′ 59″.

In the afternoon we took our way directly across the spurs from point of the mountain, where we had several ridges to cross; and, though the road was not rendered bad by the nature of the ground, it made extremely rough by the stiff tough bushes of artemisia tridental

in this country commonly called sage.

This shrub now began to make its appearance in compact fields; we were about to quit for a long time this country of excellent pasture and brilliant flowers. Ten or twelve buffalo bulls were seen during afternoon; and we were surprised by the appearance of a large red We gathered around him as if he had been an old acquaintance, with our domestic feelings as much awakened as if we had come in sight of old farm house. He had probably made his escape from some party emigrants on Green river; and, with a vivid remembrance of some green field, he was pursuing the straightest course for the frontier that country admitted. We carried him along with us as a prize; and, w it was found in the morning that he had wandered off, I would not let h be pursued, for I would rather have gone through a starving time of the entire days, than let him be killed after he had successfully run the gau let so far among the Indians. I have been told by Mr. Bent's people an ox born and raised at St. Vrain's fort, which made his escape from the at Elm grove, near the frontier, having come in that year with the wage They were on their way out, and saw occasionally places where he eaten and lain down to rest; but did not see him for about 700 miles, when they overtook him on the road, travelling along to the fort, having countably escaped Indians and every other mischance.

Ve encamped a r to an isolated bout 1,800 fee white, nearly te timbered with the afternoon a mmersion of the rly with the chrude, by observer, and distance august 3.—The

We were ea few miles trave a broad trail, w nediately in the ged to clear a w appearance wl eter, this was S, . I obtained a n for the latitude ntary of the Nor r very nearly; mooth, with occ escarpments of hing from the st ite here was me ch we had passe

Continuing ou road was terribly t on the creek, v se we were pur n upon the plair fat on the fleece ge and abundan nal. Our voya alo meat we had ugust 4.—The ravelled toward ered rough and ses, the sandy so its usual turper in crossing the llent ford, and in's fort. The ! ording to our in a small affluen we continued ping upon it in cult, broken up or 600 feet deep ace to descend, r, and, after nig

^{*} The greater portion of our subsequent journey was through a region where this shrub out tuted the tree of the country; and, as it will often be mentioned in occasional descriptions, the statemisia only will be used, without the specific name.

tted at noon of sam about single current, over was a large op oout; and in that appeared that acquainted with a capanto was a large are less than the content of the conten

nake woman Among thek among the Sh abundant, this is, it was an ized life. He which they siderable port . It grows me ghboring tribus on; and on the ry year to prom name of Yamm ttle Snake rive istory of them he map the a is 41° 45′ 59". e spurs from o cross; and, he ground, it w isia tridentale

ipact fields; a cellent pastur seen during a large red aintance, with me in sight of n some party nce of some frontier that prize; and, wh would not let hi ing time of the y run the gava Bent's people escape from the with the wago s where he h 700 miles, wh rt, having una We encamped at evening on the principal fork of Medicine Bow river, r to an isolated mountain called the Medicine Butte, which appeared to about 1,800 feet above the plain, from which it rises abruptly, and was white, nearly to its base, with a great quantity of snow. The streams e timbered with the long-leaved cottonwood and red willow; and durthe afternoon a species of onion was very abundant. I obtained here immersion of the first satellite of Jupiter, which, corresponding very rly with the chronometer, placed us in longitude 106° 47' 25". The ude, by observation, was 41° 37' 16"; elevation above the sea, 7,800; and distance from St. Vrain's fort, 147 miles.

lugust 3.—There was a white frost last night; the morning is clear and We were early on the road, having breakfasted before sunrise, and few miles travel entered the pass of the Medicine Butte, through which a broad trail, which had been recently travelled by a very large party. nediately in the pass, the road was broken by ravines, and we were ged to clear a way through groves of aspens, which generally made appearance when we reached elevated regions. According to the baeter, this was 8,300 feet; and while we were detained in opening a I obtained a meridional observation of the sun, which gave 41° 35' for the latitude of the pass. The Medicine Butte is isolated by a small stary of the North fork of the Platte, but the mountains approach each r very nearly; the stream running at their feet. On the south they mooth, with occasional streaks of pine; but the butte itself is ragged, escarpments of red feldspathic granite, and dark with pines; the snow hing from the summit to within a few hundred feet of the trail. nite here was more compact and durable than that in the formation ch we had passed through a few days before to the eastward of Lara-Continuing our way over a plain on the west side of the pass, where

continuing our way over a plain on the west side of the pass, where road was terribly rough with artemisia, we made our evening encampt on the creek, where it took a northern direction, unfavorable to the se we were pursuing. Bands of buffalo were discovered as we came a upon the plain; and Carson brought into the camp a cow which had fat on the fleece two inches thick. Even in this country of rich passes and abundant game, it is rare that the hunter chances upon a finer hal. Our voyage had already been long, but this was the first good alo meat we had obtained. We travelled to-day 26 miles.

ugust 4.—The morning was clear and calm; and, leaving the creek, travelled towards the North fork of the Platte, over a plain which was ered rough and broken by ravines. With the exception of some thin ses, the sandy soil here was occupied almost exclusively by artemisia, its usual turpentine odor. We had expected to meet with some diffiy in crossing the river, but happened to strike it where there was a very ellent ford, and halted to noon on the left bank, 200 miles from St. in's fort. The hunters brought in pack animals loaded with fine meat. ording to our imperfect knowledge of the country, there should have a small affluent to this stream a few miles higher up; and in the afterwe continued our way among the river hills, in the expectation of enping upon it in the evening. The ground proved to be so exceedingly cult, broken up into hills, terminating in escarpments and broad ravines, or 600 feet deep, with sides so precipitous that we could scarcely find ace to descend, that, towards sunset, I turned directly in towards the r, and, after nightfall, entered a sort of ravine. We were obliged to feel

ere this shrub cond descriptions, the wa

our way, and clear a road in the darkness; the surface being much broke and the progress of the carriages being greatly obstructed by the artemist which had a luxuriant growth of four to six feet in height. We scrambled along this gully for several hours, during which we had know off the carriage lamps, broken a thermometer and several small arisk when, fearing to lose something of more importance, I halted for the at 10 o'clock. Our animals were turned down towards the river, that might pick up what little grass they could find; and after a little seasone water was found in a small ravine, and improved by digging. lighted up the ravine with fires of artemisia, and about midnight sat do to a supper which we were hungry enough to find delightful—althe the buffalo meat was crusted with sand, and the coffee was bitter with wormwood taste of the artemisia leaves.

A successful day's hunt had kept our hunters occupied until late, they slept out, but rejoined us at daybreak, when, finding ourselves a about a mile from the river, we followed the ravine down, and camped cottonwood grove on a beautiful grassy bottom, where our animals indinified themselves for the scanty fare of the past night. It was quite a peand pleasant place; a narrow strip of prairie about five hundred yards terminated at the ravine where we entered by high precipitous hills his in upon the river, and at the upper end by a ridge of low rolling hills.

In the precipitous bluffs were displayed a succession of strata contain fossil vegetable remains, and several beds of coal. In some of the beds coal did not appear to be perfectly mineralized; and in some of the se it was compact and remarkably lustrous. In these latter places there also thin layers of a very fine white salts, in powder. As we had all supply of meat in the camp, which it was necessary to dry, and the rounding country appeared to be well stocked with buffalo, which it probable, after a day or two, we would not see again until our return by Mississippi waters, I determined to make here a provision of dried which would be necessary for our subsistence in the region we were entering, which was said to be nearly destitute of game. Scaffolds accordingly soon erected, fires made, and the meat cut into thin slices dried; and all were busily occupied, when the camp was thrown in sudden tumult, by a charge from about 70 mounted Indians, over the hills at the upper end of the little bottom. Fortunately, the guard, was between them and our animals, had caught a glimpse of an India head, as he raised himself in his stirrups to look over the hill, a mon before he made the charge; and succeeded in turning the band into camp, as the Indians charged into the bottom with the usual yell. But they reached us, the grove on the verge of the little bottom was occur by our people, and the Indians brought to a sudden halt, which they in time to save themselves from a howitzer shot, which would undoubt have been very effective in such a compact body; and further proceed were interrupted by their signs for peace. They proved to be a war of Arapaho and Cheyenne Indians, and informed us that they had cha upon the camp under the belief that we were hostile Indians, and had covered their mistake only at the moment of the attack—an excuse w policy required us to receive as true, though under the full conviction the display of our little howitzer, and our favorable position in the certainly saved our horses, and probably ourselves, from their marau intentions. They had been on a war party, and had been defeated,

ore consequent irst for plunder art, and the usuand, provisions astomary presen om Governmen They were retu

ne of whose vill Green river, (i pe surround,) a veral scalps. ursned and over ght which ensue er wounded, wh learly all the ho the fort. After nd the excitemen uiet, a little enli orhood of our ur unset 70°, and th titude 41° 36' 00 August 6 .- At lear and calm. arren and uninte

he evening, foun

prings, where we

retty little stream

mong the dry ro

ovis montana.) Our road the ni nisia, which now hat it was diffici brough, and nea brough which w iding ridge betw xtending to a co he Table rock, at p into rugged an fa mountainous clonging neither ither in the sand mountainous ra ised some rocky nd, determining Ilmost impractica pass in the valle was broken durin ate in an unpleas ncampment, who and some scanty

few straggling b

ing much broke
by the artemis
neight. We he
we had know
ral small arisk
alted for the migher iver, that the
rer a little seam
by digging. The
nidnight sat do
ightful—althou

ightful—althou as bitter with ied until late, a ng ourselves i, and carapedia ur animals inde was quite a pra undred yardsk pitous hills clos v rolling hills. f strata contain me of the beds ome of the sea places there w As we had ala dry, and the falo, which it til our retum to ion of dried m on we were al Scaffolds w o thin slices w was thrown in ians, over the y, the guard, t ose of an India he hill, a mom he band into sual yell. Be tom was occup which they m ould undoubte arther proceedi to be a war pu they had char lians, and had an excuse wh ull conviction ition in the go n their maraud

een defeated,

rere consequently in the state of mind which aggravates their innate hirst for plunder and blood. Their excuse, however, was taken in good art, and the usual evidences of friendship interchanged. The pipe went bund, provisions were spread, and the tobacco and goods furnished the usual evidences, which they look for even from traders, and much more fom Government authorities.

They were returning from an expedition against the Shoshonee Indians, no of whose villages they had surprised, at Bridger's fort, on Ham's fork Green river, (in the absence of 'he men, who were engaged in an antepe surround,) and succeeded in carrying off their horses and taking everal scalps. News of the attack reached the Snakes immediately, who ursued and overtook them, and recovered their horses; and, in the running ght which ensued, the Arapahos had lost several men killed, and a numer wounded, who were coming on more slowly with a very in the rear. Itearly all the horses they had brought off were the property of the whites the fort. After remaining until nearly sunset, they took their departure; and the excitement which their arrival had afforded subsided into our usual uiet, a little culivened by the vigilance rendered necessary by the neighborhood of our uncertain visiters. At noon the thermometer was at 75°, at muset 70°, and the evening clear. Elevation above the sea 6,820 feet; titude 41° 36′ 00″; longitude 107° 22′ 27″.

August 6.—At sunrise the thermometer was 46°, the morning being lear and calm. We travelled to-day over an extremely rugged country, aren and uninteresting—nothing to be seen but artemisia bushes; and, in he evening, found a grassy spot among the hills, kept green by several prings, where we encamped late. Within a few hundred yards was a very retty little stream of clear cool water, whose green banks looked refreshing mong the dry rocky hills. The hunters brought in a fat mountain sheep, ovis montana.)

Our road the next day was through a continued and dense field of artehisia, which now entirely covered the country in such a luxuriant growth hat it was difficult and laborious for a man on foot to force his way brough, and nearly impracticable for our light carriages. The region brough which we were travelling was a high plateau, constituting the diiding ridge between the waters of the Atlantic and Pacific oceans, and xtending to a considerable distance southward, from the neighborhood of he Table rock, at the southern side of the South Pass. Though broken p into rugged and rocky hills of a dry and barren nature, it has nothing f a mountainous character; the small streams which occasionally occur elonging neither to the Platte nor the Colorado, but losing themselves other in the sand or in small lakes. From an eminence, in the afternoon, mountainous range became visible in the north, in which were recogised some rocky peaks belonging to the range of the Sweet Water valley; nd, determining to abandon any further attempt to struggle through this lmost impracticable country, we turned our course directly north, towards pass in the valley of the Sweet Water river. A shaft of the gun carriage was broken during the afternoon, causing a considerable delay; and it was ate in an unpleasant evening before we succeeded in finding a very poor encampment, where there was a little water in a deep trench of a creek, and some scanty grass among the shrubs. All the game here consisted in few straggling buffalo bulls, and during the day there had been but very

little grass, except in some green spots where it had collected around spring or shallow lakes. Within fifty miles of the Sweet Water, the county changed into a vast saline plain, in many places extremely level, occasionally resembling the flat sandy beds of shallow lakes. Here the vegetation consisted of a shrubby growth, among which were several varieties of chenopodiaceous plants; but the characteristic shrub was Fremontia vermicularis, with smaller saline shrubs growing with singular luxuriance, and in many places holding exclusive possession of the ground.

On the evening of the 5th, we encamped on one of these fresh-water lakes, which the traveller considers himself fortunate to find; and the next day, in latitude by observation 42° 20′ 06″, halted to noon immediately at the foot of the southern side of the range which walls in the Sweet Water

valley, on the head of a small tributary to that river.

Continuing in the afternoon our course down the stream, which her cuts directly through the ridge, forming a very practicable pass, we entered the valley; and, after a march of about nine miles, encamped on our familiar river, endeared to us by the acquaintance of the previous expedition; the night having already closed in with a cold rain storm. Our camp was about twenty miles above the Devil's gate, which we had been able to say in coming down the plain; and, in the course of the night, the clouds broke away around Jupiter for a short time, during which we obtained an immersion of the first satellite, the result of which agreed very nearly with the chronometer, giving for the mean longitude 107° 50′ 07″; elevative above the sea 6,040 feet; and distance from St. Vrain's fort, by the real we had just travelled, 315 miles.

Here passes the road to Oregon; and the broad smooth highway, when the numerous heavy wagons of the emigrants had entirely beaten and crushed the artemisia, was a happy exchange to our poor animals for the sharp rocks and tough shrubs among which they had been toiling so long and we moved up the valley rapidly and pleasantly. With very little do viation from our route of the preceding year, we continued up the valley and on the evening of the 12th encamped on the Sweet Water, at a point where the road turns off to cross to the plains of Green river. The increased coolness of the weather indicated that we had attained a great elevation which the barometer here placed at 7,220 feet; and during the night water

froze in the lodge.

The morning of the 13th was clear and cold, there being a white first and the thermometer, a little before sunrise, standing at 26.5°. Leaving this encampment, (our last on the waters which flow towards the rising sun,) we took our way along the upland, towards the dividing ridge which separates the Atlantic from the Pacific waters, and crossed it by a road some miles further south than the one we had followed on our return in 1842 We crossed very near the table mountain, at the southern extremity of the South Pass, which is near twenty miles in width, and already traversed by several different roads. Selecting as well as I could, in the scarcely distinguished as I could, in the scarcely distinguished the scarcely distinguished as I could, in the scarcely distinguished as I could. guishable ascent, what might be considered the dividing ridge in this to markable depression in the mountain, I took a barometrical observation which gave 7,490 feet for the elevation above the Gulf of Mexico. You will remember that, in my report of 1842, I estimated the elevation of this pass at about 7,000 feet; a correct observation with a good barometer ena bles me now to give it with more precision. Its importance, as the great gate through which commerce and travelling may hereafter pass between

the valley of t of its locality a of its elevation where we cros from the mout from the mout to our survey miles more by additions being to the mouth o route; so that, half way betw travelling route was very soon waters which f usual halt four Entering here and inclining v the Sandy rive esting plains; t dull grayish col Mexican territo Pass, in longitu from the mouth bears much to t heads of Green

August 16 .ford, we continu along the right b somely timbered river, with its ti dry sandy plain was bestowed o trade some 25 y dée-agie, or Pra ceived from the bird is still very belongs, for a co travelling, it wa its valley of a pl down, from Bro chasms, walled tribes who inhal refugees from th noon at the upp been a trading p the river above at Fort Hall is, descent of each s and that little lower part, as it

and tranquil; b

tround spring the county evel, occasionthe vegetation al varieties of remontia vear luxuriance, nd.

se fresh-water; and the next mmediately at Sweet Water

m, which here ass, we entered as on our familiars expedition;
Our camp was seen able to same clouds broke btained an impery nearly with of"; elevation ort, by the rose

ighway, when ely beaten and animals for the toiling so long, h very little de up the vallen, ater, at a poin The increased great elevation the night water

g a white frost; 6.5°. Leaving vards the rising ng ridge which by a road some return in 1842 xtremity of the ly traversed by scarcely distinidge in this real observation Mexico. You evation of this parometer enace, as the great pass between

the valley of the Mississippi and the north Pacific, justifies a precise notice of its locality and distance from leading points, in addition to this statement of its elevation. As stated in the report of 1842, its latitude at the point where we crossed is 42° 24' 32"; its longitude 109° 26' 00"; its distance from the mouth of the Kansas, by the common travelling route, 962 miles; from the mouth of the Great Platte, along the valley of that river, according to our survey of 1842, 882 miles; and its distance from St. Louis about 400 miles more by the Kansas, and about 700 by the Great Platte route; these additions being steamboat conveyance in both instances. From this pass to the mouth of the Oregon is about 1,400 miles by the common travelling route; so that, under a general point of view, it may be assumed to be about half way between the Mississippi and the Pacific ocean, on the common travelling route. Following a hollow of slight and easy descent, in which was very soon formed a little tributary to the Gulf of California, (for the waters which flow west from the South Pass go to this gulf,) we made our usual halt four miles from the pass, in latitude by observation 42° 19' 53". Entering here the valley of Green river—the great Colorado of the West and inclining very much to the southward along the streams which form the Sandy river, the road led for several days over dry and level uninteresting plains; to which a low, scrubby growth of arternisia gave a uniform dull grayish color; and on the evening of the 15th we encamped in the Mexican territory, on the left bank of Green tiver, 69 miles from the South Pass, in longitude 110° 05' 05", and latitude 41° 53' 54", distant 1,031 miles from the mouth of the Kansas. This is the emigrant road to Oregon, which bears much to the southward, to avoid the mountains about the western heads of Green river—the Rio Verde of the Spaniards.

August 16.—Crossing the river, here about 400 feet wide, by a very good ford, we continued to descend for seven or eight miles on a pleasant road along the right bank of the stream, of which the islands and shores are handsomely timbered with cottonwood. The refreshing appearance of the broad river, with its timbered shores and green wooded islands, in contrast to its dry sandy plains, probably obtained for it the name of Green river, which was bestowed on it by the Spaniards who first came into this country to trade some 25 years ago. I was then familiarly known as the Seeds-kedée-agie, or Prairie Hen (letrao urophasianus) river; a name which it received from the Crows, to whom its upper waters belong, and on which this bird is still very abundant. By the Shoshonee and Utah Indians, to whom belongs, for a considerable distance below, the country where we were now travelling, it was called the Bitter Root river, from the great abundance in its valley of a plant which affords them one of their favorite roots. Lower down, from Brown's hole to the southward, the river runs through lofty chasms, walled in by precipices of red rock; and even among the wilder tribes who inhabit that portion of its course, I have heard it called by Indian refugees from the Californian settlements the Rio Colorado. We halted to noon at the upper end of a large bottom, near some old houses, which had been a trading post, in latitude 41° 46' 54". At this place the elevation of the river above the sea is 6,230 feet. That of Lewis's fork of the Columbia at Fort Hall is, according to our subsequent observations, 4.500 feet. The descent of each stream is rapid, but that of the Colorado is but little known, and that little derived from vague report. Three hundred miles of its lower part, as it approaches the gulf of California, is reported to be smooth and tranquil; but its upper part is manifestly broken into many falls and rapids. From many descriptions of trappers, it is probable that in its foaming course among its lofty precipices it presents many scenes of wild grandeur; and though offering many temptations, and often discussed, no trappers have been found bold enough to undertake a voyage which has so certain a prospect of a fatal termination. The Indians have strange stories of beautiful valleys abounding with beaver, shut up among inaccessible walls of rock in the lower course of the river; and to which the neighboring Indians, in their occasional wars with the Spaniards, and among them selves, drive their herds of cattle and flocks of sheep, leaving them to pasture in perfect security.

The road here leaves the river, which bends considerably to the east; and in the afternoon we resumed our westerly course, passing over a somewhat high and broken country; and about sunset, after a day's travel of 26 miles, reached Black's fork of the Green river—a shallow stream, with a somewhat sluggish current, about 120 feet wide, timbered principally with willow, and here and there an occasional large tree. At 3 in the morning I obtained an observation of an emersion of the first satellite of Jupiter, with other observations. The heavy wagons have so completely pulverized the soil, that clouds of fine light dust are raised by the slightest wind, making the road sometimes very disagreeable.

August 17.—Leaving our encampment at 6 in the morning, we travelled along the bottom, which is about two miles wide, bordered by low hills, in which the strata contained handsome and very distinct vegetable fossils. In a gully a short distance farther up the river, and underlying these, was exposed a stratum of an impure or argillaceous limestone. Crossing on the way Black's fork, where it is one foot deep and forty wide, with clear water and a pebbly bed, in nine miles we reached Ham's fork, a tributary to the former stream, having now about sixty feet breadth, and a few inches depth of water. It is wooded with thickets of red willow, and in the bottom is a tolerably strong growth of grass. The road here makes a traverse of twelve miles across a bend of the river. Passing in the way some remarkable hills two or three hundred feet high, with frequent and nearly vertical escarments of a green stone, consisting of an argillaceous carbonate of lime, alternating with strata of an iron-brown limestone, and worked into picturesque forms by wind and rain, at 2 in the afternoon we reached the river again, having made to-day 21 miles. Since crossing the great dividing ridge of the Rocky mountains, plants have been very few in variety, the country being covered principally with artemisia.

August 18.—We passed on the road, this morning, the grave of one of the emigrants, being the second we had seen since falling into their trail; and halted to noon on the river, a short distance above.

The Shoshonee woman took leave of us here, expecting to find some of her relations at Bridger's fort, which is only a mile or two distant, on a fork of this stream. In the evening we encamped on a salt creek, about fifteen feet wide, having to day travelled 32 miles.

I obtained an emersion of the first satellite under favorable circumstances, the night being still and clear.

One of our mules died here, and in this portion of our journey we lost six or seven of our animals. The grass which the country had lately afforded was very poor and insufficient; and animals which have been accustomed to grain become soon weak and unable to labor, when reduced to other nourishment than grass. The American horses (as those are

usually called any serviceal

sent on Carse for a small su road entered connecting the which we put ments of which is conglome scended upon made our mid of fossilliferouthe neighboris of the Rocky Britain and E system of Nor

The specimenumbers 64, 6

In the after a few miles up nating beds of very clear and most interestin gretted that tin but I could no course of our jtable; and afte with as many s

and was displa passed over sor on the same str a fine cow, witi were found see she gave an ab coffee. We tra the Green river oppressively ho

Coal made it

August 20.—
ascent and a veriforks of the stree parti-colored an taining strata of ed pebbles, the vand yellow give by our people the more agreeable, and very good good of white him the whole road

usually called which are brought to this country from the States) are not of any serviceable value until after they have remained a winter in the country, and become accustomed to live entirely on grass.

August 19.—Desirous to avoid every delay not absolutely necessary, I sent on Carson in advance to Fort Hall this morning, to make arrangements for a small supply of provisions. A few miles from our encampment, the road entered a high ridge, which the trappers called the "little mountain," connecting the Utah with the Wind river chain; and in one of the hills near which we passed I remarked strata of a conglomerate formation, fragments of which were scattered over the surface. We crossed a ridge of this conglomerate, the road passing near a grove of low cedar, and descended upon one of the heads of Ham's fork, called Muddy, where we made our midday halt. In the river hills at this place, I discovered strata of fossilliferous rock, having an oolitic structure, which, in connexion with the neighboring strata, authorize us to believe that here, on the west side of the Rocky mountains, we find repeated the modern formations of Great Britain and Europe, which have hitherto been wanting to complete the system of North American geology.

The specimens from this locality are designated in the appendix by the

numbers 64, 68, and 74.

In the afternoon we continued our road, and, searching among the hills a few miles up the stream, and on the same bank, I discovered, among alternating beds of coal and clay, a stratum of white indurated clay, containing very clear and beautiful impressions of vegetable remains. This was the most interesting fossil locality I had met in the country, and I deeply regretted that time did not permit me to remain a day or two in the vicinity; but I could not anticipate the delays to which I might be exposed in the course of our journey—or, rather, I knew that they were many and inevitable; and after remaining here only about an hour, I hurried off, loaded with as many specimens as I could conveniently carry.

Coal made its appearance occasionally in the hills during the afternoon, and was displayed in rabbit burrows in a kind of gap, through which we passed over some high hills, and we descended to make our encampment on the same streem, where we found but very poor grass. In the evening a fine cow, with her calf, which had strayed off from some emigrant party, were found several miles from the road, and brought into camp; and as she gave an abundance of milk, we enjoyed to-night an excellent cup of coffee. We travelled to-day 28 miles, and, as has been usual since crossing the Green river, the road has been very dusty, and the weather smoky and oppressively hot. Artemisia was characteristic among the few plants.

August 20.—We continued to travel up the creek by a very gradual ascent and a very excellent grassy road, passing on the way several small forks of the stream. The hills here are higher, presenting escarpments of parti-colored and apparently clay rocks, purple, dark red, and yellow, containing strata of sandstone and limestone with shells, with a bed of cemented pebbles, the whole overlaid by beds of limestone. The alternation of red and yellow gives a bright appearance to the hills, one of which was called by our people the Rainbow hill; and the character of the country became more agreeable, and travelling far more pleasant, as now we found timber and very good grass. Gradually ascending, we reached the lower level of a bed of white limestone, lying upon a white clay, on the upper line of which the whole road is abundantly supplied with beautiful cool springs, gushing

le that in its tenes of wild liscussed, no which has so range stories inaccessible he neighborumong them to pas-

the east; and r a some what el of 26 miles, with a some. Ily with wilthe morning l'Jupiter, with oulverized the wind, making

, we travelled y low hills, in able fossils. In these, was exossing on the ith clear water ributary to the w inches depth he bottom is a erse of twelve markable hills, rertical escarpate of lime, aled into picturched the river great dividing in variety, the

grave of one of nto their trail;

o find some of distant, on a lt creek, about

circumstances,

nurney we lost had lately afhave been acnen reduced to (as those are Γ 174] 132

out a foot in breadth and several inches deep, directly from the hill side. At noon we halted at the last main fork of the creek, at an elevation of 7,200 feet, and in latitude, by observation, 41° 39' 45"; and in the afternoon continued on the same excellent road, up the left or northern fork of the stream, towards its head, in a pass which the barometer placed at 8,230 feet above the sea. This is a connecting ridge between the Utah or Bear river mountains and the Wind river chain of the Rocky mountains, separating the waters of the gulf of California on the east, and those on the west be longing more directly to the Pacific, from a vast interior basin whose river are collected into numerous lakes having no outlet to the ocean. From the summit of this pass, the highest which the road crosses between the Missis sippi and the Western ocean, our view was over a very mountainous region whose rugged appearance was greatly increased by the smoky weather through which the broken ridges were dark and dimly seen. to the summit of the gap was occasionally steeper than the national road in the Alleghanies; and the descent, by way of a spur on the western side, i rather precipitous, but the pass may still be called a good one. Some thickets of willow in the hollows below deceived us into the expectation finding a camp at our usual hour at the foot of the mountain; but we found them without water, and continued down a ravine, and encamped about dark at a place where the springs again began to make their appearance but where cur animals fared badly; the stock of the emigrants havin razed the grass as completely as if we were again in the midst of the buffalo.

August 21.—An hour's travel this morning brought us into the ferti and picturesque valley of Bear river, the principal tributary to the Gres Salt lake. The stream is here 200 feet wide, fringed with willows at occasional groups of hawthorns. We were now entering a region who for us possessed a strange and extraordinary interest. We were upon the waters of the famous lake which forms a salient point among the remark ble geographical features of the country, and around which the vague a superstitious accounts of the trappers had thrown a delightful obscuri which we anticipated pleasure in dispelling, but which, in the mean timeleft a crowded field for the exercise of our imagination.

In our occasional conversations with the few old hunters who had visit the region, it had been a subject of frequent speculation; and the wond which they related were not the less agreeable because they were high

exaggerated and impossible.

Hitherto this lake had been seen only by trappers who were wander through the country in search of new beaver streams, caring very little geography; its islands had never been visited; and none were to be for who had entirely made the circuit of its shores; and no instrumental servations or geographical survey, of any description, had ever been many where in the neighboring region. It was generally supposed that had no visible outlet; but among the trappers, including those in my of camp, were many who believed that somewhere on its surface was a rible whirlpool, through which its waters found their way to the ocean some subterranean communication. All these things had made a frequency subject of discussion in our desultory conversations around the first night; and my own mind had become tolerably well filled with their definite pictures, and insensibly colored with their romantic description which, in the pleasure of excitement, I was well disposed to believe, half expected to realize.

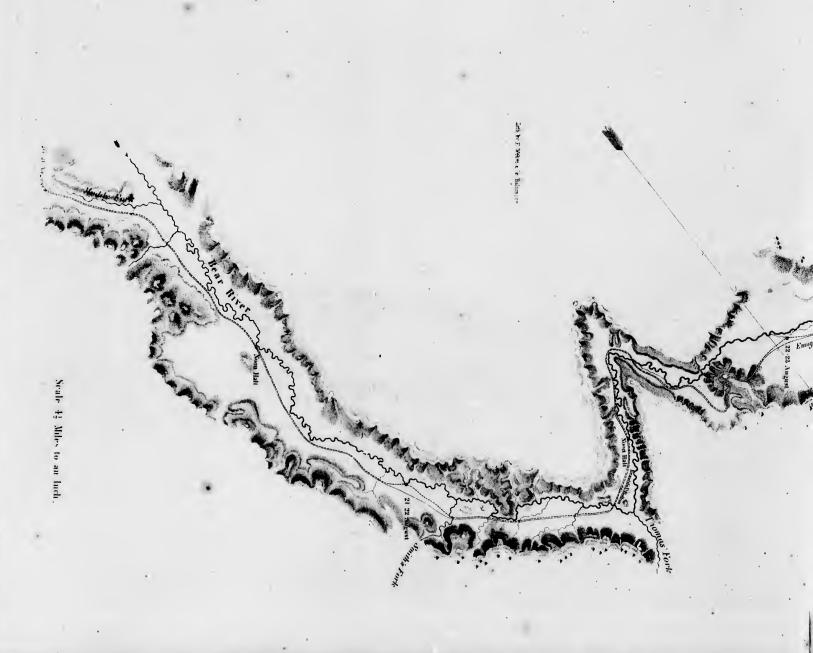
tion of 7,200, ternoon confork of the at 8,230 feet or Bear river s, separating the west be whose river the Missis inous region oky weather

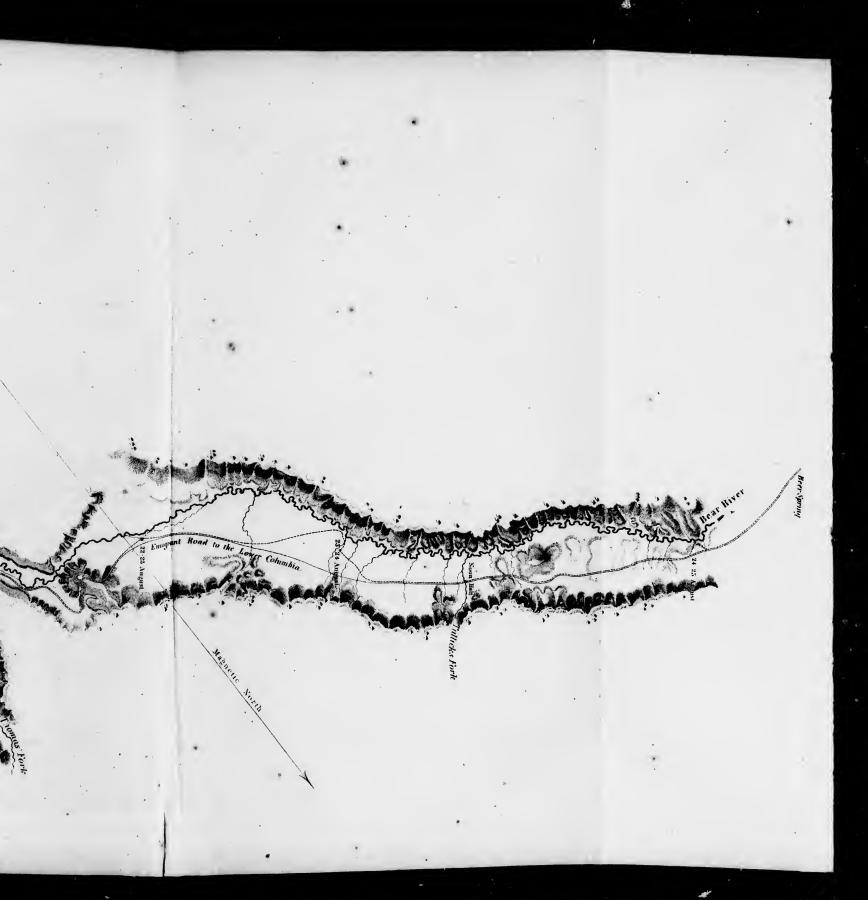
The ascen ional road in stern side, i one. Som wpectation obut we found appearance rants havin midst of the

to the ferti to the Gre willows an region whice ere upon the the remark he vague an ul obscurit e mean tin

o had visit the wondo were high

e wanderi
yery little
to be fou
rumental
r been ma
posed tha
e in my o
ce was a
the ocean
le a frequ
I the fire
yith their
descripti
believe,





Where we breadth, per another, risit Annexed emigrant roa mountains, i

We contin family of em peared to be the fine appe really looked good farm. such a countr a security mi in the country Indians, how feelings, also,

The same of the sa

the same of the sa

the second of the second of the second of the second

and the second s

According t was 6,400 fee 42° 03' 47", ai having been 2 rial limit of th valle; of the (of the .. 2d deg and this is the

The temper thunder storm

Antelope an there were due The next me

ed Smith's for timbered with bouchement th mountain hills, to the gate by Smith's fork ha 500 yards wide route, the river and rocky, and a passage throu

We made ou flax was growi fork, one of the Crossing, in t

a beautiful bott of home beauty for several mile grant wagons, o were rising lazi in preparing the herds of cattle, Where we descended into this beautiful valley, it is three to four miles in breadth, perfectly level, and bounded by mountainous ridges, one above another, rising suddenly from the plain.

Annexed is a map of that portion of the river along which passes the emigrant road. In its character of level bottoms, enclosed between abrupt

mountains, it presents a type of the streams of this region.

We continued our road down the river, and at night encamped with a family of emigrants—two men, women, and several children—who appeared to be bounging up the rear of the great caravan. I was struck with the fine appearance of their cattle, some six or eight yoke of oxen, which really looked as well as if they had been all the summer at work on some good farm. It was strange to see one small family travelling along through such a country, so remote from civilization. Some nine years since, such a security might have been a fatal one; but since their disastrous defeats in the country a little north, the Blackfeet have ceased to visit these waters. Indians, however, are very uncertain in their localities; and the friendly feelings, also, of those now inhabiting it may be changed.

According to barometrical observation at noon, the elevation of the valley was 6,400 feet above the sea; and our encampment at night in latitude 42° 03' 47", and longitude 111° 10' 53", by observation—the day's journey having been 26 miles. This encampment was therefore within the territorial limit of the United States; our travelling, from the time we entered the valle; of the Green river, on the 15th of August, having been to the south of the 2d degree of north latitude, and consequently on Mexican territory;

and this is the route all the emigrants now travel to Oregon.

The temperature at sunset was 65°; and at evening there was a distant thunder storm, with a light breeze from the north.

Antelope and elk were seen during the day on the opposite prairie; and

there were ducks and geese in the river.

The next morning, in about three miles from our encampment, we reached Smith's fork, a stream of clear water, about 50 feet in breadth. It is timbered with cottonwood, willow, and aspen, and makes a beautiful debouchement through a pass about 600 yards wide, between remarkable mountain hills, rising abruptly on either side, and forming gigantic columns to the gate by which it enters Bear river valley. The bottoms, which below Smith's fork had been two miles wide, narrowed, as we advanced, to a gap 500 yards wide; and during the greater part of the day we had a winding route, the river making very sharp and sudden bends, the mountains steep and rocky, and the valley occasionally so narrow as only to leave space for a passage through.

We made our halt at noon in a fertile bottom, where the common blue flax was growing abundantly, a few miles below the mouth of Thomas's

fork, one of the larger tributaries of the river.

Crossing, in the afternoon, the point of a narrow spur, we descended into a beautiful bottom, formed by a lateral valley, which presented a picture of home beauty that went directly to our hearts. The edge of the wood, for several miles along the river, was dotted with the white covers of emigrant wagons, collected in groups at different camps, where the smokes were rising lazily from the fires, around which the women were occupied in preparing the evening meal, and the children playing in the grass; and herds of cattle, grazing about in the bottom, had an air of quiet security,

and civilized comfort, that made a rare sight for the traveller in such a remote wilderness.

In common with all the emigration, they had been reposing for several days in this delightful valley, in order to recruit their animals on its huxuriant pasturage after their long journey, and prepare them for the hard travel along the comparatively sterile banks of the Upper Columbia. At the lewer end of this extensive bottom, the river passes through an open canon, where there were high vertical rocks to the water's edge, and the road here turns up a broad valley to the right. It was already near sunset; but, hoping to reach the river again before night, we continued our march along the valley, finding the road tolerably good, until we arrived at a point where it crosses the ridge by an ascent of a mile in length, which was so very steep and difficult for the gun and carriage, that we did not reach the summit until dark.

It was absolutely necessary to descend into the valley for water and grass; and we were obliged to grope our way in the darkness down a very steep, bad mountain, reaching the river at about 10 o'clock. It was late before our animals were gathered into camp, several of those which were very weak being necessarily left to pass the night on the ridge; and we sat down again to a midnight supper. The road, in the morning, presented an animated appearance. We found that we had encamped near a large party of emigrants; and a few miles below another party was already in motion. Here the valley had resumed its usual breadth, and the river swept of along the mountains on the western side, the road continuing directly on.

In about an hour's travel we met several Shoshonee Indians, who informed us that they belonged to a large village which had just come into the valley from the mountain to the westward, where they had been hunting antelope and gathering service berries. Glad at the opportunity of seeing one of their villages, and in the hope of purchasing from them a few horses, I turned immediately off into the plain towards their encamp-

ment, which was situated on a small stream near the river.

We had approached within something more than a mile of the village, when suddenly a single horseman emerged from it at full speed, followed by another, and another, in rapid succession; and then party after party poured into the plain, until, when the foremost rider reached us, all the whole intervening plain was occupied by a mass of horsemen, which came charging down upon us with guns and naked swords, lances, and bows and arrows-Indians entirely naked, and warriors fully dressed for war, with the long red streamers of their war bonnets reaching nearly to the ground—all mingled together in the bravery of savage warfare. They had been thrown into a sudden tumult by the appearance of our flag, which, among these people, is regarded as an emblem of hostility; it being usually borne by the Sioux, and the neighboring mountain Indians, when they come here to war; and we had accordingly been mistaken for a body of their enemies. A few words from the chief quieted the excitement; and the whole band, increasing every moment in number, escorted us to their encampment, where the chief pointed out a place for us to encamp, near his own lodge, and made known our purpose in visiting the village. In a very short time we purchased eight horses, for which we gave in exchange blankets, red and blue cloth, beads, knives, and tobacco, and the usual other articles of Indian traffic. We obtained from them also a considerable quan-

tity of berries abundant; an pleasure, as a the first time. edible root an on the western neculiar taste am acquainted was characteri his mouth; an with a portion immediately d to beg that wh be sent away. and I was afte meals. It is fu Indians to have a peculiar proc

The morning and very smok gaining the road wagons,) we can mountain appears general dried up, proba common blue flatered flower her the Bear river was day 22 miles, emetric longitude

In our neighb still greater valu August 25 .cold wind from miles I noticed, ed basalt scatte now became a miles travel from journey to which famous Beer spr of the place, whi which sweep aro ern point, and wh a southern direct of clear water ent mountains, and, Crossing this stream ment in a grove of count of the effer

he voyageurs and

in such a or several

its huxuriard travel . At the ren cañon, road here nset; but, our march at a point ich was so

t reach the

and grass; very steep, late before were very ve sat down ited an anirge party of y in motion. er swept off irectly on.

ans, who inst come into l been huntportunity of from them a eir encamp-

the village, ed, followed after party d us, all the which came s, and bows sed for war, early to the They had flag, which, eing usually when they or a body of tement; and d us to their mp, near his In a very in exchange usual other erable quantity of berries of different kinds, among which service berries were the most abundant; and several kinds of roots and seeds, which we could eat with pleasure, as any kind of vegetable food was gratifying to us. I ate here, for the first time, the kooyah, or tobacco root, (valeriana edulis,) the principal edible root among the Indians who inhabit the upper waters of the streams on the western side of the mountains. It has a very strong and remarkably neculiar taste and odor, which I can compare to no other vegetable that I am acquainted with, and which to some persons is extremely offensive. It was characterized by Mr. Preuss as the most horrid food he had ever put in his mouth; and when, in the evening, one of the chiefs sent his wife to me with a portion which she had prepared as a delicacy to regale us, the odor immediately drove him out of the lodge; and frequently afterwards he used to beg that when those who liked it had taken what they desired, it might be sent away. To others, however, the taste is rather an agreeable one, and I was afterwards always glad when it formed an addition to our scanty meals. It is full of nutriment; and in its unprepared state is said by the Indians to have very strong poisonous qualities, of which it is deprived by a peculiar process, being baked in the ground for about two days.

The morning of the 24th was disagreeably cool, with an easterly wind and very smoky weather. We made a late start from the village, and, regaining the road, (on which, during all the day, were scattered the emigrant wagons,) we continued on down the valley of the river, bordered by high and mountainous hills, on which fires are seen at the summit. The soil appears generally good, although, with the grasses, many of the plants are dried up, probably on account of the great heat and want of rain. The common blue flax of cultivation, now almost entirely in seed—only a scattered flower here and there remaining—is the most characteristic plant of the Bear river valley. When we encamped at night on the right bank of the river, it was growing as in a sown field. We had travelled during the day 22 miles, encamping in latitude (by observation) 42° 36′ 56″, chrono-

metric longitude 111° 42' 05".

In our neighborhood, the mountains appeared extremely rugged, giving

still greater value to this beautiful natural pass.

August 25.—This was a cloudless but smoky autumn morning, with a cold wind from the SE., and a temperature of 45° at sunrise. In a few miles I noticed, where a little stream crossed the road, fragments of scoriat. ed basalt scattered about—the first volcanic rock we had seen, and which now became a characteristic rock along our future road. In about six miles travel from our encampment, we reached one of the points in our journey to which we had always looked forward with great interest—the famous Beer springs. The sketch annexed will aid in fixing your ideas of the place, which is a basin of mineral waters enclosed by the mountains, which sweep around a circular bend of Bear river, here at its most northern point, and which from a northern, in the course of a few miles acquires. a southern direction towards the GREAT SALT LAKE. A pretty little stream of clear water enters the upper part of the basin from an open valley in the mountains, and, passing through the bottom, discharges into Bear river. Crossing this stream, we descended a mile below, and made our encampment in a grove of cedar immediately at the Beer springs, which, on account of the effervescing gas and acid taste, have received their name from he voyageurs and trappers of the country, who, in the midst of their rude and hard lives, are fond of finding some fancied resemblance to the luxu-

ries they rarely have the fortune to enjoy.

Although somewhat disappointed in the expectations which various descriptions had led me to form of unusual beauty of situation and scenery. I found it altogether a place of very great interest; and a traveller for the first time in a volcanic region remains in a constant excitement, and at every step is arrested by something remarkable and new. There is a confusion of interesting objects gathered together in a small space. Around the place of encampment the Beer springs were numerous; but, as far as we could ascertain, were entirely confined to that locality in the bottom. In the bed of the river, in front, for a space of several hundred yards, they were very abundant; the effervescing gas rising up and agitating the water in countless bubbling columns. In the vicinity round about were numerous springs of an entirely different and equally marked mineral character. In a rather picturesque spot, about 1,300 yards below our encampment, and imthe three three transfer on the river bank, is the most remarkable spring of the place. In an opening on the rock, a white column of scattered water is thrown up, in form like a jet-d'eau, to a variable height of about three feet, and, though it is maintained in a constant supply, its greatest height is attained only at regular intervals, according to the action of the force below. It is accompanied by a subterraneau noise, which, together with the motion of the water, makes very much the impression of a steamboat in motion; and, without knowing that it had been already previously so called, we gave to it the name of the Steamboat spring. The rock through which it is forced is slightly raised in a convex manner, and gathered at the opening into an urn-mouthed form, and is evidently formed by continued deposition from the water, and colored bright red by oxide of iron. An analysis of this deposited rock, which I subjoin, will give you some idea of the properties of the water, which, with the exception of the Beer springs, is the mineral water of the place.* It is a hot spring, and the water has a pungent and disagreeable metallic taste, leaving a burning effect on the tongue. Within perhaps two yards of the jet-d'eau is a small hole of about an inch in diameter, through which, at regular intervals, escapes a blast of hot air with a light wreath of smoke, accompanied by a regular noise. This hole had been noticed by Doctor Wislizenus, a gentleman who several years since passed by this place, and who remarked, with very nice observation, that smelling the gas which issued from the orifice produced a sensation of giddiness and nausea. Mr. Preuss and myself repeated the observation, and were so well satisfied with its correctness, that we did not find it pleasant to continue the experiment, as the sensation of giddiness which it produced was certainly strong and decided. A huge emigrant wagon, with a large and diversified family, had overtaken us and halted to noon at our encampment; and, while we were sitting at the spring, a band of boys and girls,

		*	ANALYSI	8.				
Carbonate of lime	-		-	-	-		-	92.55
Carbonate of magnesia	-	-	•	-	-	-	-	0.42
Oxide of iron -	-	-		-	-	-		1.05
Silica Alumina	-		•			•		5.98
Water and loss								11

with two or thredown and smell his natural cau features of the I few indistinct re genius loci. The

rock, and the gr A short distan very remarkable of carbonate of l ably a fossil core boat spring and the hills, is com mains of moss a springs. The Be are agreeable, bu of Pike's peak, v and half hidden and searching al of them deep, ar and kept in cons quart of the wa

Sulphate of mag Sulphate of lime Carbonate of lim Carbonate of ma Chloride of calci Chloride of mag Chloride of sodir Vegetable extra

The carbonic before it was sul consideration.

In the afterno greater part of the and calcined ap with saline efflor very remarkable that have been which are found nel-shaped conecolored earth, enwith oxide of in them, on the surfacted by an ur I found the spot discovered a hid same disagreeab

100.00

to the luxu. various de. and scenery. eller for the nent, and at ere is a cone. Around out, as far as bottom. In yards, they ng the water e numerous aracter. Ina ent, and imof the place. s thrown up, and, though ined only at It is accomotion of the otion; and, , we gave to ch it is forced ning into an osition from alysis of this ne properties the mineral pungent and

gue. Within nch in diamot air with a his hole had l years since rvation, that ation of gidrvation, and t pleasant to

it produced with a large our encampys and girls,

92.55 0.421.05

5.98

100.00

with two or three young men, came up, one of whom I asked to stoop down and smell the gas, desirous to satisfy myself further of its effects. But his natural caution had been awakened by the singular and suspicious features of the place, and he declined my proposal decidedly, and with a few indistinct remarks about the devil, whom he seemed to consider the genius loci. The ceaseless motion and the play of the fountain, the red rock, and the green trees near, make this a picturesque spot.

A short distance above the spring, and near the foot of the same spur, is a very remarkable yellow-colored rock, soft and friable, consisting principally of carbonate of lime and oxide of iron, of regular structure, which is probably a fossil coral. The rocky bank along the shore between the Steamboat spring and our encampment, along which is dispersed the water from the hills, is composed entirely of strata of a calcareous tufa, with the remains of moss and reed-like grasses, which is probably the formation of springs. The Beer or Soda springs, which have given name to this locality, are agreeable, but less highly flavored than the Boiling springs at the foot of Pike's peak, which are of the same character. They are very numerous, and half hidden by tufts of grass, which we amused ourselves in removing and searching about for more highly impregnated springs. They are some of them deep, and of various sizes—sometimes several yards in diameter, and kept in constant motion by columns of escaping gas. By analysis, one quart of the water contains as follows:

							Grains.
Sulphate of magnesia	-	-	•		•	-	12.10
Sulphate of lime -	•	-	•	-		• 1	2.12
Carbonate of lime -	•	•	•		-	•	3.86
Carbonate of magnesia	•	•	•	•	•	-	3.22
Chloride of calcium		-	•	-	•		1.33
Chloride of magnesium		-		-	-	-	1.12
Chloride of sodium	•	-	•			-	2.24
Vegetable extractive matter, &c.						-	0.85
							-
							26.84

The carbonic acid, originally contained in the water, had mainly escaped before it was subjected to analysis; and it was not, therefore, taken into consideration.

In the afternoon I wandered about among the cedars, which occupy the greater part of the bottom towards the mountains. The soil here has a dry and calcined appearance; in some places, the open grounds are covered with saline efflorescences, and there are a number of regularly shaped and very remarkable hills, which are formed of a succession of convex strata that have been deposited by the waters of extinct springs, the orifices of which are found on their summits, some of them having the form of funnel-shaped cones. Others of these remarkably shaped hills are of a redcolored earth, entirely bare, and composed principally of carbonate of lime, with oxide of iron, formed in the same manner. Walking near one of them, on the summit of which the springs were dry, my attention was attracted by an underground noise, around which I circled repeatedly, until I found the spot from beneath which it came; and, removing the red earth, discovered a hidden spring, which was boiling up from below, with the same disagreeable metallic taste as the Steamboat spring. Continuing up

the bottom, and crossing the little stream which has been already mentioned. I visited several remarkable red and white hills, which had attracted my attention from the road in the morning. These are immediately upon the stream, and, like those already mentioned, are formed by the deposition of successive strata from the springs. On their summits, the orifices through which the waters had been discharged were so large that they resembled miniature craters, being some of them several feet in diameter, circular, and regularly formed as if by art. At a former time, when these dried-up fountains were all in motion, they must have made a beautiful display on a grand scale; and nearly all this basin appears to me to have been formed under their action, and should be called the place of fountains. At the foot of one of these hills, or rather on its side near the base, are several of these small limestone columns, about one foot in diameter at the base, and tapering upwards to a height of three or four feet; and on the summit the water is boiling up and bubbling over, constantly adding to the height of the little obelisks. In some, the water only boils up, no longer overflowing, and has here the same taste as at the Steamboat spring. The observer will remark a gradual subsidence in the water, which formerly supplied the fountains, as on all the summits of the hills the springs are now dry, and are found only low down upon their sides, or on the surrounding plain.

A little higher up the creek, its banks are formed by strata of a very heavy and hard scoriaceous basalt, having a bright metallic lustre when The mountains overlooking the plain are of an entirely different geological character. Continuing on, I walked to the summit of one of them, where the principal rock was a granular quartz. Descending the mountains, and returning towards the camp along the base of the ridge which skirts the plain, I found at the foot of a mountain spur, and issuing from a compact rock of a dark-blue color, a great number of springs having the same pungent and disagreeably metallic taste already mentioned, the water of which was collected into a very remarkable basin, whose singularity, perhaps, made it appear to me very beautiful. It is largeperhaps fifty yards in circumference; and in it the water is contained at an elevation of several feet above the surrounding ground by a wall of calcareous lufa, composed principally of the remains of mosses, three or four, and sometimes ten feet high. The water within is very clear and pure, and three or four feet deep, where it could be conveniently measured near the wall; and, at a considerably lower level, is another pond or basin of very clear water, and apparently of considerable depth, from the bottom of which the gas was escaping in bubbling columns at many places. This water was collected into a small stream, which, in a few hundred yards, sank under ground, reappearing among the rocks between the two great springs near the river, which it entered by a little fall.

Late in the afternoon I sat out on my return to the camp, and, crossing in the way a large field of a salt that was several inches deep, found on my arrival that our emigrant friends, who had been encamped in company with us, had resumed their journey, and the road had again assumed its solitary character. The temperature of the largest of the Beer springs at our encampment was 65° at sunset, that of the air being 62.5°. Our barometric observation gave 5,840 feet for the elevation above the gulf, being about 500 feet lower than the Boiling springs, which are of a similar nature, at the foot of Pike's peak. The astronomical observations gave for our latitude 42° 39′ 57″, and 111° 46′ 00″ for the longitude. The night was very still and

cloudless, and I s the emersion of telescope, awaki

The morning asmoky; and the perature of the la of the Steamboat the course of the and we were again.

Remaining in down the river, quits the valley d Basin from the P river, in a distan for wagons. Ar river, and the pri one of the main I accordingly det completed a reco But our little sto only dried meat comforts was ent of the party, He him to load a pa way of provision mean time, we h calves, which we bly been left by having made an during our circui

In sweeping a bend, the river halways fix the a perfect distinction placed. The ment, 1,400 feet called the Sheep sheep (ovis more

As we were a by the singular the plain, about the camp proceed found the thin a which forms the hill, the surface the same scoria there was not a time to descend nated in a very paces in circu which were permanner, were

cloudless, and I sat up for an observation of the first satellite of Jupiter, the emersion of which took place about midnight; but fell asleep at the telescope, awaking just a few minutes after the appearance of the star.

The morning of the 26th was calm, and the sky without clouds, but smoky; and the temperature at sunrise 28.5°. At the same time, the temperature of the large Beer spring, where we were encamped, was 56°; that of the Steamboat spring 87°; and that of the steam hole, near it, 81.5°. In the course of the morning, the last wagons of the emigration passed by,

and we were again left in our place, in the rear.

Remaining in camp until nearly 11 o'clock, we travelled a short distance down the river, and halted to noon on the bank, at a point where the road quits the valley of Bear river, and, crossing a ridge which divides the Great Basin from the Pacific waters, reaches Fort Hall, by way of the Portneuf river, in a distance of probably fifty miles, or two and a half days' journey for wagons. An examination of the great lake which is the outlet of this river, and the principal feature of geographical interest in the basin, was one of the main objects contemplated in the general plan of our survey, and I accordingly determined at this place to leave the road, and, after having completed a reconnoissance of the lake, regain it subsequently at Fort Hall. But our little stock of provisions had again become extremely low; we had only dried meat sufficient for one meal, and our supply of flour and other comforts was entirely exhausted. I therefore immediately despatched one of the party, Henry Lee, with a note to Carson, at Fort Hall, directing him to load a pack horse with whatever could be obtained there in the way of provisions, and endeavor to overtake me on the river. In the mean time, we had picked up along the road two tolerably well-grown calves, which would have become food for wolves, and which had probably been left by some of the earlier emigrants, none of those we had met having made any claim to them; and on these I mainly relied for support during our circuit to the lake.

In sweeping around the point of the mountain which runs down into the bend, the river here passes between perpendicular walls of basalt, which always fix the attention, from the regular form in which it occurs, and its perfect distinctness from the surrounding rocks among which it has been placed. The mountain, which is rugged and steep, and, by our measurement, 1,400 feet above the river directly opposite the place of our halt, is called the *Sheep rock*—probably because a flock of the common mountain

sheep (ovis montana) had been seen on the craggy point.

As we were about resuming our march in the afternoon, I was attracted by the singular appearance of an isolated hill with a concave summit, in the plain, about two miles from the river, and turned off towards it, while the camp proceeded on its way to the southward in search of the lake. I found the thin and stony soil of the plain entirely underlaid by the basalt which forms the river walls; and when I reached the neighborhood of the hill, the surface of the plain was rent into frequent fissures and chasms of the same scoriated volcanic rock, from forty to sixty feet deep, but which there was not sufficient light to penetrate entirely, and which I had not time to descend. Arrived at the summit of the hill, I found that it terminated in a very perfect crater, of an oval, or nearly circular form, 360 paces in circumference, and 60 feet at the greatest depth. The walls, which were perfectly vertical, and disposed like masonry in a very regular manner, were composed of a brown-colored scoriaceous lava, evidently

ly mentioned. attracted my tely upon the deposition of fices through ey resembled circular, and ried-up foun. display on a been formed ins. At the re several of the base, and summit the the height of overflowing, observer will

ing plain.

ta of a very
lustre when
rely different
nit of one of
scending the
of the ridge
, and issuing
springs hav
y mentioned,
n, whose sinit is large—
contained at
wall of cal-

supplied the

low dry, and

or basin of he bottom of laces. This ndred yards, e two great

hree or four.

ar and pure,

found on my
mpany with
its solitary
s at our enbarometric
g about 500
s, at the foot
latitude 42°
ery still and

the production of a modern volcano, and having all the appearance of the lighter scoriaceous lavas of Mount Ætna, Vesuvius, and other volcanoes. The faces of the walls were reddened and glazed by the fire, in which they had been melted, and which had left them contorted and twisted by its violent action.

Our route during the afternoon was a little rough, being (in the direction we had taken) over a volcanic plain, where our progress was sometimes obstructed by fissures, and black beds composed of fragments of the rock. On both sides, the mountains appeared very broken, but tolerably well timbered.

August 26.—Crossing a point of ridge which makes in to the river, we fell upon it again before sunset, and encamped on the right bank, opposite to the encampment of three lodges of Snake Indians. They visited us during the evening, and we obtained from them a small quantity of roots of different kinds, in exchange for goods. Among them was a sweet root of very pleasant flavor, having somewhat the taste of preserved quince. My endeavors to become acquainted with the plants which furnish to the Indians a portion of their support were only gradually successful, and after long and persevering attention; and even after obtaining, I did not succeed in preserving them until they could be satisfactorily determined. In this portion of the journey, I found this particular root cut up into such small pieces, that it was only to be identified by its taste, when the bulb was met with in perfect form among the Indians lower down on the Columbia, among whom it is the highly celebrated kamás. It was long afterwards, on our return through Upper California, that I found the plant itself in bloom, which I supposed to furnish the kamás root, (camassia eculenta.) The root diet had a rather mournful effect at the commencement, and one of the calves was killed this evening for food. The animals fared well on rushes.

August 27.—The morning was cloudy, with appearance of rain, and the thermometer at sunrise at 29°. Making an unusually early start, we crossed the river at a good ford; and, following for about three hours a trail which led along the bottom, we entered a labyrinth of hills below the main ridge, and halted to noon in the ravine of a pretty little stream, timbered with cottonwood of a large size, ash-leaved maple, with cherry and other shrubby trees. The hazy weather, which had prevented any very extended views since entering the Green river valley, began now to disappear. There was a slight rain in the earlier part of the day, and at noon, when the thermometer had risen to 79.5°, we had a bright sun, with blue sky and scattered cumuli. According to the barometer, our halt here among the hills was at an elevation of 5,320 feet. Crossing a dividing ridge in the afternoon, we followed down another little Bear river tributary, to the point where it emerged on an open green flat among the hills, timbered with groves, and bordered with cane thickets, but without water. A pretty little rivulet, coming out of the hill side, and overhung by tall flowering plants of a species I had not hitherto seen, furnished us with a good camping place. The evening was cloudy, the temperature at sunset 69°, and the elevation 5,140 feet. Among the plants occurring along the line of road during the day, epinettes des prairies (grindelia squarrosa) was in considerable abundance, and is among the very few plants remaining in bloomthe whole country having now an autumnal appearance, in the crisped and yellow plants, an day, with a few

August 28 .rain, which has r being at 55°. L the trail on which afforded us a goo in about an hour valley five or six miles below, app river only a very we should find th the mouth of a sn of salt,) 4,760 fee steep sandy hill; encamped at a sld and ducks, of wh made them very nothing. A skur noon, made a sur sionally with fiel approach to a lak night, with thund

August 29.—1 NW., and dark bright sunshine b try, and, continui a trail running to the mountains ap plain rose gradua which showed ve small party of SI north. We coul stand that the ro into a broad vall what may be cal huge mountains with a margin ju plain had gradus servation, the lat

> In the interva stream to exami receded a little lithrough which to of trees and shr dure of smooth sides of the roch the mountain he eral curious cave side was gather and pleasant. tions from the r

rance of the er volcanoes. I which they visted by its

the direction s sometimes of the rock. lerably well

he river, we ink, opposite y visited us itity of roots sweet root rved quince. urnish to the sful, and afdid not sucrmined. In ap into such en the bulb n on the Co. was long afid the plant amassia escommence. The animals

of rain, and rly start, we hours a trail w the main m, timbered v and other ry extended pear. There nen the thery and scat-ong the hills in the afterto the point nbered with pretty little ering plants d camping and the elef road durn consideran bloomcrisped and

yellow plants, and dried-up grasses. Many cranes were seen during the day, with a few antelope, very shy and wild.

August 28.—During the night we had a thunder storm, with moderate rain, which has made the air this morning very clear, the thermometer being at 55°. Leaving our encampment at the Cane spring, and quitting the trail on which we had been travelling, and which would probably have afforded us a good road to the lake, we crossed some very deep ravines, and, in about an hour's travelling, again reached the river. We were now in a valley five or six miles wide, between mountain ranges, which, about thirty miles below, appeared to close up and terminate the valley, leaving for the river only a very narrow pass, or cañon, behind which we imagined that we should find the broad waters of the lake. We made the usual halt at the mouth of a small clear stream, having a slightly mineral taste, (perhaps of salt.) 4,760 feet above the gulf. In the afternoon we climbed a very steep sandy hill; and, after a slow and winding day's march of 27 miles, encamped at a slough on the river. There were great quantities of geese and ducks, of which only a few were shot; the Indians having probably made them very wild. The men employed themselves in fishing, but caught nothing. A skunk, (mephitis Americana,) which was killed in the afternoon, made a supper for one of the messes. The river is bordered occasionally with fields of cane, which we regarded as an indication of our approach to a lake country. We had frequent showers of rain during the night, with thunder.

August 29.—The thermometer at sunrisc was 54°, with air from the NW., and dark rainy clouds moving on the horizon; rain squalls and bright sunshine by intervals. I rode ahead with Basil to explore the country, and, continuing about three miles along the river, turned directly off on a trail running towards three marked gaps in the bordering range, where the mountains appeared cut through to their bases, towards which the river plain rose gradually. Putting our horses into a gallop on some fresh tracks which showed very plainly in the wet path, we came suddenly upon a small party of Shoshonee Indians, who had fallen into the trail from the north. We could only communicate by signs; but they made us understand that the road through the chain was a very excellent one, leading into a broad valley which ran to the southward. We halted to noon at what may be called the gate of the pass; on either side of which were huge mountains of rock, between which stole a little pure water stream, with a margin just sufficiently large for our passage. From the river, the plain had gradually risen to an altitude of 5,500 feet, and, by meridian ob-

In the interval of our usual halt, several of us wandered along up the stream to examine the pass more at leisure. Within the gate, the rocks receded a little back, leaving a very narrow, but most beautiful valley, through which the little stream wound its way, hidden by different kinds of trees and shrubs—aspen, maple, willow, cherry, and elder; a fine verdure of smooth short grass spread over the remaining space to the bare sides of the rocky walls. These were of a blue limestone, which constitutes the mountain here; and opening directly on the grassy bottom were several curious caves, which appeared to be inhabited by root diggers. On one side was gathered a heap of leaves for a bed, and they were, dry, open, and pleasant. On the roofs of the caves I remarked bituminous exudations from the roofs.

tions from the rock.

The trail was an excellent one for pack horses; but, as it sometimes crossed a shelving point, to avoid the shrubbery we were obliged in several places to open a road for the carriage through the wood. A squaw on horse. back, accompanied by five or six dogs, entered the pass in the afternoon; but was too much terrified at finding herself in such unexpected company to make any pause for conversation, and hurried off at a good pace-being of course, no further disturbed than by an accelerating shout. She was well and showily dressed, and was probably going to a village encamped somewhere near, and evidently did not belong to the tribe of root diggers. We had now entered a country inhabited by these people; and as in the course of our voyage we shall frequently meet with them in various stages of existence, it will be well to inform you that, scattered over the great region west of the Rocky mountains, and south of the Great Snake river. are numerous Indians whose subsistence is almost solely derived from roots and seeds, and such small animals as chance and great good fortune sometimes bring within their reach. They are miserably poor, armed only with bows and arrows, or clubs; and, as the country they inhabit is almost destitute of game, they have no means of obtaining better arms. In the northern part of the region just mentioned, they live generally in solitary families; and farther to the south, they are gathered together in villages. Those who live together in villages, strengthened by association, are in exclusive possession of the more genial and richer parts of the country; while the others are driven to the rader mountains, and to the more inhospitable parts of the country. But by simply observing, in accompanying us along our road, you will become better acquainted with these people than we could make you in any other than a very long description, and you will find them worthy of your interest.

Roots, seeds, and grass, every vegetable that affords any nourishmen, and every living animal thing, insect or worm, they eat. Nearly approaching to the lower animal creation, their sole employment is to obtain food; and they are constantly occupied in a struggle to support existence.

In the annexed view will be found a sketch of the Standing rock—the most remarkable feature of the pass, where a huge rock, fallen from the cliffs above, and standing perpendicularly near the middle of the valley, presents itself like a watch tower in the pass. It will give you a tolerably correct idea of the character of the scenery in this country, where generally the mountains rise abruptly up from comparatively unbroken plains and level valleys; but it will entirely fail in representing the picturesque beauty of this delightful place, where a green valley, full of foliage, and a hundred yards wide, contrasts with naked crags that spire up into a blue line of pinnacles 3,000 feet above, sometimes crested with cedar and pine, and sometimes ragged and bare.

The detention that we met with in opening the road, and perhaps a willingness to linger on the way, made the afternoon's travel short; and about two miles from the entrance we passed through another gate, and encamped on the stream at the junction of a little fork from the southward, around which the mountains stooped more gently down, forming a small open cove.

As it was still early in the afternoon, Basil and myself in one direction, and Mr. Preuss in another, set out to explore the country, and ascended different neighboring peaks, in the hope of seeing some indications of the lake; but though our elevation afforded magnificent views, the eye ranging

is it sometimes liged in several quaw on horse. the afternoon; ected company d pace—being, out. She was lage encamped f root diggers. and as in the various stages over the great at Snake river. ived from roots fortune some. med only with abit is almost arms. In the ally in solitary ner in villages. ciation, are in f the country; the more inaccompanying 1 these people escription, and

nourishment, arly approachto obtain food; sistence.

ing rock—the allen from the of the valley, on a tolerably here generally ten plains and resque beauty and a hundred ue line of pinne, and some

perhaps a wilort; and about gate, and enhe southward, rming a small

one direction, and ascended cations of the ic eye ranging



over a long exten in the direction o impracticable mouturned sharply to not lead us away termined to keep A squall of rain dreached the camp with some lightni

August 30.—W morning the cloud cold, with the thei feet. We were in countering any as a slight dividing along which we c the pass, numerou umbellus,) which

This little afflue through a more of could pass withou entering a more o ing desirous to obt berries, we halted low, maple, service which I obtained indicated a height over to visit us, an knives, cloth, verr But they had no from them, as the their winter stock blankets, showing longer tempt ther wretched subsiste them to temporar this nation former as we had found th tered bands of ante years, that now, a few wild antelope covered the count

The extraordina our territories will scale on which the exceptions, the bu skins; every year of the buffalo furn where they are s them, and slaugh gance. Like the the Great West; over a long extent of Bear river, with the broad and fertile Cache valley in the direction of our search, was only to be seen a bed of apparently impracticable mountains. Among these, the trail we had been following turned sharply to the northward, and it began to be doubtful if it would not lead us away from the object of our destination; but I nevertheless determined to keep it, in the belief that it would eventually bring us right. A squall of rain drove us out of the mountain, and it was late when we reached the camp. The evening closed in with frequent showers of rain, with some lightning and thunder.

August 30.—We had constant thunder storms during the night, but in the morning the clouds were sinking to the horizon, and the air was clear and cold, with the thermometer at sunrise at 39°. Elevation by barometer 5,580 feet. We were in motion early, continuing up the little stream without encountering any ascent where a horse would not easily gallop, and, crossing a slight dividing ground at the summit, descended upon a small stream, along which we continued on the same excellent road. In riding through the pass, numerous cranes were seen; and prairie hens, or grouse, (bonasia

umbellus.) which lately had been rare, were very abundant.

This little affluent brought us to a larger stream, down which we travelled through a more open bottom, on a level road, where heavily-laden wagons could pass without obstacle. The hills on the right grew lower, and, on entering a more open country, we discovered a Shoshonee village; and being desirous to obtain information, and purchase from them some roots and berries, we halted on the river, which was lightly wooded with cherry, willow, maple, service berry, and aspen. A meridian observation of the sun, which I obtained here, gave 42° 14' 22" for our latitude, and the barometer indicated a height of 5,170 feet. A number of Indians came immediately over to visit us, and several men were sent to the village with goods, toba :co, knives, cloth, vermilion, and the usual trinkets, to exchange for provision. But they had no game of any kind; and it was difficult to obtain any roots from them, as they were miserably poor, and had but little to spare from their winter stock of provisions. Several of the Indians drew aside their blankets, showing me their lean and bony figures; and I would not any longer tempt them with a display of our merchandise to part with their wretched subsistence, when they gave as a reason that it would expose them to temporary starvation. A great portion of the region inhabited by this nation formerly abounded in game; the buffalo ranging about in herds, as we had found them on the eastern waters, and the plains dotted with scattered bands of antelope; but so rapidly have they disappeared within a few years, that now, as we journeyed along, an occasional buffalo skull and a few wild antelope were all that remained of the abundance which had covered the country with animal life.

The extraordinary rapidity with which the buffalo is disappearing from our territories will not appear surprising when we remember the great scale on which their destruction is yearly carried on. With inconsiderable exceptions, the business of the American trading posts is carried on in their skins; every year the Indian villages make new lodges, for which the skin of the buffalo furnishes the material; and in that portion of the country where they are still found, the Indians derive their entire support from them, and slaughter them with a thoughtless and abominable extravagance. Like the Indians themselves, they have been a characteristic of the Great West; and as, like them, they are visibly diminishing, it will be

interesting to throw a glance backward through the last twenty years, and give some account of their former distribution through the country, and the

limit of their western range.

The information is derived principally from Mr. Fitzpatrick, supported by my own personal knowledge and acquaintance with the country. Our knowledge does not go farther back than the spring of 1824, at which time the buffalo were spread in immense numbers over the Green river and Bear river valleys, and through all the country lying between the Colorado, or Green river of the gulf of California, and Lewis's fork of the Columbia river; the meridian of Fort Hall then forming the western limit of their range. The buffalo then remained for many years in that country, and frequently moved down the valley of the Columbia, on both sides of the river as far as the Fishing fulls. Below this point they never descended in any numbers. About the year 1834 or 1835 they began to diministration very rapidly, and continued to decrease until 1838 or 1840, when, with the country we have just described, they entirely abandoned all the waters of the Pacific north of Lewis's fork of the Columbia. At that time, the Flat. head Indians were in the habit of finding their buffalo on the heads of Salmon river, and other streams of the Columbia; but now they never meet with them farther west than the three forks of the Missouri or the plains of the Yellowstone river.

In the course of our journey it will be remarked that the buffalo have not so entirely abandoned the waters of the Pacific, in the Rocky-mountain region south of the Sweet Water, as in the country north of the Great Pass. This partial distribution can only be accounted for in the great pastoral beauty of that country, which bears marks of having long been one of their favorite haunts, and by the fact that the white hunters have more frequented the northern than the southern region—it being north of the South Pass that the hunters, trappers, and traders, have had their rendezvous for any years past; and from that section also the greater portion of the beaver and rich furs were taken, although always the most dangerous as well as the

most profitable hunting ground.

In that region lying between the Green or Colorado river and the head waters of the Rio del Norte, over the Yampah, Kooyah, White, and Grand rivers—all of which are the waters of the Colorado—the buffalo never extended so far to the westward as they did on the waters of the Columbia; and only in one or two instances have they been known to descend as far west as the mouth of White river. In travelling through the country west of the Rocky mountains, observation readily led me to the impression that the buffalo had, for the first time, crossed that range to the waters of the Pacific only a few years prior to the period we are considering; and in this opinion I am sustained by Mr. Fitzpatrick, and the older trappers in that country. In the region west of the Rocky mountains, we never meet with any of the ancient vestiges which, throughout all the country lying upon their eastern waters, are found in the great highways, continuous for hundreds of miles, always several inches and sometimes several feet in depth, which the buffalo have made in crossing from one river to another, or in traversing the mountain ranges. The Snake Indians, more particularly those low down upon Lewis's fork, have always been very grateful to the American trappers, for the great kindness (as they frequently expressed it) which they did to them, in driving the buffalo so low down the Columbia river.

The extraordinary abundance of the buffalo on the east side of the Rocky

mountains, and dent from the fol and 1836, a trave Rocky mountain river; and, durilarge bands of brived almost with

At this time, the the eastern base southern extremi Platte and Arkan as far south as T

The following a partner in the A by extensive kno region inhabited

"The total ar

American Fur Hudson's Bay All other comp

Making a total as an average ani "In the northy dians but a very s the cost of transpo within a very rec and out of the gr tensive regions in robes whatever ar year, (from Nove obtained in the re hides of bulls are ably not more tha even when they as robes being very twenty skins in a part of autumn, th this time a skin is

From these da bounds, the reade ber annually kille In 1842, I found French traders ex lowing year, large tains at the heads failure of their presented to them

90,000

ty years, and ntry, and the

ck, supported ountry. Our at which time iver and Bear Colorado, or he Columbia limit of their country, and a sides of the ver descended a to diminisuhen, with the the waters of

ime, the Flat-

heads of Sal-

y never meet or the plains

affalo have not remountain ree Great Pass. great pastoral en one of their nore frequentnore frequentne South Pass rous for :...any ne beaver and as well as the

and the head e, and Grand falo never exhe Columbia; descend as far country west npression that waters of the g; and in this ppers in that ver meet with ry lying upon uous for hunfeet in depth, another, or in e particularly grateful to the expressed it) the Columbia

of the Rocky

mountains, and their extraordinary diminution, will be made clearly evident from the following statement: At any time between the years 1824 and 1836, a traveller might start from any given point south or north in the Rocky mountain range, journeying by the most direct route to the Missouri river; and, during the whole distance, his road would be always among large bands of buffalo, which would never be out of his view until he arrived almost within sight of the abodes of civilization.

At this time, the buffalo occupy but a very limited space, principally along the eastern base of the Rocky mountains, sometimes extending at their southern extremity to a considerable distance into the plains between the Platte and Arkansas rivers, and along the eastern frontier of New Mexico

as far south as Texas.

The following statement, which I owe to the kindness of Mr. Sanford, a partner in the American Fur Company, will further illustrate this subject, by extensive knowledge acquired during several years of travel through the region inhabited by the buffalo:

"The total amount of robes annually traded by ourselves and others will not be found to differ much from the following statement:

American Fur Company Hudson's Bay Company	:.		:	•	- 70,000 - 10,000
All other companies, probab	ly	-	•	•	- 10,000

"In the northwest, the Hudson's Bay Company purchase from the Indians but a very small number—their only market being Canada, to which the cost of transportation nearly equals the produce of the furs; and it is only within a very recent period that they have received buffalo robes in trade; and out of the great number of buffalo annually killed throughout the extensive regions inhabited by the Camanches and other kindred tribes, no robes whatever are furnished for trade. During only four months of the year, (from November until March,) the skins are good for dressing; those obtained in the remaining eight months being valueless to traders; and the hides of bulls are never taken off or dressed as robes at any season. Probably not more than one-third of the skins are taken from the animals killed, even when they are in good season, the labor of preparing and dressing the robes being very great; and it is seldom that a lodge trades more than twenty skins in a year. It is during the summer months, and in the early part of autumn, that the greatest number of buffalo are killed, and yet at this time a skin is never taken for the purpose of trade."

From these data, which are certainly limited, and decidedly within, bounds, the reader is left to draw his own inference of the immense number annually killed.

In 1842, I found the Sioux Indians of the Upper Platte demontés, as their French traders expressed it, with the failure of the buffalo; and in the following year, large villages from the Upper Missouri came over to the mountains at the heads of the Platte, in search of them. The rapidly progressive failure of their principal and almost their only means of subsistence has created great alarm among them; and at this time there are only two modes presented to them, by which they see a good prospect for escaping starva-

[174] 146

tion: one of these is to rob the settlements along the frontier of the States; and the other is to form a league between the various tribes of the Sioux nation, the Cheyennes, and Arapahoes, and make war against the Grow nation, in order to take from them their country, which is now the best buffalo country in the west. This plan they now have in consideration; and it would probably be a war of extermination, as the Crows have long been advised of this state of affairs, and say that they are perfectly prepared. These are the best warriors in the Rocky mountains, and are now allied with the Snake Indians; and it is probable that their combination would extend itself to the Utahs, who have long been engaged in war against the Sioux. It is in this section of country that my observation formerly led me to recommend the establishment of a military post.

The farther course of our narrative will give fuller and more detailed information of the present disposition of the buffalo in the country we

visited.

Among the roots we obtained here, I could distinguish only five or six different kinds; and the supply of the Indians whom we met consisted principally of yampah, (anethum, graveolens,) tobacco root, (valeriana,) and a large root of a species of thistle, (circium Virginianum,) which now is occasionally abundant, and is a very agreeably flavored vegetable.

We had been detained so long at the village, that in the afternoon we made only five miles, and encamped on the same river after a day's journey of 19 miles. The Indians informed us that we should reach the big salt water after having slept twice and travelling in a south direction. The stream had here entered a nearly level plain or valley, of good soil, eightor ten miles broad, to which no termination was to be seen, and lying between ranges of mountains which, on the right, were grassy and smooth, unbroken by rock, and lower than on the left, where they were rocky and bald, increasing in height to the southward. On the creek were fringes of young willows, older trees being rarely found on the plains, where the Indians burn the surface to produce better grass. Several magpies (pica Hudsonica) were seen on the creek this afternoon; and a rattlesnake was killed here, the first which had been seen since leaving the eastern plains. Our camp to-night had such a hungry appearance, that I suffered the little cow to be killed, and divided the roots and berries among the people. A number of Indians from the village encamped near.

The weather the next morning was clear, the thermometer at sunrise at 44°.5, and, continuing down the valley, in about five miles we followed the little creek of our encampment to its junction with a larger stream, called Roseaux, or Reed river. Immediately opposite, on the right, the range was gathered into its highest peak, sloping gradually low, and running off to a point apparently some forty or fifty miles below. Between this (now become the valley stream) and the foot of the mountains, we journeyed along a handsome sloping level, which frequent springs from the hills made occasionally mirv, and halted to noon at a swampy spring, where there were good grass and abundant rushes. Here the river was forty feet wide, with a considerable current; and the valley a mile and a half in breadth; the soil being generally good, of a dark color, and apparently well adapted to cultivation. The day had become bright and pleasant, with the thermometer at 71°. By observation, our latitude was 41° 59′ 31″, and the elevation above the sea 4,670 feet. On our left, this afternoon, the range at long intervals formed itself into peaks, appearing to terminate, about forty miles below ly visible; and vise the lake. The fields of artemis encamped on the salt taste, nearly the Bear river enand cold, with hwood, was so wo with a wound in with us until the

September 1 .with clouds; and the road until 8 o' continued to desc into a level plain tains 3,000 and 4. rested upon the p tled with the snow valley below, of The countr the lake, though, vated point, nothi were several isola wards found to be and among the shi misia being the in several species of irequent shrubs. grass for the anin Roseaux, which of its salty taste to pure. On the riv bottoms the abund the banks of Rosea mometer was at 5 making any use of to obtain an emer

Among the usef India-rubber boat, of the northern lal eighteen inches in stern. To lessen into four different large to contain five The Roseaux bein in about one hour ferried across. Treach the outlet at paddled down Bethe mean time pro

clouds, which also

the States: f the Sioux st the Crow ow the best sideration: s have long y prepared. now allied ation would against the ormerly led

ore detailed country we

y five or six et consisted (valeriana,)) which now getable.

fternoon we day's joureach the big ection. The soil, eight or ing between ooth, unbroky and bald, ges of young the Indians Hudsonica) killed here, Our camp

tle cow to be

A number of at sunrise at we followed rger stream, he right, the ow, and run-Between ountains, we ings from the pring, where vas forty feet and a half in parently well ant, with the 31", and the on, the range ninate, about forty miles below, in a rocky cape; beyond which, several others were faintly visible; and we were disappointed when at every little rise we did not see the lake. Towards evening, our way was somewhat obstructed by fields of artemisia, which began to make their appearance here, and we encamped on the Roseaux, the water of which had acquired a decidedly salt taste, nearly opposite to a canon gap in the mountains, through which the Bear river enters this valley. As we encamped, the night set in dark and cold, with heavy rain; and the arcemisia, which was here our only wood, was so wet that it would not burn. A poor, nearly starved dog, with a wound in his side from a ball, came to the camp, and remained

with us until the winter, when he met a very unexpected fate.

September 1.—The morning was squally and cold; the sky scattered over with clouds; and the night had been so uncomfortable, that we were not on the road until 8 o'clock. Travelling between Roseaux and Bear rivers, we continued to descend the valley, which gradually expanded, as we advanced, into a level plain of good soil, about 25 miles in breadth, between mountains 3,000 and 4,000 feet high, rising suddenly to the clouds, which all day rested upon the peaks. These gleamed out in the occasional sunlight, mantled with the snow which had fallen upon them, while it rained on us in the valley below, of which the elevation here was about 4,500 feet above the sea. The country before us plainly indicated that we were approaching the lake, though, as the ground where we were travelling afforded no elevated point, nothing of it as yet could be seen; and at a great distance alread were several isolated mountains, resembling islands, which they were afterwards found to be. On this upper plain the grass was every where dead; and among the shrubs with which it was almost exclusively occupied, (artemisia being the most abundant,) frequently occurred handsome clusters of several species of dieteria in bloom. Purshia tridentata was among the frequent shrubs. Descending to the bottoms of Bear river, we found good grass for the animals, and encamped about 300 yards above the mouth of Roseaux, which here makes its junction, without communicating any of its salty taste to the main stream, of which the water remains perfectly pure. On the river are only willow thickets, (salix longifolia,) and in the bottoms the abundant plants are canes, solidago, and helianthi, and along the banks of Roseaux are fields of malva rotundifolia. At sunset the thermometer was at 54°.5, and the evening clear and calm; but I deferred making any use of it until 1 o'clock in the morning, when I endeavored to obtain an emersion of the first satellite; but it was lost in a bank of clouds, which also rendered our usual observations indifferent.

Among the useful things which formed a portion of our equipage, was an India-rubber hoat, 18 feet long, made somewhat in the form of a bark canoe of the northern lakes. The sides were formed by two air-tight cylinders, eighteen inches in diameter, connected with others forming the bow and stern. To lessen the danger from accidents to the boat, these were divided into four different compartments, and the interior space was sufficiently large to contain five or six persons and a considerable weight of baggage. The Roseaux being too deep to be forded, our boat was filled with air, and in about one hour all the equipage of the camp, carriage and gun included, ferried across. Thinking that perhaps in the course of the day we might reach the outlet at the lake, I got into the boat with Basil Lajeunesse, and paddled down Bear river, intending at night to rejoin the party, which in the mean time proceeded on its way. The river was from sixty to one hundred yards broad, and the water so deep, that even on the comparatively shallow points we could not reach the bottom with 15 feet. On either side were alternately low bottoms and willow points, with an occasional high prairie; and for five or six hours we followed slowly the winding course of the river, which crept along with a sluggish current among frequent détours several miles around, sometimes running for a considerable distance directly up the valley. As we were stealing quietly down the stream, trying in vain to get a shot at a strange large bird that was numerous among the willows. but very shy, we came unexpectedly upon several families of Root Diggers, who were encamped among the rushes on the shore, and appeared very busy about several weirs or nets which had been rudely made of canes and rushes for the purpose of catching fish. They were very much startled at our appearance, but we soon established an acquaintance; and finding that they had some roots. I promised to send some men with goods to trade They had the usual very large heads, remarkable among the Digger tribe, with matted hair, and were almost entirely naked; looking very poor and masereble, as if their lives had been spent in the rushes where they were, beyond which they seemed to have very little knowledge of any thing. From the few words we could comprehend, their language was that of the Snake Indians.

Our boat moved so heavily, that we had made very little progress; and, finding that it would be impossible to overtake the camp, as soon as we were sufficiently far below the Indians, we put to the shore near a high prairie bank, hauled up the boat, and cached our effects in the willows. Ascending the bank, we found that our desultory labor had brought us only a few miles in a direct line; and, going out into the prairie, after a search we found the trail of the camp, which was now nowhere in sight, but had followed the general course of the river in a large circular sweep which it makes at this The sun was about three hours high when we found the trail; and as our people had passed early in the day, we had the prospect of a vigorous walk before us. Immediately where we landed, the high arable plain on which we had been travelling for several days past terminated in extensive low flats, very generally occupied by salt marshes, or beds of shallow lakes, whence the water had in most places evaporated, leaving their hard surface encrusted with a shining white residuum, and absolutely covered with very small univalve shells. As we advanced, the whole country around us assymed this appearance; and there was no other vegetation than the shrubby chenopodiaceous and other apparently saline plants, which were confined to the rising grounds. Here and there on the river bank, which was raised like a levee above the flats through which it ran, was a narrow border of grass and short black-burnt willows; the stream being very deep and sluggish, and sometimes 600 to 800 feet wide. After a rapid walk of about 15 miles, we caught sight of the camp fires among clumps of willows just as the sun had sunk behind the mountains on the west side of the valley, filling the clear sky with a golden yellow. These last rays, to us so precious, could not have revealed a more welcome sight. To the traveller and the hunter, a camp fire in the lonely wilderness is always cheering; and to ourselves, in our present situation, after a hard march in a region of novelty, approaching the debouches of a river, in a lake of almost fabulous reputation, it was doubly so. A plentiful supper of aquatic birds, and the interest of the scene, soon dissipated fatigue; and I obtained during the

night emersions

September 3.—
and the thermo
was sent back w
course across the
was a pretty spo
that we could no
willows; but we
fowl made this n
crotalus) was kil
the camp. On
salicornia herbae

In the afternoous small quantity of was bear meat.

Descending th bar to any further in several branch miry nature of th evidently on the covered the mars at the little delta lake stretching u The river was bo were interspersed species of uniola. morass was anim very wild-rising with a noise like the marshes, and plover.

Although the m lobtained this ev servations. A me our stay in the n 112° 19' 30" west to the barometer, night was clear, v since the first of S to start, Carson re light provision, su ble supply. Mr. scarce, and ditacu hausted by the ne from Mr. Dwight. that place in adv journey to Vanco

Returning about sunset in crossing miles of its course mediately at the b

nparatively

either side

sional high

g course of

ent détours

ice directly

ing in vain

ne willows,

ot Diggers,

eared very

of canes and

startled at

finding that

ods to trade

among the

ed; looking ushes where

edge of any

nguage was

gress; and,

as we were

high prairie

Ascending

a few miles

re found the

ollowed the

nakes at this

e trail; and

of a vigorous

ble plain on

in extensive allow lakes,

hard surface

d with very

round us as-

the shrubby

ere confined

h was raised

w border of

y deep and alk of about

willows just

of the val-

ays, to us so

he traveller

s cheering;

ost fabulous

rds, and the

during the

a region of

night emersions of the second, third, and fourth satellites of Jupiter, with observations for time and latitude.

September 3.—The morning was clear, with a light air from the north, and the thermometer at sourise at 45°.5. At 3 in the morning, Basil was sent back with several men and horses for the boat, which, in a direct course across the flats, was not 10 miles distant; and in the mean time there was a pretty spot of grass here for the animals. The ground was so low that we could not get high enough to see across the river, on account of the willows; but we were evidently in the vicinity of the lake, and the water fowl made this morning a noise like thunder. A pelican (pelecanus onocrotalus) was killed as he passed by, and many geese and ducks flew over the camp. On the dry salt marsh here, is scarce any other plant than salicornia herbacea.

In the afternoon the men returned with the boat, bringing with them a small quantity of roots, and some meat, which the Indians had told them was hear meat.

Descending the river for about three miles in the afternoon, we found a bar to any further travelling in that direction—the stream being scread out in several branches, and covering the low grounds with water, where the miry nature of the bottom did not perwit any further advance. We rere evidently on the border of the lake, although the rushes and cones which covered the marshes prevented any view; and we accordingly encamped at the little delta which forms the mouth of Bear river; a long arm of the lake stretching up to the north between us and the opposite mountains. The river was bordered with a fringe of willows and canes, mong which were interspersed a few plants; and scattered about on the marsh was a species of uniola, closely allied to U. spicata of our sea coast. The whole morass was animated with multitudes of water fowl, which appeared to be very wild—rising for the space of a mile round about at the sound of, a gun, with a noise like distant thunder. Several of the people waded out into the marshes, and we had to-night a delicious supper of ducks, geese, and plover.

Although the moon was bright, the night was otherwise favorable; and lobtained this evening an emersion of the first satellite, with the usual observations. A mean result, depending on various observations made during our stay in the neighborhood, places the mouth of the river in longitude 112° 19' 30" west from Greenwich; latitude 41° 30' 22"; and, according to the barometer, in elevation 4,200 feet above the gulf of Mexico." The night was clear, with considerable dew, which I had remarked every night since the first of September. The next morning, while we were preparing to start, Carson rode into the camp with flour and a few other articles of light provision, sufficient for two or three days—a scanty but very acceptable supply. Mr. Fitzpatrick had not yet arrived, and provisions were very scarce, and difficult to be had at Fort Hall, which had been entirely exhausted by the necessities of the emigrants. He brought me also a letter from Mr. Dwight, who, in company with several emigrants, had reached that place in advance of Mr. Fitzpatrick, and was about continuing his journey to Vancouver.

Returning about five miles up the river, we were occupied until nearly sunset in crossing to the left bank—the stream, which in the last five or six miles of its course, is very much narrower than above, being very deep immediately at the banks; and we had great difficulty in getting our animals

over. The people with the baggage were easily crossed in the boat, and we encamped on the left bank where we crossed the river. At sunset the thermometer was at 75°, and there was some rain during the night, with a thunder storm at a distance.

September 5.—Before us was evidently the bed of the lake, being a great salt marsh, perfectly level and bare, whitened in places by saline efflorescences, with here and there a pool of water, and having the appearance of a very level sea shore at low tide. Immediately along the river was a very narrow strip of vegetation, consisting of willows, helianthi, roses, flowering vines, and grass; bordered on the verge of the great marsh by a fringe of singular plants, which appear to be a shrubby salicornia, or a genus allied to it.

About 12 miles to the southward was one of those isolated mountains, now appearing to be a kind of peninsula; and towards this we accordingly directed our course, as it probably afforded a good view of the lake; but the deepening mud as we advanced forced us to return toward the river, and gain the higher ground at the foot of the eastern mountains. Here we halted for a few minutes at noon, on a beautiful little stream of pure and remarkably clear water, with a bed of rock in situ, on which was an abundant water plant with a white blossom. There was good grass in the bottoms; and, amidst a rather luxuriant growth, its banks were bordered with a large showy plant (eupatorium purpureum,) which I here saw for the first time. We named the stream Clear creek.

We continued our way along the mountain, having found here a broad plainty beaten trail, over what was apparently the shore of the lake in the spring; the ground being high and firm, and the soil excellent and covered with vegetation, among which a leguminous plant (glycyrrhiza lepidota) was a characteristic plant. The ridge here rises abruptly to the height of about 4,000 feet; its face being very prominently marked with a massive stratum of rose-colored granular quartz, which is evidently an altered sedimentary rock; the lines of deposition being very distinct. It is rocky and steep; divided into several mountains; and the rain in the valley appears to be always snow on their summits at this season. Near a remarkable rocky point of the mountain, at a large spring of pure water, were several ha kberry trees, (celtis,) probably a new species, the berries still green; an I a short distance farther, thickets of sumach (rhus.)

On the plain here I noticed blackbirds and grouse. In about seven miles from Clear creek, the trail brought us to a place at the foot of the mountain where there issued with considerable force ten or twelve hot springs, highly impregnated with salt. In one of these, the thermometer stood at 136°, and in another at 132°.5; and the water, which spread in pools over the low ground, was colored red.*

• An analysis of the red earthy matter deposited in the bed of the stream from the springs, gives the following result:

Peroxide of iron -	-		-						33.50
Carbonate of magnesia	-					-			2.40
Carbonate of lime	-			-	-			-	50.43
Sulphate of lime -		-	-						2.00
Chloride of sodium	-	-	-				-		3.45
Silica and alumina			2	-					3.00
Water and loss -	_		1	-			_	• "	5,22
10.3 (4.00)									

At this place to the principal for Weber's fork. on this river, where the principal for the place to the principal for t

clear pure water

September 6 .course for the p way a slough-lik (cratægus) which butte without an our feet beheld Sea, stretching i vision. It was o eagerly over the if the followers the Andes, they certainly a magn pedition; and to den view over th Several large isla whether or not th distance was too land or naked ro over the mountain burst down with from our view. solitary tree, and few miles below and then disappe the lake where a one of the groves grass and an abun

mometer was at a September 7.—
at sunrise of 39°, tended voyage or was selected in a horse pen, for the main. We were none reside upon pared cloth and g

The provisions and our stock red with me only a su and accordingly s of François Lajeu country, was cons provided with go only four days' jo afterwards learned parties of one or the stock of the stock of the parties of one or the stock of the stock of

e boat, and sunset the ght, with a

ing a great aline efflo. appearance river was a nthi, roses. marsh by a , or a genus

mountains. accordingly e lake; but e river, and ere we halture and reas an abunin the botrdered with saw for the

ere a broad e lake in the and covered za lepidota) the height of th a massive altered sediis rocky and lley appears remarkable vere several still green;

about seven e foot of the twelve hot hermometer h spread in

om the springs

33.50 2.40 50.43 2.00

3,45 3.00 5,22

100.00

At this place the trail we had been following turned to the left, apparently with the view of entering a gorge in the mountain, from which issued the principal fork of a large and comparativel well-timbered stream, called Weber's fork. We accordingly turned off towards the lake, and encamped on this river, which was 100 to 150 feet wide, with high banks, and very clear pure water, without the slightest indication of salt.

September 6 .- Leaving the encampment early, we again directed our course for the peninsular butte across a low shrubby plain, crossing in the way a slough-like creek with miry banks, and wooded with thickets of thorn (cratagus) which were loaded with berries. This time we reached the butte without any difficulty, and, ascending to the summit, immediately at our feet beheld the object of our anxious search—the waters of the Inland Sea, stretching in still and solitary grandeur far beyond the limit of our vision. It was one of the great points of the exploration; and as we looked eagerly over the lake in the first emotions of excited pleasure, I am doubtful if the followers of Balboa felt more enthusiasm when, from the heights of the Andes, they saw for the first time the great Western ocean. It was certainly a magnificent object, and a noble terminus to this part of our expedition; and to travellers so long shut up among mountain ranges, a sudden view over the expanse of silent waters had in it something sublime. Several large islands raised their high rocky heads out of the waves; but whether or not they were timbered, was still left to our imagination, as the distance was too great to determine if the dark hues upon them were woodland or naked rock. During the day the clouds had been gathering black over the mountains to the westward, and, while we were looking, a storm burst down with sudden fury upon the lake, and entirely hid the islands from our view. So far as we could see, along the shores there was not a solitary tree, and but little appearance of grass; and on Weber's fork, a few miles below our last encampment, the timber was gathered into groves, and then disappeared entirely. As this appeared to be the nearest point to the lake where a suitable camp could be found, we directed our course to one of the groves, where we found a handsome encampment, with good grass and an abundance of rushes, (equisetum hyemale.) At sunset, the thermometer was at 55°; the evening clear and calm, with some cumuli.

September 7 .- The morning was calm and clear, with a temperature at sunrise of 39°.5. The day was spent in active preparation for our intended voyage on the lake. On the edge of the stream a favorable spot was selected in a grove, and, felling the timber, we made a strong corâl, or horse pen, for the animals, and a little fort for the people who were to remain. We were now probably in the country of the Utah Indians, though none reside upon the lake. The India-rubber boat was repaired with prepared cloth and gum, and filled with air, in readiness for the next day.

The provisions which Carson had brought with him being now exhausted, and our stock reduced to a small quantity of roots, I determined to retain with me only a sufficient number of men for the execution of our design; and accordingly seven were sent back to Fort Hall, under the guidance of François Lajeunesse, who, having been for many years a trapper in the country, was considered an experienced mountaineer. Though they were provided with good horses, and the road was a remarkably plain one of only four days' journey for a horseman, they became bewildered, (as we afterwards learned,) and, losing their way, wandered about the country in parties of one or two, reaching the fort about a week afterwards. Some straggled in of themselves, and the others were brought in by Indians who had picked them up on Snake river, about sixty miles below the fort, tray. elling along the emigrant road in full march for the Lower Columbia. The leader of this adventurous party was François.

Hourly barometrical observations were made during the day, and, after departure of the party for Fort Hall, we occupied ourselves in continuing our little preparations, and in becoming acquainted with the country in the vicinity. The bottoms along the river were timbered with several kinds of willow, hawthorn, and fine cottonwood trees (populus canadensis) with remarkably large leaves, and sixty feet in height by measurement.

We formed now but a small family. With Mr. Preuss and myself, Car. son, Bernier, and Basil Lajeunesse, had been selected for the boat expedition—the first ever attempted on this interior sea; and Badeau, with Derosier, and Jacob, (the colored man,) were to be left in charge of the camp. We were favored with most delightful weather. To-night there was a brilliant sunset of golden orange and green, which left the western sky clear and beautifully pure; but clouds in the east made me lose an occulta-The summer frogs were singing around us, and the evening was very pleasant, with a temperature of 60°—a night of a more southern autumn. For our supper we had yampah, the most agreeably flavored of the roots, seasoned by a small fat duck, which had come in the way of Jacob's rifle. Around our fire to-night were many speculations on what to-morrow would bring forth, and in our busy conjectures we fancied that we should find every one of the large islands a tangled wilderness of trees and shrubbery, teeming with game of every description that the neighboring region afforded, and which the foot of a white man or Indian had never violated. Frequently, during the day, clouds had rested on the summits of their lofty mountains, and we believed that we should find clear streams and springs of fresh water; and we indulged in anticipations of the luxurious repasts with which we were to indemnify ourselves for past privations. Neither, in our discussions, were the whirlpool and other mysterious dangers forgotten, which Indian and hunter's stories attributed to this unexplored lake. The men had discovered that, instead of being strongly sewed (like that of the preceding year, which had so triumphantly rode the cañons of the Upper Great Platte,) our present boat was only pasted together in a very insecure manuer, the maker having been allowed so little time in the construction, that he was obliged to crowd the labor of two months into several days. The insecurity of the boat was sensibly felt by us; and, mingled with the enthusiasm and excitement that we all felt at the prospect of an undertaking which had never before been accomplished, was a certain impression of danger, sufficient to give a serious character to our conversation. The momentary view which had been had of the lake the day before, its great extent and rugged islands, dimly seen amidst the dark waters in the obscurity of the sudden storm, were well calculated to heighten the idea of undefined danger with which the lake was generally associated.

September 8 .- A calm, clear day, with a sunrise temperature of 41°. In view of our present enterprise, a part of the equipment of the boat had been made to consist in three air tight bags, about three feet long, and capable each of containing five gallons. These had been filled with water the night before, and were now placed in the boat, with our blankets and instruments, consisting of a sextant, telescope, spy glass, thermometer, and barometer.

a small black rice denly salt, begin firm. It was a re from the bring w mon salt. Push on board, and at wards a lower of summit of which valley. So long

very gay; but g our frail batteau Although the d lake; and there

We left the c

river, in which t

we neared the

morning we dis

quire one man

air to support th

loitered so mucl

silently along, to

when we reache

filled with fluvi

could get the bo

on a low point at

tity of drift woo

clear; we made

enough had bee

the next mornin

September 9.-

at 49°. As is us

ple had made dr

ways preceded e

ing; but we hur

and have all the

distance became

a sheet of soft m

forming the low

covered with flo

getting overboat

tion, a very curi

mud, as we sank

fresh, with only

bed of fetid muc

We did not ste

L

water fowl.

11' 30".

slowly moving t rection, and reca continued to dec rently clear, of

which was throv

Indians who ne fort, travumbia. The

y, and, after n continuing e country in vith several canadensis surement. myself, Carboat expediau, with Deof the camp. there was a western sky e an occultaevening was southern auwored of the ay of Jacob's at to-morrow at we should es and shrub. poring region ever violated. of their lofty s and springs rious repasts hs. Neither, ngers forgot xplored lake.

(like that of ns of the Upn a very insethe construcinto several
and, mingled
rospect of an
a certain imconversation,
ay before, its
waters in the
nten the idea
stated.

rature of 41°.
the boat had
long, and cad with water
blankets and
nometer, and

We left the camp at sunrise, and had a very pleasant voyage down the river, in which there was generally eight or ten feet of water, deepening as we neared the mouth in the latter part of the day. In the course of the morning we discovered that two of the cylinders leaked so much as to require one man constantly at the bellows, to keep them sufficiently full of air to support the boat. Although we had made a very early start, we loitered so much on the way-stopping every now and then, and floating silently along, to get a shot at a goose or a duck—that it was late in the day when we reached the outlet. The river here divided into several branches, filled with fluvials, and so very shallow that it was with difficulty we could get the boat along, being obliged to get out and wade. We encamped on a low point among rushes and young willows, where there was a quantity of drift wood, which served for our fires. The evening was mild and clear; we made a pleasant bed of the young willows; and geese and ducks enough had been killed for an abundant supper at night, and for breakfast the next morning. The stillness of the night was enlivered by millions of water fowl. Latitude (by observation) 41° 11' 26"; and longitude 112° 11' 30".

September 9.—The day was clear and calm; the thermometer at sunrise at 49°. As is usual with the trappers on the eve of any enterprise, our people had made dreams, and theirs happened to be a bad one—one which always preceded evil-and consequently they looked very gloomy this morning; but we hurried through our breakfast, in order to make an early start, and have all the day before us for our adventure. The channel in a short distance became so shallow that our navigation was at an end, being merely a sheet of soft mud, with a few inches of water, and sometimes none at all, forming the low-water shore of the lake. All this place was absolutely covered with flocks of screaming plover. We took off our clothes, and, getting overboard, commenced dragging the boat—making, by this operation, a very curious trail, and a very disagreeable smell in stirring up the mud, as we sank above the knee at every step. The water here was still fresh, with only an insipid and disagreeable taste, probably derived from the bed of fetid mud. After proceeding in this way about a mile, we came to a small black ridge on the bottom, beyond which the water became suddenly salt, beginning gradually to deepen, and the bottom was sandy and firm. It was a remarkable division, separating the fresh water of the rivers from the briny water of the lake, which was entirely saturated with common salt. Pushing our little vessel across the narrow boundary, we sprang on board, and at length were affoat on the waters of the unknown sea.

We did not steer for the mountainous islands, but directed our course towards a lower one, which it had been decided we should first visit, the summit of which was formed like the crater at the upper end of Bear river valley. So long as we could touch the bottom with our paddles, we were very gay; but gradually, as the water deepened, we became more still in our frail batteau of gum cloth distended with air, and with pasted seams. Although the day was very calm, there was a considerable swell on the lake; and there were white patches of foam on the surface, which were slowly moving to the southward, indicating the set of a current in that direction, and recalling the recollection of the whirlpool stories. The water continued to deepen as we advanced; the lake becoming almost transparently clear, of an extremely beautiful bright green color; and the spray, which was thrown into the boat and over our clothes, was directly con-

verted into a crust of common salt, which covered also our hands and arms. "Captain," said Carson, who for some time had been looking suspiciously at some whitening appearances outside the nearest islands, " what are those yonder?--won't you just take a look with the glass?" We ceased paddling for a moment, and found them to be the caps of the waves that were begin. ning to break under the force of a strong breeze that was coming up the lake. The form of the boat seemed to be an admirable one, and it rode on the waves like a water bird; but, at the same time, it was extremely slow in its progress. When we were a little more than half way across the reach. two of the divisions between the cylinders gave way, and it required the constant use of the bellows to keep in a sufficient quantity of air. For a long time we scarcely seemed to approach our island, but gradually we worked across the rougher sea of the open channel, into the smoother water under the lee of the island; and began to discover that what we took for a long row of pelicans, ranged on the beach, were only low cliffs whitened with salt by the spray of the waves; and about noon we reached the shore. the transparency of the water enabling us to see the bottom at a consider. able depth.

It was a handsome broad beach where we landed, behind which the hill, into which the island was gathered, rose somewhat abruptly; and a point of rock at one end enclosed it in a sheltering way; and as there was an abundance of drift wo dralong the shore, it offered us a pleasant encampment. We did not suffer our fragile boat to touch the sharp rocks; but, getting overboard, discharged the baggage, and, lifting it gently out of the water, carried it to the upper part of the beach, which was composed of

very small fragments of rock.

Among the successive banks of the beach, formed by the action of the waves, our attention, as we approached the island, had been attracted by one 10 to 20 feet in breadth, of a dark-brown color. Being more closely examined, this was found to be composed, to the depth of seven or eight and twelve inches, entirely of the larvæ of insects, or, in common language, of the skins of worms, about the size of a grain of oats, which had been

washed up by the waters of the lake.

Alluding to this subject some months afterwards, when travelling through a more southern portion of this region, in company with Mr. Joseph Walker, an old hunter. I was informed by him, that, wandering with a party of men in a mountain country east of the great Californian range, he surprised t party of several Indian families encomped near a small salt lake, who abandoned their lodges at his approach, leaving every thing behind them. Being in a starving condition, they were delighted to find in the abandoned lodges a number of skin bags, containing a quantity of what appeared to be fish, dried and pounded. On this they made a hearty supper; and were gathering around an abundant breakfast the next morning, when Mr. Walker discovered that it was with these, or a similar worm, that the bags had been filled. The stomachs of the stout trappers were not proof against their prejudices, and the repulsive food was suddenly rejected. Mr. Walker had further opportunities of seeing these worms used as an article of food; and I:am inclined to think they are the same as those we saw, and appear to be a product of the self-lakes. It may be well to recall to your mind that Mr. Walker was associated with Captain Bonneville in his expedition to the Rocky mountains, and has since that time remained in the country, gengrally, residing in some one of the Snake villages, when not engaged in one ds and arms. suspiciously hat are those sed paddling were begin. ming up the nd it rode on mely slow in iss the reach, required the fair. For a gradually we oother water we took for iffs whitened ed the shore. t a consider

.

hich the hill, ; and a point there was an sant encampp rocks; but, tly out of the composed of

action of the attracted by more closely even or eight on language, ich had been

lling through
eph Walker,
party of men
e surprised a
e, who abanthem. Bee abandoned
peared to be
r; and were
Mr. Walker
ags had been
ist their preWalker had
of food; and
appear to be
ind that Mr.
dition to the
puntry; gen-



of his numerous the best and brav

The chiffs and crustation of sait. orating water, wh the rocks, was co thickness. It appe of our greatest wa dried in the sun, of very excellent was collected for insects.

Carrying with we ascended to th above the lake. the lake, enclosed marshy flats and ex places came direc Following with ou dications of a com other rivers ; but with cortainty. 4,000 feet high, e position enabled u with the mountain usually indicated of we have preferred precisely as we w more complete de scale is nearly six the extent of our o the waters were a spring, it is probal and the surface of will be indicated to tains) the view w pearing above the vague and undefin out beneath us, ar hung so much dou us, I could hardly ploration; but the tion of the advance that I was unwilli therefore unwilling ished for the prese geography of the were the first who islands, and broke itude of the place. fell off on every s of his numerous trapping expeditions, in which he is celebrated as one of the best and bravest leaders who have ever been in the country.

The chiffs and masses of rock along the shore were whitened by an incrustation of salt where the waves dashed up against them; and the evaporating water, which had been left in holes and hollows on the surface of the rocks, was covered with a crust of salt about one-eighth of an inch in thickness. It appeared strange that, in the midst of this grand reservoir, one of our greatest wants lately had been salt. Exposed to be more perfectly dried in the sun, this became very white and fine, having the usual flavor of very excellent common salt, without any foreign taste; but only a little was collected for present use, as there was in it a number of small black insects.

Carrying with us the barometer and other instruments, in the afternoon we ascended to the highest point of the island—a bare rocky peak, 800 feet above the lake. Standing on the summit, we enjoyed an extended view of the lake, enclosed in a basin of rugged mountains, which sometimes left marshy flats and extensive bottoms between them and the shore, and in other places came directly down into the water with bold and precipitous bluffs. Following with our glasses the irregular shores, we searched for some indications of a communication with other bodies of water, or the entrance of other rivers; but the distance was so great that we could make out nothing with certainty. To the southward, several peninsular mountains, 3,000 or 4,000 feet high, entered the lake, appearing, so far as the distance and our position enabled us to determine, to be connected by flats and low ridges with the mountains in the rear. Although these are probably the islands usually indicated on maps of this region as entirely detached from the shore, we have preferred to represent them, in the small map on the preceding page, precisely as we were enabled to sketch them on the ground, leaving their more complete delineation for a future survey. The sketch, of which the scale is nearly sixteen miles to an inch, is introduced only to show clearly the extent of our operations, which, it will be remembered, were made when the waters were at their lowest stage. At the season of high waters in the spring, it is probable that all the marshes and low grounds are overflowed, and the surface of the lake considerably greater. In several places (which will be indicated to you in the sketch, by the absence of the bordering mountains) the view was of unlimited extent—here and there a rocky islet appearing above the water at a great distance; and beyond, every thing was vegue and undefined. As we looked over the vast expanse of water spread out beneath us, and strained our eyes along the silent shores over which hung so much doubt and uncertainty, and which were so full of interest to us, I could hardly repress the almost irresistible desire to continue our exploration; but the lengthening snow on the mountains was a plain indication of the advancing season, and our frail linen boat appeared so insecure that I was unwilling to trust our lives to the uncertainties of the lake. therefore unwillingly resolved to terminate our survey here, and remain satished for the present with what we had been able to add to the unknown geography of the region. We felt pleasure also in remembering that we were the first who, in the traditionary annals of the country, had visited the islands, and broken, with the cheerful sound of Luman voices, the long solitude of the place. From the point where we were standing, the ground tell off on every side to the water, giving us a perfect view of the island, which is twelve or thirteer miles in circumference, being simply a rocky hill, on which there is neither water nor trees of any kind; although the Fremontia vermicularis, which was in great abundance, might easily be mistaken for timber at a distance. The plant seemed here to delighting congenial air, growing in extraordinary luxuriance seven to eight feet high and was very abundant on the upper parts of the island, where it was almost the only plant. This is eminently a saline shrub; its leaves have a very salt taste; and it luxuriates in saline soils, where it is usually a char. acteristic. It is widely diffused over all this country. A chenopodiaceous snrub, which is a new species of OBIONE, (O. rigida, Torr. & Frem.) was equally characteristic of the lower parts of the island. These two are the striking plants on the island, and belong to a class of plants which form a prominent feature in the vegetation of this country. On the lower parts of the island, also, a prickly pear of very large size was frequent. On the shore, near the water, was a woolly species of phaca; and a new species of umbelliferous plant (leptotæmia) was scattered about in very considerable abundance. These constituted all the vegetation that now appeared upon the island.

I accidentally left on the summit the brass cover to the object end of my spy glass; and as it will probably remain there undisturbed by Indians, it will furnish matter of speculation to some future traveller. In our excursions about the island, we did not meet with any kind of animal; a magnie, and another larger bird, probably attracted by the smoke of our fire, paid us a visit from the shore and were the only living things seen during our stay. The rock constituting the cliffs along the shore where we were encamped, is a talcous rock, or stealite, with brown spar.

At sunset, the temperature was 70°. We had arrived just in time to obtain a meridian altitude of the sun, and other observations were obtained this evening, which place our camp in latitude 41° 10′ 42″, and longitude 112° 21′ 05″ from Greenwich. From a discussion of the barometrical observations made during our stay on the shores of the lake, we have adopted 4,200 feet for its elevation above the gulf of Mexico. In the first disappointment we felt from the dissipation of our dream of the fertile islands, I

Called this Disappointment island.

Out of the drift wood, we made corselves pleasant little lodges, open to the water, and, after having kindled large fires to excite the wonder of any straggling savage on the lake shores, lay down, for the first time in a long journey, in perfect security; no one thinking about his arms. The evening was extremely bright and pleasant; but the wind rose during the night, and the waves began to break heavily on the shore, making our island tremble. I had not expected in our inland journey to hear the roar of an ocean surf; and the straugeness of our situation, and the excitement we felt in the associated interests of the place, made this one of the most interesting nights I remember during our long expedition.

In the morning, the surf was breaking heavily on the shore, and we were up early. The lake was dark and agitated, and we hurried through our scanty breakfast, and embarked—having first filled one of the buckets with water from the lake, of which it was intended to make salt. The sun had risen by the time we were ready to start; and it was blowing a strong gale of wind, almost directly off the shore, and raising a considerable sea, in which our boat strained very much. It roughened as we got away from the island, and it required all the efforts of the men to make any head against the wind and sea; the gale rising with the sun, and there

was danger of heir At the distance of feet, with a clay be labor, and during dling, during whice courage the men, depth, and the chaboat when we fout a low point of much we unloaded the barmer ground. We carried the barome the lake. Mr. Promiles distant; Bas and baggage.

The rude-lookin
and boat lying on t
Fisherman's camp.
OBIONE, (O. confer
grounds, with inter
clay soil, with a fe
The horses arriv
increased to such a

we were obliged to lake had already revenue as we rode off, we for the low plain throcompact growth of was sandy and saling bare of vegetation, spersed among the the plants were printrub, five to eight aris, and a shrubby the camp in time to were received with been unable to see uneasiness.

Seplember 11.—'
ome further observable, the from the laute, the five gallons of very white salt d solution. A por malysis—giving, it

Chloride of sodium Chloride of calcium Cloride of magnesi although the ot easily be delightina the feet high. re it was al. aves have a ually a char. opodiaceous Frem ,) was two are the vhich form a ower parts of On the shore. ecies of um. considerable peared upon

ect end of my by Indians, it n our excurmal; a mage of our fire, s seen during ere we were

n time to obere obtained nd longitude ometrical obnave adopted e first disapile islands, [

lges, open to onder of any ime in a long The even-

ng the night, g our island he roar of an citement we the most in-

ore, and we ried through the buckets salt. The s blowing a consider d as we got nen to make n, and there

was danger of being blown into one of the open reaches beyond the island. At the distance of half a mile from the beach, the depth of water was 16 feet, with a clay bottom; but, as the working of the boat was very severe labor, and during the operation of rounding it was necessary to cease paddling, during which the boat lost considerable way, I was unwilling to discourage the men, and reluctantly gave up my intention of ascertaining the depth, and the character of the bed. There was a general shout in the boat when we found ourselves in one fathom, and we soon after landed on a low point of mud, immediately under the butte of the peninsula, where we unloaded the boat, and carried the baggage about a quarter of a mile to firmer ground. We arrived just in time for meridian observation, and carried the barometer to the summit of the butte, which is 500 feet above, the lake. Mr. Preuss set off on foot for the camp, which was about nine, miles distant; Basil accompanying him, to bring back horses for the boat and baggage.

The rude-looking shelter we raised on the shore, our scattered baggage and boat lying on the beach, made quite a picture; and we called this the Fisherman's camp. Lynosiris graveolens, and another new species of OBIONE, (O. contertifolia—Torr. & Frem.,) were growing on the low grounds, with interspersed spots of an unwholesome salt grass, on a saline

clay soil, with a few other plants.

'The horses arrived late in the afternoon, by which time the gate had increased to such a height that a man could scarcely stand before it; and we were obliged to pack our baggage hastily, as the rising water of the lake had already reached the point where we were halted. Looking back as we rode off, we found the place of recent encampment entirely covered. The low plain through which we rode to the camp was covered with a compact growth of shrubs of extraordinary size and luxuriance. The soil was sandy and saline; flat places, resembling the beds of ponds, that were bare of vegetation, and covered with a powdery white salts, being interspersed among the shrubs. Artemisia tridentata was very abundant, but the plants were principally saline; a large and vigorous chenopodiaceous shrub, five to eight feet high, being characteristic, with Fremontia vermicuaris, and a shrubby plant which seems to be a new salicornia. We reached the camp in time to escape a thunder storm which blackened the sky, and were received with a discharge of the howitzer by the people, who, having been unable to see any thing of us on the lake, had begun to feel some

September 11.—To-day we remained at this camp, in order to obtain some further observations, and to boil down the water which had been brought from the lake, for a supply of salt. Roughly evaporated over the fire, the five gallons of water yielded fourteen pints of very fine-grained and very white salt, of which the whole lake may be regarded as a saturated solution. A portion of the salt thus obtained has been subjected to analysis—giving, in 100 parts, the following proportions:

Analysis of the salt.

Chloride of sodium, (c	ommon s	salt)	•		-	•	97.80
Chloride of calcium	•	•	-	•	•	•	0.61
Cloride of magnesium		-		-	•	•	0.24

Sulphate of sod	e -		-	/ 4	0.00	•	- 0.23
Sulphate of lim	e	1 - 3"	-	-			- 1.12
		100					-
						1 10	100.00

Glancing your eye along the map, you will see a small stream entering the Utah lake, south of the Spanish fork, and the first waters of that lake which our road of 1844 crosses in coming up from the southward. When I was on this stream with Mr. Walker in that year, he informed me that on the upper part of the river are immense beds of rock salt of very great thickness, which he had frequently visited. Farther to the southward, the rivers which are affluent to the Colorado, such as the Rio Virgen, and Gila river, near their mouths, are impregnated with salt by the cliffs of rock salt between which they pass. These mines occur in the same ridge in which, about 120 miles to the northward, and subsequently in their more immediate neighborhood, we discovered the fossils belonging to the oolitic period, and they are probably connected with that formation, and are the deposite from which the Great Lake obtains its salt. Had we remained longer, we should have found them in its bed, and in the mountains around its shores.

By observation, the latitude of this camp is 41° 15'.50", and longitude 112° 06' 43".

The observations made during our stay give for the rate of the chronometer 31".72; corresponding almost exactly with the rate obtained at St. Vrain's fort. Barometrical observations were made hourly during the day. This morning we breakfasted on yampah, and had only kamás for supper; but a cup of good coffee still distinguished us from our Diggu acquaintances.

September 13.—The morning was clear and calm, with a temperature at survise of 32°. We resumed our journey late in the day, returningly nearly the same route which we had travelled in coming to the lake; and, avoiding the passage of Hawthorn creek, struck the hills a little below the hot salt springs. The flat plain we had here passed over consisted alternately of tolerably good sandy soil and of saline plats. We encamped early on Clear creek, at the foot of the high ridge; one of the peaks of which we ascertained by measurement to be 4,210 feet above the lake, or about 8,400 feet above the sea. Behind these from peaks the ridge rises towards the Bear river mountains, which are probably as high as the Wind river chain. This creek is here unusually well timbered with a variety of trees. Among them were birch(belula,) the narrow-leaved poplar (popular angustifolia,) several kinds of willow (salix,) hawthorn (cratægus,) alder (alnus viridis,) and cerasus, with an oak allied to quercus alba, but very distinct from that or any other species in the United States.

We had to night a supper of sea gulls, which Carson killed near the lake. Although cool, the thermometer standing at 47°, musquitoes were sufficiently numerous to be troublesome this evening.

September 13.—Continuing up the river valley, we crossed several small streams; the mountains on the right appearing to consist of the blue limestone, which we had observed in the same ridge to the northward, alternating here with a granular quartz already mentioned. One of these streams, which forms a smaller lake near the river, was broken up into several channels; and the irrigated bottom of fertile soil was covered with innumerable flowers, among which were purple fields of eupatorium purpureum, with

helianthi, a han plants in bloom. we found five or rate, consisting p escing a salt upo and the rocks in common salt cry ation upon leave There were rush the hills was ver grass is entirely d a cut-off, the can compass. The n very excellent ob Bot servations. as our observation incorrect longitud emersion at the c According to thes tude 41° 42' 43". between St. Vrai directly determin this place.

The people toquiet and peaceab not even a solitar pected supply of p the gun was fired with no response.

September 14.—
down to the river
stream being wid
at the foot of the
made a noon halt
pleasant, the suns

The people this kill a fat young he ladians, and they Preuss and myself dices, and preferrif a crime had bee

The next day we black and good, co salt plains. We two families of Sn of kooyah. They upon pieces of bu bushel of the roots the ordinary size co and well flavored, twelve or fifteen habout as little laboration.

- 0.23 - 1.12

100.00

eam entering s of that lake ward. When ed me that on y great thickrd, the rivers and Gila river, rock salt bedge in which, ore immediate ic period, and deposite from ,er, we should shores.

of the chrorate obtained hourly during d only kamás m our Digger

and longitude

temperature, returning by he lake; and, ttle below the onsisted alterve encamped the peaks of the lake, or he ridge rises has the Wind ha variety of plar (populuratægus,) alus alba, but ates.

near the lake. ere sufficient

several small he blue limeard, alternatbese streams, several chaninnumerable pureum, with helianthi, a handsome solidago (S. canadensis,) and a variety of other plants in bloom. Continuing along the foot of the hills, in the afternoon we found five or six hot springs gurbing out together, beneath a conglomerate, consisting principally of fragments of a grayish-blue limestone, efflorescing a salt upon the surface. The temperature of these springs was 134% and the rocks in the bed were colored with a red deposito, and there was common salt crystallized on the margin. There was also a white incrustation upon leaves and roots, consisting principally of carbonate of lime. There were rushes seen along the road this afternoon, and the soil under the hills was very black, and apparently very good; but at this time the grass is entirely dried up. We encamped on Dear river, immediately below a cut-off, the cañon by which the river enters this valley bearing north by compass. The night was mild, with a very clear sky; and I obtained a very excellent observation of an occultation of Tau. Arietis, with other ob-Both immersion and emersion of the star were observed; but, as our observations have shown, the phase at the bright limb generally gives incorrect longitudes, and we have adopted the result obtained from the emersion at the dark limb, without allowing any weight to the immersion. According to these observations, the longitude is 112° 05' 12", and the latiinde 41° 42′ 43″. All the longitudes on the line of our outward journey. between St. Vrain's fort and the Dalles of the Columbia, which were not directly determined by satellites, have been chronometrically referred to this place.

The people to-day were rather low-spirited, hunger making them very quiet and peaceable; and there was rarely an oath to be heard in the camputer even a solitary enfant de garce. It was time for the men with an expected supply of provisions from Fitzpatrick to be in the neighborhood; and the gun was fired at evening, to give them notice of our locality, but met

with no response.

September 14.—About four miles from this encampment, the trail led us down to the river, where we unexpectedly found an excellent ford—the stream being widened by an island, and not yet disengaged from the hills at the foot of the range. We encamped on a little creek where we had made a noon halt in descending the river. The night was very clear and pleasant, the sunset temperature being 67°.

The people this evening looked so forlorn, that I gave them permission to kill a fat young horse, which I had, purchased with goods from the Snake Indians, and they were very soon restored to gayety and good humor. Mr. Preuss and myself could not yet overcome some remains of civilized prejudices, and preferred to starve a little longer; feeling as much saddened as

if a crime had been committed.

The next day we continued up the valley, the soil being sometimes very black and good, occasionally gravelly, and occasionally a kind of naked salt plains. We found on the way this morning a small encampment of two families of Snake Indians, from whom we purchased a small quantity of kooyah. They had piles of seeds, of three different kinds, spread out upon pieces of buffalo robe; and the squaws had just gathered about a bushel of the roots of a thistle, (circium Virginianum.) They were about the ordinary size of carrots, and, as I have previously mentioned, are sweet and well flavored, requiring only a long preparation. They had a band of twelve or fifteen horses, and appeared to be growing in the sunshine with about as little labor as the plants they were eating.

Shortly afterwards we met, an Indian on horseback who had killed an antelope, which we purchased from him for a little powder and some balls. We crossed the Roseaux, and encamped on the left bank; halting early for the pleasure of enjoying a wholesome and abundant supper, and were pleas. antly engaged in protracting our unusual comfort, when Tabeau galloped into the camp with news that Mr. Fitzpatrick was encamped close by us. with a good supply of provisions-flour, rice, and dried meat, and even a little butter. Excitement to-night made us all wakeful; and after a break. fast before sunrise the next morning, we were again on the road, and, con. tinuing up the valley, crossed some high points of hills, and halted to noon on the same stream, near several lodges of Snake Indians, from whom we purchased about a bushel of service berries, partially dried. By the gift of a knife, I prevailed upon a little boy to show me the kooyah plant, which proved to be valeriana edulis. The root, which constitutes the kooyah, is large, of a very bright yellow color, with the characteristic odor, but not so fully developed as in the prepared substance. It loves the rich moist soil of river bottoms, which was the locality in which I always afterwards found it. It was now entirely out of bloom; according to my observation, flowering in the months of May and June. In the afternoon we entered a long ravine leading to a pass in the dividing ridge between the waters of Bear river and the Snake river, or Lewis's fork of the Columbia; our way being very much impeded, and almost entirely blocked up, by compact fields of luxuriant artemisia. Taking leave at this point of the waters of Bear river, and of the geographical basin which encloses the system of rivers and creeks which belong to the Great Salt Lake, and which so richly descrives a future detailed and ample exploration, I can say of it, in general terms, that the bottoms of this river, (Bear,) and of some of the creeks which I saw, form a natural resting and recruiting station for travellers, now, and in all time to come. The bottoms are extensive; water excellent; timber sufficient; the soil good, and well adapted to the grains and grasses suited to such an elevated region. A military post, and a civilized settlement, would be of great value here; and cattle and horses would do well where grass and salt so much abound. The lake will furnish exhaustless supplies of salt. All the mountain sides here are covered with a valuable nutritious grass, called bunch grass, from the form in which it grows, which has a second growth in the fall. The beasts of the Indians were fat upon it; our own foundit a good subsistence; and its quantity will sustain any amount of cattle, and make this truly a bucolic region.

We met here an Indian family on horseback, which had been out to gather service berries, and were returning loaded. This tree was scattered about on the hills; and the upper part of the pass was timbered with aspen; (populus trem.,) the common blue flowering flax occurring among the plants. The approach to the pass was very steep; and the summit about 6,300 feet above the sea—probably only an uncertain approximation, as at the time of observation it was blowing a violent gale of wind from the northwest, with cumuli scattered in masses over the sky, the day otherwise bright and clear. We descended, by a steep slope, into a broad open valley—good soil; from four to five miles wide; coming down immediately upon one of the headwaters of the Pannack river, which here loses itself in swampy ground. The appearance of the country here is not very interesting. On either side is a regular range of mountains of the usual character, with a little timber, tolerably rocky on the right, and higher and more smooth on the left, with

still higher peak level road; but is at dark. The nartemisia, which abundant. This bottoms where is water does not re the sea about 5,

At night scatt camps of the Ind we travelled thro pelled to exert a the Rocky moun

At sunset the September 17. at daylight being tain country a re temperatures, wh casionally greate a few hours woul reached the main ing here 14 mile feet high, partly prominent peak, this stream, and occurred so frequ the soil appeared into a great variet at sunset of 59°. sion of the first s markably bright, satellite and chro 44' 40".

September 18.sunrise. After t the Columbia, in mark in the cou which so often or guage of the cou naturalized in the render it in Engl alent. It is appl and reach ioo h to be called mou most descriptive translation, or pa landmarks, famili Covered as far as of this plain obta agreeably surpris valley with scatt miles distant, we ad killed an some balls. ng early for were pleas. au galloped close by us, and even a ter a break. id, and, conlted to noon m whom we y the gift of plant, which ie kooyah, is or, but not so ch moist soil wards found tion, flowertered a long iters of Bear ar way being pact fields of f Bear river. 's and creeks i ves a future ms, that the

I saw, form d in all time er sufficient; d to such an would be of crass and salt of salt. All grass, called cond growth own found it

out to gather ttered about aspen; (popg the plants ut 6,300 feet t the time of thwest, with ht and clear. d soil; from of the headmpy ground. either side little timber, he left, with

of cattle, and

still higher peaks looking out above the range. The valley afforded a good level road; but it was late when it brought us to water, and we encamped at dark. The northwest wind had blown up very cold weather, and the artemisia, which was our fire wood to-night, did not happen to be very abundant. This plant loves a dry, sandy soil, and cannot grow in the good bottoms where it is rich and moist, but on every little eminence, where water does not rest long, it maintains absolute possession. Elevation above the sea about 5,100 feet.

At night scattered fires glimmered along the mountains, pointing out camps of the Indians; and we contrasted the comparative security in which we travelled through this country, with the guarded vigilance we were compelled to exert among the Sioux and other Indians on the eastern side of the Rocky mountains.

At sunset the thermometer was at 50°, and at midnight at 30°.

September 17.—The morning sky was calm and clear, the temperature at daylight being 25°, and at sunrise 20°. There is throughout this mountain country a remarkable difference between the morning and midday temperatures, which at this season was very generally 40° or 50°, and occasionally greater; and frequently, after a very frosty morning, the heat in a few hours would render the thinnest clothing agreeable. About noon we reached the main fork. The Pannack river was before us; the valley being here 14 mile wide, fertile, and bordered by smooth hills, not over 500 feet high, partly covered with cedar; a high adge, in which there is a prominent peak, rising behind those on the left. We continued to descend this stream, and found on it at night a warm and comfortable camp. Flax occurred so frequently during the day as to be almost a characteristic, and the soil appeared excellent. The opposite hills on the right are broken here into a great variety of shapes. The evening was gusty, with a temperature at sunset of 59°. I obtained, about midnight, an observation of an emersion of the first satellite; the night being calm and very clear, the stars remarkably bright, and the thermometer at 30°. Longitude, from mean of satellite and chronometer, 112° 29' 52"; and latitude, by observation, 42° 44' 40".

September 18.—The day clear and calm, with a temperature of 25° at sunrise. After travelling seven or eight miles, we emerged on the plains of the Columbia, in sight of the famous " Three Buttes," a well-known landmark in the country, distant about 45 miles. The French word butte, which so often occurs in this narrative, is retained from the familiar language of the country, and identifies the objects to which it refers. It is naturalized in the region of the Rocky mountains; and, even if desirable to render it in English, I know of no word which would be its precise equiv. alent. It is applied to the detached hills and ridges which rise abruptly, and reach too high to be called hills or ridges, and not high enough to be called mountains. Knob, as applied in the western States, is their most descriptive term in English. Cerro is the Spanish term; but no translation, or paraphrasis, would preserve the identity of these picturesque landmarks, familiar to the traveller, and often seen at a great distance. Covered as far as could be seen with artemisia, the dark and ugly appearance of this plain obtained for it the name of the Sage Desert; and we were agreeably surprised, on reaching the Portneuf river, to see a beautiful green valley with scattered timber spread out beneath us, on which, about four miles distant, were glistening the white walls of the fort. The Portneuf runs along the upland plain nearly to its mouth, and an abrupt descent of perhaps \$00 feet brought us down immediately upon the stream, which at the ford is 100 yards wide and 3 feet deep, with clear water, a swift current, and gravelly bed; but a little higher up the breadth was only about

35 yards, with apparently deep water.

In the bottom I remarked a very great number of springs and sloughs, with remarkably clear water and gravel beds. At sunset we encamped with Mr. Talbot and our friends, who came on to Fort Hall when we went to the lake, and whom we had the satisfaction to find all well, neither party having met with any mischance in the interval of our separation. They, too, had had their share of fatigue and scanty provisions, as there had been very little game left on the trail of the populous emigration; and Mr. Fitzpatrick had rigidly husbanded our stock of flour and light provisions, in view of the approaching winter and the long journey before us.

September 19.—This morning the sky was very dark and gloomy, and at daylight it began snowing thickly, and continued all day, with cold, disagreeable weather. At sunrise the temperature was 43°. I rode up to the fort, and purchased from Mr. Grant (the officer in charge of the post) several very indifferent horses, and five oxen in very fine order, which were received at the camp with great satisfaction; and, one being killed at evening, the usual gayety and good humor were at once restored. Night came

in stormy.

September 20.—We had a night of snow and rain, and the thermometer at sunrise was at 34°; the morning was dark, with a steady rain, and there was still an inch of snow on the ground, with an abundance on the neighboring hills and mountains. The sudden change in the weather was had for our animals, who trembled and shivered in the cold—sometimes taking refuge in the timber, and now and then coming out and raking the snow off the ground for a little grass, or eating the young willows.

September 21.—Ice made tolerably thick during the night, and in the morning the weather cleared up very bright, with a temperature at sunrise of 29°; and I obtained a meridian observation for latitude at the fort, with observations for time. The sky was again covered in the afternoon, and

the thermometer at sunset 48°.

September 22 .- The morning was cloudy and unpleasant, and at sunrise

a cold rain commenced, with a temperature of 41°.

The early approach of winter, and the difficulty of supporting a large party, determined me to send back a number of the men who had become satisfied that they were not fitted for the laborious service and frequent privation to which they were necessarily exposed, and which there was reason to believe would become more severe in the further extension of the voyage. I accordingly called them together, and, informing them of my intention to continue our journey during the ensuing winter, in the course of which they would probably be exposed to considerable hardship, succeeded in prevailing upon a number of them to return voluntarily. These were: Charles De Forrest, Henry Lee, J. Campbell, Wm. Creuss, A. Vasquez, A. Pera, Patrick White, B. Tesson, M. Creely, François Lajeunesse, Basil Lajeunesse. Among these, I regretted very much to lose Basil Lajeunesse, one of the best men in my party, who was obliged, by the condition of his family, to be at home in the coming winter. Our preparations having been completed in the interval of our stay here, both parties were ready this morning to resume their respective routes.

Except that t Hall very muc described to y gration. It is formed by the bia, which it e ally to the mo or three miles. Bear river to 1 of Westport, or great South Pa along the barre a distance of n ground sufficie pasturage enou their recent pa in insufficient small and remot of its own wan of civilization. depot of Vanco lumbia river, an can military pos against the Indi in their disposit of their equipag from the produc gration. Such to Oregon) wou supplies and rep vans, which may desolate and inh

I subjoin an a will be of assista eral character in but the analysis

Silica Alumina
Carbonate of lim
Carbonate of ma
Oxide of iron
Organic vegetabl
Water and loss

Our observation on 30", and in earth Taking leave

t descent of m, which at a swift curs only about

nd sloughs, amped with we went to either party ion. They, as there had on; and Make t provisions, we us.

gloomy, and ith cold, disode up to the ne post) sevwhich were illed at even-Night came

thermometer in, and there on the neighber was had etimes taking ing the snow

t, and in the are at sunrise the fort, with termoon, and

nd at sunrise

orting a large had become frequent price was reason of the voyage y intention to rse of which succeeded in These were:

Vasquez, A. unesse, Basil Lajeunesse, ondition of his having been re ready this

Except that there is a greater quantity of wood used in its construction, Fort Hall very much resembles the other trading posts which have been already described to you, and would be another excellent post of relief for the emigration. It is in the low, rich bottom of a valley, apparently 20 miles long. formed by the confluence of Portneuf river with Lewis's fork of the Columbia, which it enters about nine miles below the fort, and narrowing gradually to the mouth of the Pannack river, where it has a breadth of only two or three miles. Allowing 50 miles for the road from the Beer springs of Bear river to Fort Hall, its distance along the travelled road from the town of Westport, on the frontier of Missouri, by way of Fort Laramie and the great South Pass, is 1,323 miles. Beyond this place, on the line of road along the barren valley of the Upper Columbia, there does not occur, for a distance of nearly three hundred miles to the westward, a fertile spot of ground sufficiently large to produce the necessary quantity of grain, or pasturage enough to allow even a temporary repose to the emigrants. On their recent passage, they had been able to obtain, at very high prices and in insufficient quantity, only such assistance as could be afforded by a small and remote trading post—and that a foreign one—which, in the supply of its own wants, had necessarily drawn around it some of the resources of civilization, but which obtained nearly all its supplies from the distant depot of Vancouver, by a difficult water carriage of 250 miles up the Columbia river, and a land carriage by pack horses of 600 miles. An American inilitary post sufficiently strong to give to their road a perfect security against the Indian tribes, who are unsettled in locality and very uncertain in their disposition, and which, with the necessary facilities for the repair of their equipage, would be able to afford them relief in stock and grain from the produce of the post, would be of extraordinary value to the emigration. Such a post (and all others which may be established on the line to Oregon) would naturally form the nucleus of a settlement, at which supplies and repose would be obtained by the emigrant, or trading caravans, which may hereafter traverse these elevated, and, in many places, desolate and inhospitable regions.

I subjoin an analysis of the soil in the river bottom near Fort Hall, which will be of assistance in enabling you to form some correct idea of its general character in the neighboring country. I characterize it as good land,


but the analysis will show its precise properties.

Analysis of soil.

Silica -	-	•	-	-	•	-	-	68.55
Alumina	•	•	-	-	-	-		7.45
Carbonate of		•	-	-	•	-	•	8.51
Carbonate of	magnes	ia -	-	•	•	-	-	5.09
Oxide of iron	1 -	-	-	•		-	-	1.40
Organic vege	etable m	atter	•	-	-	2	-	4.74
Water and Io	ss -	•	-	-	-	•	•	4.26
								190.00

Our observations place this post in local tode 118° \$9° 54", latitude 43° 01' 30", and in elevation above the sea 4.500 feet.

Taking leave of the homeward party, we resumed our journey down



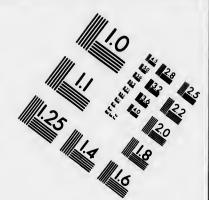
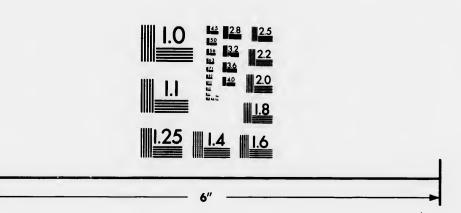


IMAGE EVALUATION TEST TARGET (MT-3)



Photographic Sciences Corporation

23 WEST MAIN STREET WEBSTER, N.Y. 14580 (716) 872-4503

STATE OF THE STATE



[174] .164

the valley, the weather being very cold, and the rain coming in hard gusts, which the wind blew directly in our faces. We forded the Portneuf in a storm of rain, the water in the river being frequently up to the axles, and about 110 yards wide. After the gust, the weather improved a little, and we encamped about three miles below, at the mouth of the Pannack river, on Lewis's fork, which here has a breadth of about 120 yards. The temperature at sunset was 42°; the sky partially covered with dark, rainy clouds.

September 23.—The temperature at sunrise was 32°; the morning dark, and snow falling steadily and thickly, with a light air from the southward. Profited of being obliged to remain in camp, to take hourly barometrical observations from sunrise to midnight. The wind at eleven o'clock set in from the northward in heavy gusts, and the snow changed into rain. In the afternoon, when the sky brightened, the rain had washed all the snow from the bottoms; but the neighboring mountains, from summit to foot, were luminously white—an inauspicious commencement of the autumn, of which

this was the first day.

September 24.—The thermometer at sunrise was at 35°, and a blue sky in the west promised a fine day. The river bottoms here are narrow and swampy, with frequent sloughs; and after crossing the Pannack, the road continued along the uplands, rendered very slippery by the soil of wet clay, and entirely covered with artemisia bushes, among which occur frequent fragments of obsidian. At noon we encamped in a grove of willows, at the upper end of a group of islands, about half a mile above the American falls of Snake river. Among the willows here, were some bushes of Lewis and Clarke's current, (ribes aureum.) The river here enters between low maral banks, which consist of a fine vesicular trap rock, the intermediate portions being compact and crystalline. Gradually becoming higher in its downward course, these banks of scoriated volcanic rock form, with occasional interruptions, its characteristic feature along the whole line to the Dalles of the Lower Columbia, resembling a chasm which had been rent through the country, and which the river had afterwards taken for its bed The immediate valley of the river is a high plain, covered with black rocks and artemisias. In the south is a bordering range of mountains, which although not very high, are broken and covered with snow; and at a great distance to the north is seen the high, snowy line of the Salmon river mountains, in front of which stand out prominently in the plain the three isolated rugged-looking little mountains commonly known as the Three Buttes. Between the river and the distant Salmon river range, the plain is represented by Mr. Fitzpatrick as so entirely broken up and rent into chasms as to be impracticable for a man even on foot. In the sketch annexed, the point of view is low, but it conveys very well some idea of the open character of the country, with the buttes rising out above the general line By measurement, the river above is 870 feet wide, immediately contracted at the fall in the form of a lock, by jutting piles of scoriaceous basalt, over which the foaming river must present a grand appearance at the time of high water. The evening was clear and pleasant, with dew; and at sunset the temperature was 54°. By observation, the latitude is 42° 47' 05", and the longitude 112° 40' 13". A few hundred yards below the falls, and on the left bank of the river, is the escarpment from which were taken the specimens that in the appendix are numbered 94, 96, 97, 101, 102, 106, and 107.

September 25.—Thermometer at sunrise 47?. The day came in clear,

ir hard gusts,
Portneuf in a
the axles, and
ed a little, and
Pannack river,
ds. The temith dark, rainy

morning dark, the southward. y barometrical o o'clock setin into rain. In ed all the snow it to foot, were tumn, of which

and a blue sky ire narrow and nack, the road oil of wet clay, occur frequent willows, at the American falls s of Lewis and tween low muermediate porg higher in its role line to the had been rent ken for its bed. ith black rocks intains, which, ; and at a great Salmon river plain the three as the Three ange, the plain and rent into ketch annexed, ea of the open e general line. y contracted at alt, over which of high water. t the temperaand the longiand on the left the specimens 6, and 107. came in clear,



with a strong night. The r small falls. G tered cedars, v and encamped of which was the last three pearance. Or at evening was cated an eleva September 2 42°. Travelli stream, to which many falls whi calcareous tufa reeds and mos The road al imagining that followed for se we reached a place in the ra diately aware t pany with who Missouri, and v nia under the d no practicable in the territory ficulty in attem with the desert to take a more r and Fort Hall. to a great mass known as the considered as Various consid a greater portio stores, were no had engaged to what is called known only to the San Joaquii there were wo time in which lay through a c very poor in ga knowledge of t character. In with a party of tlements on the formation from of the Rivière of animals, and with a strong gale from the south, which commenced at 11 of the last night. The road to day led along the river, which is full of rapids and small falls. Grass is very scanty; and along the rugged banks are scattered cedars, with an abundance of rocks and sage. We travelled 14 miles, and encamped in the afternoon near the river, on a rocky creek, the bed of which was entirely occupied with boulders of a very large size. For the last three or four miles the right bank of the river has a palisaded appearance. One of the oxen was killed here for food. The thermometer at evening was at 55°, the sky almost overcast, and the barometer indicated an elevation of 4,400 feet.

September 26.—Rain during the night, and the temperature at sunrise 42°. Travelling along the river, in about 4 miles we reached a picturesque stream, to which we gave the name of Fall creek. It is remarkable for the many falls which occur in a short distance; and its bed is composed of a calcareous tufa, or vegetable rock; composed principally of the remains of reeds and mosses, resembling that at the Basin spring on Bear river.

The road along the river bluffs had been occasionally very bad; and imagining that some rough obstacles rendered such a détour necessary, wefollowed for several miles a plain wagon road leading up this stream, until we reached a point whence it could be seen making directly towards a low place in the range on the south side of the valley, and we became immediately aware that we were on a trail formed by a party of wagons, in company with whom we had encamped at Elm grove, near the frontier of Missouri, and which you will remember were proceeding to Upper California under the direction of Mr. Jos. Chiles. At the time of their departure, no practicable passes were known in the southern Rocky mountains with in the territory of the United States; and the probable apprehension of difficulty in attempting to pass near the settled frontier of New Mexico, together with the desert character of the unexplored region beyond, had induced them to take a more northern and circuitous route by way of the Sweet Water pass and Fort Hall. They had still between them and the valley of the Sacramento a great mass of mountains, forming the Sierra Nevada, here commonly known as the Great California mountain, and which were at this timeconsidered as presenting an impracticable barrier to wheeled carriages. Various considerations had suggested to them a division of the party; and. a greater portion of the camp, including the wagons, with the mail and other stores, were now proceeding under the guidance of Mr. Joseph Walker, who had engaged to conduct them, by a long sweep to the southward, around what is called the point of the mountain; and, crossing through a pass known only to himself, gain the banks of the Sacramento by the valley of the San Joaquin. It was a long and a hazardous journey for a party in which there were women and children. Sixty days was the shortest period of time in which they could reach the point of the mountain, and their route lay through a country inhabited by wild and badly disposed Indians, and very poor in game; but the leader was a man possessing great and intimate knowledge of the Indians, with an extraordinary firmness and decision of . character. In the mean time, Mr. Chiles had passed down the Columbia with a party of ten or twelve men, with the intention of reaching the settlements on the Sacramento by a more direct course, which indefinite information from hunters had indicated in the direction of the head waters of the Rivière aux Malheurs; and having obtained there a reinforcement of animals, and a supply of provisions, meet the wagons before they should T 174 7

166

have reached the point of the mountain, at a place which had been previously agreed upon. In the course of our narrative, we shall be able to give you some information of the fortune which attended the movements of these adventurous travellers.

Having discovered our error, we immediately regained the line along the river, which the road quitted about noon, and encamped at 5 o'clock on a stream called Raft river, (Rivière aux Cajeux,) having travelled only 13 miles. In the north, the Salmon river mountains are visible at a very far distance; and on the left, the ridge in which Raft river heads is about 20 miles distant, rocky, and tolerably high. Thermometer at sunset 44°,

with a partially clouded sky, and a sharp wind from the SW.

September 27.—It was now no longer possible, as in our previous journey, to travel regularly every day, and find at any moment a convenient place for repose at noon or a camp at night; but the halting places were now generally fixed along the road, by the nature of the country, at places where, with water, there was a little scanty grass. Since leaving the American falls, the road had frequently been very bad; the many short, steep ascents, exhausting the strength of our worn-out animals, requiring always at such places the assistance of the men to get up each cart, one by one; and our progress with twelve or fourteen wheeled carriages, though light and made for the purpose, in such a rocky country, was extremely slow; and I again determined to gain time by a division of the camp. Accordingly, to day the parties again separated, constituted very much as before—Mr. Fitzpatrick remaining in charge of the heavier baggage.

The morning was calin and clear, with a white frost, and the tempera-

ture at sunrise 24°.

To-day the country had a very forbidding appearance; and, after travelling 20 miles over a slightly undulating plain, we encamped at a considerable spring, called Swamp creek, rising in low grounds near the point of a spur from the mountain. Returning with a small party in a starving condition from the westward 12 or 14 years since, Carson had met here three or four buffalo bulls, two of which were killed. They were among the pioneers which had made the experiment of colonizing in the valley of the Columbia, and which had failed, as heretofore stated. At sunset the thermometer was at 46°, and the evening was overcest, with a cold wind from the SE., and to-night we had only sage for fire wood. Mingled with the

artemisia was a shrubby and thorny chenopodiaceous plant.

September 28.—Thermometer at sunrise 40°. The wind rose early to a gale from the west, with a very cold driving rain; and, after an uncomfortable day's ride of 25 miles, we were glad when at evening we found a sheltered camp, where there was an abundance of wood, at some elevated rocky islands covered with cedar, near the commencement of another long cañon of the river. With the exception of a short detention at a deep little stream called Goose creek, and some occasional rocky places, we had today a very good road; but the country has a barren appearance, sandy, and densely covered with the artemisias from the banks of the river to the foot of the mountains. Here I remarked, among the sage bushes, green bunches of what is called the second growth of grass. The river to day has had a smooth appearance, free from rapids, with a low, sandy hill slope bordering the bottoms, in which there is a little good soil. Thermometer at sunset 45°, blowing a gale, and disagreeably cold.

September 29.—The thermometer at sunrise 36°, with a bright sun, and

ad been preall be able to movements

he line along at 5 o'clock ravelled only ible at a very eads is about at sunset 44°,

vious journey,
venient place
es were now
places where,
he American
steep ascents,
lways at such
one; and our
ight and made
; and I again
lingly, to day
—Mr. Fitzpat-

the tempera-

I, after travelat a considerthe point of a starving connet here three re among the e valley of the nset the therold wind from igled with the

l rose early to ter an uncomng we found a some elevated f another long at a deep little es, we had toce, sandy, and ver to the foot green bunches day has had a lope bordering teter at sunset

right sun, and



OUTLET OF SUBTERRANIAN RIVER

appearance of rocky, and conbergene very geovered the rifter form tint of diance. All the black volcanic pointing out it mountains whith the lower one river mountain we encamped ble water, a su

September 5 the river, this places along th comes extrem twenty feet wid covered with bottom. The rocks are incr the emigrants creek were w marked in the wards evening cupied by tufts a trough or ope wagons which had done, on t soil among the bottom along t leaves accessit

Immediately the face of the the views anni representation which form its melancholy and fire.

We had bro gaunt ox, in a joy of the peol currences, the now made an as this, our me was 65°, with the evening, the

October 1. mometer at 55° the purpose of appearance of finer weather. The road for several miles was extremely rocky, and consequently bad; but, entering after this a sandy country, it became very good, with no other interruption than the sage bushes, which covered the river plain so far as the eye could reach, and, with their uniform tint of dark gray, gave to the country a gloomy and sombre appearance. All the day the course of the river has been between walls of the black volcanic rock, a dark line of the escarpment on the opposite side pointing out its course, and sweeping along in foam at places where the mountains which border the valley present always on the left two ranges, the lower one a spur of the higher; and, on the opposite side, the Salmon river mountains are visible at a great distance. Having made 24 miles, we encamped about 5 o'clock on Rock creek—a stream having considerable water, a swift current, and wooded with willow.

September 30.—Thermometer at sunrise 28°. In its progress towards the river, this creek soon enters a chasm of the volcanic rock, which in places along the wall presents a columnar appearance; and the road becomes extremely rocky whenever it passes near its banks. It is only about twenty feet wide where the road crosses it, with a deep bed, and steep banks, covered with rocky fragments, with willows and a little grass on its narrow bottom. The soil appears to be full of calcareous matter, with which the rocks are incrusted. The fragments of rock which had been removed by the emigrants in making a road where we ascended from the bed of this creek were whitened with lime; and during the afternoon's march I remarked in the soil a considerable quantity of calcareous concretions. Towards evening the sages became more sparse, and the clear spaces were occupied by tufts of green grass. The river still continued its course through a trough or open canon; and towards sunset we followed the trail of several wagons which had turned in towards Snake river, and encamped, as they had done, on the top of the escarpment. There was no grass here, the soil among the sage being entirely naked; but there is occasionally a little bottom along the river, which a short ravine of rocks, at rare intervals, leaves accessible; and by one of these we drove our animals down, and found some tolerably good grass bordering the water.

Immediately opposite to us, a subterranean river bursts out directly from the face of the escarpment, and falls in white foam to the river below. In the views annexed, you will find, with a sketch of this remarkable fall, a representation of the mural precipices which enclose the main river, and which form its characteristic feature along a great portion of its course. A melancholy and strange-looking country—one of fracture, and violence, and fire.

We had brought with us, when we separated from the camp, a large gaunt ox, in appearance very poor; but, being killed to-night, to the great joy of the people, he was found to be remarkably fat. As usual at such occurrences, the evening was devoted to gayety and feasting; abundant fare now made an epoch among us; and in this laborious life, in such a country as this, our men had but little else to enjoy. The temperature at sunset was 65°, with a clear sky and a very high wind. By the observation of the evening, the encampment was in longitude 114° 25′ 04″, and in latitude 42° 38′ 44″.

October 1.—The morning clear, with wind from the west, and the thermometer at 55°. We descended to the bottom, taking with us the boat, for the purpose of visiting the fall in the opposite cliffs; and while it was being

filled with air, we occupied ourselves in measuring the river, which is 1,786 feet in breadth, with banks 200 feet high. We were surprised, on our arrival at the opposite side, to find a beautiful basin of clear water, formed by the falling river, around which the rocks were whitened by some saline incrustation. Here the Indians had constructed wicker dams, although I was informed that the salmon do not ascend the river so far; and its char. acter below would apparently render it impracticable.

The ascent of the steep hill side was rendered a little difficult by a dense growth of shrubs and fields of cane; and there were frequent hidden crev. ices among the rocks, where the water was heard rushing below; but we succeeded in reaching the main stream, which, issuing from between strata of the trap rock in two principal branches, produced almost immediately a torrent, 22 feet wide, and white with foam. It is a picturesque spot of singular beauty; overshaded by bushes, from under which the torrent glances, tumbling into the white basin below where the clear water contrasted beautifully with the muddy stream of the river. Its outlet was covered with a rank growth of canes, and a variety of unusual plants, and nettles, (urtica canabina,) which, before they were noticed, had set our hands and arms on fire. The temperature of the spring was 58°, while that of the river was 51°. The perpendicular height of the place at which this stream issues is 45 feet above the river, and 152 feet below the summit of the precipice, making nearly 200 feet for the height of the wall. On the hill side here, was obtained the specimen designated by the number 12 in the collection, consisting principally of fragments of the shells of small crustacea, and which was probably formed by deposition from these springs proceeding from some lake or river in the highlands above.

We resumed our journey at noon, the day being hot and bright; and, after a march of 17 miles, encamped at sunset on the river, near several

lodges of Snake Indians.

Our encampment was about one mile below the Fishing falls, a series of cataracts with very inclined planes, which are probably so named because they form a barrier to the ascent of the salmon; and the great fisheries from which the inhabitants of this barren region almost entirely derive a subsistence commence at this place. These appeared to be unusually gay savages, fond of loud laughter; and, in their apparent good nature and merry character, struck me as being entirely different from the Indians we had been accustomed to see. From several who visited our camp in the evening, we purchased, in exchange for goods, dried salmon. At this season they are not very fat, but we were easily pleased. The Indians made us comprehend, that when the salmon came up the river in the spring, they are so abundant that they merely throw in their spears at random, certain of bringing out a fish.

These poor people are but slightly provided with winter clothing; there is but little game to furnish skins for the purpose; and of a little animal which seemed to be the most numerous, it required 20 skins to make a covering to the knees. But they are still a joyous talkative race, who grow fat and become poor with the salmon, which at least never fail them—the dried being used in the absence of the fresh. We are encamped immediately on the river bank, and with the salmon jumping up out of the water, and Indians paddling about in boats made of rushes, or laughing around the fires, the camp to-night has quite a lively appearance.

The river at this place is more open than for some distance above; and,

for the time, the ter is visible in

October 2 .calm. Shortly water, with a va wooded with w The barrenness beauty and gran constant succes and out from the all the line of the seven miles we on the river.

On the opposi the sheet of foam ral little islands resque beauty, a again to fix in h from whom we t able bend; and river below, in north, about 50 river mountains at the distance of very broken mas fields of sage, at quently saw Ind where fish are to stantly heard wh Very many of the waistcoat, or pan to procure in tra the country when and found that h request. These pieces of clothin the Columbia.

bluff, where the plains containing green freshness Again we heard unbroken volum and the weather ture of 70°.

We made a lo

October 3.of 42°. The ro these, which ma or brecciated co ments of limesto in the appendix

On the left, th

r, which is rised, on our ater, formed some saline although land its char-

t by a dense nidden crevow; but we tween strata mediately a spot of sinrent glances, rasted beauvered with a ttles, (urtica ds and arms of the river stream issues ne precipice, ill side here, e collection, ustacea, and s proceeding

bright; and,

calls, a series med because reat fisheries rely derive a inusually gay I nature and the Indians our camp in non. At this The Indians in the spring, at random,

othing; there little animal s to make a ve race, who st never fail re encamped up out of the or laughing ance.

above; and,

for the time, the black precipices have disappeared, and no calcareous matter is visible in the soil. The thermometer at sunset 74°; clear and calm.

October 2.—The sun. se temperature was 48°; the weather clear and calm. Shortly after leaving the encampment, we crossed a stream of clear water, with a variable breadth of 10 to 25 yards, broken by rapids, and lightly wooded with willow, and having a little grass on its small bottom land. The barrenness of the country is in fine contrast to-day with the mingled beauty and grandeur of the river, which is more open than hitherto, with a constant succession of falls and rapids. Over the edge of the black cliffs, and out from their faces, are falling numberless streams and springs; and all the line of the river is in motion with the play of the water. In about seven miles we reached the most beautiful and picturesque fall I had seen

on the river. On the opposite side, the vertical fall is perhaps 18 feet high; and nearer. the sheet of foaming water is divided and broken into cataracts, where several little islands on the brink and in the river above give it much picturesque beauty, and make it one of those places the traveller turns again and again to fix in his memory. There were several lodges of Indians here, from whom we traded salmon. Below this place the river makes a remarkable bend; and the road, ascending the ridge, gave us a fine view of the river below, intersected at many places by numerous fish dams. In the north, about 50 miles distant, were some high snowy peaks of the Salmon river mountains; and in the northeast, the last peak of the range was visible at the distance of perhaps 100 miles or more. The river hills consist of very broken masses of sand, covered every where with the same interminable fields of sage, and occasionally the road is very heavy. We now very frequently saw Indians, who were strung along the river at every little rapid where fish are to be caught, and the cry haggai, haggai, (fish,) was constantly heard whenever we passed near their huts, or met them in the road. Very many of them were oddly and partially dressed in overcoat, shirt, waistcoat, or pantaloons, or whatever article of clothing they had been able to procure in trade from the emigrants; for we had now entirely quitted the country where hawk's bells, beads, and vermilion, were the current coin, and found that here only useful articles, and chiefly clothing, were in great request. These, however, are eagerly sought after; and for a few trifling pieces of clothing, travellers may procure food sufficient to carry them to the Columbia.

We made a long stretch across the upper plain, and encamped on the bluff, where the grass was very green and good; the soil of the upper plains containing a considerable profortion of calcareous matter. This green freshness of the grass was very remarkable for the season of the year. Again we heard the roar of a fall in the river below, where the water in an unbroken volume goes over a descent of several feet. The night is clear, and the weather continues very warm and pleasant, with a sunset temperature of 70°.

October 3.—The morning was pleasant, with a temperature at sunrise of 42°. The road was broken by ravines among the hills, and in one of these, which made the bed of a dry creek, I found a fragmentary stratum, or brecciated conglomerate, consisting of flinty slate pebbles, with fragments of limestone containing fossil shells, which will be found described in the appendix under the numbers 16, 21, and 39.

On the left, the mountains are visible at the distance of twenty or thirty

miles, appearing smooth and rather low; but at intervals higher peaks look out from beyond, and indicate that the main ridge, which we are leaving with the course of the river, and which forms the northern boundary of the Great Basin, still maintains its elevation. About 2 o'clock we ar. rived at the ford where the road crosses to the right bank of Snake river. An Indian was hired to conduct us through the ford, which proved impracticable for us, the water sweeping away the howitzer and nearly drowning the mules, which we were obliged to extricate by cutting them out of the The river here is expanded into a little bay, in which there are two islands, across which is the road of the ford; and the emigrants had passed by placing two of their heavy wagons abreast of each other, so as to oppose a considerable mass against the body of water. The Indians informed us that one of the men, in attempting to turn some cattle which had taken a wrong direction, was carried off by the current and drowned. Since their passage, the water had risen considerably; but, fortunately, we had a resource in a boat, which was filled with air and launched; and at seven o'clock we were safely encamped on the opposite bank, the animals swimming across, and the carriage, howitzer, and baggage of the camp, being carried over in the boat. At the place where we crossed, above the islands, the river had narrowed to a breadth of 1,049 feet by measurement. the greater portion of which was from six to eight feet deep. We were obliged to make our camp where we landed, among the Indian lodges, which are semicircular huts made of willow, thatched over with straw, and open to the sunny south. By observation, the latitude of our encampment on the right bank of the river was 42° 55' 58"; chronometric longitude 115° 04' 46", and the travelled distance from Fort Hall 208 miles.

October 4.—Calm pleasant day, with the thermometer at sunrise at 47. Leaving the river at a considerable distance to the left, and following up the bed of a rocky creek, with occasional holes of water, in about six miles we ascended, by a long and rather steep hill, to a plain 600 feet above the river, over which we continued to travel during the day, having a broken ridge 2,000 or 3,000 feet high on the right. The plain terminates, where we ascended, in an escarpment of vesicular trap rock, which supplies the fragments of the creek below. The sky clouded over, with a strong wind from the northwest, with a few drops of rain and occasional sunlight, threat-

ening a change.

Artemisia still covers the plain, but Purshia tridentata makes its appearance here on the hill sides and on bottoms of the creeks—quite a tree in size, and larger than the artemisia. We crossed several hollows with a little water in them, and improved grass; and, turning off from the road in the afternoon in search of water, travelled about three miles up the bed of a willow creek, towards the mountain, and found a good encampment, with wood and grass, and little ponds of water in the bed of the creek; which must be of more importance at other seasons, as we found there several old fixtures for fishing. There were many holes on the creek prairie, which had been made by the diggers in search of roots.

Wind increased to a violent gale from the NW., with a temperature at

sunset of 57°.

October 5.—The morning was calm and clear, and at sunrise the thermometer was at 32°. The road to-day was occasionally extremely rocky, with hard volcanic fragments, and our travelling very slow. In about nine miles the road brought us to a group of smoking hot springs, with a tem-

perature of 164 low plants, and the air pleasan of high and col and red incrus ant effect as the branches, and bral inches.

The followin

Silica
Carbona
Carbona
Oxide o
Alumina
Chloride
Sulphate
Sulphate
Organic
Water a

These spring mountain,) in vand probably c scattered along to cross the poi Salmon river r sunset on a streeme five or six willows and so bushes, and cle bottom. The scoming unexpe watercourses, s must make ther

The thermon October 6.—
entirely clouded road, the volcar hills at the point country. Here the artemisia distinct close of the shrubs, and smatto the hills. The grass, like that dried grass hav has passed, the

perature of 164°. There were a few helianthi in bloom, with some other low plants, and the place was green round about; the ground warm, and the air pleasant, with a summer atmosphere that was very grateful in a day of high and cold searching wind. The rocks were covered with a white and red incrustation; and the water has on the tongue the same unpleasant effect as that of the Basin spring on Bear river. They form several branches, and bubble up with force enough to raise the small pebbles several inches.

The following is an analysis of the deposite with which the rocks are

			•
A	ma	10	sis
- 41	. 1 B U		0 **

Silica -		• ,	•	- 72.55
Carbonate of lime		•		- 14.60
Carbonate of magnes	ia -	•		- 1.20
Oxide of iron				- 4.65
Alumina -			•	- 0.70
Chloride of sodium,	&c.)			
Sulphate of soda	}	•	•	- 1.10
Sulphate of lime, &c	.)			
Organic vegetable m Water and loss	atter ?			- 5.20
Water and loss	Š		•	- 3.20
		'		
			•	100.00

These springs are near the foot of the ridge, (a dark and rugged looking mountain,) in which some of the nearer rocks have a reddish appearance, and probably consist of a reddish-brown trap, fragments of which were scattered along the road after leaving the spring. The road was now about to cross the point of this mountain, which we judged to be a spur from the Salmon river range. We crossed a small creek, and encamped about sunset on a stream, which is probably Lake river. This is a small stream, some five or six feet broad, with a swift current, timbered principally with willows and some few cottonwoods. Along the banks were canes, rose bushes, and clematis, with Purshia tridentata and artemisias on the upper bottom. The sombre appearance of the country is somewhat relieved in coming unexpectedly from the dark rocks upon these green and wooded watercourses, sunk in chasms; and, in the spring, the contrasted effect must make them beautiful.

The thermometer at sunset 47°, and the night threatening snow.

October 6.—The morning warm, the thermometer 46° at sunrise, and sky entirely clouded. After travelling about three miles over an extremely rocky road, the volcanic fragments began to disappear; and, entering among the hills at the point of the mountain, we found ourselves suddenly in a granite country. Here, the character of the vegetation was very much changed; the artemisia disappeared almost entirely, showing only at intervals towards the close of the day, and was replaced by Purshia tridentata, with flowering shrubs, and small fields of dieteria divaricata, which gave bloom and gayety to the hills. These were every where covered with a fresh and green short grass, like that of the early spring. This is the fall or second growth, the dried grass having been burnt off by the Indians; and wherever the fire has passed, the bright-green color is universal. The soil among the hills

her peaks look
we are leaving
n boundary of
o'clock we arof Snake river.
proved impracearly drowning
hem out of the
which there are
emigrants hed
ach other, so as
The Indians
ne cattle which

t and drowned. fortunately, we launched; and

ink, the animals se of the camp, ssed, above the measurement, ep. We were Indian lodges, wer with straw, of our encampnometric longiall 208 miles.

t sunrise at 47.

Ind following up
about six miles
beet above the
aving a broken
minates, where
ch supplies the
h a strong wind

sunlight, threat-

akes its appearquite a tree in hollows with a rom the road in s up the bed of ampment, with e creek; which d there several creek prairie,

temperature at

nrise the thertremely rocky, In about nine gs, with a temis altogether different from that of the river plain, being in many places black, in others sandy and gravelly, but of a firm and good character, appearing to result from the decomposition of the granite rocks, which is pro.

ceeding rapidly.

In quitting for a time the artemisia (sage) through which we had been so long voyaging, and the sombre appearance of which is so discouraging, I have to remark, that I have been informed that in Mexico wheat is grown upon the ground which produces this shrub; which, if true, relieves the soil from the character of sterility imputed to it. Be this as it may, there is no dispute about the grass, which is almost universal on the hills and mountains, and always nutritious, even in its dry state. We passed on the way masses of granite on the slope of a spur, which was very much weathered and abraded. This is a white feldspathic granite, with small scales of black mica; smoky quartz and garnets appear to constitute this portion of the mountain.

The read at noon reached a broken ridge, on which were scattered many boulders or blocks of granite; and, passing very small streams, where, with a little more than the usual timber, was sometimes gathered a little wilderness of plants, we encamped on a small stream, after a march of 22 miles, in company with a few Indians. Temperature at sunset 51°; and the night was partially clear, with a few stars visible through driffing white clouds. The Indians made an unsuccessful attempt to steal a few horses from us—a thing of course with them, and to prevent which the traveller is on per-

petual watch.

October 7.—The day was bright, clear, and pleasant, with a temperature of 45°; and we breakfasted at sunrise, the birds singing in the trees as merrily as if we were in the midst of summer. On the upper edge of the hills on the opposite side of the creek, the black volcanic rock reappears; and ascending these, the road passed through a basin, around which the hills swept in such a manner as to give it the appearance of an old crater. Here were strata and broken beds of black scoriated rock, and hills composed of the same, on the summit of one of which there was an opening resembling a rent. We travelled to-day through a country resembling that of yesterday, where, although the surface was hilly, the road was good, being firm, and entirely free from rocks and artemisia. To our left, below, was the great sage plain; and on the right were the near mountains, which presented a smoothly broken character, or rather a surface waved into numberless hills. The road was occasionally enlivened by meeting Indians, and the day was extremely beautiful and pleasant; and we were pleased to be free from the sage, even for a day. When we had travelled about 8 miles, we were nearly opposite to the highest portion of the mountains on the left side of the Smoke river valley; and, continuing on a few miles beyond, we came suddenly in sight of the broad green line of the valley of the Rivière Boisée, (wooded river,) black near the gorge where it debouches into the plains, with high precipices of basalt, between walls of which it passes, on emerging from the mountains. Following with the eye its upward course, it appears to be shut in among lofty mountains, confining its valley in a very rugged country.

Descending the hills, after travelling a few miles along the high plain, the road brought us down upon the bottoms of the river, which is a beautiful rapid stream, with clear mountain water, and, as the name indicates, well wooded with some varieties of timber—among which are handsome cottonwoods. Such a stream had become quite a novelty in this country, and

we were deli trees again. river; and a came to the o evening was

At the time the fur trade, constituting a massacred by name of Reid

On the 8th scattered pine along the rive the evening of early the next house on the Rivière Boiss hospitality by charge of the

Here the re our good boat camp was very again surround which during on saline soil Amoug them which here co tion of chloric cultivation, hi he succeeded mon. He was pression upon dairy, which v well; and we was, however some accident considerable r had arrived & only subsisten are not provid which many o

Many little ance which I ginal inhabita ple whose gre sistence; and from detailing this great feat be forced upon

Pointing to on the left sid of civilization in many places d character, aps, which is pro-

th we had been to discouraging, wheat is grown relieves the soil may, there is no nills and mountsed on the way such weathered small scales of this portion of

scattered many ns, where, with a little wilderrch of 22 miles, ; and the night g white clouds, rses from us—a eller is on per-

h a temperature in the trees as per edge of the ock reappears; ound which the of an old crater. and hills coman opening reesembling that d was good, beour left, below, ountains, which ace waved into by meeting la-; and we were n we had travt portion of the continuing on a d green line of near the gorge basalt, between ns. Following ong lofty moun-

the high plain, thich is a beauname indicates, e handsome cotnis country, and we were delighted this afternoon to make a pleasant camp under fine old trees again. There were several Indian encampments scattered along the river; and a number of their inhabitants, in the course of the evening, came to the camp on horseback with dried and fresh fish to trade. The evening was clear, and the temperature at sunset 57°.

At the time of the first occupation of this region by parties engaged in the fur trade, a small party of men under the command of ———— Reid, constituting all the garrison of a little fort on this river, were surprised and massacred by the Indians; and to this event the stream owes its occasional

name of Reid's river.

On the 8th we travelled about 26 miles, the ridge on the right having scattered pines on the upper parts; and, continuing the next day our road along the river bottom, after a day's travel of 24 miles we encamped in the evening on the right bank of the river, a mile above the mouth, and early the next morning arrived at Fort Boisé. This is a simple dwelling-house on the right bank of Snake river, about a mile below the mouth of Rivière Boissée; and on our arrival we were received with an agreeable hospitality by Mr. Payette, an officer of the Hudson Bay Company, in charge of the fort; all of whose garrison consisted in a Canadian engagé.

Here the road recrosses the river, which is broad and deep; but, with our good boat, aided by two canoes, which were found at the place, the camp was very soon transferred to the left bank. Here we found ourselves again surrounded by the sage; artemisia tridentata, and the different shrubs which during our voyage had always made their appearance abundantly on saline soils, being here the prevailing and almost the only 'plants. Among them the surface was covered with the usual saline efflorescences, which here consist almost entirely of carbonate of soda, with a small portion of chloride of sodium. Mr. Payette had made but slight attempts at cultivation, his efforts being limited to raising a few vegetables, in which he succeeded tolerably well; the post being principally supported by salmon. He was very hospitable and kind to us, and we made a sensible impression upon all his comestibles; but our principal inroad was into the dairy, which was abundantly supplied, stock appearing to thrive extremely well; and we had an unusual luxury in a present of fresh butter, which was, however, by no means equal to that of Fort Hall-probably from some accidental cause. During the day we remained here, there were considerable numbers of miserable half naked Indians around the fort, who had arrived from the neighboring mountains. During the summer, the only subsistence of these people is derived from the salmon, of which they are not provident enough to lay up a sufficient store for the winter, during which many of them die from absolute starvation.

Many little accounts and scattered histories, together with an acquaintance which I gradually acquired of their modes of life, had left the aboriginal inhabitants of this vast region pictured in my mind as a race of people whose great and constant occupation was the means of procuring a subsistence; and though want of space, and other reasons, will prevent me
from detailing the many incidents which made these things familiar to me,
this great feature among the characteristics of the country will gradually

be forced upon your mind.

Pointing to a group of Indians who had just arrived from the mountains on the left side of the valley, and who were regarding our usual appliances of civilization with an air of bewildered curiosity, Mr. Payette informed me

that, every year since his arrival at this post, he had unsuccessfully endeavored to induce these people to lay up a store of salmon for their winter provision. While the summer weather and the salmon lasted, they lived contentedly and happily, scattered along the different streams where the fish were to be found; and as soon as the winter snows began to fall, little smokes would be seen rising among the mountains, where they would be found in miserable groups, starving out the winter; and sometimes, according to the general belief, reduced to the horror of cannibalism—the strong, of course, preying on the weak. Certain it is, they are driven to any extremity for food, and eat every insect, and every creeping thing, however loathsome and repulsive. Snails, lizards, ants—all are devoured with the readiness and greediness of mere animals.

In common with all the other Indians we had encountered since reaching the Pacific waters, these people use the Shoshonee or Snake language, which you will have occasion to remark, in the course of the narrative, is

the universal language over a very extensive region.

On the evening of the 10th, I obtained, with the usual observations, a very excellent emersion of the first satellite, agreeing very nearly with the chronometer. From these observations, the longitude of the fort is 116° 47′ 00″; latitude 43° 49′ 22″, and elevation above the sea 2,100 feet.

Sitting by the fire on the river bank, and waiting for the immersion of the satellite, which did not take place until after midnight, we heard the monotonous song of the Indians, with which they accompany a certain game of which they are very fond. Of the poetry we could not judge,

but the music was miserable.

October 11.—The morning was clear, with a light breeze from the east, and a temperature at sunrise of 33°. A part of a bullock purchased at the fort, together with the boat to assist him in crossing, was left here for Mr. Fitzpatrick, and at 11 o'clock we resumed our journey; and directly leaving the river, and crossing the artemisia plain, in several ascents we reached the foot of a ridge, where the road entered a dry sandy hollow, up which it continued to the head; and, crossing a dividing ridge, entered a similar one. We met here two poor emigrants, (Irishmen,) who had lost their horses two days since—probably stolen by the Indians; and were returning to the fort, in hopes to hear something of them there. They had recently had nothing to eat; and I halted to unpack an animal, and gave them meat for their dinner. In this hollow, the artemisia is partially displaced on the hill sides by grass; and descending it — miles, about sunset we reached the Rivière aux Malheurs, (the unfortunate or unlucky river,) a considerable stream, with an average breadth of 50 feet, and, at this time, 18 inches depth of water.

The bottom lands were generally one and a half mile broad, covered principally with long dry grass; and we had difficulty to find sufficient good grass for the camp. With the exception of a bad place of a few hundred yards long, which occurred in rounding a point of hill to reach the

ford of the river, the road during the day had been very good.

October 12.—The morning was clear and calm, and the thermometer at sunrise 23°. My attention was attracted by a smoke on the right side of the river, a little below the ford, where I found on the low bank, near the water, a considerable number of hot springs, in which the temperature of the water was 193°. The ground, which was too hot for the naked foot, was covered above and below the springs with an incrustation of common salt, very white and good, and fine grained.

Leading fo road entered admixture of o of the ravine, sharp ascents it became an e in which, after of the Rivière found, at its ju abundant, but river, we cont the left being we descended of water and a us the commer here a deep ba the mountains weather during usual, so soon

l obtained the lite, and our of 44° 17′ 36″, and from the satell feet. At this

October 13.-28°. The horn grass; and, after two, when, abdrum approach sight, bringing which had bee tains, and wer some tobacco, and, moderatin

We were no the Columbia r water, give the the soil is good tious grasses ar culiar to the co growth unknow mountaincus re the elevated co as will be remai the fertile and cluded within t region between lakes, with their is the principal. rivers which flo And here, on q tains, the remai occessfully enfor their winter ted, they lived ams where the can to fall, little they would be etimes, accordm—the strong, iven to any exthing, however roured with the

ed since reachnake language, he narrative, is

observations, a nearly with the the fort is 116° 2,100 feet. he immersion of t, we heard the npany a certain ould not judge,

e from the east, ourchased at the eft here for Mr. d directly leavents we reached bllow, up which ntered a similar lost their horses returning to the cently had nothn meat for their on the hill sides hed the Rivière derable stream, depth of water. broad, covered find sufficient e of a few hunill to reach the ood.

thermometer at he right side of bank, near the temperature of the naked foot, tion of common

Leading for 5 miles up a broad dry branch of the Malheurs river, the road entered a sandy hollow, where the surface was rendered firm by the admixture of other rock; being good and level until arriving near the head of the ravine, where it became a little rocky, and we met with a number of sharp ascents over an undulating surface. Crossing here a dividing ridge, it became an excellent road of gradual descent down a very marked hollow : in which, after 10 miles, willows began to appear in the dry bed of a head of the Rivière aux Bouleaux, (Birch river;) and descending 7 miles, we found, at its junction with another branch, a little water, not very good or abundant, but sufficient in case of necessity for a camp. Crossing Rirch river, we continued for about 4 miles across a point of hill; the country on the left being entirely mountainous, with no level spot to be seen; whence we descended to Snake river-here a fine-looking stream, with a large body of water and a smooth current; although we hear the roar, and see below us the commencement of rapids where it enters among the hills. It forms here a deep bay, with a low sand island in the midst; and its course among the mountains is agreeably exchanged for the black volcanic rock. The weather during the day had been very bright and extremely hot; but, as usual, so soon as the sun went down, it was necessary to put on overcoats.

l obtained this evening an observation of an emersion of the first satellite, and our observations of the evening place this encampment in latitude 44° 17′ 36″, and longitude 116° 56′ 45″, which is the mean of the results from the satellite and chronometer. The elevation above the sea 1,880°

feet. At this encampment, the grass is scanty and poor.

October 13.—The morning was bright, with the temperature at sunset 28°. The horses had strayed off during the night, probably in search of grass; and, after a considerable delay, we had succeeded in finding all but two, when, about 9 o'clock, we heard the sound of an Indian song and drum approaching; and shortly after, three Cayuse Indians appeared in sight, bringing with them the two animals. They belonged to a party which had been on a buffalo hunt in the neighborhood of the Rocky mountains, and were hurrying home in advance. We presented them with some tobacco, and other things, with which they appeared well satisfied,

and, moderating their pace, travelled in company with us. We were now about to leave the valley of the great southern branch of the Columbia river, to which the absence of timber, and the scarcity of water, give the appearance of a desert, to enter a mountainous region where the soil is good, and in which the face of the country is covered with nutritious grasses and dense forest—land embracing many varieties of trees peculiar to the country, and on which the timber exhibits a luxuriance of growth unknown to the eastern part of the continent and to Europe. This mountainens region connects itself in the southward and westward with the elevated country belonging to the Cascade or California range; and, as will be remarked in the course of the narrative, forms the eastern limit of the fertile and timbered lands along the desert and mountrinous region included within the Great Basin—a term which I apply to the intermediate region between the Rocky mountains and the next range, containing many lakes, with their own system of rivers and creeks, (of which the Great Salt is the principal,) and which have no connexion with the ocean, or the great rivers which flow into it. This Great Basin is yet to be adequately explored. And here, on quitting the banks of a sterile river, to enter on arable mountains, the remark may be made, that, on this western slope of our continent, the usual order or distribution of good and bad soil is often reversed; the river and creek bottoms being often sterile, and darkened with the gloomy and barren artemisia; while the mountain is often fertile, and covered with rich grass, pleasant to the eye, and good for flocks and herds.

Leaving entirely the Snake river, which is said henceforth to pursue its course through cañons, amidst rocky and impracticable mountains, where there is no possibility of travelling with animals, we ascended a long and somewhat steep hill; and crossing the dividing ridge, came down into the valley of Burnt river, which here looks like a hole among the hills. The average breadth of the stream here is 30 feet; it is well fringed with the usual small timber; and the soil in the bottoms is good, with better grass

than we had lately been accustomed to see.

We now travelled through a very mountainous country; the stream running rather in a ravine than a valley, and the road is decidedly bad and dangerous for single wagons, frequently crossing the stream where the water is sometimes deep; and all the day the animals were fatigued in climbing up and descending a succession of steep ascents, to avoid the precipitous hill sides; and the common trail, which leads along the mountain side at places where the river strikes the base, is sometimes bad even for a horseman. The mountains along this day's journey were composed, near the river, of a slaty calcareous rock in a metamorphic condition. It appears originally to have been a slaty sedimentary limestone, but its present condition indicates that it has been altered, and has become partially crystalline—probably from the proximity of volcanic rocks. But though travelling was slow and fatiguing to the animals, we were delighted with the appearance of the country, which was green and refreshing after our tedious journey down the parched valley of Snake river. The mountains were covered with good bunch grass, (festuca;) the water of the streams was cold and pure; their bottoms were handsomely wooded with various kinds of trees; and huge and lofty and picturesque precipices were displayed where the river cut through the mountains.

We found in the evening some good grass and rushes; and encamped among large timber, principally birch, which had been recently burnt and blackened, and almost destroyed by fire. The night was calm and tolerably clear, with the thermometer at sunset at 59°. Our journey to-day was

about 20 miles.

October 14.—The day was clear and calm, with a temperature at sunrise of 46°. After travelling about three miles up the valley, we found the river shut up by precipices in a kind of cañon, and the road makes a circuit over the mountains. In the afternoon we reached the river again, by another little ravine; and, after travelling along it for a few miles, left enclosed among rude mountains; and, ascending a smaller branch, encamped on it about 5 o'clock, very much elevated above the valley. The view was every where limited by mountains, on which were no longer seen the black and barren rocks, but a fertile soil, with excellent grass, and partly well covered with pine. I have never seen a wagon road equally bad in the same space, as this of yesterday and to-day. I noticed where one wagon had been overturned twice, in a very short distance; and it was surprising to me that those wagons which were in the rear, and could not have had much assistance, got through at all. Still, there is no mud; and the road has one advantage, in being perfectly firm. The day had been warm and very pleasant, and the night was perfectly clear.

October 15. clouds, which The tra grounds betw played on the trap, decompo gillaceous san parently fillin whole horizon and on the lef black with pi they are bald mark that we covered with descended by encamped. D of high rocky

From the he Powder river, seul, (the lone stretched on the emigrant axe. Our Cayuses haltead to-day; belonged to the were out on a large gray hard de. We were the mountain the with him a being powder and animals remain

The tempera with other obse Elevation 3,100

October 16.very beautiful,
cold. During a
lodge; and at d
rise; the weath
nearly gone, ala

Last night tw noon; and we n very good, and

The thermon tially clear sky more cloudy th finer and cleare

October 17.was fine, and the with the sun, and to be the regula

reversed; the ith the gloomy and covered herds.

h to pursue its antains, where ded a long and down into the the hills. The inged with the th better grass

he stream rundedly bad and eam where the ere fatigued in avoid the preg the mountain es bad even for composed, near ndition. It ape, but its presecome partially s. But though delighted with eshing after our The mountains r of the streams ed with various ipices were dis-

and encamped ently burnt and calm and tolerarney to-day was

rature at sunrise
y, we found the
pad makes a cire river again, by
ew miles, left it
ler branch, enhe valley. The
e no longer seen
lent grass, and
con road equally
I noticed where
distance; and it
rear, and could
here is no mud;

The day had clear.

October 15.—The thermometer at daylight was 42°, and at sunrise 40°; clouds, which were scatterred over all the sky, disappeared with the rising sun. The trail did not much improve until we had crossed the dividing grounds between the Brule (Burnt) and Powder rivers. The rock displayed on the mountains, as we approached the summit, was a compact trap, decomposing on the exposed surfaces, and apparently an altered argillaceous sandstone, containing small crystalline nodules of anolcime, apparently filling cavities originally existing. From the summit here, the whole horizon shows high mountains; no high plain or level is to be seen: and on the left, from south around by the west to north, the mountains are black with pines; while, through the remaining space to the eastward. they are bald with the exception of some scattered pines. You will remark that we are now entering a region where all the elevated parts are covered with dense and heavy forests. From the dividing grounds we descended by a mountain road to Powder river, on an old bed of which we encamped. Descending from the summit, we enjoyed a picturesque view of high rocky mountains on the right, illuminated by the setting sun.

From the heights we had looked in vain for a well-known landmark on Powder river, which had been described to me by Mr. Payette as Parbre seul, (the lone tree;) and, on arriving at the river, we found a fine tall pine stretched on the ground, which had been felled by some inconsiderate emigrant axe. It had been a beacon on the road for many years past. Our Cayuses had become impatient to reach their homes, and travelled on ahead to-day; and this afternoon we were visited by several Indians, who belonged to the tribes on the Columbia. They were on horseback, and were out on a hunting excursion, but had obtained no better game than a large gray hare, of which each had some six or seven hanging to his saddle. We were also visited by an Indian who had his lodge and family in the mountain to the left. He was in want of ammunition, and brought with him a beaver skin to exchange, and which he valued at six charges of powder and ball. I learned from him that there are very few of these animals remaining in this part of the country.

The temperature at sunset was 61°, and the evening clear. I obtained, with other observations, an immersion and emersion of the third satellite. Elevation 3,100 feet.

October 16.—For several weeks the weather in the daytime has been very beautiful, clear, and warm; but the nights, in comparison, are very cold. During the night there was ice a quarter of an inch thick in the lodge; and at daylight the thermometer was at 16°, and the same at sunrise; the weather being calm and clear. The annual vegetation now is nearly gone, almost all the plants being out of bloom.

Last night two of our horses had run off again, which delayed us until noon; and we made to day but a short journey of 13 miles, the road being very good, and encamped in a fine bottom of Powder river.

The thermometer at sunset was at 61°, with an easterly wind, and partially clear sky; and the day has been quite pleasant and warm, though more cloudy than yesterday; and the sun was frequently faint, but it grew finer and clearer towards evening.

October 17.—Thermometer at sunrise 25°. The weather at daylight was fine, and the sky without a cloud; but these came up, or were formed with the sun, and at 7 were thick over all the sky. Just now, this appears to be the regular course—clear and brilliant during the night, and cloudy

during the day. There is snow yet visible in the neighboring mountains, which yesterday extended along our route to the left, in a lofty and darkblue range, having much the appearance of the Wind river mountains. It is probable that they have received their name of the Blue mountains from the dark-blue appearance given to them by the pines. We travelled this morning across the affluents to Powder river, the road being good, firm, and level; and the country became constantly more pleasant and interesting. The soil appeared to be very deep, and is black and extremely good, as well among the hollows of the hills on the elevated plats, as on the river bottoms; the vegetation being such as is usually found in good ground. The following analytical result shows the precise qualities of this soil, and will justify to science the character of fertility which the eye attributes to it:

Analysis of Powder river soil.

Silica -	•	-	-	-	-	-	-	72.30
Alumina -	-	-	-	-	-	-	-	6.25
Carbonate of lim	1e	-	•	•	-	-	-	6.86
Carbonate of ma	gnesia	-	•	-	-	-	-	4.62
Oxide of iron		-	•	•	-	-	-	1.20
Organic matter	-	-	•	-	-	-	-	4.50
Water and loss	-	-	-	-	-	-	-	4.27
								10000

100.00

From the waters of this stream, the road ascended by a good and moderate ascent to a dividing ridge, but immediately entered upon ground covered with fragments of an altered siliceous slate, which are in many places large, and render the road racking to a carriage. In this rock the planes of deposition are distinctly preserved, andt he metamorphism is evidently due to the proximity of volcanic rocks. On either side, the mountains here are densely covered with tall and handsome trees; and, mingled with the green of a variety of pines, is the yellow of the European larch (pinus larix,) which loses its leaves in the fall. From its present color, we were enabled to see that it forms a large proportion of the forests on the mountains, and is here a magnificent tree, attaining sometimes the height of 200 feet, which I believe is elsewhere unknown. About two in the afternoon we reached a high point of the dividing ridge, from which we obtained a good view of the Grand Rond—a beautiful level basin, or mountain valley, covered with good grass, on a rich soil, abundantly watered, and surrounded by high and well-timbered mountains; and its name descriptive of its form—the great circle. It is a place—one of the few we have seen in our journey so far—where a farmer would delight to establish himself, if he were content to live in the seclusion which it imposes. It is about 20 miles in diameter; and may, in time, form a superb county. Probably with the view of avoiding a circuit, the wagons had directly descended into the Rond by the face of a hill so very rocky and continuously steep as to be apparently impracticable; and, following down on their trail, we encamped on one of the branches of the Grand Rond river, immediately at the foot of the hill. I had remarked, in descending, some very white spots glistening on the plain, and, going out in that direction after we had encamped, I found them to be

the bed of a dry thickly with a r of soda, (thirty-

The old grass wherever the fi and vigorous gr up to the foot o ducing flax spor

Silica Alumina Lime and magn
Oxide of iron
Vegetable matte
Water and loss
Phosphate of lin

The elevation
October 18.—1
10 o'clock; the s

We resumed nearly north dire a place on one of the emigrant trai road across the B have held some c directly off to the miles, which they we had yesterday which, after a ver of the Umatilah 1 ollowing an Indi nd encamped at ike stream of ver ome pines here o f the Rond is a v The clouds, which he day, rose grad vas almost entire lifferent observati 5° 26' 47"; and October 19 .- T as a heavy dew ylight stood at 3 We passed out

r a short distance hich was a little

ream—a handsor

mountains, y and dark-mountains. mountains Ve travelled good, firm, and interestemely good, on the river ood ground.

his soil, and e attributes

> - 72.30 - 6.25 - 6.86 - 4.62 - 1.20 - 4.50

- 4.27

100.00

nd moderate und covered places large, he planes of vidently due ains here are ith the green pinus larix,) vere enabled untains, and o feet, which we reached good view of covered with ded by high ts form—the ir journey so were content in diameter; ew of avoidby the face ntly impracone of the the hill. I

on the plain,

d them to be

the bed of a dry salt lake, or marsh, very firm and bare, which was covered thickly with a fine white powder, containing a large quantity of carbonate of soda, (thirty-three in one hundred parts.)

The old grass had been lately burnt off from the surrounding hills, and, wherever the fire had passed, there was a recent growth of strong, green, and vigorous grass; and the soil of the level prairie, which sweeps directly up to the foot of the surrounding mountains, appears to be very rich, producing flax spontaneously and luxuriantly in various places.

Analysis of the Grand Rond soil.

Silica	_	-	-	-	-	-	70.81
Alumina	-	-	-	•	-	-	10.97
Lime and magnesia	-	-	-	•	-	-	1.38
Oxide of iron -	-	-		•	-	-	2.21
Vegetable matter, part	ly deco	omposed	-	-	-	-	8.16
Water and loss -	•	•	-	-	-	-	5.46
Phosphate of lime	-	•	-	-	-	•	1.01
		-					100.00

The elevation of this encampment is 2,940 feet above the sea.

October 18.—It began to rain an hour before sunrise, and continued until 10 o'clock; the sky entirely overcast, and the temperature at sunrise 48°.

We resumed our journey somewhat later than usual, travelling in a nearly north direction across this beautiful valley; and about noon reached place on one of the principal streams, where I had determined to leave the emigrant trail, in the expectation of finding a more direct and better road across the Blue mountains. At this place the emigrants appeared to have held some consultation as to their further route, and finally turned directly off to the left; reaching the foot of the mountain in about three miles, which they ascended by a hill as steep and difficult as that by which we had yesterday descended to the Rond. Quitting, therefore, this road, which, after a very rough crossing, issues from the mountains by the heads of the Umatilah river, we continued our northern course across the valley, blowing an Indian trail which had been indicated to me by Mr. Payette, and encamped at the northern extremity of the Grand Rond, on a sloughike stream of very deep water, without any apparent current. There are ome pines here on the low hills at the creek; and in the northwest corner f the Rond is a very heavy body of timber, which descends into the plain. he clouds, which had rested very low along the mountain sides during he day, rose gradually up in the afternoon; and in the evening the sky ras almost entirely clear, with a temperature at sunset of 47°. Some inifferent observations placed the camp in longitude 117° 28' 26", latitude 5° 26′ 47″; and the elevation was 2,600 feet above the sea.

October 19.—This morning the mountains were hidden by fog; there as a heavy dew during the night, in which the exposed thermometer at aylight stood at 32°, and at sunrise the temperature was 35°.

We passed out of the Grand Rond by a fine road along the creek, which, is a short distance, runs in a kind of rocky chasm. Crossing a low point, hich was a little rocky, the trail conducted into the open valley of the ream—a handsome place for farms; the soil, even of the hills, being rich

[174] 180

and black. Passing through a point of pines, which bore evidences of being much frequented by the Indians, and in which the trees were sometimes apparently 200 feet high and 3 to 7 feet in diameter, we halted for a few minutes in the afternoon at the foot of the Blue mountains, on a branch of the Grand Rond river, at an elevation of 2,700 feet. Resuming our journey, we commenced the ascent of the mountain through an open pine forest of large and stately trees, among which the balsam pine made its appearance; the road being good, with the exception of one steep ascent, with a corresponding descent, which might both have been easily avoided by opening a way for a short distance through the timber. It would have been well had we encamped on the stream where we had halted below, as the night overtook us on the mountain, and we were obliged to encamp without water, and tie up the animals to the trees for the night. We had halted on a smooth open place of a narrow ridge, which descended very rapidly to a ravine or piney hollow, at a considerable distance below; and it was quite a pretty spot, had there been water near. But the fires at night look very cheerless after a day's march, when there is no preparation for supper going on; and, after sitting some time around the blazing logs, Mr. Preuss and Carson, with several others, volunteered to take the India rubber buckets and go down into the ravine in search of water. It was a very difficult way in the darkness down the slippery side of the steep mountain, and harder still to climb about half a mile up again; but they found the water, and the cup of coffee (which it enabled us to make) and bread were only enjoyed with greater pleasure.

At sunset the temperature was 46°; the evening remarkably clear; and I obtained an emersion of the first satellite, which does not give a good result, although the observation was a very good one. The chronometric longitude was 117° 28′ 34″, latitude 45° 38′ 07″, and we had ascended to an elevation of 3,830 feet. It appeared to have snowed yesterday on the

mountains, their summits showing very white to-day.

October 20.—There was a heavy white frost during the night, and at

sunrise the temperature was 37°.

The animals had eaten nothing during the night; and we made an early start, continuing our route among the pines, which were more dense than yesterday, and still retained their magnificent size. The larches cluster together in masses on the sides of the mountains, and their yellow foliage contrasts handsomely with the green of the balsam and other pines. After a few miles we ceased to see any pines, and the timber consisted of several varieties of spruce, larch, and balsam pine, which have a regularly conical figure. These trees appeared from 60 to nearly 200 feet in height; the usual circumference being 10 to 12 feet, and in the pines sometimes 21 feet. In open places near the summit, these trees became less high and more branching, the conical form having a greater base. The instrument carriage occasioned much delay, it being frequently necessary to fell trees and remove the fallen timber. The trail we were following led up a long sput, with a very gradual and gentle rise.

At the end of three miles, we halted at an open place near the summit, from which we enjoyed a fine view over the mountainous country where we had lately travelled, to take a barometrical observation at the height of

4,760 feet.

After travelling occasionally through open places in the forest, we weite obliged to cut a way through a dense body of timber, from which we

emerged on a springs, and here was 5,0

October 21

We contin dered difficult it was necess which could through this A laborious d us in the afte mountain me of the head b the barometer depend upon which I meas larches ten; b along the road to form some to be from 100 were sometim erally covered

October 22. the ice was a sunrise was at ant, and our re

branches, part

The trail p there was muc mountains bec was a very ex verge of the B side, extended tween them. forest; and to Percé (pierced course of man its way across This I knew to banks, which dian settlemen with the glass. amorphous tra tains in this lat travelled since extensive igne dently sedime which in some original condit nia mountains. of sedimentary

tions appear to

emerged on an open mountain side, where we found a number of small springs, and encamped after a day's journey of 10 miles. Our elevation here was 5,000 feet.

October 21.—There was a very heavy white frost during the night, and

the thermometer at sunrise was 30°.

We continued to travel through the forest, in which the road was rendered difficult by fallen trunks, and obstructed by many small trees, which it was necessary to cut down. But these are only accidental difficulties, which could easily be removed, and a very excellent road may be had through this pass, with no other than very moderate ascents or declivities. A laborious day, which had advanced us only six miles on our road, brought us in the afternoon to an opening in the forest, in which there was a fine mountain meadow, with good grass, and a large clear-water stream-one of the head branches of the Umatilah river. During this day's ourney. the barometer was broken; and the elevations above the sea, hereafter given. depend upon the temperature of boiling water. Some of the white spruces which I measured to-day were twelve feet in circumference, and one of the larches ten; but eight feet was the average circumference of those measured along the road. I held in my hand a tape line as I walked along, in order to form some correct idea of the size of the timber. Their height appeared to be from 100 to 180, and perhaps 200 feet, and the trunks of the larches were sometimes 100 feet without a limb; but the white spruces were generally covered with branches nearly to the root. All these trees have their branches, particularly the lower ones, declining.

October 22.—The white frost this morning was like snow on the ground; the ice was a quarter of an inch thick on the creek, and the thermometer at sunrise was at 20°. But, in a few hours, the day became warm and pleasant, and our road over the mountains was delightful and full of enjoyment.

The trail passed sometimes through very thick young timber, in which there was much cutting to be done; but, after travelling a few miles, the mountains became more bald, and we reached a point from which there was a very extensive view in the northwest. We were here on the western verge of the Blue mountains, long spurs of which, very precipitous on either side, extended down into the valley, the waters of the mountain roaring between them. On our right was a mountain plateau, covered with a dense forest; and to the westward, immediately below us, was the great Nez Percé (pierced nose) prairie, in which dark lines of timber indicated the course of many affluents to a considerable stream that was seen pursuing its way across the plain towards what appeared to be the Columbia river. This I knew to be the Walahwal h river, and occasional spots along its banks, which resembled clearings, were supposed to be the mission or Indian settlements; but the weather was smoky and unfavorable to far views with the glass. The rock displayed here in the escarpments is a compact amorphous trap, which appears to constitute the mass of the Blue movitains in this latitude; and all the region of country through which we have travelled since leaving the Snake river has been the seat of violent and extensive igneous action. Along the Burnt river valley, the strata are evidently sedimentary rocks, altered by the intrusion of volcanic products, which in some instances have penetrated and essentially changed their original condition. Along our line of route from this point to the California mountains, there seems but little essential change. All our specimens of sedimentary rocks show them to be much altered, and volcanic productions appear to prevail throughout the whole intervening distance.

evidences of s were someer, we halted mountains, on et. Resuming ough an open am pine made e steep ascent. easily avoided It would have Ited below, as ed to encamp ght. We had escended very ce below; and t the fires at no preparation e blazing logs, take the India iter. It was a he steep mounbut they found ke) and bread

ably clear; and give a good rechronometric ad ascended to esterday on the

e night, and at

made an early ore dense than larches cluster yellow foliage er pines. After isted of several egularly conical in height; the netimes 21 feet high and more instrument cart o fell trees and up a long spur,

ear the summit, country where at the height of

forest, we were rom which we The road now led along the mountain side, around heads of the precipitous ravines; and, keeping men ahead to clear a road, we passed alternately through bodies of timber and small open prairies, and encamped in a large

meadow, in view of the great prairie below.

At sunset the thermometer was at 40°, and the night was very clear and bright. Water was only to be had here by descending a bad ravine, into which we drove our animals, and had much trouble with them, in a very close growth of small p.

Mr. Preuss had walked ahead, and did not get into camp this evening.

Arees here maintained their size, and one of the black spruces measured 15 feet in circumference. In the neighborhood of the camp, pines have reappeared here among the timber.

October 23.—The morning was very clear; there had been a heavy white frost during the night, and at sunrise the thermometer was at 31°.

After cutting through two thick bodies of timber, in which I noticed some small trees of hemlock spruce, (perusse,) the forest became more open, and we had no longer any trouble to clear a way. The pines here were 11 or 12 feet in circumference, and about 110 feet high, and appeared to love the open grounds. The trail now led along one of the long spurs of the mountain. descending gradually towards the plain; and after a few miles travelling, we emerged finally from the forest, in full view of the plain below, and saw the snowy mass of Mount Hood, standing high out above the surrounding country, at the distance of 180 miles. The road along the ridge was excellent, and the grass very green and good; the old grass having been burnt off early in the autumn. About 4 o'clock in the afternoon we reached little bottom on the Walahwalah river, where we found Mr. Preuss, who yesterday had reached this place, and found himself too far in advance of the camp to return. The stream here has just issued from the narrow ravines, which are walled with precipices, in which the rock has a brown and more burnt appearance than above.

At sunset the thermometer was at 48°; and our position was in longitude

118° 00' 39", and in latitude 45° 53' 35".

The morning was clear, with a temperature at sunrise of 24°. Crossing the river, we travelled over a hilly country with good bunch grass; the river bottom, which generally contains the best soil in other countries, being here a sterile level of rock and pebbles. We had found the soil in the Blue mountains to be of e coellent quality, and it appeared also to be good here among the lower hills. Reaching a little eminence, over which the trail passed, we had an extensive view along the course of the river, which was divided and spread over its bottom in a net work of water, receiving several other tributaries from the mountains. There was a band of several hundred horses grazing on the hills about two miles ahead; and as we advanced on the road we met other bands, which Indians were driving out to pasture also on the hills. True to its general character, the reverse of other countries, the hills and mountains here were rich in grass, the bottoms barren and sterile.

In six miles we crossed a principal fork, below which the scattered water of the river was gathered into one channel; and, passing on the way several unfinished houses, and some cleared patches, where corn and potatoes were cultivated, we reached, in about eight miles farther, the missionary establishment of Dr. Whitman, which consisted, at this time, of one adobe house—i. e. built of unburnt bricks, as in Mexico.

I found Dr. Whitman absent on a visit to the Dalles of the Columbia; but had the pleasure to see a fine-looking large family of emigrants, men,

women, and
previous sca
duced here of
expectation
ing to the m
of excellent
for bread.
even a popu
hour, we con
below, passi
Temperat

October 2 36°. Our ro fered to the timbered riv mouth, on ad fort, one of few hundred bia river. I 1,200 yards v We made ou are the only the animals b blade of gras a plain of ba dust and san being one of vailing high and country v the great rive been directin deed, a noble miles above, the two great had been tra fork, Shoshoi the name of

We did no of two large northeast, an the Oregon v opening two stitutes a feat and it was p of communic and, from the leading to the to the pass at by the water both lines; tl follow the on water ascend lumbia. Lai of the precipiused alternately uped in a large

very clear and ead ravine, into them, in a very and did not get , and one of the eighborhood of

been a heavy r was at 31°. I noticed some more open, and e were 11 or 12 to love the open the mountain. s travelling, we pelow, and saw he surrounding ridge was exring been burnt n we reached a Ir. Preuss, who r in advance of the narrow rack has a brown

ras in longitude

24°. Crossing nch grass; the ountries, being soil in the Blue o be good here which the trail ver, which was rater, receiving band of several ad; and as we ere driving out, the reverse of ss, the bottoms

scattered water 1 the way sev-1 and potatoes the missionary , of one adobe

the Columbia; nigrants, men, women, and children, in robust health, all indemnifying themselves for previous scanty fare, in a hearty consumption of potatoes, which are produced here of a remarkably good quality. We were disappointed in our expectation of obtaining corn meal or flour at this station, the mill belonging to the mission having been lately burnt down; but an abundant supply of excellent potatoes banished regrets, and furnished a grateful substitute for bread. A small town of Nez Percé Indians gave an inhabited and even a populous appearance to the station; and, after remaining about an hour, we continued our route, and encamped on the river about four miles below, passing on the way an emigrant encampment.

Temperature at sunset, 49°.

October 25.—The weather was pleasant, with a sunrise temperature of 36°. Our road to-day had in it nothing of interest; and the country offered to the eye only a sandy, undulating plain, through which a scantily timbered river takes its course. We halted about three miles above the mouth, on account of grass; and the next morning arrived at the Nez Percé fort, one of the trading establishments of the Hudson Bay Company, a few hundred yards above the junction of the Walahwalah with the Columbia river. Here we had the first view of this river, and found it about 1,200 yards wide, and presenting the appearance of a fine navigable stream. We made our camp in a little grove of willows on the Walahwalah, which are the only trees to be seen in the neighborhood; but were obliged to send the animals back to the encampment we had left, as there was scarcely a blade of grass to be found. The post is on the bank of the Columbia, on a plain of bare sands, from which the air was literally filled with clouds of dust and sand, during one of the few days we remained here; this place being one of the several points on the river which are distinguished for prevailing high winds, which come from the sea. The appearance of the post and country was without interest, except that we here saw, for the first time, the great river on which the course of events for the last half century has been directing attention and conferring historical fame. The river is, indeed, a noble object, and has here attained its full magnitude. About nine miles above, and in sight from the heights about the post, is the junction of the two great forks which constitute the main stream—that on which we had been travelling from Fort Hall, and known by the names of Lewis's fork, Shoshonee, and Snake river; and the North fork, which has retained the name of Columbia, as being the main stream.

We did not go up to the junction, being pressed for time; but the union of two large streams, coming one from the southeast, and the other from the northeast, and ineeting in what may be treated as the geographical centre of the Oregon valley, thence doubling the volume of water to the ocean, while opening two great lines of communication with the interior continent, constitutes a feature in the map of the country which cannot be overlooked; and it was probably in reference to this junction of waters, and these lines of communication, that this post was established. They are important lines, and, from the structure of the country, must forever remain so—one of them leading to the South Pass, and to the valley of the Mississippi; the other to the pass at the head of the Athabasca river, and to the countries drained by the waters of the Hudson Bay. The British fur companies now use both lines; the Americans, in their emigration to Oregon, have begun to follow the one which leads towards the United States. Batteaus from tide water ascend to the junction, and thence high up the North fork, or Columbia. Land conveyance only is used upon the line of Lewis's fork. To the emigrants to Oregon, the Nez Percé is a point of interest, as being, to those who choose it, the termination of their overland journey. The broad expanse of the river here invites them to embark on its bosom; and the lofty trees of the forest furnish the means of doing so.

From the South Pass to this place is about 1,000 miles; and as it is about the same distance from that pass to the Missouri river at the mouth of the Kansas, it may be assumed that 2,000 miles is the necessary land travel in crossing from the United States to the Pacific ocean on this line. From the mouth of the Great Platte it would be about 100 miles less.

Mr. McKiuley, the commander of the post, received us with great civility; and both to myself, and the heads of the emigrants who were there at the time, extended the rites of hospitality in a comfortable dinner to which he invited us.

By a meridional altitude of the sun, the only observation that the weather permitted us to obtain, the mouth of the Walahwalah river is in latitude 46° 03′ 46″; and, by the road we had travelled, 612 miles from Fort Hall. At the time of our arrival, a considerable body of the emigrants under the direction of Mr. Applegate, a man of considerable resolution and energy, had nearly completed the building of a number of Mackinaw boats, in which they proposed to continue their further voyage down the Columbia. I had seen, in descending the Walahwalah river, a fine drove of several hundred cattle, which they had exchanged for Californian cattle, to be received at Vancouver, and which are considered a very inferior breed. The other portion of the emigration had preferred to complete their journey by land along the banks of the Columbia, taking their stock and wagons with them.

0

COLU

3

2

>

E - V c

>

Having reinforced our animals with eight fresh horses, hired from the post, and increased our stock of provisions with dried salmon, potatoes, and a little beef, we resumed our journey down the left bank of the Columbia, being guided on our road by an intelligent Indian boy, whom I had engaged to accompany us as far as the Dalles.

The sketch of a rock which we passed in the course of the morning is annexed, to show the manner in which the basaltic rock, which constitutes the geological formation of the Columbia valley, now presents itself. From an elevated point over which the road led, we obtained another far view of Mount Hood, 150 miles distant. We obtained on the river bank an observation of the sun at noon, which gave for the latitude 45° 58' 98". The country to-day was very unprepossessing, and our road bad; and as we toiled slowly along through deep loose sands, and over fragments of black volcanic rock, our laborious travelling was strongly contrasted with the rapid progress of Mr. Applegate's fleet of boats, which suddenly came gliding swiftly down the broad river, which here chanced to be tranquil and smooth. At evening we encamped on the river bank, where there was very little grass, and less timber. We frequently met Indians on the road, and they were collected at every favorable spot along the river.

October 29.—The road continued along the river, and in the course of the day Mount St. Helens, another snowy peak of the Cascade range, was visible. We crossed the Umatilah river at a fall near its mouth. This stream is of the same class as the Walahwalah river, with a bed of volcanic rock, in places split into fissures. Our encampment was similar to that of yesterday; there was very little grass, and no wood. The Indians brought us some pieces for sale, which were purchased to make our fires.

October 31.—By observation, our camp is in latitude 45° 50' 05", and

rest, as being, urney. The bosom; and

as it is about mouth of the land travel in From the e.

h great civilivere there at ner to which

t the weather is in latitude om Fort Hall. its under the d energy, had ats, in which ımbia. I had eral hundred e received at . The other trney by land ns with them. red from the potatoes, and he Columbia, om I had en-


e morning is ch constitutes sitself. From er far view of ank an obser-S' 05". The ; and as we ents of black ted with the ly came glidtranquil and re there was on the road, er.

the course of le range, was nouth. This d of volcanic lar to that of lians brought

res. 50' 05", and



The Columbia π . v . σ >



longitude 119° frost this morni 24°. The earl usual since we rising sun. Th clouds, but the peak of Mount all day in the s Our road was a party of Indian and form. The pressed me with languages.

We continue with many san islands, and an wood; rock an section is a very the appearance lumnar hills, an ments strewed

We made a la tridentata for i very good gree

November 1. the air is pleasa river, and, passi tous rocks, enca

On the right the river is 1,6 appearance.

November 2. room for a road among the rive a great improve soil was good, broken into high John Day's rive bed of rolled sto of all the stream deserves the na on the river, and which had prob halted for the r water. We als had been forew

November 3.-covered as all th scended again in road, and in abo longitude 119° 22′ 18″. The night has been cold, and we have white frost this morning, with a temperature at daylight of 25°, and at sunrise of 24°. The early morning was very clear, and the stars bright; but, as usual since we are on the Columbia, clouds formed immediately with the rising sun. The day continued fine, the east being covered with scattered clouds, but the west remaining clear; showing the remarkable cone-like peak of Mount Hood brightly drawn against the sky. This was in view all day in the southwest, but no other peaks of the range were visible. Our road was a bad one, of very loose deep sand. We met on the way a party of Indians unusually well dressed, wearing clothes of civilized texture and form. They appeared intelligent, and, in our slight intercourse, impressed me with the belief that they possessed some aptitude for acquiring languages.

We continued to travel along the river, the stream being interspersed with many sand bars (it being the season of low water) and with many islands, and an apparently good navigation. Small willows were the only wood; rock and sand the prominent geological feature. The rock of this section is a very compact and tough basalt, occurring in strata which have the appearance of being broken into fragments, assuming the form of columnar hills, and appearing always in escarpments, with the broken fragments strewed at the base and over the adjoining country.

We made a late encampment on the river, and used to-night purshia tridentata for fire wood. Among the rocks which formed the bank, was very good green grass. Latitude 45° 44′ 23″, longitude 119° 45′ 09″.

November 1.—Mount Hood is glowing in the sunlight this morning, and the air is pleasant, with a temperature of 38°. We continued down the river, and, passing through a pretty green valley, bounded by high precipitous rocks, encamped at the lower end.

On the right shore, the banks of the Columbia are very high and steep; the river is 1,690 feet broad, and dark bluffs of rock give it a picturesque appearance.

November 2.—The river here entered among bluffs, leaving no longer room for a road; and we accordingly left it, and took a more inland way among the river hills; on which we had no sooner entered, than we found a great improvement in the country. The sand had disappeared, and the soil was good, and covered with excellent grass, although the surface was broken into high hills, with uncommonly deep valleys. At noon we crossed John Day's river, a clear and beautiful stream, with a swift current and a bed of rolled stones. It is sunk in a deep valley, which is characteristic of all the streams in this region; and the hill we descended to reach it well deserves the name of mountain. Some of the emigrants had encamped on the river, and others at the summit of the farther hill, the ascent of which had probably cost their wagons a day's labor; and others again had halted for the night a few miles beyond, where they had slept without water. We also encamped in a grassy hollow without water; but as we had been forewarned of this privation by the guide, the animals had all been watered at the river, and we had brought with us a sufficient quantity for the night.

November 3.—After two hours' ride through a fertile, hilly country, covered as all the upland here appears to be with good green grass, we descended again into the river bottom, along which we resumed our sterile road, and in about four miles reached the ford of the Fall river, (Rivière

aux Chutes,) a considerable tributary to the Columbia. We had heard, on reaching the Nez Percé fort, a repetition of the account in regard to the unsettled character of the Columbia Indians at the present time; and to our little party they had at various points manifested a not very friendly disposition, in several attempts to steal our horses. At this place I expected to find a badly disposed band, who had plundered a party of 14 emigrant men a few days before, and taken away their horses; and accordingly we made the necessary preparations for our security, but happily met with no

difficulty.

The river was high, divided into several arms, with a rocky island at its outlet into the Columbia, which at this place it rivalled in size, and apparently deserved its highly characteristic name, which is received from one of its many falls some forty miles up the river. It entered the Columbia with a roar of falls and rapids, and is probably a favorite fishing station among the Indians, with whom both banks of the river were populous; but they scarcely paid any attention to us. The ford was very difficult at this time, and, had they entertained any bad intentions, they were offered a good opportunity to carry them out, as I drove directly into the river, and during the crossing the howitzer was occasionally several feet under water, and a number of the men appeared to be more often below than above. Our guide was well acquainted with the ford, and we succeeded in getting every thing safe over to the left bank. We delayed here only a short time to put the gun in order, and, ascending a long mountain hill, left both rivers, and resumed our route again among the interior hills.

The roar of the Falls of the Columbia is heard from the heights, where we halted a few moments to enjoy a fine view of the river below. In the season of high water it would be a very interesting object to visit, in order to witness what is related of the annual submerging of the fall under the waters which back up from the basin below, constituting a great natural lock at this place. But time had become an object of serious consideration; and the Falls, in their present state, had been seen and described by many.

After a day's journey of 17 miles, we encamped among the hills of a little clear stream, where, as usual, the Indians immediately gathered round us. Among them was a very old man, almost blind from age, with long and very white hair. I happened of my own accord to give this old man a present of tobacco, and was struck with the impression which my unpropitiated notice made on the Indians, who appeared in a remarkable manner acquainted with the real value of goods, and to understand the equivalents of trade. At evening, one of them spoke a few words to his people and, telling me that we need entertain no uneasiness in regard to our ammals, as none of them would be disturbed, they went all quietly away. In the morning, when they again came to the camp, I expressed to them the gratification we felt at their reasonable conduct, making them a present of some large knives and a few smaller articles.

November 4.—The road continued among the hills, and, reaching at eminence, we saw before us in a little green valley, watered by a clear stream, a tolerably large valley, through which the trail passed.

In comparison with the Indians of the Rocky mountains and the great eastern plain, these are disagreeably dirty in their habits. Their huts were crowded with half-naked women and children, and the atmosphere within any thing but pleasant to persons who had just been riding in the fresh morning air. We were somewhat amused with the scanty dress of one

woman, who arrival, and

The road which we ov in the distanc accompanied

sionary statio In a few m its remarkabl The whole vo chasm, which strata which we found the of the walls rocks-when mass of water deep and blac rents, but unb was heard. worn over a la cavities, by th is spread out o

In the recent curred to Mr. been carried in plegate's child only to want of ment to navig; when boats pain which they

The basalt is of the valley round cavities.

We passed camped near changed, and other forest tre hospitable and country people

Two good-l with stables, b and the river b village, gave to in our eyes an

Our land jou volved in getti ing a road throalong the river mountain requitered days in vidiately to Mr. walah missiona

Te had heard, on regard to the nt time; and to ot very friendly place I expected of 14 emigrant accordingly we billy met with no

ocky island at its in size, and apis received from ered the Columite fishing station were populous; is very difficult at ey were offered to the river, and feet under water, ow than above, ceeded in getting only a short time in hill, left both 11s.

lls. e heights, where r below. In the to visit, in order he fall under the a great natural us consideration: scribed by many. ng the hills on a y gathered round m age, with long give this old man n which my unremarkable man stand the equivards to his peonle egard to our aninietly away. la ssed to them the them a present of

and, reaching an tered by a clear assed.

ns and the great Their huts were mosphere within ding in the fresh ty dress of one woman, who, in common with the others, rushed out of the huts on our arrival, and who, in default of other covering, used a child for a fig leaf.

The road in about half an hour passed near an elevated point, from which we overlooked the valley of the Columbia for many miles, and saw in the distance several houses surrounded by fields, which a chief, who had accompanied us from the village, pointed out to us as the Methodist missionary station.

In a few miles we descended to the river, which we reached at one of its remarkably interesting features, known as the Dalles of the Columbia. The whole volume of the river at this place passed between the walls of a chasm, which has the appearance of having been rent through the basaltic strata which form the valley rock of the region. At the narrowest place we found the breadth, by measurement, 58 yards, and the average height of the walls above the water 25 feet; forming a trough between the rocks—whence the name, probably applied by a Canadian voyageur. The mass of water, in the present low state of the river, passed swiftly between, deep and black, and curled into many small whirlpools and counter currents, but unbroken by foam, and so still that scarcely the sound of a ripple was heard. The rock, for a considerable distance from the river, was worn over a large portion of its surface into circular holes and well-like cavities, by the abrasion of the river, which, at the season of high waters, is spread out over the adjoining bottoms.

In the recent passage through this chasm, an unfortunate event had occurred to Mr. Applegate's party, in the loss of one of their boats, which had been carried under water in the midst of the *Dalles*, and two of Mr. Applegate's children and one man drowned. This misfortune was attributed only to want of skill in the steersman, as at this season there is no impediment to navigation; although the place is entirely impassable at high water, when boats pass safely over the great falls above, in the submerged state in which they then find themselves.

The basalt here is precisely the same as that which constitutes the rock of the valley higher up the Columbia, being very compact, with a few round cavities.

We passed rapidly three or four miles down the level valley, and encamped near the mission. The character of the forest growth here changed, and we found ourselves, with pleasure, again among oaks and other forest trees of the east, to which we had long been strangers; and the hospitable and kind reception with which we were welcomed among our country people at the mission aided the momentary illusion of home.

Two good-looking wooden dwelling houses, and a large school house, with stables, barn, and garden, and large cleared fields between the houses and the river bank, on which were scattered the wooden huts of an Indian village, gave to the valley the cheerful and busy air of civilization, and had in our eyes an appearance of abundant and enviable comfort.

Our land journey found here its western termination. The delay involved in getting our camp to the right bank of the Columbia, and in opening a road through the continuous forest to Vancouver, rendered a journey along the river impracticable; and on this side the usual road across the mountain required strong and fresh animals, there being an interval of three days in which they could obtain no food. I therefore wrote immediately to Mr. Fitzpatrick, directing him to abandon the carts at the Walahwalah missionary station, and, as soon as the necessary pack saddles could

Γ 174 **ໄ** 188

be made, which his party required, meet me at the Dalles, from which point I proposed to commence our homeward journey. The day after our arrival being Sunday, no business could be done at the mission; but on Monday Mr. Perkins assisted me in procuring from the Indians a large ca. noe, in which I designed to complete our journey to Vancouver, where expected to obtain the necessary supply of provisions and stores for our winter journey. Three Indians, from the family to whom the canoe be longed, were engaged to assist in working her during the voyage, and, with them, our water party consisted of Mr. Preuss and myself, with Bernier and Jacob Dodson. In charge of the party which was to remain at the Dalles I left Carson, with instructions to occupy the people in making pack saddles and refitting their equipage. The village from which we were to take the canoe was on the right bank of the river, about ten miles below, at the mouth of the Tinanens creek; and while Mr. Preuss proceeded down the river with the instruments, in a little canoe paddled by two Indians, Mt. Perkins accompanied me with the remainder of the party by land. The last of the emigrants had just left the Dalles at the time of our arrival, trav. elling some by water and others by land, making ark-like rafts, on which they had embarked their families and household, with their large wagons and other furniture, while their stock were driven along the shore.

For about five miles below the Dalles, the river is narrow, and probably very deep; but during this distance it is somewhat open, with grassy bottoms on the left. Entering, then, among the lower mountains of the Cascade range, it assumes a general character, and high and steep rocky hills shut it in on either side, rising abruptly in places to the height of 1,500 feet above the water, and gradually acquiring a more mountainous character.

acter as the river approaches the Cascades.

After an hour's travel, when the sun was nearly down, we searched along the shore for a pleasant place, and halted to prepare supper. We had been well supplied by our friends at the mission with delicious salted salmon, which had been taken at the fattest season; also, with potatoes, bread, coffee, and sugar. We were delighted at a change in our mode of travelling and living. The canoe sailed smoothly down the river: at night we encamped upon the shore, and a plentiful supply of comfortable provisions supplied the first of wants. We enjoyed the contrast which it presented our late toilsome marchings, our night watchings, and our frequent privation of food. We were a motley group, but all happy: three unknown Indians; Jacob, a colored man; Mr. Preuss, a German; Bernier, creole French; and myself.

Being now upon the ground explored by the South Sea expedition under Captain Wilkes, and having accomplished the object of uniting my survey with his, and thus presenting a connected exploration from the Mississippi to the Pacific, and the winter being at hand, I deemed it necessary to economize time by voyaging in the night, as is customary here, to avoid the high winds, which rise with the morning, and decline with the day.

Accordingly, after an hour's halt, we again embarked, and resumed out pleasant voyage down the river. The wind rose to a gale after several hours; but the moon was very bright, and the wind was fair, and the canoe glanced rapidly down the stream, the waves breaking into foam alongside; and our night voyage, as the wind bore us rapidly along between the dark mountains, was wild and interesting. About midnight we put to the shore on a rocky beach, behind which was a dark-looking pine forest. We built

up large fires an and, arranging passed a deligh

After an early being clear and the mountains proaching one river forms a gr range of mount belong, and wh The main branc cades from this sion of cascade the name of the the Coast Range forms the cascad leaving a hands islands, and the small streams ei bank, about five Indian huts, and to assist in mak a canoe, which is much the bett very good and l covered (as was green and freshderstanding wit the price of the in a shorter tim the canoe, instru about half a mil barked, the wat into a thousand and recrossing i miles of broken the Lower Rap smooth—a broa bank of the riv tents of the em or for boats and passage down t transporting the of navigation, a

above, to the D
We glided on
steep mountain
covered with fo
red rock. Nea
vertical rocks, f
variety of beau
sionally along t

up large fires among the rocks, which were in large masses round about; and, arranging our blankets on the most sheltered places we could find,

passed a delightful night.

After an early breakfast, at daylight we resumed our journey, the weather being clear and beautiful, and the river smooth and still. On either side the mountains are all pine-timbered, rocky, and high. We were now approaching one of the marked features of the lower Columbia, where the river forms a great cascade, with a series of rapids, in breaking through the range of mountains to which the lofty peaks of Mount Hood and St. Helens belong, and which rise as great pillars of snow on either side of the passage. The main branch of the Sucramento river, and the Tlumath, issue in cascades from this range; and the Columbia, breaking through it in a succession of cascades, gives the idea of cascades to the whole range; and hence the name of the CASCADE RANGE, which it bears, and distinguishes it from the Coast Range lower down. In making a short turn to the scuth, the river forms the cascades in breaking over a point of agglomerated masses of rock. leaving a handsome bay to the right, with several rocky pine-covered islands, and the mountains sweep at a distance around a cove where several small streams enter the bay. In less than an hour we halted on the left bank, about five minutes' walk above the cascades, where there were several Indian huts, and where our guides signified it was customary to hire Indians to assist in making the portage. When travelling with a boat as light as a cance, which may easily be carried on the shoulders of the Indians, this is much the better side of the river for the portage, as the ground here is very good and level, being a handsome bottom, which I remarked was covered (as was now always the case along the river) with a growth of green and fresh-looking grass. It was long before we could come to an understanding with the Indians; but at length, when they had first received the price of their assistance in goods, they went vigorously to work; and, in a shorter time than had been occupied in making our arrangements, the canoe, instruments, and baggage, were carried through (a distance of about half a mile) to the bank below the main cascade, where we again embarked, the water being white with foam among ugly rocks, and boiling into a thousand whirlpools. The boat passed with great rapidity, crossing and recrossing in the eddies of the current. After passing through about 2 miles of broken water, we ran some wild-looking rapids, which are called the Lower Rapids, being the last on the river, which below is tranquil and smooth—a broad, magnificent stream. On a low broad point on the right bank of the river, at the lower end of these rapids, were pitched many tents of the emigrants, who were waiting here for their friends from above, or for boats and provisions which were expected from Vancouver. In our passage down the rapids, I had noticed their camps along the shore, or transporting their goods across the portage. This portage makes a head of navigation, ascending the river. It is about two miles in length; and above, to the Dalles, is 45 miles of smooth and good navigation.

We glided on witho... further interruption between very rocky and high steep mountains, which sweep along the river valley at a little distance, covered with forests of pine, and showing occasionally lofty escarpments of red rock. Nearer, the shore is bordered by steep escarped hills and huge vertical rocks, from which the waters of the mountain reach the river in a variety of beautiful falls, sometimes several hundred feet in height. Occasionally along the river occurred pretty bottoms, covered with the greenest

d stores for our n the canoe bevage, and, with ith Bernier and in at the Dalles 1g pack saddles vere to take the s below, at the eeded down the vo Indians, Mr. by land. The ur arrival, trav. rafts, on which ir large wagons e shore. v, and probably

m which point y after our ar-

ission; but on

ans a large ca.

ouver, where I

with grassy bottoms of the Casteep rocky hills height of 1,500 untainous characteristics.

searched along.

We had been s salted salmon, toes, bread, cofde of travelling at night we entable provisions it presented to frequent private unknown In-Bernier, creole

xpedition under ting my survey the Mississippi cessary to econre, to avoid the the day. ud resumed out

le after several
, and the cance
coam alongside;
tween the dark
put to the shore
prest. We built

verdure of the spring. To a professional farmer, however, it does not offer many places of sufficient extent to be valuable for agriculture; and after passing a few miles below the Dalles, I had scarcely seen a place on the south shore where wagons could get to the river. The beauty of the scenery was heightened by the continuance of very delightful weather, resembling the Indian summer of the Atlantic. A few miles below the cas. cades we passed a singular isolated hill; and in the course of the next six miles occurred five very pretty falls from the heights on the left bank, one of them being of a very picturesque character; and towards sunset we reached a remarkable point of rocks, distinguished, on account of prevailing high winds, and the delay it frequently occasions to the canoe navigation. by the name of Cape Horn. It borders the river in a high wall of rock, which comes boldly down into deep water; and in violent gales down the river, and from the opposite shore, which is the prevailing direction of strong winds, the water is dashed against it with considerable violence. It appears to form a serious obstacle to canoe travelling; and I was informed by Mr. Perkins, that in a voyage up the river he had been detained two weeks at this place, and was finally obliged to return to Vancouver.

190

The winds of this region deserve a particular study. They blow in currents, which show them to be governed by fixed laws; and it is a problem how far they may come from the mountains, or from the ocean through the

breaks in the mountains which let out the river.

The hills here had lost something of their rocky appearance, and had already begun to decline. As the sun went down, we searched along the river for an inviting spot; and, finding a clean rocky beach, where some large dry trees were lying on the ground, we ran our boat to the shore; and, after another comfortable supper, ploughed our way along the river in darkness. Heavy clouds covered the sky this evening, and the wind began to sweep in gusts among the trees, as if bad weather were coming. As we advanced, the hills on both sides grew constantly lower; on the right, retreating from the shore, and forming a somewhat extensive bottom of intermingled prairie and wooded land. In the course of a few hours, and opposite to a small stream coming in from the north, called the Tea Prairie river, the highlands on the left declined to the plains, and three or four miles below disappeared entirely on both sides, and the river entered the low country. The river had gradually expanded; and when we emerged from the highands, the opposite shores were so distant as to appear indistinct in the uncertainty of the light. About 10 o'clock our pilots halted, apparently to confer about the course; and, after a little hesitation, pulled directly across an open expansion of the river, where the waves were somewhat rough for a canoe, the wind blowing very fresh. Much to our surprise, a few minutes afterwards we ran aground. Backing off our boat, we made repeated trials at various places to cross what appeared to be a point of shifting sand bars, where we had attempted to shorten the way by a cut-off. Finally, one of our Indians got into the water, and waded about until he found a channel sufficiently deep, through which we wound along after him, and in a few minutes again entered the deep water below. As we paddled rapidly down the river, we heard the noise of a saw mill at work on the right bank; and, letting our boat float quietly down, we listened with pleasure to the unusual sounds; and before midnight encamped on the bank of the river, about a mile above Fort Vancouver. Our fine dry weather had given place to a dark cloudy night. At midnight it began to rain; and we found ourselves:

uddenly in the ying between the istance along th In the morning Columbia, lying a lovage to Englai raiting the arriv nd its north fork which had been d pon Dr. McLau n the territory w ourtesy and hos nd which makes he long wilderne lied by him with ny party in our c Mackinaw boat eurs and Indians n addition to this applies, I receive ering which his g ard journey, and f the Hudson Ba nexpected misfor Of course, the overnment of th ttention was exte the fort, "and t I found many A e river into thei aily arriving; an could be afford ecessary clothin ind from the pro ssistance was of therwise exposed mmenced, at the ecessaries of life ercé fort continu teady mentioned ins were reporte diriven their s and for them a using to return t In the space of ere ready to set have gone dow geography, to l n side of the co ographical pict ason had now i hich left no bea does not offer ure; and after a place on the beauty of the ıl weather, re. below the casf the next six left bank, one rds sunset we t of prevailing oe navigation, wall of rock, ales down the g direction of le violence. It was informed

ncouver.

y blow in curit is a problem
in through the

nce, and had

detained two

hed along the , where some to the shore; ng the river in e wind began ming. As we the right, rettom of interours, and op-Tea Prairie or four miles tered the low merged from r indistinct in apparently to irectly across hat rough for e, a few minade repeated shifting sand Finally, one

ind a channel

and in a few

rapidly down it bank ; and,

the unusual

ver, about a

en place to a

nd ourselves :

siddenly in the gloomy and humid season, which, in the narrow region ying between the Pacific and the Cascade mountains, and for a considerable distance along the coast, supplies the place of winter.

In the morning, the first object that attracted my attention was the barque columbia, lying at anchor near the landing. She was about to start on her rovage to England, and was now ready for sea; being detained only in raiting the arrival of the express batteaus, which descend the Columbia and its north fork with the overland mail from Canada and Hudson's bay. which had been delayed beyond their usual time. I immediately waited mon Dr. McLaughlin, the executive officer of the Hudson Bay Company the territory west of the Rocky mountains, who received me with the curtesy and hospitality for which he has been eminently distinguished. nd which makes a forcible and delightful impression on a traveller from be long wilderness from which we had issued. I was immediately suplied by him with the necessary stores and provisions to refit and support my party in our contemplated winter journey to the States; and also with Mackinaw boat and canoes, manned with Canadian and Iroquois voyaears and Indians, for their transportation to the Dalles of the Columbia. addition to this efficient kindness in furnishing me with these necessary upplies, I received from him a warm and gratifying sympathy in the sufering which his great experience led him to anticipate for us in our homevard journey, and a letter of recommendation and credit for any officers f the Hudson Bay Company into whose posts we might be driven by nexpected misfortune.

Of course, the future supplies for my party were paid for, bills on the bovernment of the United States being readily taken; but every hospitable mention was extended to me, and I accepted an invitation to take a room

the fort, "and to make myself at home while I staid."

I found many American emigrants at the fort; others had already crossed river into their land of promise—the Walahmette valley. Others were ally arriving; and all of them had been furnished with shelter, so far as could be afforded by the buildings connected with the establishment. becessary clothing and provisions (the latter to be afterwards returned in ind from the produce of their labor) were also furnished. This friendly sistance was of very great value to the emigrants, whose families were therwise exposed to much suffering in the winter rains, which had now ommenced, at the same time that they were in want of all the common cessaries of life. Those who had taken a water conveyance at the Nez ercé fort continued to arrive safely, with no other accident than has been ready mentioned. The party which had passed over the Cascade mounins were reported to have lost a number of their animals; and those who ad driven their stock down the Columbia had brought them safely in, and and for them a ready and very profitable market, and were already proosing to return to the States in the spring for another supply.

In the space of two days our preparations had been completed, and we ere ready to set out on our return. It would have been very gratifying have gone down to the Pacific, and, solely in the interest and in the love geography, to have seen the ocean on the western as well as on the castisties of the continent, so as to give a satisfactory completeness to the egraphical picture which had been formed in our minds; but the rainy ason had now regularly set in, and the air was filled with fogs and rain, which left no beauty in any scenery, and obstructed observations. The

object of my instructions had been entirely fulfilled in having connected our reconnoissance with the surveys of Captain Wilkes; and although it would have been agreeable and satisfactory to terminate here also our ruder astronomical observations, I was not, for such a reason, justified to

make a delay in waiting for favorable weather.

Near sunset of the 10th, the boats left the fort, and encamped after making only a few miles. Our flotilla consisted of a Mackinaw barge and three canoes—one of them that in which we had descended the river; and a party in all of 20 men. One of the emigrants, Mr. Burnet, of Missouri, who had left his family and property at the Dalles, availed himself of the opportunity afforded by the return of our boats to bring them down to Vancouver. This gentleman, as well as the Messrs. Applegate, and others of the emigrants whom I saw, possessed intelligence and character, with the moral and intellectual stamina, as well as the enterprise, which give solidity and respectability to the foundation of colonies.

November 11.—The morning was rainy and misty. We did not move with the practised celerity of my own camp; and it was near 9 o'clock when our motley crew had finished their breakfast and were ready to start. Once affoat, however, they worked steadily and well, and we advanced at a good rate up the river; and in the afternoon a breeze sprung up, which enabled us to add a sail to the oars. At evening we encamped on a warmlooking beach, on the right bank, at the foot of the high river hill, immediately at the lower end of Cape Horn. On the opposite shore is said to be a singular hole in the mountain, from which the Indians believe comes the wind producing these gales. It is called the Devil's hole; and the Indians, I was told, have been resolving to send down one of their slaves to explore the region below. At dark, the wind shifted into its stormy quarter, gradually increasing to a gale from the southwest; and the sky becoming clear, I obtained a good observation of an emersion of the first satellite; the result of which, being an absolute observation, I have adopted for the longitude of the place.

November 12.—The wind during the night had increased to so much violence, that the broad river this morning was angry and white; the waves breaking with considerable force against this rocky wall of the cape. Our old Iroquois pilot was unwilling to risk the boats around the point, and I was not disposed to hazard the stores of our voyage for the delay of a day. Further observations were obtained during the day, giving for the latitude of the place 45° 33′ 09″; and the longitude, obtained from the

satellite, is 122° 6' 15".

November 13.—We had a day of disagreeable and cold rain; and, late in the afternoon, began to approach the rapids of the cascades. There is here a high timbered island on the left shore, below which, in descending, I had remarked in a bluff on the river the extremities of trunks of trees appearing to be imbedded in the rock. Landing here this afternoon, I found in the lower part of the escarpment a stratum of coal and forest trees, imbedded between strata of altered clay containing the remains of vegetables, the leaves of which indicate that the plants were dicotyledonous. Among these, the stems of some of the ferns are not mineralized, but merely charred, retaining still their vegetable structure and substance; and in this condition a portion also of the trees remain. The indurated appearance and compactness of the strata, as well, perhaps, as the mineralized condition of the coal, are probably due to igneous action. Some portions of the

coal precisely accompanying

These strata a few feet about of perhaps eight The wet and of making any ot

The current boat along the rocks. Night below the lighter can were out of sig we had, with r guns; but all the roar of the pouring down much, but cove the sand beach us spent a rath sant rain exting appeared, and

Crossing to the being no longer upper rapids. sitting around salmon, bread, the edge of the consisting of a bones of many ornamented wifrom their appearance.

The masses neighborhood cove, which I cabove, on the rocky masses a rapids is lined valavas, in incline

The masses trap, or basaltto agglomerate and have been glomerate rock are scattered a the character of feature of the

Wherever w found them vol at this time, tw were in action.

13

aving connected and although it to here also our ason, justified to

encamped after inaw barge and d the river; and net, of Missouri, I himself of the them down to gate, and others character, with rise, which give

Ve did not move as near 9 o'clock re ready to stan, we advanced at brung up, which aped on a warmver hill, immediate is said to be elieve comes the and the Indians, slaves to explore y quarter, gradubecoming clear, ellite; the result for the longitude

ased to so much and white; the wall of the cape, round the point, for the delay of y, giving for the ained from the

l rain; and, late cades. There is i, in descending, trunks of tres his afternoon, I coal and forest the remains of dicotyledonous. ized, but merely nce; and in this ted appearance neralized conditions of the

coal precisely resemble in aspect the cannel coal of England, and, with the accompanying fossils, have been referred to the tertiary formation.

These strata appear to rest upon a mass of agglomerated rock, being but a few feet above the water of the river; and over them is the escarpment of perhaps eighty feet, rising gradually in the rear towards the mountains. The wet and cold evening, and near approach of night, prevented me from

making any other than a very slightexamination.

The current was now very swift, and we were obliged to cordelle the boat along the left shore, where the bank was covered with large masses of rocks. Night overtook us at the upper end of the island, a short distance below the cascades, and we halted on the open point. In the mean time, the lighter canoes, paddled altogether by Indians, had passed ahead, and were out of sight. With them was the lodge, which was the only shelter we had, with most of the bedding and provisions. We shouted, and fired guns; but all to no purpose, as it was impossible for them to hear above the roar of the river; and we remained all night without shelter, the rain pouring down all the time. The old voyageurs did not appear to mind it much, but covered themselves up as well as they could, and lay down on the sand beach, where they remained quiet until morning. The rest of us spent a rather miserable night; and, to add to our discomfort, the incessant rain extinguished our fires; and we were glad when at last daylight appeared, and we again embarked.

Crossing to the right bank, we cordelled the boat along the shore, there being no longer any use for the paddles, and put into a little bay below the upper rapids. Here we found the lodge pitched, and about twenty Indians siting around a blazing fire within, making a luxurious breakfast with salmon, bread, butter, sugar, coffee, and other provisions. In the forest, on the edge of the high bluff overlooking the river, is an Indian grave yard, consisting of a collection of tombs, in each of which were the scattered bones of many skeletons. The tombs were made of boards, which were ornamented with many figures of men and animals of the natural size—from their appearance, constituting the armorial device by which, among

Indians, the chiefs are usually known.

The masses of rock displayed along the shores of the ravine in the neighborhood of the cascades are clearly volcanic products. Between this cove, which I called Grave-yard bay, and another spot of smooth water above, on the right, called Lüders bay, sheltered by a jutting point of huge rocky masses at the foot of the cascades, the shore along the intervening rapids is lined with precipices of distinct strata of red and variously colored

lavas, in inclined positions.

The masses of rock forming the point at Lüders bay consist of a porous trap, or basalt—a volcanic product of a modern period. The rocks belong to agglomerated masses, which form the immediate ground of the cascades, and have been already mentioned as constituting a bed of cemented conglomerate rocks appearing at various places along the river. Here they are scattered along the shores, and through the bed of the river, wearing the character of convulsion, which forms the impressive and prominent feature of the river at this place.

Wherever we came in contact with the rocks of these mountains, we found them volcanic, which is probably the character of the range; and at this time, two of the great snowy cones, Mount Regnier and St. Helens, were in action. On the 23d of the preceding November, St. Helens had

scattered its ashes, like a light fall of snow, over the Dalles of the Columbia, 50 miles distant. A specimen of these ashes was given to me by Mr.

Brewer, one of the clergymen at the Dalles.

The lofty range of the Cascade mountains forms a distinct boundary between the opposite climates of the regions along its western and eastern bases. On the west, they present a barrier to the clouds of fog and rain which roll up from the Pacific ocean and beat against their rugged sides, forming the rainy season of the winter in the country along the coast. Into the brighter skies of the region along their eastern base, this rainy winter never penetrates; and at the Dalles of the Columbia the rainy season is unknown, the brief winter being limited to a period of about two months, during which the earth is covered with the slight snows of a climate remarkably mild for so high a latitude. The Cascade range has an average distance of about 130 miles from the sea coast. It extends far both north and south of the Columbia, and is indicated to the distant observer, both in course and position, by the lofty volcanic peaks which rise out of it, and which are visible to an immense distance.

During several days of constant rain, it kept our whole force laboriously employed in getting our barge and canoes to the upper end of the cascades. The portage ground was occupied by emigrant families; their thin and insufficient clothing, bare-headed and bare-footed children, attesting the length of their journey, and showing that they had, in many instances, set

out without a due preparation of what was indispensable.

A gentleman named Lüders, a botanist from the city of Hamburg, arrived at the bay I have called by his name while we were occupied in bringing up the boats. I was delighted to meet at such a place a man of kindred pursuits; but we had only the pleasure of a brief conversation, as his cance, under the guidance of two Indians, was about to run the rapids; and I could not enjoy the satisfaction of regaling him with a breakfast, which, after his recent journey, would have been an extraordinary luxury. All of his few instruments and baggage were in the cance, and he huried around by land to meet it at the Grave-yard bay; but he was scarcely out of sight, when, by the carelessness of the Indians, the boat was drawning the midst of the rapids, and glanced down the river, bottom up, with the loss of every thing it contained. In the natural concern I felt for his misfortune, I gave to the little cove the name of Lüders bay.

November 15.—We continued to-day our work at the portage.

About noon, the two barges of the express from Montreal arrived at the upper portage landing, which, for large boats, is on the right bank of the river. They were a fine-looking crew, and among them I remarked a freshlooking woman and her daughter, emigrants from Canada. It was satisfactory to see the order and speed with which these experienced watermen effected the portage, and passed their boats over the cascades. They had arrived at noon, and in the evening they expected to reach Vancouver. These batteaus carry the express of the Hudson Bay Company to the highest navigable point of the north fork of the Columbia, whence it is carried by an overland party to lake Winipec, where it is divided—part going to Montreal, and part to Hudson bay. Thus a regular communication is kept up between three very remote points.

The Canadian emigrant was much chagrined at the change of climate, and informed me that, only a few miles above, they had left a country of bright blue sky and a shining sun. The next morning the upper parts of

the mountains freshly fallen s

Late in the moved a little ds of the cas Though we mand though the before us was mountain boun

November 17 of that portion I will not give would not illust or rather portio and in the water the surface, in t are called on the been created by and which, by destroyed them. than the trees; as the river, I had by immense lan river, and which mountain. At portion of one o evergreen folia, amidst the falling

Following the the mountain, I erect position; b and thrown into

that this would.

About 4 o'clo whence we had south by compas

During the day ful camping group November 18.-

we passed a rock use as a burial g wards, at the vill rived again at th

Carson had rei where the anima and arrived just My friend Mr. G visiting this coun mette settlements pleased with the ed health. On thing boats, to Van f the Colum. to me by Mr.

boundary ben and eastern
fog and rain
rugged sides,
ang the coast,
ase, this rainy
bia the rainy
t of about two
ht snows of a
ade range has
It extends far
the distant ob-

of the cascades, of the cascades, oir thin and in-, attesting the y instances, set

aks which rise

Hamburg, arupied in bringman of kindred
n, as his cance,
rapids; and I
eakfast, which,
y luxury. All
nd he hurried
as scercely out
was drawn into
m up, with the
felt for his mis-

rtage.
I arrived at the thank of the narked a fresh-

It was satisnced watermen
es. They had
ch Vancouver.
ny to the highnce it is carried
—part going to
nmunication is

nge of climate, at a country of upper parts of

the mountains which directly overlook the cascades were white with the freshly fallen snow, while it continued to rain steadily below.

Late in the afternoon we finished the portage, and, embarking again, moved a little distance up the right bank, in order to clear the smaller rapids of the cascades, and have a smooth river for the next morning. Though we made but a few miles, the weather improved immediately; and though the rainy country and the cloudy mountains were close behind, before us was the bright sky; so distinctly is climate here marked by a

mountain boundary.

November 17.—We had to day an opportunity to complete the sketch of that portion of the river down which we had come by night, and of which I will not give a particular description, which the small scale of our map would not illustrate. Many places occur along the river, where the stumps. or rather portions of the trunks of pine trees, are standing along the shore. and in the water, where they may be seen at a considerable depth below the surface, in the beautifully clear water. These collections of dead trees are called on the Columbia the submerged forest, and are supposed to have been created by the effects of some convulsion which formed the cascades. and which, by damming up the river, placed these trees under water and destroyed them. But I venture to presume that the cascades are older than the trees; and as these submerged forests occur at five or six places along the river, I had an opportunity to satisfy myself that they have been formed by immense land slides from the mountains, which here closely shut in the river, and which brought down with them into the river the pines of the mountain. At one place, on the right bank, I remarked a place where a portion of one of these slides seemed to have planted itself, with all the evergreen foliage, and the vegetation of the neighboring hill, directly amidst the falling and yellow leaves of the river trees. It occurred to me that this would have been a beautiful illustration to the eye of a botanist.

Following the course of a slide, which was very plainly marked along the mountain, I found that in the interior parts the trees were in their usual erect position; but at the extremity of the slide they were rocked about,

and thrown into a confusion of inclinations.

About 4 o'clock in the afternoon we passed a sandy bar in the river, whence we had an unexpected view of Mount Hood, bearing directly south by compass.

During the day we used our and sail, and at night had again a delight-

ful camping ground, and a dry place to sleep upon.

November 18.—The day again was pleasant and bright. At 10 o'clock we passed a rock island, on the right shore of the river, which the Indians use as a burial ground; and, halting for a short time, about an hour afterwards, at the village of our Indian friends, early in the afternoon we ar-

rived again at the Dalles.

Carson had removed the camp up the river a little nearer to the hills, where the animals had better grass. We found every thing in good order, and arrived just in time to partake of an excellent roast of California beef. My friend Mr. Gilpin had arrived in advance of the party. His object in visiting this country had been to obtain correct information of the Walahmette settlements; and he had reached this point in his journey, highly pleased with the country over which he had travelled, and with invigorated health. On the following day he continued his journey, in our returning boats, to Vancouver.

The camp was now occupied in making the necessary preparations for our homeward journey, which, though homeward, contemplated a new route, and a great circuit to the south and southeast, and the exploration of the Great Basin between the Rocky mountains and the Sierra Nevada. Three principal objects were indicated, by report or by maps, as being on this route; the character or existence of which I wished to ascertain, and which I assumed as landmarks, or leading points, on the projected line of The first of these points was the Tlamath lake, on the table land between the head of Fall river, which comes to the Columbia, and the Sacramento, which goes to the bay of San Francisco; and from which lake a river of the same name makes its way westwardly direct to the This lake and river are often called Klamet, but I have chosen to write its name according to the Indian pronunciation. The position of this lake, on the line of inland communication between Oregon and Cali. fornia; its proximity to the demarcation boundary of latitude 42°; its im. puted double character of lake, or meadow, according to the season of the year; and the hostile and warlike character attributed to the Indians about it—all made it a desirable object to visit and examine. lake our course was intended to be about southeast, to a reported lake called Mary's, at some days' journey in the Great Basin; and thence, still on southeast, to the reputed Buenaventura river, which has had a place in so many maps, and countenanced the belief of the existence of a great river flowing from the Rocky mountains to the bay of San Francisco. From the Buenaventura the next point was intended to be in that section of the Rocky mountains which includes the heads of Arkansas river, and of the opposite waters of the Californian gulf; and thence down the Arkansas to Bent's fort, and home. This was our projected line of returna great part of it absolutely new to geographical, botanical, and geological science—and the subject of reports in relation to lakes, rivers, deserts, and savages hardly above the condition of mere wild animals, which inflamed desire to know what this terra incognita really contained. It was a serious enterprise, at the commencement of winter, to undertake the traverse of such a region, and with a party consisting only of twenty-five persons, and they of many nations-American, French, German, Canadian, Indian, and colored -and most of them young, several being under twenty-one years of age. All knew that a strange country was to be explored, and dangers and hardships to be encountered; but no one blenched at the prospect. On the contrary, courage and confidence animated the whole party. Cheerfulness, readiness, subordination, prompt obedience, characterized all; nor did any extremity of peril and privation, to which we were afterwards exposed, ever belie, or derogate from, the fine spirit of this brave and generous commencement. The course of the narrative will show at what point, and for what reasons, we were prevented from the complete execution of this plan, after having made considerable progress upon it, and how we were forced by desert plains and mountain ranges, and deep snows, far to the south and near to the Pacific ocean, and along the western base of the Sierra Nevada; where, indeed, a new and ample field of exploration opened itself before us. For the present, we must follow the narrative, which will first lead us south along the valley of Fall river, and the eastern base of the Cascade range, to the Tlamath lake, from which, or its margin, three rivers go in three directions—one west, to the ocean; another north, to the Columbia; the third south, to California.

For the supprovisions for peas, and talled had purchas driven on the cured from the our reliance wood, which

Mr. Fitzpa ed on the 21s preparation. lake two Indi several woun hood; and the obtain horses, the neighbork appointing a

We made

Perkins walk distant, on the sive view may Cascade range ure, and we o nier, St. Hele of the mission In order to de the angular di ferent fixed po

The Indians ceeded in obtatively much he than we had so of the Indians the horses we and of thin, ir sold to us. Tremark, are v

November 2 request of Mr tremely desire our institution the understandived for some of the English

November : wards home. mometer at da

Our prepare our journey. I judged it ne mission. In a by any accide For the support of the party, I had provided at Vancouver a supply of provisions for not less than three months, consisting principally of flour, peas, and tallow—the latter being used in cooking; and, in addition to this, I had purchased at the mission some California cattle, which were to be driven on the hoof. We had 104 mules and horses—part of the latter procured from the Indians about the mission; and for the sustenance of which, our reliance was upon the grass which we should find the soft porous wood, which was to be its substitute when there was none.

Mr. Fignatrick, with Mr. Talbot and the remainder of our party agriculture.

Mr. Fitzpatrick, with Mr. Talbot and the remainder of our party, arrived on the 21st; and the camp was now closely engaged in the labor of preparation. Mr. Perkins succeeded in obtaining as a guide to the Tlamath lake two Indians—one of whom had been there, and bore the marks of several wounds he had received from some of the Indians in the neighborhood; and the other went along for company. In order to enable us to obtain horses, he despatched messengers to the various Indian villages in the neighborhood, informing them that we were desirous to purchase, and

appointing a day for them to bring them in.

eparations for

plated a new

e exploration

ierra Nevada.

s, as being on

ascertain, and

jected line of

on the table

Columbia, and

nd from which

direct to the

nave chosen to

e position of

gon and Cali-

e 42°; its im-

the season of

o the Indians

reported lake

nd thence, still

s had a place

ice of a great

an Francisco.

n that section

isas river, and

down the Ar-

ne of return-

and geological

rs, deserts, and

rhich instamed

It was a se-

ke the traverse

y-five persons,

nadian, Indian,

ler twenty-one

explored, and

ned at the pros-

ie whole party.

aracterized all;

rere afterwards

brave and gen-

show at what

omplete execu-

pon it, and how

leep snows, far

estern base of

of exploration

the narrative,

, and the east-

which, or its

cean; another

From this

We made in the mean time, several excursions in the vicinity. Mr. Perkins warked with Mr. Preuss and myself to the heights, about nine miles distant, on the opposite side of the river, whence, in fine weather, an extensive view may be had over the mountains, including seven great peaks of the Cascade range; but clouds, on this occasion, destroyed the anticipated pleasure, and we obtained bearings only to three that were visible: Mount Regnier, St. Helens, and Mount Hood. On the heights, about one mile south of the mission, a very fine view may be had of Mount Hood and St. Helens. In order to determine their positions with as much accuracy as possible, the angular distances of the peaks were measured with the sextant, at different fixed points from which they could be seen.

The Indians brought in their horses at the appointed time, and we succeeded in obtaining a number in exchange for goods; but they were relatively much higher here, where goods are plenty and at moderate prices, than we had found them in the more eastern part of our voyage. Several of the Indians inquired very anxiously to know if we had any dollars; and the horses we procured were much fewer in number than I had desired, and of thin, inferior quality; the oldest and poorest being those that were sold to us. These horses, as ever in our journey you will have occasion to

remark, are valuable for hardihood and great endurance.

November 24.—At this place one of the men was discharged; and at the request of Mr. Perkins, a Chinook Indian, a lad of nineteen, who was extremely desirous to "see the whites," and make some acquaintance with our institutions, was received into the party, under my special charge, with the understanding that I would again return him to his friends. He had lived for some time in the household of Mr. Perkins, and spoke a few words of the English language.

November 25.—We were all up early, in the excitement of turning towards home. The stars were brilliant, and the morning cold—the ther-

mometer at daylight 26°.

Our preparations had been finally completed, and to-day we commenced our journey. The little wagon which had hitherto carried the instruments I judged it necessary to abandon; and it was accordingly presented to the mission. In all our long travelling, it had never been overturned or injured by any accident of the road; and the only things broken were the glass

174] 198

lamps, and one of the front panels, which had been kicked out by an un. ruly Indian horse. The howitzer was the only wheeled carriage now remaining. We started about noon, when the weather had become disagreeably cold, with flurries of snow. Our friend Mr. Perkins, whose kindkess had been active and efficient during our stay, accompanied us sev. eral miles on our road; when he bade us farewell, and consigned us to the care of our guides. Ascending to the uplands beyond the southern fork of the Tinanens creek, we found the snow lying on the ground in frequent patches, although the pasture appeared good, and the new short grass was fresh and green. We travelled over high, hilly land, and encamped on a little branch of Tinanens creek, where there were good grass and timber. The southern bank was covered with snow, which was scattered over the bottom; and the little creek, its borders lined with ice, had a chilly and wintry look. A number of Indians had accompanied us so far on our road, and remained with us during the night. Two bad-looking fellows. who were detected in stealing, were tied and laid before the fire, and guard mounted over them during the night. The night was cold, and partially clear.

November 26.—The morning was cloudy and misty, and but a few stars visible. During the night water froze in the tents, and at sunrise the ther. mometer was at 20°. Left camp at 10 o'clock, the road leading along tributaries of the Tinanens, and being, so far, very good. We turned to the right at the fork of the trail, ascending by a steep ascent along a spur to the dividing grounds between this stream and the waters of Fall river. The creeks we had passed were timbered principally with oak and other decidnous trees. Snow lies every where here on the ground, and we had a slight fall during the morning; but towards noon the gray sky yielded to a bright sun. This morning we had a grand view of St. Helens and Regnier: the latter appeared of a conical form, and very lofty, leading the eye far up into the sky. The line of the timbered country is very distinctly marked here, the bare hills making with it a remarkable contrast. The summit of the ridge commanded a fine view of the Taih prairie, and the stream running through it, which is a tributary to the Fall river, the chasm of which is visible to the right. A steep descent of a mountain hill brought us down into the valley, and we encamped on the stream after dark, guided by the light of fires, which some naked Indians belonging to a village on the opposite side were kindling for us on the bank. This is a large branch of the Fall river. There was a broad band of thick ice some fifteen feet wide on either bank, and the river current is swift and bold. The night was cold and clear, and we made our astronomical observation this evening with the thermometer at 20°.

In anticipation of coming hardship, and to spare our horses, there was much walking done to-day; and Mr. Fitzpatrick and myself made the day's journey on foot. Somewhere near the mouth of this stream are the falls from which the river takes its name.

November 27.—A fine view of Mount Hood this morning; a rose-colored mass of snow, bearing S. 85° W. by compass. The sky is clear, and the air cold; the thermometer 2°.5 below zero; the trees and bushes glittering white, and the rapid stream filled with floating ice.

Stiletsi and the White Crane, two Indian chiefs who had accompanied us thus far, took their leave, and we resumed our journey at 10 c'clock. We ascended by a steep hill from the river bottom, which is sandy, to a

volcanic plain up by gullies the hills. Th scattered pine than the route had always th isolated snow grand beacons Hood was alr the prairie, w dian superstiti have never ye the sky, they appear almos attractions for the prairie, to pass into the rocky hill into campment. to cut through troublesome t

The evenin mersion of th the first; the latitude, by of mometer duri

November :

We travers about noon consionally displated of elk were very plain, partially the Cascade in

At evening after a day's canic product and reddish-c

November considerable row valley. hot springs, formed into cothe outer air There were awhich the tearound the spreddish color

We crosse an elevated p Mount Jeffer and succeeding out by an un. rriage now red become dis-Perkins, whose panied us sev. igned us to the outhern fork of nd in frequent short grass was ncamped on a ass and timber ttered over the ad a chilly and s so far on our oking fellows. are, and guard l, and partially

but a few stars unrise the thering along tributurned to the ig a spur to the all river. The and other deand we had a ky yielded to a elens and Regleading the eye very distinctly contrast. The rairie, and the river, the chasm ain hill brought ter dark, guided o a village on a large branch me fisteen feet ld. The night ation this even-

rses, there was made the day's m are the falls

; a rose-colored clear, and the ushes glittering

d accompanied at 10 c'clock. is sandy, to a volcanic plain, around which lofty hills sweep in a regular form. It is cut up by gullies of basaltic rock, escarpments of which appear every where in the hills. This plain is called the Taih prairie, and is sprinkled with some scattered pines. The country is now far more interesting to a traveller than the route along the Snake and Columbia rivers. To our right we had always the mountains, from the midst of whose dark pine forests the isolated snowy peaks were looking out like giants. They served us for grand beacons to show the rate at which we advanced in our journey. Mount Hood was already becoming an old acquaintance, and, when we ascended the prairie, we obtained a bearing to Mount Jefferson, S. 23° W. The Indian superstition has peopled these lofty peaks with evil spirits, and they have never yet known the tread of a human foot. Sternly drawn against the sky, they look so high and steep, so snowy and rocky, that it would appear almost impossible to climb them; but still a trial would have its attractions for the adventurous traveller. A small trail takes off through the prairie, towards a low point in the range, and perhaps there is here a pass into the Walahmette valley. Crossing the plain, we descended by a rocky hill into the bed of a tributary of Fall river, and made an early encampment. The water was in holes, and frozen over, and we were obliged to cut through the ice for the animals to drink. An ox, which was rather troublesome to drive, was killed here for food.

The evening was fine, the sky being very clear, and I obtained an immersion of the third satellite, with a good observation of an emersion of the first; the latter of which gives for the longitude, 121° 02' 43"; the latitude, by observation, being 45° 06' 45". The night was cold—the thermometer during the observations standing at 9°.

November 28.—The sky was clear in the morning, but suddenly clouded over, and at sunrise began to snow, with the thermometer at 18°.

We traversed a broken high country, partly timbered with pine, and about noon crossed a mountainous ridge, in which, from the rock occasionally displayed, the formation consists of compact lava. Frequent tracks of elk were visible in the snow. On our right, in the afternoon, a high plain, partially covered with pine, extended about ten miles, to the foot of the Cascade mountains.

At evening we encamped in a basin narrowly surrounded by rocky hills, after a day's journey of 21 miles. The surrounding rocks are either volcanic products, or highly altered by volcanic action, consisting of quartz and reddish-colored siliceous masses.

November 29.—We emerged from the basin, by a narrow pass, upon a considerable branch of Fall river, running to the eastward through a narrow valley. The trail, descending this stream, brought us to a locality of hot springs, which were on either bank. Those on the left, which were formed into deep handsome basins, would have been delightful baths, if the outer air had not been so keen, the thermometer in these being at 89°. There were others, on the opposite side, at the foot of an escarpment, in which the temperature of the water was 134°. These waters deposited around the spring a brecciated mass of quartz and feldspar, much of it of a reddish color.

We crossed the stream here, and ascended again to a high plain, from an elevated point of which we obtained a view of six of the great peaks—Mount Jefferson, followed to the southward by two others of the same class; and succeeding, at a still greater distance to the southward, were three other

F 174 7 200

lower peaks, clustering together in a branch ridge. These, like the great peaks, were snowy masses, secondary only to them; and, from the best examination our time permitted, we are inclined to believe that the range to which they belong is a branch from the great chain which here bears to the westward. The trail during the remainder of the day followed near to the large stream on the left, which was continuously walled in between high rocky banks. We halted for the night on a little by-stream.

November 30.—Our journey to-day was short. Passing over a high plain, on which were scattered cedars, with frequent beds of volcanic rock in fragments interspersed among the grassy grounds, we arrived suddenly on the verge of the steep and rocky descent to the valley of the stream we had been following, and which here ran directly across our path, emerging from the mountains on the right. You will remark that the country is abundantly watered with large streams, which pour down from the neigh-

boring range.

These streams are characterized by the narrow and chasm-like valleys in which they ruu, generally sunk a thousand feet below the plain. At the verge of this plain, they frequently commence in vertical precipices of basaltic rock, and which leave only casual places at which they can be entered by horses. The road across the country, which would otherwise be very good, is rendered impracticable for wagons by these streams. There is another trail among the mountains, usually followed in the summer, which the snows now compelled us to avoid; and I have reason to believe that this, passing nearer the heads of these streams, would afford a much better road.

At such places, the gun carriage was unlimbered, and separately descended by hand. Continuing a few miles up the left bank of the river, we encamped early in an open bottom among the pines, a short distance belows lodge of Indians. Here, along the river the bluffs present escarpments seven or eight hundred feet in height, containing strata of a very fine porcelain clay, overlaid, at the height of about five hundred feet, by a massive stratum of compact basalt one hundred feet in thickness, which again is succeeded above by other strata of volcanic rocks. The clay strata are variously colored, some of them very nearly as white as chalk, and very fine grained. Specimens brought from these have been subjected to microscopical examination by Professor Bailey, of West Point, and are considered by him to constitute one of the most remarkable deposites of fluviatile infusoria on record. While they abound in genera and species which are common in fresh water, but which rarely thrive where the water is even brackish, not one decidedly marine form is to be found among them; and their freshwater origin is therefore beyond a doubt. It is equally certain that they lived and died at the situation where they were found, as they could scarcely have been transported by running waters without an admixture of sandy particles; from which, however, they are remarkably free. Fossil infusoria of a fresh-water origin had been previously detected by Mr. Bailey in specimens brought by Mr. James D. Dana from the tertiary formation of Oregon. Most of the species in those specimens differed so much from those now living and known, that he was led to infer that they might belong to extinct species, and considered them also as affording proof of an alternation, in the formation from which they were obtained, of fresh and sait water deposites, which, common enough in Europe, had not hitherto been noticed in the United States. Coming evidently from a locality entirely

different, our stronght by Miting the north cent deposite; mon to the two difference in the

I obtained h but clouds, wh of observation good; and giv tude from the

December 1. river, which w all these moun It was not eve at our crossin case at such pl thoroughly we me that this w contrived place immense one, posite bank de grass would so in a marshy pl grass. We for some horse in a good cow; b wife had anoth part with it. T endeavoring to

December 2.
ing presented a
a hue of rosy;
about which w
branch of Fall
region, which
ties of snaw a
was packed w
ceived, and se

December 3 with the howi with the gun v very stony, wi camped on a water, as we

December 4
number were
Shortly after v

^{*} The specimens 56, 57, 58, 59, 60 the infusorial strats bodied in the appear

, like the great om the best exat the range to h here bears to followed near lled in between ream.

ig over a high of volcanic rock rived suddenly the stream we path, emerging the country is from the neigh

sm-like valleys the plain. At eal precipices of h they can be ld otherwise be creams. There n the summer, eason to believe afford a much

rately descend. e river, we enistance below a nt escarpments very fine porce-, by a massive ch again is sucta are variously ry fine grained. scopical examired by him to le infusoria on re common in n brackish, not nd their freshrtain that they y could scarce. xture of sandy Fossil infusoria Bailey in specination of Oreich from those night belong to f of an alternafresh and salt t hitherto been

cality entirely

different, our specimens* show very few species in common with those brought by Mr. Dana, but bear a much closer resemblance to those inhabiting the northeastern States. It is possible that they are from a more recent deposite; but the presence of a few remarkable forms which are common to the two localities renders it more probable that there is no great difference in their age.

I obtained here a good observation of an emersion of the second satellite; but clouds, which rapidly overspread the sky, prevented the usual number of observations. Those which we succeeded in obtaining are, however, good; and give for the latitude of the place 44° 35′ 23″, and for the longi-

tude from the satellite 121° 10' 25".

December 1.—A short distance above our encampment, we crossed this river, which was thickly lined along its banks with ice. In common with all these mountain streams, the water was very clear, and the current swift. It was not every where fordable, and the water was three or four feet deep at our crossing, and perhaps a hundred feet wide. As was frequently the case at such places, one of the mules got his pack, consisting of sugar, thoroughly wet, and turned into molasses. One of the guides informed me that this was a "salmon water," and pointed out several ingeniously contrived places to catch the fish; among the pines in the bottom I saw an immense one, about twelve feet in diameter. A steep ascent from the opposite bank delayed us again; and as, by the information of our guides, grass would soon become very scarce, we encamped on the height of land, in a marshy place among the pines, where there was an abundance of grass. We found here a single Nez Percé family, who had a very handsome horse in their drove, which we endeavored to obtain in exchange for a good cow; but the man "had two hearts," or, rather, he had one and his wife had another: she wanted the cow, but he loved the horse too much to part with it. These people attach great value to cattle, with which they are endeavoring to supply themselves.

December 2.—In the first rays of the sun, the mountain peaks this morning presented a beautiful appearance, the snow being entirely covered with a hue of rosy gold. We travelled to-day over a very stony, elevated plain, about which were scattered cedar and pine, and encamped on another large branch of Fall river. We were gradually ascending to a more elevated region, which would have been indicated by the rapidly increasing quantities of snow and ice, had we not known it by other means. A mule which was packed with our cooking utensils wandered off among the pines unper-

ceived, and several men were sent back to search for it.

December 3.—Leaving Mr. Fitzpatrick with the party, I went ahead with the howitzer and a few men, in order to gain time, as our progress with the gun was necessarily slower. The country continued the same—very stony, with cedar and pine; and we rode on until dark, when we encamped on a hill side covered with snow, which we used to-night for water, as we were unable to reach any stream.

December 4.—Our animals had taken the back track, although a great number were hobbled; and we were consequently delayed until noon. Shortly after we had left this encampment, the mountain trail from the

^{*}The specimens obtained at this locality are designated in the appendix by the Nos. 53, 54, 55, 56, 57, 58, 59, 60. The results obtained by Mr. Bailey in his examination of specimens from the infusorial strata, with a plate exhibiting some of the most interesting forms, will be found imbodied in the appendix.

Γ 174] 20

Dalles joined that on which we were travelling. After passing for several miles over an artemisia plain, the trail entered a beautiful pine forest, through which we travelled for several hours; and about 4 o'clock descended into the valley of another large branch, on the bottom of which were spaces of open pines, with occasional meadows of good grass, in one of which we encamped. The stream is very swift and deep, and about 40 feet wide, and nearly half frozen over. Among the timber here, are larches 140 feet high, and over 3 feet in diameter. We had to-night the rare sight

of a lunar rainbow.

December 5.—To-day the country was all pine forest, and beautiful weather made our journey delightful. It was too warm at noon for winter clothes; and the snow, which lay every where in patches through the forest, was melting rapidly. After a few hours' ride, we came upon a fine stream in the midst of the forest, which proved to be the principal branch of Fall river. It was occasionally 200 feet wide—sometimes narrowed to 50 feet; the waters very clear, and frequently deep. We ascended ong the river, which sometimes presented sheets of foaming cascades; its banks occasionally blackened with masses of scoriated rock, and found a good encampment on the verge of an open bottom, which had been an old camping ground of the Cayuse Indians. A great number of deer horns were lying about, indicating game in the neighborhood. The timi was uniformly large; some of the pines measuring 22 feet in circumfere...ce at the ground, and 12 to 13 feet at six feet above.

In all our journeying, we had never travelled through a country where the rivers were so abounding in falls, and the name of this stream is singularly characteristic. At every place where we come in the neighborhood of the river, is heard the roaring of falls. The rock along the banks of the stream, and the ledge over which it falls, is a scoriated basalt, with a bright metallic fracture. The stream goes over in one clear pitch, succeeded by a foaming cataract of several hundred yards. In the little bottom above the falls, a small stream discharges into an entonnoir, and disappears be iw.

We had made an early encampment, and in the course of the evening Mr. Fitzpatrick joined us here with the lost mule. Our lodge poles were nearly worn out, and we found here a handsome set, naning against one of the trees, very white, and cleanly scraped. Had the owners been here, we would have purchased them; but as they were not, we merely left theold

ones in their place, with a small quantity of tobacco.

December 6.—The morning was frosty and clear. We continued up the stream on undulating forest ground, over which there was scattered much fallen timber. We met here a village of Ncz Percé Indians, who appeared to be coming down from the mountains, and had with them fine bands of horses. With them were a few Enake Indians of the root-digging species. From the forest we emerged into an open valley ten or twelve miles wide, through which the stream was flowing tranquilly, upward of two hundred feet broad, with occasional islands, and bordered with fine broad bottoms. Crossing the river, which here issues from a great mountain ridge on the right, we continued up the southern and smaller branch, over a level country, consisting of fine meadow land, alternating with pine forests, and encamped on it early in the evening. A warm sunshine made the day pleasant.

December 7.—To-day we had good travelling ground; the trail leading sometimes over rather sandy soils in the pine forest, and sometimes over

meadow land a constantly sugg beautiful, as w wide. The ric make a picture the very small sentation of the

I observed to the bright limb been adopted for and our position markably well The latitude of occultation, 121

December 8.ing, like all the
mountains. Or
stantly through
greater part, o
magnificent pin
obliged to do w
markable for th
of which the In
usual size of th
and they pointe
are more rema
usually average
three inches lor

December 9. Crossing dividing towards the sour soil was very mear our encame produced no gr

December 10 reached a sprin dow, which ou a few miles fur surrounded by a picturesque a abundant and pine forests, so tutes a lake wa several snowy the Cascade rai lake, which aff rity of our hors character of co induced more t middle of the l the howitzer to charged; and ssing for several
iful pine forest,
about 4 o'clock
bottom of which
bod grass, in one
p, and about 40
here, are larches
ht the rare sight

t, and beautiful moon for winter rough the fores, on a fine stream I branch of Fall owed to 50 feet; long the river, its banks occaund a good enen an old campleer horns were time was uniumference at the

a country where stream is singular neighborhood the banks of the lt, with a bright h, succeeded by e bottom above sappears be live of the evening odge poles were ag against one of s been here, we erely left the old

e continued up
e was scattered
cé Indians, who
with them fine
the root-digging
ten or twelve
nilly, upward of
dered with fine
a great mounsmaller branch,
ating with pine
sunshine made

he trail leading sometimes over meadow land along the stream. The great beauty of the country in summer constantly suggested itself to our imaginations; and even now we found it beautiful, as we rode along these meadows, from half a mile to two miles wide. The rich soil and excellent water, surrounded by noble forests, make a picture that would delight the eye of a farmer; and I regret that the very small scale of the map would not allow us to give some representation of these features of the country.

I observed to-night an occultation of η Geminorum; which, although at the bright limb of the moon, appears to give a very good result, that has been adopted for the longitude. The occultation, observations of satellites, and our position deduced from daily surveys with the compass, agree remarkably well together, and mutually support and strengthen each other. The latitude of the camp is 43° 30′ 36″; and longitude, deduced from the

occultation, 121° 33' 50".

December 8.—To-day we crossed the last branch of the Fall river, issuing, like all the others we had crossed, in a southwesterly direction from the mountains. Our direction was a little east of south, the trail leading constantly through pine forests. The soil was generally bare, consisting, in greater part, of a yellowish white purice stone, producing varieties of magnificent pines, but not a blade of grass; and to-night our horses were obliged to do without food, and use snow for water. These pines are remarkable for the red color of the bolls; and among them occurs a species, of which the Indians had informed me when leaving the Dalles. The unusual size of the cone (16 or 18 inches long) had attracted their attention; and they pointed it out to me among the curiosities of the country. They are more remarkable for their large diameter than their height, which usually averages only about 120 feet. The leaflets are short—only two or three inches long, and five in a sheath; the bark of a red color.

December 9.—The trail leads always through splendid pine forests. Crossing dividing grounds by a very fine road, we descended very gently towards the south. The weather was pleasant, and we halted late. The soil was very much like that of yesterday; and on the surface of a hill, near our encampment, were displayed beds of pumice stone; but the soil

produced no grass, and again the animals fared badly.

December 10.—The country began to improve; and about 11 o'clock we reached a spring of cold water on the edge of a savannah, or grassy meadow, which our guides informed us was an arm of the Tlamath lake; and a few miles further we entered upon an extensive meadow, or lake of grass, surrounded by timbered mountains. This was the Tlamath lake. It was a picturesque and beautiful spot, and rendered more attractive to us by the abundant and excellent grass, which our animals, after travelling through pine forests, so much needed; but the broad sheet of water which constitutes a lake was not to be seen. Overlooking it, immediately west, were several snowy knobs, belonging to what we have considered a branch of the Cascade range. A low point covered with pines made out into the lake, which afforded us a good place for an encampment, and for the security of our horses, which were guarded in view on the open meadow. The character of courage and hostility attributed to the Indians of this quarter induced more than usual precaution; and, seeing smokes rising from the middle of the lake (or savannah) and along the opposite shores, I directed the howitzer to be fired. It was the first time our guides had seen it discharged; and the bursting of the shell at a distance, which was something

[174] 204

like the second fire of the gun, amazed and bewildered them with delight. It inspired them with triumphant feelings; but on the camps at a distance the effect was different, for the smokes in the lake and on the shores im.

mediately disappeared.

The point on which we were encamped forms, with the opposite eastern shore, a narrow neck, connecting the body of the lake with a deep cove or bay which receives the principal affluent stream, and over the greater part of which the water (or rather ice) was at this time dispersed in shallow pools. Among the grass, and scattered over the prairie lake, appeared to be similar marshes. It is simply a shallow basin, which, for a short period at the time of melting snows, is covered with water from the neighboring mountains; but this probably soon runs off, and leaves for the remainder of the year a green savannah, through the midst of which the river Tamath, which flows to the ocean, winds its way to the outlet on the south western side.

December 11.—No Indians made their appearance, and I determined to pay them a visit. Accordingly, the people were gathered together, and we rode out towards the village in the middle of the lake, which one of our guides had previously visited. In could not be directly approached, as a large part of the lake appeared a marsh; and there were sheets of ice among the grass, on which our horses could not keep their footing. We therefore followed the guide for a considerable distance along the forest; and then turned off towards the village, which we soon began to see was a few large huts, on the tops of which were collected the Indians. When we had arrived within half a mile of the village, two persons were seen advancing to meet us; and, to please the fancy of our guides, we ranged ourselves into a long line, riding abreast, while they galloped ahead to meet the strangers

We were surprised, on riding up, to find one of them a woman, having never before known a squaw to take any part in the business of war. They were the village chief and his wife, who, in excitement and alarmat the unusual event and appearance, had come out to meet their fate together. The chief was a very prepossessing Indian, with very handsome features, and a singularly soft and agreeable voice—so remarkable as to attract general statements.

eral notice.

The huts were grouped together on the bank of the river, which, from being spread out in a shallow marsh at the upper end of the lake, was collected here into a single stream. They were large round huts, perhaps 20 feet in diameter, with rounded tops, on which was the door by which they descended into the interior. Within, they were supported by posts and beams.

Almost like plants, these people seem to have adapted themselves to the soil, and to be growing on what the immediate locality afforded. Their only subsistence at this time appeared to be a small fish, great quantities of which, that had been smoked and dried, were suspended on strings about the lodge. Heaps of straw were lying around; and their residence in the midst of grass and rushes had taught them a peculiar skill in converting this material to useful purposes. Their shoes were made of straw or grass, which seemed well adapted for a snowy country; and the women wore on their head a closely woven basket, which made a very good cap. Among other things, were parti-colored mats about four feet square, which we purchased to lay on the snow under our blankets, and to use for table cloths.

Numbers of singular-looking dogs, resembling wolves, were sitting on

the tops of the h
its birthplace, w
dians is different
and otherwise t
made us compre
the southward a
tain information
tains on the wes
sage impractical
are passes which
forests. Unlike
their noses. W
two, accompanie

In order to re acquaintance wi day. By observed immeter of the It is a picturesq might become a snowy mountain heads of three r fornia, and near gress of the sett and settlement.

From Tlamat character of dis could obtain no country, instead journey across t were two point party. Formin water line from anxiety than to Buenaventura, our horses migl from the rigors who had condu I endeavored in the direction (ea alleged the war our course wou refusing to go v

December 12 Indians from the crous disposition of the Columbium indful of the country treachery and y

dians, in a few ably a lake, wh em with delight, aps at a distance in the shores im.

opposite eastem
h a deep cove or
the greater part
ersed in shallow
ke, appeared to
or ashort period
the neighboring
r the remainder
the river Tlalet on the south

I determined to together, and we which one of our pproached, as a sets of ice among. We therefore orest; and then was a few large when we had asseen advancing anged ourselves

woman, having ousiness of war. ent and alarmat eir fate together. Idsome features, is to attract gen-

ead to meet the

ver, which, from ne lake, was colhuts, perhaps 20 r by which they ed by posts and

nemselves to the afforded. Their eat quantities of on strings about residence in the all in converting f straw or grass, women wore on a cap. Among, which we purfor table cloths were sitting on

the tops of the huts; and of these we purchased a young one, which, after its birthplace, was named Tlamath. The language spoken by these Indians is different from that of the Shoshonee and Columbia river tribes; and otherwise than by signs they cannot understand each other. They made us comprehend that they were at war with the people who lived to the southward and to the eastward; but I could obtain from them no certain information. The river on which they live enters the Cascade mountains on the western side of the lake, and breaks through them by a passage impracticable for travellers; but over the mountains, to the northward, are passes which present no other obstacle than in the almost impenetrable forests. Unlike any Indians we had previously seen, these wore shells in their noses. We returned to our camp, after remaining here an hour or two, accompanied by a number of Indians.

In order to recruit a little the strength of our animals, and obtain some acquaintance with the locality, we remained here for the remainder of the day. By observation, the latitude of the camp was 42° 56′ 51″; and the diameter of the lake, or meadow, as has been intimated, about 20 miles. It is a picturesque and beautiful spot; and, under the hand of cultivation, might become a little paradise. Game is found in the forest; timbered and snowy mountains skirt it, and fertility characterizes it. Situated near the heads of three rivers, and on the line of inland communication with California, and near to Indians noted for treachery, it will naturally, in the progress of the settlement of Oregon, become a point for military occupation

and settlement.

From Tlamath lake, the further continuation of our voyage assumed, a character of discovery and exploration, which, from the Indians here, we could obtain no information to direct, and where the imaginary maps of the country, instead of assisting, exposed us to suffering and defeat. In our journey across the desert, Mary's lake, and the famous Buenaventura river, were two points on which I relied to recruit the animals, and repose the party. Forming, agreeably to the best maps in my possession, a connected water line from the Rocky mountains to the Pacific ocean, I felt no other anxiety than to pass safely across the intervening desert to the banks of the Buenaventura, where, in the softer climate of a more southern latitude, our horses might find grass to sustain them, and ourselves be sheltered from the rigors of winter and from the inhospitable desert. The guides who had conducted us thus far on our journey were about to return; and I endeavored in vain to obtain others to lead us, even for a few days, in the direction (east) which we wished to go. The chief to whom I applied alleged the want of horses, and the snow on the mountains across which our course would carry us, and the sickness of his family, as reasons for refusing to go with us.

December 12.—This morning the camp was thronged with Tlamath Indians from the southeastern shore of the lake; but, knowing the treacherous disposition which is a remarkable characteristic of the Indians south of the Columbia, the camp was kept constantly on its guard. I was not unmindful of the disasters which Smith and other travellers had met with in this country, and therefore was equally vigilant in guarding against

treachery and violence.

According to the best information I had been able to obtain from the Indians, in a few days' travelling we should reach another large water, probably a lake, which they indicated exactly in the course we were about to

[174] 206

pursue. We struck our tents at 10 o'clock, and crossed the lake in a nearly east direction, where it has the least extension—the breadth of the arm being here only about a mile and a half. There were ponds of ice, with but little grass, for the greater part of the way; and it was difficult to get the pack animals across, which fell frequently, and could not get up with their loads, unassisted. The morning was very unpleasant, snow railing at intervals in large flakes, and the sky dark. In about two hours we succeeded in getting the animals over; and, after travelling another hour along the eastern shore of the lake, we turned up into a cove where there was a sheltered place among the timber, with good grass, and encamped. The Indians, who had accompanied us so far, returned to their village on the southeastern shore. Among the pines here, I noticed some five or six feet in diameter.

December 13.—The night has been cold; the peaks around the lake gleam out brightly in the morning sun, and the thermometer is at zero. We continued up the hollow formed by a small affluent to the lake, and immediately entered an open pine forest on the mountain. The way here was sometimes obstructed by fallengrees, and the snow was four to twelve inches deep. The mules at. the gun pulled heavily, and walking was a little laborious. In the midst of the wood, we heard the sound of galloping horses, and were agreeably surprised by the unexpected arrival of our Tlamath chief, with several Indians. He seemed to have found his conduct inhospitable in letting the strangers depart without a guide through the snow, and had come, with a few others, to pilot us a day or two on the way. After travelling in an easterly direction through the forest for about four hours, we reached a considerable stream, with a border of good grass; and here, by the advice of our guides, we encamped. It is about thirty feet wide, and two to four feet deep; the water clear, with some current; and, according to the information of our Indians, is the principal affluent to the lake, and the head water of the Tlamath river.

A very clear sky enabled me to obtain here to-night good observations, including an emersion of the first satellite of Jupiter, which give for the longitude 121° 20′ 42″, and for the latitude 42° 51′ 26″. This emersion coincides remarkably well with the result obtained from an occultation at the encampment of December 7th to 8th, 1843; from which place, the line of our survey gives an easting of thirteen miles. The day's journey was 12 miles.

December 14.—Our road was over a broad mountain, and we rode seven hours in a thick snow storm, always through pine forests, when we came down upon the head waters of another stream, on which there was grass. The snow lay deep on the ground, and only the high swamp grass appeared above. The Indians were thinly clad, and I had remarked during the day that they suffered from the cold. This evening they told me that the snow was getting too deep on the mountain, and I could not induce them to go any farther. The stream we had struck issued from the mountain in an easterly direction, turning to the southward a short distance below; and, drawing its course upon the ground, they made us comprehend that it pursued its way for a long distance in that direction, uniting with many other streams, and gradually becoming a great river. Without the subsequent information, which confirmed the opinion, we became immediately satisfied that this water formed the principal stream of the Sacramento river; and, consequently, that this main affluent of the bay of San Francisco had its source within the limits of the United States, and opposite a tributary to the Columbia, and i

December 15 faction to our g it was a symbo friendly manne would arrive at elling in a direc would avoid a b turned to the so Rond; from the of low rolling h the Rond, we e our travelling s ing a mountain naked places ar the snow, on the every day got p

December 16 deep, which, be mountain still g quaking asp; ot snow, which ev were profoundly whirled the sno exertion of cons when we were and, on account the mountain. denly to termin Riding rapidly tical and rocky feet below-we lake, some twe tains, its shores among the clou storm raged fie snow on its bor sun in the valle we made the w as each came u snow three feet once that the na

to these two pro-We were now had been travel a tree was to be exhibited only misia became the for their fires, game which mithe boundary of ake in a nearly
th of the arm
ds of ice, with
difficult to get
ot get p with
snow talling at
hours we sucher hour along
re there was a
camped. The
village on the
me five or six

ound the lake eter is at zero. o the lake, and The way here four to twelve walking was a nd of galloping arrival of our found his conide through the wo on the way. for about four ood grass; and bout thirty feet e current; and, affluent to the

d observations, ive for the lonemersion coincultation at the , the line of our was 12 miles. we rode seven when we came nere was grass. grass appeared during the day that the snow uce them to go mountain in an e below; and, end that it purth many other the subsequent liately satisfied nto river; and, ancisco had its ributary to the Columbia, and near the head of the Tlamath river, which goes to the ocean north of 42°, and within the United States.

December 15 .- A present, consisting of useful goods, afforded much satisfaction to our guides; and, showing them the national flag, I explained that it was a symbol of our nation; and they engaged always to receive it in a friendly manner. The chief pointed out a course, by following which we would arrive at the big water, where no more snow was to be found. Travelling in a direction N. 60° E. by compass, which the indians informed me would avoid a bad mountain to the right, we crossed the Sacramento where it mmed to the southward, and entered a grassy level plain-a smaller Grand Rond; from the lower end of which the river issued into an inviting country of low rolling hills. Crossing a hard-frozen swamp on the farther side of the Rond, we entered again the pine forest, in which very deep snow made our travelling slow and laborious. We were slowly but gradually ascending a mountain; and, after a hard journey of seven ... nrs, we came to some naked places among the timber, where a few tufts of grass showed above the snow, on the side of a hollow; and here we encamped. Our cow, which every day got poorer, was killed here, but the meat was rather tough.

December 16 .- We travelled this morning through snow about three feet deep, which, being crusted, very much cut the feet of our animals. The mountain still gradually rose; we crossed several spring heads covered with quaking asp; otherwise it was all pine forest. The air was dark with falling snow, which every where weighed down the trees. The depths of the forest were profoundly still; and below, we scarce felt a breath of the wind which whirled the snow through their branches. I found that it required some exertion of constancy to adhere steadily to one course through the woods, when we were uncertain how far the forest extended, or what lay beyond; and, on account of our animals, it would be bad to spend another night on the mountain. Towards noon the forest looked clear ahead, appearing suddealy to terminate; and beyond a certain point we could see no trees. Riding rapidly ahead to this spot, we found ourselves on the verge of a vertical and rocky wall of the mountain. At our feet—more than a thousand feet below—we looked into a green prairie country, in which a beautiful lake, some twenty miles in length, was spread along the foot of the mountains, its shores bordered with green grass. Just then the sun broke out among the clouds, and illuminated the country below, while around us the storm raged fiercely. Not a particle of ice was to be seen on the lake, or snow on its borders, and all was like summer or spring. The glow of the sun in the valley below brightened up our hearts with sudden pleasure; and we made the woods ring with joyful shouts to those behind; and gradually, as each came up, he stopped to enjoy the unexpected scene. Shivering on snow three feet deep, and stiffening in a cold north wind, we exclaimed at once that the names of Summer Lake and Winter Ridge should be applied to these two proximate places of such sudden and violent contrast.

We were now immediately on the verge of the forest land, in which we had been travelling so many days; and, looking forward to the east, scarce a tree was to be seen. Viewed from our elevation, the face of the country exhibited only rocks and grass, and presented a region in which the artemisia became the principal wood, furnishing to its scattered inhabitants fuel for their fires, building material for their huts, and shelter for the small game which ministers to their hunger and nakedness. Broadly marked by the boundary of the mountain wall, and immediately below us, were the

Γ 174 7 208

first waters of that Great Interior Basin which has the Wahsatch and Bear river mountains for its eastern, and the Sierra Nevada for its western rim; and the edge of which we had entered upwards of three months before, at

the Great Salt lake.

When we had sufficiently admired the scene below, we began to think about descending, which here was impossible, and we turned towards the north, travelling always along the rocky wall. We continued on for four or five miles, making ineffectual attempts at several places; and at length succeeded in getting down at one which was extremely difficult of descent Night had closed in before the foremost reached the bottom, and it was dark before we all found ourselves together in the valley. There were three or four half dead dry cedar trees on the shore, and those who first arrived kindled bright fires to light on the others. One of the mules rolled over and over two or three hundred feet into a ravine, but recovered himself. without any other injury than to his pack; and the howitzer was left mid. way the mountain until morning. By observation, the latitude of this encampment is 42° 57' 22". It delayed us until near noon the next day to recover ourselves and put every thing in order; and we made only a short camp along the western shore of the lake, which, in the summer temperature we enjoyed to-day, justified the name we had given it. Our course would have taken us to the other shore; and over the highlands beyond: but I distrusted the appearance of the country, and decided to follow a plainly beaten Indian trail leading along this side of the lake. We were now in a country where the scarcity of water and of grass makes travelling dangerous, and great caution was necessary.

December 18.—We continued on the trail along the narrow strip of land between the lake and the high rocky wall, from which we had looked down two days before. Almost every half mile we crossed a little spring, or stream of pure cold water; and the grass was certainly as fresh and green as in the early spring. From the white efflorescence along the shore of the lake, we were enabled to judge that the water was impure, like that of lakes we subsequently found; but the mud prevented us from approaching it. We encamped near the eastern point of the lake, where there appeared between the hills a broad and low connecting hollow with the country beyond. From a rocky hill in the rear, I could see, marked out by a line of yellow dried grass, the bed of a stream, which probably con-

nected the lake with other waters in the spring.

The observed latitude of this encampment is 42° 42' 37".

December 19.—After two hours' ride in an easterly direction, through a low country, the high ridge with pine forest still to our right, and a rocky and bald but lower one on the left, we reached a considerable fresh-water stream, which issues from the piney mountains. So far as we had been able to judge, between this stream and the lake we had crossed dividing grounds; and there did not appear to be any connexion, as might be inferred from the impure condition of the lake water.

The rapid stream of pure water, roaring along between banks overhung with aspens and willows, was a refreshing and unexpected sight; and we followed down the course of the stream, which brought us soon into a marsh, or dry lake, formed by the expanding waters of the stream. It was covered with high reeds and rushes, and large patches of ground had been turned up by the squaws in digging for roots, as if a farmer had been preparing the land for grain. I could not succeed in finding the plant for which

they had been Indians; and, to be numerou a sheet of water ing over a boreamped before lost its water if The wind tobut were drive About twelve dark-looking r

December 20 ing, we turned another and mi bordered by the this side. Thr by these precip streams, and fr journey we wo sloping hill, wh pice. Spread in view, preser of Lake Abert, fresh-water stre l was doubtful f miry ground in the water conv we were movin continued on, t should find som Indian trail whi the western sho cences which ordor which fill that the water b in this region. rocky shore, bu us; and, halting straggling along drink it, and n some of us, who supper, dug hole was sufficiently ing taste. The

with a quick bri
The next more
whome we reache
feet a low botto
covered with ru
pure water; and
salt and unwhol

lined with a lux

atch and Bear s western rim; nths before, at

oegan to think d towards the ed on for four and at length cult of descent. and it was dark e were three or o first arrived ales rolled over overed himself. r was left mid. tude of this enthe next day to de only a short mmer tempera. it. Our course hlands beyond: ded to follow a ake. We were

ow strip of land and looked down little spring, or fresh and green ng the shore of npure, like that from approachwhere there appollow with the see, marked out a probably con-

s makes travel-

ction, through a ght, and a rocky able fresh-water as we had been crossed dividing as might be in-

banks overhung
I sight; and we
us soon into a
stream. It was
round had been
r had been preplant for which

they had been digging. There were frequent trails, and fresh tracks of Indians; and, from the abundant signs visible, the black-tailed hare appears to be numerous here. It was evident that, in other seasons, this place was a sheet of water. Crossing this marsh towards the eastern hills, and passing over a bordering plain of heavy sands, covered with artemisia, we encamped before sundown on the creek, which here was very small, having lost its water in the marshy grounds. We found here tolerably good grass. The wind to night was high, and we had no longer our huge pine fires, but were driven to our old resource of small dried willows and artemisia. About twelve miles ahead, the valley appears to be closed in by a high,

dark-looking ridge.

December 20.—Travelling for a few hours down the stream this morning, we turned a point of the hill on our left, and came suddenly in sight of another and much larger lake, which, along its eastern shore, was closely bordered by the high black ridge which walled it in by a precipitous face on this side. Throughout this region the face of the country is characterized by these precipices of black volcanic rock, generally enclosing the valleys of streams, and frequently terminating the hills. Often in the course of our journey we would be tempted to continue our road up the gentle ascent of a sloping hill, which, at the summit, would terminate abruptly in a black precipice. Spread out over a length of 20 miles, the lake, when we first came in view, presented a handsome sheet of water; and I gave to it the name of Lake Abert, in honor of the chief of the corps to which I belonged. The fresh-water stream we had followed emptied into the lake by a little fall; and l was doubtful for a moment whether to go on, or encamp at this place. The miry ground in the neighborhood of the lake did not allow us to examine the water conveniently, and, being now on the borders of a desert country, we were moving cautiously. It was, however, still early in the day, and I continued on, trusting either that the water would be drinkable, or that we should find some little spring from the hill side. We were following an Indian trail which led along the steep rocky precipice; a black ridge along the western shore holding out no prospect whatever. The white efflorescences which lined the shore like a bank of snow, and the disagreeable ordor which filled the air as soon as we came near, informed us too plainly that the water belonged to one of those fetid salt lakes which are common in this region. We continued until late in the evening to work along the rocky shore, but, as often afterwards, the dry inhospitable rock deceived us; and, halting on the lake, we kindled up fires to guide those who were straggling along behind. We tried the water, but it was impossible to drink it, and most of the people to-night lay down without eating; but some of us, who had always a great reluctance to close the day without supper, dug holes along the shore, and obtained water, which, being filtered, was sufficiently palatable to be used, but still retained much of its nauseating taste. There was very little grass for the animals, the shore being lined with a luxuriant growth of chenopodiaceous shrubs, which burned with a quick bright flame, and made our firewood.

The next morning we had scarcely travelled two hours along the shore who we reached a place where the mountains made a bay, leaving at their feet a low bottom around the lake. Here we found numerous hillocks covered with rushes, in the midst of which were deep holes, or springs, of pure water; and the bottom was covered with grass, which, although of a salt and unwholesome quality, and mixed with saline efflorescences, was

still abundant, and made a good halting place to recruit our animals; and we accordingly encamped here for the remainder of the day. I rode ahead several miles to ascertain if there was any appearance of a watercourse entering the lake; but found none, the hills preserving their dry character, and the shore of the lake sprinkled with the same white powdery substance, and covered with the same shrubs. There were flocks of ducks on the lake, and frequent tracks of Indians along the shore, where the grass had been recently burnt by their fires.

We ascended the bordering mountain, in order to obtain a more perfect view of the lake in sketching its figure; hills sweep entirely around its

basin, from which the waters have no outlet.

December 22.—To-day we left this forbidding lake. Impassable rocks ridges barred our progress to the eastward, and I accordingly bore off to wards the south, over an extensive sage plain. At a considerable distance ahead, and a little on our left, was a range of snowy mountains, and the country declined gradually towards the foot of a high and nearer ridgein. mediately before us, which presented the feature of black precipices, now becoming common to the country. On the summit of the ridge, snow was visible; and there being every indication of a stream at its base, we rode on until after dark, but were unable to reach it, and halted among the sage bushes on the open plain, without either grass or water. The two India. rubber bags had been filled with water in the morning, which afforded sufficient for the camp; and rain in the night formed pools, which relieved the thrist of the animals. Where we encamped on the bleak sandy plain, the Indians had made huts or circular enclosures, about four feet high and twelve feet broad, of artemisia bushes. Whether these had been forts or houses, or what they had been doing in such a desert place, we could not ascertain

December 23.—The weather is mild; the thermometer at daylight 38°; the wind having been from the southward for several days. The country has a very forbidding appearance, presenting to the eye nothing but sage and barren ridges. We rode up towards the mountain, along the foot of which we found a lake, which we could not approach on account of the mud; and, passing around its southern end, ascended the slope at the foot of the ridge, where in some hollows we had discovered bushes and small trees—in such situations, a sure sign of water. We found here several springs, and the hill side was well sprinkled with a species of festucabeter grass than we had found for many days. Our elevated position gave us a good view over the country, but we discovered nothing very encouraging. Southward, about ten miles distant, was another small lake, towards which a broad trail led along the ridge; and this appearing to afford the most practicable route, I determined to continue our journey in that direction.

December 24.—We found the water of the lake tolerably pure, and encamped at the farther end. There were some good grass and canes along the shore, and the vegetation at this place consisted principally of chenopodiaceous shrubs.

December 25.—We were roused, on Christmas morning, by a discharge from the small arms and howitzer, with which our people saluted the day; and the name of which we bestowed on the lake. It was the first time, perhaps, in this remote and desolate region, in which it had been so commemorated. Always, on days of religious or national commemoration, our voyageurs expect some unusual allowance; and, having nothing else, I gave

them each a useful article here, where The day wa some slight of a lofty moun sionally we perfer that we were afternoon I at laborious mil There were it stolen. We like water in shrubs constit were driven

December 2 sists of larger forming small tains rise imm dividing groun sons of high v times there is ly more than t high, appear t ling declined t a narrow outle up a lateral bra little stream o near the ridge bottoms and cl belongs to the camp was foun longing to Car ladians.

December 27
branch of which
up a branch to
a good road ove
six inches deep
pass in the mou
were some rem
unusual quantit
neighborhood ove
were alread
our hope of fin
another basin,
encamped amou
still about one fotto-night the an

December 28 horses were sto ar animals; and I rode ahead vatercourse enr dry character, dery substance, of ducks on the e the grass had

a more perfect irely around its

npassable rocky ngly bore off to. derable distance untains, and the nearer ridgeim. precipices, now ridge, snow was is base, we rode among the sage The two Indiaich afforded sufnich relieved the sandy plain, the high and twelve forts or houses, ld not ascertain. at daylight 38°; The country

nothing but sage along the foot of account of the slope at the foot ushes and small and here several ies of festucalevated position nothing very enother small lake, his appearing to e our journey in

ly pure, and enand canes along ally of chenopo-

g, by a discharge saluted the day; e first time, pereen so commen. pration, our voy. ing else, I gave them each a little brandy, (which was carefully guarded, as one of the most useful articles a traveller can carry,) with some coffee and sugar, which here, where every eatable was a luxury, was sufficient to make them a feast. The day was sunny and warm; and, resuming our journey, we crossed some slight dividing grounds into a similar basin, walled in on the right by a lofty mountain ridge. The plainly beaten trail still continued, and occasionally we passed camping grounds of the Indians, which indicated to mthat we were on one of the great thoroughfares of the country. In the afternoon I attempted to travel in a more eastern direction; but, after a few laborious miles, was beaten back into the basin by an impassable country There were fresh Indian tracks about the valley, and last night a horse was stolen. We encamped on the valley bottom, where there was some creamlike water in ponds, colored by a clay soil and frozen over. Chenopodiaceous shrubs constituted the growth, and made again our fire wood. The animals were driven to the hill, where there was tolerably good grass.

December 26 .- Our general course was again south. The country consists of larger or smaller basins, into which the mountain waters run down, forming small lakes; they present a perfect level, from which the mountains rise immediately and abruptly. Between the successive basins, the dividing grounds are usually very slight; and it is probable that, in the seasons of high water, many of these basins are in communication. At such times there is evidently an abundance of water, though now we find scarcely more than the dry beds. On either side, the mountains, though not very high, appear to be rocky and sterile. The basin in which we were travel-ling declined towards the southwest corner, where the mountains indicated a narrow outlet; and, turning round a rocky point or cape, we continued up a lateral branch valley, in which we encamped at night on a rapid, pretty little stream of fresh water, which we found unexpectedly among the sage near the ridge, on the right side of the valley. It was bordered with grassy bottoms and clumps of willows, the water partially frozen: This stream belongs to the basin we had left. By a partial observation to-night, our camp was found to be directly on the 42d parallel. To night a horse belonging to Carson, one of the best we had in the camp, was stolen by the Indians.

December 27.—We continued up the valley of the stream, the principal branch of which here issues from a bed of high mountains. We turned up a branch to the left, and fell into an Indian trail, which conducted us by a good road over open bottoms along the creek, where the snow was five or six inches deep. Gradually ascending, the trail led through a good broad pass in the mountain, where we found the snow about one foot deep. There were some remarkably large cedars in the pass, which were covered with an unusual quantity of frost, which we supposed might possibly indicate the neighborhood of water; and as, in the arbitrary position of Mary's lake, we were already beginning to look for it, this circumstance contributed to our hope of finding it near. Descending from the mountain, we reached another basin, on the flat lake bed of which we found no water, and encamped among the sage on the bordering plain, where the snow was still about one foot deep. Among this the grass was remarkably green, and to-night the animals fared tolerably well.

December 28.—The snow being deep, I had determined, if any more horses were stolen, to follow the tracks of the Indians into the mountains, and put a temporary check to their sly operations; but it did not occur

Our road this morning lay down a level valley, bordered by steep moun. tainous ridges, rising very abruptly from the plain. Artemisia was the principal plant, raingled with Fremontia and the chenopodiaceous shrubs. The artemisia was here extremely large, being sometimes a foot in diame. ter and eight feet high. Riding quietly along over the snow, we came sud. denly upon smokes rising among these bushes; and, galloping up, we found two huts, open at the top, and loosely built of sage, which appeared to have been deserted at the instant; and, looking hastily around, we saw several Indians on the crest of the ridge near by, and several others scrambling up the side. We had come upon them so suddenly, that they had been wellnigh surprised in their lodges. A sage fire was burning in the middle; few baskets made of straw were lying about, with one or two rabbit skins; and there was a little grass scattered about, on which they had been lying "Tabibo-bo !" they shouted from the hills-a word which, in the Snake language, signifies white--and remained looking at us from behind the rocks. Carson and Godey rode towards the hill, but the men ran off like They had been so much pressed, that a woman with two children had dropped behind a sage bush near the lodge, and when Carson accident ally stumbled upon her, she immediately began screaming in the extremity of fear, and shut her eyes fast, to avoid seeing him. She was brought back to the lodge, and we endeavored in vain to open a communication with the By dirt of presents, and friendly demonstrations, she was brought to calmness; and we found that they belonged to the Snake nation, speak ing the language of that people. Eight or ten appeared to live together, under the same little shelter; and they seemed to have no other subsistence than the roots or seeds they might have stored up, and the hares which life in the sage, and which they are enabled to track through the snow, and are very skilful in killing. Their skins afford them a little scanty covering Herding together among bushes, and crouching almost naked over a little sage fire, using their instinct only to procure food, these may be considered, among human beings, the nearest approach to the mere animal creation We have reason to believe that these had never before seen the face of white man.

The day had been pleasant, but about two o'clock it began to blow; and crossing a slight dividing ground we encamped on the sheltered side of a hill, where there was good bunch grass, having made a day's journey of a miles. The night closed in, threatening snow; but the large sage bushes made bright fires.

December 29.—The morning mild, and at 4 c'clock it commenced showing. We took our way across a plain, thickly covered with snow, towards a range of hills in the southeast. The sky soon became so dark with snow, that little could be seen of the surrounding country; and we reached the summit of the hills in a heavy snow storm. On the side we had approached, this had appeared to be only a ridge of low hills; and we were surprised to find ourselves on the summit of a bed of broken mountains, which, as the weather would permit us to see, declined rapidly to some low country ahead, presenting a dreary and savage character; and for a moment I looked around in doubt on the wild and inhospitable prospect, scarcely knowing what road to take which might conduct us to some place of shelter for the night. Noticing among the hills the head of a

grassy hollow, us to a stream. low gradually a stream as we a by the appeara with water and ered by the sind mountain had a and covered wery cold. A be distance below Indians had parently with the

December 30 easterly directi termined not to could regain it, more the appea of willows, and position, it was in Mary's lake, rapidly, and he showed often stress on arrowed the a singular place the little strip either hand, an abundant, and y

December 31, more destroyed the dry basins. which brought into another lon obtained sufficie was salt and un

Here we con a gloomy one. country was sin of a very unwh worn and cut i scarcely be got

New Year's dilooking black in right. Our road impeded by sag grass, nor does consists of a fine the character our cours smoke indicated

January 2. by falling snow. t did not occur

by steep moun. sia was the prin. liaceous shrube. a foot in diame. w, we came suding up, we found appeared to have we saw several rs scrambling up y had been well. in the middle: two rabbit skins: had been lying. ch, in the Snake from behind the men ran off like ith two children Carson accidentin the extremity was brought back nication with the she was brought ke nation, speak to live together, other subsistence hares which live he snow, and are scanty covering. aked over a little ay be considered, animal creation.

gan to blow; and heltered side of a hy's journey of & large sage bushes

een the face of a

ommenced showith snow, towards o dark with snow, d we reached the side we had apills; and we were roken mountains, eclined rapidly to e character; and inhospitable prosonduct us to some lls the head of a grassy hollow, I determined to follow it, in the hope that it would conduct us to a stream. We followed a winding descent for several miles, the hollow gradually broadening into little meadows, and becoming the bed of a stream as we advanced; and towards night we were agreeably surprised by the appearance of a willow grove, where we found a sheltered camp, with water and excellent and abundant grass. The grass, which was covered by the snow on the bottom, was long and green, and the face of the mountain had a more favorable character in its vegetation, being smoother, and covered with good bunch grass. The snow was deep, and the night very cold. A broad trail had entered the valley from the right, and a short distance below the camp were the tracks where a considerable party of Indians had passed on horseback, who had turned out to the left, apparently with the view of crossing the mountains to the eastward.

December 30.—After following the stream for a few hours in a southeasterly direction, it entered a cañon where we could not follow; but determined not to leave the stream, we searched a passage below, where we could regain it, and entered a regular narrow valley. The water had now more the appearance of a flowing creek; several times we passed groves of willows, and we began to feel ourselves out of all difficulty. From our position, it was reasonable to conclude that this stream would find its outlet in Mary's lake, and conduct us into a better country. We had descended rapidly, and here we found very little snow. On both sides, the mountains showed often stupendous and curious-looking rocks, which at several places so narrowed the valley, that scarcely a pass was left for the camp. It was a singular place to travel through—ut up in the earth, a sort of chasm, the little strip of grass under our feet, the rough walls of bare rock on either hand, and the narrow strip of sky above. The grass to-night was abundant, and we encamped in high spirits.

December 31.—After an hour's ride this morning, our hopes were once more destroyed. The valley opened out, and before us again lay one of the dry basins. After some search, we discovered a high-water outlet, which brought us in a few miles, and by a descent of several hundred feet, into another long broad basin, in which we found the bed of a stream, and obtained sufficient water by cutting the ice. The grass on the bottoms was salt and unpalatable.

Here we concluded the year 1843, and our new year's eve was rather a gloomy one. The result of our journey began to be very uncertain; the country was singularly unfavorable to travel; the grasses being frequently of a very unwholesome character, and the hoofs of our animals were so worn and cut by the rocks, that many of them were lame, and could scarcely be got along.

New Year's day, 1844.—We continued down the valley, between a dry-looking black ridge on the left and a more snowy and high one on the right. Our road was bad along the bottom, being broken by gullies and inpeded by sage, and sandy on the hills, where there is not a blade of grass, nor does any appear on the mountains. The soil in many places consists of a fine powdery sand, covered with a saline efflorescence; and the heral character of the country is desert. During the day we directed our course towards a black cape, at the foot of which a column of smoke indicated hot springs.

January 2.—We were on the road early, the face of the country hidden by falling snow. We travelled along the bed of the stream, in some places

dry, in others covered with ice; the travelling being very bad, through deep fine sand, rendered tenacious by a mixture of clay. The weather cleared up a little at noon, and we reached the hot springs of which we had seen the vapor the day before. There was a large field of the usual salt grass here, peculiar to such places. The country otherwise is a perfect barren, without a blade of grass, the only plants being some dwaff Fremontias. We passed the rocky cape, a jagged broken point, bare and torn. The rocks are volcanic, and the hills here have a burnt appearance—cinders and coal occasionally appearing as at a blacksmith's forge. We crossed the large dry bed of a muddy lake in a southeasterly direction, and encamped at night without water and without grass, among sage bushes covered with snow. The heavy road made several mules give out to-day; and a horse, which had made the journey from the States successfully thus

far, was left on the trail.

January 3.—A fog, so dense that we could not see a hundred yards. covered the country, and the men that were sent out after the horses were bewildered and lost; and we were consequently detained at camp until late in the day. Our situation had now become a serious one. We had reached and run over the position where, according to the best maps in my possession, we should have found Mary's lake, or river. We were evidently on the verge of the desert which had been reported to us; and the appearance of the country was so forbidding, that I was afraid to enter it, and determined to bear away to the southward, keeping close along the mountains, in the full expectation of reaching the Buenaventura river. This morning I put every man in the camp on foot-myself, of course, among the rest-and in this manner lightened by distribution the loads of the animals. We travelled seven or eight miles along the ridge bordering the valley, and encamped where there were a few bunches of grass on the bed of a hill torrent, without water. There were some large artemisias; but the principal plants are chenopodiaceous shrubs. The rock composing the mountains is here changed suddenly into white granite. The fog showed the tops of the hills at sunset, and stars enough for observations in the early evening, and then closed over us as before. Latitude by observation, 40° 48' 15".

January 4.—The fog to day was still more dense, and the people again were bewildered. We travelled a few miles around the western point of the ridge, and encamped where there were a few tufts of grass, but no water. Our animals now were in a very alarming state, and there was in-

creased anxiety in the camp.

January 5.—Same dense fog continued, and one of the mules died in camp this morning. I have had occasion to remark, on such occasions as these, that animals which are about to die leave the band, and, coming into the camp, lie down about the fires. We moved to a place where there was a little better grass, about two miles distant. Taplin, one of our best men, who had gone out on a scouting excursion, ascended a mountain near by, and to his great surprise emerged into a region of bright sunshine, in which the upper parts of the mountain were glowing, while below all was obscured in the darkest fog.

January 6.—The fog continued the same, and, with Mr. Preuss and Carson, I ascended the mountain, to sketch the leading features of the country as some indication of our future route, while Mr. Fitzpatrick explored the country below. In a very short distance we had ascended above the mist,

but the view of cleared off from west corner of a ed, we saw a loft of hot springs. channels of the grass, I determine appeared to be traces of sheep

Entering the after a hard day the springs, who tolerably good, agreeable spot.

This is the m the journey. T hundred feet : b feet in diameter regular intervals deep; a pole al but we had no m ed on the margi perature of the of the centre, w with a pole, the the centre it wa tom, the water v are several othe but they would r common salt, bu and a mixture o

In the immed clusively with c growth, than we

I obtained thin Our situation from the injured had lost, since I these, nine had it we should reahead, by havin in advance, and one was known.

Taking with a tion of the neig mountains a goo cient quantity o trees of the swe saw again with To us, they wer broad and plainly we appeared to

The weather gs of which we eld of the usual erwise is a perng some dwaf point, bare and a burnt appearcksmith's forge. sterly direction, ong sage bushes give out to-day; uccessfully thus

hundred yards, the horses were d at camp until one. We had e best maps in ver. We were rted to us; and s afraid to enter close along the aventura river. self, of course, ion the loads of e ridge borderches of grass on ne large artemi-The rock come granite. The for observations Latitude by ob-

he people again western point of f grass, but no nd there was in-

e mules died in the occasions as d, and, coming a place where aplin, one of our ded a mountain bright sunshine, while below all

Preuss and Cars of the country, ak explored the above the mist,

but the view obtained was not very gratifying. The fog had partially cleared off from below when we reached the summit; and in the southwest corner of a basin communicating with that in which we had encamped, we saw a lofty column of smoke, 16 miles distant, indicating the presence of hot springs. There, also, appeared to be the outlet of those draining channels of the country; and, as such places afforded always more or less grass, I determined to steer in that direction. The ridge we had ascended appeared to be composed of fragments of white granite. We saw here traces of sheep and antelope.

Entering the neighboring valley, and crossing the bed of another lake, after a hard day's travel over ground of yielding mud and sand, we reached the springs, where we found an abundance of grass, which, though only tolerably good, made this place, with reference to the past, a refreshing and agreeable spot.

This is the most extraordinary locality of hot springs we had met during the journey. The basin of the largest one has a circumference of several. hundred feet; but there is at one extremity a circular space of about fifteen feet in diameter, entirely occupied by the boiling water. It boils up at irregular intervals, and with much noise. The water is clear, and the spring deep; a pole about sixteen feet long was easily immersed in the centre, but we had no means of forming a good idea of the depth. It was surrounded on the margin with a border of green grass, and near the shore the temperature of the water was 206°. We had no means of ascertaining that of the centre, where the heat was greatest; but, by dispersing the water with a pole, the temperature at the margin was increased to 208°, and in the centre it was doubtless higher. By driving the pole towards the bottom, the water was made to boil up with increased force and noise. There are several other interesting places, where water and smoke or gas escape, but they would require a long description. The water is impregnated with common salt, but not so much so as to render it unfit for general cooking; and a mixture of snow made it pleasant to drink.

In the immediate neighborhood, the valley bottom is covered almost exclusively with chenopodiaceous shrubs, of greater luxuriance, and larger growth, than we have seen them in any preceding part of the journey.

I obtained this evening some astronomical observations.

Our situation now required caution. Including those which gave out from the injured condition of their feet, and those stolen by Indians, we had lost, since leaving the Dalles of the Columbia, fifteen animals; and of these, nine had been left in the last few days. I therefore determined, until we should reach a country of water and vegetation, to feel our way, ahead, by having the line of route explored some fifteen or twenty miles in advance, and only to leave a present encampment when the succeeding one was known.

Taking with me Godey and Carson, I made to-day a thorough exploration of the neighboring valleys, and found in a ravine in the bordering mountains a good camping place, where was water in springs, and a sufficient quantity of grass for a night. Overshading the springs were some trees of the sweet cottonwood, which, after a long interval of absence, we saw again with pleasure, regarding them as harbingers of a better country. To us, they were eloquent of green prairies and buffalo. We found here a broad and plainly marked trail, on which there were tracks of horses, and we appeared to have regained one of the thoroughfares which pass by the

watering places of the country. On the western mountains of the valley, with which this of the boiling spring communicates, we remarked scattered cedars—probably an indiration that we were on the borders of the timbered region extending to the Pacific. We reached the camp at sunset, after a day's ride of about forty miles. The horses we rode were in good order, being of some that were kept for emergencies, and rarely used.

Mr. Preuss had ascended one of the mountains, and occupied the day in sketching the country; and Mr. Fitzpatrick had found, a few miles distant, a hollow of excellent grass and pure water, to which the animals were driven, as I remained another day to give them an opportunity to recruit their strength. Indians appear to be every where prowling about like wild animals, and there is a fresh trail across the snow in the valley near.

Latitude of the boiling springs, 40° 39' 46".

On the 9th we crossed over to the cottonwood camp. Among the shrubs on the hills were a few bushes of *ephedra occidentalis*, which afterwards occurred frequently along our road, and, as usual, the lowlands were occupied with artemisia. While the party proceeded to this place, Carson and myself reconnoitred the road in advance, and found another good encamp

ment for the following day.

January 10.—We continued our reconnoisance ahead, pursuing a south direction in the basin a ng the ridge; the camp following slowly after. On a large trail there is never any doubt of finding suitable places for encampments. We reached the end of the basin, where we found, in a hollow of the mountain which enclosed it, an abundance of good bunch grass. Leaving a signal for the party to enterp, we continued our way up the hollow, intending to see what lay beyond the mountain. The hollow was several miles long, forming a good pass, the snow deepening to about a foot as we neared the summit. Beyond, a defile between the mountains descended rapidly about two thousand feet; and, filling up all the lower space, was a sheet of green water, some twenty miles broad. It broke upon our eyes like the ocean. The neighboring peaks rose high above us, and we ascended one of them to obtain a better view. The waves were curling in the breeze, and their dark-green color showed it to be a body of deep water. For a long time we sat enjoying the view, for we had become fatigued with mountains, and the free expanse of moving waves was very grateful. It was set like a gem in the mountains, which, from our position, seemed to enclose it almost entirely. At the western end it communicated with the line of basins we had left a few days since; and on the opposite side it swept a ridge of snowy mountains, the foot of the great Sierra. Its position at first inclined us to believe it Mary's lake, but the rugged mountains were so entirely discordant with descriptions of its low rushy shores and open country, that we concluded it some unknown body of water; which it afterwards proved to be.

On our road down, the next day, we saw herds of mountain sheep, and encamped on a little stream at the mouth of the defile, about a mile from the margin of the water, to which we hurried down immediately. The water is so slightly salt, that, at first, we thought it fresh, and would be pleasant to drink when no other could be had. The shore was rocky—a handsome beach, which reminded us of the sea. On some large granite boulders that were scattered about the shore, I remarked a coating of a calcareous substance, in some places a few inches and in others a foot in thickness. Near our camp, the hills, which were of primitive rock, were

s of the valley, remarked scatborders of the camp at sunset, e were in good rarely used. pied the day in v miles distant, animals were unity to recruit about like wild alley near.

ong the shrubs nich afterwards nds were occuce, Carson and good encamp-

owly after. On
es for encamp,
in a hollow of
bunch grass.
our way up the
The hollow was
ing to about a
the mountains
o all the lower

It broke upon igh above us, ne waves were to be a body of we had become vaves was very mour position, communicated in the opposite eat Sierra. Its rugged mounwrushy shores ody of water;

ain sheep, and ut a mile from diately. The and would be was rocky—a large granite a coating of a thers a foot in ive rock, were



also covered wi mountains alon and has the app Where we h

dians.

January 13.the lake to the
bottom; but, al
precipitous mou
lake. The trai
the water dashe
During a great
storm, and the
surf, five or six
ing the snow sh
miles, we encar
grass, which wa

We did not g the rocks until ceed in killing a fish were seen. cement previoushrubs along the ephedra occident the shrubby gro heavily, and the

The next med Part of the mor only nine miles, in the lake, whi cording to our eviewed it, prese The accompany along the shore, striking feature lake; and thougundertake to say resemblance bet between them a

The elevation feet higher than distant about eig

The label attacher from memory, I judge Carbonate of lime Carbonate of magnesi Oride of iron Alumina Silica

Organic matter, water

also covered with this substance, which was in too great quantity on the mountains along the shore of the lake to have been deposited by water, and has the appearance of having been spread over the rocks in mass.*

Where we had halted, appeared to be a favorite camping place for In-

January 13.—We followed again a broad Indian trail along the shore of the lake to the southward. For a short space we had room enough in the bottom; but, after travelling a short distance, the water swept the foot of precipitous mountains, the peaks of which are about 3,000 feet above the lake. The trail wound along the base of these precipices, against which the water dashed below, by a way nearly impracticable for the howitzer. During a greater part of the morning the lake was nearly hid by a snow storm, and the waves broke on the narrow beach in a long line of foaming surf, five or six feet high. The day was unpleasantly cold, the wind driving the snow sharp against our faces; and, having advanced only about 12 miles, we encamped in a bottom formed by a ravine, covered with good grass, which was fresh and green.

We did not get the howitzer into camp, but were obliged to leave it on the rocks until morning. We saw several flocks of sheep, but did not succeed in killing any. Ducks were riding on the waves, and several large fish were seen. The mountain sides were crusted with the calcareous cement previously mentioned. There were chenopodiaceous and other shrubs along the beach; and, at the foot of the rocks, an abundance of ephedra occidentalis, whose dark-green color makes them evergreens among the shrubby growth of the lake.

heavily, and the country had a wintry appearance.

The next morning the snow was rapidly melting under a warm sun. Part of the morning was occupied in bringing up the gun; and, making only nine miles, we encamped on the shore, opposite a very remarkable rock in the lake, which had attracted our attention for many miles. It rose, according to our estimate, 600 feet above the water; and, from the point we viewed it, presented a pretty exact outline of the great pyramid of Cheops. The accompanying drawing presents it as we saw it. Like other rocks along the shore, it seemed to be incrusted with calcareous cement. This striking feature suggested a name for the lake; and I called it Pyramid lake; and though it may be deemed by some a fanciful resemblance, I can undertake to say that the future traveller will find a much more striking resemblance between this rock and the pyramids of Egypt, than there is between them and the object from which they take their name.

The elevation of this lake above the sea is 4,890 feet, being nearly 700 feet higher than the Great Salt lake, from which it lies nearly west, and distant about eight degrees of longitude. The position and elevation of this

^{*} The label attached to a specimen of this rock was lost; but I append an analysis of that which, from memory, I judge to be the specimen

Carbonate of lime - 77.31
Carbonate of magnesia 5.35
Oxide of iron - 1.60
Alumina 1.05
Silica - 8.55
Organic matter, water, and loss - 6.24

lake make it an object of geographical interest. It is the nearest lake to the western rim, as the Great Salt lake is to the eastern rim, of the Great Basin which lies between the base of the Rocky mountains and the Sierra Nevada; and the extent and character of which, its whole circumference and contents, it is so desirable to know.

The last of the cattle which had been driven from the Dalles was killed

here for food, and was still in good condition.

January 15.—A few poor-looking Indians made their appearance this morning, and we succeeded in getting one into the camp. He was naked, with the exception of a tunic of hare skins. He told us that there was a river at the end of the lake, but that he lived in the rocks near by. From the few words our people could understand, he spoke a dialect of the Snake language; but we were not able to understand enough to know whether the river ran in or out, or what was its course; consequently, there still remained a chance that this might be Mary's lake.

Groves of large cottonwood, which we could see at the mouth of the river, indicated that it was a stream of considerable size; and, at all events, we had the pleasure to know that now we were in a country where human beings could live. Accompanied by the Indian, we resumed our road, passing on the way several caves in the rock where there were baskets and seeds; but the people had disappeared. We saw also horse tracks along

the shore.

Early in the afternoon, when we were approaching the groves at the mouth of the river, three or four Indians met us on the trail. We had an explanatory conversation in signs, and then moved on together towards the

explanatory conversation in signs, and then moved on together towards the village, which the chief said was encamped on the bottom.

Reaching the groves, we found the inlet of a large fresh-water stream, and all at once were satisfied that it was neither Mary's river nor the waters of the Sacramento, but that we had discovered a large interior lake, which the Indians informed us had no outlet. It is about 35 miles long; and, by the mark of the water line along the shores, the spring level is about 12 feet above its present waters. The chief commenced speaking in a loud. voice as we approached; and parties of Indians armed with bows and arrows issued from the thickets. We selected a strong place for our encampment—a grassy bottom, nearly enclosed by the river, and furnished with abundant fire wood. The village, a collection of straw huts, was a few hundred yards higher up. An Indian brought in a large fish to trade, which we had the inexpressible satisfaction to find was a salmon trout; we gathered round him eagerly. The Indians were amused with our delight, and immediately brought in numbers; so that the camp was soon stocked. Their flavor was excellent—superior, in fact, to that of any fish I have ever They were of extraordinary size—about as large as the Columbia river salmon—generally from two to four feet in length. From the information of Mr. Walker, who passed among some lakes lying more to the eastward, this fish is common to the streams of the inland lakes. He subsequently informed me that he had obtained them weighing six pounds when cleaned and the head taken off; which corresponds very well with the size of those obtained at this place. They doubtless formed the subsistence of these people, who hold the fishery in exclusive possession.

I remarked that one of them gave a fish to the Indian we had first seen, which he carried off to his family. To them it was probably a feast; being of the Digger tribe, and having no share in the fishery, living generally on

seeds and roo not yet become they are at the to live an easy was consisten made some ur that they wou guards were ke the people, an There is no reconducted our

In the mean on in our cam pared—boiled and every few fresh one. V be certain; b had, as one of articles of civ information re of the river, v mountains thr beyond which of which they alluded to the ed States whi ward, a few y

I tried unsu days on the ro The latitud

of the inlet, i

January 16

tiful stream, v

trails led up of
cottonwoods;
along the mouwith snow; b

number of de
having made

January 12 mountains on Buenaventur reached, for only on wate to him a sure We followed sage bushes, stream, timbe but running

on the river

On the wa

nearest lake to im, of the Great s and the Sierra e circumference

alles was killed

appearance this
He was naked,
hat there was a
lear by. From
ect of the Snake
know whether
ntly, there still

e mouth of the d, at all events, y where human d our road, passere baskets and se tracks along

e groves at the il. We had an ner towards the

-water stream, river nor the e interior lake, 35 miles long; g level is about aking in a loud. bows and arr.our encamp. furnished with uts, was a few e fish to trade, mon trout; we th our delight, soon stocked. sh I have ever the Columbia rom the inforg more to the kes. He subng six pounds ery well with ed the subsist-

ession. had first seen, a feast; being g generally on seeds and roots. Although this was a time of the year when the fish have not yet become fat, they were excellent, and we could only imagine what they are at the proper season. These Indians were very fat, and appeared to live an easy and happy life. They crowded into the camp more than was consistent with our safety, retaining always their arms; and, as they made some unsatisfactory demonstrations, they were given to understand that they would not be permitted to come armed into the camp; and strong guards were kept with the horses. Strict vigilance was maintained among the people, and one-third at a time were kept on guard during the night. There is no reason to doubt that these dispositions, uniformly preserved, conducted our party securely through Indians famed for treachery.

In the mean time, such a salmon-trout feast as is seldom seen was going on in our camp; and every variety of manner in which fish could be prepared-boiled, fried, and roasted in the ashes—was put into requisition; and every few minutes an Indian would be seen running off to spear a fresh one. Whether these Indians had seen whites before, we could not be certain; but they were evidently in communication with others who had, as one of them had some brass buttons, and we noticed several other articles of civilized manufacture. We could obtain from them but little information respecting the country. They made on the ground a drawing of the river, which they represented as issuing from another lake in the mountains three or four days distant, in a direction a little west of south; beyond which, they drew a mountain; and further still, two rivers; on one of which they told us that people like ourselves travelled. Whether they alluded to the settlements on the Sacramento, or to a party from the United States which had crossed the Sierra about three degrees to the southward, a few years since, I am unable to determine.

I tried unsuccessfully to prevail on some of them to guide us for a few days on the road, but they only looked at each other and laughed.

The latitude of our encampment, which may be considered the mouth

of the inlet, is 39° 51' 13" by our observations.

January 16.—This morning we continued our journey along this beautiful stream, which we naturally called the Salmon Trout river. Large trails led up on either side; the stream was handsomely timbered with large cottonwoods; and the waters were very clear and pure. We were travelling along the mountains of the great Sierra, which rose on our right, covered with snow; but below the temperature was mild and pleasant. We saw a number of dams which the Indians had constructed to catch fish. After having made about 18 miles, we encamped under some large cottonwoods on the river bottom, where there was tolerably good grass.

January 17.—This morning we left the river, which here issues from the mountains on the west. With every stream I now expected to see the great. Buenaventura; and Carson hurried eagerly to search, on every one we reached, for beaver cuttings, which he always maintained we should find only on waters that ran to the Pacific; and the absence of such signs was to him a sure indication that the water had no outlet from the great basin. We followed the Indian trail through a tolerably level country, with small sage bushes, which brought us, after 20 miles journey, to another large stream, timbered with cottonwood, and flowing also out of the mountains, but running more directly to the eastward.

On the way we surprised a family of Indians in the hills; but the man ran up the mountain with rapidity; and the woman was so terrified, and

kept up such a continued screaming, that we could do nothing with her, and were obliged to let her go.

January 18.—There were Indian lodges and fish dams on the stream. There were no beaver cuttings on the river; but below, it turned round to the right; and, hoping that it would prove a branch of the Buenaventura, we followed it down for about three hours, and encamped.

I rode out with Mr. Fitzpatrick and Carson to reconnoitre the country, which had evidently been alarmed by the news of our appearance. This stream joined with the open valley of another to the eastward; but which way the main water ran, it was impossible to tell. Columns of smoke rose over the country at scattered intervals—signals by which the Indians here, as elsewhere, communicate to each other that enemies are in the country. It is a signal of ancient and very universal application among barbarians.

Examining into the condition of the animals when I returned into the camp, I found their feet so much cut up by the rocks, and so many of them lame, that it was evidently impossible that they could cross the country to the Rocky mountains. Every piece of iron that could be used for the purpose had been converted into nails, and we could make no further use of the shoes we had remaining. I therefore determined to abandon my eastern course, and to cross the Sierra Nevada into the valley of the Sacramento, wherever a practicable pass could be found. My decision was heard with joy by the people, and diffused new life throughout the camp.

Latitude, by observation, 39° 24' 16".

January 19.—A great number of smokes are still visible this morning, attesting at once the alarm which our appearance had spread among these people, and their ignorance of us. If they knew the whites, they would understand that their only object in coming among them was to trade, which required peace and friendship; but they have nothing to trade—consequently, nothing to attract the white man; hence their fear and flight.

At daybreak we had a heavy snow; but sat out, and, returning up the stream, went out of our way in a circuit over a little mountain; and encamped on the same stream, a few miles above, in latitude 39° 19' 21" by

observation.

January 20.—To-day we continued up the stream, and encamped on it close to the mountains. The freshly fallen snow was covered with the tracks of Indians, who had descended from the upper waters, probably

called down by the smokes in the plain.

We ascended a peak of the range, which commanded a view of this stream behind the first ridge, where it was winding its course through a somewhat open valley, and I sometimes regret that I did not make the trial to cross here; but while we had fair weather below, the mountains were darkened with falling snow, and, feeling unwilling to encounter them, we turned away again to the southward. In that direction we travelled the next day over a tolerably level country, having always the high mountains on the west. There was but little snow or rock on the ground; and, after having travelled 24 miles, we encamped again on another large stream, running off to the northward and eastward, to meet that we had left. It ran through broad bottoms, having a fine meadow-land appearance.

Latitude 39° 01' 53".

January 22.—We travelled up the stream for about 14 miles to the foot of the mountains, from which one branch issued in the southwest, the other flowing from SSE. along their base. Leaving the camp below,

we ascende on the west which the st tain, which grass; and t and this was the ridge an in the moun ed on the grass toleral

The rock granitic app nodules of o rock in othe that this is o

By observe the latitude January

the southeas

dividing gro
was a some w
from, or to e
and the incl
sanguine to
appointed, fi
journey of 2
the plain at
tains which
that the con
which we en
and snows,
ous as they

January ? were about vanced ageinto the res country. H of breath, a with him in to-day we s new species it might be nut is oily, constitutes t travelling. prevailed u as possible to conduct hear the Sl gible. Ser would mee comers, we ning with her,

on the stream. turned round Buenaventura.

e the country, arance. This rd; but which of smoke rose Indians here, n the country. g barbarians. rned into the d so many of ross the counce used for the no further use abandon my of the Sacraion was heard

this morning, I among these s, they would b trade, which rade—conseand flight. urning up the ain; and en-9° 19' 21" by

camp.

camped on it ered with the ers, probably

of this stream
a a somewhat
trial to cross
ere darkened
a, we turned
the next day
tains on the
after having
am, running
ran through

es to the foot athwest, the amp below, we ascended the range through which the first stream passed, in a cañon; on the western side was a circular valley, about 15 miles long, through which the stream wound its way, issuing from a gorge in the main mountain, which rose abruptly beyond. The valley looked yellow with faded grass; and the trail we had followed was visible, making towards the gorge, and this was evidently a pass; but again, while all was bright sunshine on the ridge and on the valley where we were, the snow was falling heavily in the mountains. I determined to go still to the southward, and encamped on the stream near the forks; the animals being fatigued and the grass tolerably good.

The rock of the ridge we had ascended is a compact lava, assuming a granitic appearance and structure, and containing, in some places, small nodules of obsidian. So far as composition and aspect are concerned, the rock in other parts of the ridge appears to be granite; but it is probable

that this is only a compact form of lava of recent origin.

By observation, the elevation of the encampment was 5,020 feet; and

the latitude 38° 49' 54".

January 23.—We moved along the course of the other branch towards the southeast, the country affording a fine road; and, passing some slight dividing grounds, descended towards the valley of another stream. There was a somewhat rough-looking mountain ahead, which it appeared to issue from, or to enter—we could not tell which; and as the course of the valley and the inclination of the ground had a favorable direction, we were sanguine to find here a branch of the Buenaventura; but were again disappointed, finding it an inland water, on which we encamped after a day's journey of 24 miles. It was evident that, from the time we descended into the plain at Summer lake, we had been flanking the great range of mountains which divided the Great Basin from the waters of the Pacific; and that the continued succession, and almost connexion, of lakes and rivers which we encountered, were the drainings of that range. Its rains, springs, and snows, would sufficiently account for these lakes and streams, numerous as they were.

January 24.—A man was discovered running towards the camp as we were about to start this morning, who proved to be an Indian of rather advanced age—a sort of forlorn hope, who seemed to have been worked up into the resolution of visiting the strangers who were passing through the country. He seized the hand of the first man he met as he came up, out of breath, and held on, as if to assure himself of protection. He brought with him in a little skin bag a few pounds of the seeds of a pine tree, which to-day we saw for the first time, and which Dr. Torrey has described as a new species, under the name of pinus monophyllus; in popular language, it might be called the nut pine. We purchased them all from him. The nut is oily, of very agreeable flavor, and must be very nutritious, as it constitutes the principal subsistence of the tribes among which we were now travelling. By a present of scarlet cloth, and other striking articles, we prevailed upon this man to be our guide of two days' journey. As clearly as possible by signs, we made him understand our object; and he engaged to conduct us in sight of a good pass which he knew. Here we ceased to hear the Shoshonee language; that of this man being perfectly unintelligible. Several Indians, who had been waiting to see what reception he would meet with, now came into camp; and, accompanied by the new comers, we resumed our journey.

The road led us up the creek, which here becomes a rather rapid mountain stream, fifty feet wide, between dark-looking hills without snow; but immediately beyond them rose snowy mountains on either side, timbered principally with the nut pine. On the lower grounds, the general height of this tree is twelve to twenty feet, and eight inches the greatest diameter; it is rather branching, and has a peculiar and singular but pleasant odor. We followed the river for only a short distance along a rocky trail, and crossed it at a dam which the Indians made us comprehend had been built to catch salmon frout. The snow and ice were heaped up against it three

or four feet deep entirely across the stream.

Leaving here the stream, which runs through impassable canons, we continued our road over a very broken country, passing through a low gap between the snowy mountains. The rock which occurs immediately in the pass has the appearance of impure sandstone, containing seales of black This may be only a stratified lava; on issuing from the gap, the compact lava, and other volcanic products usual in the country, again occurred. We descended from the gap into a wide valley, or rather basin, and encamped on a small tributary to the last stream, on which there was very good grass. It was covered with such thick ice, that it required some labor with pickaxes to make holes for the animals to drink. The banks are lightly wooded with willow, and on the upper bottoms are sage and Fremontia with ephedra occidentalis, which begins to occur more frequently, The day has been a summer one, warm and pleasant; no snow on the trail, which, as we are all on foot, makes travelling more agreeable. ers went into the neighboring mountains, but found no game. We have five Indians in camp to-night.

January 25.—The morning was cold and bright, and as the sun rose the day became beautiful. A party of twelve Indians came down from the mountains to trade pine nuts, of which each one carried a little bag. These seemed now to be the staple of the country; and whenever we met an Indian, his friendly salutation consisted in offering a few nuts to eat and to trade; their only arms were bows and flint-pointed arrows. It appeared that, in almost all the valleys, the neighboring bands were at war with each other; and we had some difficulty in prevailing on our guides to accompany us on this day's journey, being at war with the people on the other side

of a large snowy mountain which lay before us.

The general level of the country appeared to be getting higher, and we were gradually entering the heart of the mountains. Accompanied by all the Indians, we ascended a long ridge, and reached a pure spring at the edge of the timber, where the Indians had waylaid and killed an antelope, and where the greater part of them left us. Our pacific conduct had quieted their alarms; and though at war among each other, yet all confided in us. Thanks to the combined effects of power and kindness—for our arms inspired respect, and our little presents and good treatment conciliated their confidence. Here we suddenly entered snow six inches deep, and the ground was a little rocky with volcanic fragments, the mountain appearing to be composed of such rock. The timber consists principally of nut pines, (pinus monophyllus,) which here are of larger size—12 to 15 inches in diameter; heaps of cones lying on the ground, where the Indians have gathered the seeds.

The snow deepened gradually as we advanced. Our guides wore out their moccasins; and, putting one of them on a horse, we enjoyed the unusual

sight of an I mal, and app or four feet op pointed out o little valley; above anothe idly to the v we reached

The day h
snow; but h
cold, and we
casins being
we reached t
deep on the
a comfortable
had blazing f
remained, ar
(except coffe
march. Mr.
so exquisite a

The next if the thermome the weather of encamped, in of rest, the gi

The river clear water. ing directly pass; and fro tively low an Buenaventur S. 75° W., fo waters from guides had le which they h to explore it. tion up the v tom, locked we advanced and above w color of the fe the morning

We had n a region whi in large gam

The little had reached tain on the The grass sl was deep, a some difficu

To the le

er rapid mounhout snow; but side, timbered general height atest diameter; t pleasant odor. ocky trail, and had been built against it three

cañons, we cona low gap beediately in the scales of black m the gap, the ntry, again ocather basin, and there was very ired some labor The banks are sage and Freore frequently. ow on the trail. le. The huntne. We have

he sun rose the down from the c bag. These we met an Inst to eat and to It appeared war with each to accompany the other side

igher, and we npanied by all spring at the i an antelope, ct had quieted onfided in us. our arms innciliated their leep, and the ain appearing of nut pines, 15 inches in Indians have

des wore out

sight of an Indian who could not ride. He could not even guide the animal, and appeared to have no knowledge of horses. The snow was three or four feet deep in the summit of the pass; and from this point the guide pointed out our future road, declining to go any further. Below us was a little valley; and beyond this, the mountains rose higher still, one ridge above another, presenting a rude and rocky outline. We descended rapidly to the valley; the snow impeded us but little; yet it was dark when we reached the foot of the mountain.

The day had been so warm, that our moccasins were wet with melting snow; but here, as soon as the sun begins to decline, the air gets suddenly cold, and we had great difficulty to keep our feet from freezing—our moccasins being frozen perfectly stiff. After a hard day's march of 27 miles, we reached the river some time after dark, and found the snow about a foot deep on the bottom—the river being entirely frozen over. We found a comfortable camp, where there were dry willows abundant, and we soon had blazing fires. A little brandy, which I husbanded with great care, remained, and I do not know any medicine more salutary, or any drink (except coffee) more agreeable, than this in a cold night after a hard day's march. Mr. Preuss questioned whether the famed nectar even possessed so exquisite a flavor. All felt it to be a reviving cordial.

The next morning, when the sun had not yet risen over the mountains, the thermometer was 2° below zero; but the sky was bright and pure, and the weather changed rapidly into a pleasant day of summer. I remained encamped, in order to examine the country, and allow the animals a day

of rest, the grass being good and abundant under the snow.

The river is fifty to eighty feet wide, with a lively current, and very clear water. It forked a little above our camp, one of its branches coming directly from the south. At its head appeared to be a handsome pass; and from the neighboring heights we could see, beyond, a comparatively low and open country, which was supposed to form the valley of the Buenaventura. The other branch issued from a nearer pass, in a direction S. 75° W., forking at the foot of the mountain, and receiving part of its waters from a little lake. I was in advance of the camp when our last guides had left us; but, so far as could be understood, this was the pass which they had indicated, and, in company with Carson, to-day I set out to explore it. Entering the range, we continued in a northwesterly direction up the valley, which here bent to the right. It was a pretty, open bottom, locked between lofty mountains, which supplied frequent streams as we advanced. On the lower part they were covered with nut-pine trees, and above with masses of pine, which we easily recognised, from the darker color of the foliage. From the fresh trails which occurred frequently during the morning, deer appeared to be remarkably numerous in the mountain.

We had now entirely left the desert country, and were on the verge of a region which, extending westward to the shores of the Pacific, abounds in large game, and is covered with a singular luxuriance of vegetable life.

The little stream grew rapidly smaller, and in about twelve miles we had reached its head, the last water coming immediately out of the mountain on the right; and this spot was selected for our next encampment. The grass showed well in sunny places; but in colder situations the snow was deep, and began to occur in banks, through which the horses found some difficulty in breaking a way.

To the left, the open valley continued in a southwesterly direction, with

a scarcely perceptible ascent, forming a beautiful pass; the exploration of which we deferred until the next day, and returned to the camp.

To-day an Indian passed through the valley, on his way into the mountains, where he showed us was his lodge. We comprehended nothing of his language; and, though he appeared to have no fear, passing along in full view of the camp, he was indisposed to hold any communication with us, but showed the way he was going, and pointed for us to go on our road.

By observation, the latitude of this encampment was 38° 18' 01", and

the elevation above the sea 6,310 feet.

January 27.—Leaving the camp to follow slowly, with directions to Carson to encamp at the place agreed on, Mr. Fitzpatrick and myself continued the reconnoissance. Arriving at the head of the stream, we began to enter the pass-passing occasionally through open groves of large pine trees, on the warm side of the defile, where the snow had melted away, occasionally exposing a large Indian trail. Continuing along a narrow meadow, we reached in a few miles the gate of the pass, where there was a narrow strip of prairie, about fifty yards wide, between walls of granite rock. On either side rose the mountains, forming on the left a rugged mass, or nucleus, wholly covered with deep snow, presenting a glittering and icy surface. At the time, we supposed this to be the point into which they were gathered between the two great rivers, and from which the waters flowed off to the bay. This was the icy and cold side of the pass. and the rays of the sun hardly touched the snow. On the left, the mountains rose into peaks; but they were lower and secondary, and the country had a somewhat more open and lighter character. On the right were several hot springs, which appeared remarkable in such a place. In going through, we felt impressed by the majesty of the mountain, along the huge walt of which we were riding. Here there was no snow; but immediately beyond was a deep bank, through which we dragged our horses with considerable effort. We then immediately struck upon a stream, which gathered itself rapidly, and descended quick; and the valley did not preserve the open character of the other side, appearing below to form a cañon. We therefore climbed one of the peaks on the right, leaving our horses below; but we were so much shut up, that we did not obtain an extensive view, and what we saw was not very satisfactory, and awakened considerable doubt. The valley of the stream pursued a northwesterly direction, appearing below to turn sharply to the right, beyond which further view was cut off. It was, revertheless, resolved to continue our road the next day down this valley, which we trusted still would prove that of the middle stream between the two great rivers. Towards the summit of this peak, the fields of snow were four or five feet deep on the northern side; and we saw several large hares, which had on their winter color, being white as the snow around them.

The winter day is short in the mountains, the sun having but a small space of sky to travel over in the visible part above our horizon; and the moment his rays are gone, the air is keenly cold. The interest of our work had detained us long, and it was after nightfall when we reached

the camp.

January 28.—To-day we went through the pass with all the camp, and, after a hard day's journey of twelve miles, encamped on a high point where the snow had been blown off, and the exposed grass afforded a scanty pasture for the animals. Snow and broken country together made our travel-

the highest a other places

During the shoes, and sk in speaking d sat down to ti ing up, saw tw they would no off over the straking them

To-night w was the most and deep snot had stopped d eclipse of a sa which we star of longitudes a

January 29 below, yellow snow. One o being required a few men, lea lowed a trail being so deep 1 descent the ear bottom, we su They seemed indisposed to log on the hi thought themse when we got r of pine nuts, v few presents, a went on to let still running th which proved which was fina meadow a few and rock, mad ficult trail, issu we encamped, parts of the m appeared on the come in ; othe a conneil. The we were also been since the

the great ridge We explain across the moto sec; and to e exploration of camp.

into the mounnded nothing of passing along in munication with go on our road. 38° 18' 01", and

th directions to and myself con. ream, we began es of large pine d melted away, along a narrow where there was walls of granite he left a rugged ting a glittering point into which rom which the side of the pass, left, the mounand the country right were sevlace. In going along the huge v; but immedi. our horses with stream, which ey did not prebelow to form a ht, leaving our not obtain an and awakened northwesterly ond which furntinue our road d prove that of the summit of n the northern winter color.

ng but a small rizon; and the nterest of our n we reached

the camp, and, h point where a scanty pasde our travelling difficult: we were often compelled to make large circuits, and ascend the highest and most exposed ridges, in order to avoid snow, which in

other places was banked up to a great depth.

During the day a few Indians were seen circling around us on snow shoes, and skimming along like birds; but we could not bring them within speaking distance. Godey, who was a little distance from the came, had sat down to tie his moccasins, when he heard a low whistle near, and, looking up, saw two Indians half hiding behind a rock about forty yards distant : they would not allow him to approach, but, breaking into a laugh, skimmed off over the snow, seeming to have no idea of the power of fire arms, and thinking themselves perfectly safe when beyond arm's length.

To night we did not succeed in getting the howitzer into camp. This was the most laborious day we had yet passed through; the steep ascents and deep snow exhausting both men and animals. Our single chronometer had stopped during the day, and its error in time occasioned the loss of an eclipse of a satellite this evening. It had not preserved the rate with which we started from the Dalles, and this will account for the absence

of longitudes along this interval of our journey.

January 29.—From this night we could see, at a considerable distance below, yellow spots in the valley, which indicated that there was not much snow. One of these places we expected to reach to-night; and some time being required to bring up the gun, I went ahead with Mr. Fitzpatrick and a few men, leaving the camp to follow, in charge of Mr. Preuss. We followed a trail down a hollow where the Indians had descended, the snow being so deep that we never came near the ground; but this only made our descent the easier, and, when we reached a little affluent to the river at the bottom, we suddenly found ourselves in presence of eight or ten Indians. They seemed to be watching our motions, and, like the others, at first were indisposed to let us approach, ranging themselves like birds on a fallen log on the hill side above our heads, where, being out of reach, they thought themselves safe. Our friendly demeanor reconciled them, and, when we got near enough, they immediately stretched out to us handfulls of pine nuts, which seemed an exercise of hospitality. We made them a lew presents, and, telling us that their village was a few miles below, they went on to let their people know what we were. The principal stream still running through an impracticable cañon, we ascended a very steep hill, which proved afterwards the last and fatal obstacle to our little howitzer. which was finally abandoned at this place. We passed through a small meadow a few miles below, crossing the river, which depth, swift current, and rock, made it difficult to ford; and, after a few more miles of very diflicult trail, issued into a larger prairie bottom, at the farther end of which we encamped, in a position rendered strong by rocks and trees. The lower parts of the mountain were covered with the nut pine. Several Indians. appeared on the hill side, reconnoitring the camp, and were induced to come in; others came in during the afternoon; and in the evening we held a council. The Indians immediately made it clear that the waters on which we were also belong to the Great Basin, in the edge of which we had been since the 17th of December; and it became evident that we had still the great ridge on the left to cross before we could reach the Pacific waters.

We explained to the Indians that we were endeavoring to find a passage across the mountains into the country of the whites, whom we were going to see; and told them that we wished them to bring us a guide, to whom we

would give presents of scarlet cloth, and other articles, which were shown to them. They looked at the reward we offered, and conferred with each other, but pointed to the snow on the mountain, and drew their hands across their necks, and raised them above their heads, to show the deph. and signified that it was impossible for us to get through. They made signs that we must go to the southward, over a pass through a lower range, which they pointed out; there, they said, at the end of one day's travel, we would find people who lived near a pass in the great mountain; and to that point they engaged to furnish us a guide. They appeared to have a confused idea, from report, of whites who lived on the other side of the mountain; and once, they told us, about two years ago, a party of twelve men like ourselves had ascended their river, and crossed to the other waters. They pointed out to us where they had erossed; but then, they said, it was summer time; but now it would be impossible. I believe that this was a party led by Mr. Chiles, one of the only two men whom I know to have passed through the California mountains from the interior of the Basin-Walker being the other; and both were engaged upwards of twenty days, in the summer time, in getting over. Chiles's destination was the bar of San Francisco, to which he descended by the Stanislausriver; and Walk. or subsequently informed me that, like myself, descending to the southward on a more eastern line, day after day he was searching for the Buenaventura, thinking that he had found it with every new stream, until, like me. he abandoned all idea of its existence, and, turning abruptly to the right, crossed the great chain. These were both western men, animated with the spirit of exploratory enterprise which characterizes that people.

The Indians brought in during the evening an abundant supply of pine nuts, which we traded from them. When roasted, their pleasant flavor made them an agreeable addition to our now scanty store of provisions, which were reduced to a very low ebb. Our principal stock was in peas, which it is not necessary to say contain scarcely any nutriment. We had still a little flour left, some coffee, and a quantity of sugar, which I re-

served as a defence against starvation.

The Indians informed us that at certain seasons they have fish in their waters, which we supposed to be salmon trout; for the remainder of the year they live upon the pine nuts, which form their great winter subsistence—a portion being always at hand, shut up in the natural storehouse of the cones. At present, they were presented to us as a whole people

living upon this simple vegetable.

The other division of the party did not come in to night, but encamped in the upper meadow, and arrived the next morning. They had not succeeded in getting the howitzer beyond the place mentioned, and where it had been left by Mr. Preuss in obedience to my orders; and, in anticipation of the snow banks and snow fields still ahead, foreseeing the inevitable detention to which it would subject us, I reluctantly determined to leave it there for the time. It was of the kind invented by the French for the anountain part of their war in Algiers; and the distance it had come with us proved how well it was adapted to its purpose. We left it, to the great sorrow of the whole party, who were grieved to part with a companion which had made the whole distance from St. Louis, and commanded respect for us on some critical occasions, and which might be needed for the same purpose again.

January 30.—Our guide, who was a young man, joined us this morn.

ing; and, lea which imraed ling ground. straw buts; a the whites he our late start tom, where t long grass to lows, groves easterly direct the gap wher

January 31 ridge being twelve or four to snow thick usual seanty of left us, excep dieary; and, to go forward difficult. Tra said would co shivering in him any longe a hut near by tighly rolled u In the course and about dar timbered with abundance of before us, in d stretched the while above i fied was the co tain, which on had made a fo the road. U; we had lost no river, and an

We had now
We had so
nearly naked
dition to hows
rabbits. The
ground by sli
hemp, very m
Indians of th
fear, and scatt
their astonish
about a dozen
one of the fire

We gathere held this ever ch were shown erred with each ew their hands how the depth; h. They made a lower range, day's travel, we ain; and to that to have a conde of the moun. of twelve men ne other waters. en, they said, it elieve that this whom I know to erior of the Bawards of twenty ition was the bay iver; and Walk. to the southward the Buenaven-, until, like me, otly to the right,

n, animated with bat people.
It supply of pine r pleasant flavor e of provisions, ock was in peas, iment. We had gar, which I re-

nave fish in their emainder of the t winter subsisttural storehouse a whole people

nt, but encamped ney had not sued, and where it d, in anticipation he inevitable desired to leave it. French for the thad come with a companion commanded represeded for the

d us this morn.

ing; and, leaving our encampment late in the day, we descended the rivef, which immediately opened out into a broad valley, furnishing good travef-ling ground. In a short distance we passed the village, a collection of straw huts; and a few miles below, the guide pointed out the place where the whites had been encamped before they entered the mountain. With our late start we made but ten miles, and encamped on the low river bottom, where there was no snow, but a great deal of ice; and we cut piles of long grass to lay under our blankets, and fires were made of large dry willows, groves of which wooded the stream. The river took here a northeasterly direction, and through a spur from the mountains on the left was

the gap where we were to pass the next day. January 31 .-- We took our way over a gently rising ground, the dividing ridge being tolerably low; and travelling easily along a broad trail, in twelve or fourteen miles reached the upper part of the pass, when it began to snow thickly, with very cold weather. The Indians had only the usual scanty covering, and appeared to suffer greatly from the cold. left us, except our guide. Half hidden by the storm, the mountains looked dieary; and, as night began to approach, the guide showed great reluctance to go forward. I placed him between two rifles, for the way began to be difficult. Travelling a little farther, we struck a ravine, which the Indian said would conduct us to the river; and as the poor fellow suffered greatly, shivering in the snow which fell upon his naked skin, I would not detain him any longer; and he ran off to the mountain, where he said there was a hut near by. He had kept the blue and scarlet cloth I had given him tighly rolled up, preferring rather to endure the cold than to get them wet. In the course of the afternoon, one of the men had his foot frost bitten; and about dark we had the satisfaction to reach the bottoms of a stream timbered with large trees, among which we found a sheltered cam , with an abundance of such grass as the season afforded for the animals. We saw before us, in descending from the pass, a great continuous range, along which stretched the valley of the river; the lower parts steep, and dark with pines. while above it was hidden in clouds of snow. This we felt instantly satisfied was the central ridge of the Sierra Nevada, the great California mountain, which only now intervened between us and the waters of the bay. We had made a forced march of 26 miles, and three mules had given out on the road. Up to this point, with the exception of two stolen by Indians. we had lost none of the horses which had been brought from the Columbia river, and a number of these were still strong and in tolerably good order. We had now 67 animals in the band.

We had scarcely lighted our fires, when the camp was crowded with nearly naked Indians; some of them were furnished with long nets in addition to bows, and appeared to have been out on the sage hills to hunt rabbits. These nets were perhaps 30 to 40 feet long, kept upright in the ground by slight sticks at intervals, and were made from a kind of wild hemp, very much resembling in manufacture those common among the Indians of the Sacramento valley. They came among us without any fear, and scattered themselves about the fires, mainly occupied in gratifying their astonishment. I was struck by the singular appearance of a row of about a dozen, who were sitting on their haunches perched on a log near one of the fires, with their quick sharp eyes following every motion.

We gathered together a few of the most intelligent of the indians, and held this evening an interesting council. I explained to them my inten-

tions. I told them that we had come from a very far country, having been travelling now nearly a year, and that we were desirous simply to go across the mountain into the country of the other whites. There were two who appeared particularly intelligent—one, a somewhat old man. He told me that, before the snows fell, it was six sleeps to the place where the whites lived, but that now it was impossible to cross the mountain on account of the deep snow; and showing us, as the others had done, that it was over our heads, he urged us strongly to follow the course of the river, which he said would conduct us to a lake in which there were many large fish. There, he said, were many people; there was no snow on the ground: and we might remain there until the spring. From their descriptions, we were enabled to judge that we had encamped on the upper water of the Salmon Trout river. It is hardly necessary to say that our communication was only by signs, as we understood nothing of their language; but they spoke, notwithstanding, rapidly and vehemently, explaining what they considered the folly of our intentions, and urging us to go down to the lake. Tah-ve, a word signifying snow, we very soon learned to know, from its frequent repetition. I told him that the men and the horses were strong. and that we would break a road through the snow; and spreading before him our bales of scarlet cloth, and trinkets, showed him what we would give for a guide. It was necessary to obtain one, if possible; for I had determined here to attempt the passage of the mountain. Pulling a bunch of grass from the ground, after a short discussion among themselves. the old man made us comprehend, that if we could break through the snow, at the end of three days we would come down upon grass, which he showed us would be about six inches high, and where the ground was entirely free. So far, he said, he had been in hunting for elk; but beyond that, (and he closed his eyes) he had seen nothing; but there was one among them who had been to the whites, and, going out of the lodge, he returned with a young man of very intelligent appearance. Here, said he, is a young man who has seen the whites with his own eyes; and he swore, first by the sky, and then by the ground, that what he said was true. With a large present of goods, we prevailed upon this young man to be our guide, and he acquired among us the name Mélo—a word signifying friend, which they used very frequently. He was thinly clad, and nearly barefoot; his moccasins being about worn out. We gave him skins to make a new pair, and to enable him to perform his undertaking to us. The Indians remained in the camp during the night, and we kept the guide and two others to sleep in the lodge with us-Carson lying across the door, and having made them comprehend the use of our fire arms. The snow, which had intermitted in the evening, commenced falling again in the course of the night, and it snowed steadily all day. In the morning I acquainted the men with my decision, and explained to them that necessity required us to make a great effort to clear the mountains. I reminded them of the beautiful valley of the Sacramento, with which they were familiar from the descriptions of Carson, who had been there some fifteen years ago, and who, in our late privations, had delighted us in speaking of its rich pastures and abounding game, and drew a vivid contrast between its summer climate, less than a hundred miles distant, and the falling snow around us. I informed them (and long experience had given them confidence in my observations and good instruments) that almost directly west, and only about 70 miles distant, was the great farming establishment of Captain Sutter-1

gentleman wh country, had I from the heig valley of the in the midst o ful obedience mediately dev effect. Legg resist the col might make b gings, moccas addition to the great and evid clad in green his various pr his tribe had

I have alretallow nor greof our greates Bear river va had now becosion to kill it. looked very a of the camp. which were p

The river wooded with tion, the latit

February 2
was clear and
the Sierra no
rapidly disper
to the icy pin
mediately abo
diately, we co
tributary streat
that our enter

The snow d For this serv horses; each until himself the remaining ing this streat vening ridge huts entirely observation. neighborhood plied them w where we ne banks in abouside, where sufficient bur ry, having been aply to go across e were two who n. He told me here the whites in on account of that it was over river, which he many large fish. on the ground: descriptions, we er water of the · communication quage; but they what they conown to the lake. know, from its ses were strong, d spreading bed him what we f possible ; for I tain. Pulling a ong themselves, rough the snow, grass, which he ground was enbut beyond that, was one among ge, he returned re, said he, is a ; and he swore, was true. With man to be our ignifying friend, nearly barefoot; to make a new The Indiansreand two others loor, and having now, which had ne course of the acquainted the ty required us to em of the beauiar from the ders ago, and who, ich pastures and ummer climate,

round us. I in-

ence in my ob. , and only about

ptain Sutter-a

gentleman who had formerly lived in Missouri, and, emigrating to this muntry, had become the possessor of a principality. I assured them that, from the heights of the mountain before us, we should doubtless see the valley of the Sacramento river, and with one effort place ourselves again in the midst of plenty. The people received this decision with the cheerful obedience which had always characterized them; and the day was immediately devoted to the preparations necessary to enable us to carry it into effect. Leggings, moccasins, clothing-all were put into the best state to resist the cold. Our guide was not neglected. Extremity of suffering might make him desert; we therefore did the best we could for him. Leggings, moccasins, some articles of clothing, and a large green blanket, in addition to the blue and scarlet cloth, were lavished upon him, and to him great and evident contentment. He arrayed himself in all his colors; and, clad in green, blue, and scarlet, he made a gay-looking Indian; and, with his various presents, was probably richer and better clothed than any of his tribe had ever been before.

I have already said that our provisions were very low; we had neither tallow nor grease of any kind remaining, and the want of salt became one of our greatest privations. The poor dog which had been found in the Bear river valley, and which had been a compagnon de voyage ever since. had now become fat, and the mess to which it belonged requested permission to kill it. Leave was granted. Spread out on the snow, the meat looked very good; and it made a strengthening meal for the greater part of the camp. Indians brought in two or three rabbits during the day.

which were purchased from them.

The river was 40 to 70 feet wide, and now entirely frozen over. It was wooded with large cottonwood, willow, and grain de bouf. By observa-

tion, the latitude of this encampment was 38° 37' 18".

February 2.—It had ceased snowing, and this morning the lower air was clear and frosty; and six or seven thousand feet above, the peaks of the Sierra now and then appeared among the rolling clouds, which were rapidly dispersing before the sun. Our Indian shook his head as he pointed to the icy pinnacles, shooting high up into the sky, and seeming almost immediately above us. Crossing the river on the ice, and leaving it immediately, we commenced the ascent of the mountain along the valley of a tributary stream. The people were unusually silent; for every man knew

that our enterprise was hazardous, and the issue doubtful. The snow deepened rapidly, and it soon became necessary to break a road. For this service, a party of ten was formed, mounted on the strongest horses; each man in succession opening the road on foot, or on horseback, until himself and his horse became fatigued, when he stepped aside; and, the remaining number passing ahead, he took his station in the rear. Leaving this stream, and pursuing a very direct course, we passed over an intervening ridge to the river we had left. On the way we passed two low huts entirely covered with snow, which might very easily have escaped observation. A family was living in each; and the only trail I saw in the neighborhood was from the door hole to a nut-pine tree near, which supplied them with food and fuel. We found two similar huts on the creek where we next arrived; and, travelling a little higher up, encamped on its banks in about four feet depth of snow. Carson found near, an open hill side, where the wind and the sun had melted the snow, leaving exposed sufficient bunch grass for the animals to-night.

The nut pines were now giving way to heavy timber, and there were some immense pines on the bottom, around the roots of which the sun had melted away the snow; and here we made our camps and built huge fires. To-day we had travelled sixteen miles, and our elevation above the sea was 6.760 feet.

February 3.—Turning our faces directly towards the main chain, we ascended an open hollow along a small tributary to the river, which, according to the Indians, issues from a mountain to the south. The snow was so deep in the hollow, that we were obliged to travel along the steep hill sides, and over spurs, where wind and sun had in places lessened the snow, and where the grass, which appeared to be in good quality along the sides of the mountains, was exposed. We opened our road in the same way as yesterday, but made only seven miles; and encamped by some springs at the foot of a high and steep hill, by which the hollow ascended to another basin in the mountain. The little stream below was entirely buried in snow. The springs were shaded by the boughs of a lofty cedar, which here made its first appearance; the usual height was 120 to 130 feet, and one that was measured near by was 6 feet in diameter.

There being no grass exposed here, the horses were sent back to that which we had seen a few miles below. We occupied the remainder of the day in beating down a road to the foot of the hill, a mile or two distant; the snow being beaten down when moist, in the warm part of the day, and then hard frozen at night, made a foundation that would bear the weight of the animals the next morning. During the day several Indians joined us on snow shoes. These were made of a circular hoop, about a foot in diameter, the interior space being filled with an open network of bark.

February 4.—I went ahead early with two or three men, each with a led horse, to break the road. We were obliged to abandon the hollow entirely, and work along the mountain side, which was very steep, and the snow covered with an icy crust. We cut a footing as we advanced, and trampled a road through for the animals; but occasionally one plunged outside the trail, and slided along the field to the bottom, a hundred yards below. Late in the day we reached another bench in the hollow, where, in summer, the stream passed over a small precipice. Here was a short distance of dividing ground between the two ridges, and beyond an open basin, some ten miles across, whose bottom presented a field of snow. At the further or western side rose the middle crest of the mountain, a dark-looking ridge of volcanic rock.

The summit line presented a range of naked peaks, apparently destitute of snow and vegetation; but below, the face of the whole country was covered with timber of extraordinary size. Annexed you are presented with a view of this ridge from a camp on the western side of the basin.

Towards a pass which the guide indicated here, we attempted in the afternoon to force a road; but after a laborious plunging through two or three hundred yards, our best horses gave out, entirely refusing to make any further effort; and, for the time, we were brought to a stand. The guide informed us that we were entering the deep snow, and here began the difficulties of the mountain; and to him, and almost to all, our enterprise seemed hopeless. I returned a short distance back, to the break in the hollow, where I met Mr. Fitzpatrick.

The camp had been all the day occupied in endeavoing to ascend the hill, but only the best horses had succeeded. The animals, generally, not

having sufficiall the line of stores and edutely encar vance, and dithe animals, where they of level grous sheltered by assimilated in feet in diame

To night vof one of the which we spenight was ve A strong with this was one

Two India mediately be perish in the other and a voice, and th words, which

We had no easily comproupon rock—get over the He made us horses would along their sthan ourselv his blanket, said he; "I wouldn't car the cold nig began again

Seated are of the pines group of ver

rebruary
very early.
and seeing h
blankets.
again. He
keeping wit
with this pe

While a point I had deter be used in

The mou

id: there were ich the sun had uilt huge fires, above the sea

r chain, we aswhich, accord. The snow was the steep hill elessened the ality along the id in the same uped by some llow ascended w was entirely a lofty cedar, was 120 to 130

eter. t back to that nainder of the r two distant; f the day, and ar the weight ndians joined bout a foot in ork of bark. each with a he hollow enteep, and the dvanced, and plunged outred yards beow, where, in s a short disd an open baf snow. At

ntain, a darkntly destitute
country was
re presented
f the basin.
ted in the afough two or
sing to make
stand. The
l here began
l, our enterthe break in

o ascend the enerally, not having sufficient strength to bring themselves up without the packs; and all the line of road between this and the springs was strewed with camp stores and equipage, and horses floundering in snow. I therefore immediately encamped on the ground with my own mess, which was in advance, and directed Mr. Fitzpatrick to encamp at the springs, and send all the animals, in charge of Tabeau, with a strong guard, back to the place where they had been pastured the night before. Here was a small spot of level ground, protected on one side by the mountain, and on the other sheltered by a little ridge of rock. It was an open grove of pines, which assimilated in size to the grandeur of the mountain, being frequently six feet in diameter.

To night we had no shelter, but we made a large fire around the trunk of one of the huge pines; and covering the snow with small boughs, on which we spread our blankets, soon made ourselves comfortable. The night was very bright and clear, though the thermometer was only at 10°. A strong wind, which sprang up at sundown, made it intensely cold; and

this was one of the bitterest nights during the journey.

Two Indians joined our party here; and one of them, an old man, immediately began to harangue us, saying that ourselves and animals would perish in the snow; and that if we would go back, he would show us another and a better way across the mountain. He spoke in a very loud voice, and there was a singular repetition of phrases and arrangement of words, which rendered his speech striking, and not unmusical.

We had now begun to understand some words, and, with the aid of signs, easily comprehended the old man's simple ideas. "Bock upon rock—rock upon rock—snow upon snow—snow upon snow," said he; "even if you get over the snow, you will not be able to get down from the mountains." He made us the sign of precipices, and showed us how the feet of the horses would slip, and throw them off from the narrow trails which led along their sides. Our Chinook, who comprehended even more readily than ourselves, and believed our situation hopeless, covered his head with his blanket, and began to weep and lament. "I wanted to see the whites," said he; "I came away from my own people to see the whites, and I wouldn't care to die among them; but here"—and he looked around into the cold night and gloomy forest, and, drawing his blanket over his head, began again to lament.

Seated around the tree, the fire illuminating the rocks and the tall bolls of the pines round about, and the old Indian haranguing, we presented a group of very serious faces.

February 5.—The night had been too cold to sleep, and we were up very early. Our guide was standing by the fire with all his finery on; and seeing him shiver in the cold, I threw on his shoulders one of my blankets. We missed him a few minutes afterwards, and never saw him again. He had deserted. His bad faith and treachery were in perfect keeping with the estimate of Indian character, which a long intercourse with this people had gradually forced upon my mind.

While a portion of the camp were occupied in bringing up the baggage to this point, the remainder were busied in making sledges and snow shoes. I had determined to explore the mountain ahead, and the sledges were to

be used in transporting the baggage.

The mountains here consisted wholly of a white micaceous granite.

The day was perfectly clear, and, while the sun was in the sky, warm and pleasant.

By observation, our latitude was 38° 42' 26"; and elevation, by the

boiling point, 7,400 feet.

February 6 .- Accompanied by Mr. Fitzpatrick, I sat out to-day with a reconnoitring party, on snow shoes. We marched all in single file, tramp. ling the snow as heavily as we could. Crossing the open basin, in a march of about ten miles we reached the top of one of the peaks, to the left of the pass indicated by our guide. Far below us, dimmed by the distance, was a large snowless valley, bounded on the western side, at the distance of about a hundred miles, by a low range of mountains, which Carson recognised with delight as the mountains bordering the coast. "There," said he, "is the little mountain—it is 15 years ago since I saw it; but I am just as sure as if I had seen it yesterday." Between us, then, and this low coast range, was the valley of the Sacramento; and no one who had not accompanied us through the incidents of our life for the last few months could realise the delight with which at last we looked down upon it. At the distance of apparently 30 miles beyond us were distinguished spots of prairie; and a dark line, which could be traced with the glass, was inagined to be the course of the river; but we were evidently at a great height above the valley, and between us and the plains extended miles of snowy fields and broken ridges of pine-covered mountains.

It was late in the day when we turned towards the camp; and it grew rapidly cold as it drew towards night. One of the men became fatigued, and his feet began to freeze, and, building a fire in the trunk of a dry old cedar, Mr. Fitzpatrick remained with him until his clothes could be dried, and he was in a condition to come on. After a day's march of 20 miles, we straggled into camp, one after another, at night fall; the greater number excessively fatigued, only two of the party having ever travelled on

snow shoes before.

All our energies were now directed to getting our animals across the snow; and it was supposed that, after all the baggage had been drawn with the sleighs over the trail we had made, it would be sufficiently hard to bear our animals. At several places, between this point and the ridge, we had discovered some grassy spots, where the wind and sun had dispersed the snow from the sides of the hills, and these were to form resting places to support the animals for a night in their passage across. On our way across, we had set on fire several broken stumps, and dried trees, to make holes in the snow for the camps. Its general depth was 5 feet; but we passed over places where it was 20 feet deep, as shown by the trees.

With one party drawing sleighs loaded with baggage, I advanced to day about four miles along the trail, and encamped at the first grassy spot, where we expected to bring our horses. Mr. Fitzpatrick, with another party, remained behind, to form an intermediate station between us and the animals.

February 8.—The night has been extremely cold; but perfectly still, and beautifully clear. Before the sun appeared this morning, the thermometer was 3° below zero; 1° higher, when his rays struck the lofty peaks; and 0° when they reached our camp.

Scenery and weather, combined, must render these mountains beautiful in summer; the purity and deep-blue color of the sky are singularly beautiful; the days are sunny and hright, and even warm in the noon hours; and if we could be free from the many anxieties that oppress us, even now

we would be Sleighs arriv here, we cor a long hill or

Bernier at higher peak, already seen being fatigue in the SSW road, I sent to for the anima bot, and Care

Elevation
February
a gale, and c
was covered.
the weather
bedding of th
men are become

February 1
patrick; and
gage, we had
head of the h
large trees ha
melted away,

The wind a dark in the sea noble appear 130 feet, and here I see for nificent trees. as 8 feet in capers rapidly seen any high broken off by (pinus colored trees, no times a diameter from those of

The elevation of 1,000 fe and still we a of snow, and animals two of This ridge is ture; over the are in many

Putting on ahead. The many of the black silk har the sky, warm

evation, by the

it to-day with a igle file, tramp. sin, in a march s, to the left of y the distance. at the distance which Carson st. "There," I saw it; but l , then, and this o one who had ast few months n upon it. At uished spots of glass, was imntly at a great xtended miles

ns.

came fatigued,

k of a dry old

could be dried,

h of 20 miles,

greater num
r travelled on

als across the en drawn with iently hard to the ridge, we had dispersed resting places. On our way trees, to melt feet; but we he trees. vanced to day y spot, where

her party, re-

d the animals. perfectly still,

ng, the therick the lofty

ains beautiful gularly beaunoon hours; us, even now we would be delighted here; but our provisions are getting fearfully scant. Sleighs arrived with baggage about 10 o'clock; and leaving a portion of it here, we continued on for a mile and a half, and encamped at the foot of a long hill on this side of the open bottom.

Bernier and Godey, who yesterday morning had been sent to ascend a higher peak, got in, hungry and fatigued. They confirmed what we had already seen. Two other sleighs arrived in the afternoon; and the men being fatigued, I gave them all tea and sugar. Snow clouds began to rise in the SSW.; and, apprehensive of a storm, which would destroy our road, I sent the people back to Mr. Fitzpatrick, with directions to send for the animals in the morning. With me remained M. Preuss, Mr. Talbot, and Carson, with Jacob.

Elevation of the camp, by the boiling point, is 7,920 feet.

February 9.—During the night the weather changed, the wind rising to a gale, and commencing to snow before daylight; before morning the trail was covered. We remained quiet in camp all day, in the course of which the weather improved. Four sleighs arrived toward evening, with the bedding of the men. We suffer much from the want of salt; and all the men are becoming weak from insufficient food.

February 10.—Taplin was sent back with a few men to assist Mr. Fitzpatrick; and continuing on with these sleighs carrying a part of the baggage, we had the satisfaction to encamp within two and a halt miles of the head of the hollow, and at the foot of the last mountain ridge. Here two large trees had been set on fire, and in the holes, where the snow had been melted away, we found a comfortable camp.

The wind kept the air filled with snow during the dar; the sky was very dark in the southwest, though elsewhere very clear. The forest here has a noble appearance: the tall cedar is abundant; its greatest height being 130 feet, and circumference 20, three or four feet above the ground; and here I see for the first time the white pine, of which there are some magnificent trees. Hemlock spruce is among the timber, occasionally as large as 8 feet in diameter four feet above the ground; but, in ascending, it tapers rapidly to less than one foot at the height of 80 feet. I have not seen any higher than 130 feet, and the slight upper part is frequently broken off by the wind. The white spruce is frequent; and the red pine, (pinus colorado of the Mexicans,) which constitutes the beautiful forest along the flanks of the Sierra Nevada to the northward, is here the principal tree, not attaining a greater height than 140 feet, though with sometimes a diameter of 10. Most of these trees appeared to differ slightly from those of the same kind on the other side of the continent.

The elevation of the camp, by the boiling point, is 8,050 feet. We are now 1,000 feet above the level of the South Pass in the Rocky mountains; and still we are not done ascending. The top of a flat ridge near was bare of snow, and very well sprinkled with bunch grass, sufficient to pasture the animals two or three days; and this was to be their main point of support. This ridge is composed of a compact trap, or basalt, of a columnar structure; over the surface are scattered large boulders of porous trap. The hills

are in many places entirely covered with small fragments of volcanic rock. Putting on our snow shoes, we spent the afternoon in exploring a road ahead. The glare of the snow, combined with great fatigue, had rendered many of the people nearly blind; but we were fortunate in having some black silk handkerchiefs, which, worn as veils, very much relieved the eye.

February 11.—High wind continued, and our trail this morning was nearly invisible—here and there indicated by a little ridge of snow. Our situation became tiresome and dreary, requiring a strong exercise of patience and resolution.

In the evening I received a message from Mr. Fitzpatrick, acquainting me with the utter failure of his attempt to get our mules and horses over the snow—the half-hidden trail had proved entirely too slight to support them, and they had broken through, and were plunging about or lying half buried in snow. He was occupied in endeavoring to get them back to his camp; and in the mean time sent to me for further instructions. I wrote to him to and the animals immediately back to their old pastures; and, after having made mauls and shovels, turn in all the strength of his party to open and beat a road through the snow, strengthening it with branches and boughs of the pines.

February 12.—We made mauls, and worked hard at our end of the road all the day. The wind was high, but the sun bright, and the snow thawing. We worked down the face of the hill, to meet the people at the other end. Towards sundown it began to grow cold, and we shouldered our mauls, and trudged back to camp.

February 13.—We continued to labor on the road; and in the course of the day had the satisfaction to see the people working down the face of the opposite hill, about three miles distant. During the morning we had the pleasure of a visit from Mr. Fitzpatrick, with the information that all was going on well. A party of Indians had passed on show shoes, who said they were going to the western side of the mountain after fish. This was an indication that the salmon were coming up the streams; and we could hardly restrain our impatience as we thought of them, and worked with increased vigor.

The meat train did not arrive this evening, and I gave Godey leave to kill our little dog, (Tlamath,) which he prepared in Indian fashion; scorching off the hair, and washing the skin with soap and snow, and then cutting it up into pieces, which were laid on the snow. Shortly afterwards, the sleigh arrived with a supply of horse meat; and we had to night an extraordinary dinner—pea soup, mule, and dog.

February 14.—Annexed is a view of the dividing ridge of the Sierra, taken from this encampment. With Mr. Preuss, I ascended to-day the highest peak to the right; from which we had a beautiful view of a mountain lake at our feet, about fifteen miles in length, and so entirely surrounded by mountains that we could not discover an outlet. We had taken with us a glass; but, though we enjoyed an extended view, the valley was half hidden in mist, as when we had seen it before. Snow could be distinguished on the higher parts of the coast mountains; eastward, as far as the eye could extend, it ranged over a terrible mass of broken snowy mountains, fading off blue in the distance. The rock composing the summit consists of a very coarse dark volcanic conglomerate; the lower parts appeared to be of a slaty structure. The highest trees were a few scattering cedars and aspens. From the immediate foot of the peak, we were two hours in reaching the summit, and one hour and a quarter in descending. The day had been very bright, still, and clear, and spring seems to be advancing rapidly. "While the sun is in the sky, the snow melts rapidly, and gushing springs cover the face of the mountain in all the exposed places; but their surface freezes instantly with the disappearance of the sun.

is morning was e of snow. Our exercise of pa.

ick, acquainting and horses over slight to support out or lying half et them back to instructions. It is old pastures; strength of his thening it with

our end of the t, and the snow et the people at, and we should

nd in the course own the face of norning we had rmation that all now shoes, who ofter fish. This reams; and we em, and worked

Godey leave to ushion; scorch, and then cuttly afterwards, and to-night an

of the Sierra, ded to-day the iew of a mounirely surroundhad taken with ralley was half uld be distinrd, as far as the snowy mounhe summit conparts appeared attering cedars e two hours in ing. The day be advancing y, and gushing ces; but their



from which the s erably good grass down by way of in a deep hollow longitude 120?

lobtained to-ni m made during o 16' 57", and rate February 16 .first grassy hill ; expedition beyon ridges, extending

water of a little of The night was animals, which he over during the to our senses in

We started aga breadth of about below the ice su miles below we b halted to make farther, walking

I was now per Mr. Sutter lived camp at dark. I 57: in: number, :se also, we were ag Some of the hors discovered unex the Indians told tain ; they used i

On the 19th, tl the baggage; and encamped with t of the Pass in t the Dalles of th

The people, w peak to enjoy a The temperat

ment 9,338 feet This was 2,00

and several peal the extremity of scen of a range themselves. T shows that there over a flat count Nevada preven

Thus this Pas of Snowy mour of the South Pa lebtained to-night some observations; and the result from these, and others made during our stay, gives for the latitude 88° 41′ 57″, longitude 120°

25' 57", and rate of the chronometer 25".82.

Rebruary 16.—We had succeeded in getting our animals safely to the first grassy hill; and this morning I started with Jacob on a reconnoiting expedition beyond the mountain. We travelled along the crests of narrow ridges, extending down from the mountain in the direction of the valley, from which the snew was fast melting away. On the open spots was tolerably good grass; and I judged we should succeed in getting the camp down by way of these. Towards sundown we discovered some icy spots in a deep hollow; and, descending the mountain, we encamped on the head water of a little creek, where at last the water found its way to the Pacific.

The night was clear and very long. We heard the cries of some wild animals, which had been attracted by our fire, and a flock of geese passed over during the night. Even these strange sounds had something pleasant

to our senses in this region of sitence and desolution.

We started again early in the morning. The creek acquired a regular breath of about 20 feet; and we soon began to hear the rushing of the water below the ice surface, over which we travelled to avoid the snow; a few miks below we broke through, where the water was several feet deep, and haked to make a fire and dry our clothes. We continued a few miles

farther, walking being very laborious without snow shoes.

I was now perfectly satisfied that we had struck the stream on which Mr. Sutter lived; and, turning about, made a hard push, and reached the tamp at dark. Here we had the pleasure to find all the remaining animals, 57 in number, safely arrived at the grassy hill near the camp; and here, also, we were agreeably surprised with the sight of an abundance of salt. Some of the horse guard had gone to a neighboring hut for pine nuts, and discovered unexpectedly a large cake of very white fine-grained salt, which the indians told them they had brought from the other side of the mountain; they used it to eat with their pine nuts, and readily sold it for goods.

On the 19th, the people were occupied in making a road and bringing up the baggage; and; on the afternoon of the next day, February 20, 1844, we encamped with the animals and all the material of the camp, on the summit of the Pass in the dividing ridge, 1,000 miles by our travelled road from

the Dalles of the Columbia.

The people, who had not yet been to this point, climbed the neighboring peak to enjoy a look at the valley.

The temperature of boiling water gave for the elevation of the encamp-

ment 9,338 feet above the sea.

This was 2,000 feet higher than the South Pass in the Rocky mountains, and several peaks in view rose several thousand feet still higher. Thus, at the extremity of the continent, and near the coast, the phenomenon was seen of a range of mountains still higher than the great Rocky mountains themselves. This extraordinary fact accounts for the Great Basin, and shows that there must be a system of small lakes and rivers here scattered over a flat country, and which the extended and lofty range of the Sierra Nevada prevents from escaping to the Pacific ocean. Latitude 38° 44'; longitude 120° 28'.

Thus this Pass in the Sierra Nevada, which so well deserves its name of Snowy mountain, is eleven degrees west and about four degrees south

of the South Passar's and treat in the second of the

February 21 .- We now considered ourselves victorious over the mov. tain; having only the descent before us, and the valley under our eyes, we felt strong hope that we should force our way down. But this was a case in which the descent was not facile. Still deep fields of snow lay between and there was a large intervening space of rough-looking mountains, through which we had yet to wind our way. Carson roused me this morning with an early fire, and we were all up long before day, in order to pass the snow fields before the sun should render the crust soft. We enjoyed this morn. ing a scene, at sunrise, which even here was unusually glorious and beautiful. Immediately above the eastern mountains was repeated a cloud-formed mass of purple ranges, bordered with bright yellow gold; the peaks shot up into a narrow line of crimson cloud, above which the air was filled with a greenish orange; and over all was the singular beauty of the blue sky. Passing along a ridge which commanded the lake on our right, of which we began to discover an outlet through a chasm on the west, we passed over alternating open ground and hard-crusted snow fields which support. ed the animals, and encamped on the ridge after a journey of 6 miles. The grass was better than we had yet seen, and we were encamped in a clump of trees twenty or thirty feet high, resembling white pine. With the exception of these small clumps, the ridges were bare; and, where the snow found the support of the trees, the wind had blown it up into banks ten or fifteen feet high. It required much care to hunt out a practicable way, as the most open places frequently led to impassable banks.

We had hard and doubtful labor yet before us, as the snow appeared to be heavier where the timber began further down, with few open spots. Ascending a height, we traced out the best line we could discover for the next day's march, and had at least the consolation to see that the mountain descended rapidly. The day had been one of April; gusty, with a few occasional flakes of snow; which, in the afternoon, enveloped the upper mountain in clouds. We watched them anxiously, as now we dreaded snow storm. Shortly afterwards we heard the roll of thunder, and, looking towards the valley, found it all enveloped in a thunder storm. For us, as connected with the idea of summer, it had a singular charm; and we watch ed its progress with excited feelings until nearly sunset, when the sky cleared off brightly, and we saw a shining line of water directing its course to wards another, a broader and larger sheet. We knew that these could be no other than the Sacramento and the bay of San Francisco; but, after our long wandering in rugged mountains, where so frequently we had met with disappointments, and where the crossing of every ridge displayed some unknown lake or river, we were yet almost afraid to believe that we were at last to escape into the genial country of which we had heard so many glowing descriptions, and dreaded again to find some vast interior lake, whose bitter waters would bring us disappointment. On the southern shore of what appeared to be the bay could be traced the gleaming line where entered another large stream; and again the Buenaventura rose up in our

minds.

Carson had entered the valley along the southern side of the bay, and re-

membered perfectly to have crossed the mouth of a very large stream, which they had been obliged to raft; but the country then was so entirely covered with water from snow and rain, that he had been able to form no

correct impression of watercourses.

We had the satisfaction to know that at least there were people below.

Fires were li ours; and the camp. They ber of some of day after day that had been the bay, 80 m Among the

flax. To nig
February 2
vantage of th
to-day occurr
out the colder
the hard crus
much labor at
us a handsom
snow field 10
across; and er
again the pros
mule—now o

We satisfie tween two ra encamped pro descending.

We continued beautiful blue could scarcely the sea, we halermo, while

The elevat February 2 ridges by the the mountain forded us a cl with snow an our way, tore misfortune to not keep our mauls were i ahead with C river which a place wher sole of my me river. It wa rent, and Car an icy bath. in the fall, b after we had We afterwar lined the ba

Using our the creck in over the mov .. ler our eyes, we t this was a case ow lay between, untains, through is morning with o pass the snow joyed this mornrious and beautida cloud-formed ; the peaks shot r was filled with of the blue sky. right, of which west, we passed which support. of 6 miles. The oped in a clump With the excep-

the snow found ks ten or fifteen

ble way, as the

ow appeared to ew open spots. discover for the at the mountain , with a few ocoped the upper w we dreaded a er, and, looking rm. For us, as ; and we watch. n the sky clearng its course tot these could be ; but, after our re had met with layed some unthat we were at heard so many st interior lake, southern shore ing line where rose up in our

the bay, and rey large stream, was so entirely able to form no

people below.

Fires were lit up in the valley just at night, appearing to be in answer to ours; and these signs of life renewed, in some measure, the gayety of the camp. They appeared so near, that we judged them to be among the timber of some of the neighboring ridges; but, having them constantly in view day after day, and night after night, we afterwards found them to be fires that had been kindled by the Indians among the tulares, on the shore of the bay, 80 miles distant:

Among the very few plants that appeared here, was the common blue

flax. To night, a mule was killed for food.

February 22.—Our breakfast was over long before day. We took advantage of the coolness of the early morning to get over the snow, which to-day occurred in very deep banks among the timber; but we searched out the coldest places, and the animals passed successfully with their loads the hard crust. Now and then, the delay of making a road occasioned much labor and loss of time. In the after part of the day, we saw before us a handsome grassy ridge point; and, making a desperate push over a snow field 10 to 15 feet deep, we happily succeeded in getting the camp across; and encamped on the ridge, after a march of three miles. We had again the prospect of a thunder storm below; and to-night we killed another mule—now our only resource from starvation.

We satisfied ourselves during the day that the lake had an outlet between two ranges on the right; and with this, the creek on which I had encamped probably effected a junction below. Between these, we were

descending.

We continued to enjoy the same delightful weather; the sky of the same beautiful blue, and such a sunset and surrise as on our Atlantic coast we could scarcely imagine. And here among the mountains, 9,000 set above the sea, we have the deep-blue sky and sunny climate of Smyrna and Palermo, which a little map before me shows are in the same latitude.

The elevation above the sea, by the boiling point, is 8,565 feet.

February 23.—This was our most difficult day: we were forced off the ridges by the quantity of snow among the timber, and obliged to take to the mountain sides, where, occasionally, rocks and a southern exposure afforded us a chance to scramble along. But these were steep, and slippery with snow and ice; and the tough evergreens of the mountain impeded our way, tore our skins, and exhausted our patience. Some of us had the misfortune to wear moccasins with parfleche soles, so slippery that we could not keep our feet, and generally crawled across the snow beds. Axes and mauls were necessary to-day, to make a road through the snow. Going ahead with Carson to reconnoitre the road, we reached in the afternoon the river which made the outlet of the lake. Carson sprang over, clear across a place where the stream was compressed among rocks, but the parflecte sole of my moccasin glanced from the icy rock, and precipitated me into the river. It was some few seconds before I could recover myself in the eurrent, and Carson, thinking me hurt, jumped in after me, and we both had an icy bath. We tried to search a while for my gun, which had been lost in the fall, but the cold drove us out; and making a large fire on the bank, after we had partially dried ourselves we went back to meet the camp. We afterwards found that the gun had been slung under the ice which lined the banks of the creek.

Using our old plan of breaking the road with alternate horses, we reached the creck in the evening, and encamped on a dry open place in the ravine.

Another branch, which we had followed, here comes in on the left; and from this point the mountain wall, on which we had travelled to day, faces to the south along the right, bank of the river, where the sun appears to have melted the snow; but the opposite ridge is entirely covered. Here, among the pines, the hill side produces but little grass—barely sufficient to keep life in the animals. We had the pleasure to be rained upon this afternoon; and grass was now our greatest solicitude. Many of the mea looked badly; and some this evening were giving out.

February 24. We rose at three in the morning, for an astronomical observation, and obtained for the place a latitude of 38° 46′ 58"; lon jude 120° 34′ 20". The sky was clear and pure, with a sharp wind from the

northeast, and the thermometer 2° below the freezing point.

We continued down the south face of the mountain; our road leading over dry ground, we were able to avoid the snow almost entirely. In the course of the morning, we struck a foot path, which we were generally able to keep; and the ground was soft to our animals' feet, being sandy or covered with mould. Green grass began to make its appearance, and occasionally we passed a hill seatteringly covered with it. The character of the forest continued the same; and, among the trees, the pine with sharp leaves and very large cones was abundant, some of them being noble trees. We measured one that had 10 feet diameter, though the height was not more than 130 feet. All along, the river was a roaring torrent, its fall very great; and, descending with a rapidity to which we had long been strangers, to our great pleasure oak trees appeared on the ridge, and som became very frequent; on these I remarked unusually great quantities of mistletoe. Rushes began to make their appearance; and at a small creek where they were abundant, one of the messes was left with the westest horses, while we continued on.

The opposite mountain side was very steep and continuous—unbroken by "avines, and covered with pines and snow; while on the side we were travelling, innumerable rivulets poured down from the ridge. Continuing on, we halted a moment at one of these rivulets, to admire some beautiful evergreen trees, resembling live oak, which shaded the little stream. They were forty to fifty feet high, and two in diameter, with a uniform tuited top; and the summer green of their beautiful foliage, with the singing birds, and the sweet summer wind which was whirling about the dry oak leaves, nearly intoxicated us with delight; and we hurrled on, filled with excitement, to escape entirely from the horrid region of inhospitable snow, to the

perpetual spring of the Sacramento.

When we had travelled about ten miles, the valley opened a little tom oak and pine bottom, through which ran rivulets closely bordered with rushes, on which our half-starved horses fell with avidity; and here we made our encampment. Here the roaring torrent has already become a river, and we had descended to an elevation of 3,864 fect.

Along our road to-day the rock was a white granite, which appears to constitute the upper part of the mountains on both the eastern and western

slopes while between, the central is a volcanic rock.

Another horse was killed to-night, for food.

February 25.—Believing that the difficulties of the road were passed, and leaving Mr. Fitzpatrick to follow slowly, as the condition of the animals required, I started ahead this morning with a party of eight, consisting (with myself) of Mr. Preuss and Mr. Talbot, Carson, Derosier, Towns,

Proue, and Jac tention was to and return to n

Continuing of through a narriwe made twelf a fishing place ciduous foliage hill near by, we tufts which I here; and I steem, enjoying unaccustomed

The forest v of the pines, h abounded, and the ground. mate. We for

February 26 cither hand in river narrowly our horses.

west.

It rained her to the heights spur between right. Here voccurred sudd gilia.

The curren large boulders to find a ford but a few strain, looked v

February 2 which we creexposure, was our last encat and occasions clear. We enthe opposite

We had w was boiled in people.

Below, proceeded by a become very elling here very elling here very elling here very and from the bad seen; becap up, an with the paras the day a

n on the left; and lled to day, faces a sun appears to covered. Here, -baraly sufficient rainer upon this Many of the mea

astronomical ob-5' 58"; lon itude p wind from the oint.

our road leading entirely. In the re generally able generally able generally able generally able generally or coverce, and occasion-character of the pine with sharp eing noble trees, a height was not getorrent, its fall had long been erridge, and soon eat quantities of at a small creek with the weakest

uous—unbroken he side we were lge. Continuing e some beautiful le stream. They iform tufted top; nging birds, and dry; oak leaves, led with exciteble snow, totte

bordered with ; and here we eady become a

hich appears to ern and western

d were passed, tion of the anif eight, consisterosier, Towns, Proue, and Jacob. We took with us some of the best animals, and my intention was to proceed as rapidly as possible to the house of Mr. Sutter, and return to meet the party with a supply of provisions and fresh animals.

Continuing down the river, which pursued a very direct westerly course through a narrow valley, with only a very slight and narrow bottom land, we made twelve miles, and encamped at some old Indian huts, apparently a fishing place on the river. The bottom was covered with trees of deciduous foliage, and overgrown with vines and rushes. On a bench of the hill near by, was a field of fresh green grass, six inches long in some of the tufts which I had the curiosity to measure. The animals were driven here; and I spent part of the afternoon sitting on a large rock among them, enjoying the pauseless rapidity with which they luxuriated in the unaccustomed food.

The forest was imposing to day in the magnificence of the trees: some of the pines, bearing large cones, were 10 feet in diameter; cedars also abounded, and we measured one 28½ feet in circumference four feet from the ground. This noble tree seemed here to be in its proper soil and climate. We found it on both sides of the Sierra, but most abundant on the west.

February 26.—We continued to follow the stream, the mountains on either hand increasing in height as we descended, and shutting up the river narrowly in precipices, along which we had great difficulty to get our horses.

It rained heavily during the afternoon, and we were forced off the river to the heights above; whence we descended, at night-fall, the point of a spur between the river and a fork of nearly equal size, coming in from the right. Here we saw, on the lower hills, the first flowers in bloom, which occurred suddenly, and in considerable quantity; one of them a species of gilia.

The current in both streams (rather torrents than rivers) was broken by large boulders. It was late, and the animals fatigued; and not succeeding to find a ford immediately, we encamped, although the hill side afforded but a few stray bunches of grass, and the horses, standing about in the rain, looked very miserable.

February 27.—We succeeded in fording the stream, and made a trail by which we crossed the point of the opposite hill, which, on the southern exposure, was prettily covered with green grass, and we halted a mile from our last encampment. The river was only about sixty feet wide, but rapid, and occasionally deep, foaming among boulders, and the water beautifully clear. We encamped on the hill slope, as there was no bottom level, and the opposite ridge is continuous, affording no streams.

We had with us a large kettle; and a mule being killed here, his head was boiled in it for several hours, and made a passable soup for famished

Below, precipices on the river forced us to the heights, which we ascended by a steep spur 2,000 feet high. My favorite horse, Proveau, had become very weak, and wasscarcely able to bring himself to the top. Travelling here was good, except in crossing the ravines, which were narrow, steep, and frequent. We caught a glimpse of a deer, the first animal we had seen; but did not succeed in approaching him. Proveau could not keep up, and I left Jacob to bring him on, being obliged to press forward with the party, as there was no grass in the forest. We grew very anxious as the day advanced and no grass appeared, for the lives of cur animals

depended on finding it to night. They were in just such a condition that grass and repose for the night enabled them to get on the next day. Every hour we had been expecting a see open out before us the valley, which, from the mountain above, seemed almost at our feet. A new and singular shrub, which had made its appearance since crossing the mountain, was very frequent to-day. It branched out near the ground, forming a clump eight to ten feet high, with pale-green leaves of an oval form, and the body and branches had a naked appearance, as if stripped of the bark, which is very smooth and thin, of a chocolate color, contrasting well with the pale green of the leaves. The day was nearly gone; we had made a hard day's march, and found no grass. Towns became light-headed, wandering off into the woods without knowing where he was going, and Jacob brought him back.

Near night-fall we descended into the steep ravine of a handsome creek thirty feet wide, and I was engaged in getting the horses up the opposite hill, when I heard a shout from Carson, who had gone ahead a few hundred yards—"Life yet," said he, as he came up, "life yet; I have found a hill side sprinkled with grass enough for the night." We drove along our horses, and encamped at the place about dark, and there was just room enough to make a place for shelter on the edge of the stream. Three horses were lost to-day—Proveau; a fine young horse from the Columbia, belonging to Charles Towns; and another Indian horse which carried our cooking utensils; the two former gave out, and the latter strayed off into

the woods as we reached the camp.

February 29—We lay shut up in the narrow ravine, and gave the animals a necessary day; and men were sent back after the others. Derosier volunteered to bring up Proveau, to whom he knew I was greatly attached, as he had been my favorite horse on both expeditions. Carson and I climbed one of the nearest mountains; the forest land still extended ahead, and the valley appeared as far as ever. The pack horse was found near the camp, but Derosier did not get in.

March 1.—Derosier did not get in during the night, and leaving him to follow, as no grass remained here, we continued on over the uplands, crossing many small streams, and camped again on the river, having made 6 miles. Here we found the hill side covered (although lightly) with firsh green grass; and from this same forward we found it always improving

and abundant.

We made a pleasant camp on the river hill, where were some beautiful specimens of the chocolate-colored shrub, which were a foot in diameter near the ground, and fifteen to twenty feet high. The opposite ridge runs continuously along, unbreken by streams. We are rapidly descending into the spring, and we are leaving our snowy region far behind; every thing is getting green; butterflies are swarming; numerous bugs are creeping out, wakened from their winter's sleep; and the forest flowers are coming into bloom. Among those which appeared most numerously to-day was dodecatheon dentatum.

We began to be uneasy at Derosier's absence, fearing he might have been bewildered in the woods. Charles Towns, who had not yet recovered his mind, went to swim in the river, as if it were summer, and the stream placid, when it was a cold mountain torrent foaming among rocks. We were happy to see Derosier appear in the evening. He came in, and, sitting down by the fire, began to tell us where he had been. He imagined he had been gone several days, and thought we were still at the camp where

he had left us
appeared that
joined to wea
crazed him.
extremity of
ready to die o
muring or hes

A short dis in precipices, on a bench w grass. In the unaware that arrived, and I pened to him

March 3. along the rive stream below no answer; determined to cable to trave the country in oaks became tree was the live oak ;) and a long slende we now bega of this region two old huts, about was ve sat down for repeated our an answer. when we exp some straggl we had seen deceived on astonishmen old mountain path. Igno cause of une we began to ing out from

great veloci

The bed ha

ning across.

to it. We s

the opposite

still there is

but here, s

the forest h

spring hear

in an old c

a condition that next day. Every Mey, which, from d singular shrub, in, was very frea clump eight to nd the body and k, which is very h the pale green ard day's march. ering off into the rought him back. handsome creek up the opposite head a few hun. ; I have founda drove along our e was just room stream. Three n the Columbia,

nd gave the anihers. Derosier s greatly attach-Carson and I extended ahead, was found near

hich carried our

strayed off into

leaving him to uplands, crosshaving made 6 htly) with fiesh aya improving

some beautiful
out in diameter
usite ridge runs
lescending into
every thing is
ecreeping out,
re coming into
day was dode-

e might have
yet recovered
and the stream
g rocks. We
in, and, sitting
e imagined be
c camp where

he had left us; and we were pained to see that his mind was deranged. It appeared that he had been lost in the mountain, and hunger and fatigue, joined to weakness of body, and fear of perishing in the mountains, had erazed him. The times were severe when stout men lost their minds from extremity of suffering—when horses died—and when mules and horses, ready to die of starvation, were killed for food. Yet there was no murmuring or hesitation.

A short distance below our encampment, the river mountains terminated in precipices, and, after a fatiguing march of only a few miles, we encamped on a bench where there were springs and an abundance of the freshest grass. In the mean time, Mr. Preuss continued on down the river, and, unaware that we had encamped so early in the day, was lost. When night arrived, and he did not come in, we began to understand what had hap-

pened to him; but it was too late to make any search. March 3.—We followed Mr. Preuss's trail for a considerable distance along the river, until we reached a place where he had descended to the stream below and encamped. Here we shouted and fired guns, but received no answer; and we concluded that he had pushed on down the stream. determined to keep out from the river, along which it was nearly impracticable to travel with animals, until it should form a valley. At every step the country improved in beauty; the pines were rapidly disappearing, and oaks became the principal trees of the forest. Among these, the prevailing tree was the evergreen oak, (which, by way of distinction, we shall call the live oak;) and with these, occurred frequently a new species of oak bearing a long slender acorn, from an inch to an inch and a half in length, which we now began to see formed the principal vegetable food of the inhabitants of this region. In a short distance we crossed a little rivulet, where were two old huts, and near by were heaps of acorn hulls. The ground round about was very rich, covered with an exuberant sward of grass; and we sat down for a while in the shade of the oaks, to let the animals feed. We repeated our shouts for Mr. Preuss; and this time we were gratified with an answer. The voice grew rapidly nearer, ascending from the river; but when we expected to see him emerge, it ceased entirely. We had called up some straggling Indian—the first we had met, although for two days back we had seen tracks—who, mistaking us for his fellows, had been only undeceived on getting close up. It would have been pleasant to withes his astonishment; he would not have been more frightened had some of the old mountain spirits they are so much afraid of suddenly appeared in his path. Ignorant of the character of these people, we had now an additional cause of uneasiness in regard to Mr. Preuss; he had no arms with him, and we began to think his chance doubtful. We followed on a trail, still keeping out from the river, and descended to a very large creek, dashing with great velocity over a pre-eminently rocky bed and among large boulders. The bed had sudden breaks, formed by deep holes and ledges of rock running across. Even here, it deserves the name of Rock creek, which we gave to it. We succeeded in fording it, and toiled about three thousand feet up the opposite hill. The mountains now were getting sensibly lower; but still there is no valley on the river, which presents steep and rocky banks; but here, several miles from the river, the country is smooth and grassy; the forest has no undergrowth; and in the open valleys of rivulets, or around spring heads, the low groves of live oak give the appearance of orchards in an old cultivated country. Occasionally we met deer, but had not the

[174] 249

necessary time for hunting. At one of these orchard grounds, we encamped about noon to make an effort for Mr. Preuss. One man took his way along a spur leading into the river, in hope to cross his trail; and another took our own back. Both were volunteers; and to the successful man was promised a pair of pistols—not as a reward, but as a token of gratitude for a service which would free us all from much anxiety.

We had among our few animals a horse which was so much reduced, that, with travelling, even the good grass could not save him; and, having nothing to eat, he was killed this afternoon. He was a good animal, and

had made the journey round from Fort Hall.

Dodecotheon dentatum continued the characteristic plant in flower; and the naked looking shrub already mentioned continued characteristic, beginning to put forth a small white blossom. At evening the men returned, having seen or heard nothing of Mr. Preuss; and I determined to make a hard push down the river the next morning, and get ahead of him.

March 4.—We continued rapidly along on a broad plainly-beaten trail, the mere travelling and breathing the delightful air being a positive enjoy. ment. Our road led along a ridge inclining to the river, and the air and the open grounds were fragrant with flowering shrubs; and in the course of the morning we issued on an open spur, by which we descended directly to the stream. Here the river issues suddenly from the mountains, which hitherto had hemmed it closely in; these now become softer, and change sensibly their character; and at this point commences the most beautiful valley in which we had ever travelled. We hurried to the river, on which we noticed a small sand beach, to which Mr. Preuss would naturally have We found no trace of him, but, instead, were recent tracks of barefooted Indians, and little piles of muscle shells, and old fires where they had roasted the fish. We travelled on over the river grounds, which were undulating, and covered with grass to the river brink. We halted to noon a few miles beyond, always under the shade of the evergreen oaks, which formed open groves on the bottoms.

Continuing our road in the afternoon, we ascended to the uplands, where the river passes round a point of great beauty, and goes through very remarkable dalles, in character resembling those of the Columbia river, and which you will find mentioned on the map annexed. Beyond, we again descended to the bottoms, where we found an Indian village, consisting of two or three huts; we had come upon them suddenly, and the people had evidently just run off. The huts were low and slight, made like beehives in a picture, five or six feet high, and near each was a crate, formed of interlaced branches and grass, in size and shape like a very large hogshead. Each of these contained from six to nine bushels. These were filled with the long acorns already mentioned, and in the huts were several neatly made baskets, containing quantities of the acorns roasted. They were sweet and agreeably flavored, and we supplied ourselves with about half a bushel, leaving one of our shirts, a handkerchief, and some smaller articles, in exchange. The river again entered for a space among hills, and we followed a trail leading across a bend through a handsome hollow behind. Here, while engaged in trying to circumvent a deer, we discovered some Indians on a hill several hundred yards ahead, and gave them a shout, to which they responded by loud and rapid talking and vehement gesticulation, but made no stop, hurrying up the mountain as fast as their legs could carry them. We passed on, and again encamped in a grassy grove.

The abward, Desearch alcat which to aid in this camp

a little bo They had small leal covering lamentati speaking plant, wh was to be the squav we could horses at here also the squar ing our s stand wh good for We en

the assoc

we have shore wa over the water; a lying am day; and probably the hills the camp nothing mined to sary to f tain to fi views of to look t and wall collected it becan must ha ness in was his cipal mo onions, crally it only a p which t

had an

we encamped his way along d another took nan was promgratitude for a

nuch reduced. n; and, having d animal, and

in flower; and teristic, begin. returned, hav. ed to make a of him.

y-beaten trail, ositive enjoy. nd the air and in the course ended directly untains, which r, and change nost beautiful ver, on which naturally have tracks of bare. s where they s, which were ialted to noon u oaks, which

plands, where ough very rebia river, and ond, we again , consisting of re people had like beehives formed of inrge hogshead. ere filled with everal neatly y were sweet half a bushel, rricles, in exwe followed hind. Here, some Indians out, to which izulation, but s could carry

The absence of Mr. Preuss gave me great concern; and, for a large reward, Derosier volunteered to go back on the trail. I directed him to search along the river, travelling upward for the space of a day and a half. at which time I expected he would meet Mr. Fitzpatrick, whom I requested to aid in the search; at all events, he was to go no farther, but return to

this camp, where a cache of provisions was made for him.

Continuing the next day down the river, we discovered three squaws in a little bottom, and surrounded them before they could make their escape. They had large conical baskets, which they were engaged in filling with a small leafy plant (erodium cicularium) just now beginning to bloom, and covering the ground like a sward of grass. These did not make any lamentations, but appeared very much impressed with our appearance, speaking to us only in a whisper, and offering us smaller baskets of the plant, which they signified to us was good to eat, making signs also that it was to be cooked by the fire. We drew out a little cold horse meat, and the squaws made signs to us that the men had gone out after deer, and that we could have some by waiting till they came in. We observed that the horses ate with great avidity the herb which they had been gathering; and here also, for the first time, we saw Indians eat the common grass-one of the squaws pulling several tufts, and eating it with apparent relish. Seeing our surprise, she pointed to the horses; but we could not well understand what she meant, except, perhaps, that what was good for the one was

good for the other.

We encamped in the evening on the shore of the river, at a place where the associated beauties of scenery made so strong an impression on us that we have given it the name of the Beautifu! Camp. The undulating river shore was shaded with the live oaks, which formed a continuous grove over the country, and the same grassy sward extended to the edge of the water; and we made our fires near some large granite masses which were lying among the trees. We had seen several of the acorn caches during the day; and here there were two which were very large, containing each, probably, ten bushels. Towards evening we heard a weak shout among the hills behind, and had the pleasure to see Mr. Preuss descending towards the camp. Like ourselves, he had travelled to-day 25 miles, but had seen nothing of Derosier. Knowing, on the day he was lost, that I was determined to keep the river as much as possible, he had not thought it necessary to follow the trail very closely, but walked on, right and left, certain to find it somewhere along the river, searching places to obtain good views of the country. Towards sunset he climbed down towards the river to look for the camp; but, finding no trail, concluded that we were behind, and walked back until night came on, when, being very much fatigued, he collected drift wood and made a large fire among the rocks. The next day it became more serious, and he encamped again alone, thinking that we must have taken some other course. To go back would have been madness in his weak and starved condition, and onward towards the valley was his only hope, always in expectation of reaching it soon. His principal means of subsistence were a few roots, which the hunters call sweet onions, having very little taste, but a good deal of nutriment, growing generally in rocky ground, and requiring a good deal of labor to g t as he had only a pocket knife. Searching for these, he found a nest I big ants, which he let run on his hand, and stripped them off in his mouth; these had an agreeable acid taste. One of his greatest privations was the want of tobacco; and a Fleasant smoke at evening would have been a relief which only a voyageur could appreciate. He tried the dried leaves of the live oak, knowing that those of other oaks were sometimes used as a substitute; but these were too thick, and would not do. On the 4th he made seven or eight miles, walking slowly along the river, avoiding as much as possible to climb the hills. In little pools he caught some of the smallest kind of frogs, which he swallowed, not so much in the gratification of hunger, as in the hope of obtaining some strength. Scattered along the river were old fire-places, where the Indians had roasted muscles and acorns; but though he searched diligently, he did not there succeed in finding either. He had collected fire wood for the night, when he heard at some distance from the river the barking of what he thought were two dogs, and walked in that direction as quickly as he was able, hoping to find there some Indian hut, but met only two wolves; and, in his disappointment, the gloom of the forest was doubled.

Travelling the next day feebly down the river, he found five or six Indians at the buts of which we have spoken; some were painting themselves black, and others roasting acorns. Being only one man, they did not run off, but received him kindly, and gave him a welcome supply of roasted acorns. He gave them his pocket knife in return, and stretched out his hand to one of the Indians, who did not appear to comprehend the motion, but jumped back, as if he thought he was about to lay hold of him.

They seemed afraid of him, not certain as to what he was.

Travelling on, he came to the place where we had found the squaws. Here he found our fire still burning, and the tracks of the horses. The sight gave him sudden hope and courage; and, following as fast as he

could, joined us at evening.

March 6.—We continued on our road, through the same surpassingly beautiful country, entirely unequalled for the pasturage of stock by any thing we had ever seen. Our horses had now become so strong that they were able to carry us, and we travelled rapidly—over four miles an hour; four of us riding every alternate hour. Every few hundred yards we came upon a little band of deer; but we were too eager to reach the settlement, which we momentarily expected to discover, to halt for any other than a passing shot. In a few hours we reached a large fork, the northern branch of the river, and equal in size to that which we had descended. Together they formed a beautiful stream, 60 to 100 yards wide; which at first, ignorant of the nature of the country through which that river ran, we took to be the Sacramento.

We continued down the right bank of the river, travelling for a while over a wooded upland, where we had the delight to discover tracks of cattie. To the southwest was visible a black column of smoke, which we had frequently noticed in descending, arising from the fires we had seen from the top of the Sierra. From the upland we descended into broad groves on the river, consisting of the evergreen, and a new species of white oak with a large tusted top, and three to six seet in diameter. Among these was no brushwood; and the grassy surface gave to it the appearance of parks in an old settled country. Following the tracks of the horses and cattle in search of people, we discovered a small village of Indians. Some of these had on shirts of civilized manufacture, but were otherwise naked, and we could understand nothing from them; they appeared entirely astonished at

seeing us.

We mad with flowe fornian po green, and among sun on a little rode up, by pearance o place had the river s entirely; into a large shirts and around us, little indiffe no whites made his s quiries, he river of the miles belo among our is applied answered, the people him comm rich man, house. H if we would readily acc fort; and, (a Mr. Sin distance fi and cordia under his ment, whi the mount morning, them. O de los An ed cannot emaciated They had slippery | and were these, wa Fort Hal with whi of the Sa

patrick a

little exe

was a gr

and unw

een a relief
eaves of the
ed as a subtth he made
as much as
the smallest
tion of hunng the river
and acorns;
in finding
ard at some
o dogs, and
o find there
intment, the

e or six Innting themn, they did e supply of d stretched rehend the cold of him.

he squaws. ses. The fast as he

trpassingly
ock by any
ock that they
ock an hour;
ock came
ettlement,
han a passbranch of
Together
first, ignoock, we took

while over cattle. To had frefrom the groves on oak with se was no parks in cattle in e of these , and we

nished at

We made an acorn meal at noon, and hurried on; the valley being gay with flowers, and some of the banks being absolutely golden with the Californian poppy, (eschecholtzia crocea.) Here the grass was smooth and green, and the groves very open; the large oaks throwing a broad shade among sunny spots. Shortly afterwards we gave a shout at the appearance on a little bluff of a neatly built adobe house with glass windows. We rode up, but, to our disappointment, found only Indians. There was no appearance of cultivation, and we could see no cattle, and we supposed the place had been abandoned. We now pressed on more eagerly than ever; the river swept round in a large bend to the right; the hills lowered down entirely; and, gradually entering a broad valley, we came unexpectedly into a large Indian village, where the people looked clean, and wore cotton shirts and various other articles of dress. They immediately crowded around us, and we had the inexpressible delight to find one who spoke a little indifferent Spanish, but who at first confounded us by saying there were no whites in the country; but just then a well-dressed Indian came up, and made his salutations in very well spoken Spanish. In answer to our inquiries, he informed us that we were upon the Rio de los Americanos, (the river of the Americans,) and that it joined the Sacramento river about 10 miles below. Never did a name sound more sweetly! We felt ourselves among our countrymen; for the name of American, in these distant parts, is applied to the citizens of the United States. To our eager inquiries he answered, "I am a vaquero (cow herd) in the service of Capt. Sutter, and the people of this rancheria work for him." Our evident satisfaction made him communicative; and he went on to say that Capt. Sutter was a very rich man, and always glad to see his country people. We asked for his house. He answered, that it was just over the hill before us; and offered, if we would wait a moment, to take his horse and conduct us to it. We readily accepted his civil offer. In a short distance we came in sight of the fort; and, passing on the way the house of a settler on the opposite side, (a Mr. Sinclair,) we forded the river; and in a few miles were met a short distance from the fort by Capt. Sutter himself. He gave us a most frank and cordial reception—conducted us immediately to his residence—and under his hospitable roof we had a night of rest, enjoyment, and refreshment, which none but ourselves could appreciate. But the party left in the mountains with Mr. Fitzpatrick were to be attended to; and the next morning, supplied with fresh horses and provisions, I hurried off to meet them. On the second day we met, a few miles below the forks of the Rio de los Americanos; and a more forlorn and pitiable sight than they presented cannot well be imagined. They were all on foot—each man, weak and emaciated, leading a horse or mule as weak and emaciated as themselves. They had experienced great difficulty in descending the mountains, made slippery by rains and melting snows, and many horses fell over precipices, and were killed; and with some were lost the packs they carried. Among these, was a mule with the plants which we had collected sin a leaving Fort Hall, along a line of 2,000 miles travel. Out of 67 horses and mules with which we commenced crossing the Sierra, only 33 reached the valley of the Sacramento, and they only in a condition to be led along. Mr. Fitzpatrick and his party, travelling more slowly, had been able to make some little exertion at hunting, and had killed a few deer. The scanty supply was a great relief to them; for several had been made sick by the strange and unwholesome food which the preservation of life compelled them to use. We stopped and encamped as soon as we met; and a repast of good beef, excellent bread, and delicious salmon, which I had brought along, were their first relief from the sufferings of the Sierra, and their first introduction to the luxuries of the Sacramento. It required all our philosophy and forbearance to prevent plenty from becoming as hurtful to us now, as scarcity had been before.

The next day, March 8th, we encamped at the junction of the two rivers, the Sacramento and Americanos; and thus found the whole party in the beautiful valley of the Sacramento. It was a convenient place for the camp; and, among other things, was within reach of the wood necessary to make the pack saddles, which we should need on our long journey home, from which we were farther distant now than we were four months before, when from the Dalles of the Columbia we so cheerfully tock up

the homeward line of march.

Captain Sutter emigrated to this country from the western part of Missouri in 1838-'39, and formed the first settlement in the valley, on a large grant of land which he obtained from the Mexican Government. He had. at first, some trouble with the Indians; but, by the occasional exercise of well-timed authority, he has succeeded in converting them into a peaceable and industrious people. The ditches around his extensive wheat fields; the making of the sun-dried bricks, of which his fort is constructed; the ploughing, harrowing, and other agricultural operations, are entirely the work of these Indians, for which they receive a very moderate compensation-principally in shirts, blankets, and other articles of clothing. In the same manner, on application to the chief of a village, he readily obtains as many boys and girls as he has any use for. There were at this time a number of girls at the fort, in training for a future woollen factory; but they were now all busily engaged in constantly watering the gardens, which the unfavorable dryness of the season rendered necessary. The occasional dryness of some seasons, I understood to be the only complaint of the settlers in this fertile valley, as it sometimes renders the crops uncertain. Mr. Sutter was about making arrangements to irrigate his lands by means of the Rio de los Americanos. He had this year sown, and altogether by Indian labor, three hundred fanegas of wheat.

A few years since, the neighboring Russian establishment of Ross, being about to withdraw from the country, sold to him a large number of stock, with agricult and other stores, with a number of pieces of artillery and other munitions of war; for these, a regular yearly payment is made in grain.

The fort is a quadrangular adobe structure, mounting 12 pieces of artillery, (two of them brass,) and capable of admitting a garrison of a thousand men; this, at present, consists of 40 Indians, in uniform—one of whom was always found on duty at the gate. As might naturally be expected, the pieces are not in very good order. The whites in the employment of Capt, Sutter, American, French and German, amount, perhaps, to 30 men. The inner wall is formed into buildings comprising the common quarters, with blacksmith and other workshops; the dwelling house, with a large distillery house, and other buildings, occupying more the centre of the area.

It is built upon a pond-like stream, at times a running creek communicating with the Rio de los Americanos, which enters the Sacramento about two miles below. The latter is here a noble river, about three hundred yards broad, deep and tranquil, with several fathoms of water in the channel, and

east of good ight along, first introphilosophy us now, as

he two rivble party in ace for the I necessary ong journey our months lly tock up

art of Mis, on a large
. He had,
exercise of
a peaceable
heat fields;
cucted; the
entirely the
compensang. In the
y obtains as
this time a
netory; but
the gardens,
y. The ocomplaint of
rops uncer-

Ross, being or of stock, rtillery and de in grain. es of artilof a thoum—one of ally be exin the emount, perprising the dwelling ying more

is lands by

, and alto-

mmunicatabout two dred yards unnel, and




to r, to s-ed lio bin inry est gas 145ous as colur ; Idle hipour oureet ver for ovtes, Ith a unthis the the the iom-) the ttlehad nan, n of vere my.

l obllars if he

par-

with



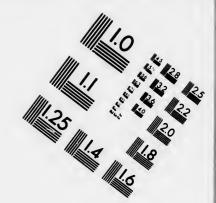
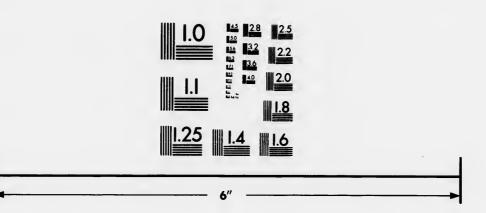


IMAGE EVALUATION TEST TARGET (MT-3)

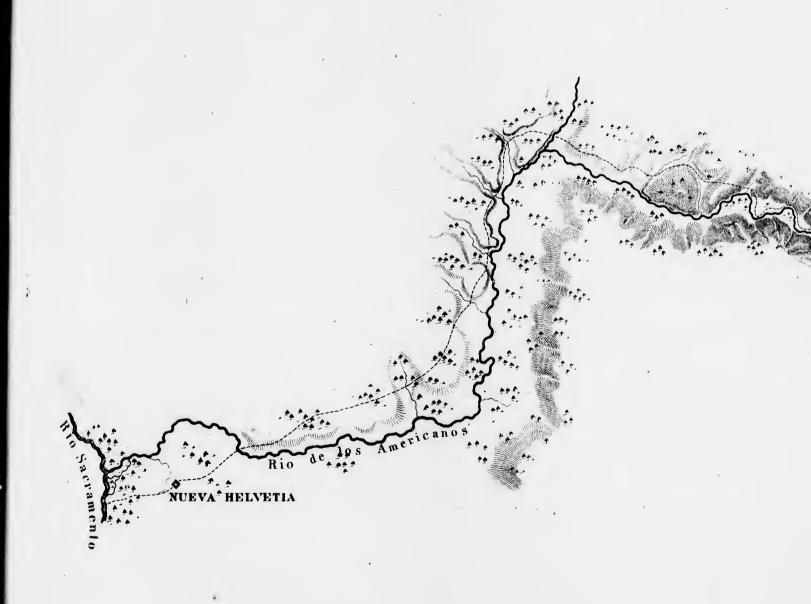


Photographic Sciences Corporation

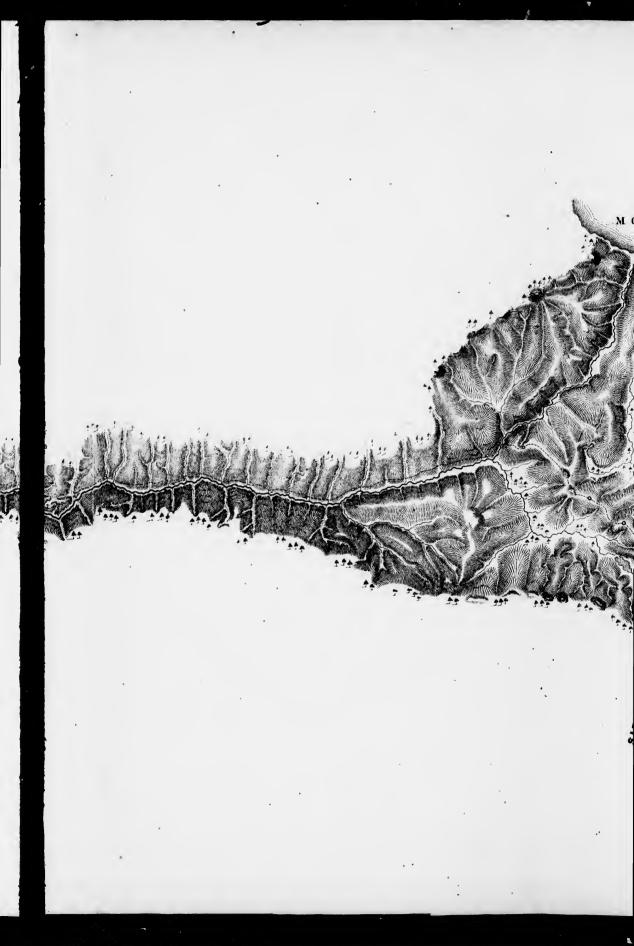
23 WEST MAIN STREET WEBSTER, N.Y. 14580 (716) 872-4503

STATE OF THE STATE











use.
beef,
were
ducti
and f
scarc
Tt
ers, t
the b

ers, t the b camp to m home befor the h

Ca souri grant at firs well-t and is the m ploug work tionsame i many numbe they v which casion the set tain. means gether A fe

other n The lery, (t sand m whom pected, ployme haps, to common house, the cen

about t

with a

It is ing with miles be broad, d

its banks con Capt. Sutter and the othe Fort Vancou

Since his
tablished the
much kindra
de los Amer
lished himse
agricultural
troduce the
reason to be
average pro
for one sow
Señor Valei
tured, 800 f
places, a ve

An impet we were in lected; the the blacksm bitts; and p ments of the

The dela situation red ney, was re with Mr. C Sacramento which he h ernment.

It will be and that he party of 10 tains to the design, and mouth of M Sacraments ettlements mitted his south, and

On the ament of Midischarged and an univery great offered heiself, his gotained for and a half proved as ticularly a their own

its banks continuously timbered. There were two vessels t longing to Capt. Sutter at anchor near the landing—one a large two-masted lighter, and the other a schooner, which was shortly to proceed on a voyage to

Fort Vancouver for a cargo of goods.

Since his arrival, several other persons, principally Americans, have established themselves in the valley. Mr. Sinclair, from whom I experienced much kindness during my stay, is settled a few miles distant, on the Rio de los Americanos. Mr. Coudrois, a gentleman from Germany, has established himself on Feather river, and is associated with Captain Sutter in agricultural pursuits. Among other improvements, they are about to introduce the cultivation of rape seed, (brassica rapus,) which there is every reason to believe is admirably adapted to the climate and soil. The lowest average produce of wheat, as far as we can at present know, is 35 fanegas for one sown; but, as an instance of its fertility, it may be mentioned that Señor Valejo obtained, on a piece of ground where sheep had been pastured, 800 fanegas for eight sown. The produce being different in various places, a very correct idea cannot be formed.

An impetus was given to the active little population by our arrival, as we were in want of every thing. Mules, horses, and cattle, were to be collected; the horse mill was at work day and night, to make sufficient flour; the blacksmith's shop was put in requisition for horse shoes and bridle bitts; and pack saddles, ropes, and bridles, and all the other little equip-

ments of the camp, were again to be provided.

The delay thus occasioned was one of repose and enjoyment, which our situation required, and, anxious as we were to resume our homeward journey, was regretted by no one. In the mean time, I had the pleasure to meet with Mr. Chiles, who was residing at a farm on the other side of the river Sacramento, while engaged in the selection of a place for a settlement, for which he had received the necessary grant of land from the Mexican Government.

It will be remembered that we had parted near the frontier of the States, and that he had subsequently descended the valley of Lewis's fork, with a party of 10 or 12 men, with the intention of crossing the intermediate mountains to the waters of the bay of San Francisco. In the execution of this design, and aided by subsequent information, he left the Columbia at the mouth of *Malheur* river; and, making his way to the head waters of the Sacramento with a part of his company, travelled down that river to the settlements of Nueva Helvetia. The other party, to whom he had committed his wagons, and mill irons and saws, took a course further to the

south, and the wagons and their contents were lost.

On the 22d we made a preparatory move, and encamped near the settlement of Mr. Sinclair, on the left bank of the Rio de los Americanos. I had discharged five of the party: Neal, the blacksmith, (an excellent workman, and an unmarried man, who had done his duty faithfully, and had been of very great service to me,) desired to remain, as strong inducements were offered here to mechanics. Although at considerable inconvenience to myself, his good conduct induced me to comply with his request; and I obtained for him, from Captain Sutter, a present compensation of two dollars and a half per diem, with a promise that it should be increased to five, if he proved as good a workman as had been represented. He was more particularly an agricultural blacksmith. The other men were discharged with their own consent.

T 174 7 248

While we remained at this place, Derosier, one of our best men, whose steady good conduct had won my regard, wandered off from the camp, and

never returned to it again; nor has he since been heard of.

March 24.—We resumed our journey with an ample stock of provisions and a large cavalcade of animals, consisting of 130 horses and mules, and about thirty head of cattle, five of which were milch cows. Mr. Sutter furnished us also with an Indian boy, who had been trained as a vaquero. and who would be serviceable in managing our cavalcade, great part of which were nearly as wild as buffalo; and who was, besides, very anxious to go along with us. Our direct course home was east; but the Sierra would force us south, above five hundred miles of travelling, to a pass at the head of the San Joaquin river. This pass, reported to be good, was discovered by Mr. Joseph Walker, of whom I have already spoken, and whose name it might therefore appropriately bear. To reach it, our course lay along the valley of the San Joaquin—the river on our right, and the lofty wall of the impassable Sierra on the left. From that pass we were to move southeastwardly, having the Sierra then on the right, and reach the "Spanish trail," deviously traced from one watering place to another, which constituted the route of the caravans from Puebla de los Angeles, near the coast of the Pacific, to Santa Fé of New Mexico. From the pass to this treil was 150 miles. Following that trail through a desert, relieved by some fertile plains indicated by the recurrence of the term vegas, until it turned to the right to cross the Colorado, our course would be northeast until we regained the latitude we had lost in arriving at the Eutah lake, and thence to the Rocky mountains at the head of the Arkansas. This conrse of travelling, forced upon us by the structure of the country, would occupy a computed distance of two thousand miles before we reached the head of the Arkansas; not a settlement to be seen upon it; and the names of places along it, all being Spanish or Indian, indicated that it had been but little trod by American Though long, and not free from hardships, this route presented some points of attraction, in tracing the Sierra Nevada—turning the Great Basin, perhaps crossing its rim on the south—completely solving the problem of any river, except the Colorade, from the Rocky mountains on that part of our continent-and seeing the southern extremity of the Great Salt lake, of which the northern part had been examined the year before.

Taking leave of Mr. Sutter, who, with several gentlemen, accompanied us a few miles on our way, we travelled about eighteen miles, and encamped on the Rio de los Cosumnes, a stream receiving its name from the Indians who live in its valley. Our road was through a level country, admirably suited to cultivation, and covered with groves of oak trees, principally the evergreen oak, and a large oak already mentioned, in form like those of the white oak. The weather, which here, at this season, can easily be changed from the summer heat of the valley to the frosty mornings and bright days nearer the mountains, continued delightful for travellers, but unfavorable to the agriculturists, whose crops of wheat began to wear a yellow tinge

from want of rain.

March 25.—We travelled for 28 miles over the same delightful country as yesterday, and halted in a beautiful bottom at the ford of the Rio de los Mukelemnes, receiving its name from another Indian tribe living on the river. The bottoms on the stream are broad, rich, and extremely fertile; and the uplands are shaded with oak groves. A showy lupinus of extraordinary beauty, growing four to five feet in height, and covered with

mikes in bloc

On the 26th tributary to the tween the with open grow there in are great qualin California vine with a sand which, fronground or cli

March 27.with our wild five miles an over a very le separated by I which are fill melting snow surface showi the Joaquin among innum blue-flowering cated that we shrub in thick or four plants feet in circum spikes of flow of natural be flowering gro We continued grove of live we had yet se ground, form

Elk and seve Out road v among this a groves, and o peaks where we came su ford, but the tain snows;

figure, with 1

The Califo

We travel able to find a catch a suffic packed.

Under the

st men, whose the camp, and

of provisions nd mules, and Mr. Sutter as a vaquero, great part of very anxious ut the Sierra g, to a pass at be good, was spoken, and it, our course , and the lofty were to move the "Spanish rich constitutir the coast of trail was 150 fertile plains l to the right regained the to the Rocky elling, forced uted distance kansas; not a it, all being by American esented some Great Basin,

at Salt lake, ompaniedus encampedon Indians who rably suited y the everhose of the be changed bright days unfavorable ellow tinge

problem of

that part of

ful country Rio de los ring on the ely fertile; s of extravered with

mikes in bloom, adorned the banks of the river, and filled the air with a

and grateful perfume.

on the 26th we halted at the Arroyo de las Calaveras, (Skull creek,) a tributary to the San Joaquin—the previous two streams entering the bay between the San Joaquin and Sacramento rivers. This place is beautiful, with open groves ci oak, and a grassy sward beneath, with many plants in bloom; some varieties of which seem to love the shade of the trees, and grow there in close small fields. Near the river, and replacing the grass, are great quantities of ammole, (soap plant,) the leaves of which are used in California for making, among other things, mats for saddle cloths. A vine with a small white flower, (melothria?) called here la yerba buena, and which, from its abundance, gives name to an island and town in the hay, was to-day very frequent on our road—sometimes running on the

ground or climbing the trees.

March 27.—To-day we travelled steadily and rapidly up the valley; for, with our wild animals, any other gait was impossible, and making about five miles an hour. During the earlier part of the day, our ride had been over a very level prairie, or rather a succession of long stretches of prairie, separated by lines and groves of oak timber, growing along dry gullies, which are filled with water in seasons of rain; and, perhaps, also, by the melting snows. Over much of this extent, the vegetation was sparse; the surface showing plainly the action of water, which, in the season of flood, the Joaquin spreads over the valley. About 1 o'clock we came again among innumerable flowers; and a few miles further, fields of the beautiful blue flowering lupine, which seems to love the neighborhood of water, indicated that we were approaching a stream. We here found this beautiful shrub in thickets, some of them being 12 feet in height. Occasionally three or four plants were clustered together, forming a grand bouquet, about 90 feet in circumference, and 10 feet high; the whole summit covered with spikes of flowers, the perfume of which is very sweet and grateful. A lover of natural beauty can imagine with what pleasure we rode among these flowering groves, which filled the air with a light and delicate fragrance. We continued our road for about half a mile, interspersed through an open grove of live oaks, which, in form, were the most symmetrical and beautiful we had yet seen in this country. The ends of their branches rested on the ground, forming somewhat more than a half sphere of very full and regular figure, with leaves apparently smaller than usual.

The Californian poppy, of a rich orange color, was numerous to-day.

Elk and several bands of antelope made their appearance.

Our road was now one continued enjoyment; and it was pleasant, riding among this assemblage of green pastures with varied flowers and scattered groves, and out of the warm green spring, to look at the rocky and snowy peaks where lately we had suffered so much. Emerging from the timber, we came suddenly upon the Stanislaus river, where we hoped to find a ford, but the stream was flowing by, dark and deep, swollen by the mountain snows; its general breadth was about 50 yards.

We travelled about five miles up the river, and encamped without being able to find a ford. Here we made a large cor al, in order to be able to catch a sufficient number of our wild animals to relieve those previously

packed.

Under the shade of the oaks, along the river, I noticed erodium cicutarium in bloom, eight or ten inches high. This is the plant which we had [174] 250

seen the squaws gathering on the Rio de los Americanos. By the inhabitants of the valley, it is highly esteemed for fattening cattle, which appear to be very fond of it. Here, where the soil begins to be sandy, it supplies

to a considerable extent the want of grass.

Desirous, as far as possible, without delay, to include in our examination the San Joaquin river, I returned this morning down the Stanislaus for 17 miles, and again encamped without having found a fording place. After following it for 8 miles further the next morning, and finding ourselves in the vicinity of the San Joaquin, encamped in a handsome oak grove, and, several cattle being killed, we ferried over our baggage in their skins. Here our Indian boy, who probably had not much idea of where he was going, and began to be alarmed at the many streams which we were rapidly putting between him and the village, deserted.

Thirteen head of cattle took a sudden fright, while we were driving them across the river, and galloped off. I remained a day in the endeavor to recover them; but, finding they had taken the trail back to the fort, let them go without further effort. Here we had several days of warm and pleasant

rain, which doubtless saved the crops below.

On the 1st of April, we made 10 miles across a prairie without timber, when we were stopped again by another large river, which is called the Rio de la Merced, (river of our Lady of Mercy.) Here the country had lost its character of extreme fertility, the soil having become more sandy and light; but, for several days past, its beauty had been increased by the additional animation of animal life; and now, it is crowded with bands of elk and wild horses; and along the rivers are frequent fresh tracks of grizzly bear, which are unusually numerous in this country.

Our route had been along the timber of the San Joaquin, generally about

8 miles distant, over a high prairie.

In one of the bands of elk seen to-day, there were about 200; but the larger bands, both of these and wild horses, are generally found on the other side of the river, which, for that reason, I avoided crossing. I had been informed below, that the droves of wild horses were almost invariably found on the western bank of the river; and the danger of losing our animals among them, together with the wish of adding to our reconnoissance the numerous streams which run down from the Sierra, decided me to travel up the eastern bank.

April 2.—The day was occupied in building a boat, and ferrying our baggage across the river; and we encamped on the bank. A large fishing eagle, with white head and tail, was slowly sailing along, looking after salmon; and there were some pretty birds in the timber, with partridges, ducks, and geese innumerable in the neighborhood. We were struck with the tameness of the latter bird at Helvetia, scattered about in flocks near the wheat fields, and eating grass on the prairie; a horseman would ride by

within 30 yards, without disturbing them.

April 3.—To day we touched several times the San Joaquin river—here a fine-looking tranquil stream, with a slight current, and apparently deep. It resembled the Missouri in color, with occasional points of white sand; and its banks, where steep, were a kind of sandy clay; its average width appeared to be about eighty yards. In the bottoms are frequent ponds, where our approach disturbed multitudes of wild fowl, principally geese. Skirting along the timber, we frequently started elk; and large bands were seen during the day, with antelope and wild horses. The low country and

he timber render rening we enca with. On the 1 uring the day b wowth of plants; minded me mud e found a more grass and pea The foliage of t eather is a little e had quite a su April 4 .- Com ise. We ferried oaquin. Elk we e timber. We hich we were u lere the country nd are replaced bout a hundred y ith islands. At ut its navigation owards the river, g around, steer ere good grass, ith immense dro ay at every oper eriver. Latitud April 5 .- Duri licustrine appea urrounding coun ws. Over the elds of tulé (bul e ponds. On the eding to inform thigh water, con e upper part of oughs are very ere elk were fre round us. On c snow appear to ins in the valle nd encamped on titude 36° 49' 1 April 6,-Afte arly halt, under caquin coming of ng our way, as a raft the river; here droves of olumns of smol outhward—prob

ere were stran

By the inhabit. le, which appear sandy, it supplies

our examination Stanislaus for 17 ng place. After ling ourselves in coak grove, and, heir skins. Here re he was going, vere rapidly put.

ere driving them the endeavor to the fort, let them arm and pleasant

e without timber, nich is called the the country had come more sandy increased by the ed with bands of sh tracks of griz-

, generally about

out 200; but the pund on the other ng. I had been invariably found sing our animals connoissance the led me to travel

and ferrying our
A large fishing
looking aftersalwith partridges,
were struck with
ut in flocks near
in would ride by

quin river—here apparently deep, of white sand; s average width frequent ponds, rincipally geese, arge bands were low country and

be timber rendered it difficult to keep the main line of the river; and this raning we encamped on a tributary stream, about five miles from its bouth. On the prairie bordering the San Joaquin bottoms, there occurred using the day but little grass, and in its place was a sparse and dwarf rowth of plants; the soil being sandy, with small bare places and hillocks, minded me much of the Platte bottoms; but, on approaching the timber, found a more luxuriant vegetation; and at our camp was an abundance of grass and pea vines.

The foliage of the oak is getting darker; and every thing, except that the eather is a little cool, shows that spring is rapidly advancing; and to-day

e had quite a summer rain.

April 4 .- Commenced to rain at daylight, but cleared off brightly at sunse. We ferried the river without any difficulty, and continued up the San loaquin. Elk were running in bands over the prairie and in the skirt of he timber. We reached the river again at the mouth of a large slough, hich we were unable to ford, and made a circuit of several miles around. Here the country appears very flat; oak trees have entirely disappeared, nd are replaced by a large willow, nearly equal to it in size. The river is bout a hundred yards in breadth, branching into sloughs, and interspersed ith islands. At this time it appears sufficiently deep for a small steamer, ut its navigation would be broken by shallows at low water. Bearing in owards the river, we were again forced off by another slough; and, passg around, steered towards a clump of trees on the river, and, finding here good grass, encamped. The prairies along the left bank are alive ith immense droves of wild horses; and they had been seen during the lay at every opening through the woods which afforded us a view across heriver. Latitude, by observation, 37° 08' 00"; longitude 120° 45' 22." April 5.—During the earlier part of the day's ride, the country presented lacustrine appearance; the river was deep, and nearly on a level with the prounding country; its banks raised like a levee, and fringed with wilwa. Over the bordering plain were interspersed spots of prairie among elds of tulé (bulrushes,) which in this country are called tulares, and liteponds. On the opposite side, a line of timber was visible, which, acording to information, points out the course of the slough, which, at times thigh water, connects with the San Joaquin river—a large body of water in he upper part of the valley, called the Tulé lakes. The river and all its oughs are very full, and it is probable that the lake is now discharging. fere elk were frequently started, and one was shot out of a band which ran found us. On our left, the Sierra maintains its snowy height, and masses snow appear to descend very low towards the plains; probably the late pins in the valley were snow on the mountains. We travelled 37 miles,

ditude 36° 49' 12".

April 6.—After having travelled 15 miles along the river, we made an arly halt, under the shade of sycamore trees. Here we found the San oaquin coming down from the Sierra with a westerly course, and check-by our way, as all its tributaries had previously done. We had expected or aft the river; but found a good ford, and encamped on the opposite bank, there droves of wild horses were raising clouds of dust on the prairie. Solumns of smoke were visible in the direction of the Tulé lakes to the outhward—probably kindled in the tulares by the Indians, as signals that

nd encamped on the river. Longitude of the camp, 120° 28' 34", and

here were strangers in the valley.

We made, on the 7th, a hard march in a cold chilly rain from mornia until night—the weather so thick that we travelled by compass. This was a traverse from the San Joaquin to the waters of the Tulé lakes, and or road was over a very level prairie country. We saw wolves frequent during the day, prowling about after the young antelope, which cannot revery fast. These were numerous during the day, and two were caught the people.

Late in the afternoon we discovered timber, which was found to groves of oak trees on a dry arroyo. The rain, which had fallen in faquent showers, poured down in a storm at sunset, with a strong win which swept off the clouds, and left a clear sky. Riding on through a timber, about dark we found abundant water in small ponds, 20 to 30 yar in diameter, with clear deep water and sandy beds, bordered with brushes (juncus effusus,) and a tall rush (scirpus lacustris) 12 feet high and surrounded near the margin with willow trees in bloom; among the one which resembled salix myricoides. The oak of the groves was the same already mentioned, with small leaves, in form like those of the white oak, and forming, with the evergreen oak, the characteristic trees of the valley.

April 8.—After a ride of two miles through brush and open groves, we reached a large stream, called the River of the Lake, resembling in size the San Joaquin, and being about 100 yards broad. This is the principal through the Tulé lakes, which collect all the waters in the upper part the valley. While we were searching for a ford, some Indians appeared the opposite bank, and, having discovered that we were not Spanish so diers, showed us the way to a good ford several miles above.

The Indians of the Sierra make frequent descents upon the settlemen west of the Coast Range, which they keep constantly swept of horse among them are many who are called Christian Indians, being refuge from Spanish missions. Several of these incursions occurred while were at Helvetia. Occasionally parties of soldiers follow them across the Coast Range, but never enter the Sierra.

On the opposite side we found some forty or fifty Indians, who had conto meet us from the village below. We made them some small present and invited them to accompany us to our encampment, which, after abothree miles through fine oak groves, we made on the river. We made fort, principally on account of our animals. The Indians brought off skins, and several kinds of fish, and bread made of acorns, to trade. Amothem were several who had come to live among these Indians when the missions were broken up, and who spoke Spanish fluently. They inform us that they were called by the Spaniards mansitos, (tame,) in distinction the wilder tribes of the mountains. They, however, think themselv very insecure, not knowing at what unforeseen moment the sins of the latter may be visited on them. They are dark-skinned, but handsome a intelligent Indians, and live principally on acorns and the roots of the two f which also their huts are made.

By observation, the latitude of the encampment is 36° 24' 50", and lo

gitude 119° 41' 40".

April 9.—For several miles we had very bad travelling over what called rotten ground, in which the horses were frequently up to their knet Making towards a line of timber, we found a small fordable stream, beyout which the country improved, and the grass became excellent; and, crossing

number of dry an a groves, and e nounced our app arer to the easte sses of snow, w the Coast Rang April 10.-To-d ough a country 1, in which seve ening the face o towards the mot den among the ttonwoods, (pop ed vessels of this Several Indians m supper, and c omised not to att April 11 .- A bro Buen camino," (mired about the p ally through a ve e, we should ha sent smooth and ound. Instead of h erodium cicute beauty varied i places which w and three feet aridity; and the llow, oak, or syc In the evening w ticed here in blo mirabilis Jalap April 12.—Alon etation meager. gbborhood of the rse of the day b close of the after into a small lak e, with a stony ssed since leavi l timbered with eral miles, we a s. In greater e and unusual p long the bottom ich made here plica, (Lindley, , and, in its ge

low. It now be

place of salix l

ain from mornio ompass. This will also also ulé lakes, and of wolves frequent , which cannot re two were caughth

n was found to had fallen in from the a strong wing on through the nds, 20 to 30 yar bordered with be tris) 12 feet highloom; among the those of the whiteristic trees of the

d open groves, we mbling in size the is the principal trill the principal trill the upper part of Indians appeared of the mot Spanish so above.

pon the settlemen y swept of horses ans, being refuge occurred while w ow them across th

ians, who had come small present which, after aboriver. We made dians brought out, to trade. Amori Indians when the ty. They informane,) in distinction, think themselvent the sins of the tulper, the sins of the two the soft the traditions.

3° 24' 50", and lo

elling over what ly up to their knee ble stream, beyon llent; and, crossin

pumber of dry and timbered acroyos, we travelled until late through open k groves, and encamped among a collection of streams. These were uning among rushes and willows; and, as usual, flocks of blackbirds pounced our approach to water. We have here approached considerably are to the eastern Sierra, which shows very plainly, still covered with asses of snow, which yesterday and to-day has also appeared abundant the Coast Range.

April 10.—To-day we made another long journey of about forty miles, rough a country uninteresting and flat, with very little grass and a sandy il, in which several branches we crossed had lost their water. In the ening the face of the country became hilly; and, turning a few miles towards the mountains, we found a good encampment on a pretty stream den among the hills, and handsomely timbered, principally with large tionwoods, (populus, differing from any in Michaux's Sylva.) The edvessels of this tree were now just about bursting.

Several Indians came down the river to see us in the evening: we gave em supper, and cautioned them against stealing our horses; which they omised not to attempt.

April 11.-A broad trail along the river here takes out among the hills. Buen camino," (good road,) said one of the Indians, of whom we had quired about the pass; and, following it accordingly, it conducted us beaully through a very broken country, by an excellent way, which, otherse, we should have found extremely bad. Taken separately, the hills tent smooth and graceful outlines, but, together, make bad travelling ound. Instead of grass, the whole face of the country is closely covered the codium cicutarium, here only two or three inches high. Its height beauty varied in a remarkable manner with the locality, being, in many places which we passed during the day, around streams and springs, o and three feet in height. The country had now assumed a character ridity; and the luxuriant green of these little streams, wooded with llow, oak, or sycamore, looked very refreshing among the sandy hills. In the evening we encamped on a large creek, with abundant water. I keed here in bloom, for the first time since leaving the Arkansas waters. mirabilis Jalapa.

dpril 12.—Along our road to-day the country was altogether sandy, and tetation meager. Ephedra occidentalis, which we had first seen in the gloorhood of the Pyramid lake, made its appearance here, and in the use of the day became very abundant, and in large bushes. Towards close of the afternoon, we reached a tolerably large river, which empinto a small lake at the head of the valley; it is about thirty-five yards be, with a stony and gravelly bed, and the swiftest stream we have used since leaving the bay. The bottoms produced no grass, though the limbered with willow and cottonwood; and, after ascending it for etal miles, we made a late encampment on a little bottom, with scanty is In greater part, the vegetation along our road consisted now of eand unusual plants, among which many were entirely new.

long the bottoms were thickets consisting of several varieties of shrubs, ich made here their first appearance; and among these was Garrya plica, (Lindley,) a small tree belonging to a very peculiar natural or, and, in its general appearance, (growing in thickets,) resembling low. It now became common along the streams, frequently supplying place of salix longifolia.

April 13.- The water was low, and a few miles above we forded river at a rapid, and marched in a southeasterly direction over a less broke country. The mountains were now very near, occasionally looming through fog. In a few hours we reached the bottom of a creek without water, over which the sandy beds were dispersed in many branches, h mediately where we struck it, the timber terminated; and below, to the right, it was a broad bed of dry and bare sands. There were many trad of Indians and horses imprinted in the sand, which, with other indication informed us was the creek issuing from the pass, and which on the m we have called Pass creek. We ascended a trail for a few miles along the ereek, and suddenly found a stream of water five feet wide, running wi a lively current, but losing itself almost immediately. This little stress showed plainly the manner in which the mountain waters lose themselve in sand at the eastern foot of the Sierra, leaving only a parched deserta arid plains beyond. The stream enlarged rapidly, and the timber became abundant as we ascended. A new species of pine made its appearant with several kinds of oaks, and a variety of trees; and the country chan ing its appearance suddenly and entirely, we found ourselves again trave ling among the old orchard-like places. Here we selected a delightfule campment in a handsome green oak hollow, where, among the open be of the trees, was an abundant sward of grass and pea vines. In the cre ing a Christian Indian rode into the eamp, well dressed, with long spun and a sombrero, and speaking Spanish fluently. It was an unexpected a parition, and a strange and pleasant sight in this desolate gorge of a mou tain—an Indian face, Spanish costume, jingling spurs, and horse equipp after the Spanish manner. He informed me that he belonged to one off Spanish missions to the south, distant two or three days' ride, and that had obtained from the priests leave to spend a few days with his related in the Sierra. Having seen us enter the pass, he had come down to ri He appeared familiarly acquainted with the country, and gaven definite and clear information in regard to the desert region east of I mountains. I had entered the pass with a strong disposition to vary route, and to travel directly across towards the Great Salt lake, in the vi of obtaining some acquaintance with the interior of the Great Basin, wh pursuing a direct course for the frontier; but his representation, which scribed it as an arid and barren desert, that had repulsed by its sterility the attempts of the Indians to penetrate it, determined me for the presentation to relinquish the plan; and, agreeably to his advice, after crossing Sierra, continue our intended route along its eastern base to the Span trail. By this route, a party of six Indians, who had come from a gr river in the eastern part of the desert to trade with his people, had started on their return. He would himself return the next day to 8 Fernando; and as our roads would be the same for two days, he offer his services to conduct us so far on our way. His offer was gladly accept The fog, which had somewhat interfered with views in the valley, had tirely passed off, and left a clear sky. That which had enveloped us the neighborhood of the pass proceeded evidently from fires kindled and the tulares by Indians living near the lakes, and which were intended, warn those in the mountains that there were strangers in the valley. position was in latitude 35° 17' 12", and longitude 118° 35' 03".

April 14.—Our guide joined us this morning on the trail; and, animin a short distance at an open bottom where the creek forked, we coaling

up the rightand handsom other trees, sycamore diff dentalis of H collected in t with white to air. Gooseb as we passed the air was fi garden; and, covered with Our journey and floral bea just left. Al frowned dow of pleasant se with hummin the screne sp and obtained was the place The distant in had any color Sierra Nevad a little labor, it might be m gitude may be distant. The too troublesor We here le upon them con

occasioned th range of the S broad and ele of Oregon, he range, paralle Coast Range. Francisco bay mento and Sai some points in constantly rep cisco opened base of the Re of Rio Buenas Nevada, in the of the San Joan of the San Fra No river from offy than the of which seen river, it is, in

Sierra Nevada

bove we forded th on over a less broke sionally looming or of a creek withou many branches. In 1; and below, to th ere were many track ith other indication d which on the ma a few miles along the t wide, running wil 7. This little stream aters lose themselve a parched desert an nd the timber becam made its appearance nd the country chang ourselves again trare lected a delightfule among the open bel vines. In the ever ssed, with long spur was an unexpected a olate gorge of a mou s, and horse equippe belonged to one oft days' ride, and that days with his relation ad come down to ri ountry, and gaven ert region east of the disposition to vary t Salt lake, in the vie he Great Basin, whi resentation, which d ulsed by its sterility ed me for the prese ce, after crossing t n base to the Spani ad come from a gre h his people, had ju the next day to 8 r two days, he offer r was gladly accepte in the valley, hade had enveloped us in fires kindled amo hich were intended. rs in the valley. θ

18° 35' 03".

ne trail ; and, amiri

forked, we continu

no the right-hand branch, which was enriched by a profusion of flowers. and handsomely wooded with sycamore, oaks, cottonwood, and willow, with other trees, and some shrubby plants. In its long strings of balls, this sycamore differs from that of the United States, and is the platanus occidentalis of Hooker-a new species, recently described among the plants collected in the voyage of the Sulphur. The cottonwood varied its foliage with white tufts, and the feathery seeds were flying plentifully through the it. Gooseberries, nearly ripe, were very abundant on the mountain; and 18 we passed the dividing grounds, which were not very easy to ascertain. the air was filled with perfume, as if we were entering a highly cultivated garden; and, instead of green, our pathway and the mountain sides were covered with fields of yellow flowers, which here was the prevailing color. Our journey to-day was in the midst of an advanced spring, whose green and floral beauty offered a delightful contrast to the sandy valley we had just left. All the day, snow was in sight on the butt of the mountain, which frowned down upon us on the right; but we beheld it now with feelings of pleasant security, as we rode along between green trees and on flowers, with humming birds and other feathered friends of the traveller enlivening the serene spring air. As we reached the summit of this beautiful pass, and obtained a view into the eastern country, we saw at once that here was the place to take leave of all such pleasant scenes as those around us. The distant mountains were now hald rocks again; and below, the land had any color but green. Taking into consideration the nature of the Sierra Nevada, we found this pass an excellent one for horses; and with alittle labor, or perhaps with a more perfect examination of the localities, it might be made sufficiently practicable for wagons. Its latitude and lonzitude may be considered that of our last encampment, only a few miles distant. The elevation was not taken—our half-wild cavalcade making it to troublesome to halt before night, when once started.

We here left the waters of the bay of San Francisco, and, though forced upon them contrary to my intentions, I cannot regret the necessity which occasioned the deviation. It made me well acquainted with the great range of the Sierra Nevada of the Alta California, and showed that this broad and elevated snowy ridge was a continuation of the Cascade Range of Oregon, between which and the ocean there is still another and a lower range, parallel to the former and to the coast, and which may be called the Coast Range. It also made me well acquainted with the basin of the San Francisco bay, and with the two pretty rivers and their valleys, (the Sacramento and San Joaquin,) which are tributary to that hay; and cleared up some points in geography on which error had long prevailed. It had been constantly represented, as I have already stated, that the bay of San Francisco opened far into the interior, by some river coming down from the base of the Rocky mountains, and upon which supposed stream the name of Rio Buenaventura had been hestowed. Our observations of the Sierra Nevada, in the long distance from the head of the Sacramento to the head of the San Joaquin, and of the valley below it, which collects all the waters of the San Francisco bay, show that this neither is not can be the case. No river from the interior does, or can, cross the Sierra Nevada—itself more lofty than the Rocky mountains; and as to the Buenaventura, the mouth of which seen on the coast gave the idea and the name of the reputed great tirer, it is, in fact, a small stream of no consequence, not only below the Sierra Nevada, but actually below the Coast Range—taking its rise within Γ 174] 256

half a degree of the ocean, running parallel to it for about two degrees, and then falling into the Pacific near Monterey. There is no opening from the bay of San Francisco into the interior of the continent. The two rivers which flow into it are comparatively short, and not perpendicular to the coast, but lateral to it, and having their heads towards Oregon and southern California. They open lines of communication north and south, and not eastwardly; and thus this want of interior communication from the San Francisco bay, now fully ascertained, gives great additional value to the Columbia, which stands alone as the only great river on the Pacific slope of our continent which leads from the ocean to the Rocky mountains, and opens a line of communication from the sea to the valley of the Mis-

issippi.

Four companeros joined our guide at the pass; and two going back at noon, the others continued on in company. Descending from the hills, we reached a country of fine grass, where the erodium cicutarium finally dis. appeared, giving place to an excellent quality of bunch grass. Passing by some springs where there was a rich sward of grass among groves of large black oak, we rode over a plain on which the guide pointed out a spot where a refugee Christian Indian had been killed by a party of soldiers which had unexpectedly penetrated into the mountains. Crossing a low sierra, and descending a hollow where a spring gushed out, we were struck by the sudden appearance of yucca trees, which gave a strange and south. ern character to the country, and suited well with the dry and desert region we were approaching. Associated with the idea of barren sands, their stiff and ungraceful form makes them to the traveller the most repulsive tree in the vegetable kingdom. Following the hollow, we shortly came upon a creek timbered with large black oak, which yet had not put fortha leaf. There was a small rivulet of running water, with good grass.

April 15.—The Indians who had accompanied the guide returned this morning, and I purchased from them a Spanish saddle and long spurs, as reminiscences of the time; and for a few yards of scarlet cloth they gave

me a horse, which afterwards became food for other Indians.

We continued a short distance down the creek, in which our guide informed us that the water very soon disappeared, and turned directly to the southward along the foot of the mountain; the trail on which we rode appearing to describe the eastern limit of travel, where water and grass terminated. Crossing a low spur, which bordered the creek, we descended to a kind of plain among the lower spurs; the desert being in full view on our left, apparently illimitable. A hot mist lay over it to-day, through which it had a white and glistening appearance; here and there a few drylooking buttes and isolated black ridges rose suddenly upon it. "There, said our guide, stretching out his hand towards it, "there are the great llanos, (plains;) no hay agua; no hay zacaté-nada; there is neither water nor grass-nothing; every animal that goes out upon them, dies." It was indeed dismal to look upon, and hard to conceive so great a change in so short a distance. One might travel the world over, without finding a valley more fresh and verdant—more floral and sylvan—more alive with hird and animals-more bounteously watered-than we had left in the San Josquin: here, within a few miles ride, a vast desert plain spread before us, from which the boldest traveller tur ed away in despair.

Directly in front of us, at some distance to the southward, and running out in an easterly direction from the mountains, stretched a sierra, having

at the eastern
by the informa
Our cavalcae
possible to avoi
solitude. Wit
latitude of Mora
a mountain r
two wild ones
mixture of Am
heard at once;
Spanish, and I

composition.
the flanks; a
horned cattle, i
along our drea
belonged to As
We continue

as to all the co

and singular ch a zygophyllace sometimes 10 f is rather a grad substance; and but very agree many varieties for a long dista miles to the sou ing, which we s ing the day, ar of an outlier of we had seen in colored Califor Reaching the to and where the in the mountain to know every reached a sprin ravine, among wheat, with th notice as famili some large har mule with a va hide itself alor By observat

118° 20' 00''.

April 17.—
eral deer broke
vallon lying ne

Buenaventura rounded on the minded us sligh and elder, arou out two degrees, no opening from inent. The two ot perpendicular ards Oregon and north and south, munication from t additional value er on the Pacific locky mountains, alley of the Mis-

o going back at rom the hills, we arium finally distrass. Passing by g groves of large ointed out a spot party of soldiers

Crossing a low t, we were struck trange and southry and desert rearren sands, their e most repulsive we shortly came ad not put fortha good grass.

ide returned this nd long spurs, as t cloth they gave ians.

ich our guide ined directly to the hich we rode apter and grass ter-, we descended to g in full view on to-day, through there a few dry. on it. "There," ere are the great e is neither water m, dies." It was at a change in so ut finding a valler alive with birds ft in the San Joaspread before us,

ard, and running a sierra, having at the eastern end (perhaps 50 miles distant) some snowy peaks, on which, by the information of our guide, snow rested all the year.

Our cavalcade made a strange and grotesque appearance; and it was impossible to avoid reflecting upon our position and composition in this remote solitude. Within two degrees of the Pacific ocean; already far south of the latitude of Monterey; and still forced on south by a desert on one hand, and a mountain reflect on the other; guided by a civilized Indian, attended by two wild ones from the Sierra; a Chinook from the Columbia; and our own mixture of American, French, German—all armed; four or five languages heard at once; above a hundred horses and mules, half wild; American, Spanish, and Indian dresses and equipments intermingled—such was our composition. Our march was a sort of procession. Scouts ahead, and on the flanks; a front and rear division; the pack animals, baggage, and honed cattle, in the centre; and the whole stretching a quarter of a mile along our dreary path. In this form we journeyed; looking more like we belonged to Asia than to the United States of America.

We continued in a southerly direction across the plain, to which, as well as to all the country so far as we could see, the yucca trees gave a strange and singular character. Several new plants appeared, among which was a zygophyllaceous shrub (zygophyllum Californicum, Torr. & Frem.) sometimes 10 feet in height; in form, and in the pliancy of its branches, it is rather a graceful plant. Its leaves are small, covered with a resinous substance; and, particularly when bruised and crushed, exhale a singular but very agreeable and refreshing odor. This shrub and the yucca, with many varieties of cactus, make the characteristic features in the vegetation for a long distance to the eastward. Along the foot of the mountain, 20 miles to the southward, red stripes of flowers were visible during the morning, which we supposed to be variegated sandstones. We rode rapidly during the day, and in the afternoon emerged from the yucca forest at the foot of an outlier of the Sierra before us, and came among the fields of flowers we had seen in the morning, which consisted principally of the rich orangecolored Californian poppy, mingled with other flowers of brighter tints. Reaching the top of the spur, which was covered with fine bunch grass, and where the hills were very green, our guide pointed to a small hollow in the mountain before us, saying, "a esie piedra hay agua." He appeared to know every nook in the country. We continued our beautiful road, and reached a spring in the slope, at the foot of the ridge, running in a green ravine, among granite boulders; here nightshade, and borders of buckwheat, with their white blossoms around the granite rocks, attracted our notice as familiar plants. Several antelopes were seen among the hills, and some large hares. Men were sent back this evening in search of a wild mule with a valuable pack, which had managed (as they frequently do) to hide itself along the road.

By observation, the latitude of the camp is 34° 41' 42"; and longitude

118° 20' 00". The next day the men returned with the mule.

April 17.—Crossing the ridge by a beautiful pass of hollows, where several deer broke out of the thickets, we emerged at a small salt lake in a vallon lying nearly east and west, where a trail from the mission of San Buenaventura comes in. The lake is about 1,200 yards in diameter; surrounded on the margin by a white salty border, which, by the smell, reminded us slightly of Lake Abert. There are some cotton woods, with willow and elder, around the lake; and the water is a little salt, although not en-

[174] 258

tirely unfit for drinking. Here we turned directly to the eastward, along the trail, which, from being seldom used, is almost imperceptible; and after travelling a few miles, our guide halted, and, pointing to the hardly visible trail, "aqui es camino," said he, "no se pierde-va siempre." He pointed out a black butte on the plain at the foot of the mountain, where we would find water to encamp at night; and, giving him a present of knives and scarlet cloth, we shook hands and parted. He bore of both, and in a day's ride would arrive at San Fernando, one of several missions in this part of California, where the country is so beautiful that it is considered a paradise, and the name of its principal town (Puebla de los Angeles) would make it angelic. We continued on through a succession of valleys, and came into a most beautiful spot of flower fields: instead of green, the hills were purple and orange, with unbroken beds, into which each color was separately gathered. A pale straw color, with a bright yellow, the rich red orange of the poppy mingled with fields of purple, covered the spot with a floral beauty; and, on the border of the sandy deserts, seemed to invite the traveller to go no farther. Riding along through the perfumed air, we soon after entered a defile overgrown with the ominous artemisia tridentata, which conducted us into a sandy plain covered more or less densely with forests of yucca.

Having now the snowy ridge on our right, we continued our way towards a dark butte belonging to a low sierra in the plain, and which our guide had pointed out for a landmark. Late in the day the familiar growth of cottonwood, a line of which was visible ahead, indicated our approach to a creek, which we reached where the water spread out into sands, and a little below sank entirely. Here our guide had intended we should pass the night; but there was not a blade of grass, and, hoping to find nearer the mountain a little for the night, we turned up the stream. A hundred yards above, we found the creek a fine stream, 16 feet wide, with a swift current. A dark night overtook us when we reached the hills at the foot of the ridge, and we were obliged to encamp without grass; tying up what animals we could secure in the darkness, the greater part of the wild ones having free range for the night. Here the stream was two feet deep, swift and clear, issuing from r neighboring snow peak. A few miles before reaching this creek, we had crossed a broad dry river bed, which, nearer

the hills, the hunters had found a bold and handsome stream.

April 18.—Some parties were engaged in hunting up the scattered horses, and others in searching for grass above; both were successful, and late in the day we encamped among some spring heads of the river, in a hollow which was covered with only tolerably good grasses, the lower ground being entirely overgrown with large bunches of the coarse stiff grass, (carex sitchensis.)

Our latitude, by observation, was 34° 27′ 03"; and longitude 117° 13′ 00". Travelling close along the mountain, we followed up, in the afternoon of the 19th, another stream, in hopes to find a grass patch like that of the previous day, but were deceived; except some scattered bunch grass, there was nothing but rock and sand; and even the fertility of the mountain seemed withered by the air of the desert. Among the few trees was the nut pine, (pinus monophyllus.)

Our road the next day was still in an easterly direction along the ridge, over very bad travelling ground, broken and confounded with crippled trees and shrubs; and, after a difficult march of 18 miles, a general should

announced that TRAIL-which course, were e ber we had cor now would ha which we wish therefore, was wards. A roa solations to us: Relieved from and in 15 miles and willow, wl had suffered a to allow them favorable place were aware the water, there bei 60 miles, withou

Although in trail, we had be greater part of hoods. The riparticularly desorter part of the with so little rotand which near imals are destreated at traveller should also carrying and also carrying trails.

Latitude 34°
The morning southward short we crossed the of wind. We which are some nous shurbs. a strange appear eye, however, the sweet cotto its course, the idled away, as if the old campin

horses and mul watering place tain subsistence direction, we for By observat

us, had not yet

April 23.—'of the morning in which, afte

eastward, along erceptible; and, ng to the hardly siempre." He nountain, where sent of knives outh, and in a missions in this it is considered a Angeles) would of valleys, and f green, the hills n each color was llow, the rich red I the spot with a med to invite the med air, we soon risia tridentata. ess densely with

our way towards which our guide miliar growth of our approach to into sands, and a l we should pass ng to find nearer am. A hundred ride, with a swift e hills at the foot s; tying up what of the wild ones o feet deep, swift. ew miles before d, which, nearer am.

scattered horses, essful, and late in iver, in a hollow he lower ground coarse stiff grass,

ude 117° 13′ 00″.

in the afternoon
h like that of the
unch grass, there
of the mountain
ew trees was the

along the ridge, d with crippled , a general shout announced that we had struck the great object of our search—THE SPANISH TRAIL-which here was running directly north. The road itself, and its course, were equally happy discoveries to us. Since the middle of Decemher we had continually been forced south by mountains and by deserts, and now would have to make six degrees of northing, to regain the latitude on which we wished to cross the Rocky mountains. The course of the road, therefore, was what we wanted; and, once more, we felt like going homewards. A road to travel on, and the right course to go, were joyful consolations to us; and our animals enjoyed the beaten track like ourselves. Relieved from the rocks and brush, our wild mules started off at a rapid rate. and in 15 miles we reached a considerable river, timbered with cottonwood and willow, where we found a bottom of tolerable grass. As the animals had suffered a great deal in the last few days, I remained here all next day. to allow them the necessary repose; and it was now necessary, at every favorable place, to make a little halt. Between us and the Colorado river we were aware that the country was extremely poor in grass, and scarce for water, there being many jornadas, (days' journey,) or long stretches of 40 to 60 miles, without water, where the road was marked by bones of animals.

Although in California we had met with people who had passed over this trail, we had been able to obtain no correct information about it; and the greater part of what we had heard was found to be only a tissue of falsehoods. The rivers that we found on it were never mentioned, and others, particularly described in name and locality, were subsequently seen in another part of the country. It was described as a tolerably good sandy road, with so little rock as scarcely to require the animals to be shod; and we found it the roughest and rockiest road we had ever seen in the country, and which nearly destroyed our band of fine mules and horses. Many animals are destroyed on it every year by a disease called the foot evil; and a traveller should never venture on it without having his animals well shod, and also carrying extra shoes.

Latitude 34° 34' 11"; and longitude 117° 13' 00".

The morning of the 22d was clear and bright, and a snowy peak to the southward shone out high and sharply defined. As has been usual since we crossed the mountains and descended into the hot plains, we had a gale of wind. We travelled down the right bank of the stream, over sands which are somewhat loose, and have no verdure, but are occupied by various shurbs. A clear bold stream, 60 feet wide, and several feet deep, had a strange appearance, running between perfectly naked banks of sand. The eye, however, is somewhat relieved by willows, and the beautiful green of the sweet cottonwoods with which it is well wooded. As we followed along ils course, the river, instead of growing constantly larger, gradually dwindled away, as it was absorbed by the sand. We were now careful to take the old camping places of the annual Santa Fé caravans, which, luckily for us, had not yet made their yearly passage. A drove of several thousan? horses and mules would entirely have swept away the scanty grass at the watering places, and we should have been obliged to leave the road to obtain subsistence for our animals. After riding 20 miles in a northeasterly direction, we found an old encampment, where we halted.

By observation, the elevation of this encampment is 2,250 feet.

April 23.—The trail followed still along the river, which, in the course of the morning, entirely disappeared. We continued along the dry bed, in which, after an interval of about 16 miles, the water reappeared in

some low places, well timbered with cottonwood and willow, where was another of the customary camping grounds. Here a party of six Indians came into camp, poor and hungry, and quite in keeping with the character of the country. Their artas were bows of unusual length, and each had a large gourd, strengthened with meshes of cord, in which he carried water. They proved to be the Mohahve Indians mentioned by our recent guide; and from one of them, who spoke Spanish fluently, I obtained some interesting information, which I would be glad to introduce here. An account of the people inhabiting this region would undoubtedly possess interest for the civilized world. Our journey homeward was fruitful in incident; and the country through which we travelled, although a desert, afforded much to excite the curiosity of the botanist; but limited time, and the rapidly advancing season for active operations, oblige me to omit all extended descriptions, and hurry briefly to the conclusion of this report.

The Indian who spoke Spanish had been educated for a number of years at one of the Spanish missions, and, at the breaking up of those establishments, had returned to the mountains, where he had been found by a party of Mohahve (sometimes called Amuchaba) Indians, among whom he had

ever since resided.

He spoke of the leader of the present party as "mi amo," (my master.) He said they lived upon a large river in the southeast, which the "soldiers called the Rio Colorado;" but that, formerly, a portion of them lived upon this river, and among the mountains which had bounded the river valley to the northward during the day, and that here along the river they had raised various kinds of melons. They sometimes came over to trade with the Indians of the Sierra, bringing with them blankets and goods manufactured by the Monquis and other Colorado Indians. They rarely carried home horses, on account of the difficulty of getting them across the desert, and of guarding them afterwards from the Pa-utah Indians, who inhabit the Sierra, at the head of the Rio Virgen, (river of the Virgin.)

He informed us that, a short distance below, this river finally disappeared. The two different portions in which water is found had received from the priests two different names; and subsequently I heard it called by the Spaniards the *Rio de las Animas*, but on the map we have called it the

Mohahve river.

April 24.—We continued down the stream (or rather its bed) for about eight miles, where there was water still in several holes, and encamped. The caravans sometimes continue below, to the end of the river, from which there is a very long jornada of perhaps sixty miles, without water. Here a singular and new species of acacia, with spiral pods or seed vessels, made its first appearance; becoming henceforward, for a considerable distance, a characteristic tree. It was here comparatively large, being about 20 feet in height, with a full and spreading top, the lower branches declining towards the ground. It afterwards occurred of smaller size, frequently in groves, and is very fragrant. It has been called by Dr. Torrey spirolobium odoratum. The zygophyllaceous shrub had been constantly characteristic of the plains along the river; and here, among many new plants, a new and very remarkable species of eriogonum (eriogonum inflatum, Torr. & Frem.) made its first appearance.

Our cattle had become so tired and poor by this fatiguing travelling, that three of them were killed here, and the meat dried. The Indians had now an occasion for a great feast, and were occupied the remainder of the day

for which they we were surpri cans—a man a and that of the They belonged being the wife Giacome, a res horses, they ha under the guid to travel more far into the des at the Archile from our encar cient grass ; a Several Indian day or two after took their leav begat a securi a party of abo wards the cam mind to take p their camp, sh Pablo and Fu ing to the cust dians was to g surrounded th drove the anir and, abandoni plain. Know making any ha on for about si the trail, called rest, they hurr ered my camp promised then

and all the nigh

April 25.—
in a few miles selves,) and through a mis broad beds of there would be no indication water at the cowhose keen. They were miles and water water at the cowhose keen is the cowhose keen.

The countrainous deser destitute of ti ridges are walarge pebbles

low, where was y of six Indians th the character, and each had be carried water, ir recent guide; ned some intere. An account ssess interest for n incident; and afforded much d the rapidly adall extended de.

number of years those establishound by a party g whom he had

," (my master.)
ch the "soldiers
them lived upon
the river valley
river they had
er to trade with
goods manufacy rarely carried
cross the desert,
ans, who inhabit
rgin.)

nally disappearad received from it called by the ave called it the

s bed) for about and encamped iver, from which at water. Here ed vessels, made erable distance, ng about 20 feet es declining toes, frequently in rey spirolobium ely characteristic v plants, a new flatum, Tort. &

travelling, that indians had now inder of the day

and all the night in cooking and eating. There was no part of the animal for which they did not find some use, except the bones. In the afternoon we were surprised by the sudden appearance in the camp of two Mexicans-a man and a boy. The name of the man was Andreas Fuentes; and that of the boy, (a handsome lad, 11 years old,) Pablo Hernandez. They belonged to a party consisting of six persons, the remaining four being the wife of Fuentes, the father and mother of Pablo, and Santiago Giacome, a resident of New Mexico. With a cavalcade of about thirty horses, they had come out from Puebla de los Angeles, near the coast, inder the guidance of Giacome, in advance of the great caravan, in order to travel more at leisure, and obtain better grass. Having advanced as far into the desert as was considered consistent with their safety, they halted at the Archilette, one of the customary camping grounds, about 80 miles from our encampment, where there is a spring of good water, with sufficient grass; and concluded to await there the arrival of the great caravan. Several Indians were soon discovered lurking about the camp, who, in a day or two after, came in, and, after behaving in a very friendly manner, took their leave, without awakening any suspicions. Their deportment begat a security which proved fatal. In a few days afterwards, suddenly a party of about one hundred Indians appeared in sight, advancing towards the camp. It was too late, or they seemed not to have presence of mind to take proper measures of safety; and the Indians charged down into their camp, shouting as they advanced, and discharging flights of arrows. Pablo and Fuentes were on horse guard at the time, and mounted, according to the custom of the country. One of the principal objects of the Indians was to get possession of the horses, and part of them immediately surrounded the hand; but, in obedience to the shouts of Giacome, Fuentes drove the animals over and through the assailants, in spite of their arrows; and, abandoning the rest to their fate, carried them off at speed across the plain. Knowing that they would be pursued by the Indians, without making any halt except to shift their saddles to other horses, they drove them on for about sixty miles, and this morning left them at a watering place on the trail, called Agua de Tomaso. Without giving themselves any time for rest, they hurried on, hoping to meet the Spanish caravan, when they discovered my camp. I received them kindly, taking them into my own mess; and promised them such aid as circumstances might put it in my power to give. April 25.—We left the river abruptly, and, turning to the north, regained

April 25.—We left the river abruptly, and, turning to the north, regained in a few miles the main trail, (which had left the river sooner than ourselves,) and continued our way across a lower ridge of the mountain, through a miserable tract of sand and gravel. We crossed at intervals the broad beds of dry gullies, where in the season of rains and melting snows there would be brooks or rivulets; and at one of these, where there was no indication of water, were several freshly-dug holes, in which there was water at the depth of two feet. These holes had been dug by the wolves, whose keen sense of smell had scented the water under the dry sand. They were nice little wells, narrow, and dug straight down, and we got

pleasant water out of them.

The country had now assumed the character of an elevated and mountainous desert; its general features being black, rocky ridges, bald, and destitute of timber, with sandy basins between. Where the sides of these ridges are washed by gullies, the plains below are strewed with beds of large pebbles or rolled stones, destructive to our soft-footed animals, accus-

[174] 269

tomed to the grassy plains of the Sacramento valley. Through these sandy basins sometimes struggled a scanty stream, or occurred a hole of water, which furnished camping grounds for travellers. Frequently in our journey across, snew was visible on the surrounding mountains; but their waters rarely reached the sandy plain below, where we toiled along, oppressed with thirst and a burning sun. But, throughout this nakedness of sand and gravel, were many beautiful plants and flowering shrubs, which occurred in many new species, and with greater variety than we had been accustomed to see in the most luxuriant prairie countries; this was a peculiarity of this desert. Even where no grass would take root, the naked sand would bloom with some rich and rare flower, which found its appropriate home in the arid and barren spot.

Scattered over the plain, and tolerably abundant, was a handsome leguminous shrub, three or four feet high, with fine bright-purple flowers. It is a new psoralea, and occurred frequently henceforward along our road.

Beyond the first ridge, our road bore a little to the east of north, to-wards a gap in a higher line of mountains; and, after travelling about twenty-five miles, we arrived at the Agua de Tomaso—the spring where the horses had been left; but, as we expected, they were gone. A brief examination of the ground convinced us that they had been driven off by the Indians. Carson and Godey volunteered with the Mexican to pursue them; and, well mounted, the three set off on the trail. At this stopping place there were a few bushes and very little grass. Its water was a pool; but near by was a spring, which had been dug out by Indians or travellers. Its water was cool—a great refreshment to us under a burning sun

In the evening Fuentes returned, his horse having failed; but Carson

and Godey had continued the pursuit.

I observed to-night an occultation of a^2 Cancri, at the dark limb of the moon, which gives for the longitude of the place 116° 23′ 28″; the latitude, by observation, is 35° 13′ 08″. From Helvetia to this place, the positions along the intervening line are laid down with the longitudes obtained from the chronometer, which appears to have retained its rate remarkably well; but henceforward, to the end of the journey, the few longitudes given are absolute, depending upon a subsequent occultation and

eclipses of the satellites.

In the afternoon of the next day, a war-whoop was heard, such as Indians make when returning from a victorious enterprise; and soon Carson and Godey appeared, driving before them a band of horses, recognised by Fuentes to be part of those they had lost. Two bloody scalps, dangling from the end of Godey's gun, announced that they had overtaken the Indians as well as the horses. They informed us, that after Fuentes left them, from the failure of his horse, they continued the pursuit alone, and towards nightfall entered the mountains, into which the trail led. After sunset the moon gave light, and they followed the trail by moonshine until late in the night, when it entered a narrow defile, and was difficult to follow. Afraid of losing it in the darkness of the defile, they tied up their horses, struck no fire, and lay down to sleep in silence and in darkness. Here they lay from midnight till morning. At daylight they resumed the pursuit, and about sunrise discovered the horses; and, immediately dismounting and tying up their own, they crept cautiously to a rising ground which intervened, from the crest of which they perceived the encampment of four lodges close by They proceeded quietly, and had got within thirty or forty yards of their ob

icct, when a m giving the war number which with a flight o through Godes rifles upon a s the ground, fal captured. Th process, one of feet, the blood howl. An old the mountain frightful spect humanity requ They were no mountain, wit preparations H place for a rea the desert wo skinned, and into the plain them. Large horse beef; an indicated the p the boy, who of the savage as soon as he Their object a fifteen in nun the afternoon the pursuit ar and numbers, sidered amon adventure, so ert, pursue da an unknown and defeat the desert, and to I repeat: it v born in the H St. Louis—a

By the inference of the day, while elled across at the bed of a softher being rectly towar tween moun cording to the softher being rectly towar tween moun cording to the softher being rectly towar tween moun cording to the softher being rectly towar tween moun cording to the softher being rectly towar tween moun cording to the softher being rectly towar tween moun cording to the softher being rectly towar tween mount cording to the softher being rectly to the softher being

Through these ccurred a hole of Frequently in our ntains; but their toiled along, opt this nakedness lowering shrubs, variety than we e countries; this would take root, wer, which found

thandsome legurple flowers. It along our road, ast of north, totravelling about he spring where gone. A brief een driven off by exican to pursue At this stopping vater was a pool; dians or traveler a burning suned; but Carson

lark limb of the 2' 28"; the latinis place, the polongitudes obned its rate reney, the few lonoccultation and

rd, such as Inand soon Carson , recognised by scalps, dangling ertaken the Inuentes left them, ne, and towards After sunset the until late in the follow. Afraid orses, struck no e they lay from suit, and about ng and tying up itervened, from lodges close by rds of their ob

iect, when a movement among the horses discovered them to the Indians: riving the war shout, they instantly charged into the camp, regardless of the number which the four lodges would imply. The Indians received them with a flight of arrows shot from their long bows, one of which passed through Godey's shirt collar, barely missing the neck; our men fired their rifles upon a steady aim, and rushed in. Two Indians were stretched on the ground, fatally pierced with bullets; the rest fled, except a lad that was captured. The scalps of the fallen were instantly stripped off; but in the process, one of them, who had two balls through his body, sprung to his feet, the blood streaming from his skinned head, and uttering a hideous howl. An old squaw, possibly his mother, stopped and looked back from the mountain side she was climbing, threatening and lamenting. The frightful spectacle appalled the stout hearts of our men; but they did what humanity required, and quickly terminated the agonies of the gory savage. They were now masters of the camp, which was a pretty little recess in the. mountain, with a fine spring, and apparently safe from all invasion. Great preparations had been made to wast a large party, for it was a very proper place for a rendezvous, and for the celebration of such orgies as robbers of the desert would delight in. Several of the best horses had been killed, skinned, and cut up; for the Indians living in mountains, and only coming into the plains to rob and murder, make no other use of horses than to eat them. Large earthen vessels were on the fire, boiling and stewing the horse beef; and several baskets, containing fifty or sixty pairs of moccasins, indicated the presence, or expectation, of a considerable party. They released the boy, who had given strong evidence of the stoicism, or something else, of the savage character, in commencing his breakfast upon a horse's head as soon as he found he was not to be killed, but only ded as a prisoner. Their object accomplished, our men gathered up all the surviving horses, fifteen in number, returned upon their trail, and rejoined us at our camp in the afternoon of the same day. They had rode about one hundred miles in the pursuit and return, and all in thirty hours. The time, place, object, and numbers, considered, this expedition of Carson and Godey may be considered among the boldest and most disinterested which the annals of western adventure, so full of daring deeds, can present. Two men, in a savage desert, pursue day and night an unknown body of Indians into the defiles of an unknown mountain—attack them on sight, without counting numbers and defeat them in an instant—and for what? To punish the robbers of the desert, and to avenge the wrongs of Mexicans whom they did not know. I repeat: it was Carson and Godey who did this—the former an American; born in the Boonslick county of Missouri; the latter a Frenchman, horn in St. Louis—and both trained to western enterprise from early life.

By the information of Fuentes, we had now to make a long stretch of forty or fifty miles across a plain which lay between us and the next possible camp; and we resumed our journey late in the afternoon, with the intention of travelling through the night, and avoiding the excessive heat of the day, which was oppressive to our animals. For several hours we travelled across a high plain, passing, at the opposite side, through a cañon by the bed of a creek running northwardly into a small lake beyond, and both of them being dry. We had a warm, moonshiny night; and, travelling directly towards the north star, we journeyed now across an open plain between mountain ridges; that on the left being broken, rocky, and bald, according to the information of Carson and Godey, who had entered here in

Г 174 Л 26

pursuit of the horses. The plain appeared covered principally with the zygo-nhy llum Californicum already mentioned; and the line of our road was marked by the skeletons of horses, which were strewed to a considerable breadth over the plain. We were afterwards always warned, on entering one of these long stretches, by the bones of these animals, which had perished before they could reproduce the water. About midnight we reached a considerable stream bed, now the discharge of the waters of this basin, (when it collected any,) down the high considerable stream bed, now the discharge of the waters of this basin, (when it collected any,) down the high considerable stream bed, now the discharge of the waters of this basin, (when it collected any,) down the discharge of the waters of this basin, (when it collected any,) down the discharge of the waters of this basin, (when it collected any,) down the discharge of the waters of this basin, (when it collected any,) down the discharge of the waters of this basin, (when it collected any,) down the discharge of the waters of this basin, (when it collected any,) down the discharge of the waters of this basin, (when it collected any,) down the discharge of the waters of this basin, (when it collected any,) down the discharge of the waters of this basin, (when it collected any,) down the discharge of the waters of this basin, (when it collected any,) down the discharge of the waters of this basin, (when it collected any,) down the discharge of the waters of this basin, (when it collected any,) down the discharge of the waters of this basin, (when it collected any,) down the discharge of the waters of this basin, (when it collected any,) down the discharge of the waters of this basin, (when it collected any,) down the discharge of the waters of this basin, (when it collected any,) down the discharge of the waters of this basin, (when it collected any,) down the discharge of the waters of this basin, (when it collected any,) down the discharge of the waters of this basin, (whe

In the morning we found that we had a very poor camping ground; a swampy, salty spot, with a little long, unwholesome grass; and the water, which rose in springs, being useful only to wet the mouth, but entirely too salt to drink. All around was sand, and rocks, and skeletons of horses which had not been able to find support for their lives. As we were about to start, we found, at the distance of a few hundred yards, among the hills to the southward, a spring of tolerably good water, which was a relief to ourselves; but the place was too poor to remain long, and therefore we continued on this morning. On the creek were thickets of spirolobium

odoratum (acacia) in bloom, and very fragrant.

Passing through the canon, we entered another sandy basin, through which the dry stream bed continued its northwesterly course, in which di-

rection appeared a high snowy mountain.

We travelled through a barren district, where a heavy gale was blowing about the loose sand, and, after a ride of eight miles, reached a large creek of salt and bitter water, running in a westerly direction, to receive the stream bed we had left. It is called by the Spaniards Amargosa—the bitter water of the desert. Where we struck it, the stream bends; and we continued in a northerly course up the ravine of its valley, passing on the way a fork from the right, near which occurred a bed of plants, consisting of a remarkable new genus of cruciferæ.

Gradually ascerding, the ravine opened into a green valley, where, at the foot of the mountain, were springs of excellent water. We encamped among groves of the new acacia, and there was an abundance of good

grass for the animals.

This was the best camping ground we had seen since we struck the

Spanish trail. The day's journey was about 12 miles.

April 29.—To-day we had to reach the Archilette, distant seven miles, where the Mexican party had been attacked; and, leaving our encampment early, we traversed a part of the desert, the most sterile and repulsive that we had yet seen. Its prominent features were dark sierras, naked and dry; on the plains a few straggling shrubs—among them, cactus of several varieties. Fuentes pointed out one called by the Spaniards bisnada, which has a juicy pulp, slightly acid, and is eaten by the traveller to allay thirst. Our course was generally north; and, after crossing an intervening ridge, we descended into a sandy plain, or basin, in the middle of which was the grassy spot, with its springs and willow bushes, which constitutes a camping place in the desert, and is called the Archilette. The dead silence of the place was ominous; and, galloping rapidly up, we found only the

corpses of the mutilated, and with desperati sheltered his f it, from that a off. Giacome of the willow be found, and lap-dog, which bodies, and wi with grief; at Mi padre! M nitiable sight, off by savages alive Indian c to give so use murder and p

> We were al spired, to rem pass there. A account of wh spring, that th In commemor Hernandez's s

April 30.—
the day before
another basin
tains. Before
terminating in

After a day stream from wholes, which wond yet entirel for the animal slightly woode and grass we flowers (Stan last two days,

May 1.—The day brightain; zygophy is characteristich fresh bloencamped at Here we four spring, and wery slightly among the sh dentalis. The continuation mules an amules an are not the continuation mules an amules an amules are mules an amules an amules an amules an amules are mules an amules amules an amules an amules an amules an amules an amules amules amules amules an amules amul

ally with the zygoe of our road was to a considerable d, on entering one hich had perished eached a considerthis basin, (when esterty direction. eral hours before found water, and to signify a defile close, and make a passed.

mping ground: a
s; and the water,
t, but entirely too
eletons of horses
As we were about
s, among the hills
th was a relief to
and therefore we
s of spirolobium

ly basin, through arse, in which di-

gale was blowing hed a large creek eceive the stream — the bitter water I we continued in the way a fork thing of a remark-

walley, where, at We encamped indance of good

e we struck the

tant seven miles, ing our encample and repulsive erras, naked and cactus of several to bisnada, which er to allay thirst tervening ridge, f which was the stitutes a campdead silence of found only the

corpses of the two men: every thing else was gone. They were naked. mutilated, and pierced with arrows. Hernandez had evidently fought, and with desperation. He lay in advance of the willow half-faced tent, which heltered his family, as if he had come out to meet danger, and to repulse it from that asylum. One of his hands, and both his legs, had been cut off. Giacome, who was a large and strong-looking man, was lying in one of the willow shelters, pierced with arrows. Of the women no trace could be found, and it was evident they had been carried off captive. A little landog, which had belonged to Pablo's mother, remained with the dead bodies, and was frantic with joy at seeing Pablo: he, poor child, was frantic with grief; and filled the air with lamentations for his father and mother. Mi pudre! Mi madre!—was his incessant cry. When we beheld this nitiable sight, and pictured to ourselves the fate of the two women, carried off by savages so brutal and so loathsome, all compunction for the scalpedalive Indian ceased; and we rejoiced that Carson and Godey had been able to give so useful a lesson to these American Arabs, who lie in wait to murder and plunder the innocent traveller.

We were all too much affected by the sad feelings which the place inspired, to remain an unnecessary moment. The night we were obliged to pass there. Early in the morning we left it, having first written a brief account of what had happened, and put it in the cleft of a pole planted at the spring, that the approaching caravan might learn the fate of their friends. In commemoration of the event, we called the place Agua de Hernandez—Hernandez's spring. By observation, its latitude was 35° 51' 21".

April 30.—We continued our journey over a district similar to that of the day before. From the sandy basin, in which was the spring, we entered another basin of the same character, surrounded every where by mountains. Before us stretched a high range, rising still higher to the left, and terminating in a snowy mountain.

After a day's march of 24 miles, we reached at evening the bed of a steam from which the water had disappeared; a little only remained in holes, which we increased by digging; and about a mile above, the stream, not yet entirely sunk, was spread out over the sands, affording a little water for the animals. The stream came out of the mountains on the left, very slightly wooded with cottonwood, willow, and acacia, and a few dwarf oaks; and grass was nearly as scarce as water. A plant with showy yellow flowers (Stanleya integrifolia) occurred abundantly at intervals for the last two days, and eriogonum in flatum was among the characteristic plants.

May 1.—The air is rough, and overcoats pleasant. The sky is blue, and the day bright. Our road was over a plain, towards the foot of the mountain; zygophyllum Californicum, now in bloom with a small yellow flower, is characteristic of the country; and cacti were very abundant, and in rich fresh bloom, which wonderfully ornaments this poor country. We encamped at a spring in the pass, which had been the site of an old village. Here we found excellent grass, but very little water. We dug out the old spring, and watered some of our animals. The mountain here was wooded very slightly with the nut pine, cedars, and a dwarf species of oak; and among the shrubs were Purshia tridentata, artemisia, and ephedra occidentalis. The numerous shrubs which constitute the vegetation of the plains are now in bloom, with flowers of white, yellow, red, and purple. The continual rocks, and want of water and grass, begin to be very hard on our mules and horses; but the principal loss is occasioned by their crippled

[174] 266

feet, the greater part of those left being in excellent order, and scarcely a day passes without some loss; and, one by one. Fuentes's horses are constantly dropping behind. Whenever they give out, he dismounts and cuts of their tails and manes, to make saddle girths; the last advantage one can gain from them.

The next day, in a short but rough ride of 12 miles, we crossed the mountain; and, descending to a small valley plain, encamped at the foot of the ridge, on the bed of a creek, where we found good grass in sufficient quantity, and abundance of water in holes. The ridge is extremely rugged and broken, presenting on this side a continued precipice, and probably affords very few passes. Many digger tracks are seen around us, but no Indians were visible.

May 3.—After a day's journey of 18 miles, in a northeasterly direction, we encamped in the midst of another very large basin, at a camping ground called las Vegas—a term which the Spaniards use to signify fertile or marshy plains, in contradistinction to llanos; which they apply to dry and sterile plains. Two narrow streams of clear water, four or five feet deep, gush suddenly, with a quick current, from two singularly large springs; these, and other waters of the basin, pass out in a gap to the eastward. The taste of the water is good, but rather too warm to be agreeable; the temperature being 71° in the one, and 73° in the other. They, however, afforded a delightful bathing place.

May 4.—We started this morning earlier than usual, travelling in a north-easterly direction across the plain. The new acacia (spirolobium odoratum) has now become the characteristic tree of the country; it is in bloom, and its blossoms are very ragrant. The day was still, and the heat, which soon became very pressive, appeared to bring out strongly the refreshing scent of the zygophyllaceous shrubs and the sweet perfume of the acacia. The snowy ridge we had just crossed looked out conspicuously in the northwest. In about five hours' ride, we crossed a gap in the surrounding, ridge, and the appearance of skeletons of horses very soon warned us that we were engaged in another dry jornada, which proved the longest we had made in all our journey—between fifty and sixty miles without a drop of water.

Travellers through countries affording water and timber can have no conception of our intolerable thirst while journeying over the hot yellow sands of this elevated country, where the heated air seems to be entirely deprived of moisture. We ate occasionally the bisnada, and moistened our mouths with the acid of the sour dock, (rumex venosus.) Hourly expecting to find water, we continued to press on until towards midnight, when, after a hard and uninterrupted march of 16 hours, our wild mules began running ahead; and in a mile or two we came to a bold running stream—so keen is the sense of that animal, in these desert regions, in scenting at a distance this necessary of life.

According to the information we had received, Sevier river was a tributary of the Colorado; and this, accordingly, should have been one of its affluents. It proved to be the *Rio de los Angeles* (river of the Angels)—a branch of the *Rio Virgen* (river of the Virgin.)

May 5.—On account of our animals, it was necessary to remain to-day at this place. Indians crowded numerously around us in the morning; and we were obliged to keep arms in hand all day, to keep them out of the camp. They began to surround the horses, which, for the conve-

nience of grass immediately di in the darkn ires being con ing, we had the times during th being our obje on the bottoms scattered in ev a dialect of the prehend them the Mexicans were we well naked; their l man carried Besides these, Their arrows opal, nearly as most as effecti expression of actions are the there is a wan impulse, stron

*A man wh self into camp contrary. Who said he could ing the peopl which was be number, "and mountains robow, "we ha particularly Coen given by he; "don't y lish; and profore he meets

Several arnight; and esseveral men easy at their driven off froshort distance. In the eveniand the villa made loud at these Indiarithey occasion people who I have mo people who

, and scarcely a horses are connounts and cuts antage one can

we crossed the ped at the foot as in sufficient tremely rugged, and probably bund us, but no

sterly direction, amping ground gnify fertile or ply to dry and five feet deep, large springs; the eastward. agreeable; the hey, however,

ling in a northum odoratum)
in bloom, and
e heat, which
the refreshing
of the acacia.
cuously in the
e surrounding,
ned us that we
ngest we had
hout a drop of

can have no he hot yellow to be entirely nd moistened.) Hourly exds midnight, ir wild mules bold running t regions, in

was a tribuen one of its Angels)—a

emain to-day to morning; p them out r the convenience of grass, we were guarding a little above, on the river. These were immediately driven in, and kept close to the camp.

In the darkness of the night we had made a very bad encampment, our free being commanded by a rocky bluff within 50 yards; but, not withstanding, we had the river and small thickets of willows on the other side. Several times during the day the camp was insulted by the Indians; but, peace being our object, I kept simply on the defensive. Some of the Indians were on the bottoms, and others haranguing us from the bluffs; and they were scattered in every direction over the hills. Their language being probably a dialect of the Utah, with the aid of signs some of our people could comprehend them very well. They were the same people who had murdered the Mexicans; and towards us their disposition was evidently hostile, nor were we well disposed towards them. They were barefooted, and nearly naked; their halr gathered up into a knot behind; and with his bow, each man carried a quiver with thirty or forty arrows partially drawn out. Besides these, each held in his hand two or three arrows for instant service. Their arrows are barbed with a very clear translucent stone, a species of opal, nearly as hard as the diamond; and, shot from their long bow, are almost as effective as a gunshot. In these Indians, I was forcibly struck by an expression of countenance resembling that in a beast of prey; and all their actions are those of wild animals. Joined to the restless motion of the eye, there is a want of mind—an absence of thought—and an action wholly by impulse, strongly expressed, and which constantly recalls the similarity.

"A man who appeared to be a chief, with two or three others, forced himself into camp, bringing with him his arms, in spite of my orders to the contrary. When shown our weapons, he bored his ear with his fingers, and said he could not hear. "Why," said he, "there are none of you." Counting the people around the camp, and including in the number a mule which was being shod, he made out 22. "So many," said he, showing the number, "and we—we are a great many;" and he pointed to the hills and mountains round about. "If you have your arms," said he, twanging his bow, "we have these." I had some difficulty in restraining the people, particularly Carson, who felt an insult of this kind as much as if it had been given by a more responsible being. "Don't say that, old man," said he; "don't you say that—your life's in danger"—speaking in good English; and probably the old man was nearer to his end than he will be be-

Several animals had been necessarily left behind near the camp last night; and early in the morning, before the Indians made their appearance, several men were sent to bring them in. When I was beginning to be uneasy at their absence, they returned with information that they had been driven off from the trail by Indians; and, having followed the tracks in a short distance, they found the animals cut up and spread out upon bushes. In the evening I gave a fatigued horse to some of the Indians for a feast; and the village which carried him off refused to share with the others, who made loud complaints from the rocks of the partial distribution. Many of these Indians had long sticks, hooked at the end, which they used in hauling out lizards, and other small animals, from their holes. During the day they occasionally roasted and ate lizards at our fires. These belong to the people who are generally known under the name of Diggers; and to these I have more particularly had reference when occasionally speaking of a people whose sole occupation is to procure food sufficient to support ex-

istence. The formation here consists of fine yellow sandstone, alternating with a coarse conglomerate, in which the stones are from the size of crdinary gravel to six or eight inches in diameter. This is the formation which renders the surface of the country so rocky, and gives us now a road alternately of loose heavy sands and rolled stones, which cripple the ani-

mais in a most extraordinary manner.

On the following morning we left the Rio de los Angeles, and continued our way through the same desolate and revolting country, where lizards were the only animal, and the tracks of the lizard eaters the principal sign of human beings. After twenty miles' march through a road of hills and heavy sands, we reached the most dreary river I have ever seen-a deep rapid stream, almost a torrent, passing swiftly by, and roaring against ob. structions. The banks were wooded with willow, acacia, and a frequent plant of the country already mentioned, (Garrya elliptica,) growing in thickets, resembling willow, and bearing a small pink flower. Crossing it. we encamped on the left bank, where we found a very little grass. Our three remaining steers, being entirely given out, were killed here. By the boiling point, the elevation of the river here is 4,060 feet; and latitude by observation, 30° 41' 33". The stream was running towards the southwest, and appeared to come from a snowy mountain in the north. It proved to be the Rio Virgen—a tributary to the Colorado. Indians appeared in bands on the hills, but did not come into camp. For several days we continued our journey up the river, the bottoms of which were thickly overgrown with various kinds of brush; and the sandy soil was absolutely covered with the tracks of Diggers, who followed us stealthily, like a band of wolves; and we had no opportunity to leave behind, even for a few hours, the tired animals in order that they might be brought into camp after a little repose. A horse or mule, left behind, was taken off in a moment On the evening of the 8th, having travelled 28 miles up the river from our first encampment on it, we encamped at a little grass plat, where a spring of cool water issued from the bluff. On the opposite side was a grove of cottonwoods at the mouth of a fork, which here enters the river. On either side the valley is bounded by ranges of mountains, every where high, rocky, and broken. The caravan road was lost and scattered in the sandy country, and we had been following an Indian trail up the river. The hunters the next day were sent out to reconnoitre, and in the mean time we moved about a mile farther up, where we found a good little patch of grass. There being only sufficient grass for the night, the horses were sent with a strong guard in charge of Tabeau to a neighboring hollow, where they might pasture during the day; and, to be ready in case the Indians should make any attempt on the animals, several of the best horses were picketed at the camp. In a few hours the hunters returned, having found a convenient force in the fiver, and discovered the Spanish trail on the other side.

I had been engaged in arranging plants; and, fatigued with the heat of the day, I fell asleep in the afternoon, and did not awake until sundown. Presently Carson came to me, and reported that Tabeau, who early in the day had left his post, and, without my knowledge, rode back to the camp we had left; in search of a lame mule, had not returned. While we were speaking, a smoke rose suddenly from the cotton wood grove below, which piainly told us what had befallen him; it was raised to inform the surrounding Indians that a blow had been struck, and to tell them to be on

their guard. Common the river, man. They we was there. So evidently drive made by the auself, standing in and left to die, found, in anoth beau's tracks, standing the darkness properties.

May 10.—T tracks, I set ou Tabeau. We we been seen; and died. Blood up got his wound gled for his lift arrow. From the been dragged had belonged ment. Horse, World.

Tabeau had gloom over our sufferings as we To defend and to avenge his and repose, for tribe who had camp. They themselves to not one appealonged to the

Our camp feet deep in where no ma lost in the sa crossed over visible in the for our barcountry char mountains in cedar and pi come sight—

Descendir before us a still. Good a singular v country infu dstone, alternatfrom the size of is the formation es us now a road cripple the ani-

s, and continued v, where lizards he principal sign road of hills and er seen—a deep ring against ob. and a frequent ica,) growing in er. Crossing it, ttle grass. Our d here. By the and latitude, by is the southwest, h. It proved to peared in bands ys we continued ckly overgrown solutely covered like a band of for a few hours, o camp after a f in a moment. river from our where a spring was a grove of the river. On ery where high, ed in the sandy he river. The the mean time l little patch of e horses were boring hollow, in case the Inthe best horses

ith the heat of ntil sundown. to early in the k to the camp which the surtern to be on

turned, having

their guard. Carson, with several men well mounted, was instantly sent down the river, but returned in the night without tidings of the missing, man. They went to the camp, we had left, but neither he nor the mule was there. Searching down the river, they found the tracks of the mule, evidently driven along by Indians, whose tracks were on each side of those made by the animal. After going several miles, they came to the mule it self, standing in some bushes, mortally wounded in the side by an arrow, and left to die, that it might be afterwards butchered for food. They also found, in another place, as they were hunting about on the ground for Tabean's tracks, something that looked like a little puddle of blood, but which the darkness prevented them from verifying. With these details they remained to our camp, and their report saddened all our hearts.

May 10.—This morning, as soon as there was light enough to follow, tracks, I set out myself, with Mr. Fitzpatrick and several men, in search of Tabeau. We went to the spot where the appearance of puddled blood had been seen; and this, we saw at once, had been the place where he fell and died. Blood upon the leaves, and beaten down bushes, showed that he had gothis wound about twenty paces from where he fell, and that he had struggled for his life. He had probably been shot through the lungs with an arrow. From the place where he lay and bled, it could be seen that he had been dragged to the river bank, and thrown into it. No vestige of what had belonged to him could be found, except a fragment of his horse equipment. Horse, gun, clothes—all became the prey of these Arabs of the New World.

Tabeau had been one of our best men, and his unhappy death spread a gloom over our party. Men, who have gone through such dangers and sufferings as we had seen, become like brothers, and feel each other's loss. To defend and avenge each other, is the deep feeling of all. We wished to avenge his death; but the condition of our horses, languishing for grass and repose, forbade an expedition into unknown mountains. We knew the tribe who had done the mischief—the same which had been insulting our camp. They knew what they deserved, and had the discretion to show themselves to us no more. The day before, they infested our camp; now, not one appeared; nor did we ever afterwards see, but one who even belonged to the same tribe, and he at a distance.

Our camp was in a basin below a deep canon—a gap of two thousand feet deep in the mountain—through which the Rio Virgen passes, and where no man or beast could follow it. The Spanish trail, which we had lost in the sands of the basin, was on the opposite side of the river. We crossed over to it, and followed it northwardly towards a gap which was visible in the mountain. We approached it by a defile, rendered difficult for our barefooted animals by the rocks strewed along it; and here the country changed its character. From the time we entered the desert, the mountains had been bald and rocky; here they began to be wooded with cedar and pine, and clusters of trees gave shelter to birds—a new and welcome sight—which could not have lived in the desert we had passed.

Descending a long hollow, towards the narrow valley of a stream, we saw before us a snowy mountain, far beyond which appeared another more lofty still. Good bunch grass began to appear on the hill sides, and here we found a singular variety of interesting shrubs. The changed appearance of the country infused among our people a more lively spirit, which was heightened

by finding at evening a halting place of very good grass on the clear waters

of the Santa Clara fork of the Rio Virgen.

May 11.—The morning was cloudy and quite cool, with a shower of rain—the first we have had since entering the desert, a period of twenty-seven days; and we seem to have entered a different climate, with the usual weather of the Rocky mountains. Our march to-day was very laborious, over very broken ground, along the Santa Clara river; but then the country is no longer so distressingly desolate. The stream is prettily wooded with sweet cottonwood trees—some of them of large size; and on the hills, where the nut pine is often seen, a good and wholesome grass occurs frequently. This cottonwood, which is now in fruit, is of a different species from any in Michaux's Sylva. Heavy dark clouds covered the sky in the evening, and a cold wind sprang up, making fires and overcoats comfortable.

May 12.—A little above our encampment, the river forked; and we continued up the right-hand branch, gradually ascending towards the summit of the mountain. As we rose towards the head of the creek, the snowy mountain on our right showed out handsomely-high and rugged with precipices, and covered with snow for about two thousand feet from their summits down. Our animals were somewhat repaid for their hard marches by an excellent camping ground on the summit of the ridge, which forms here the dividing chain between the waters of the Rio Virgen, which goes south to the Colorado, and those of Sevier river, flowing northwardly, and belonging to the Great Basin. We considered ourselves as crossing the rim of the basin; and, entering it at this point, we found here an extensive mountain meadow, rich in bunch grass, and fresh with numerous springs of clear water, all refreshing and delightful to look upon. It was, in fact, that las Vegas de Santa Clara, which had been so long presented to us as the terminating point of the desert, and where the annual caravan from California to New Mexico halted and recruited for some weeks. It was a very suitable place to recover from the fatigue and exhaustion of a month's suffering in the hot and sterile desert. The meadow was about a mile wide, and some ten miles long, bordered by grassy hills and mountains—some of the latter rising two thousand feet, and white with snow down to the level of the vegas. Its elevation above the sea was 5,280 feet; latitude, by observation, 37° 28' 28"; and its distance from where we first struck the Spanish trail about four hundred miles. Counting from the time we reached the desert, and began to skirt, at our descent from Waller's Pass in the Sierra Nevada, we had travelled 550 miles, occupying twenty-seven days, in that inhospitable region. In passing before the great caravan, we had the advantage of finding more grass, but the disadvantage of finding also the marauding savages, who had gathered down upon the trail, waiting the approach of that prey. This greatly increased our labors. besides costing us the life of an excellent man. We had to move all day in a state of watch, and prepared for combat—scouts and flankers out, a front and rear division of our men, and baggage animals in the centre. At night, camp duty was severe. Those who had toiled all day, had to guard, by turns, the camp and the horses all night. Frequently one-third of the whole party were on guard at once; and nothing but this vigilance saved us from attack. We were constantly dogged by bands, and even whole tribes of the marauders; and although Tabeau was killed, and our camp infested and insulted by some, while swarms of them remained on the hills and mountain

sides, there was the question of gas de Santa of the desert, relaxation, and are indispensation to the desert of t

After we le mous hunter a tioned, and w great caravan was a party o self from the desert rol and succeeded country, great brought him s

May 13.—
ment; and, re
scended into a
The next day
the right, whi
Basin. Sevie
the system of
Salt lake, and
wards the reg
several days
little streams
the changed
desert, and a
Rocky moun
in advance o

May 16. broad, at the little lake, we the base of the of mountain falling upon over a mount

May 17.road, we ag
through the
crossing the
foot of that
ed itself to
rocky, and
Sevier rivel
principal w
entered a r
the rich bu
growing as
its borderir

the clear waters

ith a shower of riod of twenty.

, with the usual very laborious, then the counprettily wooded and on the hills, rass occurs fredifferent species I the sky in the coats comforta-

d; and we conrds the summit eek, the snowy id rugged with feet from their r hard marches e, which forms en, which goes rth wardly, and is crossing the nere an extenvith numerous ipon. It was, ng presented to nnual caravan me weeks. It khaustion of a w was about a ills and mounite with snow vas 5,280 feet; where we first from the time rom Walker's upying twenore the great disadvantage own upon the ed our labors. ove all day in rs out, a front tre. At night, to guard, by of the whole saved us from tribes of the

fested and in-

nd mountain

sides, there was manifestly a consultation and calculation going on, to decide the question of attacking us. Having reached the resting place of the Vegus de Santa Clara, we had complete relief from the heat and privations of the desert, and some relaxation from the severity of camp duty. Some relaxation, and relaxation only—for camp guards, horse guards, and scouts, are indispensable from the time of leaving the frontiers of Missouri until we return to them.

After we left the Vegas, we had the gratification to be joined by the famous hunter and trapper, Mr. Joseph Walker, whom I have before mentioned, and who now became our guide. He had left California with the great caravan; and perceiving, from the signs along the trail, that there was a party of whites ahead, which he judged to be mine, he detached himself from the caravan, with eight men, (Americans,) and ran the gauntlet of the desert robbers, killing two, and getting some of the horses wounded, and succeeded in overtaking us. Nothing but his great knowledge of the country, great courage and presence of mind, and good rifles, could have

brought him safe from such a perilous enterprise.

May 13.—We remained one day at this noted place of rest and refreshment; and, resuming our progress in a northeastwardly direction, we descended into a broad valley, the water of which is tributary to Sevier lake. The next day we came in sight of the Wah-satch range of mountains on the right, white with snow, and here forming the southeast part of the Great Basin. Sevier lake, upon the waters of which we now were, belonged to the system of lakes in the eastern part of the Basin-of which, the Great Salt lake, and its southern limb, the Utah lake, were the principal-towards the region of which we were now approaching. We travelled for several days in this direction, within the rim of the Great Basin, crossing little streams which bore to the left for Sevier lake; and plainly seeing, by the changed aspect of the country, that we were entirely clear of the desert, and approaching the regions which appertained to the system of the Rocky mountains. We met, in this traverse, a few mounted Utah Indians, in advance of their main body, watching the approach of the great caravan. May 16.—We reached a small salt lake, about seven miles long and one

broad, at the northern extremity of which we encamped for the night. This little lake, which well merits its characteristic name, lies immediately at the base of the Wah-satch range, and nearly opposite a gap in that chain of mountains through which the Spanish trail passes; and which, again falling upon the waters of the Colorado, and crossing that river, proceeds

over a mountainous country to Santa Fé.

May 17.—After 440 miles of travelling on a trail, which served for a road, we again found ourselves under the necessity of exploring a track through the wilderness. The Spanish trail had borne off to the southeast, crossing the Wah-satch range. Our course led to the northeast, along the foot of that range, and leaving it on the right. The mountain presented itself to us under the form of several ridges, rising one above the other, rocky, and wooded with pine and cedar; the last ridge covered with snow. Sevier river, flowing northwardly to the lake of the same name, collects its principal waters from this section of the Wah-satch chain. We had now entered a region of great pastoral promise, abounding with the streams, the rich bunch grass, soil that would produce wheat, and indigenous flax growing as if it had been sown. Consistent with the general character of its bordering mountains, this fertility of soil and vegetation does not extend

Γ 174] 272

far into the Great Basin. Mr. Joseph Walker, our guide, and who has more knowledge of these parts than any man I know, informed me that all the country to the left was unknown to him, and that even the Digger tribes, which frequented Lake Sevier, could tell him nothing about it.

May 20.—We met a band of Utah Indians, headed by a well-known chief, who had obtained the American or English name of Walker, by which he is quoted and well known. They were all mounted, armed with rifles, and use their rifles well. The chief had a fusee, which he had carried slung, in addition to his rifle. They were journeying slowly towards the Spanish trail, to levy their usual tribute upon the great Californian caravan. They were robbers of a higher order than those of the desert. They conducted their depredations with form, and under the color of trade and toll for passing through their country. Instead of attacking and killing, they affect to purchase—taking the horses they like, and giving something nomial in return. The chief was quite civil to me. He was personally acquainted with his namesake, our guide, who made my name known to him. He knew of my expedition of 1842; and, as tokons of friendship, and proof that we had met, proposed an interchange of presents. We had no great store to choose out of; so he gave me a Mexican blanket, and I gave

him a very fire one which I had obtained at Vancouver.

May 23.—We reached Sevier river—the main tributary of the lake of the same name—which, deflecting from its northern course, here breaks from the mountains to enter the lake. It was really a fine river, from eight to twelve feet deep; and, after searching in vain for a fordable place, we made little boats (or, rather, rafts) out of bulrushes, and ferried across. These rafts are readily made, and give a good conveyance across a river. The rushes are bound in bundles, and tied hard; the bundles are tied down upon poles, as close as they can be pressed, and fashioned like a boat, in being broader in the middle and pointed at the ends. The rushes, being tubular and jointed, are light and strong. The raft swims well, and is shoved along by poles, or paddled, or pushed and pulled by swimmers, or drawn by ropes. On this occasion, we used ropes—one at each end—and rapidly drew our little float backwards and forwards, from shore to shore. The horses swam. At our place of crossing, which was the most northern point of its bend, the latitude was 39° 22' 19". The banks sustained the character for fertility and vegetation which we had seen for some days. The name of this river and lake was an indication of our approach to regions of which our people had been the explorers. It was probably named after some American trapper or hunter, and was the first American name we had met with since leaving the Columbia river. From the Dalles to the point where we turned across the Sierra Nevada, near 1,000 miles, we heard Indian names, and the greater part of the distance none; from Nueva Helyetia (Sacramento) to las Vegas de Santa Clara, about 1,000 more, all were Spanish; from the Mississippi to the Pacific, French and American or English were intermixed; and this prevalence of names indicates the national character of the first explorers.

We had here the misfortune to lose one of our people, François Badeau, who had been with me in both expeditions; during which he had always been one of my most faithful and efficient men. He was killed in drawing towards him a gun by the muzzle; the hammer being caught, discharged the gun, driving the ball through his head. We burried him on the banks

of the river.

Crossing the some mounta wards a high our right was constituting to (colorado. A of the mount which is sepa grounds.

Early the r to the broad ing towards t which was er with rifles, ar them, on the lake. Findir we removed fertile bottom the Great Sal tember. He markable as of food, and use for woun traordinary li rience of Mr dians. A fe we obtained much inferio

> We had no Dalles of the but by a rou ficient time r is a lake of r resort to it fo to the north, This is the r while the ot is a problem by mountain which suppl river is the grandeur of tains, has ob be, the term sation, is usi that this riv rally applied which will descriptive

son for takin

pecting them

, and who has med me that all en the Digger. g about it. a well-known of Walker, by ted, armed with ich he had car. slowly towards alifornian carae desert. They or of trade and and killing, they omething nomipersonally acknown to him. friendship, and s. We had no

ket, and I gave

of the lake of se, here breaks iver, from eight lable place, we ferried across. across a river. es are tied down a boat, in being s, being tubular is shoved along lrawn by ropes. pidly drew our ie horses swam. of its bend, the cter for fertility me of this river hich our people American trapmet with since where we turn-Indian names, elvetia (Sacrawere Spanish; r English were ional character

ançois Badeau, he had always lled in drawing ght, discharged the banks Crossing the next day a slight ridge along the river, we entered a handsome mountain valley covered with fine grass, and directed our course towards a high snowy peak, at the foot of which lay the Utah lake. On
our right was a bed of high mountains, their summits covered with snow,
constituting the dividing ridge between the Basin waters and those of the
(lolorado. At noon we fell in with a party of Utah Indians coming out
of the mountain, and in the afternoon encamped on a tributary to the lake,
which is separated from the waters of the Sevier by very slight dividing

Early the next day we came in sight of the lake; and, as we descended to the broad bottoms of the Spanish fork, three horsemen were seen galloping towards us, who proved to be Utah Indians-scouts from a village. which was encamped near the mouth of the river. They were aimed with rifles, and their horses were in good condition. We encamped near them, on the Spanish fork, which is one of the principal tributaries to the lake. Finding the Indians troublesome, and desirous to remain here a day, we removed the next morning farther down the lake, and encamped on a fertile bottom near the foot of the same mountainous ridge which borders the Great Salt lake, and along which we had journeyed the previous September. Here the principal plants in bloom were two, which were remarkable as affording to the Snake Indians—the one an abundant supply of food, and the other the most useful among the applications which they use for wounds. These were the kooyah plant, growing in fields of extraordinary luxuriance, and convolluria stellata, which, from the experience of Mr. Walker, is the best remedial plant known among those Indians. A few miles below us was another village of Indians, from which we obtained some fish—among them a few salmon trout, which were very much inferior in size to those along the Californian mountains. son for taking them had not yet arrived; but the Indians were daily expecting them to come up out of the lake.

We had now accomplished an object we had in view when leaving the Dalles of the Columbia in November last: we had reached the Utah lake; but by a route very different from what we had intended, and without sufficient time remaining to make the examinations which were desired. It is a lake of note in this country, under the dominion of the Utahs, who resort to it for fish. Its greatest breadth is about 15 miles, stretching far to the north, narrowing as it goes, and connecting with the Great Salt lake. This is the report, and which I believe to be correct; but it is fresh water, while the other is not only salt, but a saturated solution of salt; and here is a problem which requires to be solved. It is almost entirely surrounded by mountains, walled on the north and east by a high and snowy range, which supplies to it a fan of tributary streams. Among these, the principal river is the Timpan-ogo—signifying Rock river—a name which the rocky grandeur of its scenery, remarkable even in this country of rugged mountains, has obtained for it from the Indians. In the Utah language, og-wáhbe, the term for river, when coupled with other words in common conversation, is usually abbreviated to ogo; timpan signifying rock. It is probable that this river furr shed the name which on the older maps has been generally applied to the Great Salt lake; but for this I have preferred a name which will be regarded as highly characteristic, restricting to the river the descriptive term Timpan-ogo, and leaving for the lake into which it flows the name of the people who reside on its shores, and by which it is known throughout the country.

The volume of water afforded by the Timpan-ogo is probably equal to that of the Sevier river; and, at the time of our visit, there was only one place in the lake valley at which the Spanish fork was fordable. In the cove of mountains along its eastern shore, the lake is bordered by a plain, where the soil is generally good, and in greater part fertile; watered by a delta of prettily timbered streams. This would be an excellent locality for stock farms; it is generally covered with good bunch grass, and would abundantly produce the ordinary grains.

In arriving at the Utah lake, we had completed an immense circuit of twelve degrees diameter north and south, and ten degrees east and west: and found ourselves, in May, 1844, on the same sheet of water which we had left in September, 1843. The Utah is the southern limb of the Great Salt lake; and thus we had seen that remarkable sheet of water both at its northern and southern extremity, and were able to fix its position at these The circuit which we had made, and which had cost us eight months of time, and 3,500 miles of travelling, had given us a view of Oregon and of North California from the Rocky mountains to the Pacific ocean, and of the two principal streams which form bays or harbors on the coast of that sea. Having completed this circuit, and being now about to turn the back upon the Pacific slope of our continent, and to recross the Rocky mountains, it is natural to look back upon our footsteps, and take some brief view of the leading features and general structure of the country we had traversed. These are peculiar and striking, and differ essentially from the Atlantic side of our country. The mountains all are higher, more numerous, and more distinctly defined in their ranges and directions; and, what is so contrary to the natural order of such formations, one of these ranges, which is near the coast, (the Sierra Nevada and the Coast Range,) presents higher elevations and peaks than any which are to be found in the Rocky mountains themselves. In our eight months' circuit, we were never out of sight of snow; and the Sierra Nevada, where we crossed it, was near 2,000 feet higher than the South Pass in the Rocky mountains. In height, these mountains greatly exceed those of the Atlantic side, constantly presenting peaks which enter the region of eternal snow; and some of them volcanic, and in a frequent state of activity. They are seen at great distances, and guide the traveller in his courses.

The course and elevation of these ranges give direction to the rivers and character to the coast. No great river does, or can, take its rise below the Cascade and Sierra Nevada range; the distance to the sea is too short to admit of it. The rivers of the San Francisco bay, which are the largest after the Columbia, are local to that bay, and lateral to the coast, having their sources about on a line with the Dalles of the Columbia, and running each in a valley of its own, between Coast range and the Cascade and Sierra Nevada range. The Columbia is the only river which traverses the whole breadth of the country, breaking through all the ranges, and entering the sea. Drawing its waters from a section of ten degrees of latitude in the Rocky mountains, which are collected into one stream by three main forks (Lewis's, Clark's, and the North fork) near the centre of the Oregon valley, this great river thence proceeds by a single channel to the sea, while its three forks lead each to a pass in the mountains, which opens the way into

the interior of region gives an inlet and outlet the mountains; Pacific and the commerce, of n This gives it a injury if lost. side of our cor waters of the A their different er cation with the

The Pacific coast of the A sounds, and rive channels into the trary, is high an the heart of the iron bound. A tains, standing a to get through vended. This strains, with its commense militar pregnable count. Differing so

mountains, and

and singular fea often spoken, ar to ascertain. It and hunters as I Sierra Nevada observations con those parts, info succession of la connexion with fornia. He des streams, and ev in the general understanding 1 lishes an equilib whirlpools and nable way of c The structure o for the waters v Sierra Nevada, the Columbia or of which would This would be Great Salt lake many streams, a

falling into it. T

nich it is known

bably equal to
was only one
dable. In the
ered by a plain,
watered by a
cellent locality
rass, and would

ense circuit of east and west: vater which we b of the Great ater both at its osition at these d cost us eight us a view of to the Pacific harbors on the g now about to to recross the teps, and take re of the couniffer essentially re higher, more lirections; and, s, one of these Coast Range,) be found in the we were never rossed it, was nountains. In ntic side, conow; and some

the rivers and rise below the stoo short to are the largest coast, having a, and running ade and Sierra rises the whole dentering the atitude in the pree main forks Oregon valley, sea, while its the way into

the interior of the continent. This fact in relation to the rivers of this region gives an immense value to the Columbia. Its mouth is the only inlet and outlet to and from the sea; its three forks lead to the passes in the mountains; it is therefore the only line of communication between the Pacific and the interior of North America; and all operations of war or commerce, of national or social intercourse, must be conducted upon it. This gives it a value beyond estimation, and would involve irreparable injury if lost. In this unity and concentration of its waters, the Pacific side of our continent differs entirely from the Atlantic side, where the waters of the Allegany mountains are dispersed into many rivers, having their different entrances into the sea, and opening many lines of communication with the interior.

The Pacific coast is equally different from that of the Atlantic. The coast of the Atlantic is low and open, indented with numerous bays, sounds, and river estuaries, accessible every where, and opening by many channels into the heart of the country. The Pacific coast, on the contrary, is high and compact, with few bays, and but one that opens into the heart of the country. The immediate coast is what the seamen call iron bound. A little within, it is skirted by two successive ranges of mountains, standing as ramparts between the sea and the interior country; and to get through which, there is but one gate, and that narrow and easily defended. This structure of the coast, backed by these two ranges of mountains, with its concentration and unity of waters, gives to the country an immense military strength, and will probably render Oregon the most im-

pregnable country in the world. Differing so much from the Atlantic side of our continent, in coast, mountains, and rivers, the Pacific side differs from it in another most rare. and singular feature—that of the Great interior Basin, of which I have so often spoken, and the whole form and character of which I was so anxious to ascertain. Its existence is vouched for by such of the American traders and hunters as have some knowledge of that region; the structure of the Sterra Nevada range of mountains requires it to be there; and my ownobservations confirm it. Mr. Joseph Walker, who is so well acquainted in those parts, informed me that, from the Great Salt lake west, there was a succession of lakes and rivers which have no outlet to the sea, nor any connexion with the Columbia, or with the Colorado of the Gulf of California. He described some of these lakes as being large, with numerous streams, and even considerable rivers, falling into them. In fact, all concur in the general report of these interior rivers and lakes; and, for want of understanding the force and power of evaporation, which so soon establishes an equilibrium between the loss and supply of waters, the fable of whirlpools and subterraneous outlets has gained belief, as the only imaginable way of carrying off the waters which have no visible discharge. The structure of the country would require this formation of interior lakes; for the waters which would collect between the Rocky mountains and the Sierra Nevada, not being able to cross this formidable barrier, nor to get to the Columbia or the Colorado, must naturally collect into reservoirs, each of which would have its little system of streams and rivers to supply it. This would be the natural effect; and what I saw went to confirm it. The Great Salt lake is a formation of this kind, and quite a large one; and having many streams, and one considerable river, four or five hundred miles long, falling into it. This lake and river I saw and examined myself; and also saw

the Wah-satch and Bear River mountains which enclose the waters of the lake on the east, and constitute, in that quarter, the rim of the Great Basin. Afterwards, along the eastern base of the Sierra Nevada, where we travelled for forty-two days, I saw the line of lakes and rivers which lie at the foot of that Sierra; and which Sierra is the western rim of the Basin, In going down Lewis's fork and the main Columbia, I crossed only inferior streams coming in from the left, such as could draw their water from a short distance only; and I often saw the mountains at their heads, white with snow; which, all accounts said, divided the waters of the desert from those of the Columbia, and which could be no other than the range of mountains which form the rim of the Basin on its northern side. And in returning from California along the Spanish trail, as far as the head of the Santa Clara fork of the Rio Virgen, I crossed only small streams making their way south to the Colorado, or lost in sand—as the Mo-hah-ve; while to the left, lofty mountains, their summits white with snow, were often visible, and which must have turned water to the north as well as to the south, and thus constituted, on this part, the southern rim of the Basin. At the head of the Santa Clara fork, and in the Vegas de Santa Clara, we crossed the ridge which parted the two systems of waters. We entered the Basin at that point, and have travelled in it ever since, having its southeastem rim (the Wah-satch mountain) on the right, and crossing the streams which flow down into it. The existence of the Basin is therefore an established fact in my mind; its extent and contents are yet to be better ascertained. It cannot be less than four or five hundred miles each way, and must lie principally in the Alta California; the demarcation latitude of 42° probably cutting a segment from the north part of the rim. Of its interior, but little is known. It is called a desert, and, from what I saw of it, sterility may be its prominent characteristic; but where there is so much water, there must be some ousis. The great river, and the great lake, reported, may not be equal to the report; but where there is so much snow, there must be streams; and where there is no outlet, there must be lakes to hold the accumulated waters, or sands to swallow them up. In this eastern part of the Basin, containing Sevier, Utah, and the Great Salt lakes, and the rivers and creeks falling into them, we know there is good soil and good grass, adapted to civilized settlements. In the western part, on Salmon Trout river, and some other streams, the same remark may be made.

The contents of this Great Basin are yet to be examined. That it is peopled, we know; but miserably and sparsely. From all that I heard and saw, I should say that humanity here appeared in its lowest form, and in its most elementary state. Dispersed in single families; without fire arms; eating seeds and insects; digging roots, (and hence their name)—such is the condition of the greater part. Others are a degree higher, and live in communities upon some lake or river that supplies fish, and from which they repulse the miserable Digger. The rabbit is the largest animal known in this desert; its flesh affords a little meat; and their bag-like covering is made of its skins. The wild sage is their only wood, and here it is of extraordinary size—sometimes a foot in diameter, and six or eight feet high. It serves for fuel, for building material, for shelter to the rabbits, and for some sort of covering for the feet and legs in cold weather. Such are the accounts of the inhabitants and productions of the Great Basin; and which, though imperfect, must have some foundation, and excite our desire to know

the whole.

The whole ide country, and ex their own system in Asia; people with no other oche seen in that are new and strelated. But I to satisfy curiosite will countries to

will complete w This account Alta California, justify a separate tions, and for se only say, in gen culture which in he inserior to the while in the rea grazing capabili an element of ir valuable grasses frontier, and ext it is the short cu name of buffalo West of those m bunch grass, and both exhibit the thousand feet. vans can find su number of cava and thus men a

> winter in the sh Commercially as it is by the n elements of com it naturally will

> Turning our left the Utah la which is dispersively to the necessary to the ley, the mounta trail facilitated with excellent severy where the

At our enca of the branche displayed in ar variety of fossi

It will be re

the waters of the The whole idea of such a desert, and such a people, is a novelty in our the Great Basin. country, and excites Asiatic, not American ideas. Interior basins, with , where we travtheir own systems of lakes and rivers, and often sterile, are common enough s which lie at the in Asia; people still in the elementary state of families, living in deserts, of the Basin. In with no other occupation than the mere animal search for food, may still ssed only inferior he seen in that ancient quarter of the globe; but in America such things eir water from a are new and strange, unknown and unsuspected, and discredited when heir heads, white mlated. But I flatter myself that what is discovered, though not enough of the desert from to satisfy curiosity, is sufficient to excite it, and that subsequent explorations han the range of will complete what has been commenced. ern side. And in This account of the Great Basin, it will be remembered, belongs to the as the head of the l streams making Io-hah ve ; while

v, were often visi-

ell as to the south,

e Basin. At the

Clara, we crossed

entered the Basin

g its southeastern

the streams which

re an established

petter ascertained.

vay, and must lie

ide of 42° proba-

Of its interior, but

aw of it, sterility

s so much water.

at lake, reported.

much snow, there

t be lakes to hold

at Salt lakes, and

is good soil and

tern part, on Sal-

ark may be made.

nined. That it is Il that I heard and

west form, and in

without fire arms;

name)—such is

igher, and live in

, and from which

est animal known

g-like covering is d here it is of ex-

or eight feet high.

e rabbits, and for

er. Such are the

Basin; and which,

our desire to know

In this eastern

Alla California, and has no application to Oregon, whose capabilities may justify a separate remark. Referring to my journal for particular descriptions, and for sectional boundaries between good and bad districts, I can only say, in general and comparative terms, that, in that branch of agriculture which implies the cultivation of grains and staple crops, it would he inferior to the Atlantic States, though many parts are superior for wheat; while in the rearing of flocks and herds it would claim a high place. Its grazing capabilities are great; and even in the indigenous grass now there, an element of individual and national wealth may be found. In fact, the raluable grasses begin within one hundred and fifty miles of the Missouri frontier, and extend to the Pacific ocean. East of the Rocky mountains, it is the short curly grass, on which the buffalo delight to feed, (whence its name of buffalo,) and which is still good when dry and apparently dead. West of those mountains it is a larger growth, in clusters, and hence called bunch grass, and which has a second or fall growth. Plains and mountains both exhibit them; and I have seen good pasturage at an elevation of ten thousand feet. In this spontaneous product, the trading or travelling cararans can find subsistence for their animals; and in military operations any number of cavalry may be moved, and any number of cattle may be driven; and thus men and horses be supported on long expeditions, and even in winter in the sheltered situations.

Commercially, the value of the Oregon country must be great, washed as it is by the north Pacific ocean—fronting Asia—producing many of the elements of commerce—mild and healthy in its climate—and becoming, as it naturally will, a thoroughfare for the East India and China trade.

Turning our faces once more eastward, on the morning of the 27th we left the Utah lake, and continued for two days to ascend the Spanish fork, which is dispersed in numerous branches among very rugged mountains, which afford few passes, and render a familiar acquaintance with them necessary to the traveller. The stream can scarcely be said to have a valley, the mountains rising often abruptly from the water's edge; but a good trail facilitated our travelling, and there were frequent bottoms, covered with excellent grass. The streams are prettily and variously wooded; and every where the mountain shows grass and timber.

At our encampment on the evening of the 28th, near the head of one of the branches we had ascended, strata of bituminous limestone were displayed in an escarpment on the river bluffs, in which were contained a variety of fossil shells of new species.

It will be remembered, that in crossing this ridge about 120 miles to the northward in August last, strata of fossiliferous rock were discovered; which

have been referred to the colitic period; it is probable that these rocks also

belong to the same formation.

A few miles from this encampment we reached the head of the stream: and crossing, by an open and easy pass, the dividing ridge which separates the waters of the Great Basin from those of the Colorado, we reached the head branches of one of its larger tributaries, which, from the decided color of its waters, has received the name of White river. The snows of the mountains were now beginning to melt, and all the little rivulets were running by in rivers, and rapidly becoming difficult to ford. Continuing a few miles up a branch of White river, we crossed a dividing ridge between its waters and those of the Uintuh. The approach to the pass, which is the best known to Mr. Walker, was somewhat difficult for packs, and impracticable for wagons—all the streams being shut in by narrow ravines, and the narrow trail along the steep hill sides allowing the passage of only one animal at a time. From the summit we had a fine view of the snowy Bear River range; and there were still remaining beds of snow on the cold sides of the hills near the pass. We descended by a narrow ravine, in which was rapidly gathered a little branch of the Uintah, and halted to noon about 1,500 feet below the pass, at an elevation, by the boiling point, of 6.900 feet above the sea.

The next day we descended along the river, and about noon reached a point where three forks come together. Fording one of these with some difficulty, we continued up the middle branch, which, from the color of its waters, is named the Red river. The few passes, and extremely rugged nature of the country, give to it great strength, and secure the Utahs from the intrusion of their enemies. Crossing in the afternoon a somewhat broken highland, covered in places with fine grasses, and with cedar on the hill sides, we encamped at evening on another tributary to the Uintah, called the Duchesne fork. The water was very clear, the stream not being yet swollen by the melting snows; and we forded it without any difficulty. It is a considerable branch, being spread out by islands, the largest am being about a hundred feet wide; and the name it bears is probably that

of some old. French trapper.

The next day we continued down the river, which we were twice obliged to cross; and, the water having risen during the night, it was almost every where too deep to be forded. After travelling about sixteen miles, we encamped again on the left bank.

I obtained here an occultation of δ Scorpii at the dark limb of the moon, which gives for the longitude of the place 112° 18′ 30″, and the latitude

40° 18' 53".

June 1.—We left to day the Duchesne fork, and, after traversing a broken country for about sixteen miles, arrived at noon at another considerable branch, a river of great velocity, to which the trappers have improperly given the name of Lake fork. The name applied to it by the Indians signifies great swiftness, and is the same which they use to express the speed of a race horse. It is spread out in various channels over several hundred yards, and is every where too deep and swift to be forded. At this season of the year, there is an uninterrupted noise from the large rocks which are rolled along the bed. After infinite difficulty, and the delay of a day, we succeeded in getting the stream bridged, and got over with the loss of one of our animals. Continuing our route across a broken country, of which the higher parts were rocky and timbered with cedar, and the lower parts

covered with Uintah fort, a fork of the Ucult as the La to be bridged very great di situated a sho the river.

By an immoccultation of 56' 42", the 1

It has a mo with the usus sugar and con ceptable char past. I stren Archambeau Carson and O

On the mo continued ou addition to ou again checke tained until r

An immers 27' 07", the l In the afte

after travellin we found exc A new specie upon the ani this point, by Colorado belcipient of all the Great Ba

On the 7th little valleys verge of a ste hole." This cañons throu valley, about yards in breat many places had been purposite banks tah waters. most eastern which was oriver, was 46

This fort wa men of the garr sent, and so esca

t these rocks also

ad of the stream; e which separates o, we reached the the decided color The snows of the ittle rivulets were rd. Continuing a ing ridge between the pass, which is for packs, and im. y narrow ravines. e passage of only view of the snowy snow on the cold narrow ravine, in tah, and halted to the boiling point.

ut noon reached a f these with some om the color of its extremely rugged re the Utahs from ncon a somewhat and with cedar on ary to the Uintah, stream not being out any difficulty. s, the largest arm rs is probably that

vere twice obliged was almost every teen miles, we en-

limb of the moon, ', and the latitude

raversing a broken other considerable have improperly by the Indians sigexpress the speed er several hundred d. At this season e rocks which are lelay of a day, we ith the loss of one country, of which nd the lower parts

covered with good grass, we reached, on the afternoon of the 3d, the Unitah fort, a trading post belonging to Mr. A. Roubideau, on the principal fork of the Uintah river. We found the stream nearly as rapid and difficult as the Lake fork, divided into several channels, which were too broad to be bridged. With the aid of guides from the fort, we succeeded, with very great difficulty, in fording it; and encamped near the fort, which is situated a short distance above the junction of two branches which make the river.

By an immersion of the 1st satellite, (agreeing well with the result of the occultation observed at the Duchesne fork,) the longitude of the post is 109°

56' 42", the latitude 40° 27' 45".

It has a motley garrison of Canadian and Spanish enguges and hunters, with the usual number of Indian women. We obtained a small supply of sugar and coffee, with some dried meat and a cow, which was a very acceptable change from the pinoli on which we had subsisted for some weeks past. I strengthened my party at this place by the addition of Auguste Archambeau, an excellent voyageur and hunter, belonging to the class of Carson and Godey.

On the morning of the 5th we left the fort* and the Uintah river, and continued our road over a broken country, which afforded, however, a rich addition to our botanical collection; and, after a march of 25 miles, were again checked by another stream, called Ashley's fork, where we were de-

tained until noon of the next day.

An immersion of the 2d satellite gave for this place a longitude of 109°

27' 07", the latitude by observation being 40° 28' 07".

In the afternoon of the next day we succeeded in finding a ford; and, after travelling fifteen miles, encamped high up on the mountain side, where we found excellent and abundant grass, which we had not hitherto seen. A new species of elymus, which had a purgative and weakening effect upon the animals, had occurred abundantly since leaving the fort. From this point, by observation 7,300 feet above the sea, we had a view of the Colorado below, shut up amongst rugged mountains, and which is the recipient of all the streams we had been crossing since we passed the rim of the Great Basin at the head of the Spanish fork.

On the 7th we had a pleasant but long day's journey, through beautiful little valleys and a high mountain country, arriving about evening at the verge of a steep and rocky ravine, by which we descended to "Brown's hole." This is a place well known to trappers in the country, where the cañons through which the Colorado runs expand into a narrow but pretty valley, about sixteen miles in length. The river was several hundred yards in breadth, swollen to the top of its banks, near to which it was in many places fifteen to twenty feet deep. We repaired a skin boat which had been purchased at the fort, and, after a delay of a day, reached the opposite banks with much less delay than had been encountered on the Uintah waters. According to information, the lower end of the valley is the most eastern part of the Colorado; and the latitude of our encampment, which was opposite to the remains of an old fort on the left bank of the river, was 40° 46' 27", and, by observation, the elevation above the sea

This fort was attacked and taken by a band of the Utah Indians since we passed it; and the men of the garrison killed, the women carried off. Mr. Roubideau, a trader of St. Louis, was absent, and so escaped the fate of the rest.

5,150 feet. The bearing to the entrance of the canon below was south 20° east. Here the river enters between lofty precipices of red rock, and the country below is said to assume a very rugged character; the river and its affluents passing through canons which forbid all access to the water. This sheltered little valley was formerly a favorite wintering ground for the trappers, as it afforded them sufficient pasturage for their animals, and

the surrounding mountains are well stocked with game.

We surprised a flock of mountain sheep as we descended to the river. and our hunters killed several. The bottoms of a small stream called the Vermillion creek, which enters the left bank of the river a short distance below our encampment, were covered abundantly with F. vermicularis. and other changed accous shrubs. From the lower end of Brown's hole we issued by a remarkably dry canon, fifty or sixty yards wide, and rising as we advanced, to the height of six or eight hundred feet. Issuing from this, and crossing a small green valley, we entered another rent of the same nature, still narrower than the other, the rocks on either side rising in nearly vertical precipices perhaps 1,500 feet in height. These places are mentioned, to give some idea of the country lower down on the Colorado, to which the trappers usually apply the name of a canon country. The canon opened upon a pond of water, where we halted to noon. Several flocks of mountain sheep were here among the rocks, which rung with volleys of small arms. In the afternoon we entered upon an ugly, barren, and broken country, corresponding well with that we had traversed a few degrees north, on the same side of the Colorado. The Vermillion creek afforded us brackish water and indifferent grass for the night.

A few scattered cedar trees were the only improvement of the country on the following day; and at a little spring of bad water, where we halted to noon, we had not even the shelter of these from the hat rays of the sun. At night we encamped in a fine grove of cottonwood trees, on the banks of the Elk Head river, the principal fork of the Yampah river, commonly called by the trappers the Bear river. We made here a very strong cord and fort, and formed the camp into vigilant guards. The country we were now entering is constantly infested by war parties of the Sioux and other Indians, and is considered among the most dangerous war grounds in the Rocky mountains; parties of whites having been repeatedly defeated on

this river.

On the 11th we continued up the river, which is a considerable stream, fifty to a hundred yards in width, handsomely and continuously wooded with groves of the narrow-leaved cottonwood, (populus angustifolia;) with these were thickets of willow and grain du bœuf. The characteristic plant along the river is F. vermicularis, which generally covers the bottoms; mingled with this, are saline shrubs and artemisia. The new variety of grass which we had seen on leaving the Uintah fort had now disappeared. The country on either side was sandy and poor, scantily wooded with cedars, but the river bottoms afforded good pasture. Three antelopes were killed in the afternoon, and we encamped a little below a branch of the river, called St. Vrain's fork. A few miles above was the fort at which Frapp's party had been defeated two years since; and we passed during the day a place where Carson had been fired upon so close that one of the men had five bullets through his body. Leaving this river the next morning, we took our way across the hills, where every hollow had a spring of running water, with good grass.

Yesterday which divide among the lo began to imp but the hills, of the mounts of a lupinus. buffalo, and as if they had noon on St. I mountain she showed us th safe to encan ets, we ascen grove, near t fine cows ner antelopes we herds of buffi more various we had visite and its dange

ing was beau rectly toward and level pla we entered a the ground a towards mid saw ourselve little stream the Platte, co a pretty stream

June 13 .-

Issuing fro valley of the of the Sweet obscured the

We were home would ground alrea excite curios wit: the ap Platte, the gulf of Calif remarkable One of these and a visit t Rocky mou all, with the tain in this the rivers, th tain passes, est, and, alt

w was south 20° ed rock, and the r; the river and ss to the water. ring ground for neir animals, and

ded to the river, stream called the a short distance F. vermicularis. of Brown's hole wide, and rising, t. Issuing from rent of the same e r sing in nearly places are ment ie Colorado, to intry. The canon Several flocks of with volleys of rren, and broken d a few degrees a creek afforded

t of the country where we halted t rays of the sun. s, on the banks of river, commonly very strong corul country we were Sioux and other grounds in the edly defeated on

siderable stream, nuously wooded angustifolia;) he characteristic covers the bot-The new variety had now disapscantily wooded e. Three antee below a branch was the fort at and we passed so close that one is river the next y hollow had a

vesterday and to-day we have had before our eyes the high mountains which divide the Pacific from the Mississippi waters; and entering here among the lower spurs, or foot hills of the range, the face of the country hegan to improve with a magical rapidity. Not only the river bottoms, but the hills, were covered with grass; and among the usual varied flora of the mountain region, these were occasionally blue with the showy bloom of a lupinus. In the course of the morning we had the first glad view of buffalo, and welcomed the appearance of two old bulls with as much joy as if they had been messengers from home; and when we descended to noon on St. Vrain's fork, an affluent of Green river, the hunters brought in mountain sheep and the meat of two fat bulls. Fresh entrails in the river showed us that there were Indians above; and, at evening, judging it unsafe to encamp in the bottoms, which were wooded only with willow thickets, we ascended to the spurs above, and forted strongly in a small aspen grove, near to which was a spring of cold water. The hunters killed two fine cows near the camp. A band of elk broke out of a neighboring grove; antelopes were running over the hills; and on the opposite river plains, herds of buffalo were raising clouds of dust. The country here appeared more variously stocked with game than any part of the Rocky mountains we had visited; and its abundance is owing to the excellent pasturage, and its dangerous character as a war ground.

June 13.—There was snow here near our mountain camp, and the morning was beautiful and cool. Leaving St. Vrain's fork, we took our way directly towards the summit of the dividing ridge. The bottoms of the streams and level places were wooded with aspens; and as we neared the summit, we entered again the piney region. We had a delightful morning's ride, the ground affording us an excellent bridle path, and reached the summit towards midday, at an elevation of 8,000 feet. With joy and exultation we saw ourselves once more on the top of the Rocky mountains, and beheld a little stream taking its course towards the rising sun. It was an affluent of the Platte, called Pullam's fork, and we descended to noon upon it. It is a pretty stream, twenty yards broad, and bears the name of a trapper who,

some years since, was killed here by the Gros Ventre Indians.

Issuing from the pines in the afternoon, we saw spread out before us the valley of the Platte, with the pass of the Medicine Butte beyond, and some of the Sweet Water mountains; but a smoky haziness in the air entirely

obscured the Wind River chain.

We were now about two degrees south of the South Pass, and our course home would have been eastwardly; but that would have taken us over ground already examined, and therefore without the interest which would excite curiosity. Southwardly there were objects worthy to be explored, to wit: the approximation of the head waters of three different rivers—the Platte, the Arkansas, and the Grand River fork of the Rio Colorado of the gulf of California; the Passes at the heads of these rivers; and the three remarkable mountain coves, called Parks, in which they took their rise. One of these Parks was, of course, on the western side of the dividing ridge; and a visit to it would require us once more to cross the summit of the Rocky mountains to the west, and then to re-cross to the east; making, in all, with the transit we had just accomplished, three crossings of that mountain in this section of its course. But, no matter. The coves, the heads of the rivers, the approximation of their waters, the practicability of the mountain passes, and the locality of the THREE PARKS, were all objects of interest, and, although well known to hunters and trappers, were unknown to

science and to history. We therefore changed our course, and turned up the valley of the Platte instead of going down it.

We crossed several small affluents, and again made a fortified camp in a grove. The country had now become very beautiful—rich in water, grass, and game; and to these were added the charm of scenery and pleasant weather.

June 14.—Our route this morning lay along the foot of the mountain, over the long low spurs which sloped gradually down to the river, forming the broad valley of the Platte. The country is beautifully watered. In almost every hollow ran a clear, cool mountain stream; and in the course of the morning we crossed seventeen, several of them being large creeks, forty to fifty feet wide, with a swift current, and tolerably deep. These were variously wooded with groves of aspen and cottonwood, with willow, cherry, and other shrubby trees. Buffalo, antelope, and elk, were frequent during the day; and, in their abundance, the latter sometimes reminded us slightly of the Sacramento valley.

We halted at noon on Potter's fork—a clear and swift stream, forty yards wide, and in many places deep enough to swim our animals; and in the evening encamped on a pretty stream, where there were several beaver dams, and many trees recently cut down by the beaver. We gave to this the name of Beaver Dam creek, as now they are becoming sufficiently rare to distinguish by their name the streams on which they are found. In this mountain they occurred more abundantly than elsewhere in all our journey, in which their vestiges had been scarcely seen.

The next day we continued our journey up the valley, the country presenting much the same appearance, except that the grass was more scanty on the ridges, over which was spread a scrubby growth of sage; but still the bottoms of the creeks were broad, and afforded good pasture grounds. We had an animated chase after a grizzly bear this morning, which we tried to lasso. Fuentes threw the lasso upon his neck, but it slipped off, and he escaped into the dense thickets of the creek, into which we did not like to venture. Our course in the afternoon brought us to the main Platte river, here a handsome stream, with a uniform breadth of seventy yards, except where widened by frequent islands. It was apparently deep, with a moderate current, and wooded with groves of large willow.

The valley narrowed as we ascended, and presently degenerated into a gorge, through which the river passed as through a gate. We entered it, and found ourselves in the New Park—a beautiful circular valley of thirty miles diameter, walled in all round with snowy mountains, rich with water and with grass, fringed with pine on the mountain sides below the snow line, and a paradise to all grazing animals. The Indian name for it signifies "cow lodge," of which our own may be considered a translation; the enclosure, the grass, the water, and the herds of buffalo roaming over it, naturally presenting the idea of a park. We halted for the night just within the gate, and expected, as usual, to see herds of buffalo; but an Arapahoe village had been before us, and not one was to be seen. Latitude of the encampment 40° 52′ 44″. Elevation by the boiling point 7,720 feet.

It is from this elevated *cove*, and from the gorges of the surrounding mountains, and some lakes within their bosoms, that the Great Platte river collects its first waters, and assumes its first form; and certainly no river could ask a more beautiful origin.

June 16 .- In the morning we pursued our way through the Park, follow-

ing a princi ones, a bold sues from a ing we ence tude of the

June 17.
foot hills of
surprised a
made by bi
of the mor
a pass which
led among
carried us of

weather of from the parton noon on which is for the found to coming out desirous to on a small through this stead of be surrounded quaking as

June 18

morning th about 30 A men for ga encamped through th they appe village. K into the be being up, time to bu defended We had s peared or We plant truce, wit Sioux we friendly t cil had be attacking been car some fev plains, o

ple to at

e, and turned up

fortified camp in —rich in water, cenery and pleas-

of the mountain, he river, forming watered. In all in the course of arge creeks, forty ep. These were od, with willow, lk, were frequent etimes reminded

eam, forty yards
nals; and in the
e several beaver
We gave to this
sufficiently rare
e found. In this
all our journey,

the country prevas more scanty f sage; but still pasture grounds. rning, which we ut it slipped off, rhich we did not the main Platte f seventy yards, ently deep, with

enerated into a
We entered it,
valley of thirty
rich with water
below the snow
ame for it signiranslation; the
oaming over it,
ight just within
it an Arapahoe
Latitude of the

7,720 feet. ne surrounding eat Platte river tainly no river

e Park, follow-

ing a principal branch of the Platte, and crossing, among many smaller ones, a bold stream, scarcely fordable, called Lodge Pole fork, and which issues from a lake in the mountains on the right, ten miles long. In the evening we encamped on a small stream, near the upper end of the Park. Latitude of the camp 40° 33′ 22″.

June 17.—We continued our way among the waters of the Perk, over the foot hills of the bordering mountains, where we found good pasturage, and surprised and killed some buffalo. We fell into a broad and excellent trail, made by buffalo, where a wagon would pass with ease; and, in the course of the morning, we crossed the summit of the Rocky mountains, through a pass which was one of the most beautiful we had ever seen. The trail led among the aspens, through open grounds, richly covered with grass, and carried us over an elevation of about 9,000 feet above the level of the sea.

The country appeared to great advantage in the delightful summer weather of the mountains, which we still continued to enjoy. Descending from the pass, we found ourselves again on the western waters; and halted to noon on the edge of another mountain valley, called the Old Park, in which is formed Grand river, one of the principal branches of the Colorado of California. We were now moving with some caution, as, from the trail, we found the Arapahoe village had also passed this way. As we were coming out of their enemy's country, and this was a war ground, we were desirous to avoid them. After a long afternoon's march, we halted at night on a small creek, tributary to a main fork of Grand river, which ran through this portion of the valley. The appearance of the country in the Old Park is interesting, though of a different character from the New; instead of being a comparative plain, it is more or less broken into hills, and surrounded by the high mountains, timbered on the lower parts with quaking asp and pines.

June 18.—Our scouts, who were as usual ahead, made from a butte this morning the signal of Indians, and we rode up in time to meet a party of about 30 Arapahoes. They were men and women going into the hills—the men for game, the women for roots—and informed us that the village was encamped a few miles above, on the main fork of Grand river, which passes through the midst of the valley. I made them the usual presents; but they appeared disposed to be unfriendly, and galloped back at speed to the village. Knowing that we had trouble to expect, I descended immediately into the bottoms of Grand river, which were overflowed in places, the river being up, and made the best encampment the ground afforded. We had no time to build a fort, but found an open place among the willows, which was defended by the river on one side and the overflowed bottoms on the other. We had scarcely made our few preparations, when about 200 of them appeared on the verge of the bottom, mounted, painted, and armed for war. We planted the American flag between us; and a short parley ended in a truce, with something more than the usual amount of presents. About 20 Sioux were with them—one of them an old chief, who had always been friendly to the whites. He informed me that, before coming down, a council had been held at the village, in which the greater part had declared for attacking us—we had come from their enemies, to whom we had doubtless been carrying assistance in arms and ammunition; but his own party, with some few of the Arapahoes who had seen us the previous year in the plains, opposed it. It will be remembered that it is customary for this people to attack the trading parties which they meet in this region, considering all whom they meet on the western side of the mountains to be their enemies. They deceived me into the belief that I should find a ford at their village, and I could not avoid accompanying them; but put several sloughs between us and their village, and forted strongly on the banks of the river, which was every where rapid and deep, and over a hundred yards in breadth. The camp was generally crowded with Indians; and though the baggage was carefully watched and covered, a number of things were stolen.

The next morning we descended the river for about eight miles, and halted a short distance above a cañon, through which Grand river issues from the Park. Here it was smooth and deep, 150 yards in breadth, and its elevation at this point 6,700 feet. A frame for the boat being very soon made, our baggage was ferried across; the horses, in the mean time, swimming over. A southern fork of Grand river here makes its junction, nearly opposite to the branch by which we had entered the valley, and up this we continued for about eight miles in the afternoon, and encamped in a bottom on the left bank, which afforded good grass. At our encampment it was 70 to 90 yards in breadth, sometimes widened by islands, and separated into several channels, with a very swift current and bed of rolled rocks.

On the 20th we travelled up the left bank, with the prospect of a bad road, the trail here taking the opposite side; but the stream was up, and nowhere fordable. A piney ridge of mountains, with bare rocky peaks, was on our right all the day, and a snowy mountain appeared ahead. We crossed many foaming torrents with rocky beds, rushing down to the river; and in the evening made a strong fort in an aspen grove. The valley had already become very narrow, shut up more slosely in densely timbered mountains, the pines sweeping down the verge of the bottoms. The coq de prairie (tetrao europhasianus) was occasionally seen among the sage.

We saw to day the returning trail of an Arapahoe party which had been sent from the village to look for Utahs in the Bayou Salade, (South Park;) and it being probable that they would visit our camp with the desire to re-

turn on norseback, we were more than usually on the alert.

Here the river diminished to 35 yards, and, notwithstanding the number of affluents we had crossed, was still a large stream, dashing swiftly by, with a great continuous fall, and not yet fordable. We had a delightful ride along a good trail among the fragrant pines; and the appearance of buffalo in great numbers indicated that there were Indians in the Bayou Salade, (South Park,) by whom they were driven out. We halted to noon under the shade of the pines, and the weather was most delightful. The country was literally alive with buffalo; and the continued echo of the hunter's rifles on the other side of the river for a moment made me uneasy, thinking perhaps they were engaged with Indians; but in a short time they came into camp with the meat of seven fat cows.

During the earlier part of the day's ride, the river had been merely a narrow ravine between high piney mountains, backed on both sides, but particularly on the west, by a line of snowy ridges; but, after several hours' ride, the stream opened out into a valley with pleasant bottoms. In the afternoon the river forked into three apparently equal streams; broad buffalo trails leading up the left hand, and the middle branch indicating good passes over the mountains; but up the right-hand branch, (which, in the object of descending from the mountain by the main head of the Arkansas, I was most desirous to follow,) there was no sign of a buffolo trace. Apprehending from this reason, and the character of the mountains, which are known

to be extren ceeded up to timbered rid in large bull esting; and where we be growth of finantana, when a charawaters. We strawberries

At dark, side of the port of a gu those of the were found mountains a which they but a few da him alone a As they wer encampmen diminished, At our noon to start from ed by a part covered a la large war p who were to body had as than the bra that we mig 100 far ahea dians went our elevatio

> In the af pines, with the shade at crack, as the of an hour, MIT OF THE of 11,200 fe heading nea diately belo distance opp peaks of na diately beyo river-most which gath of the rugg sas, which t

> grass was g

to be their enea ford at their
several sloughs
ks of the river,
ards in breadth,
the baggage
re stolen.

ight iniles, and river issues in breadth, and being very soon an time, swimunction, nearly and up this we bed in a bottom in mpment it was I separated into

d rocks.

spect of a bad

was up, and no
ky peaks, was

d ahead. We

in to the river;

The valley had

usely timbered

oms. The coq

tong the sage.

which had been

(South Park;)

the desire to re-

ng the number ing swiftly by, delightful ride ance of buffalo Bayou Salade, to noon under. The country f the hunter's leasy, thinking me they came

oeen merely a
oth sides, but
several hours'
toms. In the
broad buffalo
ng good passes
n the object of
rkansas, I was
. Apprehendich are known

to be extremely rugged, that the right-hand branch led to no pass, I proceeded up the middle branch, which formed a flat valley bottom between timbered ridges on the left and snowy mountains on the right, terminating in large buttes of naked rock. The trail was good, and the country interesting; and at nightfall we encamped in an open place among the pines, where we built a strong fort. The mountains exhibit their usual varied growth of flowers, and at this place I noticed, among others, thermopsis montana, whose bright yellow color makes it a showy plant. This has been a characteristic in many parts of the country since reaching the Uintah waters. With fields of iris were aquilegia cærulea, violets, esparcette, and strawberries.

At dark, we perceived a fire in the edge of the pines, on the opposite side of the valley. We had evidently not been discovered, and, at the report of a gun, and the blaze of fresh fuel which was heaped on our fires. those of the strangers were instantly extinguished. In the morning, they were found to be a party of six trappers, who had ventured out among the mountains after beaver. They informed us that two of the number with which they started had been already killed by the Indians—one of them but a few days since-by the Arapahoes we had lately seen, who had found him alone at a camp on this river, and carried off his traps and animals. As they were desirous to join us, the hunters returned with them to their encampment, and we continued up the valley, in which the stream rapidly diminished, breaking into small tributaries—every hollow affording water. At our noon halt, the hunters joined us with the trappers. While preparing to start from their encampment, they found themselves suddenly surrounded by a party of Arapahoes, who informed them that their scouts had discovered a large Utah village in the Bayou Salade, (South Park,) and that a large war party, consisting of almost every man in the village, except those who were too old to go to war, were going over to attack them. The main body had ascended the left fork of the river, which afforded a better pass than the branch we were on; and this party had followed our trail, in order that we might add our force to theirs. Carson informed them that we were too far ahead to turn back, but would join them in the bayou; and the Indians went off apparently satisfied. By the temperature of boiling water, our elevation here was 10,430 feet; and still the pine forest continued, and grass was good.

In the afternoon, we continued our road—occasionally through open pines, with a very gradual ascent. We surprised a herd of buffalo, enjoying the shade at a small lake among the pines; and they made the dry branches crack, as they broke through the woods. In a ride of about three-quarters of an hour, and having ascended perhaps 800 feet, we reached the sum-MIT OF THE DIVIDING RIDGE, which would thus have an estimated height of 11,200 feet. Here the river spreads itself into small branches and springs, heading nearly in the summit of the ridge, which is very narrow. Immediately below us was a green valley, through which ran a stream; and a short distance opposite rose snowy mountains, whose summits were formed into peaks of naked rock. We soon afterwards satisfied ourselves that immediately beyond these mountains was the main branch of the Arkansas river—most probably heading directly with the little stream below us, which gathered its waters in the snowy mountains near by. Descriptions of the rugged character of the mountains around the head of the Arkansas, which their appearance amply justified, deterred me from making any

attempt to reach it, which would have involved a greater length of time

than now remained at my disposal.

In about a quarter of an hour, we descended from the summit of the Pass into the creek below, our road having been very much controlled and interrupted by the pines and springs on the mountain side. Turning up the stream, we encamped on a bottom of good grass near its head, which gathers its waters in the dividing crest of the Rocky mountains, and, according to the best information we could obtain, separated only by the rocky wall of the ridge from the head of the main Arkansas river. By the observations of the evening, the latitude of our encampment was 39° 20' 24", and south of which, therefore, is the head of the Arkansas river. The stream on which we had encamped is the head of either the Fontaine-qui-bouit, a branch of the Arkansas, or the remotest head of the south fork of the Platte; as which, you will find it laid down on the map. But descending it only through a portion of its course, we have not been able to settle this point satisfactorily.

In the evening, a band of buffalo furnished a little excitement, by charging

through the camp:

On the following day, we descended the stream by an excellent buffalo trail, along the open grassy bottom of the river. On our right, the bayou was bordered by a mountainous range, crested with rocky and naked peaks: and below, it had a beautiful park-like character of pretty level prairies, interspersed among low spurs, wooded openly with pine and quaking asp, contrasting well with the denser pines which swept around on the mountain sides. Descending always the valley of the stream, towards noon we descried a mounted party descending the point of a spur, and, judging them to be Arapahoes—who, defeated or victorious, were equally dangerous to us, and with whom a fight would be inevitable—we hurried to post ourselves as strongly as possible on some willow islands in the river. We had scarcely halted when they arrived, proving to be a party of Utah women, who told us that on the other side of the ridge their village was fighting with the Arapahoes. As soon as they had given us this information, they filled the air with cries and lamentations, which made us understand that some of their chiefs had been killed.

Extending along the river, directly ahead of us, was a low piney ridge, leaving between it and the stream a small open bottom, on which the Utahs had very injudiciously placed their village, which, according to the women, numbered about 300 warriors. Advancing in the cover of the pines, the Arapahoes, about daylight, charged into the village, driving off a great number of their horses, and killing four men; among them, the principal chief of the village. They drove the horses perhaps a mile beyond the village, to the end of a hollow, where they had previously forted at the edge of the pines. Here the Utahs had instantly attacked them in turn, and, according to the report of the women, were getting rather the best of the day. The women pressed us eagerly to join with their people, and would immediately have provided us with the best horses at the village; but it was not for us to interfere in such a conflict. Neither party were our friends, or under our protection; and each was ready to prey upon us that could. But we could not help feeling an unusual excitement at being within a few hundred yards of a fight, in which 500 men were closely engaged, and hearing the sharp cracks of their rifles. We were in a bad position, and subject to be attacked in it. Either party which we might meet, v
ing up immed
between us an
us notice of th
was immediat
of people wer
who were bei
crossing anoth
fifteen miles fr
short distance

During the and, from our familiar object were the sprin it were the hasmooth plains,

The next of Pike's Peak; a crossed a gentl involved amon prairie plains. very interestin river, and cove in the upper patter a few mil which they fou trails we had for the more open.

by its steep and the Wind river bottom, which little streams, viance of plant on the creeks, ulus angustific circumference, shrubby trees,

After severa ourselves from immediately at In the afternoo bottoms, which camped near the Arkansas, and had recently be and driving off mouth of the anumber of outriving conditional conditions of the calculations of the calculations.

June 30.—(

length of time

mit of the Pass alled and interdurning up the d, which gath, and, according the rocky wall y the observa-20' 20' 24", and The stream tine-qui-bouit, ath fork of the But descending

le to settle this nt, by charging

scellent buffalo ght, the bayou d naked peaks; vel prairies, inl quaking asp, on the mounvards noon we , judging them dangerous to ed to post ourriver. We had Utah women, was fighting primation, they

w piney ridge, on which the cording to the cover of the ge, driving off ong them, the aps a mile beviously forted acked them in ing rather the their people, rses at the vil-Neither party eady to prey al excitement 00 men were

We were in ty which we might meet, victorious or defeated, was certain to fall upon us; and, gearing up immediately, we kept close along the pines of the ridge, having it between us and the village, and keeping the scouts on the summit, to give us notice of the approach of Indians. As we passed by the village, which was immediately below us, horsemen were galloping to and fro, and groups of people were gathered around those who were wounded and dead, and who were being brought in from the field. We continued to press on, and, crossing another fork, which came in from the right, after having made fifteen miles from the village, fortified ourselves strongly in the pines, a short distance from the river.

During the afternoon, Pike's Peak had been plainly in view before us, and, from our encampment, bore N. 87° E. by compass. This was a familiar object, and it had for us the face of an old friend. At its foot were the springs, where we had spent a pleasant day in coming out. Near it were the habitations of civilized men; and it overlooked the broad

smooth plains, which promised us an easy journey to our home.

The next day we left the river, which continued its course towards Pike's Peak; and taking a southeasterly direction, in about ten miles we crossed a gentle ridge, and, issuing from the South Park, found ourselves involved among the broken spurs of the mountains which border the great prairie plains. Although broken and extremely rugged, the country was very interesting, being well watered by numerous affluents to the Arkansas river, and covered with grass and a variety of trees. The streams, which, in the upper part of their course, ran through grassy and open hollows, after a few miles all descended into deep and impracticable cañons, through which they found their way to the Arkansas valley. Here the buffalo trails we had followed were dispersed among the hills, or crossed over into the more open valleys of other streams.

During the day our road was fatiguing and difficult, reminding us much, by its steep and rocky character, of our travelling the year before among the Wind river mountains; but always at night we found some grassy bottom, which afforded us a pleasant camp. In the deep seclusion of these little streams, we found always an abundant pasturage, and a wild luxurance of plants and trees. Aspens and pines were the prevailing timber; on the creeks, oak was frequent; but the narrow-leaved cottonwood, (populus angustifolia,) of unusually large size, and seven or eight feet in circumference, was the principal tree. With these were mingled a variety of shrubby trees, which aided to make the ravines almost impenetrable.

After several days' laborious travelling, we succeeded in extricating ourselves from the mountains, and on the morning of the 28th encamped immediately at their foot, on a handsome tributary to the Arkansas river. In the afternoon we descended the stream, winding our way along the bottoms, which were densely wooded with oak, and in the evening encamped near the main river. Continuing the next day our road along the Arkansas, and meeting on the way a war party of Arapahoe Indians, (who had recently been committing some outrages at Bent's fort, killing stock and driving off horses,) we arrived before sunset at the Pueblo, near the mouth of the Fontuine-qui-bouit river, where we had the pleasure to find a number of our old acquaintances. The little settlement appeared in a thriving condition; and in the interval of our absence another had been established on the river, some thirty miles above.

June 30.—Our cavalcade moved rapidly down the Arkansas, along the

「 174 **]** 288

broad road which follows the river, and on the 1st of July we arrived at Bent's fort, about 70 miles below the mouth of the Fontaine-qui-bouit. As we emerged into view from the groves on the river, we were saluted with a display of the national flag and repeated discharges from the guns of the fort, where we were received by Mr. George Bent with a cordial welcome and a friendly hospitality, in the enjoyment of which we spent several very agreeable days. We were now in the region where our mountaineers were accustomed to live; and all the dangers and difficulties of the road being considered past, four of them, including Carson and Walker, remained at the fort.

On the 5th we resumed our journey down the Arkansas, travelling along a broad wagon road, and encamped about twenty miles below the fort. On the way we met a very large village of Sioux and Cheyenne Indians, who, with the Arapahoes, were returning from the crossing of the Arkansas, where they had been to meet the Kioway and Camanche Indians. A few days previous they had massacred a party of fifteen Delawares, whom they had discovered in a fort on the Smoky Hill river, losing in the affair several of their own people. They were desirous that we should bear a pacific message to the Delawares on the frontier, from whom they expected retaliation; and we passed through them without any difficulty or delay. Dispersed over the plain in scattered bodies of horsemen, and family groups of women and children, with dog trains carrying baggage, and long lines of pack horses, their appearance was picturesque and imposing.

Agreeably to your instructions, which required me to complete, as far as practicable, our examinations of the Kansas, I left at this encampment the Arkansas river, taking a northeasterly direction across the elevated dividing grounds which separate that river from the waters of the Platte. On the 7th we crossed a large stream, about forty yards wide, and one or two feet deep, flowing with a lively current on a sandy bed. The discolored and muddy appearance of the water indicated that it proceeded from recent rains; and we are inclined to consider this a branch of the Smoky Hill river, although, possibly, it may be the Pawnee fork of the Arkansas. Beyond this stream we travelled over high and level prairies, halting at small ponds and holes of water, and using for our fires the bois de vache, the country being without timber. On the evening of the 8th we encamped in a cottonwood grove on the banks of a sandy stream bed, where there was water in holes sufficient for the camp. Here several hollows, or dry creeks with sandy beds, met together, forming the head of a stream which afterwards proved to be the Smoky Hill fork of the Kansas river.

The next morning, as we were leaving our encampment, a number of Arapahoe Indians were discovered. They belonged to a war party which had scattered over the prairie in returning from an expedition against the Payment

As we travelled down the valley, water gathered rapidly in the sandy bed from many little tributaries; and at evening it had become a handsome stream, fifty to eighty feet in width, with a lively current in small channels, the water being principally dispersed among quicksands.

Gradually enlarging, in a few days' march it became a river eighty yards in breadth, wooded with occasional groves of cottonwood. Our road was generally over level uplands bordering the river, which were closely covered with a sward of buffalo grass.

On the 10th we entered again the buffalo range, where we had found these

animals so ab numerous her us to the fron A few days

iver prairie, the night we ous rain, and flooding the b in breadth. from the guar

from the guar so suddenly, t collections all destroyed in a On the 17th

mouth of a h
Readily infer
Pawnee India
who receive r
rectly to the v
who were nov
had met the K
with the unfri
fail to display
The little that
proved entirel
delay, and con
from the villa;

Arkansas rive succession of i dure of the bu straggling tree began percept and beautiful innumerable I the usual vari river.

The country

As we adve itself in appea beautiful swa most nutrition replaced by a try luxuriantl suddenly evid sensibly to fai

The river with broad b among which

In a recent re with a military for our party during the Pawnee Lo

y we arrived at taine-qui-bouit. The were saluted as from the guns to with a cordial which we spent egion where our rs and difficulties ling Carson and

s, travelling along s below the fort. neyenne Indians, ng of the Arkan. manche Indians. fteen Delawares, iver, losing in the s that we should from whom they out any difficulty of horsemen, and ving baggage, and e and imposing. complete, as far as s encampment the elevated dividing e Platte. On the nd one or two feet he discolored and eded from recent f the Smoky Hill

of a stream which nsas river. nent, a number of a war party which dition against the

ne Arkansas. Be-

es, halting at small

bois de vache, the 6th we encamped

bed, where there

al hollows, or dry

idly in the sandy
become a handcurrent in small
uicksands.

ne a river eighty nwood. Our road hich were closely

we had found these

animals so abundant on our outward journey, and halted for a day among numerous herds, in order to make a provision of meat sufficient to carry us to the frontier.

A few days afterwards, we encamped, in a pleasant evening, on a high fiver prairie, the stream being less than a hundred yards broad. During the night we had a succession of thunder storms, with heavy and continuous rain, and towards morning the water suddenly burst over the banks, flooding the bottoms, and becoming a large river, five or six hundred yards in breadth. The darkness of the night and incessant rain had concealed from the guard the rise of the water; and the river broke into the camp so suddenly, that the baggage was instantly covered, and all our perishable collections almost entirely ruined, and the hard labor of many months destroyed in a moment.

On the 17th we discovered a large village of Indians encamped at the mouth of a handsomely wooded stream on the right bank of the river. Readily inferring, from the nature of the encampment, that they were Pawnee Indians, and confidently expecting good treatment from a people who receive regularly an annuity from the Government, we proceeded directly to the village, where we found assembled nearly all the Pawnee tribe, who were now returning from the crossing of the Arkansas, where they had met the Kioway and Camanche Indians. We were received by them with the unfriendly rudeness and characteristic insolence which they never fail to display whenever they find an occasion for doing so with impunity. The little that remained of our goods was distributed among them, but proved entirely insufficient to satisfy their greedy rapacity; and, after some delay, and considerable difficulty, we succeeded in extricating ourselves from the village, and encamped on the river about fifteen miles below.*

The country through which we had been travelling since leaving the Arkansas river, for a distance of 260 miles, presented to the eye only a succession of far-stretching green prairies, covered with the unbroken verdure of the buffalo grass, and sparingly wooded along the streams with straggling trees and occasional groves of cottonwood; but here the country began perceptibly to change its character, becoming a more fertile, wooded, and beautiful region, covered with a profusion of grasses, and watered with innumerable little streams, which were wooded with oak, largeness, and the usual varieties of timber common to the lower course of the Kansas river.

As we advanced, the country steadily improved, gradually assimilating itself in appearance to the northwestern part of the State of Missouri. The beautiful sward of the buffalo grass, which is regarded as the best and most nutritious found on the prairies, appeared now only in patches, being replaced by a longer, and coarser grass, which covered the face of the country luxuriantly. The difference in the character of the grasses became suddenly evident in the weakened condition of our animals, which began sensibly to fail as soon as we quitted the buffalo grass.

The river preserved a uniform breadth of eighty or a hundred yards, with broad bottoms continuously timbered with large cottonwood trees, among which were interspersed a few other varieties.

In a recent report to the department, from Major Wharton, who visited the Pawnee villages with a military force some months afterwards, it is stated that the Indians had intended to attack our party during the night we remained at this encampment, but were prevented by the interposition of the Pawnee Loups.

While engaged in crossing one of the numerous creeks which frequently impeded and checked our way, sometimes obliging us to ascend them for several miles, one of the people (Alexis Ayot) was shot through the leg by the accidental discharge of a rifle—a mortifying and painful mischance. to be crippled for life by an accident, after having nearly accomplished in safety a long and eventful journey. He was a young man of remarkably good and cheerful temper, and had been among the useful and efficient men of the party.

After having travelled directly along its banks for two hundred and ninety miles, we left the river, where it bore suddenly off in a northwesterly direction, towards its junction with the Republican fork of the Kansas, distant about sixty miles; and, continuing our easterly course, in about twenty miles we entered the wagon road from Santa Fé to Independence, and on the last day of July encamped again at the little town of Kansas, on the

banks of the Missouri river.

During our protracted absence of fourteen months, in the course of which we had necessarily been exposed to great varieties of weather and of climate.

no one case of sickness had ever occurred among us.

Here ended our land journey; and the day following our arrival, we found ourselves on board a steamboat rapidly gliding down the broad Missouri. Our travel-worn animals had not been sold and dispersed over the country to renewed labor, but were placed at good pasturage on the frontier, and are now ready to do their part in the coming expedition.

On the 6th of August we arrived at St. Louis, where the party was finally disbanded; a great number of the men having their homes in the

neighborhood.

Andreas Fuentes also remained here, having readily found employment for the winter, and is one of the men engaged to accompany me the present

Pablo Hernandez remains in the family of Senator Benton, where he is well taken care of, and conciliates good will by his docility, intelligence, and amiability. General Almonte, the Mexican minister at Washington, to whom he was of course made known, kindly offered to take charge of him, and to carry him back to Mexico; but the boy preferred to remain where he was until he got an education, for which he shows equal arder and aptitude.

Our Chinook Indian had his wish to see the whites fully gratified. He accompanied me to Washington, and, after remaining several months at the Columbia college, was sent by the Indian department to Philadelphia, where, among other things, he learned to read and write well, and speak

the English language with some fluency.

He will accompany me in a few days to the frontier of Missouri, whence he will be sent with some one of the emigrant companies to the village at the Dalles of the Columbia.

Very respectfully, your obedient servant,

J. C. FREMONT, Bt. Capt. Topl. Engineers. THE R

Date.

1843.

June

10 11

12

14

16

17

18

19

20

21

22

24

25

rhich frequently ascend them for ough the leg by nful mischance, accomplished in of remarkably ful and efficient

o hundred and a northwesterly the Kansas, disin about twenty endence, and on Kansas, on the

course of which er and of climate,

our arrival, we down the broad of dispersed over pasturage on the expedition.

und employment

eir homes in the

nton, where he is, intelligence, and Washington, to take charge of eferred to remain nows equal ardor

ly gratified. He everal months at t to Philadelphia, well, and speak

Missouri, whence s to the village at

ÉMONT,
opl. Engineers.

TABLE OF DISTANCES

ALONG

THE ROAD TRAVELLED BY THE EXPEDITION IN 1843 AND 1844.

OUTWARD JOURNEY.

From Kansas landing to Fort Vancouver.

Date.	Distance travelled each day.	Distance from Kansas landing.	Localities.	Date.	Distance tre-sl-led each	Distance from Kansas landing.	Localities.
1843.	Miles.	Miles.		1843.	Miles.	Miles.	
May 29	7	7		July 29	6	807	
30	22	29		30	24	831	
31	26	55		31	30	861	
June 1	23	78		Aug. 1	26	887	
2	22	100	,	2	31	918	Medicine Bow river.
3	23	123		3	26	944	
· 4	18	141	,	4	18	962	North fork.
5	19	160	•	6	19	981	
6	14	174		7	30	1,011	
7	8	182		8	29	1,040	
8	5	187	Junction of Smoky	9	26	1,066	Sweet Water.
			Hill and Repub-	10	23	1,089	
10	1	100	lican forks.	11	29	1,118	
11		188		12	25	1,143	S 0 11
12	24 28	212		13	₹ 9 ₹ 15	1,152	South Pass.
13	18	240		1.4		1,167	
14	17	258 275		14	25 29	1,192	G
16	21	296		, 15	49	1,441	Green river, or Rio Colorado.
17	14	310		16	26	1,247	Colorado.
18	23	333	*	17	21	1,268	
19	18	351		18	32	1,300	
20	26	377		19	28	1,328	
21	27	404		20	30	1,358	
22	26	430		21	,26	1,384	
. 23	26	456		.22	37	1,421	
24	34	490		23	12	1,433	
25	26	516	Crossing of the Re-	24	22	1,455	
			publican.	25	8	1,463	Beer Springs.
26	24	540	•	26	21	1,484	
27	27	567		27	21	1,505	-
28	30	597		28	27	1,532	0.
29	21	618		29	17	1,549	•
30	26	644	South fork.	30	19	1,568	,
July 1	32	676		31	26	1,594	
2	29	705		Sept. 1	22	1,616	
3	28	733		2	17	1,633	
26	18	751	St. Vrain's fort.	3	3	1,636	Mouth of Bear river.
		755		4	6	1,642	
27	26	781		5	27	1,669	
28	20	801		6	25	1,694	i

Table of distances-Continued.

-							
Date.	Distance travel- led each day.	Distance from Kansas landing.	Localities.	Date.	Distance travelled each day.	Distance from Kansas landing.	Localities.
1843.	Miles.	Miles.		1843.	Miles.	Miles.	, •
Sept. 8	20	1,714	Shore of the Salt	Oct. 9	24	2,254	
		•	lake.	10	2	2,256	Fort Boisé.
9	8	1,722	Island in the Salt	11	20	2,276	
			lake.	12	27	2,303	
10	28	1,750		13	20	2,323	
12	13	1,763		14	22	2,345	
13	27	1,790		15	26	2,371	
14	24	1,814		16	13	2,384	
15	19	1,833		17	21	2,405	
16	26	1,859	6. 6:	18	20	2,425	
17	24	1,883		19	21	2,446	
18	23	1,906	Fort Hall.	20	12	2,458	
22	12	1,918		21	5	2,463	
24	10	1,928	American falls on	22	16	2,479	
-		,	Lewis's fork.	24	18	2,497	
25	13	1,941		25	18	2,515	
26	17	1,958		26	3	2,518	Fort Nez Perce, at
27	20	1,978				,	the mouth of Wa-
28	25	2,003					lahwalah river.
29	24	2,027		28	19	2,537	121011 4244
30	26	2,053		29	19	2,556	
Oct. 1	16	2,069		30	21	2,577	
2	29	2,098		31	26	2,603	
3	16	2,114		Nov. 1	23	2,626	
4	19	2,133		2	19	2,645	
. 5	26	2,159		3	17	2,662	
6	22	2,181		4	14	2,676	Dalles.
. 7	23	2,204		6 & 7	90	2,766	Fort Vancouver.
.8	26	2,230				,,,,,,,,,,,,,,,,,,,,,,,,,,,,,,,,,,,,,,,	

HOMEWARD JOURNEY.

From the Dalles to the Missouri river.

Date.	Distance travelled each day.	Distance from the Dalles.	Localities.	Date.	Distance travelled each day.	Distance from the Dalles.	Localities
1843.	Miles.	Miles.		1843.	Miles.	Miles.	
Nov. 25	12	12		Dec. 4	9	147	
26	22	34		5	11	158	
27	13	47		6	19	177	
28	21	68		7	25	202	
29	21	89		8	19	221	
30	10	99		9	14	235	
Dec. 1	6	105	•	10	15	250	Tlamath lake.
2	11	116		12	5	255	
3	22	138		13	12	267	

De	ste.	Distance travel- led each day.
18s Dec.	13. 14 15 16 17 18 19 20 21 22 23 24 25 26 27 28 29 30 31	Miles 21 21 9 6 20 21 26 6 29 7 13 14 21 24 16 15 17 18
184 Jan.	4. 1 2 3 4 4 5 6 9 10 11 12 13 14 15 16 17 18 19 20 21 22 23 22 24 22 5 27 28 29 30 31 2 3 4	20 25 7 2 15 11 10 10 6 12 9 12 18 22 8 18 24 14 25 20 25 12 11 26 16 17 18 18 18 18 18 18 18 18 18 18 18 18 18

Table of distances—Continued.

Localities.	Date.	Distance travelled each day.	Distance from the Dalles.	Localities.	Date.	Distance travelled each day.	Distance from the Dalles.	Localities.
, •	1843. Dec. 14	Miles.	Miles.		1844. Feb. 20	Miles.	Miles. 1,001	Summit of the Sierra
Fort Boisé,	15	21	309					Nevada.
z ott Boise,	16	9	318	Summer lake.	21	5	1,006	
	17	6	324		22	3 5	1,009	
	18 19	20 21	365		23	12	1,014	
	20	26	391	Lake Abert.	25	14	1,040	
	21	6	397	Dake Apert.	26	14	1,054	
	22	29	426		27	1	1,055	
	23	7	433		28	10	1,065	
	24	13	446	Christmas lake.	Mar. 1	6	1,071	
	25	14 21	460		2 & 3	10	1,081	
	26 27	24	481 505		5	20	1,088	
	28	16	521		6	34	1,142	Nueva Helvetia.
	29	15	536		24	16	1,158	270070 2201701201
Fort Nez Percé, at	30	17	553		25	18	1,176	
the mouth of Wa-	31	18	571		26	21	1,197	
lahwalah river.					27	42	1,239	
	1844. Jan. 1	90	501		28	17	1,256	
	Jan. 1	20 25	591 616		29	8	1,264	
	3	7	623		April 1	22	1,296	
	4	. 7	630		4	18	1,314	
	5	2	632		5	37	1,351	·
	6	15	647	Great Boiling spring.	6	15	1,366	
Dalles.	9	11	658		7	50	1,416	
Fort Vancouver.	10 11	10	668 678		8	6	1,422	
	12	10	684	Dominat Labor	9	31 40	1,453	
	13	12	696	Pyramid lake.	11	24	1,517	
	14	9	705		12	15	1,532	
	15	12	717		13	27	1,559	Pass in the Sierra
	16	18	735					Nevada.
	17	22	757		- 14	32	1,591	
	18 19	8 18	765 783		15	32 39	1,623	
	20	5	788		17 18	3	1,662	
	21	24	812		19	15	1,680	
Localities.	22	14	826		20	33	1,713	Spanish trail at Mo-
	23	25	851					hahve river.
~	24	20	871		22	20	1,733	
	25	25	896		23	33	1,766	
	27 28	12 12	908		24	8	1,774	
	29	7	920 927	•	25 27	25 43	1,799 1,842	
•	30	11	938		28	12	1,854	*
	31	26	964		29	7	1,861	
	Feb. 2	16	980		30	24	1,885	
	3	7	987		May 1	15	1,900	
Mismoth Jales	4	3	990		2	12	1,912	
Tlamath lake.	7 8	1	994		3	18	1,930	
	10	3	995	,	4	57	1,987	1

Table of distances-Continued.

Date.		Distance travelled each day. Distance from		Distance from the Dalles.		Date.		Distance from the Dalles.	Localities.	
184	14.	Miles.	Miles.		1844.		Miles.	Miles.		
May	7	10	2,015		June 2		19	2,898		
	8	18	2,033		2	2	15	2,913	Bayou Salade, (South	
	9	1	2,034					0.040	Park.)	
	10	24	2,058			3	36	2,949	·	
	11	12	2,070		2	5	21	2,991		
	12	14	2,084	Vegas de Santa Clara.	2	- 1	21	3,002		
-	13	15	2,099			7	11	3,012		
	16	21	2,137		2		21	3,033	i	
	17	17	2,154		2	1	30	3,063	Pueblo, on the Ar-	
	19	27	2,181	The second	1	"	90	0,000	kansas.	
	20	22	2,203		3	0	37	3,100	A GITTONIA	
	21	31	2,234	,		i	33	3,133	Bent's fort.	
	22	23	2,257			5	20	3,153		
	23	12	2,269	Sevier river.		6	31	3,184		
	24	23	2,292			7	31	3,215		
	25	32	2,324			8	28	3,243	Head water of Smoky	
	26	9	2,333	Utah lake.	ł	1			Hill fork of the	
	27	22	2,355		1				Kansas.	
	28	25	2,380		14	9	27	3,270		
	29	25	2,405			0	28	3,298		
- 1	30	31	2,436			2	24	3,322		
	31	16	2,452			3	30	3,352		
June	1	16	2,468		10	5	10	3,362		
	2	8	2,476	***	_	6	23	3,385		
	3	21	2,497	Uintalı fort.		7	32	3,417		
	5	26	2,523			8 9	24 29	3,441		
	6	15 30	2,568	Green river, (Brown's		0	29	3,499		
	•	90	4,000	hole.)		1	23	3,522	1	
	9	36	2,604	noie.)		2	17	3,539		
	10	30	2,634			3	26	3,565		
	11	30	2,664			4	22	3,587		
*	12	26	2,690	•	2	5	19	3,606	-	
	13	26	2,716		2	6	24	3,630		
	14	23	2,739	•	2	7	18	3,648		
	15	25	2,764	New Park.	2		22	3,670		
	16	26	2,790		2		12	3,682		
	17	33	2,823	Old Park.	3		12	3,694		
	18	13	2,836		3		8	3,702	Kansas landing.	
	19	16	2,852		Aug.	I	7	3,709	Missouri river.	
,	20	27	2,879							

Nature of the and North direction of State of N

The main vegetable pro So universall try, with the formation reg than could be jects. Indee at the same t and fossils. ders the inforto opinions o

The specinion; but calcersed betwee west from Granies in latin mens are pretion enables of the country west equal to the Mississip from Washin

Although ogy, this colle able conclusi mountains w within my pr field which the fore proceed the order fro tudes on whi

Longitude this locality i remains, who

different forr

Localities.

Bayou Salade, (South Park.)

Pueblo, on the Ar-

Bent's fort.

Head water of Smoky Hill fork of the Kansas.

Kansas landing. Missouri river.

APPENDIX.

A.

GEOLOGICAL FORMATIONS

Nature of the geological formations occupying the portion of Oregula and North California included in a geographical survey under the direction of Captain Frémont: by James Hall, pulæontologist to the State of New York.

The main geographical features of every country, as well as its soils and regetable productions, depend upon the nature of its geological formations. So universally true is this, that a suite of the rocks prevailing in any country, with their mineral and fossil contents, will convey more absolute information regarding the agricultural and other capabilities of that country, than could be given by a volume written without reference to these subjects. Indeed, no survey of any unknown region should be made without at the same time preserving collections of the prevailing rocks, minerals, and fossils. The attention given to this subject in the foregoing report renders the information of the highest value, and perfectly reliable in reference to opinions or calculations regarding the resources of the country.

The specimens examined present a great variety of aspect and composition; but calcareous rocks prevail over a large portion of the country traversed between longitude 98° and the mouth of the Columbia river, or 122° west from Greenwich. That portion of the route embraced in this notice varies in latitude through seven degrees, viz: 38° to 45° north; and specimens are presented in nearly every half degree of latitude. Such a collection enables us to form a very satisfactory conclusion regarding this portion of the country, 7° in width and 24° in length; having an extent east and west equal to the distance between the Atlantic coast of New York and the Mississippi river, and lying in the temperate latitudes, which extend from Washington city to the northern limit of the State of New York.

Although we are far from being able to fix the minute or detailed geology, this collection presents us with sufficient materials to form some probable conclusions regarding the whole region from this side of the Rocky mountains westward to the mouth of the Columbia river. But it is not within my province to dwell upon the advantages opened to us in the vast field which the researches of Captain Frémont have made known. I therefore proceed to a description of the specimens as they occur, taking them in the order from east to west. This, in connexion with the section of altitudes on which the rocks are marked, will show the comparative extent of different formations.

Longitude 964°, latitude 384°; Otter creek.—The single specimen from this locality is a yellowish, impure limestone, apparently containing organic remains, whose structure is obliterated by crystallization. From its posi-

tion relatively to the formations farther east, I am inclined to refer it to the cretaceous formation.

Longitude 98°, latitude 39°; Smoky Hill river.—The specimens from this locality are numbered 26, 29, 31, 33, and 88. They all bear a similar character, and the fossils are alike in each. The rock is an impure limestone, pretty compact, varying in color from dull yellowish to ashy brown, and abounding in shells of a species of Inoceramus. (See description.)

This rock probably belongs to the cretaceous formation; the lower part of which has been indicated by Dr. Morton as extending into Louisiana,

Arkansas, and Missouri.

Although the specimens from this locality bear a more close resemblance to the upper part of the formation, I do not feel justified in referring them to any other period. This formation evidently underlies large tracts of country, and extends far towards the base of the Rocky mountains.

Longitude 105°, latitude 39°.—The specimens from this locality are a somewhat porous, light-colored limestone, tough and fine grained. One or two fragments of fossils from this locality still indicate the cretaceous period; but the absence of any perfect specimens must deter a positive opinion upon the precise age of the formation. One specimen, however, from its form, markings, and fibrous structure, I have referred to the genus inoceramus.

It is evident, from the facts presented, that little of important geological change is observed in travelling over this distance of 7 degrees of longitude. But at what depths beneath the surface the country is underlaid by this formation, I have no data for deciding. Its importance, however, must not be overlooked. A calcareous formation of this extent is of the greatest advantage to a country; and the economical facilities hence afforded in agriculture, and the uses of civilized life, cannot be overstated.

The whole formation of this region is probably, with some variations, an extension of that which prevails through Louisiana, Arkansas, and

Missouri.

The strata at the locality last mentioned are represented as being vertical, standing against the eastern slope of the Rocky mountains, immediately

below Pike's Feak.

Longitude 106°, latitude 41°.—At this point, although only one degree west of the last-named specimens, we find a total change in the geology of the region. The specimens are of a red feldspathic granite, showing a tendency to decomposition; and, from the information accompanying the same, this rock overlies a mass of similar granite, in more advanced stages of decomposition. The specimens present nothing peculiar in their appearance; and the only apparent difference between these and the ordinary red feldspathic granites of more eastern localities, is their finer grain and dingy color.

Longitude 107°, latitude 41½°.—The specimens from this locality are of crystalline feldspathic granite, of a flesh-red color, apparently not acted on by the weather, and presenting the common appearance of this kind of

granite in other localities.

No. 95, "above the third bed of coal, in the lower hill, North fork of the

Platte river," is siliceous clay slate, having a saline taste.

Longitude 1' J°, latitude 412°; Nos. 99 and 104.—No. 99 is a fine-grained, soft, argillaceous limestone, of a light ash color, evidently a modern formation; but, from the absence of fossils, it would be unsatisfactory to

assign it any 104, is a comfrom the accolimestone is n

Long-titude
very peculiar
calcareous sar
to the atmosp
Jersey; but i
second specim
green limesto
attracted my
which appear
cidental, I bro
appeared frot
decomposition

Longitud;
yellowish-gra
rock is a perfettinguished frougite crystallistance, the fetconclusion region with the dish oolites, and of the propriet from this into which would

A few mile series of spec destitute of care probably, specimens, as of N. 65° W. that the vege sociated with fering in thic

Sandstone Coal Coal Indurated clay Coal Clay -

Coal

Clay

The strate

to refer it to the

ecimens from this or a similar charnpure limestone, ashy brown, and scription.)

; the lower part into Louisiana,

ose resemblance in referring them is large tracts of nountains.

is locality are a grained. One the cretaceous deter a positive cimen, however, red to the genus

ertant geological egrees of longiis underlaid by however, must s of the greatest ence afforded in ted.

ome variations, Arkansas, and

as being vertias, immediately

only one degree in the geology nite, showing a ompanying the dvanced stages ar in their apd the ordinary finer grain and

locality are of y not acted on of this kind of

rth fork of the

99 is a finently a modern satisfactory to assign it any place in the scale of formations. The other specimen, No. 104, is a compact serpentine, having the aspect of a greenstone trap; and, from the account given, is probably interstratified with the limestone. The limestone is more friable and chalky than any specimen previously noticed.

Long tude 110½°, latitude 41½°.—The specimens from this locality are very peculiar and remarkable. The first is a friable or pulverulent green calcareous sand, unctuous to the touch, but remaining unaltered on exposure to the atmosphere. Its character is very similar to the green sands of New Jersey; but it is of a brighter color, and less charged with iron. The second specimen is of similar composition, but quite solid—being, in fact, a green limestone. The singularity of the specimen, and that which first attracted my attention, was the efflorescence of a salt upon its surface, which appears to be, in part, chloride of sodium. Supposing this to be accidental, I broke a specimen, and, after a day or two, a similar efflorescence appeared from the fresh fracture; leaving no doubt but the salts arise from deconicosition of substances within the stone itself.

Longitud: 111°, latitude 41½°; Muddy river.—These specimens are of a yellowish-gray oolitic limestone, containing turbo, cerithium, &c. The rock is a perfect oolite; and, both in color and texture, can scarcely be distinguished from specimens of the Bath oolite. One of the specimens is quite crystalline, and the oolitic structure somewhat obscure. In this instance, the few fossils observed seem hardly sufficient to draw a decisive conclusion regarding the age of the formation; but, when taken in connexion with the oolitic structure of the mass, its correspondence with the English oolites, and the modern aspect of the whole, there remains less doubt of the propriety of referring it to the oolitic period. A further collection from this interesting locality would doubtless develop a series of fossils, which would forever settle the question of the relative age of the formation.

A few miles up this stream, Captain Frémont has collected a beautiful series of specimens of fossil ferns. The rock is an indurated clay, wholly destitute of carbonate of lime, and would be termed a "fire clay." These are probably, geologically as well as geographically, higher than the oolite specimens, as the rocks at this place were observed to dip in the direction of N. 65° W. at an angle of 20 degrees. This would show, conclusively, that the vegetable remains occupy a higher position than the oolite. Associated with these vegetable remains, were found several beds of coal, differing in thickness. The section of strata at this place is as follows:

									ft.	in.
Sandsto	ne -		•	-	be.	-	-	-	1	0
Coal	-	•	-	-	-	•	-	-	1	3
Coal	•	-	-	•	-	•	-	-	1	3
Indurate	ed clay,	with ve	egetable	remains	3 -	•	-	· -	20	0
Clay		-	•	-	•	• `	-	-	5	0
Coal	•	-	•	-	-	-	-	-		
Clay	-	-			-	•	-	-	5	0
Coal	-	-	•	•	-	-	-	-		
Clay	•	-	-	-	-	-	-	-	5	0
Coal			_							

The stratum containing the fossil ferns is about 20 feet thick; and above it are two beds of coal, each about 15 inches. These are succeeded by a

bed of sandstone. Below the bed containing the ferus, there are three distinet beds of coal, each separated by about 5 feet of clay. Before examin. ing the colitic specimens just mentioned, I compared these fossil ferns with a large collection from the coal measures of Pennsylvania and Ohio, and it was quite evident that this formation could not be of the same age. There are several specimens which I can only refer to the Glossopteris Phillipsii. (see description,) an oolitic fossil; and this alone, with the general charge. ter of the other species, and the absence of the large stems so common in the coal period, had led me to refer them to the colitic period. I conceive. however, that we have scarcely sufficient evidence to justify this reference: and though among the fossil shells there are none decidedly typical of the oolite, yet neither are they so of any other formation; and the lithological character of the mass is not reliable evidence. Still, viewed in whatever light we please, these fossil ferns must, I conceive, be regarded as mostly of new species, and in this respect form a very important addition to the flora of the more modern geological periods.

In passing from this locality westward to the Bear river, Captain Frémont crossed a high mountain chain, which is the dividing ridge between the waters of Muddy river flowing eastward, and those of Muddy creek flowing into Bear river on the west. The gap where the ridge was crossed is stated to be \$,200 feet above the level of the sea. In this ridge, 115 miles to the southward of the locality of the fossils last mentioned, were collected the specimens next to be named. These were obtained near the summit of the ridge, and probably higher than the point where Captain Frémont's

party crossed.

The collection from this locality (longitude 111°, latitude 40°) consists of several specimens of an argillaceous, highly bituminous, and somewhat slaty limestone, loaded with fossils. It is very brittle, and easily shivered into small fragments by a blow of the hammer. Its natural color is a light sepia, but it bleaches on exposure to the atmosphere. In structure, it is not unlike some of the limestones of the lias or oolite formations. The fossils are chiefly one species of Cerithium and one of Mya; and besides these, another species of Cerithium and a Nucula can be identified. So far as a mable to ascertain, these fossils are undescribed, and will therefore be regarded as new species.

It may be considered premature to decide upon the geological position of this mass. It may belong to the same period, though far higher in the series than those in the same longitude, which have just been described. In the locality of the fossil plants, the strata dip W. by N.; but, from the structure of the country, it is evident that there is a change in the direction of the dip before reaching the high ridge from which the specimens under consideration were taken. Further examination, I have no doubt, will set

this question at rest.

I may here notice the interesting fact of the wide extent of these formations, showing the existence, in this longitude, of these calcareous beds, of a nature precisely like those of the modern formations of western Europe.

A few miles south of the locality of these fossils, Captain Frémont describes the occurrence of an immense stratum of fossil salt; and the same ridge is represented as bounding the Great Salt lake. There would therefore seem no doubt that the salt in question is associated with the strata of this period, and probably coeval with the same.

I may remark, in the same connexion, that the surfaces of the specimens

containing the ride of sodium this distance 1 naturally app formations.

This region its economica yield to geolo have been a which are usumber. Be they have a hand the natur fields of the unbroken are parison with

Again: sin of country, it accumulated coal beds in interest to sci perhaps too r plored as at 1

Longitude limestone, efflor September gray color; vand removal general litho rock, but its j Longitude

is, in its prese an altered so preserved. stone last des The characte a degree, fa condition of

Longitude The collectio These specim

1. A botr

Obsidia
 Vitrifie

4. A whit

5. A light

6. Brown These are

tion of Nos. altered by h "ashes;" th pumice ston Before examination of costs of

Captain Frémont age between the addy creek flowe was crossed is ridge, 115 miles ed, were collected near the summit aptain Frémont's

ade 40°) consists, and somewhat leasily shivered al color is a light tructure, it is not ons. The fossils and besides these, ied. So far as lill therefore be

ogical position of far higher in the been described. ; but, from the in the direction specimens under o doubt, will set

of these formacareous beds, of vestern Europe. in Frémont de-; and the same ere would thereith the strata of

of the specimens

containing the fossil ferns also effloresce a salt, which is apparently clubride of sodium. This fact seems to indicate the presence of fossil salt at this distance north of the known locality, and is a circumstance which we naturally appropriate as part of the evidence of identity in the age of the formations.

This region is unquestionably one of the highest interest, both as regards its economical resources, and equally so in the contributions which it will yield to geological science. In the specimens from the vegetable locality, have been able to indicate seven or eight species of fossil ferns, most of which are new. Further researches will doubtless greatly multiply this number. Besides these, as new species probably peculiar to our continent, they have a higher interest, inasmuch as they show to us the wide extent and the nature of the vegetation of this modern coal period. In the broad fields of the west, we shall have an opportunity of tracing it over large and unbroken areas, and many highly interesting results may follow its comparison with the vegetation of the true carboniferous period.

Again: since these deposites have evidently been made over large tracts of country, it is not unreasonable to suppose that the quantity of materials accumulated will be very great, and that we may expect to find profitable coal beds in the rocks of this age. This subject, besides being of high interest to science, is of some prospective economical importance, though perhaps too remote to dwell upon, while the country remains so little explored as at present.

Longitude 112°, latitude 42°.—The specimen No. 72 is a grayish-blue limestone, efflorescing a salt upon the surface, "from the Hot Salt Springs of September 13, 1843." No. 108 is a siliceous limestone of a brownish-gray color; where exposed, the surface becomes porous, from the solution and removal of the lime, while the siliceous particles remain. From the general lithological characters of the specimen, it is probably a modern tock, but its precise age cannot be decided.

Longitude 112°, latitude 41½°.—The single specimen from this locality is, in its present state, "granular quartz." It is, however, very evidently, an altered sedimentary rock, with the lines of deposition quite distinctly preserved. This rock probably comes out from under the siliceous lime-stone last described, both having been altered by modern igneous action. The character of the specimens from the next locality—three-quarters of a degree, farther west—may perhaps throw some light upon the present condition of those last named.

Longitude 112\$°, latitude 42\$°; at the American Falls of Snake river.— The collection from this point presents the following, in a descending order. These specimens are numbered 94, 96, 97, 101, 102, 106, and 107:

1. A botryoidal or concretionary lava, No. 94.

2. Obsidian, No. 102.

3. Vitrified sandstone, No. 106.

4. A whitish ash-colored chalk or limestone, No. 107.

5. A light ashy volcanic sand, No. 97.

6. Brown sand, volcanic. (?)

These are all apparently volcanic products, with, probably, the exception of Nos. 106 and 107, which may be sedimentary products; the first altered by heat. The two lower deposites are evidently volcanic sand or "ashes;" the upper of these, or No. 5, has all the characters of pulverized pumice stone, and is doubtless of similar origin.

No. 107 is an impure limestone, but little harder than common chalk: and, but for its associations, would be regarded as of similar origin,*

No. 106 is apparently a vitrified sandstone, the grains all rounded, and the surfaces of the mass highly polished.

No. 102 is a beautiful black obsidian.

No. 94 is a mammillary or botryoidal lava; the concretions having a radiated structure, the mass is easily frangible, and readily separates into small angular fragments.

The whole of this series, with the exception of No. 107, may be regard. ed as of volcanic origin; for the apparently vitrified sandstone may be, in its composition, not very distinct from trap or basalt, though it is more vit-

reous, and its fracture fresher and brighter.

Longitude 1141°, latitude 421°.—The specimens marked No. 3 are of light-colored tufaceous limestone and siliceous limestone. The specimens appear as if from some regular forma in, broken up and thinly coated by calcareous matter from springs. From the fact observed by Captain Frémont, that these fragments enter largely into the composition of the soil.

we may presume that the same is highly calcareous.

The specimen No. 12, from the same locality, consists mainly of small fragments of the crust, claws, &c., of some crustacean—probably of fresh. water origin. There are also some vertebræ and ribs of fishes. The whole is so unchanged and of such recent appearance, as to induce a belief that the deposite is of freeh-water origin, and due to the desicretion of some lake or stream. Should such a deposite be extensive, its prospective value to an agricultural community will be an important consideration. But, as before remarked, there is evidently a preponderance of calcareous matter throughout the whole extent of country traversed.

Longitude 115°, latitude 43°.—The specimens from this locality are numbered 16, 21, and 39. Nos. 16 and 21 are angular fragments of impure limestone of some recent geological period, and No. 39 consists of an aggregation of pebbles and gravel. The pebbles are of black siliceous slate, which are represented as forming a conglomerate with the limestone fragments just mentioned. The limestone specimens are probably broken fragments from some stratum in situ in the same vicinity, and the conglomerate is one of very recent formation. The slate pebbles are from a rock of much older date, and worn very round and smooth, while the limestone

bears little evidence of attrition.

The gray siliceous limestone specimens contain a species of Turritella,

and a small bivalve shell. (See descriptions and figures.)

Longitude 1151°, latitude 431°.—The two specimens from this locality are of volcanic origin. No. 46 is a reddish compact trap or lava, with small nodules or cavities filled with analcime and stilbite. No. 52 is a coarse and porous trap, or ancient lava.

Longitude 116°, latitude 43½°.—The single specimen from this place is

a white felds mica in smal ture is some from atmost Longitude

numbered 4, No. 4 is a of igneous r

No. 41 i3 color.

No. 19 is The lines of No. 48 ha

are some app opinion that Longitude

basalt, show This rock for Longitude

basait or trar rock forming Longitude locality is ap

near to be lit

Longitude are all from

No. 14 app structure; it No. 23. A

posed surface No. 45. A This specime

which cut th No. 51. F from a grani Longitude

locality is a of the size o Longitude and 117.

No. 91 ha the production analcime, so sicular cavit

No. 117 is basalt of the

No. 109 is with black n ern part of loose structu tion in a clir

^{*} Since this was written, a specimen of No. 107 has been submitted to the examination of Professor Bailey, who finds it highly charged with "calcareous polythalamia" in excellent preservation. He remarks, that "the forms are, many of them, such as are common in chalk and cretaceous marls; but a 'hese forms are still living in our present oceans, their presence does not afford conclusive evidence as to the age of the deposite in which they occur. I have, however, invariably found that in our tertiary deposites, the chalk polythalamia are accompanied by large species of genera peculiar to the tertiary. Now, as these arc entirely wanting in the specimen from Captain Fremont, the evidence, as far as it goes, is in favor of the view that the specimen came from a cretaceous formation."

common chalk; or origin.* Il rounded, and

ons having a raarates into small

may be regard. tone may be, in h it is more vit-

ed No. 3 are of e. The speciand thinly coatrved by Captain sition of the soil,

mainly of small bably of freshof fishes. The prince a belief iccasion of some cospective value ration. But, as lcareous matter

ocality are numnents of impure insists of an agk siliceous slate, limestone fragbly broken fragd the conglomare from a rock e the limestone

s of Turritella,

this locality are va, with small . 52 is a coarse

m this place is

examination of Proexcellent preservachalk and cretaceous does not afford conhowever, invariably by large species of cimen from Captain ecimen came from a a white feldspathic granite, with a small proportion of quartz, and black mica in small scales. The specimen contains a single garnet. The structure is somewhat slaty, and from appearances it is rapidly destructible from atmospheric agency.

Longitude 117°, latitude 44½°.—These specimens from Brulé river are

numbered 4, 19, 41, and 48.

No. 4 is a slaty limestone, partially altered, probably from the proximity of igneous rocks.

No. 41 is of similar character, very thinly laminated, and of a dark

No. 19 is of similar character, but more altered, and partially crystalline.

The lines of deposition are, however, preserved.

No. 48 has the appearance of a compact gray feldspathic lava; but there are some apparent lines of deposition still visible, which incline me to the opinion that it is an altered sedimentary rock.

Longitude 117½°, latitude 45°.—The specimen is a compact, dark-colored basalt, showing a tendency to desquamate upon the exposed surfaces.

This rock forms the mountains of Brulé river.

Longitude 117½°, latitude 45½°.—The specimen No. 110 is a fine-grained basait or trap, with a few small cells filled with analcime. This is of the rock forming the Blue mountain.

Longitude 118°, latitude 45°.—The single specimen (No. 43) from this locality is apparently an altered siliceous slate. It is marked by what appear to be lines of deposition, the thin laminæ being separated by layers of mica.

Longitude 119°, latitude 38½°.—The specimens Nos. 14, 23, 45, and 51, are all from this locality.

No. 14 appears to be a decomposed feldspar, having a slightly porous structure; it is very light, and adheres strongly to the tongue.

No. 23. A friable, argillaceous sandstone, somewhat porous upon the ex-

No. 45. A compact lava of a signific structure, containing obsidian. This specimen appears much like some of the porous portions of trap dikes which cut through the signific rocks of New England.

No. 51. Feldspar, with a little black mica. The specimen is probably from a granite rock, though its structure is that of compact feldspar.

Longitude 120°, latitude 45½°.—The single specimen (No. 20) from this locality is a compact, fine-grained trap, or basalt, with a few round cavities of the size of peas.

Longitude 1201°, latitude 381°.—The specimens are numbered 91, 109, and 117.

No. 91 has the appearance of a porous trap, or basalt, though possibly the production of a modern volcano. It is thickly spotted with crystals of analcime, some apparently segregated from the mass, and others filling vesicular cavities.

No. 117 is a compact basalt, the specimen exhibiting the character of the basalt of the Hudson and Connecticut river valleys.

No. 109 is a fine-grained granite, consisting of white quartz and feldspar, with black mica. Captain Frémont remarks that this rock forms the eastern part of the main California mountain. From its granular and rather loose structure, it is to be inferred that it would undergo rapid decomposition in a climate like ours.

Longitude 121°, latitude 44½°.—The specimens from this locality are numbered 53, 54, 55, 56, 57, 58, 59, 60, and 61. These are characteristic specimens of the strata composing a bluff 700 feet high, and are numbered in the descending order.

The specimens 59, 60, and 61, are three specimens of what appear to be very fine clay, perfectly free from carbonate of lime, and nearly as white as ordinary chalk. These three specimens, which are understood to be from three distinct strata, vary but slightly in their characters-No. 61 being of the lightest color.

No. 58 is a specimen of grayish volcanic breccia, the larger portion con. sisting of volcanic sand or ashes.

Nos. 55, 56, and 57, are of the same character, being, however, nearly free from fragments or pebbles, and composed of light volcanic sand or scoria, with an apparently large admixture of clay from the strata below. The whole is not acted on by acids, and, so far as can be judged, is of volcanic origin.

No. 58 is of similar character to the preceding three specimens, but contains more fragments, and has a generally coarser aspect.*

Longitude 121°, latitude 45°.—These specimens are numbered 7, 35, 40, 47, and 49.

No. 7 is a siliceous sinter, coated externally with hydrate of iron.

* The specimens Nos. 59, 60, and 61, which are from three different but contiguous strue, have since been examined by Professor J. W. Bailey, of West Point, who finds them charged with fluviatile infusoria of remarkable forms.

Below are descriptions (accompanied by a plate) of some of the most interesting forms, which were sketched by him with a camera-lucida attached to his microscope. It has not been considered necessary to distinguish, particularly, to which of the strata the individuals figured belong, as m species occur in one, which are not present in the others. They are evidently deposites of the same epoch, and differ very slightly in their characters.

Figs. 1, 2, and 3. Side views of Eunotia librile of Ehrenberg .- The species is figured and described by Ehrenberg, who received it from Real del Monte, Mexico. It resembles Eunotia Westermanni, (Ehr.,) but differs in its granulations. The three figures are from individuals of different age.

Figs. 4 and 5. Eunolia gibba, (Ehr.)—Identical with a common fresh-water species now living at West Point.

Fig. 6. Pinnularia pachyptera? (Ehr.)—Ehrenberg's figure of P. pachyptera from Labrador is very similar to the Oregon species here represented.

Figs. 7, 8, and 9. Cocconema cymbiforme? (Ehr.)-These are probably merely varieties of the same species. Fig. 8 is rather larger than C. cymbiforme usually grows at West Point.

Fig. 10. Gamphonema clavatum? (Ehr.)—Front view.

Fig. 11. Gamphonema clavatum? (Ehr.)—Side view.

Fig. 12. Gamphonema minutissimum, (Ehr.)—A cosmopolite species.

Fig. 13. Gallionella (new species, a.)—This is evidently identical with a large species which I have described and figured as occurring at Dana's locality. (See Silliman's Journal for April,

Figs. 14 and 15, Gallionella, new species? & (a-edge view; b-side view.)-This species presents remarkably compressed frustules, which are marked on their circular bases with radiant lines. It is particularly abundant in Nos. 59 and 61.

Fig. 16. Gallionella distans?—This very minute species constitutes the chief mass of No. 60, but also abounds in Nos. 59 and 61.

Figs. 17 and 18. Cocconeis prestexta, (Ehr.)—Appears to agree with a species from Mexico figured by Ehrenberg.

Fig. 19. Fragillaria

Fig. 20. Surirella -Surirelle, but have not yet found a perfect specimen to figure.

Fig. 21. Fragillaria rhabdosoma?—Fragment.
Figs. 22 and 23. Spiculæ of fresh-water sponges.—Spongilla.
Fig. 24. Four-sided crystal of ———?

Fig. 25. Scale == 10-100ths of millimetre magnified equally with the drawings.

FOSSIL

Lith Liy E Weber 5, Co. Balt 5

FOSSIL FRESH WATER INFUSORIA FROM OREGON.

1.3

wings.

J.W.Bailey del.

are characteristic

and are numbered

what appear to be nearly as white as erstood to be from
No. 61 being of arger portion con-

, however, nearly volcanic sand, or

the strata below, in be judged, is of pecimens, but con...*

ate of iron.

but contiguous strata, who finds them charged

nteresting forms, which has not been considered is figured belong, as no dently deposites of the

species is figured and
It resembles Eunotia
are from individuals of

hyptera from Labrador
by merely varieties of
seat West Point.

a large species which n's Journal for April,

view.)—This species tlar bases with radiant chief mass of No. 60, a species from Mexico

ragments of beautiful

No. 35. A presence of No. 40. light-colored No. 47. C

specimen is p

bia river.
No. 49. A
This, with N
which is the

Longitude this place are 36, 37, 38, an Of these s

sions of leav No. 17 is a retain their f

No. 30 is a

matter, and of partially of Nos. 10, 2

(For further No. 22. C

tion to which No. 18 is

No. 36. A No. 37. T

reddish color No. 44. A

No. 44a.

No. 62. A decide its cha Bear river, a No. 71. C &c.

No. 81. C No. 98. F These thre from springs No. 35. A reddish, rather compact lava. The color is owing to the presence of iron, which hastens its decomposition on exposure.

No. 40. A reddish brecciated feldspathic lava, embracing fragments of

light-colored siliceous sandstone or lava.

No. 47. Compact trap, or basalt, with a few rounded cavities. This specimen is precisely like No. 20, longitude 120°; and, from the description given, appears to be a prevailing rock along the valley of the Columbia river.

No. 49. An imperfect striped agate, with the centre of siliceous sinter. This, with Nos. 7 and 40, is doubtless associated with the basalt, No. 47,

which is the prevailing rock.

Longitude 122°, latitude 45½°; Cascades of the Columbia river.—From this place are the specimens numbered 9, 10, 13, 17, 18, 22, 24, 25, 27, 30, 36, 37, 38, and 44.

Of these specimens, Nos. 13 and 24 are indurated clay, with impres-

sions of leaves of dicotyledonous plants.

No. 17 is a fine argillaceous sandstone, with stems and leaves, which still retain their fibrous structure.

No. 30 is a specimen of dicotyledonous wood, partially replaced by stony matter, and a portion still retaining the fibrous structure and consistency

of partially carbonized wood.

Nos. 10, 25, 27, and 38, are specimens of coal from the same locality.

(For further information of these, see analysis of specimens appended.)

No. 22. Carbonaceous earth, with pebbles, evidently a part of the formation to which the previous specimens are referred.

No. 18 is a compact trap, apparently having a stratified structure. No. 36. A porous basaltic lava, with crystals of analcime, &c.

No. 35. A porous basaltic lava, with crystals of analchne, &c.

No. 37. Two specimens—one a porous or rather scoriaceous lava of a reddish color; and the other a compact gray lava, with a few small cavities.

No. 44. A brown scoriaceous lava.

No. 44a. A small specimen of compact lava.

Miscellaneous specimens.

No. 62. A coral in soft limestone; the structure too much obliterated to decide its character. (From the dividing ridge between Bear creek and Bear river, at a point 8,200 feet above tide water.)

No. 71. Calcareous tufa, containing the remains of grasses, twigs, moss,

kc.

No. 81. Calcareous tufa stained with iron.

No. 98. Ferruginous calcareous tufa, containing remains of twigs, &c. These three last-named specimens are evidently the calcareous deposites from springs holding carbonate of lime in solution.

B.

ORGANIC REMAINS.

Descriptions of organic remains collected by Captain J. C. Frémont, in the geographical survey of Oregon and North California: by James Hall, palwontologist to the State of New York.

PLATES I AND II.

Fossil ferns, etc.

The specimens here described are all from one locality, in longitude 111°, latitude 41½°. They occur in a light-gray indurated clay, which isentirely free from calcareous matter, very brittle, and having a very imperfect slaty structure. Nearly all the species differ from any described in Brongnian's "Hist. Veg. Foss.," in Goppert's "Systema Filicum Fossilium," or in Phillips's "Geology of Yorkshire."

1. SPHENOPTERIS FREMONTI. Pl. 2, figs. 3, 3 a. (No. 118 of collection.) Compare sphenopteris crenulata; Brong. Hist. Veg. Foss. i, p. 187, t. 56, f. 3.

Description.—Frond bipinnate, (or tripinnate?) rachis moderately strong, striated; pinnæ oblique to the rachis, rigid, moderately approximate, alternate; pinnules subovate, somewhat decurrent at the base, about three or four lobed; fructification very distinct in round dots (capsules) of carbonaceous matter upon the margins of the pinnules. 3 a, a portion twice magnified.

I have named this beautiful and unique species in honor of Captain Fremont, and as a testimony of the benefits that science has derived from his valuable explorations on the west of the Rocky mountains.

2. SPHENOPTERIS TRILOBA. Pl. 1, fig. S. (Nos. 65, 79, and 80, of collection.)

Description.—Frond bipinnate, or tripinnate; rachis slender, flexuous; pinnæ long, flexuous, distant, opposite, perpendicular to the rachis; pinnules oblong, sub-trilobate, opposite or alternate, narrow at base, distant, perpendicular.

The distant, long, and flexuous pinnæ, with the small trilobate pinnules, distinguish this species. In general features, it approaches somewhat the sphenopteris rigida, (Brong.,) but differs essentially in the smaller pinnules, which are usually nearly opposite, and in never being more than sub-trilobate, while in S. rigida they are often deeply 5-lobed.

3. SPHENOPTERIS (?) PAUCIFOLIA Pl. 2, figs. 1, 1 a, 1 b, 1 c, 1 d. (No.

118 of collection.)

Description.—Frond tripinnate; rachis rather slender, with long, lateral, straight branches, which are slightly oblique; pinnæ slender, nearly at right angles, alternate and opposite; pinnules minute, oval-ovate, somewhat distant, opposite or alternate, expanded or attenuate at base, sometimes deeply bilobed or digitate; midrib not apparent.

This species was evidently a beautiful fern of large size, with slender, sparse foliage, giving it a peculiarly delicate appearance. In some of its varieties, (as figure 1 b,) it resembles Sphenopteris digitata; Phillips's Geol.

FOSSIL FERNS.

J. C. Frémont, in ornia: by James

in longitude 111°, y, which isentirely ry imperfect slaty ed in Brongniart's ilium,'' or in Phil-

18 of collection.)
i, p. 187, t. 56, f. 3.
moderately strong,
pproximate, alterse, about three or
sules) of carbonaortion twice mag-

or of Captain Fréderived from his

and so, of collec-

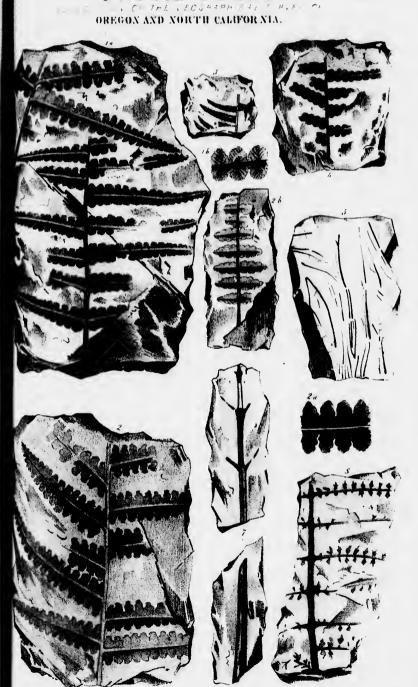
slender, flexuous; the rachis; pinat base, distant,

trilobate pinnules, es somewhat the smaller pinnules, ore than sub-trilo-

b, 1 c, 1 d. (No.

with long, lateral, der, nearly at right tte, somewhat dissometimes deeply

ize, with slender,
In some of its
a; Phillips's Geol.



Yorkshire, Veg. Foss., however, is pinnules are

In its ge which I had pinnules ma

4. SPHEN
Description
rowing at the like, from the

Fig. 2 u apparently and gracefu described.

5. GLOSSE and 86, of t Veg. Foss., Yorkshire, p Descripti the base an

subimmerse. The speci pl. 61 bis, fil, so as to leav of this speci stalk; fig. 5 same magni referred to ti same may be deposited up to have been rock is an obsitic corals. of them unb

they been, w coral.

I have refi only descript near resembl

tained to be
upon the evic
argument for
The two for
referred with

referred with the midrib or the nervules marked at th ing the apex medio valde r Yorkshire, p. 147, pl. 8, figs. 6 and 7; Sphen. Williamsoni, Brong. Hist. Veg. Foss., i, p. 177, t. 7, figs. 6, 7, and 8. The fossil under consideration, however, is quite a different species. In the figure 1 a, the branches and pinnules are more lax; figure 1 d is a magnified portion.

In its general aspect, this fossil resembles the genus Pachypteris, to which I had been inclined to refer it, but for the digitate character of the

pinnules manifested by some specimens.

4. Sphenopteris (?) Thifoliata, Pl. 2, figs. 2, 2 a. (No. 86 of collection.) Description.—Froud bipinnate; pinnæ trifoliate; pinnules elliptic, narrowing at the base; rachis slender, flexuous; fructification terminal, racemelike, from the pinnules gradually becoming single and fructiferous.

Fig. 2 *a*—part of the fructiferous portion enlarged, showing the capsules, apparently immersed in the thickened pinnule. This is a most beautiful and graceful species, approaching in some respects to the S. paucifolia just

described.

5. GLOSSOPTERIS PHILLIPSII? Pl. 2, figs. 5, 5 a, 5 b, 5 c. (Nos. 69, 82, and 86, of the collection.) Compare Glossopteris Phillipsii, Brong. Hist. Veg. Foss., p. 225, t. 61 bis, fig. 2; Pecopteris paucifolia, Phillips's Geol. Yorkshire, p. 119, pl. viii, fig. 8.

Description.—"Leaves linear-lanceolate, narrow, narrowing towards the base and apex; nervules oblique, dichotomous, lax, scarcely distinct.

subimmersed in the thick parenchyma." Brong. ut sup., p. 225.

The specimen fig. 5 corresponds precisely with the figure of Brougniart, pl. 61 bis, fig. 5, both in form of the leaf and arrangement of the nervules, so as to leave little doubt of their identity. Figure 5 is a nearly perfect leaf of this species; fig. 5 a is the base of another specimen, having a long footstalk; fig. 5 b is the base of another leaf with fructification (?); fig. 5 c the same magnified. This structure is so partial, that it can only with doubt be referred to the fructification of the plant; and it is not improbable that the same may be some parasitic body, or the eggs of an insect which have been deposited upon the leaf. Whatever this may have been, it does not appear to have been calcareous; and the total absence of calcareous matter in the rock is an objection to referring the same to flustra, or any of the parasitic corals. The ferns are abundant in the rock at this point, and many of them unbroken, and evidently not far or long transported, which, had they been, would have given support to the supposition of this body being coral.

I have referred this species to the Glossopteris Phillipsii, as being the only description and figure accessible to me, to which this fossil bears any near resemblance. The geological position of that fossil is so well ascertained to be the schists of the upper part of the colitic period, that, relying upon the evidence offered by a single species, we might regard it as a strong argument for referring all the other specimens to the same geological period.

The two following species, or varieties of the same species, have been reierred with doubt to the genus pecopteris; but a close examination shows the midrib only partially distinct, and in some cases scarcely visible, while the nervules radiate from the base. In other cases, the midrib appears well marked at the base, but disappears in numerous ramifications before reaching the apex. The character, therefore, given by Brongniart of "nervo medio valde notato, nec apice evanescente," is inapplicable to these species;

but the same feature may be observed in some figured by Brongniart himself.

306

6. PECOPTERIS UNDULATA. Pl. 1, figs. 1, 1 α . (Nos. 83 and 118 of collection.)

Description.—Frond bipinnate; rachis slender; pinnæ long, slightly oblique to the rachis, opposite and alternate; pinnules oblique, oval-ovate, broad at the base, and the lower ones sometimes lobed, gradually becoming coadunate towards the extremity of the pinnæ.

The pinnules have often an apparently continuous smooth outline; but, on closer examination, they appear undulated, or indented upon the margin; and many of them are obviously so.

7. Pecopteris undulata; var. Pl. 1, figs. 2, 2 a, 2 b. (No. 78 of collection.)

Description.—Frond bipinnate; rachis slender; pinnæ numerous, long, and gradually tapering, oblique to the rachis; pinnules oval-ovate, broad at base; midrib evanescent; nervules strong, bifurcating towards the apex: margins lobed or indented, particularly in those near the base of the pinne.

This species may be regarded as a variety of the last, though the pinnules are longer and less broad proportionally; but the general aspect is similar, and the habit of the plant precisely the same.

The specimen fig. 2 b can only be regarded as an extreme variety of the same species, which is approached in some of the enlarged pinnules, as fig. 2 a.

S. PECOPTERIS (?) ODONTOPTEROIDES. Pl. 1, figs. 3 and 4. (Nos. 78 and 118 of collection.)

Description.—Frond bipinnate? piunæ long and slender; secondary pinnæ sub-distant, gradually tapering, nearly perpendicular; pinnules subrotund, obtuse, small, approximate, oblique, alternate, and coadunate at base; nervules strong, diverging from base; no distinct midrib.

Fig. 4. A few of the pinnæ near the termination of a frond.

The arrangement of the pinnules and nerves in this species strongly reminds one of the *Odontopteris Schlotheimii*, Brong. Hist. Veg. Foss., p. 256, t. 78, fig. 5—a fossil fern of the Pennsylvania coal measures; but this is essentially different.

The aspect of the three last-named plants is more like that of the true coal-measure ferns than any of the others; but the whole association, and their fossil condition, demand that they should be referred to a very modern period.

New genus-TRICHOPTERIS.

Character.—Frond slender, texuous, in tufts or single, branching or pinnate; branches long, very slender.

9. TRICHOPTERIS FILAMENTOSA. Pl. 2, fig. 6. (No. 78 of collection.) Compare Fucoides æqualis, Brong. Hist. Veg. Fcss., p. 58, t. 5, ngs. 3 and 4. Description.—Frond pinnate or bipinnate; rachis long, and almost equally slender throughout; branches numerous, regular, alternate, simple,

elongated, very slender, and flexuous.

The branches are frequently folded back upon tnemselves, and undulated, lying like the finest thread upon the surface of the stone. This species is very delicate and graceful, and can scarcely be examined without the aid of

PL. II

I to by a William

CLLEUTION OF THE GEOGRAPHICAL SURVEY IF

OREGON AND NOBTH CALIFORNIA

Brongniart him-

and 118 of col-

long, slightly oblique, oval-ovate, adually becoming

ooth outline; but, upon the margin;

. (No. 78 of col-

e numerous, long, oval-ovate, broad owards the apex; ase of the pinne, t, though the pingeneral aspect is

eme variety of the urged pinnules, as

1 4. (Nos. 78 and

ender; secondary lar; pinnules suband coadunate at midrib.

frond.


st. Veg. Foss., p. neasures; but this


e that of the true le association, and l to a very modern

ngle, branching or

78 of collection) 3, t. 5, ngs. 3 and 4. and almost equalalternate, simple,

res, and undulated,
This species is
without the aid of





a magnifier. This fossil is very similar to the Fuccides æqualis of Brong., the lower chalk,) except that the branches are longer and undivided.

10. TRICHOPTERIS CARROLL Pl. 1, fig. 5. (No. 84 of collection.)

Description.—Slender, stems have rous, flexuous, in a tuft, branched; branches numerous, slower, oblique, stronger than in the last species.

This species is more robust than the first described, but evidently belongs to the same genus. I had first supposed that this might be a collection of fern stems, stripped of their foliage; but their slender suucture, long branches, and peculiar arrangement, with the appropriate proportion of all the parts, forbid its reference to any thing of this kind; it is therefore placed in a new genus.

11. Stems of ferns. Pl. 1, fig. 7.

The stems of ferns, denuded of leaves, and portions only of the branches remaining. Great numbers of these stems occur, mingled with fragments of leaves and other portions of ferns still perfect.

12. LEAF OF A DYCOTYLEDONOUS PLANT. (?) Pl. 2, fig. 4. (Fr. Aug. 17, and No. 201 of collection.)

Description .- Leaf ovate-lanceolate, lobed, lobes acute, mucronate; midrib straight, distinct, dichotomous; principal divisions going to the mucro-

nate points.

This leaf has the aspect of the leaf of a dicotyledonous plant, and approaches remotely only to the character of species of the genus Phlebopteris of Brongmart, which are regarded as such by Phillips, and by Lindley and Hutton. The specimen was not observed soon enough to make a satisfactory comparison.

Locality, in the neighborhood of the specimens containing the preceding fossils, and regarded by Captain Frémont as belonging to the ... ne formation. The rock containing them is a soft or very partially indurated clay,

very unlike the hard and brittle mass containing the other species.

PLATE III.

Fossil shells, &c.

Figures 1, 2, 3, 4, 5, 6, and 7, are from longitude 111°, latitude 40°. Figures 11, 12, and 13, are from longitude 111°, latitude 41½°. Figures 8, 9, and 10, are from longitude 115°, latitude 43°. Figures 14 and 15, leaves, from longitude 1220, latitude 4510.

13. Mya Tellinoides.* Pl. 3, figs. 1 and 2. Compare unio peregrinus; Phillips's Gool. Yorkshire, pl. 7, fig. 12. (Nos. 8, 28, and 32, of col-

lection.)

Description.—Ovate, posterior side extended, slope gentle, rounded at the extremity; anterior side regularly rounded; surface nearly smooth, or marked only by lines of growth; beaks slightly wrinkled; moderately prominent.

The specimen fig. 1 is an entire shell; fig. 2 is a cast of the two valves of a smaller specimen, retaining a small portion of the shell. Another specimen, larger than either of these, presents the inside of both valves, with the hinge broken.

Locality in longitude 111°, latitude 40°, in slaty bituminous limestone.

^{*} The species, where no authority is given, are regarded as new, and will be so understood.

14. Nucula Impressa (?) G. Pl. 3, fig. 3. (No. 32 of collection.)

Description.—Sub-elliptical; posterior extremity somewhat expanded;

surface smooth. A few of the teeth are still visible on the anterior hinge margin, but the greater part of the hinge line is obscured.

Locality in longitude 111°, latitude 40°, in slaty bituminous limestone.

15. CYTHEREA PARVULA. Pl. 3, figs. 10 and 10 a. (No. 21 of collection.) Compare *Isocardia angulata?* Phillips's Geol. Yorkshire, pl. 9, fig. 9.

Description.—Ovate trigonal; umbones elevated; beaks incurved; surface marked by regular concentric lines of growth; umbones and beaks with a few stronger wrinkles. The umbones of this shell are scarcely diverging or involute enough to place it in the genus Isocardia, where it would otherwise very naturally belong.

Locality in longitude 115°, latitude 43°, in gray argillaceous limestone.

Two other specimens of the same shell were noticed.

16. PLEUROTOMARIA UNIANGULATA. Pl. 3, figs. 4 and 5. (Nos. 8 and 32 of collection.)

Description.—Turbinate; whorls, about six, gradually enlarging; convex below, and angular above; suture plain; surface marked by fine lines

of growth. Aperture round-oval; shell thin, fragile.

The specimens are all imperfect, and more or less crushed; the figures, however, are good representations of the fossil. It is readily distinguished by its fine lines of growth, resembling a species of Helix, and by the angular character of the upper part of each whorl.

Locality in longitude 111°, latitude 40°, in a dark slaty bituminous

limestone.

17. CERITHIUM TENERUM. Pl. 3, figs. 6, 6 a. (Nos. 8, 32, ard 34, of

collection.)

Description.—Elongated, subulate; whorls, about ten, marked with strong ridges, which are again crossed by finer lines in the direction of the whorls. The strong vertical ridges are often obsolete on the last whorl, as in fig. 6 a, and the spiral lines much stronger.

This shell is very strongly marked, and its external aspect is sufficient to distinguish it: it is easily fractured, and, from the nature of the matrix, it has been impossible to obtain a specimen exhibiting the mouth perfectly.

Locality, same as the preceding.

18. CERITHIUM FREMONTI. Pl. 3, figs. 7, 7 a. (No. 28 of collection.)

Description.—Shell terete, ovate, acute; whorls, about nine, convex; summit of each one coronated; surface marked by regular rows of pustular knobs, often with smaller ones between; beak small, sharp; mouth not visible in the specimen.

This is a very beautifully marked shell, with the summit of each whorl

crowned with a row of short spines.

Locality, same as the receding.

19. NATICA (?) OCCIDENTALES. Pl. 3, figs. 8, 8 a. (Nos. 16 and 21 of

collection.)

Description.—Depressed, conical, sub-globose; spire short, consisting of about five whorls, the last one comprising the greater part of the shell; aperture semi-oval, rounded at both extremities; umbilicus small. Surface marked by lines of growth.

FOSSIL SHELLS, OREGON AND NORTH CALIFORNIA.

lection.) at expanded; interior hinge

is limestone.

21 of collecrkshire, pl. 9,

icurved; sures and beaks e scarcely didia, where it

us limestone.

(Nos. 8 and

larging; con-l by fine lines

; the figures, distinguished and by the an-

y bituminous

32, ard 34, of

marked with irection of the last whorl, as

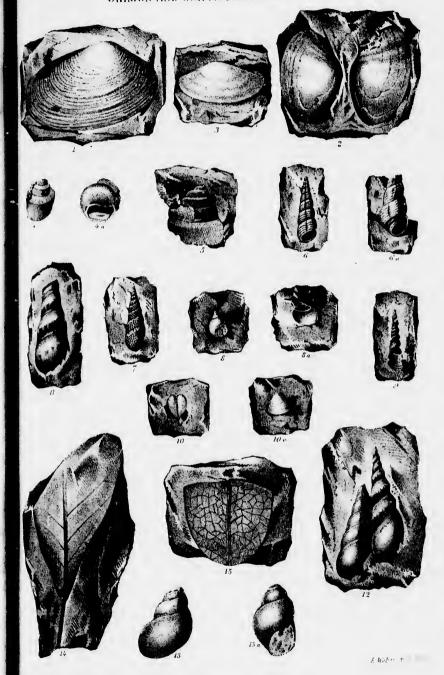
is sufficient to the matrix, it th perfectly.

of collection.) nine, convex; ows of pustu-rp; mouth not

of each whorl

16 and 21 of

ort, consisting t of the shell; mall. Surface



There is a shell. The was a little e umbilicus is Locality in

20. Turri Descriptio ed by a doubl The speciming. Several Locality, se

of collection.)

Description
about seven;
marked by c
growth. Wh
The arched
it is marked b

Fig. 11 is a of the same sp part, while it in Locality in stone.

22. Turbo in Description mouth round-carched strice in

A small port but it is retained oolite, associate sembles Palua Locality, sa

23. LEAVES
The specime
long to a very 1
Locality, Ca

24. INOCERAL and 38, of collectab. 442.

Description.by numerous w short and obtus

In the old spethe beaks; while ticularly so toward the whole s

There is a single perfect specimen and several casts of this delicate little shell. The mouth is not entire, but enough remains to show that the lip was a little expanded; but whether the columella covered a part of the umbilicus is uncertain.

Locality in longitude 115°, latitude 43°, in a gray siliceous limestone.

20. Turritella bilineata. Pl. 3, fig. 9. (No. 21 of collection.)

Description.—Elongated, subulate, spire rapidly ascending; whorls marked by a double, elevated, spiral line, which is notched in the lower whorls.

The specimen figured is imperfect, only the upper part of the shell remaining. Several casts of the same species occur in the specimens.

Locality, same as the preceding.

21. CERITHIUM NODULOSUM. Pl. 3, figs. 11 and 12. (Nos. 64, 68, and 74,

of collection.)

Description.—Elongated, subulate; spire rapidly ascending; whorls about seven; the sutures marked by a spiral band; surface of whorls marked by curved striæ, or elevated lines, in the direction of the lines of growth. Whorls carinated with a row of protuberances along the centre.

The arched lines of growth are more distinct upon the last whorl, and

it is marked beneath by a few spiral lines.

Fig. 11 is a perfect specimen. Fig. 12. The left-hand figure is a cast of the same species; the right-hand figure retains the shell upon the upper part, while it is removed from the lower part.

Locality in longitude 111°, latitude 41½°, in yellowish-gray colitic lime-

stone.

22. Turbo paludinæformis. Pl. 3, fig. 13. (No. 64 of collection.)

Description.—Whorls, about four, rapidly enlarging, convex, smooth; mouth round-oval; columella slightly reflected; volutions marked by fine arched strike in the direction of the lines of growth.

A small portion only of the shell remains upon the specimen figured, but it is retained in the matrix. This fossil occurs in gray or yellowish colite, associated with *Cerithium nodulosum*, and other shells. It resembles *Paludina* in form.

Locality, same as the preceding.

23. Leaves of dicotyledonous plants. Pl. 3, figs. 14 and 15.

The specimens have not been satisfactorily identified, but doubtless belong to a very modern tertiary deposite.

Locality, Cascades of the Columbia river.

PLATE IV.

24. INOCERAMUS ———? Pl. 4, figs. 1 and 1 a. (Nos. 26, 29, 31, 33, and 38, of collection.) Compare *Inoceramus mytiloides*, Sow. Min. Con., tab. 442.

Description.—Inequavalved, depressed, and elongated; surface marked by numerous waved lines and ridges; convex towards the beaks; beaks short and obtuse, somewhat obsolete in old specimens; hinge line oblique.

In the old specimens, the shell appears much flattened, except towards the beaks; while in the younger specimens it is more convex, and particularly so towards the beaks. The youngest specimens are finely lined, and the whole surface of one valve quite convex.

This fossil apparently exists in great numbers, as in the specimens examined there were individuals in all stages of growth, though mostly broken or separated valves. The same species was collected by the late Mr. Nicollet, near the Great Bend of the Missouri.

Locality, Smoky Hill river, longitude 98°, latitude 38°, in yellowish and

gray limestone of the cretaceous formation.

25. INOCERAMUS -? Pl. 4, fig. 2. (No. 42 of collection.) Compare

Inoceramus involutus, Sow. Min. Con., tab. 583.

Description.—Semicircular; surface flat, with the margin deflected; marked by strong, regular concentric ridges, which become attenuated on either side, and are nearly obsolete towards the beak; beak of one valve small, not elevated; hinge line nearly rectangular.

The strong concentric ridges distinguish this fossil from any other species. The specimen figured is probably the flat valve, as a fragment of a large and much more convex valve accompanies this one, from the same locality. The shell particularly towards the margin, is very thick and fibrous.

Locality, need the eastern slope of the Rocky mountains, in longitude 105%, latitude 39, in light yellowish-gray limestone, probably of the cretaceous formation.

Note.—The specimens figured on plate III, Nos. 1, 2, 4, 5, and 6, have the appearance of fluviatile shells, and would have been so regarded but for the occurrence of fig. 3, which appears to be a Nucula, and fig. 7, in the same association, the sculpturing of which is unlike any of the Melania known to me. It is not improbable, however, that this may prove a freshwater deposite of vast interest, as it appears to be of great extent, and occurs at a great elevation. The researches of Capt. Frémont, in his future explorations, will doubtless set this question at rest, by a larger collection of fossils from the same region.



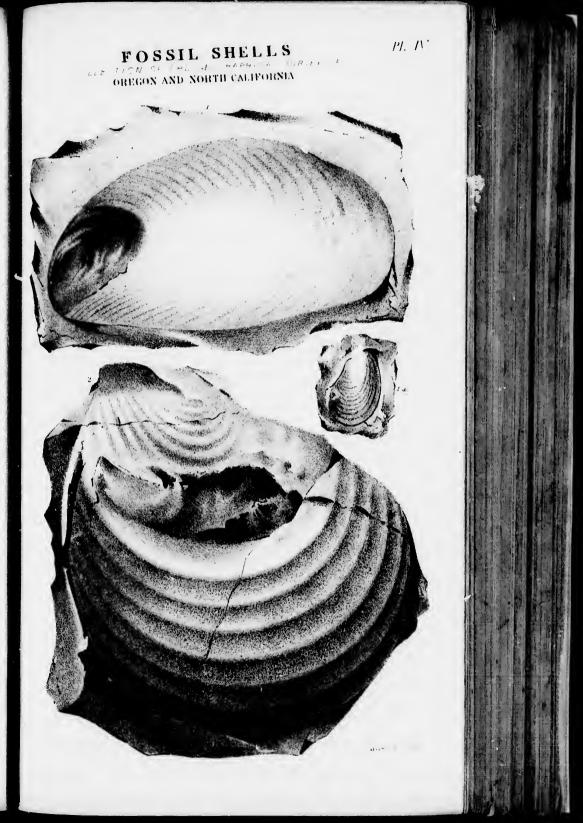
yellowish and

on.) Compare

gin deflected; attenuated on c of one valve

other species, ient of a large same locality, fibrous, s, in longitude y of the creta-

5, and 6, have regarded but , and fig. 7, in of the Melania prove a fresh-extent, and oct, in his future rger collection



NOTE CONC

When Captain other means for me should, conjoi 1,400 species were consequence, how the party were explorers of the Minher than the party were this collection, it has the plants which which he has just

The loss sustain be partly made up again, and some a collections will be nies the expedition tion will be given are employed for for

Descriptions tain J. C. fornia, in t

Branching 1 style filiform. Annual, ste

in the axils.
the leaflets 4—
above, sparsel
upper part of
than the coroll
lanceolate, ob
exserted; antl
Ovary on a lo

On the Ame are not in frui to be a Cleom C.

NOTE CONCERNING THE PLANTS COLLECTED IN THE SECOND EXPEDI-TION OF CAPTAIN FREMONT.

When Captain Frémont set out on his second expedition, he was well provided with paper and other means for making extensive botanical collections; and it was understood that, on his return, we should, conjointly, prepare a full account of his plants, to be appended to his report. About 1,400 species were collected, many of them in regions not before explored by any botanist. In consequence, however, of the great length of the journey, and the numerous accidents to which the party were exposed, but especially owing to the dreadful flood of the Kansas, which deluged the borders of the Missouri and Mississippi rivers, more than half of his specimens were ruined before he reached the borders of civilization. Even the portion saved was greatly damaged; so that, in many instances, it has been extremely difficult to determine the plants. As there was not sufficient time before the publication of Captain Fremont's report for the proper study of the remains of his collection, it has been deemed advisable to reserve the greater part of them to incorporate with the plants which we expect he will bring with him on returning from his third expedition, upon which he has just set out.

The loss sustained by Captain Frémont, and, I may say, by the botanical world, will, we trust, he partly made up the present and next seasons, as much of the same country will be passed over again, and some new regions explored. Arrangements have also been made, by which the botanical collections will be preserved, at least from the destructive effects of water; and a person accompanies the expedition, who is to make drawings of all the most interesting plants. Particular attention will be given to the forest trees and the vegetable productions that are useful in the arts, or that are employed for food or medicine.

JOHN TORREY.

Descriptions of some new genera and species of plants, collected in Captain J. C. Frémont's exploring expedition to Oregon and North California, in the years 1843-'44: By John Torrey and J. C. Frémont.

CLEOMELLA (?) OBTUSIFOLIA. Torr. and Frém.

Branching from the base, and diffuse; leaflets cuneate-obovate, obtuse; style filiform.

Annual, stem smooth, the branches spreading, about a span long, hairy in the axils. Leaves, or petioles, an inch or more in length; the lamina of the leaflets 4—6 lines long, apiculate with a deciduous bristle, nearly smooth above, sparsely strigose underneath. Pedicels solitary and axillary, in the upper part of the branches, longer than the petioles. Calyx rauch shorter than the corolla; the sepals lacerately 3—5-toothed. Petals yellow, oblong-lanceolate, obtuse, about 3 lines in length. Stamens 6, unequal, a little exserted; anthers linear-oblong, recurved when old. Torus hemispherical. Ovary on a long slender stipe, obovate; style longer than the ovary.

On the American fork of the Sacramento river; March. The specimens are not in fruit, so that we cannot be certain as to the genus; but it seems to be a Cleomella.

MECONELLA CALIFORNICA. Torr. and Frem.

Leaves obovate spatulate; stamens 11—12. Or the American fork of the Sacramento river.

Tris species is intermediate between Meconella and Platystigma. It is a slender annual, 3—4 inches high, with the radical leaves in rosulate clusters, and more dilated at the extremity than in M. Oregana. The flowers also are much larger. The torus, which is like that of Eschschotzia, is very distinct.

ARCTOMECON. Torr. and Frem .-- n. gen.

Calyx of 3 smooth imbricated caducous sepals. Petals 4, obovate, reg. ular. Stamens numerous; anthers oblong-linear: the cells opening longitudinally. Gvary obovoid, composed of 6 carpels, with as many narrow intervalvular placentæ: styles none: stigmas coalescing into a small hemispherical 6-angled sessile head, the angles of which ar opposite the placentæ, not forming a projecting disk. Capsule (immature) ovoid, the placentæ almost filiform, opening at the summit by 6 valves, which separate from the persistent placentæ. Seeds oblong, smooth, strophiolate.-- A perennial herb, with a thick woody root. Leaves numerous, mostly crowded about the root, flabelliform-cuneate, densely clothed with long gray upwardly barbellate hairs, 3-5 lobed at the summit; the lobes with 2-3 teeth, which are tipped with a rigid pungent upwardly scabrous bristle. Stem scape-like, about a foot high, furnished about the middle with one or two small bract-like leaves, smooth above, rough towards the base. Flowers in a loose, somewhat umbellate, simple or some what compound panicle: the peduncles clongated, erect. Petals about an inch long, yellow.

ARCTOMECON CALIFORNICUM. Torr. and Frem.

This remarkable plant was found in only a single station in the Californian mountains, on the banks of a creek; flowering early in May. The soil was sterile and gravelly. Although very near Papaver, it differs so much in habit and in the strophiolate seeds, as well as in other characters, that it must be a distinct genus.

KRAMERIA.

A shrubby species of this genus was found on the Virgen river, in California. It seems to be K. parvifolia of Bentham, described in the Voyage of the Sulphur. His plant, however, was only in fruit, while our specimens are only in flower. Ours grows in thick bunches 1—2 feet high, of a gray aspect, with numerous very straggling and somewhat spinescent branches. Leaves scarcely one-third of an inch long, obovate-spatulate. The flowers are scarcely more than half as large as in K. lanceolata. Sepals 5, unequal; claws of the 3 upper petals united into a column below; lamina more or less ovate; the two lower petals short and truncate. Stamens shorter than the upper petals; the filaments united at the base with the column of the petals: anthers one-celled, with a membranaceous summit, the orifice of which is somewhat dilated, and finally lacerated. Ovary hairy and spinulose; style rigid, declined.

OXYSTYLIS. Torr. and Frém .-- n. gen.

Sepals linear; petals ovate, somewhat unguiculate; ovary 2-celled; the cells subglobose, each with two ovules: style pyramidal, much larger than

tystigma. It is in rosulate clus. . The flowers chotzia, is very


opening longimany narrow
o a small hemposite the plaovoid, the plawhich separate
hiolate.—A pemostly crowded
long gray upbes with 2-3
cabrous bristle,
ille with one or
the base. Flowpound panicle;
yellow.

n.
in the Califorin May. The
er, it differs so
her characters,

ver, in Califorthe Voyage of our specimens nigh, of a gray cent branches.

The flowers Sepals 5, unelow; lamina ate. Stamens base with the ceous summit, rated. Ovary

2-celled; the





the ovary. Silicle didymous: the carpels obovoid-globose, one-seeded, (or rarely two-seeded,) indehiscent, separating from the base of the persistent subulate spinescent style: pericarp crustaceo-coriaceous. Seed ovate, somewhat compressed; testa membranaceous, the lining much thickened and fleshy. Cotyledons incumbent, linear-oblong; radicle opposite the placents.—A smooth annual herb. Leaves ternately parted, on long petioles; the leaflets ovate or oblong, entire petiolulate. Flowers in numerous axillary crowded short capitate racemes, small and yellow.

OXYSTYLIS LUTEA. Torr. and Frem.

On the Margoza river, at the foot of a sandy hill; only seen in one place, but abundant there. The specimens were collected on the 28th of April, and were in both flower and fruit.

A rather stout plant; the stem erect, a foot or 15 inches high, simple or a little branching below, leafy. Leaflets 1—1½ inch long, obtuse. Heads of flowers about half an inch in diameter, not elongating in fruit. Calyx shorter than the corolla; the sepals acute, yellowish, tipped with orange. Petals about two lines long. Fruit consisting of two roundish indehiscent carpels, which at maturity separate by a small base, leaving the indurated pointed style. The epicarp is thin, membranaceous, and slightly corrugated.

This remarkable plant seems to connect Cruciferæ with Capparidaceæ. The clusters of old flower stalks, with their numerous crowded spinescent styles, present a singular appearance.

THAMNOSMA. Torr. and Frém. -n. gen.

Flowers hermaphrodite, (or polygamous?) Calyx 4-cleft. Corolla 4-petalled, much longer than the calyx; the æstivation valvate. Stamens 8, in a double series, all fertile. Ovaries 2, sessile and connate at the summit of a stipe, each with 5 or 6 ovules in 2 series; styles united into one; stigma capitate. Capsules 2, sessile at the summit of the stipe, subglobose, united below, (one of them sometimes abortive,) coriaceous, 1—3-seeded. Seeds curved, with a short beak, black and minutely wrinkled; the radicle inferior. Embryo curved; cotyledons broadly linear, incumbent.

THAMNOSMA MONTANA. Torr and Frem.

A shrub of the height of one or two feet, branching from the base, with simple, very small linear wedge-shaped leaves. The flowers are apparently dark purple, in loose terminal clusters. The whole plant has a strong aromatic odor, and every part of it is covered with little glandular dots. Although nearly allied to Xanthoxylum, we regard it as a peculiar genus. It grows in the passes of the mountains, and on the Virgen river in Northern California. The greater part of it was already in fruit in the month of May.

PROSOPIS ODORATA. Torr. and Frém.

Branches and leaves smooth; spines stout, mostly in pairs, straight; pinne a single pair; leaflets 6—8 pairs, oblong-linear, slightly falcate, somewhat coriaceous, rather obtuse; spikes elongated, on short peduncles: corolla three times as long as the calyx; stamens exserted; legume spirally twisted into a compact cylinder.

A tree about 20 feet high, with a very broad full head, and the lower branches declining to the ground; the thorns sometimes more than an inch

long. Leaves smooth; the common petiole 1-2 inches long, and terminated by a spinescent point; leaflets from half an inch to an inch long, and 1-2 lines broad, somewhat coricaceous, sparingly but prominently veined under. neath. Spikes 2-4 inches long, and about one-third of an inch in diameter. Flowers yellow, very fragrant, nearly sessile on the rachis. Calyx'cam. panulate, somewhat equally 5-toothed, smooth. Petals ovate-obeing, hairy inside. Stamens 10, one mird longer than the corolla. Anthers tipped with a slightly stipitate gland. Ovary linear-oblong, villous; style smooth; stigma capitate, concave at the extremity. Legumes clustered, spirally tristed into a very close rigid cylinder, which is from an inch to an inch and thalf long, and about two lines in diameter, forming from ten to thirteen turns, many seeded. Sarcocarp pulpy; the two opposite sides of the firm endo. carp are compressed together between the seeds, forming a longitudinal kind of septum, which divides the pulp into two parts. Seeds ovate, kidney-form, compressed, very smooth and hard. Embryo yellowish, surrounded with a thin albumen.

A characteristic tree in the mountainous part of Northern California, particularly along the Mohahve and Virgen rivers, flowering the latter part of

April.

This species belongs to the section strombocarpa of Mr. Bentham, which includes the Acacia strombulifera of Wildenow. In the structure of the pod it is so remarkable that we at one time regarded it as a distinct

genus, to which we gave the name of Spirolobium.

There are numerous other Leguminose in the collection, including, as might be expected, many species of Lupinus, Astragalus, Oxytropis, and Phaca, some of which are new; also, Thermopsis rhombifolia and montana, and a beautiful shrubby Psoralea (or some allied genus) covered with bright violet flowers.

COWANIA PLICATA. D. Don. (?)

Specimens of this plant, without a ticket, were in the collection; doubtless obtained in California. It may prove to be a distinct species from the Mexican plant, for the leaves are more divided than they are described by Don, and the flowers are smaller. The genus Cowania is very nearly allied to Cercocarpus and Purshia, notwithstanding its numerous ovaries. The lobes of the calyx are imbricated, as in those genera, and not valvate, as in Eudryadeæ, to which section it is referred by Endlicher.

Purshia tridentata formed a conspicuous object in several parts of the route, not only east of the mountains, but in Oregon and California. It is covered with a profusion of yellow flowers, and is quite ornamental.

Sometimes it attains the height of twelve feet.

Spiræa ariæfolia, var. discolor, was found on the upper waters of the Platte, holding its characters so well that it should perhaps be regarded as a distinct species.

ENOTHERA CLAVÆFORMIS. Torr. and Frém.

Leaves ovate or oblong, denticulate or toothed, pinnatified at the base, with a long naked petiole; scape with several small leaves, 8—12-flowered; segments of the calyx longer than the tube; capsules clavate-cylindrical, nearly twice as long as the pedicel. Flowers about as large as in *E. pumila*. Grows with the preceding.

^{*} In Hooker's Journal of Botany, iv, p. 351.

ng, and terminated ch long, and 1—2 ntly veined undermiter inch in diameter, this. Calyx cambrate-obar ng, hairy nthers tipped with le smooth; stigma d, spirally twisted in inch and a half to thirteen turns, of the firm endolongitudinal kind vate, kidney-form, urronnded with a

rn California, parthe latter part of

f Mr. Bentham,*
In the structure
ed it as a distinct


ion, including, as s, Oxytropis, and bifolia and monaus) covered with

ollection; doubtspecies from the are described by s very nearly almerous ovaries, and not valvate, ther.

eral parts of the d California. It uite ornamental.

er waters of the s be regarded as

n.
fied at the base,
3—12-flowered;
vate-cylindrical,
ge as in Œ. pu-



Annual; can epandly denti-liort stem; tul als entire, one oug, fixed by Allied to CE the section Eu Strigosely ca denticulate; flo three times as petals broadly This species It belongs to the

This new sp

called GAURON
cube of the ca
and no interme testa membran

Besides thes which may be souriensis. A

The plants of emination; ar era) in the Bosince ascertain concur with h I.N. Nicollet, tered by the M. United States sources of those the botany of an interesting Geyer, of which ing is the desc

"Heads het base calycular late. Corolla terminated by canescently p This new species belongs to the section Chylismia of Nutt. (Torr. and In. 1, p. 506.)

ENOTHERA DELTOIDES. Torr. and Frem.

Annual; canescently strigose; stem low and stout; leaves rhombicovate, epandly denticulate, acute; flowers (large) clustered at the summit of the hort stem; tube of the calyx nearly twice the length of the segments; peals entire, one-third longer than the slightly declined stamens; anthers very one, fixed by the middle; style exserted; capsules prismatic cylindrical. Allied to *Œ. Jamesii*, *Torr. and Gr.*, and belongs, like that species, to be section Eugenothera and sub-section *Onagra*.

ENOTHERA CANESCENS. Torr. and Frem.

Strigosely canescent; leaves narrowly lanceolate, rather obtuse, remotely denticulate; flowers in a leafy raceme; tube of the calyx rather slender, three times as long as the ovary, and one-third longer than the segments; octals broadly ovate, entire.

This species was collected (we believe) on the upper waters of the Platte. It belongs to the section Eucenothera, and to a sub-section which may be called Gauropsis, and characterized as follows: Perennial diffuse herbs; unbe of the calyx linear; capsule obovate, sessile, with 4-winged angles and no intermediate ribs, tardily opening; seeds numerous, horizontal; the testa membranaceous; leaves opaque.

Besides these new species, many other Enotheræ were collected; among which may be mentioned Œ. albicaulis, alyssoides, montana, and Missuriensis. Also, Gayophytum diffusum, (from the Snake country, growing about 2 feet high.) Stenosiphon virgatum, and Gaura coccinea.

COMPOSITÆ.

The plants of this family were placed in the hands of Dr. Gray for exemination; and he has described some of them (including four new genera) in the Boston Journal of Natural History for January, 1845. He has since ascertained another new genus among the specimens; and we fully concur with him in the propriety of dedicating it to the late distinguished I.N. Nicollet, Esq., who spent several years in exploring the country watered by the Mississippi and Missouri rivers, and who was employed by the United States Government in a survey of the region lying between the sources of those rivers. This gentleman exerted himself to make known the botany of the country which he explored, and brought home with him an interesting collection of plants, made under his direction, by Mr. Charles Geyer, of which an account is given in the report of Mr. N. The following is the description of this genus by Dr. Gray:

NICOLLETIA. Gray.

"Heads heterogamous, with few rays, many flowered. Involucre campanulate, consisting of about 8 oval membranaceous scales in a single series; the base calyculate, with one or two smaller scales. Receptacle convex, alveolate. Corolla of the disk flowers equally 5-toothed. Branches of the style terminated by a subulate hisped appendage. Achenia elongated, slender, canescently pubescent. Pappus double, scarcely shorter than the corrolla; the exterior of numerous scabrous, unequal bristles; the inner of 5 linear-

lanceolate chaffy scales, which are entire, or 2-toothed at the summit, an furnished with a strong central nerve, which is produced into a short so brous awn.—A humble, branching (and apparently annual) herb. Leav alternate, pinnatified, and somewhat fleshy, (destitute of glands?); the lob and rachis linear. Heads terminal, solitary, nearly sessile, large, (about a inch long,) with one or two involucrate leaves at the base. Corolla yellow,

NICOLLETIA OCCIDENTALIS. Gray.

On the banks of the Mohahve river, growing in naked sands; flowerin in April. The plant has a powerful and rather agreeable odor. This is teresting genus (which is described from imperfect materials) belongs to tribe Senecionidem, and the sub-tribe Tagitinem. It has the habit of Dissodia, and exhibits both the chaffy pappus of the division Tagetee, and the pappus pilosus of Porophyllum. —Gray.

FRANSERIA DUMOSA. Gray.

Shrubby, much branched; leaves pinnatified, canescent on both sides, are the branchlets; the divisions 3—7, oval, entire, and somewhat lobed heads rather loosely spiked; involucre of the sterile flowers 5—7-cless strigosely canescent; of the fertile, ovoid, 2-celled, 2-flowered.

A shrub, 1—2 feet high, with divariente rigid branches. Leaves scarce an inch long. Fertile (immature) involucre clothed with straight soft la ceolate-subulate prickles, which are short and scale-like.

On the sandy uplands of the Mohahve river, and very common in a that region of North California. Flowering in April.

Amsonia tomentosa. Torr. and Frém.

Suffrutescent; clothed with a dense whitish pubescence; leaves lanced late and ovate-lanceolate, acute at each end; segments of the calyx lanced late-subulate; corolla slightly hairy externally.

Stems numerous, erect, 12 to 18 inches high, woody, below simple obranching. Leaves alternate; the lowest small and spatulate, or reduced scales; the others about 2 inches long, and varying from 4 to 8 lines i breadth; entire, acuminate at the base. Flowers in rather dense, some what fastigiate terminal clusters, nearly three-fourths of an inch long. Concept about one-third the length of the corolla, 5-parted to the base; the segments narrow and hairy. Corolla with the tube ventricose above; the segments ovate-oblong. Stamens included; filaments short; anthers ovate sagittate. Ovaries oblong, united below, distinct above, smooth; styl slender; stigma capitate, with a membranaceous collar at the base.

The specimens of this plant were without tickets; but they were probably collected west of the Rocky mountains. They were without fruit.

ASCLEPIAS SPECIOSA. Torr. in Ann. Lyc. New York, ii, p. 218.

This (as was stated in the first report) is A. Douglasii of Hooker, we figured in his Flora Boreali Americana, 2, t. 142. It has a wide range, be it glound on both sides of the Rocky mountains, and from the sources of the St. Peter's to those of the Kansas and Canadian. The fruit was collected from specimens on the banks of the Snake river. It is almost exact like that of A. Cornuti, being inflated, woolly, and covered with soft spine

^{*} It should be stated here, that the notice of this genus by Dr. Gray was drawn up in Latin; we have given it in English, that it may be uniform with our own descriptions.

d at the summit, an uced into a short so mual) herb. Leave of glands?); the lobe ssile, large, (about a se. Corolla yellow,

/.

ced sands; flowering the cable odor. This is terials) belongs to the labit of the case of

cent on both sides, a nd somewhat lobed e flowers 5—7-clef owered.

les. Leaves scarcely ith straight soft larke.

very common in a

rém.

ence; leaves lancée s of the calyx lancee

dy, below simple of atulate, or reduced to from 4 to 8 lines in rather dense, some of an inch long. Cato the base; the seguicose above; the seguore; anthers ovate pove, smooth; styler at the base.

In they were probate without fruit.

York, ii, p. 218.

asii of Hooker, we has a wide range, be from the sources of the fruit was collect It is almost exactly ered with soft spines

vas drawn up in Latin; b



. Fromenten remicularis

Stem simple, etcha small muchancle, few-flemeolate; lobes of the obtuse, cu on Green rive on high. Learde. Flowers

Smooth, bi-tric frisions of the ranched, the ult red, smooth; th The specimena tich are probal ant of the stem, ard. This divitich are sometisus, with a ped line in diameter ramined, only 5 wer part of Nor

Annual; leave bary tomentum and nearly smoot, gether, on slence arly equal, obtu On the Sacrame small species, v

Annual; leaves
ry obtuse, sliggender, smooth ar
volucres solitary
e teeth nearly e
With the preces
leaves and colo
Many other sp
ake country, so
e next report.

FREMON This curious platere is saline. The of the vegeta That. About B

e bottoms of the

BOTANY Plate II

ACERATES LATIFOLIA. Torr. and Frem.

Stem simple, erect, smooth; leaves roundish ovate, nearly sessile, obtuse, with a small mucro, smooth on both sides; umbel solitary, on a terminal adunce, few-flowered; pedicels slender; segments of the corolla ovate-inceolate; lobes of the crown semilunar-ovate, as long as the column, when obtuse, cucullate.

On Green river, a tributary of the Colorado of the West; June. About a pan high. Leaves about an inch and a half long, and more than an inch hide. Flowers few, very large, apparently yellowish. Fruit not seen.

ERIOGONUM INFLATUM. Torr. and Frem.

Smooth, bi-trichotomous; the lower part, and sometimes the two primary ivisions of the stem, much inflated and clavate; peduncles divaricately mached, the ultimate divisions filiform and solitary; involucre few-flowed, smooth; the teeth equal, erect.

The specimens of this plant are imperfect, being destitute of leaves, thich are probably wholly radical. It is a foot or more high. The first part of the stem, or rather scape, is remarkably dilated and fistular uppard. This divides into three or more branches, the two primary ones of thich are sometimes inflated like the first; the subdivisions are dichotows, with a pedicellate involucre in each fork. The involucres are about line in diameter, smooth, 5—6-flowered; and, in all the specimens that I ramined, only 5-toothed. The plant was found on barren hills in the wer part of North California.

ERIOGONUM RENIFORME. Torr. and Frem.

Annual; leaves radical, on long petioles, reniform, clothed with a dense cary tomentum; stem scape-like, naked, 3-forked from the base, glaucous, ad nearly smooth; the divisions divaricately 2—3-forked; involucres 2—4 gether, on slender peduncles, smooth, campanulate, 5-toothed, the teeth arrly equal, obtuse; perigonium smooth.

On the Sacramento river; March. Allied to E. vimineum of Bentham.

unine Sacramento river; March. Affied to E. vimineum of small species, with very minute flowers.

ERIOGONUM CORDALUM. Torr. and Frem.

Annual; leaves all radical, on long petioles, roundish-ovate, cordate, ety obtuse, slightly pubescent above, hairy underneath; scape naked, ender, smooth and glaneous, divaricately branched, the divisions slender; volucres solitary, on filiform peduncles, campanulate, smooth, 5-toothed, the teeth nearly equal, rather obtuse; perigonium hairy.

With the preceding, from which it is easily distinguished by the form of sleaves and color of the pubescence.

Many other species of this genus were collected in California and the take country, some of which are probably new, and will be described in least report.

FREMONTIA VERMICULARIS. Torr. in Frim. 1st report.

This curious plant is always found in saline soils, or where the atmosfete is saline. Its greatest height is eight feet. It is a characteristic feate of the vegetation throughout a great part of Oregon and North Calimia. About Brown's Hole, on Green river, it occupies almost exclusively be bottoms of the neighboring streams. It is abundant also on the shores

[174] 318

of a salt lake in lat. 38° and long. 113°; and constantly occurs in the deservation south of the Columbia, and between the Cascade range and the Rocky mountains, as far south as lat. 34°. The brunches, when old, be.

come spiny, as in many other plants of this family.

Since the description of this genus was published in the first report (March, 1843,) Nees has given it the name of Sarcobatus; and Dr. Seubert has published an account of it, with a figure, in the Botanische Zeitung for 1844. This we have not yet seen; but, from the remarks of Dr. Lindley, who has given a note on the genus in Hooker's Journal of Botan for January, 1845, it would seem that some doubt existed among European botanists as to its affinities, as they had not seen the ripe seeds. These we have long possessed, and unhesitatingly referred it to Chenopodiaciae. We regret that our sketches of the staminate flowers were mislaid when the artist was engraving the figure.

OBIONE CONFERTIFOLIA. Torr. and Frém.

Stem pubescent, much branched, erect; leaves alternate, ovate, rathe obtuse, petiolate, much crowded, entire, somewhat coriaceous, white with a mealy crust; bracts broadly ovate, obtuse, entire, and the sides without appendages or tubercles.

A small shrub, with rigid crooked and somewhat spinescent branche and of a whitish aspect. Leaves varying from one-third to half an inchilength, abruptly narrowed at the base into a petiole, thickly clothed with

white mealy substance.

Flowers apparently discious. Sterile not seen. Bracts of the fruit 3—lines long, united about half way up, distinct above, indurated at the base Styles distinct. Pericarp very thin. Seed roundish-ovate, rostellate up ward; the testa coriaceous. Embryo two-thirds of a circle.

On the borders of the Great Salt lake. From the description of O. con

acea, Moq., our plant seems to be a near ally of that species.

Pterochiton. Torr. and Frém.—n. gen.

Flowers diœcious. Staminate Pistillate. Perigonial ovoid-tubular, 4-winged, 2-toothed at the summit. Ovary roundish; sty short; stigmas 2, linear. Ovule solitary, ascending from the base of the ovary, campulitropous. Fructiferous perianth indurated, broadly 4-winge closed, minutely 2-toothed at the summit; the wings veined and irregular toothed. Utricle very thin and membranaceous, free. Seed ovate, somewhat compressed; the podosperm lateral and very distinct, rostrate uward. Integument double, the exterior somewhat coriaceous, browns the inner one thin. Embryo nearly a circle, surrounding copious mean albumen.

PTEROCHITON OCCIDENTALE. Torr. and Frem.

An unarmed shrub, 1—2 feet high, with numerous slender branch which are clothed with a grayish nearly smooth bark. Leaves altern or fasciculate, linear oblanceolate, narrowed at the base, flat, entire, cover with a whitish mealy crust. Flowers somewhat racemose, on short pecels. Fructiferous calyx, with the wings 2—3 lines wide, semi-orbicul coriaceo-membranaceous, mealy like the leaves, strongly veined; the magin more or less toothed. Utricle free from the indurated cavity of the perianth, extremely thin and transparent. Seed conformed to the utricle.

occurs in the desert ade range and the ches, when old, be.

in the first report, arus; and Dr. Seuhe Botanische Zeithe remarks of Dr.
s Journal of Botany
ed among European
be seeds. These we
heno codiaciae. We
mislaid when the

rém.

ernate, ovate, rather riaceous, white with the sides withou

spinescent branche ird to half an inchi hickly clothed with:

racts of the fruit 3—
ndurated at the base
ovate, rostellate up
circle.

escription of O. cori


. gen.

LLATE. Perigoniu
vary roundish; sty
from the base of th
ed, broadly 4-winge
eined and irregular
. Seed ovate, som

distinct, rostrate usoriaceous, brownis ading copious meat

d Frém.

us slender brancha
k. Leaves alterna
ie, flat, entire, covere
emose, on short ped
wide, semi-orbicula
gly veined; the ma
durated cavity of the
formed to the utric



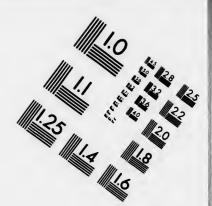
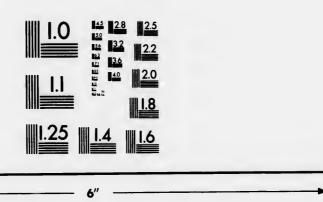


IMAGE EVALUATION TEST TARGET (MT-3)



Photographic Sciences Corporation

23 WEST MAIN STREET WEBSTER, N.Y. 14580 (716) 872-4503





the conspict liquely up w This is or

family that the west. was illegible which was often in grea

PINT

Leaves so and rigid, so

A tree wit about threetwo and a ha terete, (excesemi-cylindriliinch broa thick; the su out any poin wing; or rat nel is of a ve

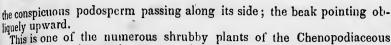
This tree, leaves, is ext from long. 1: is alluded to

The Conif most of the ot described. 'I from E. occid Mohahve riv

Plate 1. fig. 2, an ovu fig. 4, the san fig. 6, portion ly of a leaf lo Plate 2. P

mag; fig. 3, o Plate 3. flower, mag.; mag.; fig. 4, of the calyx,

horizontally; Plate 4. P and 5, leaves, tion of a pair of the outside; fa



This is one of the numerous shrubby plants of the Chenopodiaceous family that constitute a large part of the vegetation in the saline soils of the west. The precise locality of this plant we cannot indicate, as the label was illegible; but it was probably from the borders of the Great Salt lake. It is allied to Grayia of Hooker and Arnott, a shrub of the same family, which was found in several places on both sides of the Rocky mountains, often in great abundance.

PINUS MONOPHYLLUS. Torr. and Frem. (The nut pine.)

Leaves solitary, or very rarely in pairs, with scarcely any sheaths, stout and rigid, somewhat pungent; comes ovoid, the scales with a thick obtusely pyramidal and protuberant summit, unarmed; seeds large, without a wing.

A tree with verticillate branches and cylindrical-clavate buds, which are about three-fourths of an inch in length. The leaves are from an inch to two and a half inches long: often more or less curved, scattered, very stout, terete, (except in the very rare case of their being in pairs, when they are semi-cylindrical,) ending in a spiny tip. Cones about 2½ inches long, and 1½ inch broad in the widest part. The scales are of a light-brown color, thick; the summit obtusely pyramidal and somewhat recurved, but without any point. The seeds are oblong, about half an inch long, without a wing; or rather the wing is indissolubly adherent to the scale. The kernel is of a very pleasant flavor, resembling that of Pircus Pembra.

This tree, which is remarkable among the true pines for its solitary leaves, is extensively diffused over the mountains of Northern California, from long. 111° to 120°, and through a considerable range of latitude. It is alluded to repeatedly, in the course of the narrative, as the *nut pine*.

The Coniferæ of the collection were numerous, and suffered less than most of the other plants. Some of them do not appear to have been hitherto described. There was also an Ephedra, which does not differ essentially from *E. occidentalis*, found in great plenty on the sandy uplands of the Mohahve river.

Description of the plates.

Plate 1. Arctomecon Californicum. Fig. 1, a stamen, magnified; \$\overline{f}_3\$: 2, an ovule, mag.; fig. 3, capsule, nat. size; fig. 3, (a,) stigma, mag.; \$\overline{f}_3\$: 4, the same cut horizontally, showing the sutures; fig. 5, a seed, mag.; fig. 6, portion of a hair from the leaf, mag.; fig. 7, bristle from the extremity of a leaf lobe, mag.; figs. 8 and 9, leaves, nat. size.

Plate 2. Prosopis odorata. Fig. 1, a flower, mag.; fig. 2, pistil,

mag; fig. 3, cluster of ripe legumes, nat. size.

Plate 3. FREMONTIA VERMICULARIS. Fig. 1, a very young fertile flower, mag.; fig. 2, an ovule, mag.; fig. 3, a fertile flower more advanced, mag.; fig. 4, a fertile flower at maturity, showing the broad-winged border of the calyx, mag.; fig. 5, the same cut vertically; fig. 6, the same cut borizontally; fig. 7, a seed, mag.; fig. 8, embryo, mag.

Plate 4. Pinus Monophyllus. Fig. 1, a bud, nat. size; figs. 2, 3, 4, and 5, leaves, nat. size; fig. 2, (a,) section of a single leaf; fig. 5, (a,) section of a pair of leaves; fig. 6, a cone, nat. size; fig. 7, a scale, as seen from

the outside; fig. 8, inside view of the same.



The map on a scale of paigns of 184 pend upon stars, and the the map have the campaign Arietis, to wl bright limb parative confi upon it have of the ensuing points, which observations s bouit, on the the mountains have an oppor we shall touch journey, we s struction of a down any thin greatly facilita To the kind Nueva Helvet noissance is co The coast l San Francisco of Mr. Sutter.

ASTRONOMICAL OBSERVATIONS.

The map which accompanies this report is constructed upon Flamsteed's modified projection, on a scale of 1:2,000,000, and based upon the astronomical observations made during the campaigns of 1842 and 1843-'44. The longitudes are referred to the meridian of Greenwich, and depend upon eighteen principal stations; four of which are determined by occultations of fixed stars, and the remaining fourteen by eclipses of the satellites of Jupiter. All the longitudes on the map have been chronometrically referred to these positions.

In the course of the last exploration, it became evident that the longitudes established during the campaign of 1842 were collectively thrown too far to the westward, by the occultation of a2 Arietis, to which they had been referred by the chronometer. This occultation took place at the bright limb of the moon, which experience has recently shown to be deserving of little comparative confidence. This position has therefore been abandoned, and the longitudes depending upon it have been referred chronometrically to those established in 1843 and 1844. The course of the ensuing expedition will intersect the line established by our previous operations, at various points, which it is proposed to correct in longitude by lunar culminations, and such other absolute observations as may be conveniently obtained. Such a position at the mouth of the Fontaine-quibouit, on the Arkansas river, will be a good point of reference for the longitudes along the foot of the mountains. In passing by the Utah, to the southern portion of the Great Salt lake, we shall have an opportunity to verify our longitudes in that quarter; and as in the course of our exploration we shall touch upon several points previously determined along the western limit of our recent journey, we shall probably be able to form a reasonably correct frame on which to have the construction of a general map of the country. In that now presented, we have earefully avoided to lay down any thing as certain which may not be found in the field books of our surveys, which were greatly facilitated by the character of the country in which we were operating.

To the kindness of Captain Wilkes I am indebted for the longitudes of Fort Vancouver and Nueva Helvetia, which were furnished to me before the publication of his map. Our reconnoissance is connected with his surveys by those positions.

The coast line of the Pacific is laid down according to the survey of Vancouver; and the bay of San Francisco is reduced from the copy of a manuscript map of a detailed survey, in the possession of Mr. Sutter.

J. C. FREMONT.

. Table of latitudes and longitudes deduced from the annexed observations

Date.		L	Latitudes.			ngitu	ides.	Localities.		
1843. May 30		389	49'	41"	940	25′	31"	Elm grove.		
June	1	39	01	16	95	11	09	Small tributary to the Kansas.		
	4	29	11	17	95	56	30	Buck creek, tributary of the Kansus.		
	5	39	08	24	96	06	02	Elk creek, tributary of the Kansas.		
	10	39	03	38	96	24	56	Encampment on the Smoky Hill fork, half a mile		
	12	39	22	12	97	05	32	from its junction with the Republican. Tributary to the Republican fork.		
	15	39	32	54	98	11	.41	Tributary to the Republican fork.		
	17	39	37	38	98	46	50	Tributary to Solomon's fork of the Republican.		
	19	39	42	35	99	22	03	Tributary to Solomon's fork of the Republican.		
	22	39	53	59	100	31	30	Tributary to Republican fork.		
	23	39	49	28	100	52	00	Prairie Dog river, Republican fork.		
	25	40	05	08	101	39	23	Small tributary to the Republican.		
	28	40	29	04	102	44	47	Encampment on a small lake in the sandy plain between the Republican and South fork of the Platte river.		
	30	40	31	02	103	23	29	South fork of the Platte river.		
July	1	40	17	21	104	02	00	South fork, 9 miles above mouth of Beaver fork.		
	7	39	43	53	105	24	34	South fork, near Cherry creek.		
	15	38	15	23	104	58	30	Junction of Arkansas and Boiling Spring rivers.		
	18	38	52	10	105	22	45	Boiling Springs.		
	21	39	41	45	105	25	38	South fork.		
	23	40	16	52	105	12	23	St. Vrain's fort.		
	30	41	02	19	105	35	17	High prairie, broken by buttes and boulders, with scattered cedars, forming dividing grounds between Laramie and Cache à la Poudra rivers.		
	31	41	04	06		-		Near the preceding.		
	31	41	15	02	106	16	54	Laramie river.		
August	1	41	23	08		-		Stream discharging into a lake.		
	2	41	45	59		-		Fork of Laramie river.		
	2	41	37	16	106	47	25	Medicine Bow river.		
	3	41	35	48		-		Tributary to the North fork.		
	5	41	35	59	107	22	27	North fork of the Platte river.		

Date.

Table of latitudes and longitudes—Continue?

xed observations

ork. river.

8.	Date.	Latitudes.			Longitudes.			Localities.
	1843. August_ 8	42°	02' 20	03"	-			High plateau between the waters of the Atlantic and the gulf of California. Gap in the Sweet Water mountains.
as.	9				107°	50/	07"	Sweet Water river.
e Kansus.			_		107	50	01	
Kansas.	10	42	31	17		-		Sweet Water river.
y Hill fork, half a mile e Republican. n fork.	13	42 42	19 18	53 08	109	25	55	Near South pass, on a small affluent to the Sandy fork of Green river. Small stream, tributary to the Little Sandy river.
	14	42	15	11		_		Little Sandy river.
n fork.	15	41	53	54	110	05	05	Green river, left bank.
k of the Republican.	16	41	46	54		•		Green river, near old trading post, at point where
k of the Republican.						_		the road to the Columbia leaves the river.
ork.	16	41	37	38	110	10	28	Black's fork of Green river.
can fork.	17	41	29	53	110	25	06	Black's fork.
ublican.	18	41	26	89	110	45	58	Small stream, tributary to Ham's fork.
ake in the sandy plain	19	41	34	24		-		Muddy river of Ham's fork.
and South fork of the	20	41	39	45 .		-		Muddy river.
iver.	21	41	53	55		_		Bear river.
mouth of Beaver fork	21	42	03	47	111	10	53	Bear river.
creek.	22	42	10	27	Ì	_		Bear river, above Thomas's fork.
Boiling Spring rivers.	24	42	29	05		_		Tullick's fork of Bear river.
	24	42		56	111	42	08	Bear river.
	25						00	
		42			111	46	00	Beer springs.
buttes and boulders, with	29	42				-		Entrance of the beautiful pass with the remark- able rock.
ming dividing grounds	30	42	14	22		-		Branch of Roseaux or Reed river.
d Cache à la Poudre	31	41	59	31		-		Swampy place, a little distance from Roseaus creek.
	Sept. 2	41	30	21	112	15	46	Bear river, near the mouth.
	3	41	30	22	112	19	30	Mouth of Bear river.
a lake.	7, 12	41	1 18	50	112	06	43	Weber's fork.
	8	41	1 1	26	112	11	30	Weber's fork, very near the mouth.
	9	4	1 10	42	112	21	05	Island in the Great Salt lake.
ork.	10	4						Halt in the Mud.
river.	1=		-					,

Table of latitudes and longitudes-Continued.

Dat	e.	La	titude	es.	Lo	ngitu	des.	Localities.	T'at	e.	
184 Sept.	3. 13	410	42′	43"	1120	05'	12"	Bear river, south of the gap—a main station.	184 Nov.	3. 27	
	15	42	12	57	112	15	04	Roseaux or Reed river.		30	
	17	42	44	40	112	29	52	Pannack river.	Dec.	5	
	21	43	01	30	112	29	54	Fort Hall.		6	
	24	42	47	05	112	40	13	Snake river, above the American falls.		7	
	28	42	29	57		_		Snake river.		8	
	29	42	26	21	114	06	04	Rock ereck, of Snake river.		10	
	30	42	38	44	114	25	04	Snake river, opposite to the River spring.		13	
Oct.	1	42	40	11′	114	35	12	Snake river, 2 miles below Fishing falls.		16	
	2	42	53	40.	114	53	01	Snake river.		18	
	3	42	55	58	115	04	46	Ford where road crosses the Snake river.		24	
•	7	43	35	21	115	51	46	Big Wood river, or Rivière Boisée		26	
	8	43	40	53	116	22	40	Big Wood river, or Rivière Boisée.		29	
	10	43	49	22	116	47	03	Fort Boisée.		31	
	12	44	17	36	116	56	45	Snake river, below Birch creek.	1844 Jan.	i. 3	
	14	44	37	44	117	09	49	Head water of Burnt river, (Rivière Brulée.)	1	6	
	15	44	50	32	117	24	21	Old bed of Powder river.		15	
	16	44	59	29	117	29	22	Powder river.		18	
	18	45	26	47	117	28	26	Grand Rond.		19	
	19	45	38	07	117	28	34	Blue mountains, east of the summit.		21	
	23	45	53	35	118	00	39	Walahwalah river, foot of the mountains.		22	
	26	46	03	46		-		Fort Nez Percé.		23	
	28	45	58	08		-		Noon halt—left bank of the Columbia.		24	
	30	45	50	05	119	22	18	Left bank of the Columbia.		26	
	31	45	44	23	119	45	09	Left bank of the Columbia.		30	
Nov.	5	45	35	55	120	55	00	Missionary station at the Dalles of the Columbia.	Feb.	5	
	5	45	35	21	120	53	51	Station on hills in rear of the mission.	14,	19	
	11	45	33	09	122	06	15	Right bank of the Columbia, 15 miles below the		24	
	26	45	14	24		-		cascades. Large branch of Fall river, (Rivière aux Chutes.)	Mar. 10,	22	

Table of latitudes and longitudes—Continued.

ued.

143. 27 30 5 6 7 8 10 13 16 18	45° 44 43 43 43 43 42 42	35 55 44 30	45" 23 20 15 36 49 51	121°	02' 10 33	43″ 25 50	South end of Taih prairie. Muin branch of Fall river. Fall river, (Union Falls.) Fall river, (Union Falls.) Fall river, (Union Falls.)
30 5 6 7 8 10 13 16	44 43 43 43 43 42 42	35 55 44 30 17 56	23 20 15 36 49 51	121	10 - -	25	Muin branch of Fall river. Fall river, (Union Falls.) Fall river, (Union Falls.)
5 6 7 8 10 13 16	43 43 43 43 42 42	55 44 30 17 56	20 15 36 49 51		-		Fall river, (Union Falls.) Fall river, (Union Falls.)
6 7 8 10 13 16	43 43 43 42 42	44 30 17 56	15 36 49 51	121	33	50	Fall river, (Union Falls.)
7 8 10 13 16	43 43 42 42	30 17 56	36 49 51	121	33	50	
8 10 13 16 18	43 42 42	17 56	49 51	121	33	50	! Fall river (Union Falls)
10 13 16 18	42 42	56	51		-		
13 16 18	42			1			Camp in a pine forest.
16 18		51			-		Tlamath lake.
18	42		26	121	20	42	Tributary to the lake and head water of the
		57	22		-		Summer lake.
24	42	42	37	,	-		Summer lake.
	42	23	25		-		Christmas lake.
26	42	00	09		-		Descrt valley among black rocky hills.
29	41	27	50		_		Camp of the 29th to 30th.
31	41	19	55		_		New-year's Eve camp.
44.				}			
3	40	48	15		-		Camp near the Mud lake.
6	40	39	46	ł	-		Camp near Great Boiling spring.
15	39	51	13		-		Pyramid lake, mouth of Salmon Trout river.
18	39	24	16		-		Camp on a river of the Sierra Nevada.
19	39	19	21		-		Camp on a river of the Sierra Nevada.
21	39	01	53		-		Camp on a river of the Sierra Nevada.
22	38	49	54		-		Camp on a river, near a gap.
23	38	36	19		_		Camp on a southern branch of stream of encamp-
24	38	24	28		_		ment of 22d to 23d. Head waters of a stream.
26	38	18	01		_		Camp on a large stream.
30	38	37	18		_		Camp on the same stream which we encamped
					_		upon on the night of the 18th to 19th January. First camp in the pass of the Sierra Nevada.
				120	25	57	The Long camp.
						-	
	1			120	34	20	Rio de los Americanos, (high in the mountain.) NUEVA HELVETIA.
	26 29 31 344. 3 6 15 18 19 21 22 23 24 26 30 5 5 14, 19 24	26 42 29 41 31 41 344. 3 40 6 40 15 39 18 39 19 39 21 39 22 38 23 38 24 38 26 38 30 38 5 38 14,19 38	26	26	26	26 42 00 09 - 29 41 27 50 - 31 41 19 55 - 344. 3 40 48 15 - 6 40 39 46 - 15 39 51 13 - 18 39 24 16 - 19 39 19 21 - 21 39 01 53 - 22 38 49 54 - 23 38 36 19 - 24 38 24 28 - 26 38 18 01 - 30 38 37 18 - 5 38 42 26 - 14, 19 38 41 57 120 25 24 35 46 58 120 34	26 42 00 09 - 29 41 27 50 - 31 41 19 55 - 344. 3 40 48 15 - 6 40 39 46 - 15 39 51 13 - 18 39 24 16 - 19 39 19 21 - 21 39 01 53 - 22 38 49 54 - 23 38 36 19 - 24 38 24 28 - 26 38 18 01 - 30 38 37 18 - 5 38 42 26 - 14, 19 38 41 57 120 25 57 24 35 46 58 120 34 20

Table of latitudes and longitudes-Continued.

Date	ð. ———	La	titud	es.	Lor	ıgitu	les.	Localities.		
1844 March	4. 25	380	08'	23''	1210	23'	03"	Rio de los Mukelemnes.		
	26	38	02	48 26	121	16 07	22 13	Rio de las Calaveras.		
	28	37	42		121			Stanislaus river.		
	31	37	15	43	120	46	30	Stanislaus river.		
April	3	37	22	05	120	58	03	Large tributary of the San Joaquin, (no name.)		
	4	37	08	00	120	45	22	San Joaquin river.		
	5	36	49	12	120	28	34	San Joaquin river.		
	8	36	24	50	119	41	40	Lake fork, (of the Tulares.)		
	9	36	08	38	119	22	02	Small stream affluent to the lake, (Tulares.)		
	10	35	49	10	118	56	34	Small stream affluent to the lake, (Tulares.)		
	13	35	17	12	118	35	03	Near Pass creek in the mountains, (Sierra Ne-		
	14	35	03	00	118	18	09	vada.) Small stream east of the Sierra Nevada.		
	15	34	41	43	118	20	00	Rock spring.		
	18	34	27	03	117	43	21	Spring heads of a stream among foot hills of the		
	21	34	34	11	117	13	00	mountain. Mohahve river, on the Spanish trail from Pueblo		
	24	34 ·	56	00	116	29	19	de los Angeles to Santa Fé. Mohahve river, on the Spanish trail from Pueblo		
	25	35	13	08	116	23	28	de los Angeles to Santa Fé. Agua de Tomaso, on the Spanish trail.		
	29	35	51	21		_		Hernandez spring.		
May	1	35	58	19		_		Deep Spring hole on a river which loses itself in		
	3	36	10	20		_		the sands. Las Vegas, (the plains.)		
	5	36	38	56		_		Branch of the Rio Virgen.		
la)	6	36	39	33		-		Rio Virgen.		
	8	36	53	03		-		Rio Virgen.		
	9	36	53	40		-		Rio Virgen.		
	12	37	28	28		-		Vegas de Santa Clara.		
	19	38	18	20		_		A fine rolling prairie at the spring head of a tribu-		
	23	39	22	19		-		tary to Sevier lake. Sevier river.		
	24	39	42	15		-		First stream of Utah lake.		
	27	40	04	27		-		Right-hand branch of Spanish fork.		
	28	39	55	11		_		Head of Spanish fork,		

Table of latitudes and longitudes-Continued.

Da	ite.	La	titud	es.	Lon	gitu	les.	Localities.
184 May	14.	40°	00'	07"		_		Head of Uintah river.
	30	40	18	52	1120	18′	30"	Duchesne fork.
June	3	40	27	45	109	56	42	Uintah fort.
	5	40	28	07	109	27	07	Ashley's fork.
	7	40	46	27		-		Brown's Hole on Green river.
	8	40	46	27		-		Green river in Brown's Hole.
	10	41	01	48		-		Elk Head river.
	11	41	01	11		-		Elk Head river.
	13	41	18	48		-		Valley of the North fork of Platte, (foot of the
	14	41	08	16		-		mountains.) Valley of the North fork of Platte, (higher.)
	15	40	52	44		٦.		New Park.
	16	40	33	22		-		New Park.
	19	39	57	26		-		Old Park, fork of Grand river.
	22	39	20	24		-		Entrance of bayou Salade—head of Fontaine-qui- bouit? South fork of the Platte?
	26	38	39	22		-		Small affluent to the Arkansas.
	28	38	23	48		-		A larger affluent to the Arkansas.
	29	38	15	23		-		Junction of Arkansas and Fontaine-qui-boui
July	2	38	02	08		-		Near Bent's fort on the Arkansas river.
	9	38	51	15	,	-		Smoky Hill river.
	10	38	52	22		-		Smoky Hill river.
	13	38	45	57		-		Smoky Hill river.
	17	38	42	33		-		Smoky Hill river, below Pawnee village.
	19	38	43	32	98	17	31	Smoky Hill river.
	21	38	28	38		-		Three miles south of Smoky Hill fork.
	22	38	31	38		-		Between Smoky Hill fork and the Santa Fé trail
	23	38	33	22		-		Santa Fé road.
	28	38	46	50	98	04	34	Black jack on the Santa Fé road.

Joaquin, (no name.)

ed.

e lake, (Tulares.) e lake, (Tulares.)

nountains, (Sierra Neerra Nevada.

mong foot hills of the

nish trail from Pueblo Fé. nish trail from Pueblo Fé. Spanish trail.

r which loses itself in

spring head of a tribu-

ish fork.

AS'

ASTRONOMICAL OBSERVATIONS

MADE DURING

THE EXPEDITION OF 1843-'44.

ENCAMPMENT AT THE KANSAS LANDING. Determination of time, May 18, 1843—altitudes of the sun. OBSERVATIONS.*

	FIRST	SERIES.			SECOND	SERIES.					
Double altitudes of the sun's lower limb.			f chron	ometer.	Double altitudes of the sun's lower limb.			Time of chronometer.			
Deg. 58 57 57 57 57	n.in. 12 54 32 17 03	sec. 20 10 40 40 45	h. 4	min. 45 46 47 47	sec. 20 0 07.5 04.0 42.0 17.4	Deg. 56 56 56 56 55	min. 45 2? 13 59 46	sec. 00 50 25 00 30	h. 4	min. 49 49 50 51	8ec. 07.0 49.0 27.0 04.7 37.0

Index error = +22 sec.

RESULT OF CALCULATION.

Mean time.	Advance.			
h. min. sec.	h. min. sec.			
4 29 50	0 18 49.3			

Determination of time, May 19, 1843—altitudes of the sun. OBSERVATIONS.

FIRST	SERIES.	SECOND SERIES.						
Double altitudes of the sun's lower limb.	Time of chronometer.	Double altitudes of the sun's lower limb.	Time of chronometer.					
Deg. min. sec. 51 44 30 52 22 50 52 50 35	h. min. sec. 7 27 17.0 28 58.3 30 10.5	Deg. min. sec. 53 58 30 54 33 00 54 57 50	h. min. sec. 7 33 05.0 34 36.8 35 40.0					
53 19 05	31 24.2	55 25 20 56 01 50	37 16.3 38 25.0					

Index error = +20 see.

RESULT OF CALCULATION.

Mean time.	Advance.					
h. min. sec.	h. min. sec.					
7 13 59	0 18 39					

^{*} The "observations" in these tables are given in civil time.

Deter

Double altitudes sun's lower lin

Detern

Double altitudes o sun's lower lim

> > ____

1

s of the sun.

-y 1.11 0 W

SERIES.

Time of chronometer.

h.	min,	sec.
4	49	07.0
	49	49.0
	50	27.0
	51	04.7
	51	37.0

ince.

a. sec.

s of the sun.

SERIES.

Time of chronometer.

h.	min.	sec.
7	33	05.0
	34	36.8
	35	40.0
	37	16.3
	38	25.0

nce.

sec. 39

time.

ENCAMPMENT AT THE KANSAS LANDING.

Determination of time. May 19, 1843—altitudes of the sun.

OBSERV.	ATIONS.
---------	---------

		FIRST S	BERIES.			SECOND SERIES.							
Double sltitudes of the sun's lower limb.			Time of	f chron	ometer.		altitud lower	es of the limb.	Time of chronometer.				
Deg.	min.	sec.	h.	min.	sec.	Deg.	min.	sec.	h.	min.	sec.		
43	01	08	5	24	59.5	41	35	35	5	28	43.0		
42	44	40		25	41.0	41.	22	40		29.	17.3		
42	31	55		26	14.0	41	08	25		29	53.0		
42	11	10		27	09.3	40	49	20		30	45.0		
41	57	30		27	45.4	40	25	50		31	45.0		

Index error = +15 sec.

RESULT OF CALCULATION.

Mean time.	Advance.
h. min. sec.	h. min. sec.
5 09 52	0 18 21.6

Determination of time, May 21, 1843—altitudes of the sun.

OBSERVATIONS.

PIRST SERIES.						SECOND SERIES.							
	altitude lower	s of the limb.	Time o	f chron	ometer.		altitude lower	es of the limb.	Time o	f chron	ometer.		
Deg.	min.	sec.	h.	min.	sec.	Deg.	min.	sec. 50	h. 8	min.	sec. 02.0		
70	43	20	8	14	21.0	72	17	50		18	25.6		
70	58	40		15	01.0	72	36	00		19	11.0		
71	15	20		15	43.7	72	53	00		19	56.0		
71	29	45		16	20.5	73	05	40		20	29.0		
]			11		·					

Index error = + 1 min. 30 sec.

Mean time.	Advance.					
h. min. sec.	h.	min.	scc.			
7 59 28	0	17	42.9			

ENCAMPMENT AT THE KANSAS LANDING.

Determination of time, May 22, 1843—altitudes of the sun.
OBSERVATIONS.

	FIRST	SERIES.	SECOND SERIES.								
Double altitudes of the sun's lower limb.			Time of chronometer.			Double altitudes of the sun's lower limb.			Time of chronometer.		
Deg. 66 66 66 67 67	min. 08 34 52 05 29	sec. 40 50 30 40	h. 8	min. 01 02 03 04 05	sec. 33.3 40.5 27.4 02.0 04.6	Deg. 67 68 68 69	min. 47 02 17 41	sec. 20 10 00 00 20	h. 8	min. 05 06 07 08 09	sec. 49.3 28.0 05.0 08.0 38.0

Index error = + 1 min. 12 sec.

RESULT OF CALCULATION.

Mean time.	Advance.
h. min. sec.	h. min. sec.
7 48 06	0 17 17.9

Determination of time, May 22, 1843—altitudes of the sun.

OBSERVATIONS.

		FIRST	SERIES.				SECOND	SERIES.			
Double a	ltitude lower		Time of	chron	ometer.		altitud lower	es of the limb.	Time o	f chron	ometer.
Deg. 53 53 53 53	min. 42 29 10 49	sec. 30 30 10	h. 4 4 4 5	min. 57 58 59	sec. 52.5 26.7 15.5	Deg. 52 52 51 51	min. 19 05 52 40	sec. 20 40 10	ћ. 5	min. 01 02 02 03	sec. 28.5 02.6 39.2 06.7
52	34	40	5	00	49.0	51	28	55		03	39,3

Index error = +10 sec.

RESULT OF CALCULATION.

Mean time.	Advance.
h. min. sec.	h. min. sec.
4 43 53	0 17 3.8

Deter

Double altitudes sun's lower

Deter

Double altitudes sun's lower 1

s of the sun.	Dete
SERIES.	
Time of chronometer.	Double altitude sun's lower
h. min. sec. 8 05 49.3 06 28.0 07 05.0 08 08.0 09 38.0	Deg. min 58 43 59 05 59 23 59 40 60 01
unce.	
s of the sun.	Deter
SERIES.	
Time of chronometer.	Double altitudes sun's lower
h. min. sec. 5 01 28.5 02 02.6 02 39.2 03 06.7 03 39.3	Deg. min. 63 22 63 34 63 48 64 02 64 15
ince.	

sec.	
3.8	

ENCAMPMENT AT THE KANSAS LANDING.	
Determination of time, May 23, 1843-altitudes of the sun.	
OBSERVATIONS.	

	FIRST :	SERIES.					SECOND	senies.		
	of the	Time	of chro	nometer.	Double sun's	altitude lower		Time	of chro	nometèr.
'n.	scc.	h.	min.	sec.	Deg.	min.	sec.	h.	min.	Stc.
3	40	7	41	31.3	60	25	30	7	45	56.C
5	30		42	27.2	60	39	50		46	32.0
3	00		43	13.3	60	55	00		47	09.5
)	10		43	56.7	61	12	20		47	56.0
l	50		44	53.0	61	27	55		48	35.8

Index error = + 1 min. 10 sec.

RESULT OF CALCULATION.

	Mean ti	inc.		Advance	ę.	
h.		sec.	h.	min.	sec. 52.27	an attention of the page of
7	28	21	0 -	16	52.27	

Determination of time, May 24, 1843-altitudes of the sun. OBSERVATIONS.

rinst s	ERIES.	SECOND SERIES.					
Double altitudes of the sun's lower limb.	Time of chronometer.	Double altitudes of the sun's lower limb.	Time of chronometer.				
Deg. min. sec. 63 22 10 63 34 40 63 48 50 64 02 55 64 15 20	h. min. sec. 7 52 44.0 53 15.5 53 53.0 54 28.0 55 00.5	Deg. min. sec. 64 26 20 64 36 20 64 36 20 64 45 15 64 58 10 65 11 20	h. min. sec. 7 55 29.4 55 54 5 56 16.5 56 50.7 57 25.0				

Index error = + 1 min. 17 sec.

Mean time.			Advance.					
<i>h</i> .	min.	sec.	h.	min.	sec.			
7	38	34	0	16	33,4			

ENCAMPMENT AT THE KANSAS LANDING. Determination of time, May 25, 1843—altitudes of the sun. OBSERVATIONS.

	FIRST SERIES.							SECOND	SERIES.		
Double a	ltitude lower l		Time o	of chro	nometer.	Double sun's	altitude lower i		Time o	of chro	nometer.
Deg. 43 43 43 43 43	min. 58 42 26 12	sec. 30 40 10 00	h. 5	min. 24 25 25 26 26	sec. 22.5 02.0 46.3 22.0 54.0	Deg. 42 42 42 41 41	min. 38 22 08 54 39	sec. 40 25 30 15	h. 5	min. 27 28 29 29 30	sec. 52.0 33.5 11.0 47.0 26.0

Index error = - 4 sec.

RESULT OF CALCULATION.

Mean time.					Advance.				
h. 5	mi n.	sec.		,	h. 0	min. 16	s€c. 14.8		

Determination of time, May 26, 1843—altitudes of the sun. OBSERVATIONS.

	FIAST SERIES.					SECOND SERIES.					
Double a sun's l			Time o	of chron	nometer.	Double sun's	ltitude lower l		Time o	of chro	nometer.
Deg. 64 64 64 65 65	min. 01 25 57 12 33	sec. 20 30 50 40	h. 7	min. 53 54 55 56 57	sec. 13.5 15.0 41.5 17.3 09.5	Deg. 65 66 66 66	min. 43 01 14 24 38	sec. 30 00 00 40 10	h. 7	min. 57 58 58 59	sec. 36.3 22.0 56.4 24.0 56.7

Index error = + 1 min. 5 sec.

RESULT OF CALCULATION.

ر٠.	Mean tir	ne.		Advance.				
h. 7	min. 40	sec. 51	,	<i>h</i> . 0	min. 16	sec. 14.8		

Detern

Dou

Deg. 1

Determ

Double altitude sun's lower

Mean

h. min 5 21 NG. les of the sun. ENCAMPMENT AT THE KANSAS LANDING.

Determination of latitude, May 26, 1843—altitudes of Polaris.

OBSERVATIONS.

Double alti	itudes o	f Polaris.	Time	of chro	nometer.
Deg.	min.	sec.	h.	min.	sec.
75	31	00	10	45	47
75	34	40		50	54
75	34	20		52	26
75	35	00		53	51
75	35	35		56	22

Index error = -4 sec.

RESULT OF CALCULATION.

True altitude.	Mean time.	Latitude.
Deg. min. sec.	h. min. sec.	Deg. min. sec.
37 45 46	10 35 42	39 07 25

ENCAMPMENT AT ELM GROVE.

Determination of longitude, May 30, 1843—altitudes of the sun.

OBSERVATIONS.

FIRST SERIES.			SECOND SERIES.								
	altitude lower	s of the limb.	Tim	e of cl	ronome-		ltitude lower l		Tim	e of ch	ronometer.
Deg.	min.	sec.	h.	min.	sec.	Deg.	min.		h.	min.	sec.
	05	15	5	31	12.0	39	48	20	5	37	33.0
40	48	00		34	56.3	39	37	55		38	01.0
40	32	55		35	35.0	39	24	05		38	36.7
40	17	30		36	15.5	39	11	55		39	10.0
40	03	30		36	52.2	39	01	50		39	86.6

Index error = -10 sec.

RESULT OF CALCULATION.

Mean time.	Advance.	Longitude.		
h. min. sec. 5 21 21	h. min. sec. 0 15 44.1	Deg. min. sec.		

o series.

e Time of chronometer.

h. min. sec. 5 27 52.0 28 33.5 29 11.0 29 47.0 30 26.0

Advance.

nin. sec. 16 14.8

des of the sun.

D SERIES.

h. min. sec.
7 57 36.3
58 220
58 56.4
59 24.0
59 56.7

dvance.

nin. sec. 16 14.8

ENCAMPMENT AT ELM GROVE. Determination of longitude, May 30, 1843—altitudes of a Lyræ. OBSERVATIONS.

FIRST	SERIES.	SECOND SERIES.						
Double altitudes of a Lyrm.	Time of chronometer.	Double altitudes of a Lyre.	Time of chronometer					
Deg. min. sec. 65 12 10	h. min. sec. 9 11 22.5	Deg. min. sec.	h. min. 86c.					
65 42 50 66 10 00 66 41 40 67 08 00	12 50.0 14 05.0 15 35.0 16 49.0	67 40 00 68 29 00 69 01 00	9 18 22.0 20 38.5 22 08 0					

. Index error = - 10 sec.

RESULT OF CALCULATION.

Mean time		Advance.			
h. min. s 9 1	34	<i>h</i> . 0	min. 15	sec. 41.2	

Determination of latitude, May 30, 1843—altitudes of Polaris. OBSERVATIONS.

Double altitudes of Polaris.			Time of chronometer.			
Deg.	min.	sec.		h.	min.	sec.
74	41	10	1	9	27	49
	43	10	i		30	12
	41	00	İ		31	28
	42	50			34	06
	43	10			37	04
	43	00	1		38	43
	43 *	50	•		40	49
	43	40			42	39
	44	30			44	34
	45	10			46	27

Index error == - 10 sec.

RESULT OF CALCULATION.

True altitude.	Mean time.	Latitude.	
Deg. min. sec.	h. min. sec.	Dg. min. sec.	
37 20 14	9 21 43	38 49 41	

ENCAM

Detern

Doub

True al

Determi

Double

Mean t

h. min 9 18 udes of a Lyra.

SERIES.

Time	of chro	onometer.
h.	min.	86C.
9	18 20	22.0 38.5
	22	08 0

vance.

nin. scc. 15 41.2

udes of Polaris.

chronometer.

Latitude.

Dg. min. sec. 38 49 41 ENCAMPMENT ON A SMALL TRIBUTARY TO THE KANSAS RIVER.

Determination of latitude, June 1, 1843-altitudes of Polaris.

OB ERVATIONS.

Double altitudes of Polaris.	Time of chronometer.	
Deg. min. sec.	h. min. sec.	
75 07 40	9 40 54	
75 08 10	42 39	
75 09 10	44 52	
75 09 20	46 38	
75 10 00	48 33	

Index error == - 10 sec.

RESULT OF CALCULATION.

True altitude.	Mean time.	Latitude.
D.g. min. sec. 37 33 05	h. min. sec. 9 20 53	D.g. m'n. sec.

Determination of longitude, June 1, 1843-altitudes of a Lyrw.

OBSERVATIONS.

Double altitudes of a Lyræ.	Time of chronometer.	
Deg. min. sec. 76 01 50	h. min. sec.	
76 01 50	9 35 12,5	
76 36 50	36 55.0	
77 00 40	37 59.5	

Index error == - 10 sec."

Mean time.	Advance.	Longitude.
h. min. sec. 9 18 49	h. min. sec.	Deg. min. eec. 9.) 11 09

ENCAMPMENT ON BLACK CREEK, A TRIBUTARY TO THE KANSAS.

Determination of latitude, June 4, 1813 - altitudes of Polaris.

OESERVATIONS.

Double altitudes of Polaris.	Time of chronometer.
Deg. min. sec. 75 24 45 75 28 00 75 30 00 75 30 00	h. min. sec. 9 32 00 35 13 37 00 38 56

Index error = - 15 sec.

RESULT OF CALCULATION.

True altitude.	Mean time.	Latitude.	
h. min. sec.	h. min. sec.	Dg. min. sec.	
37 41 13	9 16 10	39 11 17	

Determination of longitude, June 4, 1843-ultitudes of a Lyra.

OBSERVATIONS.

Double altitudes of a Lyræ.	Time of chronometer.
Deg. min. sec.	h. min. sec.
Deg. min. sec. 82 46 50	9 43 32.5
84 16 20	47 41.0

Index error = - 15 sec.

RESULT OF CALCULATION.

Mean time.	Advance.	Longitude.
h. min. sec.	h. min. sec.	Deg. min. sec.
9 25 58	0 19 38.5	95 56 30

ENCA Detern

Double altitud sun's lower

Мен

Detern

Do

True

Deg. 37

THE KANSAS,

sec. 00 1:3 00 56

Latitude.

9 g. min. sec.
39 11 17

es of a Lyræ.

sec. 32.5 41.0

Longitude.

eg. min. sec. 5 56 30 ENCAMPMENT ON ELK CREEK, A TRIBUTARY TO THE KANSAS.

Determination of longitude, June 5, 1843—altitudes of the sun.

OBSERVATIONS.

FIUST	SEUIES.	SECOND SERIES.			
Double altitudes of the sun's lower limb.	Time of chronometer.	Double altitudes of the sun's lower limb.	Time of chronometer.		
Deg. min. sec.	h. min. scc.	Drg. min. sec.	h. min. sec.		
41 23 10	5 33 14.0	42 43 30	5 37 37.0		
41 51 25	31 19.5	42 27 50	- 38 19.4		
43 43 00	35 0d.0	42 11 35	39 02.5		
44 32 30	35 27.5	41 52 40	39 51.6		
43 21 50	35 57.5	41 42 10	40 21.5		

Index error = 15 sec.

RESULT OF CALCULATION.

Mean time.	Advance.	Longitude.
h. min. s/c.	h. min. sec.	Deg. min. scc.
5 17 00	0 19 54.7	96 06 02

Determination of latitude, June 5, 1813—altitudes of Polaris. OBSERVATIONS.

Double alt	itudes o	f Polaris.	Time o	of chrono	meter.
Dg.	miu.	sec.	h.	min.	sec.
75	55	40	10	56	28
75	56	50		58	53
75	57	21)	11	01	15
75	58	55		02	52
75	59	00		04	53
76	00	30		06	52
76	01	10		08	42
76	01	45		10	04

Index error = - 15 sec.

True altitude.	Mean time.	Latitude.
Deg. min. sec.	h. min. sec.	Deg. min. sec.
37 58 15	10 43 50	39 08 24

Determination of latitude, June 9, 1843-altitudes of Polaris.

OBSERVATIONS.

Double altitudes of P vris.	Time of chronometer
Deg. min. sec. 75 31 40	h. min. sec.
75 31 40	10 19 48
75 45 50	22 63
75 36 40	26 32
75 28 00	29 07
75 39 40	32 46
75 40 35	35 52

Index error == 15 sec.

RESULT OF CALCULATION.

True altitude.	Menn time.	Latitude.
D'g. min. sec.	h. m'n. sec.	D°g. min. sec.
37 47 23	10 08 25	39 03 22

Determination of longitude, June 9, 1843-altitudes of the sun.

OBSER! ATIONS.

ouble altitudes	o. the	un's lower limb.	Time	of chron	ometer.
Deg.	m n.	sec.	h.	min.	sec.
Deg. 29	51	15	6	23	05.5
31	24	10		27	19.0
32	00	20		28	55.0
32	21	15		29	51.0
32	43	05		50	50 0

Index error = - 15 sec.

RESULT OF CALCULATION.

Mean time.	Advance.	Longitude.
h. min. sec. 6 08 39	h. min. sec. 0 19 21.6	

ENCAMPME

Detern

Double altitud

h. n

Mea

Detern

Do

True

D•g. 37 of Polaris.

37 07 46

Latitude.

g. min. sec. 0 03 22

s of the sun.

nometer.

05.5 19.0 55.0 51.0 50 0

Longitude.

ENCAMPMENT ON THE SMOKY HILL FORK, HALF A MILE FROM ITS JUNG-TION WITH THE REPUBLICAN.

Determination of longitude, June 10, 1843—altitudes of the sun.

OBSERVATIONS.

		FIRST	SERIES.					SECOND	series.		
Double sun's	altitude lower l	s of the	Time	of chro	nometer.	Double sun's	altitude lower l		Time o	of chron	nometer.
Deg.	min.	sec.		min.	sec.	Deg.	min.	sec.	h.	min.	sec.
54	47 03	40 55	5	07 09	21.0 14.4	52	39	40	5	12	53.6
54						52	23	00		13	37.5
53	36	55		10	25.5	51	39	45		15	33.5
53	19	10		11	12.5	51	24	30		16	10.6
52	59	15		12	04.4	50	59	15		17	17.0

Index error = - 10 sec.

RESULT OF CALCULATION.

min. sec.	Deg.	min.	sec.
	min. sec. 19 04.5	min. sec. Deg. 19 04.5 96	min. sec. Deg. min. 19 04.5 96 21

Determination of latitude, June 10, 1843—altitudes of Polaris. OBSERVATIONS.

Oouble al	titudes	of Polaris.	Time	of chron	ometer.
Deg.	min.	sec.	h.	min.	sec.
Deg. 75	21	15	9	38	29
75	21	30		41	35
75	22	40		46	06
75	23	50		47	36
75	24	00		48	52
75	21	45		50	28
75	25	00		52	01
75	26	30		53	18
75	26	30		51	43
75	27	15		57	17

Index error = - 10 sec.

True altitude.	Mean time.	Latitude.
Deg. min. sec.	h. min. sec. 9 30 03	Deg. min. sec. 39 03 38

ENCAMPMENT ON THE SMOKY HILL FORK, HALF A MILE FROM ITS JUNC. TION WITH THE REPUBLICAN.

Determination of longitude, June 10, 1843—altitudes of a Cygni.

Double alt	itudes of	a Cygni.	Time	of chror	iometer.
Deg.	min.	sec.	<i>h</i> ,	min.	Src.
71	47	50	10	10	48 5
72	36	00		13	135
73	05	20		14	45 0
73	40	00		16	32.0
74	16	15		18	20.0

Index error = - 10 sec.

RESULT OF CALCULATION.

Mean time.	Advance.	Longitude.
	· ·	

ENCAMPMENT ON A TRIBUTARY TO REPUBLICAN FORK. Petermination of latitude, June 12, 1843—altitudes of Polaris. OBSERVATIONS.

Double altit	Double altitudes of Polaris.		Time of chronometer.			
Deg. n	in. sec.	h.	min.	sec.		
	09 00	10	01	42		
76	10 00		04	49		
76	10 30		67	19		
76	11 50		08	55		
76	12 20		11	02		
	12 30		12	30		
76	12 50		14	48		

Index error = - 12 sec.

RESULT OF CALCULATION.

True altitude.	Mean time.	Latitude.
D y. min. sec.	h. min. s/c.	Deg. min. sec.
38 04 18	9 47 51	39 22 12

E. Determ

Dou

M

h. 10

second Determ

Double altitud sun's lower

> > Me

h. 4 FROM ITS JUNC-

s of a Cygni.

nometer.

45 0 32.0 20.0

ongitude.

FORK. of Polaris.

ometer.

sec.

42 49 19

55 02 30

48

Latitude.

min. 22 3ec. 12 ENCAMPMENT ON A TRIBUTARY TO REPUBLICAN FORK.

Determination of longitude, June 12, 1813-ultitudes of a Aquila.

OBSERVATIONS.

Double alt	itudes o	f a Aquilæ.	Time of	f chrone	ineter.
Deg.	min.	sec.	h.	min.	sec.
54	29	00	10	31	54.5
55	3.)	30		36	35 4
56	15	20		38	25.0

Index error - - 12 sec.

RESULT OF CALCULATION.

Mean time.	Advance.	Longitude.
h. min. sec.	h. min. sec.	Deg. min. sec.
10 15 29	0 26 54.6	97 05 32

SECOND ENCAMPMENT ON THE TRIBUTARY TO REPUBLICAN FORK. Determination of longitude, June 15, 1843-ultitudes of the sun.

OBSERVATIONS.

		finst s	ERIES.				SECOND	SERIES.			
	ltitude lower l	of the	Time	of chro	nometer.	Double a	altitude lower		Time	of chro	nometer
Deg.	min.	sec.	h.	min.	sec.	Deg.	min.	sec.	h.	min.	sec.
52	48	25	5	55	29.5	51	Üő	30	5	59	58 0
52	33	35		56	06 0	50	5.3	30	6	00	29.6
51	57	35		57	41.0	50	40	45		01	04.0
51	32	20		58	48.U	50	30	15		01	32.3
51	20	55		59	18.0	50	19	00		02	02.6

Index error = - 18 see.

Mean time.	Advance.	Longitude.
h. min. sec	h. min. scc.	Deg. min. sec.
4 59 33	0 59 41.6	98 11 41

SECOND ENCAMPMENT ON THE TRIBUTARY TO REPUBLICAN FORK.

Determination of latitude, June 15, 1843—illitudes of Polaris,

OBSERVATIONS.

Double a	ltitudes o	f Polaris.	Time o	f chrone	meter.
$D^{*}g$	min.	sec.	h.	min.	sec.
76	21	30	10	07	00
76	22	00		08	21
76	22	25		09	51
76	23	20		11	15
76	23	40		12	15
76	23	30		13	17
76	24	00		14	44
76	25	00		17	37
76	25	25		19	19
76	27	10		21	. 31

Index error = - 12 sec.

RESULT OF CALCULATION.

True altitude.	Mean time.	Latitude.
Deg. min. sec.	h. min. sec.	Deg. min sec.
38 10 34	9 13 50	39 32 54

ENCAMPMENT ON A TRIBUTARY TO SOLOMON'S FORK OF THE REPUBLICAN. Determination of latitude, June 17, 1843—altitudes of Polaris. OBSERVATIONS.

1	Double alt	itades o	f Polaris.	Time o	of chron	ometer.
	Deg.	$m^{i}n$.	sec.	h.	min.	8°C.
	76	37	50	10	16	56
	76	38	20		18	41
	76	38	30		20	2.5
•	76	39	20		22	33
	76	39	50		2:3	40
	76	40	10		25	46
	76	40	40		26	50
	76	41	20		28	11
	76	42	00		29	41
	76	42	10		30	50

Index error = - 14 sec.

RESULT OF CALCULATION.

True altitude.	Mean time.	Latitude.
Deg. min. sec.	h. min. sec.	D g. min. sec.
38 18 39	9 23 32	39 37 38

ENCAMPME:

Detern

Doubl

second Deteri

Double altitude sun's lower

41 31

BLICAN FORK.
s of Poluris.

eg. min sec. 9 32 54

Latitude.

HE REPUBLICAN.
s of Poluris.

Latitude.

7. min. sec.
37 38

ENCAMPMENT ON A TRIBUTARY TO SOLOMON'S FORK OF THE REPUBLICAN.

Determination of time, June 17, 1843—altitudes of a Aquilæ.

OBSERVATIONS.

ouble altitudes of a Aquilæ.		Time of chronometer.			
Deg.	min.	sec.	h.	min.	sec.
Deg. 61	10	50	11	12	46.5
61	40	00		14	07.5
62	57	50		17	35.5
63	19	20		18	35.0
63	51	50		20	02.5
64	25	00		21	34.0

Index error = - 14 sec.

RESULT OF CALCULATION.

	Mean tin	ne.		Advanc	e.
h.		sec.	h.	min.	sec.
10		36	l	00	50.4

SECOND ENCAMPMENT ON THE TRIBUTARY TO SOLOMON'S FORK.

Determination of time, June 19, 1843—altitudes of the sun.

OBSERVATIONS.

		FIRST 8	ERIES. SECOND SERIES.								
	titude lower	of the	Time o	of chro	nomoter.	Double sun's	altitude lower		Time o	chro	nometer.
D'g. 42 42 41 41	min. 24 08 54 42	05 10 50	h. 6	min. 26 27 28	sec. 54.5 36.5 13.0 46.3	Deg. 41 40 40 40	min. 05 52 40	sec. 10 40 45 50	h. 6	min. 30 30 31 32	sec. 22 5 59.0 31.5 40.0
41	31	30 15		28 29	15.0	40	04	10		33	08.5

Mean time	•		Advance	
h. min.	8fC.	h.	min.	sec.
5 27	46	1	02	10

EN

Doub

Deg. 77

True a

ENCAMPMEN

Detern

Doubl

Determ

SECOND ENCAMPMENT ON THE TRIBUTARY TO SOLOMON'S FORK.

Determination of latitude, June 19, 1843—allitudes of Polaris,

OBSERVATIONS.

Double altitudes of Polaris.		Time of chronometer.			
Deg.	min.	sec.	h.	min.	sec.
Deg. 76	43	35	10	01	50
76	46	40		08	48
76	48	40		14	36
76	50	00		19	28
76	51	20	•	24	14

Index error = - 10 sec.

RESULT OF CALCULATION.

True altitude.	Mean time.	Latitude.
Deg. min. sec. 38 22 42	h. min. sec. 9 11 13	Deg. min. sec. 39 42 35

ENCAMPMENT ON A TRIBUTARY TO REPUBLICAN FORK.

Determination of time, June 22, 1843—altitudes of a Aquilæ.

OBSERVATIONS.

		FIRST	aeries.					SECOND	SERIES		
Doubl	e altitue Aquilæ	les of a	Time	of ehro	nometer.		altitud Aquilæ	les of a	Time	of chro	nometer
Deg 49 50	. min. 29 18	sec. 10 50	h. 10	min. 26 28 52	sec. 37.0 48.0 24.0	Deg. 54 55 56	min. 32 18	sec. 10 20 50	h. 10	min. 39 42 44	sec. 58.0 02.0 34.5

Index error = + 1 min. 25 sec.

. 1	Mean tim	ie.		Advanc	e.	
h. 9	min. 30	scc. 42	<i>h</i> .	min. 03	sec. 01.5	

OMON'S FORK.

es of Polaris.

ronometer.

n. sec. 1 50 3 48

Latitude.

Deg. min. sec. 39 42 35

AN FORK.

of a Aquilæ.

SERIES.

Time of chronometer.

h. min. sec. 10 39 58.0 42 02.0 44 34.5

ce.

sec. 01.5 ENCAMPMENT ON A TRIBUTARY TO REPUBLICAN FORK.

Determination of latitude, Jane 22, 1813-altitudes of Polaris.

OBSERVATIONS.

Doub	Oouble altitudes of Polaris.		Time of chronometer.			
Deg.	min.	sec.	h.	min.	88C.	
77	30	00	10	50	14	
77	30	30		52	05	
77	32	20		5.4	21	
77	32	30		54	27	
77	33	20		56	10	

Index error = + 1 min. 25 sec.

RESULT OF CALCULATION.

True altitude.	Mean time.	Latitude.
Deg. min. sec.	h. min. sec.	Deg. min. sec.
38 45 22	9 43 15	39 53 59 -

ENCAMPMENT ON PRAIRIE DOG RIVER, TRIBUTARY TO REPUBLICAN FORK.

Determination of time, June 23, 1843—altitudes of a Cygni.

OBSERVATIONS.

Double altitudes	of a Cygni.	Time	of chron	ometer.
Deg. min. 64 20	sec.	h.	min.	sec.
64 20	00	10	09	43 0
64 48	50		11	12 5
65 20	50		12 .	49.7
65 51	30		14	25.0
66 24	40		16	10.0

Index error = - 10 sec.

N	Iean tim	e.		Advance	•	
h. 9	min. 07	sec. 02	<i>ћ</i> . 1	m/n. 05	sec. 50.5	
			ћ. 1			

ENCAMPMENT ON PRAIRIE DOG RIVER, TRIBUTARY TO REPUBLICAN FORK.

Determination of latitude, June 23, 1813—ultitudes of Polaris.

OBSERVATIONS.

Double altitudes	of Polaris.	Time of chronometer.			
D.g. min.	sec.	h.	min.	sec.	
77 21	20	10	44	33	
77 21	30		45	4.5	
77 22	45		46	59	
77 23	40		48	55	
77 25	40		52	05	
77 26	00		53	59	
77 28	10		55	30	
77 23	10		57	49	
77 30	00		59	58	
77 30	00	11	01	40	

Index error = - 10 sec.

RESULT OF CALCULATION.

True altitude		I	Mean tim	ic.	I	atitude	•
Deg. min.	sec.	h.	min.	sec.	Deg.	min.	sec.
38 41	34	9	46	53		49	28

ENCAMPMENT ON A SMALL TRIBUTARY TO THE REPUBLICAN FORK.

L'etermination of time, June 25, 1843—ultitudes of a Cygni.

OBSERVATIONS.

Double altitu	des of a Cygni.	Time	of chron	ometer.
Deg.	min. sec.	h.	min.	src.
	. 11 45	10	36	28.0
75	40 00		37	56.0
76	14 00		39	39.5

Index error = - 10 sec.

RESULT OF CALCULATION.

Mean time.						Advance	e .	
h. 9	min. 30	sec. 09			h. 1	min. 07	sec. 51.8	

ENCAMPM Deiermin

Doub

Peg. mir 39 04

True alt

ENCAMPMENT REPU

Determi

Doul.le

-----*h*

PUBLICAN FORK.

s of Polaris.

Latitude.

min. sec. 49 28

JBLICAN FORK.
of a Cygni.

src. 28.0 56.0 39.5

ice.

sec. 51.8 ENCAMPMENT ON A SMALL TRIBUTARY TO THE REPUBLICAN FORK.

Determination of latitude, June 25, 1843—altitudes of Polaris.

OBSERVATIONS.

ouble alt	itudes o	of Polaris.	Time of	of chren	emeter.
Deg.	min.	110.	h.	min.	·e:
])eg. 73	10	DO	11	10	03
78	10	40		12	62
78	11	50		14	(2
78	14	20		15	59
78	15	30		13	36

In lex error = - 10 sec.

RESULT OF CALCULATION.

True altitude.	Mean time.	Latitu le.
Deg. min. sec.	h. min. sec.	D g. min :e:,
39 04 57	10 06 15	40 05 08

ENCAMPMENT ON A SMALL LAKE IN THE SANDY PLAIN BETWEEN THE REPUBLICAN AND SOUTH FORKS OF THE PLAITE RIVE R.

Determination of time, June 28, 1843—altitudes of a Aquilæ.

OBSERVATIONS.

D	oulle altit	udes of	a Aquilæ.	Tune	of chron	iom iter	
	$D_{i}g$.	min.	SPC.	h	m'n.	8· C.	
	$\frac{D_{l}g_{s}}{59}$	3.5	00	10	34	0.8.0	
	60	28	50		38	34.0	
	61	15	10		40	42.0	
	62	06	10		43	01.0	
	63	01	40		45	33.0	

Index er:or = - 20 sec.

Mean ti	Ad ance.
h. min. sec.	h. m'n. sec
9 30 15	1 10 32

ENCAMPMENT ON A SMALL LAKE IN THE SANDY PLAIN BETWEEN THE REPUBLICAN AND SOUTH FORKS OF THE PLATTE RIVER.

Determination of latitude, June 28, 1843-altitudes of Polaris.

OBSERVATIONS.

Double alt	tudes o	f Polaris.		Time of	of chron	ometer
Drg.	min.	see.		h	min.	sec.
78	5.3	00	1	10	50	44
74	53	40	1		53	06
74	5.5	2)			54	49
78	£ 6	(0)			5 3	33
78	56	30			53	56
78	57	3)		11	01	67
78	59	00			02	36
78	59	20			04	11
79	01	10			()6	24
79	01	25			07	33

Index error = - 20 sec.

RESULT OF CALCULATION.

True altitude.	Mean time.	Latitude.
Heg. min. sec.	h min sec	Drg. min. sec.
39 27 15	.9 49 04	40 29 04

Determination of latitude, June 28, 1843-meridian altitude of a Aquila.

Double altitude of a Aquilæ.	True altitude.	Latitude.
Deg. min. s/c.	D g. m'n. sec.	Deg. min. src.
116 01 50	58 00 30	40 27 24

ENC Determ

Double altit

D

-

Detern

Double altitude

Deg. m

BETWEEN THE RIVER.

s of Polaris.

mometer.

800. 44 06

49 31 56

07 36

11 24 33

Latitude.

Drg. min. sec. 40 29 04

itude of a Aquilæ.

Latitude.

Deg. min. src. 10 27 24 ENCAMPMENT ON THE SOUTH FORK OF PLATTE RIVER.

Determination of time, June 30, 1813—altitude of the sun W.

OBSERVATION.

Double altitude of the sun's lower limb.	Time of chronometer.
Deg. min, sec.	h. min. sec.
Deg. min. sec. 50 25 25	6 18 34.0

Index error = + 1 min. 27 sec.

RESULT OF CALCULATION.

Mean time.	Advance.
h. min. sec.	h, min. sec.
5 06 28	1 12 05.9

Determination of latitude—meridian altitude of a Aquilæ.

OBSERVATION.

Double altitude of a Aquilæ.	True altitude.	Latitude.
Deg. min. sec.	Dog. min. sec. 57 - 56 32	D'g. min. sec. 40 31 02

ENCAMPMENT ON THE SOUTH FORK OF THE PLATTE RIVER, NINE MILES ABOVE THE MOUTH OF BEAVER FORK.

Determination of time, July 1, 1843—ultitudes of a Aquila.

OBSERVATIONS.

Double altitud	Deg. min. sec. 63 16 00 63 56 30 64 21 25 64 52 00		Time of chronometer.				
$D^{\circ}x$. n	nin.	ser.	h.	min.	sec.		
		00	10	37	35.0		
63	56	30		39	220		
61	21	25		40	33.6		
64	52	00		41	58 0		
65	17	45		41	30.5		

Index error = - 34 sec.

RESULT OF CALCULATION.

Mean time	•	Advance.				
h. min.	s/c.	h.	min.	sec.		
9 26	47	1	14	00 6		

Determination of latitude, July 1, 1843—altitudes of Polaris. Observations.

Double all	itudes o	f Polaris.	Time	of chron	ometer.
Dg.	m' n .	sec.	h.	min.	src.
D g.	33	10	10	52	02
78	35	50		5:3	48
78	36	2.5		55	30
78	33	50		57	52
78	: 9	30		59	44
78	42	10	11	02	53
78	42	00		05	33
78	43	10		07	17
78	41	30		08	56
78	46	10		11	35

Index error = - 34 sec.

RESULT OF CALCULATION.

Truc altitude.				Mean tii	ne.	Latitude.			
D g.	min. 18	src. 37	h . 9	min. 47	8€ c. 31	<i>D∗g.</i> 40	min. 17	sec. 21	

Detei

Double a titue sun's lowe

52 13

Me

h. 4

ENCAMPM

Deter

Do

True

D 4. 38

ER, NINE MILES

la Aquilæ.

nometer.

sec. 35.0

22 0 33.6

58 0 30.5

....

86c. 00 6

of Polaris.

mometer.

17

Latitude.

. min. sec. 17 21

ST. VRAIN'S FORT.

Determination of longitude, July 4, 1843—altitudes of the sun. OBSERVATIONS.

		PIRST	sthies,			SECOND SURIES.							
	ntitude lower	s of tho limb.	Time o	f chron	ometer.		altitude Iower		lie	Time of	f chron	ometer.	
Deg. 54 53 52 52 52	min. 20 02 49 26 13	sec. 00 20 50 55 00	<i>h</i> . 6	min. 14 15 16 17	8rc. 45 0 29.5 08 5 04.0 41.0	Dig. 51 51 50 50 49	min. 42 29 37 09 56	sec. 50 00 30 00 40		<i>h</i> . 6	min. 19 19 21 23 23	sec. 01.7 39 0 56.0 12.0 45.0	

Index error = -47 sec.

RESULT OF CALCULATION.

Mean time.	Advance.	Longitude.
h. m'n. sec. 4 57 50	h. min. sec. 1 17 05.9	Deg. min. sec.

ENCAMPMENT ON THE SOUTH FORK OF PLATTE RIVER, NEAR CHERRY

Determination of latitude, July 7, 1843—altitudes of Polaris. OBSERVATIONS.

Double alt	Double altitudes of Polaris, D.g. min. sec. 77 14 30		Time	Time of chronometer.				
	min.	sec.	h.	min.	sec.			
77	14	30	10	07	56			
77	15	00		09	52			

Index error = - 2 min. i3 sec.

True altitude.	Mean time.	Latitude.			
0 z. min. ser. 38 36 09	h. min. sec. 8 52 54	Deg. min. sec. 39 43 53			

ENCAMPMENT ON THE SOUTH FORK OF PLATTE RIVER.

Determination of longitude, July 8, 1843—altitudes of the sun.

OBSERVATIONS.

		FIRST	SERVES.			SECOND SERIES.						
Double altitudes of the sun's lower limb.		Time of chronometer.			Double altitudes of the sun's lower limb.			Time of chronometer				
Deg. 17 17 18 19	min. 14 55 45 05	5/6. 50 10 10 45	h. 6	min. 50 52 54 55	src. 44.0 34.5 56.5 51.0	Drg. 19 20 20 20	min. 46 00 12 22	sec. 25 00 50 25	h. 6	m'n 57 58 59 59	36°. 48 3 26.0 01 3 29.0	

Index error == 29 se :

RESULT OF CALCULATION.

Mean time.		in c.	Advance.	Longitude
h.	min.	s/c.	h. min. sec.	a delica secono con continuo per a para del

Determination of longitude, July 11, 1843-ultitudes of the sun.

Dete

OBSERVATIONS.

		finst s	series.			SECOND SERIES.						
Double :	altitude lower		l ime o	f chron	ometer.		altitud lower	es of the limb.	Time o	f chron	ometer.	
Deg. 44 44	min. 35	sec. 50 50	h. 6	min, 30	sec. 23.0	Deg. 41	min. 35	86c. 10 30	h. 6	min. 38 39	sec. 18.6	
44 43 43	00 48 26	40 20 30		31 32 33	55.0 27.7 26.0	41 40 40	00 41 31	45 20 30		39 40 41	49.2 33.5 07.4	

Index error = - 37 sec.

Mean time.	Advance.	ι Longitude.

RIVER.

of the sun.

11ES.

lime of chronometer.

h. m'n sec. 6 57 48 3 58 26.0 59 01 3 59 29.0 7 60 11.0

Longitude.

les of the sun.

ERIES.

Time of chronometer.

h. min. sec.
6 38 18.6
39 10.0
39 49.2
40 33.5
41 07.4

Longitude.

Determination of latitude, July 13, 1843—altitudes of Polaris.

OBSERVATIONS.

	Double alt	itudes o	Polaris,	Time 0	f chrone	ameter.	
-				Baranan - Baranina Straine, Bernis de es desarragea	-		
	Deg.	min.	sec.	h.	min.	sic.	
	Deg. 74	4.1	10	9	48	61	
	71	4.5	30		50	45	

Index error = - 30 sec.

RESULT OF CALCULATION.

Mean time.	Latite	ide.
	200 44	
	Mean time,	Mean time. Latitu

Determination of longitude, July 13, 1843—altitudes of a Cygni.

OBSERVATIONS.

Double altitudes of a Cygni.	Time of chronometer.
Deg. min, scc. 81 22 40	h. min, sec.
81 22 40	9 54 55.0
85 18 50	57 32.0
85 56 10	59 17 5
86 32 40	10 00 59.0
87 19 50	03 13.0

Index error == - 30 sec.

Mean time.		Advance.	Longitude.	١, .
	-			
				**

JUNCTION OF ARKANSAS AND BOILING SPRING RIVERS.

Determination of longitude, July 15, 1843—altitudes of the sun.

OBSERVATIONS.

Deter

	TIUST SERIES.								SECOND	SERIES.		
		titudes lower l	of the	Time	of chro	nometer.	Double sun's	altitude lower	es of the limb.	Time .	of chro	nometer
4 4 4	leg. 11 12 12 12	min. 51 14 28 43	86c. 15 00 00 20 30	h. 7	min. 58 59 59 00	9/c. 03 0 01.0 37.6 18.0 52.0	Deg. 43 43 43 44 44	mir. 18 33 48 05 20	sec. 40 40 30 35 40	и. 8	min. 01 02 03 03 04	86c. 50,2 28 4 07 2 50,5 30,3

Index error = + 2 min. 9 sec.

RESULT OF CALCULATION.

Mean time. Advance.		L	ongitude					
h.	min.	sec.	h.	min.	sec.	Deg.	min.	sec.
6	45	34	1	10		104	58	30

ENCAMPMENT AT BOILING SPRINGS.

Determina ion of longitude, July 18, 1843—altitudes of the sun.

OBSERVATIONS.

Double altitudes of the sun's lower limb.		sun's lower limb.	Time	of chron	ometer.
Deg	. min.	8ec.	h.	min.	sec.
101	00	10	10	32	125
101	21	UQ		32	59.3
102	05	55		34	56.2
102	20	20		35	35.0
102	34	40		36	12.3

Index error = + 1 min. 50 sec.

Mean time.	Mean time.		Advance).	Longitude.			
	ec. 35	<i>h</i> . 1	min. 09	sec. 59.5	Deg. 105	min. 22	sec. 45	

ENCAMPMENT AT BOILING SPRINGS.

Determination of longitude, July 18, 1843—distance from the moon's second timb to the sun.

OBSERVATIONS.

Time	Time of chronometer.		Арра			
h.	min.	sec.	Deg.	min.	sec.	
10	49	10	99	45	50	
	50	44	99	45	30	
	52	01	99	44	20	
	53	10	99	44	00	
	54	29	99	43	25	
	55	55	99	42	45	
	57	03	99	42	15	
	58	31	99	42	10	
	59	32	99	41	20	
11	00	42	99	40	55	
	02	03	99	40	25	
	03	16	99	40	00	
	01	39	99	39	30	
	06	05	99	38	50	
	07	45	99	38	10	
	08	50	99	37	55	
	10	05	99	37	05	
	10	59	99	37	20	
	11	58	99	36	35	
	13	17	99	35	40	

Index error = + 1 min. 30 sec.

RESULT OF CALCULATION.

True distance.	Mean time at Greenwich.	Longitude.
Deg. min. sec. 99 26 33	h. min. sec. 16 50 47	

ZERS.

of the sun.

e of chronometer.

h. min. sec. 8 01 50.2 02 28 4

03 07 2 03 50.5 04 30.3

ongitude.

min. sec.

of the sun.

meter.

sec. 12 5 59.3 56.2 35.0

12.3

Longitude.

min. sec. 22 45

ENCAMPMENT AT BOILING SPRINGS.

Determination of longitude, July 18, 1843-altitudes of the sun.

OBSERVATIONS.

ouble altitudes of the sun's lower limb.		Time	of chro	nometer.	
Deg.	min.	sec.	h.	min.	sec.
Deg. 136	48	10	2	10	30.0
136	28	50		11	49.5
136	11	40		12	59.0
135	58	50		13	51.0
135	48	25		14	33.0

Index error = + 1 min. 30 sec.

RESULT OF CALCULATION.

Mean time.	Advance:	Longitude.	
h. min. sec 1 02 49	h min. sec. 1 09 55.3	Deg. min. sec. 105 22 45	

L

...

Deter

Double Ar

h. 11

ENCAMPMENT AT BOILING SPRINGS.

Determination of latitude, July 18, 1843-altitudes of Polaris.

OBSERVATIONS.

of the sun.

neter.

9.5 9.0 1.0

gitude.

min. sec. 22 45

Double altitudes of Polaris.		of Polaris.	Time of chronometer.				
 Deg.	min.	sec.	h.	min.	sec.		
<i>Drg.</i> 76	39	10	11	01	04		
76	40	00		03	17		
76	41	50		04	59		
76	40	10		06	20		
76	45	20		12	04		
76	47	30		14	32		
76	51	50		18	53		
76	51	50		20	31		
76	53	20		22	14		

Index error = - 30 sec.

RESULT OF CALCULATION.

True altitude.	Mean time.	Latitude.	
Deg. min. sec. 38 21 22	h. min. sec.	Deg. min. sec. 38 52 10	
38 21 22	10 01 43	38 52 10	

Determination of longitude, July 18, 1843—altitudes of Arcturus. OBSERVATIONS.

		FIRST	SERIES.					SECOND	SERIES.		
Double A	altitu		Time o	f chron	ometer.	Double A	altitu returu		Time o	f chron	ometer.
Deg. 89	min.	sec. 30	h.	min. 45	8fC. 57.0	Deg.	min.	sec.	h.	min.	sec.
88	20	10		47	48.5	73	50	00	11	25	36.0
87	40	45	1	49	57.0	73	18	40		26	54 0
87	06	10		51	22.0	72	44	15		28	23.0
86	41	30		52	30.0				1		

Index error = - 30 sec.

Mean time.	Advance.	Longitude.
h. min. sec. 11 08 14	h. min. sec. 1 09 45.8	

ENCAMPMENT AT BOILING SPRINGS.

Determination of longitude, July 19, 1843—distance from the moon's second limb to Jupiter.

OBSERVATIONS.

Time of chronometer.		Appar	ent dist	ance.	
h.	nin.	sec.	Deg.	min.	iec.
5	39	03	Deg. 59	41	30
	42	27	59	43	40
	44	26	59	44	39
	48	24	59	45	30
	50	07	59	46	10
	51	41	59	45	50

Index error = - 30 sec.

RESULT OF CALCULATION.

True distance.	Mean time at Greenwich.	Longitude.

ENCAMPMENT ON SOUTH FORK OF PLATTE RIVER. Determination of latitude, July 21, 1843—altitudes of Polaris. OBSERVATIONS.

De	ouple al	titudes o	f Polaris.	Time	of chron	ometer.
	Deg.	min.	sec.	h.	min.	sec.
	78	18	10	10	48	27
	78	19	20	10	50	56
	78	20	20	10	52	22
	78	21	40	10	54	27
	78	22	50	10	55	18
	78	24	10	10	57	43
	78	26	50	10	59	11
	78	27	00	11	01	59
	78	29	50	11	05	07
	78	30	40	11	06	06

Index error = - 30 sec.

RESULT OF CALCULATION.

True altitude.	Mean time.	Latitude.
Deg. niin. se	h. min. sec.	Deg. min. sec.
39 10 3	9 48 52	39 41 45

Determin

Double altitud Arcturus

Mean

h. mi 10 0

m the moon's

Determination of longitude, July 21, 1843-altitudes of Arcturus.

OBSERVATIONS.

FIRST	series.	SECOND	seríes.
Double altitudes of Arcturus.	Time of chronometer.	Double altitudes of Arcturus.	Time of chronometer.
Deg. min. sec. 74 41 40 73 51 00 73 26 15 73 04 20 72 40 50	h. min. sec. 11 09 52.0 12 00.2 13 07.5 14 05.3 15 03.6	Deg. min. sec. 71 53 40 71 35 45 71 12 30 70 49 50 70 28 45	h. min. sec. 11 17 07.8 17 57.7 18 55.5 19 55.0 20 53.0

Index error = - 30 sec.

RESULT OF CALCULATION.

Mean time.	Advance.	Longitude.
h. min. séc.	h. min. sec.	Deg. min. sec. 105 25 38
10 07 36	1 08 17.7	105 25 38

ngitude.

nce.

ER.

of Polaris.

meter.

atitude.

min.
41

ST. VRAIN'S FORT.

Determination of latitude, July 23, 1843-altitudes of Polaris.

OBSERVATIONS.

Double altitudes of Polaris.		Time o	of chrone	meter.	
 Deg.	min.	sec.	h.	min.	sec.
Deg. 79	49	20	11	04	32
79	49	50		06	31
79	49	00		07	44
79	51	30		10	30
79	52	30		12	21
79	56	40	•	15	57
79	59	15		18	06
80	00	00	,	20	40
80	01	50		22	39
80	02	25		24	00

Index error = - 37 sec.

RESULT OF CALCULATION.

True altitude.	Mean time.	Latitude.	
Deg. min. sec.	h. min. sec.	Deg. min. sec.	
39 56 09	10 07 44	40 17 12	

Determination of latitude, July 23, 1843—meridian altitude of a Aquilz.

OBSERVATION.

Double altitudes of a Aquilæ.	True altitude.	Latitude.	
Deg. min. sec.	Deg. min. sec.	Deg. min. sec.	
116 22 35	58 11 06	40 16 33	

Determ

Double altitude: Arcturus.

Determin

λ

Double altitudes of the sun's lower limb.

M

h. 7

S	of	Polaris.

onometer.			
n.	sec.		
	32		
;	31		
7	44		
)	30		
2	21		
5	57		
8	06		
ŏ	40		
2	39		
7	00		

Latitude.

Deg. 40	min. 17	sec. 12

ltitude of a Aquilæ.

Deg.	min.	8ec- 33

Latitude.

ST. VRAIN'S FORT.

Determination of time, July 23, 1843-altitudes of Arcturus. OBSERVATIONS.

FIRST	senies.	SECOND	SERIES.
Double altitudes of Arcturus.	Time of chronometer.	Double altitudes of Arcturus.	Time of chronometer.
Dg. min. sec. 63 59 30 63 23 20 62 43 10 62 02 20 61 24 40	h. min. sec. 11 27 59 29 34 31 16 33 06 34 44	Deg. min. sec. 60 18 20 59 54 00 59 31 30 59 12 25	h. min. sec. 11 37 40 38 39 39 37 40 27

Index error == + 1 min. 30 sec.

RESULT OF CALCULATION.

Mean time.	Advance.
h. min. sec.	h. min. sec.
10 28 40	1 06 32.5

Determination of time, July 24, 1 13—altitudes of the sun.

OBSERVATIONS.

FIRST	SERIES.	SECOND	SERIES.
Double altitudes of the	Time of chronometer.	Double altitudes of the sun's lower limb.	Time of chronometer.
Drg. min. sec. 33 29 50 53 44 50 54 00 20 54 11 50 54 29 25	h. min. sec. 8 28 16.4 28 54.0 29 35.5 30 05.0 30 51.6	Deg. min. sec. 54 42 50 54 57 50 55 07 50 55 16 50 55 28 15	h. min. sec. 8 31 26.0 32 08 2 32 34.0 32 56.8 33 26.5

Index error = + 1 min. 30 sec.

Mean time.		me.		Advanc	ce.	
	min. 24		h. 1	min. 06	sec. 10.5	

ST. VRAIN'S FORT.*

Determination of time, July 25, 1843-altitudes of the sun.

OBSERVATIONS.

•		FIRST	SERIES.					8ECOND	SERIES		
	altitud lower	les of the limb.	Time	of chro	nometer.	Double a	altitude lower	es of the limb.	Time	of chre	onomete
Deg.	min. 33	sec. 45	h. 8	min. 02	sec. 03.2	Deg.	min. 34	src. 50	h. 8	min.	sec. 45.0
43 44 44	48 01	30 00		02 03 03	42.0 16.0 42.0	44 44 45	45 58	40 10		05 05	14.0 47.0
44	10 21	50 30		04	08.0	45	11 22	50 15		06 06	22.0 49.5

index error = + 1 min. 30 sec.

RESULT OF CALCULATION.

Mean time.	Advance.
h. min. sec.	h. min. sec.
6 58 57	1 05 31.8

The daily losing rate of the chronometer, obtained from the observations at this place, is 33".72

ENCAMPMENT WITH SCAT LARAMIE A

D. termino

Double altitude Arcturus.

Mean tir

h. min. 10 41

Determin

Double a

Deg.

True altitu

eg. min. 41 10 of the sun.

SERIES.

h. min. sec.
8 04 45.0
05 14.0
05 47.0
06 22.0

49.5

lvance.

nin. sec. 05 31.8

ns at this place, is 33".72

ENCAMPMENT ON A HIGH PRAIRIE, BROKEN BY BUTTES AND BOULDERS, WITH SCATTERED CEDARS, FORMING THE DIVIDING GROUNDS BETWEEN LARAMIE AND CACHE-A LA POUDRE RIVERS.

Determination of longitude, July 30, 1843-altitudes of Arcturus.

OBSERVATIONS.

Frese	SERIES.	SECOND	SEUIES.
Double altitudes of Arcturus.	Time of chronometer.	Double altitudes of Arcturus.	Time of chronometer.
Deg. min. sec. 47 50 00 46 56 40 46 27 40	h. min. sec. 11 40 39 5 43 00.5 44 15.5	Deg. min. sec. 45 46 30 45 05 40 44 45 20	h. min. sec. 11 46 07.0 47 55.5 48 50.0

Index error = + 1 min. 30 sec.

RESULT OF CALCULATION.

Mean tim	ie.		Advance	е.	I.	ongitud	e.
h. min.	sec.	<i>ћ</i> .	min.	sec.	<i>D</i> ·g. 105	min.	sec.
10 41	18	1	03	53.2		35	17

Determination of latitude, July 30, 1843-altitudes of Polaris.

OBSERVATIONS.

Double altitudes of Polaris.	Time of chronometer.
Deg. min. sec.	h. min. sec.
Deg. min. sec. 82 20 00	11 55 14
82 21 00	57 39

Index error = + 1 min. 30 sec.

True altitude.	Mean time.	Latitude.
Deg. min. sec.	/h. min. sec. 10 52 33	Deg. min. sec. 41 02 19

ENCAMPMENT NEAR THE PRECEDING.

Determination of latitude, July 31, 1843—meridian altitude of the sun observation.

	itude of wer liml	the sun's	True ce	ntral alti	tude.	1	.atitude.	
D·g.	min. 56	8fc. 30	Deg.	m: n .	s/c. 27	Deg.		5°C.

ENCAMPMENT ON LARAMIE RIVER.

Determination of latitude, July 31, 1843-altitudes of Polaris.

OBSERVATIONS.

	FIRST SERIES.			SECOND SERIES.						
25 0 00	altitudes of olaris.	Time of chronometer.		Double altitudes of Polaris.			Time of chronometer			
Deg. mi 81 30 81 3: 81 3: 81 3: 81 3:	30 0 00 2 05 2 50	h. 10	min. 13 15 17 19 21	86c. 25 38 57 25 04	Deg 81 81 81 81	mia 41 41 42 43 46	sec. 10 45 00 00 40	h. 10	min. 24 29 30 31 34	sec, 51 43 32 40

Index error == - 30 sec.

RESULT OF CALCULATION.

	True altitude.		Mean time,				Latitude,			
-	Deg. 40	min. 47	80c. 22	h. 9	min. 19	sec. 19		Deg.	m' n . 15	sec. 02

Determit

Double altitu Arcturus

Deg. min. 69 35 69 11

18 49 68 20

Mean

h. min 9 40

Determinat.

NO

Double altitud

Deg. 132

ENCAMPMENT ON LARAMIE RIVER.

IG.

allitude of the sur

Latitude.

udes of Polaris.

Time of chronometer

34

Latitude.

m:n.

ND SERIES.

Determination of longitude, July 31, 1813-altitudes of Arcturus.

OBSERVATIONS.

FIRST	SEUTES.	SECOND SERIES.				
Double altitudes of Arcturus.	Time of chronometer.	Double altitudes of Arcturus,	Time of chronometer.			
Deg. min. sec.	h. min. sec.	Deg. min. see 67 38	h. min. sec.			
69 11 50 18 49 50	41 18.0 42 16.0	66 49 50 66 28 20	47 36 3 48 35 0			
68 20 50 68 00 00	43 35.5 44 30.4	65 46 10 65 21 30	50 27 0 51 30 5			

Index error = - 30 see,

RESULT OF CALCULATION.

Mean t	me.		Advance		Lo	ngitude.	
h. min.	sec.	h.	min.	sec.	Deg. 106	min. 16	sec.
9 40	26	1	05	67.7	106	16	51

NOON HALT ON A STREAM DISCHARGING INTO A LAKE.

Determination of latitude, August 1, 1843-meridian altitude of the sun.

OBSERVATION.

Double altitude of the sun's lower limb.	True central altitude.	Latitude.
Deg. min. sec.	Deg. min. sec.	Deg. min. sec.
132 49 45	66 41 03	41 23 08

Index error $= + 1 \min. 30 sec.$

NOON HALT ON A FORK OF LARAMIE RIVER,

Determin

Double altitude turus

Mea

Observ

Determination of latitude, August 2, 1843—meridian altitude of the sun.

OBSERVATION.

Double altitude of the sun's lower limb.	True central altitude.	Latitude.
Deg. min. sec.	Deg. min. sec. 66 02 50	Dg. min. sec.

Index error == + 1 min. 30 sec.

ENCAMPMENT ON MEDICINE BOW RIVER.

Determination of latitude, August 2, 1843—altitudes of Polaris.

OBSERVATIONS.

Double altitudes of Polaris.		Time of chronometer.			
Deg.	min.	80c.	h.	min.	sec.
83	53	40	12	14	40
83	56	30		17	15
83	56	50		18	31
83	57	20		19	50
83	58	40		21	06
84	00	00		22	11
84	00	20		23	24
84	01	15		24	15
84	02	30		25	15
84	03	30		29	18

Index error = - 30 sec.

True altitude.	Mean time.	Latitude.
Deg. min. sec.	h. min. sec.	Dg. min. sec.
41 58 12	11 14 34	41 37 16

ENCAMPMENT ON MEDICINE BOW RIVER.

Determination of longitude, August 2, 1843-altitudes of Arcturus.

OBSERVATIONS.

PIRST S	ERIES.	SECOND SERIES.				
Double altitudes of Arcturus.	Time of chronom- cter.	Double altitudes of Arcturus.	Time of chronometer			
Deg. min. sec. 47 12 00 46 47 50 46 13 40 45 53 30 45 20 40	h. min. ' sec. 11 33 58.4 34 58.5 36 32.0 37 26.0 38 55.7	Deg. min. scc. 42 57 30 42 27 50 42 05 10 41 47 50 41 27 50	h. min. sec. 11 45 21 46 40 47 39 48 28 49 22			

Index error = - 30 sec.

RESULT OF CALCULATION.

Mean time.	Advance.	Longitude.
h. min. sec.	h. min. sec.	
10 34 59	1 06 57.1	

Immersion of the first satellite of Jupiter.

Observed time.	Mean time.	Longitude.
h. min. sec.	h. min. sec.	Deg. min. sec.
11 01 28	9 54 31	106 48 21

Latitude.

R.

titude of the sun.

Latitude.

min.

des of Polaris.

onometer.

scc. 40 15

Dg. min. sec. 41 37 16

NOON HALT ON A TRIBUTARY TO THE NORTH FORK OF PLATTE RIVER.

Determination of latitude, August 3, 1843-sun's meridian altitude.

Double altitude of the sun's lower limb.	True central altitude.	Latitude.
Deg. min. sec.	Deg. min. sec. 65 57 40	Deg. min. sec.

Index error = + 1 min. 30 sec.

ENCAMPMENT ON THE NORTH FORK OF PLATTE RIVER.

Determination of longitude, August 5, 1843-altitudes of the sun.

OBSERVATIONS.

		FIRST S	SERIES.					SECOND	SERIES.		
Double sun's	altitude lower		Time o	of chroi	nometer.		altitud lower	les of the limb.	Time o	of ehro	onometer,
Deg.	min. 32	86C. 45	h.	min. 30	sec. 39.0	Deg.	min.		h.	min.	scc.
50	46	45 55	7	31	12.0	51 51	29 39	00	8	33 33	06.3 33.5
50	57	40		31	40.3	51	51	20		34	05.0
51	09	10		32	12.5	52	01	20		34	32.0
51	19	50		32	41.0	52	10	50		34	56.0

Index error = + 1 min. 47 sec.

RESULT OF CALCULATION.

Mean time.	Advance.	Longitude.
h. min. scc.	h. min. sec.	Deg. min. sec.
7 24 51	1 08 01.3	107 22 27

Determination of latitude-meridian altitude of the sun.

Double altitude of the sun's lower limb.	True central altitude.	Latitude.
Deg. min. sec.	Deg. min. sec.	Deg. min. sec.
130 18 45	65 25 37	41 35 59

NOON HA

Determin

Double a

Del 12

NOO

Determin

Double alti

Deg. 126 F PLATTE RIVER.

eridian altitude.

Latitude.

Deg. min. sec.

E RIVER.

udes of the sun.

SERIES.

Time of chronometer.

h. min. scc. 8 33 06.3

33 33.5 34 05.0

34 32.0 34 56.0

Longitude.

Deg. min. sec. 107 22 27

of the sun.

Latitude.

Deg. min. sec.

NOON HALT ON A HIGH PLATEAU BETWEEN THE WATERS OF THE ATLANTIC AND THE GULF OF CALIFORNIA.

Determination of latitude, August 8, 1843-meridian altitude of the sun.

Double altitude of the sun's lower limb.	True central altitude.	Latitude.		
Deg. min. sec.	Deg. min. scc.	Deg. min. scc.		
127 .47 15	64 09 38	42 02 07		

Index error = + 1 min. 42 sec.

NOON HALT AT THE GAP IN THE SWEET WATER MOUNTAINS.

Determination of latitude, August 9, 1843-meridian altitude of the sun.

Double altitude of the sun's lower limb.	True central altitude.	Latitude.
Deg. min. sec.	Deg. min. sec.	Deg. min. sec.
126 36 35	63 34 30	42 20 06

Index error = + 1 min 40 sec.

ENCAMPMENT ON THE SWEET WATER RIVER.

Determination of longitude, August 9, 1843-altitudes of Jupiler.

OBSERVATIONS.

F	RST SER	HES.					SECOND	SERIES.		
Double altitudes Jupiter.	s of	Time (of ehror	ometer.	Double , J	altitu upiter.		Time	of chron	nomete:
51 06 1 51 25 5 51 40 0 51 53 3	ec. 0 0 0 0	h. 11	min. 30 31 33 34 35	sec. 23.6 56.5 05.0 12.0 18.0	Deg. 52 52 52 52 52 52 53	min. 18 32 45 58	sec. 30 30 10 30 00	h. 11	min. 36 37 38 39 40	900. 11.3 24.4 24.0 29.5 33.3

Index error = -30 sec.

RESULT OF CALCULATION.

	ıde.
h. min. sec. 10 28 28 h. min. sec. 1 07 14.1	

Immersion of Jupiter's first satellite.

Observed time.	Mean time.	Longitude.
h. min. sec. 12 52 23	h. min. sec. 11 45 11	Deg. min. sec.

Determin

Double

1: -).

Mean

Determinati

Double altit

True

Deg.

ER.

des of Jupiter.

ERIES.

Time of chronometer.

h. min. sec. 11 36 11.3 37 38 24.4 24.0

39

29.5 33.3

Longitude.

Longitude.

eg. min. sec. 07 50 25

ENCAMPMENT ON THE SWEET WATER RIVER.

Determination of longitude, August 9, 1843-altitudes of a Aquilæ.

OBSERVATIONS.

Double a	ltitudes o	of a Aquilæ.	Time o	f chrono	ometer.	
Deg.	min. 22	sec.	h.	min.	sec.	
111	22	scc. 40	11	59	58	
.111	03	20	12	04	33	

Index error = - 30 sec.

RESULT OF CALCULATION.

Mean time.	Advance.	Longitude,
	= 1	

NOON HALT ON THE SWEET WATER RIVER.

Determination of latitude, Aug. 10, 1843-meridian altitudes of the sun.

OBSERVATIONS.

ible altitude	of the	sun's lo	wer limb.	Time	of chro	nometer.
Deg.	min.	sec.		ћ.	min.	sec.
125	40	10		1	12	52
125	10	25			13	43
125	39	50	لو		14	26
125	39	25			15	20
125	38	20 '			16	12
125	38	10			16	51
125	37	20			17	37
125	37	00			18	07

Index error = + 1 min. 40 sec.

True altitude.	Mean time.	Latitude.
Deg. min. sec.	h. min. sec.	Deg. min. 3ec.
63 05 55	1 14 01	42 31 17

NOON HALT NEAR THE SOUTH PASS, ON A SMALL AFFLUENT TO THE SANDY FORK OF GREEN RIVER.

Determination of latitude, August 13, 1843-meridian altitude of the sun.

Double altitude of the sun's lower limb.		True c	entral al	titude.	Latitude.			
Deg. 124	min.	sec. 45	Deg.	min. 23	sec. 25	Deg.	min. 19	sec. 53

ENCAMPMENT ON A SMALL STREAM TRIBUTARY TO THE LITTLE SANDY RIVER.

Determination of longitude, August 15, 1843-altitudes of Arcturus.

OBSERVATIONS.

	FIRST SERIES.							SECOND	SERIES.		
Dou	bie alti Arctu	tudes of irus.	Time of	chron	ometer.		e altitu Arcturu	ades of	Time o	f chron	ometer.
Deg.	min.	sec.	h.	min.	sec.	Deg.	min.	sec.	h.	min.	sec.
Deg. 69	10	00	9	56	15.0	67	35	40	10	00	30.0
68	49	50		57	10.0	67	16	20		01	23.5
. 68	30	20		58	01.6	66	57	45		02	13.2
68	12	10		58	52.3	66	38	50		03	05.5
67	53	50		59	40.0	66	17	30	1	04	03.0

Index error = -30 sec.

RESULT OF CALCULATION.

Mean time.		4	Advance.	Longitude.				
h.	min.	sec.	h.	min.	sec.	Deg.	min.	sec.
8	48	39	1		27.9	109	25	55

ENCAMPMENT

Determinati

Double al

Deg. 83

True altitud

min.

ENCAMPMENT ON A SMALL STREAM TRIBUTARY TO THE LITTLE SANDY RIVER.

Determination of latitude, August 13, 1843-altitudes of Polaris.

OBSERVATIONS.

Double al	Double altitudes of Polaris.		Time	of chro	nometer.
Deg. 83	min. 46	sec.	h.	min.	sec.
83	46	10	9	41	35
. 83	45	40		43	10
83	47	00		44	38
83	47	10		46	04 .
83	48	30		47	15
83	49	50		48	22
83	51	50		50	05
83	51	50		50	58
83	52	40		51	43
83	53	30		52	39

Index error = - 30 sec.

RESULT OF CALCULATION.

True altitude.	Mean time.	Latitude.
Deg. min. sec.	h. min. sec.	Deg. min. sec.
41 53 23	8 36 12	42 18 08

T TO THE

tude of the

ude.

in. sec. 9 53

TLE SANDY

Arcturus.

of chronometer.

min. sec. 00 30.0 01 23.5 02 13.2 03 05.5 04 03.0

ritude.

in. sec. 55 55

NOON HALT ON THE LITTLE SANDY RIVER.

Determination of latitude, Aug. st 14, 1843—meridian altitudes of the sun.

OBSERVATIONS.

Double altitudes	ouble altitudes of the sun's lower limb.			Time of chronometer.			
Deg.	min.	sec.	h.	min.	sec.		
123	39	10	1	06	46		
123	41	00		07	57		
123	42	05		09	06		
123	44	30		10	21		
123	46	00		11	41		
123	46	50		12	55.		
123	46	45		13	33		
123	48	10		14	25		
123	47 -	55		15	23		
123	48	00		16	10		
123	47	25		17	08		
123	47	1		18	02		
123	45	31		20	03		
123	45	10		21	00		
123	44	25		21	57		
123	43	35		22	42		

Index error = + 1 min. 40 sec.

RESULT OF CALCULATION.

True altitude.	Apparent time of transit.	Latitude.
Deg. min. sec. 62 09 52	h. min. sec. 1 16 36	Deg. min. sec. 42 15 11

Delermin

Double alti

Determ

Dot

True

Deg.

ENCAMPMENT ON THE LEFT BANK OF GREEN RIVER.

Differmination of longitude, August 15, 1843—altitudes of Arcturus. OBSERVATIONS.

an altitudes of

nometer.

Latitude.

min.

зес. 11

	firat series.							SECOND	SERIES		
	altitu	des of	Time	of chro	nometer.		e altitu cturus.	des of	Time	of chron	nometer.
Deg.	min.	sec.	h.	min. 19	sec. 24	Deg.	min.	seč.	h. 10	min. 26	sec.
58 ·	35	10	10	21	09	55	16	00	10	27	18.0
57	13	10		22	07	54	50	30		28	26.4
56	46	30		23	16	54	29	50		29	25.0
56	13	10		24	46	54	09	50		30	18.3

Index error = -28 sec.

RESULT OF CALCULATION.

Mean time.	Advance.	Longitude.
h. min. sec. 9 12 18	h. min. sec. 1 12 56.8	Deg. min. sec.

Determination of latitude, August 15, 1843—altitudes of Polaris. OBSERVATIONS.

D	Double altitudes of Polaris.			Time	of chro	nometer	•	
	Deg.	min.	sec.		h.	min.	sec.	
	83	44	40		10		29	
	83	44	40			36 38	17	
	83	47	10			39	29 17 51	
	83 .	49	00				23	
	83 83 83 83	49 50	00			42	36	
	83	51	45			44	49 27	
	83	51 52	10		n	46	27	
	83	53	30	1		47	54	
	83	55	20			49	42	
	83	55	45			50	36	

Index error = - 28 sec.

True altitude.	Mean time.	Latitude.
Deg. min. sec.	h. min. sec.	Deg. min. sec.
41 53 59	9 31 03	41 53 54

ENCAMPMENT ON THE LEFT BANK OF GREEN RIVER.

Determination of longitude, August 16, 1843—altitudes of the sun.

OBSERVATIONS.

		FIRST 8	•		SECOND SERIES.							
Double altitudes of the sun's lower limb.				e of ch	ronome-	Double altitudes of the sun's lower limb.			Time of chronometer.			
Deg. 18 18 19 19	min. 28 54 09 32 48	sec. 20 40 10 00 50	h. 7	min. 18 19 20 21	sec. 00.4 17.0 00.0 02.5 49.2	Deg. 20 20 20 20 21	min. 05 18 29 48	sec. 20 30 20 10	h. 7	min. 22 23 23 24 25	sec. 32.3 09.4 37.7 30.4 05.4	

Index error = + 1 min. 44 sec.

RESULT OF CALCULATION.

Mean time.	Advance.	Longitude.
h. min. sec. / 6 09 02	h. min. sec. 1 12 51.8	

Determination of longitude, August, 16, 1843—distances from the second limb of the moon to the sun.

OBSERVATIONS WITH THE CIRCLE.

$\mathbf{A}\mathbf{p}$	parent dis	tance.		Time of chronometer.					
Deg 53	. min.	sec.	10	h.	min.	sec.			
53	32	35		8	16	10			
503	09	40			20	03			
449	40	00			30	19			
503	18	40			37	19			

RESULT OF CALCULATION.

True	e distan	ice.	Mean time at Greenwich.	Longitude.
Deg. 108	min. 22	sec. 29	h. min. sec. 2 29 22	-

NOON HALT

Determinati

Double altitu

True al

<u>е</u>

Determin

Doub

Dá

True al

lammin a

Determinati

h. min

03

RIVER.

les of the sun.

RIES.

ime of chronometer.

min. sec. 32.3 22 23 09.4 23 24 37.7

30.4

Longitude.

from the second

ometer.

sec. 10

03 19 19

ongitude.

 $_{\rm N00N}$ halt on green river, near the old trading house, where the road to the columbia leaves the river.

Determination of latitude, Aug. 16, 1843 -- meridian altitudes of the sun. OBSERVATIONS.

ble altitudes	of the au	ın's lower limb.	Time	of chro	nometer.	*
Deg.	min.	sec.	h.	min.	sec.	
123	18	20	ı	06	41	
123	20	34		08	30	
123	24	00		10	23	
123	26	00		12	02	
123	26	50		13	51	
123	27	45		14	56	
123	27	35		17	19	
123	26	15		19	35	
123	24	45		21	30	
123	23	25		22	48	
123	21	20		24	05	

Index error = + 1 min. 42 sec. RESULT OF CALCULATION.

True al	True altitude.			nt time	of transit.	Latitude.			
Deg. mi 62 00	n. sec.	•	h. 1	min. 12	sec. 37	Deg.	min. 46	sec. 54	

ENCAMPMENT ON BLACK'S FORK OF GREEN RIVER. Determination of latitude, August 17, 1843—altitudes of Polaris. OBSERVATIONS.

Deg. min. sec. h. min. sec. 86 15 40 5 30 45 a. m.	Double :	altitudes	of Polaris.	Time of chronometer.					
	 Deg.	min.	sec.	h.	min.	sec.			
00 14 00		15	40	5	30	45 a. m.			
80 14 30 08	86	14	30		36	08			

Index error = - 30 sec.

RESULT OF CALCULATION.

True altitude.	Mean time.	Latitude.			
Deg. min. sec.	h. min. sec.	Deg. min. sec.			
43 06 15	4 19 52	41 37 31			

Determination of longitude, August 17, 1843—Emersion of Jupiter's first satellite.

(bserved t	time.		Mean tii	me.	Longitude.
h. 5	min. 03	sec. 11 a. m.	h. 3	min. 50	sec. 35	

ENCAMPMENT ON BLACK'S FORK OF GREEN RIVER. Determination of longitude, August 17, 1843—altitudes of the sun. OBSERVATIONS.

-3	FIRST	SERIKS.	SECOND SERIES.									
Double sltitudes of the sun's lower limb.			Time of chronometer.			Double altitudes of the sun's lower limb.			Time of chronometer.			
Deg. 19 20	min. 58 22	sec. 55 40	h. 7	min. 23 24	sec. 03.7 09.0	Deg. 21 21	min. 20 33	50 35	h. 7	min. 26 27	sec. 46.7 22.0	
20 20 21	34 48 00	35 05 10		24 25 25	42.0 17.4 52 2	21 22 22	45 02 15	50 25 20		27 28 29	56.2 41.6 15.5	

Index error = - 30 sec.

RESULT OF CALCULATION.

Mean time.	Advance.	Longitude.			
h. min. sec. 6 13 46	h, min. sec. 1 12 33.2	Deg. min. sec.			

SECOND ENCAMPMENT ON BLACK'S FORK OF GREEN RIVER. Determination of longitude, August 17, 1843—altitudes of the sun. OBSERVATIONS.

	FIRST SERIES.							SECOND SERIES.							
Double a sun's			Time of chronometer.			Double altitudes of the sun's lower limb.			Time of chronometer.						
Deg.	min. 45	sec. 25	h. 6	min. 03	sec. 08.5	Deg.	min.	sec.	-	h. 6	min. 05	sec. 53.4			
44	30	40		03	46.7	43	31	40 55		U	06	26.6			
44	18	50		04	20.6	43	21	00			06	55.0			
44	06	1.0		04	54.0	43	12	40			07	17.2			
43	55	00		05	22.5	43	01	00	1		07	49.4			

Index error = + 2 min. 07 sec.

* RESULT OF CALCULATION.

Mean time.	Advance.	Longitude.
h. min. sec. 4 52 20	h. min. sec. 1 13 15.7	. ,

SEC

Determin

Double altitude sun's lower

h. 9

Men

Determ**i**

Do

•

Deg.

RIVER.

aes	of	the	sun

ERIES.

Lime	ot	chronometer.

h.	min.	sec.
7	26	46.7
	27	22.0
	27	56.2
	28	41.6
	29	15.5

Longitude.

min.	sec.
10	28

EN RIVER.

les of the sun.	les	of:	the	sun.
-----------------	-----	-----	-----	------

RIES.

ime of chronometer.

	h.	min.	sec.
•	6	05	53.4
		06	26.6
		06	55.0
		07	17.2
		07	49.4

Lon	eit:	ahi	
ron	giu	uae	

SECOND ENCAMPMENT ON BLACK'S FORK OF GREEN RIVER.

Determination of longitude, August 17, 1843-altitudes of Arcturus. OBSERVATIONS.

		FIRST 8	ERIES.					SECOND	SERIES.		
Double a	ltitude: lower l	s of the	Time o	f chron	ometer.		altitude lower	es of the limb.	Time of	chrone	ometer.
Deg. 59 59 58 58 57	min. 43 00 34 08 41	sεc. 30 00 15 15	h. 10	min. 07 09 10 11	sec. 41.0 38.0 44.5 56.0 08.0	Deg. 55 54 54 54 53	min. 04 40 27 02 42	sec. 50 40 40 50	h. 10-	min. 20 21 21 22 22	sec. 07.0 07.0 47.6 49.4 43.2

Index error = - 31 sec.

RESULT OF CALCULATION.

Advance.	Longitude.
h. min. sec.	Deg. min. sec. 110 25 06
	h. min. sec.

Determination of latitude, August 17, 1843-altitudes of Polaris.

ouble alt	itudes o	of Polaris.	Time	of chron	ometer.
Deg.	min.	sec.	h.	min.	sec.
82	55	10	10	27	53
82	57	10		28	13
82	58	30		29	28
82	59	15		31	04
82	59	50		32	21
83	00	10		33	58
83	01	00		35	25
83	03	00		37	11
83	04	00		38	09
83	04	. 15		39	03

Index error = - 30 sec.

True altitude.	Mean time.	Latitude.
Deg. min. sec.	h. min. sec.	Deg. min. sec.
41 28 46	9 20 08	41 29 53

SECOND ENCAMPMENT ON BLACK'S FORK OF GREEN RIVER.

Determination of longitude, August 18, 1843—ultitudes of a Aquilæ.

OBSERVATIONS.

Double a	titudes of	a Aquilæ	• epicale	Time	of chron	ometer.
Deg	min.	sec.	meters sum meller	h.	min.	sec.
73	51	10		2	42	38 a. m.
74	29	10	`		44	23
74	57	30			45	42
75	22	40			46	51
75	54	30			48	18

Index error = - 30 sec.

RESULT OF CALCULATION.

Advance.	Longitude.
	Advance.

Determination of latitude, August 18, 1843-altitudes of Polaris.

OBSERVATIONS.

Double altitudes of Polari	Time of chronometer.
Deg. min. sec.	h. min. sec.
Deg. min. sec. 75 27 10	2 51 02 a. m
75 28 15	52 50
75 29 25	54 59

Index error = - 30 aec.

RESULT OF CALCULATION.

True altitude.	Mean time.	Latitude.

ENCA Determ

D

Determin

Doul

-

1

ћ. 10 udes of a Aquilæ.

REEN RIVER.

hronometer.

Longitude.

udes of Polaris.

chronometer.

min. sec. 51 02 a. m. 52 50 54 59

Latitude.

ENCAMPMENT ON A SMALL STREAM TRIBUTARY TO HAM'S FORK.

Determination of longitude, August 18, 1843—altitudes of Jupiter.

OBSERVATIONS.

Double alt	itudes of	Jupiter.	'l'ime	of chron	ometer.
Deg.	nin.	sec.	h.	min.	see.
60	15	10	11	41	24.0
60	29	30		43	02.4
60	41	40		44	29.0
60	53	00		45	42.5
61	02	10		46	47.0

Index error = - 32 sec.

RESULT OF CALCULATION.

Mean time.	Advance.	Longitude.
	er of a sum engagement of the section of the sectio	

Determination of longitude, August 18, 1843—altitudes of a Andromedæ.

OBSERVATIONS.

Double altitudes of a Andromedæ.		Time of chronometer.				
	Deg.	min.	sec.	h.	min.	sec.
	Deg. 90	19	30	11	53	52.0
	91	00	20		55	26.0
	91 -	32	00		56	56.4
	91	55	20		57	55.0
	92	21	00		59	05.0

Index error = - 32 sec.

Mean time.	Advance.	Longitude.
h. min. sec. 10 42 49	h. min. sec. 1 13 49.4	Deg. min. sec.

ENCAMPMENT ON A SMALL STREAM TRIBUTARY TO HAM'S FORK.

Determination of latitude, August 18, 1843—altitudes of Polaris.

OBSERVATIONS.

Double al	titudes o	f Polaris.	Time	of chron	ometer.
Deg.	min.	sec.	h.	min.	80c.
Deg. 84	04	40	12	02	14
84	06	50		04	10
84	08	10		06	07
84	11	00		08	25
84	10	50		09	51
84	1:3	40		14	12
84	15	30		16	18
84	16	40		19	05
84	20	10		22	49
84	21	20		24	51

Index error = - 32 sec.

RESULT OF CALCULATION.

True	altitude	·.		Mean tir	me,	L	atitude.	
Deg. 42	min. 05	sec. 05	h. 10	min. 58	sec. 59	Deg.	min. 26	sec 08

Determination of longitude, August 19, 1843—altitudes of the sun. OBSERVATIONS.

Dou	ble altitudes	of the s	un's lower limb.	Time	e of chro	nometer.
	Deg.	min.	sec.	h.	min.	sec.
	21	33	40	7	30	29.6
	21	47	50		31	04.6
	21	59	20		31	37.3
	22	16	20		32	22.3
	22	32	00		33	06.5

Index error = -30 sec.

RESULT OF CALCULATION.

Mean time.	Advance.	Longitude.
h. min. sec.	h. min. sec. 1 13 46.9	
6 17 57	1 13 46.9	

Determina

Double al

True s

Determinat

Double altit

True alt

Deg. min 60 50 HAM'S FORK.

les of Polaris.

onometer.

Latitude.

min. sec.

udes of the sun.

onometer.

sec. 29.6 04.6 37.3 22.3 06.5

Longitude.

NOON HALT ON THE MUDDY RIVER OF HAM'S FORK. Determination of latitude, Aug. 19, 1843 - meridian altitudes of the sun. OBSERVATIONS.

altitudes	of the s	an's lower timb.	Time	of chron	ometer.
Deg.	min.	sec.	h.	min.	sec.
121	57	10	1	12	01
121	57	30		12	57
121	57	50		13	38
121	58	15		14	53
121	58	00		15	44
121	58	05	1	16	36
121	57	50		18	43
121	56	10		21	34
121	54	45		22	44

Index error = + 1 min. 20 sec.

RESULT OF CALCULATION.

True altitude.	Apparent time of transit.	Latitude.		
Deg. min. sec.	h. min. sec.	Deg. min. sec.		
61 15 19	1 17 00	41 34 25		

NOON HALT ON MUDDY RIVER.

Determination of latitude, Aug. 22, 1843-meridian altitudes of the sun. OBSERVATIONS.

ole altitudes of the sun's lower limb.		ın's lower limb.	Time	of chron	ometer.
Deg.	min.	sec.	h.	min.	sec.
121	06	10	1	11	55
121	06	55		13	08
121	07	30		13	58
121	08	00		14	53
121	08	10		15	48
121	08	30		16	52
121	08	40		17	33
121	08	30		18	34
121	07	40	•	19	44

Index error = + 1 min. 22 sec.

True altitude.	Apparent time of transit.	Latitude.
Deg. min. sec. 60 50 08	h. min. sec. 1 17 02	Deg. min. sec. 41 39 45

NOON HALT ON BEAK RIVER.

Determination of latitude, Aug. 21, 1843—meridian altitudes of the sun.

OBSERVATIONS.

ouble altitud	es of the s	un's lower limb.	į	Time of chror	ometer.
Deg	. min.	sec.	1	h. min.	sec.
11		30	į	I 11	42
. 11	58	10		13	00
11	59	45		14	01
. 12	00	45	1	16	23
12	00	35		17	12
12	00	20	1	.17	56
11	9 59	30	•	20	34
11	9 58	50		21	36
11	57	30	1	22	41

Index error = + 1 min. 20 sec.

RESULT OF CALCULATION.

True altitude.	Apparent time of transit.	Latitude.		
Deg. min. sec.	h. min. sec.	Deg. min. sec.		
60 16 15	l 17 02	41 53 55		

ENCAMPMENT ON BEAR RIVER.

Determination of longitude, Aug. 21, 1843-altitudes of Arcturus.

OBSERVATIONS.

	FIRST SERIES.					SECOND SERIES.					
Double altitudes of Arcturus.		Time of chronometer.			Double sititudes of Arcturus.			Time of chronometer.			
Deg. 58 57 57 56 55	min. 53 33 22 34 44	sec. 10 00 30 20	h. 9	min. 55 57 59 01 03	sec. 05.5 50.0 11 0 22.0 34.3	Deg. 54 54 53 52 51	min. 43 07 28 44 53	sec. 15 10 20 20 50	h. 10	min. 06 07 09 11	sec. 18.5 56.0 41.0 36.0 54.0

Index error = + 30 sec.

RESULT OF CALCULATION.

Mean time.	Advance.	Longitude.		
h. min. scc.	h. min. sec.	Deg. min. sec.		
8 55 52	l 14 01.6	111 10 53		

Determin

Doubl

True alti

Deg. min 42 05

Determinatio

Double a

True altitue

Deg. min. 56 26

ENCAMPMENT ON BEAR RIVER.

Determination of latitude, August 21, 1843—altitudes of Polaris.

OBSERVATIONS.

les of the sun.

atitude.

. min. sec. 53 55

of Arcturus.

me of chronometer.

h. min. sec. 10 06 18.5 07 56.0 09 41.0 11 36.0 13 54.0

Longitude.

min. sec. 10 53

IES.

Double al	itudes o	f Polaris.	Time o	of chron	ometer.
Deg.	min.	sec.	h.	min.	sec.
84	08	20	10	19	25
84	10	30		21	22
84	10	20		22	23
84	12	50		23	24
84	13	10		25	07
84	14	00		26	13
84	16	10	•	27	46
84	17	00		23	54
84	17	20		29	54
84	18	20		31	47

rndex error = - 30 sec.

RESULT OF CALCULATION.

True altitude.	Mean time.	Latitude.	
Deg. min. sec.	h. min. sec.	Deg. min. sec.	
42 05 34	9 11 42	42 03 47	

Determination of latitude, August 21, 1843—meridian altitudes of Aquilæ.

OBSERVATIONS.

Double altitudes of a Aquilæ.		Time of chronometer.				
Deg.	min.	sec.	h.	min.	sec.	
112	51	10	10	53	18	
112	53	40		55	51	
112	53	10 .		57	51	
112	54	00		59	05	
112	51	55	11	00	47	
112	51	00		04	55	
112	47	20		07	21	

Index error - - 30 sec.

.True altitude		Apparen	t time of	f transit.	Latitude.
Deg. min. 56 26	sec. 06	h. 10	min. 57	sec. 41	***

NOON HALT ON BEAR RIVER, ABOVE THOMAS'S FORK.

Determination of latitude, August 22, 1843—meridian altitudes of the sun.

OBSERVATIONS.

ouble altitude	s of the	sun's lower limb.	Time of chronometer.					
Deg.	min.	sec.	h.	min.	sec.			
Deg. 118	46	25	1	16	03			
118	47	30		17	02			
118	47	10		17	38			
118	46	20		18	31			
118	46	25		19	11			
118	46	05		19	57			
118	45	25		20	51			
118	44	40		21	53			
118	43	30		22	31			

Index error = + 1 min. 25 sec.

RESULT OF CALCULATION.

True altitude		Apparent time of transit.			Latitude.		
Deg. min.	sec.	h.	min.	sec.	Deg.	min.	sec.
59 39	38	1	16	19		10	27

NOON HALT ON TULLICK'S FORK OF BEAR RIVER.

Determination of lutitude, August 24, 1843-meridian altitudes of the sun.

OBSERVATIONS.

uble altitudes	of the	sun's lower limb.	Time of chronometer.			
Deg.	min.	sec.		h.	min.	sec.
116	48	35	•	1	14	52
116	48	40			16	22
116	48	20			18	18
116	47	30			19	44
116	46	30	٠,		20	49

Index error = + 1 min. 22 sec.

RESULT OF CALCULATION.

Carl .		
Deg. min. s.c. h. min. sec. 58 40 17 1 16 13	Deg. mi 42 2	n. sec.

Determinati

Double altitudes Arcturus.

Deg. min. 52 57 25 11 51 35

Mean tin

h. min. 8 49

Determinat

Double a

True altitu

Deg. min. 42 39

ENCAMPMENT ON BEAR RIVER.

ides of the

ude.

tudes of the

ude.

Determination of longitude, August 24, 1843—altitudes of Arcturus. OBSERVATIONS.

		FIRST SERIES. SECOND SERIES.						SECOND			
	altitu rcturu	ides of	Time	of chro	nometer.		e sititu rcturu	ides of	Time	of chro	nometer
Deg.	min. 57	sec. 50	h.	min. 59	sec. 48	Deg.	min.	sec.	h. 10	min. 04	sec. 56.5
25 51	11 35	40	10	01 03	51	50 50	40 19	00	"	06 06	00.0 58.0

Index error = - 30 sec.

RESULT OF CALCULATION.

Mean time.	Advance.	Longitude.
h. min. sec. 8 49 29	h. min. sec. l 14 21.9	Deg. min. sec.

Determination of latitude, August 24, 1843—altitudes of Volaris. OBSERVATIONS.

Doubl	e altitud	es of Polaris.	Time	of chro	nometer.
Deg.	min.	sec.	h.	min.	sec.
Deg. 85	17	20	10	10	29
85	18	50		11	45
85	18	40		12	54
85	20	00		13	45
85	19	20		14	35
85	23	10		16	51
85	22	20		18	19
85	24	30		20	07
85	25	20		20	58
85	26	00		22	05

Index error = - 30 sec.

True altitude.	Mean time.	Latitude.
Deg. min. sec. 42 39 28	h. min. sec. 9 01 50	Deg. 11in. sec.

ENCAMPMENT AT BEER SPRINGS.

Determination of latitude, August 25, 1843-meridian altitudes of the sun.

OBSERVATIONS.

ele altitude	of the s	un's lower limb.	Time of	of chron	ometer.
Deg.	min.	sec.	h.	min.	sec.
115	43	20	1	01	42
115	43	15		11	26
115	44	10		12	27
115	44	30		13	08
115	44	50		13	47
115	45	20		14	43
115	46	00		15	22
115	45	55		16	13
115	45	20		16	55
115	45	05		17	35
115	45	00		18	14
115	44	30		19	24
115	44	15		20	09
115	43	25		21	06

Index error = + 1 min. 20 sec.

RESULT OF CALCULATION.

True altitude.	Apparent time of transit.	Latitude.		
Deg. min. sec.	h. min. sec. 1 16 20	Deg. min. sec. 42 39 57		

Determinat

Double altitudes of sun's lower limit

Mean time

h min. 5 09

NOON HALT

Determination

Double altitudes

Deg.

True altitu

Deg. min. 57 17

ENCAMPMENT AT BEER SPRINGS.

Determination of longitude, August 25, 1843—altitudes of the sun.

OBSERVATIONS.

titudes of

	FIRST SERIES.							SECOND	SERIES.		
Double sun's	altitude lower	es of the limp.	Time	of chro	nometer.	Double a	ltitude: lower l		Time	of chro	nometer.
Deg. 34	min. 25	sec. 35	h.	min. 20	sec. 34.5	Deg.	min. 02	sec. 20	h.	min. 24	sec. 23.0
33	59	40	"	21	44.6	32	50	25	·	24	53.6
33	43	00		22	31.0	32	38	30		25	26.5
33	32	40		22	58.0	32	25	20		26	02.2
33	17	50		23	38.5	32	12	40		26	36.3

Index error = + 1 min. 20 sec.

RESULT OF CALCULATION.

1	Mean tin	ie.		Advanc	e.	Lo	ngitude	
h	min.	sec.	h.	min.	sec.	Deg.	min.	sec.
5	09	44	1	14	09.1	111	46	00

NOON HALT AT THE ENTRANCE OF THE BEAUTIFUL PASS WITH THE REMARKABLE ROCK.

Determination of latitude, Aug. 29, 1843—meridian altitudes of the sun.

OBSERVATIONS.

uble altitudes	of the s	un's lower limb.	Time	of chror	ometer.
Deg.	min.	sec.	h.	min.	sec.
Deg. 114	min. 02	50	1	18	23
1141	02	20		19	26

Index error = + 1 min. 20 sec.

True altitude.	Apparent time of transit.	Latitude.
Deg. min. sec.	h. min. sec.	Deg. min. sec.
57 17 16	1 18 54	42 07 18

NOON HALT ON A BRANCH OF ROSEAUX, OR REED RIVER.

Determination of latitude, August 30, 1843-meridian altitudes of the sun.

OBSERVATIONS.

Double altitudes	le altitudes of the sun's lower limb.		Time of chronometer.			
Deg.	min.	sec.	h.	min.	8ec	
Deg. 113	05	35	1	12	02	
113	05	30		12	41	
113	05	20		13	17	
113	05	20		13	53	

Index error = + 1 min. 22 sec.

RESULT OF CALCULATION.

True altitude.	' Apparent time of transit.	Latitude.
Deg. min. sec.	h. min. sec.	Deg. min. sec.
56 48 46	1 11 55	42 14 22

NOON HALT AT A SWAMPY PLACE, A LITTLE DISTANCE FROM ROSEAUX CREEK.

Determination of latitude, August 31, 1843—meridian altitudes of the sun.

OBSERVATIONS.

ou	ble altitudes	of the s	un's lower limb.	Time o	f chron	ometer.
	Deg.	min.	sec.	h.	min.	sec.
	Deg. 112	52	00	1	12	10
	112	51	15		13	07
	112	51	20		14	12
	112 .	. 50	50		15	21
	112	50	10		16	21
	112	49	35		17	29
	112	48	10		18	34
	112	46	50		19	54

Index error = + 1 min. 20 sec.

RESULT OF CALCULATION.

True altitude.	Apparent time of transit.	Latitude.
Deg. min. sec. 56 42 03	h. min. sec. 1 11 35	Deg. min. sec. 41 59 31

Detern

Double altitud

Deg. min. 41 39 41 25

Mean

h. 4

Deters

Do

True

Deg.

RIVER.

n altitudes of

ometer.

Latitude.

min. sec. 14 22

FROM ROSEAUX

altitudes of the

ometer.

Latitude.

. min. sec. 59 31

ENCAMPMENT ON THE ROSEAUX.

Determination of longitude, Sept. 1, 1843-altitudes of the sun.

OBSERVATIONS.

		FIRST	SÇRIES.					SECOND S	ERIES.		
	altitude lower	s of tho limb.	Time o	f chron	ometer.			es of the limb	Time o	f chron	ometer.
Deg.	min. 39	sec. 35	h. 5	min. 48	sec. 08.5	Deg.	min.	sec.	h.	min.	sec.
41 41 41 40	25 11 00 48	15 50 50 50		48 49 49 50	45.4 23.0 52.7 24.5	40 39	31 28	10 30	5	51 54	11.8 01.0

Index error = + 1 min. 25 sec.

RESULT OF CALCULATION.

Mean time.	Advance.	Longitude.
h. min. sec. 4 39 02	h. min. sec. 1 11 55.1	

Determination of latitude, Sept. 2, 1843—altitudes of Polaris.

OBSERVATION.

Double altitudes of Polaris.	Time of chronometer.
Deg. min. sec.	h. min. sec.
86 17 50	3 28 03 a. m.

Index error = -28 sec.

Deg. min. sec. h. min. s 43 07 39 2 16	

ENCAMPMENT ON BEAR RIVER, NEAR ITS MOUTH.

Determination of latitude, Sept. 2, 1843-altitudes of Polaris.

OBSERVATIONS.

Double altitudes of Polarie	Time of chronometer.
Deg. min. sec.	h. min. sec.
Deg. min. sec. 83 25 40	10 01 45
83 26 10	02 58
83 27 50	03 58
83 28 20	05 13
83 29 20	06 19

Index error = - 30 sec.

RESULT OF CALCULATION.

True altitude.	Mean time.	Latitude.
Deg. min. sec.	h. min. sec.	Deg. min. sec.
41 42 23	8 52 24	41 30 27

Determination of longitude, Sept. 2, 1813—altitudes of a Andromedæ.

OBSERVATIONS.

FIRST SERIES.						SECOND	SERIES.				
	altitue idrome	les of a	Time of chronometer.		Double altitudes of a Andromedæ.			Time of chronometer		ometer.	
Deg. 79 80 80	min. 37 19 43	sec. 40 10 40	<i>h</i> . 10	min. 24 25 27	sec. 04.0 53.5 03.0	Deg. 81 81 81	min. 08 31 48	sec. 20 10 20	h. 10	min. 28 29 29	sec. 06.0 06.5 52.5

Index error = +.1 min. 25 sec.

RESULT OF CALCULATION.

	1	Mean time.				Advan	ce.	Longitude.
,		min. 15		•	h.	min. 11	sec. 39.4	

Determination

Double

D 1

1

True altit

Deg. min 57 00

Determination

Observed t

h. min 10 54

Observed ti

h. min. 11 03

Observed ti

h. min. 12 00

ENCAMPMENT ON BEAR RIVER, NEAR ITS MOUTH. Determination of latitude, Sept. 2, 1843—meridian altitudes of a Aquilæ. OBSERVATIONS.

Polaris.

itude.

in. sec. 30 27

Andromedæ.

of chronometer.

min. sec. 28 06.0

29 29

itude.

06.5

Double altitudes of a Aquilæ.			Time	of chron	ometer.	
Deg.	min.	sec.	h.	min.	sec.	
113	59	50	10	14	15	
113	56	20		16	12	
113	55	10		17	32	
113	53	20		19	00	
113	50	40		20	18	

Index error = - 30 sec.

RESULT OF CALCULATION.

True altitude.	Apparent time of transit.	Latitude.
Deg. min. sec. 57 00 38	h. min. sec. 10 08 14	

Determination of longitude, September 2, 1843—emersion of Jupiter's third satellite.

Observed time.	Mean time.	Longitude.
h. min. sec. 10 51 56	h. min. sec. 9 43 14	•

Emersion of Jupiter's fourth satellite.

Observed time.	Mean time	e. Longitude.
h. min. s		sec.
1 03 5	9 51	47

Emersion of Jupiter's second satellite.

Observed time.	Mean time.	Longitude.
h. min. sec.	h. min. sec. 10 48 36.5	

ENCAMPMENT ON BEAR RIVER, NEAR ITS MOUTH. Determination of longitude, September 3, 1843—altitudes of the sun. OBSERVATIONS.

FIRST SERIES.					SECOND SERIES.						
Double altitudes of the sun's lower limb.		Time of chronometer.			Double altitudes of the sun's lower limb.			Time of chronometer.			
Deg.	min.	sec.	h.	min.	sec.	Deg.	min.	sec.	h.	min.	sec.
46	40 55	35 50	8	50 50	05.0 46.7	47	54 03	00 50	8	53	23.5
47	19	10		51	22.0	48	15	25		53 54	52,2 22,3
47	27	15		52	13.5	48	24	35		54	48.0
47	42	40		52	54.6	48	37	55		55	25.3

Index error = + 1 min. 25 sec.

RESULT OF CALCULATION.

Mean time.	Advance.	Longitude.			
h. min. sec. 7 41 27	h. min. sec. 1 11 28.6	Deg. min. sec.			

ENCAMPMENT AT THE MOUTH OF BEAR RIVER. Determination of latitude, Sept. 3, 1843—meridian altitudes of the sun. OBSERVATIONS.

Doub	le altitude	s of the	sun's lower limb.	Time of chronometer.				
	Deg.	min.	sec.	h.	min.	sec.		
	111	40	35	1	07	46		
	111	41	10		09	00		
	111	41	35		10	01		
	111	41	35		10	57		
	111	40	40		12	17		
	111	40	40		13	03		
	111	40	25		13	50		
	111	39	30		14	51		

Index error = + 1 min. 25 sec.

RESULT OF CALCULATION.

True altitude.	Apparent time of transit.	Latitude.
Deg. min. sec.	h. min. sec.	Deg. min. sec.
56 06 37	1 .10 39	41 30 17

Determination

Double al

Deg. .114 114 113 113

True altit

Deg. min. 57 00

Determinati

Double a

8

True altitu

Deg. min. 41 50

ENCAMPMENT AT THE MOUTH OF BEAR RIVER.

of the sun.

of chronometer.

gitude.

nin.

eter.

itude.

min. 30 sec. 17

es of the sun.

48.0 25.3

Determination of latitude, September 3, 1843-meridian altitudes of a Aquilæ.

OBSERVATIONS.

Double altitudes of a Aquilse.				Time	of chron	onieter.		
 Deg.	nin.	scc.		h.	min.	sec.		
.114	00	40		10	06	00		
114	00	20			07	15		
113	59	20	'		08	50		
113	57	15			10	57		
113	55	10			12	54	9	

Index error = + 1 min. 25 sec.

RESULT OF CALCULATION.

True altitude.	Apparent time of transit.	Latitude.
Deg. min. scc. 57 00 48	h. min. sec. 10 04 03	ориалия тобобот то до неврои отборба буг и избиланной и пинанали избила

Determination of latitude, September 3, 1843-altitudes of Polaris.

OBSERVATIONS.

Double altitudes of Polaris.			Time of chronometer.				
Deg.	min.	sec.	h.	min.	sec.		
$egin{array}{c} Deg. \ 83 \end{array}$	33	40	10	15	58		
83	41	15		17	29		
83	42	10		18	49		
83	43	00		20	00		
83	41	40		21	26		

Index error = + 1 min. 25 sec.

True altitude.	Mean time.	Latitude.
Deg. min. scc. 41 50 42	h. min. sec. 9 07 20	Deg. min. sec.

ENCAMPMENT AT THE MOUTH OF BEAR RIVER.

Determination of longitude, September 3, 1843-altitudes of Arcturus.

OBSERVATIONS.

Louble altitude	s of Arcturus.		Time of chronometer.					
Deg. mi	n. sec.		h.	min,	sec.			
Deg. mi 38 2	1 50		9	56	15.0			
37 4	8 20			57	47.0			
37 2	4 40			58	50 0			
36 5	6 20	1	10	00	05.5			
36 3	4 50			01	05.0			
36 0	0 50			02	39.0			

Index error = + 1 min. 25 sec.

RESULT OF CALCULATION.

Mean time.	Advance.	Longitude.
h. min. sec. 8 48 04	h. min. sec. 1 11 23.2	Deg. min. sec.

Emersion of Jupiter's first satellite.

Observed time.	Mean time.	Longitude.		
h. min. src. 9 37 40	h. min. sec. 8 26 16	Deg. min. sec.		

Mean longitude 112° 19' 30".

Determi

Double altitudes sun's lower lin

Mean t

min.

Determination

Double altitud

True alt

ENCAMPMENT ON WEBER'S FORK.

of Arcturus.

eter.

sec. 5.0 7.0 60 0 05.5 05.0

ngitude.

min. sec. 21 20

ngitude.

min. sec. 17 40 Determination of longitude, Sept. 7, 1843-altitudes of the sun.

OBSERVATIONS.

	PIRST SERIES.					SECOND SERIES.						
Double altitudes of the sun's lower limb.		Time of chronometer.			Double altitudes of the sun's lower limb.			Time of chronometer.				
Deg.	min.	sec.	h.	min.	sec.	Deg.	min.	arc.	h.	min.	sec.	
39	27 40	20 00	8.	31 31	25.0 59.2	40	30 40	10 20	8	34	13.4	
39	53	45		32	34.5	40	51	40		35	12.4	
40	09	00		33	16.0	41	03	25		35	44.3	
40	19	00		33	44:2	41	13	50		36	11.5	

Index error = + 1 min. 40 sec.

RESULT OF CALCULATION.

Mean time.	Advance.	Longitude.		
h. min. sec.	h. min. sec.	Deg. min. sec.		
7 25 22	1 08 32.4	112 06 43		

Determination of latitude, Sept. 7, 1843-meridian altitudes of the sun.

OBSERVATIONS.

ole altitudes of the sun's lower limb.		un's lower limb.	Time of chronometer.				
Deg.	min.	sec.	h.	min.	sec.		
109	09	10	1	02	54		
109	09	35		03	52		
109	09	30		05	53		
109	09	55		06	56		
109	09	30		08	03		
109	09	25		08	44		
109	08	55		09	2.3		
109	08	20		10	11		
109	07	50		11	02		
109	07	00	•	11	56		

Index error = + 1 min. 32 sec.

True altitude.	Apparent time of transit.	Latitude.		
Deg. min. sec. 54 51 01	h. min. sec. 1 06 14	Deg. min. sec. 41 15 50		

ENCAMPMENT ON WEBER'S FORK.

Determination of longitude, Sept. 7, 1843—altitudes of the sun. OBSERVATIONS.

		FIRST	SERIES.					SECOND	SERIES.		
Double sun's	altitude lower		Time o	f chron	ometer.	Double sun's	altitud lower		Time o	f chron	ometer
Deg.		sec.	h.	min.	sec.	Deg.		sec.	h.	min.	sec.
41 .	36	15	5	34	58.5	40	37	50	5	37	37.7
41	18	30		35	46.0	40	27	45		38	04.4
41	07	10		36	16.7	40	19	10		38	28.2
40	56	40		36	46.5	40	08	35		38	56.8
40	46	30		37	13.6	40	00	50		39	17.5

Index error = + 1 min. 32 sec.

RESULT OF CALCULATION.

Mean time.	Advance.	Longitude.
h. min. sec 4 29 06	h. min. sec. 1 08 14.4	

ENCAMPMENT ON WEBERS FORK, VERY NEAR THE MOUTH. Determination of longitude, Sept. 8, 1843—altitudes of the sun.

OBSERVATIONS.

	FIRST SERIES.							SECOND	SERIES,		
Double a	ltitude lower		Time	of chro	iometer.	Double sun's	altitud lower		Time o	of chroi	ometer
Deg. 44 43 43 43 43	min. 07 54 42 33 23	sec. 50 55 50 00 55	h 5	. min. 26 26 27 27 28	sec. 14.0 49.5 21.7 49.0 13.3	Deg. 43 43 42 42 42	min. 13 02 52 43	sec. 50 55 45 30	h. 5	min. 28 29 29 30 30	sec. 41.5 10.0 38.0 02.8 42.5

Index error = + 1 min. 40 sec.

RESULT OF CALCULATION.

Mean time.	Advance.	· Longitude.		
hmin. sec. 4 20 27	h. min. sec. 1 08 00.9	Deg. min. sec.		

ENC Determ

True

Deg.

Determina

Doub'e alti

True

Deg. 54

ENCAMPMENT ON WEBER'S FORK, VERY NEAR THE MOUTH.

Determination of latitude, September 8, 1843—altitudes of Polaris.

OBSERVATIONS.

Double alt	itudes o	f Polaris.	Time o	f chrone	ometer.	
Deg. 83	min.	Erc.	h.	min.	sec.	
83	12	10	10	04	02	
83	14	20		96	37	
83	15	30		08	24	
83	17	00		10	41	
- 83	18	20		12	42	

Index error = + 1 min. 40 sec.

RESULT OF CALCULATION.

True altitude.	Mean time.	Latitude,
Deg. min. sec.	h, min. scc. 9 00 35	Deg. min. sec.

ON THE ISLAND IN THE GREAT SALT LAKE.

Determination of latitude, Sept. 9, 1843—meridian altitudes of the sun.

OBSERVATIONS.

ltitudes	of the s	un's lower limb.	Time	of chio	nometer.
Deg.	min.	sec.	12.	min.	sec.
107	46	10	0	59	23
107	47	35	1	00	18
107	48	20		01	48
107	49	10		02	49
107	49	15		03	29
107	49	20		0.1	21
107	49	39		05	08
107	49	10		06	00
107	49	60		06	56
107	48	45		07	51
107	48	45		08	4.3
107	47	30		09	28
107	47	00		10	42
107	45	40		11	44

Index error = + 1 min. 40 sec.

RESULT OF CALCULATION.

True altitude.	Apparent time of transit.	Latitude.		
Deg. min. scc. 54 10 51	h. min. sec. 1 05 23	Deg. min. sec.		

26

....

Time of chronometer.

s of the sun.

h. min. sec. 5 37 37.7 38 04.4 38 28.2

38 28.2 38 56.8 39 17.5

Longitude.

E MOUTH.

s of the sun.

RIES.

lime of chronometer.

h. min. sec. 5 28 41.5 29 10.0 29 38.0 30 02.8 30 42.5

ongitude.

min. sec.

ON THE ISLAND IN THE GREAT SALT LAKE.

Determination of longitude, September 9, 1843—altitudes of Arcturus. OBSERVATIONS.

FIRST SERIES.								SECOND	SERIES.		
Double A	altitu rcturus		Time o	of chro	nometer.	Doubl A	e altitu rcturu		Time	of chro	nometer
Deg. 58 58 57 56 56	min. 58 05 29 53	sec. 50 10 40 40	h. 8	min. 33 36 37 39 40	scc. 53.0 18.5 50.5 29.6 54.0	Deg. 54 54 53 53 53	min. 53 22 59 28 49	scc. 50 50 00 00	h. 8	min. 44 46 47 48 50	sec. 47.0 04.6 09.2 33.0

Index error = + 1 min. 40 sec.

RESULT OF CALCULATION.

Mean time.	Advance.	Longitude.		
h. min. sec.	h. min. sec.	Deg. min. sec.		
7 34 29	1 08 02.6	112 21 05		

NOON HALT IN THE MUD.

Determination of latitude, Sept. 10, 1843—meridian altitudes of the sun. OBSERVATIONS.

Double altitudes	of the s	un's lower limb.	Time o	f chrone	meter.	
Deg.	min.	scc.	h.	min.	sec.	
Deg. 106	56	50	1	01	43	
106	57	20		02	55	
106	57	15		04	14	
106	56	50		05	24	
106	56	50		06	31	-
106	55	55		07	40	
106	54	10		10	04	
106	53	20		10	42	

Index error = 1 min. 46 sec.

RESULT OF CALCULATION.

True altitude.	Apparent time of transit.	Latitude.			
Deg. min. sec. 53 44 42	h. min. sec.	Deg. min. sec.			

Deter

Double altit

Detern

Double altitu

The daily 1 sconds.

ENCAMPMENT OF SEPTEMBER 7. Determination of time, September 11, 1843—altitudes of the sun. OBSERVATIONS.

es of Arcturus.

ime of chronometer.

47.0 04.6 09.2 33.0

h. min.

Longitude.

eg. min. sec. 12 21 05

nometer.

Latitude.

min.

sec.

itudes of the sun.

IES.

		FIRST S	ERIES.			SECOYD SERIES.						
	ltitude lower	s of the limb.	Time	of chro	nometer.	Double a	ltitude lower l		Time o	of chro	nometer	
Deg. 39	min. 19	sec.	h. 5	min. 32	sec. 05.6	· Deg.	min.	sec. 50	h. 5	min.	sec. 48.4	
39	05	20		32	41.5	38	03	50		35	26.7	
38	53	20		33	12.7	37	53	20		35	55.0	
38	40	50		33	45.5	37	43	10		36	22.5	
38	29	10		34	17.7	37	29	20		37	02.3	

Index error = + 1 min. 40 sec.

RESULT OF CALCULATION.

М	lean time	·.	1	·.			
h. 4	min. 28			h. 1	min. 05	sec. 59.1	

Determination of time, September 12, 1843—altitudes of the sun. OBSERVATIONS.

		FIRST	SERIES.			SECOND SERIES.					
	Oouble altitudes of the sun's lower limb.		Time of chronometer.			Double altitudes of the sun's lower limb.			Time of chronometer.		
Deg.	min.	sec.	h.	min.	86C.	Deg.	min.		h.	min.	suc.
48	50	40	8	59	39.5	49	42	00	9	10	59.4
49	63	45	9	00	14.0	49	50	00		02	22.0
49	14	20		00	43.2	49	57	50		02	44.6
41	23	00		01	06.4	50	08	00		03	12.4
49	32	40	}	01	34.5	50	17	35		93	40.3

Index error = + 1 min. 40 sec.

RESULT OF CALCULATION.

	Mean ti	me.	Advance.				
h.	min.	sec.	h.	min.	scc.		
7	56	02	1	05	41.7		

The daily losing rate of the chronemeter, obtained from the observations at this place, is 33.72

Determination of longitude, South of the Gar-A MAIN STATION OBSERVATIONS.

D	ouble alti	tudes of	a Aquilæ.		Time of chronometer			
	Degr.	min.	sec.		h.	min.	sec.	
	88	10	15		11	4!	40	
	87	52	50	-		42	35	
	87	32	30			43	42	
	87	07	40	1		4.5	07	
	86	48	00			46	08	

Index error == + 1 min. 40 sec.

RESULT OF CALCULATION.

Mean time.	Advance.	Longitude.

Immersion of a Arietis at the moon's bright limb.

	-		1					
Obs	served ti	me.	Longitude.					
h. 12	min. 30	86°. 43	h. 7	min. 31	sec. 16.5			

Emersion of \(\tau' \). Irietis.

Observed time.	Longitude				
h. min. sec.	h. min. sec.				
12 17 39	7 29 20,3				

To this station, as determined by the emersion of τ' Arietis, are referred, by chronometric differences, the longitudes from St. Vrain's fort to the Dalles of the Columbia.

ENCA Determ

Determ

Double altitu

10 4

N

IN STATON ENCA!

the state of the s

ENCAMPMENT ON BEAR RIVER, SOUTH OF THE GAP—A MAIN STATION.

Determination of longitude, September 13, 1843—ultitudes of a Lyra.

0	R	S	E	R	V	A	Т	I	0	N	s.
•	4,	-	-	•	•	- 1	•	•	.,	٠,	9.

Double altitudes of a Lyræ.								
	Deg.	min.	sec.		h.	min.	sec.	
	$rac{Deg}{80}$	49	sec. 00		12	31	49.5	
	80	06	20			33	51.5	
	79	12	00			36	27.0	

Index error = + 1 min. 40 sec.

RESULT OF CALCULATION.

•	Mean time.	Advance.	Longitude.

Determination of longitude, September 14, 1843—altitudes of the sun.

OBSERVATIONS.

		FIRST S	ERIES.		SECOND SERIES.						
	ititudes lower l	of the	Time of	of chro	nometer.		altitude lower	es of the limb.	Time o	of chro	n^ neter.
Deg.	min.	sec.	h.	min.	sec.	Deg.	min.	sec.	h.	min.	sec.
42	12	00	5	16	18.5	40	24	15	5	21	21.3
41	48	30		17	24.7	40	10	20		21	59.7
41	18	05		18	50.3	39	59	15		22	29.2
41	04	00		19	28.0	39	48	10	1	23	00.4
40	48	25		20	12.4	39	37	30	1	23	30.4

Index error == + 1 min. 39 sec.

RESULT OF CALCULATION.

Mean time.	Advance.	Longitude.
1		- Ada

ongitude.

neter

imb.

sec. 16.5

.

sec. 20.8

chronometric differ-

ENCAMPMENT ON ROSEAUX, OR REED RIVER.

Determination of longitude, September 15, 1843—altitudes of the sun. OBSERVATIONS.

		FIRST !	ERIES.					SECOND	SEEIES.		
Double a	ltitude lower l		Time o	f chron	ometer.		altitude lower	es of the limb.	Time o	f chron	ometer
Deg. 47 47 46 46	min. 31 15 02 48 25	sec. 25 00 30 00	h. 4 5	min, 58 59 00 00	sec. 54.5 39.2 14.0 55.0 59.5	Deg. 46 45 45 45 45	min. 05 50 39 18 01	sec. 10 30 20 10 50	h. 5	min. 02 03 04 05	9ec. 56.0 38.3 09.8 10.0 56.0

Index error = + 1 min. 38 sec.

RESULT OF CALCULATION.

1	Mean ti	me.	Advance.			Longitude.		
	min. 58		h. 1	min. 04		Deg.	min. sec.	

Determination of latitude, Sept. 15, 1843—meridian altitude of a Aquilx.

OBSERVATIONS.

Double a	Double altitudes of a Aquilæ.		Time o	of chrone	ometer.
Deg.	min.	sec.	h.	min.	sec.
112	22	30	9	01	20
112	24	10		03	21
112	26	40		05	01
112	28	40		08	45
112	27	40		10	01
112	28	30		11	07
112	27	20		13	26
112	26	10		14	52
112	24	40		16	08
113	22	30		17	31

Index error == + 1 min. 34 sec.

RESULT OF CALCULATION.

True altitude.	•	Apparen	t time o	of transit.	I	atitude.	
Deg. min. 56 15	s∈c. 20	h. 9	min. 08	ser. 51	Deg. 42	min. 13	sec. 26

Determ

-

__

Deg.

Determi

Double altitue sun's lowe

> >

h. 3

ENCAMPMENT ON ROSEAUX, OR REED RIVER.

Determination of latitude, September 15, 1843—altitudes of Polaris. OESERVATIONS.

Double altitudes of Polaris.		Time of chronometer.					
Deg.	min.	sec.	h.	min.	sec.		
Deg. 85	03	50	9	20	41		
85	05	20		22	09		
85	06	30		23	17		
85	07	00		24	48		
85	09	00		26	12		

Index error = + 1 min. 34 sec.

RESULT OF CALCULATION.

True altitude.	Mean time.	Latitude.
Deg. min. sec.	h. min. sec.	Deg. min. sec.
42 32 51	8 19 10	42 12 57

ENCAMPMENT ON PANNACK RIVER.

Determination of longitude, September 17, 1843—altitudes of the sun. OBSERVATIONS.

		FIRST	BERIES.					SECOND	SERIES.		
	altitude lower	es of the limb.	Time of	f chron	ometer.		altitud lower	es of the limb.	Time o	f chron	ometer
Deg.	min.	sec.	h.	min.	sec.	Deg.	min.	sec.	h.	min.	sec.
47	20	40	4	54	22.0	46	23	00	4	57	07.4
47	07	50		54	58.3	46	12	20		57	39.4
46	56	20		55	32.5	45	59	10		58	15.6
46	46	50		55	58.2	45	48	00		58	48.0
46	38	15		56	22.0						

Index error = + 1 min. 35 sec.

RESULT OF CALCULATION.

Mean time.	Advance.	Longitude.
h. min. sec. 3 52 28	h. min. sec.	Deg. min. sec. 112 29 52

IR.

udes of the sun.

EIES.

Time of chronometer.

h. min. sec. 5 02 56.0 03 38.3 04 09.8 05 10.0 05 56.0

Longitude.

g. min. sec. 2 15 04

tude of a Aquilæ.

nometer.

Latitude.

min. sec. 13 26

ENCAMPMENT ON PANNACK RIVER.

Determination of latitude, Sept. 17, 1843—altitudes of Polaris.

OBSERVATIONS.

-	ometer.	f chrono	Time of	f Polaris.	itudes o	Double alt
	sec.	min.	h.	sec.	min.	Deg.
	53	34	8	30	37	85
	01	36		20	38	85
	28	37		40	38	85
	43	38		30	39	85
	53	39		10	41	85
	29	41		00	41	85
	57	42		10	43	85
-	55	43		15	44	85
	54	44		20	45	85
	31	46		00	46	85

Index error = + 1 min. 36 sec.

RESULT OF CALCULATION.

True altitude.	Mean time.	Latitude.
Deg. min. sec. 42 50 30	h. min. sec. 7 36 37	Deg. min. sec. 42 44 25

Determination of latitude, Sept. 17, 1843—meridian altitudes of a Aquilæ. OBSERVATIONS.

Double alt	itudes of	a Aquilæ.	Time o	f chron	ometer.
Deg.	min.	sec.	h.	min.	sec.
111	12	50	8	49	41
111	17	50		51	41
111	21	20	· ·	54	18
111	22	10		55	40
111	23	50		57	10
111	25	20	9	00	08
111	26	00		02	33
111	25	15		04	06
111	25	10		05	34
111	24	00		07	13
111	21	55		08	59

Index error = + 1 min. 36 sec.

RESULT OF CALCULATION.

True altitude.	Apparent time of transit.	Latitude.
Deg. min. sec. 55 42 02	h. min. sec. 9 01 41	Deg. min. sec. 42 44 45

Determin

_

h. 1

Obse

ENCAMPMENT ON PANNACK RIVER.

Determination of longitude, September 18, 1843-altitudes of a Lyrae.

OBSERVATIONS.

Double alt	itudes o	î a Lyræ.	Time	of chrone	ometer.	
Deg.	min.	sec.	h.	min.	sec.	
Deg. .55 .55	51	30	1	31	44.0 a. m.	
55	23	20		33	05,2	
54	53	20		31	40.0	**
54	26	30		36	00.4	
53	52	10		37	54.0	
53	32	50		39	22.0	

Index error = + 1 min. 39 sec.

RESULT OF CALCULATION.

Mean time.	Advance.	Longitude.
h. min. sec. 0 31 15	h. min. sec. 1 04 12.8	

Emersion of Jupiter's first satellite.

Observed time.	Mean time.	Longitude.
h. min. sec.	h. min. sec.	Deg. min. sec 112 32 21
1 20 • 21	0 16 08	119 39

s of Polaris.

nometer.

Latitude.

tudes of a Aquilæ.

nometer.

Latitude.

min. sec. 44 45

AT FORT HALL.

Determination of longitude, September 21, 1843—altitudes of the sun.

OBSERVATIONS.

FIRST SERIES.						SECOND	SERIES.				
	altitud lower	es of the limb.	Time o	f chron	ometer.	Double sun's	altitude lower	es of the limb.	Time	of chro	nometer
Deg. 56 56 57 57	min. 29 40 51 01	sec. 00 00 50 35	h. 9	min. 34 34 35 36	sec. 22.0 55.5 31.4 01.2 21.4	Deg. 57 57 57 57	min. 16 24 31 39 47	sec. 00 00 10 10	h. 9	min. 36 37 37 37 38	sec. 47.2 11.0 34.3 59.4 24.3

Index error = + 1 min. 37 sec.

RESULT OF CALCULATION.

Mean time.	Advance.	Longitude.
h. min. sec.	h. min. sec.	Deg. min. sec.
8 34 20	1 02 11.5	112 29 54

Determin

Double al

Tru

17 47

AT FORT HALL.

Determination of latitude, September 21, 1843—meridian altitudes of the sun.

OBSERVATIONS.

itudes of the sun.

Time of chronometer.

min. sec. 36 47.2 37 11.0 37 34.3 37 59.4 38 24.3

Longitude.


Deg. min. sec. 12 29 54

SERIES.

ouble altitudes	of the s	un's lower limb.	Time	of chron	ometer.	
Deg.	min.	sec.	h.	min.	sec.	
94	.45	00	.0	43	26	
.04	45	55		44	04	
,94	47	20		41	52	
.94	.47	50		45	37	
.94	.48	20		46	.08	
94	49	30		46	51	
.94	50	00		47	.25	
94	51	00		48	.02	
94	51	20		48	40	
.94	52	00		.49	33	
94	53	40		51	26	
94	53	30		51	58	
94	53	40		52	31	
94	54	20		53	12	
94	54	00		- 53	50	
94	54	10		54	45	
94	53	55		55	21	
94	53	55		56	12	
94	54	. 00	`	56	43	
94	53	40		57	21	
94	53	00		58	52	
94	52	25		59	31	
94	51	45	1	00	29	
94	51	20		01	09	
94	50	50		.01	. 58	
94	49	40		02	45	
94	48	50		03	35	
94	47	50		04	13	

Index error = + 1 min. 37 sec.

True altitude.	Apparent time of transit.	Latitude.		
Deg. min. sec.	h. min. sec.	Deg. min. sec.		
47 43 08	0 55 11	43 01 30		



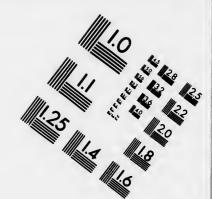
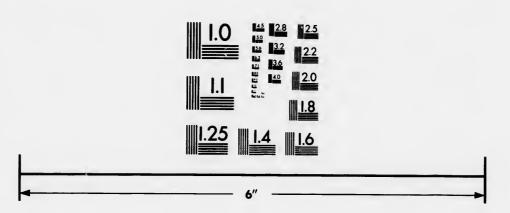


IMAGE EVALUATION TEST TARGET (MT-3)




STAND STAND

Photographic Sciences Corporation

23 WEST MAIN STREET WEBSTER, N.Y. 14580 (716) 872-4503

STATE OF THE STATE



ENCAMPMENT ON SNAKE RIVER, ABOVE THE AMERICAN FALLS.

Determination of latitude, September 24, 1843—meridian altitudes of the sun.

OBSERVATIONS.

puble altitudes of the sun's lower limb.		un's lower limb.	Time	of chron	ometer.
Deg.	min.	sec.	h.	min.	sec.
92	57	05	0	45	34.0
92	57	50		46	26
92	58	25		47	19
92	59	15		48	24
93	00	10		49	28
93	00	10		50	21
93	00	15		51	12
93	00	50		52	14
93	00	35		53	04
93	00	30		53	58
92	59	40		55	04
93	00	05		55	51
92	59	40		56	36
92	59	20		57	21
92	58	30		58	09
92	57	50		59	02

Index error = + 1 min. 47 sec.

RESULT OF CALCULATION.

True central altitude.	Apparent time of transit.	Latitude.
Deg. min. sec.	h. min. sec.	Deg. min. sec.
46 46 22	0 53 00	42 48 02

ENCA

Determin

Double altitud sun's lower

> > Mea

Determina

Doub

1

True a

0eg. min 55 40 RICAN FALLS.

ridian altitudes of

ronometer.	
sec.	
34.0	
26	
19	
24	
28	
21	
12	
14	
04	
58	
04	
51	
36	
21	
09	
02	
	sec. 34.0 26 19 24 28 21 12 14 04 55 8 04 51 36 21 09

La	titude.	
Deg.	min.	sec.
42	48	02

ENCAMPMENT ON SNAKE RIVER, ABOVE THE AMERICAN FALLS.

Determination of longitude, September 24, 1843—altitudes of the sun.

OBSERVATIONS.

	FIRST S	eries.					SECOND	SERIES.		
Double altitudes sun's lower l	of the	Time	of chro	iometer.	Double a	iltitude lower		Time	of chroi	nomete:
Deg. min. 35 07 31 52 34 39 34 25 34 00	scc. 50 00 25 00 25	h. 5	miu. 12 13 13 14 15	sec. 22.8 06.4 44.5 24.0 36.0	Deg. 33 33 33 33 32	min. 46 27 10 00 47	sec. 50 20 40 50 00	h. 5	min. 16 17 17 18 19	sec. 13.4 08.0 56.5 26.0 04.2

Index error = + 1 min. 47 sec.

RESULT OF CALCULATION.

?	Mean tim	e.		Advance	е.	I	ongitude.
h. 4	min. 14	scc. 58	h. 1	min. 00	scc. 50.7	$D_{\ell}g$.	min. sec.

Idermination of latitude, September 24, 1843.—meridian altitudes of a Aquila.

OBSERVATIONS.

Double alt	itudes o	f a Aquilæ.		Time of chron	iometer.
$D\epsilon g$.	min.	ecc.		h. min.	sec.
111	18	10		8 25	21
111	19	20		26	50
111	20	25		23	28
111	20	50		30	14
111	20	20	1	32	03
111	20	20		34	05
111	18	20		35	24
111	17	50		36	37
111	16	00		38	43

Index error = + 1 min. 45 sec.

True altitude.	Apparent time of transit.	Latitude.
Deg. min. sec. 55 40 41	h. min. sec. 8 30 08	Deg. min. ses. 42 47 05

ENCAMPMENT ON SNAKE RIVER, ABOVE THE AMERICAN FALLS. Determination of latitude, September 24, 1843—altitudes of Polaris. OBSERVATIONS.

Determa

Tru

Determina

Double

Mean

Double altitudes of Polari	Time of chronometer.
Deg. min. sec.	h. min. sec.
$egin{array}{lll} Deg. & \emph{min.} & \emph{sec.} \ 86 & 16 & 00 \end{array}$	8 46 21
86 17 20	48 22
86 18 20	49 35
86 19 40	51 49
86 21 40	54 11

Index error = + 1 min. 45 sec.

RESULT OF CALCULATION.

True altitude.	Mean time.	Latitude.
Deg. min. sec.	h. min. sec,	Deg. min. sec.
43 09 08	7 49 19	42 47 05

NOON HALT ON SNAKE RIVER.

Determination of latitude, Sept. 28, 1843-meridian altitudes of the sun.

OBSERVATIONS.

uble altitud	es of the s	un's lower limb.	Time o	of chrone	meter.
1)eg 89	. min.	sec.	h.	min.	sec.
89	42	50	0	55	08
89	43	15		55	56
89	43	00		56	40
89	42	40		57	15
69	42	10		57	56
89	41	50		58	32
89	41	10		59	17
89	40	00	1	00	12
89	37	45		02	00
89	35	20		03	41

Index error = + 1 min. 45 sec.

True central altitude.	Apparent time of transit,	Latitude.
Deg. min. sec.	h. min. sec.	Deg. min. eec.
45 07 24	0 54 26	42 29 56

ENCAMPMENT ON ROCK CREEK OF SNAKE RIVER.

Determination of latitude, September 29, 1843—altitudes of Polaris.

OBSERVATIONS.

ouble al	titudes	of Polaris.	Time	of ehron	ometer.
Deg.	min.	scc.	h.	min.	sec.
Deg. 86	05	40	9	09	53
86	07	10		11	27
86	08	00		12	25
86	08	50		13	22
86	10	40		14	42
86	10	40		15	44
86	11	25		16	50
86	13	50		18	43
86	13	50		19	52
86	15	10		21	31

Index error = + 1 min. 45 sec.

RESULT OF CALCULATION.

True altitude.	Mean time.	Latitude.		
Deg. min. sec.	h. min. sec.	Deg. min. sec.		
43 05 06	8 11 40	42 26 21		

Intermination of longitude, Sept. 29, 1843—altitudes of a Andromedæ.

OBSERVATIONS.

Double altitudes of a Andromedæ.			7	lime	of chron	iometer.
Dcg.	min.	scc.		h.	min.	sec.
$\frac{Dcg}{100}$	16	10		9	25	33
100	45	40			26	53
101	17	50			28	21

Index error $= + 1 \min. 45 \text{ sec.}$

RESULT OF CALCULATION.

Mean time.	Advance.	Longitude
h. min. sec. 8 23 08	h. min. sec. 1 03 47.0	

ICAN FALLS.

udes of Polaris.

Latitude.

Deg. min. sec. 42 47 05

ltitudes of the sun.

ronometer.

Latitude.

eg. min. ecc.

416

ENCAI Deter

ENCAMP

Deter

Do

ENCAMPMENT ON SNAKE RIVER, OPPOSITE TO THE RIVER SPRINGS.

Determination of longitude, September 30, 1843—altitudes of the sun.

OBSERVATIONS.

ouble altitud:	s of the	sun's lower limb.	Time	n of chro	nometer.
$D\epsilon g$.	min.	8°C.	h.	min.	sec.
$rac{D \epsilon \mathbf{g}}{25}.$	30	00	8	14	58.7
25	57	50		16	16 0
26	15	40		17	07.0
27	08	30		19	39.0
27	46	00		21	24.5

Index error = + 1 min. 45 sec.

RESULT OF CALCULATION.

	Mean tin	ne.		Advanc	e.		Lo	ngitude.	
h. 7	min. 14	sec. 16	h. 1	min. 03	sec. 37.3	. 1	Deg. 114	min. 25	sec.

Determination of latitude, September 30, 1843—altitudes of Polaris.

OBSERVATIONS.

Double al	titudes o	f Polaris.		Time	e of chro	mometer.
Deg.	min.	sec.		h.	min.	sec.
86	58	40		9	48	23
87	00	25			49	55
87	0.0	50	-		51	01
87	01	50			52	33
87	02	30			53	42
87	03	20			55	02
87	04	00			56	02
87	05	25			57	23
87	05	20			58	27
87	07	30		10	00	57

Index error = + 1 min. 40 sec.

True altitude.	Mean time.	Latitude.
Deg. min. s	h. min. sec.	Deg. min. sec.
43 31 1	8 49 51	42 38 44

IVER SPRINGS.

tudes of the sun.

8ec. 58.7 16 0 07.0 39.0 24.5

eg. min. sec. 14 25 04

Longitude.

tudes of Polaris.

Latitude.

leg. min. sec.
12 38 44

ENCAMPMENT ON SNAKE RIVER, OPPOSITE TO THE RIVER SPRINGS.

Determination of longitude, Sept. 30, 1843—altitudes of a Lyraz Observations.

Double al	titudes c	of a Lyræ.	Time	of chron	ometer.
$D_{\ell}g$.	min.	sec.	h.	min.	sec.
101	39	00	10	27	50.5
101	02	20		29	31.5
100	36	10		30	45.4

Index error = + 1 min. 40 sec.

RESULT OF CALCULATION.

Mean time.	Advance.	Longitude.
h. min. sec. 9 24 52	h. min. sec. 1 04 30.8	

ENCAMPMENT ON SNAKE RIVER, TWO MILES BELOW FISHING FALLS.

Determination of latitude, October 1, 1843—altitudes of Polaris.

OBSERVATIONS.

Double al	titudes	of Polaris.	Time o	of chrone	ometer.
Deg.	min.	sec.	h.	min.	sec.
87	20	40	10	13	44
87	21	10		15	05
87	22	40		16	48
87	23	10		18	20
87	24	20		19	24
87	25	10		21	06
87	26	00		22	28
87	26	40	4	23	27
87	27	30		24	42
87	27	50		25	42

Index error = + 1 min. 30 sec.

True altitude.	Mean time.	Latitude.
Deg. min. sec.	h. min. sec.	Deg. min. sec.
43 42 00	9 15 28	42 40 11

ENCAMPMENT ON SNAKE RIVER, TWO MILES BELOW FISHING FALLS.

Determination of longitude, October 1, 1843—altitudes of a Lyrx.

OBSERVATIONS.

Dete

Doubl

ENCAME

Dete

FIRST	series.	SECOND	SERIES.
Double altitudes of a Lyræ.	Time of chronometer.	Double altitudes of a Lyre.	Time of chronometer
Deg. min. sec. 99 21 30 98 56 00 98 35 20 98 18 10 97 58 30	h. min. sec. 10 30 24.0 31 36.0 32 33.0 33 23.0 34 15.4	Deg. min. sec. 97 28 15 97 06 30 96 43 50 96 27 20 95 50 50	h. min. sec. 10 35 42.0 36 42.6 37 45.0 38 31.0 40 14.0

Index error = + 1 min. 30 sec. RESULT OF CALCULATION.

Mean time.	Advance.	Longitude.			
h. min. sec. 9 30 29	h. min. sec. 1 04 37.7	Deg. min. sec.			

ENCAMPMENT ON SNAKE RIVER. Determination of latitude, October 2, 1843—altitudes of Polaris. OBSERVATIONS.

Double al	titudes c	of Polaris.	Time of	of chrono	ometer.
Deg.	min.	sec.	h.	min.	sec.
87	56	10	10	25	48
87	57	40		27	28
87	58	10		28	38
87	59	10		29	47
87	59	25		31	03
88	01	05		32	37
88	01	00		33	43
88	01	30		35	08
88	02	50		36	28
88	03	20		37	39

Thermometer 50°.

Index error = + 1 min. 30 sec.

RESULT OF CALCULATION.

•	True altitude.	Mean time.	Latitude.
Jan es State	Deg. min. sec.	h. min. sec.	Deg. min. see.
	13 59 46	9 26 35	42 53 40

ishing falls. les of a Lyrx.

·	f almon	
inie o	1 CHIONG	ometer
h.	min.	sec.
h. 10	min. 35	sec. 42.0
	35	42.0
	35 36	42.0 42.6

Lo	ngitude).	
eg.	min.	sec.	
I 14	35	12	

des of Polaris.

ronometer.

		-
n.	sec.	
5	48	
7	28	
8	38	
9	47	
1	03	
	37	
2 3	43	
5	08	
6	28	
7	39	

Latitude.								
Deg.	min. 53	see. 40						

ENCAMPMENT ON SNAKE RIVER. Determination of longitude, October 2, 1843—altitudes of a Lyræ. OBSERVATIONS.

PINST SERIES.								SECOND	SERIES.		
Dou	ble alti	tudes of	Time	of chro	nometer.	Double	altitue Lyres		Time	of chro	onometer.
Deg.	min.	sec.	h.	min.	sec.	Deg.	min.	sec.	h.	min.	sec.
92	50	15	10	45	28.4	90	53	40	10	51	09.5
92	26	20		46	49.0	90	29	40		52	19 0
91	59	40		48 '	07.0	90	06	20	1	53	24.7
91	36	30		49	10.0	89	46	15		54	22.0
91	16	50		50	05.3	89	22	00		55	31.0

Thermometer 48°.5.

Index error == +1 min. 30 sec.

RESULT OF CALCULATION.

Mean time.		Advance.			Longitude.			
h.	min.	sec.	h.	min.	sec.	Deg.	min.	sec.
9	45	23	1	05	15.3	114	53	8ec.

ENCAMPMENT AT THE FORD WHERE THE ROAD CROSSES SNAKE RIVER. Determination of latitude, October 3, 1843—altitudes of Polaris. OBSERVATIONS.

Double al	titudes (of Polaris.	Time of chronometer.				
Deg.	min.	sec.	h.	min.	sec.		
87	50	10	10	04	19		
87	51	50		05	52		
87	52	50		07	14		
87	53	50		09	03		
87	54	10		10	31		
87	55	20		11	58		
87	56	45		13	38		
87	57	30		15	24		
87	58	30		17	08		
87	59	25		18	54		

Index error = + 1 min. 30 sec.

True altitude.	Mean time.	Latitude.
Deg. min. sec. 43 57 15	h. min. sec. 9 05 57	Deg. min. sec. 42 55 58

ENCAMPMENT AT THE FORD WHERE THE ROAD CROSSES SNAKE RIVER.

Determination of longitude, October 3, 1843-altitudes of a Lyra.

Del

Double lower lin

Determ

OBSERVATIONS.

FIRST SERIES.								SECOND	SERIES.		
Double	altitud a Lyra		Time o	of chroi	someter.		e altitu Lyræ		Time o	of chro	nometer
Deg. 95	min. 05	sec.	h.	min. 35	sec. 43 4	Deg.	min. 56	sec. 45	h.	min.	sec.
94	39	30	10	36	51.3	92	30	30	10	42	42.0 58.0
94	12	10		38	12.0	92	05	10		44	10.4
93	50	50		39	11.0	91	41	00		45	17.0
93	24	50		40	24.5	91	11	50		46	39.0

Index error = + 1 min. 30 sec.

RESULT OF CALCULATION.

	Mean tim	2.		Advance		L	ongitude	
h. 9	min. 35	sec. 38.29	h. 1	min. 05	sec. 28.9	Deg. 115	min.	80c.

Emersion of the first satellite of Jupiter.

Observed time.	Advance.	Longitude.
h. min. sec. 11 30 42	h. min. sec. . 1 05 30.3	Deg. min. sec.

SNAKE RIVER.

es of a Lyra.

7 ****

me of chronometer.

h. min. sec. 10 41 42.0 42 58.0 44 10.4 45 17.0 46 39.0

Longitude.

min. sec. 46

Longitude.

. min. sec. 5 19 24

ENCAMPMENT ON BIG WOOD RIVER, OR RIVIÈRE BOISÉE.

Determination of longitude, October 7, 1843—altitudes of the sun.

OBSERVATIONS.

		FIRST	SERIES.					SECOND	SERIES	•	
		es of the hosun.	Time	of chro	nometer.	Double a lower lin			Time	of chro	nometer
Deg.	min.	scc.	h.	min.	sec.	Deg.	min.		h.	min.	sec.
36	22	55	4	46	24.0	35	28	50	4	49	11.0
36	10	00		47	03.6	35	20	35		49	36.8
36	01	05		47	31.0	35	02	00	1	50	35.3
35	48	20		48	08.7	34	53	30		51	00.5
35	39	25		48	37.8	34	45	20		51	25.0

Index error = + 1 min. 30 sec.

RESULT OF CALCULATION.

Mean time.	Advance.	Longitude.
h. min. sec.	h. min. sec.	Deg. min. sec.
3 42 14	1 06 42.3	115 54 46

Determination of latitude, October 7, 1843—altitudes of Polaris, (with the sextant.)

OBSERVATIONS.

Double alt	itudes of	Polaris.	Tim	e of chro	onometer.
Deg.	min.	sec.	h.	min.	sec.
Deg. 88	21	40	8	38	54
88	22	30		40	49
88	24	20		42	49
88	25	25		44	14
88	26	40		45	15

Index error = + 1 min. 30 sec.

True altitude.	Mean time.	Latitude.
Deg. min. sec.	h. min. sec.	Deg. min. sec 43 35 33
Deg. min. sec. 44 11 49	7 35 48	Deg. min. 8

ENCAMPMENT ON BIG WOOD RIVER, OR RIVIÈRE BOISÉE.

Determination of latitude, October 7, 1843—altitudes of Polaris, (with the circle.)

OBSERVATIONS.

Circ	le readir	ngs.	Time	of chro	nometer.
Deg.	min.	sec.	h.	min.	sec.
664	38	20	8	57	19
177	17	20	9	02	33
104	03	30		07	35
354	52	20		10	58
281	43	40		13	51
532	33	00		19	26

RESULT OF CALCULATION.

True altitude.	Mean time.	Latitude.
Deg. min. sec.	h. min. sec. 8 02 01	Deg. min. sec. 43 35 08

Mean latitude 43 deg. 35 min. 21 sec.

SECOND ENCAMPMENT ON BIG WOOD RIVER.

Determination of latitude, October 8, 1843—altitudes of Polaris, (with the sextant.)

OBSERVATIONS.

Double alt	itudea o	f Polaris.		Time	of chro	nometer.
Deg. 88	min.	sec.		h.	min.	sec.
88	35	50		8	40	39
88	37	00	1		42	24
88	38	20			43	36
88	39	40			46	58
88	41	10			48	17
88	42	10			49	27
88	43	20			50	45
88	44	40			52	41
88	46	10			54	05
88	46	20	1		55	42

Index error = + 1 min. 30 sec. Thermometer 50°.

True altitude.	· Mean time.	Latitude.
Deg. min. sec.	h. min. sec.	Deg. min. sec.
44 20 29	7 40 34	43 51 05

OISÉE.

Polaris, (with

meter.

Latitude.

g. min. sec. 3 35 08

f Polaris, (with

ometer.

Latitude.

min. 51 sec. 05

SECOND ENCAMPMENT ON BIG WOOD RIVER.

Altitudes of Polaris, (with the circle,) October 8, 1843.

Circl	e readin	gn.	Time o	f chrone	ometer.	
 Deg.	min.	sec.	h. 9	min.	sec. 25	
177	49	50		09	28	
				12	03	
355	52	20		14	08	
				15	29	
533	55	40		17	05	
				19	12	
712	06	20		20	38	
			1	23	45	
170	17	30	1	26	44	

RESULT OF CALCULATION.

Tru	e altitud	e.	1	Mean tir	ne.	L	atitude.	
Deg.	min. 29	sec. 53	k. 8	min. 08	sec. 26	Deg.	min.	#6c.

Mean latitude 43 deg. 40 min. 53 sec.

SECOND ENCAMPMENT ON BIG WOOD RIVER.

Determin

Petermination of longitude, October 8, 1843-allitude of a Lyra.

OBSERVATIONS.

Double altitude of a Lyræ.	Time of chronometer.	Double altitude of a Lyræ.	Time of chronometer.
Deg. min. sec.	h. min. sec. 9 34 06	Deg. min. sec. 95 54 90 interrup ed by	h. min. sec. 10 17 09.5 clouds.

Thermometer 47°.5.

Determination of congitude—altitudes of a Aquilæ.

OBSERVATIONS.

Double a	Double altitudes of a Aquilæ.				Time of chronometer.		
De	g. min.	sec.		h.	min.	sec.	
De 8	5 31	00		10	24	05.0	
86	12	20			25	04.4	
7	52	20			26	09.0	

Index error = + 1 min. 30 sec.

Mean time.	Advance.	Longitude.	
h. min. sec.	h. min. sec.	Deg. min. sec.	
9 17 16	1 07 49.7	116 22 40	

VER.

ude of a Lyra.

Time of chronometer.

h. min. sec. 10 17 09.5 clouds.

Aquilæ.

ronometer.

sec. 05.0 04.4 09.0

Longitude.

Deg. min. sec. 116 22 40

AT FORT BOISEE.

Determination of latitude, October 10, 1843—altitudes of Polaris, (with the sextant.)

OBSERVATIONS.

Double altitudes of Polaris.		Time of	of chrone	ometer.	
Deg. n	nin. sec.	h.	min.	sec.	
Deg. n	17 40	9	10	55	
89	18 30		12	07	
89	19 50		13	55	
89	21 20		15	48	
89	22 20		17	22	
89	23 10		18	28	79
	34 20		19	56	
	25 30		22	14	
	27 00		23	57	
	27 50		25	15	

Index error = + 1 min. 30 sec.

RESULT OF CALCULATION.

True altitude.	Mean time.	Latitude.
Deg. min. sec.	h. min. sec.	Deg. min. sec.
44 41 09	8 09 44	43 48 54

Altitudes of Polaris, (with the circle,) October 10, 1843.

OBSERVATIONS.

Circle readings.			Time of chronometer.			
 Deg.	min.	sec.	h.	min.	sec.	
_			9	40	22	
179	27	40		42	42	
				44	55	
359	01	30		45	55	
		**		47	50	
538	28	00		49	13	
900	-0	••		51	50	
713	00	50	i	56	05	
	00	•		58	02	
100	00	00		59	52	
177	39	20		อย	02	
					_	

Thermometer 50°.

RESULT OF CALCULATION.

True altitude.	Mean time.	Latitude.	
Deg. min. sec.	h. min. sec.	Deg. min. sec.	
44 51 59	8 41 26	43 49 51	

Mean latitude 43 deg. 49 min. 22 sec.

AT FORT BOISÉE.

Determination of longitude, October 10, 1843—altitudes of a Lyræ. OBSERVATIONS.

	PIRST SERIES.							SECOND	SERIES.	. =	
Double	altitu Lyræ.		Time	of chro	nometer.	Double	altitu Lyræ.		Time	of chron	nometer.
Deg. 94 94 93 93	min. 32 02 44 24	sec. 20 50 40	h. 10	min. 13 15 16 16	sec. 44.0 07.5 00.0 58.0	Dεg. 92 92 91 91	min. 34 15 57 37	sec. 00 50 30 40	h. 10	min. 19 20 21 22	sec. 21.0 12.7 05.0 02.0
92	56	00		18	16.6	91	19	40		22	52.7

Index error = +1 min. 30 sec.

RESULT OF CALCULATION.

Mean time.	Advance.	Longitude.		
h. min. sec. 9 10 17	h. min. sec. 1 08 16.8	Deg. min. sec.		

Emersion of Jupiter's first satellite.

Jupiter about 10° high; moon bright; night very clear; the planet a little yellow, with a mist of the horizon; observation good.

Observed	time.	Mean time.			Longitude.
h. min. 1 23	sec. 12 a. m.	<i>h</i> . 0	min. 14	sec. 59.6 a. m.	

ENCAMPMENT ON SNAKE RIVER, BELOW BIRCH CREEK.

Determination of longitude, October 12, 1843—emersion of the first satellite of Jupiter.

RESULT OF CALCULATION.

Observed time.	Mean time.	Longitude.		
h. min. sec.	h. min. sec.	Deg. min. sec.		
7 50 23	6 42 25.1	117 10 19		

EN Delermi

Dou

True

Determin

Double altit

min.
02
36

a Lyra

Me

h. 9 itudes of a Lyræ.

D	SERIES.						
	Time	of chro	nometer.				
	h.	min.	sec.				
	10	19	21.0				
		20	12.7				
		21	05.0				
		22	02.0				
1		22	52.7				

Longitude.						
Deg.	min.	sec.				
116	47	00				

ttle yellow, with a mist of

Longitude.						

CH CREEK.

Crsion of the first

Longitude.							
Deg.	min.	sec.					

ENCAMPMENT ON SNAKE RIVER, BELOW BIRCH CREEK.

Determination of latitude, October 12, 1843—altitudes of Polaris.

OBSERVATIONS.

Double al	titudes of	f Polaris.	Time	of chron	ometer.
Deg.	min.	sec.	h.	min.	· sec.
90	11	40	8	56	58
90	12	10		58	19
90	13	50		59	ออ
90	14	00	9	01	05
90	15	15		02	09
90	16	30		03	41
90	17	20		05	28
90	17	50		06	54
90	19	20		08	35
90	20	50		10	31

Index error = + 1 min. 28 sec.

RESULT OF CALCULATION.

True altitude.	Mean time.	Latitude.		
Deg. min. sec. 45 07 42	Deg. min. sec. 7 55 25	Deg. min. sec. 44 17 36		

Determination of longitude, October 12, 1843—altitudes of a Lyræ.

OBSERVATIONS.

		FIRST	SERIES.					SECON	D SERIES	ı.	
	e altitu a Lyræ.		Time	of chro	nometer.		le altitu Lyræ.		Time	of chre	onome ter.
Deg. 87 86 86 85	min. 02 36 14 52 34	sec. 00 10 30 50	h. 10	min. 27 29 30 31	sec. 47.0 01.7 04.0 07.3	Deg. 85 84 84 84 84	min. 17 59 42 23 06	sec. 30 25* 00 40 20	h. 10	min. 32 33 34 35 36	sec. 49.5 41.0 34.0 26.0 16.0

Thermometer 40°.

Index error = + 1 min. 28 sec.

Mean time.	Advance.	Longitude.
h. min. sec. 9 24 22	h. min. sec. 1 07 55.1	

Determination of latitude, October 14, 1843—altitudes of Polaris. OBSERVATIONS.

Double altit	udes of	Polaris.	Time	of chron	ometer.
Deg.	min.	sec.	h.	min.	sec.
91	07	10	9	13	21
91	08	45		15	22
'91	09	50		17	03
91	10	50		18	13
91	11	20		19	13
91	11	45		20	17
91	13	10		21	47
91	13	30		22	44
91	14	40		23	41
91	15	40		25	00

Index error = + 1 min. 28 sec.
RESULT OF CALCULATION.

True altitude.	Mean time.	Latitude.			
Deg. min. sec.	h. min. sec.	Deg. min. sec.			
45 35 37	8 11 58	44 37 34			

Determination of longitude, October 14, 1843—allitudes of a Aquilæ. OBSERVATIONS.

		FIRST	SERIES.					SECOND	SERIES.		
	e altitu Aquila		"ime o	f chron	ometer.		e altitu Aquila		Time o	f chron	ometer
Deg.	min. 18	sec.	h. 9	min. 29	sec. 03.0	Deg.	min.	sec.	h. 9	min. 33	sec. 55.4
87 87	59 45	20 15	. 40	30 31	12.0 06.0	86 86	42 27	10 10		35 35	00.5 55.2
87 87	32 15	00 50		31 32	56.3 56.0	86 85	12 57	00 30		36 37	52.0 45.0

Thermometer 44°.

Index error = + 1 min. 28 sec.

RESULT OF CALCULATION.

Mean time	Advance.	Longitude.
h. min. sec.	h. min. sec.	Deg. min. sec.
8 25 46	1 07 41.9	117 09 49

Delermina

- -

7 0

Observ

h. m

Determ i

Doub

m

Deg. A5

JRNT RIVER.

min.	sec.
13	21
15	22
17	03
18	13
19	13
20	17
21	47
22	44
23	41
25	00

Latitude.

Deg. min. sec. 44 37 34

itudes o	fa.	Iquilæ.
----------	-----	---------

Time o	f chron	ometer.
h. 9	min. 33	sec. 55.4

52.0 45.0

Longitude.

Deg. min. sec. 117 09 49

ENCAMPMENT ON THE OLD BED OF POWDER RIVER.

Mermination of longitude, October 15, 1843—immersion of the third satellite of Jupiter.

Observed time.	Mean time.	Longitude.
h. min. sec. 7 07 04	h. min. sec. 5 58 54	

Emersion of the third satellite of Jupiter.

RESULT OF CALCULATION.

Observed time.	Mean time.	Longitude.
h. min. sec. 10 39 02	h. min. sec. 9 30 56	

Determination of latitude, October 15, 1843—altitudes of Polaris.

OBSERVATIONS.

uble al	titudes o	f Polaris.	Time	of chro	nometer.
Deg.	min.	sec.	h.	min.	sec.
91	36	10	9	14	49
91	38	00		16	35
91	38	50		17	57
91	39	00		19	23
91	40	10		21	34
91	42	10		22	55
91	42	40		24	43
91	44-	00		25	54
91	44	10		27	09
91	45	30		29	06

Index error = + 1 min. 26 sec.

True altitude.	Mean time.	Latitude.
Deg. min. sec.	h. min. sec.	Deg. min. sec.
45 50 18	8 13 54	44 50 32

ENCAMPMENT ON THE OLD BED OF POWDER RIVER.

Determination of longitude, October 15, 1843—allitudes of a Lyræ, OBSERVATIONS.

Determi

Do

Tru

Determine

Double

FIRST	SBRIES.	SECOND	SERIES.
Double altitudes of a Lyre.	Time of chronometer.	Double altitudes of a Lyre.	Time of chronemete
Deg. min. sec. 92 13 10 91 50 30 94 30 45 91 14 00 90 50 25	h. min. sec. 10 01 57.3 03 00.0 03 57.6 04 47.0 05 54.6	Deg. min. sec. 90 28 20 90 06 10 89 46 45 89 26 40 89 04 00	h. min. sec. 10 07 01.0 08 04.5 09 00.7 10 00.0 11 05.0

Index error = + 1 min. 26 sec.

RESULT OF CALCULATION.

Mean time.		Advance.			Longitude.			
h. 8	min. 58	sec. 23	<i>h</i> .	min. 08	sec. 06.0	Deg.	min. 24	sec. 21

ENCAMPMENT ON POWDER RIVER.

Determination of longitude, October 16, 1843—altitudes of the sun.

OBSERVATIONS.

Doublo altitude	s of the	sun's lower limb.	Time of chronometer.				
Deg.	min.	sec.	h.	min.	sec.		
Deg. 54	08	00	10	29	45.5		
54	17	40		30	28.0		
54	28	30		31	14.0		
54	37	40		31	52.5		
54	43	30		32	20.4		

Index error = + 1 min. 25 sec.

y	lean tim	e.			Advance) .	L	ongitud	э.
h.	min.	sec.	*	h.	min.	sec.	Deg.	min.	sec.
9	23	14		1	07	54.0	117	29	22

ER RIVER.

litudes of a Lyra.

ND SERIES.

	Time of	f ch ro n	omete
-		•	
	h.	min.	sec.
1	10	07	01.0
		08	04.5
		09	00.7
		10	00.0
		11	95.0

Longitude.

Deg. min. sec.

R.

ltitudes of the sun.

min. sec. 29 45.5

of chronometer.

29 45.5 30 28.0 31 14.0 31 52.5 32 20.4

Longitude.

Deg. min. sec. 117 29 22

ENCAMPMENT ON POWDER RIVER.

Determination of latitude, October 16, 1843- altitudes of Polaris.

OBSERVATIONS.

Double a	ltitudes o	f Polaris.	Time	of chro	nometer.
Deg.	min.	sec.	h.	min.	sec.
91	09	20	8	05	05
91	10	40		06	33
91	11	00 .		07	24
91	11	50		08	27
91	13	10		10	18

Index error = + 1 min. 26 sec.

RESULT OF CALCULATION.

Tru	e altitud	e.	Ŋ	dean tin	ne.	Latitude.			
Deg. 45	min. 35	sec. 22	h. 6	min. 59	sec. 38	Deg.	min. 59	sec. 29	

Mermination of longitude, October 16,1843—altitudes of a Andromedæ.

OBSERVATIONS.

ble altitud	les of a	Andromedæ.	Time	of chron	ometer.
Deg.	min.	sec.	h.	min.	sec.
Deg. 97	36	50	8	16	58.0
98	06	40		18	23.0
98	42	00		20	04.0

Index error = +1 min. 26 sec.

Mean time.	Advance.	Longitude.
h. min. sec. 7 10 33	h. min. sec. 1 07 55.3	er a page sould a sain in the residence

ENCAMPMENT IN THE GRAND ROND.

Determination of latitude, October 18, 1843-altitudes of Polaris.

OBSERVATIONS.

Double alt	itudes o	f Polaris.	Time	of ehron	ometer
Deg.	min.	sec.	h.	min.	sec.
93	00	25	9	19	56
93	0.1	30		21	55
93	02	20		23	14
93	02	30		24	33
93	03	30		25	45

Index error = + 1 min. 23 sec.

RESULT OF CALCULATION.

True altitude.	Mean time.	Latitude.
Deg. min. sec.	h. min. sec.	Deg. min. sec.
46 30 48	8 16 20	45 26 47

Determination of longitude, October 18, 1843-altitudes of a Lyra.

OBSERVATIONS.

Doubl	e altitudes	of a Lyræ.		7	l'ime	of ehrono	meter.
D	cg. min.	sec.	distance of the second		h.	min.	sec.
. <i>D</i>	8 37	00	į.		9	30	58.0
9	8 06	30	-			32	27.0
9	7 42	40				33	36.0

Index error = + 1 min. 23 sec.

RESULT OF CALCULATION.

Mean time.	Advance.	Longitude.		
h. min. sec. 8 25 36	h. min. sec. 1 06 42.8	Deg. min. sec.		

ENCA Detern

a Lyr

Observe

des of Polaris.

onometer.

Latitude.

Deg. min. sec. 45 26 47

ludes of a Lyra.

ronometer.

ENCAMPMENT ON THE BLUE MOUNTAINS, EAST OF THE SUMMIT.

Determination of longitude, October 19, 1843—altitudes of a Lyrae.

OBSEBVATIONS.

		FIRST	SERIES.					SECOND	SERIES.		
	altitud Lyræ.	les of	Time o	of chron	ometer.		e altitu a Lyræ	ades of	Time	of chro	nometer.
Deg. 1	min. 20	sec.	h. 11	onin.	sec. Q4.5	Deg.	min. 35	sec. 20	h.	min. 08	sec. 38.0
66	53	10		10	30.0	64	12	40		09	51.0
66	30	10		02	41.0	63	50	40	İ	11	00.0
65	50	50	1	04	46.5	63	31	00	Í	12	02.4
64	59	00	į .	07	27.5	62	56	30		13	51.4

Index error = + 1 min. 25 sec.

RESULT OF CALCULATION.

Mean time.	Advance.	Longitude.
h. min. sec.	h. min. sec.	Deg. min. sec.
0 01 03	1 06 08.0	117 28 34

Emersion of Jupiter's first satellite.

Observed time.	Mean time.	Longitude.
h. min. sec. 9 41 04	h. min. sec. 8 34 54	

Longitude.

sec. 58.0 27.0 36.0

Deg. min. sec. 117 28 26

ENC

De

Deterr

Doub

ENCAMPMENT ON THE BLUE MOUNTAINS, EAST OF THE SUMMIT.

Determination of latitude, October 19, 1843—altitudes of Polaris.

OBSERVATIONS.

Double a	ltitu•*	· Polaris.	Time	of chron	ometer.
Deg.	min.	sec.	h.	min.	sec.
94	13	20	11	18	53
94	12	20		20	48
94	13	40		23	01
94	13	50		25	15
94	15	20		26	43
94	15	00		28	56
94	15	30		30	24
94	15	30		32	00
94	15	50	4	33	20
94	15	50		34	59

Index error = + 1 min. 25 sec.

RESULT OF CALCULATION.

True altitude.		Mean ti	me.	L	atitude.	
Deg. min. 8	sec. h.	min. 21	sec. 18	Deg.	min. 38	sec. 07

ENCAMPMENT ON WALAHWALAH RIVER, AT THE FOOT OF THE MOUNTAINS.

Determination of latitude, October 23, 1843—altitudes of Polaris.

OBSERVATIONS.

Double : di	Double dittudes of Polaris.		Time of chronometer.		
Deg.	min.	sec.	h.	min.	sec.
Deg. 93	38	30	8	34	52
93	39	40		36	32
93	40	20		37	37
93	41	10		38	39
93	41	20		39	37

Index error = + 1 min. 22 sec.

True altitude.	Mean time.	Latitude.
Deg. min. sec.	h. min. sec.	Deg. min. sec.
46 49 52	7 31 21	45 53 35

ENCAMPMENT ON WALAHWALAH RIVER, AT THE FOOT OF THE MOUNTAINS.

Determination of longitude, October 23, 1843—altitudes of a Lyræ.

OBSERVATIONS.

Double alti	itudes of		Time	of chror	iometer.
Deg.	min.	sec.	h.	min.	sec.
Deg. 108	09	30	8	43	29
107	47	10		44	36
107	23	30		45	47
106	33	00		48	09
106	10	50		49	11

Index error = + 1 min. 22 sec.

RESULT OF CALCULATION.

Mean time.	Advance.	Longitude.
h. min. sec.	h. min. sec.	Deg. min. sec.
7 40 08	1 06 06.3	118 00 39

AT FORT NEZ PERCÉ.

Determination of latitude, Oct. 26, 1843—meridian altitudes of the sun.

OBSERVATIONS.

Double altitudes	of the su	n's lower	limb.	Time	of chre	onometer.
Deg.	min.	sec.		h.	min.	39c.
62	20	20		0	37	43
62	21	50			38	35
62	23	30			39	33
62	24	45			40	49
62	25	10			41	35
62	25	45			42	26
62	26	40			43	14
62	27	25	1		45	10
62	28	30	1		48	18
62	28	35			49	11
62	29	10			49	44
62	29	15	1		50	39
62	28	55			51	28
62	28	30			52	21
62	28	30	•		53	10
62	28	25			54	00
62	28	00			55	16
62	27	20	1		56	14
62	26	30			56	59
62	26	00			57	56

Index error = + 1 min. 24 sec.

RESULT OF CALCULATION.

True altitude.	Apparent time of transit.	Latitude.
Deg. min. sec. 31 29 56	h. min. sec. 0 50 54	Deg. min. sec. 46 03 46

Latitude.

HE SUMMIT.

ometer.

24 00

20

s of Polaris.

min. sec.

OF THE MOUN-

es of Polaris.

nometer.

sec. 52 32 37 39

Latitude.

min. sec. 53 35

N OON HALT ON THE LEFT BANK OF THE COLUMBIA. Determination of latitude, Oct. 28, 1843—meridian altitudes of the sun. OBSERVATIONS.

ouble altitud	es of the	sun's lower limb.	Time	of chro	rometer.
Deg.	min.	erc.	h.	min.	MC.
61	18	20	12	47	01
61	19	00		48	t)()
61	19	10		48	41
61	18	20		50	(11)
61	18	26		51	28
6.1	16	10		52	09

Doc

Index error = + 1 min. 24 sec.

RESULT OF CALCULATION.

True altitude.	Apparent time of transit.	Latitude.

ENCAMPMENT ON THE LEFT BANK OF COLUMBIA RIVER.

Determination of latitude, October 30, 1843—altitudes of Polaris. OBSERVATIONS.

Double alt	itudes of	Polaris.		Time o	of chron	omete	r.
Deg.	min.	sec.		h.	min.	sec.	
Deg. 94	08	00		9	14	46	
94	08	50			16	09	
94	09	30			17	17	
94	10	30			18	42	
94	11	20			20	01	
94	11	40	•		21	27	
94	12	10			22	19	
94	12	30			23	32	e
94	13	15			25	24	
94	13	40			26	42	

Index error = 4-1 min. 23 sec.

True	e altitude.	Mea	n time.	1	Latitude.	
	nın. 3.2c. 05 21		in. sec. 2 58	Deg.	min. sec. 50 05	

es of the sun.

es of the su

eter.

IA.

}

itude.

VER.

f Poluris.

.....

eter.

ıde.

. sec. U5 ENCAMPMENT ON THE LEFT BANK OF COLUMBIA RIVER.

Determination of longitude, October 30, 1843—altitudes of a Lyra.

OBSERVATIONS.

FIRST SERIES.		SECOND SERIES.									
	e altite a Lyra	udes of	Time of	f chron	ometer.		e altitu a Lyra	ides of	Time o	f chroi	iometer.
Deg.	min.		h.	min.	sec.	Deg.	min.		14.	min.	sec.
83	31	10	9	29	33.0	81	47	50	9	31	43
83	60	50		30	42.3	81	30	20		35	37
82	46	00		31	48.0	81	12	30		36	30
82	25	10		32	53.0	80	51	10		37	25
82	05	30		33	51.0	80	36	50		38	18

Index error = + 1 min. 23 sec.

RESULT OF CALCULATION.

Mean time.	Advance.	Longitude.
h. min. sec.	h. min. sec.	Deg. min. sec.
8 26 29	1 07 39.1	119 22 18

SECOND ENCAMPMENT ON COLUMBIA RIVER.

Determination of latitude, October 31, 1843—altitudes of Polaris.

OBSERVATIONS.

Double altitudes of Polaris.		Time of chronometer.			
Deg.	min.	sec.	h.	min.	sec.
Deg. 94	09	10	9	40	54
94	10	10		42	59
94	10	40		44	00
94	11	30		45	48
94	11	40		47	02

Index error = + 1 min. 22 sec.

True altitude.	Mean time.	Latitude.
Deg. min. sec.	h. min. sec.	Deg. min. sec.
47 05 06	8 35 32	45 44 23

SECOND ENCAMPMENT ON COLUMBIA RIVER.

· De

Determination of longitude, October 31, 1843-altitude of a Lyræ.

OBSERVATION.

Double altitude of a Lyræ.	Time of chronemeter.
Deg. min. sec. 80 07 40	h. min. sec.
80 07 40	9 36 34

Index error = + 1 min. 22 sec.

RESULT OF CALCULATION.

Mean time.	Advance.	Longitude.	
h. min. sec.	h. min. sec.	Deg. min. sec.	
8 27 57	1 08 37.3	119 45 09	

MISSIONARY STATION AT THE DALLES OF THE COLUMBIA.

Determination of longitude, November 5, 1843-altitudes of the sun.

OBSERVATIONS.

FII			SECOND	SERIES.				
Double altitudes of sun's lower limb.	he Time of chron	ometer.		altitud lower	es of the limb.	Time o	f chron	ometer.
Deg. min. sec. 30 13 40 30 25 10 30 33 20 30 42 50 30 49 30	h. min. 9 44 45 46 46 47	scc. 52.0 36.8 11.0 45.0	Deg. 30 31 31 31 31	min. 56 04 13 19 28	scc. 50 20 20 45	h. 9	min. 47 48 48 49	sec. 41.3 10.6 45.0 13.5 45.7

Index error = + 1 min. 23 sec.

Mean time.	Advance.	Longitude.
h. min. sec. 8 37 11	h. min. sec.	ρ ,

STATION ON THE HILLS IN THE REAR OF THE MISSION.

Determination of longitude, November 5, 1843-altitudes of the sun.

OBSERVATIONS.

Double altitudes of the	Time of chronometer.				
Deg. mi	n. sec.	h.	min.	sec.	
Deg. mi 49 2	5 40	11	17	20.5	
49 49	2 30		19	14.0	
49 4	7 30		19 .	45.5	
49 5	2 50		20	20.0	
49 5	8 00		20	55.0	

Index error = + 1 min. 22 sec.

RESULT OF CALCULATION.

Mean time.	Advance.	Longitude.	
h. min. sec.	h. min. sec.	Deg. min. sec.	
10 09 43	1 10 07.4	120 53 51	

ER.

ide of a Lyræ.

nemeter.

Longitude.

min. sec. 45 09

OLUMBIA.

des of the sun.

LIES.

ime of chronometer.

sec. 41.3

10.6 45.0 13.5 45.7

ngitude.

STATION ON THE HILLS IN THE REAR OF THE MISSION.

Detern

Determination of latitude, November 5, 1843—meridian altitudes of the sun.

OBSERVATIONS.

ble altitudes	of the s	an's lower limb.	Time of chronometer.		
Deg.	min.	sec.	h.	min.	sec.
56	44	00	0	37	38
56	44	35		38	25
56	46	40		39	29
56	49	25		41	22
56	51	05		42	59
56	51	50		44	07
56	53	15	,	45	13
56	53	45 30		45	54
56	55	30		47	40
56	56	00		48	49
56	56	20		51	04
56	56	25		52	29
56	56	35		53	59
56	56	15		54	50
56	55	50		57	07
56	55	40		57	49
56	55	20		58	20
56	54	30		59	19
56	54	10	1	00	09
56	53	40		00	49

Index error = + 1 min. 22 sec.

True central altitude.	Apparent time of transit.	Latitude.	
Deg. min. sec.	h. min. sec.	Deg. min. sec.	
28 43 53	0 53 49	45 35 21	

SION.

llitudes of the

neter.

07 13

atitude.

min.35

MISSIONARY STATION AT THE DALLES OF THE COLUMBIA.

Determination of latitude, November 5, 1843-altitudes of Polaris.

OBSERVATIONS.

Double a	ltitudes o	of Polaris.		Time o	f chrone	ometer.	
Deg.	min.	sec.		h.	min.	sec.	
93	53	00		9	26	31	
93	54	20			28	08	
93	54	15	ì		29	31	
93	54	20			30	33	
93	55	20			31	43	
93	55	20			32	37	
93	56	10			33	50	
93	56	25			34	51	
93	57	20			35	45	
93	57	30			36	53	

Index error = + 1 min. 22 sec.

RESULT OF CALCULATION.

True altit	ude.	Mean time.		L	atitude.	
Deg. mir 46 57	sec. 29		ec.	Deg.	min. 35	sec. 38

Emersion of Jupiter's second satellite.

Observed time.	Mean time.	Longitude.
h. min. sec.	h. min. sec. 9 33 40	Deg. min. sec. 120 55 00

MISSIONARY STATION AT THE DALLES OF THE COLUMBIA.

Determination of longitude, November 5, 1843—altitudes of a Lyre OBSERVATIONS.

		FIRST	SERIES.			SECOND SERIES.					
Double a	altitue Lyræ.		Time	of chror	nometer.	Double a	e altitu Lyræ.	des of	Time	of chron	ome
Deg.	min.	sec.	h.	min.	sec.	Deg.	min.		h.	min.	sec.
	38	10	9	40	35.5 32.4	71	10	50	9	45	02.0
72	19	00	ŀ	41		70	50	20	1	46	05.
72	01	30	t	42	27.0	70	22	45	}	47	29.
71	43	50	ŀ	43	21.0	70	00	40	1	48	36.
71	27	40		44	10.0	69	45	40	1	49	22

Index error = + 1 min. 22 sec.

RESULT OF CALCULATION.

Mean time.	Advance.	Longitude.
h. min. sec. 8 34 59	h. min. sec. 1 09 53.3	

INCAMPM.

Determin

Do

. nı

Observe

. m:

Determin

Doub

True alt

Deg. mi 47 04 E COLUMBIA.

ltitudes of a Lyra

 _	 _	

OND	SERIES.
of	Time of chronomete

46 05 47 29 48 36 49 22

Longitude.

INCAMPMENT ON THE RIGHT BANK OF THE COLUMBIA, 15 MILES BELOW.
THE CASCADES.

Determination of longitude, November 11, 1843-altitudes of Jupiter.

OBSERVATIONS.

Double altitudes of Jupiter.		Time	of chron	nometer.	
Deg.	min.	sec.	h.	min.	sec.
32	42	50	10	13	09.6
32	80	40		15	29.5
31	30	40	, 7	18	01.0

Index error = + 2 min. 6 sec.

RESULT OF CALCULATION.

Mean time.	Advance.	Longitude.
h. min. sec. 9 04 41		

Emersion of Jupiter's first satellite.

Observed time.	Mean time.	Longitude.
h. min. sec.	h. min. sec.	Deg. min. sec.
9 45 19	8 34 50.2	122 06 15

Determination of latitude, November 11, 1845—altitudes of Polaris. OBSERVATIONS.

Double altitudes of Polaris.		Time of chronometer.
Dea mi	n. sec.	h. min. sec.
Deg. mi 94 0	n. sec. 7 50	10 38 08
94 0		41 13
94 0	9 10	42 43

Index error = + 2 min. 6 sec.

True altitude.	Mean time.	Latitude.
Deg. min. sec.	h. min. sec.	Deg. min. sec.
47 04 00	9 30 16	45 33 09

ENCAMPMENT ON THE RIGHT BANK OF THE COLUMBIA, 15 MILES BELO THE CASCADES.

Determination of longitude, November 12, 1843-altitudes of the sun

OBSERVATIONS.

Double altitudes of the sun's lower limb.	Time	of chron	ometer.
Deg. min. sec.	. h.	min.	sec.
Deg. min. sec. 33 28 40	10	13	08.0
33 46 20		14	28.0
34 00 30		15	32.5
34 11 10		16	24.0
34 24 00		17	18.0

Index error = + 2 min. 6 sec.

RESULT OF CALCULATION.

Mean time.	Advance.	Longitude.
h. min. sec. 9 05 10	h. min. sec. I 10 12.3	

Determination of latitude, Nov. 12, 1843—meridian altitudes of the su

OBSERVATIONS.

Jouble	altitudes	of the su	n's lower limb.	Time o	f chronor	neter.
,	Deg.	min.	sec.	h.	min.	sec.
	Deg. 52	58	00	0	51	40
	52	57	40		52	53
	52	58	10		53	56
	52	56	50		58	33
	52	54	00	1	02	51
	52	53	50		03	30
	52	53	30		04	11
	52	52	25		05	00

Index error $= + 2 \min. 6 sec.$

RESULT OF CALCULATION.

True central altitude.	tral altitude. Apparent time of transit.	
Deg. min. sec.	h. min. sec.	Deg. min. sec.
26 44 24	0 54 25	45 33 19

MISSI Determin

if shitudes o

sa's lower lim

h. 9

Merminati

Double alti

88

Me

. m

Observ

· n

MISSIONARY STATION AT THE DALLES OF THE COLUMBIA.

Belermination of time, November 20, 1843—altitudes of the sun.

OBSERVATIONS.

BIA, 15 MILES BELO

	OBSERVATIONS.				
altitudes of the sun	FIRST	SERIES.	SECONB	SERIES.	
of chronometer.	stik altitudes of the	Time of chronometer.	Double altitudes of the sun's lower limb.	Time of chronometer	
min. sec. 13 08.0 14 28.0 15 32.5 16 24.0 17 18.0	Big. min. see. 35 53 20 36 00 20 56 05 25 36 11 15 36 17 10	h. min. sec. 10 35 52.0 36 26.5 36 54.7 37 25.0 37 56.2	Deg. min. sec. 36 22 20 36 28 10 36 33 10 36 38 10 36 43 40	h. min. sec. 10 38 25.4 38 54.7 39 22.3 39 49.4 40 20.0	
		Index error ==	+ 2 min. 6 sec.	Approximate the second control of the second	
	3	RESULT OF	CALCULATION.		
	Mean	time.	Adva	ance,	
Longitude.	h. min 9 36	. sec.	h. min. 1 01	sec. 57.9	
			20, 1843—altitua	les of a Aquilæ.	
n altitudes of the su	Double altitude	es of a Aquilæ.	Ti:ne of ch	ronometer.	
of chronometer.	89 4 89 1 89 0 88 5	100. sec. 1 00. 9 00. 15 40. 1 20. 17 50	h. min. 6 46 48 49 50	sec. 41.6 08.0 02.5 03.4 54.0	
52 53 53 56		Index error == -	+ 2 min. 6 sec.		
58 33 02 51	RESULT OF CALCULATION				
03 30 04 11 05 00	Mean	time.	Adva	nce.	
	h. min. 5 47	see. 24	h. min. 1 01	sec. 34.3	
		Emersion of Jupit	ter's third satellite	•	
Latitude.	Observe	d time.	Mean	time.	
Deg. min. sec. 45 33 19	h. min 6 27	. sec. 48 '	h. min. 5 26	seo. 13	

MISSIONARY STATION AT THE DALLES OF THE COLUMBIA.

Determination of latitude, Nov. 21, 1843—meridian altitudes of the sur OBSERVATIONS.

Double altitudes of the sun's lower limb.		Time	of chron	ometer.	
Deg.	min.	sec.	h.	min.	sec.
Deg. 48 48	25 ·	40	0	46	56
48	26	10		47	56
48	26	30		48	45
48	25	50		50	13
48	25	40		50	54
48	25	25		51	42
48	25	05		52	30
48	24	40		53	32

Index error = + 2 min. 6 sec.

RESULT OF CALCULATION.

'True central altitude.	central altitude. Apparent time of transit.	
Deg. min. sec.	h. min. sec.	Dcg. min. sec.
24 29 23	0 47 28	45 35 55

Determination of time, November 24, 1843—altitudes of a Lyræ.

OBSERVATIONS.

Double altitudes of a Lyræ.	Time of chronometer.
Deg. min. sec.	h. min. sec.
Deg. min. sec. 81 32 30 '	7 48 23.0
81 07 30	49 40.5

Index error $= + 2 \min$.

RESULT OF CALCULATION.

Mean time.					Advance).
h. 6	min. 49	sec.		h. 0	min. 59	sec. 20.7

^{*} The daily losing rate of the chronometer, obtained from the observations at this place, is 33'

ENCAMP

hlermina

Double altitu Lyrae.

Mean

Determinut

Double

De. 93

True altit

leg. mi 16 34

COLUMBIA.

ultitudes of the sun

chronometer.				
min.	sec.			
46	56			
47	56			
48	45			
50	13			
50	54			
51	42			
52	30			
53	32			

Latitude.

Deg. min. sec. 45 35 55

altitudes of a Lyra.

40.5

e of chronometer.

min. 48 49

Advance.

min.

ervations at this place, is 33"

ENCAMPMENT ON A LARGE BRANCH OF FALL RIVER, (RIVIÈRE AUX CHUTES.)

Mermination of longitude, November 26, 1843—altitudes of a Lyræ.

OBSERVATIONS.

FIRST SERIES.							SECO	N D	series.			
	altitu Lyræ	ides of	Time	of chro	nometer.		e altitu Lyræ		f	Time	of chro	nometer.
Deg. 82 81 81	min. 15 33 07	sec. 00 10 40	h. 7	min. 35 37 38	sec. 35.7 39.5 53.5	Deg. 80 80 80	min. 49 33 17	sec. 00 00 20		h. 7	min. 39 40 41	sec. 47.4 35.5 21.2

Index error = + 2 min. 4 sec.

RESULT OF CALCULATION.

Mean time.	Advance.	Longitude.
h. min. sec. 6 41 53	h. min. sec. 0 57 06.0	

Mermination of latitude, November 26, 1843—altitudes of Polaris. OBSERVATIONS.

ouble alt	itudes o	f Polaris.		Time of chronometer.				
Deg.	min.	sec.		h.	min.	sec.		
93	07	50		7	45	21		
93	08	20			46	32		
93	08	40	1		47	28		
93	09	10			48	24		
93	09	10			49	10		
93	09	50		•	50	09		
93	10	15			51	29		
93	10	25			52	23		
93	11	15			53	15		
93	11	35	1		54	15		

Index error = + 2 min. 4 sec.

True altitude.	Mean time.	Latitude.
Deg. min. sec.	h. min. sec.	Deg. min. sec.
46 34 56	6 52 45	45 14 24

ENCAMPMENT AT THE SOUTH END OF TAIH PRAIRIE.

Determination of longitude, November 27, 1843-altitudes of a Lyra. OBSERVATIONS.

FIRST SERIES.						SECOND SERIES.					
	altitu Lyræ.		Time o	of chro	nometer.		e altitu Lyræ.		Time	of chro	nometer.
Ing.	min.	sec.	1.	min.	sec.	Deg.	min.	sec.	h.	min.	sec.
69	04	10	8	10	48.0	67	20	10	8	16	05.0
68	36	40	1	12	11.5	67	03	20		16	59.0
68	18	30	1	13	07.6	66	46	40	1	17	50.0
68	00	30		14	02.6	66	28	30		18	45.0
67	45	15		14	50.5	66	13	00		19	33.7

Index error = + 2 min. 4 sec.

RESULT OF CALCULATION.

Mean time.	Advance.	Longitude.
h. min. sec. 7 18 35	h. min. sec. 0 56 50.1	

Determination of latitude, November 27, 1843-altitudes of Polaris. OBSERVATIONS.

Double a	ltitudes (of Polaris.	Time of chronometer.				
Deg.	min.	sec.	h.	min.	sec.		
Deg. 93	04	20	8	24	11		
93	05	00		26	47		
93	05	10		28	09		
93	05	10		29	13		
93	06	30		30	38		
93	06	0υ .		31	39		
• 93	06	30		32	58		
93	06	00		34	28		
• 93	07	00		35	39		
93	07	40		36	51		

Index error = + 2 min. 4 sec.

RESULT OF CALCULATION.

True altitude.	Mean time.	Latitude.			
Deg. min. sec. 46 36 02	h. min. sec. 7 34 13	Deg. min. sec. 45 06 45			

Determin

Ob-

Ob₆

Determi

Do

True

ENCAMPMENT AT THE SOUTH END OF TAIH PRAIRIE.

Determination of longitude, Novemoer 27, 1843—immersion of Jupiter's third satellite.

Observed time.	Mean time.	Longitude.
h. min. sec.	h. min. sec.	
5 53 12	5 56 20	

Emersion of Jupiter's first satellite.

Observed time.	Mean time.	Longitude.	
h. min. sec.	h. min. sec.	Deg. min. sec.	
7 56 15	6 59 24.5	121 02 43	

ENCAMPMENT ON THE MAIN BRANCH OF FALL RIVER. Determination of latitude, November 30, 1843—altitudes of Polaris.

OBSERVATIONS.

Double alti	itudes o	f Polaris.		Time o	f chron	ometer.
Deg.	min. 56	sec.		 h.	min.	sec.
				7	47	37
91	57	15	i i		49	23
91	58	20	İ		51	09

Index error = + 2 min.

RESULT OF CALCULATION.

True altitude.	Mean time.	Latitude.	
Deg. min. sec.	h. min. sec.	Deg. min. sec.	
45 58 48	6 53 35	44 35 23	

PRAIRIE.

SERIES.

tudes of a Lyra.

Time of chronometer.

h. min. sec. 8 16 05.0 16 59.0

17 50.0 18 45.0 19 33.7

Longitude.

tudes of Polaris.

pronometer.

11 47

09 13

Latitude.

Deg. min. sec. 45 06 45

ENCAMPMENT ON THE MAIN BRANCH OF FALL RIVER. Determination of longitude, November 30, 1843—altitudes of Capella. OBSERVATIONS.

Double alti	itudes o	f Capella.	Time	of chron	ometer
Deg.	min.	sec.	h.	min.	sec.
Deg. 69	30	30	7	54	28.0
69	55	15		55	50.5

Index error = + 2 min.

RESULT OF CALCULATION.

Mean time.	Advance.	Longitude.
h. min. sec.	h. min. sec.	
6 59 21	0 55 48.3	

Emersion of Jupiter's second satellite.

Observed time.	Mean time.	Longitude.
h. min. sec.	h. min. sec.	Deg. min. sec.
7 36 11	6 40 22.6	121 10 26

ENCAMPMENT ON FALL RIVER, (UNION FALLS.) Determination of longitude, December 5, 1843—altitudes of a Lyrz. OBSERVATIONS.

Detern

FIRST	SERIES.	SECOND	SERIES.
Double altitudes of a Lyre.	Time of chronometer.	Double altitudes of a Lyræ.	Time of chronomet
Deg. min. sec. 72 55 40 72 38 10 72 20 30 72 02 20 71 46 10	h. min. scc. 7 21 13.5 22 08.2 23 00.5 23 53.7 24 40.6	Deg. min. sec. 71 27 15 71 03 45 70 45 10 70 29 00 70 07 30	h. min. sec. 7 25 37. 26 50. 27 43. 28 33. 29 37.

Index error = + 1 min. 32 sec.
RESULT OF CALCULATION.

Mean time.	Advance.	Longitude.
h. min. sec. 6 32 16	h. min. sec. 0 53 03.4	

ALL RIVER. Titudes of Capella.

titu	des of Capell	a.
chron	ometer.	
nin. 54 55	860. 28.0 50.5	
	Longitude.	
lite.	Longitude.	1

FALLS.)			
ltitudes	of	a	Lura.
illituucs	U	•	29.00

Deg. min. sec. 121 10 25

OND SERIES.

of	Time of		
	h.	min.	800.
	7	25	37.
		26	50.5
		27	43.4
	1	28	33.2
		29	37.0

Longitude.

ENCAMPMENT ON FALL RIVER, (UNION FALLS.)

Determination of latitude, December 5, 1843-altitudes of Polaris.

OBSERVATIONS.

Double alti	itudes of	Polaris.	Time o	of chron	ometer.
Deg.	min.	sec.	h.	min.	sec.
90	34	40	7	00	09
90	34	40		10	59
90	36	10		11	56
90	36	10		13	00
90	37	00		14	00
90	36	50		15	00
90	37	15		15	49
90	38	00		16	42
90	38	40		17	45
90	38	20		18	42

Index error - + 1 min. 32 sec.

RESULT OF CALCULATION.

True altitude.	Mean time.	Latitude.
Deg. min. sec.	h. min. sec.	Deg. min. sec.
45 16 39	6 20 42	43 55 20

SECOND ENCAMPMENT ON FALL RIVER.

Determination of longitude, December 6, 1843-altitudes of a Lyræ.

OBSERVATIONS.

Double altitudes o	f a Lyræ.	Time	of chron	ometer.
Deg. min.	sec.	h.	min.	sec.
Deg. min. 54 14 53 38	10	8	13	42.4
53 38	15		15	33.0
53 06	30		17	14.3

Index error = + 1 min. 30 sec.

Mean time.	Advance.	Longitude.
h. min. sec. 7 22 43	h. min. sec. 0 52 46.9	

SECOND ENCAMPMENT ON FALL RIVER.

Determination of latitude, December 6, 1843—altitudes of Polaris.

OBSERVATIONS.

Double altitudes of Polaris.	Time of chronometer.		
Deg. min. sec.	h. min. sec.		
Deg. min. sec. 90 29 00	8 20 51		
90 29 15	22 07		
90 29 15	24 00		
90 29 10	26 00		
90 29 05	28 00		

Index error = + 1 min. 30 sec.

RESULT OF CALCULATION.

True altitude.	Mean time.	Latitude.	
Deg. min. sec.	h. min. sec.	Deg. min. sec.	
45 14 22	7 31 25	43 44 15	

THIRD ENCAMPMENT ON FALL RIVER.

Determination of longitude, Dec. 8, 1843—immersion of n Geminorum.

Observed time.		Longitude.		
h. min. 1 23	sec. 08 a. m.	Deg. 121	min. sec. 33 50	

Determination of longitude, December 8, 1843—altitudes of Rigel.
OBSERVATIONS.

Double	altitudes	of Rigel.	Time of	chrono	meter.
Deg.	min.	sec.	h.	min.	sec.
Deg. 70	14	30	2	12	32.0 a. m
69	56	30		14	30.0
69	43	00		16	00.0
69	27	40		17	36.5
69	10	00		19	36.5

Index error = + 1 min. 32 sec.

RESULT OF CALCULATION.

Mean time.	Advance.	Longitude.
h. min. sec. 1 23 25	h. min. sec. 0 52 37.7	· ·

Detern

I

Tr

43

Determ

Do

Deg. 44 R. udes of Polaris.

in.	sec.	
0	51	
:2	07	
2 34	00	
86	00	
85	00	

Latitude.

Deg. min. sec. 43 44 15

R.

on of n Geminorum.

ngitude.

min. sec. 33 50

ltitudes of Rigel.

chronometer.			
min.	sec.		
12	32.0 a. m.		
14	30.0		
16	00.0		
17	36.5		
19	36.5		

Longitude.

THIRD ENCAMPMEN'T ON FALL RIVER.

Determination of latitude, December 8, 1843—altitudes of Polaris.

OBSERVATIONS.

Double alt	itudes o	f Polaris.	Time	of chron	ometer.
Deg.	min.	sec.	h.	min.	sec.
87	49	10	1	47	44 a. m.
87 -	47	30		49	49
87	46	40		50	52
87	45	30		51	51
87	44	40		53	08
87	44	25		54	00
87	43	00		55	03
87	42	25		56	20
87	41	00		57	18
87	40	45		58	13

Index error = + 1 min. 32 sec.

RESULT OF CALCULATION.

True altitude.	Mean time.	Latitude.
Deg. min. sec.	h. min. sec.	Deg. min. sec.
43 52 01	1 00 38	43 30 36

CAMP IN A PINE FOREST.

Determination of latitude, December 8, 1843-altitudes of Polaris.

OBSERVATIONS.

Double a	altitudes	of Polaris.	Time	of chron	ometer.
Deg	min.	sec.	h.	min.	sec.
Deg 89	10	00	6	42	25 p. m.
89	11	00		43	24
89	11	45		44	11
89	12	30		45	12
89	12	30		46	07
89	13	10		47	14
89	13	15		48	23
89	13	40		49	21
89	13	50		50	02
89	14	30		50	46

Index erro = + 1 min. 32 sec.

True altitude.	Mean time.	Latitude.
Deg. min. sec.	h. min. sec.	Deg. min. see.
44 36 05	5, 53 57	43 17 49

454

CAMP IN A PINE FOREST.

Determination of longitude, December 8, 1843-altitudes of a Lyra.

OBSERVATIONS.

Double altitudes of a Lyræ.			Time	of chron	nometer.
Deg.	min.	sec.	h.	min.	sec.
Deg. 77	55	10	6	53	09.0
77	31	50		54	17.0
77	14.	30		55	04.5
76	55	00		56	03.4
76	38	15		56	52.5

Index error = + 1 min. 32 sec.

RESULT OF CALCULATION.

Mean time.	Advance.	Longitude
h. min. sec. 6 02 19	h. min. sec. 0 52 46.3	

Determination of longitude, December S, 1843-altitudes of Capella.

OBSERVATIONS.

Double alt	Double altitudes of Capella.		Time of chronometer.		
Deg.	min.	sec.	h.	min.	sec.
Deg. 62	23	10	7	01	00.0
62	44	10		02 .	12.7
63	00 -	10		03	06.0
63	20 -	10		04	10.6
64	01:	20		06	27.5

Index error - + 1 min. 32 sec.

RESULT OF CALCULATION.

Mean time.	Advance.	Longitude.
h. min. sec. 6 10 39	h. min. sec. 0 52 44.5	

Determi

...

Deg. 1 44

Determina

Dou

....

h. 7

ENCAMPMENT AT TLAMATH LAKE.

Determination of latitude, December 10, 1843—altitudes of Polaris.

OBSERVATIONS.

udes of a Lyra.

ronometer.

sec. 09.0

 $03.4 \\ 52.5$

Longitude.

tudes of Capella.

ronometer.

sec. 00.0 12.7 06.0 10.6 27.5

Longitude.

Double altitudes of Polaris.	Time of chronometer.
Deg. min. sec.	h. min. sec.
Deg. min. sec. 88 56 10	8 25 07
88 56 . 10	26 27
88 55 40	27 17

Index error = + 1 min. 30 sec.

RESULT OF CALCULATION.

True altitude.	Mean time.	Latitude.		
Deg. min. sec.	h. min. sec.	Deg. min. sec.		
44 27 46	7 35 27	42 56 51		

Mermination of longitude, December 10, 1843-altitudes of Capella.

OBSERVATIONS.

Double altitudes of Capella.		Time of chronometer.			
Deg.	min.	sec.	h.	min.	sec.
Deg. 92	min. 56	30	8	30	05.5
93	17	30		31	11.0
93	38	40		32	16,0

Index error = + 1 min. 30 sec.

Mean time.	Advance.	Longitude.
h. min. sec. 7 39 52	h. min. sec. 0 51 18.5	

ENCAMPMENT AT TLAMATH LAKE.

Determination of latitude, December 11, 1843—meridian altitudes of the sun.

OBSERVATIONS.

couble altitudes of the sun's lower limb.		Time of chronometer.			
Deg.	min.	scc.	h.	min.	sec.
47	24	30	0	32	11
47	25	15		33	09
47	27	15		34	30
47	28	40		36	52
47	29	25		38	00
47	30	10		40	29
47	30	35		41	24
47	30	35		43	05
47	31	15		43	57
47	31	40		44	54
47	31	15		46	11
47	31	05		46	56
47	30	20		47	49
47	29	40		48	55
47	29	20		49	56
47	28	10		52	08
47	27	00		53	20
47	25	45		54	36

Index error = + 1 min. 32 sec.

RESULT OF CALCULATION.

True central altitude.	Apparent time of transit.	Latitude.		
Deg. min. sec	h. min. sec. 0 44 11	Deg. min. sec. 42 58 23		

Determi

D

True

Deg. 44

Determin

Double alti

Mear

h. m

ENCAMPMENT AT TLAMATH LAKE.

an altitudes of the

ronometer.

Latitude.

Deg. min. sec. 42 58 23 Determination of latitude, December 11, 1848—altitudes of Polaris.

OBSERVATIONS.

Double altitudes of Polaris.		of Polaris.	Time of chronometer.		
Deg.	min.	sec.	h.	min.	sec.
Deg. 88	41	30	7	00	45
88	41	20		02	00
83	41	30		02	59
88	41	35		04	22
88	42	10		05	42

Index error = + 1 min. 32 sec.

RESULT OF CALCULATION.

True altitude.	Mean time.	Latitude.	
Deg. min. sec.	h. min. sec.	Deg. min. sec.	
44 20 35	6 12 53	42 56 47	

Determination of longitude, December 11, 1843—altitudes of a Lyræ.

OBSERVATIONS.

	FIRST	SERIEª.					SECONI	SERIES.		
Double altitu		Time	of chro	nometer.		e altitue Lyræ.		Time o	of chro	nometer.
Deg. min. 67 34 67 06 66 47 66 32 66 15	sec. 00 10 40 40 50	h. 7	min. 09 10 11 12	sec. 05.5 25.7 22.0 07.5 56.5	Deg. 65 65 65 65 65	min. 58 35 19 03	sec. 45 00 20 20	h. 7	min. 13 14 15 16	sec. 47.3 56.6 44.8 34.5 35.8

Index error = + 1 min. 32 sec.

Mean time.	Advance.	Longitude.
h. min. sec.	h. min. sec.	
6 22 44	0 50 43.5	

ENCAMPMENT ON A TRIBUTARY TO THE LAKE AND HEAD WATER OF THE TLAMATH RIVER.

Determination of longitude, December 13, 1843-ultitudes of a Lyra.

OBSERVATIONS.

		FIRST	SERIES.					SECONI	SERIES.		
	le altitu Lyræ	udes of	Time o	f chron	ometer.	Doubl	e altitu Lyræ		Time o	of chron	ometer
Deg.	min.	sec.	h.	min.	sec.	Deg.	min.	sec.	h.	min.	sec.
63	40	10	7	10	36.5	61	57	00	7	15	49.8
63	13	10		11	56.5	61	37	50		16	44.4
62	50	40		13	04.0	61	19	35		17	40.5
62	34	40		13	54.0	61	01	40		18	36.0
62	11	45		15	03.7	60	44	00	1	19	30.0

Index error = + 1 min. 32 sec.

RESULT OF CALCULATION.

Mean time.	Advance.	Longitude.
h. min. sec. 6 26 37	h. min, sec. 0 48 41.0	

Emersion of Jupiter's first satellite.

Obs	erved ti	ne.	1	Mean tir	ne.	Lo	ngitude.		
h. 6	min. 07	sec. 01	h. 5		sec. 21.6	Deg. 121	min. 20	sec. 42	

INCAMPME

Determi

_

__

Oeg. 1.

Determi:

Dou

m

Deg. 44 EAD WATER OF

udes of a Lyra.

.....

Time of chronometer.

h. min. sec. 7 15 49.8 16 44.4 17 40.5

18 36.0 19 30.0

Longitude.

Longitude.

eg. min. sec.

NCAMPMENT ON A TRIBUTARY TO THE LAKE AND HEAD WATER OF THE TLAMATH RIVER.

Determination of latitude, December 13, 1843—altitudes of Polaris.

OBSERVATIONS.

Double a	ltitudes	of Polaris.		Time	of chror	ometer.
Deg.	min.	sec.		h.	min.	sec.
88	38	20		7	24	09
88	39	30			25	41
88	39	10			26	53
88	39	25			28	18
. 88	40	20			29	34
88	40	50	•		30	37
88	40	20			31	46
88	40	30			32	45
88	41	10			33	57
88	40	35			34	54

Index error = +1 min. 32 sec.

RESULT OF CALCULATION.

True altitude.	Mean time.	Latitude.
Deg: min. sec.	h. min. sec.	Deg. min. sec.
44 19 46	6 41 10	42 51 26

ENCAMPMENT ON SUMMER LAKE.

Determination of latitude, December 16, 1843—altitudes of Polaris.

OBSERVATIONS.

Double alt	itudes of	Polaris.	Time of	chrone	meter.
Deg.	min.	sec.	h.	min.	sec.
Deg. 88	46	30	6	48	50
88	46	20		50	28
88	46	40		51	53
88	47	00		52	59

Index error = + 1 min. 35 sec.

T	rue altitu	ide.	1	Mean tin	ne.	I	atitude.	
Deg.	min. 23	sec. 07	h. 6	min. 06	sec. 48	Deg.	min. 57	sec.

ENCAMPMENT ON SUMMER LAKE.

Determin

Determina

Dou

Do

Determination of longitude, December 16, 1843-altitudes of a Lyre.

OBSERVATIONS.

Double al	titudes d	of a Lyræ.	Time of chronometer.			
Deg.	min.	sec.	h.	min.	sec.	
Deg. 67	50	20	6	42	08.5	
67	08	50		44	11.0	
66	27	35		46	11.5	

Index error = + 1 min. 35 sec.

RESULT OF CALCULATION.

Mean time.	Advance.	Longitude.
h. min. sec. 5 59 59	h. min. sec. 0 44 11.2	

Determination of longitude, December 16, 1843-altitudes of Capella.

OBSERVATIONS.

Double	altitudes	of Capella.	Time	of chro	nometer.
Deg	. min.	sec.	h.	min.	sec.
Deg 73	29	45	6	58	46.0
73	53	50	7	00	04.5
74	16	20		01	17.7

Index error = + 1 min. 35 sec.

Mean time.	Advance.	Longitude.
	-	

SECOND ENCAMPMENT ON SUMMER LAKE.

titudes of a Lyra.

hronometer.

sec. 08.5 11.0 11.5

Longitude.

itudes of Capella.

hronometer.

sec. 46.0

Longitude.

Determination of longitude, December 18, 1843—altitudes of Capella.

OBSERVATIONS.

Pouble alt	itudes o	f Capella.		Tim	e of chro	nometer.
Deg.	mir.	sec.		h.	min.	sec.
Deg. 94	10	50		7	54	24.0
94	44	10			56	07.0
95	10	00			57	24.0
95	31	00			58	27.5
95	51	10	th .		59	27.0

Index error = + 1 min. 37 sec.

RESULT OF CALCULATION.

Mean time.	Advance.	Longitude.
h. min. sec. 7 14 30	h. min. sec. 0 42 39.9	

Intermination of longitude, December 18, 1843—altitudes of a Cygni.

OBSERVATIONS.

Double altit	udes of	a Cygni.	, -	Time	of chron	ometer.
Deg.	min.	sec.		h.	min.	sec.
Deg. 79	03	50		8	19	24.0
78	40	30			20	37.2
78	21	45			21	35.4
78	04	25			22	29.2
77	45	15			23	27.0

Index error = + 1 min. 37 sec.

Mean time.	Advance.	Longitude.
h. min. sec. 7 38 57	h. min. sec. 0 42 33.1	

SECOND ENCAMPMENT ON SUMMER LAKE. Determination of latitude, December 18, 1843—altitudes of Polaris. OBSERVATIONS.

Deter

Double

ENC

Detern

Double alt	Double altitudes of Polaris.		Time of chronometer.
Deg.	min.	sec.	h. min. sec.
Deg. 88	27	00	8 02 20
88	27	40	03 50
88	27	35	05 00
88	27	40	06 15
88	27	30	07 38
88	27	10	. 07 38 08 55
88	27	50	10 11
88	27	45	11 17
88	27	25	12 25
88	27	40	13 43

Index error = + 1 min. 37 sec.

RESULT OF CALCULATION.

True altitude.	Mean time.	Latitude.
Deg. min. sec.	h. min. sec.	Deg. min. sec.
44 13 34	7 25 32	42 42 37

ENCAMPMENT ON CHRISTMAS LAKE.

Determination of latitude, December 24, 1843—altitudes of Polaris. OBSERVATIONS.

D	ouble al	titudes	of Pol	aris.		Т	ime o	of chrone	ometer.
	Deg.	min.	sec.				h.	min.	sec.
	87	46	00		1		6	48	02
	87	46	20					49	39
	87	46	30		į			50	44
	87	46	40					52	04
	87	47	00					53	18
	87	47	15					54	12
	87	47	20					55	32
	87	47	40					56	38
	87	47	20					57	43
	87	47	45					58	45

Index error = + 1 min. 37 sec.

True altitude.	Mean time.	Latitude.
Deg. min. sec.	h. min. sec.	Deg. min. sec.
48 53 17	6 17 12	42 23 25

LAKE. Ititudes of Polaris.

٠.		
min.	sec.	
02	20	
03	50	
05	00	
06	15	
07	38	
08	55	
10	11	
11	17	
12	25	
13	43	

Latitude.

Deg. min. sec. 42 42 37

AKE. -altitudes of Polaris.

of chronometer.

min.	sec.
48	02
49	39
50	44
52	04
53	18
54	12
55	32
56	38
57	43
58	45

Deg. 42	min. 23	sec. 25

Latitude.

ENCAMPMENT ON CHRISTMAS LAKE.

Determination of longitude, December 24, 1843—altitudes of a Lyræ. OBSERVATIONS.

		FIRST	SERIES.					SECOND	SERIES.		
	altitu Lyræ		Time of	f chron	ometer.	Double	altitu Lyræ		Time	of chro	nometer
Deg.	min.	sec.	h.	min.	sec. 50.5	Deg.	min.	sec. 30	h.	min. 40	sec. 54.0
56	18	15		36	03.3	54	24	00		41	54.4
55	56	20		37	08.3	54	05	15	1	42	52.4
55	37	00		38	09.5	53	43	25		44	00.0
55	17	00		39	10.0	53	25	30		44	54.0

Index error = + 1 min. 37 sec.

RESULT OF CALCULATION.

Mean time.	Advance.	Longitude.
h. min. scc.	h. min. sec.	
6 03 44	0 36 15.7	

ENCAMPMENT IN DESERT VALLEY, AMONG BLACK ROCKY HILLS.

Determination of longitude, December 26, 1843-altitude of a Lyræ.

OBSERVATION.

Double altitude of a Lyrse.	Time of chronometer.
Deg. min. sec.	h. min. sec.
Deg. min. sec. 46 49 00	6 55 18.5

Index error = + 1 min. 40 sec.

Mean time.	Advance.	Longitude.
h. min. sec. 6 21 13	h. min. sec. 0 34 05.5	

ENCAMPMENT IN DESERT VALLEY, AMONG BLACK ROCKY HILLS.

Determination of latitude, December 26, 1843-altitude of Polaris.

OBSERVATION.

Double altitude of Polaris.	Time of chronometer.		
Deg. min. sec.	h. min, sec.		
Deg. min. scc. 87 01 50	6 59 30		

Index error = + 1 min. 40 sec.

RESULT OF CALCULATION.

True altitude.	Mean time.	Latitude.		
Deg. miu. sec.	h. min. sec.	Deg. min. sec		
43 30 44	6 25 32	42 00 09		

CAMP OF DECEMBER 29-30.

Deter

Tr

Determination of latitude, December 29, 1843-altitudes of Polaris.

OBSERVATIONS.

Double altitudes of Polaris.			Time of chronometer		
Deg.	min.	sec.	h.	min.	sec.
Deg. 85	57	50	7	11	58
85	57	20		13	40
85	57	20		15	07
85	58	00		16	14
85	58	10 ,		17	18

Index error = + 1 min. 40 sec.

True altitude.	Mean time.	Latitude.
Deg. min. 42 58	ec. h. min. sec. 9 6 42 07	Deg. min. sec. 41 27 50

ROCKY HILLS.

itude of Polaris.

chronon	
CHIOROH	ieter.

nin. sec

30

Latitude.

Deg. min. 90c

ltitudes of Polaris.

Latitude.

Deg. min. sec.

CAMP OF DECEMBER 29-30.

Determination of longitude, December 29, 1843-altitudes of a Cygni.

OBSERVATIONS.

Double altitudes of	a Cygni.	Time of chronometer.				
Deg. min.	sec.	h.	min.	861		
Deg. min. 79 50	50	7	20	12		
79 27	00		21 .	2		
79 07	40		22	t.		
78 33	20		24	03.0		
78 11	10		25	16.0		

Index error = + 1 min. 40 sec.

RESULT OF CALCULATION.

Mean time.	Advance.	Longitude.

NEW YEAR'S EVE CAMP.

Determination of latitude, December 31, 1843-altitudes of Polaris.

OBSERVATIONS.

Double attitudes of Polaris.		Time of chronometer.				
Deg.	min.	sec.	h.	min.	sec.	
85	39	20	7	32	49	
85	39	00		34	18	
85	38	50		35	44	
85	38	25		36	45	
85	38	40		37	54	
85	38	30	e,	39	27	
85	38	20		40	29	
85	37	50		41	41	
85	37	10		43	03	
85	37	30		44	34	

Index error = + 1 min. 40 sec.

True altitude.	Mean time.	Latitude.		
Deg. min. sec.	h. min. sec.	Deg. min. sec.		
42 48 58	7 09 34	41 49 55		

NEW YEAR'S EVE CAMP.

Determination of longitude, December 31, 1843-altitudes of a Cygni.

OBSERVATIONS.

FIRST SERIES.							SECONI	SERIES.			
	e altitu Cygn	ides of	Time of	f chron	ometer.		e altitu Cygn	ides of	Time o	f chron	ometer
Deg.	min.		h.	min.	sec.	Deg.	min.		h.	min.	sec.
	32	40	7	19	31.0	74	14	50	7	26	37.2
75	44	10	i	22	01.0	73	54	50		27	38.0
75	19	00	1	23	16.5	73	36	40	ı	28	33.0
74	59	40	1	24	17.0	73	18	25		29	30.5
74	27	35	l	25	24.5	73	01	35	1	30	21.6

Index error = + 1 min. 40 sec.

RESULT OF CALCULATION.

Mean time.	Advance.	Longitude.
h. min. sec. 6 56 37	h. min. sec. 0 29 06.3	

CAMP NEAR THE MUD LAKE.

Determination of longitude, January 3, 1844—altitudes of a Cygni. OBSERVATIONS.

Double altitudes of a Cygni.				Time	Time of chronometer.			
 		·						
Deg.	min.	sec.		h.	min.	sec.		
74	44	40		7	08	58.0		
74	22	00			10	07.0		
73	54	50			11	29.0		
 . 73	33	40			12	34 0		
73	11	15	•		13	43.0		

Index error = + 1 min. 45 sec.

RESULT OF CALCULATION.

M	lean ti	me.		Advan	ce.	Longitude.
h. 6	min. 43	sec. 47	h. 0	min. 27	sec. 34.8	

Det

Determ

-

h.

66

CAMP NEAR THE MUD LAKE.

itudes of a Cygni.

Time of chronometer.

min.

Longitude.

itudes of a Cygni.

chronometer.

sec. 58.0

07.0

29.0

34 0 43.0

Longitude.

min.

08

10

11

sec. 37.2

38.0 33.0 30.5

21.6

Determination of latitude, January 3, 1844-altitudes of Polaris.

OBSERVATIONS.

Double altitudes of Polaris.		tudes of Polaris. Time of chronometer.					
Deg.	min.	sec.	h.	min.	8€C.		
Deg. 84	35	30	7	18	18		
84	35	15		20	06	10	
84	35	50		22	04	• 3.	
84	35	15		24	40		
84	35	10		25	25		

Index error = + 1 min. 45 sec.

RESULT OF CALCULATION.

True altitude.	Mean time.	Latitude.
Deg. min. sec. 42 17 30	h. min. sec. 6 35 31	Deg. min. sec. 40 48 15 2

CAMP NEAR THE GREAT BOILING SPRING.

Determination of longitude, January 6, 1844—altitudes of a Cygni. OBSERVATIONS.

Double al	Double altitudes of a Cygni.		Tim	Time of chronometer.					
Deg.	min.	sec.	h.	min.	sec.				
Deg. 70	21	40	7	10	04.0				
70	03	50		10	56.0				
69	47	30		11	45.6				
69	28	20		12	47.0				
69	08	40		13	47.5				

Index error = + 1 min. 48 sec.

Mean time.	Advance.	Longitude.
h. min. sec. 66 44 28	h. min. sec. 0 27 23.7	

CAMP NEAR THE GREAT BOILING SPRING.

Detern

Double a

M

Determ

Do

True

Determination of latitude, January 6, 1844-altitudes of Polaris.

OBSERVATIONS.

Double altitudes of Polaris.			Time of chronometer.			
 Deg.	min.	sec.	h.	min.	sec.	
84	17	10	7	16	41	
84	17	20		18	29	
84	17	00		19	32	
84	16	50		20	54	
84	16	30		21	56	

Index error = + 1 min. 48 sec.

RESULT OF CALCULATION.

True altitude.		Mean time.	Latitude.		
£	Deg. min. sec.	h. min. sec.	Deg. min. sec.		
	42 08 19	6 52 02	40 39 44		

Determination of latitude, January 8, 1844, (same station)—meridian altitudes of the sun.

Double altitude of the sun's lower limb.	True central altitude.	Latitude.		
Deg. min. sec.	Deg. min. sec.	Deg. min. sec.		
53 35 35	27 03 07	40 39 49		

Mean latitude 40 deg. 39 min. 46 sec.

ENCAMPMENT ON PYRAMID LAKE.

Determination of longitude, January 12, 1844—altitudes of a Cygni.
OBSERVATIONS.

es of Polaris.

nometer.

sec.

Latitude.

min. sec.

tation)—meridian

min. sec.

Latitude.

FIRST SERIES.					SECOND SERIES.							
	e altitue Cygni		Time	of chr	onometer.	Double a	altitu Cygni		Tim	e of ch	ronomet	ter.
Deg.	min.	sec.	h.	min.	sec.	Deg. 62	min.		h.	min.	sec.	5
	59	00	6	45	14.5		03	25	6	51	08.5	
63	34	00		46	31.0	61	44	00	i	52	05.5	
63	15	50		47	24.0	61	28	45		52	53.0	
62	39	45		49	14.5	61	07	30		53	59.0	
62	20	25		50	14.0	60	48	10		54	59.0	

Index error = + 43 sec.

RESULT OF CALCULATION.

Mean time.	Advance.	Longitude.		
		-		

Determination of latitude, January 12, 1844—altitudes of Polaris. OBSERVATIONS.

ometer.	of chron	Time	Double altitudes of Polaris.		
 sec.	min.	h.	sec.	min.	Deg.
20	00	7	50	22	83
39	01	•	40	22	83
29	02		30	22	83
19	03		25	22	83
33	05		40	21	83
42	06		15	21	83
46	07		00	21	83
46	08		00	21	83
37	10		20	20	83
31	11		25	20	83

Index error = +43 sec.

True altitude.	Mean time.	Latitude.

Deter

Double Pr

Deter

Tr

ENCAMPMENT ON SALMON TROUT RIVER.

Determination of latitude, January 16, 1844-altitudes of Polaris.

OBSERVATIONS.

Doul	Double altitudes of Polaris.		Time of chronometer.			
1	Deg.	min.	sec.	h.	min.	sec.
	77	21	10	3	11	29 a. m.
	77	20	40		13	13
	77	19	20		14	32
	77	18	50		15	43
	77	18	50		16	45
	77	18	25		17	59
	77	18	00		19	12
	77	17	10		20	37
	77	16	30		21	45
	77	15	50		23	01

Index error = + 44 sec.

RESULT OF CALCULATION.

Truc altitude.	Mean time.	Latitude.		
Deg. min. sec. 38 38 23	h. min. sec. 2 55 04 a. m.	Deg. min. sec. 39 51 13		

Determination of longitude, January 16, 1844—altitudes of Arcturus. OBSERVATIONS.

Double altitudes of Arcturus.		Time of chronometer.			
Deg. m	in. sec.	h.	min.	sec.	
Deg. m 90 0	06 00	3	41	23.6 a. m	
	13 00		42	35.8	
90 5	57 50		43	43.0	
	1 35		45	38.0	
92 1	1 50		47	01.0	

Index error = + 44 sec.

	Mean tir	ne.	Advance.			Longitude.
<i>h</i> 3	. min. 21	sec. 42 a. m.	h. 0	min. 22	sec. 21.9	

des of Polaris.

no	meter.
	ec.
	29 a. m.
	3
	32
-	13
	45
- 1	59
	12
-	37
	45
	01

	Latitude		
g.	min. 51	sec. 13	

udes of Arcturus.

_			
	sec.		
	23.6	a.	m.
	35.8		
	43.0		
	38.0		
	01.0		

ronometer.

Longitude.	
------------	--

ENCAMPMENT ON SALMON TROUT RIVER. Determination of longitude, January 16, 1844-altitudes of Procyon.

OBSERVATIONS.

FIRST SERIES.							SECOND	SERIES.			
-	le altitu rocyon	ides of	Time	of chr	onometer.		e altitu Procyon		Time o	f chron	ometer.
Deg.	min. 45	sec. 00	h. 3	min. 26	sec. 31.2 a. m.	Deg.	nin. 23	sec. 50	h.	min. 33	sec.
69	16	20	ľ	27	52.0	67	01	50	,	34	15.4 15.0
68	45	25		29	20.5	66	39	10	j	35	22.0
68	16	40		30	44.0	66	13	50	ì	36	31.5
67	49	55	1	32	02.0	65	49	00	Ì	37	42.0

Index error = + 44 sec.

RESULT OF CALCULATION.

Mean time.	Advance.	Longitude.
h. min. sec. 3 10 02 a. m.	h. min. sec. 0 22 20.0	

CAMP ON A RIVER OF THE SIERRA NEVADA. Determination of latitude, January 18, 1844—altitudes of Polaris.

OBSERVATIONS.

Double alti	tudes o	f Polaris.	Tim	e of chi	ronometer.
Deg.	min.	sec.	h.	min.	sec.
Deg. 75	51	50	6	20	39 a. m.
75	51	45		22	25
75	51	50		24	07 ·
75	53	00		25	39
75	52	50		27	10
75	53	00		28	31

Index error = + 44 sec.

True altitude.	Mean time.	Latitude.		
Deg. min. sec.	h. min. sec.	Deg. min. sec.		
37 55 32	6 05 17 a. m.	39 24 16		

CAMP ON A RIVER OF THE SIERRA NEVADA.

Determination of longitude, January 18, 1844-altitudes of a Leonis.

OBSERVATIONS.

Double alt	itudes of	a Leonis.	Tim	e of chr	onometer.
Deg.	min.	sec.	h.	min.	sec.
Deg. 62	12	30	6	32	13.0 a. m.
61	31	00		34	05.0
60	28	30		36	48.5

Index error = +44 sec.

RESULT OF CALCULATION.

Mean time.			Advance.			Longitude.
h. 6	min. 13	sec. 59 a. m.	h. 0	min. 20	sec. 23.0	

Determination of longitude, January 18, 1844—altitudes of a Lyræ.

OBSERVATIONS.

	utudes c	of a Lyræ.	Time	e of chro	onometer.	
Deg.	min.	sec.	h.	min.	sec.	
Deg. 80	39	50	6	41	50.0 a. m.	
81	37	40		44	31.5	
82	15	45		46	14.0	

Index error = +44 sec.

RESULT OF CALCULATION.

Mean time.	Advance.	Longitude.
h. min. sec. 6 23 46 a. m.	h. min. sec. 0 20 25.4	

SEC

Determin

Do De

6 5 5

Mea

h. 6

Determina

Doub

Mean

h. min 6 43 ADA.

les of a Leonis.

nometer.

sec. 13.0 a. m. 05.0 48.5

Longitude.

udes of a Lyræ.

onometer.

sec. 50.0 a. m. 31.5 14.0

Longitude.

SECOND ENCAMPMENT ON A RIVER OF THE SIERRA NEVADA.

Determination of longitude, January 19, 1844—altitudes of a Cygni.

OBSERVATIONS.

Double	ouble altitudes of a Cygni.		Time o	of chrono	meter.
Deg.	min.	sec.	h.	min.	sec.
Deg.	54	50	6	35	59.0
60	27	25		37	23.5
60	10	20		38	18.0
59	52	35		39	15.0
59	32	30		40	18.0

Index error = + 45 sec.

RESULT OF CALCULATION.

Mean time.	Advance.	Longitude.
h. min. sec 6 18 46	h. min. scc. 0 19 28.5	

Determination of longitude, January 19, 1844—altitudes of a Orionis.

OBSERVATIONS.

ouble alti	tudes of	a Orionis.		Time	of chron	nometer.
Deg.	min.	sec.	1	h.	min.	sec.
Deg. 73	min. 24	00		7	01	01.6
73	52	50			02	22.0
74	22	50			03	47.0
74	48	00			04	58.0

Index error = + 45 sec.

Mean time.	Advance.	Longitude.
h. min. sec. 6 43 32	h. min. sec. 0 19 30.2	

TH

Do

Mes

Determin

Doub

True al

Determi

SECOND ENCAMPMENT ON A RIVER OF THE SIERRA NEVADA.

Determination of latitude, January 19, 1844—altitudes of Polaris.

OBSERVATIONS.

Double a	titudes o	f Polaris.	Time	of chron	ometer
Deg.	min.	sec.	h.	min.	sec
Deg. 81	32	10	6	43	20
81	32	00		44	45
81	31	20		46	06
81	31	25		47	26
81	30	45		48	36
81	30	20		50	13
81	29	45		51	24
81	29	25		53	10
81	28	45		54	56
81	29	00		56	10

Index error = + 45 sec.

RESULT OF CALCULATION.

True altitude.	Mean time.	Latitude.		
Deg. min. sec. 40 44 33	h. min. sec. 6 30 14	Deg. min. sec. 39 19 21		

THIRD ENCAMPMENT ON A RIVER OF THE SIERRA NEVADA.

Determination of latitude, January 21, 1844—altitudes of Polaris.

OBSERVATIONS.

Double altitud	les of Polaris.	Time of chronometer.			
Deg. m	in. sec.	h.	min.	sec.	
Deg. mi		7	43	27	
80 29	9 45		45	03	
80 30	0 00		46	38	
80 0	1 25	8	37	13	
80 0	1 20		38	29	
80 00	0 20		40	03	
79 59	50		41	. 29	
79 59	9 10		42	30	

Index error = +50 sec.

True altitude.	Mean time.	Latitude.		
Deg. min. sec.	h. min. sec.	Deg. min. sec.		
40 03 01	7 54 12	39 01 53		

RA NEVADA. Sudes of Polaris,

ron	ometer.
n. 3 4 6 6 7 8 8 0 1 1 3 3 4 6 6 7 8 6 6 6 7 8 8 9 9 9 9 9 9 9 9 9 9 9 9 9 9 9 9 9	sec. 20 45 06 26 36 13 24 10 56
De	Latitude.
itu	NEVADA. des of Polar
chr	onometer.
chr	onometer. sec. 3 27 5 03

La	titude.	
Deg.	min.	sec.
39	01	53

THIRD ENCAMPMENT ON A RIVER OF THE SIERRA NEVADA.

Determination of longitude, January 21, 1844—altitudes of Procyon.

OBSERVATIONS.

Double alt	itudes o	f Procyo	n.	Time	of chron	ometer.
Deg.	min. 58	8€C.		h.	min.	sec.
55	58	<i>sec</i> . 20	•	7	54	16.0
74	20	50	1	8	45	10.0
74	49	50			46	32.6

Index error = + 50 sec.

RESULT OF CALCULATION.

Mean time.	Advance.	Longitude.
h. min. sec. 8 01 45	h. min. sec. 0 18 19.0	•
8 01 45	0 18 19.0	

FOURTH ENCAMPMENT, NEAR A GAP.

Determination of latitude, January 22, 1844—altitudes of Polaris.

OBSERVATIONS.

Double altitudes of Polaris.		Time of chronometer.			
Deg.	min.	sec.	h.	min.	sec.
80	12	20	7	28	41
80	11	15		30	05
80	10	45		31	41
80	10	15		32	48
80	10	15		33	48
80	09	40		35	01
80	09	20		36	13
. 80	08	40		37	30
80	08	00		38	59
80	07	10		40	40

Index error = + 50 sec.

True altitude.	Mean time.	Latitude.
Deg. min. sec.	h. min. sec.	Deg. min. sec.
40 04 09	7 16 35	38 49 54

CAMP ON

Determine

Double alti Procyo

Deg. min 53 57

Mea

Determin

Dou

FOURTH ENCAMPMENT, NEAR A GAP.

Determination of longitude, January 22, 1844—allitudes of Procyon. OBSERVATIONS.

Double altitudes of Procyon.				Time	of chron	ometer.
Dεg. 56	min.	sec.		h.	min.	sec.
56	57	20	i	7	52	12
57	34	20	•		53	51
58	13	25			55	39

Index error = + 50 sec.

RESULT OF CALCULATION.

Mean time.	Advance.	Longitude.
h. min. sec. 7 36 01	h. min. sec. 0 17 52.8	

CAMP ON A SOUTHERN BRANCH OF THE STREAM OF ENCAMPMENT OF 22d TO 23d.

Determination of latitude, January 23, 1844—altitudes of Polaris.

OBSERVATIONS.

Double altitudes of Polaris.			Time o	of chrono	ometer.
De	g. nin	. sec.	h.	min.	sec.
De 7	44	50	7	23	58
7		40		25	27
7	43	45		27	00
7	42	45		28	04
7	42	35		29	01
7	42	40		30	07
7	41	35		31	28
7	41	10		32	35
7	40	30		33	49
7	40	25		34	54

Index error = + 50 sec.

True altitude.	Mean time.	Latitude.
Deg. min. scc.	h. min. sec.	Deg. min. sec.
39 50 30	7 13 01	38 36 19

titudes of Procyon.

chronometer.

sec. 12

51

min.

53 55

P.

CAMP ON A SOUTHERN BRANCH OF THE STREAM OF ENCAMPMENT OF 22d TO 23d.

Mermination of longitude, January 23, 1844—altitudes of Procyon.

OBSERVATIONS.

FIRST 8	ERIES.	SECOND	SERIES.
Double altitudes of Procyon.	Time of chronometer.	Double altitudes of Procyon.	Time of chronometer.
Deg. min. sec. 53 57 20 54 24 30 54 45 20 55 03 25 55 20 30	h. min. sec. 7 33 · 41.5 39 53.4 40 49.0 41 36.4 42 21.5	Deg. min. sec. 55 41 10 55 58 50 56 20 00 56 41 10 56 57 20	h. min. sec. 7 43 16.0 44 02.2 44 59.5 45 56.4 46 38.0

Index error = +50 sec.

RESULT OF CALCULATION.

Advance.	Longitude.
h. min. sec. 0 16 37.0	
	h. min. sec.

ENCAMPMENT ON THE HEAD WATERS OF A STREAM.

Determination of longitude, January 24, 1844—altitudes of Procyon.

OBSERVATIONS.

Double altitudes of Procyon.	Time of chronometer.		
Dcg. min, sec.	h. min. sec.		
$egin{array}{lll} Deg. & \emph{min.} & \emph{sec.} \ & 53 & 07 & 20 \end{array}$	7 31 37.7		
53 35 15	32 51.0		
53 58 45	33 53.4		
54 16 40	34 40.5		
54 40 50	35 42.7		
55 00 20	36 36.0		

Index error = +48 sec.

RESULT OF CALCULATION.

Mean time.	Advance.	Longitude.
h. min. sec. 7 18 16	h. min. sec. 0 15 57.8	

Longitude.

OF ENCAMPMENT OF

titudes of Polaris.

f chronometer.

Latitude.

Deg. min. sec. 38 36 19

ENCAMPMENT ON THE HEAD WATERS OF A STREAM. Determination of latitude, January 24, 1844—altitudes of Polaris. OBSERVATIONS.

Double altitudes of Polaris.		Time of chronometer.			
Deg.	min.	sec.	h.	min.	sec.
Deg.	11	00	7	40	13
79	10	00		42	14
79	10	00		43	36
79	08	25		45	03
79	07	35		47	13
79	07	20		48	22
79	06	40		49	55
79	05	45		51	18
79	05 '	00		52	36
79	04	30		53	56

Index error = + 48 sec.

RESULT OF CALCULATION.

True altitude.	Mean time.	Latitude.	
Deg. min. sec.	h. min. sec.	Deg. min. sec	
39 33 02	7 31 29	38 24 28	

CAMP ON A LARGE STREAM.

Determination of longitude, January 26, 1844—altitudes of the sun. OBSERVATIONS.

	finst 8	ERIES.	SECOND SERIES.								
Double altitudes of the sun's lower limb.		Time of	f chron	ometer.	Double altitudes of the sun's lower limb.		Time of chronometer.				
Deg. 38	min.	scc.	h.	min.	sec.	Deg.	min.	sec.	h.	min.	sec.
38	52	00	9	33	46.5	39	50	30	9	37	23.7
39	05	50		34	36.4	39	58	05		37	53.0
39	15	30		35	12.6	40	07	10		38	28.3
39	25	50		35	51.0	40	16	35		39	01.5
39	39	00		36	44.2	40	25	45		39	36.2

Index error = +50 sec.

RESULT OF CALCULATION.

Mean time.	Advance.	Longitude.
h. min. sec. 9 20 44	h. min. sec. 0 16 07.5	·

Determin

Double a

True cen

32

Determina

True

Deg. 57

STREAM.
itudes of Polaris.

min.	sec.
40	13
42	14
43	36
45	03
47	13
48	22
49	55
51	18
52	36
53	56

Deg.	min.	sec.
	24	

Latitude.

ultitudes of the sun.

or or or or or or or or or or or or or o	9	

OND SERIES.

the	Time of chronometer.							
	h.	min.	sec.					
	9	37	23.7					
		37	53.0					
		38	28.3					
		39	01.5					
		90	36.2					

Lon	gitude.

CAMP ON A LARGE STREAM.

Description of latitude, Jan. 26, 1844—meridian altitudes of the sun. OBSERVATIONS.

Double altitudes	uble altitudes of the sun's lower limb.			Time of chronometer.			
Deg.	min.	sec.	h.	min.	sec.		
65	18	50	0	23	44		
65	19	00		25	00		
65	20	15		27	10		
65	20	15 .		28	19		
65	20	00		29	54		
65	19	50		31	04		
65	19	30		32	31		
65	18	15		34	03		
65	17	05		35	07		
65	16	15		36	21		

Index error - + 50 sec.

RESULT OF CALCULATION.

True central altitude.		Apparent time of transit.			Latitude.	
Deg. 32	min.	sec.	h.	min.	sec.	
32	55	20	0	28	35	

Mermination of longitude, January 26, 1844—distance from the moon's first limb to Venus.

OBSERVATIONS WITH THE CIRCLE.

Time of chronometer.			Circle reading.		
h.	min.	sec.	Deg.	min.	sec.
6	58	05			
	59	57			
7	01	20			
	02	27			
	03	54			
	04	58			
	06	15			
	07	06			
	08	17			
	09	19			
	10	18			
	11	25			
	12	31			
	13	31	80	35	40

True distance.		Mean time at Greenwich.			Longitude.			
Deg.	min.	sec.	h.	min.	sec.	Deg.	min.	sec.
57	55	18	14	57	48.8	121	49	52

CAMP ON A LARGE STREAM.

Determination of latitude, January 26, 1844-altitudes of Polaris.

OBSERVATIONS.

Double alt	itudes o	f Polaris.	Time of chronometer.				
Deg.	min.	sec.		h.	min.	sec.	
Deg. 78	53	30		7	39	59	
78	53	45			42	02	
78	52	10			43	08	
78	51	50			44	42	
78	51	15			46	19	

Index error = + 50 sec.

RESULT OF CALCULATION.

True altitude.	Mean time.	Latitude.		
Deg. min. sec.	h. min. sec.	Deg. min. sec.		
39 25 29	7 27 20	38 18 01		

Determination of longitude, January 26, 1844—altitudes of Procyon.

OBSERVATIONS.

Do	uble altit	udes of	Procyon.	Time of chronometer.			
	Deg.	min.	sec.	h.	min.	sec.	
	Deg.	15	20	7	31	49.5	
-	56	43	25		33	03.0	
	57	16	40		34	32.0	
	57	42	50		35	41.0	
	58	08	40		36	49.0	

Index error = + 50 sec.

RESULT OF CALCULATION.

	N	lean tim	ie.		Advanc	е.	Longitude.
<u>Approximation</u>	h. 7	min. 18	sec. 30	h. 0	min. 15	sec. 53.2	

CAMP ON
Determinat

Double altitude Procyon.

Mean tir

18

Determinat

Double a

True altitu

Deg. min. 39 39

3

CAMP ON THE SAME STREAM AS ON THE NIGHT OF JANUARY 18-19.

Determination of longitude, January 30, 1844—altitudes of Procyon.

OBSERVATIONS.

des of Polaris.

nometer.

sec.

Latitude.

Deg. min. sec. 38, 18 01

ronometer.

sec. 49.5 03.0 32.0 41.0 49.0

Longitude.

udes of Procyon.

	FIRST SERIES						SECOND SERIES.							
	e altitu Procyor	ides of	Time o	f chron	ometer.		e altitu rocyor	ides of	Time of	chron	ometer.			
Deg.	min.	sec.	h.	min. 08	sec. 09.0	Deg.	min. 05	sec.	h.	min.	sec.			
61	44	20	'	09	33.0	63	24	30	•	14	03.4			
62	08	15		10	37.0	63	44	00		14	56.5			
62	26	40		11	26.2	64	07	00		16	01.4			
62	45	40		12	18.3	64	25	45		16	52.0			

Index error = +52 sec.

RESULT OF CALCULATION.

1	Mean time.			Retard.		<u> </u>	Longitude.	
ν. 7	min. 18	sec. 35	h. 0	тіп. 05	sec. 52.6			

Determination of latitude, January 30, 1844—altitudes of Polaris.

OBSERVATIONS.

Double altitu	des of F	olaris.	Time of chronometer.				
Deg. n	uin. s	30.	h.	min.	sec.		
		0	7	19	55		
79	22	50		21	38		
79	22 (00		22	45		
		10		24	01		
		30		25	23		
79		10		26	27		
79		50		27	35		
79		10		28	37		
79		10		29	26		
79		15		30	24		

Index error = + 52 sec.

Tru	e altitud	e.	1	dean tin	ne.	I	atitude.	
Deg.	min.	sec.	h.	min.	sec.	Deg. 39	min.	sec.
39	39	20	7	31	31		37	18

FIRST CAMP IN THE PASS OF THE SIERRA NEVADA.

Determination of latitude, Feb. 5, 1844—meridian altitudes of the sun.

OBSERVATIONS.

altitudes	of the s	un's lower limb.	Time of chronometer.				
Deg.	min.	sec.	h.	min.	sec.		
70	02	35	0	00	48		
70	03	30		01	52		
70	04	25		04	34		
70	04	40		05	19		
70	04	15		06	08		
70	04	45		06	59		
70	04	40		07	44		
70	04	20		08	25		
70	04	20		09	54		
70	04	00		10	57		
70	03	35		12	03		
70	02	50		13	02		

Index error = +52 sec.

RESULT OF CALCULATION.

True central altitude.	Apparent time of transit.	Latitude.		
Deg. min. sec. 35 17 49	h. min. sec. 0 06 49	Deg. min. sec. 38 42 26		

Determination of longitude, February 5, 1844—altitudes of the sun. OBSERVATIONS.

FIRST SERIES.								SECOND	SERIES.		
	altitude lower	es of the	Time	of chro	nometer.		altitud lower	les of the limb.	Time o	f chron	ometer.
Deg.	min. 28	sec.	h.	min. 52	sec. 40.0	Deg.	min. 46	sec.	h. 2	min. 55	sec. 13.0
45	20	15	-	53	11.3	44	41	15	-	55	37.4
45	09	30		53	48.7	44	33	55		56	01.4
45 44	01 51	15 15		54 54	19.2 47.3	44	27 22	50 35		56 56	23.7 44.5

Index error = + 52 sec.

RESULT OF CALCULATION.

M	lean tim	e.		Retard	•	Longitude.
h. 3	min. 02	sec. 20	л. О	min. 07	sec. 27.3	

Determination

Double al

Mean time

h. min. 7 02

Determination

Double a

True altitu

Deg. min. 39 30

THE LONG CAMP.

Α.

ter.

itude.

min.

42

ES.

sec.

es of the sun.

ne of chronometer.

56 23.7 44.5

h. min. 55 55 56 37.4 01.4

ongitude.

sec. 13.0

es of the sun.

Determination of longitude, February 14, 1844-altitudes of Procyon. OBSERVATIONS.

Double altit	udes of	Procyon.	Time of chronometer.				
Deg.	min.	sec.	h.	min.	sec.		
77	06	50	6	48	02.0		
77	38	00		49	32.0		
77	56	50		50	28.0		
78	17	40		51	28.5		
78	37	30		52	27.0		

Index error = +52 sec.

RESULT OF CALCULATION.

Mean time.	an time. Retard.				Longitude.			
h. min. s 7 02 0		h. 0	min.	sec. 36.1	Deg. 120	min. 25	sec. 57	

Determination of latitude, February 14, 1844—altitudes of Polaris. OBSERVATIONS.

Double alt	itudes o	f Polaris.	Time	of c' m	ometer.
Deg.	min.	sec.	· h.	min.	sec.
Deg. 79	06	20	6	55	48
79	05	30		57	09
79	03	50		58	23
79	03	20		59	43
79	02	00	7	00	59
79	01	35		01	51
79	00	50		02	58
79	00	10		03	58
79	00	00		04	53
78	58	35		05	54

Index error = +52 sec.

True altitude.	Mean time.	Latitude.
Deg. min. sec.	h. min. sec.	Deg. min sec.
39 30 22	7 12 46	38 41 03

THE LONG CAMP.*

Determination of time, February 19, 1844-altitudes of the sun.

OBSERVATIONS.

	Frast Series.							SECOND 8	ERIES.		
Double al			Time	of chre	onometer.		altitude lower	es of the limb.	Time	of chro	onometer.
Deg. 48 49 49 49 49	min. 45 02 09 17 26	sec. 15 10 40 40 05	h. 9	min. 00 01 01 01 02	sec. 08.4 04.3 29.2 56.5 26.4	Deg. 49 49 49 50	min. 35 43 49 58 08	sec. 10 00 30 50 50	h. 9	min. 02 03 03 04 04	sec. 56.0 23.0 46.2 18.4 51.0

Index error = +50 sec.

RESULT OF CALCULATION.

Appropriation in their	1	Mean tin	ne.		Retar	d.
	h. 9	min. 16	sec. 21	h. 0	min. 13	sec. 42.8

 $^{^{\}bullet}$ The daily losing rate of the chronometer, obtained from the observations at this place, is 25.82 seconds.

Determinati

Double altitud

True central

Deg. 39 min. 56

THE LONG CAMP.

Determination of latitude, February 19, 1844—meridian altitudes of the sun.

OBSERVATIONS.

ble altitude	s of the	sun's lower limb.	Time of	of chrone	meter.
Deg.	min.	sec.	h.	min.	sec.
79	17	20	11	50	58
79	17	50		51	54
79	19	10		52	44
79	19	05		53	27
79	19	40		54	10
79	20	55		55	21
79	21	20		56	15
79	21	20		57	32
79	21	50		58	25
79	21	55		59	15
79	22	05	0	00	17
79	22	υ0		01	14
79	21	45		02	09
79	21	35		02	59
79	21	20		03	55
79	20	15		05	14
79	20	00		06	09
79	18	30		07	39

Index error = + 50 sec.

RESULT OF CALCULATION.

True central altitude.	Apparent time of transit.	Latitude.		
Deg. min. sec. 39 56 36	h. min. sec. 11 59 30	Deg. min. sec. 38 41 51		

the sun.

of chronometer.

 min.
 sec.

 02
 56.0

 03
 23.0

 03
 46.2

 04
 18.4

 04
 51.0

at this place, is

CAMP ON THE RIO DE LOS AMERICANOS, (HIGH IN THE MOUNTAIN.)

Determination of longitude, February 24, 1844—altitudes of a Lyra.

OBSERVATIONS.

Double al	titudes o	of a Lyre.	Time	of chror	ometer.
Deg.	min.	sec.	h.	min.	sec.
81	00	00	3	42	52.4 a. m
81	35	30		44	30.0
82	01	45		45	40.6
82	25	50		46	46.3
82	59	10		48	18.6

Index error = +50 sec.

RESULT OF CALCULATION.

Mean time.	Retard.	Longitude.	
h. min. sec.	h. min. sec.	Deg. min. sec.	
4 00 55 a. m.	0 15 17.2	120 34 20	

Determination of latitude, February 24, 1844—altitudes of Polaris.

OBSERVATIONS.

Double altitudes of	Polaris.	Time	of chro	onometer.
Deg. min.	sec.	h.	min.	sec.
Deg. min 74 44	20	3	54	08 a. m.
74 45	10		56	00
74 46	00		58	04
	45		59	34
74 46	30	4	00	51

Index error = +50 sec.

RESULT OF CALCULATION.

True altitude.	Mean time.	Latitude.
Deg. min. sec.	h. min. sec.	Deg. min. sec.
37 21 56	4 13 00 a. m.	38 46 58

Determ

Double altitudes sun's lower lin

Determinati

Double altiv

1

True centr

MOUNTAIN.)

des of a Lyra.

meter.

sec. 52.4 a. m. 30.0 40.6

46.3 18.6

ongitude.

min. sec. 34 20

es of Polaris.

meter.

)8 a. m.)0 4

atitude.

min. sec. 46 58

NUEVA HELVETIA.

Determination of time, March 10, 1844-altitudes of the sun.

OBSERVATIONS.

FIRST SERIES.					1		SECOND	SERIES.		
Double altitude sun's lower l		Time of	f chron	ometer.		altitud lower	es of the limb.	Time o	f chron	ometer.
Deg. min. 37 40 38 00 38 14 38 33 38 45	sec. 15 50 50 10 45	h. 7	min. 45 46 47 47	sec. 33.0 32 0 08.0 59.5 33.6	Deg. 38 39 39 39 39	min. 58 16 27 40 53	sec. 00 00 45 00 50	h. 7	min. 49 49 50 51	sec. 06.7 59.0 30.5 04.4 43.0

RESULT OF CALCULATION.

Mean time.	Retard.
h. min. sec.	h. min. sec.
8 06 28	0 17 38.9

Determination of latitude, March 14, 1844—meridian altitudes of the sun.

OBSERVATIONS.

altitudes	of the s	ın's lower limb.	Time o	of chrono	meter.
Deg.	min.	sec.	h.	min.	sec.
96	49	40	11	21	36
97	05	05		25	22
97	17	50		29	59
97	31	00		33	28
97	37	00		35	56
97	40	40		37	3.3
97	41	30		38	35
97	51	50		46	58
97	52	30		47	58
97	52	16		52	00

Index error = - 6 sec.

True central altitude.	Apparent time of transit.	Latitude.

NUEVA HELVETIA.

Determination of latitude, March 14, 1844—altitudes of Polaris.

OBSERVATIONS.

Double altitudes of Polaris.		Time o	f chron	ometer.	
Deg	. min.	sec.	h.	min.	sec.
77	08	40	7	11	16
77	07	30		12	55
77	07	00		14	37
77	06	10		15	49
77	05	00		16	56
77	04	00		18	15
77	02	55		19	27
77	01	50		20	31
77	01	40		21	51
77	00	30		23	33

Index error = - 4 sec.

RESULT OF CALCULATION.

True	altitude		7	Mean tin	ne.	1	Latitude.	
Deg. 38	min. 31	sec. 01	h. 7	min. 37	sec. 02	Deg. 38	min. 34	sec. 45

Determination of latitude, March 15, 1844—meridian altitudes of the sun. OBSERVATIONS.

Pouble altitudes of the sun's lower limb.		sun's lower limb.	Time	of chrone	meter.
Deg. 98	min.	sec.	h.	min.	sec.
98	35	30	11	42	35
98	37	30		43	41
98	38	20		45	09
98	38	20		46	02
98	39	10		47	03
98	39	20		48	31
98	39	20		49	22
98	39	00		50	30
98	39	00		51	24
98	38	40		52	22
98	38	30		53	19
98	37	15		54	28
98	36	15		55	33

Index error - 4 sec.

RESULT OF CALCULATION.

True central altitude.	Apparent time of transit.	Latitude.
Deg. min. sec.	h. min. sec.	Deg. min. sec.
49 35 01	11 49 04	38 34 40

Determinal

	altitu.le		
sun's	lower	limb	- 1

-	_	_
Deg.	min.	sec.
43	27	40
43	40	00
43	50	00
44	00	10
44	12	40

Mean

n.	7762
8	1

Mermination of

Double	altitudes of

Deg.	n
10%	
102	
102	
102	
102	
102	
102	
102	

True central altitud

Deg.	min.	scc.
51	32	58

Mean of latitudes tak

NUEVA HELVETIA.

Determination of time, March 16, 1844-altitudes of the sun.

Polaris.

ıde.

s of the sun.

de.

OBSERVATIONS.

	FIRST SERIES.							SECOND	BERIES.		
Suble altitules of the sun's lower limb.			of chro	nometer.	Double a	altitude lower		Time of chronometer			
Deg.	min. 27	sec. 40	h.	min. 48	sec. 23.2	Deg.	min.	sec. 10	h.	min. 50	sec. 55.2
43	40	00	•	48	58.5	44	31	35	'	51	20.4
43	50	00		49	27.4	44	42	00		51	53.0
44	00	10		49	54.0	44	56	30		52	30.4
44	12	40		50	28.6	45	07	50		53	00.5

Index error = - 5 sec.

RESULT OF CALCULATION.

Mean time.	F: ard.
h. min. sec.	h. min. sec.
8 10 39	0 19 58.0

klermination of latitude, March 20, 1844—meridian altitudes of the sun.

OBSERVATIONS.

able altitudes of the sun's lower limb.		Time of chronometer.					
Deg.	min.	sec.	h.	min.	sec.		
102	35	00	11	44	52		
102	35	30		45	52		
102	35	00		46	44		
102	35	10		47	34		
102	34	50		48	26		
102	34	40		49	14		
102	33	35		50	57		
102	32	00		51	58		

Index error = + 8 sec.

RESULT OF CALCULATION.

True central altitude.	Apparent time of transit.	Latitude.
Deg. min. sec.	h. min. sec.	Deg. min. sec.
51 32 58	11 46 55	38 35 15

Mean of latitudes taken at this station between the 10th and 22d of March = 38° 34' 42''.

NUEVA HELVETIA.

Determination of time, March 22, 1844-altitudes of the sun. OBSERVATIONS.

FIRST SERIES.								SECOND	SERIES,		
Double altitudes of the sun's lower limb.		Time of chronometer.			Double altitudes of the sun's lower limb.			Time of chronometer.			
Deg.	min.	sec.	h.	min.	sec.	Deg.	min.	sec.	h.	min.	sec.
46	31	10	7	43	32.5	47	21	50	7	45	52.0
46	41	35		44	00.0	47	29	40		46	12.4
46	50	00		44	22.5	47	38	10		46	36.0
47	04	20		45	04.0	47	45	50		46	56.4
47	14	45	1	45	32.0	47	55	10		47	20.6

Index error = + 8 sec.

RESULT OF CALCULATION.

Mean tin	ne.	Retard.				
h. min. 8 08	sec. 23	h. 0	min. 22	sec. 50.2		
8 08	23	0	22	90.2		

ENCAMPMENT ON THE RIO DE LOS MUKELEMNES.

Determination of longitude, March 25, 1844-altitudes of the sun. OBSERVATIONS.

	FIRST SERIES.							SECOND	SERII	is.	
	altitud lower	es of the limb.	Time	of chro	nometer.	Double a	ltitude lower		Tim	e of chr	onomet
Deg.	min. 16	sec. 25	h. 3	min. 30	sec. 49.5	Deg.	min. 19	sec.	h 3	. min. 33	sec. 21.4
52 51	05 52	15 10		31 31	20.5 54.6	51 51	11	40 50		33 34	42.5 11.6
51	41	10		32	26.0	50	52	50	•	31	34.0
51	30	40		32	51.0	50	44	35		34	56.0

Index error = +10 sec.

RESULT OF CALCULATION.

Mean time.	Retard.	Longitude.				
h. min. sec.	h. min. sec.	Deg. min. sec.				
3 58 39	0 25 23.7	121 23 03				

^{*}The daily losing rate of the chronometer, obtained from the observations at this place, is 25".7

ENC Determinat

Double al

True altitude

Deg. min.

ENC Determination

FIRST

Double altitudes of the sun's lower limb.

> > Mean time.

min.

54

f the sun.

ime of chronometer.

h. min. sec. 7 45 52.0 46 12.4 46 36.0 46 56.4

20.6

7

sec. 50.2

NES. les of the sun.

ERIES.

Time of chronometer

h. min. sec. 3 33 21.4 33 42.5 34 11.6 31 34.0 34 56.0

Longitude.

g. min. sec. 1 23 03

this place, is 25".7

ENCAMPMENT ON THE RIO DE LOS MUKELEMNES.

Determination of latitude, March 25, 1844—altitudes of Polaris.

OBSERVATIONS.

ouble	altitudes o	of Polaris.	Time o	of chrono	meter.
Deg	. min.	sec.	ħ.	min.	sec.
75	32	30	7	22	23
75	31	25		23	28
75	29	50		25	10
75	29	25		26	07
75	28	40		27	22
75	27	40		28	21
75	26	00		29	51
75	26	40		31	14
75	24	45		32	21
75	23	45		33	10

Index error = +10 sec.

RESULT OF CALCULATION.

Tr	ue altitu	ıde.	м	ean tim	е.	Latitude.			
Deg. 37	min. 42	8°C. 52	h. 7	min. 53	sec. 21	Deg. 38	min. 08	sec. 23	The same same

ENCAMPMENT ON THE RIO DE LAS CALAVERAS.

Determination of longitude, March 26, 1844—alti/udes of the sun.

OBSERVATIONS.

FIRST SERIES.						SECOND	SERIES	•			
	ltitudes ower I	of the	Time o	f chror	ometer.	Double sun's	altitud lower		Time	of chron	nometer.
Deg.	min.	sec.	h.	min.	sec.	Deg.	min.	sec.	h.	min.	sec.
54	06	00*	3	26	21.0	53	05	00	3	29	03.5
53	51	45		26	59.4	52	58	30		29	22.5
53	37	50		27	34.4	52	48	35		29	48.7
53	26	30		28	03.6	52	39	10		30	14.0
53	15	10		28	36.7	52	26	10		30	49.4

Index error = + 12 sec.

Mean time.			Retard	•	L	ongitude	••
h. min. s	ec.	h.	min.	sec	Deg.	min.	sec.
3 54 5	8	0	26	16.3	121	16	22

ENCAMPMENT ON THE RIO DE LAS CALAVERAS.

Determination of latitude, March 26, 1844—altitudes of Polaris.

OBSERVATIONS.

Double al	titudes o	f Polaris.	Time of chronometer.		
Deg.	min.	sec.	h.	min.	sec.
75	14	35	7	23	33
75	14	10		24	44
75	13	15		26	07
75	12	40		27	30
75	11	00		29	07
75	09	50		30	32
75	08	25		32	20
75	07	40		33	31
75	05	30		35	31
75	04	35		37	23

Index error = + 12 sec.

RESULT OF CALCULATION.

Tr	True altitude,		Mean time.			Latitude.		
Deg. 37	min.	sec.	h.	min.	sec.	Deg.	min.	sec.
	33	55	7	56	22	38	02	48

ENCAMPMENT ON STANISLAUS RIVER. Determination of latitude, March 28, 1844—altitudes of Polaris. OBSERVATIONS.

Double altitudes of Polaris.			Time of chronometer		
Deg. 74	min.	sec.	h.	min.	sec.
74	07	00	7	55	32
74	06	20		56	52
74	06	00		57	49
74	05	00 *		59	13
74	04	10	8	00	18
74	03	20		01	37
74	02	00		03	22
74	01	00		05	03
73	59	50		06	22
73	58	20		08	38

Index error = + 12 sec.

RESULT OF CALCULATION.

True altitude.		Mean time.			Latitude.			
 Deg. 37	min. 00	sec. 28	h. 8	min. 28	sec. 02	Deg.	min. 42	sec. 26

Determination

		Plust				
Muble altitudes of Capella.						
Drz.	min.	sec.				
91	02	45				
:0	34	20				
91)	0.1	40				

Mean time.

20

	SECO
1.	in allan

min.

Double	altitudes	of th
-	n.	

Deg.	711
54	2
52	13
52	0
51	5
5 l	40

	Mean time.				
h.	min. 05	sec.			

ENCAMPMENT ON STANISLAUS RIVER.

Determination of longitude, March 28, 1844—altitudes of Capella.

OBSERVATIONS.

of Polaris.

ometer.

Latitude.

min. 02

es of Polaris.

nometer.

13 18

Latitude.

min. sec.

	PIRST SERIES.							SECOND	SERIES.		
	a'titu apella	les of	Time o	f chron	ometer.		o altitu Japella		Time o	of chron	ometer
Dr	min. 02	sec.	h.	min.	sec. 31.5	Deg.	min. 48	sec. 50	h.	min. 18	eec. 05.0
50 90	34	20 40		12	54.0 30.0	98 88	27	50 00		19	$06.3 \\ 57.5$
49 49	59 15	20 30		15 16	35,5 46,0	87 86	47 39	10		21	08.0 26.5

Index error = +12 sec.

RESULT OF CALCULATION.

3	lean tim	e.		Retard.		Lo	ngitude.	
h.	min.	sec.	h.	min.	sec.	Deg.	min.	sec.
	44	4 t	U	27	16.9	121	07	13

SECOND ENCAMPMET ON STANISLAUS RIVER.
belormination of longitude, March 31, 1844—altitudes of the sun.

OBSERVATIONS.

Double altitudes	of the st	un's lower limb.	Time	e of chro	nometer.	
Deg.	min.	sec.	h.	min.	sec.	
5:	27	45	3	34	30.0	
52	15	35		35	00.5	
52	00	10		35	42.6	
51	51	00		36	05.4	
51	40	50		36	33.4	

Index error = + 10 sec.

Mean time.		Retard.			Longitude.		
h. min.	sec. 59	h. 0	nin. 30	sec. 25. l	Deg. 120	min. 46	sec 30

SECOND ENCAMPMENT ON STANISLAUS RIVER. Determination of latitude, March 31, 1844—altitudes of Polaris.

OBSERVATIONS.

Double alt	itudes o	f Polaris.	Time of chronometer.			
Deg.	min.	sec.	· h.	min.	sec.	
73	46	00	8	04	57	
73	44	50		06	42	
73	44	25		08	00	
73	43	25		09	15	
73	43	10		11	23	
73	41	15		12	23	
73	40	40		13	45	
73	39	40		15	16	
73	39	00		16	18	
73	38	10		17	37	

Index error = + 10 sec.

RESULT OF CALCULATION.

True altitude.	Mean time.	Latitude.		
Deg. min. sec.	h. min. sec.	Deg. min. sec.		
36 49 46	8 42 20	37 15 43		

ENCAMPMENT ON A LARGE TRIBUTARY TO SAN JOAQUIN RIVER. Determination of latitude, April 3, 1844—altitudes of Polaris.

OBSERVATIONS.

Dou	Double altitudes of Polaris.			Time of chronometer.		
	Deg.	min.	sec.	h.	min.	sec.
	73	35	30	7	09	09
	73	34	30		10	14
	73	33	45		11	27
	73	32	00		12	55
	73	32	00		14	07
	73	31	00		15	12
	73	30	15		16	14
1.	73	29	30		17	31
	73	28	25		19	14
	73	27	20		20	23

Index error = + 15 sec.

RESULT OF CALCULATION.

True altitud	le.	Mean time.			Latitude.			
Deg. min.	sec.	h.	min.	sec.	Deg.	min.	8fc.	
36 44	32	7	47	45		22	05	

E NCA Detern

Double altit

.....

h. 8

Me

Detern

Doul

True al

Deg. 36 RIVER. udes of Polaris.

chronometer.						
in.	sec.					
)4	57					
)6	42					
8	00					
9	15					
11	23					
12	23					
13	45					
15	16					
16	18					
17	37					

chro	nometer.	
in.	sec. 57	

Deg.	min.	sec.
37	15	43
01	10	40

JOAQUIN RIVER. tudes of Polaris.

of	chronometer.	
----	--------------	--

min.	sec.	
09	09	
10	14	
11	27	
12	55	
14	07	
15	12	
16	14	
17	31	
19	14	
20	23	

La	tit	ոժ	e.

Deg. m	in. sec.
37 2	2 05

ENCAMPMENT ON A LARGE TRIBUTARY TO SAN JOAQUIN RIVER. Determination of longitude, April 3, 1844-ultitudes of Arcturus.

OBSERVATIONS.

		FIRST	SERIES.					SECOND	SERIES.		
	le altit Arctur	udes of	Time o	f chron	ometer.	Double A	altitu rcturu		Time o	of chro	nometer
Deg. 52 53 53 54 54	min. 43 12 38 01 23	sec. 50 25 00 00	h. 8	min. 00 02 03 04 04	sec. 48.5 02.0 06.0 04.4 58.4	Deg. 54 55 55 55 56	min. 44 08 34 56 26	sec. 00 20 15 30	h. 8	min. 05 06 07 08 10	sec. 52.5 54.0 58.6 56.0 10.5

Index error = + 15 sec.

RESULT OF CALCULATION.

Mean time.	Retard.	Longitude.
h. min. sic. 8 36 36	h. min. sec.	Deg. min. sec. 120 58 03

ENCAMPMENT ON SAN JOAQUIN RIVER. Determination of latitude, April 4, 1844—attitudes of Polaris. OBSERVATIONS.

Double altitudes of Polaris.		Time o	of chrono	ometer.	
Deg.	min.	sec.	h.	min.	sec.
Deg.	min. 53	20	7	26	28
72	53	10		27	48
72	51	50		30	29
72	50	40		31	57
72	50	00		33	24
72	48	45		35	15
72	47	10		36	52
72	46	10		38	33
72	45	00		39	39
72	44	20		41	27

Index error = +20 sec.

True altitude.	Mean time.	Latitude.
Deg. min. sec.	h. min. sec.	Deg. min. sec.
36 23 22	8 06 27	37 08 00

ENCAMPMENT ON SAN JOAQUIN RIVER.

Determination of longitude, April 4, 1841—altitudes of Arcturus.

OBSERVATIONS.

Double alti	tudes of	Areturus.		Time of chro				
 Deg.	min.	scc.	1	h.	min.	sec.		
5 เ	35	00	1	7	52	57.5		
52	10	40	4		54	26.7		
52	45	40			55	55,0		
53	17	40			57	16 2		
53	46	50			58	27.7		

Index error = +20 sec.

RESULT OF CALCULATION.

Mean time.	Retard.	Longitude.
h. min. sec.	h. min. sec.	Deg. min. 82c.
8 28 06	0 32 17.7	120 45 22

SECOND ENCAMPMENT ON SAN JOAQUIN RIVER. Determination of latitude, April 5, 1844—altitudes of Polaris. OBSERVATIONS.

Double alt	Double altitudes of Polaris.		Time of chronom		
Deg.	min.	8ec	h.	min.	sec.
71	58	30	7	44	18
71	58	00		45	50
71	57	20		47	25
71	56	50		48	53
71	55	20		50	34
71	54	00		52	11
71	52	20		53	56
71	52	20		55	09
71	51	15		56	14

Index error = + 20 sec.

RESULT OF CALCULATION.

True altitude.	Mean time.	Latitude.		
Deg. min. sec. 35 56 23	h. min. sec. 8 24 20	Deg. min. sec. 36 49 12		

Detern

Double ait Arctu

60 12

h.

Deteri

Double altitud sun's lowe

> > Me

h. 3

SECOND ENCAMPMENT ON SAN JOAQUIN RIVER. Determination of longitude, April 5, 1844—altitudes of Arcturus. Observations.

		FIRS	T SER	IES.					SECOND	SEELES.		
	altitu returu	ides o	fT	ime o	f chron	ometer.	1	altiti return	ides of s,	Time o	f ehron	ometer.
Deg. 57 58 59 59 60	min. 46 38 04 30 12	sec. 00 30 15 45		h. S	min, 03 05 06 07 09	sec. 05 0 15.5 21.0 27.0 10.6	Deg. 62 62 63 63 61	min. 26 52 16 47 28	8cc. 10 45 10 20	<i>h.</i> 8	min. 14 15 16 18 19	sec. 43.5 50.0 49.2 06.4 48.4

Index error == + 20 sec.

RESULT OF CALCULATION.

Mean time.				Retard.			Longitude.		
h.	min.	sec.	<i>h</i> .	min.	sec.	Deg.	min.	sec.	
8	45	35	()	33	55.1	120	28	34	

ENCAMPMENT ON THE LAKE FORK, (OF THE TULARES.) Determination of longitude, April 8, 1844—altitudes of the sun. OBSERVATIONS.

		FIRSTS	ERIES.					SECOND	SERIES.		
Double alt sun's l		s of the limb.	Time	of chre	nometer.		ltitude lower	es of the	Time o	of chro	nometer.
59 58	min. 13 39 23 08 58	sec. 55 50 00 20 50	h. 3	min. 16 17 18 19	50.0 53.0 36.0 15.5	Deg. 57 57 56 56 56	min. 26 08 45 23 07	sec. 10 15 20 50 40	h. ;;	min. 21 21 22 23 24	sec. 02.4 48.0 46.6 41.7 22.6

Index error = +35 sec.

RESULT OF CALCULATION.

Mean time.	Retard.	Lor, gitude.		
h. min. sec.	h. min. sec.	Deg. min. sec.		
3 59 01	6 38 06.5	119 41 40		

les of Arcturus.

R.

in. sec. 2 57.5 4 26.7 5 55.0 7 16 2

Longitude.

Deg. min. s.c. 120 45 22

RIVER.

des of Polaris.

-chronometer.

Latitude.

Deg. min. sec. 36 49 12

ENCAMPMENT ON THE LAKE FORK, (OF THE TULARES.)

Determination of latitude, April 8, 1541-- aititudes of Polonis

OBSERVATIONS.

Double al	titudes e	of Polaris.	Time of chronometer.				
Deg.	nin.	sec.	ň.	min.	sec.		
71	min. 15	sec. 15	7	21	23		
71	12	30		25	07		
71	11	10		26	39		

Index error = + 35 sec.

RESULT OF CALCULATION.

True altitude.	Mean time.	Latitude.	
Dez. min. szc.	h. min. sec.	Deg. min. sec. 36 24 50	
35 35 15	8 02 36	36 24 50	

Determination of longitude, April 8, 1844-altitudes of Arcturus.

OBSERVATIONS.

, I	ouble al	titudes	of Arcturus.	Time of chronometer.				
	Deg.	maga.	sec.	h.	min.	sec.		
	$egin{array}{c} Deg. \ 52 \end{array}$	03	15	7	32	52.5		
	52	43	30		34	29.5		
	53	22	20		36	08.0		
	53	54	50		37	29.0		
	54	29	50		38	57.0		

Index error = +35 sec.

RESULT OF CALCULATION.

	Mean time.			Retard		Longitude.	
-	h. 8	min.		h. 0	min. 38	sec. 15.6	

ENCAM:

De

Tru

35

Determi

Do

Mean

h. ni

ULARES.)

s of Poloris

ronometer.

in. sec.

5 07 6 39

Latitude.

Deg. min. sec. 36 24 50

udes of Arcturus.

chronometer.

min. sec. 32 52.5 34 29.5

36 08.0 37 29.0 38 57.0

Longitude.

ENCAMPMENT ON A SMALL STREAM, AFFLUENT TO THE LAKE TULARES.

Determination of latitude, April 9, 1844-ultitudes of Polarie.

OBSERVATIONS.

Double alti	tudes of	Polaris.	Tim	e of chre	onometer.
Deg.	min.	scc.	h.	min.	sec.
Deg. 70	20	00	7	50	44
70	19	20		52	11
70	18	40		53	41
70	17	30		55	21
70	17	00		57	16

Index error = +30. sec.

RESULT OF CALCULATION.

True altitude.		Mean time.			Latitude.			
Deg. 35		sec.	h.	min.	sec.	Deg. 36	min.	sec. 38
06.	. 08	01	1 8	33	39	36	08	38

Determination of longitude, April 9, 1844—altitudes of Arcturus.

OBSERVATIONS.

Double altitu	ides of	Arcturus.	Time	e of chro	nometer.
Deg.	min.	sec.	h.	min.	sec.
$rac{Deg.}{66}$	27	50	8	03	04.5
67	07	10		04	40.4
67	41	50		06	06.7
68	10	45		07	18.5
68	40	00		08	30.0

Index error = + 30 sec.

)A	lean tim	e.		Retard			Longitud	le.
'n.	nsin.	sec.	h.	min.	sec.	Deg.	min.	sec.
8	45	57	0	40	00.5	119	22	02

SECOND ENCAMPMENT ON A SMALL STREAM, AFFLUENT TO THE LAKE TULARES.

ENCAM Det

 T_{r}

Double al

Determination of latitude, April 10, 1844—altitudes of Polaris Observations.

Double at		of Polaris.	Time of chronometer			
Deg.	min.	sec.	h.	ncin.	sec.	
69	32	30	7	59	05	
69	31	90	4	OL	i) 1	
69	30	00		93	26	
69	28	30		04	55	
69	28	50		06	04	
69	26	10		99	08	
69	25	40		10	39	
69	25	00		12	28	
69	23	50		14	37	
69	23	.0		15	49	

Index error == + 30 sec.

RESULT OF CALCULATION.

	True ultitude.		,	Mean time.				Latitude.			
•	Deg. 34	min. 42	sec. 35		h.	min. 50	sec. 50	Deg. 35	min. 49	ser. 10	

Determination of longitude, April 10, 1844—altitudes of Arcturus.

OBSERVATIONS.

	FIRST SERIFS.						SECOND SERIES.					
I		e altitu Arcturu	ides of	Time	of chr	oameter.	Double A	altitu returu		Time	of chi	onome
	Deg. 82	min. 41	sec.	h.	min. 37	sec. 92.0	Deg.	min. 02	sec. 45	h.	min. 42	sec.
	82	59	30	3	37	45.0	85	27	00	•	43	50.5
	83	31	50	1	39	03.0	85	57	30		45	05.0
	83	54	00		40	00.5	86	28	30		46	21.0
	84	16	35		40	55.0	86	48	30		47	10.6

Index error = + 30 sec.

Mean time.				Retard	Longitude.			
h. 9	min.	sec.	h. 0	min.	see. 08.9	Deg.	min. 56	sec. 34

NT TO THE LAKE

des of Polaris

hro	nometer.
71.	sec.
)	05
Į.	01
3	26
4	55
6	04
9	UB
()	39
2	28

•	ati		.1.	
- à	.atı	131	1586	æ .

Deg.	min.	400
35	49	10

tudes of Arcturus.

OND SERIES.

	- -			
c.		h.	min.	sec.
5		8	42	47.0
10			43	50.5
31)			45	05.0
30			46	21.0
30			47	10.6

Time of chronometer

Longitude.

Deg.	min.	sec.
118	56	34

ENCAMPMENT NEAR PASS CREEK, IN THE SIERRA NEVADA MOUNTAINS. Determination of latitude, April 13, 1844—altitudes of Polaris.

OBSERVATIONS.

Double al	titudes o	f Polaris.	Time	of chron	ometer.
Deg.	min.	sec.	h.	min.	sec.
68	41	20	7	24	14
68	40	15		25	40
68	39	25		27	25
68	38	00		28	42
68	38	15		30	03
68	36	50		31	42
68	36	00		33	30
68	35	00		35	21
68	34	00		36	26
68	33	25		37	41

Adex error = + 30 sec.

RESULT OF CALCULATION.

True altitude.	Mean time.	Latitude.		
Deg. min. sec. 34 17 12	h. min. sec.	Deg. min. sec. 35 17 12		
34 17 12	8 15 53	35 17 12		

Determination of longitude, April 13, 1844—altitudes of Arcturus. OBSERVATIONS.

FIRST SERIES.							-ECOND	SERIES			
Double altitudes of Arcturus.		Time of chronometer.			Double altitudes of Arcturus.			Time of chronometer.			
Deg.	min.	scc.	h.	min.	sec.	Deg.	min.	sec.	h.	min.	sec.
65	57	50	7	41	21.4	68	19	50	7	47	09.0
66	31	45		42	44.0	68	45	00	1	48	10.0
66	58	00		43	49.7	69	11	10	1	49	14.0
67	26	40		44	59.5	69	34	25		50	10.7
67	40	00		45	55.7	70	00	00		51	13.4

lndex error = +30 sec.

Mean time.			Retard.				Lon	gitud	ie.
n.	mm.	Sec.	h.	min.	86C.	De	z. n	nin.	sec.
8	31	20	U	44	51.7	11	8	35	03

ENCAMPMENT ON A SMALL STREAM, EAST OF THE SIERRA NEVADA.

Determination of latitude, April 14, 1844—altitudes of Polaris.

OBSERVATIONS.

Deter

Determ

Dou

Double altitudes of Polaris.		Time of chronometer.				
Deg.	min.	sec.	h.	min.	sec.	
68	16	30	7	11	03	
68	15	10		12	31	
68	13	50		14	02	
68	13	30		14	59	
68	13	10		16	07	
68	12	10		17	44	
69	10	50		18	57	
68	10	40		20	11	
68	09	25		21	49	
68	90	25		23	03	

Index error = + 30 see

RESULT OF CALCULATION.

True altitude.	Mean time.	Latitude.		
Deg. min. sec. 34 05 00	h. min. sec. 8 05 24	Deg. min. sec. 35 03 00		

Determination of longitude, April 14, 1844—altitudes of Arcturus.

OBSERVATIONS.

PIRST SERIES.							SECONI	SERIES.			
Double altitudes of Arcturus.		Time of chronometer.			Double altitudes of Arcturus.			Time of chronometer.			
Deg.	min.	sec.	h.	min.	sec.	Deg.	min.	sec.	h.	min.	sec.
6 3	16 54	15 20	7	26 28	59.0 30.0	64 65	42 26	40 30	7	32	53,7 42.0
63	24	00		29	41.0	65	48	00		34 35	33.5
63	48	30		30	42.0	66	09	45		36	26.0
64	11	50		31	39.0	66	32	30		37	22.0

Index error = + 30 sec.

1	Mean tin	10.		Retard.		Lo	ngitude.	
h.	min.	sec.	ћ.	min.	sec.	Deg .	min.	sec
	18	52	О	46	24.9	118	18	09

ENCAMPMENT AT ROCK SPRING.

terra Nevada.1

onometer.

03

Latitude.

min.

SERIES.

les of Arcturus.

Time of chronometer.

min. sec. 32 53.7

35 33.5 36 26.0

Longitude.

min.

18

sec.

42.0

22.0

sec.

Determination of latitude, April 15, 1844-altitudes of Polaris.

OBSERVATIONS.

Double al	Double altitudes of Polaris.		Time o	ometer.	
Deg.	min.	sec.	h.	min.	sec.
Deg. 67	30	25	7	12	54
67	30	00		14	26
67	28	25		16	21
67	27	30		18	07
67	26	00		20	51

Index error - + 20 sec.

RESULT OF CALCULATION.

True altitude.		Mean time.			Latitude.			
Deg.	min.	sec. 57	h. 8	min. 03	sec. 15	Deg. 34	min.	sec. 29

Determination of longitude, April 15, 1844—altitudes of Arcturus.

OBSERVATIONS.

Double alti	ouble altitudes of Arcturus.		Time of chronometer.				
Deg. 63	min.	sec.	h.	min.	sec.		
63	32	25	7	25	56.5		
64	12	15		27	31.0		
65	04	10		29	36.0		
65	50	00		31	26.5		
66	14	20		32	28.0		

Index error = +20 sec.

Mean time.			Retard.			Lo	ngitude.	
h.	min.	sec.	h.	min.	sec.	Deg.	min.	sec.
8	16	07	0	46	43.4	118	20	00

ENCAMPMENT AT ROCK SPRING.

Determination of longitude, April 16, 1844—altitudes of the sun.
OBSERVATIONS.

	FIRST SERIES.						SECOND SERIES.					
Double ale sun's le			Time	of chre	mometer.		altitude lower	es of the limb.	Time	of chro	nonietei	
Deg.	min.	sec.	h.	min.	sec.	Deg.	min.	sec.	h.	min.	sec.	
69	09	40	7	34	27.5	70	10	35	7	36	57.2	
69	23	40		35	01.0	70	20	35		37	23.2	
69	36	00		35	33.2	70	31	15		37	50.5	
69	47	50		36	02.3	70	45	10		38	24.6	
69	58	45		36	29.5	70	58	05		38	57.4	

Index error = - 2 sec.

RESULT OF CALCULATION.

Mean time.	Retard.	Longitude.
h. min. sec.	h. min. sec.	
8 23 39	0 46 56.3	

Determination of latitude, April 16, 1844—meridian altitudes of the sun. OBSERVATIONS.

puble altitudes of the sun's lower limb.			Time of chronometer.				
Deg.	min.	sec.	h.	min.	sec.		
130	44	00	11	06	03		
130	47	50		07	34		
130	50	30		10	03		
130	50	45		11	56		
130	50	45		13	07		
130	50	30		14	12		
130	50	00		15	21		
130	49	20		16	06		
130	48	45		16	50		
130	47	40		17	36		
130	45	30		18	53		
130	43	45		20	90		

Index error - 2 sec.

RESULT OF CALCULATION.

True central altitude.	Apparent time of transit.	Latitude.
Deg. min. sec. 65 40 58	h. min. sec.	Deg. min. sec 34 41 56

Mean latitude at this encampment 34 deg. 41 min. 42 sec.

MCAMPMI

Determ

Double altitue

Mes

h. 31

Deteri

Dou

True

Deg. 33 ides of the sun.

ERIES.

h. min. sec.
7 36 57.2
37 23.2
37 50.5
38 24.6
38 57.4

Longitude.

altitudes of the sun.

hronometer.

Latitude.

Deg. min. sec. 34 41 56

2 sec.

MCAMPMENT AT THE SPRING HEADS OF A SMALL STREAM AMONG THE FOOT HILLS OF THE MOUNTAIN.

Determination of longitude, April 18, 1844-altitudes of the sun.

OBSERVATIONS.

		FIRST	SERIES.					secon'b	SERIES.			
	dtitude lower	es of the limb.	Time o	of chron	ometer.	Double sun's			Time o	f chron	ometer	
Deg. 58 57	min. 06 46	40 55	h. 3	min. 16 17	sec. 44.0 32.4	Deg. 56 56	min. 36 16	25 50	h. 3	min. 20 21	sec. 23.0 11.8	
57 57 57	31 19 04	50 00 20	1	18 18 19	09.0 39.4 14.3	56 55 55	04 52 39	55 30 50		21 22 22	41.2 11.3 43.0	

Index error = - 18 sec.

RESULT OF CALCULATION.


Mean time.	Retard.	Longitude.
h. min. sec. 4 10 14	h. min. sec.	Deg. min. sec.

Determination of latitude, April 18, 1844—altitudes of Polaris. OBSERVATIONS.

Double s	ltitudes o	of Polaris.	Time	of chro	nometer.
Deg.	min.	sec.	h.	min.	sec.
. Deg.	58	50	7	02	28
66	58	10		03	59
66	58	10		05	03
66	56	45		06	36

Index error = - 18 sec.

True altitude.			Mean time.			Latitude.			
Deg.	min. 27	sec.	h.	min.	sec.	Deg.	min.	sec.	
33	27	sec. 22	7	55	0.0	34	min. 27	03	



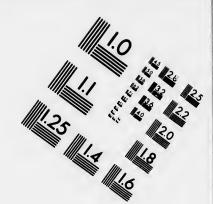
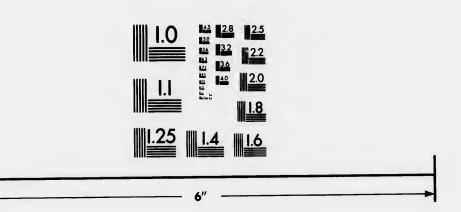


IMAGE EVALUATION TEST TARGET (MT-3)



Photographic Sciences Corporation

23 WEST MAIN STREET WEBSTER, N.Y. 14580 (716) 872-4503

STATE OF THE STATE



NCAMPM

Deter

Do

Truc

Mermina

Ti

ENCAMPMENT ON THE MOHAHVE RIVER, ON THE SPANISH TRAIL FROM PUEBLO DE LOS ANGELES TO SANTA FE.

Determination of longitude, April 21, 1844-altitudes of the sun.

OBSERVATIONS.

	FIRST SERIES.						SECOND SERIES.					
Double a	altitude lower		Time of	f chron	ometer.	Double a	ltitude lower		Time o	f chron	iometer.	
Deg. 41 41 41 41 41 40	min. 55 37 24 12 59	sec. 50 30 20 00	h. 3	min. 54 55 56 56 57	sec. 47.5 31.0 01.4 33.0 04.3	Deg. 40 40 40 39 39	min. 40 28 14 36 29	sec. 45 15 10 10	h. 3	min. 57 58 58 59 00	sec. 51.3 19.8 53.5 37.2 42.5	

Index error = - 15 sec.

RESULT OF CALCULATION.

Mean time.	Retard.	Longitude.		
h. min. sec.	h. min. sec.	Deg. min. sec.		
4 51 25	0 53 50.3	117 13 00		

Determination of longitude, April 21, 1844—altitudes of Arcturus. OBSERVATIONS.

		FIRST S	SERIES.					SECOND	SERIES		
Double A	altitu rcturus		Time	of chro	nometer.	Double A	altitu rcturu		Time	of chro	nometer.
Deg.	min.	sec.	h.	min.	sec.	Dεg.	min.		h.	min.	sec.
65	23	10	6	59	49.0	67	27	00	7	04	49.0
66	00	00	7	01	15.7	67	49	25		05	42.4
66	21	25		02	08.0	68	09	25		06	30.0
66	41	45		02	57.4	68	28	45		07	16.7
67	04	50		03	55.0	68	51	55		08	15.0

Index error = -15 sec.

Mean time.	Retard.	Longitude.
h. min. sec. 7 58 02	h. min. sec. 0 53 45.9	

ANISH TRAIL FROM FE.

tudes of the sun.

ED SERIES.

he Time of chronometer.

h. min. sec. 3 57 51.3 58 19.8 58 53.5 59 37.2 4 00 42.5

Longitude.

Deg. min. sec. 117 13 00

udes of Arcturus.

D SERIES.

h. min. sec. 7 04 49.0 05 42.4 06 30.0 07 16.7 08 15.0

Time of chronometer.

Longitude.

incampment on the mohahve river, on the spanish trail from pueblo de los angeles to santa fe.

Determination of latitude, April 21, 1844—altitudes of Polaris.

OBSERVATIONS.

Double alt	Double altitudes of Polaris.		Time of chronometer.					
Deg.	min.	sec.	h.	min.	sec.			
66	59	00	7	11	13			
66	58	50		12	46			
66	57	50		14	43			
66	57	20		16	02			
66	56	00		17	16			
66	55	10		19	02			
66	54	30		20	32			
66	54	00		22	01			
66	52	45		23	35			
66	52	30		25	06			

Index error = - 10 sec.

RESULT OF CALCULATION.

True altitude.	Mean time.	Latitude.
Deg. min. sec.	h. min. sec.	Deg. min. sec.
33 26 21	8 11 59	34 34 11

Mermination of longitude, April 21, 1844—distance from moon's first limb to Regulus.

OBSERVATIONS WITH THE CIRCLE.

Time	of chroi	nometer.	Circ	cle readi	ng.
h.	min.	sec.	Deg.	min.	sec.
7	57	15			
8	01	22	135	34	50

True distance.	Mean time at Greenwich.	Longitude.
Deg. min. sec. 66 48 51	h. min. sec. 16 21 35.5	

ENCAMPMENT ON SAME RIVER AS ON THE 21st.

Determination of latitude, April 24, 1844—altitudes of Polaris.

Detern

Double al Arctu

OBSERVATIONS.

Double a	ltitudes	of Polaris.	Time of chronometer.					
Deg.	min.	sce.	h.	min.	sec.			
67	32	45	7	15	07			
67	32	00		16	40			
67	31	10		18	09			
67	30	25		19	41			
67	30	00		21	08			
67	29	20		22	12			
67	28	45		23	27			
67	27	55		24	41			
67	27	10		27	39			
67	26	15		28	46			

Index error = -10 sec.

RESULT OF CALCULATION.

True altitude.	Mean time.	Latitude.		
Deg. min. sec.	h. min. sec.	Deg. min. sec.		
33 43 15	8 19 40	34 56 00		

Determination of longitude, April 24, 1844—altitudes of Arcturus. OBSERVATIONS.

	FIRST SERIES.					SECOND SERIES.					
Double alti		Time o	f chron	ometer.	Double A	altitu returus		Time	of chro	nometer	
Deg. miv 85 15 85 46 86 08 86 27 86 46	45 25 40	h. 7	min. 32 33 34 35 35	scc. 08.0 24.0 15.0 04.0 49.5	Deg. 87 87 87 87 88 88	min. 06 28 48 13 33	sec. 45 10 25 50 45	h.	min. 36 37 38 39 40	sec. 39.0 31.3 19.6 22.5 12.0	

Index error = - 10 sec.

N	Iean ti	ime.		Retard.			Longitude.			
h. s	min. 34	sec. 15	<i>h</i> . 0	min. 57	sec. 58.8	Deg.	min. 29	sec. 19		

THE 21st.

itudes of Polaris.

of ch	rono	mete	r.		
1 1 1 2 2 2 2 2 2 2	n. 5 6 8 9 1 2 2 3 4 2 7 8	sec. 07 40 09 41 08 12 27 41 39			
		Latit	ndo		The second second
			uae.		
	Deg 34	r. m		ec. 0	
itu	des	of.	Arcti	urus.	The state of the s
OND	SER	IES.			The same
of	Ti	me o	of chro	nometer.	一人 一人 のありから
e. 5 9 9 9		h. 7	min. 36 37 38 39 40	sec. 39.0 31.3 19.6 22.5 12.0	ということの ないこととのこと
	I	ong	itude.		5
	Deg		min. 29	sec. 19	1

SCALP CAMP, ON THE SPANISH TRAIL. Determination of longitude. April 25, 1844—altitudes of Arcturus.

OBSERVATIONS.

	SECOND SERIES.									
Double altit		Time of	f chron	ometer.		e altitu Ircturu		Time of	f chron	ometer.
Deg. min. 78 43 79 17 79 41 80 03 30 24	sec. 50 10 45 45	h. 7	min. 11 12 13 14 15	sec. 14.5 34.4 33.7 28.0 19.0	Deg. 80 81 81 82 82	min. 47 11 42 10 30	sec. 35 00 15 30 50	h. 7	min. 16 17 18 19 20	sec. 14.7 13.6 30.0 40.0 26.7

Index error = -7 sec.

RESULT OF CALCULATION.

Mean time.		Retard.	Longitude.
	· • -		
h. min. sec. 8 15 01		h. min. scc. 0 59 05.9	

Immersion of a Cancri.

	Obs	erved tin	ne.	L	ongitude	١.	
ng-e arion dan Malagan Ann	h.	min.	800	Dear	min.	8PC.	
	10	57	41	Deg.	min. 23	28	

SCALP CAMP, ON THE SPANISH TRAIL.

Determination of latitude, April 25, 1844—altitudes of Polaris.

OBSERVATIONS.

Double altitudes of Polaris.			Time of chronometer				
Deg.	min.	sec.	h.	min.	sec.		
Deg. 68	00	00	7	24	35		
67	59	30		26	21		
67	58	30		28	02		
67	57	20		29	17		
67	57	10		30	56		
67	56	40		32	35		
67	55	30		33	51		
67	55	40		35	09		
67	54	50		36	45		
67	54	00		38	26		

Double alt Arctu

Deter

D

Tru

Deg. 34

Index error = -7 sec.

RESULT OF CALCULATION.

True altitude.	Mean time.	Latitude.		
Deg. min. sec. 33 56 57	h. min. sec. 8 30 36	Deg. min. sec. 35 13 08		

Determination of longitude, April 25, 1844—altitudes of a Lyrx.

OBSERVATIONS.

Doub	le altitudes	of a Lyræ.	Time o	of chrone	ometer.
-1	eg. min.	sec.	h.	nin.	scc.
	$\frac{\partial eg.}{\partial t}$ min. $\frac{\partial eg}{\partial t}$ 33	00	3.3	12	01.6
ŧ	35 02	35		13	20.0
	5 29	15		14	31.2
8	5 55	40		15	42.0
,	36 54	20		18	14.0

Index error = - 7 sec.

	Mean tin	ie.		Retard		Longitude.
h. 12	min. 14	sec. 00	h. U	min. 59	sec. 14.4	

ENCAMPMENT AT HERNANDEZ SPRING.

Determination of longitude, April 29, 1844-altitudes of Arcturus.

OBSERVATIONS.

	FIRST SERIES.						SECOND SERIES.						
	altitue returus	des of	Time o	of chror	nometer.		le altitu Arcturu	udes of	Time	of chro	nometer.		
Deg.	min.	sec.	h.	min.	sec.	Deg.	min.	sec.	h.	min.	sec.		
95	10	10	7	33	24.5	97	14	25	7	38	35.7		
95	36	15		34	30.6	97	37	30		39	33.5		
96	05	30		35	44.5	98	02	00		40	35.2		
96	30	40		36	46.5	98	29	40		41	46.0		
96	55	15		37	48.0	98	56	30		42	51.6		
			1		- 1								

Index error = +10 sec.

RESULT OF CALCULATION.

Mean time.	Retard.	Longitude.
h. min. sec. 8 40 12	h. min. sec. 1 02 02.0	

Determination of latitude, April 29, 1844—altitudes of Polaris.

OBSERVATIONS.

Double altitudes of Polaris.		Time of chronometer.				
Deg.	min.	sec.	h.	min.	sec.	
$egin{array}{c} Deg. \ 68 \end{array}$	58	45	7	49	14	
68	59	15		51	29	
68	57	40		53	20	
68	57	20		54	38	
68	56	40		56	58	

Index error = +10 sec.

RELULT OF CALCULATION.

True altitude.	Mean time.	Latitude.
Deg. min. scc.	h. min. sec.	Deg. min. scc.
34 27 38	8 55 04	35 51 21

AIL.

itudes of Polaris.

of chronometer

min.26 21

45 26

Latitude.

Deg. min. sec. 35 13 08

itudes of a Lyrx.

of chronometer.

nin. *sec.* 01.6 13 20.0 14 15 31.2 42.0

Longitude.

ENCAMPMENT AT DEEP SPRING HOLE, ON A RIVER WHICH LOSES ITSELF IN SANDS.

Determination of latitude, May 1, 1844—altitudes of Polaris. OBSERVATIONS.

Double alti	tudes of	Polari		Time of	f chron	ometer.
Deg.	min.	SEC.	pho a speed	<i>h</i> .	min.	8ec.
69	31	25	1	3	49	98
69	30	10	ï		50	26
68	30	(1)			52	17
69	29	50			53	38
69	28	15			56	07
69	27	10			57	20
69	26	30			58	55
60	25	4.5		7	0.1	38
69	25	20			93	02
69	24	41)			1)4	16

Index error == + 10 sec.

RESULT OF CALCULATION.

True altitude.	Mean time.	Latitude.
Deg. min. sec.	h. min. sec.	Deg. min. sec.
34 43 07	8 01 53	35 58 19

Determination of longitude, May 1, 1844-ultitudes of Arcturus.

OBSERVATIONS.

		FIRST	SERIES.					SECONI	SERIES		
Double a	iltitude eturus,		Time of	f chron	ometer.	Double A	altitu returu:		Time	of chron	nometer,
Deg. 89 89 90 90	min. 07 52 15 38 00	*cc. 30 50 00 20	h. 7	min. 07 09 10 11	sec. 15.8 07.5 03.7 90.6 55.5	Deg. 91 91 92 92 92	min. 25 48 10 34 59	sec. 20 35 30 45 20	h. 7	min. 12 13 14 15	sec. 57.0 54.2 49.5 51.0 52.0

Index error = +10 sec.

RESULT OF CALCULATION.

Mean time.	Retard.	Longitude.
h. min. sec. 8 17 45	i. min. sec. 1 05 22. 5	

Deter

Double altituen's lowe

h ...

Detern

Dou

True al

Dry. 34

HCH LOSES ITSELF

les of Polaris.

hrone	ometer.
in.	8ec.
49	98
50	26
52	17
53	38
56	07
57	20
58	55
0.1	38
03	02
04	16

	Latitude.	

Deg.	min.	sec.
35	58	19

tudes of Arcturus.

OND SERIES.

of		ne v	f chron	
	1	h.	min.	36C.
		7	12	57.0
			13	54.2
			14	49.5
			15	51.0
			16	52.0

ENCAMPMENT AT LAS VEGAS, (THE MARSHES.)

Determination of longitude, May 3, 1844—altitudes of the sun observations.

		FIRST	SERIES					SECUX	SERIES.		
		es of the limb,	Time o	f chron	ometer.		altitude lower	es of the limb.	Time of	chron	ometer
Deg.	mir.	see.	ħ.	min.	NEC.	Deg.	min.	suc.	h.	min.	sec.
56 56	56 36	45 10	3	12	$04.3 \\ 56.2$	55 55	31	30	:1	15 16	31.0
56 56	17 03	50 ()()		13	41.0	5-5 5-4	(14 49	45 10		16 17	$\frac{42.6}{21.0}$
15	48	35		14	51.0	54	33	10		18	010

Index error == + 10 sec.

RESULT OF CALCULATION.

h. nin. sec. h. min. sec.

Determination of latitude, May 3, 1844-altitudes of Polaris.

OBSERVATIONS.

puble altitudes of Polaris,			of chro	nometer.	
Deg.	min.	sec.	h.	min.	sec.
69	40	00	7	17	22
69	39	50		18	51
69	39	55		20	04
69	38	50		22	08
69	38	20		23	22
69	37	30		24	45
69	37	25		26	27
69	37	15		27	33
69	36	10		29	19
69	36	10		30	34

Index error = + 10 sec.

True altitude.	Mean time.	Latitude.
Deg. min. sec.	h. min. sec.	Deg. min. sec.
34 47 45	8 31 59	36 10 20

ENCAMPMENT ON A BRANCH OF THE RIO VIRGEN.

Determination of latitude, May 5, 1844-altitudes of Polaris.

OBSERVATIONS.

Double altitudes of Polaris.			Time	Time of chronometer.		
Deg.	min.	sec.	h.	min.	sec.	
70	44	20	6	49	23	
70	43	45	6	51	10	
70	42	40	6	53	26	
70	41	40	6	54	55	
70	42	00	6.	56	21	
70	40	30	6	58	06	
70	39	40	7	00	10	
70	39	10	7	02	4:3	
70	38	30	7	04	11	
70	38	20	7	05	15	

Index error $= +10 \sec$.

RESULT OF CALCULATION.

T'rue altitude.	Mean time.	Latitude.
Deg. min. sec.	h. min. sec.	Deg. min. sec.
35 19 15	& 08 26	36 38 56

Determination of longitude, May 5, 1844—altitudes of a Virginis. OBSERVATIONS.

Double altitudes	of a Virginis.	Time of chronometer.		
Deg. min	a. sec.	h.	min.	src.
Deg. min 71 14	45	7	13	09.0
71 38	10		14	49.6
71 59	50		16	15.5
72 19	20		17	44.0
72 37	35		19	05.0

Index error = + 10 sec.

Mean time.	Retard.	Longitude.
h. min. s/c. 8 27 07	h. min. sec. 1 10 55.9	

VIRGEN.

des of Polaris.

chron	nometer.				
nin.	sec.				
49	23				
51	10				
53	26				
54	55				
56	21				
58	06				
00	10				
02	4:3				
04	11				
0.5	15				

Latitude.

Deg.	min.	sec.
36	38	56

udes of a Virginis.

of chronometer.					
min.	8CC.				
13	09.0				
14	49.6				
16	15.5				
17	44.0				
19	05.0				

Longitude.

ENCAMPMENT ON THE RIO VIRGEN.

Determination of longitude, May 6, 1844-ultitudes of Arcturus.

OBSERVATIONS.

Double altitudes of Arcturus.			Time of chronometer.		
Deg. 86	min.	sec.	h.	min.	sec.
86	06	10	6	33	23.0
86	41	00		34	50.0
87	10	00		36	01.5

lndex error = + 10 sec.

RESULT OF CALCULATION.

Mean time.	Retard.	Longitude.
4. min. sec. 7 47 15	h. min. sec. 1 12 30.5	

Determination of latitude, May 6, 1844-altitudes of Polaris.

OBSERVATIONS.

Double altitudes of Polaris.		of Polaris.	Time of	of chron	ometer.
Deg.	min.	sec.	h.	min.	sec.
70	41	30	6	54	30
70	40	15		56	12
70	39	45		57	55
70	40	00		59	03
70	39	10	7	00	35
70	38	40		02	48
70	37	15		04	23
70	37	20		06	24
70	36	10		08	03
70	35	55		09	21

lndex error = + 10 sec.

True altitude.	Mean time.	Latitude.
Deg. min. sec.	h. min. sec.	Deg. min. sec.
35 18 01	8 14 24	36 39 33

ENCAMPMENT ON THE RIO VIRGEN.

Determination of longitude, May 7, 1844-altitudes of the sun

ORSERVATIONS.

-		FIBNT	SEUIDS.					SECOND	8 E IL 1 L 8	١.	
Double sun's	altitude lower li		Time	of eliro	nometer.		altitud lower	les of the limb.	Time	of chr	mometer
Deg. 43 43 44 44 44	min. 34 50 10 24 41	8ec. 50 00 00 00 45	h. 5	min. 14 45 45 46 47	57.6. 28.2 01.4 50.5 27.0	Deg. 45 45 45 45 45	min. 09 11 26 38 49	sec. 00 15 15 10 35	/ı. 5	min 47 48 49 49	366 55 4 21.3 02.8 31.3 00.0

Index error = +10 sec.

RESULT OF CALCULATION.

Mean time.	Retard.	Longitude.
h. min. sec. 6 59 58	h. min. sec. 1 12 15.5	The state of the s

SECOND ENCAMPMENT ON THE RIO VIRGEN.

Determination of longitude, May 8, 1844-altitude of Arcturus.

OESERVATION.

Double altitude of Archirus.	Time of chronometer.
Deg. min. sec. 103 15 10	h. min. sec.
103 15 10	7 07 02

Index error = + 10 sec.

RESULT OF CALCULATION.

Mean time	Retard.	Longitude.
h. min. sec. 8 21 43	h. min. sec. 1 14 41.3	

De.

Deg. 35

Tri

Deter

Suble altiti

h.

Me

es of the sun

SERTIS.

Time of chronometer

h. min. sec 5 47 55.4 48 21.3 49 02.8 49 31.3 50 00.0

Longitude.

EN. le of Arcturus.

ronometer.

in. sec. 7 02

Longitude.

SECOND ENCAMPMENT ON THE RIO VIRGEN.

Determination of latitude, May 8, 1841-altitudes of Polaris.

OBSERVATIONS.

Double alti	tudes o	Polaris.	Time	of chro	mometer.
Deg.	min.	sec.	h.	min.	sec.
70	58	50	7	11	36
70	58	40		13	08
70	58	50		14	37
70	57	00		15	58
70	58	10		17	11

Index error = + 10 see.

RESULT OF CALCULATION.

True altitude.	Mean time.	Latitude.
Deg. min. sec. 35 27 52	h. min. sec. 8 29 09	Deg. min. see. 36 53 03

Determination of longitude, May 9, 1844—altitudes of the sun.

OBSERVATIONS.

FIRST	SERIES.	SECOND S	SERIES.
Pouble altitudes of the sun's lower limb.	Time of chronometer.	Double altitudes of the sun's lower limb.	Time of chronometer.
Deg. min. sec. 54 44 10 54 59 20 55 13 10 55 27 35 55 39 40	h. min. sec. 6 08 27.4 09 04.0 09 37.8 10 17.0 10 47.0	Deg. min. sec. 55 51 10 56 02 30 56 11 55 56 21 20 56 29 40	h. min. sec. 6 11 12.8 11 42.0 12 04.4 12 29.4 12 51.3

Index error = - 2 sec.

		Retard.		Longitude.
nin. sec.	h.	min.	sec.	
	nin. sec. 25 21			

THIRD ENCAMPMENT ON THE RIO VIRGEN.

Determination of latitude, May 9, 1844—altitudes of Polaris: OBSERVATIONS.

Dete

Double

Deter

Double alti

Double a	ltitudes	of Polaris.	Time o	f chron	ometer.
Deg.	min.	sec.	h.	min.	sec.
70	55	10	7	25	42
70	55	15		26	56
70	55	50		28	12
70	55	00		29	42
70	54	30		30	54
70	54	30		31	58
70	54	30		33	17
70	54	10		34	37
70	53	10		36	11
70	53	20		37	20

Index error = - 2 sec.

RESULT OF CALCULATION.

True altitude.	Mean time.	Latitude.
Deg. min. sec. 35 25 53	h. min. sec. 8 45 59	Deg. min. sec. 36 53 40

ENCAMPMENT ON SANTA CLARA FORK OF THE RIO VIRGEN.

$\textbf{\textit{Determination of latitude}, \textit{May} \ 10, 1844--\textit{altitudes of Polaris}.}$

OBSERVATIONS.

Double altitu	des of	Polaris.	Tim	e of chi	ronometer.
Deg.	min.	sec.	h.	min.	sec.
7!	29	45	7	16	36
71	29	20		17	38
71	29	40		19	49
71	29	30		20	56
71	28	50		23	06
71	28	30		24	39
71	27	45		25	49
71	27	30		27	08
71	27	30		28	25
71	26	50		30	44

True altitude.	Mean time.	Latitude.

EN.

les of Polaris:

sec.	
42	
56	
12	
42	
54	
58	
17	
37	
11	
20	
	42 56 12 42 54 58 17 37

Latitude.

_		
Deg.	min.	sec-
36	53	40

RIO VIRGEN.

ides of Polaris.

chronometer.				
in.	sec.			
6	36			
7	38			
9	49			
0	56			
3	06			
4	39			
5	49			
	0.0			

25

Latitude.	

ENCAMPMENT AT SANTA CLARA FORK OF THE RIO VIRGEN.

Determination of longitude, May 11, 1844-altitudes of the sun.

OBSERVATIONS.

Double altitudes of the sun's lower limb.	Time of chronometer.			
Deg. min. sec. 57 10 15	h. min. sec.			
57 10 15	3 08 24,5			
56 27 40	10 12,2			
56 06 55	11 02.0			

RESULT OF CALCULATION.

Mean time.	Retard.	Longitude.

ENCAMPMENT AT VEGAS DE SANTA CLARA.

Determination of longitude, May 12, 1844—altitudes of the sun.

OBSERVATIONS.

		FIRST S	ERIES.					SECOND S	SERIES.		
	altitude lower	s of the	Time o	of chron	nometer.	Double a	altitude lower		Time o	of chron	nometer
Deg.	min.	sec.	h.	min.	sec.	Deg.	min.	sec.	h.	min.	sec.
55	20	45	3	13	11.0	54	09	00	3	16	11.3 39.3
55	05	10		13	50.2	53	58	30		16	
54	51	25		14	24.8	53	49	10		17	02.2
54	38	20		14	57.4	53	39	15		17	27.5
54	24	50		15	29.4	53	27	40		17	57.0

Index error = + 15 sec.

Mean time.	Retard.	Longitude.
h. min. sec. 4 32 22	h. min. scc. 1 16 38.0	

ENCAMPMENT AT VEGAS DE SANTA CLARA.

Determination of latitude, May 12, 1844—altitudes of Polaris.

OBSE	12.37	ATT	ONS
ODSE	It V	41 1 1	CHILL

Double attitudes of Polaris.		Time of chronometer.			
Drg.	min.	sec.	h.	min.	sec.
Drg. 72	05	30	7	t0	13
72	05	00		11	42
72	05	20		13	05
72	04	00		14	26
72	04	30		15	40
72	03	30		18	09
72	03	10		19	47
72	02	45		20	57
72	02	35		22	00
72	02	30		23	10

Index error = + 15 sec.

RESULT OF CALCULATION.

True altitude.	Mean time.	Latitude.
Deg. min. sec.	h. min. sec.	Deg. min. sec
36 00 45	8 33 33	37 28 28

Determination of longitude, May 14, 1844—altitudes of the sun. OBSERVATIONS.

FIRST SERIES.								SECOND	SERIES.		
	altitud lower	es of the limb.	Time o	f ehrone	ometer.		altitud lower	es of the limb.	Time o	f chron	ometer
Deg.	min.	sec.	h.	min.	sec.	Deg.	min.	sec.	h.	min.	sec.
47	27	30	5	43	32.0	48	33	10	5	46	17.4
47	42	30		44	10.5	48	45	00		46	49.0
47	55	45		44	43.2	48	56	15		47	16.7
48	08	00		45	13.7	49	07	00		47	43.6
48	19	40		45	44.5	49	19	20		48	14.8

Index error = +7 sec.

RESULT OF CALCULATION.

Mean time.	Retard.	Longitude.

ENCAM

Dete

1

True

36

Determ

Double altit

Mea

0.0

ARA. des of Polaris.

ıronometer.				
in.	sec.			
10	13			
11	42			
13	05			
14	26			
15	40			
18	09			
19	47			
20	57			
22	00			
23	10			

Deg.	min.	ser.
Deg.	28	28

Latitude.

udes of the sun.

e Time of chronometer.

h.	min.	sec.
5	46	17.4
	46	49.0
	47	16.7
	47	43.6
	48	14.8

Longitude.

ENCAMPMENT ON A FINE ROLLING PRAIRIE, AT THE SPRING-HEAD OF A TRIBUTARY TO SEVIER LAKE.

Determination of latitude, May 19, 1844-altitudes of Polaris.

OBSERVATIONS.

Double altitudes of Pola	s.	Time of chronometer.			
Deg. min. sec.		h.	min.	sec.	
73 35 45		7	43	07	
73 36 00			44	26	
73 35 50			46	44	
73 36 20			48	03	
73 36 50			51	11	
73 36 30			52	55	
73 36 50			55	09	
73 36 35			57	45	
73 36 40			59	27	
73 37 10		8	02	53	

Index error = +10 sec.

RESULT OF CALCULATION.

Truc	altitud	le.	Ме	ean time		1	Latitude	
Deg. 1	min. 47	sec. 00	h. 9	min. 15	sec. 54	Dcg.	min. 18	sec. 20

Determination of longitude, May 19, 1844—ultitudes of a Lyrx.

OBSERVATIONS.

FIRST SERIES.						SECON	D SE	RIES.			
altitud Lyræ.		Time o	of chro	nometer.				7	'ime (of chro	nometer.
min. 36	sec. 50	h. 8	min. 06	sec. 59.0	Deg. 64	33	50		h. 8	min. 12	scc. 31.0
00 23 48	20 20 10		08 09 10	05.0 09.6 21.0	64 65 65	$\frac{53}{12}$	30 50 10			13 14 15	$27.0 \\ 22.0 \\ 17.0$
]	min. 36 00 23	altitudes of Lyræ. min. sec. 36 50 00 20 23 20	altitudes of Lyre. Time of Lyre. min. sec. 36 50 8 00 20 23 20	altitudes of Lyræ. Time of chrother ch	altitudes of Lyre. Time of chronometer. h. min. sec. 36 50 8 06 59.0 00 20 08 05.0 23 20 09 09.6	altitudes of Lyræ. Time of chronometer. Doubl. min. sec. h. min. sec. Deg. 36 50 8 06 59.0 64 00 20 08 05.0 64 23 20 09 09.6 65	Time of chronometer. Doubl. altitudes of Lyre. Doubl	altitudes of Lyræ. Time of chronometer. Doubl. altitudes of a Lyræ. min. sec. 8 06 59.0 64 33 50 00 20 08 05.0 64 53 30 23 20 09 09.6 65 12 50	altitudes of Lyre.	altitudes of Lyræ. Time of chronometer. Double altitudes of Time of Lyræ. min. sec. h. min. sec. 8 06 59.0 00 20 08 05.0 08 05.0 64 33 50 8 06 20 08 05.0 64 53 30 23 20 09 09.6 65 12 50	altitudes of Lyrw. Time of chronometer. Double altitudes of Time of chronometer. a Lyrw. Double altitudes of Time of chronometer. Lyrw. Double altitudes of Time of chronometer. Lyrw. Deg. min. sec. h. min. Sec. h. min. Sec. h. min. 36 50 8 06 59.0 64 33 50 8 12 00 20 08 05.0 64 53 30 13 23 20 09 09.6 65 12 50 14

Thermometer 40°.

Index error = + 10 sec.

Mean time.	Retard.	Longitude.
h. min. sec. 9 34 3	h. min. scc. 1 22 44.3	

ENCAMPMENT ON SEVIER RIVER.

E

Determin

Double a

True alti

Deg. min 39 56

Determination of latitude, May 23, 1844—altitudes of Polaris.

OBSERVATIONS.

ouble a	ne of chronometer.
Deg.	min. sec.
Deg. 75	46 13
75	48 20
75	50 07
75	51 32
75	54 13

Index error = + 7 sec.

RESULT OF CALCULATION.

True altitude.	Mean time.	Latitude.		
Deg. min. sec. 37 51 18	h. min. sec. 9 15 30	Deg. min. sec. 39 22 19		

Determination of longitude, May 23, 1844—altitudes of a Lyrx.

OBSERVATIONS.

FIRST SE	RIES.	SECONI	SERIES.
Double altitudes of a Lyræ.	Time of chronon. ter.	Double altitudes of a Lyræ.	Time of chronometer.
Deg. min. sec. 67 15 25 67 37 20 67 56 20	h. min. sec. 7 58 17.0 59 17.5 8 00 11.0	Deg. min. sec. 68 16 10 68 36 15 68 55 10	h. min. sec. 8 01 08.5 02 05.0 02 58.4

Index error = +7 sec.

Mean time.	Retard.	Longitude.
h. min. sec. 9 26 58	h. min. sec. i 26 18.3	

ENCAMPMENT ON THE FIRST STREAM OF UTAM LAKE.

des of Polaria.

hronometer.

Latitude.

Deg. min. sec. 39 22 19

tudes of a Lyræ.

Time of chronometer.

h. min. 8 01 02

Longitude.

sec. 08.5 05.0 58.4

D SERIES.

Mermination of latitude, May 24.1844—Spica Virginis in the meridian.

OBSERVATIONS.

ble altitud	es of Sp	ica Virginis.	Time of chronometer.		
Deg.	min.	sec.	h.	min.	sec.
79	34	10	7	20	38
79	37	00		21	51
79	39	10		22	54
79	42	05		24	14
79	44	10		25	23
79	45	50		26	26
79	47	15		27	29
79	49	30		29	12
79	50	50		30	22
79	52	30		32	07
79	53	30		33	25
79	54	15		34	36
79	54	30		35	49
79	54	25		36	59
79	55	10		38	12
79	55	05		39	41
79	54	40		40	54
79	54	10		42	OL
79	53	15		43	15
79	52	05		44	29
79	51	00		46	01

Index error = +5 sec.

True altitude.	Apparent time of transit	· Latitude.
Deg. min. sec.	h. min. sec.	Deg. min. sec.
39 56 21	7 38 27	39 42 37

ENCAMPMENT ON THE FIRST STREAM OF UTAH LAKE.

Determination of latitude. May 24, 1844-altitudes of Polaris.

OBSERVATIONS.

Dou	ble alti	tudes of	Polaris.	Time of chronometer.				
	Deg.	min.	sec.	h.	min.	sec.		
	Deg. 76	24	40	7	50	41		
	76	25	00		52	07		
	76	24	25		53	5 l		
	76	25	00		54	59		
	76	25	15		57	03		

Index error = +5 sec.

RESULT OF CALCULATION.

True altitude.	Mean time.	Latitude.		
Deg. min. sec. 38 11 14	h. min. sec. 9 20 54	Deg. min. sec. 39 41 52		

Mean latitude 39 deg. 42 min. 15 sec.

Determination of longitude, May 24, 1844—altitudes of a Lyræ. OBSERVATIONS.

FIRST	SERIES.	SECOND SERIES.						
Double altitudes of a Lyre.	Time of chronometer.	Double altitudes of a Lyræ.	Time of chronometer					
Deg. min. sec. 70 08 25 70 31 10 70 49 50	h. min. sec. 8 00 54.4 01 59.0 02 50.7	Deg. min. sec. 71 10 00 71 30 35 71 49 45	h. min. sec. 8 03 48.5 04 47.0 05 41.2					

Thermometer 40°.

Index error = +5 sec.

RESULT OF CALCULATION.

Ме	ean tim	ne. Retard.				Longitude.
h. 9	min. 30	sec. 31	h. 1	min. 27	sec. 10.0	

ENCA

Determ

Double altit a Lyræ

Mean

h. min 3 41

derminatio

Double alt

True altitu

Deg. min 39 34

'AH LAKE.

ides of Polaris.

in.	sec.	
50	41	
52	07	
53	51	
54	59	
57	03	

Latitude.

Deg. 39	min. 41	sec. 52

tudes of a Lyræ.

ND SERIES.

h. min. sec.

Longitude.

Time of chronometer.

ENCAMPMENT ON A RIGHT-HAND BRANCH OF SPANISH FORK.

Determination of longitude, May 27, 1844—ultitudes of a Lyrer Observations.

	finst series.					SECONO SERIES.					
	le altiti Lyræ	udes of	Time o	f chron	ometer.		e altiti Lyrm	udes of	Time o	of chron	ometer
D:g. 57 57 57 58 58	min. 04 26 47 03	\$6c. 50 50 20 50 45	h. 7	min. 07 08 09 10	sec. 47.5 50.0 51.0 40.0 27.4		min. 39 00 16 32 50	sec. 45 00 40 00 15	h. 7	min. 12 13 14 15	sec. 26.5 27.4 14.6 00.0 55.0

Index error = +5 sec.

RESULT OF CALCULATION.

1	Mean tin	se.	İ		Retard.		Longitude.
h.	ш і п. 41	sec. 40		h. 1	min. 29	sec. 41.6	

domination of latitude, May 27,1844—Spica Virginis in the meridian.

OBSERVATIONS.

e altitu	des of S	pica Virginis.	Time	of chro	nometer.
Deg.	nin.	sec.	h.	min.	sec.
Deg. 79	10	10	7	20	34
79	10	10		22	0.5
79	10	15		23	20
79	10	35		24	49
79	09	50		26	48
79	69	25		28	04

Index error = +5 sec.

True altitude.	Apparent time of transi	t. l.atitude.
Deg. min. se	h. min. sec.	h. min. sec.
39 34 0	7 24 06	40 04 52

ENCAMPMENT ON A RIGHT-HAND BRANCH OF SPANISH FORK.

Determination of latitude, May 27, 1844-altitudes of Polaris.

OBSERVATIONS.

Double altitudes of Polaris.	Time of chronometer.
Deg. min. sec.	h. min. sec.
Deg. min. sec. 77 09 15	7 35 38
77 08 40	36 58
77 08 50	38 06
77 09 10	39 20
77 09 20	40 25

Thermometer 40° . Index error = + 5 sec.

RESULT OF CALCULATION.

True altitude.	Mean time.	Latitude.
Deg. min. sec.	h. min. sec	Deg. min. sec.
38 33 21	9 07 47	40 04 03

Mean latitude 40 dcg. 4 min. 27 sec.

ENCAMPMENT AT THE HEAD OF SPANISH FORK. Determination of latitude, May 28, 1844—altitudes of Polaris. OBSERVATIONS.

Double altitudes of Polaris.	Time of chronometer
Deg. min. sec.	h. min. sec.
76 50 10	7 08 30
76 50 00	09 40
76 50 10	10 51
76 49 50	12 27
76 50 00	13 45
76 50 00	15 10
76 49 50	17 26
76 50 20	19 01
76 50 20	20 10
76 50 10	21 04

Index error = + 8 sec.

RESULT OF CALCULATION.

Tru	True altitude.		Mean time.			Latitude.		
Deg. 38	min. 23	sec. 52	h. 8	min. 45	sec. 32	Deg. 39	min. 55	sec. 11

Dete

Leable al

Deg. n. 64 5

55 5

ቱ. 8

Deter

D

True

Deg. 38

SPANISH FORK.

tudes of Polaris.

of chronometer.					
min.	scc.				
35	38				
36	58				
38	06				
39	20				
40	25				

T	atitu	de

Deg. min. sec. 40 04 03

NISH FORK. It it udes of Polaris.

ne of chronometer.

h.	min.	sec.	
7	08	30	
	09	40	
	10	51	
	12	27	
	13	45	
	15	10	
	17	26	
	19	01	
	20	10	
	21	04	

Latitude.

Deg.	min.	sec.
39	55	11

ENCAMPMENT AT THE HEAD OF SPANISH FORK. Determination of longitude, May 28, 1844—altitudes of a Lyra. OBSERVATIONS.

FIRST SERIES.							BECOND	SERIES.			
Leable altitudes of a Lyrn.		Time of chronometer.			Double altitudes of a Lyree.			Time of chronometer.			
Heg. 64 64	min. 24 59 20	sec. 50 30 00	h. 7	min. 24 26 27	sec. 42.4 19.4 18.5	Deg. 65 65 66	min. 39 59	sεc. 30 20 45	h. 7	min. 28 29 30	sec. 16,0 13,0 10,0

Thermometer 42°.

Index error = + 8 sec.

RESULT OF GALCULATION.

М	Mean time.			Retard		Longitude.
h.	min.	sec.	h.	ntin.	sec.	
8	58	24	1	30	44.4	

ENCAMPMENT AT THE HEAD OF UINTAH RIVER. Determination of latitude, May 29, 1844—altitudes of Polaris.

OBSERVATIONS.

Double al	Double altitudes of Polaris.		Time of chronometer.				
Deg.	min.	sec.		h.	min.	sec.	_
77	00	10	1	7	09	56	
77	00	00	9		12	17	
77	00	10			14	03	
77	00	00			15	16	
77	00	35	1		17	21	
77	00	00			18	51	
77	00	30	i i		20	17	
77	00	20			22	09	
77	00	50	1		23	40	
77	00	35			25	15	

Thermometer 46°.

Index error = +5 sec.

True altitude.	Mean time.	Latitude.
Deg. min. sec.	h. min. sec.	Deg. min. sec.
38 28 59	8 50 24	40 00 07

ENCAMPMENT AT THE HEAD OF UNITAH RIVER

Deter

Double al

Determination of longitude, May 29, 1844-altitudes of a Lyra.

OBSERVATIONS.

Pinsy Soutes.					SECOND SERIES.						
	lo altiti a Lyru	ides of	Time of	ehron	ometer.		e altiti a Lyra	ales of	Time of	chron	Otnetei
Deg.	min.	sec.	h.	min.	80C.	Deg.	min.	866.	h.	min.	see
57	32	15	ti	58	44.0	តំម	04	15	7	03	115
57	56	30	1	59	54.5	59	44	10		05	10.0
58	4:3	10	7	02	12.0	60	0.5	15		0.6	12.6

tndex error = + 5 sec.

RESULT OF CALCULATION.

Mean time.	Retard.	Longitude
h. min. sec. 8 35 02	h. min. scc.	

ENCAMPMENT ON DUCHESNE FORK

Determination of latitude, May 30, 1844—altitudes of Spica Virginis, near the meridian.

OBSERVATIONS.

Oouble altitudes of Spica Virginis.	Time of chronometer.
Deg. min. sec.	h. min. sec.
78 36 30	7 16 44

Index error = +5 sec.

True altitude.	Apparent time of transit.	Latitude.
Deg. min. sec.	h. min. sec.	Deg. min. sec.
39 20 11	7 08 52	40 18 47

ENCAMPMENT ON DUCHESNE FORK RIVER

Determination of longitude, May 30, 1844-altitudes of a Lyra.

OBSERVATIONS.

FIRST SERIES.							SECONI	9 8 546	1 K4.			
	e altitu Lyræ.	ides of	Time	of cliro	nometer.		e altitud Lyræ.	les of	Ti	ine c	of chron	ometer.
Deg.	min.	sec.	1.	min.	sec.	Deg.	min.	see.	dira year	h.	min.	sec.
67 68	33 03	45 10	'	22	32.0 55.5	70	37 00	50 00	1	7	28 29	27.0 31.0
68	35	35		25	28.6		24	50			30	42.0
68	55	10		26	25.0	70	42	00			31	31.2
69	14	20		27	19.4	70	58	40			32	19.3

Index error = +5 sec.

RESULT OF CALCULATION.

Mean time.	Retard	Longitude,
h. min. sec. 9 00 57	h. min. sec. 1 33 07,9	*

Immersion of & Scorpii.

Obs	Observed time.		Longitude.				
h. 9	min. 00	sec. 39	Deg.	min. 18	sec. 30		

udes of a Lyra.

Time of chronometer

h. min.

115 05 10.0 06 12.0

O SERIES.

Longitude.

s of Spica Virginis,

chronometer.

44

16 18

Latitude.

Deg. min. sec. 40 18 47

ENCAMPMENT ON DUCHESNE FORK. Determination of latitude, May 30, 1844—altitudes of Polaris.

OBSERVATIONS.

Double alt	Double altitudes of Polaris.		Time of chronometer.			
Deg.	min.	sec.	h.	min.	sec.	
77	4.1	00	7	36	32	
77	40	50		37	58	
77	40	25		39	27	
77	41	15		41	20	
77	40	50		42	39	
77	4.1	30		44	05	
77	4.1	50		45	30	
77	42	15		46	37	
77	41	40		47	48	
77	42	20		49	01	

Thermometer 48°.

Index error = + 5 sec

RESULT OF CALCULATION.

True altitu		1	Mean ti	me.	L	atitude.
Deg. min.	sec. 32		min. 16	scc.	Deg. 40	min. se

Mean latitude 40 deg. 18 min. 52 sec.

AT UINTAH FORT.

Determination of longitude, June 3, 1844—altitudes of a Lyræ. OBSERVATIONS.

FIRST	SERIFS.	SECOND	SERIES.
Double altitudes of a Lyre.	Time of chronometer.	Double altitudes of a Lyree.	Time of chronome
Deg. min. sec. 65 58 30 66 20 30 66 41 10 67 00 20 67 15 10	h. min. sec. 6 57 55.0 59 00.0 59 59.6 7 00 54.5 01 37.6	Deg. min. sec. 67 31 40 67 49 00 68 07 25 68 24 15 68 52 20	h. min. sec. 7 02 26.0 03 14.0 04 08.2 04 56.4 06 18.0

Index error = +6 sec.

RESULT OF CALCULATION.

Mean tir	ne.		Retard		Longitude.
h. min. 8 39	sec. 08	<i>h</i> . 1	min. 37	sec. 05.5	

Det

Tru

Deg. 38

AT UINTAH FORT.

Determination of latitude, June 3, 1844—altitudes of Polaris.

OBSERVATIONS.

Double al	titudes of	Polaris.	Time	of chro	nome ter.
Deg.	min.	sec.	h.	min.	sec.
77	55	20	7	09	58
77	55	30		11	17
77	55	45		12	27
77	55	40		13	43
77	55	45		14	46
77	55	20		15	49
77	56	20		16	53
77	55	50		17	57
77	56	10		18	54
77	56	00		19	47

Thermometer 58°.

Index error = +6 sec.

RESULT OF CALCULATION.

Tru	e altitu	de.	1	Mean tin	ne.	I	Latitude	
Deg.	min. 56	sec. 44	h.	min.	sec.	Deg.	min. 27	sec.

tudes of Polaris.

f chronometer.

min. sec.

48

Latitude.

Deg. min. sec. 40 18 58

ltitudes of a Lyræ.

COND SERIES.

Time of chronometer. s of h. min. sec. 7 02 26.0 03 14.0 04 08.2 04 56.4 cc. 40 00 25 15 04 04 06 18.0

Longitude.

AT UINTAH FORT.

Betermination of longitude. June 4, 1844-altitudes of the sun

OBSERVATIONS.

FIRST S	ERIES.	SECOND	SERIES.
Double altitudes of the sun's lower limb.	Time of chronometer.	Double altitudes of the sun's lower limb.	Time of chronometer
Deg. min. sec. 52 18 55 52 34 35 52 46 00 52 59 35 53 16 45	h. min. sec. 5 25 39 0 26 20.3 26 53.5 27 27.0 28 11 6	Deg. min. sec. 53 30 00 53 46 00 53 57 25 54 15 50 54 29 30	h. min. sec. 5 28 18.5 29 30.4 30 01.0 30 48.5 31 25.3

Index error = +5 sec.

RESULT OF CALCULATION.

Mean time	Retard.	Longitude.
h. min. sec. 7 05 43	h. min. sec.	

Immersion of Jupiter's first satellite.

Observed time.		Mean time.				Longitude.					
	Å. 0	min. 57	sec. 05.5 a. m.	2	min. 34	sec. 14.2 a.	m.	Deg. 109	min. 56	sec.	

Couble alt

Deteri

Dou

True

Deg. m.

ENCAMPMENT ON ASHLEY'S FORK.

tudes of the sun

the Time of chronometer.

Longitude.

Longitude.

ellite.

h. min. sec 5 28 48.5 29 30.4 30 01.0 30 48.5 31 25.3

OND SERIES.

Determination of longitude, June 5, 1844—ultitudes of a Lyræ.

OBSERVATIONS.

ransı	Senies.	SECOND SERIES.			
Pouble altitudes of a Lyrse.	Time of chronometer.	Double altitudes of a Lyræ.	Time of chronometer.		
Beg. min. sec. 67 09 30 67 31 20 67 49 40 68 10 35 68 29 15	h. min. sec. 6 51 19 0 52 21.6 53 15.7 54 15.2 55 09.0	Deg. min. sec. 69 49 30 70 09 30 70 27 10 70 46 45 71 07 05	h. min. sec. 6 58 59.7 59 58.2 7 00 48.4 01 44.7 02 42.0		

Index error = +5 sec.

RESULT OF CALCULATION.

Mean time.	Retard.	Longitude.
h. min. sec. 8 36 17	h. min. sec. 1 39 14.0	

Determination of latitude, June 5, 1844—altitudes of Polaris. OBSERVATIONS.

Double a	altitudes	of Polaris.	Time	of chronor	neter.
Deg.	min.	sec.	h.	min.	sec.
77	58	40	7	07	00
77	58	50		08	18
77	58	30		09	35
77	59	39		11	26
77	59	50		13	10
78	00	00		14	34
78	00	15		16	03
78	00	15		17	08
78	00	30		18	59
78	00	10		19	56

Thermometer 60° . Index error = + 5 sec.

True altitude.	Mean time.	Latitude.
Deg. min. s/c. 38 58 42	h. min. sec. 8 52 57	Deg. min. sec. 40 28 07

ENCAMPMENT ON ASHLEY'S FORK.

Dete

Double alti

Me

Deter

Dou

True

Deg. 39

Determination of longitude, June 6, 1844—altitudes of Arcturus.

OBSERVATIONS.

Double altitudes of Arcturus.		Arcturus.	Time of chronometer.		
Deg.	min.	sec.	h.	min.	scc.
Deg. 51	31	50	0	20	37.0 a. m
51	09	50		21	34.5
50	50	40		22	25.0
50	34	00		23	08.5
50	15	15		23	57.7

Thermometer 46°.

Index error = +8 sec.

RESULT OF CALCULATION.

	Mean time.			Retard.			Longitude.
,,,,,,,,,,,,,,,,,,,,,,,,,,,,,,,,,,,,,,,	h. 2	min. 01	scc. 43 a. m.	h. 1	min. 39	sec. 22.4	

Immersion of Jupiter's second satellite.

Observed time.		Mean time.			Longitude.		
 h. min. 0 38	sec. 39 a. m.	h. 2	min. 18	sec. 02 a. m.	<i>Deg.</i> 109	min. 27	sec. 07

ENCAMPMENT AT BROWN'S HOLE, ON GREEN RIVER,

Determination of longitude, June 7, 1844—altitudes of a Lyræ.

OBSERVATIONS.

des of Arcturus.

scc. 37.0 a. m.

34.5 25,0 08.5 57.7

Longitude.

Longitude.

27

lite.

Deg. 109

chronometer.

	FIRST SERIES.					SECOND SERIES.					
	altitud Lyræ.	les of	Time	of chro	nometer.	Double	altitu Lyræ.		Time	of chron	nometer
Deg.	min.	sec.	h.	min.	sec.	Deg.		sec.	h.	min.	sec.
70	56	20	6	50	21.0	76	18	15	7	05	42.5
71	17	20		51	23.0	76	41	35		06	46.5
71	35	30		52	14.0	76	59	00		07	36.0
71	55	10		53	10.0	77	16	40		08	25.0
72	17	40		54	140	77	37	00		09	27.0

Index error = +8 sec.

RESULT OF CALCULATION.

Mean time.	Retard.	Longitude.
h. min. sec.	h. min. sec.	
8 42 27	1 42 31.1	

Determination of lutitude, June 7, 1844—altitudes of Polaris.

OBSERVATIONS.

ouble a	ltitudes o	of Polaris.	Time of	f chrono	meter.
Deg.	min.	sec.	h.	min.	sec.
Deg. 78	38	50	7	13	57
78	38	45		15	19
78	38	30		17	05
78	39	15		18	26
78	39	10		19	59
78	40	25		21	23
78	40	05		22	36

Thermometer 61°.

Index error = +8 sec.

True altitude.	Mean time.	Latitude.	
Deg. min. sec. 39 18 31	h. min. sec.	Deg. min. sec. 40 46 27	
39 18 31	9 00 56	40 46 27	

ENCAMPMENT AT BROWN'S HOLE, ON GREEN RIVER. Determination of longitude, June S, 1844—altitudes of the sun. OBSERVATIONS.

FIRST	SERIES.	SECOND SERIES.				
Double altitudes of the sun's lower limb.	Time of chronometer.	Double altitudes of the sun's lower limb.	Time of chronometer.			
Deg. min. sec. 59 50 25 60 06 00 60 19 45 60 33 20 60 48 40	h. min. sec. 5 39 34.0 40 16.5 40 52.3 41 27 0 42 07.3	Deg. min. sec. 61 01 35 61 18 55 61 33 00 61 46 10 61 56 55	h. min. sec. 5 42 43.4 43 28.3 44 05.6 44 41.2 45 09.4			

Thermometer 89°.

Index error = + 8 sec.

RESULT OF CALCULATION.

Mean time.	Retard.	Longitude.
h. min. sec. 7 24 56	h. min. sec. 1 42 32.3	

OBSERVATIONS.

ENCAMPMENT ON ELK HEAD RIVER. Determination of longitude, June 10, 1844—altitudes of a Lyrx.

FIRST	SERIES.	SECOND SERIES.			
Double altitudes of a Lyræ.	Time of chronometer.	Double altitudes of a Lyræ.	Time of chronometer.		
Deg. min. sec. 75 26 15 75 44 20 76 06 10 76 21 50 76 37 49	h. min. sec. 6 46 44.0 47 33.3 48 35.0 49 20.2 50 05.0	Deg. min. sec. 76 56 50 77 14 00 77 25 00 77 52 15 78 09 50	h. min. sec. 6 50 59.0 51 48.0 52 48.4 53 36.4 54 26.0		

Index error = +4 sec.

RESULT OF CALCULATION.

Me	Mean time.		Retard		Longitude.
	nin. sec. 37 18	h. 1	min. 46	sec. 49 6	

Correct this longitude on map.

Dete

....

Tru

Deg. 39

Deter

Do

True

Deg. 39

N RIVER. ides of the sun.

D	series.
ie	Time of chronometer

h.	min.	sec.
5	42	43.4
	43	28.3
	44	05.6
	44	41.2
	45	09.4

Longitude	ude.
-----------	------

R.		
tudes	of a	Lyræ.

D SERIES.

,		
h.	min.	sec.
6	50	59.0
	51	48 0
	52	48.4
	53	36 4
	54	26.0

Longitude.

ENCAMPMENT ON ELK HEAD RIVER.

Determination of latitude, June 10, 1844—altitudes of Polaris. OBSERVATIONS.

Double altitudes of Polaris.		Time o	f chrone	meter.	
Deg. 79	min.	sec.	h.	min.	scc.
79	02	30	6	57	57
79	0.2	45		59	24
79	03	40	7	00	29
79	03	00		01	41
79	04	10		03	46
79	04	20		04	58
79	04	30		06	34
79	04	50		08	05
79	05	35		09	18
79	05	30		10	35

Thermometer 57°.

Index error == + 4 sec.

RESULT OF CALCULATION.

True altitude.	Mean time.	Latitude.		
Deg. min. sec.	h. min. sec.	. Deg. min. sec.		
39 30 53	8 50 59	40 58 37		

Correct this latitude on map.

SECOND ENCAMPMENT ON ELK HEAD RIVER.

Determination of lutitude, June 11, 1844—altitudes of Polaris.

OBSERVATIONS.

Double altitudes of Polaris.			Time of	of chrone	ometer.
Deg.	min.	sec.	h.	min.	sec.
$rac{Deg.}{79}.$	14	40	7	19	47
79	15	40		22	14
79	16	25		24	01
79	16	40		26	19
79	17	30		28	02
79	18	00		29	07

Index error = +6 sec.

True altitude.	Mean time.	Latitude.
Deg. min. sec. 39 37 '7	h. min. sec.	Dcg. min. sec. 41 01 11

SECOND ENCAMPMENT ON ELK HEAD RIVER.

MCAMPA

Deteri

 \mathbf{D}_{0}

Me

Detern

Do

Mea

Determination of longitude, June 11, 1844—altitudes of a Cygni. OBSERVATIONS.

Double altitudes of	a Cygni.	Tim	e of chro	nometer.
Deg. min. 57 21	sec.	h.	min.	sec.
57 21	40	7	32	31.0
57 51	40		34	08.0
58 13	00		35	17.5

Bad observations.

Thermometer 53°.

Index error = +6 sec.

RESULT OF CALCULATION.

Mean time.	Retard.	Longitude.
h. min. sec. 9 23 46	h. min. sec. 1 49 47.1	

ENCAMPMENT IN THE VALLEY OF THE NORTH FORK OF THE PLATTE, AT THE FOOT OF THE MOUNTAINS.

Determination of latitude, June 13, 1844—altitudes of Polaris.

OBSERVATIONS.

Double altitudes of Polaris.			Time of chronometer.		
Deg.	min.	sec.	h.	min.	sec.
79	56	40	7	31	46
79	57	40		33	02
79	58	10		34	16
79	59	00		36	08
79	59	15		37	25
79	59	40		38	31
80	00	35		40	06
80	00	15		41	12
80	01	15		42	18
80	01	20		43	25

Index error = + 10 sec.

True altitude.	Mean time.	Latitude.	
Deg. min. sec.	h. min. sec.	Deg. min. sec.	
39 58 36	9 29 10	41 18 48	

s of a Cygni.

nometer.

sec. 31.0

08.0 17.5

Longitude.

OF THE PLATTE,

les of Polaris.

ronometer.

18

Latitude.

min.18

MCAMPMENT IN THE VALLEY OF THE NORTH FORK OF THE PLATTE, AT THE FOOT OF THE MOUNTAINS.

Determination of longitude, June 13, 1844-altitudes of a Aquilæ.

OBSERVATIONS.

Double altit	udes of	a Aquilæ.	Time	of chro	nometer.
Deg.	min. 33	sec.	h.	min.	sec.
43	33	50	7	47	56.0
44	09	40		49	33.6
44	37	40		50	49.5

Index error = +10 sec.

RESULT OF CALCULATION.

Mean time.	Retard.	Longitude.
h. min. sec. 9 40 47	h. min. sec. 1 51 21.0	

Determination of longitude, June 13, 1844-altitudes of a Cygni.

OBSERVATIONS.

ouble alt	itudes of	a Cygni.	Time	e of chro	nometer.
Deg.	min.	sec.	h.	min.	sec.
Deg. 68	02	sec. 40	7	55	22.0
68	26	00		56	33.0
68	47	40		57	40.7

Thermometer 54°.

Index error = + 10 sec.

Mean time.	Retard.	Longitude.
h. min. scc. 9 47 53	h. min. sec. 1 51 21.1	

ENCAMPMENT IN THE SAME VALLEY AS ON THE 13th, BUT HIGHER.

Determination of latitude, June 14, 1844-altitudes of Polaris.

Dete

Deterr

Do

M

OBSERVATIONS.

Double altitud	les of Polaris.	Time	e of chr	onometer.
Deg. m	in. sec.	h.	min.	sec.
Deg. m 79 :	36 25	7	28	28
79 :	37 25		29	23
79 3	38 00		30	21
79 3	37 30		31	26
79 9	28 20		32	21
79 3	39 30		33	16

Index error = +7 sec.

RESULT OF CALCULATION.

True altitude.	Mean time.	Latitude.
Deg. min. sec. 39 47 49	h. min. sec. 9 23 46	Deg. min. sec.

Determination of longitude, June 14, 1844—altitudes of a Cygni.

OBSERVATIONS.

Double alti	tudes of	a Cygni.	Time	e of chro	nometer.
Deg.	min.	sec.	h.	min.	sec.
$egin{array}{c} Deg. \ 63 \end{array}$	30	50	7	36	05.0
63	51	30		37	10.0
63	08	40		38	07.0
63	26	50		39	03.0
63	43	30		39	56.0
65	01	00		40	51.0

Thermometer 56°.

Index error = +7 soc.

Mean time.	Retard.	Longitude.
h. min. sec. 9 31 26	h. min. sec. 1 52 54.1	

, BUT HIGHER.

es of Polaris.

ronometer.

Latitude.

min.

des of a Cygni.

bronometer.

sec. 05.0 10.0 07.0 03.0 56.0 51.0

Longitude.

ENCAMPMENT AT NEW PARK.

Determination of latitude, June 15, 1844-altitudes of Polaris.

OBSERVATIONS.

Double alt	itudes o	f Polaris.	Tim	e of chro	nometer.
Deg.	min.	sec.	<i>h</i> .	min.	sec.
Deg. 79	03	10	7	14	37
79	03	30		16	16
79	04	00		17	34
79	03	50		18	42
79	05	00		20	20
79	05	30		21	35
79	05	45		23	00
79	06	00		24	05
79	06	40		25	18
79	07	25		26	37

Index error == + 7 sec.

RESULT OF CALCULATION.

True altitude.	Mean time.	Latitude.
Deg. min. sec. 39 31 25	h. min. sec.	Deg. min. sec. 40 52 44

Determination of longitude, June 15, 1844-altitudes of a Cygni. OBSERVATIONS.

Double altitud	les of a Cygni.	Time	e of chro	nometer.
Deg. 1	nin. sec.	h.	min.	sec.
Deg. 1	08 50	7	30	25.0
63	32 45		31	42.0
63	50 00		32	36.0
64	05 10		33	24.2
64	21 30		34	15.0

Thermometer 44°.

Index error = + 7 sec.

Mean time.	Retard.	Longitude.
h. min. sec. 9 26 51	h. min. sec. 1 54 22.6	

SECOND ENCAMPMENT AT NEW PARK.

Determination of latitude, June 16, 1844—allitudes of Polaris.

OBSERVATIONS.

Double altitudes of Polaris.		Time	of chro	nometer.	
Deg.	min.	sec.	h.	min.	sec.
78	30	00	7	27	24
78	30	10		28	28
78	30	50		29	51
78	31	30		30	53
78	31	30		31	55
78	32	30		33	00
78	33	10		33	58
78	33	30		34	51
78	33	30		36	04
78	34	20		37	35

Index error = + 10 sec.

RESULT OF CALCULATION.

True altitude.	Mean time.	Latitude.
Deg. min. sec.	h. min. sec.	Deg. min. sec.
39 14 56	9 26 19	40 33 22

EN Dete

Determination of longitude, June 16, 1844-altitudes of a Cygni.

OESERVATIONS.

Double altitudes of a Cygni.	Time of chronometer
Deg. min. sec.	h. min. sec.
Deg. min. sec. 69 34 40	7 48 20.0
69 53 25	49 17.5
70 16 25	50 29.3
70 34 30	51 24.6
70 57 00	52 35.0

Mean time.	Retard.	Longitude.
h. min. sec. 9 44 19	h. min. sec. 1 53 54.1	

SECOND ENCAMPMENT AT NEW PARK.

Determination of longitude, June 16, 1844-altitude of a Lyræ.

des of Polaris.

chronometer.

nin. 27 28

29 30 31

33

sec. 24

28

Latitude.

Deg. min.

itudes of a Cygni.

20.0 17.5

29.3 24.6 35.0

Longitude.

f chronometer.

min. 48 49

50

33

OBSERVATION.

Double al	titude of	a Lyre.	Time	of chron	omete:.
Deg.	min. 10	sec. 10	h. 7	min. 55	₩c. 11.5

Thermometer 38°.

Index error = +5 sec.

RESULT OF CALCULATION.

Mean time.	Retard.	Longitude.
h. min. sec. 9 49 07	h. min. sec. 1 53 55.2	

ENCAMPMENT ON OLD PARK, AT THE FORK OF GRAND RIVER.

Determination of latitude, June 19, 1844—altitudes of Polaris.

OBSERVATIONS.

ouble al	titudes o	f Polaris.	Time	of chro	ometer.
Deg.	min.	sec.	h.	min.	sec.
$D\epsilon g$.	26	15	7	33	28
77	27	00		34	50
77	27	00		35	54
77	28	00		36	54
77	28	40		38	28
77	29	20		39	38
77	29	10		40	38
77	30	25		41	47
77	30	20		43	06
77	31	20		44	14

Index error = + 5 sec.

True altitude.	Mean time.	Latitude.
Deg. min. sec. 38 43 13	h. min. sec. 9 33 51	Deg. min. sec. 39 57 26

Deg. min. sec. 38 07 36

ENCA

ENCAMPMENT ON OLD PARK, AT THE FORK OF GRAND RIVER Determination of longitude, June 19, 1844—altitudes of a Aquily opservations.

54 07 20 7 47 54 36 30 18 55 00 10 19 55 27 50 51 55 48 50 52	-	de altitudes of Aquille. min. sec. 11 35 38 45 00 20	h. min. sec 7 53 09 54 23 55 20	Do
54 07 20 7 47 54 36 30 18 55 00 00 19 55 48 50 52	sce. Deg 38.5 56 55.6 56 58.5 57 11.7 57	. min. sec. 11 35 48 45 00 20 37 50	h. min. sec. 7 53 09 54 22 55 20	Do
54 07 20 7 47 54 36 30 18 55 00 00 19 55 27 50 51 55 48 50 52	38.5 56 55.6 56 58.5 57 11.7 57	11 35 48 45 60 20 37 50	7 53 69 54 22 55 20	5 ns
· · · · · · · · · · · · · · · · · · ·			57 01 57 54	55 55 56
	hermometer 48°			- A
	ex error === + 5			100
RESULT	CALCUI	A HOA.		-
Mean time.	Retard.		Lougitude	
			nee	Bur of
ENGAMPMENT AT THE ENTR TAINE-QUI-BOUIT Determination of latitude	SOUTH FOR	K OF THE P .844—altitr	LATTE	
Double altitudes of Polaris.	DBSERVATION	#10-manus - 100-mbp - 1	chronometer.	
Deg. vain. sec. 76 15 20 76 15 50 76 16 30 76 16 45 76 16 40 76 17 25 76 18 10 76 18 50 76 19 40 76 19 50	ex error = + 1	7	min. sec. 25 09 26 39 27 48 28 51 29 58 31 03 32 05 33 12 34 01 34 47	
	T OF CALCUI			
True altitude.	Mean time.		Latitude.	T

h. min. sec. 9 27 21 Deg. min. sec. 39 20 24

RAND RIVER
ales of a Aquila

4 E B L L 4

Time of chromometer	Time	of	chronometer
---------------------	------	----	-------------

h.	min.	319292
7	53	09.5
	54	49.07 ()
	55	20 0
	57	91.0
	57	54 0

Longitude

ADE, HEAD OF FON-

itudes of Poluris.

of chronometer.

-	
min.	sec.
25	09
26	39
27	48
28	51
29	58
31	03
32	05
33	12
34	01
34	47

Latitude.

Deg. min. sec. 39 20 24

ENCAMPMENT AT THE ENTRANCE OF BAYOU SALADE, HEAD OF FON-TAINE QUI BOUTT? SOUTH FORK OF THE PLATTE?

Determination of longitude, June 22, 1844-allitudes of a Aquila.

OBSERVATIONS.

	١	FIRST	SERIES.		•			NECOND	SERIES.		
	altitue Aquilæ		Time o	of chro	nometer.	Double a A	altitn Aquilæ		Time o	of chro	iometer
Deg.	min.		h.	min.	sec.	Deg.	mia.	sec.	h.	min.	sec.
55	30	20	7	37	00.5	57	11	35	7	41	26.3
55	55	40		38	05.6	57	31	35		42	20.0
56	15	00		38	58.0	57	51	10		43	13.2
56	33	40		39	46.7	58	10	00		44	03.0
56	52	00		40	35.5	58	36	30	I.	45	12.4

Thermometer 38°.

Index error = + 10 sec.

RESULT OF CALCULATION.

Mean time.	Retard.	Longitude.
h. min. sec. 9 37 53 .	h, 'min. sec. 1 56 48.7	• .

ENCAMPMENT ON A SMALL AFFLUENT TO THE ARKANSAS.

Determination of latitude, June 26, 1844—altitudes of Polaris.

OBSERVATIONS.

Double al	titudes (of Polaris.		. Time o	f chrono	meter.	
Deg.	min.	sec.		h.	min.	sec.	
74	40	15		6	37	29	
74	41	10-			39	42	
74	42	40			41	03	\
74	43	20			42	24	
74	43	30			43	16	
74	44	00			41	20	
74	44	10			45	29	
74	44	45			46	56	
74	45	20	i		47	58	
74	45	50			49	07	

Index error = + 7 sec.

True altitude.	Mean time.	Latitude.
Deg. min. sec.	h. min. sec.	Deg. min. sec.
37 : 20 34	8 45 08	38 39 22

ENCAMPMENT ON A SMALL AFFLUENT TO THE ARKANSAS.

Determination of longitude, June 26, 1844-altitudes of a Cygni.

De

ENCAMI Det

OBSERVATIONS.

Double alt	itudes o	f a Cygni.	Time	of chron	ometer.
Deg.	min.	sec.	h.	min.	8ec.
66	13	45	6	57	33.5
66	59	CO		59	51.6
67	18	20	7	00	51.0
67	38	50 .		01	53.4

Thermometer 38°.

Index error = + 7 sec.

RESULT OF CALCULATION.

Mean time.	Retard.	Longitude.
h. min. sec. 9 01 24	h. min. sec. 2 01 21.6	

ENCAMPMENT ON A LARGER AFFLUENT TO THE ARKANSAS.

Determination of latitude, June 28, 1844-altitudes of Polaris.

OBSERVATIONS.

Double al	titudes (of Polaris.		Time	of chro	nometer.
Deg.	min.	sec.		h.	min.	sec.
Deg. 74	28	10		7	08	48
74	29	10	1		10	26
74	29	10			11	32
74	29	20			13	00
74	30	35			14	23
74	31	40			16	23
74	32	15	•		17	38
74	32	50			18	51
74	34	00			20	24
74	34	45			21	33

Index error = +8 sec.

True altitude.	Mean time,	Latitude.
Deg. min. sec. 37 14 24	h. min. sec. 9 18 · 05	Deg. min. scc. 38, 23, 48

e ARKANSAS.

udes of a Cygni.

chror	ometer.	
mi n .	sec.	
57	33.5	
59	51.6	
00	51.0	
01	53.4	

Longitude.

HE ARKANSAS.

tudes of Polaris.

of chronometer.

sec.

min.

Deg. min. scc. 38, 23 48

Latitude.

ENCAMPMENT ON A LARGER AFFLUENT TO THE ARKANSAS.

Determination of longitude, June 28, 1844—ultitudes of a Aquilæ.

OBSERVATIONS.

		FIRST !	SERIES.					SECOND	SERVES		
Double a	altitud Aquilæ		Time	of chr	onometer.		le altitu Aquila		Time	of chr	onometer.
Deg.	min.	sec.	h.	min.	sec.	Deg.	min.	sec.	h.	min.	sec.
	28	30	7	24	39.5	64	49	10	7	30	50.0
63	01	20		26	04.3	65	28	25	1	32	36.5
63	22	40		27	01.0	66	00	10		. 33	58.0
63	55	30		28	26.6	66	23	35		35	01.0
64	23	15		29	41.4	66	53	00		36	21.8

Thermometer 56°.

Index error = + 8 sec.

RESULT OF CALCULATION.

M	ean time			Retard.		Longitude.
h.	min.	sec.	h.	min.	sec.	years or the manufacture of the second secon
9	. 33	15	2	02	46.9	

ENCAMPMENT AT THE JUNCTION OF THE ARKANSAS AND FONTAINE-QUIBOUIT RIVERS.

Determination of latitude, June 29, 1844—altitudes of Polaris.

OBSERVATIONS.

Double a	ltitudes	of Polaris.	Time	of chron	nometer.
Dcg.	min.	sec.	h.	min.	sec.
74	09	00	6	59	05
74	09	15		60	20
74	10	35		61	23
74.	10	20		62	30
74	11	- 40		63	51
74	11	50		64	55
74	13	00		66	00
74	12	50		67	00,
74	13	50		68	QG
74	14	00		69	22

Index error = +10 sec.

True eltitude	-	M	leen tim	e.]	atitude		•
Deg. min. 37 04	sec. 37	h. 9	min. 08	sec. 49	Deg. 38	min. 15	sec. 23	

ENCAMPMENT AT THE JUNCTION OF THE ARKANSAS AND FONTAINE-QUI-BOUIT RIVERS.

Determination of longitude, June 29, 1844—ultitudes of Altair.

OBSERVATIONS.

		FIRST	SERIES.					SECOND	SER	ES.		
	le altite Altair.	ides of	Time	ot chr	onometer.		e altitu Altair.		Ti	me o	f chron	ometer
Deg.	min.	sec.	h.	min.	sec.	. Deg.	min.	s€c.		h.	min.	sec.
71	38	50	7	43	14.0	74	12	30	-	7	50	08.0
72	05	10		44	22.7	74	32	45	1		51	03.0
72	26	30		45	21.0	74	52	10			51	56.6
72	52	30	1	46	29.5	75	13	10			52	53.2
73	16	00		47	34 5	75	37	45	1		54	01.0

Doubl

Index error = + 10 sec.

RESULT OF CALCULATION.

Mean time	Retard.	Longitude.
h. min. sec. 9 53 16	h. min. sec. 2 04 33.7	-

Determination of latitude, July 2, 1844—altitudes of Polaris.

OBSERVATIONS.

Double alt	itudes of	Polaris.	Time	of chron	ometer.
Deg.	min.	scc.	h.	min.	sec.
Deg. 73	58	40	7	06	38
73	59	10		08	09
- 73	61	30		10	54
73	62	10		12	05
73	62	50		13	03
73	63	00		13	57
73	`64	10		15	05
73.	64	30		16	11
73	65	15		17	20
73	65	30		18	25

Index error = + 7 sec.

da	True altitu	de.	1	Mean tim	ie.	- I	atitude		
	Deg. min.	sec. 07	h. 9	min. 28	sec. 28	Deg. 38	min. 02	sec. 08	

D FONTAINE-QUI-

es of Altair.

ERIES.

Time of chronometer.

•

7 50 08.0 51 03.0 51 56.6 52 53.2 54 01.0

Longitude.

ANSAS RIVER.

hronometer.

Latitude.

25

Deg. min. sec. 38 02 08

ENCAMPMENT NEAR BENT'S FORT, ON THE ARKANSAS RIVER.

Determination of longitude, July 2, 1844-altitudes of Altair.

OBSERVATIONS.

PIRS	r series.	SECOND	SERIES.
Double altitudes of Altair.	Time of chronometer.	Doublo altitudes of Altair.	Time of chronometer.
Deg. min. sec. 72 12 20 72 30 30 72 50 00 73 12 30 73 41 10	h. min. scc. 7 21 47.0 22 35 0 23 27.7 24 27.5 25 45.0	Deg. min. sec. 74 11 10 74 35 20 74 57 10 75 20 20 75 37 40	h. min. sec. 7 27 07.4 28 13.0 29 10.0 30 13.5 31 04.5

Index error = +7 sec.

RESULT OF CALCULATION.

Mean time.	Retard.	Longitude.
h. min. sec. 9 41 40	h. min. sec. 2 15 17.2	

ENCAMPMENT ON SMOKY HILL RIVER.

Determination of latitude, July 9, 1844—altitudes of l'olaris.

OBSERVATIONS.

Double alt	itudes o	f Pola	ris.	Time o	f chron	ometer.	
Deg.	min.	sec.		h.	min.	sec.	
Deg. 75	min. 39	10		3	58	57	
75	58	50		4	14	10	

True altitude.	Mean time.	Latitude.
Deg. min. sec.	h. min. scc.	Deg. min. scc.
37 53 15	9 15 03	38 51 15

ENCAMPMENT ON SMOKY HILL RIVER.

Dete

Determination of longitude, July 9, 1844-altitudes of a Aquile.

OBSERVATIONS.

Double altitudes	of a Aquilæ.	Time	of chro	nometer.
Deg. min	. sec.	h.	min.	sec.
Deg. min 72 36	45	4	03	43.0
73 39	50		06	36.0

RESULT OF CALCULATION.

Mean time.	Retard.	Longitude.
h. min. sec. 9 13 40	h. min. sec. 5 08 30.3	

SECOND ENCAMPMENT ON SMOKY HILL RIVER.

Determination of latitude, July 10, 1844-altitudes of Polaris.

OBSERVATIONS.

Double	altitudes	of Polaris.	Time	of chrone	meter.
Des	. min.	sec.	h.	min.	sec.
Deg. 75	52	00	4	00	55
75	55	00		05	51
75	54	50		06	59
75	56	10		07	58
75	57	00.		09	11
75	58	00		10	15
75	58	00		11	44

True altitude.	Mean time.	Latitude.
Deg. min. sec.	h. min. sec.	Deg. min. sec.
37 56 36	9 18 09	38 52 22

es of a Aquilæ.

roi	iometer,	
_		
	sec.	
	43.0	

Longitude.

d'a n	nf I	Dolawie

aronometer.

in.	sec.
00	55
05	51
06	59
07	58
09	11
10	15
11	44

Latitude.

Deg.	min.	sec.
38	52	22

SECOND ENCAMPMENT ON SMOKY HILL RIVER.

Determination of longitude, July 10, 1844-altitudes of a Aquila.

OBSERVATIONS.

Double altitudes of Aquilæ.	Time of chronometer.
Deg. min. sec. 79 25 20 79 45 20 80 16 45 80 38 40 81 02 40	h. min. sec. 4 16 41 17 39 19 06 20 09 21 17

RESULT OF CALCULATION.

Mean time.	Retard. Longitud	
h. min. sec. 9 29 34	h. min. sec. 5 10 35.8	•

THIRD ENCAMPMENT ON SMOKY HILL RIVER.

Determination of latitude, July 13, 1844-altitudes of Polaris.

OBSERVATIONS.

Double altitudes of Polaris.	Time of chronometer.
Deg. min. sec. 75 42 30	h. min. sec.
Deg. min. sec. 75 42 30	3 50 20
75 42 50	52 00

True altitude.	Mean time.	Latitude.	
Deg. min. sec. 37 50 05	h. min. sec. 9 06 07	Deg. min. sec. 38 45 57	

ENCAN De

Deter

, D

Obi

THIRD ENCAMPMENT ON SMOKY HILL RIVER.

Determination of longitude, July 13, 1844-altitude of a Aquilæ.

OBSERVATION.

Double altitude of a Aquilæ.	Time of chronometer.
Deg. min. sec.	h. min. sec.
$egin{array}{cccc} Deg. & min. & sec. \ 77 & 51 & 20 \end{array}$	h. min. sec. 3 55 51.5

RESULT OF CALCULATION.

			Longitude.				
-	h. 9	min. 10	sec. 50	h. 5	min.	sec. 58.3	

ENCAMPMENT ON SMOKY HILL RIVER, BELOW THE PAWNEE VILLAGE.

Determination of longitude, July 17, 1844—altitudes of a Aquilæ.

OBSERVATIONS.

Double altitudes of a Aquilæ.					Time	Time of chronometer.			
	Deg.	min.	sec.			h.	min.	sec.	
	. 75	13	10			3	26	, 52.0	
	75	33	15				27	46.0	
	75	51	45				28	37.0	
	76	13	20		•		29	37.0	
	76	33	10				30	32.0	
	76	49	40	•			31	18.0	
	1	-0	-0				٠.	-0.0	

Mea	n time.			Retard.		Longitude.
h. 8	min. 49	sec. 55	h. 5	min. 20	8cc- 48.4	
					800- 48.4	

e of a Aquilæ.

sec.
51.5

EŖ.

Longitude.

PAWNEE VILLAGE.

udes of a Aquilæ.

,

chronometer.

n. sec. 6 .52.0 7 46.0

37.0 37.0

0 32.0

Longitude.

ENCAMPMENT ON SMOKY HILL RIVER, BELOW THE PAWNEE VILLAGE.

Determination of latitude, July 17, 1844—altitudes of Polaris.

OBSERVATIONS.

ouble altitudes of Polaris.	Time of chronometer.					
Deg. min. sec.	h. min. sec.					
Deg. min. sec. 75 39 00	3 34 07					
75 40 15	35 26					
75 40 10	36 30					
75 41 30	38 01					
75 42 00	39 17					
75 42 40	40 23					

RESULT OF CALCULATION.

True altitude.	Mean time.	Latitude.		
Deg. min. sec.	h. min. sec.	Deg. min. sec.		
37 49 13	8 58 04	38 42 43		

FIFTH ENCAMPMENT ON SMOKY HILL RIVER.

Determination of longitude, July 19, 1844—altitudes of a Aquilæ.

OBSERVATIONS.

1.7	Double alti	tudes of	a Aqu	ilæ.	Time	of chron	ometer.	, ,	4.1
	Deg. 73 73	min. 16 42	sec. 35 45		h. 3	min. 09 10	sec. 43 6 54.0		
	74	• 04	10			11	52.0	3	
	74	24	00			12	48.0		
	74	45	10			13	45.5		
	75	07	30			14	48.0		*

RESULT OF CALCULATION.

- Mean time.	Retard.	Longitude.
h. min. sec. '8 37 04	h. min. sec. 5 24 45.5	•

Immersion of Jupiter's first satellite.

Observed time.	Mean time.	Longitude.
h. min. sec.	h. min. sec.	Deg. min. sec.
10 15 36	15 40 29	98 17 31

FIFTH ENCAMPMENT ON SMOKY HILL RIVER.

Determination of latitude, July 19, 1844-altitudes of Polaris.

OBSERVATIONS.

Double altitudes of Polaris.					Time o	fchrono	meter.
	Deg.	min.	sec.		h.	min.	sec.
	. 75	37	40	,	3	18	00
	75	:38	20			19	16
	.75	39	30			20	28
	75	40	00			21	38
	75	41	10			23°	04

RESULT OF CALCULATION.

True altitude.	Mean time.	Latitude.		
Deg. min. sec.	h. min. sec.	Deg. min. sec.		
37 48 25	8 45 13	36 43 32		

ENCAMPMENT THREE MILES SOUTH OF SMOKY HILL FORK.

Determination of longitude, July 21, 1844-altitudes of a Aquilæ.

ENCAMP

Dete

Tru

OBSERVATIONS.

Double altitudes of a Aquilæ.			Time of chronometer.		
Deg.	min.	sec.	h.	min.	sec.
Deg. 78	45	10	3	13	38.0
79	13	40		14	58.0
79	36	45		16	02.5

1	Mean tim	e.		Retard.		Longitude.
h. 8	min. 42	sec. 31	h. 5	min. 27	sec. 38.3	
		1.				

RIVER.

chronometer.

Latitude.

Deg. min. sec.

Y HILL FORK.

chronometer.

sec. 38.0 58.0 02.5

Longitude.

udes of a Aquilæ.

	SUCAMIMENT THREE MILES SOUTH OF SMOKY HILL FORK.
udes of Polaris.	Determination of latitude, July 21, 1844-altitudes of Polaris.
	OBSERVATIONS.

Doubl	e altitud	es of Polaris.	Time of chronometer.					
Deg.	min.	sec.	h.	min.	80C.			
Deg. 75	14	45	3	19	04			
75	16	50		20	51			
75	:18	10		22	26			
75	18	10		24	07			
75	20	40		26	01			

RESULT OF CALCULATION.

True altitude	•	N	lean tin	ne.	1	Latitude	
Deg. min. s	ec. 35 .	h. 8	min. 50	sec. 07	. Deg.	min. 28	sec. 38

ENCAMPMENT BETWEEN SMOKY HILL FORK AND THE SANTA FÉ ROAD.

Determination of latitude, July 22, 1844—altitudes of Polaris.

OBSERVATIONS.

Double alti	tudes of	Polaris.	Time	of chron	ometer.
Der.	min.	sec.	h.	min.	sec.
Deg. 75	min. 51	40	3	55	57
75	53	40	.4	00	59
75	56	00	4	03	39

	e altitude	"	1	Mean tim	e.	1	Latitude.	
Deg. 37	min.	sec. 38	<i>h</i> . 9	min. 29	sec. 40	Deg. 38	min.	sec.

Deter

Do

True

ENC.

Do

Detern

ENCAMPMENT BETWEEN SMOKY HILL FORK AND THE SANTA FÉ ROAD.

Determination of longitude, July 22, 1844—altitudes of a Aquila.

OBSERVATIONS.

Double alti	tudes of	a Aquil	æ.	Time	e of chr	onometer.
Deg.	min.	sec.	4-	h.	min.	sec.
90 91	26 37	30 50		3 *	42 45	09 47
92	37	20			48	48

RESULT OF CALCULATION. .

- M	lean tim	e.		Retard.		Longitude.	
л . 9	min. 15	sec. 03	h. 5	min. 29	sec. 28.2		

ENCAMPMENT ON THE SANTA FÉ ROAD.

Determination of longitude, July 23, 1844—altitudes of a Aquilæ.

OBSERVATIONS.

Double altitudes of	a Aquilæ.	Time	of chron	ometer.
Deg. min.	sec.	. h.	min.	sec.
Deg. min. 80 57	25	3	08	14.6
81 20	50		09	22.0
81 39	15		10	14.0
81 59	45	`	11	11.0
82 22	20	,	12	16.0
82 40	45		13	07.0

Mean time.	Retard.	Longitude.
h. min. sec. 8 42 47	h. min. sec. 5 32 02.3	

IE SANTA FÉ ROAD. udes of a Aquilæ.

cnr	onometer.	
in.	sec.	
12	09	
	4 ***	
15	47	

Longitude.

UAD.		
laidas	060	Aguilm

	11.
min.	sec.
08	14.6
09	22.0
10	14.0
11	11.0
12	16.0
13	07.0

Longitude.

	ENCAMPMENT ON THE SANTA FÉ ROAD.
Determi	nation of latitude, July 23, 1844-altitudes of Polaris.
	OBCUDIATIONS

Double al	titudes o	f Polaris.	100	Time	e of chi	onometer.	
Deg.	min.	sec.		h.	min.	sec.	
Deg.	31	25		3	16	43	
75	32	10			18	14	
75	33	30			20	09	
75	35	35			22	02	
75	35	40			23	09	
75	36	50			24	39	

RESULT OF CALCULATION.

True altitude.	Mean time.	Latitude.		
Deg. min. sec.	h. min. scc.	Deg. min. sec.		
37 45 46	8 52 46	38 33 22		

ENCAMPMENT AT "BLACK JACK," ON THE SANTA FÉ ROAD. Determination of latitude, July 28, 1844—altitudes of Polaris. OBSERVATIONS.

Double altitudes of Polaris.					Time of chronometer.			
	Deg.	min.	sec.			h.	min.	sec.
	76	27	25			3	29	13
,	76	29	40				31	08
	76	31	00				33	03
	76	32	40				34	. 47
	76	33	00		1		35	55
	76	33	50				37	36
	76	35	40				40	01
	76 76	36	40				41	06
	76	37	45				42	21
	76	38	10				43	30

True altitude.	Mean time.	Latitude.
Deg. min. sec. 38 15 33	h. min. sec. 9 18 30	Deg. min. sec. 38 46 50

ENCAMPMENT AT "BEACK JACK," ON THE SANTA FÉ ROAD. Determination of longitude, July 28, 1844—altitudes of Arcturus. OBSERVATIONS.

FIRST 8	RHIER.	SECOND	SERIES.		
Double altitudes of Arcturus.	Time of chronometer.	Double altitudes of Arcturus.	Time of chronometer.		
Deg. min. sec. 75 59 30 75 32 40 75 09 30 74 48 50 74 23 30	h. min. sec. 3 46 33 6 47 41.0 48 40.5 49 33.0 50 40.0	Deg. min. sec. 73 55 10 73 30 00 73 03 10 72 33 -20 72 03 20	h. min. sec. 3 51 52.0 52 67.5 54 07.0 55 21.0 56 39.7		

RESULT OF CALCULATION.

Mean ti	Mean time.			d.	Longitude.
h. min.	sec.	h.	min.	sec.	
9 33	02	5	41	37.6	

Determination of longitude, July 28, 1844—altitudes of Jupiler. OBSERVATIONS.

Double altitudes of Jupiter.			Time of chronometer.			
Deg.	min.	sec.	h.	min,	sec.	and the second
61	41	20	6	50	20.5	
61	59	40		51	13.0	
62	21	40		62	17.0	
62	40	40		53	12.0	
63	00	15		54	09.6	

RESULT OF CALCULATION.

Me	an time			Retard.		Longitude.
h. 12	min. 3 3	sec. 52	h. 5	min.	sec. 37.7	

Immersion of Jupiter's first satellite.

Observed	Observed time.			Mean time.			Longitude.		
h. mir		ኔ.	min.	sec.	Deg.	min.	sec.		
6 34		12	15	49.7	95	04	34		

ITA FÉ ROAD.

udes of Arcturus.

D SERIES.

Time of chronometer.

h.	min.	sec.
3	51	52.0
	52	57.5
	54	07.0
	55	21.0
	56	39.7

Longitude.

itudes of Jupiter.

f chronometer.

min. sec.
50 20.5
61 13.0
62 17.0
53 12.0
54 09.6

Longitude.

lite.

Longitude.

Deg. min. sec. 95 04 34

METEOROLOGICAL OBSERVATIONS

MADE DURING

THE EXPEDITION OF 1843-'44.

MET

Accordin The resul ny baromet Barometer
Bunten) —
Barometer

Range of h

Bunten) — Barometer

Range of t Sr. Louis

METEOROLOGICAL OBSERVATIONS MADE DURING THE JOURNEY.

Comparison of barometers.

According to three observations made at the observatory of Paris, Lieutenant Frémont's barom-

The result of forty-three comparative observations of both barometers of Mr. Frémont with both my barometers, gives the following:

Barometer E (English) = E (French) — 0.051 inch = Fr. (N. Y.) — 0.034 inch = Fr. Bunten) — 0.091 inch.

Barometer E (French) = E (English) + 0.051 inch = Fr. (N. Y.) + 0.017 inch = Fr. Bunten) - 0.040 inch.

Barometer Fr. (Bunten) = Fr. (N. Y.) + 0.057 inch.

Observations from May 1 to May 11, 1843.

Range of barometer during the time, = 0".4.
Range of thermometer, = 60° to 80° Fahrenheit.

G. ENGELMANN.

8r. Louis, May 13, 1843.

Table of meteorological observations.

				Thermo	meter.	Alti-	
Date.	Time.		Barom.	Attached.	Free.	tudes.	Remarks.
1843.			Millim.	Cent.	Fahr.	Feet.	Total State of the Contract
June 10	Sunrisc	_	733.74	5.0	39.3	900	Clear sky; fog; wind N.
	1h. 41m. p.	m.	735.43	22.0	69.0	938	NE. wind; clear, and fine cumuli.
	Sunset	-	733.95	14.8	55.4	933	Slight breeze from NW.; clear.
11	Sunrise	-	734 00	8.8	48.6	933	Clear; cumuli; slight breeze from SW.
12	Sunrise	-	728.95	12.9	55.0	1,036	Wind S.; elear; clouds in E. ho- rizon
	Noon	-	726.02	24 9	75.4	1,331	Wind S.; clear; few cumuli.
13	Sunrise	-	726.15	15.6	59.5	1,267	Wind N.
	1h. p. m.	-	726.19	25.1	76.0	1,329	Wind N.; clear; cumuli.
	Sunset	•	724.96	22.0	67.0	1,406	Sky covered with scattered clouds; calm; bright sunset.
14	Sunrise	-	723.79	16.3	60.0	1,406	Thunder and rain; rainbow in the W.
15	5h. 55m. a.	m.	721.67	17.8	61.6	1,486	At sunset last night a very vio- lent and continuous rain com- menced, wind N.W., with thun- der and lightning, for half an hour, and continued moderate all the night. This morning calm and cloudy.
	Sunset	-	724.34	24.0	74.0	1,555	Gentle breeze from NW.; clear, and cumuli.
16	Sunset	-	724.72	19 1	64.0	1,401	Wind N. 60° E.; heavy rains during the fore part of the day; clouds and sun in the afternoon; clouds, with the appearance of fair weather.
17	4h. 47m. a.	m.	725.45	16 5	60.0	1,347	Sky covered; a misty rain; wind S. 60° E.
	Noon	•	723.42	21.1	71.0	1,464	Heavy squalls of rain during the morning; wind shifting from SE. to N., and settled SE. with clouds and sun.
	Sunset	-	721.19	19.9	69.0	1,535	Clear, and some cumuli; slight breeze from N.
18	Sunrise	•	720.80	16.1	61.2	1,535	Clear; some clouds in W. horizon; wind slight from SE.
	Sunset	-	713.33	25.7	78.2	1,911	Wind NE.; sky nearly overcast with cloulds.
19	Sunrise	-	712.07	20.4	69.0	1,911	Clear; breeze moderate from NE.
	Noon	•	715.46	31.5	86.0	1,868	Clear; breeze SE.
	Sunset	-	712.53	27.0	80.3	1,903	Clear; breeze SE.
20	Sunrisc	-	714.15	20.8	69.0	1,903	Clear sky; wind SE.
	Noon	-	714.29	31.1	88.0	1,930	Clear; few cumuli; wind S.
	Sunset	•	707.07	25.3	67.0	2,135	Clear; clouds in NW.; wind 8. 25° E. Clear and clouds, wind SE
21	Sunrise	-	708.49	19.7	67.0	2,135	Clear and cloudy; wind SE.
22	Noon Sunset	-	703.23	28.4 16.0	83.8 61.0	2,386 2,262	Clear and clouds; wind SE. Clear and some clouds; slight breeze from NW.
23	Sunrise	-	704.09	9.0	47.4	2,262	Sky partially overcast; wind N. 70° W.; clear in NW.
		_	703.04	22.7	70.8	2,316	Clear; wind N. 70° W.
		_	699.78	18.6	65.4	2,354	Clear and calm.
		-	698.49	10.0	49.0	2,354	Clear; light breeze from S. 60° W.
		-	689.19	15.7	59.5	2,822	Clear, wind S. 20° W.

Table of meteorological observations—Continued.

ır; light breeze from S. 600 ar, wind S. 20° W.

				1)	
				Thermo	meter.	Alti-	
Remarks.	Date.	Time.	Barom.	Attached.	Free.	tudes.	Remarks.
1	843.		Millim.	Cent.	Fahr.	Feet.	
Jun	e 25	Noon -	686.60	30.1	90.5	3,087	Clear; wind S 35° E.
tog; wind N.		Sunset -	685.00	21.1	70.0	3,037	Clear; slight breeze from S.; a
clear, and fine cumuli.							few clouds.
ze from NW.; clear. nuli, slight breeze from	26	Sunrise -	684.08	15.8	59.5	3,037	Calm and clear.
un; sugnt breeze nom		Noon (?) -	681.02	31.9	88.3	3,322	Clear; wind S.
ear; clouds in E. ho-	27	Sunrise -	672.33	12.0	53.5	3,486	Clear; overcast from NW. to NE.; slight breeze from E.
elear; few cumuli.		Noon -	670.97	29.4	83.0	3,732	Overcast; breeze from N. 20° E.
ear; iew cumum		Sunset -	667.20	22.9	73.0	3,757	Clear and cumuli; breeze N.
ear; cumuli.	28	Sunrise -	667.75	11.7	52.0	3,757	Clear; slight breeze from W.; a
with scattered clouds;		0		050	r.~ 0	4 020	few clouds.
t sunset.		Sunset -	661.63	25.8	77.0	4,070	Clear; breeze from SE.
rain; rainbow in	29 .	Sunrise -	659.73	16.8	68.4	4,070	Clear; breeze moderate from N. 80° W.
ast night a very vio-		1h. 26m. p. m	653.94	30.0	85.2	4,532	Clear; breeze moderate from N. 80° W.
continuous rain com-		Sunset -	650.92	23.9	74.5	4,590	Clear; some clouds.
wind NW., with thun-			650.29	19.3	66.7	4,562	Clear; light air from E.
lightning, for half an	30	Sunrise -	647.75	14.8	58.0	4,621	Clear; slight breeze from SW.
l continued moderate		3h. 48m. p. m	655.76	26.5	76.0	4,402	Clear and clouds in the horizon; strong wind from NE.
d cloudy. ceze from NW.; clear, nuli.		Sunset -	657.39	20.6	69.4	4,089	Heavy clouds arising since an hour; sky partially covered; appearance of bad weather; gale
. 60° E.; heavy rains du-							of wind from SE., and light- ning from the same quarter.
with the appearance of	y 🖟 1	Sunrise -	663.74	12.6	54.0	4,089	Clear; some clouds; moderate wind from N.
eather.		Noon -	663.60	21.2	70.0	4,015	Clear; wind N.; moderate.
ered; a misty rain; wind		Sunset -	662.02	15.8	59.0	3,976	Clear; wind NE.; moderate.
E luning the	2	Sunrise -	661.75	6.6	43.0	3,976	Slight breeze from NE.
qualls of rain during the		Noon -	658.32	27.7	80.0	4,336	Clear; strong wind from S. 60° E.
g; wind shifting from N., and settled SE. with		Sunset -	654.05	21.9	72.0	4,419	Clear; moderate breeze from S. 35° E.
s and sun.	3	Sunrise -	652.49	10.0	47.0	4,419	Calm and clear.
and some cumuli; slight		Noon -	649.91	31.0	87.5	4,771	Calm and clear.
from N. ome clouds in W. hori-		Sunset -	646.46	25.5	78.0	4,760	Slight breeze from NW.; sky covered with heavy clouds; a thunder storm passing by.
E.; sky nearly overcast	4	Sunrise -	646.19	10 6	51.5	4,760	Air SW.; clear and clouds.
oulds. reeze moderate from NE.	•	1h 53m. p. m	643.55	33.3	85.5	5,068	Moderate breeze from E.; clear and clouds.
reeze SE.		3h. 53m. p. m	642.69	34.2	92.2	5,143	Moderate breeze from E.; clear and clouds.
sky; wind SE.		Sunset -	641.31	23.1	71.0	4,947	Calm; clear; clouds in horizon.
few cumuli; wind S.	5	Sunrise -	642.85	14.0	53.0	4,947	Calm and clear; some clouds.
clouds in NW.; wind S.	_	7h. 53m. a. m	644.51	23.7	84.4	-	Calm and clear; some clouds.
E. and cloudy; wind SE. and clouds; wind SE.		Noon -	645.41	29.4	85.0	4,947	Slight breeze from NW.; clear; clouds; big clouds over the mountains.
and some clouds; significate from NW.		1h. & . m. p. m	645.14	31.6	88.6	-	Slight breeze from NW.; clear; clouds; big clouds over the mountains.
W.; clear in NW.; wind N. 70° W.		3h. 57m. p. m	643.96	31.3	88.2	5,027	
and caim.		5h. 3m. a. m	646.96	17.4	62.6	4,721	

Table of meteorological observations-Continued.

			Thermo	meter.	Alti-	
Date.	Time.	Barom.	Attached.	Fre.	tudes.	Remarks.
1843. July : 6	6h, 58m, a. m	Millim. 647.91		Fahr. 82.4	Feet., 4,899	
July_si 0 7				73.0		air from SW.
	Noon -	639.55			5,103	ate breeze from N.
	1h. 13m. p. m			78.5	5,192	ate breeze from N.
	5h. 43m. p. m			69.2	5,305	Overcast with clouds; a little rain; air from N.
	Sunset -	635.93		64.0	5,203	Clear over head; cloudy horizon; mountains covered with dark clouds.
8	Sunrise -	635.61	14.0 21.8	55.5 72.0	5,203	A1. S.; clear; cloudy horizon.
	1				İ	breeze from N. 60° W.
	1h. 29m. p. m	630.89	22.3	73.5	5,531	Overcast; rainy appearance; slight breeze from N. 60° W.
9	Sunrise -	623.05	13.7	55.0	5,756	
	0h. 45m. p. m	604 64		70.1	6,759	from N. 25° E.
	2h. 45m. p. m		€ .0	66.5	6,770	Overcast; moderate breeze from N. 25° E.
	Sunset -	601.96	14.1	57.0	6,750	
10	Sunrise -	600.59	10.2	49.0	6,750	
	Noon -	609.20	20.4	68.0	6,517	
	0h. 45m. p. m	608.90	20.2	66.2	6,520	Overcast, and some blue sky;
	5h. 30m. p. m	615.86	20.1	74.0	6,238	
	Sunset -	615.85	17.1	63.0	-	from E. Clear; some clouds; wind slight
	Sunset -	615.85	17.1	63.0	6, (35	from E. Clear; some clouds; wind slight
11	Sunrise -	614.65	10.9	51.0	6,135	from E. Wind SE.; clear.
11	2h. 5m. p. m	589.80	21.1	70.0	7,464	Overcast; moderate wind SE.
	Sunset -	589.46	18.8	65.0	7,464	Clear and clouds; slight breeze from SW.
12	Sunrise -	588.13	7.8	44.0	7,305	Clear; slight wind from NE.
10	1h. 20m. p. m	611.99	32.0	87.5	6,544	Clear; slight wind from NE.
	3h. 20m. p. m	611.61	32.4	89.5	6,577	
	Sunset -	620.79	21.5	69.5	5,797	Clouds, and some clear sky;
13	Sunrise -	621.40	8.1	46.0	5,797	Clear; breeze from NW.
10	Noon -	633.51	30.8	87.0	5,797	Clear, and some clouds; [wind SE.
	1h. 28m. p. m	633.00	30.8	85.0	5,533	Clear, and some clouds; wind
14	Sunrise (?) -	639.60	13 8	58 2	5,086	SE. Clear and calm.
	Noon -	648.84	32.1	90.0	4,885	Clear and clouds; calm.
1	lh. 30m. p. m	648.20	35.7	88.5	5,030	Fresh breeze from E.
	4h. p. m	646.51	28.0	82.5	5,038	Calm; thunder storm approach- ing.
15	Sunrise -	647.85	15.8	59.3	4,655	Clear; a few clouds; calm.
	8h. 50m. p. m	648.39	25.9	83.0	4,795	Clear and clouds; flaws of wind from SW.
	Noon -	648.08	32.9	91.0	4,881	Clear; clouds; calm.

Da

184 July

e

20

3

--

90

42

Table of meteorological observations-Continued.

			Thermo	meter.	Alti-	
Date.	Time.	Barom.	Attached.	Free.	tudes.	Remarks.
1843.		Millim.	Cent.	Fahr.	Feet.	
July 15	2h. 20m. p. m.	647.49	33.9	94.2	4,929	Clear and clouds; flawa fro
	4h. 20m. p. m.	646.69	28.7	83.5	4,890	Overcast; moderate breeze fro
	Sunset -	646.70	24.0	74.8	4,774	Overcast; calm; dark clouds E.
16	Sunrise -	646.36	13.3	57.0	4,774	Calm; clear; few cumuli.
.0	Noon -	637.37	28.2	82.0	5,324	Strong wind from N. 20° E squall of rain just passing 4.40 masses of cumuli.
	1h. 50m. p. m.	637.37	29.2	84.5	5,456	Weather growing worse.
17	Sunrise -	634.19	15.6	58.2	5,292	Cloudy; some clear sky; calm
	Noon -	625.37	26.5	77.0	5,851	Wind E.; clear; some cumu dark clouds above the mou tains.
	1h. 6m. p. m.	625.37	27.1	78.5	5,863	Wind E.; clear; some cumu dark clouds above the mou tains.
:18	Sunrise -	617.88	10.6	49.0	5,958	Clear; slight breeze from W.
	5h. 27m. a. m.	617.35	12.4	54.0	6,020	Clear; slight breeze from W.
•	10h. 50m. a m.	615.17	27.8	73.0	6,318	Clear and calm; temperature upper spring = 69 ² .0 Fah lewer spring = 60°.5 Fahr.
	Noon -	615.25	29.2	78.6	6,351	Clear; some cumuli; darl cleuds over the mountain slight breeze SE.
	Sunset -	613.90	20.3	66.0	6,260	Cloudy; wind NW., but char ing every instant; temperatu of upper spring = 61°.0, lov spring = 58°.0 Fahr.
19	Sunrise -	613.04	13.6	57.5	6,260	Clear; a slight breeze from NV temperature of upper spring 57°.8, lower spring 54°.3 Fa
	Neon -	614.04	29.7	86.0	6,337	Moderste breeze from N.; clou some clear sky; thunder sto in N.
	1h. 50m. p. m.	613.26	26.0	77.5	6,391	Cloudy over the mountains; cl in N.; breeze NE.
	Sunset -	606.80	18.6	62.5	6,527	Cloudy; thunder storm has pe ed; clear above the mountai breeze from S., but chang every moment to every quart
20	Sunrise -	604.94	7.6	44.2	6,527	Clear and calm.
	1h. 22m. p. m.	608.56	26.9	77.2	6,613	Clear; few cumuli; slight bre from N.
	2h. 52m. p. m.	608.16	28.2	78.5	6,647	Clear; few cumuli; slight bre from N.
	Sunset -	615.34	20 6	69.2	6,122	Cloudy; calm.
21	Sunrise -	614.60	7.4	44.8	6,122	Slight breeze from SE.; clear
	1h. 4m. p. m.	633.30	28.5	83.5	5,488	Clear; some cumuli; slight breefrom NW.
	2h. 32m. p. m.	632.57	24.3	75.0	5,457	Thunder storm, with rain, vancing from NW.
22	Sunset -	636.25		44.4	5,192	Cloudy; some clear sky; calm
22	Sunrise -	634.50	7.2	85.0	5,192	Clear; air from SE. Clear; air from NW.
	0h. 37m. p. m.	641.03	31.9		5,161	
	2h. 8m. p. m.	641.03		86.0	5,163	
	Sunset -	641.19	22.7	73.0	4,974	Clear; slight breeze from E.

aed.

Remarks.

louds; slight breeze or

W. ds in horizon; moder-

ds in horizon; moderfrom N. with clouds; a little

from N. head; cloudy horizon; as covered with dark

ear; cloudy horizon. ainy appearance; slight om N. 60° W. ainy appearance; slight om N. 60° W.

air from E. clouds; moderate breeze 25° E.

moderate breeze from E. calm; moderate preeze

25° E. with rainy clouds; wind

and some blue sky; oderate from E. and some blue sky; oderate from E. ome clouds; wind slight

me clouds; wind slight

me clouds; wind slight

2.; clear. moderate wind SE.
d clouds; slight breeze
W.
ight wind from NE.
ight wind from NE.

oderate wind from S. and some clear sky;

reeze from NW. nd some clouds; [wind

and some clouds; wind

d calm. d clouds; calm. eeze from E. hunder storm approach-

few clouds; calm.
d clouds; flaws of wind
W.

louds; calm.

Table of meteorological observations-Continued.

1843. Aug. 5

10

11

12

13

14

			Thermo	neter.	Alti-	
Date.	Time.	Barom.	Attached.	Free.	tudes.	Remarks.
1843.		Millim.	Cent.	Fahr.	Feet.	
July 23	Sunrise -	639 62	7.4	45.0	4,974	Clear; air from E.
July 20	Noon -	645.29	29.8	85.0	4,959	Clear; slight breeze from E.
	2h. p. m	645.09	36.6	90.0	5,026	Clear; slight breeze from E.
	4h. p. m	614.49	30.4	88.3	5,080	Clear; slight breeze from E.
	Sunset -	643.35	21.8	74.0	4,940	Clear and calm.
24	5h. 54m. a. m.	642.95	13.0	55.0	4,940	Clear; air from W.
41	2h. 4m. p. m.	641.70	32,8	89.0	5,143	Clear; air from W.; clouds in horizon.
	4h. 4m. p. m.	640.95	33.4	89.5	5,179	Clear; wind from E.
25	Sunrise '-	641.39	13.4	55.0	4,965	Clear and clouds; wind N.
	10h. 5m. a. m.	643.74	27.7	81.5	4,991	Clear and clouds; wind N.
	2h. 5m. p. m.	648.00	28.6	82.0	5,032	Clear and clouds; wind N.
	4h. 5m. p. m.	642.48	27.8	81.5	5,048	Clear and clouds; wind N.
	Sunset -	643.50	20.8	69.0	4,857	Clear and clouds; breeze from S.
26	Sunrise -	644.35	14.4	58.0	4,857	Overcast; air from N.
~0	Sunset -	644.00	17.8	64.0	4,866	Clear and clouds; air from E.
27	1h. 16m. p. m.	642.29	31.4	87.0	5,128	Clear and clouds; breeze from N.
~1	3h. p. m	641.54	32.7	87.2	5,170	Clear and clouds; thunder sterm coming up from N.
	Sunset -	636.00	24.4	70.0	5,184	Clear and clouds; breeze from N.
28	Sunrise -	643.11	15.0	58 8	5,184	Overcast; calm
40	Noon -	637.78	22.1	71.0	5,210	Overcast; breeze S. 25° W.
	1h. 26m. p. m.	637.40	21.2	68.2	5,201	Beginning to rain.
29	4h. 26m. a. m.	631.85	12.0	53.0	5,336	Fine rain; calm.
29	6h. 56m. p. m.	627.50	14.0	55.5	5,557	Rainy.
00	5h. 11m. a. m.	627.64	11.6	52.5	5,530	Misty; rainy appearance; calm.
30	Noon -	612.53	20.0	64.5	6,339	Clear and clouds; slight breeze from SE.
	1h. 26m. p. m.	612.24	20.6	65.3	6,359	Clear and clouds; slight breeze from SE.
	Sunset -	585.52	12.3	54.0	7,521	Clear; moderate breeze from S.
31	Sunrise -	584.40	10.8	48.0	7,521	Clear; mist still in horizon; breeze W.
	Noon -	582.29	22.6	69.0	7,844	Clear and clouds; wind N. 24°W.
	0h. 36m. p m.	582.29	2215	69.5	7,847	Clear and clouds; wind N. 24°W.
	Sunset -	592.70	17.7	64.0	7,178	Clear; cloudy in horizon; wind E.
A 1	Sunrise -	592.20	6.2	42.4	7,178	Clear and calm.
Aug. 1	Noon -	592.19	24.0	72.0	7,382	Clouds; a little rain; a little clear; slight breeze from NE.
	0h. 54m. p. m.	592.06	24.8	74.0	7,408	Clouds; a little rain; a little clear; slight breeze from NE.
	Sunset -	582.75	16.4	62.0	7,730	Clear and clouds; breeze from NE.
2	Sunrise -	580.55	11.0	51.6	7,730	Clear; wind W.
_	Noon -	579.79	22.2	73.0	7,994	Clear; clouds; strong wind from W.
	1h. 24m. p. m.	579.40	22.2	70.5	7,995	Clear; clouds; strong wind from W.
3	Sunrise -	579.37	1.2	33.0	7,602	Clear and calm.
	9h. 52m. a. m.	572.37	19.0	68.8	8,314	Sky covered with thin misty clouds; breeze S. 70° W.
	Sunset -	592.95	18.4	66.0	7,143	Clear; clouds; moderate breeze from W.
4	Sunrise -	593.64	6.2	38.5	7,143	Clear; few cumuli; calm.
•	0h. 32m. p. m.	602.88	26.3	79.5	6,951	Cloudy; some clear sky; slight breeze from S.
	1h. 42m. p. m.	602.88	28.1	80.0	6,963	Cloudy; strong breeze from S.
6	8h. 50m. a. m.	604.71	17.5	64.0	6,727	Clear and calm.
	9h. 50m. a. m.	604.80	19.6	67.2	6,755	Clear and calm.
	10h. 50m. a. m.			69.5	6,786	Clear and calm.

nued.

Remarks.

from E. ght breeze from E. th breeze from E. ght breeze from E. calm. from W.

nd from E. clouds; wind N. clouds; wind N. clouds; wind N. clouds; wind N. l clouds; breeze from S. air from N. l clouds; air from E. l clouds; breeze from N. l clouds; thunder storm up from N. d clouds; breeze from N. ; calm ; brceze S. 25° W. g to rain. ı; calın.

from W.; clouds in

iny appearance; calm. d clouds; slight breeze d clouds; slight breezo oderate breeze from S. st still in horizon; breeze clouds; wind N.24°W. clouds; wind N.24°W. pudy in horizon; wind E.

a little rain; a little clear; recze from NE. a little rain; a little clear; reeze from NE. clouds; breeze from NE.

ouds; strong wind from ouds; strong wind from

ered with thin misty breeze S. 70° W. louds; moderate breeze w cumuli; calm. some clear sky; slight

strong breeze from S.
d calm.
d calm.
d calm.

d calm.

ind W.

d calm.

from S.

Table of meteorological observations-Continued.

TO:			Thermo	meter.	Alti-	
Date.	Time.	Barom.	Attached.	Free.	tudes.	Remarks.
1843.		Millim.	Cent.	Fahr.	Feet.	
lug. 5	Noon -	604.65	24.4	75.0	6,825	Clear; calm; cloudy.
	0h. 50m. p. m.	604.45	25.5	79.5	6,881	Clear; calm; cloudy.
	1h. 50m. p. m.	604.45	25.8	78.2	6,875	Clear; calm; cloudy.
	2h. 50m. p. m.	604.45	26.0	77.5	6,871	Clear; calm; cloudy.
	3h. 50m. p. m.	603.85	26.5	75.2	6,888	Clear; W. wind in squalls.
	4h. 50m. p. m.	603.44	25.8	95.0	_	Free thermometer in the sun.
	Sunset -	603.09	20.8	70.0	6,743	Clear; some clouds; W. wind squalls.
6	Sunrise -	602 70	7.5	46.0	6,743	Clear and calm.
	Sunset -	588.40	19.3	63.5	7,490	Cloudy; thunder storm approacing; air from E.; temperatu of spring, 46° Fahr.
7	Sunrise -	587.19	8.0	43.0	6,040	Air from W.; clear.
	1h. 50m. p. m.	597.59	27.0	79.5	7,196	Clear and clouds; breeze from V
	Sunset -	596.70	21.4	69.8	7,000	Clear and cloudy; slight bree from W.
8	Sunrise -	596.40	12.6	52.0	7,000	Cloudy; wind from E.
	2h. 28m. p. m.	606.81	25.5	78.0	6,784	Cloudy; wind from S.
9	Sunrisc -	603.84	11.1	51.0	6,594	Cloudy; rain last night; win from N.
	Noon -	611.16	24.8	77.0	6,483	Clouds and clear; wind NW.
	1h. 7m. p. m.	610.77	26.5	78.0	6,517	Clouds and clear; wind NW.
10	Sunrise -	614.05	6.8	41.0	6,028	Clear, some clouds; calm.
	Noon - Sunset -	610 80 607.77	26.6 22.0	78.0 71.8	6,502 6,557	Clear; squalls from all points. Moderate breeze from W.; clea
	a .	005.50	10.0	ECE	0	horizon dirty.
11	Sunrisc -	605.56	12.8	56.5	6,557	Clear; fresh breeze from W.
	2h. 8m. p. m. Sunset -	600.30 599.39	22.6 16.8	71.0 61.2	6,926 6,720	Hazy; fresh breeze from W. Clear and clouds; moderate wi
12	Sunrise -	600.14	1.6	31.8		from NW. Clear; calm; white frost.
12	ih. 20m. p. m.	587.45	17.5	60.5	7,446	Clear; calm; moderate wind fro
	Sunset -	587.76	11.6	52.8	7,221	Calm and clear.
13	Sunrise -	587.74	- 1.5	28.0	7,221	Calm and clear; white frost.
	10h. 2m. a. m.	587.03	17.9	64.2	7,489	At the divide; moderate bree from NW.
	Noon -	592.92	21.6	67.0	7,242	Moderate breeze from NW.
	0h. 40m. p. m.	592.65	22.1	68.0	7,265	Moderate breeze from NW.
	Sunset -	595.20	19.8	67.2	6,951	Clear and calin.
14	Sunrise -	595.27	1.2	32.2	6,951	Clear; air from NW.
	10h. 50m. a. m.	602.45	24.8	75.2	6,846	Clear; slight breeze from S.
	Noon -	602.44	29.2	86.1	6,941	Clear; slight breeze from S.
	Sunset -	602.52	23.8	75.0	6,667	Clear; slight breeze from NW.
15	Sunrise -	604.45	2.4	34.0	6,667	Clear; wind from N.
	2h. p. m	611.50	29.2	84.2	6,546	Clear over head; dirty horizo
	3h. p. m	611.28	29.8	86.5	6,516	Clear over head; dirty horizo calm.
	Sunset -	610.94	19.0	65.2	6,238	
16	Sunrise -	610.36	3.2	37.0	6,238	
	Noon -	613.34	30.1	82.0	6,399	
	Sunset -	613.31	23.6	74.3	6,150	
17	Sunrise	614.24	3.9	38.1	6,150	

Table of meteorological observations-Continued.

Date.

1843. Aug.: 27

28

29

30

31

6 8

Sept.

o personal			Thermo	meter.	Alti-		
Date.	Time.	Barom.	Attached.	Free.	tudes.	Remarks.	
1843.		Millim.	Cent.	Fahr.	Feet.		
Aug. 17	2h. 3m. p. m.	610.45	29.1	84.0	6,558	Clear; foggy horizon; calm.	
Mug	Sunset -	610.68	18.1	64.0	6,234		
. 18	Sunrise -	611.83	5.3	38.1	6,234		
	2h. p. m	607.04	31.5	82.6	6,735	Clear; slight breeze from W.	
	3h. p. m	607.04	31.9	82.0	6,732	Clear; slight breeze from W.	
19	Sunrise -	606.30	4.6	38.6	6,361	Smoky horizon; calm and clear.	
	Noon -	608.85	32.9	88.0	6,640	Clear; few cumuli; breeze in squalls from SW.	
	0h. 46m. p. m.	608.54	33.2	89.0	6,719		
	Sunset -	602.75	25.0	72.2	6,661	Clear and calm; horizon not pure.	
20	Sunrise -	602.05	4.2	37.0	6,661	Clear, and dirty horizon; breeze from NW.	
	Noon -	596.33	27.7	80.5	7,227	Moderate wind N. 60° W.; hazy sun.	
	1h. p. m	596.33	30.0	82.5	7,257	Moderate wind N. 60° W.; hazy sun.	
	4h. 10m. p. m.	575.87	27.2	79.2	8,234	Dividing ridge; smoky; sun faint; scattered cumuli; thunder storm some distance in E.; high wind N. 60° W.	
21	Sunrise -	607.06	6.6	43.8	6,558	Smoky; sun faint; cumuli; air SE.	
	Noon -	614.45	31.6	89.0	6,416	Smoky; sun faint; calm.	
	1h. 5m. p. m.	613.93	31.0	87.0	6,425	Smoky; sun faint; wind in squalls from S.	
	Sunset -	612.41	18.8	65.0	6,185	Cumuli; thunder storm at a distance; slight breeze from N.	
22	Sunrise -	612.29	4.6	36.5	6,185	Smoky; scattered cumuli; calm	
	Noon -	616.50	28.7	84.8	6,281	Very smoky; sun faint; cumuli; calm.	
	1h. 30m. p. m.	616.02	27.2	79.0	6,264	Very smoky; high wind from N. 10° W.; rainy appearance.	
23	Sunrise -	616.03	8.6	47.2	5,989	Smoky; clear; cold breeze from 8.	
24	Noon -	614.88	25.2	75.2	6,290	Wind in squalls from NW.	
	0h. 45m. p. m.	614.88	25.7	74.5	6,288	Clear; very smoky.	
	Sunset -	618.77	14.2	56.4	5,843	Clear and calm; very smoky.	
25	Sunrisc -	621.22	7.7	45.4	5,843	Clear; hazy; cold wind from SE.	
	Noon -	624.34	26.0	72.2	5,841	Clear; hazy; breeze in squalls from SE.	
00	Sunset -	621.83	16.8	62.5	5,738	Clear; hazy; calm; temperature of Big Spring = 65°.0 Fahr.	
26	Sunrisa -	620.84	0.	28.5	5,738	Clear; smoky; calm; temperature Big Spring = 56°.0 Fahr. of Steam hole = 81°.5 " Steamboat = 87°.0 "	
	Noon -	623.64	31.4	83.3	5,958	Clear; smoky; moderate breeze from S. 25° E.	
	Sunset -	638.67	22.6	68.3	5,012	Clear; smoky; calm.	
27	Sunrise -	637.64	0.	29.0	5,012	Clear; smoky; some cumuli;	
	Noon -	635.86	24.7	77.0	5,320	Cloudy; rainy appearance; not quite so smoky; breeze S. 70° W.	
		635.70	26.1	79.5	5,347	Partly clouded sky.	

inued.

Table of meteorological observations-Continued.

			•		•	
Remarks.					Thermometer.	
Nomarka.	Date.	Time.	ne. Barom.		Attached.	Free.
ggy horizon; calm. orizon more pure; calm.	1843. Aug. 2	Sunset		Millim. 636.25	Cent. 20.8	Fahr. 69.2
ir from N. 60° W.; hazy	28	Sunrise		638.33	14.6	55.0
i. light breeze from W. light breeze from W. horizon; calm and clear.						00,0
few cumuli; breeze in from SW. few cumuli; breeze in		2h. p. ni.	-	648 50	28.3	78.0
from SW.		Sunsct		647.77	20.3	65.0
nd calm; horizon not pure. nd dirty horizon; breeze NW.	25		-	646 70	14.1	54.0
te wind N. 60° W.; hazy						
te wind N. 60° W.; hazy		1		400.00		m1 0
		Noon 1h. p. m.	-	629.32 629.55	21.8 25.1	71.0
g ridge; smoky; sun faint; red cumuli; thunder storm distance in E.; high wind	. 30			623.40	4.2	39.0
o W. sun faint; cumuli; air		Noon	-	637.29	19.8	67.0
		1h. 30m. p	. m.	636.95	22.7	73.0
; sun faint; calm. ; sun faint; wind in squalls S.		Sunset	-	644.49	19.8	64.0
i; thunder storm at a dis-	3	Sunrise	•	646.04	8.2	44.5
; scattered cumuli; calm. moky; sun faint; cumuli:		Noon	•	649.63	26.6	71.0
moky; high wind from N. W.; rainy appearance.	Sept.	4h. 48m. p	. m.	659.55	20.2	65.0
; clear; cold breeze from S.		Sunset	-	658.91	12.8	54.5
in squalls from NW.		Sunrise	•	659.04	6.2	41.2
very smoky.		3 5h. 30m. a		658.39	8.5 22.6	45.5 61.3
and calm; very amoky.		8h. 50m. a 9h. 50m. a		660.14	22.0	66.0
hazy; cold wind from SE. hazy; breeze in squalls		10h. 50m. a		660.15	23.2	69.0
SE.		Noon	-	660.27	25.2	72.5
hazy; calm; temperature of		2h. p. m.	-	659.28	23.7	79.0
Spring = 65°.0 Fahr.		Sunset	-	656.83	16.2	60.5
smoky: calm: temperature		1 5h. 33m. a	. m.	655.78	7.5	42.0
Big Spring = 56°.0 Fahr. Steam hole = 81°.5 "		Sunset	•	653.10	22.8	75.5
Steamboat = 87°.0 " smoky; moderate breeze S. 25° E.		Sunrise	•	652.39	18.0	64.5
smoky; calm. smoky; some cumuli;		Sunset	-	650.11	18.8	65.0
y; 1ainy appearance; not so smoky; breeze S. 70°		6 Sunrise		652.03	8.6	45.5
clouded sky.		Sunset	-	656.25	15.7	55.0
					1	1

			Thermon	Thermometer.		
Date.	Time.	Barom.	Attached.	Free.	Alti- tudes.	Remarks.
1843.		Millim.	Cent.	Fahr.	Feet.	
ng. 27	Sunset -	636.25	20.8	69.2	5,142	Dark clouds; very little blue: slight breeze from S.
28	Sunrise -	638.33	14.6	55.0	5,142	Slight breeze from N.; light clouds all over the sky; thun- der storm lest night, with mod- erate rain, which has made the air clear.
	2h. p. nı	648 50	28.3	78.0	4,764	Fresh breeze S. 20° E.; clear over head; clouds; rain in the horizon.
	Sunsct -	647.77	20.3	65.0	4,681	Calm; clear; cumuli.
29	Sunrise	646 70	14.1	54.0	4,681	Air from NW.; dark rainy clouds moving on the horizon; over head not so dark; considera- ble rain last night; thunder and wind.
	Noon -	629.32	21.8	71.0	5,561	Clear and clouds; wind from E.
	1h. p. m.	629.55	25.1	76.0	5,595	Clear and clouds; wind from E.
30	Sunrise .	623.40	4.2	39.0	5,570	Clear; clouds in horizon; con- stant thunder storms, with rain last night; calm.
	Noon -	637.29	19.8	67.0	5,169	Wind SW.; clouds and blue sky
	1h. 30m, p. m.		22.7	73.0	5,228	Strong wind SW.; clouds and blue sky.
	Sunset -	644.49	19.8	64.0	4,723	Calm; almost overcast with heavy clouds.
31	Sunrise -	646.04	8.2	44.5	4,723	Clear; slight breeze from S. 70° W.
	Noon	649.63	26.6	71.0	4,666	Clear; clouds; calm; began to rain at sunset, and continued almostile whole night.
ept. 1	4h. 48m. p. m.	659.55	20.2	65.0	4,189	Clear and clouds; fresh breeze from S.
	Sunset -	658.91	12.8	54.5	4,093	Clear and calm; few clouds.
2	Sunrise -	659.04	6.2	41.2	4,093	Clear and calm.
3	5h. 30m. a. m.	658.39	8.5	45.5	4,113	Clear; air from N.
	8h. 50m. a. m.		22.6	61.3	4,170	Clear; air from S.
	9h. 50m. a. m.		22.0	66.0	4,190	Clear; air from S.
	10h. 50m. a. m.		23.2	69.0	4,195	Clear; air from S.
	Noon -	660.27	25.2	72.5	4,222	Clear; slight breeze from S.
	2h. p. m	659.28	23.7	79.0	4,282	Clear; slight breeze from S.
	Sunset -	656.83	16.2	60.5	4,217	Clear and calm.
4	5h. 33m. a. m. Sunset	655.78 653.10	7.5 22.8	42.0 75.5	4,247 4,526	Clear and calm. Calm; clear, and clouds in the
5	Sunrise	652.39	18.0	64.5	4,526	horizon. Wind brisk from SE.; clouds rainy appearance; there was thunder storm at a distance, and
	Sunset	650.11	18.8	65.0	4,496	some rain last night. Clear over head; dark clouds in horizon; thunder storm with
6	Sunrise	652.03	8.6	45.5	4,496	
	Sunset	656.25	15.7	55.0	4,173	thunder storm with some rain
7	Sunrise	658.21	5.3	39.5	4,173	and a gale this afternoon. Clear and calm.

570

Table of meteorological observations—Continued.

Date.

1843. pt. 11 3h. 4h. 5h.

> 12 Sur Sur 13 Sur 4h.

| Sur | 14 | Sur | 3h. | Sur | 3h. | Sur | 16 | Sur | 3h. |

6h.

6h. 3h. Sun Sun Sun Sun

21 Sun 9h. 10h. Sun

Sun

23 Suni 7h.

17

19

20 Sun 0h.

			Thermon	meter.	Alti-	
Date.	Time.	Barom.	Attached.	Free.	tudes.	Remarks.
1843.		Millim.	Cent.	Fahr.	Feet.	
Sept. 7	6h. 50m. a. n		8.6	47.0	4,086	Clear and calm.
~cpu .	7h. 50m. a. n		12.8	56.7	4,119	Clear and calm.
	8h. 50m. a. m		15.0	59.2	4, 125	Clear and calm.
	9h. 50m. a. m		17.8	64.5	4,152	Clear and calm.
	10h. 50m. a. n		19.6	67.2	4,172	Clear and gentle breeze from N 25° E.
	Noon	- 659.88	24.6	70.0	4,218	Clear, and wind in squalls from same quarter.
	0h. 50m. p. n	659.42	23.3	71.2	4,235	Clear, and wind in squalls from S. 25° W.
	lh. 50m. p. n	659.66	27.0	75.0	4,258	Clear, and wind in squalls from S. 25° W.
	2h. 50m. p. n	659.40	27.8	74.3	4,271	Clear, and wind in squalls from S. 25° W.
	3h. 50m. p. n	659.12	26.9	72.0	4,270	Clear, and some clouds in the horizon.
	4h. 50m. p. n	659.03	26.8	73.0	4,276	Clear, and some clouds in the horizon.
	Sunset	- 657.69	15.7	61.5	4,181	Clear over head; light clouds in horizon; calm.
8	Sunrise	- 656.59	5.8	40.9	4,181	Clear; clouds in the horizon;
	4h. p. m.	- 657.22	23.2	73.0	4,320	Clear over head; clouds in the horizon; air from SW.
	Sunset	- 656.71	18.7	64.0	4,226	Clear over head; clouds in the horizon; air from SW.; calm.
9	Sunrise	- 656.39	10.0	49.2	4,226	Clear and calm.
•	0h. 18m. p. m	658.39	28.2	75.0	4,276	Clear over head; clouds in horizon; air from SE.
	4h. 40m. p. m	638.82	27.1	-	5,159	On the peak of Crater island; an from SE.
	5h. 23m. p. m	656.05	24.6	72.0	4,336	On the shore of the lake; air from SE.
10	Sunrise	- 654.11	15.2	59.0	4,336	Clear; scattered cumuli; a gale of wind S. 55° E.
	0h. 52m. p. in		30.3	86.8	4,508	At the foot of the peninsula; very violent gale.
	1h. 36m. p. m	643.16	31.0	89.5	5,020	At the top of the peninsula; blue sky, with scattered fleecy clouds; heavy near the horizon; wind S. 20° E.
11	6h. 50m. a. m	652.04	13.0	53.0	4,360	The whole sky covered with rainy clouds; thunder, light ving, and rain, almost all the night.
	8h. a. m. 9h. a. m.	- 652.57 - 652.65	14.2 11.9	58.0 53.0	4,363 4,354	Clearing up; calm. Strong wind from N. 25° E. rainy clouds.
	10h. a. m.	653.01	12.7	55.0	4,324	Strong wind from N. 25° E. rainy clouds.
	11h. a. m.	- 653.60	13.7	57.0	4,313	Strong wind from N. 25° E. some blue sky.
	Noon	- 653.62	12.2	54.0	4,293	Sky covered with rainy clouds strong wind from N. 25° E.
	1h. p. m.	- 654.06	14.8	60.9	4,315	Sky covered with rainy clouds; some blue sky.
	2h. p. m.	- 655.33	22.7	80.0	4,353	More clear sky; sun; moderate wind from N. 25° E. Free
1						thermometer in the sun.

Table of meteorological observations—Continued.

ntinued.

			Thermon	meter.	Alti-	
Remarks. Date	Time.	Barom.	Attached.	Free.	tudes.	Remarks.
1943		Millim.	Cent.	Fahr.	Feet.	•
nd calm.	3h. p. m	655.88	22.7	64.0	4,289	Clear; clouds scattered; moder- ate wind from N. 25° E.
nd calm. nd calm.	4h. p. m	656.65	21.8	63.0	4,247	Clear; clouds scattered; sun; moderate wind from N. 25° E.
nd gentle breeze from N.	5h. p. m	656.76	20.6	60.2	4,222	Clear; clouds scattered; sun; moderate wind from N. 25° E.
and wind in squalls from	Sunset -	655.50	9.8	52.2	4,080	Clear.
quarter.	12 Sunrise -	657.56	2.3	33.0	4,080	Clear and calm.
and wind in squalls from	Sunset -	655.48 654.88	9.2 3.0	47.2 35.5	4,119	Clear and clouds; calm.
and wind in squalls from	3 Sunrise - 4h. 50m. p. m.	657.51	27.2	82.0	4,119 4,283	Clear and clouds; calm. Clear; scattered clouds; sun; calm.
5° W. and wind in squalls from	Sunset -	656.76	18.9	66.5	4,179	Clear; scattered clouds; sun; calm.
the some clouds in the ho-	Sunrise -	655.12	8.2	46.4	4,179	Clear; few scattered clouds; slight breeze from NW.
and some clouds in the ho-	3h. 50m. p. m.	651.38	30.0	80.0	4,564	Clear and clouds; sun; moder- ate breeze from SE.
over head; light clouds in	Sunset -	650.25	20.6	67.5	4,444	Clear; moderate breeze from SE
con; calm. clouds in the herizon;	Sunrise -	648.28	3.5	37.5	4,444	Clear; horizon partly covered with cumuli; air from NW.
ever head; clouds in the ho-	3h. 43m. p. m.	640.15	30.3	83.0	5,081	Clear and scattered clouds; sun fresh wind from S.
n; air from SW.	Sunset -	638,80	22.6	74.0	5,028	Clear and scattered clouds; sun- fresh wind from S.
; air from SW.; calm.	16 Sunrise -	637.07	11.1	52.0	5,028	Calm and clear.
and calm. over head; clouds in horiair from SE.	3h. 56m. p. m.	604.04	14.6	58.0	6,280	Dividing ridge, 10 feet below the summit; violent gale from N 65° W.; cumuli in same quar-
peak of Crater island; air SE.	6h. 20m. p. m.	630.79	11_1	50.5	5,144	ter. In a valley below the divide; sky
shore of the lake; air from	17 Ch 0	631.37	- 5.5	21.5	5,144	elcar; cold wind from NW. Sky clear and calm.
	6h. 9m. a. m 3h. 56m. p. m.	642.85	20.0	65.2	4,849	Sky clear; wind from W.
scattered cumuli; a gale of	Sunset -	642.35	15.0	58.6	4,667	Sky clear; wind from W.
l S. 55° E. foot of the peninsula; very	8 Sunrise -	643.43	- 2.9	25.1	4,667	Clear; calm; bank of fog in N.
ent gale.	Sunset -	643.31	16.4	60 5	4,779	Fort Hall; clear and calm.
top of the peninsula; blue with scattered fleecy	19 Sunset -	645.12	6.3	43.0	4,764	Sky covered with rainy dark clouds; strong wind from S
WILL O. 40 11.	20 Sunrise -	645.81	3.7	34.0	4,764	25° W. Rain and snow during the whole night; wind N.
whole sky covered with	0h. 13m. p. m.	649.12	8.6	44.8	4,434	Wind N.; sky covered with
s, and rain, almost all the	21 Sunrise -	651.48	0.2	29.5	4,239	Clear and calm; rain last night.
nt. ng up; calm.	9h. 50m. a. m.	652.48	12.0	50.2	4,342	Clear and calm; clouds in horizon
wind from N. 25° E.;	10h. 50m. a. m.	652.59	17.2	55.6	4,387	Almost cloudy all over; air SE.
v clouds.	Sunset -	649.94	9.5	48.0	4,504	
wind from N. 25° E.;	Sunrise -	646.00	5.6	41.0	4,504	Wind S.; overcast with rainy clouds; begins to rain.
wind from N. 25° E.; e blue sky. overed with rainy clouds;	Sunset -	646.39	6.0	42.5	4,519	Moderate wind from S.; sky part ly clear; partly covered with rainy clouds for the greates
ng wind from N. 25° E. overed with rainy clouds;	Sunrise -	647.50	g. 8	32.0	4,519	part of the day. Calm; overcast; snow falling thick.
e blue sky. clear sky; sun; moderato d from N. 25° E. Free	7h. a. m	647.76	6.1	32.0	4,487	Calm; overcast; snow falling thick.

Table of meteorological observations-Continued.

Sun

Suns Suns Suns Suns Suns

Sunr Sunr Sunr Sunr

12 13

30 Sun Sun Sun Sun Sun Sun Sun Sun Sun Sun Sun Sun Sun Sun Suns

				Thermo	meter.	Alti-	
Date.	Time.		Barom.	Attached.	Free.	tudes.	Remarks,
. 1843.	21		Millim.	Cent.	Fahr. 32.0	Feet.	0.1
Sept. 23	8h. a. m.	•	649.12	12.8	34.0	4,463	Calm; overcast; snow fall thick.
	9h. a. m.	-	648.90	10.2	35.0	4,380	Calm; overcast; snow fall
	10h. a. m.	-	648.31	8.8	40.0	4,511	ing not so thick.
	11h. u. m.	-	649.29	18.3	43.0	4,531	Heavy wind from N.; snow to
	Noon	-	649.16	17.8	43.0	4,534	A little rain; somewhat cle in the N. and E. horizon.
	lh. p. m.	-	648.95	20.2	47.0	4,566	More clearing up in that corn a little blue spot.
	2h. p. m.	-	648.65	16.4	47.5	4,567	More moderate; no rain; m
	3h. p. m.	-	649,44	18.6	49.5	4,554	More moderate; no rain; m
	4h. p. m.	-	649.43	17.8	49.5	4,550	More moderate; no rain; m
	5h. p. m.	-	619.50	18.2	49.5	4,550	Wind N.; sky improving fi
	Sunset	-	649.99	19.8	45.5	4,520	Nearly calm; clear over he clouds scattered.
	7h. p. m.	-	619.80	19.0	45.0	4,521	Moderate wind from N.; cloudy; clear spots between
	8h. p. m.	-	649.80	17.0	42.5	4,499	Air from N.; sky cloudy; so clear spots.
	9h. p. m.	-	651.14	14.2	41.0	4,428	More clear.
	10h. p. m.	-	650.88	12.9	40.0	4,422	Cloudy; a few stars peeping
•	11h. p. m.	•	650.94	12.7	37.0	4,406	Air from NE.; sky bright, cept in E.
	Midnight	-	650.51	8.6	37.0	4,403	Air from NE.; southern nearly overcast; northern partly bright, partly cover with scattered clouds.
24	Sunrise	-	651.55	15.6	35.0	4,388	Calm; overcast; clear in the
	Noon	-	653.60	13.0	53.2	4,357	Breeze from S.; sky clear; so scattered clouds.
	Sunset	-	654.85	10.5	54.0	4,240	Clear; breeze from S.
25	Sunrise	-	655.96	15.7	46.8	4,240	Clear; gale from S.
	2h. p. m.	-	655.25	17.8	64.0	4,297	Clear and clouds; sun; wind
	3h. p. m.	-	654.69	16.5	61.5	4,305	Clear and clouds; wind S. 72
	4h. p. m.	-	653.99	15.6	60.0	4,324	More clouds.
	5h. p. m.	-	653.62	14.0	57.0	4,319	More clouds; dark in the W
26	Sunset 6h. 20m. a.	m.	653.07 653. 3 9	12.8 6.0	$55.0 \\ 40.2$	4,252 4,252	Almost overcast. Cloudy; clear; rain last ni
	Noon	-	650.81	9.8	49.2	4,340	wind S. 25° W, Cloudy; rainy appearance; f
	Sunsct	-	654.28	● 8.0	44.5	4,045	wind from SW. Clouds and clear; wind sh
27	Sunrise	-	656.35	- 1.5	24.0	4,045	from SW. Clear and calm; white frost
,	Sunset	-	651.46	8.0	46.5	4,367	night. Overcast with clouds; cold w
28	Sunrisc	-	616.16	6.4	40.0	€,367	from SE. Overcast with rainy clouds; sl
	Sunset	-	654.60	6.8	45.0	3,990	brecze from S. Gale from S. 70° W.; ck and clear; thunder in N.

Continued.

Table of meteorological observations-Continued.

- 1				Thermon	neter.		
Remarks.	Date.	Time.	Baroin.	Attached.	Free.	Alti- tudes.	Remarks.
	843.		Millim.	Cent.	Fahr.	Feet.	
lm; overcast; snow falli hick.	pt. 29	Sunrise -	660.54	4.2	36.4	3,990	Cloudy and clear overhead; wind 8. 70° W.
lm; overcast; snow falli	30	Sunrise -	663.35	12.0	28.5	3,727	Light clouds; air from SE.
thick. f from N. 20° W.; snow fa		Sunset -	682.21	18.6	65,5	3,173	Clear; few clouds; wind squally from W.
ing not so thick.	: 1	Sunrise -	677.10	19.5	55.5	3,173	Clear; wind from W.
eavy wind from N.; snow tur		Sunset -	688.21	21.8	74.0	2,761	Clear and calm.
ed into rain,	2	Sunriso -	689.56	16.0	48.0	2,761	Clear and calm.
little rain; somewhat clear		Sunset -	684.90	20.5	70.0	2,902	Clear and calm.
in the N. and E. horizon. ore clearing up in that come	3	Sunrise -	684.81	20.2	42.0	2,902	Air from S. 65° E.; light clouds and clear.
a little blue spot.	4	Sunrise -	689.87	14.2	47.0	2,649	Calm; cumuli; clear.
ore moderate; no rain; mo		Sunset -	673.04	13.0	57.5	3,172	Cloudy; gale from NW.
clear sky in N.	5	Sunriso -	677.65	-0.2	32.0	3,172	Calm and clear.
ore moderate; no rain; me		Sunset -	672.65	9.2	47.0	3,226	Overcast; wind NW.
clear sky in N. ore moderate; no rain; mo	6	Sunrise -	675.99	7.7	46.0	3,226	Overcast; rainy appearance; wind from NW.
clear sky in N.		Sunset	678.41	10.7	50.8	3,061	Clear; some scattered cumuli;
ind N.; sky improving fron NW. to NE.	~	Sunrise -	670 00	7.9	45.5	3,661	sun; wind NW.
early calm; clear over hea	7	Sunrise -	679.09	14.8	57.0	2,302	Clear, wind NW.
clouds scattered.	8		698.91 697.85	4.8	38.2	2,302	Clear; breeze from NW. Calin and clear.
oderate wind from N.; s cloudy; clear spots between	8	Sunriso - Sunset -	702.65	16.9	62.0	2,197	Calm; clear, but cloudy in the horizon.
ir from N.; sky cloudy; 801	9	Sunrise -	699.76	2.3	36.0	2,197	Clear and calm,
clear spots.		Sunset -	702.26	20.6	68.5	2,192	Clear and scattered cumuli; calm.
ore clear. oudy; a few stars peeping or	10	Sunrise -	704.11	8.3	43.0	2,192	Clear over head; cumuli in the horizon; calm.
ir from NE.; sky bright, e		Sunset -	706.21	17.3	62.5	1,998	Clear and calm.
cept in E.	- 11	Sunrise -	706.44	0.8	33.0	1,998	Clear; air from E.
r from NE.; southern s nearly overcast; northern s		Sunset -	706.85	19.2	64.0	2,000	Clear and calm; few scattered cumuli.
partly bright, partly cover	12	Sunrise -	704.78	-4.3	23.0	2,000	Clear and calm,
with scattered clouds.		Sunset -	709.43	17.2	62 0	1,879	Clear and calm.
alm; overcast; clear in the V	13	Sunrise -	709.08	- 0.8	28.8	1,879	Clear; few cumuli; air from W.
horizon.		Sunset -	703.46	15.5	59.0	2, 144	Clear and light clouds; calm.
reeze from S.; aky clear; son	14	Sunrise -	705.46	9.0	46.0	2,144	Clear and calm.
scattered clouds.		Sunset -	684.68	10.8	50 O	2,802	Clear and calm.
car; breeze from S.	15	Sunrise -	685.25	5.0	40.0	2,802	Clear; few light clouds; calm.
lear; gale from S.		Sunset -	678.00	16.2	61.0	3,100	Clear, and some cumuli; calm.
lear and clouds; sun; wind	16	Sunrise -	674.73	- 6.6	16.0	3,100	Calm; clear, with few cumuli.
lear and clouds; wind S. 72° l		Sunset -	676.85	16.0	60.8	3,092	Wind E.; clear and clouds.
ore clouds.	. 17	Sunrise -	677.66	- 2.3	25.0	3,092	Clear and clouds: calm,
ore clouds; dark in the W.		Sunset -	682.34	17.0	62.5	2,940	Cloudy; wind SE.
lmost overcast. loudy; clear; rain last nigh	18	Sunrise -	681.65	18.6	48.0	2,940	Overcast; rain began an hour be- fore sunrise; calm.
wind S. 25° W, loudy; rainy appearance; fre		Sunset -	690.40	10.0	47.0	2,607	Cloudy; rain in the morning; air from N.
wind from SW. louds and clear; wind sha	19	Sunrise -	688.72	3.5	35.0	2,607	Misty; dew point = 32°.5 Fahr.; calm.
from SW.		0h. 44 m. p. m.	688.72	12.4	52.0	2,700	At the foot of Blue mountains.
lear and calm; white frost la		Sunset -	657.20	7.6	46.5	3,831	Blue mountains.
night. rercast with clouds; cold wit	20	Sunrise -	659.61	4.3	37.5	3,831	Clear and calm; a bank of clouds in SE. horizon.
from SE.		8h. 26m. a. m.	636.82	10.6	47.6	4,766	Blue mountains,
vercast with rainy clouds; slig		Sunset -	528.54	2.8	36.3	4,989	Blue mountains; clear and calm.
breeze from S. 70° W.; cloud	21	Sunrise -	628.65	0.8	30.0	4,989	Blue mountains; clear and calm.
and clear; thunder in N.		·			,		

Table of observations with the thermometer.

Date.

1843. Dec. 12 13

Day
Sur
7h.
Sur
6h.
Sur
7h.
Noc
Eve
7h.
Noc
Eve

9 7h. Sun 7h. Sun

Date. Time. Thermo		Thermome	er. Remarks.	
1843.		Deg. Fal		D
ct. 27	Sunrise	. 2.5	Fort Walahwalah.	
	Sunset	- 66.0		
. 28	Sunrise	52.0		_
	Sunset	- 59.0		
29	Sunrise	- 38.0		
	Sunset	- 50.0		_
30	Sunrise	- 28.0	•	
•	Sunset	53.0		
31	Sunrise	24.0		
••	Sunset	- 54,0		_
Nov. 1	Sunrise	- 34.0		_
	Sunset	- 56.3		
2	Sunrise	36.0		
~	Sunset	46.0		
3	Sunrise	32.0		
,	Sunset	44.0		
4	Sunrise	30.0		
*	Suns	52.0		
5	Sunrise	36.0		
J	Sunset		· ·	
6	Sunset			
7	Sunset			
8				
12	Sunrise	- 42.0		
1.4	Sunrise Sunset	- 44.0		
13		- 50.0		_
10	Sunrise	- 42.0		
23	Sunset	- 51.5		
20	Sunrise	- 36.0		_
24	Sunset	- 41.0		
24	Sunrise	38.0		
25	Sunset	- 40.5		
26	Sunrise	- 26.0		
27	Sunrise	- 20.0		
21	Sunrise	- 2.5		
28	Sunset	- 28.0		
40	Sunrise	- 18.0		184
29	Sunset	- 28.0	•	Jan.
30	Sunrise	- 21.0		Value.
30	Sunrise	- 37.0		
D 1	Sunset	- 30.0		
Dec. 1	Sunrise	- 32.0		
0	Sunset	- 42.0		
2	Sunrise	- 28.0		
_	Sunset	- 34.0		
3	Sunrise	18 5		
4	Sunrise	- 19.6		
	Sunset	- 34.0		
5	Sunrise	- 38.0		
	Sunset	- 28.2		
6	Sunrise	- 26.0		
	Sunset	- 40.0		
7	Sunset	- 42.0	-	
8	Sunrise	- 10.0		
	Sunset	- 42.0	be .	
9	Sunrise	- 21.0		
	Sunset	- 39.0		
10	Sunrise	- 10.0		
	Sunset	- 38.5		
11	Sunrise	- 18.5		1
	Sunset	- 39.5		

Table of observations with the thermometer-Continued.

neter.

ıarks.

Date.	e. Time. Thermometer.			Remarks.					
1843.			Deg. Fahr.	•					
Dec. 12	Sunset	- 1	39.5						
13	Sunrise	-	0.0						
	Sunset	_	26.0	•					
14	Sunrise	-	10.0						
	Sunset	_1	32.0						
15	Sunrise	-	25.0						
	Sunset	- 1	36.0						
16	Sunrise	_	32.0						
17	Sunrise	-	39.0						
•	Sunset	-	52.0						
18	Sunrise	-	34.0						
	Sunset	-	48.0						
19	Sunrise		29.0						
	Sunset	1	46.0						
20	Sunrise	-	36.0						
~0	Sunset	-	39.0	<u> </u>					
21	Sunrise		33.0						
41	Sunset	-	43.0	Spring 61°; brisk SE. wind all day.					
22	Daylight	-	39.0	Wind S.; overcast.					
23			38.0	Willu 5.; Overcast.					
20	Daylight		39.0	Clauder, little nain					
24	Sunset	-		Cloudy; little rain.					
44	Daylight		31.0	D. i. A V. b. i					
95	Sunset	- 1	37.0	Fair day; light breeze from S.					
25	Daylight		32.0	W:10 C:					
0.0	Sunset	-	33.0	Wind S., fair.					
26	Daylight	-	22.0	Clouds rising around the horizon.					
07	Sunset	-	30.0	Cloudy; light SE. wind.					
27	Daylight	-	20.0	Clear; wind SB.					
00	Sunset	-	23.0	Calm; sun faint.					
28	Daylight		18.0	Calm; reddish clouds.					
	Sunset	-	34.0	Gentle SE. breeze.					
29	Daylight	-	33.0	Light snow falling.					
	Sunset	-	19.0	Clear; wind WSW.					
30	Daylight	-	14.0						
	Sunset	•	19.0	Fair; wind S. 80° W.					
31	Daylight		17.0						
	Sunset	-	27.0	Fair; moderate SW. wind.					
1844.									
Jan. 1	Daylight	-	24.0	Fair; light clouds in E.					
	Sunset	-	28.0						
2	1 3 8	-	26.0	Thick snow falling.					
3	Daylight	-	20.0	Heavy mist.					
	Sunset	-	23.0	Still misty.					
4	7h. 12m.	a. m.	20.0						
	Sunset	-	24.0	Dense mist all day.					
5	6h. 25m.	a. m.	12.0						
	Sunset	-	22.0	Wind NE.; dense mist, as on the two previous days.					
6	Sunrise	-	8.0	Mist breaking away; clear bright sunshine.					
	Sunset	-	21.0	Clear; nearly calm.					
7	7h. 12m.	a. m.	6.0	Slight mist.					
	Noon		31.0						
	Evening	-	24.0	Clear sunset.					
8		a. m.	20.0	Brisk NE. breeze; bright clouds in W.					
	Noon		35.0						
	Evening	-	30.0	Clear wind from SW Temperature of the mair					
				spring at its edge 206°; the centre is doubtless a					
				the boiling point.					
9	7h. 25m.	a. m.	23.0	o Possilia					
- 1	Sunset		33.0	A little snow falling.					
10		a. m	22.0						
	Sunset	-	29.0	Overcast.					
	~ willout								

Table of observations with the thermometer-Continued.

Date.	Time. Thermometer.		Remarks.
1844.		Deg. Fahr.	
Jan. 11	Sunrise -	15.0	
	Sunset -	20.0	Day fair; bright sun.
12	Sunrise -		Day ian, bright sum
.~	Sunset		Partially overcast; wind SW.
13			
13			Overcast; wind S. 20° E.
	Sunset -		Snow falling thick; wind variable.
14	Sunrise -		Nearly clear; wind N. 10° W.
		28.0	Temperature of boiling water 204°.4; wind N. 6° W.
	Sunset -	26.0	Cloudy; snow falling; wind W.
15	Sunrise -	31.0	
	Sunset .	34.0	Clear; fair.
16	Sunrise -		5,000,7,000
• •	Sunset .	1 11 1	Fair; light wind N. 50° W. all day.
17		•	rair; nght white it. 50 w. an day.
17	~		0.1
• •	Sunset .		Calm; sun bright.
18	Sunrise	28.0	Reddish clouds in E.
	3h. 14m. p. m.		Temperature of boiling water 303°.7; wind S. 20° W.
	Sunset -	1 00.0	
19	Sunrise .	37.0	Snow falling from 9h. till 11h. a. m.; sun faint.
	Sunset -	35.0	
20	Sunrise .	14.0	
-3	0h. 55m. p. m.		Temperature of boiling water 204°.3; wind W.
	Sunset		
21		32.0	Overcast; wind SW.
21	Sunrise	30.0	Snow falling fast from SW.; snow ceased at 10h. a. m.; sun shone out.
	Sunset	29.0	Calm; clear sky.
22	Sunrise	30.0	Wind S. 25° W.; clouds rising in horizon; light snow falling from 9h. a. m. to 1h. p. m.
	4h. 5m p. m.	37.0	Temperature of boiling water 204°.2; wind high from SW.
	Sunset	- 36.0	Sky clear; high SW, wind.
23	Sunrise	40.0	Moderate W. wind; dark clouds in N.
	Sunset .	42.0	Calm; sky nearly clear.
24	Sunrise .	45.0	ALL DAMES
	Sunget	36.0	Sky clear; sun bright.
25		00.0	
26	Sunrise	2.0	Fair day; nearly calm.
40		2.0	Perfectly clear; calm.
	11h. 15m. a. m.	00.0	Temperature of boiling water 262°.2; calm.
	Sunset	47.0	•
27		12.0	
	Sunset	33.0	Sky unclouded all the day.
	4h. 25m. p. m		Temperature of boiling water 202°; light breeze from NW.
28	Sunrise	27.0	
	Sunset	40.0	Clear; sun bright; moderate SE. wind.
29		34.0	Reddish clouds in horizon to E. and N.; wind SE.
	Sunrise	31.0	Calm and cloudy.
31	C 10.1.1		
31		00.0	Clouds breaking away.
	~	25.0	Cumuli in SE. and N.
Feb. 1		27.0	Overcast; snow falling.
	Noon	40.0	Snowing all day.
	Sunset	24.0	
2	Sunrise	24.0	
	Sunset	35.0	Calm; clear; bright sunshine.
	6h. 15m. p. m.	01.0	
'n	nrise		Temperature of boiling water 201°.5; calm.
9		14.0	Nearly clear; calm.
	Sunset .	26.0	Overcast.
	3h. 45m. p. m.	28.0	Temperature of boiling water 2010.5; nearly caim.
4	Sunrise	20.0	Light white clouds in E.
	Sunset	40.0	
	9h. p. m.	12.0	Strong SW, wind.

Tab

Date.

1844. feb. 5 Sunri Noon Sunsi Sunri Noon Sunse Oh. 28 Sunri 7 Sunse Sunri 3h.40 Sunse Sunri Noon Sunse 10 Sunri Neon Uh. 55 Sunse 8¹ . p. Sunris 11 Noon Sunse Sunset 8h. p. Sunris Sunset Sunset Sunris Sunset 16 Sunris Sunset Sunris Sunset Sunris Sunset Sunrise Sunset Sunrise Sunset lh. 411

> Sunrise Noon

> Sunset

Table of observations with the thermometer-Continued.

ntinued.

1814. Feb. 5	Sunrise Noon Sunset Sunsise Noon Sunset Noon Sunset Sunrise Sunrise Sunrise 3h. 40m. p. m.		Deg. Fahr. 10.0 48.0 24.0 16 0 37.0 26.0 37.5 9.5 28.0 — 2.5	Clear; moderate S. wind. Sky unclouded; light breeze SW. Sky unclouded; calm. Temperature of boiling water 200°.5; calm.
Feb. 5 6 7 8	Noon Sunset Sunrise Noon Sunset 0h. 25m. p, m. Sunrise Sunset Sunset		10.0 48.0 24.0 16 0 37.0 26.0 37.5 9.5	Sky unclouded; light breeze SW. Sky unclouded; calm.
7 8	Noon Sunset Sunrise Noon Sunset 0h. 25m. p, m. Sunrise Sunset Sunset		48.0 24.0 16 0 37.0 26.0 37.5 9.5 28.0	Sky unclouded; light breeze SW. Sky unclouded; calm.
7 8	Sunset Sunrise Noon Sunset Oh. 25m. p, m. Sunrise Sunset Sunset Sunrise		24.0 16 0 37.0 26.0 37.5 9.5 28.0	Sky unclouded; light breeze SW. Sky unclouded; calm.
7 8	Sunrise Noon Sunset Oh. 25m. p. m Sunrise Sunrise Sunrise		37.0 26.0 37.5 9.5 28.0	Sky unclouded; calm.
7 8	Noon Sunset Oh. 25m. p. m Sunrise Sunset Sunrise		37.0 26.0 37.5 9.5 28.0	Sky unclouded; calm.
8	Sunset 0h. 25m. p. m Sunrise Sunset Sunrise		26.0 37.5 9.5 28.0	
8	Oh. 25m. p. m Sunrise Sunset Sunrise	-	9.5 9.5 28.0	Temperature of boiling water 200°.5; calm.
8	Sunrise - Sunset - Sunrise -		9.5 28.0	, , , , , , , , , , , , , , , , , , , ,
8	Sunset - Sunrise -	-	28.0	
	Sunrise -	-		Sky perfectly clear the whole day; light variable wind.
			- Z.D	y 1
	3h 40m n m		- 2.0	Sun shining full on high peaks.
	3h 40m n m		0.0	Sun shining full on valley; sky cloudless; calm.
	som. p. m.	•	38.0	Temperature of boiling water 1999.7; light easterly breeze; nearly clear.
0	Sunset -	.	36.0	Wind east; whitish clouds rising in the horizon.
		- 1	28.5	Just before aunrise.
	Sunrise		29.0	Strong SW. wind; light scud, driving rapidly.
	Noon -	-	44.0	Moderate WSW. wind; nearly clear; a few wind clouds in W.
	Sunset	. i	24.0	Wind variable; nearly clear; a few wind clouds in W.
10		.	36.0	30m. before sunrise.
	Sunrise -	.	35.0	Nearly calm; cloudy in SW.
	Noon -	.	42 0	Wind SE.; white clouds in W.
	0h. 55m. p. m	-	42 5	Temperature of holling water 199°.5; moderate SE. wind; sky nearly clear.
	Sunset -	-	37.0	Moderate SE. wind; sky partially overcast.
	81 . p. m.	-	39.0	
11	Sunrise .	.	33.0	Entirely overcast; wind shifting.
	Noon .	.	35.0	Clouds breaking away; violent gusts of wind from W.
	Sunset -		33.5	Clearing off; moderate wind N. 80° W.
12	Sunrise -	.	32.5	Calm; sky nearly clear.
	Sunset -		35.0	Sky clcar; gentle W. breeze.
	8h. p. m	.	33.0	
13		1	34.0	30m. before sunrise.
	Sunrise -		33 0	Calm; cumuli in E.; sun faint.
	Sunset -		35.0	Overcast; calm.
14	Sunrise -	.	21.0	Sky clear; moderate westerly wind.
	_	- 1	32.5	Calm; sky nearly clear.
15		-	31.0	Calm; clouds in SW.; sun faint.
		-	41.0	Calm; watery clouds moving from SW. to NE.
	_		31.5	Calm; sky nearly clear.
16		- 1	30.0	Wind SW.; rain clouds in E.
		- 1	33.0	Clear; moderate S wind.
17		.	23.0	Entirely clear; calm.
		1	32.0	Entirely clear; calm.
18		1		Sky very clear; nearly calm.
				Calm; rain clouds in W.
. 10		1		Cloudless sky; calm.
				Cloudless sky; gentle breeze S. 60° E.
20				Clear; calm.
•0				Sky clear; brisk wind S. 70° W.
			47.0	Temperature of boiling water 197°.5; moderate wind S. 68° W.
01	Summing		32 0	Moderate W. wind; scattered watery clouds.
21				Cumuli all over the heavens; nearly calm; snow
	1400n -		40.0	filling on the mountains behind; rain on the edge
				of the valley beyond.
	G		90.0	Sky still cloudy; strong breeze N. 65° E.
	Sunset -	-	30.0	1 a) it otoda) i astotte atooto zu oo
	15 16 17 18 19 20	15 Sunrise Noon Sunset 16 Sunrise Sunset 17 Sunrise Sunset 18 Sunrise Sunset 19 Sunrise Sunset 20 Sunrise Sunset 11. 41 m. p. in.	15 Sunrise - Noon - Sunset - Sunrise - Sunrise - Sunrise - Sunset - Noon - Noon -	15 Sunrise

Tuble of observations with the thermometer-Continued.

Date.	Time.	Thermometer.	Remarks.					
1844		Deg. Fahr.						
Feb. 22	Sunrise -	29.0	Sun faint; moderate wind N. 55° E.					
4	Noon -	40 0	Light watery clouds in S.; wind N. 40° E.					
	1h. 15m. p. m	37.5	Temperature of boiling water 1980.7; watery cloud in S.; calm.					
	Sunset -	31.0	Sky nearly calm; wind N. 50° E.					
23	Sunriso -	26.0	Cumuli around the horizon; moderate S. wind.					
	Sunset -	48.0	Sky clear; calm.					
24	Sunrise -	27.0	Sky clear; wind E.					
	2h. 45m. p. m	60.0	Temperature of boiling water 206°; sky clear; light breeze from N.					
March 9	Sunset -	62 0	Light grayish clouds in S.; moderate SE. wind.					
10	Sunrise -	34.0	Light grayish clouds; sky clear; calm.					
	Sunset -	63.0	Sky cloudy; wind SW.					
	4h. 20m. p. m	64.0	Temperature of boiling water 211°.6; brisk wind; sky nearly clear.					
11	Sunrise -	45.0	Sky partially overcast; slight rain falling.					
	Sunset -	56.0	Sky clear; no air stirring.					
12	Sunrise -	31.0	Sky unclouded; calm.					
	Sunset -	63.0	Clear sky; brisk SW. wind.					
13	Sunrise -	35.0	No clouds visible; calm.					
	Noon -	75.0	Strong westerly breeze					
	Sunset -	68.0	Light watery cloud, floating in hor.; wind from NW					
14	Sunrise -	45.0	Moderate wind N. 10° W.; unclouded.					
	Sunset -	76.0	Clear; perfectly calm.					
15	Sunrise -	44.0	Calm and cloudless.					
	Sunset -	74.0	Reddish clouds around the setting sun-					
16	Sunrise -	40.0	No wind; sky clear.					
	Noon -	84.0						
	Sunset -	58.0	No air stirring; clear.					
17	Sunrise -	46.0	Sky clear; calm					
	Sunset -	63,0	Slight haze in N.; calm					
18	Sunrise -	38.0	(leur; calni.					
	Sunset -	64.0	Clear; calm.					
19	Sunrise -	41.0	Sky unclouded; no wind.					
	Sunset -	68.0	Few scattering clouds in W.					
20	Sunrise -	40.0	Calm; unclouded.					
	Noon -	81.0	In shade; white clouds in E.					
	Noon -	96.0	In sun; slight breeze N. 10° E.					
	Sunset -	70.0	Clear sky; no wind.					
21	Sunrise -	41.0	Sky cloudy; calm.					
100	Sunset -	64.0	Dark clouds in E.; wind N. 70° W					
22	Sunrise -	36. 0	Scattered wind clouds; wind W.					
	Sunset -	64.0	Very cloudy; wind S. 10° E.					
23	Sunrise -	14.0	Sky nearly clear; moderate S.W. wind					
	Sunset .	63.0	Reddish clouds in W.; wind SW.					
24	Sunriso -	42 0	Sky clear; calm.					
	Sunset -	54.0	Clear; wind S. 80° W.					
25	Sunrisc -	45.0	Cloudy in E.; sun faint; calm.					
	Sunset -	63.0	Cloudy in horizon; gentle westerly breeze.					
26	Sunrise -	36.0	Sun faint; partially overcast.					
	Sunset -	58.0	Calin; nearly clear.					
27	Sunrise -	45.0	Sky overcast; no wind.					
	Sunset -	60.0	Very cloudy; appearance of rain; high W. wind					
28	Sunrise .	44.0	Calm; clear.					
29	Sunrise -	36.0	Few dark elouds in E.; calm.					
	Sunset -	60.0	Cloudy; sun faint.					
30	Sunrise -	53.0	Overcast; slight rain falling.					
	Noon -	55.0	Incessant rain; moderate wind S. 15° W					
	Sunset -	56.p	Sky clouded; wind SW.					
31	Sunrise -	51.0	Heavy rain; wind S. 80° W.					
	Noon .	62.0						

1844. Mar. 31 April 1 Su Su Su Su Su Su Sur Sur Sun Sun Sun Sun Noo Noo Suns Suns Sunr Suns 10 Sunri Sunse 11 Sunri Sunse 12 Sunris Sunset Sunset Sunset Sunris 13 Sunset Sunset Sunset Sunris Sunset Sunrise Sunrise 18 Sunset 19 Sunrise Sunset 20 Sunrise Sunrise Noon No.11 Sun-et

Sunrise Sunset Sunset

Sunrise Sunset

Date.

Table of observations with the thermometer-Continued.

nued.

	Date.	Time.		Thermometer.	Wet bulb.	Remarks.
	1844.			Deg. Fahr.	Deg.	
E. . 40° E.	Mar. 31	Sunset	-	58.0	***	Clearing off; wind SW.
. 40° E.	April 1	Sunrise	-	52.0	-	Sky nearly clear; calm.
.7; watery clouds		Sunset	-	60 0	-	Dark clouds coming up in W.; calm.
	2	Sunrise	-	48.0	-	Cloudy; light easterly wind.
. 0		Noon	-	62.0	-	Rain from SW.; overcast.
ate S. wind.		Sunset	-	54.0	-	Brisk wind S. 15° E; clearing off.
	3	Sunrise	-	43.0		Sky nearly clear; wind E.
s, sky clear; light		Sunsct	•	56.0	-	Few clouds in SE.; strong breeze N 6,0 W.
rate SE. wind.	4	Sunrise	-	410	-	Slight rain failing; wind S. 60° W.
		Sunset	-	60.0	***	Raining; wind from SW.
alm.	5	Sunrise	-	37.0	-	Sky clear, calm.
0110 C. briefe i		Sunset	-	68 0	-	Sky cle ir; calm.
211°.6; brisk	6	Sunrise	-	35.0	-	Sky cloudless; no wind.
4 111		Noon	_	90.0	***	In shade.
falling.		Noon	-	98.0	-	In sun: sky nearly clear; light SE breeze.
		Sunset	-	72.0	-	Wind S 40° E; cloudy in NE.
	7	Sunrise		49.0	ree	Raining: overclouded.
	8	Sunrise	_	35 0	-	Wind N 60° W : sky nearly clear.
or.; wind from NW.		Sunset	-	52.0		Heavy clouds in W.; moderate wind S
louded.	9	Sunrise		38.0	_	Sky clear and calm.
	3	Sunset	-	52.0	-	Dark cumuli in W.; light breeze N. 55
g sun-	10	S		36.0		Perfectly clear; no air stirring.
	10	Sunrise	-		_	Nearly clear; calin.
		Sunset	-	56.0	-	
	11	Sunrisc	-	37.0	-	Sky overcast; calm.
		Sunset	-	57.0	-	Cloudy in horizon; high wind in N. 45 W.
	12	Sunrise	-	32.^	-	Smoky; sun faint; calm.
		Sunset	-	62 6	-	Dense smoke; sun obscured.
	13	Sunrise	-	45.0		Smoky appearance continues; sun faint
		Sunset	1 _	52.0	_	Sky nearly clear; calm.
	14	Sunrise	_	40 0	-	Clear and calm.
		Sunset	_	53.0	_	Moderate wind N. 80° W.; clear.
	15	Sunrise	_	40.0		Clear sky; no wind.
		Sunset	_	56.0	-	High wind S. 15° E.; unclouded.
	16		_	49 0		Clear; moderate wind S 20° E.
	10	Sunrise	-	54.0	_	Brisk breeze S. 30° E.; clear.
0° W	1.~	Sunset	-			Moderate wind S. 30° E.; cloudy in E
v. ''	17	Sunrise Sunrise	-	40.0 52.0	an m	Masses of clouds over the sky; light breeze S 60° W.
V. wind		Sumant		48 0	_	Clouds over setting sun; wind S. 80° W
BW.	19	Sunset Sunriso	•	30.0	-	Moderate wind S. 80° W.; sky near
		Sunset		54.9	-	Sky overcast; clouds in NW.; wind \$ 60° W.
sterly breeze.	0.0	G		47.0		Dark cumuli in E.; moderate wind S
secry breeze.	20	Sunrise	-	47.0	-	70° W. Dense mist greater part of the day; col
				í		SW. wind.
in; high W. wind		0'		17.0		Hazy; sun faint; strong wind N. 80° W
and men	21	Sunrise	-	47 0	**	In shade
		Noon	•	74.0	-	
		Noon	-	82.0	-	In sun; sky clear; wind N. 80° W.
		Sun-et	•	53.0	-	Sky clear; brisk wind N. 80° W.
1 0 150 TF	22	Sunrise	•	47 0	-	Perfectly clear; gentle westerly breeze.
1 S. 15° W		Su set	-	60.0	-	Bright sunset; moderate west wind.
		Sunset		٠	-	Temperature of bol ng water 208°5.
	23	Sunrise	-	38.5	38.0	Clear except in E ; cold wind N. 70° W
				54.0	50.0	Sky covered with watery cl'ds; wind W

Table of observations with the thermometer-Continued.

· Date.

1841. May 14

> 15 16

17

18 | St N St 19 | St 20 | St N

Su Su Su Su

24 Sur Sur 25 Sur Sur 26 Sur Sur Sur Sur Sur Sur Sur

Sun Sun Sun Oh.

30 Sun Sun 31 Sun Sun

Sun

2 Suni Suns

> Suni Suni Suni

Suns Suns Suns

23 24

Date. Time. Thermometer			Thermometer	Wet bulb.	Remarks.
1844.			Deg. Fahr.	$D_{i}g$.	
April 2	4 Sunrise	-	48.0	45.0	Clouds in E.; moderate W. wind.
	Noon	-	76.0	69.0	Clear; brisk wind S. 80° W.
	Sunset	-	66 0	58.5	Clouds breaking away after a sprinkling of rain.
2	5 Sunrise		51.5	48 0	Nearly clear; calm.
	Sunset	-	62.0	57.0	Clouds in N. calm.
2	6 Sunrise	-	42.0	43.0	Perfectly clear; calm.
	Noon	-	90.0	85.0	Sky clear; shifting breeze.
	Sunset	-	80.5	710	Dark clouds in the N., calm.
2	7 Sunisc	-	41.0	45 0	Clear; calm.
	Noon	•	90.5	78.0	Thin white clouds in horizon; southerly breeze at intervals.
2	8 Sunrise	_	66.0	59.5	Nearly clear; calm.
	Sunset	•	52.0	48.5	Heavy clouds in NE.; strong wind 8.
2	9 Sunrise	-	46.0	47.5	Scattered clouds; calm; temperature of spring use 1 66°.
	Noon	-	69.0	58.0	Clouds; wind brisk S. 30° W.
	Sunset	_	57.0	54 5	Cloudy; moderate wind S. 20° W.
5	0 Funrise	-	44.5	43 0	Cloudy in E.; cold wind S. 80° E.
	Sunset	•	60,5	54.0	Bright sunset; calm; cumuli on near mountains.
May	1 Suntise		40 5	42.0	Very clear; calm.
,	Sunset	-	56.0	48.0	Calm; brilliant sunset.
	2 Sunriso		32 0	35 5	Clear; calm.
	Sunset		55.5	50.0	(lear; calm.
	3 Sunrise	_	30.0	31.0	Clear; calm.
	Sunset	_	67.0	63.0	Clear; calm.
	4 Sunrise		38.0	41.5	Clear; light breeze N. 70° W.
	Juniae	_	52.0	-	Temperature of Smaller spring 73°.
	5 Sunrise		42.0	41.0	Clear; calm.
	Noon	_	104 0	85.0	Clear; breeze at intervals.
	Sunset	•	56.0	50.0	Clear; shifting breeze.
	Sunrise	•	41.0	40.0	Clear; calm.
		-	70 0	10.0	
	6h. 20m.			69 0	Temperature of boiling water 205°.7.
	Sunset	-	70.5		Title 12: 1 1 1 Title
	7 Sunrise	-	42.0	40.0	Light white clouds in E.; calm.
	Sunset	-	76 0	67 0	Clear; calm.
	8 Sunrise	-	42.5	42.0	Calm; slight haze.
	Sunset	-	76.0	69.0	Clear; moderate wind S. 40° W.
	9 Sunrise	-	68 0	56.5	Clouds in E.; calm.
	Noon		70.0 94.0	85.5	Temperature of spring 76°. Large masses of white cloud in NE.
					high wind S. 76° W.
	Sunset	-	70.0	60.0	Clear; slight breeze S 75° W.
1	0 Sunrise	-	35 0	41.5	Clear; calm.
			35.0	-	Temperature of river 48°.
	Sunset		56.0	53.0	Clear; nearly calm.
1	Sunrise	-	53.5	52.0	Sky mottled with dark purple clouds moderate wind N. 80° W.; shower
	Sunset		53.0	50.0	rain between 6h. and 7h. a. m. Dark clouds over the sky; brisk wind N
1	2 Sunrise		14.0	45.5	10° E. Eastern sky clouded; breeze N. 15° E.
			70.0	-	Temperature of boiling water 203°.8 few white clouds on blue sky; m.dc ate wind N. 40° E.
	Sunset	-	46.0	45 0	Clear; calm.
1	3 Sunrise		31.5	33 0	Sky perfectly clear; calm.
	Sunset		56.0	53.0	Bright sunset; southerly breeze.

Table of observations with the thermometer—Continued.

tinued.

ks.	· Date.	Time.	Thermometer.	Wet bulb.	Remarks.
	1841.		Deg. Fahr.	Deg.	
ate W. wind.	May 14	Sunrise -	42.0 83.0	41 5 68 5	Clear; moderate wind S. 30° W. White bank of clouds in N.; strong wind S.
y after a sprinkling					30° W.
		Sunset -	55.0	50.0	Sky nearly clear; wind high, S. 30° W.
	15	Sunrise	41.5	41.0	Scattered clouds; calm.
		Sunset	61 0	59.0	Cloudy in horizon; moderate S. wind.
recze.	16	Sunrise	52.0	3 2 5 48.0	Nearly clear; wind S.
V., calm.	17	Sunset Sunrise	33.0	36.0	Very cloudy; few drops of rain, high N. wind. Cloudy in horizon; calm.
n horizon; southerly	11	Sunset	52.0	48.0	Very cloudy; appearance of rain; wind S. 70° W.
	18	Sunrise	45.0	42.5	Overcast; heavy rain; wind S. 65° W.
E.; strong wind S.		Noon	44.0	52 0	Heavy and incessant rain; wind S. 65° W.
		Sunset	53.0	50.5	Clearing off; wind N. 30° E.
alm; temperature of	19	Sunrise	29.5	32 0	Nearly clear; wind N. 20° E.
C 000 317		Sunset	- 50.0	49 0	Cloudy in horizon; calm.
S. 30° W.	20	Sunrise	39.0	39.0	Periectly clear: calm.
wind S. 20° W. wind S. 80° E.		Noon	- 83 5	-	Temperature of boiling water 203°; sky clear; breeze S. 30° W.
m; cumuli on near		Sunset	- 48.5	47.5	Nearly clear; calm.
	21	Sunrise	45.5	46.5	Clear; calm.
		Sunset	- 70 0	61.0	Very cloudy; mild S. wind.
iset.	22	Sunrise	- 56.0	52.0	Reddish clouds in E.; brisk S. wind.
· .		Sunset	- 55.0	50.0	Cloudy; wind S.
	23	Cultille	- 44.0 45.0	43.5	Cloudy in horizon; cold S. wind.
		Sunset	41.5	42.5	Scattered clouds; calm.
N. 70° W.	24		47.5	48.0	Sky overcast, few drops of rain. Sky nearly clear; calm.
Large spring 73°. Smaller spring 71°.	25	Sunset Sunrise	30.5	36.0	Perfectly clear; calm.
Smaller spring 71°.	25	Sunset	65.0	62.0	Sky clear; calm; Utah lake.
	26	Sunriso	. 44 ()	45.5	Sky overcast; calm.
tervals.		_	- 64.0	60.0	Very cloudy; high wind N. 20° E.
eeze.	27	Sunrise	- 44.0	46.0	Clouded; appearance of rain; calm.
		Sunset	45.0	46.0	Bright sunset; clear.
ooiling water 205°.7.	28	Sunrise	35.0	39.5	Clear; calm.
		Sunset	- 460	46.5	Sky very clear; calm.
ls in E.; calm.	29	Sunrise	- 29 5	33.0	Clear and calm
e. wind S. 40° W.		0h. 15m. p. m	66.0	-	Station on Uintah waters, 1,500 feet below the pass in the dividing ridge between the waters of White and Uintah rivers; tem-
lm. spring 76°. White cloud in NE.					perature of boiling water 2010.3; sky
white cloud in NE.		Sunset	- 45.0	45 5	Perfectly clear; calm.
60 W.	30	Sunrisc	- 36 0	35.0	Sky clear; calm.
eze 8 75° W.		Sunset	- 58.0	54.5	Clear; no air stirring.
	31	Sunrise	- 31.5	36.0	Clear; calin.
river 48°.		Sunset	. 54 0	53.5	Clear; calm
m. th dark purple clouds N. 80° W.; shower	June 1	Sunrise Sunset	- 48.5 - 62.0	49.0 50.0	Clouded in E.; colm. Very cloudy; sprinkling of rain; brisk wind
h. and 7h. a. m.			- 46.0	45.0	N. 70° W.
the sky; brisk wind N	2	Sunrise Sunset	61.0	58.0	Scattered clouds; calm. Clouds in horizon; moderate wind N. 30° W.
ided; breeze N. 15° E		Suprise	42.0	41.0	Clear and calm.
Loiling water 203 .	4	Sunrise Sunrise	43.0	42.0	Clear and calm.
ds on blue sky; m.de	4	Sunset .	- 16.0	62 0	Bright sunset; calm.
0° E.	5		- 48.0	47.0	Clear; calm.
	J	Sunset	- 63.0	62.0	Clear; calm.
ear; calm.	6		- 44.5	41.5	Clear; calm.
outherly breeze.		Sunset	- 72.0	61.0	Clear; moderate wind N. 45° E.

Tuble of observations with the thermometer-Continued.

Date.	Time.		Thermometer.	Wet bulb	. Remarks.
1814.			Deg. Fahr.	Deg.	
June 6	7h. 45m. p.	m.	71.0	-	Temperature of boiling water 200°.7; sk clear; moderate win I N 45° E.
7	Sunrise		52.0	50.0	Sky clear; moderate wind N. 45° E.
•	Sunset	-	75 0	72.0	Temperature of boiling water 204°; ver cloudy.
8	Sunrise	-	45.0	48.0	Very clear; calm.
_	Noon	-	80.0	75.0	Sky nearly clear; moderate wind S. 80° W
	Sunset		70 0	68.0	Dark heavy clouds over the sky.
9	Sunrise	-	44.5	44.0	Clear; calm
	Sunset	-	72.0	68.0	Dark clouds in the western horizon, light breeze S. 70° W.
10	Sunrise	-	33.0	38.0	Sky clear; calm.
	Sunset		65.0	59.0	Clouds in herizon; mederate wind N. 40 E.
11	Sunrise		52.0	37.5	Sky nearly clear; calm.
	Sunset		90.0	57.0	Sky mottled with clouds; moderate wind 8 65° W.
12	Sunrise	-	40.0	42.0	Sky clear; calm.
-	Sunset	-	60.0	57.0	Few clouds in W.; moderate wind S. 40° W.
13	Sunrise	-	36.0	38.0	Sky clear; calm.
	lh. p. m	-	76.5	-	Temperature of briling water 199°.5; calm thin white clouds in horizon
14	Sunrise	-	44.0	43.0	Sky very clear; calm.
	Sunset	-	76 0	66.0	Bright sunset; calm.
15	Sunrise	-	42 0	42.5	Sky clear; calm.
	Sunset	-	54.5	53.0	Temperature of boiling water 200°; sky clear; slight westerly breeze.
16	Sunrise	- 1	34.0	36.0	Clear; calm.
	Sunset	-	51.0	52.0	Bright sunset; calm.
17	Sunrise	-	29.0	36.0	Perfectly clear; calm.
18	Sunrise	-	42.0	42 5	Sky clear; calm.
19		-	63.0	64.0	Temperature of boiling water 201°.6; clear slight westerly breeze.
	Sunset	-	68 0	36.0	Sky nearly clear; calm.
20	Sunrise	-	30.0	48.5	Clear; calm.
	Sunset	-	49.5 40.0	39.0	Bright sunset; calm. Slight mist; southerly breeze.
21	Sunrise	-	60.5	05.0	Sky mottled with clouds; shifting breeze.
22	Sunset Noon	-	76.0	-	Fork of Grand river, 1,600 feet below the divide; temperature of boiling water
					195°.8; clear southerly breeze.
	Sunset	-	49.0	49.0	Masses of white clouds; wind variable.
23	Sunrise	-	33.9	34.0	Sky perfectly clear; calm.
26	Sunset		46.0	50 U ·	Clear; calm.
27	Sunrise	-	38.0	40.0	Clear; calm.
	Sunset	-	62.0	57.5	Bright sunset; calm.
28	Sunrise	-	42.0	44.0	Cloudless sky; calm.
	Sanset	-	74.0	71.5	Nearly clear; calm.
29	Sunrise	-	44.0	46.0	Sky clear; calm.
	Sunset	-	74.5	72.5	Clear; shifting breeze.
30	Sunrise	-	56.0	55 0	Clear; calm.
	Sunset	-	78.5	76.0	Clouds in NE; moderate wind N. 60° E.
uly 1	Sunrisc	-	61.0	61 0	Sky clear; calm.
	Sunset	-	81.0	80.0	Sky clear, southerly breeze.
2	Sunrise	-	60.0	60.0	Clear; calm.
	Noon Sunset	-	85.0 84.0	84.0	Neurly clear; calm. Dark threatening clouds in W.; high wind S. 50° E.
3 (Sunrise	-	66.0	66.5	Masses of clouds over the whole sky; calm

Tabl

Date.

T

1844. June 3 Sunset Sunrise Sunset Sunrise Sunset Sunrise Sunset Sunrise Sunset Sunrise Noon Sunset Sunrise Sunset 10 Surfrise Sunset Sunrise 11 Sunset Sunrise 12 Sunset 13 Sunrise Sunset 14 Sunset 15 Sunrise Noon Sunset Sunrise Sunset Sunrise 17 Sunset Sunrise 18 Sunset Sunrise 19 Sunset 20 Sunrise Sunset Sunrise 21 Sunset Sunrise Sunset 23 Sunrise Sunset 24 Sunrise Sunset (25 Sunrise 2h. p. n 26 Sunrise 2h. p. n Sunrise

2h. p. n Sunrise

2h. p. m Sunrise

28

inued.

Table of observations with the thermometer-Continued.

	Date.	Time.		Thermometer.	Wet bulb.	Remarks.
	1844.	ı		Deg. Fahr.	Deg.	
	June 3	Sunset	•	80.0	76.5	Sky clouded; thunder and lightning
ater 200°.7; sky 45° E.	4	Sunrise	•	70.5	70.5	Clouds in E.; calm.
		Sunset	-	82 0	77.0	Few drops of rain; calm.
N. 45° E.	5	Sunrise	-	66.0	66.0	Clear and calm.
water 204°; very		Sunset	-	-	_	Heavy rain; NW. wind.
	6	Sunrise	-	62.0	63 0	Sky overcast; calm.
		Sunset	-	75.0	73.5	Clouds in horizon; calm.
wind 8. 80° W.	7	Sunrise	-	65.5	65.5	Very cloudy; calm.
a sky.		Sunset		80.0	78.0	Western sky clouded; calm.
	8	Sunrise	-	64.5	64.5	Fair; calm.
ern .horizon; light		Noon	-	91.0	89.0	Sky clear and calm.
rate wind N. 40°		Sunset	-	81.0	80.0	Sky partially overcast; calm; thunder and lightning, with heavy rain between 10h and 11h p. m.
Idio Willa 111 10	9	Sunrise		68.0	66.5	Nearly clear; calm.
	9	Sunset		79.5	76.0	Clear; no air stirring.
moderate wind S.	10	Sumrise		63.0	61.0	Few clouds; calm.
moderate with D.	10	Sunsct	-	82.5	80.0	Clouds passing off after a thunder a wer.
	11	Sunrise	-	68.0	70.0	Sky clear; calm.
erate wind S. 40°	,,	Sunset		79.0	76.5	Storm coming up from westward.
Tate Willia O. TO	12	Sunrise		70.0	70.0	Thin watery clouds moving from SW. lo
	12	Juliuse	•	70.0	10.0	NE.; breeze variable.
ater 199°.5; calm;	1	Sunset		88.0	86.0	Cumuli in W.; wind S. 10° E.
rizon	10	Sunrise		73.0	72.0	Sky nearly clear; moderate wind S. 30° E.
112011	13	Sunset	-	80.0	79.5	Scattered clouds; calm.
	1.4	Sunset	-	82.0	80.0	
	14	Juliset		6.0	00.0	Clouded every where except in the zenith; slight breeze S. 40° E.
mater 2000, s'e	15	Sunrise		72.0	70.0	Sky cloudy; sun faint.
water 200°; sky	15	Noon	-	79.0	78.5	Sky entirely overcast; calm.
CC2C.	Qr.	Sunset	•	76.0	75.0	Sun and clouds; calm.
	1.0	Sunrise	-	70.5	70.0	Cloudy; appearance of rain.
	16		-	73.5	74.0	
	/	Sunset	-	10.0	1.4.0	Cloudy every where except around the set-
ater 201°.6; clear;	٠,,	Sunvice		68.0	68.0	ting sun; drops of rain; calm.
uter wor . O; cical;	17	Sunrise	•	80.0	79.0	Partially overcast; calm.
		Sunset	•	68.5	68.0	Sky clear; moderate wind S. 25° W.
	18	Sunrise	•		71.5	White clouds in horizon; moderate wind S.
eze.		Sunset	-	72.0		Clouds rising in eastward; high wind S. 40°
shifting breeze.	19	Sunrise	-	60.0	61.5	Sun faint; partially overcast; cold wind S. 45° E.
of boiling water		Sunset	-	69 0	66.0	Sky nearly clear; calm.
breeze. vind variable.	20	Sunrise	-	53 0	54.5	Sky clear, except in horizon; calm.
vind variable.		Sunset	-	73.5	71.0	Sky nearly clear; slight breeze S. 35° E.
	21	Sunrise	-	60.0	61.0	Sky clear; calm.
		Sunaet	-	78.0	76.0	Sky almost clear; calm.
	22	Sunrise	-	68.0	69.0	Cloudy, except in the zenith; calm.
		Sunset	-	80.0	78.0	Wind clouds in W.; moderate wind S. 30° E
	23	Sunrise	-	65.0	64.0	Clear and calm.
		Sunset	-	74.0	74.5	Low dark clouds in N.; high wind S. 45° E.
	24	Sunrise	-	64.0	64 0	Sky clear; calm.
		Sunset (')	-	82.0	81.0	Few clouds; moderate wind S.
	25		-	68.0	67.0	Overcast; shifting breeze.
wind N. 60° E.		2h. p. m.	-	83.0		
	26	Sunrise	-	70.0	70.5	Very clouded; calm.
ze.		2h. p. m.	-	82.0	-	Clear; slight breeze.
	27	Sunrise	-	70.0	71.0	Very much overcast; calm.
		2h. p. m.	-	84.0		
in W.; high wind	28	Sunrise	-	70.0	70 5	Misty and calm.
		2h. p. m.	-		-	Clear; no breeze.
whole sky; calm.	29	Sunrise		72.0	71.0	Clear; calm.

EXPEDI

ASTRONOMICAL OBSERVATIONS

MADE DURING THE

EXPEDITION TO THE ROCKY MOUNTAINS

IN THE YEAR 1842.

ST. LOUIS-RESIDENCE OF COLONEL J. B. BRANT.

Determination of time, May 24, 1842-altitude of the sun.

. Deteri

Do

True 1

THE KANZ MEXICO.

[From this dating time]

Double altitude sun's lower li

Deg. min. 53 19 52 54

Mean t

min. 57

52 39 52 22 52 02

Determ

OBSERVATIONS.

able altitude of the lower limb of the sun.			Time of chronometer. (Ro.kbank.				
Deg.	min.	sec.	h,	min.	8/c.		
42	49	13	6	32	54		
41	12	30	6	36	55		
40	30	10	6	38	54		

RESULT OF CALCULATION.

Mean time.	Advance.	· Longitude.
h. min. sec. 5 13 40	h. min. sec. 1 22 35	

Determination of longitude, May 27, 1842-altitude of Vega.

OBSERVATIONS.

FIRST SERIES.					SECOND SERIES.						
Double a	ltitude (of Vega.	Time of chronometer. No. 7,810.		Double altitude of Vega.			Time of chronome No. 7,810.			
Deg.	min.	sec.	h.	min.	sec.		min.	sec.	h.	min.	ecc.
87	03	20	3	57	43	90	43	30	4.4	06,	41
88	04	50	3	59	31	91	17	20	4	08	10
88	50	10	4	01	31	92	01	50	4	10	09
89	22	20	4	03	01	92	39	40	4	11	52
89	54	20	4	04	25	93	22	10	4	13	46

Thermometer 66°.

Mean time.	Advance.	Longitude.
h. min. sec.	h. min. sec.	Deg. min. sec.
10 16 35	5 49 01	90 15 51

NT.

f the sun.

er. (Rockbank.)

-

arc. 54

55 54

Longitude.

ude of Vega.

ERIES.

Time of chronome No. 7,810.

h. min. eec.
4 06 41
4 08 10
4 10 09
4 11 52
4 13 46

Longitude.

Deg. min. see. 90 15 51

ST. LOUIS-RESIDENCE OF COLONEL J. B. BRANT.

· Determination of latitude, May 27, 1842-ultitude of Polaris.

OBSERVATIONS.

Double altitude of Polaris.			Time of chronometer.				
Deg.	min.	sec.	h.	min.	sec.		
71	38	20	4	30	27		
74	39	10	4	32	41		
74	40	10	4	35	20		

Index error == 20 sec.

RUSULT OF CALCULATION.

True altitude.	Mean time.	Latitude.
Deg. min. sec. 37 18 12	h. min. sec.	Deg. min. sec. 38 37 24

ENCAMPMENT AT CHOUTEAU'S LOWER TRADING HOUSE, RIGHT BANK OF THE KANZAS RIVER, 700 FEET ABOVE THE LEVEL OF THE GULF OF MEXICO.

[From this date, up to the 24th of August, the Brockbank pocket chronometer was used in noting time]

Determination of longitude, June 9, 1842-altitude of the sun.

OBSERVATIONS.

FIRST SERIES.					SECOND	SERIES.					
	altitud lower	e of the limb.	Time of chronometer. (Brockbank.)		Double altitude of the sun's lower limb.			Time of chronometer. (Brockbank.)			
Deg.	min.	sec.	h.	min.	sec.	$D\epsilon g$.	min.	sec.	h.	min.	sec.
53	19	00	6	29	32.5	51	21	30	6	34	39.5
52	54	50	6	30	36.0	51	02	20	6	35	30.0
52	39	35	6	31	15.6	50	15	50	6	36	123
52	22	25	6	32	01,0	50	24	00	6	37	10.0
52	02	50	6	32	51.0	50	10	00	6	37	45.7

Index error = - 25 sec.

Mean time.	Advance.	Longitude.
h. min. sec.	h. min. sec.	Deg. min. sec.
4 57 22	1 36 25	94 39 31

ENCAMPMENT AT CHOUTEAU'S LOWER TRADING HOUSE, RIGHT BANK OF THE KANZAS RIVER, 700 FEET ABOVE THE LEVEL OF THE GULF OF MEXICO.

Determination of latitude, June 9, 1842-altitude of Polaris.

OBSERVATIONS.

Double altitude of Polaris.			Time of chronometer.			
				•	~ .	
Deg.	min.	sec.	h.	min.	sec.	
75	24	50	3	29	59	
75	25	05	3	31	50	
75	26	00	3	33	35	
75	26	20	3	35	22	
75	27	00	3	37	00	
75	28	40	3	38	44	
75	28	50	3	40	42	
75	28	10	3	42	05	
75	30	40	3	44	14	
75	30	50	3	46	07	

Thermometer 55°.

RESULT OF CALCULATION.

True altitude.	Mean time.	Latitude.
Deg. min. sec.	h. min. sec.	Deg. min. sec.
37 42 26	9 31 43	39 05 53

June 9, 1842-altitude of Antares in the meridian.

Double altitude of Antares.	True altitude.	Latitudo.
Deg. min. sec.	Deg. min. sec.	Deg. min. sec.
49 42 50	24 49 17	39 06 00

Det

Double at lower lim

55

Dete

True

Deg. 37

E, RIGHT BANK OF OF THE GULF OF

de of Polaris.

chrono	meter.
min.	sec.
29	59
31	50
33	35
35	22
37	00
38	44
40	42
42	05
44	14
46	07

Latitude.

Deg. min. sec. 39 05 53

meridian.

Deg. min. sec. 39 06 00

Latitude.

ENCAMPMENT ON THE LEFT BANK OF THE KANZAS RIVER. Determination of longitude, June 16, 1842—altitude of the sun. OBSERVATIONS.

FIRST SERIES.							SECOND	SERIES.			
		of the	Time	of chro	nometer.	Double lower li			Time	of chro	nometer.
Deg.	min.	sec.	h.	min.	sec.	Deg.	min.	sec.	h.	min.	sec.
56 56	10	00 55	6	26 27	31.5 41.5	53	37 21	50 45	6	34 35	26.0 07.7
55	53	15	6	28	34.0	53	68	00	6	35	47.0
55	35	20	6	29	22.0	52	49	55	6	36	32.7
55	16	55	6	30	10.0	52	30	30	6	37	23.0

RESULT OF CALCULATION.

Mean time.	Advance.	Longitude.
Section 4 Minutes from the section of the section o		

Determination of lutitude, June 16, 1842—altitude of Polaris.

OBSERVATIONS.

Double al	titude o	f Polaris.	Time	of chron	ometer.	
Deg.	min.	sec.	h.	min.	sec.	
- 75	31	20	10	53	40	
75	32	60	10	56	14	
75	84	20	10	58	42	•
75	34	20	11	00	39	
75	34	55	11	02	30	
75	36	50	11	04	30	
75	37	00	11	06	16	
75	37	30	11	08	16	
75	37	55	11	69	43	
75	39	40	11	12	59	

True altit	tude.	M	lean tir	ne.	I	atitude	•
Deg. min. 37 46	sec.	h.	min. 22	sec. 30	Deg.	min. 06	sec.

ENCAMPMENT ON THE LEFT BANK OF THE KANZAS RIVER.

Determination of latitude, June 16, 1842-altitude of a Aquilæ.

OBSERVATIONS.

FIRST SERIES.			SECOND SERIES.								
	altitue Aquilæ	le of a	Time of chronometer.		Double altitude of a Aquilæ.			Time of chronometer.			
Deg.	min.		h.	min.		Deg.	$m^i n$.		h.	min.	
	14	00	11	26	08	54	43	40	11	32	46
51	11	20	11	28	42	53	29	00	11	34	42
51	52	20	11	30	28	54	17	40	11	36	49

RESULT OF CALCULATION.

	Mean tin	ie.		Advance	3.	I.	ongitude.	
h.	min.	sec.	h.	min.	sec.	Deg.	min. se	c.
9	50	47	1	40	48	96	10 0	6

ENCAMPMENT ON LITTLE VERMILLION CREEK.

Determination of longitude, June 18, 1842—altitude of the sun.

OBSERVATIONS.

FIRST SERIES.					- Common of the		FECOND	SERIES			
Double :			Time	of chro	nometer.	Double lower li			Time	of chro	nometer
Deg.	min.	sec.	h.	min.	sec.	Deg.	min.	sec.	h.	min.	sec.
40	41	00	7	10	410	39	05	00	7	14	58.0
40	19	20	7	11	38 0	38	43	50	7	15	52.5
40	01	00	7	12	26.5	38	30	10	7	16	30.0
39	44	10	7	13	11.5	38	13	50	7	17	14.0
39	19	40	7	14	17.5	38	00	00	7	17	50.0

Index error = - 35 sec.

RESULT OF CALCULATION.

Mean time.	Advance.	Longitude.
h. min. sec. 5 32 18	h. min. sec.	Deg. min. sec. 96 36 40
	1. 1. 10	00 00 10

Deter

True

CAMPME

Determ

buble altitude lower limb of t

> > Mean

h. mi

RIVER.

of a Aquilæ.

RIES.

ime of chronometer.

h. min. sec. 11 32 46

11 34 42 11 36 49

Longitude.

g. min. sec. 6 10 06

EEK. de of the sun.

ERIES.

Time of chronometer.

h. min. sec.
7 14 58.0
7 15 52.5
7 16 30.0
7 17 14.0
7 17 50.0

Longitude.

eg. min. sec. 96 36 40

ENCAMPMENT ON LITTLE VERMILLION CREEK.

Determination of latitude, June 18, 1842—altitude of Polaris.

OBSERVATIONS.

Double a	ltitude o	f Polaris.	Time	of chron	ometer.
Deg.	min.	86C.	h.	min.	sec.
75	49	00	10	44	04
75	50	20	10	48	08
75	51	40	10	51	48
75	52	20	10	53	34
75	53	20	10	55	09

RESULT OF CALCULATION.

True altitude.	Mean time.	Latitude.
Deg min. sec.	h. min. sec.	Deg. min. sec.
37 54 12	9 08 46	39 15 18

NCAMPMENT ON A TRIBUTARY OF THE BIG VERMILLION CREEK, 1,350 FEET ABOVE THE LEVEL OF THE GULF OF MEXICO.

Determination of longitude, June 19, 1842-altitude of the sun.

OBSERVATIONS.

FIRST SERIES.								SECON D	SERIES.		
		of the	Time :	f chron	ometer.	Double a lower lin			Time of chronometer		
Deg. 38	min.	sec.	h.	min.	sec.	Deg.	min.	sec.	h.	min.	sec.
38	16	40	7	18	16.0						
37	59	30	7	19	02.4	36	16	40	7	23	39.0
37	43	45	7	19	45.0	35	46	50	7	24	59.5
37	24	35	7	20	36 0	35	27	40	7	25	õũ.6
36	45	20	7	22	22.0	li .					

Index error = 42 sec.

Mean time.	Advance.	Longitude.
h. min. sec. 5 39 43	h. min. sec.	Deg. min. sec. 96 48 05

ENCAMPMENT ON A TRIBUTARY OF THE BIG VERMILLION CREEK, 1,350 FEET ABOVE THE LEVEL OF THE GULF OF MEXICO.

Determination of latitude, June 19, 1842-allitude of Polaris

OBSERVATIONS.

Double altitude of Polaris.			Time of chronometer.			
Deg.	min.	8ec.	h.	min.	sec.	
76	19	30	10	40	52	
76	21	00	10	44	51	
76	23	00	10	48	53	
76	24	40	10	53	06	
76	24	20	19	55	47	
76	26	15	10	58	58	
76	27	20	11	00	25	
76	27	50	11	01	49	
76	28	50	11	04	36	
76	29	50	11	06	52	

RESULT OF CALCULATION.

True altitude.	Mean time.	Latitude.	
Deg. min. sec. 38 11 07	h. min. sec. 9 13 11	Deg. min. sec. 39 30 40	

BNOAMPN

Deter

Dete

1

True

Deg.

Determ

Double altitue

eg. min. 50 34 51 19

Mei

h.

ON CREEK, 1,350 EXICO.

of Polaris

nometer.

Latitude.

min. sec. :30

BNCAMPMENT ON THE LITTLE BLUE RIVER, 1,600 FEET ABOVE THE LEVEL OF THE GULF OF MEXICO.

Determination of latitude, June 25, 1842-altitude of Polaris.

OBSERVATIONS.

Double altitude of Polaris.			Time of chronometer.		
Deg.	min.	sec.	h.	min.	sec.
78	15	20	10	36	14
78	16	45	10	40 .	50
78	17	50	10	43:	36
78	19	25	10	45.	14
78	20	15	10	46	57
78	20	20	10	48	25
78	20	50	10	49	45
78	21	25	10	51	23
78	22	15	10	52	40
78	23	10	10	54	17

Index error = + 25 sec.

RESULT OF CALCULATION.

True altitude.		Mean time.			Latitude.			
Deg. 39	min.	sec.	h.	min.	sec.	Deg.	min. 26	sec. 56
39	09	00	8	57	19	40	26	56

Determination of longitude, June 25, 1842—altitude of a Aquilæ.

OBSERVATIONS.

PIRST SERIES.							SECOND	SERIES.			
Double	altitud Aquila	le of a	Time	of chror	nometer.		e altitud Aqvilæ		Time	of chro	nometer.
Deg.	min. 34	sec. 40	h.	min.	sec. 45,0	Deg.	min. 06	sec. 20	h.	min.	sec. 34.0
51 52	19 11	10 15	111	03	47.3 07.0	53 54	40 27	07 15	11	10	05.5 11.0
		••		• •					1		•

h. min. sec.	Deg. min. sec. 98 54 07
	h. min. sec. 1 49 39

ENCAMPMENT ON THE LITTLE BLUE RIVER.

Determination of latitude, June 25, 1842—altitude of Antares near the meridian.

OBSERVATIONS.

Double altitude of Antares.			Time	of chron	ometer.
Deg.	min.	sec.	h.	min.	sec.
Deg. 45	55	30	11	18	02
46	03	00	11	19	42
46	22	50	11	26	26
46	27	30	11	27	46
46	32	20	11	30	04

RESULT OF CALCULATION.

True altitude.	Mean time.	Latitude.		
Deg. min. sec. 23 28 33		Deg. min. sec. 40 26 43		

FIRST ENC

Deter

D

True

Deg. 39

Determina

Dou

True

Deg. 23

thres near the

meter.

atitude.

min.

PIRST ENCAMPMENT ON THE RIGHT BANK OF PLATTE RIVER, 1,970 FEET ABOVE THE LEVEL OF THE GULF OF MEXICO.

Determination of latitude, June 26, 1842-altitude of Polaris.

OBSERVATIONS.

Double altitude of Polaris.		Time of	chrono	meter.	
Deg.	min.	sec.	h.	min.	sec.
79	06	15	11	20	50
79	07	10	11	23	29
79	09	20	11	25	51
79	09	35	11	27	28
79	10	45	11	30	09
79	11	30	11	32	00
79	12	30	11	34	00
79	14	20	11	35	52
79	14	35	11	37	00
79	15	00	11	38	54

Index error = + 25 sec.

RESULT OF CALCULATION.

True altitude.	Mean time.	Latitude.		
Deg. min. sec. 39 34 31	h. min. sec. 9 39 34	Deg. min. sec.		

Determination of latitude, June 26, 1842—allitude of Antares near the meridian.

OBSERVATIONS.

Double altitude of Antares.	Time of chronometer.
Deg. min. sec.	h. min. sec.
Deg. min. sec. 46 31 20	11 48 34
46 32 20	11 51 03

True altitude.	Mean time.	Latitude.			
Deg. min. sec. 23 14 13	**	Deg. min. sec.			

FIRST ENCAMPMENT ON THE RIGHT BANK OF PLATTE RIVER, 1,970 FEET .
ABOVE THE LEVEL OF THE GULF OF MEXICO.

Determination of longitude, June 26, 1842-altitude of a Aquilæ.

OBSERVATIONS.

Double

Det

		FIRST	TRET SERIES.			SECOND SERIES.					
	altitude Aquilæ.		Time	of chro	nometer.	Double	altitudo quilæ.	of a	Time o	f chro	iometer
Deg 74	. min.	sec.	h.	min. 05	sec. 20.5	Deg.	min.	sec.	h.	min.	sec.
75	04	50	12	07	15.5	78	36	35 .	12	17	35.5
75	39	30	12	08	58.0	79	16	45	12	19	30.0
76	rb	10	12	10	26.0	79	44	30	12	20	56.0
76	47	15	12	12	10,0						

	Mean ti	ime.		Advanc	e.	L	ongitud	в,
h.	min.	sec.	Z.	min.	sec.	Deg.	min.	sec
10	23	06	1	50	59	Deg.	min. 17	47

*SECOND ENCAMPMENT ON THE RIGHT BANK OF PLATTE RIVER.

Determination of longitude, June 27, 1842-altitude of a Aquilæ.

ER, 1,970 FEET .

of a Aquilæ.

me of chronometer.

12 17 35.5 12 19 30.9 12 20 56.0

h. min.

Longitude.

17

OBSERVATIONS.

		FIRST	SERIES.			SECOND SERIES.						
	altitu Aquilæ	de of a	Time	of chro	nome ter.		altitud Aquilæ	de of a	Time o	of chror	ometer.	
Deg.	min.		h.	min.	sec.	Deg.	min.	sec.	h.	min.	sec.	
71	43	10	11	54	42.0	73	26	20	, 11	59	38	
72	38	50	11	57	20.0	73	52	40	12	00	52	
73	07	00	11	58	41.5	74	50	00	12	03	38	
			1			11						

Index error = + 10 sec._

RESULT OF CALCULATION.

Mean time.	Advance.	Longitude,		
h. min. sec.	h. min. sec.	Deg. min. sec.		
10 07 03	1 62 05	99 37 45		

Determination of latitude, June 27, 1842—altitude of Polaris.

OBSERVATIONS.

Double altitude of Polaris.			Time of chronometer.			
Deg.	min.	sec.	h.	min.	sec.	
78	59	45	11	13	03	
79	01	30	11	16	46	
79	04	00	11	20	40	
79	05	55	11	24	12	
79	07	00	11	26	05	

True altitude.	Mean time.	Latitude.		
Deg. min. sec.	h. min. sec.	Deg. min. sec.		
39 30 50	9 28 36	40 39 32		

THIRD ENCAMPMENT ON THE RIGHT BANK OF PLATTE RIVER.

Determination of latitude, June 28, 1842-altitude of Polaris.

OBSERVATIONS.

Double altitude of Polaris.			Time of clanometer.				
Deg.	min.	8cc.	h.	min.	sec.		
78	59	20	11	05	05		
78	59	35	11	07	32		
79	00	25	11	08	46		
79	01	15	11	10	02		
79	01	50	11	13	08		
79	03	30	11	14	19		
79	04	35	/ 11	16	42		
79	0.5	20	11	18	09		
79	05	55	11	19	11		
79	06	40	11	20	56		

Index error = - 20 sec.

RESULT OF CALCULATION.

True altitude.	Mean time.	Latitude.	
Deg. min. sec. 39 30 13	h. min. sec. 9 20 25	Deg. min. sec.	

Deter

Det

À.

TTE RIVER.

le of Polaris.

nometer.

n.	sec.
	05
,	32
}	46
)	02
3	08
1	49
3	42
3	09
9	11

Latitude.

Deg. min. sec. 40 39 50

FIFTH ENCAMPMENT ON THE RIGHT BANK OF PLATTE RIVER.

Determination of latitude, June 30, 1842—altitude of Antares near the meridian.

OBSERVATIONS.

Double altitude of Antares.			Time of chronometer.				
Deg.	min.	sec.	h.	min.	arc.		
46	15	50	11	36	38		
46	17	50	11	40	59		
46	15	50	11	44	18		

Index error = - 20 sec.

RESULT OF CALCULATION.


True altitude.	Meun time.	Latitude.
	providence of the state of the	

Determination of longitude, June 30, 1842-altitude of a Aquila.

OBSERVATIONS.

Double alt	itude of	a Aquilæ.	Time	of chrone	ometer.	
Deg.	min.	sec.	h.	min.	sec.	
Deg.	12	40	11	17	05 5	
61	48	30	11	18	49.0	1
62	22	20	11	20	190	
63	10	60	11	22	35.0	
63	59	50	11	24	52.6	

Mean time.	Advance.	Longitude.
h. min. sec. 9 25 20	h. min. sec. 1 55 24	Deg. min. sec. 100 38 10



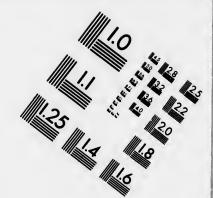
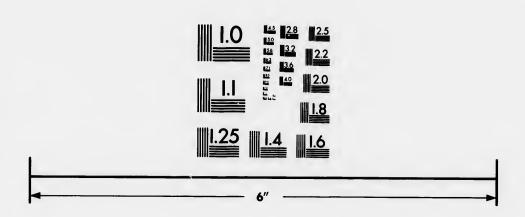



IMAGE EVALUATION TEST TARGET (MT-3)



Photographic Sciences Corporation

23 WEST MAIN STREET WEBSTER, N.Y. 14580 (716) 872-4503

STATE OF THE STATE



FIFTH ENCAMPMENT ON THE RIGHT BANK OF PLATTE RIVER.

Determination of latitude, June 30, 1842 -- altitude of Polaris.

OBSERVATIONS.

Double a	titude of	Polaris.	Time	of chron	ometer.
Deg.	min.	sec.	h.	min.	sec.
79	16	40	10	57	01
79	17	25	10	59	13
79	19	00	11	01	20
79	19	35	11	02	56
79	20	40	11	04	44
79	21	10	11	06	09
79	21	50	11	07	50
79	22	40	11	09	19
79	23	00	11	10	59
79	24	40	11	12	56

RESULT OF CALCULATION.

of	True altitude.	Mean time.	Latitude.
	Deg. min. sec.	h. min. sec.	Deg. min. sec.
	39 39 04	9 09 51	40 49 55

ENCA THE MEX

Double a

Dete.

Double altity Aquil

Me

À. 9 TE RIVER.
of Polaris.

Latitude.

10cg. min. sec.
40 49 55

ENCAMPMENT AT THE JUNCTION OF THE NORTH AND SOUTH FORKS OF THE PLATTE RIVER, 2,700 FEET ABOVE THE LEVEL OF THE GULF OF MEXICO.

 $Determination\ of\ longitude, July\ 2,\ 1842-sun's\ allitude.$

OBSERVATIONS.

FIRS	SERIES.	SECOND S	SERIES.
Double altitude of the sun's lower limb.	Time of chronometer.	Double altitude of the sun's lower limb.	Time of chronometer
D·g. m/n. s/c. 35 21 30 31 54 60 31 21 60 31 46 15 33 01 50	h. min. sec. 7 44 17.0 7 46 11 5 7 47 32.0 7 49 19 5 7 51 23 5	Deg. min. sec. 32 12 29 32 10 00 31 48 10 31 29 3) 31 14 10	h. min. sec. 7 53 39 0 7 54 11.5 7 54 49.0 7 55 40 0 7 56 23 5

Index error == - 18 sec.

RESULT OF CALCULATION.

Mean time.	' Advance.	Longitude.
h. m ⁻ n. sec. 5 53 34	h. m [:] n. sec. 1 57 50	Deg. min. εec.

Determination of longitude, July 2, 1812—altitude of a Aquilæ.

OBSERVATIONS.

FIRST	r series.	SECOND	SERIES.
Double altitude of a Aquilæ.	Time of chronometer.	Double altitude of a Aquilse.	Time of chronometer.
Deg. min. sec. 73 25 40 74 10 30 71 49 20	h. min. sec 11 46 41 11 48 51 11 50 42	Deg. min. sec. 75 36 25 76 18 40 76 43 10	h. min. sec. 11 53 03 11 55 06 11 56 18

Mean time.	Advance.	Longitude.
. min. sec.	h. min. sec.	Deg. min. sec 101 22 00
	1 57 49	101 22 00

NCAMP Det

Double alti

Deg. mi

. Mea

55 54

ENCAMPMENT AT THE JUNCTION OF THE NORTH AND SOUTH FORKS OF THE HATTE RIVER, 2,700 FEET ABOVE THE LEVEL OF THE GULF OF MEXICO.

Determination of latitude, July 2, 1842—altitude of Antarcs in the meridian.

Double altitude of the star.	True altitude.	Latitude.
Deg. min. sec.	Deg. min. sec.	D g. min. sec.
45 44 15	22 49 55	41 05 22

Determination of longitude, July 3, 1842-altitude of the sun.

OBSERVATIONS.

FIUST	SERIES.	SECOND S	ERIES.
Double altitude of the sun's lower limb.	Time of chronometer.	Double altitude of the sun's lower limb.	Time of chronometer.
Deg. min. sec. 53 50 50 54 09 30 55 05 50 55 38 20 56 09 20	h. min. εεε. 9 08 22.0 9 09 04.5 9 11 43.5 9 13 11.0 9 14 35.3	Deg. min. sec. 57 06 25 57 43 05 58 15 40 58 41 40 59 11 25	h. min. sec. 9 17 05 5 9 18 44.5 9 20 12 7 9 21 22.0 9 22 41.5

RESULT OF CALCULATION.

Mean time.	Advance.	Longitude.
h. min. scc. 7 18 01	h. min. sec. 1 57 41	

Time did not permit us to wait at some of the most important geographical positions for favorable weather, and I have occasionally referred to these the observations taken at less marked localities. By the chronometric difference, the lunar distance of September 16, observed about forty miles below, is referred to this place.

THE GULF OF

Intares in the

Latitude.

min. sec. 05 22

of the sun.

RIES.

Time of chronometer.

h. min. sec. 9 17 05 5 9 18 44.5 9 20 12 7 9 21 22.0 9 22 41.5

Longitude.

portant geographily referred to these chronometric difabout forty miles

NCAMPMENT ON THE LEFT BANK OF THE SOUTH FORK OF PLATTE RIVER.

Determination of longitude, July 4, 1842-altitude of the sun.

OBSERVATIONS.

		FIRST S	Enies.					SECOND	SERIES.		
Double sun's	altitude lower		Time o	f ehron	ometer.	Double sun's	altitud lower		Time o	felnor	ioineter.
Deg.	min.		h.	min.		Deg.		sec.	h.	min.	sec.
55 55	49 24	40 10	6	52 53	22 05	:3	54 34	15 00	6	57 57	05 59
54	57	10	6	54	17	53	2.)	40	6	58	35
54	30	50	6	55	25	53	02	30	6	59	23
54	14	50	6	56	10	52	44	30	7	00	11

. Mean time.	Advance.	Lo rgitude.

ENCAMPMENT ON AN ISLAND IN THE SOUTH FORK OF THE PLATTE RIVER.

Determination of latitude, July 6, 1842-ultitude of Palaris.

Dete

Dete

Tru

Deg. 39

OBSERVATIONS.

Double altitude of Polaris.		Time of chronometer.		
Deg. min	. 800.	h.	min.	sec.
79 53	40	11	4:3	02
79 59	00	11	53	24

Index error = +15 sec.

RESULT OF CALCULATION.

True altitude.	Mean time.	Latitude.
Beg. min. sec. 59 57 21	h. min. sec. 9 42 30	Deg. min. s·c. 40 51 17

Determination of longitude, July 6, 1842-altitude of a Aquila.

OBSERVATIONS.

	Double alti	tude of	a Aquilæ.	Tune o	of chrono	meter.	
•	Dig.	min.	sec.	h.	min.	sec.	
	รอั	53	29	12	60	14	
	52	52	10	12	U 6	14	

Mean time.			Advance.			Longitude.			
	ћ. 9	min. 57	sec. 31	h. 2	min, 05	sec. 43	Deg. 103	min. 35	8(c. 04

E PLATTE RIVER.

of Polaris.

no	-	•	

SCC.
02
9.1

Latitude.

ş.	min.	8' C.
)	51	17

e of a Aquilæ.

onometer.

n. 0 6	sec. 14 14	٠
I	ongitud	le.

Deg. min. 86c.

ENCAMPMENT ON THE SOUTH FORK OF PLATTE RIVER.

Determination of longitude, July 7, 1842-altitude of a Aquila.

OBSERVATIONS.

Double alt	itude of	a Aquilæ.	Time	of chron	ometer.
Deg.	min.	sec.	h.	min.	sec.
Deg. 83	29	20	12	04	45
84	16	10	12	07	07
85	19	50	12	10	51
86	10	20	12	12	32
86	41	30	12	14	37

Index error = + 15 sec.

RESULT OF CALCULATION.

Mean time.	Advance.	Longitude.
h. min. sec.	h. min. sec.	Deg. min. sec.
10 02 42	2 07 17	104 02 13

Determination of latitude, July 7, 1842—altitude of Poluris.

OBSERVATIONS.

Double a	ltitude o	of Polaris.		Time o	of chron	ometer.
Deg.	min.	sec.		h.	min.	sec.
Deg. 79	43	40	1	12	18	37
79	44	50		12	21	39
79	48	00	•	12	24	28
79	51	00		12	29	54
79	52	40		12	33	19

True altitude.	Mean tir '.	Latitude.
Deg. min. sec.	h. min. sec.	Deg. min. sec.
39 53 11	10 18 17	40 33 26

ENCAMPMENT AT ST. VRAIN'S FORT, SOUTH FORK OF PLATTE RIVER, 5,440 FEET ABOVE THE LEVEL OF THE GULF OF MEXICO.

Determination of longitude, July 11, 1842-allitude of the sun.

OBSERVATIONS.

		FIRST	SERIES.			SECOND SERIES.					
	altitude lower	of the limb.	Time of chronometer.		Double altitude of the sun's lower limb.			Time of chronometer			
Deg.	min.	sec.	h.	min.		Deg.	min.	sec. 00	h.	min.	sec.
50 50	34	40 50	9	18 19	23 52	53	36	55	9	26 27	53.5
51	01	05	9	21	02	54	17	20	9	29	40.0
51	28.	10	9	22	13	54	48	15	9	31	02.0
52	02	55	9	23	45	55	21	30	9	32	30.0

Index error = + 15 sec.

RESULT OF CALCULATION.

Mean time.	Advance.	Longitude.
h. min. sec.	h. min. sec.	Deg. min. sec.
7 11 54	2 13 22	105 45 13

Де

Double

Deg. 83 84

Determination of longitude, July 12, 1842-altitude of the sun.

OBSERVATIONS.

		FIRST S	ERIES.					SECOND	SERIES.		
	altitud lower	e of the limb.	Time	of chro	nometer.		altitud lower	e of the limb.	Time o	of chro	iometer.
Deg.	mín. 33	sec.	h. 9	min. 51	sec.	Deg.	min. 09	sec.	h.	min. 01	sec. 20.0
63	27	20	9	54	13	67	09	30	10	04	55.5
63 64	57 43	00 00	9	55 57	32 45						

ATTE RIVER, 5,440 XICO.

le of the sun.

ERIES.

Time of chronometer.

h.	min.	sec.
9	26	17.0
9	27	53.5
9	29	40.0
9	31	02.0
9	32	30.0

Longitude.

Deg. min. sec. 105 45 13

de of the sun.

.....

BERIES.

Time of chronometer.

c.
0.0
5.5

ENCAMPMENT ON CROW CREEK.

Determination of latitude, July 12, 1842-altitude of Polaris.

OBSERVATIONS.

Double altitude of Polaris.	Time of chronometer.
Deg. min. sec.	h. min. sec.
Deg. min. sec. 79 39 30	11 31 28
79 41 40	11 35 29
79 45 40	11 41 24

Index error = +7 sec.

RESULT OF CALCULATION.

True altitude.	Mean time.	Latitude
Deg. min. sec.	h. min. sec.	Deg. min. sec.
39 50 13	9 25 31	40 42 00

Determination of longitude, July 12, 1842-ultitude of a Aquilæ.

OBSERVATIONS.

FIRST	SEUIES.	SECOND SERIES.			
Double altitude of a Aquilæ.	Time of chronometer.	Double altitude of a Aquilæ.	Time of chronometer.		
Deg. min. sec. 83 15 20 84 38 30	h. min. sec. 11 49 47 11 53 58	Deg. min, sec. 85 36 30 86 26 10	h. min. sec. 11 57 01 11 59 36		

Mean time.	Advance.	Longitudo.
h. min. sec. 9 42 53	h. min. sec 2 12 12	Deg. min. sec.

ENCAMPMENT ON A FORK OF LOUGE POLE CREEK, 5,450 FEET ABOVE THE GULF OF MEXICO.

Determination of latitude, July 13, 1812-altitude of Polaris.

OBSERVATIONS.

Double a	ltitude o	of Polaris.	Time	of chro	nometer.
Deg.	min.	sec.	ħ.	min.	sec.
Deg. 80	37	30	11	35	16
80	39	50	, 11	38	10
80	43	00	11	41	24

Index error = + 15 sec.

RESULT OF CALCULATION.

True altitude.	Mean time.	Latitude.
Deg. min. sec.	h'. min. sec.	Deg. min. sec.
40 19 12	9 28 50	41 U8 34

Determination of longitude, July 13, 1842-altitude of a Aquilæ.

OBSERVATIONS.

Double shitude of a Aquilæ.		Time of chronometer.				
Deg. min	. sec.	h.	min.	sec.		
Deg. min 83 36		11	46	45		
84 21	/ 20	11	49	06		
85 05	40	11	51	22		
85 41	10	11	53	14		
86 34	50	11	56	01		
87 12		11	58	05		

RESULT OF CALCULATION.

Mean time.	Advance.	Longitude.
h. min. sec.	h. min. sec.	Deg. min. sec.
9 41 47	2 10 38	105 13 38

Determ

Double altitu Aquila

Deg. mi 71 3: 72 2:

Mes

9 0

Detern

Doul

I

True a

Deg. 1

ET ABOVE THE

Polaris.

meter.

....

atitude.

min. sec. 08 34

of a Aquilæ.

meter.

ongitude.

min. sec. 13 38

ENCAMPMENT ON HORSE CREEK.

Determination of longitude, July 14, 1842-allitude of a Aquilæ.

OBSERVATIONS.

PIRST SERIES. /						8 E	COND	eries.			
	altitude Iquilæ.	of a	Time of	' ehrono	meter.		altitude Aquilæ.	of a	Time	of chron	ometer.
Deg. 714	min. 33 27	sec. 00 30	h. 11 11	min. 07 09	sec. 04 39	Deg. 73 74	min. 20 16	sec. 40 50	h. 11	min. 12 15	sec. 16 01

Index error == + 15 sec.

RESULT OF CALCULATION.

	Mean ti	me.		Advanc	e.	L	ongitude	e.	
h.	min.	sec.	h.	min.	sec.	Deg.	min.	sec.	
9	01	29	2	09	31	104	59	23	

Determination of latitude, July 14, 1842-altitude of Polaris.

OBSERVATIONS.

Double altitude of Polaris.	Time of chronometer.
Deg. min. sec.	h. min. sec.
Deg. min. sec. 82 · 05 30	12 06 09
82 09 30	12 11 09
82 11 30	12 -13 57
82 15 30	12 19 16

True altitu	de.	М	lean tim	e.		Latitude	е.
Deg. min. 41 04	sec. 23	h. 10	min. 03	sec.	Deg.	min. 40	sec. 13

ENCAMPMENT AT FORF LARAMIE, 4,470 FEET ABOVE THE LEVEL OF THE GULF OF MEXICO.

Determination of longitude, July 16, 1842-altitude of the sun.

OBSERVATIONS.

FIRST SEUIES.						-1	green n	SERIE	6 .		
	e altitud s lower	le of the limb.	Time	of chro	nometer.	Double sun's	altitude lower l		Time	of chr	onometa
Deg.	min.	sec.	h.	min.	sec.	Deg.	min.	sec.	h.	min.	sec.
Deg. 58	31	20	9	40	21.0	60	12	20	9	44	52.5
51	58	40	9	41	33.5	60	37	50	9	46	'01.0
59	18	30	9	42	29.0	60	49	50	9	46	34.0
59	28	10	9	42	54.0	60	59	20	9	46	59.0
59	45	00	9	43	40.4	61	11	00	9	47	32.5

Thermometer 81°.3.

Index error = + 25 sec.

RESULT OF CALCULATION.

λ	lean time	е.	Å	ldvance.		L	ongitude	·.
h. 4	min. 26	sec. 17	h. 2	min. 10	sec. 35	Deg.	min. 20	sec.

Determination of longitude, July 18, 1842—altitude of a Aquilæ.

OBSERVATIONS.

	FIRST SERIES.							SECOND	SERIES.		
	øltitud kquilæ.	e of a	Time	of chro	nometer.	Double	altitud Aquilæ.		Time	of chron	omete
Deg. 79 79	m'n. 31 57	sec. 10	h.	min. 17 18	sec. 04.5 25.5	Deg. 80 81	min. 55 24	sec. 40 40	h. 11	min. 21 23	sec. 29
80	32	30	ii	20	18.0	81	47	20	ii	24	10

RESULT OF CALCULATION.

Mean time.	Advance	Longitude.
h. min. sec. 9 10 46	h. min. sec. 2 09 58	

ENCAM

De

T

Deter

Double altit

HE LEVEL OF THE

ide of the sun.

Time	of chro	nometer
h.	min.	sec.
9	44	52.5
9	46	'01.0
9	46	34.0
9	46	59.0
9	47	32.5

Longitude.

Drg. min. sec. 105 20 13

ude of a Aquilæ.

D SERIES.

a	Time of chronomete						
-	h.	min.	sec.				
	11	21	29				
	11	23	00				
	11	24	10				

Longitude.

ENCAMPMENT AT FORT LARAMIE, 4,470 FEET ABOVE THE LEVEL OF THE GULF OF MEXICO.

Determination of latitude, July 18, 1842-altitude of Polaris.

OBSERVATIONS.

Double al	utude o	l l'olaris.	Time	of chro	nometer.
Deg.	min.	sec.	h.	min.	sec.
82	59	10	11	36	24
83	00	50	11	39	00
83	02	30	11	41	34
83	04	50	11	43	45
83	06	00	11	45	31

Thermometer 63°.

Index error = + 25 sec.

RESULT OF CALCULATION.

True al	itude.	N	fean tin	1e.		Latitude	١.
Deg. mir 41 30	sec. 38	h. 9	min. 31	sec. 14	Deg.	min.	sec.

Determination of longitude, July 20, 1842-altitude of the sun.

OBSERVATIONS.

FIRST SERIES.						second series.						
Double a	altitude lower		Time o	of chron	iometer.		altitud lower	e of the	Time o	f chron	ometer.	
D:g.	min.	sec.	h. 8	min. 52	sec. 08.0	Deg.	min. 56	sec. 40	h. 8	min. 56	<i>sec.</i> 51.0	
40	41	00	8	53	25.5	41	08	30	8	57	2 1.6	
41	02	55	8	54	25 0	42	20	20	8	57	56 O	
41	23	30	8	55	21.0	42	33	40	8	53	33.0	
41	40	50	8	56	08.0	42	52	20	8	59	25.0	

Thermometer 65°.

Index error = + 25 sec.

ENCAMPMENT AT FORT LARAMIE, 4.470 FEET ABOVE THE LEVEL OF THE GULF OF MEXICO.

Determination of longitude, July 21, 1842-allitude of the sun.

OBSERVATIONS.

FIRST SERIES.						SECOND SERIEM.					
Double lower lin			Time	f chror	nometer	Double a lower lin			Time of	chror	ometer
Deg.	min.	sec.	h.	min.	sec.	Deg.	min.	sec.	h.	min.	ser.
39	45	20	8	51	23.0	41	24	50	8	55	57.0
40	22	50	8	53	05.5	41	42	10	8	56	44.0
40	36	20	8	53	43.0	41	54	20	8	57	16.4
40	54	10	8	54	32.5	42	07	30	8	57	52,3
41	05	00	8	55	61.0	42	22	40	8	58	34.3

Thermometer 66°.

Index error = + 25 sec.

RESULT OF CALCULATION.

Mean time.			Advanc	Longitude.		
h.	min.	sec.	h.	min.	sec.	
6	46	00	2	09	25	

By the chronometric difference, the lunar distance observed at Dried Meat camp is referred to this place.

Det

Doub!c

h.

ENCAMPMENT ON THE NORTH FORK OF PLATTE RIVER.

Determination of longitude, July 23, 1842-altitude of a Aquilie.

OBSERVATIONS.

		FIRST	SERIES.					SECOND	SERIES.			
_	e altitud Aquilæ.	e of a	Time	of chron	ometer.	Double a titude of a Aquilæ.			Time of chronometer.			
Deg. 78 19 19 80 80	min. (3 23 48 11	*ec. 30 45 50 25	10 11 11 11 11 -11	57 00 01 03 03	7ec. 51.5 69.0 22.5 36.5 48.0	D g. 81 82 83 83	min. 35 10 27 07	7ec. 40 00 20 00	11 11 11 11	min. 07 68 09	, sec. 62 0 1.2,0 50 5 57,0	

Index error = + 25 sec.

RESULT OF CALCULATION.

		Mean tir	ne.		Advance		Longitude.
*********	h.	min.	sec.	h.	min.	8°C.	
•	8	5 3	28	2	11	37	

E LEVEL OF THE

de of the sun.

SERIEH.

Time of chronometer.

57.0 44.0 16.4 52.3 34.3 min.55 56 57 57 58

Longitude.

observed at Dried

ENCAMPMENT ON THE NORTH FORK OF PLATTE RIVER.

Letermination of latitude, July 23, 1812-altitude of Polaris.

OBSERVATIONS.

Double a	ltitude o	f Polaris.			Time	of ehron	ometer
Deg.	min.	sec.			h.	min.	sec.
81	00	10			11	29	18
84	10	20			11	31	34
84	02	20			3.6	32	4.5
84	03	15			11	31	57
8.1	04	15	1		11	35	20
84	05	25	- 1		11	36	50
84	07	20	1	•	11	38	57
81	07	25		١	11	40	02
81	10	00	- 1		11	4:1	04
84	11	50			11	45	44

RESULT OF CALCULATION.

True altitude.	Mean time.	Latitude.
Deg. min. sec.	h. m·n. sec.	Deg. min. sec.
42 01 51	9 23 39	42 39 25

Determination of longitude, July 23, 1842-altitude of Arcturus.

OBSERVATIONS.

Double altitude of Arcturus.	T	'ime	of chron	ometer
Deg. m ⁱ n. sec. 75 18 40		h.	min.	sec.
75 18 40		12	01	08.0
74 51 10		12	02	23.0
74 04 20		12	04	29.5

RESULT OF CALCULATION.

Mean tine.	Advance,	Longitude.
h. min. +ec. 9 t.1 01	h m'n. sec. 2 11 39	

NCAMPM

Deter

Double altitu sun's lowe

Mea

Detern

Do

Tr.e

Deg. 42

RIVER.

of Poluris.

nometer.				
-				

Latitude.

. min. sec. 39 25

of Arcturus.

onometer.			
n.	sec.		
	08.0		
2	23.0		
	29.5		

Longitude.

ENCAMPMENT ON THE N. FORK OF PLATTE RIVER-DRIED MEAT CAMP.

Determination of longitude, July 25, 1842-ultitude of the sun.

OBSERVATIONS.

FIRST	SERIES.	SECOND	SERIES.
Double attitude of the sun's lower limb.	Time of chronometer	Double altitude of the sun's lower limb.	Time of chronometer.
Deg. min. scc. 48 24 00 48 10 50 47 49 50 47 24 40 47 02 00	h. min. scc. 7 16 26 0 7 17 01.0 7 17 58.5 7 19 07.0 7 20 09.0	Deg. min. sec. 46 42 40 46 27 40 46 11 50 45 55 40 45 37 45	h. min. sec. 7 21 01.4 7 21 45.5 7 22 27.0 7 21 11 6 7 24 02 0

Thermometer 87°.

RESULT OF CALCULATION.

Mean time.	Advance.	Longitude.
h. min. sec. 5 U7 44	h. min. sec. 2 12 35	D g. min. &c

Determination of latitude, July 25, 1842—altitude of Polaris.

OBSERVATIONS.

	Double altitude of Polaris.		Time	of chro	nometer.	
	Deg.	min.	sec.	h.	min.	erc.
	Deg. 84	18	20	11	12	32
	84	19	25	11	15	16
	81	20	40	11	16	31
•	84	21	25	11	17	55
	84	23	20	11	20	53

Tr.e altitule.	Mean time.	Latitude.
Deg. m n. sec. 42 09 35	h. mir. sec. 9 02 58	Deg. min. sec.

ENCAMPMENT ON THE N. FORK OF PLATTE RIVER-DRIED MEAT CAMP.

Determination of longitude, July 25, 1842—altitude of Arcturus.

ENCAMP:

Dete

Tru

OBSERVATIONS.

PIRST !	KILIES.	SECOND	SERIES.
Double altitude of Arcturus.	Time of chronometer.	Double altitude of Arc- turus.	Time of chronometer,
Deg. min. sec. 66 16 15 85 41 25 85 16 40	h. min. te:. 11 23 43 11 25 21 11 26 31	Deg. min. ser. 84 49 30 81 13 40 83 26 50	h. min. sec. 11 27 46 11 29 27 11 31 37

Thermometer 72°.5.

RESULT OF CALCULATION.

Mean time.	Advance.	Longitude.
h. min. sec. 9 14 48	h. min. s c. 2 12 36	

Determination of longitude, July 25, 1842—distance from the second limb of the moon to Jupiter.

OBSERVATIONS.

•	Time of ch	ronometer.	App	arent di	itance.
	h. 11	nin. sec.	Deg.	min.	sec.
	11	45 01	53	33	50
	11	47 20	58	34	59
	11	49 32	58	36	30
	11	50 55	53	37	40
	11 .	52 18	58	38	25

Index error = + 15 sec.

True distance.	Mean time at Greenwich.	Longitude of the place.
Deg. min. sec. 58 04 42	h. min. sec.	Deg. min. sec.

ED MEAT CAMP.

Time of chronemeter.

min. sec. 27 46 29 27 31 37

of Arcturus.

ERIES.

ENCAMPMENT ON THE NORTH FORK OF THE PLATTE RIVER, MOUTH OF DEER CREEK.

Determination of latitude, July 26, 1842-altitude of Polaris.

OBSERVATIONS.

Double	altitude o	f Polaris.		Time o	f chrono	meter.
Drg	. min.	8f C .		h.	min.	sec.
64	22	40	t t	11	14	27
84	25	00		11	15	36
* 84	27	10	1	11	19	06
84	27	00		11	20	10
+4	29	00	1	11	22	11
84	30	10		11	23	57
81	32	50		11	24	CG
84	34	20		11	29	23
84	31	50		11	30	39
81	37	00		11	33	32

Index error = + 15 sec.

RESULT OF CALCULATION.

True altitude.	Mean time.	Latitude.
Deg. min. sec. 42 14 16	h. min. sec. 9 10 02	Deg. min. sc. 42 52 21

Longitude.

11

e from the second

distance.

sec. 50 50

3 30 7 40 8 25

ngitude of the place.

oeg. min. sec.

ENCAMPMENT ON THE NORTH FORK OF THE PLATTE RIVER, MOUTH OF DEER CREEK.

Determination of longitude, July 26, 1842-altitude of the sun.

OBSERVATIONS.

Jouble s	ltitude of	the low	er limb of the sun.	Time	of chron	nometer.	
	Deg.	min.	src.	h.	min.	sec.	
	Deg. 46	4.7	45	7	21	03.0	
	46	31	40	7	21	45.5	
	Interru	pted by	clouds.	Interr	upted by	y clouds.	•
	45	37	15	7	21	14.5	
	4.5	22	10	7	21	56.6	
	45	01	10	7	25	54.0	
	44	37	30	7	27	00.0	

Thermometer 83°.

RESULT OF CALCULATION.

Mcan time.	Advance.	Longitude.			
h. min. sec. 5 03 54	h. min. sec. 2 13 33	D'g. m'n. scc.			

Determination of longitude, July 26, 1842-ultitude of Arcturus.

OBSERVATIONS.

FIRST SERIES.							BECONI	SERIES.	•		
Double Ar	altitu		Time of chronometer.			Double altitude of Arcturus.		Time of chronometer.			
Deg.	min. 29	sec.	h.	min. 36	86C.	Deg.	min.	sec. 30	h.	min.	sec. 16.5
79 79	f.9 34	10 25	11	38 33	12	73 78	52 32	00 30	11	41	17.0

Thermometer 71°.

RESULT OF CALCULATION.

Mean time.			Advanc	Longitude.		
h.	min.	e:. 06	h.	min.		
9	26	06	2	13	31	

ENCAMP.

Dele

Double alti

Deg. m 45 1

À.

Deter

Do

1

77....

Deg. 42 ver, mouth of

e of the sun.

nometer.

ser. 03.0

45.5 y clouds. 14.5

56 6

54.0 00.0

Longitude.

) g. min. sec. 106 43 15

de of Arcturus.

Time of chronometer.

SERIES.

h. min. sec. 11 40 16.5 11 41 17.0 11 42 11.0

Longitude.

ENCAMPMENT ON THE NORTH FORK OF PLATTE RIVER, UPPER CACHE CAMP.

Determination of longitude, July 28, 1842—altitude of the sun.

OBSERVATIONS.

PIRST SKUIRS.								SECOND S	ERILS	i.				
		of the	Time	e of chro	nometer.	Double sitting of the lower limb of the sun.			Time of chronomets					
Deg.	m'n.	sec.	h.	mio.	ser.	Deg.	шin.	src.	h.	min.	rec.			
45	12	5.5	7	25	21.5	43	46	20	7	29	17.7			
4.1	53	10	7	26	05.0	41	35	25	7	29	48.0			
41	43	35	7	26	36. 2	4:3	17	15	7	:51)	37.0			
41	30	20	7	27	175	4.1	05	05	7	31	11.0			
41	15	10	7	27	58 6 *	42	51	10	7	31	41.7			

Thermometer 80°.5.

Index error == + 12 sec.

RESULT OF CALCULATION.

Mean time.	Advance.	Longitudo.
h. min. sec. 5 13 27	h. min. sec. 2 15 09	Deg. min. sec.

Determination of latitude, July 28, 1842—attitude of Polaris.

OBSERVATIONS.

Double altitude of Polaris.		Time of	of chron	ometer.	
 Deg.	min.	avc.	٨.	min.	ter.
Deg. 84	31	30	11	21	10
84	82	45	11	25	45
81	35	10	11	27	55
+4	85	30	11	29	12
81	36	35	11	30	34
81	38	10	11	31	50
81	39	6.5	11	33	25
81	40	(4)	11	31	41
64	40	25	11	35	55
81	42	15	11	37	24

True altitude.		Mean time.			Latitule.			
Deg.	min. 17	ser. 51	A. 9	min. 15	sec. 69	Deg.	min. 50	ec. 54

ENCAMPMENT ON THE NORTH FORK OF PLATTE RIVER.

Determination of lutitude, July 29, 1842-altitude of Polaris.

OBSERVATIONS.

Double	Double altitude of Polaris.					Time of chronometer.				
Deg.	min.	Rc.			h.	min.	sec.			
8:1	53	10			11	05	CO			
83	57	10	1	-	11	07	47			
83	57	30			11	C9	10			
81	59	45			11	12	14			
84	00	40		i	11	14	16			
84	(1:3	10		1	11	16	00			
64	04	10		1	11	14	21			
81	0.5	00			11	20	05			
18	0.3	40			11	21	43			
81	68	10			11	2.1	05			

Thermometer 60°.

Index error = + 12 sec.

RESULT OF CALCULATION.

True altitude.		Mean time.				Latitude.		
Deg. min.	sec.	h. 8	min. 58	sec. 58	Deg.	min. 38	anc.	

Deter

Do

h.

Determ

Dot

Mear

m 4

E RIVER.

e of Poluris.

onometer.					
sec.					
CO					
47					
10					
14					
16					
00					
21					
05					
43					
05					

Latitude.

7.	min.	are.
	38	01

ENCAMPMENT ON THE NORTH FORK OF PLATTE RIVER.

Determination of longitude, July 29, 1842-altitude of a Aquila.

OBSERVATIONS.

Double alt	itude of	a Aquile.	Time	of chro	nometer.	
Deg.	min.	##C.	h.	min.	sec.	,
Deg.	29	00	10	47	19.0	
82	04	50	10	49	11.0	
82	35	30	10	6.0	50.5	
						•

RESULT OF CALCULATION.

M	lean tin	ıc.		Advanc	ee.	I.o	ngitude.	
<i>አ.</i>	min. 33	sec. 13	h.	min.	sec. 51	Deg.	min.	arc. 06

Determination of longitude, July 29, 1842—altitude of Arcturus.

OBSERVATIONS.

Double altitude of A	rcturus.	Time	of chron	ometer.
Deg. min.	sec.	h.	min.	acc.
91 57	20	10	5.5	42.0
91 17	50	10	57	33.7
90 44	10	,10	59	.05.0

Mean time.	Advance.	\$ Longitude.
h. min. sec. 8 41 30	h. min. sec. 2 15 57	ħ,

GOAT ISLAND, &c.

Favorable weather enabled as to ... erve here an occultation of a Arietis, which occurred at the moon's bright limb, at 0% 05' 40" of the 31st of July, (civil time.) In order that it might be calculated with the advantage of correspondent observations, and the correction of the errors of the tables, the observation was sent to Mr. S. C. Walker, at Philadelphia. The following is the result from Mr. Walker's computation, without any correction for errors of the tables.

July 30, 1842—astronomical time.

	t	d'	a	ь	C
_			~~	~~	~~
Im Arietis 12	h. 5' 40" -	7h. 10' 32".01 +	-1.896 +	1.611	- 2.488.

By the estimated difference of longitude, thirty-two seconds, (32",) the lunar distance observed at the mouth of the Sweet Water on the 23d of August, is referred to this place, for the Longitude of which we have adopted the mean from chronometer, lunar distance, and occultation, resulting as follows:

		h.	niin.	sec.
Longitude of Goat island, by lunar distance	-	= 7	10	07.91
Longitude of Goat island, by chronometer	•	= 7	10	51 66
Longitude of Goat island, by occultation	-	= 7	10	32.01

Some of the observations made at this place were lost in the accident in the Platte river on the 24th of August.

Mean longitude of Goat island

Detern

EN

Doubl

Det

.

Dete

10 30.53

,

ENCAMPMENT ON GOAT ISLAND, N. FORK OF THE PLATTE RIVER.

Determination of latitude, July 30, 1842—altitude of the sun in the meridian.

Double altitude of the sun's lower limb.	True central altitude.	Latitude.
Deg. min. sec.	Deg. min. sec. 65 56 52	Deg. min. sec. 42 33 27

Index error = + 12 sec.

Determination of longitude, July 31, 1842—altitude of a Aquilæ. OBSERVATIONS.

Double	altitude of	a Aquilm.	Time	of chro	nometer.
D g	. min.	sec. 50	h.	$m^{i}n$.	sec.
99	51	50	3	Oι	02
99	09	30	3	04	02
98	45	50	3	05	42

RESULT OF CALCULATION.

Mean time.	· Advance.	Longitude.
h. min. sec. 0 46 59	h. min. sec. 2 16 36	

Determination of longitude, July 31, 1842—altitude of a Aurigæ. OBSERVATIONS.

Double alt	itude of	a Aurigæ.		Time	of chron	ometer.
Deg.	min. 3s	sec.		h.	min.	sec.
Deg. 48	38	sec. 20	1	4	13	40

RESULT OF CALCULATION.

Mean time.	Advance.	Longitude.
h. min. sec. 1 57 09	h. min. sec. 2 16 31	

Itation of Arietis, 40" of the 31st of 70th the advantage errors of the tables, delphia. The folithout any correc-

seconds, (32",) the nter on the 23d of f which we have nd occultation, re-

h. min. sec.
7 10 07.91
= 7 10 51 66
= 7 10 32.01
= 7 10 30.53

t in the accident in

ENCAMPMENT ON THE SWEET WATER RIVER, ONE MILE BELOW ROCK INDEPENDENCE.

Determination of latitude, August 1, 1812—altitude of Polaris. OBSERVATIONS.

Dete

Tr

Deg.

Deter

1

Double	altitude	of Polaris.	Time	of chror	ometer
Deg.	min.	sec.	h.	min.	sec.
84	04	20	11	29	33
81	0.5	50	11	31	12
84	05	00	1 11	32	15
84	07	50	11	33	42
84	09	00	11	35	20
84	10	00	11	36	37
84	11	40	11	38	18
84	13	00	11	39	38
84	13	10	11	40	48
84	14	00	11	42	14

Thermometer 47°.

RESULT OF CALCULATION.

Tru	e altitud	0.		Mean ti	me.	L	atitude.	
Deg.	min. 03	sec. 51	h. 9	min. 18	sec. 40	Deg. 42	min. 29	sec. 56

Index error = + 12 sec.

Determination of longitude, August 1, 1842—altitude of Arcturus. OBSERVATIONS.

FIRST SERIES.						SECOND E	ERIES				
Double :	altitude turus.	of Arc-	Time o	of chron	ometer.	Double	altitude turus.	of Arc-	Time	of chro	nometer
	min.		h.	min.	sec.	Deg.	min.	sec.	h.	min.	sec.
66	41	00	11	54	55.0	64	00	ρo	12	02	10.0
66	16	20	11	56	03.0	63	22	50	12	03	52.0
65	50	30	11	57	10.0	62	46	30	12	05	296
65	24	10	11	58	19.5	62	14	10	12	06	57.0
64	49	20	11	59	55.5	61	48	50	12	08	06.0

Mean tim	в.		Advan	cc.	L	ongitude	•
h. min.	sec.	h.	min.	sec.	Deg.	min.	sec.
9 44	00	2	17	18	107	55	00

BELOW ROCK

e of Polaris.

ometer.

33

12 15

20

37 18

38

48

Latitude.

min. sec. 56

of Arcturus.

RIES.

Time of chronometer.

min. 12 02 10.0

12 03 52.0 12 05 29 6

57.0 12 06

06.0

ongitude.

min. sec.

00 55

ENCAMPMENT ON THE SWEET WATER RIVER.

Determination of latitude, August 5, 1812-altitude of Polaris.

OBSERVATIONS.

	ometer.	of chron	Time	f Polaris.	titude of	Double al
- go di	sec.	min.	h.	sec.	min.	Deg.
	55	18	5	30	00	Deg. 88
	1.3	23	6	20	03	68
	39	23	5	00	02	88
	01	26	5	40	02	88
	32	27	5	30	03	88

Thermometer 57°.

Index error - + 25 sec.

RESULT OF CALCULATION.

True altitude.	Mean time.	Latitude.
Deg. min. sec. 44 00 35	h. min. sec.	Deg. min. sec. 42 32 31

Determination of longitude, August 5, 1842-altitude of a Lyræ.

OBSERVATIONS.

Double a	titude o	fa Lyree.	Time	e of chro	nometer.
Deg.	min.	sec.	h.	m'n.	rec.
Deg. 67	38	30	5	04	26.0
66	58	40	5	06	21.5
66	35	30	5	07	32.0

Sky very misty. - Observation indifferent.

Mean time.	Advance.	Longitude.
h. min. sec. 2 45 14	h. min. sec. 2 20 53	- •
2 45 14	2 20 53	

ENCAMPMENT ON THE SWEET WATER RIVER.

Determination of longitude, August 7, 1842-attitude of Arcturus.

De

Double sun's

Deter

Double alt

OBSERVATIONS.

Double altitude of Arctu us.		Time o	of chrone	meter.	
Deg.	min.	sec.	h.	min.	arc.
51	46	20	12	19	0.5
50	48	30	12	20	56
49.	51	30	12	23	64

Index error = + 25 sec.

RESULT OF CALCULATION.

Mean time.	Advance.	Longitude.
h. min. sec.	h. min. sec.	Deg. min. sec.
9 57 01	2 23 59	109 51 29

Determination of latitude, August 7, 1842-altitude of Polaris.

OBSERVATIONS.

Double al	Double sititude of Polaris.		Time	of chrone	ometer.
 Drg.	min.	sec.	h.	nin.	εe:.
<i>D</i> ·g. 84	min. 59	25	12	30	:8
85	00	00	12	32	19
85	01	20	12	33	25
85	02	30	12	34	57
8.5	03	20	12	36	21
85	05	00	12	37	48

Thermometer 36°.

True altitude.	Mean time.	Latitude.
Deg. min. sec. 42 30 18	h. min. sec.	Deg. min. sec. 42 27 15

ENCAMPMENT ON LITTLE SANDY CREEK.

Determination of longitude, August 8, 1842—altitude of the sun. OBSERVATIONS.

	FIRST SKRIES.							SECOND	SERIE	в.	
	altitude s lower l		Time	e of chro	nometer.	Double sun's	eltitude lower l		Time	of chro	nometer
Drg.	min.	sec.	h.	min.	8¢£.	Deg.	min.	sec.	h.	min.	sec.
Drg. 44	51	50	7	24	45.5	43	29	30	7	28	26.5
44	33	00	7	25	34.0	43	16	50	7	29	01.0
44	16	50	7	26	18.0	43	06	30	7	29	29.4
41	04	00	7	26	53.5	42	52	25	7	30	06.5
43	50	. 50	7	27	29.0	42	33	10	7	30	47.0

Thermometer 63°.

Index error = + 25 sec.

RESULT OF CALCULATION.

Mean time.		A	Advance.			Longitude.		
h .	min.	sec.	h.	min.	sec.	Deg.	min.	sec.
5	03	23	2	24	30	110	07	46

Determination of longitude, August 8, 1842—altitude of Arcturus.

OBSERVATIONS.

	FIRST SERIES.						SECOND SERIES.					
Double a	ltitude c turus.	of Are-	Time	of chron	ometer.	Double	altitude turus.	of Arc-	Time	of chron	ometer	
Deg.	min.	sec.	h.	min.	sec.	Deg.	min.	sec.	h.	min.	sec.	
77	19 39	05 40	11	05 07	38 31	75 75	21 00	30 40	11 11	11	03 58	
76	09	30	ii	08	49	74	39	25	ii	12	53	

Thermometer 45°.

RESULT OF CALCULATION.

Mean time.				Advance	Longitude.	
À.	min.	86C.	h.	min.	sec.	
8	45	07	2	24	31	

R.

of Arcturus.

ometer.

src.

56 64

Longitude.

g. min.

9 51 29

de of Polaris.

ronometer.

n. ser. 0 :8 2 19

3 25 4 57 6 21

7 48

Lstitude.

eg. min. arc.

ENCAMPMENT ON LITTLE SANDY CREEK.

Determination of latitude, August 8, 1842-altitude of Polaris.

OBSERVATIONS.

Double altitude of Polaris.			Time of chronometer.				
Deg.	min.	sec.	h.	min.	sec.		
Deg. 83	38	40	10	41	26		
83	41	20	10	41	41		
83	42	30	-10	47	10		
83	45	20	10	49	48		
83	40	00	10	51	16		
83	48	30	10	54	33		
83	50	20	10	56	14		
83	50	40	. 10	58	08		
83	52	20	. 10	59	51		
83	53	25	11	01	08		

RESULT OF CALCULATION.

True altitude.	Mean time.	Latitude.
Deg. min. sec. 41 52 50	h. min. sec.	Deg. min. sec 42 27 34
41 52 50	8 27 54	42 27 34

Det

7

42

Deteri

Double altit

....

À.

ENCAMPMENT ON THE FIRST NEW FORK.

Determination of latitude, August 9, 1812—altitude of Polaris.

of Polaris.

meter.

Latitude.

min. 27

OBSERVATIONS.

Double al	titude of	Polaris.	Time of chronometer.				
Deg.	min.	rec.	h.	ni'n.	ser.		
84	32	30	11	10	13		
84	34	40	11	12	19		
81	35	30	11	13	45		
84	3.5	60	11	14	57		
81	37	30	' 11	16	13		
84	34	0.0	11	17	22		
81	39	10 .	11	19	60		
84	40	00	11	20	34		
84	40	50	31	21	53		
84	42	30	11	23	29		

Index error = + 25 sec.

RESULT OF CALCULATION.

True altitude.	Mean time.	Latitude.
Deg. min. sec.	h. min. sec.	Deg. min. sec.
42 18 12	8 51 00	42 42 46

Determination of longitude, August 9, 1842—ultitude of Arcturus. OBSERVATIONS.

				First series.							
uble	altitude turus.	of Arc-	Time o	of chrone	ometer.	Double	altitude turus.	of Arc-	Time	of chron	nometer.
Deg.	min.	sec.	h.	min.	8ec.	Deg.	min.	sec.	h.	min.	sec. 54.0
68 67	02 27	25 00	11 11	28 29	04 41	65 65	56 14	15 00	11 11	33 35	48.0 40.5
88 88	33 02	40 25	11	26 28	37 04	66 65	37 56	35 15	11 11		31 33

Thermometer 44°.

Mean time	Advance.	Longitude.
	ce. h. min. sec. 5 2 26 42	Deg. min. sec.

ENCAMPMENT AT MOUNTAIN LAKE, 7,200 FEET ABOVE THE LEVEL OF THE GULF OF MEXICO.

Determination of latitude, August 10, 1842-altitude of Polaris.

OBSERVATIONS.

Double a	ltitude o	f Polaris.	Time	Time of chronometer.				
Deg.	min.	sec.	h.	min.	sec.			
81	55	20	11	15	55			
81	53	50	11	17	00			
81	57	30 '	11	18	28			
61	58	00	1 11	19	56			

Index error = - 12 sec.

RESULT OF CALCULATION.

True altitude.	Mean time.	Latitude.
D g. min. sec.	h. min. sec.	Deg. min. sec.
42 27 25	8 51 42	42 50 08

ENCAMI

Dete

Tes

Deg.

E LEVEL OF

of Polaris.

ieter.

atitude.

sec. 08 $m^i n$. 50

ENCAMPMENT AT MOUNTAIN LAKE, 7,200 FEET ABOVE THE LEVEL OF THE GULF OF MEXICO.

Determination of latitude, August 11, 1812-altitude of Polaris.

OBSERVATIONS.

Double altitude of Polaris.				Time of chronometer.			
D a	mio.	8' C.			h.*	mi .	
D g. 84	43	20		. 1	-		erc.
				1	10	1.6	56
81	44	2.)	w	- 1	10	68	32
81	46	10		1	11	0.0	3433
64	415	30			11	01	:8 -
84	48	30		1	11	63	37
84	49	30			11	64	4:1
R L	49	50			31	05	52
P4	11	10			11	07	01
+4	54	00			11	03	21
64	52	50			11	0.)	24

Thermometer 54°.

Index error - 12 sec.

True altitudo.	Mean time	Latitude.
Deg. min. sec.	h. min. sec.	D g. min. sec.
42 23 19	8 37 54	42 49 55

INCAMPMENT AT MOUNTAIN LAKE, 7,200 FEET ABOVE THE LEVEL OF THE GULF OF MEXICO.

Determination of longitude, August 11, 1842-ultitude of the sun.

OBSERVATIONS.

finst beries.							SECOND	SERIES	÷.		
Double altitude of the lower limb of the sun.		iometer.		altitude imb of t	of the	Time	of chron	iometer			
Deg.	min.	sec.	h.	min.	81 C.	Deg.	min.	scc.	h.	min.	sec.
41	04	(.0	9	36	16.5	45	23	00	9	39	53 0
44	15	30	9	36	47.6	4.5	33	10	9	40	20.4
44	30	15	9	37	2 0	45	42	40	9	40	46.0
41	46	30	9	38	12.3	45	51	15	9	41	09.0
45	00	40	9	33	51.0	46	63	45	9	41	43.3

RESULT OF CALCULATION.

Mean time.	Advance.	Longitude.
h. min. sec. 7 13 19	h. min. sec. 2 25 49	Deg. min. eec.

During my absence from this place, and between the 12th and 16th, the chronometer stopped.

ENCAM

Dete.

Double al sun's lo

Double alti

Deg. 120 HE LEVEL OF

of the sun.

ES.

me of chronometer.

. min. sec. 39 53 0 40 20.4 46.0 41 09.0 41 43.3

ongitude.

min. sec. 37 25

th and 16th, the

ENCAMPMENT AT MOUNTAIN LAKE, 7,200 FEET ABOVE THE LEVEL OF THE GULF OF MEXICO.

Determination of longitude, August 17, 1842-altitude of the sun.

OBSERVATIONS.

first akries.							SECOND	SERIES.	,		
Double altitude of the sun's lower limb.			Time of chronometer.			Double altitude of the sun's lower limb.			Time o	of chron	ometer.
Deg.	min.	sec.	h.	min.	sec.	Deg.	min.	sec.	h.	min.	sec.
40	02 20	15	5	54	48.0	41	46	50	5	59	31.4
		00		55	36.3	42	01	20	6	00	12.0
40	35	15	5	56	17.0	42	18	05	6	00	57.7
40	48	35	5	56	54.0	42	38	20	6	01	53.0
41	17	20	5	58	10.5	42	50	15	6	02	26.3

Thermometer 64°.

Index error = - 32 sec.

RESULT OF CALCULATION.

Mean time.	Retard.	Longitude.

August, 17, 1842—altitude of the sun in the meridian.

OBSERVATIONS.

Double altitude of the sun's lower limb.	True central altitude.	Latitude.		
Deg. min. sec. 120 38 15	Deg. min. sec. 60 34 22	Deg. min. sec. 42 49 24		

ENCAMPMENT ON THE SWEET WATER RIVER.

Determination of latitude, August 19, 1842-altitude of Polaris.

OBSERVATIONS.

Double a	ltitude o	Polaris.	Timo	of chron	ometer.
Deg.	min.	sec.	h.	min.	scc.
83	55	30	6	54	33 .
83	56	50	6	56	06
83	58	20	6	58	02
84	00	00	7	00	09
81	02	10	7	02	28

Double

Index error = - 36 sec.

RESULT OF CALCULATION.

Truc altitude.	Mean time.	Latitude.
Deg. min. sec.	h. min. sec.	Deg. min. sec.
41 58 07	8 12 41	42 22 22

Determination of time, August 19, 1842-altitude of Arcturus.

OBSERVATIONS.

FIRST SERIES.							s	ECOND 1	SERIES.		
Double altitude of 'Arcturus. Time of chronometer.				Double a	ltitude (turus.	of Are-	Time	of chron	ometer.		
Deg. 66 65 65	min. 51 33 01	sec. 10 35 40	h. 7 7	min. 12 15 16	sec. 03.5 30.0 57.5	Deg. 64 63 63	min. 15 39 15	sec. 10 25 50	h. 7 7 7	min. 19 20 21	sec. 03.0 37.5 41.0

Mean time.	Retsrd.	Longitude.
h. min. sec. 8 32 05	h. min. sec. 1	

ER. de of Polaris.

ron	omete	r.	
Nov-1/17144			
ı.	80C.		
	33		
	06		
3	02		
	09		
	28		

Deg. min. sec. 42 22 22

le of Arcturus.

Latitude.

8	BERIES.
	Time of chronometer.

h.	min.	sec.
7	19	03.0
7	20	37.5
7	21	41.0

Longitude.

ENCAMPMENT ON THE SWEET WATER RIVER. Determination of time, August 20, 1842—altitude of Arctunus. OBSERVATIONS.

	FIRST S	ERIES.				SECOND S	BERIES.				
Double altitude of Arcturus.		Time	of chro	nometer.	Double a	altitudo turus.		Time of chronometer.			
Deg. 53 52 51 50 49	min. 58 19 17 36 53	sec. 00 20 40 30 40	h. 7 7 7 7 7 7	min. 40 45 47 49 51	sec. 46.0 13.0 59.0 51.5 57.0	Deg. 48 48 47 47 46	min. 59 29 47 17	50 50 00 30	h. 7 7 7 7 8	min. 54 55 57 58 02	sec. 15.0 38.5 34.0 52.6 02.0

Index error = - 40 sec.

RESULT OF CALCULATION.

Mean time.	Retard.	Longitude.
h. min. sec. 9 09 02	h. min. sec. 1 16 88	The second secon

Determination of latitude, August 20, 1842—altitude of Polaris. OBSERVATIONS.

Double :	altitude	of Polaris.	Time of chronometer.						
Deg.	min.	sec.	h.	min.	sec.				
85	26	00	8	17	06				
85	26	30	8	18	52				
85	27	55	8	20	47				
85	31	40	8	24	56				
85	32	00	8	26	32				
85	33	55	8	27	50				
85	34	40	8	29	18				
85	36	15	8	31	19				
85	37	30	8	32	44				
85	38	50	8	34	39				

True altitude.	Mean time.	Latitude.		
Deg. min. sec.	h. min. sec. 9 43 02	Deg. min. sec 42 31 46		

ENCAMPMENT ON THE BIG BLUE RIVER.

Determination of longitude, June 21, 1842-altitude of the sun.

ENCAMPI

Deter

Tru

OBSERVATIONS.

FIRST SERIES.							SECOND SERIES.					
Double altitude of the lower limb of the sun.		Time of chronometer.				Double altitude of the lower limb of the sun.			Time of chronometer.			
Deg.	min.	sec.		h. 8	min. 20	sec. 15.0	Deg.	min. 44	sec. 30	h. 8	min. 24	sec. 29.5
42	36	40		8	21	27.0	43	58	00	8	25	03.3
42	51	10		8	22	04.5	44	12	45	8	25	44.3
43	08	40		8	22	54.0	44	29	10	8	26	27.0
43	26	30		Q	23	40.0	44	46	00	8	27	12.0

Index error = - 42 sec.

RESULT OF CALCULATION.

Mean time.	Advance.	Longitude.		
h. min. sec.	h. min. sec.	Deg. min. sec.		
6 40 27	1 43 28	97 06 58		

NOON HALT ON THE SWEET WATER RIVER.

Determination of latitude, August 22, 1842—altitude of the sun in the meridian.

OBSERVATIONS.

Double altitude of the sun's lower limb.	. True central altitude.	Latitude.		
Deg. min. sec.	Deg. min. sec. 59 19 10	Deg. min. sec. 42 26 16		

Index error - 40 sec.

ENCAMPMENT ON THE SWEET WATER RIVER, AT ROCK INDEPENDENCE. Determination of latitude, August 22, 1842-altitude of Polaris.

OBSERVATIONS.

Double a	ltitude o	f Polaris.	Time of chrometer.					
Deg.	min.	sec.	h.	min.	sec.			
Deg.	19	30	6	47	37			
84	20	50	6	50	15			
84	22	10	6	51	37			
84	23	30	6	52	50			
84	24	15	6	54	40			
84	25	40	6	56	34			
84	27	45	6	57	49			
84	28	40	8	59	15			
84	29	10	7	00	24			
84	30	10	7	01	41			

RESULT OF CALCULATION.

True altitude.	Mean time.	Latitude.			
Deg. min. sec.	h. min. scc.	Deg. min. sec.			
42 11 30	8 16 33	42 29 36			

f the sun.

me of chronometer.

h. 88888 min. sec. 29.5 03.3 24 25

44.3 25 27.0 12.0

ongitude.

min.sec. 06

the sun in the

Latitude.

min. 26 sec. 16 ENCAMPMENT ON THE SWEET WATER RIVER, AT ROCK INDEPENDENCE.

ENCAME

Double all

Deter

Tru

Deg.

De

Determination of time, August 22, 1842-altitude of Arcturus.

OBSERVATIONS.

	ERIES.			SECOND SERIES.							
Double a	titude turus.	of Arc-	Time	of chro	nometer.	Double A	altitu returus	ide of	Time	of chro	nometer
Deg.	min.	sec.	h.	min.	sec.	Deg.	min.	sec.	h.	min.	sec.
61	32	50	7	07	42.0	58	06	10	7	17	00.0
60	58	25	7	09	14.6	57	22	00	7	18	59.5
60	28	20	7	10	35.0	56	48	50	7	20	30.0
59	45	50	7	12	30.5	55	47	40	7	23	15.0
59	17	00	7	13	49.5	55	18	30	7	24	34.3

Index error - 22 sec.

RESULT OF CALCULATION.

Mean time.	Retard.	Longitude.
h. min. sec. 8 37 06	h. min. sec. 1 21 17	

Determination of t.me, August 23, 1842-altitude of the sun.

OBSERVATIONS.

PIRST SERIES.					SECOND SERIES.						
Double altitude of the lewer limb of the sun.		Time of chronometer.			Double altitude of the lower limb of the san.			Time of chronometer			
Deg.	min.	sec.	h.	min.	sec.	Deg.	min.	sec.	h.	min.	sec.
Deg. 32	18	35	5	28	06.0	33	35	50	5	31	36.0
32	34	10	5	28	48.7	33	48	35	5	32	10.0
32	40	30	5	29	33.0	33	58	25	5	32	37.0
33	00	30	5	30	00 0	34	08	30	5	33	05.0
33	15	20	5	30	40.0	34	35	30	5	34	18.5

DEPENDENCE.

Arcturus.

ne of chronometer.

h. min. sec. 7 17 00.0 7 18 59.5 7 20 30.0 7 23 15.0 7 24 34.3

Longitude.

of the sun.

RIES.

Time of chronometer.

h. min. sec. 5 31 36.0 5 32 10.0 5 32 37.0 5 33 05.0 5 34 18.5

ENCAMPMENT ON THE NORTH FORK OF PLATTE RIVER, MOUTH OF SWEET WATER RIVER.

Determination of time, August 23, 1842-altitude of the sun.

OBSERVATIONS.

		FIRST S	ERIES.					SECOND 8	ERIES.		
	altitude lower	e of the limb.	Time o	of chron	ometer.		ltitude lower		Time	of chro	nometer
Deg.	min.	sec.	h.	min.	sec.	Deg.	min.	sec.	h.	min.	sec.
44	21	05	3	19	43.0	43	01	30	3	23	17.4
43	55	50	3	20	51.5	42	52	10	3	23	43.4
43	43	30	3	21	23.3	42	39	55	3	24	17.5
43	30	50	3	21	58.5	42	27	30	3	24	50.3
43	17	30	3	22	35.0	42	13	50	3	25	27.4

Index error = - 22 sec.

RESULT OF CALCULATION.

Mean time.	Retard.	Longitude.
h. min. sec. 4 45 24	h. min. sec. l 22 35	

Determination of latitude, August 23, 1842—altitude of Polaris. OBSERVATIONS.

Double altitude of Polaris.		Time of chronometer.				
	Deg.	min.	sec.	h.	min.	sec.
	84	20	00	6	49	55
	84	21	30	6	52	20
	84	22	15	6	53	04
	84	24	20	6	55	14
	84	25	20	6	56	32
	84	26	30	6	57	56
	84	28	10	. 6	59	~8
	84	28	. 25	7	00	59
	84	30	20	7	02	29
	84	31	10	7	04	13

True a	altitude.		Mean ti	me.	1	Latitude		•
Deg. n	nin. sec. 12 50	h. 8	min. 22	sec. 08	Deg. 42	min. 27	sec. 18	The state of the s

ENCAMPMENT ON THE NORTH FORK OF PLATTE RIVER, MOUTH OF SWEET WATER RIVER.

Determination of longitude, August 23, 1842—distance from the second limb of the moon to Jupiter. (With the circle.)

OBSERVATIONS.

Time	of chron	nometer.	Apparent distance.			•
h.	min.	sec.	Deg.	min.	sec.	
7	43	17	_			
7	52	54		•		
7	56	33				
8	01	58				
8	05	43				
8	11	25				
8	14	35				
8	20.	50				
8	24	22				
8	29	20	816	59	10	

RESULT OF CALCULATION.

True distance.		Mean time at Greenwich.		Longitude.			
Deg. min 81 10	. sec. 38	h. 16	min. 41	sec. 21	Deg. 107	min. 43	sec.

NOON HALT ON HORSESHOE CREEK.

Determination of latitude, August 30, 1842—altitude of the sun in the meridian.

OBSERVATIONS.

Double altitude of the sun's lower limb.	True central altitude.	Latitude.
Deg. mir. sec.	Deg. min. sec. 56 33 57	Deg. min. sec. 42 24 24

Index error = - 1 min. 30 sec.

ENC Deter

Double

ENCAM

Dete

Double

D:

UTH OF SWEET

from the second cle.)

stance.

Sec.

10

Longitude.

min. sec.

of the sun in the

Latitude.

min. sec. 24 24

ENCAMPMENT ON THE LEFT BANK OF THE N. FORK OF PLATTE RIVER.

Determination of latitude, September 4, 1842--altitude of a Aquilx in the meridian.

OBSERVATIONS.

Double altitude of a Aquilæ.	True altitude.	Latitude.
Deg. min. sec.	Deg. min. sec. 56 32 56	Deg. min. sec. 41 54 38

Index error = - 1 min. 30 sec.

ENCAMPMENT ON THE RIGHT BANK OF THE N. FORK OF PLATTE RIVER, FIVE MILES ABOVE CHIMNEY ROCK.

Determination of latitude, September 5, 1842-altitude of Polaris.

OBSERVATIONS.

Double altitude of Polaris.	Time of chronometer.				
Deg. min. sec.	h. min. sec.				
Deg. min. sec. 84 12 00 84 14 50	11 07 03				
84 14 50	11 10 43				
84. 17. 20	11 12. 55				
84 18 50	11 16 39				
84 21 50	11 20 50				

Index error = - 1 min. 30 sec.

September 5, 1842—altitude of a Aquilæ in the meridian.

OBSERVATIONS.

Double altitude of a Aquilæ.	True central altitude.	Latitude.		
Deg. min. sec.	Deg. min. sec. 56 44 00	Deg. min. sec.		

ENCAMPMENT ON THE RIGHT BANK OF THE N. FORK OF PLATTE RIVER, MOUTH OF ASH CREEK.

Determination of latitude, September 8, 1842-altitude of Polaris.

OBSERVATIONS.

Double al	Double altitude of Polaris.		Time	of chrone	ometer.
Deg.	min.	sec.	h.	min.	sec.
83	42	00	11	16	29
83	41	10	11	18	59
83	44	50	11	21	07
83	45	30	11	23	20
83	46	50	11	24	57
83	48	10	11	26	56
83	49	50	11	28	30
83	50	00	11	30	11
83	51	40	11	31	41
. 83	53	40	11	33	28

Thermometer 70°.3.

Index error = - 1 min. 32 sec.

RESULT OF CALCULATION.

True altitude.	Mean time.	Latitude.	
Deg. min. sec. 41 50 57	h. min. sec. 9 19 51	Deg. min. sec.	

September 8, 1842—allitude of a Aquilæ in the meridian.

OBSERVATIONS.

Double altitude of	Aquilæ.	True central altitude. Latitude.			True central altitude. Latitude			
Deg. min. 114 25	sec. 10	Deg. 57	min. 11	sec. 15	Deg.	min. 16	sec. 19	

ENCAM

Dete

Deg 41

Double all

.....

107

LATTE RIVER,

of Polaris.

meter.	٠
sec.	
29	
59	
07	
20	
57	
56	
30	
11	

Latitude.

min. sec. 18 19

ieridian.

Latitude.

min. sec. 16 19

ENCAMPMENT ON THE NORTH FORK OF PLATTE RIVER—LOWER CACHE CAMP.

Determination of latitude, September 9, 1842—altitude of Polaris.

OBSERVATIONS.

Double altitude of Polaris.		Time of chronometer.				
Deg.	min.	sec.	h.	min.	sec.	
Deg. 83	36	55	11	13	52	
83	38	10	11	16	39	
83	40	20	11	20	01	
83	43	20	11	23	13	
83	46	25	11	27	33	

Index error = - 1 min. 32 sec.

RESULT OF CALCULATION.

True altitude.	Mean time.	Latitude.		
Deg. min. sec. 41 48 40	h. min. sec. 9 17 42	Deg. min. sec.		

September 9, 1842—altitude of the sun in the meridian.

OBSERVATIONS.

Double altitude of the sun's lower limb.	True central altitude.	Latitude.
Deg. min. c. 107 36 00	Deg. min. sec. 54 02 37	Deg. min. sec. 41 14 17

Thermometer 94°.

ENCAMPMENT AT THE JUNCTION OF THE NORTH AND SOUTH FORKS OF THE PLATTE, 2,700 FEET ABOVE THE GULF OF MEXICO.

Determination of latitude, September 12, 1842—altitude of a Aquilæ in the meridian.

OBSERVATIONS.

Double altitude of a Aquilæ.	True central altitude.	Latitude.		
Deg. min. sec.	Deg. min. sec.	Deg. min. sec.		
114 48 50	57 23 09	41 04 26		

Index error = - 1 min. 20 sec.

Determination of latitude, September 13, 1842—altitude of the sun in the meridian.

Double altitude of the sun's lower limb.	True central altitude.	Latitude.		
Deg. min. sec. 104 51 25	Deg. min: sec. 52 40 22	Deg. min. sec.		

Thermometer 70°.

BNCAM

Dete

Double

Deter

Bouble altit

M

h. 1

TH FORKS OF

of a Aquilæ in

min. sec. 04 26

Latitude.

of the sun in

Latitude.

min. sec. 05 07 ENCAMPMENT AT THE JUNCTION OF THE NORTH AND SOUTH FORKS OF THE PLATTE, 2,700 FEET ABOVE THE GULF OF MEXICO.

Determination of latitude, September 13, 1842—altitude of the sun.

OBSERVATIONS.

ible altitude of	the lowe	r limb of the sun.	Time	of chror	ometer.	
Deg.	min.	sec.	h.	min.	sec.	
104	42	20	1	46	17	
104	45	25	1	48	16	
104	49	00	. 1	51	13	
104	50	10	1	53	22	
104	50	35	1	54	40	
104	51	25	1	56	37	*
104	51	10	1	58	49	
104	: 50	20	1	59	อ้อั	
104	49	45	2	01	03	Ť
104	48	20	2	02	35	
104	47	28	2	03	17	
104	45	00	2	05	16	
104	43	50	2	06	02	
104	43	05	2	06	50	
104	41	45	2	07	29	

Determination of time, September 14, 1842—altitude of the sun.

OBSERVATIONS.

FIRST SERIES.							SECOND	SERIES.				
Double a	ltitude lower l		Time of chronometer.			Double altitude of the sun's lower limb.			Time of chronometer			
Deg.	min. 23	sec. 10	h. 6	min. 26	sec. 22.5	Deg.	min.	sec. 20	h.	min. 29	sec. 40.4	
37	04	10	6	27	14.3	35	57	05	6	30	18.5	
36	50	30	. 6	27	53.5	35	43	40	6	30	56.0	
36	36	40	6	28	30.5	ii						
36	22	30	6	29	08.3	ii	Inte	rrupted	by clou	ds.		

Thermometer 60°.

Mean time.	Advance.	Longitude.
h. min. sec. 4 28 40	h. min. sec. 2 00 24	

NOON HALT ON THE LEFT BANK OF THE PLATTE.

Determination of latitude, September 16, 1842—allitude of the syn in the meridian.

Deter

Double

OBSERVATIONS.

Double altitude of the sun's lower limb.			True central altitude.				Latitude.		
Deg.	min.	sec.	Deg.	min.	sec.	Deg.	min.	sec.	
192	54	15	51	41	44		51	31	

Index error = - 1 min. 17 sec.

ENCAMPMENT ON THE LEFT BANK OF PLATTE RIVER.

Determination of latitude, September 16, 1842-altitude of Polaris.

OBSERVATIONS.

Double altitude of Polaris.		f Polaris.	Time of chronometer.		
-					£,
Deg.	min.	sec.	h.	min.	sec.
83	08	10	11	04	35
83	10	40	11	07	41
83	12	25	11	10	44
83	14	35	11	12	50
83	15	40	11	14	41
83	17	15	11	16	21
83	17	30	11	18	04
83	19	40	11	20	26
83	21	40	11	24	07!
83	23	35	11	26	38

Index error = - 1 min. 17 sec.

True altitude.	Mean time.	Latitude.		
Deg. min. sec.	h. min. sec.	Deg. min. sec.		
41 36 23	9 16 55	40 52 34		

ATTE.

of the sun in the

I	Latitude	
g.	min. 51	sec. 31
e R	IVER.	

tude of Polaris.

in. sec. 4 35 17 41 0 44 2 50 4 41 16 21	
4 35 7 41 0 44 2 50 4 41 16 21	
7 41 0 44 2 50 4 41 16 21	
0 44 2 50 4 41 16 21	
2 50 14 41 16 21	
4 41 16 21	
16 21	
16 21	
18 04	
24 07	-
20 26 24 07 26 38	•
	_

Latitude.

		•
Deg.	mi n. 5 2	sec. 34

ENCAMPMENT ON THE LEFT BANK OF PLATTE RIVER.

Determination of longitude, September 16, 1842-altitude of Arcturus.

OBSERVATIONS.

. FIRST SERIES.							SECOND	SEULES.			
	altitude turus.	of Arc-	Time o	of chro	nometer.	Double	altitude turus.	of Arc-	Time	of chro	nometer
Deg.	min. 59	sec.	h.	min. 17	sec. 24.5	11	min. 55		h.	min.	sec.
49	08	40	9	22	18.3	46		50 15	9	28 30	12.2 35 0
47	57	40	9	25	26.5	45	10	20	9	32	51.5

1	Mean tim	c.		Advance) .	Longitude.
<i>ћ.</i> 7	min. 27	sec. 27	h. 1	min. 58	sec. 41	

ENCAMPMENT ON THE LEFT BANK OF PLATTE RIVER.

Determination of longitude, September 16, 1842—distance from the first limb of the moon to Jupiter.

OBSERVATIONS.

(With the circle.)

Double

Deter

Deg.

Time	of chron	ometer.	Apparent distance.
h.	min.	sec.	Deg. min. sec.
9	36	57	
9	42	24	*
9	46	36	
9	52	19	i
9	58	51	,
10	03	40	l '
10	06	44	li e
10	10	21	
10	14	28	1
10	18	19	
10	21	57	
10	25	49	
10	28	13	
10	30	18	
10	33	56	
10	35	45	[]
10	37	54	
10	40	25	
10	42	37	
10	45	11	837 45 50

Thermometer 55°.5.

True distance.	Mean time at Greenwich.	Longitude.		
Deg. min. sec. 42 07 42	h. min. sec. 14 56 30	Deg. min. sec. 100 23 45		

ER.

from the first

50

Longitude.

min.

ENCAMPMENT ON THE LEFT BANK OF PLATTE RIVER.

Determination of time, September 17, 1842 -- altitude of Arcturus. OBSERVATIONS.

	FIRST SERIES.							SECOND S	RIES.		
Double	altitude turus.	of Arc-	Time (of chroi	nometer.	Double	sltitude turus.	of Arc-	Time	of chro	iometer
Deg.	min.	sec.	h.	min.	sec.	Deg.	min.	sec.	h.	min.	a+c.
37	10	40	9	48	56 0	34	0.5	15	9	57	23.7
35	28	45	9	53	30.5	33	08	50	9	59	46 0
34	48	45	9	55	. 15.0	32	25	50	10	01	44.0

RESULT OF CALCULATION.

N	lean tim	e.	,	2	Advance		Longitudo.
h. 7	min. 58	sec.		h. 1	min. 57	sec. 25	

Determination of latitude, September 17, 1842-altitude of Polaris. OBSERVATIONS.

Double alti	tude of	Polari	s.		Time	of chron	ometer.	
 Deg	min.	8ec. ,			h.	min.	sec.	
$rac{D_{CS}}{82}$. 14	00			10	14	36	
82	16	10			10	16	37	
82	17	40			10	19	35	
82 '	19	50			10	21	55	
82	21	45			10	25	12	
82	24	- 45		0.0	10	27	50	5.0
82	27	25			10	31	48	
82	30	00			10	34	51	
82	30 34	50			10	40	50	1 4
82	39 .	50		1	10	47	44	

Thermometer 55°.

Index error = - 1 min. 18 sec.

True altitude.	Mean time.	Latitudo.		
Deg. min. sec. 41 10 36	h. min. sec. 8 30 41	Deg. min. sec.		

NOON HALT OF SEPTEMBER 18, ON THE LEFT BANK OF PLATTE RIVER.

Determination of latitude, September 18, 1842—altitude of the sun in the meridian.

OBSERVATIONS.

Double altitude of t lower limb.	he suo's	True	entral ai	titude.	1	atitude.	*********
42.04	sec. 50	D'g.	min. 69	86c. 29	Deg.	mi n . 40	sec. 21

Index error = - 1 min 32 sec.

Thermometer 90°.

NCON HALT OF SEPTEMBER 19, ON THE LEFT BANK OF PLATTE RIVER.

Determination of latitude, September 19, 1842—altitude of the sun in the meridian.

OBSERVATIONS.

Double altitude of the sun's lower limb.	True centra) altitude.	Latitude.
Deg. min.: sec.	Deg. min. sec. 50 46 49	Deg. min. sec. 40 39 44

Index error = - 1 min. 32 sec.

Thermometer 80°.

NOON HALT OF SEPTEMBER 20, ON THE LEFT BANK OF PLATTE RIVER.

Determination of latitude, September 20, 1842—altitude of the sun in the meridian.

OBSERVATIONS.

Double altitude of the sun's lower limb.	True central altitude.	Latitude.		
Deg., min. sec.	Deg. min. sec.	Deg. min. sec.		
100 00 45	50 14 56	40 48 19		

Index error == - 1 min. 32 sec.
Thermometer 77°.

TTE RIVER.

f the sun in

atitude.

min. sec.

LATTE RIVER.

de of the sun in

Latitude.

g. min. sec.

PLATTE RIVER.

Latitude.

Deg. min. sec.

ENCAMPMENT ON THE LEFT BANK OF PLATTE RIVER.

Determination of time, September 20, 1842-altitude of Arcturus.

OBSERVATIONS.

Double altitude of Arcturus.	Time of chronometer.
Deg. min. sec.	h. min. sec.
48 29 50	9 04 31

Index error = - 1 min. 32 sec.

Determination of latitude, September 20, 1842-altitude of Polaris.

OBSERVATIONS.

Double a	titud e e	f Polaris.	Time o	of chron	ometer.
Deg.	min.	sec.	h.	min.	sec.
Deg. 82	05	10	9	19	49
82	08	20	.9	24	02
82	15	15	9	31	51
82	17	50	9	36	39
82	20	40	9	39	35

Thermometer 56°.

True altitude.	Mean time.	Latitude.
Deg. min. sec. 41 04 54	h. min. sec. 7 35 23	Deg. min. sec.

ENCAMPMENT ON THE LEFT BANK OF PLATTE RIVER, TEN MILES BELOW GRAND ISLAND.

Determination of time, September 21, 1842-altitude of Arcturus.

OBSERVATIONS.

FIRST SERIES.							SECUND	SKULE	٤,		
Double	altitude turus.	of Arc-	Time	of chro	nometer.	Double	altitude turus.	of Arc-	Time	of chro	nometer
Deg. 60 49 48	min. 03 15 01	*ec. 55 30 50	h. 8 8	uin. 55 57 00	sec. 09.5 16.7 34.0	Deg. 47 46 45	min. 05 16 36	sec. 25 55 50	h. 9 9	min. 03 05 07	86c. 03.7 15.0 01.0

RESULT OF CALCULATION.

Mean tim	e.		Advance	e	Longitude.
Deg. min. 7 07	sec.	h. 1	min. 53	sec. 29	

Deter

Doubl

Determination of latitude, September 21, 1842-altitude of Polaris.

OBSERVATIONS.

Double al	titude o	t Polaris.		Time	of chron	ometer.
Deg.	min.	sec.		7	min.	sec.
82	25	50	1	9	10	56
82	27	45		9	12	51
82	29	20	7	9	15	43
92	31	20 40		9	18	07
82	34	00	1	9	20	53
82	35	15		9	22	30
82	37	45		9	24	15 '
82	37	40		9	25	47
82	40	00		9	28	13
82	41	00		9	30	09

Thermometer 51°.

True altitude.	Mean time.	Latitude.
Deg. min. sec.	h. min. sec.	Deg. min. sec.
41 15 11	7 27 51	41 05 38

LES BELOW

Arcturus.

of chronometer.

min. sec. 03.7

05 15.0 07 01.0

ongitude.

de of Polaris.

- Marie Control of th

ometer.

sec.

56 51

43 07

53

30

15 47

13

Latitude.

eg. min. sec.

NOON HALT AT THE MOUTH OF A SMALL CREEK ON THE LEFT BANK OF THE PLATTE RIVER.

Determination of latitude, September 23, 1842—altitude of the sun in the meridian.

OBSERVATIONS.

Double altitude of the sun's lower limb.	True central altitude.	Latitude.
Deg. min. sec. 96 37 05	Deg. min. sec.	Deg. min. sec. 41 20 20

Index error - 1 min, 32 sec.

Thermometer 80°.

ENCAMPMENT ON THE LEFT BANK OF THE PLATTE RIVER, NEAR THE LOUP FORK.

Determination of latitude, September 23, 1842—altitude of a Aquilæ in the meridian.

OBSERVATIONS.

Double altitude of a Aquilæ.	True altitude.	Latitude.	
Deg. min. sec.	Deg. min. sec.	Deg. min. sec.	
114 12 10	57. 04 43	41 22 52	

Index error = - 1 min. 32 sec.

ENCAMPMENT ON THE LEFT BANK OF THE PLATTE RIVER, AT THE MOUTH OF THE LOUP FORK.

Determination of time, Sep'ember 26, 1842-altitude of the sun.

OBSERVATIONS.

FIRST SERIES.						SECOND SERIES.					
Double a sun's l			Time o	of chro	nometer.	Double sun's	altitude lower l		Time o	of chro	nometer
Deg.	min. 12	sec. 50	h. 9	min.	sec. 24.6	Deg.	min. 01	sec. 45	h. 9	min.	sec. 39.7
40	27	25	9	39	08.0	42	12	50	9	44	10.0
. 40	38	35	9	39	40.2	42	26	10	9	44	49.0
40	52	25	9	40	19.5	42	36	55	9	45	20.0
41	04	00	9	40	52.8	42	49	25	9	45	56.0

Index error = -1 min. 32 sec.

Thermometer 73°.

Observation indifferent.

RESULT OF CALCULATION.

N	fean tim	e		Advance		Longitude.
h.	min.	sec.	h.	min.	sec.	
7	50	14	1	52	00	

ENCA

Deter

Dou

,

ENCAMPMENT ON THE LEFT BANK OF THE PLATTE RIVER, AT THE MOUTH OF THE LOUP FORK.

Determination of latitude, September 26, 1842—altitude of the sun neur the meridian.

OBSERVATIONS.

ouble	altitude o	of the su	in's lower limb.	Time of chronometer.		
	Dova	min.	sec.	h.	min.	rec.
	Deg.	58		1		17
			45	1.	29 30	
	94	00	30	1		13
	• 94	01	15	1	30	43
	91	02	15	1	31	17
	94	04	00	1	32	04
	Int	errupted		Īr	terrupte	d. '
	94	08	30	1	35	58
	94	10	00	'1	37	19
	94	11	55	. 1	39	34
	94	12	35	1	40	49
	Int	errupted		In	terrupte	d.
	94	09	25	1	48	38
	94	06	25	1	51	39
	94	05	50	1	52	22

Thermometer 81°.

Index error = - 1 min. 32 sec.

RESULT OF CALCULATION.

True altitude.	Advance.	Latitude.		
Deg. min. sec. 47 20 48	h. min. sec.	Deg. min. sec.		
47 20 48	1 51 56	41 22 03		

T THE

e sun.

hronometer.

nin. sec. 13 39.7 14 10.0 14 49.0 45 20.0 45 56.0

ude.

NOON HALT ON THE LEFT BANK OF THE PLATTE RIVER.

Determination of latitude, September 28, 1842—altitude of the sun in the meridian.

OBSERVATIONS.

altitude of	the lowe	r, limb of the sun.	Time of chronometer.		
Deg.	min.	sec.	h.	min.	sec.
92	42	30	1	29	09
92	45	45	1	31	33
92	47:	50	i	33	42
92		00	. 1	35	35
92	49	20	1	36	55
92	50	10	1	38	50
92	49	25	1	41	29
92	48	45	1	42	32
92.	48	15	1	43	33
92	47	20	1'	45	10
92	46	10	1	46	18
92	14	35	1	47	51
92	41	20	1	49	51

Thermometer 76°.

Index error = - 1 min. 32 sec.

RESULT OF CALCULATION.

True altitude.	. Mean time.	Latitude.
o tie		
18 11 141		

ENCAMPA

Determ

....

Tru

Deg. 42 ENCAMPMENT ON THE LEFT BANK OF THE PLATTE RIVER, AT THE MOUTH OF ELK HORN RIVER.

ER.

he sun in

Determination of latitude, September 28, 1842-altitude of Polaris. .

. OBSERVATIONS.

Double al	titude o	Polaris.	Time o	fehrono	meter.
Deg.	min.	sec.	h.	min.	sec.
84	05	25	10.	41	47
84	07	30	10	44	02
84	09	201	10.	48	57
84	10	40	10	48	45
. 84	09.	50	10	50	24
84	11	15	10	52	29
84	12	55	10	54	23
84	16	20	10	57	08
84	15	55	10	58	53
84	15	55	11	00	37

Thermometer 54°.

Index error = -40 sec.

True altitude.	Mean time.	Latitude.
Deg. min. sec.	h. min. sec.	Deg. min. sec.
42 04 23	9 0% 17	41 09 34

ENCAMPMENT ON THE LEFT BANK OF THE PLATTE RIVER, AT THE MOUTH OF ELK HORN RIVER.

Determination of time, September 28, 1342 -altitude of a Lyræ.

Detern

OBSERVATIONS. .

Double altitude of a Lyree.			Time of chronometer.		
Deg.	min.	sec.	h.	min.	sec.
<i>Deg.</i> 99	10	20	11	24	36.0
98	32	10	11	26	23.7
97	48	20	11	28	23.0
96	52	40	11	30	58.0
96	09	30	11 -	3 :	56.0

Thermometer 54°.

Index error - 40 sec.

Mean time.	Advance.	Longitude.	
h. min. sec. 9 39 25	h. min. sec. 1 49 15		

RIVER, AT THE

of a Lyra.

ometer.

\$6.0 23.7 23.0 58.0 56.0

Longitude.

ENCAMPMENT ON THE LEFT BANK OF THE PLATTE RIVER

Determination of latitude, September 29, 1842—altitude of Polaris.

OBSERVATIONS.

	Double a	ltitude o	f Polaris.	Time	of chron	ometer.	
	Deg.	min.	sec.	h.	min.	sec.	
	8.3	40	30	10	21	37	
	83	42	35 .	. 10	24	20	
	83	44	10	10	26	37	
	83	45	05	10	28	46	
	83	46	00 ·	10	30	51	
	83	48	20	10	33	19	
	83	50	40	10	35	24	
	83	52	45	10	39	41	
	83	53	50	. 10	41	22 .	
,	83	54	40	10	43	18	

Thermometer 40°.

Index error = - 1 min. 38 sec.

True altitude.	Mean time.	Latitude.
Deg. min. sec.	h. min. sec.	Deg. min. sec.
41 52 05	8 43 56	41 02 15

ENCAMPMENT AT BELLEVUE, ON THE RIGHT BANK OF THE MISSOURI RIVER, AT THE TRADING POST OF THE AMERICAN FUR COMPANY.

Determination of longitude, October 2, 1842-altitude of the sun.

OBSERVATIONS.

FIRST SERIES.					SECOND SERIES.							
	altitude lower l	of the	Time of	f chron	ometer.	Double sun's	altitude lower l		Time of	f chrone	meter	
Deg.	min. 29	sec.	h. 10	min.	sec. 07.5	Deg.	min. 42	sec. 25	h. 10	min.	sec. 49.8	
. 48	48	20	10	08	04.0	49	52	00	10		18.6	
49	09	10	10	09	06.6	50	05	00	10	12	00.4	
49	20 .	50	10	09	42.8	50	15	05	10	12	30.4	
49	30	10	10	10	10.5	50	24	55	10	13	0.00	

Index error = - 1 min. 38 sec.

RESULT OF CALCULATION.

N	dean tin	ne.	•	Advance		L	ongitud	e.
 h	min.	sec.	h.	min.	sec.	Deg.	min.	sec.
8	21	41.5	1	48	41.6	95	min. 47	46

Determination of latitude, October 2, 1842—altitude of the sun in the meridian.

OBSERVATIONS.

Double altitude of	the low	er limb	of the sun.	Time of chronometer.				
Deg.	min.	sec.		 h.	min.	sec.		
89	58	10		1	32	56		
89	58	55		1	33	35		
89	59	20		1	34	20		
90	00	05		1	36	07		
89	59	55		1	36	55		
89	59	45		1	38	31		
89	59	40		1	39	32	•	
89	59	10		1	40	27		
89	59	10		1	41	17		
89	58	25		1	42	26		
89	57	30		1	43	21		
89	55	20		1	45	52 .		
							i	

ENCAMP RIVE

Deter

Double a sun's le

h. 3

Dete

Double al

h

F THE MISSOURI UR COMPANY.

ide of the sun.

ERIES.

Time of chronometer.

min. sec. 10 10 49.8 10 11 18.6 10 00.4 12 10 12 30.4 10 13 0.00

Longitude.

eg. min. sec. 95 47 46

f the sun in the

onometer.

26 21 52 ENCAMPMENT AT BEILLEVUE, ON THE RIGHT BANK OF THE MISSOURI RIVER, AT THE TRADING POST OF THE AMERICAN FUR COMPANY.

Determination of longitude, October 3, 1842-altitude of the sun.

		FIRST S	FIRST SERIES.				SECOND SERIES.						
	altitud lower	e of the limb.	Time	of chro	nometer.	Double sun's	altitud lower		Time	of chr	onome ter		
Deg.	min.	sec.	h.	min.	sec.	Deg.		sec.	h.	min.	src.		
39	49	00	5	33 .	13.0	38	34	55	5	36	53.0		
39	29	40	5	34	12 3	38	23	20	5	37	25.8		
39	07	20 .	5	35	16.2	38	10	00	্	38	03.8		
38	56	30	5	35	48.3	37	57	35	5	38	40.0		
38	45	50 ·	5	36	19.0	37	46	10	5	39	13.7		
									1				

Index error = - 1 min. 38 sec.

RESULT OF CALCULATION.

	1	
Mean time.	·Advance.	Longitude.
h. min. sec. 3 46 52	h. min. mc. 1 49 38.5	

Determination of longitude, October 4, 1842—altitude of the sun observations.

		PIRST	SERIES					SECOND	SERIES	s.	•
	altitud lower	le of the limb.	Time	of chro	mometer.	Double a			Time	of chr	onome ter
Deg. 48 48 49 49	min. 11 28 42 00 09	sec. 10 30 50 10	h. 10 10 10 10	min. 10 11 11 12 13	sec. 20.0 • 14.0 57.3 51.0 19.0	1)eg. 49 49 49 49 49	min. 16 23 30 37 45	sec. 50 45 30 00	h. 10 10 10 10 10	min. 13 14 14 14 15	sec. 42.0 04.4 22.6 46.0

Index error == -= 1 min. 35 sec.

Mea	n time.	Advance.	Longitude.
h. m. 8 2		h. min. sec. 1 49 53.2	Drg. min. sec. 95 47 46

ENCAMPMENT AT BELLEVUE, ON THE RIGHT BANK OF THE MISSOURI RIVER, AT THE TRADING POST OF THE AMERICAN FUR COMPANY.

Determination of latitude, October 4, 1842-sun's altitude in the meridian.

OBSERVATIONS.

ouble altitude	of the si	m's lower limb.	Time of chronometer.					
Deg.	min.	sec.	· 4.	min.	scc.			
88	20	10	. 1	28	21			
.88	25	30	1	33	23			
88	25	50.	1	34	14			
88	26	45	1	35.	27			
88	26.	45	1	38	10			
88	27	25	. 1	40	08			
88	26	40	1	41	47			
88	26	00	1	42	23			
88	25	45.	. 1	43	06			
88	24	25	1	44	59 -			
88	22	40	1	46	28			
88	21	40	1	47	21			
88	19	30	· 1	48	41			

RESULT OF CALCULATION.

True altitude.	Moan time.	Latitude.

ENCAM

Del

JU.

__

THE MISSOURI

lude in the me-

nometer.

-

06 59

28

21 44

Latitude.

ENCAMPMENT ON THE LEFT BANK OF MISSOURI RIVER, OPPOSITE TO THE RIGHT BANK OF THE MOUTH OF THE PLATTE RIVER.

Determination of latitude, October 4, 1842-altitude of Polaris.

OBSERVATIONS.

Double sle	itude o	f Polari	8.			Time of chronometer.				
Deg.	min.	86C.		bararan en		h.	min.	sec.		
84	11	.10			1	10	51	20		
84	11	50				10	53	26		
84	14	50				10	56	31		
84	16	30				10	59	47		
'84	18	25				11	03	54		
84	20	00			l	11	05	48		
84	20	25				11	07	39		
81	21	30				11	10	54		
84 '	23	40	•			11	13	18		
84	24	50	•		1	11	15	15		

Thermometer 63°.

Index error == - 1 min. 21 sec.

	Tru	ie altitu	de.		N	dean tim		1	Latitude	
1	Deg. 42	min. 07	гес. 22	'	л. 9	min. 13	sec. 17	Deg.	min. U2	sec. 12

ENCAMPMENT ON THE RIGHT BANK OF THE MISSOURI RIVER.

Determination of latitude, October 5, 1842-altitude of Polaris.

OBSERVATIONS.

Double alti	tude of	Polaris.	Time of chronometer.				
Deg.	min	sec.	h.	min.	sec.		
.82		00	9	37	28		
82	30	00	9	140	55		
82	32	40	9	43	55		
82	35	10	9	47	51		
82	37	40	9	51	13		

Thermometer 69°.

Index error = - 1 min. 21 sec.

RESULT OF CALCULATION.

True altitude.		de.		dean tim	Latitude.				
Deg.	min. 14	sec. 37	h: 7	min. 53	sec. 30	•	Deg. 40	min. 34	sec. 08

NOON HALF AT BERTHOLET'S ISLAND, MISSOURI RIVER.

Determination of latitude, October 6, 1842—altitude of the sun in the meridian.

Double altitude of the sun's lower limb.	True central altitude	Latitude.		
Deg. min. sec.	Deg. min. sec.	Deg. min. sec.		
88 16 55	44 22 55	40 27 08		

Index error - 1 min. 35 sec.

ENCAM

De

Doutlo a

88 83

.

I RIVER.

Polaris.

neter.

ice.

atltude.

min. sec. 34 US

RIVER.

the sun in the

atitude.

min. sec. 27 08

ENCAMPMENT ON THE LEFT BANK OF THE MISSOURI RIVER, MOUTH OF THE NISHNABATONA RIVER.

Determination of time, October 6, 1842-altitude of a Aquila.

OBSERVATIONS.

	PIUST SERIES.							SECONI	SERIES.			
	altitud Aquilæ.	o of a	Time e	of chron	ometer.		altitudi Aquilæ.	o of a	Time	of chron	ometer	
Deg.	min.	82C-	h.	min.	rec.	Deg.	min.	ACC.	4.	min.	FCC.	
90	07	10	10	55	04.3	87	29	55	111	03	21.4	
89	37	20	10	56	40.0	87	UO	3)	11	04	50.0	
89	09	1.5	10	58	06.0	16	30	25	11	06	26.0	
88	42	11	10	59	37.0	84	07	00	11	07	41.0	
89	6.8	30	11	01	20.0	85	33	40	111	69	18.6	

Mean (Advance	Longitude.		
h. min. 9 11	sec. 50	-1	A.	min. 50	sec. 24	,

ENCAMPMENT ON THE LEFT BANK OF THE MISSOURI. QUARTER OF A MILE BELOW THE MOUTH OF NISHNABATONA RIVER.

Determination of latitude, October 6, 1842-altitude of Polaris.

OBSERVATIONS.

Double altitude of Polaris.			Time of chronometer.			
Deg.	min.	Ac.	λ.	min.	ec.	
82	24	00	10	12	50	
62	23	20	10	15	06	
63	24	25	10	17	04	
82	29	21	10	18	55	
81	27	35 4	10	20	32	
82	27	40	10	22	03	
83	29	55	10	21	09	
82	31	35	10	27	13	
83	33	30	10	29	42	
62	3:1	10	10	31	59	

Thermometer 47°.

Index error = - 1 min. 35 sec.

Tr	ue altitu	do.	Mean time.		Latitude.		•	
Deg.	min. 12	sec.	h.	min.	sec.	Deg.	min. 16	sec.
41	12	03	8	31	3.3	40	16	40

TER OF A MILE

of Polaris.

orna campo mile	
moter.	
ec.	
50	
06	
04	
55	
32	
02	
09	
13	
42	
59	

Latitude.		
min. 16	sec. 40	

ENCAMPMENT ON THE LEFT BANK OF THE MISSOURI RIVER. Determination of latitude, October 8, 1842—altitude of Polaris.

OBSERVATIONS.

Double s	ltitudo o	f Polaris.	Time	of chrone	meter.
Deg.	min.	rec.	h.	min.	arc.
80	46	30	9	46	24
80	49	00	9	49	09
80	60	45	9	61	17
80	51	25	9	61	31
80	62	10	9	55	31
80	611	35	9	58	30
80	67	30	. 10	00	36
60	67	40	10	0.5	34
91	00	25	10	05	31
61	03	10	10	09	31

Thermometer 36°.

Index error = - 1 min. 21 sec.

True altitude.	Mean time.	Latitude.
Deg. min. sec.	h. min. sec.	Deg. min. sec.
40 25 29	8 07 10	39 36 02

HALT AT THE MOUTH OF THE KANZAS RIVER, 700 FEET ABOVE THE LEVEL OF THE GULF OF MEXICO.

Determination of longitude, October 10, 1842-altitude of the sun.

OBSERVATIONS.

FIRST SERIES.							1	BECOND	SERIE	s.	
		of the	T.me	of c'aro	nometer.	Double lower li			Time	of chre	nometer
Deg.	m: n .	ser.	h. 9	min.	ser. 35.0	Deg.	min.	ser. 35	h.	min. 48	sec. 06.0
39	27	50	9	45	31.0	40	31	50	9	48	36.0
39	44	30	9	46	17.5	40	41	00	9	49	02.3
39	57	50	9	46	59.0	40	51	10	9	49	31.0
40	09	28	9	47	31.0	41	00	10	9	49	59.5

Index error = - 1 min. 7 sec.

RESULT OF CALCULATION.

M.	M. an time.			Advance.		Longitude.		
h. 7	min. 59	/ 63. 03	h. 1	min. 48	есс. 23	Deg.	min. 32	sec. 54

BALT 4

Determi

Double alti

True

Deg.

BOYE THE

the sun.

of chronometer.

min. sec. 48 06.0 48 36.0 49 02.3 49 31.0 49 59.5

gitude.

nin. sec. 32 54 HALT AT THE MOUTH OF THE KANZAS RIVER, 700 FEET ABOVE THE LEVEL OF THE GULF OF MEXICO.

Determination of latitude, October 10, 1842—sun's altitude in the meridian.

OBSERVATIONS.

able altitude of the lower limb of the sun.		Time of chronometer.			
Deg.	min.	sec.	h.	min.	sec.
87	41	10	1	21	01
87	44	15	1	22	37
87	46	50	1	24	36
87	49	50	1	26	07
87	51	20	1	27	45
87	55	15	1	32	36
87	55	30	1	31	05
87	54	30	1	38	30
87	53	10	1	41	07
87	51	15	1	43	11
87	49	05	ı	44	56
87	46	15	1	46	40
87	43	20	1	48	35
87	38	30	1	50	51

RESULT OF CALCULATION.

True alti	True altitude.		Time of transit by chronometer.			Latitude	8.
Deg. min	sec.	Å.	min.	sec.	Deg.	min.	ecc.
	21	1	35	42	39	06	03

The foregoing observations are given in civil time.

M

ATT 0

METEOROLOGICAL GBSERVATIONS.

The report scarce
The b Louis,
The formete Range

Rang

Mean E Minimum Maximum Range

In the designations observed perhaps month a Bessel a

REMARKS.

The elevations which have been given in the course of the preceding report are founded upon the annexed barometrical observations, and, it is scarcely necessary to say, are offered only as the best indications we have. The barometers were compared with those of Dr. G. Engelman, of St. Lonis, Missouri, whose observations are given for a corresponding period. The following is the result of forty comparative observations of three barometers instituted by him from May 22d to May 29th, 18-12, at St. Louis. Range of barometers during that period 0".400, temperature 60° to 75°.

Barometer E, as observed for and noted in the journal of the academy:

= Fremont's Troughton (T.) - 0".136 = Fremont's Carey (C.) - 0".178.

Range in the differences:

Mean E	- Frei	nont's Trough	ton (T.)	0".136 ==]	Fremont's Carey	(C.)	
Minimum	0.000	do	`do`	0".116 ===	do	`do´	0".167.
Maximum	\$00.0	do	do —	0".150 ==	do	do	0".190.
Range	9079	do	do	0".034 ==	do	do	0".023.

In the annexed observations, the barometers, Troughton and Carey, are designated respectively by the letters T. and C. In calculation, the observations at the upper stations were referred to the single corresponding observation for the relative period of time at the lower station. It would, perhaps, have been better to refer to the mean of the observations for the month at the lower station. In calculation, the tables used were those of Bessel and of Oltmanns, as given in Humboldt.

On the road from the mouth of the Kanzas to Fort Laramic.

Date.	Hour.	H	Attached thermometer.	ಲ	Attached thermometer.	Temperature of the air.	Remarks.
1842.	h. min.						
Camp of June 8-10	ż	M. 29.172	63.3	29.160	64.0	59.0	
	9 30		63.5	29.140	67.5	60.7	Very cloudy.
	12 30 P.	M. 29.220	0.69	29.205	15.4	69.2	Entirely overcast.
	4 30		77.7	29.150	83.5	0.92	Some few clouds.
	9	29.141	74.0	29.130	77.8	72.4	
	o,	29.154	0.89	29.154	72.0	66.2	
	30 A.	M. 29.182	57.5	29,155	60.5	26.0	
			72.5	29.250	79.25	73.0	
	 	×.	81.7	29.294	88.0	0.87	
	4 30	29.240	83.0	29.237	0.64	85.0	Perfectly clear; very fresh breeze from 8, 60° W.
	6 30	29.211	75.7	29.210	80:7	75.0	Perfectly clear: pleasant breeze from SW.
	7 A.		55.0	29.260	58.5	57.0	Clear
Camp of June 10-11	6 30 P.	M. 29.040	75.0			72.0	
•		29.040	57.0	1	,	54.0	Night clear and calm.
	5 A.	M. 29.063	55.0	1	,	55.0	
	9	29.052	54.7	•	•	55.7	Cloudy: wird ENE.
foon halt -	12 M.	28.983	76.0	•	,		Light breeze, with occasional thunder and lightning.
Cemp of June 11-12	7 P. M.	M	1	28.805	77.7		
•	œ	28.792	0.69	28.767	78.3	71.4	Bright and clear; wind t derably strong from SE.
	10	28.814	64.7	28.765	0.79	•	Calm: stars overhead, and clouds in the horizon.
							with occasional thunder and lightning.
	Ą.	M. 24.902	28.7	28.867	62.4	0.19	Entirely clouded; wind W. 10° N.
Camp of June 12-13	<u>.</u>		62.0		,	64.7	Clear; few clouds in N.
•	10	29.032	56.2	•		54.5	Clear: wind fresh from N W.
	Ą		92.0	•	•	58.3	Light wind from NW.
Noon halt -	<u></u>	M. 29.000	73.0		1	,	Bright sun; slight breeze at intervals from W.
amp of June 13-14	7		72.0	ı	,	,	Calm and cloudy.
			56.4	•	,	57.3	
Camp of June 14-16	9 A.M.		0.99	29.002	70.4		
	10 30	_	70.0	29.000	76.5	71.5	
	4 30 P. M.	_	76.0	1	,	75.0	
	200	000 00	70 K			0 04	

	60.5 Calm, cloudy and any at intermed.	Clear, A few white clouds in the Latin	DOZIJOH TITE PROGRAM TI PIE HOLIZOH.
4.99	60.5	81.4	000
4	,	,	
•		1	
66.0	60.5	78.3	78.0
-			
28.970		30 F. M.	4 00
= -	Course from 16 10	The same to down	

	di.	he horizon.	Wind W.		nds. Wind. W.	ds, especially near		Strong breeze from S. 20° E.				ate from 8.	Sky of a uniform	frequent and long	ver all the say.			
	Calm, cloudy, and sun at intervals.	Clear. A few white clouds in the horizon.	Sky covered with white clouds.	Glear.	Sky covered with thin white clouds.	A moderate breeze. Some clouds,	the horizon. Wind S. 10° E	Sun and clouds. Strong breeze	Clouds; stronger breeze.	Sky covered with heavy clouds.	Thunder in the NW. Cleuds.	Heavy and dark. Wind moderate from 8.	Nearly calm; raining steadily. Sky of a uniform	leaden appearance. Thunder frequent and long	Light wind from N. Brilliant sunset. Mass	of clouds in the sky. Dark in	slight; cloudy.	Cold wind from the N.
66.4	9.09	61.4	80.0	89.0	0.99	73.0		78.2	84.0	79.6	69.7	65.5	64.0		63 0	3		56.5
•	,	1	,	,	1	1		,	86.0	1	75.0	68.3	2.99		64.5			69.6
•		1		,	1	,		•	28.805	28.784	28.715	28.676	28.700		28.715			28.723
66.0	60.5	78.3	78.0	76.5	0.99	68.0		80.3	81.0	78.0	73.0	0.99	63.5		62.0			2.99
28.970	28.924	29.012	28.941	28.920	28.903	28.881		28.844	28.822	28.813	28.763	28.712	28.733		28 744			28.762
_	×	M.				×				P. M.			•		2			A. M.
	₹.	30 P.	90			30 A. M.		30	30	۵.,		30	*		Д	•		K
91	40	13	4	7	11	0		01	=======================================	_	•	6	Sunset		10	2		~
		Cemp of June 16-18		-										1				

Dright sun; sugar meete se me

57.3

70.4

29.005

73.0 72.0 56.4 66.0 70.0 76.0

F. M. 29.000 A. M. 28.010 A. M. 29.031 O. P. M. 28.974

1 P. M. 6 A. M. 9 A. M. 10 30 4 30 P. M. 7 30

Camp of June 14-16 Noon halt - Camp of June 13-14

75.0

Fort Laramie-Continued.
Fort
5
mouth of the Kanzas
the
5
0.
mont
the
road from the
road
he
On the

Date.	Hour.	F.	Attached thermometer.	Temperature of the air.	Romerks.
Comp of June 18-19 -	- 7 P.M.	28.845	64.5	64.0	
	10 P. M.	- 28.891	51.0	49.0	
	6 30' A. M.	28.982	46.5	45.0	Perfectly clear. Light breeze from NW.
Noon halt of June 19	2 P	28.864	70.0		
9		- 28.502	65 0	77.0	
	10 30' P. M.	- 28.483	49.0	46.5	
	6 30' A. M.	28.490	47.5	54.3	L' vaces : Com S. Sun bright. Few clouds in zenith and N.
from helt of June 20 -	2 30' P. M.	28.544	16.0	,	Clear and bright. Wind fresh from S. 10° E.
Comp of June 20-21		- 28.711	77.0	75 0	
	10 P. M.	- 28.694	0.09	60.0	Win is. Thin white clouds stretched about the sky.
	6 35' A M.	- 28.613	63.0	63.7	sees and cloudy. Wind S 100 E.
oon halt of June 21 -	1 30' P. M.	- 28.531	84.5	1	Tind strong from W. Sun bright.
Camp of line 21 - 22		- 28.371	78.5	77.0	
and the same of dime		28 3 12	75.0	,	Wind quite fresh from S. 8° W. Appearance of rain
	10 30' P. M.	- 28 363	69.5	8.07	
	5 30' A. M.	- 28.344	9.99		
	6 30' A. M.	28.362	68.5	69.0	High wind from E. Cloudy.
Noon helt of June 22	- 12 30' P. M.	- 28.513	83.5	•	
-		- 28.471	62.7	•	Cloudy, with appearance of rain. Wind INW.
	_	28.000	94 2	1	Blowing a gale from S. 30° E.
_		- 28.330	80.8	84.3	
The same of distance of the same of the sa	10 P. M.	24.280	68.5	69.5	Wind ESE., fresh; cloudy. A few stars visible
	Sunriee	28.191	63.7	65.0	Wind strong from S. 30° E.
	6 A. M.	28.180	64.6	66.5	Heavily clouded.
Camp of June 24-25 .	Sunset	- 27.875	83.0	82.7	Wind S. 30° E., fresh. Sky clear in zenith. Heavy clouds
		10000		A 69	Clare Disease brosse from N 100 F.
	5 A. M.	\$3.00¢	0.53	0.00	Clear. I leasent picce nom in to to
	5 30' A. M.	28.003	63,8	67.3	
	8 A. M.	28.012	65.2	70.2	
oon helt of June 26 -	2 P. M.	28.020	89.0	•	Clear. Wind moderate from N.E.
Camp of line 25 -26	7 P. M.	27.983	79.8	81.0	
and or arms to drive		27.970	73.6	71.8	Clear and calm. Sun set in a bank of clouds.
	6 A. M.	- 28.114	81.0	64.0	Sun and clouds. Wind strong from N.

Nom halt of June 26 . . | 12 M. . | Sunset . | Sunset . | 11 P. M. | 6 A. M. . | 7 A. M. . |

Squalls of min; heavy thunder and light ing.
Clear and calm.
55.0 Clear. Light air from S.
62.0 Cloudy. Light air from N.

67.5 68.8 55.0 60.0

28.034 27.931 27.912 27.800 27.821

200	65.2	30.0	, c	3.5	0.10
28.002	28.012	28.020	27.983	27.970	28.114
5 30' A. M.	6 A. M.	2 P. M.	7 P. M.	Sunset	6 A. M.

Noon halt of June 25 Camp of June 25—26

Clear. Wind light from Nr 10° E. Clear. Wind moderate from NE. Clear, with light wind from NE. Clear, and calm. Sun set in a bank of clouds. Sun and clouds. Wind strong from N.

68.8 55.0 63.0 63.0 63.0 63.0 63.0 63.0 63.0 63.0 63.3 70.8 63.3 78.2 65.3 78.2 65.3 78.2 65.3 78.2 65.3 65.3 78.2 78.2 78.2 78.2 67.0 69.5 60.5	Noon halt of June 26	- 12 M.	. 28.	28.034	67.5	,	Soundle of min; heave thunder and light the	
11 P. M. 27 91 25 0 25	Oump of June 26-27	- Sunset -	27.	•	0		(Sear and colm	
6 A. M 27 8-0 60.0 62.0 Cloudy. Light air from N		11 P. M.	27.		2.0	55.0	Clear, Light air from 8.	
7 A. M. 27 92 1 63.0 65.0 Cloudy. Light wind from S. 27.93 70.8 - Coludy. Light wind from S. 27.93 70.8 - Coludy. Light wind from S. 27.93 70.8 - Coludy. Light wind from S. 27.63 70.8 65.0 Cloudy in the britton inclusing and sky partially clear. Wind Sumset 27.73 70.0 1.0 0.0 0.0 0.0 0.0 0.0 0.0 0.0 0.0		8 A. M	. 27		0.0	62.0		
12 M. 27.892 65.3 Cloudy. Light wind from S. Cloudy. Light wind from S. Cloudy. Light wind from S. Cloudy. Light wind from S. Cloudy. Light wind from S. Cloudy. Light wind from S. Cloudy. Light wind from E. Cloudy. Light wind		7 A. M.	27.			65.0		
12 M. 27.833 70.8 Calmon St. Barner 12 M. 27.871 80.5 Rain cracel, sun Alining, and sky partially clear. Wind Sunset 27.872 71.0 Calmon St. Barner 10.80 P. M. 27.883 83.5 65.0 Calmon St. Barner 10.80 P. M. 27.883 83.5 65.0 Calmon St. Barner 27.884 84.2 Calmon St. Barner 27.884 84.2 Calmon St. Barner 27.884 84.2 Calmon St. Barner 27.884 84.2 Calmon St. Barner 27.887 67.0 Calmon St. Barner 27.887 67.0 Calmon St. Barner 27.887 67.0 Calmon St. Barner 27.887 67.0 Calmon St. Barner 27.887 67.0 Calmon St. Barner 27.887 67.0 Calmon St. Barner 27.887 67.0 Calmon St. Barner 27.887 67.0 Calmon St. Barner 27.887 67.0 Calmon St. Barner 27.887 67.0 Calmon St. Barner 27.887 67.0 Calmon St. Barner 27.887 67.0 Calmon St. Barner 27.887 67.0 Calmon St. Barner 27.887 67.0 Calmon St. Barner 27.898 67.0 Calmon St. Barner 27.898 67.0 Calmon St. Barner 27.898 67.0 Calmon St. Barner 27.898 67.0 Calmon St. Barner 27.898 67.0 Calmon St. Barner 27.898 67.0 Calmon St. Barner 27.898 67.0 Calmon St. Barner 27.898 67.0 Calmon St. Barner 27.898 67.0 Calmon St. Barner 27.898 67.0 Calmon St. Barner 27.898 67.0 Calmon St. Barner 27.898 67.0 Calmon St. Barner 27.898 67.0 Calmon St. Barner 27.898 67.0 Calmon St. Barner 27.898 67.0 Calmon St. Barner 27.898 67.0 Calmon St. Barner 27.898 67.0 Calmon St. Barner 27.898 67.0 Calmon St. Barner 27.899 Calmon St. Barner 27.899 Calmon St. Barner 27.899 Calmon St. Barner 27.899 Calmon St. Barner 27.899 Calmon St. Barner 27.899 Calmon St. Barner 27.899 Calmon St. Barner 27.899 Calmon St. Barner 27.899 Calmon St. Barner 27.899 Calmon St. Barner 27.899 Calmon St. Barner 27.899 Calmon St. Barner 27.899 Calmon St. Barner 27.899 Calmon St. Barner 27.899 Calmon St. Barner 27.899 Calmon St. Barner 2		B.A.M.	. 27.		-	•		
Sumset	Neon halt of June 27		- 27.		8.0			
Sumset	Camp of June 27-28	- 2 P. M	- 27.		0.5		cased, sun shining, and sky partielly clear.	
Sumet 27.720 71.0 7.0 7.0 7.0 7.10			-	-				
10. 30° P. M. 27.683 63.5 65.0 Gl-udy in the horizon; lighthuing in N.; light wind from E. Sunnet 27.661 657.3 67.0 Glaph treese from N. 27.662 657.3 67.0 Glaph treese from N. 27.663 78.2 69.5 Glaph treese from N. 27.372 79.0 Glaph treese from N. 27.372 67.0 69.5 Glaph treese from N. 30° W. 27.372 67.0 69.5 Glaph treese from N. 30° W.		Sunset -	27.		1.0	•	(alm. cloudy: bright sunset: an's of clouds in W.	
Sumise - 27 651 57.3 57.0 Many light clouds on a blue sky; sm bright; calm. 57.63 78.2 59.0 Light breeze from N. 27.633 78.2 59.0 Light breeze from N. 27.634 79.0 Gest, except in the horizon. 27.34 59.5 69.5 Gest in the zerith. Hightning in N.; d. d. d. d. d. d. d. d. d. d. d. d. d.		10 30' P. M.	- 27.		-	65.0	Cloudy in the horizon: lightning in N.: light wind from F.	
6 A. M 27.650 65.3 69.0 Light breeze from N 27.633 78.2 69.5 Gear, except in the horizon 27.324 79.0 69.5 Gear, except in the horizon 27.324 69.5 Gear in the zenith. Hightning in N.; cloud so the whall for N 27.342 60.5 Gear in the zenith. Hightning in N.; cloud so the whall for N		Sunrise -	- 27		-	57.0	Many light clouds on a blue sky: sr n bright calm.	
9 A. M 27.533 78.2 84.2 Glear, except in the horizon. 10 P. M 27.324 79.0		6 A. M	- 27.			0.65	Light breeze from N.	
Sunset . 27.324 79.0 Glear, except in the horizon. 10 P. M 27.373 67.0 68.3 Cloudy: wind light from N. 30° W. 12 M 27.374 69.5 Gloudy: wind light from N. 30° W. 2 P. M 27.473 60.5 Gloudy: wind light from N. 30° W. Sunset 27.454 52.6 53.3 Cloudy: wind investing: now violent gale from N. 20° W, with rain. Sunset 27.454 52.6 53.3 Cloudy: except in W. Sunset 27.454 52.6 53.3 Cloudy: except in W. Sunset 27.454 52.6 53.3 Cloudy: except in W. Sunset 27.455 69.5 Gloudy: except in W. Sunset 27.456 69.6 Gloudy: except in W. Sunset 27.456 69.0 Gloudy: except in W. Sunset 27.456 69.0 Gloudy: except in W. Sunset 27.457 69.0 Gloudy: except in W. Sunset 27.458 69.0 Gloudy: except in W. Sight hereze from W. 30° W; sen and clouds. Wind strong. N. 50° W; sen and clouds. Wind strong. N. 50° W; sen and clouds. Wind strong. N. 50° W. Sunset 27.450 69.0 Gloudy: except a few clouds. Claim and clouds. Sunset 27.450 69.0 Gloudy: except a few clouds over the etting sun. 10 30° P. M. 27.450 69.0 Gloudy: except a few cloudy. Sunset 27.200 68.7 69.0 Sun; ekp mouled with clouds; wind fresh, 8. 55° W. Sunset 27.450 69.0 Sun; ekp mouled with clouds; wind fresh, 8. 55° W. Sunset 27.160 69.0 Sun; ekp mouled with clouds; wind fresh, 8. 55° W. Sunset 27.160 69.0 Sun; ekp mouled with clouds; wind fresh, 8. 55° W. Sunset		9 A. M.	- 27.		_	24.2	n	
10 P. M. 27.302 69.5 Clear in the zenith. Hightning in N.; clards on the whalls are consistent of the constant of the	Camp of June 28-29 .		- 27.			,	Clear, except in the horizon.	
6 A. M 27.373 67.0 68.3 Cloudy: wind S		10 P. M.	. 27.		9.5	69.5	Clear in the zenith: Ethtning in N.: clard; on the whell	
6 A. M 27.373 67.0 68.3 Cloudy: wind light from N. 30° W. 12.7372 60.5 - N ind E.: sun: buc sky and cumuli. 27.374 60.5 - Cloudy: wind increasing: now violent gale from N. 20° W, with rain. Sunset - 27.454 62.6 53.3 Cloudy: wind increasing: now violent gale from N. 20° W, with rain. 27.454 62.6 53.3 Cloudy: wind incom NW. clearing off. Sunrise - 27.591 44.0 5.8 Sun and clouds: wind W. 30° S. eastern sky clouded. Sun and clouds: wind W. 30° W. sun and clouds. Sun and clouds: Wind strong, N. 50° W. sun and clouds. Sun and sun and clouds. Sun and anothy. Sun and anothy. Sun and anothy. Sun and sunds. Sun and sunds. Sun and sunds. Sun and sunds. Sun and sunds. Sun and sunds.							horizon: wind 3.	
2 P. M 27.381 79.5 - Wind E.; sun; bue sky and cumuli. 5 P. M 27.454 52.6 - Wind E.; sun; bue sky and cumuli. Sunset - 27.454 52.6 - Cloudy, except in W. Sunset - 27.454 51.5 - Stong wind from N. Sunset - 27.454 51.5 - Stong wind from N. Sunset - 27.591 44.0 - Stong wind from N. Sunset - 27.591 69.5 - Stong wind from N. Sunset - 27.552 69.0 - Wind strong, N. 50° W; sun and clouds. Clear, wind from N. Sunset - 27.553 69.0 - Wind strong, N. 50° W; sun and clouds. Clear, wind from N. Sunset - 27.513 60.2 58.6 Light wind from N. Clear, wind from N. Sunset - 27.450 54.7 43.0 Sun; sky motiled with clouds; wind fresh, S. 55° W. Sunset - 27.450 64.7 55.2 Calm and clear. Sunset - 27.450 64.7 55.2 Calm and clear. Sunset - 27.450 64.7 65.5 Calm and clear. Sunset - 27.450 64.3 65.3 Calm and clear. Sunset - 27.450 68.7 65.5 Calm and clear. Sunset - 27.450 68.7 65.5 Calm and clear. Sunset - 27.450 68.7 65.5 Calm and clear. Sunset - 27.450 68.7 65.5 Calm and clear. Sunset - 27.450 68.7 65.5 Calm and clear. Sunset - 27.450 68.7 65.5 Calm and clear. Sunset - 27.450 68.7 65.5 Calm and clear. Sunset - 27.450 68.7 65.5 Calm and clear. Sunset - 27.450 68.7 65.5 Calm and clear. Sunset - 27.450 68.7 65.5 Calm and clear. Sunset - 27.450 68.7 65.5 Calm and clear. Sunset - 27.450 68.7 65.5 Calm and clear. Sunset - 27.450 68.7 65.5 Calm and clear. Sunset - 27.450 68.7 65.5 Calm and clear. Sunset - 27.450 68.7 69.0 Sunset clear. Sunset - 27.450 68.7 69.0 Sunset clear. Sunset - 27.450 68.7 69.0 Sunset clear. Sunset - 27.450 68.7 69.0 Sunset clear. Sunset - 27.450 68.7 69.0 Sunset clear. Sunset - 27.450 68.7 69.0 Sunset clear. Sunset - 27.450 68.7 69.0 Sunset clear. Sunset - 27.450 68.7 69.0 Sunset clear. Sunset - 27.450 68.7 69.0 Sunset clear. Sunset - 27.450 68.7 69.0 Sunset clear. Sunset - 27.450 68.7 69.0 Sunset clear. Sunset - 27.450 69.0 Sunset clear. Sunset - 27.450 69.0 Sunset clear clear clear clear clear clear clear clear clear clear clear clear clear clear clear clear clear clear		6 A. M	- 27.		7.0	68 3	Cloudy: wind liel t from N 300 W.	
F. M. 27.381 79.5 - Wind fresh from E. Cloudy, wind increasing: now violent gale from N. 20° W, with fresh from E. Cloudy, wind increasing: now violent gale from N. 20° W, with fresh from N. 30° W.; sensem sky clouded. 27.493 51.5 - Strong wind from N. 30° S.; eastern sky clouded. 27.591 44.0 - 27.591 44.0 - 27.591 44.0 - 27.591 69.0 - Strong wind from N. 30° W.; sensem sky clouded. 27.51 63.0 63.0 - Wind strong, N. 50° W.; sun and clouds. 27.521 63.8 - Clear; wind fresh from N. Clear, except a fev clouds. 27.492 41.0 58.8 - Clear; wind fresh from N. Clear, except a fev clouds. 27.492 41.0 59.0 Sun; sky motified with clouds; wind fresh, S. 55° W. 53.0 5.0 Sunset - 27.7450 54.3 55.2 Same wind, more cloudy. 27.7450 54.3 55.2 Same wind, more cloudy. 27.7450 55.3 55.0 Sun; sky motified with clouds; wind fresh, S. 55° W. 55.0 Sunset - 27.7450 55.0 Sun; sky motified with clouds; wind fresh, S. 55° W. 53.0 5.0 Sun; sky motified with clouds; wind fresh, S. 55° W. 53.0 5.0 Sun; sky motified with clouds; wind fresh, S. 55° W. 55.0 Sunset - 27.7450 55.0 Suns ship and clear. 27.7450 55.0 Suns ship and clear. 27.7450 55.0 Suns ship and clear. 27.7450 55.0 Suns ship and clear. 27.7450 55.0 Suns ship and clear. 27.7450 55.0 Suns ship and clear. 27.7450 55.0 Suns ship and clear. 27.7450 55.0 Suns ship and clear. 27.7450 55.0 Suns ship strong from NW; sun and light air from N. 27.7450 55.0 Suns ship strong from NW; sun and sunoky. 27.7194 77.5 Suns ship strong from NW; sun and sunoky.	Noon halt of June 29		- 27	-	30.5	•	Wind E. sun: hue sky and cumuli.	(
6 P. M 27.473 60.5 - Cloudy; wind increasing: now violent gale from N. 20° W, with rain. Sunset - 27.493 51.5 - 33.3 Cloudy: except in W. 27.493 51.5 - Stroing wind from NW-: clearing off. Sunrise - 27.591 44.0 - Stroing wind from NW-: clearing off. Sunrise - 27.591 44.0 - Stroing wind from NW-: clearing off. Sunrise - 27.591 60.5 - Stroing wind from NW-: clearing off. Sunrise - 27.593 69.0 - Stroing wind from NW-: clearing off. Sunrise - 27.593 69.0 - Stroing wind from NW-: clearing off. Sunrise - 27.593 69.0 - Stroing wind from NW-: clearing off. Sun et - 27.593 69.0 - Wind stroing. N. 50° W: sun and clouds. Clear, wind fresh from N. 50° W. Sunset - 27.593 69.0 - Clear, wind fresh from Stroing over the setting sun. Sunset - 27.492 41. 43.0 Sun; sky mottled with clouds; wind fresh, S. 55° W. Sunset - 27.450 54.3 55.2 Same wind, more cloudy. Sunset - 27.7492 61.0 Sun; sky mottled with clouds; wind fresh, S. 55° W. Sunset - 27.7492 62.0 Sun; sky mottled with clouds; wind fresh, S. 55° W. Sunset - 27.7492 62.0 Sun; sky mottled with clouds; wind fresh, S. 55° W. Sunset - 27.7492 63.0 Sun; sky mottled with clouds; wind fresh, S. 55° W. Sunset - 27.7492 63.0 Sun; sky mottled with clouds; wind fresh, S. 55° W. Sunset - 27.7492 64. Sun shining as through a mist, and light air from N. Sunset - 27.7494 77.5 - Sun and stroing from NW; sun and sunoky. Sunset - 27.7494 77.5 - Wind toberably stroing from NW; sun and sunoky.	Cemp of June 29-80 .	- 2 P. M	- 27.		9.5	•	Wmd fresh from E.	61
Sunset - 27.454 52.6 53.3 Clondy, except in W. 27.494 51.5 - Strong wind from NW.; clearing off. 27.491 44.0 - 27.611 50.5 - Strong wind from NW.; clearing off. 27.611 50.5 - Strong wind from NW.; clearing off. 27.621 69.7 - Wind strong, N. 50° W; sun and clouds. 27.521 69.0 - Clear; wind fresh from N. 50° W; sun and clouds. 27.521 60.2 58.6 Light wind from N. Clear, except a few clouds. 27.450 50.7 43.0 Sunset - 27.450 50.7 43.0 Sunset - 27.450 50.7 50° W; sun or cloudy. 27.450 50.7 50° W; sun or cloudy. 50° W; sun and clouds. 27.450 50.7 60.2 Sune wind, more cloudy. 50° W. 5		6 P. M	- 27.		30.5	,	Cloudy: wind increasing: now violent gale from N. 200 W.	7
Sunset - 27.454 52.6 53.3 Cloudy. except in W. 27.493 51.5 - Strong wind from NW.: clearing off. 27.591 50.5 - Singlet breeze from W. 340° S.: eastern sky clouded. 27.591 60.5 57.8 Sun and clouds. Wind strong, N. 50° W.: sun and clouds. 27.513 69.0 - Clear, wind fresh from N. 50° W. sun and clouds. 63.0° P. M 27.513 60.2 58.6 Light wind from N. Clear, except a few clouds. 530° A. M 27.492 41 58.6 Light wind from N. Clear, except a few clouds. 530° A. M 27.450 54.7 4.9 Sun ewind, more cloudy. 530° W. 55.2 Sun ewind, more cloudy. 55.4 Sunset - 27.200 (8.7 6.5 Sun ewind, more cloudy. 55.4 Sun ewind. 55.4 Calim and clear. 57.7163 47.0 46.3 Calim and clear. 57.7163 47.0 46.3 Calim and clear. 57.7163 47.0 6.8 M 27.7163 47.0 Foggy: sun shining as through a mist, and light air from N. 27.194 77.5 - Wild tolerably strong from NW.; sun and smoky.							with rain.	,
9 P. M. 27.493 51.5 - Strong wind from NW.; clearing off. 27.591 44.0 - Slight breeze from W. 30° S.; eastern sky clouded. 27.552 62.7 - Wind strong, N. 50° W.; sun and clouds. 27.553 69.0 - Clear; wind fresh from N. 50° W. sun and clouds. 630° P. M. 27.513 69.2 58.6 Light wind from N. Clear, except a fev clouds over the setting sun. 27.492 41.27.492 42.0 Sun; sky mottled with clouds; wind fresh, S. 55° W. 530° A. M. 27.7450 54.3 55.2 Sune wind, more cloudy. 27.7450 54.3 55.2 Sune wind, more cloudy. 27.7450 55.7 Calm and clear. 27.7200 65.3 65.3 55.4 Calm and clear. 57.7163 47.0 46.9 Calm; sky not clear. 57.7163 47.0 46.9 Calm; sky not clear. 57.7163 47.0 46.9 Calm; sky not clear. 57.7163 53.0 5.1 Calm and clear. 57.7163 47.0 46.9 Foggy: sun shining as through a mist, and light air from N. 27.119 77.5 - Wild tolerably strong from NW.; sun and smoky.		Sunset	- 27.	_	12.6	53.3	Cloudy, except in IV.	
Sumrise - 27.591 44.0 - Slight breeze from W. 310° S.; eistern sky clouded. 6.4. M 27.633 69.0 - Wind strong, N. 50° W; sun and clouds. 2 P. M 27.533 69.0 - Wind strong, N. 50° W; sun and clouds. 6 20° P. M 27.531 69.8 - Clear; wind fresh from N. 50° W. 2 27.513 60.2 58.6 Light wind from N. Clear, except a few clouds. 10 30° P. M 27.492 41 43.0 Sun; sky motiled with clouds; wind frosh, S. 55° W. 5 30° A. M 27.450 56.7 58.3 Sune wind, more cloudy. 5 4. M 27.740 65.1 Calm; san; sky not clear. 5 A. M 27.163 47.0 61.0 Calm; sty not clear. 5 A. M 27.163 47.0 61.0 Calm; sty not clear. 5 A. M 27.163 47.0 64.0 Calm; foggy: sun shining as through a mist, and light air from N. 6 A. M 27.112 for the decably strong from NW; sun and smoky.		9 P. M	- 27.		51.5	•	Strong wind from NW.; clearing off.	
6 A. M. 27.611 50.5 57.8 Sun and clouds: wind W. 30° S. 12 M. 27.552 69.7 - Wind strong, N. 50° W.; sun and clouds. 2 P. M. 27.533 69.9 - Wind strong, N. 50° W.; sun and clouds. 6 30° P. M. 27.513 60.2 58.6 - Glear, wind fresh from N. 50° W. 10 30° P. M. 27.492 41 58.6 Light wind from N. Clear, except a few clouds. 5 30° A. M. 27.450 54.3 55.2 Sun; sky mottled wind cleuds; wind fresh, S. 55° W. 5 30° A. M. 27.163 47.0 46.3 Calm; sun; sky not clear. 5 30° A. M. 27.163 47.0 46.3 Calm; sun; sky not clear. 5 30° A. M. 27.163 47.0 46.3 Calm; foggy. 6 A. M. 27.1163 47.0 65.5 Calm; foggy. 5 30° A. M. 27.1163 47.0 46.3 Calm; foggy. 5 30° A. M. 27.1163 47.0 46.3 Calm; foggy. 5 30° A. M. 27.1163 47.0 46.3 Calm; foggy. 5 30° A. M. 27.1163 47.0 46.3 Calm; foggy. 5 30° A. M. 27.1163 47.0 46.3 Calm; foggy. 5 30° A. M. 27.1163 47.0 46.3 Calm; foggy.		Sunrise -	- 27.		14.0		Slight breeze from W. 300 S.: eastern sky clouded.	
2 P. M 27.552 63.7 - Wind strong, N. 50° W.; sun and clouds. 69.0 - 27.533 69.0 - Clear, wind fresh from N. 50° W. sun and clouds. 60.2 58.6 - Clear, wind fresh from N. 50° W. 10.0 W. 27.492 41.2 27.492 41.2 27.450 54.7 48.0 Sun; sky mottled with cleuds; wind fresh, S. 55° W. 530′ A. M 27.700 68.7 65.2 Same wind, more cloudy. 57.700 68.7 65.2 Calim sun; sky not clear. 57.7163 53.0 55.4 Calim sun; sky not clear. 57.7163 47.0 46.0 Calim; foggy. 6 A. M 27.7163 47.0 46.0 Calim; foggy. 53.0 5.4 51.0 Foggy: sun shining as through a mist, and light air from N. 27.194 77.5 - Wild tolerably strong from NW.; sun and smoky.		6 A. M	- 27.		10.5	57.8	Sun and chouds: wind W. 30° S.	
2 P. M 27.533 69.0 - Wind strong, N. 50° W.; sun and clouds. 6 30′ P. M 27.513 69.8 - Clear; wind fresh from N. 50° W. 27.513 60.2 58.6 Light wind from N. Clear, except a fev clouds over the setting sun. 10 30′ P. M 27.492 4 43.0 Sun; sky mottled with clouds; wind fresh, S. 55° W. 5 30′ A. M 27.7450 54.3 55.2 Same wind, more cloudy. 5 A. M 27.7163 53.0 5.1 Calim and clear. 5 A. M 27.1163 47.0 Galm; faggy. 5 A. M 27.1163 46.0 Galm; faggy. 6 A. M 27.1163 47.0 Galm; faggy. 5 A. M 27.1163 47.0 Galm; faggy. 6 A. M 27.1163 47.0 Galm; faggy. 7 27.1164 51.0 Foggy: sun shining as through a mist, and light air from N. 8 P. M 27.1194 77.5 - Nied tolerably strong from NW; sun and smoky.	Noon balt	-	- 27.		12.7		Wind strong, N. 50º W.; sun and clouds.	
6 30' P. M. 27.521 68.8 - Clear; wind fresh from N. 50° W. 27.513 60.2 58.6 Light wind from N. Clear, except a few clouds over the setting sun. 10 30' P. M. 27.492 41 43.0 Sun; sky motiled with clouds; wind fresh, S. 55° W. 53° A. M. 27.750 58.7 58.2 Sume wind, more cloudy. 27.750 65.3 58.0 Sun; sky motiled with clouds; wind fresh, S. 55° W. 55.7 63 minst, and clear. 27.760 6A. M. 27.163 47.0 6A. M. 27.163 47.0 6A. M. 27.113 6A. M. 27.114 51.0 Foggy: sun shining as through a mist, and light air from N. 4 P. M. 27.114 51.0 Wild tolerably strong from NW.; sun and smoky.		2 P. M	- 27.		0.6	•	Wind strong, N. 500 W.; sun and clouds.	
Sunset 27.513 60.2 58.6 Light wind from N. Clear, except a few alouds over the setting sun. 10 30' P. M 27.450 54.7 43.0 Sun; sky mottled with cleuds; wind fresh, S. 55° W. 53.0 Sunset - 27.200 (8.7 55.5 Calm; sun; sky not clear. 5 30' A. M 27.450 54.3 55.2 Same wind, more cloudy. 6 A. M 27.193 53.0 5.3 Calm; sun; sky not clear. 5 3.0 A. M 27.163 47.0 46.9 Calm; foggy. 6 A. M 27.171 72.4 51.0 Foggy: sun shining as through a mist, and light air from N. 27.184 77.5 77.5 77.5 77.5 77.5 77.5 77.5 77.	Comp of June 30 and July 1		- 27.		8.8	•	Clear; wind fresh from N. 50° W.	
10 30' P. M. 27.492 41. 43.0 Sun; sky motled with clouds; wind fresh, S. 55° W. 5 30' A. M. 27.750 54.3 55.2 Same wind, more cloudy. 5.1.2 Same wind, more cloudy. 5.2.1 53.0 51.0 Calm; sun; sky not clear. 57.193 53.0 51.0 Calm; sun; sky not clear. 57.163 47.0 46.0 Calm; foggy. 5.1.6 50 48.0 6 A. M. 27.117		Sunset -	- 27.		20.3	58.6	Light wind from N. Clear, except a few alouds over the	
10 30° P. M. 27.492 41 43.0 Sun; sky mottled with clouds; wind fresh, S. 55° W. 5.2 Same wind, more cloudy. 5.17.450 54.3 55.2 Same wind, more cloudy. 5.17.80 (8.7 65.3 Same wind, more cloudy. 5.17.80 (8.7 65.3 Same wind, more cloudy. 5.17.80 (8.7 65.3 Same wind, more cloudy. 5.17.80 (8.7 65.3 Same wind, sort clear. 27.183 47.0 46.9 Calm; foggy. 5.17.80 46.9 49.0 Foggy: sun shining as through a mist, and light air from N. 27.171 12.4 51.0 Nied tolerably strong from N.W.; sun and smoky.				mand to				
5 30' A. M. 27.450 54.3 55.2 Same wind, more clouds, wind fresh, S. 55° W. 55.2 Same wind, more clouds. 57.750 54.3 55.2 Same wind, more clouds. 57.7200 (6.7 6.5 Calm; sund; sky not clear. 57.7163 47.0 55.3 Calm; and clear. 57.7163 47.0 46.9 Calm; faggy. sun shining as through a mist, and light air from N. 27.171 64.0 Foggy: sun shining as through a mist, and light air from N. 27.194 77.5 Wind obscrably strong from N.W.; sun and smoky.		10 30' P. M.	- 27.		,	43.0		
6 A. M. 27.450 54.3 55.2 Same wind, more cloudy. Sunset - 27.200 (8.7 65.5 Calm; sun; sky not clear. 9 MV P. M. 27.193 53.0 5.1 Calm; foggy. 5 30 A. M. 27.162 60 49.0 Foggy: sun shining as through a mist, and light air from N. 27.171 77.5 77.5 77.5 77.5 77.5 77.5 77.5		5 30' A. M.	- 27.			0 6	Sun; sky mottled with cleuds; wind fresh, S. 55° W.	
Sunset - 27.200 (8.7 65.5 Calm; sun; sky not clear. 9 NV P. M 27.193 53.0 5 Calm; fogzy. 5 A. M 27.163 47.0 46.9 Calm; fogzy. 5 30 A. M 27.171 62.4 51.0 Foggy: sun shining as through a mist, and light air from N. 27.194 77.5 - Nind tolerably strong from N.W.; sun and smoky.		6 A. M	- 27.			55.2	Same wind, more cloudy.	
9 NU P. M. 27.193 53.0 55.1° Caim and clear. 5 A. M. - 27.163 47.0 46.0 Calm; foggy. 5 30' A. M. - 27.162 40.0 49.0 Foggy: sun shining as through a mist, and light air from N. 6 A. M. - 27.171 f.2.4 51.0 Foggy: sun shining as through a mist, and light air from N. 8 P. M. - 27.194 77.5 - N ind tolerably strong from N.W.; sun and amoky.	Comp of July 1-2.		- 27.		_	65.5	Calm; sun; sky not clear.	(
5 A. M 27.163 47.0 46.9 Calm; foggy. 530' A. M 27.171 f2.4 51.0 Foggy: sun shining as through a mist, and light air from N 27.171 f2.4 51.0 Foggy: sun shining as through a mist, and light air from N 27.194 77.5 - Mind tolerably strong from N.W.; sun and smoky.		9 30' P. M.	- 27.			5:	Calm and clear.	•
5 30' A. M. 27.162		S A. M	- 27.	_		16.9	Calm; foggy.	1
6 A. M. 27.171 [2.4 51.0 Foggy: sun shining as through a mist, and light air from N. 27.194 77.5 - Wind tolerably strong from N.W.; sun and smoky.		5 30' A. M.	- 27.			. 0.61		7
. 8 P. M 27.194 77.5 - Wild tolerably strong from NW; sun and amoky.		6 A. M	- 27.		2.4	91.0	Foggy: sun shining as through a mist, and light air from N.	1
	Noon halt of July 2	- ' & P. M	- 27.		7.5	•	Wind tolerably strong from N W.; sun and smoky.]

On the road from the mouth of the Kansas to Fort Laranie-Continued.

e R

. Date.	Hour.	ij.	Attached ther- Temperature mometer. of the air.	Temperature of the air.	Remarks	- 」
Camp of July 2-3	7 P. M	27.173	68.0	68.0	Wind light from N.	
	10 3v' P. M.	27.151 27.151 27.203	51.0	47.0	Clear; light v. and from N.W. Sun and little smoky; calm; very smoky; wind light from S.	
Noon halt of July 3	W d	27.103	79 0			
Camp of July 3-4	Sunset 10 P. M.	26.924 26.590	71.0	1.1	Smoky; wind moderate from 8. Smoky and cloudy; wind light from 8.	
	5 30' A. M.	25.831	51.6	54.5	Wind light from S. 78° W.; sun shining red, as through a thi. k log.	
Neon halt of July 4	6 A M	26.832	76 0	54.5	Smoky; sky entirely covered; wind tolerably attong from N. 7° W.	-
Cump of July 4-5.	5 30' P. M.	26.831	67.3	69.0	Same smok: *ky; wind molerate from N.	
ı	9 3.7 P. M. 6 30' A. M.	26.804	53.3	52.6	rame sky: wind light from N. Sun from between clouds; has been raining: wind E. 15° S.	

mie-Continued. On the road from the mouth of the Kanzas to

Canadas to Fort Laran	
7 2112	A 64.5
for many	່ວ
	Hour.
	Dute.

On the road from the mouth of the Kanzas to Fort Luramie-Continued.

Dute.	12		Hour.		ပ	Atta hed thermometer	Remarks.
Camp of July 5-6		Ø.	Sunect -		26.485	65.0	
- (man 4)		œ	6 A M	•	26, 155	55.5	Sky clear; wind S. 67º E.
Noon halt of July 6		=	12 M.	,	26.235	89.3	Sky clear; high wind from S.
Camp of July 6-7		· .	Sunset -	,	26.610	8.1×	Cloudy, a gale from W.
		c	6 A. M	•	26.183	0.69	Clear wind high from SW. Squally, and high wind, with rain.
Noon halt of July 7	•	-	-	•	26. 193	103 4	Nearly calm; light a'r from N. 73 W. Clear.
Camp of July 7-8	1	Š.	Sunset -	1	25 950	81.4	Wind strong from S 200 E : muses of clouds.
		9	6 A. M	•	25 970	70.0	Wind fresh from S. 502 E.; sun and a few clouds.
Norn halt of July 8	•		12 M .	•	2 . 920	108.0	Sun; c Im and clear.
Noen halt of July 10	,	-	12 30' P. M.	•	25 373	9.15	Sun a little faint, sometimes obscured by long white clouds.
St. Vrain's fort, July 11	•	9	6 30' A. M.	•	25, 100	77.5	Cal u; sun and clouds.
		0	9 A M	•	25,081	79.7	t alm; sun and clouds.
		=	12 M	•	25 042	81.0	Calm; sun un I cloude.
		4	43.7 P. M.	•	25.01.1	85.1	Sun and clouds; wind molerate from N. 65º E.
		£	8 36, P. M.		25 014	80.1	Cloudy; wind moder ite from N. 65° E.
Sc. Vrain's fort, July 13	1	2	A. M	•	25 253	76.0	San and clouds; wind moderate from E.
		00	A M	•	25 3 5	17.0	Sun an I clouds; wind moderate from E.
Noon ha't o' July 12	4	69	2 P. M	•	25.117	0 02	Sun and clouds.
Carnn of July 12-13		30	Sunset .	•	25,231	0.99	Clear except in E.; wind light from N.
· Constant		9	6 A. M	•	25.235	54.8	San; blue sky and clouds Light wind from W.
Comp of July 13-14	,	on .	Sunset -	•	21 KR2	2 29	Clear; Fresh wind from S. 50° E.
		9	6 A. M	-,	21. 30	9.09	Sun; a few clouds in the horizon Wind fresh from S. 50° E.
Noon halt of July 14		C.S	2 P. M	•	25 050	103 6	Sun and clouds; wind moderate from S.
Camp of July 11-15		or .	Sunset .	•	25 500	80.0	Light clouds all over the aky, and heavy dark ones in the W.
		9	6 A. M	•	25.515	716	Sun and clou le; wind fresh from S. 100 W.
Commence Inte 16	,	9	6 30' A. M.	•	23.882	71.3	C.ear; a few clouds in the W. horizon. Wind W.

Fort Laramie.

Date	Hour.	Ţ.	Attached thermometer.	ပ	Attached thermometer.	i emperature of the air.	Wet bulb.	Remarks.
uly 16	6	25.801	87.5					
		25.784	68	ı	1	92.5	•	Cloudy; strong west wind.
	4	25.744	72.2	•	' 1	69.3	1	Sun and clouds; ii th wind, W. 16° S.
	10	25.734	83.5	1	•	85	1	Entirely clouder; moderate wind, S. 8º W.
	0	25 761	78.7	1	1	80.4	1	Entirely clouded; mederate wind, S. 80 W.
17		25.842	72.6	•	1	7.4	59.5	Cloudy, win I light NW ; gale from S. daring night
	o	25.852	76.3	25.831	80.7	77	1.99	Cloudy, wind light A W.; gale from S. during night.
	12	25.840	816	25.8:0	66	96	7.1	
1	4	25.771	86.7	25.745	92	06	,	Wind V. 60° E.
	Super	25.782	22	25.743	83	1	65	Wind N. 60° E.; rain in W.; thunder and lightning.
38	•	25.803	70.5	25.785	73.3	68.5	09	
	9	25.800	63.5	25.762	66.7	64	619	Churdy; calm.
	8	25.821	62	25.840		59.2	,	Moderate wind W.; showers, with thunder and lightning.
	10	25.863	8	25. +26				
	11	25.881	67	25.833		,	1	Light air from S '.: c'oudy.
	13	25.900	73.6	25.851	78.5	73	99	Wind light from S
	60	25.843	78.6	25.805	82.3	89	1	" in I moderate, 8. 33° E.
	9	25.835	80.6	25.806	85.7	08	66.5	Wind E.: moderate.
	9	25.833	78.5	25.755	82.7	78.3	1	Wind E.; moderate.
•	7	25.840	75	1	,	73.4	,	Calm.
	10	25.862	64.2	25.810	5	63	•	Light wind from E.
6	9	25.860	64.5	25.813		68.5	,	Calm and clear.
	•	25.904	73.2	25 840		19		
	01	25.913	2	25 877	20.3			E. wind fresh; sun and c'ouds.
	130	25.890	82.3	25.846		<u>z</u>	65.5	wind light, E : sun and clouds.
	9	25.812	75.8	25.775	78.7	92	6.5	Rain in squalls; wind very fresh, E.
	7	25.813	71.5	25.765	13.9	73	64	Wind moderate, S. 70° E.; doudy.
	o	25 850	65	25 805	68 5	•	•	High wind from E.
20	9	25.811	61.3	25.760	64.6	3	,	Light E. wind; cloudy.
	0	25.842	82.6	25.803	2.7	25	69	Wind fresh from E ; c'ouay.
	12	25.791	85.4	26.070	16	9.5	70	" ind very fresh from E.; appearance of rain.
	9	25.753	70.2	26.105	72.3	75	19	SE., very fresh: raining in se
	•	25.724	81.7	26.096	88.5		1	Caim. [thunder and lightning.

Observations among the Wind River mountains.

Station and date.

Hour.

Thermometer. T.

Observations among the Wind River mountains.

Light E. When E. Coudy.

Wind fresh from E.; appearance of rain.

Wind SE., very fresh; raining in squalls since three; sharp
Wind SE., very fresh; raining in squalls since three; sharp

Calm.

18281

32821

64.6 84.7 91 72.3 68.5

25.760 25.803 26.070 26.105 26.096

61.3 82.6 85.4 70.2

25.811 25.842 25.791 25.753 25.724

Station and date.	Hour.	ij.	Thermometer.	Remarks.
11	- 5h. 30m. p. m	20.532	28	Wind S.; clear sky.
Island lake, of August 14	Sunset Between daylight	20.522	39	Wind S.; at dusk, a gale from NW.; continued till late in the night. Wind S.; sky bright.
In a gap of the central chain, of Noon	Noon -	19.401	20	Wind S. 40° W.; bright, with clouds.
Camp at Island lake, of Aug. 14 5 p. m.	5 p. m.	20.643	55.5	Wind light from S.; blue sky, much covered with heavy masses of cumuli. Wind S., but the cumuli came over the mountains from N.
Camp at Island lake, of Aug. 15	of Aug. 15 Between daylight	20.662	40.2	Sky clear; calm.
Do do do Lake below the summit, of Au-	and sunnse.	20.672 20.450	40.3	Do Wind N.; clear; some cumuli.
gust 15. Highest point of the Wind River 1 p. m.	1 p. m.	18,320	45.3	Wind S. 35° W.; clear and clouds.
Camp at Island lake, of Aug. 15 Between daylight	Do Sunset Between daylight	18.293 20.642 20.651	44 52 41.5	Do do do Wind N.; some clear cumuli. Do do

Register of meteorological observations made by Dr. G. Engelmann, at St. Louis, Missouri.

Barometer (E.) 60 feet above low-water mark of the Missier ; pi, or, according to Mr. Nicollet's observations, 442 feet above the Gulf of Mexico.

			Thermometer.	meter.			
Date.	Hour.	Baroneter.	Attached.	Frec.	Wind.	Rain.	Мешоганда.
1842.	Sunrise		Degrees.	Degrees.	1	Inches.	Wanter slave
	6	- 29.31	72	26	4 %	0.10	Do.
	12	- 29.28	75	818	SE.	ı	Do.
	m	- 29.27	92	75	•	1	Beginning to rain; thunder.
	6	- 29.15	73	- 29	1	1	Cleaning up.
63	Sunrise	'	1	99	S.	98.0	Overcast.
	63	- 29.08	7.1	65		_1	Heavy rain; thunder.
	9,	- 29.01	72	75	•	1	Clouds; sunshine.
	12	- 28.91	75	80	SSE.	,	Stormy; overclouded.
	m.	- 28.79	77	83	où.	1	Nearly clear; few clouds.
	33	- 28.78	77	1	SSW.	1	Heavy storm beginning; hurricane at Athens, 40 miles SE.
	4	- 28.84	77	20	SW.	1	Thunder storm past.
	6	- 28.90	92	71	•	1	Distant thunder.
က	Sunrise	1	1	. 99	wsw -		Overclouded.
	6	- 29.15	71	.33	WWW.	1	. Bo.
	12	- 29.17	7.	. 75	WNW.	1	Clouds; sunshine.
	'n	- 29.17	9.2	18	WNW.	•	Nearly clear.
	6	- 29.18	92	11	1	1	Clear.
7	Sunrise	1	1	65	SE.	0.08	Nearly clear; a little hazy.
	6	- 29.23	77	83	SE.	1	Do do.
	122	- 29.17	83	87	SE.	,	Do do.
	က	- 29.13	82	93	SSE.	,	Nearly clear: light clouds.
	6	- 29.12	83	18	1	1	Overclouded; thunder storm and rain at 11 o'clock.
S	Sunrise	1		7.0	N.	1	Overclouded.
	6	- 29.32	79	92	N.	1	Clouds; sunshine.
	12	- 29.35	49	79.5	NNW.	ı	Hszy; sun faint.
	8	- 29.31	08	81	NNW.	1	Do.

Do

Nearly clear; light clouds.
Overclouded; thunder storm and rain at 11 o'clock.
Overclouded.
Clouds; sunshine.
Hazy; sun faint.
Do.

87 93 . 81 70 76 79.5

883 83 80 80 80

29.17 29.13 29.12 29.32 29.35 29.35

Meteorological observations at St. Louis-Continued.

			Thermometer.	meter.		•		
Oate.	Hour.	Barometer.	Attached.	Free.	Wind.	Rain.	Memoranda.	
1842.			Degrees.	Degrees.		Inches.		
June 13	10	- 29.40	74	, 5	NW.		Clear.	
14	Sunrise		1	58	SW.	1	Da	
	6	- 29.39	74	76	SE.		Hazv.	
	12	29.36	75	18	8W.		Nearly clear.	
	m	- 29.34	7.7	82	SW.	ı	Clouds: sunshine	
	10	29.32	75	67	1	•	Cloudy: thunder clouds	
15	Sunrise			64	SW	1	Clouds, unashing	
	6	- 29.35	92	78	W.	1	Do	
	12	29.32	77	85	SE		Nearly clear	•
	34	- 29.29	08	98	S.F.	ı	Overslanded drope of min at anneat	
	10,	29.28	77	17	-	1	Clouder Clouder and Comments	
91	Sunrise			52	NS.	•	Clost	
	6	29.33	42	11.	SW		Cloude: sunshine	
	12	29.31	80	81.5	SW		Do.	
	8	- 29.29	66	85.5	WSW	1	Nearly clear	
	10	29.31	98	112	WSW.		Clear, crear	
17	Sunrise		1	64	NE.	1	De	
	6	- 29.25	81	83	SE.		Clouds: smshine.	
	12	- 29.19	83	86	1	•	Do.	
	es	- 29.13	85	88	où.	1	Heavy clouds: sunshine.	
	10	- 29.11	83	75		•	Clouds: moonshine.	
18	Sunrise	1	1	72	W.	0.0	Cloudy: drong of rain.	
	6	29.68	08	81	W.		Cloudy: sunshine.	
	12	- 29.07	65	77	NW.	1	Some rain, some thunder	
	es	- 29.07	83	18	NW.	1	Cloudy	
	12	- 29.14	11	69	NW.	,	Do.	
19	Sunrise	,	1	69	NW	•	Clear	
	•	- 29.22	71	89	NW.	ı		
	13	- 29.27	73	72	NW.	1	Clears few clouds.	
	*	- 29.31	75	77	NW.	1	Do	
	20	- 29.36	71	63	NW.	•	Clear: light clouds.	

77 - 17 73 75 75 75 75 75 75

Meleorological observations at St. Louis-Continued.

														night.																	
Memoranda.			Clear	Do.	Nearly clear.	Somewhat hazv.	Nearly clear: some clouds.	More clouds.	Stars din.	Hazy; sun faint.	Clouds: sunshine.	Cloudy; sunshine; wind.	Nearly clear.	Thunder; no rain; heavy thunder at night.	Some rain; cloudy.	Clearing up.	Sprinkling of rain; vaining.	Overclouded; raining hard.	Clear; rain in the night.	Overclouded; some rain.	Sprinkling of rain.	Raining.	Overclouded.	Clear.	Do.	Do.	Do.	Do.	Do.	Hazy; sunshine.	(
Rain.		Inches.	-	1	t	1	ı	1	1	1			1	.1	1.75	1	1	0.21	1	0.19	0.11	0.03	,	1	1	ı	1	,	1	1	
	•		•	1	-	'	,		-	1	-,	ı	1	- 400	Ī	B	•	,	1		•	1	1	1	•	•	•	•	•	b	
Wind.		,	WNW	WNW	SW	vi.	oż	SSW	'	ś	or or	Ó	Ó		1	SSW.	W.	WNW.	NN	W.	W.	W.	NW.	3	SW.	SW.	SSV	SSW.	n	SW.	
meter.	Free.	Deprees.	88	12	89	84	68	16	77	74	85	87	90	80	99	49	94	73	09	89	65	. 67	29	09	56	89	80	83	70	2.0	
Thermometer.	Attached.	Degrees.	82	500	1	08	88	98	84	1	61	83	85.5	83	,	wh	<u>ر</u>	رين	72	1	89	69	89	62	1	69	74	92	75	-	
Barometer.			29.37	29.36		29.34	29.31	29.27	29.28	1	29.21	29.16	29.14	29.13	1	29.24	29.29	29.30	29.34	1	29.37	29.38	29.35	29.37	1	29.38	29.37	29.35	29.37	-	
Hour.			00	10 -	Sunrise -	6	12		- 01	Sunrise	- 6	. 21		10	Sunrise -	6	12		- 01	Sunrise -	- 6	12		- 01	Sunrise	83.	12	3	10	Sunrise -	
Date.		1842	June 27	-	28				-7	562	-				30		1	-		July 1 8				-	63					က	

29.44

77 70.5	i o	0000	84 00		, vi		. W.	69 NW			NE	NE	NE.	NE.	ន្ទាំ	SE.	SE.	SE.	SSE	1 00	WNW.	NW.	NW.	NW.	-	W. C.		ENE.	1	SE Do.	•	•	•	•	•
70.5	2 0	ø 0									NE.	NE.	NE.	NE.	ធរ	SE.	SE.	SE.	SSE.		WNW.	VW.	. W.	. W.		W. W.	NE.	ENE.		SE.	SSE.	SE.	SE.		
70.5	o o	000									NE.	NE.	NE.	NE	ស់	SE.	SE.	SE.	SSE.		WNW.	W.	W.		- 11114	W MA	Z.	ENE.		SE.	SSE.	SE.	SE.	12 0 0 01	95
	8	13	84	81	20	89	89	69	2.5						,							H	4	4	1	46	1								
24.1									9	19	54	29	74	75	62	58	7.1	င္တ	85	2.2	99	89	69	20	64	27	7.2	79	19	62	78	85	85	71	9
	1 2	75	78	78	. 77	ı	7.4	73	72	69	1	20	72	72	69	1	73	79	81.5	6.	77	76	75	74	20	1 2	73	73	17	ı	74	9.4	78	1	1
29.43	00 00	29.39	29.31	29.29	29.28	1	29.30	29.32	29.31	29.39	1	29.48	29.46	29.44	29.43	1	29.36	29.28	29.22	29.17	29.26	29.30	29.33	29.35	29.41	00 00	29.49	29.46	29.45	1	29.50	29.50	29.46	29.45	١,
,	1	•		•	•	-	•	•	•	•	,	1	-	•		-	•		i			•	•	•	•	1			•	,	1	,	•	i	•
Sunrise	Sunnse	6	12	က	11	Sunrise	6	12	က	10	Sunrise	6	-	က	10	Sunrise	6	12	က	10	Sunries	9	12	က	10	Sunrise	n 6	3 62	10	Sunrise	6	12	က	10	Sunrise

Meteorological observations at 3. Louis-Continued.

12 2.9.47 3.2 8.8 8.8 1.0 1.	Date	H	Base	Thermo	Thermometer.	W:1		X	*
12	, vanc.	·inom·	Darometer.	Attached.	Free.	w ma.	rain.	McHorathur.	
12	1842.			Degrees.	Degrees.		Inches.		
3 29.45 84 90 SE. - 9 25.45 81 74 SE. - 9 25.45 78 85 SE. - 12 29.38 86 89 SE. - 12 29.38 84 87 SE. 12 29.39 84 SV. - 12 29.42 80 76 NW. - 94 29.54 80 76 NW. - 94 29.54 80 76 NW. - 12 29.54 82 NW. - - 8 29.54 78 NW. - - 8 29.55 82 NW. - - 8 29.55 82 NW. - - 8 29.56 83 NW. - - 10 29.55 83 S SW. -	July 11	12	29.47	33	88	SE.	1	Clear.	
Sunrise 29.42 81 74 SE. 59.42 81 74 SE. 69 SE 20.41 82 83 SE. 69		e	29.45	84	90		1	Do.	
Sunrise		30	29.42	881	74	SE.	1	Ď.	
9 25.45 78 85 85 85 85 85 85 85 86 88 86 88 8	12	Sunrise	,	1	69	SE.	1	Do.	
12 29.41 82 88 SE. - 3 29.38 86 89 SE. - 10 29.38 83 75 SW. - 12 29.39 82 84 SW. - 12 29.39 84 SW. - - 12 29.39 84 SW. - - 12 29.39 84 SW. - - 94 29.42 80 76 NW. - - 94 29.54 80 76 NW. - - 94 29.54 80 81 SW. - - 11 29.54 78 NW. - - - 8 29.54 78 NW. - - - 8 29.54 78 NW. - - - 8 29.61 76 NW.		5	25.45	78	85	SE.	•	P.	
3 29.38 86 89 SE. -		12	29.41	82	88	SE.	ı	Clear: few light clouds.	
10 29.38 83 75 SE. Sunrise - 70 SW. - 12 29.39 84 82 NW. - 12 29.39 84 82 NW. - 12 29.39 84 82 NW. - 12 29.42 80 76 NW. - 94 7 76 NW. - - 12 29.54 80 76 NW. - - 94 29.54 82 84 NW. - - 12 29.54 78 76 NW. - - 8urise - - 68 NN. - - 11 29.65 76 76 NW. - - 8urise - - - - - - 11 29.65 83 86 ENE. -		· •	- 29.38	98	68	SE.	1	Clear	
Sunrise - - 70 SW. - 12 29.39 84 82 NW. - 3 29.39 84 83 NW. - 3 29.39 84 83 NW. - 10 29.42 80 71 NW. - 94 29.54 80 76 NW. - 12 29.54 82 84 NW. - 13 29.54 78 70 NWW. - 12 29.54 78 NW. - - 12 29.54 78 NW. - - 12 29.55 80 80 RW. - - 12 29.56 76 70 NW. - - 11 29.61 80 80 RW. - - 10 29.53 81 86 RW. -		10	29.38	883	75	SE.	,	Do.	
9 29.39 82 84 SW	13	Sunrise	1	i	02	S.W.	,	Sunshine: clouds.	
12 29.39 84 82 NW. 0.17 3 29.39 84 83 N. - 10 29.42 80 76 NW. - 9½ 29.54 80 76 NW. - 12 29.54 81 82 NW. - 12 29.54 78 NW. - - 10 29.54 78 NW. - - 8 29.54 78 NW. - - 11 29.55 78 NW. - - 11 29.56 80 80 ENE. - 20 76 76 NE. - - 11 29.56 83 85 ENE. - 10 29.53 84 86 ENE. - 10 29.53 84 86 ENE. - 29.49 82		6	29.39	88	84	SW.	,	Do do.	
3 29.39 84 83 N. -<		12	29.39	84	88	NW.	0.17	Stormy: thunder storm.	
Sunrise - 29.42 80 71 NW 60		8	29.39	84	83	1	•	Clouds: sunshine.	
Sunrise - 29.54 80 76 NW 12 29.54 80 76 NW 12 29.55 81 81 82 NW 10 29.54 78 NW 10 29.54 78 NW 10 29.54 78 NW 10 29.50 NW 10 29.50 NW 10 NW		10	29.42	08	7.1	•	•	Clear	
94 - 29.54 80 76 N.W	14	Sunrisc	ı	1	09	NW.	1	Do.	
12 29.53 81 82 NW. 3 29.54 82 84 NW. 10 - - - - - Sunrise - - - - - 12 29.59 78 79 NE. 11 29.56 76 NE. - 2 - - 60 ENE. 11 29.56 80 80 ENE. 9 29.51 80 80 ENE. 10 29.53 81 73 8 29.53 81 73 8 8 ENE. 9 - - 10 29.53 81 73 8 8 8 ENE. 9 - - - 8 8 8 ENE. 10 29.54 78 88 12 29.49 82 8 12 29.49 82 8		- 56	29.54	08	92	N.W.	1	Clear; few clouds.	
3 29.54 82 84 NNW. 10 29.54 78 70 NNW. 8 29.61 75 68 NN. 12 29.59 78 79 NE. 11 29.56 80 83 NE. 111 29.66 76 76 70 Survise - - 60 ENE. 12 29.63 83 85 ENE. 13 29.53 84 86 ENE. 10 29.53 84 86 ENE. 12 29.54 84 86 ENE. 12 29.54 84 86 ENE. 12 29.54 88 89 ENE. 12 29.54 88 88 88 12 29.49 88 88 88		12	29.53	81	. 83	NW.	,	Clear.	
Sunrise - 29.54 78 70 NNW 58 N 5		es	29.62	83	84	NNW.	1	Do.	
Sunrise 58 N		10	29.54	28	70	NNW.	1	Do.	
8 29.61 75 68 NNE	15	Sunrise	1	1	28	N.	,	Do.	
12 - 29.59 78 79 NE		00	- 29.61	75	89	NNE.	1	Do.	
3 29.55 80 83 NE. - Sunrisc 29.66 76 76 70 12 29.61 80 ENE. - 12 29.53 84 86 ENE. 10 29.53 84 86 ENE. Survise - - 66 SW. 12 29.54 78 89 SW. 12 29.54 82 86 SW.		12	- 29.59	7.8	79	NE.	1	Do.	
Sunrise - 29.56 76 76 70 ENE 60 ENE 12 29.58 83 85 ENE 10 29.53 84 86 ENE 60 ENE 60 ENE 60 ENE 60 ENE 60 ENE 60 ENE 60 ENE 60 ENE 60 ENE 60 ENE 60 ENE		3	29.55	08	83	NE.	1	Do.	
Sunrisc - 29.58 83 86 ENE 6 80 ENE 6		=	29.56	20	20	,	,	Do.	
29.58 83 86 ENE	91	Sunrise	,	1	90	ENE.	,	Do.	
29.58 83 85 ENE 66 SW 68 SW 68 SW		6	- 29.61	08	80	ENE.	,	. Do.	
29.53 84 86 ENE 66 8W 29.49 82 88 8E 6 88 8W 29.49 82 8E 6 88 8E		12	29.58	83	85	ENE.	1	Ď	
29.53 81 73 SW 66 SW 29.54 78 SW 29.49 82 88 SE			29.63	84	98	ENE.	•	Clear; light clouds.	
29.54 78 79 SW 29.49 82 88 SE		10	29.53	18	73		,	Clear.	
29.54 78 79 SW 29.49 82 8E	17	Sunrise		,	99	SW.	•	Do.	
- 29.49 82 8E		6	29.54	7.8	79	8W.		Do.	
		12	29.49	83	88	SE.	•	Do.	

91 76.3 71

18 Sunrise

Do.
Dr.
Clear; light clouds.
Clear.
Do.
Do.

ENE. ENE. SW. SW.

88 86 86 66 88 88

883 84 81 81 82 82

29.61 29.58 29.53 29.53 29.54 29.64

為

Overclouded: rain at 8 o'clock.
Overclouded.
Very dark; heavy rain for a few minutes.

88 86 67

29.12

Meteorological observations at St. Louis-Continued.

12 29.56 87 93 E.	Ę	,	Romanotor	Thermometer.	meter.	Pri M	De:	Managerial	
12 29.56 87 93 B. Inchet. 3 29.52 89 92 NE. - 10 29.52 89 92 NE. - 10 29.52 89 92 NE. - 10 29.53 88 93 NE. - 4 29.41 85 84 NW. - 4 29.41 85 84 NW. - 10 29.45 83 76 NW. - 20mrise 29.46 83 87 SE. - - 3 29.44 87 SE. - - - 9 29.44 87 SE. - - - 112 29.42 83 87 SE. - - 2 29.42 83 86 87 SE. - - 3 29.35 84 <	Date	Troni.	Darometer.	Attached.	Free.			SEOTIS FOREST	1
12 29.56 87 93 E	1842.			Degrees.	Degrees.		Inches.		
3 29.52 89 92 NE. -	July 25	12	29.56	87	93		1	Somewhat cloudy.	
Sunrise - 29.50 86 83 93 SE 0.12 Sunrise - 29.45 85 82 SW		63	29.52	68	92	NE.	1	Somewhat cloudy; hazy; sun hot.	
Sunrise - 29.53 88 93 SE 0.12 1		10	29.50	98	83	1	1	Hazy; moon faint.	
9 29.53 88 93 SE	56	Sunrise	•	1	77	SE.	0.12	Hazy; nearly clear.	
1		6	29.53	88	93	SE.	1	Clouds; thunder storm at 11 o'clock.	
4 29.41 85 84 NW. - 10 29.45 83 76 NW. - Sunrise 29.46 83 85 85E. - 12 29.46 83 87 8E. - 12 29.42 87 8E. - - 2 29.42 87 8E. - - 3 29.42 82 87 8E. - - 9 29.42 82 87 8E. - - 11 29.42 82 87 8E. - - 3 29.42 84 87 8E. - - 12 29.37 84 87 8E. - - 5 - - - - - - - - 8 - - - - - - - - - - - - - - - - - - -			29.47	85	83	SW.	1	Overclouded.	
Sunrise - 29.45 83 76 NW		4	29.41	85	84	NW.	ı	Do.	
Sunrise - 29.46 83 85 88E - 6.01 2 29.44 87 87 8E - 6.01 2 29.42 83 87 8F 8E - 6.01 3 - 29.42 82 82 87 E - 6.01 11 - 29.42 82 82 82 8E - 6.08 12 - 29.39 8E 87 8E - 6.08 10 - 29.37 84 87 E 6.06 Sunrise - 29.37 84 87 E 6.06 10 - 29.38 83 77 E 6.06 10 - 29.38 83 77 E 6.06 11 - 29.37 84 87 8E - 6.06 12 - 29.37 83 82 E 6.06 13 - 29.37 83 82 E 6.06 14 - 29.37 83 82 E 6.06 15 - 6.06 16 - 76 8E - 75 17 - 8E - 75 18 - 6.06 18 - 76 8E - 75 19 - 29.37 83 82 E 6.05 10 - 29.38 83 83 82 E 6.05 10 - 29.37 83 82 E 6.05 10 - 29.37 83 82 E 6.05 10 - 29.37 83 82 E 6.05 10 - 29.37 83 82 E 6.05 10 - 29.37 83 82 E 6.05 10 - 29.37 83 82 E 6.05 10 - 6.05 10		10	29.45	83	92		1	Do.	
9 29.46 83 85 SSE. - 12 29.44 87 87 SE. - 3 - 29.40 - 91 E. - 3 - - 94 E. - - 111 - 29.42 83 77 E. - - 12 29.42 83 77 E. - - - 12 29.39 86 87 SE. - - - 3 29.37 84 87 SE. - - - 6 - - - - E. 0.06 8unrise - 29.37 83 85 SE. - - 12 - - - - - - - - 9unrise - - - - - - - - - - - - - - - - - - - <td>27</td> <td>Sunrise</td> <td>1</td> <td>ι</td> <td>74</td> <td></td> <td>1</td> <td>Nearly clear.</td> <td></td>	27	Sunrise	1	ι	74		1	Nearly clear.	
12 29.44 87 87 SE. 0.01 2 29.40 - 91 E. - 0.01 3 - - 94.2 88 87 E. - - 111 -		6	29.46	83	85		1	Nearly clear; few clouds.	3 1
2 29.40		12	29.44	87	87		0.01	Sunshine; thunder clouds all round; soon afterward, storm	1 .
2 29.40								and rain from E.	
3 -		22	29.40	ı	16				
Sunrise - 29.42 83 77 E		8	•	88	87		•	Overclouded; windy.	
Sunrise 29,42 82 82 82 82 82 82 82 82 82 82 82 83 84 87 82 87 82 87 82 87 82 87 82 87 82 87 82 87 82 83 83 83 84 84 85 82 82 82 82 82 82 82 83 83 83 83 84 84 84 84 84 84 84 85		11	29.42	83	77		1	Cloudy; stars faint.	
9 29.42 82 8E SE	28	Sunrise	1	1	75		,	Overclouded.	
12 29.39 86 87 8E 0.08 3 - 29.37 84 87 8E 0.08 6 E. E 0.06 10 - 29.38 83 77 E 0.06 9 - 29.37 83 85 8E 12 - 29.37 83 85 8E 12 29.34 87 86 8E 0.06 8 29.37 83 88 E 3 29.27 83 88 E 0.05 5 8SE 0.05 9 29.26 81 76 8 9 80 29.26 81 76 8 9 29.26 81 76 8 9 80 29.26 81 86 8		6	29.42	82	85	SE.	1	Do.	
3 29.37 84 87 SE 0.08 6		12	29.39	85	87	SE.	1	Cloudy; sunshine.	
6 E. 0.06 10 - 29.38 83 77 E 0.06 Sunrise - 29.37 83 85 85 8E 29.27 83 82 E 3 - 29.27 83 82 E 5 5 5			29.37	84	87	SE.	80.0	Thunder and rain between 1 and 2 clcck.	
10 - 29.38 83 77 E 2		9	1	1	1		90.0	Heavy but short thunder storm and rain.	
10 29.38 83 77 E. - Sunrise - - - 75 SE. - 12 - 29.37 83 85 SE. - 3 - 29.27 83 82 E. - - 5 - - - - - - - 9 - 29.27 81 76 SE. - 0.16 9 - - - - - 0.16 94 - 29.16 85 86 85 -						SE.			
Sunrise - 29.37 83 85 8E		10	29.38	83	7.1		•	Cloudy.	
12 29.37 83 85 85 85 85 85 85 85 85 85 85 85 85 85	53	Sunrise -	1	•	75			Do.	
29.27 83 82 E. 0.05 29.27 83 82 E. 0.05 29.25 81 76 8 0.16 29.16 85 86 8		6	29.37	83	85		ı	Nearly clear; light clouds.	
29.27 83 82 E. 0.05 - 29.25 81 76 S 0.16 - 29.16 85 86 S		12	29.34	28	06		ı	Heavy thunder clouds SW.; thunder storm and rain at 1	
29.27 83 82 E 0.05 						9		o'clock.	
29.25 81 76 8 0.16 8 29.16 85 86 8		69	29.27	83	83	<u>'</u>	0.02	Overclouded.	
29.25 81 76 S 0.16 29.16 85 86 8		50	1	-	1		0.25	Heavy thunder storm; rain fifteen minutes.	
29.16 85 86 86		6.	29.25	81	92		0.16	Cloudy; rain at night.	
- 29.16 85 86 8.	30	Sunrise -	t	1	9,	oi oi		Cloudy.	
		- 76	29.16	85	98		,	Some clouds; sultry.	

Nearly clear; light clouds.

Heavy thunder clouds SW.; thunder storm and rain at 1
Heavy thunder clouds SW.; thunder storm;

Overclouded.

Heavy thunder storm; rain fifteen minutes.

Cloudy; rain at night.

Cloudy.

Some clouds; sultry.

0.05

29.27 29.25 29.16

0 00 00 ·

75 85 90

	1 12	-	29.11	_	98	98	BW.	•	0.0	Overclouded: rain at 2 o'clock.
	80	•	29.12		82	88	NW.	•	1	Overclonded.
	9	•	1	_	1	1	Z	•	. 0.07	Very dark: heavy rain for a few minutes.
	10	•	29.25		78	67	NNE.	•	1	Windy: very dark.
31	Sunrise	•	ı	_	ı	28	NNE.	•	ı	Overcast
	6	•	29.44	-	69	65	NNE.	•	1	Do.
	12	•	29.45		71	11	NNE.	•	•	Nearly clear: windy.
	က	,	29.45	_	72	74	ż	•	ı	Clear: windy.
	.10	•	29.50	_	69	29	z	•	,	Da.
-	Sunrise	•	ı		1	52	NE.	٠	•	Clear.
	6	•	29.62		69	29	NE.	•	ı	2
	-	•	29.61	_	73	74	NE.	•	1	Ď.
	က	•	29.59		74	75	NE.	•	1	Ď.
	10		29.61		70	19	NE.	•	1	D.
C.S	Sunrise	•	•	_	1	52	NE.	•	1	Ġ
	6	-	29.71		20	69	ENE.	•	1	Ď.
	12	1	29.69		73	74	ENE.	•	1	D.
	34	•	29.65		75	75	NE.	•	1	Do.
	10	,	29.66	_	72	63	NE.	•	,	ď
ಣ	Sunrise	1	1	_	1	55	NE.	1	1	Ď.
	10	•	29.72	_	7.5	92	NE.	•	•	Do.
	12	•	29.71		92	78.5	NE.	•	1	Do.
	က	•	29.67	_	7.9	79	NE.	•	1	Ď.
	6	•	29.65		75	- 29	NE.	•	1	Do.
4	Sunrise	•	1		ı	62	NE.	•	1	Light clouds.
	0	•	29.62		73	74	NE.	•	1	"Do.
	12	1	29.62		75	80	时	•	ı	Overclouded; hazy; sun faint.
	4	1	29.58		11	78	NE.	•	1	Hazy; faint sunshine.
	10	•	29.55		92	89	ENE.	- ₁	1	Some clouds; stars.
5	Sunrise	1	•	—.	1	64	छं	•	1	Clouds; hazy.
	9.4	•	29.56	_	11	78	Ei.	•	•	Clouds; hazy; sunshine.
	12	•	29.53	_	80	80	E E	-	ı	Clouds.
	4	1	29.49		89	83	SE.	-	1	Nearly clear.
	16	-	29.47		79	69.5	SE.	•	1	Ď.
9	Sunrise	1	29.42	_	92	58	SW.	,	1	Fog.
	6	•	29.47	_	78	80	SW.	•	1	Nearly clear.
	12	•	29.46		80	98	SW.	•	1	Clouds; sunshine.
	ಣ	•	29.41	_	82	87	SW.	•	ı	Nearly clear.
	10	•	29.39		81	73	SW.	١	ı	S.
2	0	_	90 95	_	7.6	40	2110	_		ć

Aug.

Meteorological observations at St. Louis-Continued.

Date.	Hour.	Barometer.	Thermometer.	meter.	Wind.	Rain.	i	Memoranda	
			Attached.	Fre.					
1842.	N.		Degrees.	Degrees.		Inches.	3		
August 7	- 46	29.37	77	11				Overclouded.	
	_	29.37	7.9	81.5	W.			Overclouded.	
	6	29.36	81	84	-	_		Nearly clear.	
	104	29.37	08	73	NW.	•		Ď	
œ	Sunrise	1	1	29	NE.			Overcast	
	6	29.39	7.1	65	NE.	•		Do.	
	12	29.40	73	71	NNE			D.	
	8	29.38	7.5	75	NNW.			Clearing up.	
	10	29.37	74	67	NNW.			Clear.	
6	Sunrise	ı	,	61	NNE.	_		Hazy: cloudy.	
	6	29.43	75	73	NNE.			Clearing up.	
	12	29.41	11	88	떠			Nearly clear; clouds.	
	eo	29.40	08	84	ESE.				
	10	29.41	78	7.1	,	_			
2	Sunrise	1	1	89	ESE.	<u>.</u>		Overclouded.	
	6	29.46	75	75	ri Ei	_		å	
	12	29.46	75	77	SE.	<u>-</u>	U	Sprinkling of rain.	
	°	29.45	75	75	οż	٥	0.35	Raining.	
	111	29.44	74	. 89	-	<u>^</u>		Do.	
11	Sunrise	29.43	7.1	64	NE.	0	0.19	Some rain; overcast.	
	6	29.44	72	68	E E	~	2 00	Raining.	
	12	29.44	72	89	범	خ <u>~</u>	√ 25.V	Raining hard.	
	34	29.40	73	20	떨	0	0.14	Overcast.	
	10	. 29.40	72	69	1			Overclouded.	
12	Sunrise -	29.37	20	67	ENE.	0	0.39	Overcast; some rain.	
	08	29.39	72	70.5	ENE.	^	0	Do do.	
	12	29.38	73	77	ENE.	<u>~</u>	~ co.o	P. e.	
	8	29.84	26	28	ENE.	_		Overclouded.	
	1.13	29.81	2	7.1	-NE.	_	_	Ď.	

0.11 S Raining. 0.08 Some rain. 0.46 Raining.

69 78 78.5 73

0.19 0.32 0.14 0.39 0.05

64 68 68 70 69 67 77 71

29.43 29.44 29.44 29.40 29.37 29.39 29.39 29.38

