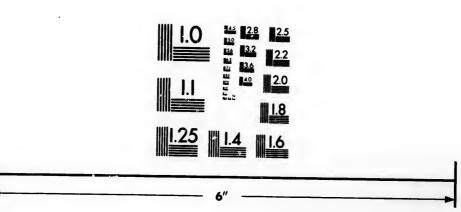


IMAGE EVALUATION TEST TARGET (MT-3)



Photographic Sciences Corporation

บ วั

22 WEST MAIN STREET
WEBSTER, N.Y. 14580
(716) 872-4503

Le Le Le

CIHM/ICMH Microfiche Series.

CIHM/ICMH Collection de microfiches.



Canadian Institute for Historical Microreproductions / Institut canadian de microreproductions historiques



(C) 1983

Technical and Bibliographic Notes/Notes techniques et bibliographiques

	12X		16X		20X		24X		28X		32X
				1							
	item is filme locument est							26X		30X	
	Additional o			:							
	have been of its peut qual lors d'une re	in the text. omitted fron ue certaines estauration ue cela était	Whenev n filming pages b apparais	er possible,	utées texte,		slips, tis ensure t Les page obscurci etc., ont	sues, etc., he best po es totalem ies par un t été filméd la meilleur	have bed ssible im- ent ou pa feuillet d' es à nouv	en refilme age/ irtiellemei 'errata, ur eau de fa	d to nt ne pelure
	Tight bindin along interio Lare liure se distortion le	or margin/ orrée peut c	euser de				Seule éc	ition availa dition dispo holly or pa	onible	escured b	/ errata
	Bound with Relié avec d							suppleme nd du mat			е
	Coloured planches et.							of print va inégale de		ion	
	Coloured in Encre de co	-				V	Showth Transpa				
	Coloured ma Cartes géog		n couleu	ır				etached/ étachées			
	Cover title r Le titre de c		eupnar			V		iscoloured écolorées,			
	Covers resto					V		estored and estaurées e			
	Covers dam Couverture		ie .					amaged/ ndommage	ées		
V	Coloured co							d pages/ e couleur			
origi copy which repre	nal copy avai which may is th may alter a oduction, or v usual method	lable for film be bibliogra any of the in which may a	ming. Fea phically mages In significal	unique, the ntly change	8	qu'il de c poin une mod	lul a été et exemp t de vue l image rej ification (possible di laire qui so bibliograph produite, o dans la mé ci-dessou	e se proc ont peut-é nique, qui ou qui peu othode no	urer. Les itre uniqu peuvent uvent exig	détails les du modifie ler une

The copy filmed here has been reproduced thanks to the generosity of:

Library of the Public Archives of Canada

The images appearing here are the best quality possible considering the condition and legibility of the original copy and in keeping with the filming contract specifications.

Original copies in plinted paper covers are filmed beginning with the front cover and ending on the last page with a printed or illustrated impression, or the back cover when appropriate. All other original copies are filmed beginning on the first page with a printed or illustrated impression, and ending on the last page with a printed or illustrated impression.

The last recorded frame on each microfiche shall contain the symbol → (meaning "CONTINUED"), or the symbol ▼ (meaning "END"), whichever applies.

Maps, plates, charts, etc., may be filmed at different reduction ratios. Those ton large to be entirely included in one exposure are filmed beginning in the upper left hand corner, left to right and top to bottom, as many frames as required. The following diagrams illustrate the

L'exemplaire filmé fut reproduit grâce à la générosité de:

La bibliothèque des Archives publiques du Canada

Les images suivantes ont été reproduites avec le plus grand soin, compte tenu de la condition et de la netteté de l'exemplaire filmé, et en conformité avec les conditions du contrat de filmage.

Les exemplaires originaux dont la couverture en papier est imprimée sont filmés en commençant par le premier plat et en terminant soit oar la dernière page qui comporte une empreinte d'impression ou d'iliustration, soit par le second plat, selon le cas. Tous les autres exemplaires originaux sont filmés en commençant par la première page qui comporte une empreinte d'impression ou d'iliustration et en terminant par la dernière page qui comporte une telle empreinte.

Un des symboles suivants apparaîtra sur la dernière image de chaque microfiche, seion le cas: le symbole → signifie "A SUIVRE", le symbole ▼ signifie "FIN".

Les cartes, planches, tableaux, etc., pouvent 3tre filmés à des taux de réduction différents.
Lorsque le document est trop grand pour être reproduit en un seul cliché, il est filmé à partir de l'angle supérieur gauche, de gauche à droite, et de haut en bas, en prenant le nombre d'images nécessaire. Les diagrammes suivants illustrent la méthode.

1	2	3

1	
2	
3	

1	2	3
4	5	6

errata to

étails


s du nodifier

r une

Image

pelure, on à

32X




BYTOWN AND PRESCOTT

RAILROAD,



ENGINEER'S REPORT.



REPORT

ON THE

location, surveys and estimates

OF THE

BYTOWN AND PRESCOTT

IRAILIROAD.

BY WALTER SHANLY,

CHIEF ENGINEER.



BVTOWN.

PRINTED AT THE "OTTAWA CITIZEN" OFFICE.

1-2277

REPORT.

ENGINEER'S OFFICE BYTOWN AND PRESCOTT RAILWAY,
Bytown,
26th July, 1851.

To the President and Directors of the Bytown and Prescott Railway Company.

GENTLEMEN,-

I am now enabled to lay before you my Report on the final location of the Line selected for the Railway which is to connect the Ottawa, at Bytown, with the St. Lawrence, at Prescott, embracing a detailed estimate of the cost of completing the undertaking;—Maps and Profiles are also submitted, exhibiting the geographical position and facial outline of the Route.

The time occupied in effecting the Surveys and preparing Estimates has somewhat exceeded the period I had hoped would be sufficient to accomplish them. This was owing in part to the very large proportion of heavily timbered lands upon the Route and in part to the additional Surveys required in Bytown and its vicinity, as called for under a Resolution passed at your meeting of 21st May.

The instructions conveyed to me subsequent to your Session of 17th April, adopting the "Kemptville Route, East of the Rideau," as the Line of your Road were followed out, and my surveys and examinations confined wholly to that route.

The opinion I formed last winter of the facilities presented for accomplishing your project at a moderate cost have been satisfactorily borne out by the more searching examinations since made, and, with some few exceptions, which will only slightly affect the General Estimate, I have no reason for pronouncing the advantages presented, for the cheap and speedy construction of a Railway, as less favorable than set forth in my Report of April 17th.

Immediately upon the low lands becoming sufficiently dry to admit of the examinations being carried on to advantage I commenced operations by sending out an exploring party from the Prescott end of the route; this was towards the close of April. In the first week of May, a second party had commenced, at the Bytown end, and by the expiration of that month, a careful Trial-Line had been run—and Levels taken, from one terminal point to the other. The preliminary survey completed, I lost no time in setting the two parties to "locate" the Line definitely, and that branch of the work was pushed forward with all the despatch compatible with taking the necessary pains to seek out a route which, without too great a sacrifice of directness, would combine as many as possible of the advantages which admit of a road being graded speedily and at the same time with economy.

In charge of the party working from the St. Lawrence, I placed

Mr. George Wadsworth, the survey of the Offawa half of the route 1 entrusted to Mr. Alfred W. Sims; both gentlemen having had considerable practice in locating Railroads, under experienced Engineers,

in the United States.

On the 27th May, I received, from your Secretary, a copy of the Resolution, passed at your meeting of 21st that month, deciding upon having a survey made with a view to ascertaining the facilities for carrying the Line to the Canal Basin instead of to Lot letter "O," as suggested in my former Report, and adopted at your meeting of April 17th.

This Survey has been conducted by Mr. James D. Slater, and

every pains have been taken to select the most feasible route.

Departing from the Canal Basin at its South Easterly corner it crosses Concession Line "D" at its angle with "Theodore Street," then Curving to the South passes close in the rear of Mr. McCracken's Distillery, and crossing the Rideau on Mr. Bearmans property falls in with the other Line on Mr. Smith's farm; Lot 13 in the Gore.

I observe from some of the Public Prints that the question of the location of the Northern Terminus is one of keen interest to the people of Bytown, giving rise, as is usual in such cases, to much

diversity of opinion.

In the present instance the rivalry is confined to two points; the one on the East side of, and bordering on the Canal Basin—the other on Lot letter "O," North of the Nunnery and fronting on the

Ottawa.

The two most prominent features to be considered in "trying conclusions" upon such a subject as the one before us, are, firstly, the feasibility of arriving at each of the proposed points, secondly—the abstract merits of each as a fit and proper place for a Railway Terminus.

In such a case as the first mentioned the difference in cost of construction might be such as to warrant the sacrifice of a cry eligible Terminal position to one of inferior merit,—or the reverse might be the case, and the most desirable location adopted, regardless of the cost of reaching it. Instances of both kinds are rife in Railway

History.

In arbitrating between the rival locations at Bytown—and supposing their leading characteristics to be so far antagonistic, the one to the other, that the more eligible Terminus on the one route should present greater difficulties of access than the less desirable one on the other—in such a case it strikes me that the circumstances of your Company would almost compel a decision in favor of that location which would involve the least outlay of Capital. That no such antagonism, as that above supposed, exists in the case under discussion can, I think, be satisfactorily shown; but in order to place before you as distinctly as possible all the relative merits of the proposed Terminal points, and their adjuncts, it will be necessary for me to enter very fully into details; before, therefore, proceeding with my Report as to the line generally I shall first lay before you that portion of it bearing more particularly on the question at issue.

The point where the lines from each of the proposed Termini fall in with one another, and the main Line, is on Mr. Smith's farm, Lot 15 in the Gore of Gloucester:—

In point of cost the longer route has the advantage. The 4.24 miles to Lot "O" can be constructed at less expense than the 2.16 miles to the Canal Basin by a very considerable sum, as I shall pro-

ceed to explain.

This difference of cost, making the longer cheaper of construction than the shorter ronte will be understood at a glance by referring to the Profiles herewith submitted, and from which it may be seen that in the case of the route to Letter "O" there are no cuttings of greater depth than S feet—the average being scarcely 4 feet—and few embankments to exceed 8 feet in height, their average being bing for the material wherewith to form these embankments is in nearly every instance to be found close at hand—either supplied by the cuttings or else by the necessary side-ditches—all at first cost.

On the other hand, in the case of the Basin Route, the valley of the Rideau would have to be crossed by means of an embankment of very considerable magnitude—upwards of one mile in length, with an average height of nearly 15 feet, whilst much of it would exceed 20 feet in height, and containing no less a quantity of material than one hundred and eighty thousand cubic yards. A deep cut would also be unavoidable in order to get through the ridge lying between the Basin and the Distillery; and which alone would involve the removal of more material than the whole 4 miles leading to the Lower Terminus.

The amount of material in this cut would be upwards of eighty thousand cubic yards; a portion of which, by being hauled a great distance, could be applied to forming the embankment on the West side of the Rideau—the remainder should either be disposed of by being cast up on each side of the cut (as in the case of the Deep cut of the Canal), to the detriment of adjoining properties or else hauled, at an increase of cost, so as to be "wasted" on the low grounds bordering on the River.

The construction of the embankments across the valley would be attended with certain difficulties, causing it to cost more than the ordinary value of such work. These difficulties consist in the great distance the material would have to be hauled on the west side of the river and the total absence, within reasonable limits, of any material,

wherewith to make it, on the East Side.

The hauling of material from the cut, for the Western embankment, would add about 70 per cent to the first cost of the Excavation

The absence of material on the east side of the valley leaves no alternative, in order to carry the Track across it, but the construction of a Temporary timber structure of "Trestle work"—deferring the completion of the permanent way until the requisite material could be brought from a distance by means of the Engine and Railcars—which would not be until the whole line was in operation. To any one at all conversant with the working of Railways, the inconvenience and expense attending such a work of construction carried on simultaneously with the ordinary business of the road—on a single-track way—is too obvious to require comment.

The cost of bridging the Rideau River would be nearly equal in

both cases—or the Letter "O" route the width to be bridged would be 400 feet with an average depth of water of 8 feet; against 300 feet width and 15 feet depth of water on the Basin route—the cost of the greater length of superstructure in the former case being fully counterbalanced by the greater amount of masonry required in the latter.

The subjoined Table, embodying the Estimates of both routes, exhibits in what items of construction the difference between them consists, and what would be the actual excess of cost of the one line over the other. The Estimates have been carefully prepared from actual measurements—similer characteristics being supposed for each route, namely, no gradient to exceed 30 feet to the mile; and half a mile of the roadway approaching the Terminus to be graded for Double-Track.

ESTIMATE TABLE.

	B	BAMN ROUTE.				LETTER "O" ROUTE.				
Denomination of Work.	Quan-	Price.	Amo	Amount.		Quan- tities.	Price.	Amount.		
Excavation, cub. yds. Embankment from	85,613	9d.	£ 3,211	12		69,372	9d.	£ 2,226	8.	D
Cuttings. " do, borrowed? " Bridging and Culverts.	49.780 126,792		1,244 6.339 4.580	12	0	11,763	15.	586 4,5 6 0		
Trestle-work, lineal feet. Fencing, Rods. Rost Crossings. No.		3s. 9d. 2s. 6d.	330	10	000	6	2s. 6d.	245 175 310	0	0
Form do. Total cost of Grad	ing,		17,524	i -	4	10		8,154	_	_
Superstructure, 21-6i Ballusting, "	h mile	1,350l. 250l.	2,925 541	0 13	0	4.1	1,350l. 250l.	5,737 1,062		
Toral C	ost,		20.99	2	8			14.954	12	0
Difference in fav	or of I	etter '	0"	Ro	ute	e,	£6,	036 1	0	8

By examining the above Table, it will be seen that there is a difference in the cost of Grading the two Lines of upwards of £9000, in favor of the longer one. This difference is reduced on the completed way to £6000,—owing to the cost of Superstructure being, of course, in favor of the shorter route. I would here beg leave to impress upon you that in no branch of the work should economy be so carefully studied as in the Grading, because in that early stage of your undertaking you will have your chief financial difficulties to encounter.

A comparison of the CHARACTERISTICS of the two routes, in their completed form, is still favorable to the longer one. As respects Gradients, it presents but one plane of 30 feet to the mile, the length of which is 4900 feet—the renainder of the road being level or under 20 feet to the mile.—Whereas the Basin route shows two inclines of 30 feet to the mile, descending both ways to the Rideau, and the joint length of which is 8300 feet.

In their lineal features both lines present the most objectionable curves to be found on the whole route of the Railway—each having two such curves—of about equal length in all cases, but on the route

to Lot Letter "O," both occur either on level or on very gentle Gracdients; whilst on the other route one of them is in conjunction with an ascent,—going Southward,—of 30 feet in the mile.

Thus far I have only dealt with the relative merits of the Routes leading to the proposed Termini. The locations themselves are still

to be considered.

At any point on Lot Letter "O," a Station ground can be constructed at comparatively small expense—the excavation required would be inconsiderable, because the Grade-Line of the road agrees very closely with the natural surface of the land. The first cost of the ground, therefore, would be the principal outlay towards securing abundance of Space.

At the Basin there only exists of level land the narrow margin lying between it and Nicholas Street, affording an area entirely in adequate, if it is worth while to construct the road at all, to accommodate its probable business. Further room should, therefore, be sought for in rear of the Court House, where the surface of the land is from 6 to 15 feet above the 'Grade-Line;' in addition to the first cost of the ground, therefore, every acre of room there required would have to be 'made'—demanding the excavation, and removal, of from 8000 to 25000 cubic yards of material, in other words adding to

the original cost of the ground from £300 to £1000 per acre.

There is one more objection which I have to this location—it is, that by adopting it as the Northern Terminus of your Railway you would retard the accomplishment of the undertaking lwelve months—the magnitude of the works connected with it, and the route leading to it, requiring at least that much more time for completion than would be sufficient to finish all the other works upon the route—to sum up, in conclusion, all the disadvantages attaching to the location in question you would, by selecting it, have to incur an increased outlay of SIX THOUSAND POUNDS, to secure an inferior road—leading to an inferior Terminus—and would sacrifice twelve months of valuable time—which might, otherwise, be employed in earning you a devident on your investments.

I trust that I have succeeded in showing that in an Engineering point of view everything, save distance, is in favor of the lower location, the point I selected when making a general examination of the ground last winter; -because, even at that unfavorable season of the year, any one practiced in such matters, ald see, 'with half an eye,' that no spot within the limits of the Town (East of the Canal) is so cheaply accessible or, when reached, so well adapted for the Terminus of your Railway as Let Letter 'O', and I was then of opinion -as I still am-that economy, both as regards time and money, is an element which, to ensure the success of the undertaking, must enter largely into the construction of the Bytown and Prescott Railway, an opinion in which I am gratified to find I have the support of many who differ from me entirely on the question of 'location'-for in the Proceedings of a partial meeting of Stockholders held some short time since in this Town, for the purpose of bringing before the Public the alleged advantages of the Basin Terminus, I find a Resolution unanimously concurred in to the effect that in constructing this Road "Economy is of all things desirable"-a cardinal maxim-which all true friends of the enterprise should unite with them in inculcating. I will now, with your permission, touch upon the subject in a commercial point of view.

The facilities afforded by the Canal Locks as a medium of contmunication with the River might sound like a valid argument in favor of locating the Terminus at the Basin were the Trade to accrue to your Road from the region of the lower Ottawa likely to prove of such early importance as to warrant a sacrifice of the many advantages which the rival location holds out for the accommedation of all other business; but, though not prepared to go the length of an article which lately appeared in a Bytown Journal (advocating the claims of the Basin location) to the effect that all the merchandise to or from that quarter (the Lower Ottawa) "might be transported the year round by a Horse and Dray," I still think it very certain that the Traffic to be derived from that source will for some considerable time to come rank least in importance of any to which your Road must look for its support: But, supposing it to be otherwise, the space afforded by the Basin would be utterly inadequate to the requirements of a thriving Railway business; and as that business continued to increase, calling from year to year for enlarged land accommodation in the same ratio would the water accomodation continue to 'increase in littleness' until as an adjunct of the Railway the Canal Basin would sink into utter insignificance.

Doubtless at no very distant date the country North of the Ottawa, below Bytown, stimulated by Railway influences, will become a productive region, and a tributary of such importance to your Road as will render it worth while to afford its traders and thoir wares every possible facility for reaching the Rail, at Bytown. When that time does arrive appliances can be constructed directly on the River front, and in connection with your Track, whereby burdens can be elevated and lowered more expeditiously and at less cost than by Lockage, securing to your Road, at the same time, an untrammellled

communication with the Ottawa.

I can point to works on this Continent where Freights are raised and lowered more than five times the height of the Ottawa banks at Lot Letter 'O' (which is 62 feet) by means of Machinery that cost less than half the sum which I have shown would be the excess of cost of the Basin line over the longer one I have recommended,—Machinery which can raise Eight Hundred Tons a day, and at rates, too, with which the Locks could not compete, even were the 'probable reduction of fifty per cent' from the present Tariff to become a fact.

Before dismissing this subject of the Terminus, I would beg leave to place it before you in one other point of view,—that of Appearance—which, however minor a consideration when placed in the scale against Utility, should not be wholly disregarded, where both attributes can be made to harmonize, in legislating in the pre-

mises for the future City of the Ottawa.

Immediately before reaching the Canal Basin the Track, for upwards of halt a mile, would lie in the bottom of a deep, unsightly cut,—much resembling the "Deep Cut" of the Canal,—close by. Through this Trains would skulk into the Town, to reach a Terminus which would, inevitably, be soon built round on all sides—giving it a confined and hampered appearance, and limiting the prospect to an occasional view of the Basin, when it did not happen to be obscured from sight by the presence of a small number of diminutive craft.

On the other hand, the approach to Lot Letter "O" would be, for several miles, on the surface of a fine open country, where Trains would show to advantage—reaching their destination on a fair and level plane, fronting on, and in full view, of the noble Ottawa—a view which can never be obstructed, and the effect of which upon the stranger visiting Bytown would be to create a lively and enduring impression of the beauty of its situation.

The position which I would recommend for this Terminus will be understood by referring to the Map of Bytown, which I have laid before you as an axiliary to this Report.

I propose to run the Track through the centre of McTaggart Street, from the Rideau River to Dalhousie Street, without infringing

on any private property.

Arrived at Dalhousie Street, I would there commence the Branch Track's for Station purposes, and would here strongly recommend the acquisition, by the Company, of as much land North and South of McTaggart Street as it is within their means to secure. It should be bounded on the rear by Dalhousie Street, on the front by the Ottawa—to the South it should reach to Catheart Street, and should stretch as far as Baird Street on the North.

DESCRIPTION OF THE LINE.

Having already described the linear features of the route from the Canal Basin to where it merges in the common line I shall commence the "General Description of the line" at the other proposed Terminal point, which from the reasons above given, cannot fail to be the one

definitely selected as the starting point of your road.

Departing from the Ottawa at the water lots where the new wharves are to be erected I pursue the center line of McTaggart Street to the East Side of the Rideau, making a straight line of nearly '000 feet. This brings us into the Township of Glovester through which the line is less favourable in point of directness than I had anticipated; the trial line was first run over the ground which I had selected in my previous cursory examinations, and was straight from the "L'Orignal Road" to the Southern limits of the township. Tag result of this survey went to show that the ascent of the 'Hogs-Back' Ridge could be accomplished with less labor by keeping nearer to the Rideau. This location has been adopted and the greater facilities it presents for attaining the summit without having recourse to deep cuttings and steep embankments compensates for the increase of distance and curvature consequent on abandoning the straight line.

On leaving the Rideau the line curves rapidly to the South and runs nearly parallel to, and within a short distance of, the River as far as Mr. Billing's, passes close to the rear of his farmyard and curving to the East enters the "Rideau Front" near the centre of the 3rd concession, and continues in a straight line—almost at right angles to the Lots, as far as Lot 17, at which point it is half a mile east of Cunningham's Tavern. Here it deflects to the west, and, intersecting the high road on lot 20, is straight to the southern line of the township, which it cuts at the angle post beween the "Gore" and the 2nd concession.

Gloucester presents less favourable features for the construction of a Railway than any other township on the Route—except Edwards-burgh. There are four important ridges to be cut through—one of which will be "rock"—and the excavation from Bytown to the summit of the "Hogs-Back" will generally be hard clay interspersed with boulders—about two thirds of the distance is through wood-lands—and most of the 'improved' portions being in the vicinity of Bytown will probably cause the land-damages to range higher on this section of the line than elsewhere.

The highest point on the whole route from the Ottawa to the St. Lawrence is met with in this Township—in the vicinity of Cunningham's—and is 244 feet above the former and 126 feet above the latter River.

The distance from the Rideau River at Bytown to where the line leaves Gloucester is 14 miles.

Osgoode,

The Straight line which commences in rear of Cunninghams Tavern continues into the Township of Osgoode for about a mile and a half. It then becomes desirable to bear to the west to avoid a lofty elevation on Lots 7.8. and 9. in the 2d Concession—continuing on this course for about 1½ mile it resumes its previous direction and retains it as far as Lot 34., first concession, where it becomes necessary to deflect strongly to the west, bearing up for Kemptville; on this latter course it reaches the western line of the Township.

The geography of the line as regards Osgoode is as follows:—It enters it on the N. W. angle of the 3d concession and crossing Lots 1 to 10, inclusive, in the second, enters the First Concession on No. 11—and leaves it on No. 3, thence to its point of departure from the Township (Lot 36) it is in what is termed the "Broken Front."

The whole of the Osgoode portion of the route may be termed woodland, showing a large proportion of swamp, but it is all singularly favorable, both as to level and soil, for the construction of a Railway. The soil is for the most part sand; the timber cedar and Tamarac.

The length of the road in this Township will be 9.65 miles and the general level of the ground may be taken at 57 feet above the St. Lawrence.

Gower.

The line through the Township of Gower is perfectly straight (from the last deflection in Osgcode.) It enters North Gower on Lot 38 second Concession—South Gower on Lot 8, eighth Concession and reaches the Oxford line on Lot 14, seventh concession.

The route through these Townships is all a woodland one—chiefly Tamarac Swamp, but with a firm sandy foundation, presenting a level surface and only requiring to be drained and cleared to exhibit a highly favourable aspect for the formation of a Railway.

About 2½ miles of the line lie in North, and 31-5 in South Gower; the surface of the ground is very uniform, lying from 5 to 10 feet above the water of the long level of the Ridea Canal—which is 152 feet above the Ottawa, at the foot of the Locks, and close upon 34 feet above the St. Lawrence at Prescott.

Oxford.
The straight line which commences on Lot 34 Osgoode, and con-

tinues through the last namd Townships enters Oxford to the North of the third concession and runs uninterrupted to within less than a quarter of a mile of the village of Keptville. At this point there is a deflection of 22 degrees—bending for Prescott—of the exact location of the line with regard to Kemptville I shall give a more particular description when I come to speak of Way-stations. From the point of deflection last noted the line is, with one Exception, straight, throughout the Township. It crosses the "Heck's Corner's" Road a little to the west of the Reverend Mr. McDowalls House and the Prescott and Kemptville plank road at the School House on Mr. McCargar's farm—thence crossing the lots almost diagonally it cuts the Southern boundary of the Township on Lot No. 19.

Nearly half the distance through Oxford is in cleared lands—which are for the most part very stoney—whilst the wooded portions in the Southern part of the Township are generally swampy, with a deep coating of vegetable soil—an unfavorable feature which, notwithstanding the uniform outline of the ground, will add considerably to the cost of grad-

ing it.

On leaving Kemptville the land rises to the South until in the eighth Concession it reaches a point 117 feet above the St. Lawrence, this is a ridge of lime stone formation which will involve a cutting of some magnitude,—thence to the Edwardsburgh line the land falls gradually until at that point it is but 81 feet above the St. Lawrence.

The length of Rail in this Township will be 9.28 miles.

Edwardsburgh.

The line continues straight from the Oxford boundary to the eighth concession of Edwardsburgh—then assuming a more easterly direction it crosses the Nation River 1 1-5 mile west of Spencer's mills, from which point to the St. Lawrence there is out one deviation from a straight course.

The route through this Township is laid more to the west than my explorations carried me last winter, whereby the "South Branch of the Nation" is entirely avoided and the ground generally found to be more favorable.

The point where the line strikes the St. Lawrence is one fifth of a mile below Fort Wellington—the line between the Fort and the Town of Prescott has also been fully surveyed—I shall state the reasons which induced me to adopt the former one when speaking just now of the Southern Terminus.

The greater portion of the line through Edwardsburgh is very densely timbered and some of the swamps are of so soft a nature as will probably require the Track to be carried through them on piles—or some other kind of timber structure. The work altogether in this Township will be the heaviest met with in the same distance—there are hard ridges to be cut through on the 6, 7 and 8 Concessions, and the deep cut on the approach to the St. Lawrence will be by far the most important on the whole route—as an offset to these difficulties, however, there is a good deal of sandy soil to be met with and the amount of rock cutting will be inconsiderable—where I most apprehended finding it, close to the St. Lawrence, there will, upon the route I have adopted, be very little to interfere with the grade of the Road.

The highest point of land in Edwardsburgh is found in the ninth

Concession, 122 feet above the St. Lawrence and distant from it nearly 13 miles—thence it falls to the Nation River—which is 8 miles from the St. Lawrence and 481 feet above it.

The distance through Edwardsburgh by Railway measurement is

13,91 miles.

Bridging.

There are but two streams of importance to be crossed upon the route—the RIDEAU at Bytown and the NATION in Edwardsburgh;—making in all about 520 feet of Bridging. All other water courses,—and they are few,—can be crossed by means of simple culverts or bridges of from 10 to 15 feet span.

Southern Terminus.

A By-Law, passed at your meeting of 17th April, fixes the Southern Terminus of your Road within the limits of the Town of Prescott, and further ordains that the approach to it should be between the Fort and the Town, contingent, of course, on obtaining permission from the Ordnance to pass through their lands; in default of such permission being granted, the Track would have to be carried in front of the Ordnance property, on an embankment made in the waters of the St. Lawrence.

Awaiting the decision of the Ordnance Officers, I have had both lines surveyed, and from the result of these surveys consider it a matter of congratulation for the Company that the permission sought for was not accorded in time to render the location, as laid down in the By-law referred to, absolute, without allowing latitude for more extended examinations.

The place which I consider most eligible for this Terminus is in the Bay lying between Frazer's wharf and the projecting point of land

in front of Fort Wellington.

The most judicious way of approaching this situation, both as regards economy of construction and convenience of roads when made will be by carrying the Track in front of the Ordnance Lands and enrying into the Main Line on the farm next below that belonging to Sir James Stuart.

This Track can be so constructed as in no way to interfere with

Ordnance rights, should permission so to do be withheld.

I propose to construct a wharf of Crib-work (similar to that enclosing the Ogdensburgh Railway Depot) from Frazer's wharf to the Point in front of the Fort—1200 feet in length—and to fill in the Bay between this wharf and the shore with material from the Deep cut above: this would afford you an area of about eight acres; space sufficient whereon to 'set up' in business.

The deep cut on the ascent from the St. Lawrence will contain a large amount of material which must be hauled to the river—there being no other way of disposing of it. It could not, therefore, be better applied than in making the embankment whereon to carry the Track to the place laid down as the Terminus, and in filling in behind

the wharfing.

By laying the Track in this manner, it can at any time, or from time to time, to suit existing business locations, be continued up along the shore, at moderate expense, if necessary, to the extreme Western limits of the Town. And when Prescott begins to find its present bounds too narrow to accommodate its increasing commerce and population, the Track can be carried down stream with as much facility as it will have been carried up, and there can, I think, be little doubt, but that it is in that direction, down stream, the Town will extend when its present water front becomes fully occupied.

A Map of Prescott and the vicinity, herewith submitted, will render more clearly intelligible the proposed position of this Terminus.—The relative position of the Terminus of the Ogdensburgh Rail-

way is also shown.

I would here bring under your notice the very great advantage to be derived to your project from the acquisition of that part of the Ordnance property lying between the Queen's Highway and the St. Lawrence River, if the Department could be induced to dispose of it. It would enable you to enlarge your land accommodations as occasion equired, to meet the increased demands of Trade; whilst the material necessary to be removed to bring it to the requisite 'grade' could be advantageously applied to forming more land in the River and extending the water-front.

Should there be no present disposition on the part of the Ordnance Department to dispose of this ground you might perhaps obtain the

'refusal' of it whenever they should decide on selling.

It will be necessary to say a few words explanatory of my reasons for adopting tha Line below the Fort instead of carrying it through the Gully above as laid down in the By-law already referred to.

1stly. The Gully Line would involve the excavation

3dly. The Gully Line would cost more than the

Lower one by not less than. £20.000.0.0

4thly. As a good and convenient Railway Line, the comparison is largely in favor of the Lower Route.

Way Stations.

In laying out Railway Lines, the locating of WAY-STATIONS is the question which, after that of the Termini, generally calls down the loudest anathemas on the Engineers devoted head.

The following points will probably be best adapted, and sufficient in number in the outset, to meet the requirements of the way-

business of your Road.

	1	TABLE	1		
No.	NAME OF STATION.	between Stations.	from Bytown.	From Prescott.	Township.
		Miles.	Miles.	Miles.	
	Byrown,			53.80	Nepean.
1	Cunningham's,	10.95	10.95	42.85	Gloucester.
2	Long Island,	4.85	15.80	38.00	Osgoode.
3	Garlick's,	6.55	22.35	31.45	44
4	Kemptville,	8.65	31.00	22,80	Oxford.
4 5	Sanderson's.	6.10	37.10	16.70	44
6	Spencer's,	7.60	44.70	9.10	Edwardsburgh.
	PRESCOTT,	9.10	53.80		Augusta.

The first named location should accommodate, for some time to come, all the Gloucester business which will not be transacted

directly in Bytown.

The second point is well situated to attrack the Traffic from Metcalf and all the Northern Section of Osgoode—also from a large portion of Nepean, North Gower and Goulbourn. It is situated on the "nine mile road" in rear of Rossiter's tavern, from which it is distant about $2\frac{\pi}{4}$ miles, and is within a little over 2 miles of the Rideau Canal, at the Head of Long-Island.

The Station at Garlick's will be likely to prove an advantageous one. It is less than a mile from Garlick's wharf, on the Canal, and on the direct road from thence to John C. Bower's store in the 3rd Concession of Osgoode—and distant from it about 2½ miles.—A large portion of the business of Marlborough and North Gower, on the West, and of Osgoode, Mountain and Winchester, on the East, will

find its way to this Station.

Amongst the Maps before you is one of Kemptville and its vicinity—showing the location of the Line with regard to the village. The most suitable position for the Station is on the East side of the Creek near by Mr. Barnes' Saw Mill, being just half a-mile from Adams' Tavern. The ground is almost 'ready-made' for Station purposes, and the main Line can be connected by a few hundred feet of Side Track with the navigable waters of the South Branch of the Rideau.

The business to which the Railroad may look forward at this point will be derived from the flourishing Township of Oxford, in which Kemptville is situated, and from Mountain and South Gower, East of the Line—whilst Marlborough, Montague, Wolford and other productive Townships further West, on the Rideau Canal, will here find a cash Market, at all seasons of the year, for their surplus produce and a cheaper one than they have ever yet known wherein to purchase their supplies.

The next point at which I have suggested the construction of a Way-Station is at Mr. Saunderson's Farm, on the Ninth Concession of Oxford—a little West of the "Johnston settlement." It is but 4% miles from "Heck's Corners," and will be a convenient rallying-point for the Settlers of the Northern portions of Augusta and Edwardsburgh and the Southern sections of Wolford, Oxford, South

Gower and Mountain.

Spencer's Station will be situated 11-5 mile West of the Mills, on the new Macadamized Road leading to Prescott. From its close proximity to the "Front," there will probably be less business done here than at any other Station on the route.

CHARACTERISTICS OF THE ROAD.

Distance.

The length of the Line from the West end of McTaggart Street (Bytown), directly above the Ottawa, to where it strikes the St. Lawrence below Prescott, is 53.12 miles—being nearly 10 per cent. longer than an air line between these points; this increase of length is chiefly occasioned by the 'detour' necessary to reach Kemptville,—

notwithstanding which the per centage of increase is small compared to many of the most important Roads in the United States, where the actual distances traversed often exceed air-lines between the Termini by from 30 to 60 per cent.

The whole length of Rail upon your Road, measuring from the above named point in Bytown to Frazer's wharf, within the Town of

Prescott, will be 53.75 miles.

Linear Features.

About 88 per cent of the above distance will be in straight lines, and, excepting close to the Termini, there will be no curves of less radius than 5730 feet; the least radius anywhere being 2865 feet.

Summary of Tangents and Curves.

Straight Line,	47.47		
Curves of 2865 feet Radiu	s.	1.19	
" " 5730 "		2.53	
" " 7640 "		1.08	
" " 10.000 " & ove	er.	1.48	
Miles straight,	47.47		
Miles curve	d,	6.28	
	Total,	•	53.75

There are six tangent lines varying in length from $4\frac{1}{2}$ to $6\frac{3}{4}$ miles each.

Gradients.

There is no gradient on the route exceeding 30 feet to the mile, and of planes of that degree of elevation there are in all but 4½ miles—seventy-five per cent of the whole Line being either level or in inclines of less than twenty feet to the mile.

Summary of Grades.

Level and under 11 feet to the mile, 25.73 miles. From 11 feet to 22 feet "" 13.64 " From 22 feet to 30 feet " " 14.36 "

Total, - - 53.75 miles.

Attached to this Report is a detailed table of Grades, showing the number of Planes on the route—their lengths, elevations, and the order in which they occur. (Appendix "B.")

With two exceptions, the public Highways will all cross the Track at "Grade"—the cheapest of any of the modes that must be resorted to for Railway "crossings." The Highway at Prescott must be passed underneath the Track, involving the construction of a viaduct of some considerable cost; and the Osgoode road, where cut by the Line at Cunningham's in Gloucester, must be carried over the Railway by means of a bridge.

In these Northern latitudes the labor of keeping the Track clear of snow during winter adds not a little to the ordinary expenses attending the maintenance of Railways. Roads having a North and South direction, as yours will, would, in this section of the country, be especially subject to this disadvantage, the drifts being, almost universally, East and West. As an offset to this difficulty, however, your Road will present one very favorable feature; which is, that for more than two-thirds of its length it will stand above the surface of the ground, generally not less than four feet when "ballasted up." This will ensure all that portion of the way from ever being seriously obstructed in the manner referred to, because the sweep of the wind over the elevated surface will be certain to keep it free from any inconvenient accumulation of snow.

At some points of the Line, especially in the Townships of Edwardsburgh and Oxford it will be necessary to have recourse to temporary structures of wood, such as "Trestlework" and "Piling," to convey the Track across hollows where material for making embankments is not at hand, and through Swamps having deep coverings of vegetable soil unsuited to the formation of a Road-bed; such places can all be filled in and the permanent way completed, by aid of the Locomotive and Railcars, long before the the timber will have decayed. The great abundance of timber along the route will admit of all work of the above descriptions being constructed at minimum cost.

Material for 'Ballasting' will be somewhat difficult to be obtained in Gloucester and portions of Oxford—elsewhere throughout the Line it will be found either in the necessary excavations for the roadbed or in such close proximity to it as to allow of the cost of this branch of construction being kept within economical limits.

Estimate.

The Estimate has been prepared with care; the quantities of excavation and other items, coming under the general head of "Grading," having been ascertained by careful calculations and such prices affixed to them as should allow of a fair proportion of the payments being taken, by Contractors, in the Company's Stock, at par,—The great quantity of Tamarac, Cedar, Hemlock, and other suitable kinds of Timber, on, or in close contiguity to the Line should enable you to obtain all wooden materials at a low rate and, to a considerable extent, for Stock. I have estimated the Iron at the price at which it could now be obtained, and I beg leave to remind you how important it is that early contracts be entered into for this essential article. The amount set down for Land-Damages may appear high, but I have estimated that item with a view to your securing more ground within the Town limits of Bytown and Prescott, where property will never be lower in value than at present, than your first requirements may demand. A want of forecast in providing room at the Termini to accommodate the inevitable growth of Railway business has proved an ultimate source of expense and inconvenience, to innumerable Companies.

Estimated cost of one mile of Superstructures.

30.000 ft. **B.** M. Hemlock plank at 27s. 6d. £ 41 5 0 2.200 Ties 10d. 91 13 4 15.000 lbs. Castings $1\frac{3}{4}d$. 109 7 6

6.000 lbs. Spikes 14d.	37	10	()	
100 Tous Iron £9	900	0	0	
Laying Track per mile	75	0	0	
Hauling and distributing material	60	0	0	
Ferging Iron and other contingencies—say	35	4	2	

.£1350 0 0 Total cost per mile

The system of Superstructure for which the above Estimate is designed will be understood from the subjoined brief specification.

The Rail is to be of the "inverted T" pattern and to weigh sixty pounds to the yard. It is to rest on, and be firmly spiked to, cross-ties—which are to be laid thirty-one inches apart from centre to centre. The ties to be of Tamarae or Cedar, seven by nine inches and seven and a-half feet long. Wherever the road-bed can be ballasted previous to the Track being laid the ties will simply be bedded in the ballast-which will be of coarse sand or gravel-two feet in depth; but where, from the absence of such material, the Track will have to be laid at "Sub-grade" the ties will lie on two sills of Hemlock plank—ten by three inches. The position of these subsills beneath the tie corresponding to that of the rails above it. The Rails are to be secured, where they join. by cast Iron chairs, of about twenty pounds weight.

The width of Track for which my Estimates are intended is that known as the "Narrow Gauge,"-4 feet 81 inches between the Rails.

The subject of the Gauge,—one which has given rise to much discussion both on this continent and in Great Britain, -is at present, I believe, engaging the attention of the Railway Committee of the House of Assembly.

The Commercial advantages to which the narrow gauge, especially as regards Canada, can lay just claim so far out-weigh, in my judgment, the alleged—but not yet proven—mechanical superiority of a wider track that I feel satisfied it will be adopted as the gauge for this Province—and certainly nothing short of legislative enactment to the contrary could induce me to recommend any other for your road.

Estimated Cost of Grading and otherwise completing the Road-bed.

830,000 yardş Earth Excavation,	11 ½d.	£39,770	16	8		
28,000 " Rock "	4s.	5,600	0	0		
20,000 Rods Grubbing,	5s.	5,000	0	0		
440 acres Clearing,	£5	2,200	0	0		
25 " Close Cutting,	£6 10s.	162	10	0		
3,000 yards Bridge Masonry,	30s.	4,500	0	0		
8,000 " Culvert do.	11s. 3d.	4,500	0	0		
520 fect Bridge superstructure,	£6 5s.	3,250	0	0		
Foundations for Bridges,		800	0	0		
53 miles Fences & Farm crossing	gs, £100	5,300	0	0		
57 Road crossings,	£15	855	0	0		
Trestle-work and Piling,		4,500	0	0		
Wharfing, &c.,		5,000	0	0		
Land damages,		6,000	0	0		
	Total,			£87,438	6	8,
Per mile cost of 53? m	iles—say,			£1,626	0	

For the above sum, one-fifth of which should be payable in the Stock of the Company, at par, you can have a very perfect Road-way,—completely drained, graded and bridged,—including the purchase

and fencing in of Lands.

The estimate contemplates a single Track, with 'sidings' at intervals of from five to nine miles. The cuts are to be twenty-four feet wide on the bottom, and the embankments to finish fifteen feet on top. The Culverts and Bridge abutments are to be of permanent and durable Masonry, and the superstructure of the Bridges of the most approved combination of Wood and Iron. The ballasting of the Road-bed, which will be a charge in addition to the above estimate of about £250 per mile, will be partly done during the progress of the grading, where material adapted to the purpose is at hand, elsewhere this portion of the work must remain incomplete until after the Road is in operation,—when, by aid of the Cars, it can be finished without preventing the legitimate business of the Railway from being carried on.

Summary of Estimate of Construction.

Grading, Bridging, &c., Ballasting,	"	miles at	250		87,398 13,438	0	0
Superstructure (including Sidings)	56	14	1350		75,600	0	()
Station Buildings, Wood Sheds, &c.,	531	44	200		10,750	0	0
Engineering and Contingencies, 41 per	r cen	t,—say,			7,814	0	0
Total cost of constr	uctio	n, .		£1	95,000	0	0
Average cost per mi	le.			£	3,628	0	0

Thus for the sum of One Hundred and Ninety-five Thousand Pounds you can have, in less than two years from this date, a first class Railroad, possessing highly favourable characteristics, whereby the St. Lawrence can be reached, from Bytown, in one and a half hour—a journey which at present requires from twelve to fifteen hours.

The per mile cost, you will perceive, is but £3,628—Fourteen Thousand Five Hundred and Twelve Dollars,—embracing everything save the "Rolling Stock," and falling very far short of the average

cost of such undertakings on this Continent.

The State of Massachusetts, with a population of 865,000 souls, has now about 1200 miles of Railway, constructed at an average outlay of nearly Fifty Thousand Dollars per mile; and owing to which such has been the increase of wealth and prosperity within the State that, dating from the commencement of Railway enterprise, the city of Boston has more than doubled its population.

The States of New York and Pennsylvania have each from 1000 to 1200 miles of Railway, of which the average cost may be taken at Thirty-five Thousand Dollars per mile. In those, as in the New England States, prosperity seems to have kept pace with the Locomotive; for since the dawning of the Railway era we find that Towns and Villages have become Cities, whilst the Cities, that were Cities before, have increased in size a hundred fold.

The following Table, showing what has been the increase of population during the past twenty years in some of the leading Towns and Cities in the Union, which are peculiarly under Railway influences, may serve to illustrate what are the practical results accruing

from the facilities for social and commercial influence presented by the Rail:—

	Popul	Increase	
NAME OF CITY, &c.	in 1830.	in 1850.	20 years.
Albany,	24,238	49.000	24.762
Buffalo,	8.653	40.000	31.347
Boston.	61.398	150.000	88.602
Brooklyn,	12.041	80.000	67.959
Baltimore,	80.625	140.000	69.375
New York,	203,000	480,000	276.993
Newark.	10.953	31,000	20.047
	203.000	340,000	137.000
Philadelphia,	16.832	31.000	14.168
Providence,	6.474	40.000	33.526
Rochester, Troy.	11.401	25.000	13.599

It is worthy of remark that in the majority of the instances here quoted by far the larger portion of the increase took place in the ten years immediately preceding 1850. With a position unsurpassed by that of any inland Town in Canada and endowed with an unrivalled water power why should not Bytown, with its projected Railway completed, number, in fifteen years from now, its twenty thousand inhabitants?

In addition to the sum above stated as necessary for the construction of the road a further amount would still be required for its equipment with Locomotives and Cars—under this heading you will not be able to do a paying business on a less outlay than detailed in the subjoined:—

Estimate of Rolling Stock.

2 Passenger Engines, 2 Freight do. 2 Service Engines, 2 Passenger Cars, 40 Box Freight Cars, 30 Platform do. do. 35 Gravel Cars,	1st Class, 2nd Class,	£1,750 £1,500 500 165 140 70	£3,500 3,500 3,000 1,000 6,600 4,200 2,450	0 0 0 0 0 0	00000	
			£24,250	0	0	

You may pen your road with a smaller outfit, but it is to be hoped that e'er it has been six months in existence its requirements will exceed rather than fall short of the above Estimate.

For the information of the inhabitants along the route, I have made up an approximate Estimate of the amount which the construction of the road will cause to be expended, for labor and material, in each Township through which it passes. In round numbers it is as follows:—

In Gloucester (including Bytown)	£29,000	0	0
" Osgoode, -	12,500	0	Ø
" Gower -	6,500	0	0
"Oxford,	21,000	0	0
" Edwardsburgh, (including Prescott	41,000	0	0
Duvini do de la company (en la company)	£110,000	0	o

The immediate benefits to be derived to the farming community, in the vicinity of the Line, from the expenditure amongst them of such large sums of money, must be obvious to any thinking man—and the prospect of so considerable an influx of capital should alone be sufficient to silence the too general opposition of the Rate-payers to consenting to their Municipalities taking up Stock in the undertaking.

I have had the Line divided off into Sections—averaging in length about two miles each, and "Test-pits" have been sunk wherever cuttings are required, so as to enable those desirons of contracting for the work to judge correctly of the kind of material they will have to deal with.

Statistics - Sources of Revenue - General Remarks.

Those familiar with the geography and physical characteristics of that Section of the Province known as the "Ottawa Country" cannot fail to have been impressed with the magnitude of its resources, whilst a glance at the map will be sufficient to show that, as regards that district, Bytown holds a most commanding position, warranting at no very far off date to render her the populous Capital of an immense extent of country, richly endowed with all the natural elements of Agricultural and Commercial prosperity.

The portion of the valley of the Ottawa which, without looking to a too distant future, may be considered as likely to come under the influences of the Railway which is the subject of this Report embraces an area of 10,000 square miles; extending from Grenville, 58 miles below, to the head of "Les Allumettes" Island, 120 miles above Bytown; this merely supposes such of that region as is likely to be early amenable to complete civilization, without taking into account the more partial improvements certain to be going forward, contemporaneously, on the yet unsurveyed lands beyond the extreme North Western limits above given.

That Section of the River Ottawa traversing as much of the above described territory, as lies below Bytown, affords an uninterrupted Steamboat navigation of close upon sixty miles—in which distance it receives seven large tributaries—the principal of which, the "Gatineau," falling in one mile below the Town, is supposed to have a course of upwards of 400 miles in length, is ascertained to be 1000 feet wide at 200 miles from its mouth and may be said to drain an area of 1200 square miles—a country abounding in valuable tumber, rich in Iron ore and other minerals and possessing large tracts of land that can be made subservient to the purposes of Agriculture.

North West from Bytown lies the vast region of the "Upper Ottawa," displaying thriving settlements, on each side of the River, for a distauce of 120 miles. This, like the lower division of the Ottawa, is also fed by many tributaries; some of them streams of very considerable magnitude. Beyond and in rear of the settlements are inex haustible forests of Pine and other timber and the soil generally, as far as explored, is deemed well adapted for the support of an Agricultural population.

At Bytown, the navigation of the River is intercepted by the

"Chaudières" Falls and Rapids; round which is a "portage" of eight miles-over a fine macadamized road, to the flourishing village of Aylmer. Thence there are 30 miles of Steamboat navigation to the "Chats" Rapids at which point there occurs a "portage" of three miles, by Railway. From the "Chats' to "Portage du Fort"-30 miles—is also navigable, and here, at 70 miles above Bytown and 200 miles from its junction with the St. Lawrence, below Montreal, we find commodious Steamboats plying on the the spacious bosom of this noble River. Ascending further towards its still far distant, sources, and interrupted but by one inconsiderable Rapid, there are not less than 90 miles of navigable water; reaching from the "Calumet" Falls, 7 miles above "Portage du Fort," to the head of the "Deep River," 144 miles above Bytown. Doubtless the time is at hand when the placid surface of those distant waters, over which, as yet, has only skimmed the frail canoe, will be ruffled by the paddle wheels of the busy Steamer, carrying into these almost unexplored regions the immense supplies annually required by the Hunter, the "Voyagear" and the "Lumberman"—those Canadian "Arabs" whose numbers are now counted by thousands and whose unfixed abodes are in the ever-receding forests beyond.

The streams above referred to, as tributary to the Ottawa, sectioned by frequent Falls and Rapids—are all peculiarly favorable for being turned to account for manufacturing purposes. The amount of "water-power" that could thus be made available, even within a moderate circuit of Bytown, is beyond all calculation—whilst within the very precincts of the Town itself, the main River, precipitated over the "Chaudières" Falls, presents a power, almost ready made, to the extent and capacity of the whole volume of that mighty stream. In this instance alone Nature, anticipating Art, has done more towards constructing a motive power for machinery than has been effected at an ontlay of handreds of thousands of dollars by the enterprising men to whom Lowell, Lawrence and Hadley, the great manufacturing towns of New England, owe their existence.

The population of the "Ottawa Country," as above laid down, may be taken at 85,000—in the following proportion to each territorial

division,-

County of Otawa, - - - 18,000

" Busseil (in part) - - 5,000

" Garleton, - - - 22,000

" Lanark and Renfrew (in part) 23,000

Town of Bytown, - - - 7,000

Settlers on unsurveyed Lands — say, 5,000

Floating Population in Lumber region, say, 5,000

That portion of the valley of the St. Lawrence through which the Line is located, consisting of the County of Grenville, contains about 20,000 inhabitants; so that there is a total present population of 105,000, to whose industry and requirements the projected Railway would have to look for its support. Of this number probably 65,000 would contribute to the "through business," and 40,000 to the way-traffic of the Road. Even with this population, and the known fertility and resources of the Country, the enterprise cannot prove otherwise than a safe one to those embarking in it: whilst counting on the rapid in-

crease certain to take place under Railway impulses (unless yours should prove an exception to all similar undertakings,) and on the greatly enhanced value of real estate, throughout the length and breadth of the circum-jacent district, it cannot fail, within a brief

period from its completion, to be a most remunerative one.

I have already (page 19) quoted some instances of the amazing growth of towns, under the fostering influence of Railways, in the neighbouring States: not one of the inland towns or cities there cited possesses natural advantages equal to those with which Bytown is so liberally endowed; nor is any one of them surrounded by a territory of greater capabilities than the Counties of Carleton and Grenville.

I refer you to Appendix C for details of population, assessed value of property, &c. &c., on, and in connection with, the route.

To render apparent what must be the advantages derivable to the "Ottawa Country" and the To inships on either side of the line of road from the opening of such a channel of communication with the avenues to the sea-board, I must again point to the Map of this

section of Canada.

The Road will connect Bytown,—the Capital of sixty miles of country below and one hundred and fifty miles above it,—with the River St. Lawrence, at the most favorable point possible, to wit.:—foot of Lake navigation, and where a Ferry of scarce a mile in width gives a connection with the Ogdensburgh Rail and, through it, an unbroken communication with the Cities of New York, Boston and Montreal, and the entire chain of Railroads in the New England States, and the Southern Section of the State of New York.—From present appearances it is at least probable that the "Main Trunk Line" will be laid not very far from the St. Lawrence. I would consider this as advantageous to your interests, because all the traffic, whether passenger or freight, destined for Montreal—from the Ottawa—and which would be immense—would then have to pass over three fourths of your Rail, and would contribute to your revenue nearly as much as so much "through" business.

You will thus have a choice of Markets: by means of a well arranged system of "Ferriage" at Prescott, you can have access throught the year to the two best that this Continent can boast—Boston and New York—and, awaiting the construction of the Trunk Road, you will be able to reach Montreal, by Rail, via Rouse's Point

and St. John's, at all seasons.

The following Table shows the distances from Bytown to the principal Cities and Towns where the business of her Merchants is likely to call them, and the time it will take to reach them:—

	NAMES (on Dr		E 0		Miles from	Tı	ME.
	ITAMES	OF II	JAC.	E.O.		Bytown.	Hours.	Minutes
Ogdensburg	h, -		-	-		54	1	40
Burlington,	-	•	-	-	-	212	7	30
Boston-via	Vermen	t Cent	ral	Railro	ad.	460	16	1
New York-	–per Rail	way o	r T	rov S	camers.	562	21	
Montreal-	via Rouse	e's Po	int	and St	. John's	212	7	30
Kingston-	per Stean	ner fro	m I	resco	tt.	114	6	40
Oswego,	"	44		44	/	184	11	
Toronto,	44	66		46		295	18	

With your existing modes of travelling, it requires as much time to reach the St. Lawrence, at Montreal or Prescott, as, with a Railway from Bytown to Frescott, would be sufficient to carry you half way to New York, or three fourths of the way to Boston. The journey to Kingston, which now occupies twenty-four hours through the tedious windings of the Rideau Canal, could then be accomplished in less than one third of the time, and in the same way—and time—the "Rome and Cape Vincent?" Railroad Terminus could also be reached. In the summer trip from Bytown to Montreal, a saving in time of five hours could be effected by taking the Circuitous Railway Route; whilst the winter journey could be performed in less time by at least eight hours than the best "Sleighing" could admit of.

The manifold advantages which the commercial and travelling community, generally, throughout your section of the country would derive from these increased facilities of intercouse with the larger towns of Canada, and the Atlantic Cities of the Union need no com-

ment.

Railway Traffic may generally be classed under three heads.

Through Freight business.
 Way do. do.
 Passenger do.

I will touch as briefly as possibly on what I consider to be the legitimate expectations of your undertaking from each of the above

sources.

Taking the cost of construction and equipment at £220,000, and the expenses of operating and maintaing the Road at 50 per cent of the gross earninge-a large proportion in view of its favorable characteristics-it would be necessary to do a business to the amount of £26,400, per annum, before six per cent on their investments could be divided amongst the Shareholders. If for the first two years from the completion of the Road, its earning should only be sufficent to meet current expenses, and the interest on whatever amount of bonds you may have to issue the, Stockholders would not, I think, under those circumstances, have any reason to be apprehensive of the successful results of their undertaking, because the certain increase of trade, under its influences, would ensure its becoming from that time forward a remunerative investment. That an amount of business sufficient to defray expenses and interest would accrue to the Road at once on its coming into operation can hardly be doubted, and I incline to believe, even, that the earnings of the second year would be nearly, if not quite, equal to the sum required for expenses, interest and a six per cent divided. I predicate my Estimate of the

Through Business,

to be looked forward to, mainly on the great Staple of the Ottawa Lumber. In the article of "Sawed Lumber," a very large trade has, within a very short period, sprung up between the Ottawa Country and some parts of the United States. The exportations last year reached as high as twenty millions of feet—board measure.—The Saw Mills at present in operation on the Ottawa, and its tributaries are capable of manufacturing five times that quantity—and yet the water powers of that region are scarcely more than "tapped." The demand in the United States for this article of commerce is year-

ly increasing, while the means of supply within her own Territories are as rapidly on the decline. The transportation from Bytown is now effected by water, and the time required to reach Lake Champlain, through the circuitous route of the Chambly Canal, about ten days. The Lumber required for the Eastern Market is then transferred to the Rail at Burlington, that for the South proceeds by Canal to Troy. With your Pailway in operation, Sawed Lumber could be laid down at almost any point in Vermont, New Hampshire or Massachussetts in four days from Bytown, with but one trans-shipment, (at Prescott.) Southern New York is fast stretching out her iron arms to connect with the Ogdensburgh Road at Rouse's Point. With this junction effected your Lumber could also be delivered in Trey or Albany in half the time it now takes to reach Whitehall. The tariff on sawed lumber over the Ogdensburgh Road is \$2,50 per M. feet, board measure, allowing for your Road \$1.50, including the trans-shipment at Prescott, would make the through freight from Bytown to Lake Champlain \$4.00 per 1000 feet,—at which rate, in the article of Seasoned Clear Lumber at least, you could very well compete with the water route. The facilities from bringing lumber to the St. Lawrence should open to you other channels for this branch of trade than those to which it is now confined. Oswego would be likely to take large quantities, to be sent through the Erie Canal for the supply of the numberless flourishing towns along that great highway. I deem it not impossible, even, that an important trade in this line might be established with the towns upon Lake Erie, and even further West. The Schooners bearing the products of the Western States to the Ogdensburgh Railroad have generally to return in "ballast" .-- and are therefore glad to get any kind of heavy freight to take back at almost any vales that will pay cost. In this way the sand stone from the Potential quarries, in the vicinity of the Ogdensburgh Road, is sent in some quantities to Cleveland, Chicago and elsewhere on the upper Lakes, for flagging, as to form quite an important item of way-trade to that Railway. This stone has been carried to Cleveland, in its manufactured state for 75 cents the ton. Why might not the Lumber of the Ottawa be sent in the same way to contribute to the growth of these ever increasing cities of the West?

In view of all these probabilities of a vast and rapid increase in this branch of Commerce it is hardly presuming too much to suppose that the annual exports to the United States will in three years from now have reached to forty millions feet, board measure; and assuming that but one half of this quantity—twenty millions—is carried by Rail to the St. Lawrence, at the rate of \$1.25s. per 1000 feet-your road would reap from this source an income of £6250 10s. From the various and numerous other, shaped articles in wood, such as Lath, Shingle, I aves, Hoops, &c., I would assume an income of £1500-making the whole revenue from the products of the forest amount to £7750. The Country North and North West of Bytown will have a surplus produce to send out, consisting of the coarser kinds of grain-Rye, Barley, Oats, &c., also potatoes in large quantities, Ashes, and Cattle. Judging from the present products of the Country it is safe to count on £1500, as the amount of freight on such exports as the above; and which with the revenue from Lumber, &c., make up a sum of £9250 for the whole "through freight" receipts, on outward bound articles.

Your imports will consist of Provisions, such as Flour, Pork, &c., for the support of the population engaged in the Lumber trade, whose numbers will average annually nearly 11,000—and whose consumption has been estimated at 30,000 barrels of Flour—27,000 barrels of Pork—2,700 chests Tea,—besides Spirits, Clothing, Tobacco, &c.

Nearly all the Pork, and much of the Flour is brought from abroad—either from the United States or the Western Section of Canada, and would be certain to reach Bytown by way of Rail from Prescott. Those imports, with all their accessories, for the support of the non-producing population may be set down as adding £1500 to

the receipts of your road.

Many of the principal merchants of Toronto, Hamilton and other rising Towns in Western Canada are beginning to import their goods by way of Boston, bringing them through, in "Bond," over the Ogdensburgh road. The quantity of "Debenture Goods" that have been brought, and are now under contract to come, over that read, this season, is enormous. With but one break in the Railway connection between them and Boston, or New York, the merchants of Bytown will assuredly find themselves equally in a condition with their brethren in the West to act as their own Importers. It is not unreasonable to expect that, by the time the road could be opened to the public, the demands of the Ottawa Country for British and Foreign Goods would amount to 2000 tons, on which you would receive £1000. There are forwarding Houses in Boston now making contracts with merchants in Toronto, and elsewhere in Western Canada, to deliver goods direct from England at £5 per ton--or if brought per mail Steamers, as "Express Goods," for £8 per ton, to be delivered in Toronto in 16 days from Liverpool.

The heavier articles of Canadian or American manufacture such as Stoves and other Castings—Iron Nails, Plaster, Salt, Machinery, Furniture, &c., &c., will form a large source of income, which I venture to put down at £800. From *Imports*, therefore you should derive a revenue of £3,300, making a gross amount of receipts on "through

business " of £12,550.

For the number and capacity of Saw Mills now in operation on the Ottawa and its tributaries, and the number of hands employed in working them, see Appendix D.

Way Business.

The Way-Trade to which your road may look forward will be one of its chief sources of profit. The demand in the Eastern States for all description of produce for which the soil and climate of this Section of the Country are best adapted, such as Oats, Potatoes, &c., &c., is yearly on the increase. The farming community on and contignons to the proposed line of Railway have already sensibly felt the benefits of the market created by the Ogdensburgh Railroad. Appended to this Report you will find a comparative statement (vide appendix E.) of entries, from Canada, at the Ogdensburgh Custom House, in the year 1850 and the half year ending 30th June 1851. The increase there shown is enormous, but does not convey a perfect idea of what this trade has been, because very large quantities of grain and potatoes, owing to the want of facilities—since perfected, for crossing Lake Champlain, at Rouses' Point, were sent round by water

to Burlington. I know one trader who shipped 20,000 bushels in this way. The nucleus of a trade has thus been established, which, with Railway conveniences of your own, might be matured into one of sufficient magnitude to almst support a Railroad, unaided from any other source. The pioneers in this trade have been a few stray Americans, from Boston and the vicinity, who, not deterred by bad roads, and it must be confessed, rather uninviting appearance of the Country immediately in rear of Prescott, have penetrated as far North, perhaps, as Kemptville; their transactions, last winter, may have reached to the extent of 70,000 bushels, chiefly Potatoes and Oats, picked up in small lots, mere "waifs" of the products of the Country. In the apparently insignificant article of eggs I find, in the Canadian entries at Ogdensburgh, against one hundred and forty dozen in 1850 upwards of lifteen thousand dozen in the first six months of 1851.

The produce in potatoes, oats, barley, maize &c. of the counties of Carleton and Grenville, and such parts of Lanark, Renfrew, Russell and Dundas, as would contribute to the way-trade of the road, amounted last year to nearly 1.225.000 bushels: with a certain market to depend upon, there can be no doubt but that a surplus quantity equal to the above would be raised, and disposed of to the foreign purchasers. From the products of the field, therefore, with those of the dairy and the pouttry yard which will be attracted to the road at all the way-stations—you

may count upon a revenue of £6000.

At two points convenient to the road the Rideau Canal presents fine but, neglected, water power. Under the new state of things, consequent on railway influences, these will doubtless, be made subservient to manufacturing purposes, and through their agency a portion of the products of the forest will be shaped into marketable articles and sent over the Railway, from the nearest station, to find a ready sale on the oanks of the St. Lawrence. Another portion of the products will be disposed of in the forms of cordwood, railway ties, bark, ashes, &c, and the whole trade from this source—the forest—should be of sufficient magnitude to add £800. to your receipts—the imports "store goods" for Kemptville, and to be disposed throughout the villages right and left of the line, with all the heavier articles of importations, enumerated under "through business," may be put down as likely to yield you £800 more.

You would thus derive from the way-business of your road a re-

venue of £7600.

That I have not over-rated the probable value of this portion of your prospective trade, I feel convinced from the results that I know to have taken place on the Ogdensburgh Railway—a work constructed through a country of attributes strikingly similar to those of the country between the Ottawa and the St. Lawrence, on the line of your road-abounding in lumber and with great agricultural and manufacturing resources, as yet scarcely developed. The local traffic on that road hassurpassed the most sanguine expectations of its projectors, and large sums of money are now being expended to increase the accommodations at way-stations. The sum I have put down as likely to accrue to your annual revenue from local traffic hardly amounts to two months average receipts from way-business on the Ogdensburgh road. There are two stations on that route, those of Potsdam and Madrid, which each do as much business annually as I have assumed for your whole income from local sources. The Townships in which the Stations referred to are situated and those

fanking them, are perhaps more populous than your best Townships by about one third, but possess no natural advantages over yours either in an agricultural or commercial point of view. At other stations along that road, situated in Townships inferior in population and fertility to the average of yours, I find the monthly receipts running from £200 to £400,—Exclusive of passenger business.

With such facts before me I feel satisfied that I am within bounds in estimating your second years income from local sources at £7600.

Passenger Business.

The data for arriving at a fair estimate of the number of passengers likely to pass over your road annually are necessarily imperfect—owing to so large a proportion of the present travel being a complished by means

of private conveyances.

Taking into account the numbers that now travel to and from Eytown, and its surrounding country, via the Ottawa, to Montreal and the Rideau Canal, to Kingston-during the season of navigation-and by stages and private or hired conveyances in winter, and beween Bytown and Prescott at all seasons, coupled with the rapidly increasing intercourse with the United States and a newly created desire amongst the "Home Community" to "see the world"—a nesire invariably attendant on Railway conveniences for travelling-I do not think I estimate too high in assuming that in three years from now there will be travel enough between the Ottawa country and the outer world to afford 12 passengers daily—each way—over the road—bringing into your cof-£3000 0 0. fers an annual amount of, say, to which I would add for 'way passengers' 1700 0 0. which only premises under the latter heading, the average receipts per month, at each station, at about £18. At the stations above quoted, on the Ogdensburgh road, I find that the tickets purchased at the stations, by the travellers outward bound only amount to from £100 to £40 per month.

Recapitulation of Items of Revenue.

as above detailed, stands as follows,—

Through freight business - - £12,550 0 0

Way " " - - - 7,600 0 0

Passenger " " - - - 4,700 0 0

Total assumed receipts for second year's operations, £24,850 0 0 allowing, as before stated, 50 per cent of the gross receipts for the expenses of operating the road there would remain a balance sufficient, within a few hundred pounds, to pay a dividend of six per cent on the estimated amount of capital required to complete and stock the road. Whilst such results, obtained within so short a period from the accomplishment of the work, should satisfy those embarked in it of the safety of their investments those most sceptical as to the project being carried out, or as to its beneficial results it completed, will think, admit that the above estimate of Revenue is predicated on reasonable grounds; most of the items assumed being based on the present capabilities of the country without allowing for the certain increase of population, and consequent enlarged demands of trade, which must annually take place

-Railway or no Railway.

The indirect benefits to the whole region interested in this projects would very far surpass in importance the most favourable estimate of direct results—as above touched upon. Its accomplishment would place Bytown in a position sound in commercial importance to that of no town in Upper Canada:—Prescott would at once be elevated into a place of consideration as the trans-shipping point and depot of a large and growing trade, whilst the wide extent of country beyond the northern Terminus and on either side of the line would feel the vivifying effects of Railway communication in the enhanced value of property, in the stimulus given to its agricultural and manufacturing capabilities by the opening of new markets and the influx of foreign capital, and lastly in the cheap and speedy faculties for travelling, which, whilst inviting the stranger to visit the country of the Ottawa, will place within reach of the many—amongst its inhabitants—the means of visiting, in town the more advanced and flourishing sections of the Province and the neigh-

bouring States.

By taking advantage of the remaining portion of the present season in making a vigorous commencement of the work-to wit-in clearing the whole of the wood-land portions of the route and entering on the greading at the points where the excavations will be of the greatest magnitude—the Bytown and Prescott Railway can be ushered into existence as a public highway in May 1853,—and in concluding this Report I would express an earnest hope that no untoward event may intervene to mar the timely completion of a project faught with benefits to so important—though hitherto not too well known—a portion of this noble Porvince—a project, the accomplishment of which, I believe to be within your grasp; for, after all, it is but a small one compared to many that might be instanced, on this continent—successfully achieved, in the face of truly great difficulties, by communities possessed, comparatively speaking, of no more extensive resources-and with no higher interests at stake—than your own—proving to the world how great obstacles can be vanquished and how much public good compassed by well directed energy and union.

I remain, Gentlemen,

Your obedient servant,


W. SHANLY.

ERRATA

```
Page 10, Line 35-for "Township of Gower" read Townships, &c.
                      1-for "influence" read "intercourse."
       10,
                " 22-read "the" before "foot of Lake navigation."
                     42- for "staple of Ottawa Lumber" read "staple of Ottawa,—Lumber."

19- for "facilities from" read "facilities for."

3- for "matured" read "nurtured."
   66
       22,
       23,
        24,
   "
        26,
                "
                "11—read "the" before "mere waifs."
"20—omit "the" before "foreign purchasers."
"33—read "of" before "Store Goods."
         66
                 " 34-for "disposed" read "dispersed."
         66
                     5-for "sound" read "second."
        28,
                 " 13--for "faculties" read "facilities."
" 15--for "Town" read "turn."
         66
         46
```



-Railway or no Railway.

The indirect benefits to the whole region interested in this projects would very far surpass in importance the most favourable estimate of direct results—as above touched upon. Its accomplishment would place Bytown in a position sound in commercial importance to that of no town in Upper Canada:—Prescott would at once be elevated into a place of consideration as the trans-shipping point and denot of a large and grow-

APPENDIX.

APPENDIX A.

TABLE OF LINEAR ARRANGEMENT OF ROUTE.

STATI	ONS.	Straight		•	Curves.			Total	Remarks.
From	То	Line.	Radius 2.865 feet.	Radius 5.730 feet.	Radius 7.640 feet.	Radius 10.000 feet.	Radius 11.640 feet.	No. of miles.	Remarks.
		Miles. 0.53	Miles.	Miles.		Miles.	Miles.		Bytown.
0	28	11	0.40						•
28 5070	5()70 7560		0.43				\		
7560	10860	13	0.63						
10860	165	1.06	0.03					ll	
165	19548	11		0.58					
19548	243	0.90		0.50					
243	267	0.00					0.46	11 1	Billing's
267	27850	0.22	1				1		
27850				0.58				ll l	[
30950		4.84	ll .	0.00				1	l .
565	582			0.32		ļ		11	ł
582	847	5.02	1	0.0.			1		1
847	8655		11	0.35	5			11	
86550		1.22		0.0				11	
930	951		1	0.40	ol			11	
951	12416	5.51	ll .	0.1.1.				11	li
12416			1		0.52	2		-	ŀ
126930	16226	6.70							
16226	16528	3	11	1	0.56	3			Kemptvill
16523	18853	4.41	.					11	-,
18853	18962	8				0.2	1	11	1
18962	2247	6.64	III		i		_	H	1
2247	2265		.11			0.3	5	11	ll .
	26019		5		1		a !	il	11
	2625					0.4	ь		
26254		2.82	0.1	0.3	U	1	į		
2774	2797	11					1		Prescott.
2797	2838	0.78	3			1	i	_	I LEBECALLY
		47.4	7 1.1	9 2.5	\$ 1.0	8 1.0	2 0.4	6 53.75	

APPENDIX B - Table of Grades.

	# 0 g	8 2 5 B	G.	SCENDIN			CENDING		LEVEL.	ons.	STATI
	Height a- Love Onawa.	Height a- tove St. Lawrence.	Fall.	Length	ttate	Rise	Length	Rate	Length		
	Ħ O	포르크	411.	Feet.	Mile		Feet.	per Wile.	Feet.	To	From
Bytown.	64.00	-54.40							725	725	U
	61.34	-57.08	263	1.075	1350					18	725
Rideau	44	44							1.000	28	18
1 River.	57.02	-61.38	430	2.150	1056					4950	28
	44	44							4.050	90	4950
	67.52	-50.88	ļ			1050	3.000	1849		120	90
	71.65	-46.75	- 1			413	5.50.	398		175	120
	159.63		- 1			3795	15.300	3536		328	175
	44	44							600	334	328
	148.96	30.56	1067	3.050	1845					36 150	334
	199.85			0.000		5089	8.850	1036		453	36450
	213.22					[33]	10.70	660	{	560	453
Summit		114.83				2000	4.000	2640		600	560
(Cunningh	215.23		1 000	4.000	2376	2000	4.000	-0		640	600
	210.20	90.00	1000	4.000	-5				1.600		640
) Spratt's	207 72	100.00	- 11			1000	2.500	2040	1.000	656	
1 Ridge.		109.33	2200	= 400	2301	1200	2.500	2640		681	656
	198.03		2910	5.400	2303	F.00	0.000	1000	1 1	735	681
	203.23					520	2.60 0	1056		761	735
		"							11.700	878	761
	178.43		2 160	6.200	2112					940	878
	"	• •		i					2.900	969	940
	169.93	51.53	850	3.400	, 320					1003	
	"	44							6.100	1064	1003
	163.43	45.03	650	2.600	132)					1090	1064
	6.	66	i i		i				6.000	1150	1090
	181.83	63.43	- !!	1		1840	4.605	2112		1196	[150]
Garlick's.	177.11	58.71	472	6.300	396					1259	1196
		50.31	840	2.800	1584					1287	
	160.21		850	8.500	525				i 1	1372	1287
	66	44		0.00					13.300	1505	
	174.46	56.06	- 1			1.425	11.400	660	111000	1619	
Kemptville	"	44	- 1	- 1			111100		2.800	1647	
. comperme	209.40	91.06	- 11			3500	7.000	2640	2.000	1717	
	201.96		750	2.500	1584	00.	1.000	-0-		1742	
		108.31		2.000		9 175	4.500	2904		1787	
	44	100.01				24	4.000	2011	1.800	1805	
	211.11	00.71	1500	E 000	1584				1.000	1857	1805
	*11.11	92.11	1360	5.200	100.				5.500	1912	
{ Saunde	220 26	111.96				1005	2 500	2904	5.500	1947	
) son's			2000	= = 00	2904	1925	3.500	2904			
		81.71	3025	5.500	2302	F 1 5	10.000	264	1 1	2002	
	205.26		- 1				10.300		1 1	2105	
		109.96	11	1	2010	2310	4.200	2904		2147	
	205.86		2250	4.500	2640					2192	
	213.41		1		2410	755	3.022	1320		222222	2192
	197.23		1615	4.848	2112					226270	
Nation	208.95					1172	5.330	11616			226270
River	179.70		2925	6.500	2376			1		2381	
	"	"							4.500	2426	
	185.70					600	2.400	1320		2450	
	172.70	54.30	1300	5.200	1320					2502	2450
	188.30					1560	13.000	6336		2632	2502
	158.90		2940	8.400	1848					2716	2632
	166.30					740	3.700	1056		2753	
	124.40		4190	7.619	2904		250			282919	
Prescott.	16	"	****		1				1.181		282919
T 1 CBCOLL				95.742			125.402		02.956		

APPENDIX C.

Statistics f Counties to be benefitted by the Bytown and Prescott Railway.

		LAN	LANDS.		AGRI	CULTURAL	AGRICULTURAL PRODUCE.			Assessed value
County.	Population.	Occupied.	Occupied, Cultivated, Wheat, Oats, Potatoes, Rye. Barley Peas.	Wheat.	Oats.	Potatoes.	Rye. Barley	Peas.	Fuller.	of Property.
Ottawa,	18.000			bushels.	bushels.	bushels.	bushels. Lushels. lushels. lbs.	Lushels.	<u>*</u>	<i>ક</i> . બ
Lanark and Renfrew,	32.996		113.715	113.715 215.528 204.680 463.075	204.680	463.075			305.343	
Carleton,	29.517	267.241	70.517	162.733	190.476	322.014	14.930	27.153	134.170	70.517 162.733 190.476 322.014 14.930 27.153 134.170 1.161.785 0 0
Russell,	11.333	139.361	30.152		38.775 91.926 85.773	85.773	2.813	9.005	41.015	2.813 9.002 41.015 155.897 0 0
Grenville.	20.307	150.231		77.733	98.401	102.178	10.135	1 0.23	132.773	56.455 77.722 98.401 102.178 10.135 1 0.23 132.773 610.380 0 0

APPENDIX D.

Statement of the number and capacity of Saw Mills on the Ottawa and its Tributaries, which are cutting for exportation only.


Name of Establishments.	Where Situated	No. of Saws.	Logs Cut,	Pieces of Standard Dents.		Average No their employed in getting logs sav- ing rating &bringing to Market
Hawksbury Mills,	on the Ottawa.	110	75,000	540,000	14.850,000	300
Bowman's Mills,	Lelievie.	32	40,000		7,920.000	
Bigelow's do	do	32	40 000		7,020,000	
Gilmour's do	Gatineau,	45	50,000	360,000		
Wright's do	do	32	40.000	255.000	7,920,000	180
McKay & McKinnon's do	at Bytown,	36	20,000	144.000	3.960,000	90
Hlasdell's do	do	23	25,000	180,000	4.950,000	90
Egan's do	on the LeCullion.	16	30,000	216.000	5.940.000	135
Cook's de	" N. Nation R.	16	80.000	216.000	5,940,000	135
McMartin's do	" " South do	16	20.000	144.000		
Perkin's do	" Upper Blanche	16	20.000	144,000		90
Willson's do	" " Lower do	22	20,000	141.000		90
Chrysler's do	" South Nation R		20,000	144.000		
Blasdell'a do	or do do	12	20,000	144.000		
Costlegrove's do	·· ·· do do	12	20,000	144,000	3,960.000	90
		432	470.000	3,334.000	93.060.000	2010


N. B.—The above Table is borrowed from a Bytown Publication of 1849. Improvements and increase of capabilities have since taken place in many of the Establishments.

APPENDIX E.

Comparative Statement of principal Entries of Canadian Produce at Ogdensburgh Custom House for the year ending 31st December, 1851, and half year ending 30th June, 1851.

Description of article		Year ending 31st Decem- ber 1850.		Annual Ratio of Increase.
Oats bushels,		7051	21.934	620 per cent.
Potatoes bushels,		517	11.635	4500 " "
Barley, do			2552	25000 " "
Eggs dozen,		140	15.137	22000 " "
Butter lb.,		52.033	36.182	40 " "
Cattle (neat) No		2875	1753	25 " "
Swine No		185	353	380 " "
Wool lb.,		6879	5549	62 " "
Rags lb.,		7055	14.015	400 " "
Sawed Lumber feet B. M.,		195.573	230.735	240 " "
Undressed Skins, value, .		\$113	\$203	360 " "





K