Technical and Bibliographic Notes / Notes techniques et bibliographiques

copy may the	The Institute has attempted to obtain the best original copy available for filming. Features of this copy which may be bibliographically unique, which may alter any of the images in the reproduction, or which may significantly change the usual method of filming are							L'Institut a microfilmé le meilleur exemplaire qu'il lui a été possible de se procurer. Les détails de cet exem- plaire qui sont peut-être uniques du point de vue bibli- ographique, qui peuvent modifier une image reproduite,													
_	checked below.					ou qui peuvent exiger une modification dans la métho de normale de filmage sont indiqués ci-dessous.							rétho-								
	Color			s / coule	ur							Col	loured	d pag	es / F	ages	de c	ouleu	r		
	Cove		_									-	_				end		agées	;	
	Con					ninate	nd /					-	_				amina pellīci				
						u pelli		:			V						ned or etées			S	
						e de d											déta	•	•		
<u> </u>						éogra				leur	\[\sqrt{\sq}}\sqrt{\sq}}}}}}}\sqrt{\sqrt{\sqrt{\sqrt{\sqrt{\sqrt{\sqrt{\sqrt{\sqrt{\sq}}}}}}}}\sqrt{\sqrt{\sqrt{\sqrt{\sq}}}}}}}}}}}}}}}}}}}}}}}}}}}}}}}}}}}}	Sho	owthro	ough.	/ Trai	nspar	ence				
			-			an blu e que		•		í			-	of prin négal			essio	n			
						strations en c		Ir								-	mate upplé		aire		
		-			terial locum							Pag	jes w	holly	or pa	artially	y obs	cured	by e		slips,
	Only Seule			ailable sponi								pos par	ssible tieller	e ima nento	age Obscu	/ Les	s pag paru	ges t infeui	totale llet d'	emen errata	e best it ou i, une con à
	interi	or ma	argin	/La	reliur	adow e serr on le	ée pe	eut ca	auser	de		obt	enir la	a meil	leure	imag	je pos	ssible.	•	•	
	intéri			ia ui	5(0151	on le	long	ue i	a 1110	iige		disc	colou	ration	sare	filme	d twi	ce to	ensu	e the	n or best it des
	withir omitt blan appa	the fed from the second the secon	text. Nom film ajo ent da	When ning / utée ans le	everpoints Ilse I lor texte	resto possib peut c s d'i e, mai: pas é	ole, the que ce une s, lors	ese ha ertaine resta sque d	ave b es pa aurat cela e	een ges lion		cole film	oratio	ns va deux f	ariab	les o	u des	s déc	olora	tions	sont mage
	Additional comments / Continuous pagination. Commentaires supplémentaires: Page 634 is incorrectly numbered page 364 The map between p. 646-647 is inverted for filming.																				
	tem is 1 cumen							-		Is.											
10x				14x			 1	18x			 22×				26x		τ		30x		 1
										<u> </u>									V		

20x

24x

28x

32x

12x

16x



SLEDGE JOURNIES,

PART II.

No. 1.

Journal of Travelling Operations performed by the Crew of H.M.S. "Interio," during the Autumn of 1852.

Journal of Commander M'Clintock.

Copy of Instructions to Commander F. L. M'CLINTOCK, H.M.S.V. "Intrepid."

By Henry Kellett, Esq., C.B., Captain of H.M. Ship "Resolute."

You are in possession of their Lordships orders, and know perfectly the

object of this expedition.

You are likewise aware of the coasts it is my intention to search in the ensuing spring, having yourself chosen the N.W. Melville Island route, and from your examination of the land between this and "Hecla and Griper Bay," being of opinion that a depôt for your spring travelling may be taken across it, you will as soon as you are in every respect ready endeavour to do so (with your own crew).

I shall not place any limit as to time or to your exertions, confiding fully on your perfect knowledge of what you are undertaking and your known

zeal and prudence in its performance.

You will leave the usual notices in eligible places, and forward me on your return a report of your proceedings.

Given under my hand on board H.M.Ship "Resolute," Dealy Island,

14th September 1852.

(Signed) HENRY KELLETT, Captain.

Journal of the First Journey overland from Winter Quarters to the North Shore of Melville Island, with Carts.

Having had the choice of routes for spring travelling, I selected the northern shore of Melville Island and its continuation westward, and in furtherance of the intended search in that direction, the present journey is undertaken, for the purpose of carrying out overland a depôt of provisions to Point Nias, or as far westward along the shore of "Hecla and Griper

Bay" as possible.

With a view to effect this service I set out with a sledge party, provisioned for three days, on the morning after our arrival, to examine an apparent creek at the head of this inlet. It proved to be only the mouth of a very large river, now of course dry, and partially covered with snow. It also contained many small pieces and a few large lumps of excellent coal. The hills on both sides were barren, steep, and 500 or 600 feet high, but by following up a ravine to the N.W. I reached by a moderate ascent elevated table land at a distance of 13 or 14 miles from the ship, and over which our carts could travel at the present time, but little snow having fallen as yet. Saw 21 musk oxen, four reindeer, and a flock of 45 ptarmigan. We shot three of the former; the latter appear to be collecting for a migratory movement.

Returned on board the following day, reported proceedings to Captain Kellett, and received his permission to prepare for the attempt. Two carts and the depôt to be carried out were got ready. The latter consisted of permission and boiled bacon in tin cases, biscuit, chocolate, tea, sugar, and tobacco, in casks and metal potatoe cases, in due proportions for parties of 11 and eight men, for 30 and 35 days respectively. Two parties were appointed to drag the carts, the second party being placed under

mi. s c

Journal of Commander M'Clintock. the orders of Mr. R. C. Scott, assistant surgeon, who very handsomely came forward and volunteered his services as an executive.

The men appointed were:

First Cart.

James Wilkie, Quarter-master.
John Salmon, A.B.
Richard Kitson, ,,
Richard Warne, ,,
Joseph Smithers, Stoker.
John Hiceles, Marine.
Jeremiah Shaw, ,,
Commander M'CLINTOCK.

Second Cart.
George Drover, Captain F.C.
Robert Ganniclift, A.B.
John Cleverly, Gunner's Mate.
John Drew, A.B.
William Walker, A.B.
Thomas Bainbridge, Bombardier.

Mr. R. C. Scott.

Our cart crews were few in number, but they were a selection from the ship's company, and although scarcely sufficient for the work, were all that could be spared from the ship, the remaining few being required to make the necessary preparations for winter, and to make canvas boots for the sledge parties, which it was contemplated sending out later in the season, when the increase of snow would render cart travelling impracticable.

JOURNAL OF THE CART JOURNEY.

We set out at 7h. 14m. on the morning of the 14th September, provisioned for 12 days. The load upon the carts amounted to 236lbs. for each man, and as the two carts weighed 640lbs., the weight to be dragged actually amounted to 290lbs. a man.

A fresh north wind obliged us to keep in motion, and being assisted by a party from the "Resolute," we made fair progress up the inlet over old ice. Lieutenant Pim and party accompanied us, principally for the purpose of fetching on board the oxen shot upon the 11th.

After traversing the greater part of the inlet we got upon ice of this season's formation, and at noon, when about half a mile from the shore and six miles from the ship, one cart suddenly broke through the ice, and to add to our horror, almost immediately after in went the second.

The men worked with great spirit, cleared off all the lading which could be reached, and pulled the carts out again. Everything which was uninjured by the wetting or had escaped it was carried to the shore at once; we then had our luncheon, and after loading the carts with the damaged provisions and wet clothing sent them back to the ship, remaining mys with two men, tent, &c. in charge of the remainder.

mys. With two men, tent, &c., in charge of the remainder.

In the afternoon I went with Lieutenant Pim to point out the places where the oxen were left. We found that the foxes had been gnawing at two of them, but fortunately had not discovered them until they had been hard frozen. We saw a herd of ten upon a distant hill, which Lieutenant Pim followed, and succeeded in shooting four of them.

Our supper consisted of stewed musk ox beef, cooked over a fire of coals gathered in the dry river bed.

At noon the sun was bright and temperature up to + 28. At 12. 30. the carts arrived with everything complete, a sledge carrying the heavy weights. The damaged provisions had been replaced and clothing dried, and as my own double-barrelled rifle had not re-appeared with the cart from under the ice yesterday, a Minié rifle was sent to replace it. About 480lbs. of biscuit had been spoiled, and together with a day's detention amounted to rather a serious loss—the result of the accident, which was equally vexatious and unavoidable. Packed the carts, lunched, left the sledge on the beach, and recommenced our journey at 2h. 15m. P.M. Our progress over the land was much slower than over the ice; we crossed the river course, proceeded up a grassy slope, then across a low ridge in the first series of hills with one cart at a time, and got upon the margin of a lake about one mile and a quarter long and half a mile wide, along which we travelled until 6h. 10m., when we encamped.

Our travelling dress looks rather smart and comfortable; we are clothed in sealskin from head to foot, cap, frock, and trousers; we wear leather boots, but anticipating much colder weather when these could not be worn, each person was supplied with two pair of mocassins. The evening was

14th Septlmber 1852.

North 6, c.m. Druft. Temperature + 7°.

Carts break through the ice.

West 2 b.c.

WEDNESDAY, 15TH SEPT.

A.M. West 2 b.c. Temperature +24.

West 1 b. c.

	····	The second of th		The state of the s	73	· · · · · · · · · · · · · · · · · · ·
ED	LAND. 11. 1852.				Pri OriMino Pri	91
WING THE ROUTE PURSU BY THE CARTS OF	ME LVI L LE Me 15th Sept & 2th C	,::	N D .			SKENE F. BAT.
SHE	ACROSS between F. L		I S L A	ر د د د د د د د د د د د د د د د د د د د		Soling Commence of the Commenc
BINE	W. W	220 22 22 22 22 22 22 22 22 22 22 22 22	Thire to Ravine Stany	Havine. 18 28 September. 19 10 In Plain	September 5	2000
RIPER BA	P! Nias		I L L E			THE
HECLARIO G			M E L V	J. Janahan	~~~ `	
,	LAAnb GRIPER BAY	1. A And G R I P E R B A Y TO CH A R T SHE WING THE ROUTE PURSUED BY THE CARTS OF H. N. S. I N T R E P I B, ACROSS ME LW L L E U B L E	SHEWING THE ROUTE PU BY THE CARTS OF H. M. S. I NTREP ACROSS MELW L. L. M. GLINTOCK, C Carteger, Stony.	D. A AND G. R. I. P. E. R. B. A. Y. The property of the contract of the contr	H. E. L. A. A. L. E. E. L. L. E. E. L. L. E. E. L. A. D SHEWING THE ROUTE PURSUED BY THE CARRYS OF H. M. S. INTREPID, ACROSS MIE L. W. B. E. E. A. W. D SHEWING THE ROUTE PURSUED BY THE CARRYS OF BY	E C J, A AM G R I P E R B A Y PART OF THE ROUTE PURSUED SHEWING THE ROUTE

Journal of Commander M'Clintock,

First Journey.

N.N.W. 9½ miles.
(Variation allowed) 137° E.
No. of hours travelled, 10.

THURSDAY 6TH SEPT.

A.M. South.
5 to 8 c.o.
Temperature +26.

South 10 to 6. o.c. Temperature + 27.

Second Journey.
N.W. 21 miles.
Travelled 61 hours.

FRIDAY, 17TH SEPT.

A.M.
West 2 to 6 had

Detained by weather 4 hours.

West 2 to 6 b.c.q. Temperature + 18.

Third Journey.
N.W. b. W. 3 miles.
Travelled 9½ hours.

P.M. Westerlyi .b.c. Temperature + 8. fine, we enjoyed a good supper of preserved meats, biscuit, and tea, and having done an honest day's work, we got quickly into our sleeping bags and to sleep.

The change from the ship and floe to the tent, and wild, almost beautiful scenery, had a most exhibitanting effect upon the spirits of the whole party; and not less so upon those who had travelled before than the majority to whom it was perfectly new; all were filled with curiosity to see the interior of the island.

It blew strong when we started at half past S, and there was much drift and snow. Travelled round the north end of the lake, towards the lowest ridge in the next hills: this we crossed over with one cart at a time, then descended into the ravine, but found its bed so thickly strewed with large boulder stones that we could only advance one cart at a time. Travelled up it to the N.W. It now blew a strong south gale with thick drift and snow.

Halted to lunch at 12h. 50m. in a part of the ravine where its width was reduced to about ten yards by a glacier attached to its N.E. side. The perpendicular face of this was 30 or 40 feet high, and sheltered us in some measure from the gale. A short description of this sort of glacier will serve for all, and there is scarcely a ravine of any considerable extent in which there are not similar ones. The drifting snow collects in the angles or other sheltered portions of the ravines during the winter, where it either wholly or partially fills them up; the summer torrent cuts its way through, forming, as in this instance, a contracted passage, or a tunnel beneath the snow, and being saturated with water, this snow is converted by the return of cold weather into an opaque crystalline substance, nearly as hard as ice, a compound of ice and snow, which therefore cannot be called by either name. In this ravine the water had undermined the face of the glacier for several feet, and in some places large masses had fallen; in others beautiful rows of huge icicles depended from the face of the glacier, reaching almost to the ground.

The temperature was high, so that we found our sealskin dresses much too warm, but were obliged to wear them to keep the snow drift out, and being impervious alike to the wind or the perspiration occasioned by hard labour in such a dress, it soon became thoroughly wet. After lunch we advanced a short distance, but finding the ravine turned off to the west, we ascended a branch to the right. Being no longer sheltered, we now felt the full force of the gale, which drifted the snow in such dense clouds that we could seldom see more than twenty yards. Having reached as far as my knowledge of the country from previous observation extended, we encamped soon after 3 o'clock, about one third of a mile above the large or first ravine. Our sealskin dresses were so completely saturated with wet as to cling about one as if they had been freshly stripped off their

original wearers.

This day's journey was very little in distance, but considerable in ascent. Towards evening the wind moderated.

It was calm nearly all night, but this morning we have a fresh west wind with clear weather. Started at 10h. 10m. with one cart at a time, the ascent being still steep; wind and snow drift nearly in our faces. Halted to lunch at 2h. 30m. upon the highest land over which we hope we shall have to pass. The weather is much improved.

After luncheon we descended upon an extensive plain, and travelled slowly across it, sometimes with only one cart, at other times with both; the snow was soft, and averaged four inches in depth. From some observations with an aneroid (which up to this period of our journey seemed to indicate correctly), as well as by estimation, I consider this plain to be rather more than 600 feet above the level of the sea.

Encamped upon a slight eminence which was bare of snow, the evening clear and cold. This journey fell far short of our expectations, but having completed the ascent we hope to do better in future. People all much tired. Very little vegetation seen to-day; no recent traces of animals.

A beautiful calm, bright, and cold morning. Started at half past 8

o'clock. Temperature was down to 7° in the tent.

At 10h. 10m. we came unexpectedly upon a ravine running to the N.E., which we entered. It led us north half a mile, and then turned off to Calm b.c. Temperature +4°. east, so we followed up a branch to the left, which took us west a quarter

SATURDAY, 18TH SEPT.

of a mile; we then regained the level ground without much difficulty.

Lunched in this (crooked) ravine at 1 o'clock. The day was calm and sun bright, so we all took off the sealskin dresses, and partially dried them. After encamping at 6 o'clock, I set off in advance to explore the country. Dark clouds to the north and cast led me to hope the Northern Sea was N.W. 13 mile. not far distant in that direction. Walked north one mile to the side of Travelled 9 hours. an immense ravine, then east two miles along it. In many places this ravine was fully 200 feet deep, with very steep banks and of proportional width.

The land is so level on either side that these ravines cannot be seen from any distance when on the plain, through which they extend like enormous fissures, almost everywhere impassable for even unloaded carts. ravine and some others which I saw here ran to the eastward, becoming larger and decper; therefore I think the country in that direction must be quite impassable for any vehicle.

Saw the tracks of several reindeer, also of the fox, lemming, and ptarmigan to-day; vegetation is very scanty; the reindeer tracks came from Temperature + the east. Although a bright day there has been a constant mist round the horizon.

The night has been calm. This morning we have a thick fog which sump adds a raw feel to a very cold morning. Started at 9 o'clock. The A.M. fog soon cleared off and sun came out. Travelled to the westward of Calm. c. our course to avoid the large ravine. I walked on in advance for two miles and came upon it again running directly east; obliged to keep still more to the westward. Lunched at 1h. 45m.

SUNDAY, 19TH SEPT.

After luncheon we descended a tributary ravine into the large one, crossed it nearly at right angles, and travelled up one which led into it N.W. 2 miles. from the northward. After ascending this one for half a mile we North 1 mile. encamped upon its cast bank at 7h. 20m. We advanced with both carts Hours travelled, 10. nearly all this day.

Fifth Journey.

Water was found in the ravine close to our encampment; the ice over it NAME. Was seven inches thick. A few small pieces of coal were found here. The Temperature + 15. night was calm.

A calm and most beautiful morning; the temperature was only $+4\frac{1}{2}$. Measured the depth of this ravine with the aneroid, and found it to be 145 feet. Took sights for time.

MONDAY, 20TH SEPT.

Chronometer.		
h. m. s. 2 50 2 51 24 52 42	15° 14′ 0″ 24 0 32 50	Index error $+ 3' 40''$. Temperature $+ 5^{\circ}$.

Started at 8 o'clock. Passed a few tracks of reindeer, foxes, hares, and Calm b.c. +41.

We are now crossing a much more barren, stony, and undulated country. Travelled as nearly north as possible; passed to the west of a rocky range of hills commanding an extensive view to the north, south and west. then laboured through very deep snow in a shallow ravine on its N.W. side, and in which we found water frozen over.

Reached more level ground, and lunched at I P.M. We did not advance Cloudy.

Temperature + 19°. far before we began to ascend another very stony hill; the stones were large, and generally hidden by snow. Our progress with only one cart at a time was almost a series of standing pulls and violent jolts. difficulties seemed to increase; I walked on and found another large ravine running from west to east.

Since the third day after our departure from the ships the people have worn mocassins, the fall of temperature having caused the leather boots to North 3 miles.

Travelled 9½ hours. freeze so that they could not be got on, even if desirable. These stones

303

Journal of Commander McClintock,

W.N.W. 2. c. Temperature + 17.

TUESDAY, 21ST SEPT.

A.M. W.N.W. 6 to 4. Temperature + 10.

Temperature + 14.

Seventh Journey.
N.N.W. 3 miles.
Travelled 9 | hours.

P.M. Calm. e.

WEDNESDAY, 22D SEPT.

A.M. West 2 c.g. Temperature + 13.

Eighth Journey.

W.N.W. \$\frac{3}{4}\$ mile. N.N.W. \$\frac{3}{4}\$ W. 2. N.W. b. N. 2\frac{4}{5}\$. Travelled 9\frac{1}{4}\$ hours.

P.M. South 3 c.m. Temperature + 10.

Thursday, 23D Sept.

A.M. Calm b.c. are fast wearing out our mocassins, and giving the men sore feet. I also much fear some accident to the carts. Encamped at 6 o'clock, the people very much fagged.

I have determined upon leaving the half of my depôt in the next ravine, and pushing on with the remainder to the north coast, so as to obtain some knowledge of its distance, and of the country through which perhaps we may frequently have to pass.

A strong breeze all last night, and still continues with much drift; it is also very cold. The men were all very busily employed before breakfast in mending their mocassins with the empty provision bags, each man sitting up in his blanket bag, and occasionally blowing his fingers.

When we proceeded at 9h. 40m., the weather was considerably improved and sun out. Travelled over the same sort of rocky ground until noon, when we descended into the ravine and deposited the half of our depôt upon a conspicuous rock, about forty feet up its south side. We then crossed the ravine in a N.N.W. direction, and halted to lunch at 2h. 10m. upon a hill on its north side.

Built a small cairn here, and left a pike standing in it. Proceeded N.N.W. over very stony ground, crossed one stony ravine, and followed the course of another N.E. half a mile. It then turned to the north, and widened out into a considerable hollow; here we encamped at 7h. 30m.p.m., close to a large isolated block of sandstone. This part of the country is characterized by its numerous low stony hills, and shallow ravines partially filled with snow; no vegetation, nor traces of any animals seen. Opened a case of pemmican, and used a portion for supper; the case was marked 40 pounds, but contained only 32 pounds of pemmican put up in 24 sausage skins, the interstices having been filled up with melted tallow, which serves as fuel. The pemmican contained a small portion of currants, and was very good, but was not so much liked as the ordinary description, to which pepper and salt may be added. Saw distant lofty land in the N.N.E.

A gloomy morning. Started at 9h. 15m. passed through a hollow W.N.W. is mile, then across one stony valley and through a second one W.N.W. is mile, when we reached a space of flat stony land and crossed it by travelling W.N.W. is W. 2 miles, and lunched at two o'clock; pursued our journey over a stony rise, across a shallow ravine and up another rise, on the highest part of which I built up a small caira; from this position a little bluff hill in a plain bears N.W. 1½ miles. We travelled 1½ miles N.W. b. N. beyond this little cairn, and encumped on the south side of a series of very stony hills at seven o'clock. I walked on to these hills before dark and thought I could distinguish the sea between another but less formidable row of hills, about a couple of miles beyond me. Northward of the high stony row of hills on which I stood the descent is considerable, the land less stony and much less covered with snow. Our progress to-day amounted to five miles, but occupied more than nine hours of very hard labour.

Set off in high spirits at half-past eight. By edging away a little to the N.E. we got over the stony hills, and then travelled north for a gap in the coast hills, where we came in sight of the frozen sea; high distant land was very distinct from N.N.E. to east, and to the westward there were hills of considerable elevation extending to N.W., and descending with regular slopes to the sea. Took sights for time.

Chronometer.	<u>o</u>	
h. m. s. 4 51 40 55 15 56 54 59 13	23 44 40 59 00 24 5 40 13 20	Temperature + 16° Index correction + 3′ 30″
5 00 20	18 50	

Observations for latitude near noon.

Journal of Commander M'Clintock.

Chronometer.	· <u>o</u> · ·	
h. m. s. 7 6 0 8 50 14 30 17 00	27 51 40 51 10 46 40 44 40	Temperature + 16° Correction + 3′ 30″
19 30	42 10	

We proceeded about half way down the coast hills, pitched our tents and lunched at 1h. 30m. We then placed the depôt upon one cart and took To encampment, N.N.E. it to the coast. It was placed upon a shingle ridge, 40 feet above the sea 3 miles.

Thence to depôt, N.N.W. and 300 yards from it, where it forms a conspicuous object; but to prevent 13 miles. its being passed by a coasting party in thick weather, a small cairn was built close down to the beach.

All the land to the eastward and northward appears continuous and extends as far round as N. b. W. $\frac{3}{4}$ W., but this extreme is either very distant or very low and is covered with snow.

The western extreme is a very low sandy point bearing W. by N. and distant about three miles.

The probable distance of the land bearing north is from 20 to 25 miles.

The sea runs into E. b. N. and I should think much further, but the Calm. c. Temperature + 13.

land intercepts one's view in that direction.

With a telescope more land is just distinguishable extending to the left as far as N.W. 3 N., but there is a break in this land which bears N.N.W. Right peak on double-peaked hill bears W. by S.

After seeing the depôt placed and stones heaped about it, I sent the men back to the tents, and walked along shore to the westward. The beach is very flat and is composed of the finest sand and mud; from our depôt no hummocks could be seen to the eastward, and a few only of three or four feet in height about \(\frac{1}{2} \) of a mile to the west of it.

The ice is unbroken, rugged, and much discoloured by the fine sand blown off shore, as was also the snow on the land.

Found a piece of drift wood two or three feet long and four inches in diameter high up on the beach; a specimen of it is preserved. Saw the track of a reindeer in a mud flat now frozen hard, but no recent traces of animals; there was scarcely any vegetation to be found. Picked up a few small fragments of coal off the mouth of a ravine; reached the western extreme seen from the depôt and distant three miles; took bearings.

Next western extreme W. 1 N. seven or eight miles; it is a very low North land not visible. shelving point, right peak on double-peaked hill S.W.; eastern extreme of

this beach E. by S; depôt E.S.E. ϕ at 5.41, W. & S.

It was quite dark when I got back to the tent at half-past seven.

A very cold morning with strong wind and thick snow drift.

Started at eight o'clock, wind rapidly increasing; cannot see the sledge beyond a hundred yards. We returned by our track of yesterday as long as we could see it, but the snow-drift soon obliterated all traces; travelled N.W. 4 to 7. S.S.E. until near noon, when we were most unexpectedly stopped by a Temperature + 9. large ravine with very steep banks directly across our route. We travelled along it for a short distance to the eastward upon the glacier attached to its northern side, but one or two suspicious looking cracks appearing in it I determined to encamp at once. We had been going before the wind, but upon retracing our steps a short way to encamp several frost-bites occurred; s.s.E. 3 miles. it was blowing a very heavy gale with thermometer at +6.

The men agreed in voting noses a nuisance in this country; from their prominent position they are usually the first part frost-bitten; also whiskers and moustaches were sentenced, as not only being useless but very N.W.7 to 9. inconvenient, the former catching the snow-drift, and one's breath freezing oc.

Temperature + 6.

on the latter forms an icicle not easily removed.

Having nothing better to do we went to sleep after lunch, and slept until Thick snow drift. supper was ready. The rest of the first of the

Ninth Journey.

FRIDAY, 24TH SEPT.

Tenth Journey (on return). Travelled 4 hours Detained by weather 6 hours.

1. 5 621

SATURDAY, 25TH SEPT.

A.M.
N.W. 8.
o.e.
Temperature zero.
Thick drift.
Detained this day by a northwest gale.

Still blowing a strong gale; the temperature in the tent is + 10, outside it is at zero. As the present detention added to the slow progress we have hitherto made was rather a serious matter, I felt obliged to reduce such portions of our provisions as we could most easily spare or our depôt could not supply to one-half and two-thirds allowance. Endeavoured to work up my courses and distances from the ship to the north coast, but having no navigation tables with me cannot place much dependence upon my result. I make the course and distance from the ship to the depôt N. 33° W. 32 miles, and to accomplish this we have travelled 38 or 39 miles; the variation allowed is 137° E.

In the afternoon the wind abated considerably, but the weather was so misty that I could not recognize our position; by my reckoning we are two thirds of a mile east of our outward track.

On examining the ravine before us, I found its sides were nearly perpendicular, and that the tracks of our cart wheels over its glacier were nearer to the edge than we should have deemed prudent in clear weather. At a turn in the ravine the glacier extended right across it in an immense arch. The tunnel beneath was about 80 yards in length, and 70 or 80 feet wide, its height at each end was about 60 feet, and the lowest part which was about half way through was fully 40 feet high; with the exception of a few masses which had fallen from above, the bed of the ravine beneath the arch was an unobstructed dry river course. Icicles of every possible size and of the purest ice were disposed in clusters from fissures in the roof or in rows along the sides of this icy cavern, with which their lustrous appearance contrasted beautifully; the icicles were so transparent, and the interior of the cavern or tunnel of an opaque bluish white glazed upon the surface resembling real china; the under surface of the roof was rippled in the form of mimic waves. It was quite an enchanting scene, but the fissures in the roof and immense blocks of ice which lay as they had fallen from it, warned me that it was not a desirable place to loiter in; these fissures brought to my recollection the cracks we passed over yesterday.

SUNDAY, 26TH SEPT. .

A.M. N.W. 4 c.m.s. Temperature + 15.

Eleventh Journey (on return).
7 miles travelled.
94 hours.

Westerly 2. b.c.m. Temperature + 3.

MONDAY, 27TH SEPT.

Twelfth Journey.

Outward, with second half of depot.
N.N.W. 2 miles.
Hours travelled 5.
Detained by weather 2.

N.W. 7 to 9. c.m. Temperature +8. Thick drift.

Tuesday, 28th Sept. N.W. 9 to 5. c.m.s. Less wind this morning but still much snow and drift. At 7.45 Mr. Scott and I set off to the westward in search of our outward track; in this he was successful, and shortly after I found my little cairn on the stony rise W.S.W. of the tents. The carts started at half-past eight, and by 10 o'clock were up to the cairn. There was just sufficient of the outward track remaining, either on the bare ground or in the exposed and hardened snow drifts, for us to distinguish and follow it.

Lunched at 12.45; found my thermometer broken in my pocket. At three o'clock we passed the encampment of last Tuesday near the sandstone block. Encamped a quarter of a mile north of the cairn and pike near the depôt ravine at half-past six; the evening was tolerably fine but cold.

Has been a windy night, much snow-drift collected about the tents. Started with an empty cart at nine o'clock to bring up the remainder of the depôt from the ravine, and returned with it at 11 o'clock. We then packed the carts and started a second time for the north shore, a very sharp N.W. wind blowing strong in our faces. Persevered until four o'clock, when the weather had become so severe and frost-bites so frequent that we were obliged to encamp; we had, however, reached our old position close to the sandstone block. As it was too severe weather to halt for lunch to day, we now had an early supper. As night advanced the wind increased.

A heavy gale all night; although it has moderated considerably this morning, yet we are unable to proceed. The men are employed patching up their mocassins with a spare blanket bag, cut up for that purpose. At noon there was much less wind, so prepared to start, thick snow falling. Started at two o'clock, every one glad to be released from the confinement of the tent, and to become again thoroughly warm with exercise. We soon found that the recent gales had bared the stony hill-tops and filled every depression in the land with soft snow, more or less deep. The consequence

of this change was, that after three hours hard tugging at the carts, we had advanced scarcely one mile; it was evident that the country had become impracticable for carts. My disappointment was very great, for I had not anticipated so sudden a check, and being rather a grave affair I sat down on a stone to think it over. The same cause which prevented further opera- one mile, and returned to entions with carts would facilitate the progress of sledges; this was a comforting campment. Hours travelled, 6. reflection, and as for my plans for the future, the often repeated "one, two, Demined by weather, 5. three, haul," of the men soon hastened them to maturity. We set to work at once to carry the depôt to the top of the nearest hill, where it was left with one of the carts; and with all our baggage stowed upon the other we commenced our return to the ship for sledges and more provisions to complete our undertaking. Encamped for the third time close to the sandstone N.W. 2 cm.s. block at eight o'clock. As our 12 days' provisions were consumed, we took from the depôt a sufficient quantity to last us back to the ships. The hill on which our depôt stands is about pine will be a sufficient quantity. hill on which our depôt stands is about nine miles from the north shore. The evening was calm.

A strong east wind this morning; the weather and winds have been very variable; the only thing which is tolerably constant is the mist. Started at half-past ten; the sun came out, and weather improved. We found the East 6 cm. snow deep and hard in particular ridges, but as it would not bear the weight Temperature +15°. of the carts the wheels cut down through it to the ground, so that our progress, even light, was both slow and laborious. Crossed the depôt ravine and lunched at two o'clock; encamped at seven o'clock. Experienced several snow squalls this afternoon.

Although we travelled for more than eight hours to-day, we have only come five miles. All our sleeping bags and fur blankets have been penetrated with the late snow-drifts, which by repeated thawings by night, and freezing by day, has so augmented in quantity that the weight of those articles has been at least doubled.

The fresh wind which lasted all last night collected a good deal of snow drift about the tents, so that our cook had to push himself out through a bank of it this morning, which had formed against the door-way of the tent.

It was almost calm when we started this morning at nine o'clock. Our remaining provisions are reduced to 4 lbs. of biscuit, and 31 lbs. bacon, besides tea and sugar for each person. It is quite sufficient, yet affords very desirable stimulus to exertion.

By making a short detour we avoided the snowy ravine and ascended the South of these there is a striking increase of vegetation, and some deer tracks were met with.

Avoided the water ravine and crossed the large one at right angles, mounted its south bank, having recourse to our old plan of "short tacks, and lunched at one o'clock. Water was found at the foot of a cliff in the ravine.

We came upon our outward track, but by keeping a more direct course reached the crooked ravine at half-past five, and encamped about half a mile south of our position on the 18th instant. In crossing the plain between the two ravines to-day, we found the snow to average seven inches in depth; had it been all soft, we should have crossed it with much less labour than ESE 5 to 7 o.m.q.s. was occasioned by the hard ridges, into which the wheels cut, and often became immoveable until dug out, and trenches dug for the wheels. This has been a very dark misty day, and there have been two furious snow storms.

The night was windy, the morning calm with Very variable weather. sun out, but when we started at nine o'clock the wind was fresh, and weather overcast, hazy, and unpleasant. Completed the passage through ESE 5 cs. the crooked ravine by one o'clock, lunched at two, passed our second encampment at half-past five, and stuck fast in the branch ravine which leads into large or first ravine.

Carried everything up to the side of the hill where we encamped at six o'clock, and dug out the empty cart. This broad ravine is quite closed against carts by the accumulation of snow.

Calm, cold, and misty. We all slept warm and well, notwithstanding the condition of our bags; the steam rises from them in the morning when the III.

Journal of Commander MClintock

Thirteenth Journey.

Advanced second half of de

Wednesday, 29th Sept.

Fourteenth Journey (on return).

S.SE. 5 miles. Travelled 8; hours.

E.N.E. 7 to 4, c.m.q. Temperature + 14.

THURSDAY, 30TH SEPT.

Calm o -in. Temperature +10.

Fifteenth Journey (on return).

7 miles. Travelled 8 hours.

Temperature +14 to +9.

FRIDAY, 1ST OCT. 1852.

Sixteenth Journey (on return).

54 miles. Travelled 84 hours.

P.M. V^{b10}. 2 c.m. Temperature +9.

SATURDAY, 2D OCT. 1852.

Calm. Thick Fog.

Serententle Interney.

13 miles. Travelled 13 hours.

P.M. S.I. 2 to 5 c.m

Temperature at zero-

Arrive on board

The carts.

Amerold barometer.

coverlet is removed, and the hair of the buffale-robe on which we sleep is matted together with frost, but it seldem thaws. The day had not begun to dawn when we started at seven o'clock; we descended the hill into the first ravine, and although we passed over the top of its glacier and thus avoided the deepest of the snow, yet we had to dig the cart out several times; a thick fog came on, so that we missed the only practicable place for getting upon the lake, and had to follow the water-course from the ravine, which led us by a very circuitous route into the bed of the river. In this day's journey we had to lower the cart over very steep banks twice, to "dig out" many times, and to advance by "standing pulls" with the drag-ropes shifted to the upper circumference of the wheels frequently. This latter plan was always tried before stopping to "dig out," and also for getting the cart up or out of a ravine, gully, or other difficulty. The men were ready at expedients, and their perseverance and ingenuity entitle them to great praise. Going over the rocky ground, when one wheel or the other was almost constantly brought up, the man whose duty it was to guide the cart by the pole was tossed about from side to side in the most provoking manner; he had to cling to it to prevent being knocked over, and to exert great patience, tact, and temper in the discharge of his irksome duty. It was also a post of danger when going down a hill or other steep descent.

Whenever difficulties presented themselves, and, indeed, upon all occasions, we found our knowledge of seamanship a powerful auxiliary; and for downright hard dragging, no men could stand the fatigue these men have undergone, unless like seamen they had been inured to dragging at ropes from their batherel.

from their boyhood.

Lunched at 2 o'clock; still thick fog. Reached the sledge which we had left upon the beach at 4 o'clock; placed the cart and baggage upon it, and erossed the inlet to the peninsula, where we arrived at half-past seven. Here we left it, and walked on board, reaching the ship at half-past eight, the men in sound health, but much tired after this long day's journey of 13 hours hard labour.

Our carts are but ill adapted to the service they have been employed upon, in consequence of the small diameter of the wheels and the bottom of the cart not being fitted with runners, so that the vehicle would become a sledge by merely taking off the wheels; but they are exceedingly strong, the only injury sustained being the bending of one axletree.

The aneroid, being inconvenient to carry about one's person, was placed upon the cart. Its indications for the first few days were satisfactory, but it appears to have been gradually affected by the temperature, as on its return it showed one inch less atmospheric pressure than the standard barometer with which it had previously agreed. Not regaining this quantity after being some days on board, it was reset by means of the screw at the back, and now continues to indicate every change as correctly as any instrument of the kind on board.

F. L. M'CLINTOCK.

No. 2.

JOURNAL of H.M. Sledge "HERO."

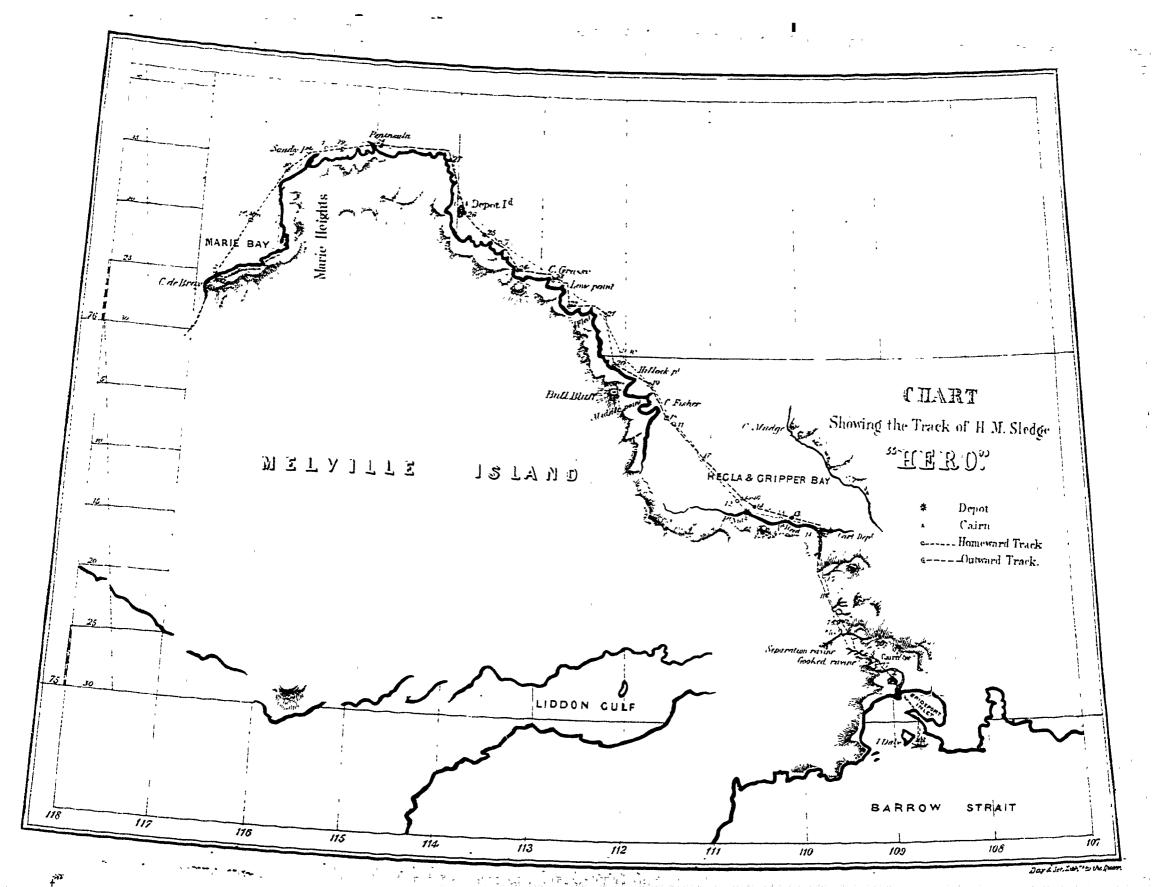
JOURNAL of PROCEEDINGS of H.M. Sledge "Hero," M. De Bray, attached as a limited Party to Commander M'Clintock, North Western Exploration of Melville Island; from the 4th of Ap.il to the 18th of May 1853.

Sir,—I have the honour to address you, in compliance with your orders, a report of my proceedings in command of the sledge "Hero," acting as a limited party under the orders of Commander M'Clintock, in exploration of the N.W. coast of Melville Island.

By Henry Kellett, Esq., C.B., Captain of H.M. Ship "Resolute."

I have great pleasure in being able to appoint you to the command of H.M. Sledge "Hero," auxiliary to so active an officer as Commander M'Clintock, one who is so well acquainted with Arctic travelling, whose journey will be so extended, and whose example you will do well to follow.

Journal of M. De Bray, of the French Marine.




You will place yourself under his command for your future proceedings, and I feel assured that from the zeal you have manifested in the equipment of your sledge, as well as in other matters connected with travelling, you will do credit to the distinguished service to which you belong-

Given under my hand on board H.M. Ship "Resolute," in winter


quarter, Daly Island, the 2d of April 1853.

H. KELLETT.

			12.5	 ,	
Names		Quality.		Agr.	Ships.
Mr. E. F. De Bray - John Cleverley - John Drew - Robert Ganniclift William Walker Thomas Hartnell Samuel Dean - James Miles - Alexander Johnson	- A. B. - A. B. - A. B. - A. B. - Carpe - Leadi	er's Mate		29 30 27 24 32 25 25 27	"Resolute" "Intrepid-" Ditto. Ditto. Ditto. Ditto. Ditto. Ditto. Ditto. Ditto. Ditto.



Journal of M. De Bray, of the French Marine.



FIRST JOURNEY.

At 7h. 30m. A.M. lest the ships in company with the "Star of the North," "Erin," and "Hope," exchanging three cheers with Lieut. Mechan's party Course steered - N.W. and the few of those remaining on board. Cloudy and snowy weather.

Oh. 20m. P.M. lunch on the north shore of Brideport Inlet; from thence the Lunch - 30m. drag became very heavy, although the land was covered with snow, however Marching Temperature we encamped at 5h. 30m. p.m. on the lake. Having seen a herd of musk Windoxen, Lieut. Hamilton and I went in chase but without success.

Tried to bore a hole through the ice on the lake, but after digging about four feet we were obliged to drop our work.

SECOND JOURNEY.

6h. 30m. A.M. Breakfast; packed the sledge and started; we soon arrived at the entrance of a deep ravine. The snow having accumulated in the bottom Course steered - N.W.IW. obliged us to make our way on the side, that we could only ascend by putting three sledge crews on the same sledge.

Several times obliged to double bank.

Lunch at noon near a cairn with a bamboo stuck up on the top, placed

there by Commander M'Clintock last autumn.

After lunch we proceeded across a plain situated at about 600 feet above the sea. Cloudy and snowy weather. Encamped at 5h. P.M. Being tired by the hard labour of the day every one was soon soundly asleep.

THIRD JOURNEY.

7h. A.M. Breakfast; packed the sledge and started; we soon arrived at a ravine called Crooked Ravine, on account of its sinusities, and situated at about 5 miles from the cairn with bamboo. Lunch at 11h. 45m. A.M. Started at Oh. 15m. P.M.

At 2h. P.M. we arrived at another ravine, 200 feet in depth, which caused us a little difficulty in going down, the road being very steep. In the bottom of this ravine we found the snow very deep, and as the sledges were heavily laden we advanced slowly.

Encamped in this ravine at 4h. 50m. P.M.

Saw a herd of 8 musk oxen, but so wild as to prevent our coming within gunshot.

Misty and snowy weather in the morning, clearing towards the evening.

FOURTH JOURNEY.

At 7h. A.M. started in the prolongation of the ravine. Very thick drift, and the breeze increasing rapidly. However, Captain Kellett, leaving his Estin. dist. -2 mile tent and his sledge, accompanied us with his crew to give a help in the Enemp for rest-14 h 10 m. ascent of the ravine. At 10h. A.M. we were out of the ravine, having harching before us a plain called Stony Plain; there we took leave of Captain Kellett Temp. - --14°.

and made our way. and made our way.

At 11h. A.M. the drift became so thick that we were obliged to encamp. The sky clear overhead. Lunch at noon. Thermometer inside the tent 6°. Dinner at 6h. 30m. P.M.

April 4th, Mond iv.

Estm. dist. - 10 miles - 30 m. - 9 h. 30. - E.N.E to N.E. 3.

April 5th, Tuesday. Estm. dist. - 5½ miles. Encmp. for rest. 14 h. Lunch - 20-- 9 h. 30 m. Marching lemperature Wind - - N.E 2 - N.N.W. 4.

April 6th, Wednesday.

Course steered - N. 33° W. Estm. dist. - 62 miles. Estm. dist. - 6½ miles. Enemp. for rest - 14 h. - 30 m Lanch Marching - 9 h. 20 m. - N.N.W. 3 to 1. Wind -

April 7th, Thursday.

- N.N.W. 7.

FIFTH JOURNEY.

April 8th, Friday.

Temp. Wind -- X.X.W. S.

Confined to the tent by a very strong breeze from the N.N.W. Drift very thick.

SIXTH JOURNEY.

April 9th, Saturday.

- -26°. - N.N.W. 9to7. Temp. -Wind

Confined to the tent by the same weather.

Johnson complained of great weakness; this I attributed to the fatigue of laying down for so many hours with such a low temperature. I gave him a warm drink and half a tea spoonful of spirit of ammoniaque.

Towards the evening, the weather having cleared a little, I gave a good shaking to our bedding, in order to get rid of the snow produced inside by the congelation of the vapour.

SEVENTH JOURNEY.

April 10th, Sunday. - -25°. - N.N.W.S to 6. Temp. -

Wind

Confined to the tent by the same weather although the wind had slightly moderated.

I went out to pay a visit to Commander M'Clintock who had suffered from a slight attack of snow-blindness.

All the other tents were in a good state and had no complaints of frost-bites.

Johnson after a good sleep during the night was well this morning.

EIGHTH JOURNEY.

April 11th, Monday.

Course steered - N. 6° W. Estim. dist - 6 miles. Estim. dist. Enemp. for rest - 14 h_ 30 m. Lunch -Marching - 30 m. - 9 h. Temp.

The weather having cleared with a good appearance, breakfast, packed the sledge and started at Sh. 30m. A.M.

The road very bad, occasioned by the great quantity of stones completely bare of snow, which obliged us sometimes to make long turnings.

Lunch at 1h. 30m. A.M. Proceeded at 2h. A.M. to cross a small ravine. - N.N.W.4 to 0. Encamped at 6h. A.M. The weather very clear, calm towards the evening.

NINTH JOURNEY.

April 12th, Tuesday. Course steered - N. 6° W. - 8 miles. Estim. dist. Enemp. for rest - 14 h.

Lunch - - 30 m - 30 m. - 10 h. 25 m. - - 11°. Marching Temp. Wind -- S.S.E. 1 to 3

At 8h. A.M. breakfast, packed the sledge and proceeded with a light The weather remarkably fine allowed us to put our breeze of the S.S.E. gears to dry, by hoisting them on the shears.

The road much better than yesterday; in some places the snow very

deep.

Lunch at 1h. 15m. r.m. Started at 1h. 45m. P.M., the breeze freshening from the S.S.E.

Passed a ravine called Cart Cairn, from whence I enjoyed the panorama

of the north coast of Heela and Griper Bay.

With the help of the fair wind we soon came to a small cairn at the entrance of the last ravine, in going down which we made rapid progress. But when about two miles from the floe we were stopped by the snow having filled the ravine; we were then obliged to double bank the sledges in order to reach the side of the ravine, where we found a better road.

Encamped at 7h. P.M. in this same ravine at the distance of half a mile from the floe.

My thermometer, which was in a gutta percha case, was broken, most probably by the contraction of the case.

Tentii Journey.

Directly after breakfast I went away with one man and a small sledge to take one case of peninican and one half-case of bacon to the depôt cart.

Before starting unloaded my sledge and examined the runners; I found

only two rivets missing.

All the men in very good health; inspected their feet, no frost-bites. Started at Sh. 30m. A.M. in company with Mr. Roche and Mr. Hamilton; the last having left his tent and sledge at the encampment.

At 9h. A.M. we shook hands with them and proceeded to the westward,

making our way on the beach, the floe being very rough.

The weather clear, light breeze from the S.S.E., hoisted the sail. Started at 1h. 30m. p.m. Commander M'Clintock and I went ahead of the sledges with a saw and an axe in search of the drift wood he had seen last autumn. We found it without too much difficulty, although it was covered with mud. Soon afterwards the sledges were alongside and we took two days' fuel for each of them.

April 13th, Wednesday.

Course steered - W. Estim. dist. - 7½ miles. Enemp. for rest - 13 h, 30 m. • 30 m. • 9 h. Lunch -Marching Wind S.S.E. 1—S.S.W. 1 to 4.

At 3h. P.M. the breeze freshening rapidly from the S.S.W. with misty weather and thick drift. Encamped at 5h. 30m. P.M.

Several fresh deer tracks along the shore going from the westward to the

The neck of a rum can having been broken in packing the sledge, lost a pint.

ELEVENTH JOURNEY.

Breakfast, packed the sledge, started at Sh. A.M. with clear weather and a light breeze from the N.W.

Commander M'Clintock taking the lead, I went on the hills to see if I

could find some game, and I had the good chance to shoot a hare.

Lunch at 1h. 30m. p.m. Started at 2h. p.m. The breeze round the compass. Encamped at 6h. P.M. at the depôt of Point Nias.

TWELFTH JOURNEY.

Employed the forenoon completing our provisions from the depôt of Point Nias, and in burying my homewards depót of 11 days.

Misty and snowy weather, blowing fresh from the S.W., heavy drift.

Lunched in the tent at Oh. 30m. P.M. Packed the sledge and started at 1h. p.m. under sail.

At 4h. P.M. the wind shifted suddenly to the N.W. after a short interval Wind -S.W. 5.—N.W. 1 to 8. of calm, and blew so strong that we were obliged to encamp at 5h. 30m. P.M. State of ice -rough, and deep

THIRTEENTH JOURNEY.

Confined to the tent, blowing very hard from the N.W. and the temperature being too low to proceed on our journey.

FOURTEENTH JOURNEY.

At Sh. A.M. breakfast, packed the sledge, and proceeded to the N.W. The weather cloudy, fine snow at intervals. Light breeze changing from Course steered - N.W. Estim. dist. - 8 miles the N.W. to the S.W. which was the evening breeze. Strong glare very bad for the cyes.

Lunch at 1h. P.M.

Encamped at 5h. 30m. P.M.

FIFTEENTH JOURNEY.

Cloudy weather, light breeze. Started at 7h. A.M.

Lunch at noon. Started at Oh. 30m. P.M.

The vision very deceiving made the land before us appear very close, although we were 2 or 3 miles distant. Encamped at 5h. P.M.

Remarked two deer tracks on the floe going from Melville Island Marching Temp. Wind

towards Sabine Land.

SIXTEENTH JOURNEY.

At 7h. A.M. breakfast, packed the sledge, and proceeded towards a low point before us (Cape Fisher); going round this point we found a deep bay and another point bearing N.W. Proceeded towards this point, where we lunched at noon.

Started at Oh. 30m. P.M. Previously I was sent by Commander M'Clintock

in order to examine this last point, where I found some coal.

Having seen two musk oxen I gave chase immediately, but succeeded State of ice - good along shore.

only in wounding one of them, without being able to capture him.

This point was called Middle Point, and the two bays each side of it In the bottom of the bay, situated north of Middle Point, is a very high bluff that Captain Parry calls Bull Bluff, which is the commencement of a chain of high mountains stretching to the N.W.

This morning before starting we examined the sledges. Thirty-two rivets missing from the runners of "Star of the North," and the two runners split in the middle. Fourteen rivets missing from the "Hero," and a very slight crack in the starboard runner. Encamped at 4h. 30m. P.M.

SEVENTEENTH JOURNEY.

The weather very clear, light breeze from the Started at 5h. 15m. A.M. S.E.; we took this occasion to dry our gear.

At Sh. A.M. the weather became misty and the breeze freshening we Entire, Jist. -9 miles. Enemp. for rest-12 h. 45 m. isted our sail. Found blue ice along the shore.

hoisted our sail. Found blue ice along the shore. Journal of M. De Bray, of the French Marine.

April 14th, Thursday.

Course steered - W. 6° N. Course siered - 84 miles. Estim. dist. - 84 miles. Exemp. for rest - 14 h. 30 m. Lunch - - 30 m. Marching - 9 h. 30 m. Marching Temp. -13°.

Wind

April 15th, Friday.

Course steered - N.W. Estim. dist. - 2 mile - 2 miles Encinp. for rest - 13 h. 30 m. Lunch - - 30 m. - 30 m. - 4 h. 30 m. Marching -

April 16th, Saturday.

Temp. -Wind . N.W. 8 to 9.

April 17th, Sunday.

- 8 miles. Enemp. for rest-14h. Started at 1h. 30m. p.m. with the same weather. Marching Temp. - 2°. Wind - N.W. 1.—S.W. 2. State of ice - very heavy in some parts.

April 18th, Monday.

Course steered - N.W. Estim. dist. - 7 miles Enemp. for rest - 13 h. 30 m. - 30 m. - 9 h. 30 m. Lunch -- - 10°. - S. to S.S.W. 1. State of ice - good, but deep snow.

April 19th, Tuesday.

Course steered - N.W. Estim. dist. - 6½ mi Enemp. for rest-14 h.
Lunch Marching Temp. - 9 h. -10°. - S.S.E. 1.

April 20th, Wednesday.

Course steered - N.W. - 9 miles Marching - 7h. 15 m. Tenip. - - 16°. Trind. - S.E. I to 6. State of ice - very smooth along shore.

At 9h. 30m. A.M. having seen three musk oxen, Commander M'Clintock and I went in chase and killed one of them.

As the breeze was increasing rapidly, and it was snowing very thick, we pitched the tent at 0h. 30m. r.m.

The fresh meat was divided between the two sledges, and we enjoyed a good dinner with beefsteaks, without taking any lunch.

During the day several deer in sight,

The point that we passed to-day was called Hillock Point.

EIGHTEENTH JOURNEY.

Started at 2h. 45m. A.M. after a substantial breakfast of musk ox and cocoa. Snowy weather, with a light breeze from the N.W. The floe very good during 61 miles. Lunch at 8h. 30m. A.M. Started at 9h A.M. with the breeze from the S.E. The floe became very heavy for dragging, the snow very soft, and covering it to the depth of two inches. Encamped at Oh. 40m. p м.

Remarked four lemming tracks on the floe going from the N.E. to Melville Island.

We travelled to-day along a shore very low, and sometimes it was with difficulty that we could distinguish the land from the floc.

Walker having his eyes very sore, I put a drop of wine of opium, and applied a bandage.

NINETEENTH JOURNEY.

Snowy weather, light northerly breeze. Started at 2h. A.M. Lunch at Started at 7h. 30m. A.M.

The glare strong, affecting the eyes very much-

In going up one of the hills along shore I saw a land which I believed was separated from the main land; but afterwards we ascertained that it was the extremity of a very low point bearing N. by W.

We soon reached this point, where we found a very bad floe, by the great quantity of soft snow kept between the hummocks. Encamped at noon.

Walker's eyes being much better, I removed the bandage.

TWENTIETH JOURNEY.

Started at Oh. 30m. A.M. Very fine weather, light northerly breeze.

The floc being very bad, we were obliged to take some short cuts over low points of land, which we could only recognize by some small hillocks here and there rising above the snow.

Lunch at 5h. 30m. A.M.

The wind freshening rapidly from the N.W., with a Started at 6h. A.M. Proceeded towards a point rather high, bearing N.W. little drift.

Encamped at 10h. 30m. A.M.

TWENTY-FIRST JOURNEY.

Started at Oh. 30m. A.M. Misty weather, fresh breeze from the N.W.: thick drift.

We soon arrived at a point with a high bluff, which was called "Grassy Cape," from the great quantity of magnificent grasses covering this point. The land again became very low in the direction of West and W.S.W.

Lunch at 5h. 30m. A.M. Proceeded at 6h. A.M. along the shore; the floc pretty fair.

At 8h. A.M. the weather clearing a little saw high land in the N.W.

Encamped at 9h. 50m. A.M. Saw a ptarmigan on Grassy Cape, and a herd of 18 decr. I shot one of. them, and the meat was divided between the two sledges.

TWENTY-SECOND JOURNEY.

Clear weather, with a little breeze from the N.W. Started at 1h. A.M. Started at 6h. 30m. A.M., proceeding towards a point Lunch at 6h. A.M. before us, forming the entrance of a very large and deep bay.

The weather squally with thick drift.

Floe level, but the drag very hard by a couch of soft snow spread over it.

Encamped at 11h. A.M.

April 21st, Thursday.

Course steered - W. by N. Estim. dist. - 10 miles. Enemp. for rest - 14 h. 15 m. - 30 m. Lunch Marching Temp. - 9 h. 25 m. ±11°. - X.W. 1.--S.E. 2. State of ice - generally good.

April 22d, Friday.

Course steered - N. by W. Estim. dist. - 7 miles. Enemp. for rest - 13 h. 20 m. - 30 m. Lunch - 9h, 30 m. Marching Temp. - +11°. - N. 1. State of ice - rough off shore.

April 23d. Saturday.

Course steered - N.W. Estim. dist. - 8 miles. Enemp. for rest - 12 h. 30 m. - 30 m. Lunch Marching - 9 h 20 m. Temp. - -6°. Wind - N. 1.—N.W. 2 to 4. State of ice - rough.

Apr.l 21ds. Suiday.

Course steered - W.N.W. - 9 miles. Estim, dist. Enemp. for rest - 11 h. - 30 m. - 8 h. 50 m. - - 1° Lunch Marching Temp. -Wind -- + 1°.
- N.W. 3 to 4. State of ice - generally good floe.

April 25th, Monday. Course steered - W.N.W. - 8 miles. Estim. dist.

Enemp. for rest- 15 h. 10m. - 30 m. Lanch - 9 h. 30 m. Marching Temp. - -12°. - N.W. 2 to 4. Wind - level floe.

State of ice

TWENTY-THIRD JOURNEY.

Weather clear overhead, a little mist on the Started at 11h. 50m. P.M. horizon, light breeze from the N.W.

Lunch at 4h. 20m. A.M. Started at 4h. 50m. A.M.

At Sh. A.M. encamped on a small island of about 2½ miles in length, and 2 miles broad, situated at 2 miles from the main land.

TWENTY-FOURTH JOURNEY.

Started at 10h. P.M.; leaving on the island a small depôt for Commander M'Clintock, and a case of penimican for my homeward journey. We found the floe good during 3 miles along a range of humanocks going from the island to the shore; but near the beach we had a very heavy drag in the snow.

Light breeze from the N.W. Weather very fine. Lunch at 3h. 45m. A.M. Started at 4h. 15m. A.M.

The land very low, and with an aspect very different from what we had before seen; no grass, no moss.

Some traces of musk oxen and deer going east.

Encamped at 8h. A.M.

TWENTY-FIFTH JOURNEY.

Clear weather, light breeze from the west; the Started at 10h. P.M. floe very rough and covered with deep snow. A considerable refraction showed us the land extending very far to the N. by W., and more land very high to the N. and N.N.E.

Lunch at 3h. 45m. A.M. Started at 4h. 15m. A.M. The breeze freshening

from the W.S.W. with a little drift.

Encamped at 7h. 40m. A.M.

Judging from what we saw, we suppose ourselves in a channel running between Melville Island and this land seen in the north, covered with an old floe, without any pressure on shore.

TWENTY-SIXTH JOURNEY.

Started at Sh. 50m. P.M., proceeding towards the point before us. This point is the extremity of a peninsula that the sledges crossed at the isthmus to avoid making a long round. I deposited a record on the extremity of this peninsula. The land appeared to surround us on all sides as if we had been in a very large and deep bay.

Commander M'Clintock to make sure of this fact took his lunch and walked towards the land to the north; I soon lost sight of him in the

refraction.

Lunch at 2h. 20m. A.M. Started at 2h. 50m. A.M. making my way in the direction of the shore, keeping at 2 or 3 miles. The floe very rough.

Encamped at 6h. 50m, A.M.

Commander M'Clintock came back at this time without having been close to the land, although he walked about 10 miles.

At about 8h. A.M. we could not see any land, the refraction having dis-

appeared.

The weather very clear all day, light breeze from the N.W. Saw three musk-oxen and 2 ptarmigan.

TWENTY-SEVENTH JOURNEY.

Started at 8h. 45m. P.M. I went on shore to examine the beach. No vegetation on t¹ land, which is covered by a deep couch of snow.

The weath a clear, light breeze from the W.S.W. The floe apparently

good, but the drag very heavy.

Lunch at 2h. 45m. A.M. Started at 3h. 15m. A.M.

Before us to the S.W. the land is very high, and the hills, I suppose, are a part of the chain of mountains beginning at Cape Fisher, the appearance being exactly the same; the land of a dark colour cut by deep ravines.

The land in sight to the W.N.W. and N.W. bore the appearance of several

large islands.

The refraction always very strong showed this land very high, giving sometimes three images.

Encamped at 6h. 45m. A.M.

April 25th, Monday.

April 26th Tuesday.

Course steered - N.W. Estim, dist. - 7 miles. Enemp. for rest - 12h, 20 m. Lunch ~ 30 m. Marching -7 h. 40 m. Temp.

State of ice - good floe. April 26th, Tuesday.

- N.W. 1 to 2.

Wind

Course steered - N. by W. Estim. dist. - 9 miles. Enemp. for rest - 14 h. - 30 m. Lunch - 9 h. 30m. Marching - N.W. 1 to 2. --40°. Wind -Tem;. -State of ice - rough ice.

April 27th. Wednesday.

April 27th. Wednesday.

April 28th, Thursday.

Course steered - W. Estim. dist. - 9 miles. Enemp. for rest - 14 h. - 30 m. Lunch Marching Wind - W. 2,--W.S.W. 3 to 4. Temp. State of ice - old and rough.

April 28th, Thursday.

April 29th, Friday.

Course steered - S.W. by E. Estim. dist. - 9½ miles. Enemp. for rest 13 h. 10 m. Lunch - 30 m. Marching - 9 h. 30 m. - 0°. Temp. Wind - N.W. 1. State of ice - very rough, & deep snow.

April 29th, Friday.

April 30th, Saturday. Course steered - S.W. Estim. dist. - 10 miles. Enemp. for rest - 13 h. 55 m. Lunch - - 30 m.
Marching - 9 h. 30 m.
Temp. - 0°.
Wind - W.S.W. 1.—S.W. 1 State of ice - rough.

Journal of M. De Bray, of the French Marine. Remarked two lemming tracks and one fox track on the floe, coming from the west towards the shore.

Several very fresh ptarmigan tracks and fox tracks on the land.

TWENTY-EIGHTH JOURNEY.

April 30th, Saturday.

May 1st, Sunday.

Course steered - S.S.W.
Estim. dist. - 9 miles.
Enemp. for rest - 13 h. 45 m.
Lunch - - 30 m.
Marching - 9 h. 30 m.
Temp. - - - 2°.

Temp. - -2°.
Wind - calm
State of ice - rough and old.

May 1st, Sunday.

May 2d, Monday.

Course steered - S.S.W.
Estim. dist. - 9 miles.
Enemp. for rest - 14 h.
Lunch - - 30 m.
Marching - 9 h.
Temp. - - 6°.
Wind - - N.to N.E. 1 to 2.
State of ice good in shore.

Started at Sh. 30m. P.M. Sky overcast, calm. The floc always the same, and the drag very hard.

Lunch at 2h. A.M. Started at 2h. 30m. A.M. proceeding towards a bluff,

which looks like the extremity of a point.

Encamped at 6h. 30m. A.M. The refraction very considerable.

Remarked several tracks of deer, foxes and lemmings crossing the floc. Saw two ptarmigan flying over the sledges.

TWENTY-NINTH JOURNEY.

Started at Sh. 30m. P.M. Clear weather; light breeze from the N. and N.E.; hoisted the sail, although it was a very little help to us.

Lunch at 2h. A.M. Started at 2h. 30m. A.M., proceeding towards the shore,

in hopes of finding a better floc.

During a spell, three ptarmigan came very close the sledges: one of the men fired a shot, but missed them.

The floc in shore very good; the snow, being under the shade of the high - N.10 N.E. 102. land, is hard and smooth.

Encamped at 6h. A.M. on a small point where Commander M-Clintock intends to place his depôt.

Commenced building a cairn.

The land to the N.W. and W. apparently very high, at about 20 or 30 miles.

THIRTIETH JOURNEY.

May 2d, Monday.

Commander M'Clintock having decided, after an examination, that his sledge was not fit to go any longer with a load, made an exchange with me, taking my sledge, which was in very good state, only having a few rivets missing.

At the same time I received three men; Hood, who had a strain and could not drag, and the two stockers, Smither and Coombes. I gave him one of my men, Drew, to complete his eight men. All the gear were exchanged, and my provisions complete to 11 days for 11 men.

I received the following instructions from Commander M'Clintock:

"Proceed along shore, examining the beach in such parts as were not traversed in our outward journey, as far as Depôt Island; do this with all the speed you can, and return to Point Nias as fast as possible. Take up my depôt of seven days' provision. Having carried out this depôt to Cape Fisher return to the ships. Leave records and cairns at Depôt Island, Grassy Cape, Cape Fisher, and Port Nias, at the Cart, and in any other positions you deem suitable. Dig up and copy Parry's record at Point Nias, and leave it on the surface that I can easily find it and add my news to it."

At 9h. P.M. shaking hands cordially with Commander M'Clintock, and the two parties cheering each other, I started, proceeding along the beach at a rapid pace, leaving them in good health and high spirits.

The weather misty, light breeze from the S.S.E.

I sent the sledge across a large bay, walking myself along the beach. The weather very squally; lost sight of the sledge for a long time, joining only for lunch at 2h. 30m. A.M.

Started at 3h. A.M., with the weather clearing in the north. The bay that I explored to-day is, according to my estimation, three miles deep and about three miles broad at the entrance. Encamped at 7h. A.M. Slight refraction.

Shot three ptarmigan on the land near a very remarkable bluff that we

called Coin Hill.

The depôt is placed at about two miles from a cape called Cape De Bray.

From this cape the land seemed to run to the south, and in all probability

Lieutenant Mecham and Commander M'Clintock will meet in a short space
of time.

From this day I cannot register the temperature, having no thermometer.

May 3d, Tuesday.

Course steered - N.E.
Estim. dist. - 13½ miles.
Enemp. for rest - 14 h.
Lunch - 30 m.
Marching - 9 h. 30 m.
Wind - S.S.E. 1 to 3.
State of ice - good in shore.

THIRTY-FIRST JOURNEY.

Clear weather—light breeze from the E.N.E. Started at 8h. P.M. Proceeded along the shore to the north for about six miles, and then sent the sledge directly towards a point bearing N.E. by E., whilst I was walking along the beach.

Lunch at 1h. 30m. A.M. Started at 2h. A.M.

The weather became misty, the wind freshening suddenly from the N.E. Course steered - N.N.E. In one place near the shore I found salt water on the surface of the floe, Encup for rest-13 h. coming I suppose from a crack occasioned by a strong tide.

The floe very good for a light sledge. Encamped at 6h. A.M.

Saw three ptarmigan.

THIRTY-SECOND JOURNEY.

Clear weather, light breeze from the N.E., freshening Started at 8h. p.m. a little.

Proceeded directly towards the peninsula, where I arrived for lunch at

Built on this point a small cairn, where I deposited a record in the tin Enemp. for rest - 14 h. Lunch - 30 m. left here on our outward journey.

Started at 2h. 30m. A.M. The weather very dark and misty, the wind Wind

increasing rapidly.

Encamped at 6h. 30m. A.M.

THIRTY-THIRD JOURNEY.

Cloudy and misty weather. The floe very bad. Started at 8h. 15m. P.M. obliged me to close the shore, where I found the lead very much better.

Lunch at 1h. 45m. A.M. Started at 2h. 15m. A.M.

The weather became so thick that I could not see a hundred yards before Course steered - E.—S. by E.

[The values recovered to the could not see a hundred yards before Estim. dist. - 7 mls. - 7 mls. The glare very strong.

Light breeze from the N.E. By moment almost calm.

Encamped at 6h. 15m. A.M.

Saw three ptarmigan.

THIRTY-FOURTH JOURNEY.

Started at 8h. 14m., proceeding towards Depôt Island.

Misty weather; light breeze from the N.E. The heavy floe obliged me Course second - S.E. by E.

to make the best of my way on the beach.

Reached the depôt at 10h. P.M. Built a cairn, and left a document Laurchi informing Commander M'Clintock of my proceedings since the day I left Warehing Wind him, giving information that no traces of the missing expedition were found. State of ice

I took from the depôt a case of pemmican, and started at 10h. 45m. P.M.

Lunch at 1h. 45m. A.M. Started at 2h. 15m. A.M.

Clear weather, the wind round the compass.

Encamped at 6h. A.M.

Saw one ptarmigan.

THIRTY-FIFTH JOURNEY.

Started at Sh. P.M. Cloudy and misty weather, light breeze from the Hoisted the sail.

Lunch at 2h. A.M. Started at 2h. 30m. A.M., proceeding towards Cape Grassy, where I built a small cairn, leaving a document. The floe generally bad, but the sail gave us a good help, although the breeze was very light.

In going round Cape Grassy I found the breeze fresh from the S.W. Lunch -

The weather very dark, and the light had for the cycs.

Encamped at 5h. A.M.

Saw a snow bunting. Shot two ptarmigan.

THIRTY-SIXTH JOURNEY.

Sky overcast, fresh breeze from the Started at 8h. 15m, P.M. under sail. W.N.W.

At 0h. 30m. A.M. the weather became so misty with a thick drift that I could not see the land, or even tell if I was on the floe or on the ground.

To avoid any loss of time I pitched the tent for lunch, the sky appearing to clear a little.

III. 3 Q May 3d, Tuesday.

May 4th, Wednesday.

- 15 miles. Lunch

- 30 m. - 9 h. 30 m. Marching Wind -State of ice - E.N E.-N.E. 3.

- good floe.

May 4th, Wednesday.

May 5th, Thursday.

Course steered - E.N.E. - 13½ miles.

- 30 m. - N. E. 1 to 5.

State of ice - good floe.

May 5th, Thursday.

May 6th, Friday.

Enemp. for rest - 13 h. 45 m. Lunch -- 30 m. Marching - 9 h. 30 m. Wind - N.E.1. - calm.

State of ice - Heavy off shore

May 6th, Friday.

Estim. dist. Enemp. for rest - 13 h. 45 m. - 30 m. - 8 h. 45 m. - hummocky.

May 7th, Saturday.

May 7th, Saturday.

May 8th, Sunday.

Course steered - F.S.E. Estim. dist. - 12½ mi - 12 } miles. Enemp. for rest - 14 h. - 30 m. - 8 h. 30 m. - W. 1. - 5.W.3. - Rough floe. Marching State of ice

May 8th, Sunday.

May 9th, Monday.

Course steered - S.S.E. Estim. dist. - 18 miles. Estim, dist. 18 miles. Encamp for rest 15 h, 15 m.

- 1 h. Lunch

Marching - Sh. 45 m.
Wind - W.N.W. 3 to 6.
State of ice - very rough.

At 1h. 30m. A.M. I saw the land, and taking the bearing S.S.E. I started under sail. The floe was so rough that I was obliged to reef the sail to avoid capsizing the sledge.

The wind increased so much that the sledge under sail was either keeping the men at a run, or dragging them along. The men after so long a run

were very tired, and I encamped at 6h. A.M.

THIRTY-SEVENTH JOURNEY.

May 9th, Monday.

Confined to the tent by stress of weather. The wind blowing very strong from the W.N.W., with drift and snow so thick that it was impossible to see at 20 yards.

At sunrise the gale increased very much, and shook our tent in a fearful

manner.

May 10th, Tuesday.

Lunch Wind Lunch at 2h. A.M.

- 30 m. W.N.W. 8 to 11.

In the morning during a full employed clearing the tent from the snow outside, having been almost buried, and the tent poles bending under the pressure.

Blowing very hard all the day.

THIRTY-EIGHTH JOURNEY.

May 10th, Tuesday.

May 11th, Wednesday.

The weather having moderated a little, started at 8h. p.m. under sail. Fresh breeze from the N.W., snow and drift very thick. The floe very bad from the numerous hummocks, but in closing the shore I found the floe very smooth, with blue ice in many parts.

very smooth, with blue ice in many parts.

In spite of the reef the sledge was going so fast that I was obliged to make seven men jump on the sledge, the others being employed to steer.

Lunch at 1h. A.M. Started at 1h. 30m. A.M.

Dean unable to walk, the sledge having passed over his leg, but without any dangerous effect.

Encamped at 5h. 30m. A.v.

Saw three musk oxen, but the weather would not allow me to go in chase.

THIRTY-NINTH JOURNEY.

The wind blew very strong all the day, but moderating towards the evening, I started at 10h. 30m. p.m. in spite of a very thick drift, having only one day's provisions on my sledge. The sledge being in a very bad state, and fearing that it would break down among the hummocks, I was obliged to bend the sail on the reef band.

Lunch at 4h. A.M., with cold perminican. Started at 4h. 30m. A.M. without

the sail, the men being a little tired.

At 6h. A.M. sighted Point Nias through the mist.

At 7h. A.M., when about 200 yards leading the sledge, I saw the men making signs, and one of them running towards me, I went back immediately, with a presentiment that an accident had occurred, and found Coombes, in

appearance lifeless, on the sledge.

I encamped immediately, and used all the means that I had in my power to restore life, such as hot water in a tin to the feet and on the stomach, employing the only cordial that I had in the medicine chest, half a gill of brandy, with 40 drops of aromatic spirit of ammoniac. But all efforts proved in vain; they were only discontinued when it became evident that the man was dead.

In the morning Coombes was in very good health; two days before he complained of a looseness of the bowels. I gave him a pill of opium,

which stopped it.

The men told me that he stopped for a moment, and they heard him calling one of his messmates, as for help; on looking round they saw him falling on the floe. I arrived just at the moment that he was lifted and put on the sledge.

The men were greatly affected by this sudden death, and considering myself the case very grave, I took the resolution to return on board as fast

as possible.

FORTIETH JOURNEY.

May 12th, Thursday.

Having wrapped up Coombes in the cover of the sledge, I started at 9h. P.M., proceeding towards Point Nias, where I arrived at 10h. 30m. P.M.

Course steered - S.E.
Estim. dist. - 15 miles.
Encmp. for rest - 14 h.
Lanch - 30 m.
Marching - 9 h.
Wind - N.W. - 6.

State of ice

May 11th, Wednesday.

rough off shore

May 12th, Thursday.

Course steered - S E
Estim. dist. - 16 miles.

Encmp. for rest - 17 h.

Lunch - 30 m.

Marching - 8 h.

Wind - N.W. 9 to 6.

State of ice rough floe.

Pitched the tent, and gave to the men a substantial breakfast of preserved

I tried to dig out Parry's documents, but could not find them. After breakfast packed the sledge, taking my depôt of provisions, and started at midnight, leaving a document for Commander M'Clintock, explaining my sad accident.

Lunch at 4h. A.M. Started at 4h. 30m. A.M.

The breeze freshening from the N.W.

Cut a blanket to make blanket wrappers for the men.

Encamped at Sh. A.M. at Point Reed.

FORTY-FIRST JOURNEY.

Clear weather; calm. Started at Sh. 45m. P.M. The floc very rough; obliged me to lead on the beach, where the deep snow occasioned a hard drag.

Lanch at 2h. 30m. A.M. Started at 3h. A.M.

I went ahead towards the Cart depôt and left there a document for Course steered - E. 1 S. Estim. dist. - 91 miles. Enemp. for rest - 12 h. 45 m. Lieutenant Hamilton, saying that if he had any provisions to spare he was required to add them to the depôt for Commander M'Clintock.

Encamped at 7h. A.M. at the entrance of the Cart ravine.

Saw two ptarmigan.

FORTY-SECOND JOURNEY.

Employed until 3h. 30m. A.M. ascending the Cart Started at 9h. P.M. ravine.

Very little snow on the ground. The weather clear. Light breeze from the S.S.E.

Lunch at 2h. A.M. Started at 2h. 30m. A.M. The breeze freshening with a little drift, misty weather.

Encamped at 6h. 30m. A.M. at about half a mile from the Cart cairn.

FORTY-THIRD JOURNEY.

Started at Sh. 45m. P.M. with a fresh breeze from the S.E. Finding the ground very bad on our old track, the snow having completely disappeared, I led the sledge through a suite of small ravines situated eastward of our road.

Lunch at 1h. 45m. A.M. in sight of a cairn with a broken pike, erected by Commander M'Clintock in the autumn of '52.

Started at 2h. 15m. A.M. in a rayine leading to Separation rayine, where I pitched the tent on our old encampment at 6h. 45m. A.M. The aspect of the land entirely altered by the thaw of the snow.

Saw several snow bunting and tracks of deer and musk oxen.

FORTY-FOURTH JOURNEY.

Started at Sh. 45m. P.M. Weather overcast, light breeze from the south, freshening towards the morning, in passing to the west.

Lunch at 2h. A.M. in the middle of the Crooked ravine.

Started at 2h. 30m. A.M. The drag very hard, the snow being soft and

Encamped at 6h. 30m. A.M. at about half a mile from the cairn with

Saw two ptarmigans and a great number of very fresh tracks of deer and musk oxen.

During our rest the sun was so warm that we were obliged to sleep out of our bags for a great part of the day.

FORTY-FIFTH JOURNEY.

Started at Sh. 30m. P.M., proceeding through the ravine leading to the lake, where I arrived at Oh. 30m. A.M. I found there Mr. Scott and Mr. Purchase, who were on a shooting excursion, and could spare some May 18th, Wedne fresh meat. I then pitched the tent and gave this meat to the men for Course steered - S.E. lunch, allowing them to boil some water to wash their faces and hands.

Started at 5h. A.M. in company with Mr. Scott and Mr. Purchase. The Lunch and stop snow having disappeared from the land, I was obliged to lead through the marching ravine on the east side of the lake, where I found the road a little better. Wind

Journal of M. De Bray, of the French Marine.

May 13th, Friday.

Course steered - E. ½ S. Estim. dist. - 9½ miles. Enemp.for rest - 14 h. Lunch - 30 m. Marching Wind

- Calm N.W. 3. State of ice - good floe.

May 13th, Friday.

May 14th, Saturday.

- 30 m. - 10 h. 15 m. Lunch Marching -- Calm

May 14th. Saturday.

May 15th, Sunday.

Course steered - S. b. E. Estim. dist. - 7 miles. Enemp. for rest - 14 h. Estim. dist. Lunch - 30 m. Marching -Wind - S.S.E. 1 to 4,

May 15th, Sunday.

May 16th, Monday. Course steered - S.S.E.
Estim. dist. - 12 miles.
Encmp. for rest - 14 h. 15 m.
Lunch - 30 m.
Marching - 9 h. 30 m.
Vind - S.F. 4 cel-- 30 m. - 9 h. 30 m. - S.E. 4—calm. Wind

May 16th, Monday.

May 17th, Tuesday.

Course steered - S.E. b. S. Estim. dist. - 7½ miles. Enemp. for rest - 1¼ h. Lunch - 30 m. Marching - 9 h. 15 m Wind - S. 1-W. X.

May 17th, Tuesday.

May 18th, Wednesday.

Estim. dist. - 15 miles. hnemp. for rest - 14 h.

in tent -- 4 b. - S.S.E. 1 to 3.

3 Q 2

Joann 1 of M. De Bray, of the French Marine. The water was already on the land between this ravine and the floe; fortunately I found there a cart. I put my sledge on this cart to reach the floe, leaving it on the edge of the floe.

The weather, very foggy, prevented us to be seen by the ships, where I

arrived at 1h. P.M.

In conclusion, allow me, Sir, to express my gratitude for the confidence that you have placed in me; I feel proud to serve under such officers, and with such men. It is also a source of much pleasure to me in being enabled to mention the zeal and good conduct of all the men placed under my command. Everybody has done his duty, and if one of them is missing, I am happy to say that he died gloriously.

I join to my journal some sketches which will, perhaps, add a little interest to the conciseness of my narrative; and my only regret is that I

had not more opportunities of exercising my pencil.

Having broken by accident my thermometer, I have been able to register the temperature only for the time that I was in company with Commander M'Clintock.

E. F. De Bray, Enseigne de Vaisseau.

ABSTRACT.

Number of Days	f Out - 29 days { Home - 16 }	45 days.
Total hours travelled	Out 221 h. 35 m. } Home - 140 h. 30 m. }	362 h. 05 m.
Total distance travelled	\{\text{ Out 1904 miles } \} \{\text{Home - 191} \}	381‡ miles.
Total hours encamped and luncheon	\ \{\text{Uut} - 356 \text{ h. 20 m.}\}\ \{\text{Home} - 223 \text{ h. 15 m.}\}	579 h. 35 m.
Detained by had weather		170h.
Mean rate of travelling per day -	$ \begin{cases} \text{Out} - 7 \text{ m. 6.} \\ \text{Home} - 12 \text{ m. 7.} \end{cases} $	9 m. 5,

REMARKS ON PROVISIONS.

The allowance of three quarters of a pound of bread not quite sufficient;

one pound would be ample.

The peninican is undoubtedly the best meat for travelling; is substantial, and has the advantage to cook very quick. Three quarters of a pound instead of one pound, with one ounce of bread dust, would be sufficient.

Half a pound of pork would be ample.

The fuel quite sufficient.

Tea before rest in cold weather should be very good.

REMARKS ON BEDDING AND CLOTHING.

I should prefer, instead of the buffalo robe and the Macintosh coverlet, a felt robe and a felt coverlet. The buffalo robe became stiff and very heavy, and sometimes the Macintosh coverlet lined with blanket is so hard that it is impossible to spread it.

Mocassins are far better than any boots for travelling in cold weather, and when there is no water on the floe. I found sealskin mocassins with

the hairs outside and a walrus sole answered admirably.

Duck jumper and trowsers ought to be soaked in water and well washed before leaving the ship; it will prevent the ice collecting inside.

DAILY ALLOWANCE.

One pound of pennnican and a quarter of a pound of bacon, or three quarters of a pound of preserved meat and three quarters of a pound of bacon.

Three quarters of a pound of bread.

One ounce of bread dust, or two ounces of potatoe.

Quarter of an ounce of tea and half an ounce of sugar, or one ounce and a quarter of Moore's chocolate and a quarter of an ounce of sugar.

One gill of rum.

Three ounces of tobacco weekly.

One pound stearine and one pint alcohol. Deficiency of fuel to be made up by fat of bacon, preserved meat, and tallow out of preserved bacon tins.

ABSTRACT OF WEIGHTS.

Standing weights - - - - 598 pounds.
Thirty-four days provisions, including packages - 911
Nine days' depot, - - ditto - ditto - 262
Six days' depot, - - ditto - ditto - 185

Total - 1,956 pounds.

For each man 245 pounds leaving Point Nias.

E. F. DE BRAY, Enseigne de Vaisseau.

No. 3.

Journal of the Proceedings of Her Majesty's Sledge "Discovery," detached from H.M.S. "Resolute," between 21st Sept. and 14th Oct. 1852, under the Command of G. F. Mecham, Lieutenant.

Journal of Lieutenant Mecham.

ORDERS to Lieutenant G. F. MECHAM, of H.M.S. "Resolute."

By Henry Kellett, Esquire, C.B., Captain of H.M.S. "Resolute."

HAVING chosen you for the command of the searching party along the southern coast of Mclville Island westerly, and in order to make that search as extended as possible next spring, it is necessary that your depót now at the cast point of Fife Harbour should be advanced as far as practicable this autumn.

I have placed under your orders the sledge "Discovery," manned with 10 men and provisioned for 25 days; also an auxiliary sledge, manned with six men and provisioned for 25 days, under the command of Mr. G. S.

Nares, mate, who has directions to follow your orders.

The equipments of the sledges have been under your directions, which I

feel will be complete from your former experience in Arctic travelling.

As soon, therefore, as you are in all respects ready (weather permitting), you will proceed to Winter Harbour, pick up your depôt and cross the land to Liddon Gulf; deposit it there or as much further in advance as the season will admit, being most careful that your depôt is well secured.

You will bear in mind that the winter is fast approaching, and that any casualty from extreme exposure now would cripple our exertions next spring. To your former experience and prudence I leave, therefore, the time for your return, being assured that I shall be satisfied your zeal will

have taken you as far as prudence will admit.

You will deposit at your most advanced position one of the printed papers with which you are supplied, as well as at any prominent point of your journey. You will also place on the record stone at Winter Harbour a cylinder containing a record of the movements of the Arctic expedition. You will examine all cairns you may see during your journey, and endorse with your signature any documents found therein, noting the date, &c. at the same time.

You will keep a journal of your proceedings, to be forwarded to me on

your return.

Lieutenants Pim and Hamilton, with their auxiliary, Mr. De Bray, will leave at the same time with you, and you will keep company with them so far as Winter Harbour for mutual support, unless indeed you find, from your greater strength, you can outstrip them and keeping company would

impede your progress.

You will on your return report on the efficiency of your equipment; whether anything can be added to it next spring, as well as whether the ten men sledge is an improvement on the sledges of last expedition, whether their strength is equal to the increased weight they have to carry, and whether the few days more provisions they carry guarantees the increased number of men.

It now only remains for me to commend you and those under your

command to the Providence of God for your health and success.

Given under my hand on board H.M.S. "Resolute," Winter Quarters, Dealy Island, the 20th September 1852.

(Signed) H. Kellett, Captain.

Lientenant Mechan to Captain Kellett, C.B.

H.M.Ship "Resolute," Winter Quarters, 29th October 1852.

Unive the honour to enclose a journal of my proceedings and track chart of my route while in command of the Melville branch of sledges.

I proceeded on the 22d September with the sledges "Discovery" and "Fearless," the latter under Mr. G. S. Nares (mate), provisioned and equipped for 25 days, and carrying a depot of 20 days' provisions for spring operations: also a chart for land travelling.

After rounding Cape Bounty on the 23d ult. in company with three sledges of the Banks Land Division, found the water ran in towards the beach, which obliged us to land to the castward of Cape Halse and proceed along it to within a short distance of Point Wakeham. Being unable to drag the sledges over the beach, the cart was loaded with the heavy baggage and manned by half the crews, while the sledges proceeded with the rest along the beach and grounded hummocks. On the 24th we experienced a heavy gale from the north with a blinding snow-drift, which, together with the difficulty of keeping the cart and sledges in company (the former having been considerably damaged by being upset), obliged us to encamp and remain so until noon of the 25th, and on the afternoon of that day we arrived at an old floe, over which we travelled and arrived at the depót on the morning of the 26th. After taking it up parted company with the Banks Land parties and proceeded to the head of Winter Harbour, at which point I deposited the cart and 160 lbs. of pennnican. Our journey across Melville Island to Liddon's Gulf occupied until October 4th. On both the 28th and 29th we lost half a day's journey, the former date from bad weather, the latter in search of a man who was for seven hours lost in a show drift while searching for a rifle missed from the sledge the night before. The sledges not being adapted for land travelling, and the snow being too deep for the cart, we were obliged to contrive various means for getting our heavy loads along. Making portages, double manning, together with many hours of standing pulls, were daily resorted to.

Within five miles of the sea on each side the land was more bare of snow and very stony. In the centre the snow was generally about a foot deep, but so loose and soft that the sledges cut through it to the ground. We found the country level, but intersected by several ravines, which could never be seen until within a few yards of them. Crossing the smallest of these was always a heavy job. I have named two curious cuts in the land Stony and Icicle Pass, in passing through which we had very great trouble. I am, however, in hopes that in the spring we shall find more frozen snow upon the ground, which will of course decrease the labour materially.

We struck off the land into Liddon's Gulf between the Esquimaux remains and the Lagoons mentioned by Sir Edward Parry. The very hummocky ice and a westerly gale frustrated my plan of proceeding direct to the westward by Cape Beechey. I therefore made along the southern shore and deposited the depot at Cape Hoppner, from which I shall be able next spring to make a westerly course towards the land about Cape Hoare.

Being uncertain of what trouble we should experience in recrossing the land, we commenced our return on the 17th day, and on the same morning in a ravine, 8½ W. of Hooper's Island, collected about one hundred-weight of coal, which lasted until our return.

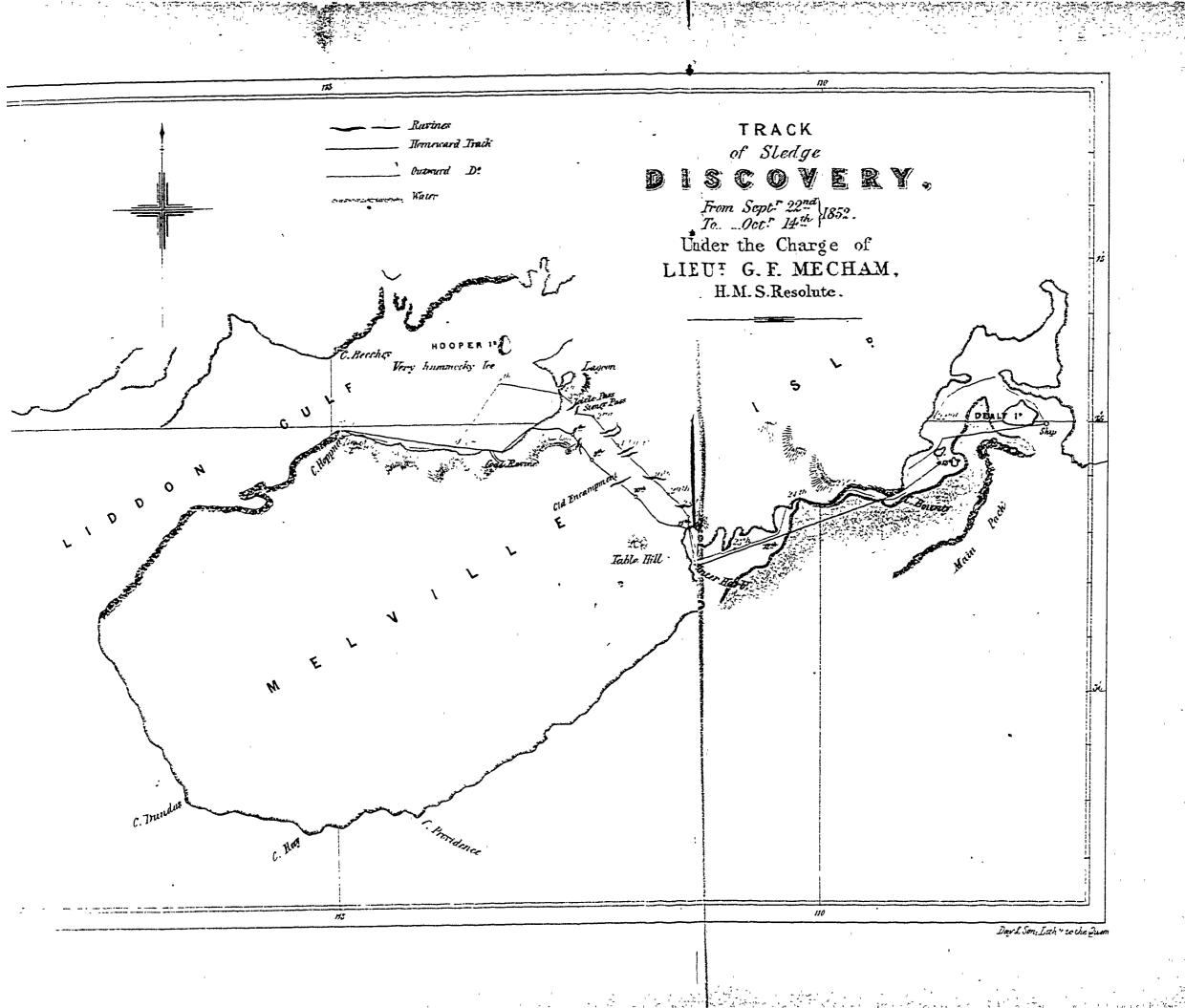
In recrossing more to the westward we escaped several ravines, and hit upon an encampment of Captain M'Clintock's in 1851. His track across is decidedly the best to follow.

(For particulars of encampment, vide Journal of October 10th.)

On the 12th instant, while examining the sandstone boulder off Winter Harbour, I found upon the top of it a document from Commander M'Clure, containing an account of his proceedings since leaving the "Herald" in Behring's Straits; also a chart which to the astonishment of us all unfolded the mystery of the North-west Passage, and solved all the problems with regard to Banks and Wollaston Lands.

With this intelligence I proceeded directly for the ship, where I arrived on the 14th instant all well, (except James Tullett, slightly frost-bitten in

M'Clure's records found.



Journal of Lieutenant Mecham.

the foot,) leaving Mr. Narcs the document supplied me with directions to execute the remainder of my orders, and return to the ship with all despatch.

The amount of animals seen during this journey surpassed all expectations. Between Cape Bounty and Winter Harbour, 32 musk oxen and nine reindeer were seen. From the time of leaving Winter Harbour to our return, reindeer were always in sight in herds from 10 to 60 in number. In crossing the same land probably animals were counted twice over, but certainly 300 were seen altogether. From their being in such numbers induces me to believe that they were assembling to migrate, although their movements at the time did not indicate a departure. rifles many might have been shot, as they invariably ran up and followed us, but as we could only carry what we required for consumption, we contented ourselves with three, which we found a most valuable addition to our preserved meat. Sixteen wolves were seen, also five ptarmigan and one lemming, which were shot.

The double-barrel two-grooved rifle lost from the sledge while making a portage during a heavy snowdrift was my own property, and supplied by me as part of the sledge equipment.

I beg to refer you to my journal for remarks on the sledges and equipments; but would wish particularly to bring before your notice the bad construction of two principal articles of our outfit. The spirit lamps and compasses were completely useless throughout the journey (vide journal).

It is now my pleasing duty to report to you the excellent conduct of the men, who always performed their laborious work with cheerfulness and

The reduction of one man from the crew of the "Fearless" was amply made up by Mr. Nares, who never left the drag ropes while the sledges were loaded.

I have, &c. G. F. MECHAM, Lieutenant.

PROCEEDINGS of the Sledge "Discovery" between the 22d September and the 14th October 1852, under the Command of G. F. MECHAM, Licutenant, H.M.S. "Resolute."

FIRST JOURNEY.

IVednesday, 22d September 1852. A.M. Our preparations for starting being complete, the sledge's crews assembled on the ice, and were addressed by Captain Kellett. At 7 we started. The Melville party under my orders consisted of two sledges, viz. one ten men party, with sledge and travelling Calm, o.b.c. cart; one six men with sledge, commanded by Mr. G. S. Nares, (mate,) each provisioned for 25 days, and carrying 30 days' depôt for spring operations. We were also accompanied by three sledges, under Lieutenants Pim, Hamilton, and Monsieur De Bray, destined for Capes Hay and Providence. Our route at starting lay across the northern part of Brid-port Inlet, having to skirt round the bay ice. This took us very much out of our way; we nevertheless progressed rapidly, and reached the west side of the inlet before noon.

P.M. 12.30.—Halted for luncheon. Went to the top of the high land to examine the state of the ice. I. Proceeded, steering for two small islands Travelling 9½ hours. off Cape Bounty. The travelling during the afternoon ran close along Distance, 14 miles; 9 miles made good. the water's edge. Found the cart carried better upon the top of the 4.30. Pushed in and encamped upon the beach, finding the S.E. 1 c.m. snow salt upon the floc. The spouts of three of our spirit lamps came Explored main land East. unsoldered, rendering half our cooking apparatus useless, which was a serious Outer Island. accident at the commencement of our journey and exceedingly annoying, as bad workmanship was the cause of it. They are manufactured by R. Dale, coppersmith, 195, Upper Thames-street, London. At 8 fired a rocket as signal to the ship.

Journal of Lieutenant Mecham.

SECOND JOURNEY.

East 1 c. Tner. -24°.;

3 c.m.

Travelling 10 hours, 9 miles.

Fast 4 c.m.

C. Halse, 1 mile distant.

N.W. 8 c.q. Ther. + 8.

North q.c.q. Travelled S! hours. 3 miles West.

North q.c.q.

North, c.m.

Travelled, 7 hours. 8 miles. Ther. + 10. East 2 c.m.

23d September 1852.—A.M. 7. Started, steering directly for the small islands off Cape Bounty. Kept the sledges in open order over the thin ice. Messrs. Hamilton and Pim went ahead to examine the passage between the islands and the main, as the low point overlapped and shut out the channel. 10. Passed through upon an old floe and proceeded along the main land towards Cape Bounty.

P.M. 12.30. Halted for lunch under an immense range of hummocks, which formed a complete barrier round the cape. 1. Started under sail towards Cape Halse, making rapid progress. 2. I was suddenly startled by feeling the ice tremble under the sledge. I had not time to warn the leading sledge, before I observed Monsieur De Bray fall through; fortunately Lieutenant Hamilton was at hand and drew him out with a

tent pole.

Ran the sledges upon the grounded hummocks, and with difficulty proceeded. Upset the sledge and carried away the yard of sail. 4. We came to a decided stoppage on finding the water washing against the Our prospects were now most unpromising. We could see no ice to the westward, which of course left us no choice but to proceed along the land with our sledges. Unloaded and started with them lightened. 4. Pitched the tents, and sent the men back with the cart to bring up the heavy baggage. Walked with Mr. Hamilton to the westward to examine the prospects before us. 5.30. Retired to encampment, having found that we could only trust ourselves on the ice with sledges well lightened.

THIRD JOURNEY.

Friday, 24th September 1852. - A.M. 7.30. Loaded the cart with the heavy traps from all the sledges. Divided the crews and proceeded along a few ponds inside the beach. During the forenoon the gale increased, accompanied by a heavy snow-drift. We continued making the best of our way along the land, at times obliged to concentrate our whole force on either the cart or sledge. Noon, halted for luncheon.

12.30. Proceeded as in the forenoon, the sledges getting on with less difficulty. 3. The snow-drift became so heavy that I considered it unsafe to proceed in a divided party. Halted and walked up the land to intercept Lieutenant Hamilton with the cart. Found he had experienced great difficulty, having been upset with considerable damage to it.

Ordered the sledges on the land and encamped. Mr. Pim's sledge having parted company, leaving two men with us, I pushed on, accompanied by Lieutenant Hamilton, to see them safe to their tent. 4.50. Returned after a severe walk back against the wind. Several frost-bites occurred during the day, but none of any consequence. James Halloran fell into the water, but was soon again rigged in dry clothes, and experienced no ill effects from his cold bath.

FOURTH JOURNEY.

Saturday, 25th September 1852.—Spent a most unpleasant night. Confined to the tent until noon, when the gale abated, but to our dismay we found it had blown the small margin of ice entirely from the beach, so that we were obliged, after digging our sledges out of the drift, to proceed with the cart as before.

P.M. 2. Arrived at a sound old floc. Loaded sledges and started to the westward. Observed 22 musk oxen. Mr. Hamilton and two men went in chase. Observed the Table Hills of Parry above Winter Harbour. 7.15. Encamped on the floe 13 miles from Fife Harbour. Fired a rocket as a signal to sportsmen, who returned unsuccessful at 9 o'clock.

FIFTH JOURNEY.

Sunday, 26th September 1852.—A.M. 8. Started for the depôt at Fife Harbour. 10. Commenced packing and sorting it. Messrs. Pim and De Bray parted company for the westward. Found the depôt bread would.

Went 22 lbs. short between our parties. Deposited 24 lbs. not run out. meat for return trip to the ship this autumn. Noon, lunched. (P.M.) N.W. 2 cm.s.

12.20 Charged and parted converge with Lieutenant Hamilton's parter. Ther. +20. 12.30. Cheered and parted company with Licutenant Hamilton's party. Proceeded direct for Winter Harbour. Went on in advance towards the Sandstone Boulder, to examine the state of the snow on the land, and sclect a good place for landing the sledges. 3. Lost sight of them; followed the beach round to the head of the harbour. Determined to commence our land journey from that position to-night, and deposit the record on our return trip. Landed the cart with four cases of pemmican on N.W. 5 cq. Distance, 64. the beach, and started on the land to the northward with the sledges. Ther. + 15°. Found several relics of Sir Edward Parry's expedition, also a grave bearing the following inscription, neatly cut upon a slab of sandstone:

The Memory of Wм. Scott, Seaman, H.B.M. Ship Hecla. Ot June 30th, 1820, Æa 30 Years.

Found it necessary to double man the sledges, and then made but slow progress. 5. Encamped half a mile north Winter Harbour. Went on to examine the travelling beyond. Found the drift too heavy to gain a satis- North 6 e.q. factory view.

SIXTH JOURNEY.

Monday, 27th September 1852.—A.M. S. Started, steering N.W., both crews manning one sledge. Our progress in this manner was very slow, having to resort entirely to standing pulls; this, against a blinding snow-N.N.W. 6 c.q drift, was most disheartening. 11. Halted; sent men back for second Ther. +10°. sledge. While dragging it up, it was with the greatest difficulty we could follow our old sledge tracks, although not two hours old, and the ground well torn up by their cutting the snow on to the ground. Noon, lunched.

P.M. 1. Proceeded. 2. Gale increased so that we could hardly face North 8 e.q.s. It had also the effect of making every stone or slight elevation Distance, 21'. appear double its size. 3. Fearing that this work would knock up some a miles made good. of the crew, I determined to deposit half the depôt, and attempt to cross with the remainder to Liddon's Gulf, or to where the ground improved for sledge travelling. Encamped, securing both tents together. Deposited half the depôt.

SEVENTH JOURNEY.

Tuesday, 28th September 1852.—A.M. Confined to the tent until noon, N.N.W. S c.q.r.

on account of the heavy gale and snow-drift. Noon, lunched.
P.M. Wind abated. Found that this style of pitching tents was most disagreeable to the leewardmost party, as the eddy wind from the weather one N.N.W. 4 cq. completely buried the second sledge. 1. Started to the N.W. over very bad travelling ground, which obliged us double man and proceed with one sledge at a time, although it carried only half the load. 4.30. Came to a Travelled 5 hours. steep ravine running east and west. Pitched tents. Sent crews back for S.E. 2 cm. second sledge. Went back with Mr. Nares and four men to drag up the Distance, 5 miles.
half depôt deposited yesterday. 6. Returned to encampment. Found N.W. C. Bounty, N.W.;
missing from our equipment one pair of rifle barrels.

N.E. Hill North. missing from our equipment one pair of rifle barrels.

EIGHTH JOURNEY.

Wednesday, 29th September 1852.—Sent Charles Nisbet back to yesterday's encampment to search for the lost rifle. At 8 I became alarmed for his S.E.4.c. safety, as the wind had shifted with a heavy snow drift. Started in search of him. 10. Weather cleared. Returned to sledges. Sent out men in all direction. Ther. + 15°. tions to search and crect conspicuous marks. Noon. Parties returned, having

found him, much fatigued, and entirely ignorant of his whereabouts.

P.M. 1. Proceeded under sail with half our loads, steering N.W. by W.

(true). 5. Pitched tents. Sent empty sledges back for remainder of baggage.

Observed twenty reindeer. Went in chase. Shot one very fine doe.

(The ball half our loads, 14'; made good, 14'.) The whole herd remained for some minutes within easy rifle shot. 7.30

Journal of Lieutenant Mechani. sledges came up; the travelling gradually improving. The men were greatly fagged; I think caused principally from their tramp back with the empty sledges.

NINTH JOURNEY.

Thursday, 30th September 1852.—A. M. S. Loaded sledges with everything, and proceeded under sail. Sent for the deer killed last night; they soon again returned with one haunch, the wolves having eaten all the rest. Noon; halted for luncheon. A great number of reindeer in sight. Observed the blue hills to the N.W.-ward.

P.M. Shot two reindeer, both in very good condition. Came to a broad ravine. 5.30. Encamped at the bottom of it. Found the venison a wonderful improvement to preserved meat; the latter alone is certainly a very unsatisfactory meal after a hard day's work. Triced our meat up to the shears out of reach of the wolves. Bound up James Tullett's hand, which was severely cut while skinning the deer.

TENTH JOURNEY.

Friday, 1st October 1852.—8. Started under sail to the N.W. Observed a great many deer, all of which were scampering about in every direction. Found that the object of their dread was a pack of nine wolves. They ran up within rifle shot of the sledge, but it was evident they were after the deer. During the afternoon we crossed two ravines; steered for a dark headland opposite Liddon's Gulf. My compass to-day has been almost useless. I intend steering for the bluff as long as possible, as the compass has already been leading us too far to the westward. 5.30. Encamped. A great many deer in sight. Counted 60 in one herd. Found no difficulty in getting within rifle shot, but having as much as we can carry, it would be a pity to fire among them. The travelling to-day has been less fatiguing, having been favoured with a moderate wind from S.E.-ward.

ELEVENTH JOURNEY.

Suturday, 2d October 1852.—8.30. Started. Deer still numerous. Observed a fox, also two wolves, howling most dismally. Crossed two steep ravines and halted in a small lake for luncheon, after passing over a large plain. Went on in advance and mounted a range of hills, from which I observed we were about three and a half miles from the floc in Liddon's Gulf. Erected a cairn as a guide for our route with the sledges. We were now most unpleasantly situated. My own compass has become perfectly uscless; that supplied to Mr. Nares is ill adapted for Arctic travelling, and so hadly fitted, that the glass either fell upon the eard or allowed the wind to enter and blow it round. While attempting to remedy the evil, the glass broke and rendered the whole thing useless.

TWELFTH JOURNEY.

Sunday, 3d October 1852.—A.M. 8.30. Started, following the bed of a ravine to the northward. Our route to-day lay between two curious passes through which the travelling was level but very stony. The first of these I named Stony and the second Icicle Pass, from its banks being very curiously fringed with immense icicles. Between these passes the land is rich in moss, about which several reindeer were grazing. This river empties itself into the lagoon mentioned by Sir Edward Parry, and I think the two passes are the same as Captain M'Clintock passed through in 1851. We were unable to get on with the whole of our baggage; we therefore dropped the depót and pushed on towards the beach, encamping at six within 1½ miles of it. I walked on and examined the Esquimaux remains described by Sir Edward Parry, and on my return picked up some pieces of coal which burnt well.

THIRTEENTH JOURNEY.

Monday, 4th October 1852.—Heavy snow drift. 7.15. Started with empty sledges to bring up the depôts from Stony Pass. Noon lunched. P.M. 1. Started with small sledge packed with bedding, tents, and cooking gear. 4.30. Pitched; left a sick man to cook, and sent the rest back for the

During their absence I walked across the lagoon and

S.E. 4 c.

Travelling 9½ hours; distance, 3½ miles.

Calm. o.b c. Ther. zero.

S.E. 3 c. m. Ther. + 15°.

Travelled 91 hours; 4 miles.

S.E. 2 e.m.

N.W 2 b.c. Ther.—2.

West, 3 b.c.

Travelling 9 hours; 31 miles.

West, 5 c.q. Ther. zero.

W.S.W. 4 c.q. 9½ hours; 2½ made good.

second sledge.

ascended the hills to the northward to examine some large stones which Travelled 114 hours; 7 miles appeared at first like Esquimaux remains. Found the channel between 14 made good. the lagoons and the sea free of ice, with a perfect whirlpool rushing through from seaward. 6.30. Encamped close to the beach with our whole depôt complete. We were all in high spirits at having overcome the most difficult stage of our journey. I now hoped to be released from the constant one, two, three, haul, with which every inch had been gained up to this spot. The distance of 20 miles of level country having taken eight day's travelling will speak for itself with regard to the severe work the men had gone through. The dragging weight of each man after leaving Winter Harbour was 225lbs. We had been exactly 13 days out, and consequently had expended rather more than half our provisions, but depending upon a more rapid return, I determined to push on for four days more. About our encampment appeared a most excellent place for game during the summer. It is near the place where Sir Edward Parry had pitched his tents in 1820, for the purpose of obtaining specimens of the animals which frequent this island.

FOURTEENTH JOURNEY.

Tuesday, 5th October 1852.—8.30. Started, steering direct for Cape lwards. Moderate travelling. 1. Halted for lunch. 1.30. P.M. Pro-The ice now became very bad for travelling, the whole being West, 5 :- q covered with rounded hillocks of blue ice, many 5ft. in height. In a few places there was indication of pressure, but the hillocks have been formed by the run of water from the land and the thawing of several summers. I have no doubt that in the spring the travelling here will be better, but at present it is almost impassable. Between the innoces the side, has collected in long narrow ridges, with smooth ice on either side, obliging the men to tackle on to the runners of the sledge, and consecutive but slow progress, and then with awkward tumbles to many smiles. quently made but slow progress, and then with awkward tumbles to many 5 miles. of the party. 5.20. Encamped two miles S.I.W. of Hooper's Island. 3½ made good. Walked on to ascertain if travelling improved. Found it got much worse, and had difficulty in returning in the dark.

West, 6 c.q.

FIFTEENTH JOURNEY.

Wednesday, 6th October 1852.—Snow drift so heavy that the tents could not be seen from one another. Finding no prospect of better West, 8 c.q. travelling, and taking into consideration yesterday's slow progress, considered it would be better to push along the south shore. 9. Wind —4 c.q. moderated a little; started. 1.30. Lunched.

P.M. 5. Arrived at the beach. Pitched tents. Sent crew out to assist Travelled 8 hours. the small sledge in. Went up a hill to look round. Erected a small cairn. Took from the depôt the following things, viz.,

 $12\frac{1}{2}$ cakes of stearine.

10 days' tea, sugar, and chocolate.

Left with depôt two gallons spirits of wine.

Calm o.c.m.

SIXTEENTH JOURNEY.

Thursday, 7th October 1852. - Loaded one sledge with the depôt, and proceeded at seven to the westward with it, manned by both crews. two ptarmigan. Went in chase of a herd of 20 reindeer, but failed in getting a shot at them. The does were inclined to run up, but were always driven in by the bucks, who kept running round making a curious

noise, which seemed to give warning to the herd of approaching danger.
P.M. 2. Arrived at Cape Hoppner. Commenced burying depôt in a most suitable spot, close to the beach among some pressed-up soil, which would not attract the notice of passing animals. Erected a conspicuous cairn Travelling 104 hours. above it, and placed in it one of the documents supplied for that purpose. 5.30. Returned to encampment.

SEVENTEENTH JOURNEY.

Friday, 8th October 1852 .- 8. Started along the land to the eastward. 11. Discovered in a ravine (which may be known by a peculiar pinnacle on its eastern bank) a large quantity of coal scattered about its bed. In a Calm, o.c.m. quarter of an hour collected about one cwt.

Travelled 9 hours; 7' made

P.M. I determined to try a different route across the land in hopes of escaping Stony or Icicle Pass. Entered a ravine and followed its course to the S.E. upon good travelling. After luncheon we struck out of it, and followed the best route which led to the E.S.E. The travelling continued good, although we could not keep our proper course, as the range of hills forming the southern shore of Liddon's Gulf continue their course to the castward, while the coast turns to the N.E. towards the lagoons. Ascended a hill and took the following bearings:

Cape Edward, S.W.; Centre Hooper's Island, S.S.W.; Right Hand

Bluff, S.S.W. 1 W.; Centre Lagoon, S.W.

5. Encamped. Two deer came up to the tent, probably attracted by the blazing coal fire.

EIGHTEENTH JOURNEY.

Saturday, 9th October 1852.—8. Started to the S.E. 10. Came suddenly to a ravine about 300 feet deep and 800 wide. Descended by a snowy gully, and commenced ascending the opposite bank. Went on to examine the line of country, but returned on finding that a branch of the Distance, 34 miles made go . ravine crossed our track again in that direction. Descended with the sledges and tried another pass to the S.E.-ward. In doing so the large sledge fetched way stern foremost, dragging with it some of the men. a ridiculous sight, although rather alarming at the time. After luncheon, ascended with one sledge at a time, and arrived at a perfectly level country. It now became evident that the route by the Stony Pass was the best to follow next spring. Steered one point to the castward of the Table Hills. The deer were again attracted by the tent fires.

NINETEENTII JOURNEY.

Sunday, 10th October 1852.—A.M. Our course to-day until noon was regulated very much by guess, as the weather was very thick. Between large stones and occasional herds of deer, we got on moderately straight. 10. Found the remains of a fireplace, a piece of iron, some rope yarns, with rogue's mark of yellow worsted, a piece of a paper tea bag, also the mark This must be the position of one of Commander of a square tent. M'Clintock's encampments, the iron being from Sir Edward Parry's cart, found by him at Bushmen Cove. 12.30. Crossed a broad but shallow Went to examine some large boulders. Underneath one of these I heard the barking of several foxes, but could only see one in spite of throwing stones down, and trying to reach the bottom with my leg. Built three small cairns and rejoined the sledges. 5. Encamped.

. Twentieth Journey.

Monday, 11th October 1852.—A.M. S. Started for Winter Harbour. Halted for lunch. Travelling good. Went to the top of a hill immediately over the head of Winter Harbour. On the way up I passed 2 small cairns, both of which I examined. They have been no doubt marks for surveying purposes. I ascertained from this position that abreast of the guave in the harbour was the best place for commencing our land journey next I could also see the high land along the north shore of Liddon's spring. Gulf. 5. Encamped at the head of Winter Harbour. Found the cart required the following repairs, viz., new shaft, 2 new uprights, 3 new spars for uprights. Took the broken parts to be repaired on board.

TWENTY-FIRST JOURNEY.

Tuesday, 12th October 1852 .- A.M. S. Started for the Sandstone Boulder. Went on in advance intending to note our visit by cutting 1852 upon it. On examining the small cairn upon the top built by Commander M'Clintock much to my astonishment a copper cylinder rolled from under a spirit tin. On opening it I drew out a roll folded in a bladder, which being frozen From its dilapidated appearance thought at the broke and crumbled. moment it must be some record of Sir Edward Parry, and fearing I might damage it laid it down with the intention of lighting the fire to thaw it. My curiosity, however, overcame my prudence, and on opening it carefully with my knife I came to a roll of cartridge paper with the impression fresh upon the seals. My astonishment may be conceived on finding it contained

N.W. 2 b.c.

W.N.W. 2 c.m.s. Ther. +5°.

Travelled 9 hours; 7 miles.

North 1 b.c.

Calm. Ther. + 3°.

Travelled 9 hours, 5 miles made good.

Calm, o.c.

M'Clure's records found.

an account of the proceedings of H.M. Ship "Investigator" since parting company with the "Herald" in August 1850 in Behrings Straits. Also a Calm, o.c.m.o. chart which disclosed to view, not only the long sought north-west passage but the completion of the survey of Banks and Wollaston Lands. Opened and endorsed Commander M'Clintock's despatch; found it contained the following additions:-

"Opened and copied by his old friend and messmate upon this date,

"April 28, 1852, ROBERT M'CLURE. "Party all well, and return to 'Investigator' to-day."

Sceing the necessity of immediately communicating this discovery to Captain Kellett, I determined to finish my journey by forced marches to the ship, leaving with Mr. Nares the records supplied to me, with directions to deposit one with the depôt at Fife Harbour and the other in a new cairn on the top of the Boulder, together with my travelling record Travelled 91 hours; 13 miles; noting the discovery, and my intention of proceeding with it to the ship 10 miles made good from Strine. at Dealy Island, Bridport Inlet. 10. Parted company, steered direct for Cape Bounty. 5.30. Encamped two miles west of Point Wakeham.

Calm. o.c.m.

TWENTY-SECOND JOURNEY.

Wednesday, 13th October 1852.—A.M. Day-light. Started to the eastward.

Rough travelling over young packed ice. Carried away sailing yards by North, 2 c.m. sledge upsetting. Passed occasionally during the day the tracks of return sledges of Banks Land division. A fox had followed them all the way, and had occasionally stopped and scraped at the snow in places where the Travelled 10½ hours; 17 miles sledges had rested. This is a good instance of their extraordinary scent. Several musk oxen in sight. P.M. 1. Lunched. Found thin ice close against the hummocks off Cape Bounty. Hayled sledges inside of them and the hummocks off Cape Bounty Hauled sledges inside of them and proceeded direct for the two islands. 5. Encamped. Walked to the top of North, 2 c.m. the island; found we should have to pass inside of them, and continue our course to the northward before making direct for the ship. Found James Tullett slightly frost-bitten in the foot.

TWENTY-THIRD JOURNEY.

Thursday 14th October. -- A.M 7. Started. Observed nine reindeer and three musk oxen. 8.30. Observed the ship. Struck across Bridport Inlet North, 1 c.m for her over a rough young floe. Observed the colours hoisted upon the top of Dealy Island. P.M. 1. Lunched. 2.30. A party from the ship met North. 1 c.m. us and assisted us to drag the sledge in. 3. Met Captain Kellett; delivered Distance, 11 miles. despatches, &c. 4. Arrived on board.

REMARKS ON EQUIPMENT, &c.

The sledges are much better in every respect than those of the old pattern, and are well equal to the weight they have to carry, except in the uprights, which appear rather weak. I would recommend each party to carry preventer uprights in case of accident, made of iron, and to set in the place of a broken one with a screw.

I consider the 10 men parties very efficient; but considerable inconvenience arises where parties of different size are working and provisioning together.

The after tent poles for the large tents require to be stouter and all

fitted with shorter points at the lower ends.

The spirit lamps and cooking utensils require considerable repair.

As the skin mocassins appear to have been made for very small feet they will require to be worn with large heel straps or species of gaiter.

The provisionings of the spring parties require no alteration, except I would wish to take I lb. of bread and 3 lb. of meat.

During my journey, having quantity of coal, I had not the opportunity of making any remarks upon the fuel.

A good compass is indispensable for travelling in bad weather, and fitted so that it may be placed on the ground.

Distances taken for those daily made good:

Rate of travelling outward. 4.2 miles

- 9 homeward throughout the journey -- 5.7

G. F. MECHAM, Licutenant.

No. 4.

Southern and Western Melville Island, Lieutenant G. F. Mechan, between 21st September and 14th October 1852, and 4th April and 6th July 1853, with Auxiliary under Mr. G. S. Nares, Mate, between 21st September and 16th October 1852, and 4th April and 14th June 1853.

JOURNAL of the Proceedings of Her Majesty's Sledge "Discovery," detached from H.M. Ship "Resolute," between the 4th April and 6th July 1853, under the Command of G. F Mecham, Lieutenant.

ORDERS to Lieutenant G. F. MECHAM. H.M. Ship "Resolute."

By Henry Kellett, Esquire, C.B., Captain of H.M. Ship "Resolute."

1. The object and direction of your journey is the most persevering and extended search along the S.W. coast of Melville Island for our missing countrymen, or traces. For this purpose (being unable with our resources, from the number of directions of search it is necessary to follow, to give you a ten-man party), you will take the command of H.M. Sledge "Discovery," manned with seven men, and under your orders the officer and crew of the "Perseverance" also manned with seven men; the officer in command of which has directions to place himself under your orders.

2. Leaving the ship as soon as in all ways ready, you will proceed in company with "Perseverance" to Winter Harbour, and from thence across the land to Liddon Gulf, following the coast of Melville Island westerly as far as practicable, returning to this ship without fail by 15th July.

3. You will retain your auxiliary under your orders, as long as they can

be useful to you.

4. As data for putting on paper the new coast you march along can be obtained without any delay for that purpose, you will not fail to obtain them. On your working chart you will daily, at the conclusion of your march, lay off your true course and estimated distance, sketching in the coast between, and making notes as to the nature and character of the land passed.

5. You will transmit to me on your return, a journal of your proceedings with all data, drawings, &c. &c., connected with your journey, that you

may have made.

6. You will name in your angle-book, to assist the memory in laying down your work, all new points and headlands by some name characteristic of themselves.

7. It is just possible, that as you and Commander M'Clintock are both marching west, and being supplied to make your marches very extensive, you may meet, with still time and provisions left. Under this circumstance you will consult with him, and do what you think best for the advancement of the object of our mission.

8. Should off-lying land be seen from a neighbouring height within reach with your still remaining resources, or if one could give to the other sufficient, you would not fail to visit it, bearing in mind that any useless delay in returning to your ship would be a great sacrifice when there is yet

so much to be done.

- 9. Records are to be deposited in conspicuous places, one in the cairn, and another 10 feet true north from it. At your most advanced position, you will, in addition to the records, place one of the charts with which you are supplied, putting on it as near as possible all that you have yourself discovered, with any additional useful remarks.
- 10. It is unnecessary for me to caution you as to the care of your men; you know their value.
- 11. Your equipment and victualling has been entirely under your own direction, and has my approval.
- 12. Your line of search is a most important one, particularly if you can reach the western extreme.
- 13. You yourself being a veteran in Arctic travelling, and also some under your command, I have great expectations from your journey; I feel confident that you will attempt anything for the good of the service you are about to be employed on.



14. I shall conclude with the assurance of my earnest prayers for the health and success of yourself and of those under your command in your arduous journey.

Given under my hand on board H.M. Ship "Resolute," in Winter

Quarters, Dealy Island, 2d April 1853.

HENRY KELLETT. (Signed)

Journal of Lieutenant Mecham.

MEMORANDA.

Working Chart to be on the same scale and projection I have issued. Records to be deposited agreeably with directions in paragraph 9 of these orders. Points and Headlands to be named, and notations of angles, &c., as shown in my

Log of proceedings to have noted in the margin for each 24 hours:

Course steered.

Estimated distance marched.

Encamped for rest hours. lunch hours. securing depôt hours. Marching hours. Temperature Fahr.

State of ice. Wind.

> (Signed) H. K.

Lieutenant G. F. Mecham to Captain Kellett, C. B.

H. M. Ship "Resolute," Winter Quarters, Dealy Island, 1st August 1853.

I have the honour to inform you of my return to the ship on the 6th July, having carefully searched the southern and western shores of Melville Island, also newly discovered land to the north-westward as far as latitude 77° 14' N. longitude 119°50' W., without finding the slightest trace of the missing ships or crews under Sir John Franklin. After parting with you on the 4th April I proceeded with the sledges "Discovery" and "Perseverance" to the depôt point at Fife Harbour, where I arranged provisions for our return to the ship. On the 7th crossed Winter Harbour and commenced my overland journey at the position of Sir Edward Parry's observatory. Within sight of it we were detained by a heavy north-westerly gale with thermometer 20° below zero, which lasted until the morning of the 11th, when we were enabled to proceed with both crews manning one sledge, Mr. Nares and myself dragging the small one loaded to 236 lb. On the 12th, having reached the level land, we proceeded with both sledges, and being assisted by a S.E. wind made good progress to the north-westward; crossing the large ravines was our only formidable impediment. On these occasions we lowered them down the steep snow

banks and double-manned them up the opposite sides.

On the 14th at noon arrived at the beach of Liddon's Gulf, where I deposited two depots of three days for our return to Winter Harbour, and selected this spot as most convenient for the cart. In crossing several herds of reindeer were seen, and a few musk oxen, but not so numerous as during my autumn journey. While travelling along the south shore of the gulf we were enabled to add a small supply of coal to our stock of fuel as it was found about there in great quantities. On the 15th during a heavy snow storm arrived at our autumn depôt, which we found had escaped the notice of all animals during the winter. Completed each sledge to 45 days' provisions, and arranged 12 days in depôt, to be brought up by Mr. Nares after leaving mc. Taking advantage of a lane of smooth ice steered directly across the gulf, but found it so very heavy, and snow so soft, that we were only able to proceed with one sledge. We all suffered here very much from snow-blindness occasioned by the misty weather, which obliged me to keep a portion of the crew blindfolded, and also to change to night travelling, although the temperature fell to 33° below zero. Proceeded along the land to the W.S.W., arriving at Cape Hoare on the 20th. Up to this point the ice is very old, and with but little pressure along the land; a heavy pack commences here close upon the beach, its

3 R 4

Journal of Lieutenant Mecham. edge visible by a distinct line of hummocks extending to the westward. The high cliffs on the north shore of Liddon's Gulf terminate about Cape Beechey, which may be recognized by a most picturesque headland; the rugged turrets of decayed stone, and dark projecting buttresses filled in with snow, give to it a particularly grand appearance. Beyond this the land is high inland, but with a sloping country for some miles from the beach; several musk oxen and hares were seen, and the appearance of the land was most favourable for game. Beyond Cape Hoare opened a very deep inlet, about 13 miles across the mouth. Crossed to the western side, leaving the examination of it until my return. Travelled along a low beach upon which the pack rested in heavy masses, leaving us barely room to pass with the sledges. On the 23d encamped upon the eastern point of another deep bight in latitude 74° 57' N., longitude 115° 10' W.

The western point about 10 miles distant is bold and high, evidently that point mentioned by Commander M'Clintock as near Cape Smyth. At this most interesting point of our journey a most unfortunate accident occurred to John Bailey of "Perseverance," which detained us here two whole days; his legs swelled to almost double their size from the feet to his calves, causing him such pain that he was unable to walk without support. Perfect rest appeared the only remedy, together with frequent fomentations. During our stay I proceeded to the northward overland towards the head of Hardy Bay. The land rises to an elevation of about 800 feet above the sea, and nearly all the hills are of a remarkable table shape. oxen are here in very great numbers; on one plain I observed as many as 70 grazing within a circuit of two miles; on my approach they divided into herds of about fifteen each, headed by two or three enormous bulls. Their manœuvres were so quick and regular that they were more to be compared to squadrons of cavalry than anything I could think of. One herd advanced several times at a gallop within rifle shot, and formed in perfect line with bulls in advance, showing a formidable front of horns. The last time they advanced at a gallop to about 60 yards and formed in line, the bulls at the same time snorting and tearing up the snow. Immediately I fired they wheeled round, joined the main herd, and made off out of sight, only waiting occasionally for the wounded one. Banks Land was plainly distinguished from my highest position and a continuous pack as far as could be seen to the westward. During my absence I employed the men searching for game and dwarf willow roots for fuel; they succeeded in killing a fine bull, which, together with a rein-deer that I had killed, enabled me to make a good depôt for Mr. Nares' return. This partly repaid me for this unfortunate detention during two days of beautiful weather.

On the 25th, the invalid being much better, arranged a small depôt and proceeded to the western point of the bay where the pack again rested against the cliffs. On rounding it observed Cape Smyth, with high and continuous land for about 35 miles to the W.N.W.; followed its trend for about 25' upon young and tolerable good floe with occasional heavy ridges and patches of pressure, which caused us some delay. From Point Cyclops the land sweeps into a shallow bay about 10 miles across, and then continues in the same direction as before. A few musk oxen were seen about the hills and several ptarmigan flew past from the southward, but the land being steep and high does not appear so favourable for game as to the castward. Banks Land was here plainly seen from the floe. On the 28th came to a perfect barrier of heavily packed old ice, leaving us no alternative but to enter and make the best of it. Our invalid was unfortunately at this time obliged to be carried on the sledge, which rather increased our difficulties, but, much to his credit, he always did his utmost to ease and assist his comrades. As we progressed the land gradually turned to the northward with heavier pressure against it, huge blocks of solid ice at least 60 feet thick leaned against the cliffs propped up by the pack, driven into all manner of shapes and extending as far as could be seen to the westward. Both men and sledges were this day severely tested; indeed I could hardly have supposed it possible that the latter could have escaped being broken by the frequent upsets they had during this day's journey.

From the high land I observed we had reached the S.W. point of Melville Island, which my observations place in latitude 75 '14' N. longitude 117°42' W., from where the coast turns to the N.N.E. Here I discovered new land to the north-westward distant about 20 miles, its northern extreme trending to the N.E. and its southern to the westward. The time for the return of my auxiliary sledge being close at hand I steered directly for the nearest part of the new land, and after three days of very heavy travelling upon old hummocky floe, much shattered by the pack, landed upon it on May 2d, in latitude 75° 29' N. longitude 118° 35' W. In crossing, Melville Island was observed extending to the N.N.E. for about 45 miles. Completed provisions from auxiliary to 42 days, leaving a depôt of three days at S.W. point of Melville Island. Mr. Nares accompanied me for 10 miles to the westward and parted company on May 3d with directions to return to Cape Hoppner, bring up my 12 days' depôt to Cape Smyth, transport the cart to Liddon's Gulf from Winter Harbour and from there return to the ship.

Travelled to the westward close along the beach, a great portion of which was hidden by the immense hummocks pressed upon it, obliging us frequently to haul over the steep slopes. As we advanced the land became high and abrupt, contracting considerably the passage for our sledge. soil upon the hills was deep and rich, of a black colour, but with very few tracks of animals upon it; occasional patches of stone were found of a metallic substance, and Mr. Nares found some pieces of petrified wood. On the 4th reached to S.W. extreme which is a remarkably black and prominent headland; rounding it occupied the best part of one journey as the pack was here forced considerably up the face of the cliffs; from its summit discovered extensive land from N.E. to W.N.W., appearing by the various gaps in it like a chain of islands. From here steered to the northward along the pack edge in hopes of obtaining a good view up this channel before proceeding to the westward; in this I was baffled by a strong northerly gale and the heavy character of the ice. Sent sledge on to the westward and went myself to the N.W. towards the highest land, from which I observed the coast running to the north-eastward; the mist prevented my seeing the north-eastern extreme of land discovered, but the land left appeared like a large island. Rejoined the sledge on the 7th and deposited 8 days' provisions, &c. for the examination to the N.E. on my way back. On the 8th, after another heavy day's work in the pack, found the land turned abruptly to the northward, forming a deep inlet or channel. From here observed the pack resting heavily against the land to the westward; I was therefore in hopes that this would prove a channel, so that I might proceed to the westward clear of it. Started by myself to explore to the northward. I was glad of this opportunity to give the men rest, as Tullett and Rogers had been unwell for some days, and particularly as I had shot a deer, which enabled me to save the day's provisions. The mist prevented my seeing the head of this bight; I therefore proceeded to the south-westward, where I found the land terminated in steep and perpendicular cliffs almost hidden from the view by the tremendous pack which was piled up its face, through which I could find no passage except by steering south about three miles into the pack, where a level patch appeared to lead to the north-westward. The drift prevented us seeing a sledge's length ahead, but on the weather clearing, found ourselves at the west point of a curious shaped peninsula, and surrounded with numerous hummocks of huge dimensions; retraced our steps a short way and reached the beach about 1,000 yards distant after three hours hard labour, having had to cross, besides hummocks, several deep chasms in the ice which were mostly covered with snow, into the first of which I fell, and remained there unable to get out for about a quarter of an hour. about seven feet deep, four feet broad, and nine yards long, forming a regular passage under the icc. We now proceeded with a half of the baggage and crew divided, three of them with their backs against the hummocks footing the sledge off, while the others dragged at a given signal. In this toilsome manner we rounded the point and gained a level floc. Past difficulties were soon forgotten, and the men laughed and talked about it, appearing quite pleased with their successful exertions. From here the land trends to the

Journal of Lieutenant Mecham.

orthward towards the head of Walker Inlet, and extends for about 20 miles o the westward, in which direction it appeared in low and disconnected patches surrounded with pack. On the 13th, Charles Nisbet was attacked with severe cramp and vomiting, which obliged me to remain encamped. I therefore prepared the small sledge with four days' provisions in hopes of discovering some passage among the apparent islands clear of the pack. I had not gone far when I observed the land to be continuous, and much higher than I at first supposed it. Sent small sledge back, and started with my day's provisions to explore to the north-eastward. From the highest land observed several deep bights between me and the last point rounded. As I went towards the north-westward, the land became much lower and with but little vegetation. Two herds of reindeer and a great many ptarmigan were seen. While resting under a well-sheltered snowy cliff, the wind increased to a strong gale from the south-eastward, which obliged me to direct my steps towards the tent, where I arrived on the 14th after a most tedious search for it. Finding Nisbet much better, I proceeded to the westward before the gale through immense heavy pack formed entirely of very old and heavy ice which, but for the strong winds, would have detained me considerably. On reaching the western extreme found several pieces of decayed wood partly buried in the soil about 90 feet above the level of the sea. From its position, and to all appearance natural condition, I could not but fancy (strange as it seemed) that it had grown in the country; collected a specimen and some soil about; besides this nothing interesting The pack being driven a considerable way up the land we experienced the greatest difficulty in travelling. I was frequently obliged to dispatch the men in several directions to look for leads; while doing so, discovered two bears running towards us, which at this time would have been acceptable both for meat and fuel, but they made off on our approach. The travelling did not improve as we proceeded, but we were constantly harassed by heavy pack, thick weather, and the coast so low that we frequently found ourselves several miles inland. I had remarked for some days that dark and heavy clouds overhung the horizon from north-eastward to the westward, while to the eastward they resembled more those generally spoken of as ice blink. By steering for the eastern extreme of the dark clouds, I always found that I followed more directly the pack edge and trend of the land; indeed I may say that the coast line drawn as the western face of "Prince Patrick's" Land may be considered more correctly as the line of pack, as in fact the coast for several miles inland consists of a series of low patches, upon the outer edge of which the pack rests. On the 24th May the weather cleared, and the sun shone out for the first time since the 14th. After so lengthened a period of heavy gales, I was in hopes that fine weather had set in. Packed small sledge with four days' provisions, but on account of the wind again freshening up, transferred the traps again to the large one, and proceeded with all the crew, dragging 60 lbs. per man. From the progress we made in this manner, I consider it preferable to the small sledge; the latter is only useful where the remaining crew can be employed searching in another direction. On the 26th passed a large knoll about 40 feet high, which is only the second place passed suitable for depositing records since rounding Land's End. From its summit I could observe higher and distant land to the E.S.E. (true); that around me was one extensive plain, its margin only distinguished by the heavy pack driven upon it. On the 27th struck into the pack, and climbed the highest hummocks, from which I had a clear view in every direction. The land to the northward is rather higher, terminating in a point about 10 miles distant. Not the slightest appearance of land could be seen to the westward from here or any other position since rounding Land's End. Tremendous pack occupies the whole space in that direction. My provisions were now reduced to nine days, and being 150 miles from my last depôt, without any prospect of procuring game, I took advantage of a heavy north-westerly gale which was then blowing, and steered due south across the land, in hopes of being able to reach this western coast again by following up the land discovered on the 4th. Travelled over a perfectly level plain to about 76° 22' N., when its character suddenly changed, and being only able to see a few yards

around us, we were rather puzzled among steep ravines and gullies with very little snow upon their banks. The heavy gale, however, carried us over with but little trouble, giving us frequently a brisk run to keep up with On the 31st, while following the course of a ravine, I observed a large spar protruding from the bank about 10 feet; on examination found it to be a tree measuring four feet in circumference. In this neighbourhood there were several parts of similar trees just showing above the soil; one measured the same circumference and 30 feet long, and another 2 feet 10 inches The wood is of the same species as that found on the 16th. Its distance from the sea, and perfect condition of the bark, leaves but little doubt of its having grown in this vicinity. Sawed one tree in two and collected a portion for specimens and fuel; for the latter it proved of but little value, being too much decayed. The land is perfectly barren and of a white sandy soil, without the least trace of any kind of animal or bird. Reached the ice on the 31st May, which I supposed to be somewhere at the head of Walker Inlet. On the chance of this being a channel to the north-eastward, started with a light sledge and four days' provisions in that direction; on the gale abating found that we had travelled round the head of the inlet; returned, picked up the gear, and proceeded down the western On June 1st procured a supply of venison, which proved a most welcome addition to our daily meal, as since the 12th of last month we had been upon our bare allowance, which went but a short way towards satisfying our ravenous appetites.

Having picked up our depôt in latitude 75° 50' North, longitude 120° 40' W., steered to the north-eastward along the land first seen on April 4th. The country here improved very much in its appearance, and the ice became much better for travelling; the sloping hills were almost bare of snow, which relieved the scene considerably of its former dull monotony. The men, who are never slow in finding quaint names for places, called this part "Happy Land" in contradistinction to the miserable country we have traversed to the westward, which they called "Zero's Land."

In latitude 76° 12' N. found the land turned to the north-westward,

having the appearance of a deep bight or channel in that direction; the land to the northward appeared about 17 miles distant, and to extend considerably to the castward. Having now 10 days' provisions, besides a great deal of extra fuel, tea, and game, I prepared the small sledge with that number of days for three men and the dog, leaving the remaining crew to cross direct to the north-eastward land, and follow it to the eastward until I overtook My arrangements, however, were completely overthrown by finding a cairn close to our encampment containing a record from Commander M'Clintock, stating that he had examined in that direction, and had gone on to the north-westward side of Eglington Island. This unwelcome rencontre at so interesting a part of my journey was most unexpected. Started for the northern part of Melville, touching at Eglington Island, where I found Commander M'Clintock had been down the west shore of Melville Island, traced the east shore of Eglington to the southward, and crossed to Melville Island in latitude 75° 48' N.; followed it to the southward, and found Commander M'Clintock's southern cairn in latitude 75° 25′ N., containing a note for me, stating he had been here on May 7th in hopes of meeting me. I was much surprised at this, as I had passed out-There being no room for further exploration within ward on April 29th. my reach, I most reluctantly turned my back to the northern land, which at the time of my discovering it in May offered so excellent a field for my light sledge work on my return journey, and for which purpose I had allotted a portion of my provisions. Started for my depôt at south-west point of Melville Island, where I arrived on June 14th. This place had undergone great changes since my last visit, being now well stocked with game. On 13th at starting we observed the first appearance of thaw on the ice, and before the end of the day's journey were wading knee deep in water. From the dry and comfortable encampment here, the mcn called it "Comfort Cove.' While travelling between this and "Patrick's" Land, several traces of reindeer and wolves were seen all going to the westward; this induces me to believe that they winter on Melville Island, and travel to the westward

Journal of Lieutenant Mecham: in the spring and summer, particularly as I found that the southern beaches were the only places likely to supply sufficient food for them.

While rounding Cape Russell, the left runner of our sledge was broken by a fall from a high hummock, but the ingenuity of James Tullett, captain of sledge, soon enabled us to proceed again with a tolerable strong sledge. On the 18th June arrived at Cape Smyth and picked up our 10 days' depot. Here I observed a perfectly white musk cow with a black calf, but was unable to get near enough to procure its skin for a specimen. Traced the shores of Murray Inlet as far as latitude 75° 19′ N., and observed it to extend about eight miles further to the northward, with two deep arms at its head branching off east and west. Between Capes Hoare and Beechy the land is remarkably rich in vegetation, which, at the time I passed, was a regular swamp, much resembling an English meadow. Great numbers of musk oxen, reindeer, and hares were seen to the eastward of Cape Smyth; the first mentioned in very great numbers on the land about Point Bailey. After examining "Barry" Bay, followed the north shore of Liddon's Gulf to the eastward, and examined Commander M'Clintock's record and cairn in Bushman Cove, beside which lay the remnants of Sir E. Parry's eart, left there in 1820.

On the 28th June arrived at the Cart depót, having been partly round the head of the gulf which extends about 12 miles to the north-east from Parry's lagoon. We found here a large budget of news, also some extra provisions and boots sent from the ship; the latter were very acceptable. Lately we have all found it necessary to bandage our feet and ankles, as we all suffered slightly from swellings and sprains, occasioned probably by the constant heavy travelling round "Patrick's" Land and the deep water since the thaw commenced. On reaching the old ice in Liddon's Gulf, we were obliged frequently to regulate our journeys by the tides, owing to the slippery ice and great depth of the water.

We experienced the greatest difficulty in crossing Melville Island, owing to the deep swamps and rapid torrents down every ravine and gully; in several the water was waist deep, and carried us off our legs. On one occasion the men at the pole were upset and the cart carried away by the stream, until the wheels became clogged in the snow along the banks. The cart being so badly adapted for this service, found it a greater encumbrance than advantage, obliging us to make portages of our traps, which occupied 64 hours travelling the 22 miles. No game was seen while crossing until we reached Winter Harbour, when I shot three young bucks. Deposited a chart of discoveries on the Sandstone Boulder, and then proceeded direct for the ship, where I arrived on July 6th. I regret to say that Charles Nisbet had, since June 10th, lost the sight of his right eye, but otherwise the crew were in excellent health, which I attribute mainly to the occasional supplies of game we procured, which, had it been required, would have enabled me to extend the search for several days longer.

The positions of cairns are marked in the accompanying chart, which contain, besides records. &c., all the useful information respecting the country about them.

I beg to refer you to my journal and chart for the particulars and detail of my journey, which I have endeavoured to make as descriptive as possible. Observations for time, latitude, and variation of compass were obtained whenever opportunities occurred, from which positions astronomical bearings were taken to all objects in sight. A most careful dead-reckoning was also kept throughout the journey.

I feel great pleasure in informing you how ably I was seconded by Mr. Nares, who, throughout, always carried forward my directions with the greatest zeal and attention.

The physical capabilities of the men have been severely tested during this journey of 1,006 geographical or 1,173 English miles. It affords me much satisfaction, being able to bring before your notice their excellent behaviour and willing exertions.

In conclusion, I beg to state that besides the absence of traces being a negative proof that the missing crews have not visited any part of the land traversed during this journey, I have further to add, that from the character and appearance of the pack driven against the land, and in every direction to seaward, thoroughly convinces me of the impossibility of penetrating with ships to the southward and westward against such tremendous impediments.

I have, &c.,

Journal of Lieutenant Mecham.

- 2 c.m.s.

G. F. MECHAM, Licutenant.

Travelling Journal of H.M. Sledge "Discovery," South-west Melville Branch; G. F. Mecham, Lieutenant, commanding the Party.

FIRST JOURNEY.

Monday, 4th April 1853.—A.M. At an early hour this morning the bustle E.N.E. throughout the ship announced that the time drew near for our departure, and at 7h. the parties had assembled at their sledges, where most hearty expressions of success and safety were exchanged by both officers and men. At 7h.15m. the two divisions moved off upon their respective routes, exchanging cheers with one another, and also with the very few who remained behind with the ship. The morning was dull and gloomy, accompanied by light snow, which occasioned heavy travelling at the commencement; notwithstanding every one seemed in excellent spirits, and all looked forward with the brightest hopes to the future. The northern division was accompanied by Captain Kellett. The S.W. division, under my command, was composed of the following parties:

Sledge "Discovery."	Sledge "Perseverance."
G. F. Mecham, Lieut. Jas. Tullett, B. M. Juo. Weatherall, A. B. Chas. Nisbet, A. B. Jas. Butler, A. B. Win. Manson, A. B. Win. Humphries P. R. M. Sam. Rogers, P. R. M.	Geo. Kelly, C.F.Top. C.F.Top. C. M. T. C. M. T.

Weight at leaving main depôt 255lbs. each man, 45 days' provisions.

Steered directly for Cape Bounty, occasionally altering course while skirting the ridges of hummocks; the deep snow combined with gloomy Lunch weather made the travelling very deceptive. 11. Lost sight of the ships.

P.M. Found James Butler had fallen from the drag ropes from exhaus-Encamption. Pitched, and prepared some tea; after a little rest he revived. Cape Therm. - Bounty E. b. S. ½ S. (comp.)

- 1 c.m.s.

SECOND JOURNEY.

Tuesday, 5th April 1853.—A.M. 6.45. Started under sail to the East W.S.W., the floe heavy for travelling, but sails assisting materially. 10. Passed about 2½ miles off Cape Bounty, off which we crossed several heavy ranges of hummocks. Weather looking very threatening from the northward.

P.M. 1. Lunched. Floe improves, and enables us to make good progress; observed 17 musk oxen above Point Halse. Towards the close of the day we travelled over rough pressed-up ice. 5.45. Encamped. Point Wakeham S.E. b. E. & E. 2'; Cape Bounty N.W. b. W. (comp.) William Humphries having this day completed his 21 years' service, issued half allowance of grog to the crew to drink his health and success.

;	East -	- + 1.
7	On march	- 10 h.
7	Lunch	- H.
	Encamp.	- 13 h.
•	W.S.W.	- 15\/
S	Tee good.	3
f.	W.S.W. Ice good. N.E.	- 5 c.q.s. +1°.
T		o ordios i z s

THIRD JOURNEY.

Wednesday, 6th April 1853.—A.M. 6. 45. Started across Point Wakeham; N.E. b. E. travelling deep, with heavy snow-drift. I find the men are daily improving in strength; it is also satisfactory to hear that they remark the same to N.E. themselves. Noon. Observed the depôt cairn at Fife Harbour.

P.M. 1. Lunched. 3.15. Arrived at the depôt, but for some time could find no trace of it; everything is buried with snow, even the largest boulders

N.E. b. E. - E. 4 c.m.q. -5°.

N.E. - · · 4 c.m·s.—1°.

On march Lunch – Securing dep	- 8 h. - } h. ôt 2¼ h.
Encamp W. b. S. I. S. Travelling her N.N.E N.N.E	10½ - 14 h 7 miles. 1vy 5 c.q.s.—8 5 c.q.s. — 8.

N.N.W. - - 7 b c.q. -17° On march - 9½ h. I.mech - - ½ h. I.neamped - 13 h. West - - 3 miles. N.W. b. W. - 3 miles. N.W. S c.q. 10 c.q. - -20°.

N.W.S to 10 c.q. —22.

N.W. 10 e.q. - - 20°. - 22°.

Calm - o.b c. 10 c.q. N.W. - - 22°.

N.W.10 to 11 c.q. - 15.

Encamped from had weather - 74 h. N.W. 5 c.q. - - 10.

On march = 9 h. Lauch = ½ h. Encamp. = 10 h. N.W. = 4½ miles. N.W. 2 b c. = +15°.

N.W. 1 b.c. - - 16. S. E. 1 b.c.

Noon - - - 25°.

On march - 10 { h. Lunch - ½ h. Encamp. - 12 { h. 7 miles N.W.

S.E. 4 c.m.s. 13.

N.W. 1 b.e. - - 15.

On march - 10½ h.

Lunch - ½ h.

Encamp. - 13½ h.

N.W. b. W. - 5'

Noon - + 20 calm.

Calm - - -8.

are almost out of sight. On finding the provisions, headed up two casks containing five and six day depóts, the former for Mr. Nares to use in transporting the cart overland, the latter for both our return from here to the ship; lightened penmican of the cases, and packed sledges with provisions, &c. Wind increasing in heavy gusts, making it exceedingly cold arranging the depôts. 5.30. Encamped; examined the record in the cairn.

FOURTH JOURNEY.

Thursday, 7th April 1853.—A.M. S. Started for Winter Harbour. Ice very uneven, and deep with snow; drift very heavy. Noon. Crossed Reef Point into Winter Harbour; wind exceedingly sharp; occasional frostbites. P.M. 2. Lunched; picked up four cases of penimican, which Mr. Nares and myself dragged on the small sledge. Double banked, and proceeded with one sledge on the land; snow deep and soft. 4. Sent back for second sledge. 5.45. Encamped.

Friday, 8th April.—A.M. 7. Packed sledges, but the heavy gale obliged us to pitch again almost immediately. Several sharp frostbites.

P.M. Dug tent out from drift. Weather the same; Thomas Joy slightly snowblind.

Saturday, 9th April.—Unable to start. Every one very much cramped; tent most miscrable. Crew amusing themselves with occasional songs and most amusing yarns.

P.M. 6. Gale moderated a little; dug drift away, as tent was almost buried. 6.30. Calm; prepared for an early start. 7. Gale again sprung up from same quarter.

Sunday, 10th April.—A.M. Blowing a gale; unable to move. P.M. Gale moderating a little.

FIFTH JOURNEY.

Monday, 11th April 1853—A.M. 9.30. Started to the north-westward with one sledge. Snow hardened by the late gale, but very uneven. Crossed several dips in the land. Noon. Sent for second sledge. Wind in heavy gusts, but gale moderating.

P.M. 2. Lunched. Travelled as before noon, making moderate progress over more level snow. Observed a herd of eight reindeer. 7.50. Encamped. Cape Bounty, N.W. & W. (comp.), N.E. Hill E. N., extreme west of Blue Hills, S.S.E., Cape Edwards, south.

SIXTH JOURNEY.

Truesday, 12th April 1853.—A.M. 6.45. Started with both sledges. A herd of 11 deer close to us. Travelling very heavy over stony ridges. 11. Made sail to a south-easterly wind. The land is completely covered with snow, excepting the tops of the stony ridges, which make it difficult to recognize the land.

P.M. 12.30. Crossed a ravine, and observed the boulder cairns built as a landmark last autumn. 1. Lunched. 2. Eased sledges down the side of a steep ravine. On reaching the plain again the wind freshened, and we proceeded at a moderate pace. Our bags and robes spread about the sledge to-day have all nicely dried. 6. Encamped; Table Hills bearing S.E. (true); men very much fagged.

SEVENTH JOURNEY.

Wednesday, 13th April.—A.M. The cooks observed three musk oxen and several reindeer about the tent this morning. 7. Started to the north-westward; travelling good, with occasional ridges. Found dragging the small sledge very harassing work, having to run about very much to look for the best road. 11. Entered a ravine and followed its course, which led us into the large ravine about five miles from the beach. Travelling very deep; weather oppressively hot, with intense glare from the snowy banks of the ravines.

P.M. 1. Lunched. 2.30. Double manned up the side of the main ravine. 6. Encamped; observed several musk oxen and reindeer. The north shore of Liddon's Gulf very distinct. Found the chronometer had run down.

EIGHTH JOURNEY.

Journal of Lieutenant Mecham.

Thursday, 14th April.—A.M. Obtained the following observations for time, &c., two miles from the Lagoons:-

3.5	•	-	•
Mor	ning	obser	vations.

	<u> </u>		•
h. m. s.	0 <i>r n</i>		
9 9 10	38 9 30		Wind west 5 h.c.
10 13 11 8	15 30 22 00	Error Sextant,	- 10°-
12 7 12 59	28 30	— 1'7" ·	
12 39 14 22	33 45 41 30		Longitude - 111° 28′ 30″ W
15 40	49 00		

O to centre Hooper's Island, 102°42'

+75 3189 50 Cape Edwards Cape Hoppner -- 115 49

Compass bearings.

Cape Edwards. S. 12° 30' E. Right tangent Hooper, S. 3° W. Centre Hooper Island, S. 2° 20' W.

Cape Beechey, S. 26° E.

A.M 7.30. Started; travelling uneven and heavy. Several reindeer in Securing depot sight. While sitting down on the snow, I could plainly hear the lemmings Unnch burrowing in the snow beneath me.

P.M. 12.30. Arrived at the bank of a ravine about three quarters of a mile Encamped from the beach. Deposited here three days' depôt for our return to Winter N.W. b. W. b. S. Harbour. 2. Lunched on the beach. Found floe rather uneven, but much In crossing the land travelled improved since the autumn, being now more filled with snow. 4. Went miles more than we made away with small sledge, and collected about 100lbs. coal in a ravine. good. There appears to be a large quantity of it about the bed of this ravine, as West what we found was merely showing above the snow. 7. Regained the sledges and encamped. Men complaining of sore faces, occasioned by the sharp winds of late.

-8°.

NINTH JOURNEY.

Friday, 15th April.—A.M. 7.30. Started along the beach towards the Vble. depôt. Snow falling heavily; wind coming down in heavy gusts. Travelling very heavy and difficult. On reaching the depôt found the ice perfectly west glassy, and so slippery that we experienced the greatest difficulty in travelling. P.M. 3. Lunched. 5. Arrived at the depôt; pitched, and commenced digging it up. Found it quite safe and untouched by any animals. Arranged 11 West On march days for Mr. Nares' use, and 12 days' depôt for him to bring up after Lunch. leaving me. Placed all the remainder on the sledge, which completed each Arranging depôt of us to 45 days of every article, besides a little extra fuel and ten. 9.30. Encamped.

- 2 c.m. - 6 c.q.m.s.

141h.

9 miles Encamped -- 91 h.

West -- 3 b.c.

West Point, Barry Bay, S. b. W

Compass bearings. Hooper's Island, N. W. b. W.

TENTH JOURNEY.

West extreme, S. b. E.

Saturday, 16th April.—A.M. 7.15. Started to the N.W.-ward for the West west point of Barry Bay. Floe very uneven and slippery, with deep snow. Making very little progress.

P.M. 1. Lunched, after which proceeded with all hands on one sledge. On march -4.30. Sent back for second sledge. 7.15. Encamped, after a most harassing Lunch Encamped day's work. Owing to the intense glare to-day, several men are complaining 6 mules direct. of sore eyes. Gave them wine of opium. Although a bright sun is 10 h. P.M. calm - Thermometer shining, the cold, after pitching, became most intense.

- 33°.

At 4.40, app. time, sun's bearing S. 73 W. Centre Hooper's Island, opposite the sun, N. 73 E. Hooper's Island to Cape Edwards, 77° 13'. Cape Edwards to opposite Point Barry Bay, 44°.

ELEVENTH JOURNEY.

East -2 c.m.s. -153. On march -61 h. 2'1 direct. - 8½ h. Encamped -East -- 1 c.m. Intense glare.

- 2 L.VL 10. East - -

- 12½ lt. - ½ lt. - 10¼ lt. On march -Lunch-Encamped -

Calm - b.c.m.s.

 $-5^{3} + 1$ A.M.

On march -Lunch -Encamped -6' W.S.W. - 14½ h.

East -

- 4 h c. -5° East -

On march . - 10¼ h. Lunch Encamped -- 13 h.

S.E. 1 E. -. 12 miles.

Easterly - 6 c.m.s. Sunday, 17th April 1853.—A.M. Men's eyes rather better. Spent a very cold night. 7. Started with one sledge. Weather very thick and hazy, making it exceedingly painful to the eyes and most difficult travelling. Found that leading made my eyes so sore, that I was occasionally obliged to sit down and cover them with a handkerchief.

P.M. So many of us almost disabled by snow-blindness, I encamped, and determined to commence night travelling.

TWELTTH JOURNEY.

P.M. 9. 45. Started with one sledge, the misty weather making the travelling very difficult and painful to the eyes; bathed them in weak spirits and water. John Weatherall complained of sprained instep; bandaged it up with flamel. The snow is nearly knee deep, and ice very uneven underneath, which makes the travelling most harassing. While crossing the mouth of Barry Bay found it ran to the northward in two deep arms, surrounded with steep black cliffs.

Monday, 18th April.—A.M. 1. Sent back for second sledge. on to the beach with it, where I found the ice butted against the cliffs with no pressure and very little tide ridge. A more sloping beach commences a little more to the westward. The travelling gets better in shore. 7. Sent back for second sledge. 11. Encamped. We are all affected to day with snow-blindness; bathed and bandaged them, which afforded temporary relief. Frequent double manning obliged us to travel twenty miles more than we have made good.

THERTEENTH JOURNEY.

The men very tired from the exceeding heavy travelling during the last three journies. Two men of "Perseverance" snow-blind, and several others much affected. I should have given them a day's rest, but an improving floe and fair wind obliged me to proceed.

Compass bearings.

Extreme point south shore E. 1 N.
Came Beechey S.E. | E. N.N.W. + W. ⊙ Hooper's Island East point north shore N.W. 1 N.

9. Started over an uneven but deep floe. The snow blind men I directed to be placed as rearmost men of the sledges, and to keep their eyes bandaged. As we edged in for the land, found it to be deeply intersected with ravines, but very bare of vegetation. On following the trend towards Cape Beechey, the ice improved vastly, and the glare became less painful as the wind freshened from the castward.

Tuesday, 19th April.—A.M. 2. Lunched and proceeded with sails drawing well. Opened a headland which forms a bay between it and Cape Beechey, about four miles across. The hummocks butt close against the cliffs, leaving a very bad lead for the sledges. At this point there is more indication of pressure. 3.30. Encamped. Extreme west point S.E. J. E. (compass).

FOURTEENTH JOURNEY.

P.M. 6. 15. Started across a bay upon hummocky ice, but with sails assisting us very much. The land about Cape Beechey is of a very picturesque character, particularly an immense bluff at the east side of this bay, its dark buttresses and pinnacles contrasting strangely with the large banks of snow, and give great effect to the scene. Walked along the beach and shot a hare. Observed two musk oxen clambering up an almost perpendicular hill. The land is well covered with vegetation, and traces of animals are very numerous.

The land trends from Cape Beechey N.W. & S.E. (compass).

At the west point of this bay observed the following compass bearings: ⊙ Hooper's Island N.N.W. ½ N. Point Shellabear E. by N. Cape Hoppner N by E. 1 E.

Wednesday, 20th April.—A.M. The floe here is old and hillocky, with smooth glassy ice, quite bare with snow. The sledges ran at a tremendous pace over it, requiring the greatest difficulty in managing them, as the slippery surface prevented us standing, and frequently the sledge dragged the whole crew after it upon their hands and knees. 1. Observed the

coast run out to a long low point, appearing like an island. On passing it, found the coast ran about one point more to the westward. Musk oxen were seen occasionally, but very wild. 3. Encamped about one mile from Cape Hoare, and 400 yards from the beach. Observed distant land about one point outside of us.

Journal of Lientenant Mecham.

East, 4 c.

Therm. +2°

```
Afternoon Observations. Thermometer + 2°.
Meridian altitude ⊙ 52° 51′ 00″
                                        Sun bore N. 55° 45′ E.
                75° 2′ 00″ N.
                                      Variation 124° 15' E.
    Latitude
    h. m.
                       - 42° 25′ 00″
       42
            30
   3
       43
            15
                               19
                                    4.5
       44
             5
                               15
                                   30
                               12
                                    30
       44
            34
       45
            25
                                7
                                    30
 ⊙ to cliff about N. Point Shellabear (Harbr.) to another point to the eastward of it -
                                                        109° 43′
                                                        123
                                                              42
                                                                    00
                                                         22
                                                                    30
      to point of apparent island passed
                      Second Altitude.
                                   40° 48′ N.
         h.3 m.58 s.8
                   Compass bearings S° Cliff.
      N. 7 W.
N. 8 W.
N. 4 W.
                   By large { Cape Hoare S.E. by E. 1° Compass } Extreme west S.E.
```

FIFTEENTH JOURNEY.

Obtained observations, &c. Found latitude by meridian altitude 75, 02'. Snow falling heavily. 6. 15. Started, steering S.E. \(\frac{1}{2}\) S. (compass) for Cape Hoare. Landed, and found that the table land above the beach was well covered with grass, &c., with a great many traces of animals and birds. At Cape Hoare the land trends abruptly to the northward. The table hills above it form a very prominent mark. Unable to see the opposite side of the inlet, but observed a headland bearing N.N.W. Hauled sledge over some very heavy hummocks to the westward.

On the weather clearing, found we were crossing a very deep inlet, On march, 104 h.

containing several bights and magnificent headlands.

Lunch, 1 h Encamped, 13 h.

Angles taken at Luncheon Place.

Cape Hoare N.W. 1 W., 41 miles.

Point Hoare	o Savage Head -	-	-	55°	30'	W.X.W. W. b. S.	· 4']
Savage Head	to Point Hardy	- ,	-	11	54	West	- 14'
	to head of Bay -		-	20	14		• •
*9	Right tangent, Hay	Head	-	31	25		
,,	Left tangent, ditto	-	-	39	34		
,,	to Snowy Point	•	-	46	6		
"	to top of Mount Snowy Point -	Toy over	}	49	49		
>>	Ridgy Point -	_ - '	ر _	77	12		
79	Black Spot -	_		11.	8	Calm, o.c.	m.
Black Spot to	West extreme -	_	_	21	20	Therm. +	
	Cape James Ross	-	-	88	10		

The land to the westward is low and covered with snow. The travelling is smooth, but very deep and heavy.

Thursday, 21st April.—1.15. Lunched. 3.30. Crossed a ridge of -20° during the day. last year's hummocks. Men very much fagged, and complaining of sore feet. 5. Encamped. Cape James Ross, N.E. by E. 1 E., extreme west land, S.E. by E. & E. (compass.)

SIXTEENTH JOURNEY.

P.M. Angles taken: 6 P.M.

i to top of Mount J	Toy, 83° 54′.						
Top of Mount Joy to	its right tanger	ıt -	-	-	8°	12'	0
.,	head of inlet		-	-	14	5 k	
	centre of Hard	y Bluff	-		21	8	
1,	N.E. corner of				25	4.5	
,,	Savage Head						
19	East Creek		_		47	3	On march, 102 h.
••	Cape Hoare	-	-	-	99	10	Lunch, ½ h.
⊙ to western extren		-	-	-	29	24	Encamped, 13h S.E. E. (compass) 94'.

Journal of Licutenant Mechani.

Calm c.m.s Therm. + 10°

East, 1 cm Therm. + 12°

Travelled, 112 h. Lunch, $\frac{1}{2}$ h. Encamped, 12 h. E.S.E. $-\frac{41}{5}$ } $9\frac{1}{2}$

Lat. 74° 57′ 45″ Var. 118° 15′ E. North, 7 c.q. Therm. +5°.

Calin, b.c. Therm. 3°.

Nucamped, 48 h, by sickness.

o.b.c. calm.

7.30. Started. Floe perfectly level, but very heavy. Observed Snowy Point on with top of Mount Joy. Landed, and went after a herd of oxen laying asleep, but they started on my nearing them. The land is very deep with snow, and with difficulty we could distinguish the difference between it and the ice. A pile of hummocks, formed of ice about nine inches thick, shows the margin of the land.

Friday, 22d April.—Travelling as before. Midnight. Snow falling heavily. Several men with sore feet. Thos. West with blistered shoulders.

SEVENTEENTH JOURNEY.

P.M. 6. Started, steering E.S.E. Observed Spot Point on with Savage Head, bearing W. & N. On landing, found the ground very deep with snow, but where it was bare showing a good deal of moss and soil. Observed a herd of 27 musk oxen on the distant hills. Unable to gain a view to the westward. 11. Rounded a point, and steered S.E. for an ther low point. Found travelling better inside the hummocks, of which there is a margin indicating heavy pressure.

Saturday, 23d April.—A.M. 1.30. Lunched. 2. Proceeded. 5.30. Opened a very high bluff bearing S.S.E. (compass.) This must be the point mentioned as near Cape Smyth. Between us and it there is a deep bight. 6. Encamped upon the south-eastern point of it. Observed during the day 50 musk oxen, but all very wild. Found John Bailey, of "Perseverance," suffering from great swellings in his legs, with large red marks, apparently severe sprains. Bathed them, and applied bandages and oil silk.

P.M. Bailey unable to stand without assistance. T. West with a very raw shoulder. This obliged us to remain encamped.

Sunday, 24th April.—A.M. 3. Walked over the hills and shot a fine doe. Observed 60 musk oxen and several ptarmigan. 8. Sent crews away for the deer. Bailey's foot improving, but yet unable to walk.

								Temperature + 3.	
h.	111.	8	•	,	••	l:.	m.	s.	
9	12	11 —	· F3	59	00	9	35	50	N. 14 E.
	13	40	++	\mathbf{s}	00		37	12	7.5
	7.5	9		18	00		37	55	15
	16	9		21	00		38	27	7.5
	17	20		30	30		39	.5	1 6
	19	00		H	15				
	19	55		44	46				
						On 34	° 15	,	
						Off 31	00		
							75		1 Om
						• • • • • • • • • • • • • • • • • • •	1.0	- :	1 37 error.

Compass bearing Bluff, S. 23 E. Ol to Bluff.

- 2d altitude.

lı. m. S S. 42 12 -- 47 00 00 16 -52 - 21 17 40 43 5 4 00 +11230 43 .54 9 1.5 o Altitude. m. s. ° 44 15 00 " 42 19 4.5 9 57 2 -20 **--** 48

Laid out all tent gear, &c., to dry. Found the venison in excellent condition, and good eating.

P.M. 12.30. Started to examine the land to the northward. Sent two men out shooting, and the rest to search for dwarf willow roots for fuel. As we proceeded to the northward, observed great numbers of musk oxen; got within shot of one herd and wounded a cow. The manœuvres of these animals were most interesting; their movements were conducted in herds of about 20, and with the greatest precision. Found the inlet ran

up about eight miles, with two arms branching off at its head. The coast becomes steeper and more barren, but in all directions musk oxen were very East, 6 b.eq. numerous. Observed Banks Land very distinctly, to which I got compass Therm.—19°. bearings, but on returning to the tent found the needle had shifted a good The crews had collected enough fuel for our use to-day, and had Travelled 10 miles. shot a fine musk bull. Sent them away for the carcase, which we buried in the hummocks, after taking off what we could carry.

Monday, 25th April.—A.M. Found the invalid much better, but several men complaining of diarrhea; gave them sedative pills.

N.E. 8 c.q. Therm, 10°.

EIGHTEENTH JOURNEY.

Deposited four days bread and meat for Nares' return. Bailey much Calm, b.c. improved, and able to walk tolerably well. 7. Started, over a very good floe, to the westward. Strong eddy winds; the land about here is remarkable for the numerous table hills about it. At 9.25 Cape James Ross in the opposite bearing to the sun. Floe of last year's formation, with On march, 107 h. Lunch, 4h. occasional old pieces.

Encamped, 12 h.

Tuesday, 26th April.—1.15. Observed point of high land on with north point of opposite bay, bearing N. b. E. Lunched. 1.20. Went to the Found immense hummocks close against the beach. climb the hill, but could not succeed. Opened a magnificent headland (Cape Smyth) about 5' distant, and high land about 35 miles distant, to the W.N.W. The floes here are quite young, and with so little snow upon them that we found difficulty in finding enough to insure its freshness. Last 1 b.c.
Therm. - 10° Bailey this morning is complaining; I therefore encamped.

Trend of coast from Cape Smyth to Warrington Bay, S. b. W. Western point, S. J. W. Observed Banks Land from the floe.

NINETEENTH JOURNEY.

P.M. Bailev's legs very sore and much inflamed. Divided weights, and Calm, b.c. Therm, + 10? proceeded with him upon the sledge.

At 9h. app. time, oi to Brackish Point, 6°

to Cape Cyclops, 14° 15'

to west extreme, 22° 39'

Travelling good over young ice, with occasional ridges; pressed up. 11. The travelling became deeper and more uneven. The bluff has from here a magnificent appearance.

Calm, 4°

Wednesday, 27th April.—A.M. 1.30. Lunched. 2.30. Crossed a very Ornach. 111 h. high ridge of pressure. Warrington Bay appears to be very full of Encamped, 121 h. Encamped, 121 h. very large hummocks. Observed ptarmigan occasionally fly past from W.N.W. 13 miles. the southward. About the high lands there seems to be very little vegetation, but the country round the bay is sloping, and apparently favourable for game.

5.45. Encamped. Point Colpays at 1 E.

Calm, +10°

TWENTIETH JOURNEY.

P.M. Bailey is to-day able to walk beside the sledge. 5.30. Started to the W.N.W. along a high range of steep cliffs. On landing found the ice butted against the cliffs with immense pressure, leaving no room even to walk along the beach. Observed several fox tracks and three musk oxen. Found travelling better close outside the hummocks. The cliffs are about 400 feet high, and fall back at about an angle of 12° from the perpendicular. The soil is loose and muddy, which has already stained the snow by its thawing at noon.

Thursday, 28th April.—1.30. Lunched, and proceeded close along the beach upon very young ice. 4. Came to immense hummocks, with patches of very old ice. The only apparent passage is by going some On march, 11 lb. distance to the southward, outside the heaviest pressure. Tried at some Lunch, ½ lb. points, but they are perfectly impassable for our sledges. 6. Encamped; W.N.W. 14½ miles. opened another headland to the N.W. This afternoon we have been Vble. 4 b. c. + 15° obliged to carry Bailey on the sledge.

Journal of Lieutenant Mecham.

Morning observation	ns, 1' off shore. Sun's l	earings.
h. m. s.	" h. m. s.	
8 19 10 39 18 4	5 8 26 57	N 2.10 E.
from O to cliff	27 40	North.
8 22 00 111 49 0		N. 0.40 E.
Cliff to Western Cape, on w	ith 29 00	North.
N.W. Cape 35 49 0	00 Second altit	
Error sextant. 1 37 0	00 8 31 35	40° 48′ 15″

TWENTY-FIRST JOURNEY.

N.W.4 bc. Therm. + 12°

6.15. Bailey able to walk by the sledge; started. Mr. Nares went in shore but could find no passage. Proceeded about half a mile distant, picking our way through the smallest hummocks. 9. Observed appearances of land to the north-castward. As we advance, Melville Island appears to turn sharp to the northward. Went to the land, and climbed up the highest cliffs and obtained an excellent view. Objects much refracted, which prevents my seeing the correct shape of the new land, but it apparently extends far to the northward and castward. The south extreme turns to the westward.

Friday, 29th April 1853.

```
12.30. \odot to north extreme new land - 19° 17' At 1.25. \odot to apparently nearest point - 38 9 to South Table Hill - 62 43
```

The new land has several curious shaped hills, and with a sloping country; the coast we are now upon turns sharp to the north-eastward. Could see the sledges entangled among most intricate and heavy hummocks, and with no appearance of getting a better road until round this cape. The pack gradually leaves this land and stretches over towards that to the westward. Immense hummocks are driven upon the beach, not leaving sufficient room for a single person to walk between them and the cliffs. blocks of ice, deeply furrowed by the thaw of many summers, lean against the rocks; doubtless they are fragments from the Polar pack to the south-The land here has very little vegetation upon it, but traces of musk oxen and reindeer are numerous. At 6.15. hauled inside hummocks, and encamped upon a low beach. I was much amused at the remarks made in the tent after we were pitched; I could not but agree with many of them. Firstly, that it was almost impossible for seven men with care to break one of our sledges. They also seemed well pleased with their day's work. It has certainly, under the circumstances, been the best day's travelling I have ever seen.

On march, 11½ h.
Lunch, ½ h.
Encamped 12½h.
N.W. - 7′
North - 3′ }8½ direct.

North, 4 b.c.

•		
	Morning 9	Observations O-
h. m. s.	0 / "	
8 18 35	39 39 45	∠ from ! to summit of N. Bluff
19 40	47 1.5	8h. 23m. 00s 90° 24′ 30″
20 14	51 00	Bluff to refracted point of New
20 57	56 30	Land - 36° 41′ 30″
21 41	$10 \ 2 \ 15$	
Compass	Bearings.	Meridian Altitude, 🗿
h. m. s.	o /	
	N. 1 0 E.	$58^{\circ}\ 17'\ 45'' \equiv \text{Lat. } 75^{\circ}\ 15'\ 15''$
25 - 35	N. O 20 E.	
26 30	N. 1 00 E.	Sun Boxe N. 72 E. Var. 108.
27 33	N. 2 20 E.	
28 00	N. 3 20 E.	
28 31	N. 1 20 E.	Bluff by Compass. N. 89° W.
28 - 53	N. 1 40 E.	- 1

Second Altitude.

h. m. s. 8 34 7 41 30 15

TWENTY-SECOND JOURNEY.

P.M. Deposited records, &c., stating my intention to proceed direct to the new land. Started (7.30.) along the land, steering N. by E. to clear

the heaviest hummocks. Went up a hill and took angles \(\frac{1}{2} \) mile N.E. of encampment. Error, sextant 26'-

Journal of Lieutenant Mecham.

```
h. m.
                                                  73° 43′
8 15
           O to N. extreme of new land district
                                                  35
                                                     14
             to nearest point of highest land
Nearest point to Table Hill point
                                                  27
                                                     40
              to western extreme -
                                                - 35 00
```

The trend of coast between nearest point and Table Hills is about N.E. and S.W.

Struck out from the beach to skirt the pack edge; travelling very heavy, with several awkward holes, causing great labour and detention. George Kelly was attacked with severe cramp in the stomach. Warmed a little On march, 10 h. spirit and water, and gave a few drops of laudanum. This not easing him, Encamped, 13½ h. left Mr. Narcs crew with tent pitched, and kettles preparing hot water. N.W. ½ W. 7 miles. Went on with "Discovery." Midnight; observed that the sun did not set.

Saturday. 30th April.—2. Lunched. Travelling over patches of very old ice, much worn and uneven, observed a deep inlet between Haycock Bluff and the N.W. point of land left. 5.15. "Perseverance" joined company, Kelly having recovered. 5.30. Encamped; men much fagged by the N.E. 2 h.c. difficult travelling the last two days. There is a remarkable hill about four miles to the northward of our last camp, much resembling a haycock.

Last encampment - N. 57° E. Table Hill (new land) S. 6 W.

TWENTY-THIRD JOURNEY.

7. Started, steering S.W. (compass.) 9.30. Opened land to the N.N.E. Calm, b.c. Therm. + 10°. of N.W. point. The floe better than yesterday. 11. Altered course to S.W. Observed a ptarmigan fly past to the north-westward. crew all suffering from diarrhoa; tried change of diet and medicine without any favourable change. Objects so much refracted that it is difficult to Therm. 5° make out the shape of the land.

Sunday, 1st May.—Observed the bottom of Resolute Bay, as if it was a Cuneh, 30m. Lunch, 30m. separate land. The distant point beyond (Point Humphries) looks like an Encamped, 13h. 30m. island. The distance of the new land to the westward is very deceiving; at N.W., 74 miles. Calm, +12°. times it appears two miles off, and at others 12' or 14'.

At 6 A.M.					
⊙ to Castle Point	-	-	- 96° 44′		
to Table Hill Point ()	-	-	- 46 35	•	Mer. Alt.º59 ° 8' 15"
to Spit Point	-	-	- 59 46		Lat. 75° 25′ N.
Spit Point to hummocks -	-	-	- 85 28		•
Hummocks to S.W. Cape			- 52 20		
S. W Cape to encumpment (29th) -			- 146		
to Haycock Bluff		-	- 32 46		
to Kelly Point	-		- 65 29		
to S.E., corner of Resolute Bay	-	•	- 68 22		
to N.E ., ,, -			- 78 1		
to North Point of Bay -	-	-	- 93 10		
to Point Humphries -	-	-	- 105 37		
to Low Point (beyond) -			- 109 17		
Haycock Bluff to extreme N.W. land -			- 89 38		
to indistinct extreme of new land			- 110 8		· ·
to extreme north point distinct		- -	- 115 45		

The land to the northward of Point Humphries seems to be a separate land or the north side of a deep bight.

TWENTY-FOURTH JOURNEY.

North, 1 b.c. 6.30. Started, steering for Point Petoural. Floe improving as we Therm. + 10 near the land, and becoming apparently younger. Midnight; pushed on in advance to view the land.

Monday, 2d May. -1.30. P.M. Reached the land and ascended the hills. Found it to be about 90 feet above the ice. The coast after rounding Point Petoural trends to north-westward, and turns gradually more to the northward. It has now the appearance of an island. Heavy pressure rests against the On march, 10½ h. beach, with pack in every direction to seaward. The extreme of opposite Lunch, ½ h. 3 T 3

l'ncampel, 13 h. W.K.W. Skmiles.

Calm, 27.

coast looks like a different land, and appears as if it formed an island of the land between it and Resolute Inlet. Either this or a deep bight. The land here is of a black mould, and much softened by the melted snow. Saw a few traces of musk oxen and shot six ptarmigan. Should this be a group of islands it will make some difference in the arrangements of my depots, as I should prefer returning by a different route, therefore completed to 42 days, leaving Mr. Nares three days to deposit for me at Cape Russell. 5.30. Encamped. Too much refraction to obtain angles.

TWENTY-FIFTH JOURNEY. Angles at Encampment, 7 P.M.

⊙ to Hummock - 111° 47′ Hummock to S.W. Cape 39 15 S.W. Cape to Haycock Bluff 21 56 Haycock Bluff to Point Kelly 19 S.E. Point of Bay 23 N.E. 33 20 North Point Resolute Inlet 10 23 " Point Humphries -Low point of Castle Point on 56 3 72 43 with N.W. Point of Melville

7. Started, leaving Mr. Nares' tent pitched, with two of his men to erect a cairn and deposit records. Travelled along the land inside the beach hummocks. Travelling very deep and uneven. Tried to gain a view of land, but low hills constantly intercepted my view. I now observed that the angles taken to this land from C. Russell were to the hills inland, which accounts for their making the distance across so much greater than we found it.

Tuesday, 3d May.—Rejoined sledges, being unable to gain any view. 2.30. Lunched. 3. Parted company with Mr. Nares and crew, having given him directions to proceed to Cape Hoppner, bring up my depôt to Cape Smyth, and transport the cart over the land from Winter Harbour. Proceeded along the beach inside the grounded ice. 5.30. Encamped. From a hill near us I could obtain a view to the westward.

Point Petoural bearing North (compass).

TWENTY-SIXTH JOURNEY.

7. Started along the land upon the beach, which was deeply covered with snow. Having frequently to haul the sledge over rises in the beach, made the travelling very heavy. It is here lined with immense blocks of old ice with pack in all directions outside.

Wednesday, 4th May.—2.30. Lunched. 3. Proceeded, went up a hill to examine the land, &c. Found it turn to the northward, and became almost perpendicular. The land is nearly all of deep soil with very little vegetation, and but few traces of animals. On looking over the cliff, I found that the ice was driven against them with great pressure, leaving no passage for the sledge. Hailed them to try to get over the hummocks. This they succeeded in doing after great labour. The ice outside is full of large holes and cracks hidden by the snow, into which the sledge was constantly tumbling, greatly endangering the runners. Discovered more land to the westward about 17 miles distant, which by the numerous gaps appears like a chain of islands.

At 4.20.—— : to Cape Russell	-	69°	45'
1.20. O to distant point north land	-	55	00
.⊙ to a gap	-	61	40
⊙ to next point	-	67	00
⊙ to nearest point	-	82	22
o to left tangent nearest land -	- :	112	00
Left tangent to western extreme	-	25	6

From the nearest point the land appears to trend to the north-east, and can be traced with a glass very distinct round the horizon, until intercepted by this land about north-east. There is a deep gap between the left tangent and west extreme. 6. Encamped.

÷

Calm, c.s. 5 5°,

S.E. e c.m.

On march, 103 h. Lanched, ½ h. Encamped, 13½ h. W.N.W. 10 miles.

Calm. + 10"

On march, 10% h. Lanch, ½ h. Encamped, 12% h.

W.N.W. = [] 7] miles.

West, 1 he. Therm. : 12°.

MORNING OBSERVATIONS.

Journal or Lieutenant Mea ham.

h.	111.	S.		0	•	"		h.	m.	s.	•		٥	,	
7	19	15		34	21	30		7	26	55		N.	11	40	W.
•	20 '	30			30	45			28	00		23	10	00	٠,
	21	50			40	00			28	40		,,	10	20	,,
	23	45			55	00			29	20		21	11	40	;>
	23	5		35	4	00			29	58			10		22
		2d.	Altit	nde.				Mer.	Alt.	60	° 35′		"		
7h.	34_{1}	ц. 5	55s. –	;	36° :	17' 4	45 ″	Lati	tude.	73	s° 36′	4"		N. 7:	1° E.
•										7	Variat	ion,	106	5° E.	

TWENTY-SEVENTH JOURNEY.

6.30. Started, picking our road amongst heavy thrown up masses. Wind North, 5 c.q. Ther. 10°. increasing with thick snow-drift. A north course takes us along the land with the best road, and I am in hopes it will put me in a good position for On march, 11 li. viewing the land to the northward on the weather clearing. Floe very old Lunch, ½ li. Encamped, 13½ li. and full of enormous hummocks. There are several remarkable hills about this land, and principally of table tops.

Thursday, 5th May.—A.M. 3. Lunched. Weather exceedingly cold. Ice North, 7 e.q. Ther. -10".

very old and uneven. 6. Encamped.

TWENTY-EIGHTH JOURNEY.

7.30. Started to the N.W., unable to see anything around except the N.N.E 7 cq. large hillocks of ice, which loom through the snow-drift, appearing like Ther. -105 land. Wind exceedingly sharp, travelling very unpleasant and heavy.

Friday, 6th May.—2.30. Lunched. Crossed during this and yesterday Lunch, 1 h. Encamped, 13 h. several tracks of reindeer travelling to the westward. 4. Observed land ahead, and apparently a round high island. 6. Encamped.

On march, 10 h.

N.W. 1 W.] 8½ miles.

Compass Bearings.

Point Callaghan	-	N. 39 W.
Martello Head	-	N. 34 E.
Sugar Loaf Hill	-	N. 4 E.
Extreme of new land (dist.)	-	N. 87 W.
⊙ round island	-	S. 77 W.
Point Hay	-	S. 47 W.

N.N.E. 5 e.q.

TWENTY-NINTH JOURNEY.

At 4.40 P.M. to Cape Nares	-	80°	40′
Cape Nares to Martello	-	13	2
Martello Hill to Sugar Loaf -	-	-70	5]
" to Port Callaghan -	-	75	52
,, to extreme of that land	-	80	28
Sugar Loaf to N. extreme of Patrick Land	l -	187	35
" to right tangent Round Island	-	102	38
,, to left tangent ,,	-	07	5
Left tangent to Cape Hay	-	26	51
to West extreme seen	-	90	45

I was enabled to gain a good view to the northward at starting, but On march, 11 h. the refraction prevented my distinguishing the shape or trend of the Lunch, ½ h. Encamped, 11½ h. land. I therefore sent sledge on to the westward, and went myself to the lighest land to ascertain the best position for a depôt for the search to West, 12 miles. the northward on my return. At an elevation of about 500 feet above Cape Hay, I could observe that this land turned more to the eastward, but the strong wind and haze prevented my seeing any further. The land along the beach is level, and now very deep with snow, but appears favourable for game in summer.

Saturday, 7th May.—A.M. 2. Rejoined sledge. 2.30. Lunched. Travelling rather better. 6.30. Encamped in the centre of a bay, and prepared an cight day depôt for depositing to-morrow for the search to the N.E. on my return. Packed up all our warm clothing not required, also second Calm, b.c. pairs of boots, so that our sledge will be lightened about 290 lbs. Weather very warm, with a great deal of refraction.

Mer. alt. © 61° 47′ 15″ Lat. 75° 50′ 4″ N.
Index error 1 40 3 T 4

THIRTIETH JOURNEY.

N.W. 3 b.c.m. Ther. + 5°.

On march, 101 h. Lunch, ½ h. Encamped, 15 h. Securing depôt, 1h. 40m.

West, $4\frac{1}{2}$ $\left.\begin{array}{c}4\frac{1}{2}\\N.N.W.2\end{array}\right\}$ 61 miles.

North, 4 e.m.

North 4 o.c.

On march, 8 hours: 12 miles. Encamped, 13½ h.

Calm, o c.

P.M. 6. Went to the land with small sledge, and buried the eight day depôt and clothes. 7.40. Rejoined sledge, and proceeded along the land to the southward and westward. Snow very deep, weather very thick, several ranges of heavy hummocks impeding our progress.

Sunday, 8th May.—3. Lunched. The land suddenly turned to the northward, forming apparently a deep inlet. The weather too thick to gain any view of it. I therefore proceeded along the land to the northward; found here a few small pieces of coal. The land becomes high and steep here. 5.45. Rejoined the sledge and encamped. At this point I am a good deal puzzled how to proceed, as the weather has been so thick since this land was discerned, that I am now quite ignorant of its shape or character beyond me.

THIRTY-FIRST JOURNEY.

P.M. The weather being now quite clear, and not being able to see any land at the top of this channel, I determined to leave the tent pitched and proceed myself to the northward along the land, in hopes of being able to see the best route to follow with the sledge. On landing, I shot a fine doc. On reaching the top of the land, I could see that it opened out considerably to the northward, and distant land stretched across. The walking was very uneven, over large stones.

Monday, 9th May —2. I had now gained a good position for a view, and could observe the land, on the opposite side, sweep round and run to the eastward about 15 miles to the northward. This shore also turns to the castward about 10 miles up, and becomes so low that I cannot make out whether it is the floc or an extensive plain. I therefore determined to proceed to the westward along the south shore, and examine this on my return. 5.30. Returned to tent and sent crew for the deer, and to deposit a record, wherein I mentioned my intended proceedings.

Morning Observations.

6.30. P.M. ⊙ to Staley Bluff	-	-	85°	40'
Coal Point to Reindeer ditto		_	82	51
Reindeer Bluff to Staley Bluff	_	-	12	29
Staley Bluff to Point Rogers -	_	_	21	1
to Point Hillock	-	_	35	42
to mark on western shore		_	87	22
., to Point Pressure	-	_	132	35
At 4.15. A.M. ① to Cape Nares from top of Reindee	r Bluff	-	71	42
9h. 30m. 4s 51° 34′ 00″				
0 31 20 42 15				
0 33 5 52 15				
o to Staley Point				
	compass	s S. 8	82, M	<i>7</i> .
9. 41 00 52 39 15 se	econd alt	titud	e.	

THIRTY-SECOND JOURNEY.

P.M. 7. Started, steering S.W. by W. for the extreme point of opposite land. Travelling very heavy. Snow deep, with a great many large holes. Could see no land or gain any view. Midnight; came to heavy pack, followed edge round.

Tuesday, 10th May.—3. Lunched, made sail, snow falling heavily. Drift flying. 4.30. Became entangled amongst heavy hummocks and deep snow. 5.45. Encamped.

THIRTY-THIRD JOURNEY.

P.M. 7.40. Started along the beach. Went upon the hills to try to gain a view. Traces of musk oxen are here very numerous. 9. Found the land turn abruptly to the westward, with the pack heavily piled against the face of the land. The only lead I could perceive was about two and a half miles off the land. Rejoined the sledge and struck off into the pack where we found most horrible travelling. The ice here is quite young, and the pack evidently formed of last year's ice.

Wednesday 11th May.—A.M. 2. Lunched. The steep land extends for about three miles, it then gets low, but with heavier and older pack driven

N.W. 3 c.m. Ther. + 10°. On match, 10¼ h. Lunch, ½ h. Encamped, 13½ h.

S.W. 8½ miles. N.W. 4 c.m.s.

N.W. 7 c q. Ther. + 10°.

Heavy drift.

On march, 8½ h. Lunch, ½ h. Encamped, 13½ h.

Passed some enormous pieces of floe laying against the cliffs, 7'=5' direct. with occasional caverns under them. After lunch, attempted to reach the beach, as there is no possibility of proceeding further in this direction. The hummocks are so high that I was hardly able to climb them alone. Crossed some very awkward chasms in the ice, endangering the sledge N.W. 4 aq. very much. In one of these I was obliged to remain about a quarter of an hour, unable to get out. It formed a regular passage under the ice. On reaching the beach found there was not even room to get the sledge along between it and the pck. 4.30. Encamped. Shot a hare. Mer. Alt. © 64° 5′ 15″ 75° 44′ 47″ latitude N.

THIRTY-FOURTH JOURNEY.

6. Loaded sledge with half the traps, and tried to get over the hummocks to the offing, but was obliged to return to the land and proceed along the N.W. 6 c.q.s. beach. To effect this we were obliged to divide the crew, keeping half of Ther. +7° them on the drag ropes and the remainder footing it off as the others pulled. A perfect wall of ice lines the beach about fifty feet high, and is so close that the beach meets it at an angle of about 20°. This was of course most fagging work, and distressed the men very much. I started to the northward over land, and observed the coast to turn to the northward, sweeping into a deep bay. Discovered land to the westward, about twenty miles This land appears as if it joined Walker Inlet. The pack edge extends to the westward from this point. Saw a herd of six reindeer that N.W. 4 b.c. followed me wherever I went.

Angles taken one and a half miles N.E. of last encampment:

···	
10.45. P.M. O to left tangent west land 52° 5'	On march, 11 h.
Sun over west point of Wolley Bay.	Lunch, † h.
At 11.15 O to a hill 72 42	Encamped, 134 h.
	7 miles ; 4 direct.
At 11.45 O to Black spot 54 20	•
Black spot to Point Puzzle 33 41	
Point Puzzle to right tangent low point on with receding land in Wolley Bay 6 24	
Point Puzzle to west point of Wolley Bay 25 17	
Land 19th May 2 Rejoined sledge and found they had passed the	

Thursday, 12th May.—2. Rejoined sledge, and found they had passed the difficulties and were travelling along the land to N.E. Struck off the land N.W. 3 b.c. upon an uneven and deep floe to the westward. Found nineteen rivets broken in the sledge runners. 5.30. Encamped.

- NE. Point left West point of Wolley Bay - West.

THIRTY-FIFTH JOURNEY.

P.M. 7. Started, steering N.W. by W. Floe very old, with immense hummocks, followed edge of pack close round. The land ahead appears in low On march, 5 h. and disconnected patches, and at times looks quite close on account of the W.N.W. 5 miles. gloomy state of the atmosphere. The enormous hillocks about us have much the appearance of land, being of a deep blue colour. Observed the sledge had my recal signal up. Found Charles Nisbet was taken very ill with cramp in his stomach and violent retchings. Pitched, and prepared three days provisions for five men on small sledge. This appears to be the termination of the western land, and should it prove to be a number of low islands, as it now seems to be, I shall, I hope, be able to examine them with this sledge, and be able to steer to the northward afterwards, clear of the pack, which appears to be very heavy to the westward.

Friday, 13th May — Charles Nisbet in very great pain, and unable to Calm, b.c.m. keep anything on his stomach; gave him laudanum, warm tea, and applied warm water in bottles to his stomach.

THIRTY-SIXTH JOURNEY.

P.M. Nisbet this morning is much relieved, but very weak and suffering East, 1 b.c. from severe headache. Sh. Having packed small sledge with light travelling gear, started with four men and the dog, skirting the heavy pack to the westward. 10. On getting a good view from the top of a hummock. I found the land to the westward to be continuous, and connected with that left; the heavy pack thrown up on this side of it gave it the appearance

Journal of Lieutenant Mecham. of islands. It will therefore be necessary to go to it with large sledge. Took my day's provisions, and sent small sledge back, and started to the N.E.-ward to explore the bay, &c. in that direction.

Saturday, 14th May .- 2. 30. Landed, and ascended the highest hill, from which I observed that I was upon the west side of a large bay running in the direction of Walker Inlet. The mist and drift was too thick to enable me to gain a very satisfactory view. Shot four ptarmigan.

> 2 A.M Tent 5° to southward of sun's shadow, distance 7 miles. 1⊙ to Cairn Hill, on with bight in the Bay 39°36′ Cairn Hill to northward of Bay 54 19 to bottom of South Bay -- 78 10 South Bay to Point of Giant's Causeway - 29 38

Rambled over the hills to the N.W.-ward, and saw seven reindeer and The latter are here in very great numbers. On march, 12 hours; 25 miles, a great many ptarmigan. found several had dug holes to shelter themselves from the wind. is not much vegetation about the land, but that at the head of the bay seems more favourable for game. Followed the land to the N.W.-ward, and crossed several deep valleys with high snow banks. In one of these I found capital sheiter, where I lunched and intended to rest for a short time, but the wind and drift increased so much that I found it necessary to start direct for the tent. On reaching the floe I found it was blowing a strong gale with a blinding snow-drift. The travelling was heavy, and I was very tired, having lost the direction of the tent; these combined, made my position far from an enviable one. At 8, after searching in several directions, I found the tent. I was glad to hear Nisbet was very much better, so that we shall be able to proceed to-night.

THIRTY SEVENTH JOURNEY.

P.M. 8 Started with sail set, skirting the heaviest hummocks to the westward. The pack here is much older than any I have yet seen, the huge masses thrown up appearing through the drift like land. We should have found great difficulty in travelling over this ice, had we not been favoured with this wind, which carried us along at a good pace.

Sunday, 15th May.—Caught an occasional glimpse of the land ahead as we neared it. The pack close to the land appears to be younger, with less snow upon it, but there are several large masses of old ice either aground or else frozen in here. 6.45. Reached the beach and encamped.

THIRTY-EIGHTH JOURNEY.

P.M. 7. Started. Floc very soft and damp, everything covered with ice, as the snow had thawed during the day as it fell. Landed, and found some wood partly buried, about ninety feet above the ice. There is a considerable quantity about the slopes, and, from its position and appearance, I should think it must be wood that had grown here. Collected a shawl full for fuel, and a good piece with the bark on it for a specimen, also a small bottle of soil which is of a light-coloured sand with small stones. Went to a high hill inland, but found no wood upon it. The sledge proceeded along the land, where there was hardly room for it to pass inside the immense ridges of hummocks, which frequently obliged them to haul over the land, making the work very laborious. Midnight; hauled out upon a large hillocky floe, as the coast here sweeps into a bay, and the hummocks entirely block the passage.

Monday, 16th May. A.M. Observed two bears approaching from the pack. The crew all lay down while I and Tullett went on in hopes of obtaining one of them, which would now be acceptable both for meat and fuel, as, without game, our allowance does not half satisfy us. They both made off on our approach, following the land to the northward. Travelling very heavy, the ice being full of large holes and cracks covered with snow, which not only caused the runners to fall in, but the whole side of the sledge and baggage; this of course endangered the runners very much. The land gets gradually lower and in disconnected patches, making it difficult to trace the real beach.

Extremes of Land, S.W. $\frac{1}{2}$ W. and N.E. $\frac{1}{2}$ E. (Comp.) Mer. Alt. \bigcirc 66° 9′ 30″ = Lat. 75° 54′ 35″ N. Sun bore $\overline{N.79}^{\circ}$ E' = Variation 101 East.

Encamped, 114 h.

S.E. 8°c.q. Ther. + 5°.

S.E. 8 to 10 c.q. (drift.)

S.E. 7 c.q. Ther. + 10°. (drift.

On march, 124h. Lunch, ½ h. Encamped, 12 h.

West, 14 miles. Easterly, 5 c.m. (drift.)

S.E. 4 c.m.s. Ther. + 15°.

On march, 101 h. Encamped, 123 h. W.N.W. 31 miles; N.W. 31.

Calm, o.c.m.

South, 4 c.m. (drift.)

THIRTY-NINTH JOURNEY.

Observed the land apparently to terminate about 4½ miles further to the S.S.E. 6 c.
Ther. + 19°. Snow very deep, but sail 6.30. Started under sail. assisting very much. Wind increasing in heavy squalls. Walking fast on the deep snow very fagging. As we proceeded, gained an occasional glimpse of the land, which appears disconnected and of but small extent. I could observe On march, 3½ h. small knolls of earth above the snow along the pack edge. 10. Came to a Encamped, 21 h. point where the land turned abruptly to the eastward; walked on for some North, 54 miles. S.S.E. 8c.q.s. distance and found it continued to sweep round until it ran S.E. We appear to be among a number of small patches with the drift so heavy that I cannot make out the proper course to steer. Hauled the sledge under a large hummock and encamped.

Tuesday, 17th May.—A.M. Weather very thick, with S.E. gale and heavy

drift; unable to see in any direction.

FORTIETH JOURNEY.

P.M. Weather very thick; unable to see anything. Determined to steer S.S.E. 6 c.q.s. north in search of some land having a fair wind. S. Started over very bad Ther. +27°. ice, full of holes and cracks, from which I presume we are not far from the pack edge. Midnight; the weather cleared a little; found we were entirely surrounded by small patches of land. The weather was not sufficiently clear to see our way out; I therefore determined to steer N.W. b. N. over the land, E.S.E. 6 c.q.s. where I found travelling, although with a few undulations, better than the Ther. +25°. floe. I hope by this to reach the floe again.

Wednesday, 18th May.—12.30. Lunched. 1. Proceeded over the land. On march, 74 h. 3. 30. Came to some ridges and pressed-up pieces of ice, evident signs of Lunch, ½h. Encumped, 14 h. being near the beach. Wind very fresh from E.S.E., and unable to see N. by E. 3½ } 5 miles. 20 yards around. Not being able to ascertain what course to pursue, encamped.

Morning Observations (indifferent,—heavy drift).

11h. 8m. 8s. - 62° 58′ 45″ Mer. Alt. ⊙ 66° 47′ 00″ Sun N. 85° E.
9 10 - 63 2 45 Lat. - 76 3 15 N. Var. - 95° E.

10

FORTY-FIRST JOURNEY.

P.M. The snow to-day at starting bore great signs of thaw, being quite S.E. 7 c.q.
The Ther. + 26°. soft and wet, with one or two small pools round the sledge and tent. weather is clear enough to observe the pack to the westward, and although we are apparently on the floe, yet we are surrounded by small patches of On march, 4 h. land, which makes it almost impossible to mark down the exact shape of the Encamped, 21 h. coast. I am therefore endeavouring to put down the outer edge of these patches. Started at 6., following the trend of what appears the mainland, N.E. 3 } 64 miles which can only be distinguished by the slight undulations along the line of the horizon. This takes us nearly N.E. (true), snow falling heavily in very large flakes. The land appears to trend more to the castward, and the ice to be more resembling regular sea ice. Wind increased to a heavy Sounded every hour with the shovel to ascertain if we were on land or ice. At 10, crossed some high ridges of pressure and came to land which trended right round to the southward again. As we are travelling total ignorance of what we are passing. I encamped at 10.

S.E. 8 c.q.
Ther. +24°.
Very heavy snow, in large flakes. in total ignorance of what we are passing, I encamped at 10.

Thursday, 19th May.—A.M. Blowing a heavy gale all day, with heavy

snow and drift; unable to gain a view of our position.

FORTY-SECOND JOURNEY.

P.M. 7. Started, steering north (true). 7.30. Came to land and hauled South, 5 c.q.s. to the westward upon it. 10. Observed an apparent gap in it bearing N.N.E. (comp.) in the direction of where I thought the land was turning to the castward during last journey. Here we are certainly upon ice, but with patches of land showing in every direction, making our position most puzzling, and causing us to lose very much time. Our difficulties are also increased by the absence of the sun, and with very thick weather. soil is here composed entirely of white sea sand with small black stones, as if it had been driven up by the pack.

Friday, 20th May.—A.M. 12:30. Observed the main pack edge; steered Encamped, 124 h. out N.W. towards it. 2.30. Lunched, and proceeded through innumerable

On march, 93 h.

N.N.W. 3 } W. 7¼ - } 12¾ miles. S.W. 2¼ - }

S.W. 4. c.m.

S.S.W. 5 cq.x. Ther. + 25°.

On march, 11½ hours. Lunch, ¼ h. Encamped, 13 h.

N. † W., 13 miles. Wind, S.E. by E. (comp.) 8 c.q.s.

West, 8 c.qs.. Ther. + 20?.

On march, 9½ h. Lunch, ½ h. Encamped, 13½ h. N.E. by E. 14½ miles.

W. by S. 8 c.q. Ther. +15°.

Variable from northward to westward, 4 c.q.s. Ther. +20°.

Building cairn, 1 hour, On march, 10 h, Lunch, ½ h, Encamped, 13.

Calm. o.b.c.

N.W. 2 bc.

On march, 10 hours. Lunch, ½ h. Encamped, 13½ h.

 $\begin{bmatrix} N.E. & 6\frac{1}{2} \\ N.W. & 5 \end{bmatrix}$ 11½ miles.

North, 5 c.q.

N.N.E. 5 c.q.s. Ther. + 15°.

On march, 7½ h. Lunch, ½ h. Encamped, 15¾ h.

N.N.E. 93 h.

1

small heaps of gravel. 5. The weather cleared a little, and I observed we were at the outer edge of these small patches, with the pack about 4 miles off. The land here runs to the N.N.W., in which direction I can see some very large masses of pressure showing over the extreme point. I shall now endeavour to keep in sight of the pack, as I see it that is the only way of following this extraordinary low and disconnected coast.

FORTY-THIRD JOURNEY.

P.M. 6. Started with sail set, steering about N. b. W. between the pack edge and the outer line of small knolls. Travelling deep, but the sail assisting. Midnight; altered course across the patches for the heavy masses of pressure. It appears as if the coast turns more to the eastward about them.

Saturday, 21st Man.—A.v. 2. Lunched. 2.30. Proceeded between the patches of land; the ice here is full of holes and cracks. Wind increasing with very heavy drift, encamped at 6 close to the large hummocks, from which the land evidently trends more to the eastward.

FORTY-FOURTH JOURNEY.

P.M. 7. Started, steering by the sail about N.W. (comp.) Drift prevents our seeing anything around us. I have remarked lately that the heavy clouds hang over the pack, and a bright snow blink over the land. I therefore steered for the meeting point of the two, sail assisting us very much. Midnight; observed a mass of heavy pressure to the westward.

Sunday 22d May. A.M. 2. Came to some very large and old hummocks close upon the beach. On the weather clearing a little, found that we were making a very good course along the land. 4.30. Came to the end of the range and became entangled amongst old grounded hummocks. 5. Encamped. Blowing a hard gale; a point ahead bearing N.W. 1 N.

FORTY-FIFTH JOURNEY.

6.30. Started, steering N.W. for a point of land. Found it to be slightly elevated above the rest. Built cairns and erected a bamboo. Deposited records stating the direction I had come from, also a chart containing discoveries. I could from here observe the land turn more to the eastward, and the pack continuing to the N.N.E. 10.30. Proceeded, steering N. b. W. ½ W. Travelling deep, snow falling heavily in beautiful crystal forms. Floe full of large cracks.

Monday, 23d May.—A.M. 2.30. Lunched; continued on the same course, supposing that we can follow the land by it. 6. Encamped. Sun came out for the first time since the 13th. I could now observe the land sweeping round ahead of us to the N.E.-ward.

FORTY-SIXTH JOURNEY.

Beautiful evening. 7. Started, steering for the extreme land seen. 10.30. From a small knoll I found that the land swept round to the N.W.-ward, and that we were at the bottom of a deep bight. The land is of the same character, closely lined with immense hummocks. 11. The weather again clouded over and became very misty. Hauled out S.W. b. S. (comp.) So completely are we embayed that only 3 points of the horizon can be seen clear of land.

Tuesday, 24th May.—Passed the skeleton of a whale laying on the ice not very much decayed. 3.30. Record Hill S.E. by E. 1 E. (comp.); altered course to W. b. N. (comp.) through innumerable patches. 5.30. Weather very thick, with strong northerly wind. This being Her Majesty's birthday we all drank her health in an extra half gill of rum.

FORTY-SEVENTH JOURNEY.

P.M. 7. Started, steering N.W. (comp.) It appears quite a lottery whether we steer the correct course or not, as the weather continues thick, and there is no perceptible difference between the land and the floe. Travelling most dreary and monotonous. The whole surface presents one wilderness of snow, being only broken by the heavy pack edge to the westward.

Wednesday, 25th May.—A.M. Lunched. 12.30. Proceeded. 3. Observed the land a little higher to the northward of us, appearing like an island.

Encamped, and packed small sledge with four days' provisions for 5 men. I find my travelling compass has become so sluggish that I can place little North, 5 cq. or no dependence on it. I have, therefore, replaced it with the spare Ther. +9 needle, which I find to work quite lively. Not having procured any game since the 12th have been for some time on our bare allowance, which we find goes a very short way towards satisfying our appetites, and have now become perfectly ravenous. The dog (Buffer) is obliged to content himself with licking the pannikins, and certainly does not get fat on it.

FORTY-EIGHTH JOURNEY.

Blowing hard all day with drift, weather looking very threatening. N.W. 4 b.c. Transferred traps from small to large sledge, leaving all the remaining gear, Then. + 20°. &c. lashed up in the boat with shears and flag erected as a mark. Our weight was now about 65 lbs. per man. Floe deep, but slightly improved by last night's breeze; steered for the only pieces of land visible. From the top of it I could observe that the coast continued to the N.E., and its character the same. A line of small patches indicates the edge of it, which cannot be seen more than 500 yards distant from it. The pack here Nothing can be seen to the westward but closes in with the beach. continuous pack without the smallest piece of floc. It appears ice of all on march, 114 h. ages driven up into one confused heap. To the E.S.E. (true) I observed Encamped, 13 h.

rather higher land, which appears to terminate in that bearing.

Thursday, 26th May.—A.M. 3. Lunched. Observed point left 5° to the left of sun's shadow. Passed occasional masses of pressure with very large tidal cracks. We have to-day travelled at a good walking pace. This mode NE 184 miles. of proceeding I certainly prefer to the small sledge, as I am sure longer journeys can be performed with less fatigue to the men. The small sledge may certainly be made of very great use when the remaining crew are employed searching some other part of the coast. As a proof that we travelled with as small a quantity of traps as possible, when encamped we were obliged to fill the sledge with snow to hold the tent by. The men to-day are very much fagged, and are all snoring before supper is ready.

North extreme of pack

Point left - - -- W.N.W. - E. by S. Compass. Point left -Morning Observations. h. m. s. h. m. s. - 7 56 22 -7 46 41 --- 46 47 45 -– N 14 W. 59 30 57 35 " 14 " " 15 " 48 18 47 8 39 58 40 59 30 49 45 ,, 12 ,, 20 45 51 30 8 00 00 30 15 Error Sext. 2' 7" Second altitude. 48 30 45 Ther. $+20^{\circ}$ 1 53 Mer. altitude ⊙ (Indiff.)

67° 58′ 00″ Strong wind and drift (results.)

Lat. 77° 00′ 00″ N.

Long. 121 5 45 W. Variation, 1

Variation, 114° 26' E.

FORTY-NINTH JOURNEY.

7. Started, leaving the tent pitched. Walked along the pack edge to the N.E.-ward. Land of the same character as far as can be seen, but rather N.W. 5 eqs. more distinct. Midnight; struck off into the pack to gain a view from the highest hummocks, as the weather suddenly cleared to the northward and On march, 9 h. Lunch, \frac{1}{2} h. westward.

Encamped, 20 h.

Friday, 27th May.—A.M. The pack here is much heavier than any yet seen, being almost entirely composed of very old broken up floes. Over the land to the N.E.-ward I could see some immense pieces apparently driven s.w. 11 22 miles. npon the beach. 1. Lunched under the lee of a hummock, and commenced my return to the tent.

Wind and drift increasing very much, with every appearance of a heavy Ther. + 10°. le. 4. Arrived at the tent gale. 4. Arrived at the tent.

FIFTIETH JOURNEY.

P.M. A furious gale has been blowing all day, with so much drift that we certainly could not see 10 yards from the tent. This is the heaviest 3 U 3

On march, 54 h. Encamped, 124 h.

5.W. 101 miles.

North, 8 c.q.s. Ther. +22?

N.N.W. 8 b.c. Ther. + 20°.

On march, 124 h. Lunch, 4 h. Encauped, 12. S.S.W. 84 South 15 234 miles

North, 5 b c.q Light drift,

N.N.W 6 b c.q Ther. + 20

On march, 12 h, Lunch, 4h. Encamped 12 h South, 17 miles

N.W. 7 e.q.s. Ther. + 20°.

M.N.W. & c.q.s (heavy drift)

I have witnessed since the winter. Unable to get under weigh Tried to get mer. alt., but got smothered in drift.

Saturday, 28th May.—A.M. Weather moderated a little. It was now necessary that I should determine upon my future proceedings, as I had but nine days' provisions remaining, and am 150 miles from my last depôt. Had the country been at all favourable for game I should certainly persevere to the N E. for another day or two, but that not being the case, particularly as these northerly winds have set in with the change of moon, determined to steer across the land to the southward. Trusting that my supposed longitude is relatively correct, I shall endeavour to make the coast a little to the westward of Wolley Bay, by which I may escape the high and steep land seen in the vicinity of Walker Inlet. On reaching my depôt I shall follow the S.E. shore of this land to the northward, by which I think it possible that I may round the north end of this land. 1. Pro ceeded under sail to the S.W. steering for Point Weatherall, and encamped off it at 6 A.M.

FIFTY-FIRST JOURNEY.

P.M. Erected cairns, and deposited records and charts, &c. containing all the information about my past and future proceedings; also the new coast line discovered. 6.30. Started upon the old track for the baggage left on the 25th. Wind strong, but weather fine and clear. 11.30. Arrived at the baggage, dug it out and packed the sledge.

Sunday, 29th May.—v.m. Midnight; started under sail, steering E.N.E. (compass). The sky during the morning was covered with most remarkable clouds shooting up from the N.W. and S.E., the former bright and fleecy and the latter dark and heavy. For some time it was doubtful which would gain the mastery, but as the morning advanced the northerly wind freshened and appearances were greatly in favour of its lasting for a few days. Travelling over the land, but with no appearances of it except occasional patches of soil. 6. Encamped.

Mer. Alt. ⊙ 69° 58° 0° Lat. 76° 29′ 45 Var. 110°

FIFTY-SECOND JOURNEY.

P.M. Started 6, steering E.N.E. (compass); fresh breezeand clear weather. Sledge running on with the sail, keeping us at a brisk walk. As we proceed south the land becomes gradually more undulating, and on their south sides perfectly bare of snow. The soil is without any vestige of vegetation. Midnight; came suddenly to a very steep ravine running east and west; eased the sledge down and followed its course to the southward. The land is here very much cut up by ravines and deep gullies branching off in several directions; we were obliged to ease the sledge down the steep banks, the sail assisting very much in ascending again. Had we not this favourable wind we should find a considerable difficulty in travelling across such an uneven country.

Monday, 30th May.— A.M. Wind increased to a gale, with drift so heavy that we could see no distance ahead. Found it was the best plan to make a straight course, and take the ravines as we met them. Sledge running at a rapid pace, obliging us occasionally to heave to and gain breath. Land very bare of snow. Passed occasionally large boulders of sandstone.

FIFTY-THIRD JOURNEY.

e.u. Blowing a hard gale all day. 6.30. Started before the wind skirting a range of high hills, by following a ravine. Travelling very difficult, on account of heavy drift, and the numerous gullies and ravines. Sky clearing to the northward. Went to a high hill to gain a view; found a few traces of reindeer, also some pieces of wood exactly of the same kind and species as that found at Cape Manning: finding it in this position confirms my idea of its having grown in this land. Our prospects were not cheering from this position, for through the mist I could see nothing but high land all around me. About two miles further on, I gained a view from a most commanding position, from which I observed we were not far from the ice which must be near Walker Inlet. The ice in the direction of Cape Manning was seen, also a remarkable table hill to the castward.

At 11.40 P.M. O to Table Hill, 95° 30', struck into a steep-sided ravine On march, 111 h which appears to lead to the ice. Midnight; gale freshened up again, with Lunch. & h Encamped 124 b.

very heavy drift.

Tuesday, 31st May -1. Discovered buried in the east bank of the ravine, and protruding about eight feet, a tree of considerable size. During the afternoon I found several others much similar; circumference of first and second tree four feet; diameter of one, two feet ten inches. From the perfect state of the bark and its position, so far from the sea, leaves, I N.W. 8 e.q.s. think, but little doubt of its having grown in the country. Sawed one in halves; it appears very close grained and immensely heavy, so that we could carry but very little of it. This may probably arise from its being so saturated with frost. 6. Arrived at the floe and encamped. N.N.W. 8 e.q.s. Drift very heavy, which is most annoying, as I must ascertain whether this deep gap in the land is a channel or inlet.

FIFTY-FOURTH JOURNEY.

Unable to gain any view during the day, packed sledge with four days' provisions, and lashed up remaining gear in the boat. 7. Started N.N.W. 8 e.q.s. to explore the head of the inlet in hopes of its clearing. Floe very uneven, and deep with snow. 9. Weather cleared a little; observed the land extending right round the head of the inlet.

Compass bearings Point Rogers - - N.E. ½ N. Cairn Hill - - - N. b. E. ½ E. Point Hillock - - E N. ½ E. West Point Inlet - N.E. b. E East ditto - - N.E. \(\frac{1}{2}\) N. Flag - - - S.E. b. E.

Observed a very remarkable pinnacle of rock to the S.E.-ward, the same as seen from the westward of Wolley Bay, and then thought to be a cairn in the bay. 10. Being certain that we were at the head of the inlet, turned again for the last encampment. Midnight; arrived at the gear, and packed the sledge. Started down the western shore of the inlet, went up the hills

to the S.W.-ward to explore and look for game.

**Calin, o.e.m.*

**Calin, o.e.m.* dangerous to cross, as the snow banks occasionally give way suddenly. While in chase of a wounded deer, I found myself on the brink of one of these banks, and before I had time to turn the whole fell down with a loud report, almost filling up the bottom of the ravine. The snow there was Calm. o.c. fortunately for me very soft, as I fell about 30 feet. After a very long and fatiguing chase, the reindeer escaped, although he was wounded right through the head. While walking down to the sledge, I was startled by a noise close to me, and on turning found a fawn running close after me. The poor brute soon fell a victim to his curiosity. 6.30. Returned to sledge and encamped. Found the crew had been so fortunate as to procure a N.N.W. 5 c.q.s. meal of ptarmigan during my absence. This was to us an a most welcome Ther. + 19°. treat, as we have been upon the bare allowance for the last three weeks, which has not only kept us in a most unpleasant state of hunger, but has worked materially on the appearances of the men, who now are a good deal pulled down by their late exertions. It is to me very evident that, without occasional supplies of game, a long journey would be a very

و معلا معمد فريو يا يُؤيِّر السَّمِيُّ عن المعمل المعالم الم

doubtful experiment.

Mer. Alt. © 71° 44′ 00″ Lat. 76° 02′ 10″ N. Sun N. 65° E.

East Point Inlet to Point Rogers - - - 63 - 103 10 to N.E. corner Bight Point Rogers to last encampment -92 51 - 109 5 to Point Hillock to N.E. corner Bight -71 6 10 12.30 to east l'oint Inlet - 37 31 Point Rogers to next point south of it 28 30 to second ditto ditto to east Point Inlet -The land from Point Rogers up the Bight west, N.N.E. (comp.)

FIFTY-FIFTH JOURNEY.

Heard several avalanches of snow during the day. 7. Sent crew for the S.W. 5 c.q.s. deer. Went up the land and found it to be only a mile across to Wolley Bay. Ther. -24.

The contract of the contract of

On march, 7 h. Lunch, ½ h. Encamped, 13½ h. S.E. 5½ miles. 8. Weather came on very thick. 10. Started down the inlet, steering N.E. by N. ½ N. The land trends N.E. ½ E. Snow very damp and heavy.

Thursday, 2d June.—A.M. 2. Lunched; observed a gap in the land which almost makes an island of the southern part of the western land. There seems to be only a very narrow neck between us and Wolley Bay.

At 2 AM. S.E. & S. 6' from last encampment.

East Point Inlet to top of Range Bay - - - 60° 28'

to Point south of Point Rogers - 94 30 First Point south of Point Rogers to Point Rogers 33 45

to East Hill - 41 27

to Point Hillock 81 40 Gap - - - 108 20

Point Hillock to Gap - - - 108 20 2.30. Proceeded. Wind increasing, with snow and sleet. 5.30. Encamped.

FIFTY-SIXTH JOURNEY.

P.M. Great arguments in the tent respecting our whereabouts. This overland trip has fairly puzzled them. Weather quite oppressive, light rain falling. Went to the land, found it very bare of snow, and well covered with vegetation. Went to the cairn and noted my return from the northward, with particulars of cruise, and my future plan of proceedings. Shot two ptarmigan, and observed a flock of phalarope.

Friday, June 3d.—2. Returned to the sledge and lunched. Went after a seal laying at its hole, but fell though another hole, which frightened it away. Rambled along the top of the hills, and met the sledges about a

quarter of a mile from the depot. Very hot.

Morning Observations. h. m. s. h. m. s. - N. 12 7 12 30 --- 45 18 30 --- 7 24 40 --N. 11 20 W. N. 14 30 W. 25 20 5] 45 17 10 26 20 46 2 30 18 35 11 15 N. 14 27 10 19 35 27 55 N. 13 30 W. 20 39 17 45 N. 12 30 W. 28 35 29 26 N. 15 20 W

Second Altitude O.

h. m. s 7 31 12 — 47 36 45 — On 34·00 33 42 54 00 Off 30·00 35 15 48 5 00 4

At 7.50. P.M. ①] to Point Ptarmigan - 130° 40'

Point Ptarmigan to Bottom Bay - - 63 38 to end of range - 113 34

Range of hill to S.W. point - - 112 34

FIFTY-SEVENTH JOURNEY.

P.M. 6.3°. Sent small sledge for depôt. All the crew took to wearing their canvas boots and south-westers. Some of the party have worn a single pair of mocassins up to this time. S.30. Started for the east point of the bay, went along the land exploring and looking for game; it is now quite bare of snow, and about here is thickly covered with moss, affording excellent feeding for animals. Heard a low hollow call frequently during the day, which I suppose to be the snowy owl. Observed a fine full grown buck, which I succeeded in shooting after a very long hunt. The shot started a doe close by. She made off, leaving a young fawn about 12 hours old. Stopped and skinned our prize, which was in excellent condition. Buffer made an extraordinary meal. Made a bed for the young one out of the buck's hide.

Saturday, June 4th.—a.m. 2. Lunched; went along land, leaving the sledge to follow along the beach. Travelling very difficult and slippery, among large blue hillocks of ice. Observed the north extreme of Eglington. On the weather clearing, gained a good view of opposite land, but the hills intercepted the view to the N.E.-ward. About Cape Hay, the small ridges of moss and bright colour of the pasture makes the scenery quite pleasant, after journeying so long on snowy and uninteresting beaches. To the northward I could see a range of large old hummocks, about eight miles distant. 6.30. Encamped.

S.W. 6 c.q.s.

West, 2 c.m.s. Ther. + 26°.

On march, 10½ hours. Lunch, ¼ h. Encamped, 12½ h. 9½ miles.

Calm, b.c. Ther. + 32°.

Calm. b.c.

On march, 8 h.
Lunch, ½ h.
Encamped, 12½ h.
Skinning deer, 1 h.
Bringing depot, 1½ h.

E. by N.94 miles.

Journal of Morning Observations. Lieutenant Mecham. h. m. s. 7 46 S 47 26 - 49 52 30 50 1 45 48 35 N.N.E. - 7 b.cq. 9.00Lost thermometer. 49 48 18 00 51 28 30 30 45 45 53 38 51 3 45 56 -5 8 | 12 | 116 52 |O to stone. Second Altitude, Compass S. 38 W. 8 4 7 ____ 52 1 00 At 4.30, AM O| to Cape Nares -- 94° 11′ Cape Nares to south extreme of Eglington 90 00 25 00 North extreme to right tangent, Round Island Buck Point to Cape Nares S2 17

FIFTY-EIGHTH JOURNEY.

P.M. Found I had lost my thermometer. 7. After doing good justice to about 15 lbs. of venison we packed the sledge, erected a cairn, and deposited records, noting our past and future proceedings, also the Calm, be character of the country for game, &c. Steering N.E. & N. for the right tangent of a remarkable peninsula which divides the bay, looking like an island in it. Went round the land and struck off to get a view from the south point of Carter Bay. Ascended after some difficulty on the western face, where I observed the track of a deer down the The side of the slope consists of large stones filled in steepest part. with hard frozen snow. The top is flat, but with very large boulders and stones in all directions.

At 11.30 P.M. 10 to a Ravine S9° 9' Ravine to Cape Hay - Cape Hay to Cape Nares 55 00 47 28 to Martello Head 54 2 On march, 101 h. to Sugar Loaf Martello Head to N. extreme Eglington Lunch, + h. 97 9 Encamped, 121 h. Sugar Loaf to E. extreme N. land 78 13 Building cairn, th. 97 26 to Point Manson on with Point Dames N.E. 1 N. 12 miles. Point Dames to summit high hill inland - -30 19 to Table Hill seen on May 31st. 47 00 At 11 P.M. O to north extreme Eglington 81 40 Point Dames to top of bay - At 11.25 P.M. O to Point Manson 19 30 48 20 Calm, b.c.

From this position I obtained a beautiful view of all the land. opposite has the appearance of an island. The land I am on is a remarkable mass about 200 feet high only joined to the main by a very narrow neck about 100 yards across, forming 2 deep bays between Cape Hay and Point Dames. Beyond Point Dames the land sweeps into another deep There are also some remarkable hills north of my position, which from their shape give the land the appearance of turning more to the westward. Walked round Carter Bay to Point Dames, from which I observed high land over the north point of Eglington, which appears as if part of Melville Island.

Sunday, 5th June. 3.15. Rejoined the sledge and lunched; shot several ptarmigan during the day. Wind freshened up from the S.W.; made S.W. 5 b.e.q. sail. 6. 30. Encamped; observed two small inlets at the head of Mould Bay, and a very steep ravine in the west corner of it.

FIFTY-NINTH JOURNEY.

P.M. 7.30. Started, steering across the bay for Point Manson; wind very s.w. 2 to 8 e.q.s. squally from South to N.W. At 9.30 N.E. J. N. 31 miles from camp

At 3.50 N.E. & N. 3& mues from camp.		
Point Manson to Dingy Head	-	53° 15′
To opposite point of a gap	-	13 31
To next point	-	21 15
To opposite point second gap	-	27 41
To Black Comb Head	~	36 45
To top of bay	-	49 35
To Snow Bunting Point	-	60 55
To Point Dames		120 00

Shade of Sun over centre of first gap.

Landed on Point Manson, and obtained a good view of the land. III.

S.W. 2 to 8 b.c.q., with heavy drift.

Monday, 6th June.

12.12 App. Time. 10 to extreme of north land	-	59° 53'
to distant point of Eglington	-	79 30
to distant north extreme -	_	80 25
Extreme of this land to point beyond this -	_	121 30
At 12.20 ⊙ to hill	-	01 20
Hill to Point Dames	_	50 35
Point Dames to Point Callaghan	_	69 20

On march, 11 hours, Lunch, ½ h. Encauped, 12 h.

N.N.E. 10 miles.

Calm.

Calm. p.c.

Great refraction.

This land turns more to the northward beyond Point Manson with a continuation of bays. Walked on to a hill to examine land beyond. Wind increased suddenly to a gale, with heavy snow-drift. Shot 6 ptarmigan, and saw a flock of phalarope. Found Ely's wire cartridge very effective to day during the strong wind. The land to the northward appears to be separated either by a deep inlet or channel. Observed the north point of Melville Island showing to the N.-ward of Eglington Island. 3. Returned to sledge and encamped; snow deep and heavy. Sun very hot. 6.30. Encamped. Saw a fox.

Morning Observations.

	MINIMALIE .	0.0961 / 4f0101157	
h m. s.	0 1 11		
7 47 48	50 48 00	7 56 15	N. 1s W.
49 15	57 30	57 37	16
50 45	51 9 30	58 33	16
52 18	20 00	59 18	17
53 41	29 00	59 43	17
~			

Second Altitude. Error Sextant 2'

8 1 55 52 58 00

⊙l to point left 8h. 3m. 55s. 104° 50′ 00″

Next Altitude O

8h. 12m. 28s. 53° 42′ 30″

Point left	t to right tangent Eglington -	-	_	42° 24°
٠,	to right tangent gap in Eglington	-	_	65 33
,,	to left do.	-	_	74 22
••	to right tangent 2nd gap	-	_	87 53
٠,	to left do	-	-	91 50
:,	to north extreme from floe -	-	-	95 37
North ex	treme to east point beyond us -	-	~	90 19
Point bey	roud to top of bay	-	-	28 38
• •	to bay abreast -	-	-	97 15

Indifferent Mer. Alt. O. 72° 32′ 00″ Lat. N

Noon. Observed point beyond to east extreme north land, 38.00, shown up by refraction.

SIXTIETH JOURNEY.

Variable, 1 o c.

On march, 9 hours. Lunch, ½ h. Encamped, 14 h. Depositing records, ½ h.

E. by S. 10 miles.

P.M. Examined our remaining provisions; find we have ten days of everything, and some extra tea and sugar. 6.30. Started across the bay, leaving the sledge to follow me as far as the opposite point, there to prepare small sledge with ten day's provisions for three men and the dog, and await my return to them. As the land beyond me appears to turn to the westward either in a hight or channel, I consider it will be my best plan to send the sledge to the east point of the land seen to the north-eastward, and there await my arrival, whilst I proceed with small sledge round the land to the westward and overtake them. From the appearances of the land on my return to them, I shall arrange the remainder of my explorations. 7.30. Observed a mound having something the appearance of a cairn upon the south side of the bay. Walked in to examine it, and soon came upon sledge tracks. On examination, found it contained a record from Commander M'Clintock, saying that he had visited this from the northward. I am now rather puzzled to know how he arrived here. The land to the northward may perhaps be a part of Melville Island, in which case the opening to the westward must be a channel, or else he has come here by the south shore of the north land. I am inclined to the latter supposition, in which case it is useless my proceeding further in this direction; I shall therefore proceed to what appears the north point of opposite land, and be guided in my future proceedings by Commander M Clintock's notice there. I am greatly vexed by being stopped short in this interesting part of my journey.

North, 2 c.m.f.

Noted my proceedings upon a record and deposited it in the same cairn. Started, steering E. by S. (true.) Weather very foggy; crossed several ranges of old hillocks, appearing at a short distance from them very much fike the land.

Journal of Lieutenant Mecham.

Tuesday, 7th June.—2. Lunched, 10 to point left, 94° 12'. The hillocks about here are immensely high and very old. Observed a beautiful N.W. 2 cm.f. Unable to distinguish the extreme of land ahead, as it becomes very low.

Mer. Alt. 72° 54′ 15" = Lat. 76° 8′ 16" N. φ N. 60 E. Var. 120° E.

SIXTY-FIRST JOURNEY

Weather very clear except to the eastward, where a heavy fog overhangs Calm, b.c. the horizon. This is the first bright day we have had since 1st May.

		•				•
		to right tangent !	Eglington		77°	55
Ri	ight tangent to	Turret Hill -	-	-	11	58
$\mathbf{T}v$	irret Hill to les	t tangent seen (ve	ery low)		94	60
Left tang	ent Eglington	to right tangent I	North Lar	ıd -	36	42
,,	,,	to left tangent	do.		82	55
;,	,•	to lowp. beyond l	Point Disa	ppointn	ent98	57
"	27	to Point Disappe	intment		109	00
Point Di	isappointment	to hill in Cairn		-	33	.5
••	,,	to M'Clintock's	Cairn -	-	58	25
٠,	••	to Point Manson	.		87	45
••	37	to Cape Hay	-	-	111	22
Cape Hay	y to right tang	ent Eglington -	-	-	34	11
Left tang	ent Eglington	to mark steering	for -	-	7	26

7. Started, steering about cast (true). The horizon has not the same appearance for \(\frac{1}{2} \) of an hour together. I am quite puzzled to make out the land ahead. It occasionally appears as if joined to northern land. Calm, b.c. Crossed some immense ranges of hillocks and came to a much smoother and apparently younger floc. Midnight, the fog lifted suddenly, disclosing to our view very high land quite white with snow. It appeared as if within a few miles of us, but now there can be no doubt but that it is the N.W.-estern part of Melville Island.

Wednesday, 8th June. - Went on to the land, leaving the sledge to travel to On march, 104 hours. the extreme north point. On landing found I was on a small island about Encamped, 15 h. 500 yards from the main. Crossed over to it. The land is here of a very remarkable character, principally of a red and brown mud, much worn away by the action of the water, &c. There are several remarkable looking walls of mud, exactly resembling the side of a ruined house or hut, but on examination were found to be masses of worn away frozen mud. Found East, 14 miles. occasional traces of musk oxen, although the land is perfectly barren. Observed also several pools of considerable size in which there were several flocks of brent geese. The snow has quite disappeared from this part of the land, but Melville Island appears as wintry as when last seen. h. m. s. 6. Returned to the sledge and encamped on the extreme north point. 7 43 22 The crew reported having crossed a heavy ridge of hillocks running to the 45 45 N.W.-ward, also the tracks of a sledge. There appears to be a con-48 25 49 54 siderable rise and fall of tide, as I had some difficulty in landing, owing to the breadth of the tidal cracks and the overflow of water about them. S.W. 5 c.m.q. The land to the north appears to turn sharp to the northward and Melville Island to the eastward. Distant land can be seen to the northward of the nearest extreme point.

28 39 48

Morning Observations

morning Coservations.		
At 6. 45 ⊙ to a patch	~	89° 37′
Patch back to Black-striped Head (Melville) -	-	68 46
At 7. O to right tangent North Land	-	67 57
Black-striped Head to Spotted Point	-	18 50
,. to Nd. near extreme (Melville)	-	39 19
" to distant extreme (do.)	-	51 14
,, to right tangent North Land -	-	82 15
Right tangent to left tangent North Land -	-	49 34
" to right tangent of land left -	-	72 50
" to black hill in Cairn Bay -	-	98 33
" to M'Clintock's Cairn	-	106 8
3 X 2		

SIXTY-SECOND JOURNEY.

West, 4 e.g.s.

Examining cairn, 1 hour. On march, 8h. Lunch, & h. Encamped, 124.

S.S.W. 12 miles.

W.X.W. 4 c.q.s.

Blowing hard all day from S.W.-ward. We all overslept ourselves. Built cairns and deposited records. 9. Started, steering along the land to the E.S.E.-ward. Observed sledge tracks and cairn, which proved to be Commander M'Clintock's with record dated May 28th. Left a record noting my visit, and proceeded to the southward, as the opposite coast has already been examined.

Thursday, 9th June.—A.M. Travelling very good. Floe apparently not very old. Walked along the land and found several very large ponds, although the land about here is deeply covered with snow. The hills above the low land are very remarkably marked. They consist of different colored mud running in veins, much resembling in appearance geological drawings representing sections of different strata. 6.15. Encamped. Could not gain a good view of Melville Island owing to the heavy clouds and mist.

```
- 105° 40′
At 6.50. A.M., O to left tangent this land
   Left taugent to South Point Bay -
                                              - 87 35
               to North
                                               - 103 7
North Point Bay to left tangent. Melville
                                               - 50 30
                   Light rain falling.
```

SIXTY-THIRD JOURNEY.

7. Started under sail at a brisk walk, weather looking very black and threatening; unable to see the opposite land. Coast continues very low and deep with snow. Midnight; came to a long low spit running out. Hauled outside of it, as the snow is very deep.

Friday, 10th June.—Weather as before. 4. Encamped.

```
Observed Mer. Alt. © 74° 4′ 45" = 75° 47′ lat. N.
                                          - - 103° 24′
At 12.10. O to north point, north bight
                                                   2 23
North bight to Appointment entrance -
                                                  14 57
           to Black-striped Bluff
Black-striped Head to north extreme
                                                  15 31
                                               - 38 38
            to north extreme this land (low)
                                               - 108 13
            to patch on land abreast - -
Patch to Castle Head over and inside extreme pro t - 90 49
                                                  22 37
Castle Head to south extreme this land -
                                         -
            to low extreme
                                                  28 45
            to S.W. Point Melville
                                                  52 26
                                                   2 16
S.W. Cape to Haycock Bluff -
            to Point Kelly
                                                  13 18
            to North Point Bay - to N.W. Point - -
                                                  28 46
                                                   67 27
            to south point, second bay -
                                                  83 16
```

SIXTY-FOURTH JOURNEY.

6.30. Started to the castward for Melville Island. Weather looking very threatening. As the weather cleared saw the high snow-capped hills seen while crossing to the southward. The whole of the land of Melville Island in sight is high and steep, with several very remarkable hills towards the northern extreme. 10.30. Observed northern extreme shut in by land

about Black-striped Head bearing W. b. N. J. N. Saturday, 11th June.—A.M. 2. Observed an object much resembling a cairn at the entrance of a deep inlet. Walked on to the land and found it to be one of Commander M'Clintock's, date May Sth, stating he had been down to 75° 25' N. 8.15. Sledge arrived. Encamped. The bay

apparently runs up about eight or nine miles.

Mer. alt., ⊙ 74° 12′ 15″ = Lat. 75° 48′ 23″ N. ϕ N. 64 E. Morning Observations.

lı. m. s.		
9 15 20	61° 46′ 45″	
17 52	62 3 00	Variation, 116 E.
19 19	12 00	
21 4	23 00	Error sext. 2' 22"
22 32	31 00	
24 2	41 15	
25 16	47 15	

N.W. 5 c.q.r.

On march, 8; hours. Encamped, 141 h.

S.W. 12 miles.

North, 4 c.q.s.

On march, 13} hours. Lunch, ½ h. Encamped, 13½ h. F. ½ N. 17½ railes.

Calm, b.c.

Bearing from Sun	,	n			
First point beyond this on with hill a	S. 94	24 E.			
Extreme hight at south end of inlet	-	-	-		21
opposite point -				102	38
Extreme to high conical hili -	-	-	-	21	34
to opposite point of entrance	•	-	-	60	50
to extreme of land	-	•	-	68	32

Journal of Lieutenant Mecham.

SIXTY-FIFTH JOURNEY.

P.M. Weather very hot, almost impossible to lay in the tent, still very little Calm, o.c. thaw has taken place. Built up the cairn again and deposited a record in it with his. Could not see the land at the N.E. corner of the bay. 10.30. Started along the land to the southward and westward. Went over the hills, but was soon obliged to descend, owing to the deep ravines and steep cliffs.

Sunday, 12th June.—Went to examine something which resembled a ruined hut, found it to be only natural formation of the soil and rock. The land about here is rather remarkable, rising in a series of terraces and with several rows of buttresses and pinnacles, formed by the decay of the soil and stones. The lemmings are very numerous about here, and appear to form a staple article of food for the burgomasters, who frequently pounce down and carry them up to their resting places on the rocks. At 2.15. o on with land passed astern, the land running about S.W. b. S. 6. Encamped. Glare very great. Charles Nisbet complains of great pain On march, 74 hours. in his right eye; supposing it to be caused by the glare, treated it as Encamped, 12 h. for snow-blindness.

71° 25′ At 6.55 Of to N. head rounded to-day 12 34 Headland to north extreme Mer. Alt. O 74° 31′ 45" = Lat. 75° 42′ N.

S.W. by S. 74 miles.

Exceedingly hot all day; able to sleep on the sail outside the tent. Constant noise of the stones rolling down the cliffs, and the screeching Ca.m. b.c. of the burgomasters. Shot three ptarmigan.

SIXTY-SIXTH JOURNEY.

P.M. Travelling oppressively hot under the steep black cliffs. Men drag- calm, b.c. ging in their flannels. Large stones rolling down in all directions. At 6.55 opened a headland to S.W-ward bearing by the sun 10 88° 26'. Passed a great number of lemmings on the floe, which were frequently carried up by the burgomasters. Passed the skin of a reindeer; also On march, 10 hours, observed two scals at their holes. Land rises here at about an angle Encamped, 15 h. of 40° from the ice, and is principally formed by débris with pinnacles of 8. by W. 133 miles. decayed rocks forming occasional terraces; there is but little pressure, but generally the floe is old and rather hillocky, but the travelling very fair.

Monday, 13th June.—12.30. Opened a deep bight running to the eastward about eight or nine miles. The land here becomes lower, and at the N. point of the entrance to the inlet runs off in a low point. 4. Observed Calm, b.c. a cairn upon the S. shore, probably Commander M'Clintock's. Nisbet suffering very much from a sore eye. 4.30. Encamped about two miles from the cairn.

22 0 0 0 0 0 0 0 0 0 0 0 0 0 0 0 0 0 0		
At 4.40 A.M. App. Time. Ol to Point Kelly -	-	104° 22′
Right tangent Melville to Haycock Bluff	_	1 46
to Point Kelly	~	31 30
to M'Clintock's cairn -	-	70 29
Point Kelly to S. Point at head of inlet	-	76 33
to round land at head	-	81 38
to north head of inlet	-	90 37
North head to north point of inlet	-	60 7
to left tangent Melville	-	66 18
Left tangent Melville to right tangent Eglington -	-	20 12
to N. side Snowy Bay	-	25/38
to S. side	-	37 19
to Castle Head	-	64 15
to Spit Point	-	102 24
Spit Point to right tangent Melville	-	66 10

SIXTY-SEVENTH JOURNEY.

P.M. 7.30. Started along the land to the southward among large $C_{alm,\,b.c.}$ hillocks of very old and heavy ice. The snow to-day bears more the $4 \ X \ S$

Journal of Lientenant Mecham.

On march, 12 hours. Lunch, ½ h. Encamped, 23-1 miles. appearance of thaw than I have yet seen. The water is also running down very rapidly in all the ravines and gullies. Observed the tracks of reindeer and wolves travelling to the westward from this shore. Lemmings very numerous upon the ice. Observed a cairn upon the first terrace above the beach, which I found to be Commander M'Clintock's, containing a note for me, dated May 7th, stating that he had come thus far in hopes of meeting us. This to me was very unexpected, as I passed here on April 29th, and then had no idea that it was Captain M'Clintock's intention of doing so. Deposited a record in the cairn, and proceeded.

Tuesday, 14th June.—1.M. Sent a man up a ravine to collect coal. 3. Came to the termination of this range of hills, and opened the bay in which our depót is deposited. On landing found the whole plain a regular swamp, with numerous large ponds and streams. I could also observe that the sledge's crew were travelling nearly knee deep in water. Observed a great many brent geese and 15 musk oxen. Shot three of the former and one of the latter, and collected some eggs. I was in considerable alarm for our depót as I found wolf tracks coming directly from it, At eight I arrived at the tent and found it quite safe, with a notice from Nares, dated May 5th, saving that Bailey was much improved. Sent the crew for the carcase of the bull, which was in excellent condition. We all enjoyed a good wash to day for the first time since leaving the ship. place is much improved since our last visit. Its dull and monotonous appearance is now enlivened by the running streams and constant call of the ptarmigan, plover, and brent geese.

Morning Observations.

	•		
h. m. s.	0 /	••	
9 31 58	6+ +	1.5	
32 - 55	10	30	
34 8	17	45	On, 3430
35 10	24	30	Off. 28:30
36 18	31	15	6.00
37 14	36	30	Error 3:00 Sextant.
38 39	46		
40 18	56	00	
42 26	65 8	30	

Wednesday, 15th June.—Determined to remain to-day to mend our boots and rest, &c. Built a large cairn upon a hill over encampment, and one upon the beach. Deposited records noting our past proceedings, also a chart containing discoveries, and all useful information. Cut all the meat off the bones of the bull.

Morning Observations.

ii. m.	۶.	0	,	"
7 26		 49	7	45
27	55		21	30
29	2		30	30
30	00		37	
	8		45	
	45		55	
	00	50	8	

Lunar Observations. 8 P.M. Depôt Point.

Sun's altitude.	Sun's altitude.				
h. m. s. "					
9 38 9 25 58 15					
39 22 52 30					
40 40 45 15					
41 43 39 45					
42 49 34 00					
)) ⊙					
9 47 26 109 45 15]					
50 3 45 45) O				
51 5 46 45					
54 21 47 45	N. L.				
56 55 49 00					

Sun's altitude <u>⊙</u> 10h. 1m. 5s. —— - 24° 3′ 00″ SIXTY-EIGHTH JOURNEY.

P.M. Hauled sledge upon the ice and packed. 7.30. Started over the N.W. 3 h.c. Water very deep, with a great quantity of sludge. grounded hummocks. While crossing a hummock it broke in two, which upset the sledge and disabled the left runner. Bored holes in the poppets, and after heaving the broken parts together with a Spanish windlass, lashed them securely with Mending sledge, 1 hour. hide and fished the side with spare battens. Travelling along the land On march, 8½ h. Lunch, ½ h. among the same range of enormous humanocks that we passed on April Encamped, 14 h. Obliged to take long rounds on account of weak runner, which, S.E. 8 miles. although safe, complains slightly among the large hummocks.

Thursday, 16th June.—Sledge upset occasionally, which obliged us to Variable from N. to W., 5 b.c.q. unload. Travelling very heavy, with deep sludge and occasional large

ponds of water. 5.30. Encamped.

SIXTY-NINTH JOURNEY.

Water increasing very fast. The land here is perfectly bare of snow. Variable from N. to W. The stillness of the scene is only broken by the roaring of the torrents 6 b.e.q. down the ravines. 7.30. Started over a range of hummocks, and proceeded along the land upon very smooth ice with about a foot of water on it. The On march, 84 hours. young ice makes it very painful to the feet and fagging, as it requires a Encamped, 15 h. heavy stamp at each step, which together with the cold water causes great 15 miles. pain to the fect.

Friday, 17th June. -1.30. Passed Point Cyclops, which is about three Calin, b.c.

miles deep and about eight across. 4. Encamped.

SEVENTIETH JOURNEY.

7. Started under sail, the sledge running at a rapid pace without any dragging. Travelling drier than yesterday. Observed a herd of musk oxen with several calves. The land round Warrington Bay is undulating, with a high bill at the back apparently favourable for round. with a high hill at the back, apparently favourable for game. Midnight, On march. 83 hours. observed a white musk cow with a black calf. Tried to shoot her, but on my Lunch. 1 h. approach it made off up a steep hill. Shot a hare. From here the water becomes very deep and covered with very thick young ice. Wind freshened to a gale, obliging us to lower the sail while in the deep water.

Saturday, 18th June.—Travelling at a rapid pace, snowing and freezing Very cold, and young ice most painful to the feet. Weather very E.S.E. 14 miles. thick; kept close along the land for fear of missing the depôt. Crossed the grounded hummocks and launched the sledge into a broad pool of water along the beach, tracked her along until close to the depôt, where we pitched upon a very wet bank of stony ground. Brought depôt down to the sledge. W.N.W. 7 c.q.s. Most unpleasant weather. Our boots were so encased with ice that we The sledge appears like a solid mass of ice. were obliged to cut the lacings.

SEVENTY-FIRST JOURNEY.

7.30. The water had increased during the day to about 50 yards wide, N.W. 7 e.q.s. leaving only one place where we could make a portage. Built a cairn, and deposited a record. Took advantage of a piece of grounded ice in the centre; moored the sledge between it and the beach, and passed everything across by the hand. Repeated the operation to the hummocks. This was a long and tedious job, besides getting our traps very damp. Making portages, 44 hours. Midnight; loaded the sledge on the ice, and proceeded along the land over Lunch, th.

rough and irregular ice, which occasioned us frequent upsets.

Sunday, 19th June.—Travelling very wet. Floe covered with water. East, 14 miles.

2. Struck off for the opposite point of the bay. Sludge makes it very heavy travelling. 9. Reached the opposite shore and encamped on the land. While crossing observed great numbers of musk oxen on the east side of the bay. Calm, c.o.

Morning Observations.

10h 32m 48s	71°	16'	15"	1	Mer. Alt	۰. 0	•
$\frac{34}{35} \frac{15}{20}$			45 45		76° 26′	45'	,
36 54 38 35			$\frac{00}{45}$				
40 18 41 18			00 45	On	34		
42 52 44 9	72		$\frac{45}{30}$	Off.	<u>28</u> 5	30 45	
••		·		Error	2	52	Sextant.

SEVENTY-SECOND JOURNEY.

Variable

On march, S hours, Lunch, ½ h. Encamped, 13 h.

West 4 c. m.d.

S.W. 2 eq.

On march, S\(\frac{1}{2}\) hours, Lunch, \(\frac{1}{2}\) h. Encamped, \(\frac{17}{27}\) h. 9 miles.

W.S.W. 5 c.q.r.

S. W.5 c.q.

On march, 11 hours. Lunch, ½ h. Encamped, 15 h. Spent a comfortable rest and dried our baggage, &c. About here there are several curious knolls of earth, much resembling old cairns. Pulled one down with a pickaxe, but found it was only masses of decayed earth. The floe here resembles a vast swamp, which obliged us to travel very close to the land. Midnight; crossed a deep and rapid stream, and rounded Point Bailey. About here the land is covered with deep moss, and very swampy, with innumerable small ponds, in which there are several geese and ducks.

Monday, 20th June.—Ice broke through; found the water four feet deep. Went in chase of some reindeer, and on my return found the sledge stopped by a deep and rapid stream, which had washed away all the ice off the beach. Sent the men up to collect coal, which was found here in great lumps. Shot two pintailed ducks. Rogers reported that from the hills he had seen great numbers of musk exen. Found our only course was to drag the sledge over the grounded hummocks, and proceed among the pressed-up ice; our difficulties were augmented by a thick fog. 8.30. Encamped on the ice. Observed occasionally the south land of the gulf about Cape James Ross.

SLVENTY-THIRD JOURNEY.

9. Started, steering for the north point of a bay. Travelling became so heavy and deep that we were obliged to travel round the head of the bay. There is a perfect sheet of water inside the hummocks about four miles round. A boat might sail along this coast with case, as a deep stream follows its margin. Observed two large herds of musk oxen.

Tuesday, 21st June. — A.M. Passed along the land, following every indentation of the coast, making our progress rather slow. Observed several flocks of ducks. The land here is well stocked with vegetation, with a good deal of saxifrage in blossom. 6.30. Hauled on the beach and encamped. About here there are a great many skeletons of musk oxen. From the hill the ice appears to be covered with deep sludge to the eastward.

Mer. Alt. \bigcirc 76° 19′ 45″ = Lat. 75° 3′ 26″. Cape James Ross bearing south by sun at noon.

to the to the first of the second Consequent Town		100.00
At 11-10, App. Time. 10 to right tangent Savage Head	-	109-20
South point this land to Cape James Ross	-	32:35
Cape James Ross to Point Hoare	-	83.21
Point Hoare to top of East Creek	-	38. 3
to right tangent Savage Head	-	47. 6
, to left ditto ditto	-	52-12
to O Hardy Bluff on with next point this land	-	63:58
. to land at O of top of inlet	-	69.53

P.M. Shot a hare, and found a dead musk ox upon the hill. 4. Wind freshening from S.W.-ward. Came on to rain heavily. The tent kept it out very well for five hours. Considered it better to remain encamped. The streams commenced running with increased vigour, and the snow is disappearing very fast from the ice, which will improve our travelling.

Wednesday, 22d June.—A.M. 3. Rain ceased and snow commenced falling, which soon gave the land quite a wintry appearance. Started over the hills to look for game, and sent a man in the opposite direction. Returned with only one ptarmigan. P.M. Blowing very fresh all day from W.S.W. with occasional heavy showers of rain.

SEVENTY-FOURTH JOURNEY.

9.30. Started close along the land, where we found the travelling good and tolerably dry; in every hole the water is rushing down with great force. There are two deep ravines here which keep up a continuation of the stream along the land. Midnight; opened a deep bay. At the point on the N. side there is a magnificent headland.

Thursday, 23d June.—12.30 Struck across the bay. The water here is about 14 inches deep, without a single dry spot. It is covered with strong young ice, which together with the sharp wind occasioned great pain to the feet and ancles, also ruination to the boots. On arriving at the opposite point of the bay the ice became more drained The land all round

this bight is composed of steep and black cliffs, intersected with rugged The land about Mount Joy is composed of debris about 500 West, & h.c. feet high, principally of immense stone, through which the water gurgles with a peculiar noise. We now appear to be at the narrowest part of the inlet. Went on to the N.-ward so as to open the bight in the N.E. corner. Built a cairn and encamped. 8. Returned to the sledge.

Mer. Alt. O 75° 55′ 30″ Latitude 75° 16′ N. Cape Jas. Ross to Point Hoare -- 20°57 Point Hoare to right tangent Savage Head - 19 6 to left tangent ditto -- 63 22 to nearest point -92 29 Nearest point to Point Hardy Bluff-- 28 9 to opposite corner of inlet Point Hardy Bluff to Point at corner of land at head 20 9 to N. Point this side on with Head 35 22 to Cairn -- 121 35 Cairn to left tangent this side -- 85 39 Cairn to Cape Jas. Ross -- 97 43 At 12:30 | to Hardy Bluff -- 127 55

Light rain falling during the latter part of the day.

SEVENTY-FIFTH JOURNEY.

Deposited a record in the cairn. 9. Started for the east side of the inlet. Calm, c.m.r. Rain coming down in torrents; every particle of snow has disappeared, and we travelled through water varying in depth from eighteen inches to two feet. Along the land the water is running down in large streams, and there are several fine cascades along the steep cliffs.

Friday, June 24th.—12.30. Arrived at the east shore, where we found a well drained lead close along the cliffs. This is however a matter of perfect indifference to us, as we are thoroughly drenched with the rain, Innch, ½ h. which makes it unpleasantly cool. The cliffs here are about 200 feet high, Encamped, 15½ h. and present a curious sight of dilapidated pinnacles of rock, about which there are a great many burgomasters. 3. Opened a small creek running to the N.E.-ward, about $3\frac{1}{2}$ miles deep. The northern shore is low, and covered with a bed of moss, about which several musk oxen are grazing. 3. Sun came out, which was a most comfortable change to us in our wet clothes. 5.30. Came to a low piece of land at the entrance of a ravine. Encamped, and opened out all our things to dry. Shot three hares. The Calm, b.c. land here is very favourable for game, and rises in two high terraces to an elevation of about 450 feet. There are also several very fine ravines about here.

On march, 81 hours. 18 miles.

S. Point Creek to Savage Head -S. Point, Savage Head to point at head of inlet - 1 3
to right corner west creek - - 4 24 to right corner west creek to left ditto on with S. Point Creek 10 58 Savage Head to point near Mount Joy - - 35 59 to inner point ditto on with S.W. \\ 41 18 to S. Point opposite bay - Inner Point, Mount Joy to Cape of 21st - 79 13 - 74 17 to extreme point - - Extreme point to Cape Jas. Ross - -- 82 36 - 45 20 to next point on this side -

SEVENTY-SIXTH JOURNEY.

P.M. Built a cairn and deposited a record. 9. Started along the land, calm, c.m.d. threading our way among heavy hummocks. Midnight; struck in to the beach. Observed three large bulls, who made off on our approach. Landed and went in pursuit of a herd of eight oxen. Shot two heifers: one ran at the man who was with me, but his wounds prevented his doing any mischief; the remainder stood in a most stupid manner within a few yards of us. Took the four hind quarters, which appear to be beautiful meat. Sent the sledge across the bay and walked round myself upon a perfect field of grass and moss much resembling a rich meadow. Several musk oxen and reindeer grazing. A large flock of snowy geese flew over.

On march, 10 hours, Lunch, and skinning oxen, 1½ h. Encamped, 14 h. 15 nu cs.

Saturday, 25th June.—A.M. The crew with the sledge had some trouble in crossing, ewing to the great depth of the water. Observed two herds of reindeer going to the westward at full speed. 3. Lunched. Observed Hooper's Island and Cape Edwards. The water became so deep and the ice so uneven and slippery, that we found the greatest difficulty in getting along. Water in many places over four feet. 8. Hauled in upon a dry beach and encamped; light rain falling all day. Shot two hares.

SEVENTY-SEVENTH JOURNEY.

N.E 7 cq.

P.M. Our ancles are to-day very sore and swollen. Bandaged them up with flannel which gave great relief. Built a cairn and deposited a record. Shot two hares. Observed several musk oxen, who made off up the steepest part of the hills. Crossed a bay and steered for Cape Edwards. It is necessary to travel here according to the tides, as the water overflows the tidal cracks for several feet.

On march, 10% hours. Lunch, ½ h. Encamped, 14 h. 15 miles. N.E., 6,b.c.q. Sunday, 26th June.— 4. Struck out across Barry Bay. Water deep and ice slippery. Wind very cold and sharp from the N.E-ward. 9. Arrived at the east side and encamped. Went to the top of the land and observed a large lagoon at the head of the bay. A deer came within a few feet of the tent. Traces of musk oxen very numerous.

SEVENTY-EIGHTH JOURNEY.

N.N.E., Shaq.

P.M. 11. Started close along the beach upon tolerably dry ground, but with a very deep stream between us and the beach. The cliffs are all composed of decayed stone and débris of heavy masses of earth, &c. Wind coming down in tremendous squalls over the hills, making it very cold to the feet.

On march, 9 hours, Lunch, ½ h. Encamped, 15,a. 18 miles. Monday, 27th June.—3. Came to a bay round which the land is sloping and richly covered with moss. Beyond it are magnificent cliffs about 700 feet high, and appearing like a most elaborate piece of masonry. 5. Lunched at the point of Bushman cove. Sent sledge across with directions to encamp on the opposite point. Walked into Bushman Cove and examined Commander M'Clintock's cairn, beside which was laying the remnants of Sir Edward Parry's cart, left in 1820. Replaced the record with one of mine. At the foot of a hill were several musk oxen and reindeer grazing upon a beautiful flat of moss. Crossed the cove and walked over the land to the eastward. Observed the head of the gulf to turn to the N.E.-ward and became very low; just beyond this there is a very large lagoon. 11. Returned to the tent and encamped. The sugar pemmican made me very unwell.

NE 6 b.c.

SEVENTY-NINTH JOURNEY.

N.-Easterly, 7 b c.q.

11. Started along the land to the point beyond this. The cliffs here are almost perpendicular, with overhanging banks of snow. On passing them some musk oxen climbed up with great activity out of our way. Where the land gets low again there are several musk oxen grazing. Struck out for the opposite shore. Water very deep, with occasional patches of very heavy sludge, which obliged us to dig the sledge out occasionally. The ice is not quite so slippery, which eases our ancles very much.

On march, 12 hours. Lunch, ½ h. Encamped, 14 h. 24 miles.

Tuesday, 28th June.—A.M. 2. Arrived at the opposite shore. Set the sail. Gained a view of the head of the gulf, which sweeps round, with low land to the N.E.-ward about 10 miles distant. Steered along the land round a very deep bay; at the head of it the water was very deep, owing to a very rapid stream, which gave us much difficulty in crossing. Found some small pieces of decayed wood. Near the lagoon I found an empty meat tin (Hogarth), and the mark of an encampment, proved to be Mr. Nares'. Required great care in crossing the mouth of the lagoon, as the torrent was making out with great fury. Carried away sheers of sail. 11. Encamped at the entrance of depôt ravine. Found the cart all right, and a large budget of welcome news from the ship, also some lime juice and vegetables.

N.E. 4 b.c.

EIGHTIETH JOURNEY.

Wednesday, 29th June.—A.M. 1. Sent men for the cart and depót; carried the traps to the first ridge, and packed the cart. Found the leather boots a great treat, as we are all nearly barefooted. 3. Started, but was obliged to unload again and proceed with half the traps. The country here is a South, 5 cmr. perfect swamp, the wheels sink down to the axletrees in the mud; so that we are hardly able to move the cart along, and occasionally it drags off our Lunch, i h. boots.

11. Pitched the tent and lunched; sent the crew back with cart for Encamped, 14 h. 21 miles (good). the remaining traps. P.M. Went on to examine the road beyond; found no improvement, but it is intersected with deep and rapid streams. At the large ravine the stream is about fifty yards wide, four feet deep, and running with great fury. Built occasional cairns as guides for to-morrow's route. 6. Cart and ascending the first range arrived; Encamped. The men dead tired. Raining hard all the afternoon.

Journal of Lieutenant Mecham.

On march, 17 hours.

of hills.

h.	m.	8.	٥	,	11
6	56	44	 40	36	15
	58	23		24	45
7	5	40	39	30	30
	8	12		11	30
	9	42	•	00	
	11	20	38	48	00

EIGHTY-FIRST JOURNEY.

Thursday, 30th June.—A.M. Gloomy, with occasional heavy showers. S.E. 2 cm.r. The rain has increased the swamps and deepened the streams. 8. Started with the cart, carrying half our traps. 8.30. It stuck fast in a swamp close to a snowy patch. Loaded the sledge and proceeded, winding about to keep on the small patches of snow, which obliged us to go over about four times the distance; indeed we were put to our wits' end to get along at all. Arrived at a large ravine. Sent sledge back for the cart and remaining traps. P.M. 2. Loaded the cart with everything and entered the stream with On march, 13 hours. every precaution; four men at the pole and the remainder at the wheels. Encapped, 14 h. This was certainly an experiment of considerable risk; the water ran with 4 miles (good). such force that it came up to our armpits and almost made a clean breach over the cart; the men worked with a will and we crossed all safe. land here rises to a considerable height. Carried our traps up the side of a Travelling through deep ravine and loaded the sledge with everything. Put cart on top of sledge swamps, and crossing a broad stream in the first ravine. and made sail over all. We now got on tolerably well, as there is occasionally a little snow upon the ground and a strong wind right aft; men in great North. 5 cm.r. spirits at so favourable a change. 9. Encamped upon a swamp, which is Raining hard all day. the driest spot to be found. Observed the top of the Table Hills above Winter Harbour.

EIGHTY-SECOND JOURNEY.

Friday, 1st July.—11. Started with sail set upon the cart, making good N.W. 4 b.c. progress among the patches of sludge. The work was exceedingly heavy Carts, with sail set, placed on as there were frequently patches of stones and mud. The level land to the the sledge, travelling through swamps, occasionally over a eastward of us is one sheet of water, having the appearance of a large lake. little snow. Observed the cairn on Cape Bounty. Noon; observed the cairns upon the south side of middle ravine. Came to the end of the snow; put sledge upon top of the cart rails and proceeded under sail, which helped us considerably, but shook the men very much.

P.M. 2. Crossed another rapid ravine and proceeded, carrying half our traps on march, 15 hours. up the opposite side. 4. Lunched. Beyond this we experienced the greatest Encamped, 15 h. difficulty in crossing small rapids; in one the cart was carried away and only 6 miles (good.) stopped by the wheels becoming clogged in the snow. The most unpleasant part of these streams is that the bottom is covered with slippery ice which occasionally breaks through and takes us up to our waists in water.

Saturday, 2d July.—This has been a most harassing day for the men, who Calm, b.c. are regularly dead beat, and wet up to the armpits. Went on to examine the Making portages across middle route for to-morrow; found the pivot of the compass broken by the jerking streams to the southward of it. of the cart.

EIGHTY-THIRD JOURNEY.

Lat. by Mer. Alt. 74° 52′ 00″ N.

P.M. Found several streams across our course. Made up the greater part S.S.W. 7 b. c. q. r. of our traps into packs and proceeded, carrying them; in this manner we

bour.

On march, 164 hours. Lunch, 1 h. Encamped, 15 h. 6 miles good.

Carrying as much as able on made better progress and with less fatigue.
our backs to Winter Har-The ground becomes much drier as we neared Winter Harbour, and the water in the ravines much less rapid; this shows distinctly the difference between a northern and southern aspect. The land which when covered with snow appears like a level plain, is now intersected with innumerable deep gullies, which makes the travelling very tiresome. 9.30. Arrived at Winter. Harbour. Landed the traps at the depôt and returned for the cart and sledge. Shot a reindeer. While crossing this land we have travelled 30 miles more than made good.

Sunday, 3d July.—2. Arrived at the cart; started with it, and although almost empty, we could hardly get it along. Work most harassing, as it Dragging cart and sledge to jerks and shakes the men off their feet. 9.45. Arrived at Winter Harbour. Encamped at the spot of Sir F. Parry's observations. Encamped at the spot of Sir E. Parry's observatory. Shot two reindeer. All of us dead tired.

Morning Sights. h. m. s. 10 17 44 -70 41 00

19 5 46 45 52 45 Sextant error. 20 23 21 43 59 00 2' 45" 71 5 15 23 00 24 10 10 15

25 30 Afternoon Observations.

h. m. s. 38 40 - 41 56 45 46 30 40 01 38 15 41 5 42 23 28 15 20 15 43 28 11 30 44 35 2 15 45 43 40 53 45 46 51 42 00 48 20

EIGHTY-FOURTH JOURNEY.

Visiting record, &c., 3 hours. On march, 7th. Lunch, ½ h. Encamped, 15 h. North, 2 b.c.

Calm, c.m.r. On march, 10 hours.

Calm, b.c.

Lunch, 1 h. Encamped, 8 b. E, by N. 13 miles.

N.W. 4 b.c.

N.W. 3 b.c. On march, 7 hours. Lunch, 1 la. 12 miles.

Monday, 4th July.—A.M. Followed up our track of last autumn in search of my rifle, but returned unsuccessful. The land and small streams in this neighbourhood are quite dry. Noon; packed sledge and placed dismantled cart upon it. Walked down to the Sandstone Boulder, and mantled cart upon it. deposited a chart of discoveries. Found a record stating that "Investigator" was abandoned. The water was running down the second ravine with great force. 2. P.M. Met the sledge at Reef Point, and travelled to the eastward towards Fife Point. Water very deep and ice very slippery. Observed the pile of casks at the depot. Steered direct for Cape Bounty. 9.30. Encamped at the edge of some large hummocks about three miles south of Point Wakeham.

EIGHTY-FIFTH JOURNEY.

Tuesday, 5th July.-A.M. 12. Started over very uneven ice, but with occasional large pools of water. The hummocks about here are of a dirty brownish colour, as if the dust had blown off the land. P.M. came to heavy grounded hummocks between Capes Halse and Bounty; followed inside of them. Observed rather an amusing fight between two boatswain birds and a burgomaster. Came to a crack in the ice about 50 feet broad, extending to the southward. Followed along it and crossed. Struck off to the outer island off the cape. 10. Encamped. Wind shifted in a squall from the northward. Weather cleared up. Observed the ships.

EIGHTY-SIXTH JOURNEY.

Wednesday, 6th July.—A.M. Observed some one crossing to us from the mainland, which proved to be Mr. Nares from a shooting party. 6. Packed and started to the eastward for Dealey Island. Crossed several very large ponds of water. Passed a party from the mainland with fresh meat. Noon; lunched.

Ship hoisted masthead flags. 1. Arrived alongside. Cheered by the ships' companies. Captain Kellett was absent surveying, but we were kindly welcomed by all the officers.

TRAVELLING ABSTRACT.

```
Number of days travelling out
                                                        54 days.
Number of days travelling home
                                                        40
                                                        94
             Absent from the ship, total
Number of marches
                                                        86 No.
Total distance travelled - 1006 miles (geographical) = 1,163 miles (statute)
Total number of hours actually walking - -
Total number of hours at luncheon - -

    862 hours.

Total number of hours at luncheon -
Total number of hours arranging depôts and building
  cairns
Total number of hours actually under weigh
                                                      9163,
                                                      10h. 1m.
Average number of hours actually walking per day -
                                                     10h. 39m.
Average number of hours actually under weigh
Total number of hours encamped for rest and cooking 1,116 hours.
Total number of hours detained by bad weather, 198
Sickness, &c. -
Average number of hours encamped for rest and
                                                       12h. 57m.
  cooking per day
Mean rate of travelling per day throughout
                                                      10.7 miles (geo.)
                                                        19 No.
Cairns built
Records deposited -
                                                       26 "
Small charts of discoveries and positions of depôts, &c.
                                                       27° above zero. Fahr.
Maximum temperature registered
                                                       33° below ditto
                      - (lost the ther. on June 4th)
Minimum -
                          TRACES FOUND.
Cairns, containing records from H.M.S. "Resolute,"
                                                        6 No.
  Dealy Island, by Captain M'Clintock
Cairns, containing records from H.M.S. "Assistance,"
  Griffith's Island (1851) by Captain M'Clintock -
At Bushman's Cove, remains of Sir E. Parry's cart.
Crossing Melville Island two encampments of Sir E. Parry.
At head of Liddon Gulf, a meat tin (Hogarth) and camping place of
  Mr. Nares.
```

Concluding Remarks.

Deeply grateful to the Almighty for the preservation of our health and strength during this journey. We much regretted our unsuccess in its primary object; but on our arrival at the lagoon depôt, I with pleasure read your letter relating the success of another party of our shipmates in the discovery of H.M.S. "Investigator" and the safe arrival of them all on board the "Resolute;" also the general welfare which had attended all the parties detached from the expedition in execution of your orders. Our journey being principally amongst unknown lands, I was gratified to find that the route I had decided upon was exactly in accordance with your wishes. The amount of game procured, together with the care displayed by James Tullett in issuing the provisions and fuel, would have enabled me to have extended the journey for several days longer had I not been stopped short by finding the coast had been searched by Captain M'Clintock. In justice to the men of my party, I beg to refer you to my chart, which will I feel convinced show the amount of labour it cost them in tracing a coast exposed for such an extent to heavy old pack. The constant wet travelling and swampy state of Melville Island during the summer was equally laborious. Throughout the journey their conduct excited my warmest admiration. We all arrived on board in excellent health, although I regret to say Charles Nisbett had lost the sight of his right eye since the 10th of June.

G. F. MECHAM, Lieutenant commanding the party.

Results of Astronomical Observations. Chronometer 2111. Arnold.

Dat e.	Latitude.	Longitude.	Error on M.T. Greenwich.	Rate.	Variation.	Remarks.
	North.	West.	Slow. h. m. s.	L.	East.	
April 14	74 58 42	111 28 30	7 4 3.2	-	131 30 {	On April 13 watch ran
20 23 24 28 29 May 1 4 7 9 11 16	75 2 00 74 57 45 74 57 45 74 15 15 75 25 00 75 36 4 75 50 30 75 44 47 75 54 35 76 3 15	114 6 30 	7 4 5 7 4 9 7 4 26.6 7 4 31 7 5 5.8 7 5 40.74 7 6 43.5	0 28 1 00 4 4 4 4 6 97	124 15 118 15 116 00 112 00 110 5 106 22 15 100	Strong snow drift. Strong snow drift. Indifferent heavy drift.
26	77 0 50	121 5 45	7 7 39.5	-	114 26 30	Indifferent Good latitude. sights for time.
June 1 3	76 29 45 76 2 10 75 50 30	120 47 45	7 8 35·4	- -	110 115 106 16	Position of 7th May.
1 6 7 8 10 11 12 14 14 19 21	75 49 00 76 11 00 76 8 16 76 7 30 75 47 00 75 48 23 75 42 75 15 15 75 15 15 74 58 45 75 3 26	120 27 45 119 22 30 118 16 00 116 47 15 117 40 30 ① 117 35 30 115 10 00	7 8 12·3 7 8 56·8 7 9 10 6 59 27·9 6 59 48·9 6 59 48·9 7 0 23·7	.	119 00 120 00 116 110	Found error in observations for variation. Position of April 29. Position of April 23 & 24.
July 3 7	74 58 42	111 28 30 110 48 15	7 1 33·4 7 2 1·3 7 2 29·2	Сошра	arison with ship	Position of April 14.

G. F. MECHAM, Lieutenant commanding Party.

GAME PROCURED DURING THE JOURNEY.

Dates and Localities.	Musk Oxen.	Remdeer.	Hares.	Ptarmigan.	B. Geese.	King Duck.	Pin-tailed Ducks	Plover.	Lemmings.
During April and be- tween June 11th and July 6th on Melville Island -	4	4	15	15	5	2	2	2	able.
Between May 2d and 4th and June 8th to 10th on Eglingtoun Island.	_	-	-	6	- ,	-	-	-	Innumerable
Between May 7th and June 6th on Prince Patrick's Land	-	3	1	20	_	-	-	-	
Total	4	7	16	41	-5	2	2	2	

Game was only procured when required for use, otherwise great quantities might have been obtained on Melville Island. About the sloping land from Cape Smyth up to the head of Liddon's Gulf, the above list of animals were seen in great numbers, but particularly about the 115th of longitude, where both in April and June musk oxen were very numerous. I saw in a walk overland of 10 miles as many as 150 head of cattle. At Cape Smyth, on June 18th, a perfectly white musk cow was seen with a

Journal of Lientenant Mechan.

black calf grazing with another cow and calf of the usual colour. Only one small herd of reindeer was seen while crossing Melville Island to Winter Har bour in July, as the land was then covered with water or else in a deep swamp. In June and July, innumerable lemmings were seen both on the land and ice. Those on the latter were frequently carried off by the burgomasters, which were always in great numbers wherever the land was high or steep. At the entrance of Liddon's Gulf two large flocks of snowy geese were seen, but, in general with all the waterfowl, were very wild.

From the barren state of the soil of Eglingtoun and Prince Patrick's Land, I am inclined to think that it is not a very favourable resort for Several traces were seen in May and June on the ice, all travelling from Melville Island to the westward. On Patrick's Land we found vegeration only immediately on the south beach, and that only as far as 122° W. Throughout the journey beyond that, until returning again to the southern shore on June 1st, no traces or animals were seen of any kind except two bears off Cape Manning. A young fawn and hare were caught alive; the latter of a light brownish colour, much resembling a small rabbit. It was killed by the upsetting of the sledge. The reindeer I always found evinced the greatest curiosity on our approach, and frequently ran up to within easy gun shot. On one occasion a herd of six followed me for about three miles, and on another I was startled by hearing the clattering of a fawn's feet, which was following me at about 50 yards distant. When at all shy they always ran round in a large circle, reducing the size of its circumference at each round.

The musk oxen were all very wild in April, and generally seen in large herds from 10 to 70 in number. In June they were stupidly tame, and seemed to be worried with their heavy coats of wool, which was hanging loosely down their shoulders and rumps in large quantities; the herds

much smaller, and generally composed of cows and calves.

At Cape Russell I walked up to about 10 yards of two cows and a bull without their taking the least notice of me, and when I fired only ran about five yards and commenced grazing. The cows were at first butting at the bull, who received their blows with the crown of his horns, which sounded like the meeting of two heavy skittle balls.

G. F. MECHAM, Lieutenant commanding the party.

Names given to new Discoveries.

Availing myself of Captain Kellett's permission to give names to new discoveries, and considering that the good conduct and exertions of the crews entitles them to the first share in this privilege, I selected bays and points generally known to them by incidents connected with our adventures, and named them after those men mentioned in my journal of The S.W. extremity of Eglington Island I named after April 4th, 1853. Mr. Nares, whose assistance and exertions contributed much to our success. Mould Bay on Patrick's Land, and Hill of Barra on Eglington Island, also A deep inlet, upon the south shore of Melville Island, I at his request. selected for the name of my kind friend, Commander Murray, R.N. Patrick's Land a deep and curiously shaped inlet I distinguished with the name of my kind friend and patron, Sir B. W. Walker, now surveyor of the navy. The name of my first captain, to whom I am indebted for much kindness during my first cruize at sea, I placed at the S.W. extreme of Melville Island, Cape Russell, from which headland Eglington Island was discovered. A large bay, near Cape Smyth, I named after Lieutenant Hardy, at the hydrographical department of the Admiralty, and, at his request, gave the name of Hay to the first position landed upon on Patrick's Land. The S.W. extreme of our discoveries I called after my much esteemed friend, Captain Manning of the 1st Dragoon Guards. An inlet on the west side of Melville Island bears the name of our ship. Its northern point I named after my old friend Captain Stevens, R.N. Warrington, Carter, Bloxsome Bays, besides Points Dames, Cam, Gardener, and Callaghan, were named after friends to whose kindness I am much indebted, and who doubtless, during the period of our travels, have frequently offered their 3 Y 4

Journal of Lieutenant Mecham. best wishes for our success. Some names have been given to places either characteristic of themselves, or from little incidents that occurred in their vicinities, which immediately suggested to us appropriate names.

G. F. Mecham, Lieutenant commanding party.

Schedule of Journals of the Proceedings of travelling Parties from H.M. Ship "Resolute" and Steam Tender "Intrepid," between 12th September 1852 and the 15th May 1854.

1852 and 1853.

1. From Dealy Island, Bridport Inlet, Melville Island, on N.W. Melville Island line of search. Commander F. L. M'Clintock, between 14th September and 25th October 1852, and 4th April and 18th July 1853, with auxiliary under M. De

Bray. Enseigne de Vaisseau, between 4th April and 18th May 1853.

2 & 2° Southern and western Melville Island line of search. Lieutenant G. F. Mecham, between 21st September and 14th October 1852, and 4th April and 6th July 1853, with auxiliary under Mr. G. S. Nares, Mate, between 21st September and 16th October 1852, and 4th April and 14th June 1853.

3. N.E. Melville Island line of search. Lieutenant R. V. Hamilton, between 4th

and 17th April 1853, and 27th April and 21st June 1853.

4. Banks Land. Lieutenant B. C. T. Pim, between 21st September and 8th October 1852, and 10th March and 19th April 1853; Lieutenant R. V. Hamilton, between 21st September and 7th October 1852, with auxiliaries to the above officers, Mr. E. De Bray, Enseigne de Vaisseau, between 21st September and 8th October 1852; auxiliary to Lieutenant Pim, Dr. W. T. Domville, surgeon, between 10th March and 19th April 1853.

5. Beechey Island. Mr. Richard Roche, Mate, between 7th May and 18th June

1853.

Across Melville Island to Cape Fisher. Lieutenant B. C. T. Pim, between 19th May and 9th June 1853.

1854.

6. Frozen in 28 miles S.W.S. of Cape Cockburn to Prince of Wales Strait and Ramsay Island. Lieutenant G. F. Mecham, between 3d April and 12th June 1854.

6º. Harbour of Mercy, Banks Land. Mr. George F. Krabbé, Master, between 3d April and 13th June 1854.

6. Dealy Island. Lieutenant R. V. Hamilton, between 8th May and 12th June

1854. (Letter of proceedings.)

6°. Beechey Island. Lieutenant R. V. Hamilton, between 4th March and 11th April 1854. Letter of proceedings of Mr. G. S. Nares, Mate. Ditto of Lieutenant W. H. Haswell.

HENRY KELLETT, Captain.

No. 5.

N.W. Melville Island Line of Search. Proceedings of travelling Parties under Commander F. L. M'Clintock, between 14th September and 25th October 1852, and between 4th April and 18th July 1853; with Auxiliary under Mr. De Bray, Enseigne de Vaisseau, between 4th April and 18th May 1853.

Journal of Commander M'Clintock. Journal of H.M. Sledge "Star of the North," Commander M'Clintock, whilst searching to the North-west of Hecla and Griper Bay for the missing Expedition under the Command of Captain Sir John Franklin.

Note.—The observations are in italic. The true direction of the wind is given.

COPY of ORDER to F. L. M'CLINTOCK, Esq., Commander of H.M.S. "Resolute," and in charge of the Steam Tender "Intrepid."

By Henry Kellett, Esq., C.B., Captain of H.M.S. "Resolute."

In order to insure as extended a search as practicable, agreeably with their Lordships' instructions, I am glad to have at my disposal an officer of your experience and tried zeal for such service.

You are so fully acquainted with the object of your journey—the most extended and persevering search for our missing countrymen—that it is only necessary for me to point out the direction of it, and the force to be employed.



You will, therefore, take under your command the crews of H.M. Sledges "Star of the North" and "Hero," equipped for this service under your "Star of the North," ten men. own direction, manned with 18 men from the crew of the "Intrepid," and men.

with as much provisions as you consider it safe to carry.

Passing over the land into Hecla and Griper Bay, you will follow the coast of the north-west, carefully examining it for traces of the missing, and depositing records in conspicuous places; bearing in mind the following Paragraph 9. paragraph of their Lordships orders, a copy of which has been supplied you, viz.: "The detaching travelling parties in a westerly direction for the "combined purpose of a search for traces of Sir John Franklin, and of "depositing notices in conspicuous places as to where supplies are left (for Paragraph G. "any parties that might reach such positions from Captain Collinson's or "Commander M'Clure's ships), but being at the same time strictly enjoined " to return to their ships before the usual period of the breaking up of the

"ice." Any suggestions you may have to make that you find would assist you in your journey, and which you know are practicable with our means, send back by your auxiliary, and they shall be acted upon.

For transmission to me on your return you will keep ample notes, or remarks on the new coast you will have to travel along, a journal of your proceedings, and obtain data for putting on paper the coast or islands you To assist the memory in protracting your walking journey (and future navigators), you will name on your skeleton chart all capes, bays, islets, &c., if possible, from something characteristic of themselves. On the same chart you should lay off daily the true course you have been steering, and the estimated distance you have marched, leaving for your return the correction of this dead reckoning by the astronomical observations you may be enabled to obtain, without sacrificing to them time that might be occupied in murching.

Possessing as you do the same opinion with myself, that yours is a most important direction for search, I feel confident that your personal exertions will be equal to the importance of your mission, and that those under your command will vie with each other in seconding you.

It now only remains for me to assure you of the deep interest I feel for

your own personal welfare and success, as well as of those under your

Given under my hand on board H.M.S. "Resolute," in Winter Quarters, Dealy Island, April 1853.

HENRY KELLETT, Captain.

THE NORTH-WESTERN SEARCHING DIVISION.

Names.	Ratings.	Remarks.	
John Salmon - Richard Kitson - Richard Warne - John Hiceles -	Boatswain's mate. Captain forecastle. Able seaman. Marine.	Captain of the Sledge.	H.M. Slodge "Star of the North," Commander M'Clin- tock. Days absent, 105. Weight at starting, 2,280 lbs.
Thomas Hood -	Stoker	Returned sick; received J. Drew. Returned on board to assist the engineers.	
James Miles - Samuel Deane -	Gunner's mate Leading stoker. Carpenter's mate.	Captain of the Sledge.	II.M. Sledge " Hero," E. De Bray { Enseigne de Vaisseau. Days absent, 44.
John Drew - Robert Ganniclift Thomas Hartnoll - William Walker Alexander Johnstone	Able seaman """ """ Steward.	Exchanged into "Star of the North."	Weight at starting, 1,784 lbs.
***		1	•

7h. 0m. a.m. Easterly 2 m Temperature, zero

Noon. Temperature +3.

First March. Travelled, 9 hours Lunched, 1. Encamped, 122. Distance, 10½ miles

Noon. Temperature = 2°. 4h. 0m. p.m. North, 2. c.m Temperature = 4°

Second March.
Travelled, 92 hours
Lunched, ½.
Encamped, 15
Distance, 5½ unles

7h. Om. a.m.
Temperature - 10
5h. Om. p.m.
1 b.c. northerly.
Temperature - 8.

Third March Travelled, 94 hours Lunched, 4. Encamped, 144. Distance, 84 miles

7h. 0m. a.m.
N.b.W. 6 o m z
Temperature = 18.
Noon
N.b.W. 8 o z
Temperature = 14.
Gh 0m. p.m.
Do. Wr.
Temperature = 22.

Fourth March Travelled, 34 hours, Lunched, —, Encamped for rest, 14. Distance, 2 miles, Detained by weather, 6 hours

7h. 0m. a.m.
Temperature -21°.
Noon -18°.
5h. 0m. p.m. -19°.
Detained by weather this day.

7h. 0m, a m.
Temperature -21°.
Noon -16°.
5h. 0m. p.m. -19°.
Detained by weather this day.

N.N.W. 9, b.z. 7h. 0m. a.m. Temperature +23°, 5h. 0m. p.m.

Temperature -113. Detained by weather this day.

4th April 1853.—Not a very promising morning. We all left the ships at 7.10 A.M. The western searching division consisted of the sledges "Discovery" and "Perseverance," Lieutenant Mecham and Mr. Nares; they proceeded with sails set, and their cheers were returned with interest by the five sledges composing the north-west and north-east divisions, and which were proceeding by the overland route to Heela and Griper Bay. Those who remained in charge of the ships mounted upon a hummock to see us off, and evince their sympathy by a parting cheer, which they did with all their might, but so few were they in number, and therefore so feeble was the sound, that we were almost unconscious of the honour done to us. These few men were all non-effectives.

Crossed the peninsula and inlet, landed, crossed the lake, and encamped close to its north shore at five o'clock. The weather had improved during the day, and the evening was pleasant. A herd of nine oxen were seen, but were too wild to allow our sportsmen within 200 or 300 yards.

5th April.—Started at 5h. 45m. A.M. Double manned the sledges until we had ascended sufficiently to enter the large ravine, up which we proceeded. Soon found it to be choked up with snow, therefore crossed the glacier upon its eastern side. Here the ascent was so steep that our whole force of 39 men was required to drag my sledge up. The view in this part of the ravine, although cheerless and forbidding in the extreme, was both grand and imposing, and to us explorers it was also deeply interesting. Passed the fresh tracks of four reindeer going to the eastward.

At 11.40. A.M. reached the elevated plain of the interior, by a tributary ravine; after having our luncheon here we proceeded, directing our course by compass, until we encamped at four o'clock.

Crossed a few more deer tracks.

6th April.—Started at seven o'clock. Crossed Crooked ravine, and lunched upon the plain beyond. Here there is much soft snow, that which is hard lies in ridges in the direction of the prevailing wind. Saw a herd of seven musk oxen; they were much too wild to afford us a supply of fresh beef. Two birds, supposed to be ravens, were seen, and also a few deer tracks. Encamped in Separation ravine, near one of our autumn encampments, at 4h. 50m.

Found the snow very soft and deep in this ravine.

7th April.—A very severe morning. Started at seven o'clock. Captain Kellett left his sledge in the ravine, and accompanied us for three hours, his sledge's crew assisting at the remaining four sledges. He then took leave of us, and commenced his return journey. At 10h. 30m. we were obliged to encamp, being unable to see our way; the wind was directly against us, and the snow flew past in dense clouds of drift; the temperature was also very low. This short march was all up hill, and we are now upon the "stony plain." It is blowing a hard northerly gale with clear sky. In a more genial climate this would be considered a fine day, although a windy one, but here, all surrounding objects beyond 20 or 30 yards are obscured by the drifting snow, which powders one over in less than a minute with a more perfect envelope of white than any miller can boast of. The temperature in the tent was 6° below zero, so that we did not feel very comfortable or secure from frost bites.

8th April.—The gale continues, the snow-drift rushes past with a hissing sound, and the sun is beautifully bright. Of course we are unable to proceed.

9th April.—No abatement whatever in the weather. I was snow-blind all this day, the effects of pioneering the route for three or four days, latterly in misty weather, with the snow blowing in one's eyes.

10th April.—The gale still rages as fariously as ever. We are all cramped, stiff and cold; and also inclined to think travelling, notwithstanding the weather, would be less disagreeable than this confinement in the tents; but it is impossible to face such a bitter blast, and as the object of our journey is far too important to be risked by any undue exposure of the

*: . .

men at the outset, I have resolved to wait for a change of weather. Iem perature in the tent is 11° below zero.

Journalur Mclintock Commander

11th April.—The gale is broken, sky cloudy, and atmosphere so hazy, that sh. 30m-a.m. we can scarcely see a hundred yards. Started at half-past eight A.M.; it is still windy and cold. Our sleeping bags and furs are very wet, the snow-drift windy and cold. Our sleeping bags and furs are very wet, the snow-drift 1h. 30m. p.m. having penetrated from without, and the condensed vapour from our provisions, our breath, and the evaporation from our bodies, from within; with time, p.m. N.b.W. if c. Temperature 10°. very disagreeable day, but the weather is decidedly improving. The late gale has swept the snow off most of the land, so that it is often necessary to Travelled, Sk hours. drag the sledges, one at a time, over the stones, as well as to make considerable detours. The men are all much fatigued, and one of the "Hope's" crew is quite knocked up. No traces of animals seen.

12th April.—A most beautiful calm morning, but temperature is low. Spent an hour in airing our furs and sleeping bags. It was a great puzzle Temperature _57. to some of the men how these things could be expected to dry, when the 1h 30m pm. snow was unaffected by the bright sun's rays, and the temperature was S.S.E. 2 bc. Temperature -8°. several degrees below zero. Started at eight o'clock, our furs and blankets hoisted up to dry. Travelled in a shallow ravine which first led us to the north-east, and then to the north, passing close by the autumn "Cart Cairn," reached "Little Cairn," and launched at half-past one. A favorable 7h. om- p.m. breeze now sprang up, and we proceeded rapidly down a ravine between the Temperature -12°. coast hills toward the sea, the furs assisting as powerful sails. On approaching that part of the ravine where we had found an arch of ice last autumn, I went in advance, and saw that the tunnel beneath was filled up with snow. The sledges were pulled on the west side of the ravine, one at a time, and Travelled, 104 hours. after a couple of hours delay, we passed the obstructed part, and descending Incamped, 131. Distance, 101 miles. into the rayine again, encamped at seven o'clock, about two miles from the SW.b.S. by compass. Our bags and furs are nearly dry.

13th April.—Here we separate from the north-east division. Hamilton, with his sledge "Hope," returns to the ship after depositing provisions; and Mr. Roche, with the sledge "Beauty," proceeds towards Cape Mudge with another depot. Received from them both a small quantity of provisions, but which was all they could spare. Examined the sledges; 2h, 30 m, p.m. Southerly 1 b.c. found eight rivets in the iron shoeing of the "Star of the North" broken, and two rivets broken in the shoeing of the "Hero." Ascertained that all the men were free from frostbites, before the departure of the "Hope." Examined provisions left with cart on this beach last autumn.

Started at half-past eight under sail, reached the coast, and travelled along it to the westward.

A very pleasant day; our progress over the ice is far less laborious than it has been over the land, therefore we are all in the best possible spirits. Towards evening the wind freshened up, and upset my sledge twice. Passed Point Read (of Parry) and encamped about 15 miles beyond it at Cooked with some wood from the large tree drifted on shore to the eastward of Point Read. The tracks of a few deer coming from west to east were seen for miles along the beach.

14th April.—Started at a quarter past eight. Mr. De Diay shot a late. Th. om. p.m. Encamped at Point Nias at 6.40. P.M. Found our provisions quite 7h. om. p.m. Calm - 8°.

Encamped at Point Nias at 6.40. P.M. Found our provisions quite 7h. om. p.m. Calm - 8°.

Eighth March. The men are all very tired, as the snow was deep.

15th April.—A strong south wind with snow. Completed provisions from the depôt with the utmost dispatch, to start again with this fine fair wind, as we knew that our load would be increased to 253lbs. a man-Left nine days' provisions for "Star of the North," and 16 days for the "Hero." 1h. 30m. p.m. Commenced removing Parry's monument to get at any records placed South 6 m.s. 6h. 0m. p.m. S.W.b.N. 8 o.q. depôt on the beach, and started after lunch at 1h. 45m. p.m. under sail, Temperature — 8°. steering across Hecla and Griper Bay, direct for Cape Fisher. It was still snowing, so we soon lost sight of the land. The wind gradually fell light;

Lunched. 4. Encamped, 141. Distance, 64 miles. S.W.h.S. (compress.)

81ւ 0տ. a.m. Calm b.c. S.E. 2 b c.

Sixth March.

Lieut. sh som a.m. S.E. 3 b m. Temperature 12°.

Temperature + 1°.

6h, 30m, p m. South 5 b.c. Temperature -3°.

Seventh March. Travelled, 91 hours. Lunched. 1. Encamped. 133. Distance, 10 miles. Ice—smooth along shore.

Sh. 30m. a.m. Temperature - 13°. 2h. 0m. p.m. Temperature - 7°. Travelled. 10 hours. Lunched. 4. Encamped, 13. Distance, 9 miles. Ice—as yesterday South 4 m.s. Temperature - 62,

Ninth March.
Travelled, 4 hours.
Lunched, —
Encamped, 14.
Distance, 2½ miles.
S. ½ I. (compass.)
Lee—very rugged.
Detained arranging depots and
provisions at Port Nins 6 hours.

10h. O.n. a.m. N.W.b.N. 7 c.z. Temperature = 13°. 6h. Om. p.m. N.W. 3 b.e. Temperature = 24°. Detained by weather this day.

7h. 0m. a m Calm. c o. Temperature -57. 1h. Om. p.m. Cılm, c.o. Temperature - 1°. 6h. 0m. p m. Temperature -4.
Tenth March Travelled, " hours. Lunched, #. Encamped, 134 Distance, 8 miles lec-noted in remarks. 7h 0m. a.m. Calm o.c. Temperature + 1° Noon temperature + 5% 4h. 0m. p.m. 2 SSL om. Temperature = 4°. Eleventh March. Travelled, 8½ hours. Lanched, ½. Encamped, 15. Distance, 7 miles. lee-as yesterday 7h. 0m. a.m 8 S.E. 2 m o. Temperature -4'. Noon. Temperature -2. 5h 0m. p.m.

Twelfth March. Travelied, 9 hours. Lunched, 2. Encamped, 123. Distance, 84 miles. Ice—ordinary old floc.

Temperature -S'.

at 5 o'clock the weather suddenly cleared up and wind shifted to north-west. From a fresh fair wind it changed to a very heavy contrary gale, in little more than an hour. We were obliged to encamp at a quarter before six. the squalls were most violent, with the usual accompaniment of penetrating snow-drift.

16th April.—It blew very hard all night, and still blows strongly; quite impossible to proceed. The bright sun and sharp winds of the last few days have blistered our faces and lips; some have sore checks and noses from frostbites, and one man's nose is so raw and sore that he is obliged to wear a cover. To-day the temperature in the tent is —4°.

Whilst upon the north shore between the cart depôt and Point Nias, the only animal seen was a hare, which Mr. De Bray shot, and the only tracks were those of the deer already mentioned, and of a fox which had mounted

to the top of Parry's monument.

The evening became, calm and temperature fell to -24°.

17th April.—Prepared to start. Our tent furniture is considerably more penetrated with frost after yesterday's snow drift. Started at eight o'clock, and travelled direct for Cape Fisher. On nearing it we saw that it was much lower than the back land, from which it projected considerably.

The ice in this great bay bears no indication of rupture; its surface is very

deeply channelled, and these are partially filled with snow.

Encamped at 5, 40, P.M.

18th April.—Started at seven this morning, for Cape Fisher, and encamped at four o'clock in the afternoon. No improvement in the ice, and the men much fatigued. On examining my sledge I found that one runner was sprung in two places; this startling discovery depressed our spirits, and kept me awake nearly all night, plotting how a "break-down" could be best guarded against. Passed two deer tracks crossing from Melville Island to Sabine Land.

19th April.—Examined the shoeing of the runners. Out of sixty-eight rivets in my sledge, thirty-two were found broken, and fourteen rivets were broken in the "Hero;" in fact, all the rivets in the "dead-flat" of both sledges are gone, but near the extremes where there is little or no spring in the runner they are as firm as ever. I also found that the other runner of my sledge was sprung.

Started under sail at seven o'clock. As we approached the shore, we found the ice less rugged. Reached the cape just in time to get a meridional altitude, whilst the parties were at lunch. Saw a herd of 16 or 17 oxen moving slowly to the south-east, and two reindeer. Mr. De Bray walked a short way inland, where he saw two oxen and wounded one of them, but it escaped. Crossed from Cape Fisher to the next point of land, subsequently ascertained to be an island, and encamped upon the ice about a mile beyond it, at 4, 30, p.m.

The character of this land differs from that about Point Nias; the hills in the interior are very lofty, and from them the land gradually slides down towards the sea, terminating in bold points. In the island a dark hard stone abounds in the sides of the ravines and upon a rocky eminence in a little peninsula, appearing to protrude through the sandstone; it contains impressions of fossil corals. On the eastern extreme of this island Mr. De Bray found numerous small fragments of coal.

About Cape Fisher the traces of oxen and deer were very numerous, although we saw scarcely any vegetation.

Observations 19th April.

Noon for La On Cape F	titude. isher	Travelled in to Cape Fisher 4½ miles.
Chronometer.	<u> </u>	Temperature $+ 2^{\circ}$ Index corr. $6'$ 10" $+$
6 54 26	50 26 50	Crossed from Cape Fisher to
7 00 45	27 40	Middle Point S. 9° E. (Com-
03 35	27 00	pass) 31 miles, and from
08 35	27 00	thence to encampment 1
09 50	26 40	mile.

At Encampment.

P.M. Sights for time. Temperature —8° 6' 10" Index corr. Chronometer 10 to Middle Point h. m. s. (Cape Fisher just shut in.) -31 34 10 11 38 54-Chronometer. L distance. 39 26 29 50 11h, 43m, 15s. 104° 5′ 5" 39 56 26 10 North extreme to depth of Bay-71° 31' 40 31 22 20 Depth of Bay to Middle Point 106° 00' 40 58 18 40

Journal of Commander McClintock.

20th April. - A most beautiful bright morning; started at a quarter past five for the next point, which shuts out from our view the land beyond it. Crossed several deer-tracks going south-eastward.

After rounding the point, we occasionally got upon glassy ice and made good progress before the wind, which now blew strong, raising up the snow in drifts. At 10h. 15m. three oxen were seen near the beach and a herd of 15 further off. Stopped the sledges whilst Mr. De Bray and I went in chase of the former. I was fortunate enough to approach unseen, and to shoot a bull; although at our first appearance all three of them galloped away, the two survivors now stood resolutely facing us, and when the party 5h.0m. am. came up to carry down the meat, we were obliged to pelt them with Temperature -16°. stones to get them to move away; but once having commenced their Noon, retreat, they gallopped off with surprising speed up the hills for nearly S.E. 6 to 7.0.c z. Temperature + 8°. two miles.

This was a welcome supply of fresh beef; our appetites have so greatly increased since leaving the ships that we could easily consume double our allowance. Saw four reindeer.

Encamped here at half-past twelve; the weather being severe and snowdrift very thick.

The most distant visible land ahead of us is a low point about half a Travelled, 5 hours. mile off.

The glassy ice passed over to day was most beautifully transparent and blue; through it the sandy bottom could be distinctly seen, and the few lee-noted in remarks. small tufts of sea-weed frozen in it at different depths looked exactly like Detained by weather and prothe mosses in agate. Off shore the ice is very rugged, but unbroken.

Courses.—To north extreme 3 miles (see tr. bearing); thence along shore N. W. by W. & W. (tr.) as nearly as could be ascertained in the thick snow-drift.

13th March. Lunched, 0. Encamped, 141. Distance, 7 miles.

21st April.—A few slight cases of snow-blindness having occurred, I took 2h. 30m. a.m. the opportunity of our early halt yesterday to change the hours of travelling. N.W. 2 o.c.s. Temperature + 8°. Sam. Temperature + 16°. Started at 2h. 45m. A.M.; rounded Hillock Point, so named from the shingle Temperature + 21°. being confusedly arranged upon it in heaps of 20 and even 60 feet high. There is no evidence of recent pressure upon this shore. Here the hills approach within a mile of the sea, but their clevation is not above 500 feet; the lofty range is further inland and is intersected by numerous deep ravines, at right angles to the coast-line, and which is now tolerably straight. Much

snow-glare to day; some of the men have mnamed eyes.

Whilst crossing a bay and about a mile off the land, we passed four separate tracts of lemmings travelling in for the land. If these little creatures Lunched, 1. Lunched, 1. are migrating across the ice, it would seem to be from some land in the Encamped, 131. Distance, 9½ miles. N.W. (true.)

Lunched, 1. Distance, 9½ miles. N.W. (true.)

Encamped at a quarter before one o'clock. My sledge's crew are unusually Icc. old flow tired; the fishes have stiffened the sledge very much and it does not drag so drift. easily; the flexible runner is far preferable to the rigid one.

22d April.—Started at two o'clock this morning; rounded Flat Point, 7h. 0m. a.m. + 14°. and saw the land still stretching away to the northward. Heard a ptarmigan Temperature + 8°. calling. After a most fatiguing march over hummocks with soft snow After a most fatiguing march over hummocks with soft snow Travelled, 94 hours.

The Lunched, 4.

Lunched, 4.

Lunched, 4.

Lunched, 4. between, we encamped at noon about two miles from Long Point. lofty hills inland of Hillock Point recede from the coast, trending away about Encamped, 123.

W.N.W. Vegetation is more abundant here than we have found it since Distance {S.W. 2 } 7 miles. crossing Melville Island; traces of animals are numerous, but no recent lee, in-shore, deeply covered with snow; off-shore, old and tracks.

Snow soft after yesterday's

2h. 0m. a.m. Calm, o.s. Temperature + 1°.

very rough.

12h. 40 mm. N.W. 2 h c. Temperature + 2°. 6h. 0m. a.m. N.W. 3 h c. Temperature + 12°. 1th.0m. a.m. N.W. 5 to 6. b.c.z.; temperature + 4°.

Sixteenth March
Travelled, 94 hours.
Lunched, 4
Encamped, 14\(\frac{3}{4}\)
Distance, 8 miles,
W.S.W. 2\(\frac{1}{2}\)
S b.E. 5\(\frac{1}{2}\)
lee—as yesterday.
The 20m, a m.
N.W. 5 c.z.
Temperature +11°.
6h. 20m, a m.
W.b.N. 6 b.c.
Temperature +12°.
10h 0m a.m.
W.b.N. 4 b.

Temperature - 5°.

Temperature -11°.
10h. 0m. am. Do. weather.
Temperature -3°.

Eighteenth March, Travelled, 84 hours, Lurched, 4, Encamped, 134. Distance—
S.E.b.S. 3' S.E.f.S. 3' S.E.f.S. 5' S.

8h. 0m. a.m. N.W 3 b c. Temperature = 6°.

Nineteenth March.
Travelled, \$\frac{1}{2}\$ hours.
Lunched, \$\frac{1}{2}\$.
Encamped, \$14\frac{1}{2}\$.
Distance—
S.F. 18.
S.S.W.\frac{1}{2}W.
2\frac{1}{2}\frac{2}\frac{2}{2}\frac{2}\frac{2}{2}\frac{2}{2}\frac{2}\frac{2}{2}\frac{2}{2}\frac{2}{2}

8h 0m. am. N.W.-ly. 2 b c. Temperature, zero. 23d April.—Started 12h. 40m. a.m. On rounding Long Point we came in sight of and travelled direct for, Grassy Cape, against a very cold north-west wind. Encamped at 20 minutes before 10 o'clock. Crossed over some low points during the early part of this march; the few mud-heaps pressed up upon their extremes alone pointed out the boundary between land and sea.

24th April.—Started at 1.20 A.M. When passing Grassy Cape about two hours after we saw a ptarmigan and a herd of 18 reindeer; one deer had a single antler, the other 17 had none. Mr. De Bray shot a doe. On the south-eastern slope of the cape there was more grass than we have hitherto seen. Passed the tracts of a few deer travelling southward over the ice; Found the ice and snow generally smooth in shore, but the former is very old and rugged in the offing. When a few miles north of Grassy Cape, we saw the first heavy masses of ice; there were only a few of them, lying aground and about 20 feet high; this ice is very similar to that off Cape Dundas. Encamped at 9h. 50m A.M. We have had a very severe march, but anticipate a good venison supper. All the land near the coast from the mount in Mount's Bay to here is very low, except Grassy Cape, which is the extreme of an oblong mass of table land, conspicuous above the general level, and lying nearly at right angles to the coast-line.

25th April.—Started at a quarter before one o'clock. The morning is very cold, and the land is low and uninteresting; travelled close along it for several hours, and then across a bay towards some high land. Encamped at 10 o'clock in this large bay about a mile and a half off shore.

As we advance we find stronger symptoms of occasional movement in the ice; it is almost always such as we call "heavy floe," of two or more years old. There is seldom any pressure on the beach, and the tide crack is often scarcely discernable.

Nothing seen except the track of one wolf and of two or three foxes.

Started again at 11h. 15m. p.v.; at midnight the sun was one diameter high, with a vertical column of bright rays ascending from it, and a parhelion on each side.

26th April.—Reached Depôt Island, and encamped upon its east side at eight o'clock.

Buried a depôt of five days' provisions for our return, and left a record of our proceedings in a cairn upon the top of them.

Thomas Hood (marine,) is unwell; he has been spitting blood, complains of a severe pain in his side, and giddiness; gave him aromatic spirit and a warm drink.

P. M. Started at half-past ten; travelled for the next point of main-land, distant three miles, and from thence along shore to the N.N.W. (true.)

27th April.—An extraordinary degree of refraction. Grassy Cape appears very high and close to us, instead of being twenty-five miles off and scarcely visible above the horizon.



Grassy Cape, strongly refracted, and its reflection above it.

Saw refracted land in the north; its eastern extreme is abrupt, but to the north-west it stretches away and is lost in the distance.

There is also an appearance of land bearing E.N.E. This powerful refraction lasted about an hour; it appeared only to seaward, that is, between north and south-east; the sky became clouded over just before it ceased. Encamped at Sh. 10m. A.M.

Hood has been quite unable to work since before luncheon time yesterday, nor do I think he will be able to drag any more. Mr. DeBray and I have tried to cure him, but his malady baffles our medical skill; he suffers much from some internal hurt or strain. Some fresh deer tracks going southward were

Twentieth March. Travelled, 9 hours Lunched, 4. Encamped, 14 seen to-day. The land is now of moderate elevation, with gentle slopes; Distance, 9 miles. Ree-hummocks along shore we can discover but little vegetation on it. The snow is soft and our snow deep and soft. progress therefore is both laborious and slow.

```
A.M. Observations, 26th April.
      For Time.
                                                   Temperature - 6'
Chronometer.
                                                   Index corr. + 6' 10"
  h. m. s.
                                                        h. m.
            43 23 40
  3 45 58
                           to Hummock
                                                        3 49 <97° 15'
    46 27
                26 50
                                Hummock to Grassy Cupe
                                                             < 80
 47 01
                30 20
                           Noon Observations.
     For Latitude.
                                                  Temperature-4°
                                                  Index corr. + 6° 10"
Chronometer.
                                                      h. m.
  h. m. s
               54 4 50
  6 57 00
                                                      7 19 <278° 39"
                              $ to Grassy Cupe
  7 00 55
                                            Approximate Azimuth.
    02 35
                  7
                   20
                                        Chronometer.
    13 10
                 7
                    50
                   20
                                          h, q_{to}, s.
                 7
    15 38
                                                      φ N. 55° E.
                                          7 35 00
                      Extremes of Land S.W. b. S., & N.W. b. N. (Compuss)
```

1.M. Observations, 27th April.

For Time. Chronometer. h. m. s. 3 34 38 42 45 50 35 11 49 30	Temp. zero. Index corr. + 6′ 20″ o to North-west extreme 3h. 38m. ∠ 98° 5′ 00″ Last Point to Grassy Cape - 15° 0′ 0″ Grassy Cape to N. W. extreme 99 0 0
35 46 52 30	North extreme to (Emerald) 4+ 0 0 Isle) N. W. extreme, } 4+ 0 0 N.B. This "N.W. extreme" is the z.t. of Emerald Isle. which subtends an angle of 2°. "North extreme" is the continuation of this land.

Noon Observations.

Thronometer.	<u>o</u>	
h. m. s.	o = "	
7 7 40	54 30 40	$Temperature + 2^{\circ}$
10 55	30 50	Index error + 6' 20"
14 05	31 00	
17 30	29 40	1
19 10	29 00	

P. M. Started at 10h. 15m. During this march we gradually turned 10h. 0m. p.m. away much more to the westward, following the coast-line. Saw that the West 4 b.c. Temperature, zero. land in the north-east is an island. Its agreeable aspect subsequently gained 4h. 0m. a.m., 28th. for it the flattering title of "Emerald Isle;" but in these regions, where any- Do. weather. Temperature thing green is a rarity, the term has only a comparative meaning.

28th April.—Encamped at a quarter before eight this morning. Hood suffers less pain but is very weak. This land becomes gradually lower as Travelled, 9 hours. we advance; here it is very low, and there is no ice-pressure on its shores. Encamped, 134. The refraction has lifted up to our view very distant land lying beyond our Distance. 9 miles. next extreme of Melville Island, and stretching across to Emerald Isle. Ice—tolerably level Whether it is connected with this shore or is the opposite side of a strait I cannot hazard a conjecture at present. A ptarmigan was the only thing seen to-day.

A.M. Observations, 28th April.

For To	ime.	Temperature $+1^{\circ}$. Index corr. $+6^{\circ}$ 20"
h.· m. s. 3 28 02	⊙ 42° 28′ 20″	Courses travelled. S.S.W. 3 mile
28 37 29 15	32 30 36 20	$S.S.E. \stackrel{4}{\downarrow} , S.E. \stackrel{4}{\downarrow} S. \stackrel{3}{\downarrow}$ Compass.
	`	$3 Z \frac{5.32.3 \times 4}{4}$

Noon. -4°.

Twenty-first Marc

Journal of Commander APClintock,

Noon Observations.

Watch. h. m. s. 12 10 00 18 00 20 30 23 30	⊕ ;;	Comparison. h. m. s. Watch 12 48 00 Chronom. 6 54 30 Watch fast 5 49 30
25 00 28 00 32 00	39 40 42 20 46 20	M. De Bruy's meridional altitude. 55° 3' 00" +6 20
		' <u></u>

o to Peninsula (Cape Scott) P.M. before starting

Time. Distance. ⊙ Temperature, +4°.

Chron. 4h. 5m. 30s. 40° 36′ 00″ 4° 52′ 06″

1 00 1 00

9h. 0m. p.m. W.S.W. 4 h.c. Temperature + 4°. 7h. 0m. a.m., 29th. W.S.W. 2 h.c. Zero

Twenty-second March. Travelled, 94 hours. Lunched, 4. Encamped, 144 Distance, 54 miles. Ice—very rough, with deep snow P. M. Started at nine o'clock this evening. Crossed over the neck of a little peninsula, which is the northern extreme of this part of Melville Island, and on which a cairn and record of our proceedings were left. Proceeded direct for the next point of land. Clear weather with very strong refraction, throwing up the land nearly all round us. I left the sledges under the guidance of Mr. De Bray, and walked eight miles towards the nearest refracted land bearing north-west, without appearing to diminish the distance much; this walk, however, satisfied me that it is not connected with this land.

29th April.—Encamped at seven o'clock in the morning, two miles off shore. At eight o'clock the refraction ceased, and the whole of the distant land, which extended from east to west and had puzzled us so much, disappeared also. Mr. De Bray saw three oxen and two ptarmigan. The fine weather of the last few days has enabled us to dry our sleeping bags and furs; they had become very stiff and heavy from the quantity of frost in them.

A.M. Observations, 29th April For Time. 6 20 Temperature, zero. Index cor. 0 Chronometer. φ to Cape Scott. h. 111. 8. 2h. 25m. 00s. 2 37° 38 00" 2 2/ 32 35 39 50 Courses, S.E. $\frac{1}{2}$ S. $\frac{2}{6}$ miles. $\frac{1}{6}$ Compass. 22 28 46 50 23 24 53 10 57 40 24 02

Noon.

Temperature, +7. Index cor. +6° 30"

For Lat Chronometer	. · · · · · · · · · · · · · · · · · · ·		For Var	iation.
h. m. s		"	Ch $ronometer.$	φ
7 11 00	55 41	10	h. m. s.	ó <i>1</i>
14 00	41	30	7 29 40	3/2 30
17 30	41	10	33 30	311 00
19 00	40	50	35 20	3/0 50
21 10	39	40		

9h. 0m. p m W.S.W. 3 b c. Temperature, zero.

3h. 0m. Temp -8.

8h. nm. W.S.W. 1 b c. Temperature - 4.

ą

Twenty-third March.
Travelled, 9½ hours.
Lunched, 4.
Encamped, 14.
Distance, direct for C. De Bray,
10 miles.
Loc—noted in remarks.

P. M. Started at 9h. 10m. The wind felt unusually sharp to our faces, after yesterday's bright sun. The sledges crossed a little bay filled with hummocks and loosely packed ice, whilst Mr. De Bray walked along the shore. In this way the shores of the bays were always examined when they could not be satisfactorily scrutinized from the sledges. Mr De Bray reports the land to be almost quite barren.

30th April.—Passed over the extreme of Sandy Point; saw on it the footprints of an ox and a ptarmigan. The coast now trends south-west and is extremely low, but, as the land recedes from it, it gradually rises. The visible extreme of Melville Island seen from here is a noble bluff headland withlofty hills adjoining it, exactly resembling those inland of Cape Fisher. The opposite side of the strait appears to be 25 miles distant; it is not so high as this land, and its extremes are low and indistinct; I had an excellent view of it from the top of a hill. Found plenty of a stunted description of moss, but hardly any grass. Saw a few fox tracks coming from the westward, also, some lemming tracks. Shot a brace of ptarmigan. The ice is tolerably smooth, and the wind has been blowing very steadily

through the strait for the last few days. Very strong refraction all night; • at times we could see two distinct images (or reflections) above the object. Encamped at 7h.10m. A.M. close to the shore.

Commander M'Clintock.

A.M. Observations, 30th April.

For Time	·		Temp rature, -+°	Index cor. +6' 30"
" Chronometer.	<u>o</u>		For	Variation.
`h. m. s.	<i>。</i> =	"	h. m. s.	
2 32 48	37 24		2 41 18	N. 18° W.
<i>33 29</i>	`~~ <u>2</u> 9	10	42 24	19.
34 <i>25</i>	35	30	43 22	19
35 12	41	00	44 04	19
ī.			44 45	$18\frac{1}{2}$

S.W. Bluff (Cape De Bruy) to O _ 2h. 38m. 18s. - 108° 48', 00"

- - Compass bearing, N. 272° W. The bluff on refracted land, N. 222° W. (North-west bluff.)

Noon Observations.

For Late	0	Temperature, - Index correctio	+ 10° n, + 6′ 45″
h. m. s.	。	For Va	riation.
7 14 13	56 28 40	h. m. s.	0 1
18 30	29 40	7 38 10	ф 303 30
20 20	29 10	40 40	303 00
22 05	28 30	41 55	<i>303 00</i>
24 25	<i>2</i> 7 00	43 25	<i>302 00</i>
26 00	27 30	45 10	301 00

Started at nine o'clock; travelled for the extreme bluff, Cape 9h. 0m. p.m. Mr. De Bray and I walked nearly round a deep bay and Calm c. Temperature +8°. De Brav. along shore for several miles; passed three deer tracks crossing the strait to the north-west, and saw a few tracks of foxes, lemmings, and ptarmigan; a few of the latter were seen. The snow has become soft, and the ice beneath it being old and rugged, our labour is very severe.

1st May.—Encamped at seven o'clock this morning. I purpose taking 2h. 30m. a.m. on the "Hero" for one march more only; then I shall reduce my party to Calm b.c. Temperature -11°. eight, deposit surplus provisions, and exchange sledges, as mine is too much 7h. 0m. a.m. injured for a protracted journey.

Before proceeding from this encampment we fortified ourselves with a hot meat breakfast instead of the usual cold bacon one; also washed our faces. The "scrub" was refreshing, and would have been delightful, but for the frostbites and blisters, which had hitherto been almost hidden by a coating of filth. Blistered and frost bitten faces and sore lips are the "favours Twenty-fourth March.' of the climate" at this particular season; we have fairly earned them by Lunched, 9 hours. Lunched, 9. Lunched, 1.

I think it probable that we may meet the "western division," and we wish, of course, to look as respectable and clean as circumstances will Ice—rough.

permit. Let a reef out of our tent, which has increased its length from 12ft. 4in. to 14ft. 4in.; it now affords luxurious space for 11 persons.

A.M. Observations, 1st May

Noon Observations.

21.447	. 0000100000000, 100 112	wg.
Chronometer.	<u>o</u>	Temperature, -5°
h. m. s.	,o 📅 " ,	Index corr. + 7' 10"
2 9 43	35 14 00)	•
10 15	17 50 Fo	m tim a
10 53	21 50	n vonce.
11 37	27 10)	-

Temperature, $+6^{\circ}$. Index corrections, +7' 30"

	For	r La	titude.	, ,	0		•		For	Variation.		
h.	m.	8.		٥	7	"		h. m.	8.	0	,	
7	16	07		57	19	10	1	7 42		φ N. 63	40	E.
	19	15			19	10		46	00	62		
	21	00			18	30		47	0 O	63	00	The
	23	40	,		17	50		48	00	65	00	needle is
	26	00			17	00		49	00	65	20	sluggish.
_								51-	50	- 63	30	

Journal of Communiter McClintock.

		ı. s.		•	For Va			
West Extr. of North land to Ol (Point Wilkie) to Ol	8 /	n n	1 70	50	_ Sparc .	Needle.		
(Point Wilkie) 1		, ,	215	•/(/	h. m. s.	o	•	
to C. De Bray					8 21 15 ¢.	J. 287	00 W	Γ.
C. De Bray to height over great					23 20	287	30	
dark cliff in depth					24 10	287	45	
Round Hill to Quoin Hill -			8	56	25 00	287	30	
Quoin Hill to North-east bluff	-	-	97	00	25 50	287	00	
	-	-	55	00	Quoin Hill N.1	$V \downarrow V$		
North-west bluff to Point Wilkie	-	-	16	00	Great Ravine 1			
					North-west blug			

9h, 0m, p.m. N.E.-ly I b c. Temperature -5°.

P.M. Started at nine o'clock, a most delightful evening. I walked to the land, crossing the mouth of a rather deep bay, which Mr. De Bray will examine on his return. The ice is now ordinary "pack;" there is no pressure on the shore. We have left the low land behind us; here, it rises abruptly into lofty hills with bold outlines, and is intersected by numerous deep ravines. This part of Melville Island is very beautiful dark land, not much covered with snow; found grass, saxifrages, and poppy, but hardly any moss. Saw several large lumps of gneiss, one very large one had the rounded form of a boulder; it was 40 or 50 feet above the sea, was about six feet in diameter, and contained numerous coarse garnets. The first Tracks of foxes and ptarmisnow buntings of the season were seen here. gan were numerous, and there were also two fresh wolf tracks coming from the south-west.

In. One am. Temperature - 1212.

2nd May.—After luncheon we came to heavier "pack," and were obliged to keep in for the shore, along which we travelled over smooth ice, and encamped upon the beach among some pressed-up mud heaps at half-past six. The hills rise directly from the beach and are so steep that they throw a broad shadow upon the ice; within this shadow we found the snow quite hard. Three ptarmigan were seen this march. Commenced digging a pit to receive the depot of provisions, and building a cairn. The beach is frozen earth without stones. Hood has been unable to work since the beginning of his illness, he still suffers from internal pains; he therefore returns with the "Hero," exchanging with John Drew, A.B. The stokers, Joseph Smithers and John Coombes will also return, as their services are required

Th. Om. a.m. Temperature -4%

> on board. In the evening after breakfast these exchanges were effected, also an exchange of tents and sledges. The return party was completed with 11 days' provisions to take them to Point Nias. Twenty days' provisions were stowed upon my sledge, and the remainder, amounting to about 30 days' allowance, together with all extra clothing and every disposable article, was secured in depôt. A cairn was built, and record placed in it, and having obtained satisfactory observations for latitude, longitude, and variation, we were prepared to "part company."

Twenty fifth March. Travelled, 9 hours. Lunched. & Encaraped, 134. Distance, 94 miles L. J.N. (compass.) Ice—pack off-shore. Detained securing depot and building a cairn, 2 hours.

I gave Mr. De Bray short written orders for his guidance, and a note for Capt. Kellett detailing my proceedings. He started at half-past nine and

was soon out of sight.

A.M. Observations, 2d May. Chronometer. h. m. s. le. To. 8. lo to Quoin Hill, 2 31 07 >54 08 30 2 28 22 37 54 50 Altitude of Quoin Hill, 0° 21' 0" 29 01 49 20 Temperature, 4° 38 04 40 29 42 Index corrections, + 7 20"

Noon Observations.

Chronometer. h. m. s. 7 16 05 —— 18 15 19 50 21 45	⊙ , 58 07 30 7 50 7 30 7 10	Temperature, + 13°. Error, + 7' 20" Extreme of this land, N. 72° E. 1½ mile. Point Wilkie, S. 3° W. about 20 miles. Quain Hill to N.W. bluff, 96° 25' N.W. bluff to Point Wilkie, 10° 00' ., extreme beyond, 19° 40'
23 30 25 45	7 00 6 00	

P.M. Observations.

31 11 50

30 59 10

7 50

3 00

Chronometer.

h. m. s.

5 05

5 41

6 23

6 54

Temperature, + 6° Index corrections, + 7' 20" Time. azimuth. h. m. s. φ N. 217 50 W. 8 45 10 20 217 00

218 00

11 27

Journal of Commander M'Clintock.

P.M. Started at 9h. 50m. and travelled close along the beach under the shadow of the hills; the ice was tolerably smooth, and having a greatly Calm and cloudy reduced load, made fair progress. I walked over some of the hills and Temperature +6° found them to be almost quite barren; their surfaces are composed of slaty sandstone and clay. The hills immediately overlooking the strait 2h 30m a.m. 3d. are from 300 to 350 feet high; upon their slopes we found a great deal of SW-2 os. are from 300 to 350 feet high; upon their slopes we found a great deal of Temperature, zero. a dark hard stone, more resembling clay iron-stone than any other. The 7h om a.m. hills in the interior rise several hundred feet higher. After travelling nine or Temperature +3°. ten miles, we came to much lower land, and at the end of 12 or 13 miles encamped upon a more fertile shore, where I saw the skeleton of an ox, Lunched, \(\frac{1}{2} \) and shot three ptarmigan. There has been considerable ice pressure Encamped, 13.

Upon this beach; large masses having been forced up on it, six or eight Distance, 12 miles. Ice—inshore, chiefly last winger and large a feet above the level of the floe.

Twenty-sixth March. ter's, and level.

3d May.—Passed twelve deer tracks to-day, nine of them coming from the north shore of the strait, and three going to it; fox tracks are abundant.

P.M. Observations, 3d May.

Temperature, + 11° h. m. s. West Extr. of North land (westward of Pt. Wilkie), to Sun, 9 38 00 \(\tau 108 30 00 \) Àltitude, O 26° 53' 00". No error.

West Extr. of North land to r. tan. Eglington Island 55 20 near Cape on ditto 56 20 ,, 83 50 r. tan. Table Mount " " r. tan. Dark Point 92 53 (More land to the left, but very indistinct.) next extreme (Terrace Cupe) 129 50 Altitude of ditto 00 15 Compass Courses. E. $b\bar{y}$ S. 2 miles. 27 E. 1 S. 27 $2\frac{1}{4}$ E. by N.77 E.N.E.2 27 N.E. by E.22

Bearing of ditto Hills in depth of Haven, N. by E. - N. 81 30 E. Altitude of ditto, 2° 55' 00" . ₽ 1. m. s.

10 50 10 Temperature, — 4°
44 00 Error, + 7'20"
39 30 Ice horizon.
34 20 Dip, 5 feet. 2 30 10 1 to Terrace Cape. 2h. 35m. 45s. 93° 32′ 31 55 33 05

r.m. The morning mists passed off and the day was beautiful and clear. Land is seen nearly all round. We are almost at the mouth of a most magnificent haven running in to the eastward, and in which the ice is perfeetly smooth. The distant land across the head of it is mountainous, cut up by numberless ravines, and resembling a vast assemblage of peaked hills. On the south side of the haven is a very remarkable dark steep cliff 930 feet high; it is the highest land bordering the coast which I have seen. We have recognized it when 45 miles distant, and I am sure it may be seen much farther in clear weather.

The view of this haven and the neighbouring land forms by far the most beautiful Arctic scenery I have ever beheld. The visible extreme of Melville Island is a bold terraced headland 750 feet high, and very much resembling Cape Dundas. To the west the land is much lower, and just now is so much distorted by refraction as to appear like a group of islands.

Started at twenty minutes before eight this evening, the sledge proceeding 7h, 40m. p.m. direct for Terrace Cape, whilst I walked across the haven examining its Calon, b.c. depths with my glass, and from thence along shore to the south-west.

4th May.—At half-past one this morning, when we halted to lunch, the Calm, b.e. temperature was 18° below zero! Encamped at a quarter past six off the Temperature - 18°.

6h. 30m. a.m. Calm, b.c. Temp, rature -10°.

Twenty seventh March.
Travelled, 10 hours.
Lunched, 4.
Encamped, 133.
Distance, 11 miles.
(N. 82° E.)
Ice—n8ted 1 remarks.

The ice has been level, and has probably entrance of a deep bay or inlet. been formed last autumn, but the snow is soft and deep. We have had very strong and remarkable refraction all night, throwing up some portions of Eglington Island, and exhibiting inverted images, without affecting certain intermediate parts of the same land. The shore I walked along between the haven and deep bay, off which we are now encamped, has a northern aspect, and with the exception of some ridges on the beach, forced up at various periods by the ice, it is deeply covered with snow. Along the tops of these bare ridges ptarmigan have been searching for food. Off each ravine there is a low projection of shingle mixed with muddy débris, and on their south-west extremes, where the pressure has been greatest, the ridges are highest, rising several feet about the point on which they are heaped. Some that I noticed were 25 feet high, and with large blocks of ice imbedded in them. The land in the interior is lofty and appears to be traversed by ravines in all On the southern side of this great bay (Ibbett Bay) stratificadirections. tion appears, dipping slightly to the south-west.

A.M. Observations, 4th May.

For Time.	Temperature, -10°
Chronometer. h. m. s. 2 5 28 36 15 40 7 17 29 10	Index corrections, + 7' 20" Terrace Cape, N. 82° E., its altitude, 0° 39' 00" North point of Ibbett Bay, N. 32° W. Last extreme (C. De Bray?, S. 87° W.
8 40 39 20	
10 16 51 10	

Noon Observations.

Chronometer.		Temperature, + 5°
h. m. s.	o = "	Index correction, + 7'20".
7 1 27	59 47 30	For Variation.
4 08	48 50	h. m. s. $h. m. s.$
9 42	51 20	6 58 15 \$\phi N. 56 E. 7 38 30 \$\phi N. 69 E.
11 05	52 00	7 06 10 60 39 20 68
15 45	52 50	07 15 59 40 20 70
18 40	<i>53 10</i>	12 40 62 41 30 69
21 20	53 10	13 30 64 42 10 70
23 10	<i>52 50</i>	42 50 71
25 40	52 10	Haven Cliff, N. 70° W.
27 10	51 50	
28 15	51 30	
33 30	49 10	
36 30	47 30	

8h. 0m. p.m. E.N.E. 2 b.c. Temperature -1°. 1lt. 45m. a.m. Temperature -8°. 6h. 30m. a.m. Temperature -1°. N.E. 2 c.

Twenty-eighth March. Travelled, 9½ hours. Lunched, ½. Encamped, 15. Distance 11½ miles (N. 80° E.) Ice, greater part good, latterly packed.

Off-shore 200 yards.

Started at eight o'clock this evening.

5th May.—Encamped under the cliffs about two miles north of Terrace Cape at 6h. 10m. A.M. Passed the tracks of a few deer crossing from Eglington Island, and shot a ptarmigan. The coast line is now a noble range of cliffs 600 or 700 feet high, broken at intervals by wide ravines. I intend sending back the sledge with six men, to search Ibbett Bay, and proceeding myself, with two men and the little "Satellite" sledge, for about 20 miles further, in the hope of meeting Lieut. Mecham and arranging with him for the complete search of the land to the north, that no part may be omitted, nor any valuable time lost.

Noon Observations, 5th May.

Chronon h. m.		, <u>o</u>	,,			perature, + 15° ex correction, + 7' 20"
7 3	0	60 41	10	Sun i	indisting	
5	0	43	00		For V	Tariation.
10	15	45	10	h. m.	8.	•
14	30	46	00	7 13	00	φ N. 299 W.
15	35	46	10	17	30	298
20	45	45	40	18	00	29 8
22	10	46	20	25	45	296 1
23	35	45	30	Terro	ve Cane	N. 86° E. 2 miles.
**************************************	 -			C. Dc	Bray, S	iffs, N. 88° W. 4 miles.

P.M. Started at 9h. 20m. with the "Satellite," manned by Hy. Giddy and 9h. 0m. pm. John Drew, and laden with six days' provisions and our blanket bags. At the Temperature +8°. same time the "Star of the North" under the charge of Geo. Green, quarter-master, proceeded to examine Ibbett Bay. I appointed the N.E. part of its entrance as our rendezvous on the fourth day. Saw five deer coming towards us from the nearest point of Eglington Island, one of which I was fortunate enough to kill at 190 yards. It was a fine buck, in good condition. Took a portion of the meat with us, and buried the rest in a cleft in the ice.

On reaching Terrace Cape we saw an exactly similar one about 25 miles

Terrace Cape is the loftiest, most prominent, and steepest of this range Temperature -10. of precipitous cliffs. Although the turn of the coast line is very gradual, the cape may easily be known by the absence of ravines, and those nearest it on each side diverge, showing that the cape is the extremity of the central To the south-west of the cape there has been a very "heavy nip," the floe having been forced up against the cliffs to a height of 40 or 50 feet.

Most of the ice is very heavy and old, but under the shadow of the cliffs

the snow is still hard, and travelling good.

6th May .- Passed numerous deer tracks, all of them crossing from Eglington Island to Terrace Cape, and thence along shore to the northeast, until the ravines afford them access to the interior of this land. After crossing a very deep bay similar to the one passed yesterday, we encamped on om a.m. Here commences another range of cliffs which West 2 h.m. Temperature + 3°. at nine o'clock on the land. continue to the south-west. Found more vegetation upon these slopes than I expected, particularly as they are exposed to the N.W. Saw several tracks of hares, which hitherto we have rarely met with; also a wolf track, but no traces of deer since passing Terrace Cape. From the top of a hill I saw all round the bay distinctly, and have named it after the senior engineer of the "Intrepid," Mr. Purchase, whose voluntary services as one Lunched, ± of a sledge's crew, employed in carrying out our depôt provisions last autumn, fully entitle him to this honorary distinction.

The ice has been smooth along shore, but the snow is soft, except close Detained procuring game, 2½, der the shadow of the cliffs. Had venison for supper and breakfast. under the shadow of the cliffs.

3h. a.m. 6th. Calm., b.c.

Twenty-ninth March. Travelled, 9 hours. Encamped, 13. Distance, 154 miles. Ice-noted in remarks.

Noon Observations.

		<u>Q</u>		Temperature, $+$ 7°
h. m.	8. °	7	"	· Index correction, - 1' 00"
7 14 4	1561	56	00	- 10 to bluff in bay, 7h. 1m. 20s 104° 44'
17 3		56	00	" last of C. Terrace cliffs 77 42
18 4	15	56	00	,, nearest Pt. Eglington Isld. 121 00
20 1	0	57	00	Last of Cape Terrace Cliffs to west \
21 3	30	57	00	Last of Cape Terrace Cliffs to west } 68 00 cxtr. Eglington Island }
25 2			00	Travelled across Purchase Bay, 61 miles.
N_{c}	ext visible	ext	reme,	being part of the range of cliffs, E.S.E. 13 miles.
T_{2}	rend of th	is 8	ide of	the bay is N.W. by N.
				W. 9 or 10 miles

P.M. Started at ten o'clock. Passed over two miles of smooth ice, and then Temperature -11°. came to very heavy polar ice, but without its pressing heavily on the shore. 7th Moy.—Seeing that it would cost me a day's march to reach the next Temperature -3°.

Thirtieth March. cape in sight, and that Lieutenant Mecham would probably pass along here before crossing to the north-west, I halted at one o'clock, when 53 here before crossing to the north-west, I halted at one o'clock, when 53 Lauched, 4. miles from my last encampment, and built a cairn upon a conspicuous little Distance W.N.W. tr., 53. brow, 30 feet above the sea and at the base of the cliffs, and placed in it a We then turned back, recrossed Purchase

We north-west point at half-past nine.

Thence to encompment fee in remarks.

Building cairn, I hour.

9h. 10m. p.m. note for Lieutenant Mecham. Bay, and encamped upon its low north-west point at half-past nine. A strong breeze all day.

A strong breeze all day.

Travelled close along the cliffs all this march. P.M. Started at 9h. 10m. Picked up our depôt of venison, which had frozen in the exact shape of the cleft of ice, so that we could scarcely get it out.

8th May.—Excamped upon the south-west side of Ibbett Bay at Sh. 20m.

1 S.W. 1 m.o.
Temperature - 2°.
8h. 30m. Do. weather.
Temperature + 15°.

8th May.—Encamped upon the south-west side of Ibbett Bay at Sh. 20m. 1h. 0m. p.m. - 202.

Thirty-first

Built a cairn here, and left a record in it. The opposite point of the Lunched, 101entrance of Ibbett Bay bears S.W. b. W. (compass). During the day the Encamped 13. Distance, 17 miles. temperature rose to +20°.

Courses and Distances. $E_{-\frac{1}{2}}N_{-}$ $N.ar{E}.b.E.$

10h. 0m. p.m. Calm, b.c Temperature +2. 4h. 0m. a.m. North 2 b. Travelled, 10 hours. North 2 b.c. Temperature + 4°.

Building cairn, 1 hour.

10h. 15m p.m. Calm o.s. Temperature -- 10^.

oh, 30m. a.m. 9th. South 2 b.c.m. Temperature +10°.

Thirty-second March Travelled, 9½ hour. Lunched, ½. Luncamped, 13½. Distance — S.W.b.W. 8 miles. W.b.S. ½S. 3½

P.M. Started at a quarter past ten. Crossed the bay, and found my party all well; they were just preparing to start for Rendezvous Point when I arrived, and proceeded there with them, a distance of 3½ miles. There we found the "Satellite." Giddy having come straight across the mouth of the bay, 8 miles. Green has carefully examined the bay, and left a record near its head. He saw a herd of six musk oxen and succeeded in shooting one of them; it proved to be in excellent condition. Green has kept an accurate "log of his proceedings," whilst acting independently. He states, that at the close of his first march, he encamped within the western point of Ibbett Bay, having travelled 91 miles. The second march was across the bay, and inclining into it, for 62 miles, a hard day's work for four men, as he and a companion walked nearly round it, taking bearings of the points, &c., and rejoined the sledge after an absence of 14 hours. He describes the hills about the head of the bay to be of moderate height, with flat land between them and the shore. Besides the herd of oxen, he saw two reindeer and a bird supposed to be an owl; he found but little The third night his party were employed in fetching the meat to their encampment; and when about to start on the fourth night, I arrived.

Whilst detached, the sledge "Star of the North" has travelled 19½ miles, and Green has walked round the bay 26 miles.

The ranges of cliffs which I passed along last night and the night previous are of sandstone rock; the greater part is hard and dark, but with layers of the common pale reddish yellow colour occasionally appearing. Found small pieces of coal off two of the ravines. The ice in Purchase Bay was smooth, but with a few straggling masses of huge polar ice frozen in it. Here at Rendezvous Point tracks of hares have become numerous in the last few days; there are also fresh tracks of deer which have crossed from Eglington Island. Shot a brace of ptarmigan. Travelled direct for Cape De Bray until we encamped about a mile off shore at Sh. 20m. A.M. of

9th May.—The last two nights have been cloudy and without refraction. The snow is now so very soft, that dragging even a light sledge is by no means light work; but the weather is delightful for travelling, although still rather cold at night. Tuits of moss and the tops of stones are gradually peeping up through the snow, and as the season advances the animals appear to increase in numbers. I picked up two caterpillars to-day, the first insects seen. Three or four ptarmigan are usually seen every march, also an occasional snow-bunting. Fox tracks are very numerous, traversing both land and ice in all directions, but the majority are crossing to the northwestward, probably following up the ptarmigan. Lemmings are abundant, and these wonderful little creatures, which constitute the chief support of foxes, ravens, wolves, owls, and even every species of gull, are as active tourists as the larger animals, crossing these wide straits in all directions. Many reindeer have crossed from the north-west and gone into the interior; they seem to have hesitated about crossing our outward track, going along it a little way before doing so. Hare tracks are pretty common along the shore, and upon the sides of steep hills; they have not crossed the ice, so I suppose they have come down from the bare hill tops and rocky eminences amongst the cliffs which afford them a secure retreat; they also make burrows under the snow, but we have never found them in the earth like those of the fox and lemming. No traces whatever of the polar bear have been met with, and only a few tracks of wolves coming from the southward. No traces of the musk ox upon the ice or along shore; if they migrate at all, it is only from the interior to some favourite slopes upon the coast.

P.M. Started at 9h. 45m. A misty evening; could occasionally see Cape De Bray, for which we were cheerfully travelling across the floe after a sumptuous breakfast of fresh beef, in addition to our chocolate and biscuit. One gradually becomes more of an animal under this system of constant exposure and constant hard labour. Our immediate wants are our first care, and the most important of these is eating and drinking; at least, it is that which we devote most of our attention to. The men say they could not cat half so much at home as they can here, and even if they could, they would be ashamed to do so.

9h. 45m. p.m.
West 1 os.
Temperature + 10°.
4h. 0m. a.m.
Westerly 1 os.
Temperature + 10°.
4h. 0m. a.m.
W.N.W. 2 os.
Temperature + 15°.
Thirty-third March.
Travelled, 10¹ hours.
Lunched, ½.
Encamped, 13³.
Distance, 12½.

10th May.—Encamped about 6 miles from Cape De Bray and close to the shore, at half past eight this morning.

About three inches of snow has fallen during this march, and it continued to fall during the greater part of the day.

P.M. Started for the Cape De Bray depôt at 10h. 20m.

11th May.—Encamped beside the depôt at a quarter past three this morning. Dug it up, and secured it upon the sledge. Buried a record in the 3h, 30m. a.m. cairn. Obtained a fresh rate for my chronometer here.

For Time.	.1W. Observatio	ons.
2h. 51m. 20s.	45° 31′ 40″	Temperature, + 13°
52 18	38 10	Index correction, + 7' 30"
53 14	44 20	·
54 22	52 10	
35 32	46 00 20	

A fresh west wind all day.

P.M. Started at 7h. 20m. across the strait for Point Wilkie, where I intend 7h. 20m. p.m. making a fresh depôt of most of my provisions, and then proceeding to the south-westward to examine an apparent strate in the south-westward to examine an apparent strate in the south-one of the porth-one of the port

This day two years I thought myself extremely fortunate when I reached the shores of Melville Island with 34 days' provisions on my sledge; but now, after having travelled a greater distance from my ship, we are about to leave its opposite extreme with a sufficiency for at least 50 days, it may be supposed that our hopes are high indeed.

12th May.—The sledge seems unusually heavy. The freshly fallen snow 4h, 50m. a.m. is deep, and the old snow lies in furrows across our route and is almost as hard and polished (with the drift) as marble. Although the men work with great spirit, yet the labour was so severe that I encamped at 20 minutes past four, having come only 4½ miles. On re-calculating my sledge load I was greatly astonished to find that it amounted to a ton in weight, being just 280 Travelled, 84 hours. lbs. a man, instead of 215 lbs. as I assumed it to be; it seems wonderful Encamped, 154. that either sledge or men could stand such tremendous work. My horror at Distance this discovery was so great that even the chronometer was forgotten and Ice—indifferent floe allowed to run down. This accident was of no importance, as I had sights the day before and was still so close to the same position; but that my sledge was not broken, nor men knocked up, was a matter of sincere congratulation. The pride of the morning was thus most effectually checked. Snow fell at intervals during the day.

P.M. Left the half of our load and started with the remainder at ten 7h. 50m. p.m. minutes before eight this evening, advanced it about four miles and then Temperature + 8°. returned for the remainder.

turned for the remainder.

13th May.—Arrived with the second load and encamped at 5h. 10m. A.M. N.E-ly. 2 o.g. Temperature +5°. Since the latter end of April, the improved temperature has enabled us to 5h. 30m. a.m. dry our blanket feet wrappers and stockings in the open air, with the exception of the contact with the feet; they are, even still, Thirty-sixth March. invariably covered with frost when taken off. Since the ox and reindeer Travelled, 8g hours. were shot upon the 6th, we have had fresh meat suppers, and 3 lb. of permican Encamped, 154. each in addition to our breakfast.

P.M. Sights for Latitude and Time.

	1.00	1. N	முமை ரம	Menticee touce I one.
Temperature,	+	j°	•	Index corrections, + 7' 20"
Chronometer.		9	•	$Temperature, + 3^{\circ}$
h. m. s.	0	7	"	Chronometer. \odot
5 44 50	63	43	20	Л. т. s. ° ₹ "
46 30		41	50	11 30 30 33 53 10
47 58		40	20	31 30 46 30
49 46		38	10	32 20 40 50
52 2 5		35		33 2/ 33 20
54 55			50	35 00 21 50
55 30			20	(Terrace Cupe 11h. 42 92° 35'
Mark travelled for (bear 5h. 58m. 30s. —	rin	g S.	$2\frac{1}{2}W.)t$	o !⊙ , to Haven Cliff 13 50
5h. 58m. 30s		110		
			+ 720	Extremes of northern lands, 248° to 272°

Journal of Commander M'Clintock.

10h. 20m. p.m. Northerly 3 o. Temperature +7°. Do. weather. Temperature - 1°. 8h. 30m. a.m. Westerly 2 o. Temperature + 13°.
Thirty-fourth March.
Travelled, 5 hours. Lunched, 0. Encamped, 13. Distance, 61 miles. Detained by depot and cairn,

Temperature + 10°.

N.W. 1 o.m.s. Temperature + 7°.

Thirty-fifth March. Lunched, 1. S. 2°4 W., 44 miles.

Distance. S. 2° 1 W., 12 miles. Ice-as yesterday.

Chron. slow on App. Time. 6h. 45m. nearly.

Sh. 30m. p.m. Northerly 1 b. Temperature -3°.

2h. 0m. a.m. Do. weather. Temperature = 6°. 7h. 30m. a.m. N.E. 2 b Temperature + 4'.

Thirty-seventh March. Travelled, to hours Lunched. !. Encamped, 1. Distance, 13! miles. (S. 2' ½ W.) lee—indifferent floc.

P. M. Started at a quarter before nine o'clock. Travelled as yesterday, for a mark on the land near Point Wilkie, bringing on one-half of our load at a time.

14th May.—Encamped half a mile from the beach, having advanced 41' this march. At this encampment, being still in sight of the cairn of the 11th, where my last sights were taken before the chronometer ran down, I obtained all the observations I could wish for. Whilst the men were fetching on the second load I went on shore. The beach is of mud, is very low and has the footprints of deer and birds frozen in it. A few hundred yards from the beach there are steep hills about 150 feet in height, and upon the sides of these, in reddish coloured sandstone, casts of fossil shells abound; they are all small and of only a few varieties, the greater part being bivalves. Found here plenty of moss but scarcely a blade of grass. I saw a herd of 11 reindeer and had the good fortune to shoot three of them. On my sudden approach they ran off with great speed, but after reconneitering me from a hill trotted briskly back, halting for a few seconds every now and then. In this way they approached within about seventy yards when I shot two of them; subsequently they allowed me to approach near enough to shoot a third buck. Whether their natural curiosity prompted them to come towards me, or that they looked upon me as an intruder upon their feeding ground and wished to drive me off, I cannot tell; however, the supply of venison was decidedly most fortunate. Saw six ptarmigan.

P.M. Observations, 14th May.

For Time.		Temperature, zero.				
Chronometer.	。 <u> </u>	Index correction, + 7' 55"				
h, m . s .	0 ", "/	Terrace Cape 2984°				
1 22 28	50 07 20	Haven Cliff 326				
24 12	18 20	Quoin Hill 33				
25 14	<i>25 30</i>	Λ refracted mount - 97				
26 10	30 40	Reindeer Mount - 193 1\frac{1}{4} miles.				
27 11	37.00	Extremes of Prince Patrick's \ 101° to 227°				
28 02	£42 20	Land from \ \frac{707 \to 227}{227}				

Noon Observations.

	0	Temperature	e, + 8°
h. m. s.	。 デ 〃	For Va	riation.
5 16 00	65 23 00	h. m. s.	0 1
18 15	22 30	5 41 50	ф 295 30
22 10	22 20	45 15	293 45
24 12	22 10	46 30	293 40
25 30	22 00	48 05	292 45
26 40	21 45	49 40	292 30
28 35	21 10	- 51 00	291 40
31 55	19 50	, 52 30	291 00

P.M.**D** ① Obsd. Distance. Chronometer. Obsd. Distance. Chronometer h. m. s. h. m. s. 12 42 55 76 12 50 6 00 08 - 73 16 10 44 52 13 40 01 17 17 15 17 45 46 26 14 00 02 57 18 40 47 44 14 50 04 20 19 10 50 12 15 50 05 32 06 50 19 20 51 43 16 40 17 50 09 00 20 40 53 45 10 21 10 25

9h. 0m. p.m. Calm, b Temperature + 4°. 2h. 30. a.m. West 4 h.c. Temperature + 5°. 8h. 30m. a.m. S.W. 5.5. Temperature + 15°. P.M. Started at 9h. 10m. and landed all our provisions.

15th May.—It cost us both time and labour to secure a depôt here, there being no stones except upon the hill tops, and the mere surface of the earth being only partially thawed. Deposited under a heap of earth and stones every thing we could spare off the sledge, and all the provisions except enough for 25 days. Built a cairn upon one of the highest and most peaked hills, (Reindeer Mount) half a mile from our new depôt, and left a record in it. Took the fresh supply of venison on the sledge and started off again, following the coast-line to the south-west. Several ptarmigan

and snow-buntings seen. Encamped this morning at 8h. 20m. We now consume a kettle full of stewed venison for supper, and two-thirds of a pound of pemmican each for breakfast, besides a pint of chocolate; we also have 41h. of bacon for luncheon, and alb. of biscuit daily. The kettle is capable of holding Travelled, 6 hours. thirteen pints of water, and is always crammed full of meat for supper, yet, Encamped, 14. this we consider a "light meal" when divided amongst the nine of us. If we Distance, 6 miles. had the fuel to cook with, we would not restrict ourselves, now that fresh Detained about depot and cairn, meat is abundant; and I think a still more liberal allowance than we enjoy 43 hours. at present would be beneficial to the men.

P.M. The weather wore a most threatening appearance when we encamped, and it has been blowing hard and snowing all day. Started at a quarter past ten, proceeding along shore inside the grounded hummocks. The weather

improving.

16th May.—A very thick fog came on just as we were crossing over Temperature +25°. some flat land; it was quite calm, and there was not a speck upon the snow. Thirty-ninth March. Travelled, 10 hours. I found the easiest way to keep a straight course was to walk backwards Lunched, L. from the sledge, which then followed upon my track. On regaining the Distance, 11 miles. beach, the tide crack guided us along shore until we encamped at Sh. 45m. A.M. Ice-level in shore. Only one ptarmigan seen this march, and nothing unusual except a large Courses. (Compass.) mass of gneiss. The beach is very low and flat, but there are low hills S.E.b.S. - - 3 miles. about half a mile inland. Saw plenty of moss with a few blades of grass S.b.E. intermixed.

P. M. Find that our encampment is on the extreme of a long flat point. It oh. 40m. p.m. blew strong all day with a vast deal of snow-drift, but moderated towards evening. Started at 9h. 40m. The land before us looks like the opposite side 3h. 0m. a.m. of a large inlet. I directed the sledge to travel across it for Snow-patch Temperature + 21°. Point, and I then set off to explore this shore of it; but after walking for the one and the set off to explore this shore of it; but after walking for the one of the set off to explore this shore of it; but after walking for the open and seven miles and getting a few bearings, the weather became thick, and I was Temperature + 31°.

Fortieth March. obliged to rejoin the sledge.

17th May.—As very thick snow was falling and we had got amongst Lunched, hummocks, I encamped at three o'clock this morning, quite unable to see Encamped, 13.

beyond 100 yards. Employed refiting tent equipment, &c.

v. M. During the day it blew strong from the southwest with high tem- Detained by weather, 5 hours perature; in the tent it rose to + 45°! Started at nine o'clock, weather misty; steered by compass for Snow-patch Point.

18th May.—During the night the weather became calm and clear. two deep bights to the right of Snow-patch Point, so travelled for the land between them. Encamped at a quarter past seven o'clock, about a mile off shore. The men are quite worn out by this march over a very rugged floe Calm b.c.

Temperature +34°.

A.M. Observations.

For Time. h. m. s.	<u> </u>	Temperature Index correct	, + 34° ion, + 7′ 55″
1 33 50	- 52 30 10	For Va	riation.
34 55	26 00	h. m. s.	٥
36 08	34 10	1 46 30	ф 359
36 58	39 00	49 15	` <i>360</i>
37 50	44 20	5/ 00	360
39 01	51 40	52 15	360
40 12	59 10	<i>53 30</i>	359
41 09	53 64 40	54 30	358
	Anton Budhor (Meuropean Armeny)	<i>53 30</i>	357
		<i>56 45</i>	357

13 to Double Streak Head, 1h. 43m. 00s. - 86° 17′ 00"

- Compass Bearings.

Visible right tangent of Prince Patrick's	L_{ℓ}	and			_	349°
Saddle Hill		-	-		-	67
Double Streak Head	-	-		-	-	86
Left point of entrance of Intrepid Inlet		-	-		-	88
Neurest land, distant 13 mile -	-	_		-	_	135

Pinnacle, 185°; the depth of Green's Bay is shut in by Pinnacle Cliffs; Rugged Point, 216°; Snow-patch Point, 251°; the south-west extreme of land, 294°. Haven Cliff (?), 349°.

Journal of Commander M'Clintock.

Thirty-righth March.

10h. 15m. p.m. S.W. 4 c.m.s. Temperature + 13°. Southerly 1 m.o. Temperature + 16°. 9h. 0m. a.m. S.E-ly. 1 F.

S. W. -- 11 " S.b.E.

Temperature + 17°. outh 2 o.s. Travelled, 57 miles. Distance— South, 7 miles. Ice—old and hummocky. 9h. 0m. p.m. S.W. 3 o g.m.s. Temperature +27°. 3h. 0m. a.m. Calm c. Temperature +25°.

7h. 30m. a.m.

Journal of Commander M.Clintock.

Noon Observations.

	<u>o</u>	Temperature, + 28½°
h. m 8.	رر ج رد ر	Index corrections. + 7' 55"
2 8 42	65 40 40	
10 20	42 30	Courses and Distances.
11 38	43 10	S. & E. 4 miles.
16 45	43 40	S. by W. 3 W. 3 .,
19 15	43 50	S. 41° by W. 4 ,
20 40	44 00	
24 30	44 00	
27 42	43 40	
29 30	43 30	
32 20	43 00	

Forty-first March, Travelled, 9.3 hours, Lunched, 4. Encamped, 135. Distance, 11 miles, ce, very rough.

9h. 0m. p.m. E.N.E. 2 b.e. Temperature +21'.

2h. 40m. a.m. North 2 c Temperature + 27

5h. 30m. a.m. Calm o.g. ${\rm Temperature} \ + 32 \ .$

Forty-second March. Travelled, 8 hours. Lunched, !. Encamped, 144. Distance, 137 Ice, smooth along shore.

Courses and Distances. 88° - - - 4½ miles. 121 - - - 6 ., 130 - - - 13 ...

7 h. 45m. p.m. West 1 o.g. Temperature + 32.

1h. 30m. a.m. Calm o g.s. Temperature + 28 j. A fresh breeze and very fine warm day; the sun was so powerful that we thawed enough snow for breakfast. Before the breeze sprung up the temperature in the tent rose to 70°. Provisioned the "Satellite" for six days, for the examination of "Intrepid Inlet," and gave Green orders to search the bay to the westward during my absence. Snow-patch Point was the place of rendezvous.

r. v. Both the sledges started at nine o'clock; the "Star of the North" having a fair wind, proceeded with the tent hoisted as a sail, whilst the little "Satellite" manned by John Salmon (capt. forecastle) and John Hieels, travelled for the entrance of Intreped Inlet, which we reached at midnight, after following the land round a considerable sweep to it.

19th May.—After travelling along its western shore for eight miles more, we encamped at half-past five this morning. This inlet reminded me forcibly of Liddon's Gulf; the land about it is uniformly high, probably 500 feet, and is in many parts broken into flat-topped masses surrounded by steep slopes, so that the small hills are exact pyramids. I walked over several low hills near the shore, and found them composed of fine gravel, and almost entirely destitute of vegetable life; the beach is low, and of fine sand or mud. There is not much snow on the land; that which overlies the ice is harder than any we have met with for some days; the ice is old. No tracts have been seen, and only three ptarmigan. Our encampment is on a gravel ridge which does not afford us the luxury of a stone pillow; we get wet feet now from the snow thawing upon our canyas boots.

e. w. This day was calm and dull, and the heat seemed to us most oppressive. I awoke bathed in perspiration at one o'clock; got out of my bag, yet found it too hot to sleep, so spent an hour in making some experiments with the thermometer. There was no wind or sun. When the thermometer was placed in its gutta percha case, upon a black surface, itstoodat 65°; when taken out of the case and laid on the black surface, it fell to 52°; and when placed with its bulb an inch above the wet sand, the other end being on the snow, it fell to 46°, but rose again to 47°. Having no tent we slept in the open air.

Observations.

At midnight on west point of entrance.—Saw the land all round the inlet-Saddle Hills, 51°: Double Streak Head, 85°: right tangent of Wedge Cape in depth of inlet, 101°: trend of this shore for two miles, 125°: valley between cliffs on opposite side, 34°: to encampment, passed four little points; at encampment took havings. Valley, 345. Saddle Hills, 6; Double Streak Head, 60°: Wedge Hill, 84°: next point, 98°; depth of next bay, 130°: distant, two miles.

P.M. Started at a quarter before eight for a very remarkable cliff (Double Streak Head) farther into the inlet and upon its opposite side.

This is without exception the darkest and most gloomy arctic summer night I have ever seen. The atmosphere is excessively close; we are throwing off all our outer garments, complaining of the heat, and perspiring freely. Some light snow falling.

20th May.—The first seal was seen upon the ice. On examining the "seal hole" I saw that the water was fully three feet below the surface of the ice. On going down the hole, found a recess or cavern large enough to contain two or three seals and just above the water. This habitation was amongst hummocks, and seemed to be formed in the deep drift of snow collected

about them; the roof although strong enough to walk over, admitted sufficient light; the interior was coated with ice, and the numerous icicles afforded Temperature - 28°. proof that the place was sufficiently warm before the hole to the surface Forty-third March. (which seals always require to breathe through) was increased to its present Lunched, \(\frac{1}{2} \). dimensions. Snow falling thinly, the crystals being in the form of minute Encamped, 151 We suffered great inconvenience from the heat, having only one lice—old broken up floe. suit of clothes, and which of course were adapted to extreme cold.

Encamped at 3h. 10m A.M., under Double Streak Cliff.

Towards the afternoon the mist cleared off but the sun did not appear.

Wedge Hill. 150°. about 4\frac{1}{2} miles: Distant Head. 145°, 5 miles; depth of Inlet Courses and Distances. 135°, 6 miles; next point on this side. 275°: west point of entrance. 272°. Distent Head is the last of a range of sterp hills, of which Wedge Hill is the neurest, and most remarkable.

P.M. Started at 6h. 40m. Having seen all round the head of the inlet we S.W. 3 m.o. occeeded out again along its eastern shore. The ice is broken up, old floc Temperature + 26°. proceeded out again along its eastern shore. The ice is broken up, old floe frozen together again. Not the slightest pressure, tide crack is often imperceptible. On this shore the beach and low land is chiefly mud and clay. It Temperature + 20°. supports a considerable quantity of the usual arctic plants; including sorrel. 5th. 0m. a.m. S.S.W. 6 o.m.s. Footprints of oxen, deer, and seabirds are still distinct in the frozen earth.

21st May.—Passed under a range of cliffs shortly before encamping. Forty-fourth March. Found a few fragments of coal in a ravine. Shot a hare and five ptarmigan. Found a few fragments of coal in a ravine. Shot a hare and five ptarmigan. Lunched, 4. This is certainly the favoured side of the inlet. Under these cliffs we found Encamped, 17. Distance, 154. fresh water upon the sea ice, the first of this season's thawing. After crossing lee_noted in remarks, a secure bay 4 miles deep) we encamped at 4h. 50m. The hare and ptarmigan just served for supper and breakfast.

Bearings, &c.

After yoing four nucles, our encampment bore 95°; encampment of 19th, 236°; $E, \frac{1}{2}N$. - - 4 miles, next point, 302°, five miles; cliffs seen over it and 1° to the left. At encampment, N.E.b.E. - - 11 , the cliffs 124°; next point, 275°, 1 mile; Snow Patch Point, 233°.

P.M. A strong breeze all day, with much snow drift. It was not too hot 10h, 0m, p.m. w.s.w. 6 cz. now, so we slept very comfortably in our bags, with the sledge's sail spread Temperature + 18°. over to keep the drift off. Started at ten o'clock across the ice for Snowpatch Point. Before we had left the shore ten minutes the wind freshened to a strong gale, with snow-drift in our faces.

22nd May.—After blowing most furiously for five hours the wind 3h, 30m, a.m. moderated for a short time and we caught a glimpse of the land. The West 8 c.m.z. Temperature + 14°. unusual warmth of the last few days had unfitted us for such a sudden relapse of severe weather, and we felt this searching blast as keenly as if it was blowing through us, as well as through the holes in our garments. Reached the point and found my party encamped under it at half-past six 7h, 0m, a.m. this morning. I never appreciated the shelter of a tent so much before. West 7 o.m.z. Temperature +16°. Some portion of the venison having become "too high" during the hot weather, we consumed the remainder for supper.

P.M. It has been blowing a gale all day, with a most liberal allowance of Travelled. 8 h. Green has kept a very circumstantial account of his minute Lunched, the examination of this bay, and which I have therefore named after him. occupied him for three nights, during which time the sledge travelled 27 miles, ice -rugged old floe. and he walked 15 miles. Its shores are barren, and no birds or animals were seen. His party have built a cairn six feet high upon this point, about 50 or 60 feet above the sea, and I have placed a record in it.

> Beurings.Very misty weather. Rugged Point, 140°; Pinnacle, 100°.

Started this evening at 7h. 40m., and travelled along shore to the southward under hills with steep snowy slopes. Found smooth ice inside the hummocks, so made fair progress. The land becomes lower as we advance.

At eleven o'clock we saw and shot two very large musk bulls, a well-timed 7h. 40m. p.m. supply, as the last of the venison was used this morning; we found them to W.N.W. 5 o.s. be in better condition than any we have ever seen. I shall never forget the death struggle of one of these noble bulls; a Spanish bull fight gives no idea of it, and even the slaughter of the bear is tame in comparison. This animal was shot through the lungs and blood gushed from his nostrils upon the snow. As it stood fiercely watching us, prepared yet unable to charge,

60° - - 10 miles.

Temperature +21°.

Courses and Distances.

Forty-fifth March. It Encamped, 13h. Distance, 14 miles.

Temperature +187.

2h. 0m. a.m. N.W. 2 o.s Temperature = 12°.

7h. 0m. a.m. North 2 o.s. Temperature + 17°.

Forty-sixth March.
Travelled, 9 hours.
Lunched, ½.
Encamped, 14½.
Distance, 12½.
Ice—smooth along shore.
Procuring meat, 2½ hours.

9h. 0m. p.m.
N.W. 3 h.e.
Temperature + 9°.
3h. 30m. a m.
N.W. 3 o.m s.
Temperature - 15°.
sh. 0m. a.m.
Same weather.
Temperature + 25°.
Forty-eventh March.
Travelled, 10 hours.
Lunched, k
Encamped, 13k
Distance, 10 miles.
Ice—ordinary floe.
9h. 0m. p.m.
N.N.W. 4 m.o.s.
Temperature + 14°.

3h. 0m. a.m.
Do. weather + 13°.
8h. 30m. a.m.
NN.E. 5 m.o.s
Temperature + 23°.
Forty-eighth March.
Travelfed, 10¼ hours.
Lunched, ½.
Encamped, 144.
Distance, 13 miles.
Ice—varied.

10h. 0m p m.
North 1 b.c.
Temperature + 10°.
4h. 0m a.m
S.W. 1 B.
Temperature + 6°.
8h 0.m. a.m.
West 2 B.
Temperature - 14°.
Forty-ninth March.
Travelled, 9 hours
Lunched. ½.
Encamped, 13.
Distance, 13 miles.
Ice—ordinary floc.

its small but fixed glaring eyes were almost concealed by masses of shaggy hair, and its whole frame was fearfully convulsed with agony; the tremulous motion was communicated to its enormous covering of tangled wool and hair; even the coarse thick mane seemed to rise indignant and slowly waved from side to side. It seemed as if the very fury of its passion was pent up within it for one final—a revengeful charge. There was no roaring, the majestic beast was dumb, but the wild gleam of savage fire which shot from his eyes and his menacing attitude, was far more terrible than the most hideous bellow. We watched in silence, for time was doing our work, nor did we venture to lower our guns until, his strength becoming exhausted, he recled and fell.

I have never witnessed such an intensity of rage, nor imagined for one moment that such an apparently stupid brute, under any circumstances of pain and passion, could have presented such a truly appalling spectacle. It is almost impossible to conceive a more terrific sight than that which was presented to us in the dying moments of this matchless monarch of these northern wilds. A mile or two farther we saw four milch cows and a very small calf.

23d May.—The land consists more of clay and less of gravel than in either of the last two inlets, yet there appears to be but little vegetation. Encamped upon the extreme of a low spit at seven o'clock. Shot a brace of ptarmigan.

Bearings, &c.

After proceeding along shore for four miles direct, Snow Patch Point bore S.W. by W. Proceeded, crossing three bays to Calf Point, 5½ miles, N. 302° W. Proceeded from hence to our encampment, 1½ miles, N. 272° W. Eglington Island, from 338° to 298°. A dark round hill bears 298°.

P.M. Started at half-past nine.

24th May.—Crossed a considerable bay and encamped at eight o'clock. The coast has become very shoal and free from ice pressure; the land is chiefly clay, and there is a perceptible increase of moss and grass. A few ptarmigan have been seen. The sail has been set all day.

Bearings and Courses.

Made good 10 miles E by S. The next point is distant $3\frac{1}{2}$ miles, and also bears east.

P.M. Continued gloomy thick weather, snow constantly falling. Started under sail at 9h. 20m.; built a cairn on the extreme of this point and left a record in it. The coast along which I walked for the next 3½ miles is low and appears to be very shoal. The sledge travelled direct across for the round dark hill on Eglington Island.

25th May.—Encamped at eight o'clock. During this march we passed amongst several floe pieces of heavy polar ice, a convincing proof that this is a strait and is open to the south-west. Thick weather, the land generally obscured.

P.M. Bearings, &c.

S.W. extreme, 233°, 7 or 8 leagues; S.E. extreme, 268°, 7 or 8 leagues; Sand Bluff Point, 292, 5\frac{1}{2} miles; round dark kill, £97°; the Cliff (inland 2 or 3 miles), 3/4°; N.E. extreme (low), 32°, offshore, 5\frac{1}{2} miles. Travelled, N. 315° W., 13 miles.

P.M. Started at a quarter past ten this night.

26th May.—Travelled straight in for the land and built a good stone cairn upon a conspicuous rise near the beach, placing in it the usual record. We then travelled alongshore to the north. The soil is dark; there is much clay ironstone, some lumps of quartz and large stones of gniess, but sandstone greatly predominates. Crossed a bay and encamped at 7h. 40m. There is more pressure upon this shore than the opposite one. We have left the heavy polar ice behind us. All the land now in sight is high (in many parts 600 or 700 feet, with some abrupt inland cliffs), with the exception only of the north end of this island, which is very low. The snow is tolerably hard. Nothing seen except a fox track.

Bearings, &c.

Journal of Commander M'Clintock.

Sand Bluff and Cuirn Points in line bore 247°; a spit between the two, 1° or 2° to the right.

At encampment, opposite point of bay, 229°, 3\frac{3}{4} miles.

A.M. Sights for Time.

Chronometer. h. m. 8.	。 <u>♀</u> "	Index error, + 8' 25" Temperature, + 14°
1 15 38	53 59 30	For Variation.
16 56	54 08 00	Chronometer.
18 30	18 40	$h.\ m.\ s.$
19 27	25 00	1 26 30 — 358
20 53	34 30	30 40 357
22 04	42 00	$32 00 \qquad 356\frac{1}{9}$
23 30	51 30	34 30 356
	**************************************	$36 00 355\frac{1}{2}$

The S.W. extreme of Patrick's Land, 225°.

Noon Observations.

Chronometer. h. m. s. 5 10 20 13 35 17 20 22 05 24 05 27 10 29 17 30 30 31 55	© 7 " 69 47 00 48 00 48 50 49 30 49 20 48 50 48 50 48 30 48 10	Index corrections, + 8' 25" Temperature, + 19° For Variation. h. m. 8. 5 8 30 — 299½ 15 30 297½ 25 30 294½ 37 00 291½	Course and Distances. 314° $3\frac{3}{4}$ miles. 347 $1\frac{1}{4}$,, W.b.N $1\frac{1}{2}$,, W.N.W $1\frac{3}{4}$,, 129° $3\frac{3}{4}$,,
33 00	47 20		

P.M. Started at a quarter to nine. Crossed three miles of flat land and Sh. 30m. p.m. North 3 b.c.m. then five miles of ice to a point, along which there was a range of turned Temperature +10°. up floe six feet thick and about 10 feet high; here the land is light colored ^{2h, 30m, a.m.}
gravel with a great many shells of one species of bivalve, also clay ironstone, Temperature +10°.
but no vergetation but no vegetation.

27th May. —Beyond this point the range of hummocks turn offshore, the West 4 m.s. pressure that occasioned them must have been recent, since the hollows and Temperature +17°.

Fiftieth March. cracks are still free from snow. Encamped at seven o'clock. The land has Travelled, 93 hours. dwindled down to a series of low sand hills; the beach is mud. Neither Lunched, 4.

Encamped, 133. vegetation or animals seen.

Distance, 13 miles. Ice-the usual floe.

Courses and Bearings.

	Courses and Distances.	On Point Pressure.
87°	3} miles.	Right tangent Patrick's Isd. 75
75	6 , to Point Pressure.	S.W. extreme of , 230
58	$2\frac{1}{2}$,,	Sand Bluff Point , 2491
30	1 1	

P.M. Since noon we have had a fresh N.W. wind with clear weather. Started at 8h. 45m. The wind is fair, the sail is set, and it now blows a 8h. 45m. p.m. strong W.N.W. gale; the snow-drift limits our view to about 200 yards, but Temperature + 17°. the hummocks prevent our straying off-shore.

28th May.—The coast having turned so much to the right as to oblige us to take in our sail, and the weather having become worse, we encamped at N.W.b.N. 7 s half an hour after midnight. The weather is unpleasant enough, but our Temperature + 19°. fresh beef not only consoler we have the live of fresh beef not only consoles us by affording good breakfasts and suppers, but serves a great many purposes besides; quarters of beef keep down the Travelled, 33 hours. sides of the tent, the tent rope and bowlines are made fast to others, and Lunched,—. being frozen, one quarter serves as a chopping block for the rest; the fat is Encamped, 15%.

Distance, 7½ miles. a valuable addition to our fuel. The gale and drift lasted all day.

Fifty-first March. Detained by weather, 6 hours

Bearings at Encampment.

Southern extreme of Melville Island, N.E. Terrace Cape, N.E. $\frac{1}{2}$ N.

Haven Cliff, N. b. W

Cape De Bray (?), N.W.

Right tangent of Prince Patrick's Land, W. b. S. \frac{1}{2} S. Extremes of this shore, W. b. S. and N.E. b. E.

Courses and Distances.

 $N._{E}$ E. 4 miles. $N._{E}$ by E. $2\frac{1}{2}$ miles.

6h. 30m. p.m.
N.N.W. 6. o.c.
Temperature +23°.
10h. 30m. p.m
North 6 c m.s.
Temperature +19°.
3h. 30m. a.m.
North 4 c.z.
Temperature +22½°.
Fifty-second March.
Travelled, 8½ hours.
Lanched, ½.
Encamped, 14;.
Distance, 9 miles,
Ice—ordinary floe.
Detained building caurn
2½ hours.

P.M. Built an excellent stone cairn 6½ feet high, and left in it the usual record. At half-past six we started on our return to the depót near Point Wilkie. The low hills about our cairn are a mixture of mud and gravel. Found here a few lichens and tufts of grass. The beach is a mere mud flat.

29th May.—Dark gloomy boisterous weather; the wind is directly against us. Encamped at half-past three this morning.

r.M. Observations.

For Time. Uhronometer. ⊙	Index corrections, + 8° 25" Temperature, + 23°
h m. s. 7 7 7 9 52 38 51 38 50 53 47 31 40	Courses and Distances. S.W. b. W. $I_{\frac{1}{2}}$ miles. W. b S. $\frac{1}{4}$ S. $7\frac{1}{2}$
54 50 25 00 56 12 15 20 57 10 7 50 58 34 50 58 30 10 00 10 46 50	Bearings.
	Reindeer Mount 106 Right tangent Prince Patrick's land - 95 The land to the westward is indistinct. Extremes of Eglington Island, 263° to 292°.

6h. 15m. p.m. North 6, b.c.z. Temperature +23°,

Midmeht.
N.N.W 7. b.c./.
Temperature + 19°.
5h. 0m. a.m.
N.N.W, 5 b. c.
Fifty-third March.
Travelled, 9h.
Lunched, ½.
fincamped, 14°,
Distance, 12 miles.
Detained by depot and cairn.
1 hour.

P.M. Started at a quarter past six this evening, blowing a stiff gale laden with drift in our faces. Reached the depôt at eleven o'clock and pitched the tent for lunch. Took up our provisions, built a cairn on the spot, and left a record.

30th May.—Proceeded along shore to the N.E. and encamped at 4h. 40m. A.M. From Point Wilkie the coast becomes gradually lower and the hills recede from it. To the north the shore is so low that it is hidden by the hummocks. The snow is deep, and what is much worse it has a weak glazed crusted surface, therefore our progress is both slow and fatiguing. There is more vegetation about Point Wilkie than we have yet seen on this side of the straits. Saw a few ptarmigan, also some fox and deer tracks. We have had a stormy march and the day continues windy, but with a clear sky.

Bearings at	Ence	արտ	en/		Mouns of Obsus. f	or Variation.
The last extreme	risib	le. 270	o, di	stunt 3 miles.	Chron.	φ
Haren Cliff, shor			poin	t. 322°	10h. 44m. 00s.	45 40' 00"
The Bluff (interne				187	Courses and	Distances.
Reindeer Mount				256	To the depôt, W.	b. S. 6} miles.
De Bray Depôt	-	-	-	242 1	From thence, W. i	b. S. 2; ,.
						<u>d 21 "</u>

7h. 30m. p.m N.N.W. 5 h c. Temperature + 20°

1h, 30m, a m, N.W, 5 c.s. 'Temperature + 22°, 6h, 0m, a m, N.N.W, 6 c z 'Temperature + 22°,

Fifty fourth March.
Travelled, 10 hours
Janched, 4.
Encamped, 14.
Distance, 10 miles.
Ice—from glassy to heavy
pack.

P.M. Started at half-past seven; for the first four hours we travelled along an extremely low shore, sometimes crossing over its low projections.

31st May.—As we followed the turn of the coast into a large bay, the hills once more approached the beach; their slopes were steep and snowy, a narrow muddy margin at their basis was imprinted with numerous footmarks of oxen, deer, and sea birds. Encamped in this bay at six o'clock. The last two hours we have been travelling across its mouth over packed ice, with sharp upturned edges, just as it had drifted out in the autumn: hard snow lay in long drifts across our path, and numerous deep hollows were treacherously filled with very soft snow, recently fallen and drifted. This state of things not only doubles the labour, but reduces our advance nearly to one-half. No animals seen to-day.

Courses and Distances.
W. by S. & S. I; miles over low land.
W.S.W. 13 wiles along shore.
S.W. by S. 4 miles
W. by S. & S. I mile .,
$W. \in \mathcal{N}.$ If across the bay.

Bearings when about to strike across the bay.
Snow Hill - - 87°
Dark Cliff - - 81
Last extreme - - 307
Sloping point in bay 143

At Encampment.—Noon Observations.

Journal of Commander M'Clintock.

Temperatu Index corr		Bearings. N.E extreme (distant))	-	83°
Chronometer. Mercury $ \begin{cases} h. & m. & s. \\ 5 & 29 & 0 \\ unsteady \end{cases} $ $ 34 & 5 \\ 36 & 0 $	⊙ // // 70 24 10 21 00 19 40	Peuk on dark cliff Snow Hill - Buy Point - Hill in depth of hay Sloping point - The last extreme	-	-	87 116 140 160 304

P.M. Started shortly after eight o'clock. The dullness of the evening 7h, 30m, p.m. was occasionally varied by falls of snow. We had anticipated a very hard N.N.W. 3 o.

Temperature +22°. night's work, nor have we been in the slightest degree disappointed; the ice throughout was "pack," drifted down from the head of the bay; the 1h, 30m. a.m. deep snow which filled the hollows had been partially thawed and its N.W. 3 o. Temperature surface re-frozen into a stiff crust, but just too weak to bear our 6h. 15m. a.m. weight, and therefore we were employed for 9½ hours to advance seven N.W. 3 o.

Temperature + 23°

Fifty-fifth March Travelled, 94 hours,

1st June.—Encamped at a quarter before six, all of us tired, hungry, and out of humour; even the kettle seemed sulky and unusually slow in Tauched, 1. cooking our pennuican; perhaps we were unusually smart in preparing Encamped 134.

Distance, 7 miles.

Ice—noted in remarks.

Course and distance. N. 87° W., seren miles. After going 6; miles took bearings. Bay Point, S.W. b. S.; Itill in depth of bay, S. b. W.; Sloping Paint, S.E. At Encomponent.

N E. extreme, 67°; Snow Hill. 87°; Peak, 72°; Hill in Bay, 161°; Sloping Point, 221°; Departure Point, 265°; S.W. extreme, 282°.

P.M. Started under sail at eight o'clock this evening, before a most welcome S.W. 4 c.o.s. The sledge gradually hauled out for the point of the Bay, a Temperature +24°. dark steep cliff with a remarkable peak on it. I walked to the top of Snow Hill, which commands a good view of the bay; the land round it is very low, just at this part it commences to rise into steep muddy hills, gradually increasing in height to Dark Cliff, which is about 150 feet above the sea; beyond the cliff the hills as gradually decrease in height, ceasing altogether at a distance of two miles. Along the base of the hills there is some moss and grass, also abundant traces of oxen and deer. Nothing seen, except 2h. 0m. a.m. two ptarmigan which I shot, and a snow bunting, whose cheerful song S.W. 6 0.m.s. Temperature + 24. enlivened the dreary aspect of this dark unfruitful frozen soil. As usual along all this coast, the beach is a continued belt of flat mud. At half-past eleven we crossed over a low point projecting from the Dark Cliff. The pinnacle is a rounded mass of tenacious clay, in which horizontal bands differing slightly in colour are very clearly marked: the earth about it has been carried away by the annual "washings down" of melted snow; another Temperature + 26°. these is very close at hand now.

2d June.—About a mile and a half from the Dark Cliff we passed a little stony mount remarkable for the sandstone rock being rent by frost into thin wavy plates about as large and almost as much curved as ordinary tiles. Encamped at a quarter past six. There is here a mile of flat snow Encamped, 144. little stony mount remarkable for the sandstone rock being rent by frost covered land between the hummocks and the first rise of the beach. About Ice—"pack" and ordinary floc. two or three miles inlaud is a very remarkable mount; its sides are nearly perpendicular and summit flat; we named it "The Redoubt" at once. Aided by the sail we have made fair progress to day.

P.M. for Vari	ation.	Bearings	at Encampment.	Cour	rses	an	dDist	ances.
Chronometer. h. m. ×. 1 58 55 2 01 35 02 55 04 30 06 50 09 45	ф 179 <u>1</u> 179 179 179 179	The Peak - Redoubt - Next point - Last point - The distant bluff Distant land Quoin Hill -		87° 51 63 70	- -	-	- 134 - 24 - 2½ - 5.	miles. " " "

Sh. 30m. p.m.
West. I. h.c.m.
Temperature + 19°.
2h. 30m. a.m.
West. I. 0.s.
Temperature + 24°.
6h. 0m. a.m.
West. I. o.m.
Temperature + 30°.

Fifty-eventh March. Travelled, \$\{\}\ \text{hour}. Lunched, \{\}. Encamped, 12\{\}\. Distance, 6\{\}\ \text{miles.} lce-noted in remarks. P.M. It has been snowing nearly all day. Started at half-past eight, the sail set and sun out.

3d June.—Travelled upon the ice from one little point to another. The coast extremely low, beach flat and sandy, and fringed with hummocks of moderate size.

Encamped this morning at a quarter to six. We have had the usual old ice all this march, and the snow as last night and the night before, that is, with a crusted surface, but deep and soft beneath; so that we get along with great difficulty, and are often stopped altogether, until a series of standing pulls get the sledge in motion again.

A.M. Observations.

Chronometer.	0	For 1	Tariation.	Bearing	js.
h. m. 8.	o 📅 "	h. m. s.	o /	Redoubt	238
1 13 38 -	56 25 20	1 29 00	ϕ 10 45	The Peak	263
14 56	33 20	30 30	10 30	Depth of hay	153
15 55	40 20	32 60	8 30	Hunemocks of	F the I
16 42	44 40	33 30	10 00	next point	-5 103
17 56	32 20	34 45	10 00		
18 33	<i>58 20</i>		Courses an	d Distances.	
19 53	57 04 40			2 miles.	
Inder corr	ections, +	8' 25"	115 —	_	
Temperatu	re. + 33°		774 -	2	

P.M. The day has been warm and dull. Started at half-past six:

4th June.—Crossed two considerable bays, and encamped close to the land, and near a remarkable dark mass at a few minutes past five o'clock. On examination I found this mass (which exactly resembled a mud hut,) to be a muddy mound 12 feet high, and 22 or 23 feet in diameter at the base; it formed part of a ridge, the traces only of which remain, extending S.S.E. and N.N.W. from it, no doubt the result of ice pressure from the north-east; it lies 200 yards within the grounded hummocks. This is the first indication of pressure from the eastward, and is to us a very gratifying discovery, as it indicates a more extensive sea in that direction. Saw Emerald Isle just appearing above the eastern horizon. With the exception of one seal, no animals were seen to day. The snow is soft and heavy, and our progress is extremely slow.

There has been but little pressure along this shore; the ice is level close to it, but outside the floe is unusually rugged. In advance of us there is distant land of moderate elevation, terminating in a bolder point than usual

on this low coast.

Bearings at Encampment.

Right tangent of Emerald	Island,	45)			
Lett dillo				distant	and.	indiet

The island appears to be rather low, and about 15 or 20 miles distant; Redoubt, 273°: extreme of land, 124°: the highest distant land, 135°.

6h. 30m. p.m. Calm. c. Temperature +34°.

Midnight, N.-ly, 2. c. Temperature + 20°. 5h. 30m. a.m. N.N.W. 3. c.m. Temperature + 22°.

Fifty-eighth March. Travelled, 10 hours, Lunched, 1. Encamped, 144. Distance, 64 miles, Ice—in remarks.

103° - - - $1\frac{1}{2}$ miles. 138 - - $2\frac{1}{2}$... 153 - - - 1 ... 140 - - $1\frac{1}{2}$...

Courses and Distances.

7h. 0m. p m. N.N.W. 3 o. Temperature + 25°.

0h. 30m. a.m. N.-ly. 1 o. Temperature + 24°.

5h. 0m. a.m. S.W.-ly. 1 b c. Temperature + 23. P.M. Thick weather and strong breeze all day, moderating and clearing off towards evening. We usually dig a square pit in the snow, down to the ice, in which the cooking is performed, and kettles protected from the wind. Latterly, underneath where they have stood, a hole is thawed in the ice; in this natural basin I enjoyed a scrub at my hands and face to-night; it was a most refreshing novelty,—I thought truly delightful.

At 7h. 20m. we started for the distant high land.

5th June.—After crossing a small bay, we struck across a large and deep one, but owing to the difficulties of the road, were obliged to encamp considerably short of its opposite side at a quarter before five o'clock. The ice has been tolerably level across these bays, but the snow is so deep, clogging, and stiff, that for a great part of the march we have only got on by "standing pulls."

The land of the interior appears tolerably high, but the extreme for which we are travelling is now seen to extend far off, and to be extremely

low. I think we shall be upon a more open coast when we get to the Travelled, 9 hours other side of it; indeed, some such stimulus to raise our spirits is almost Lunched, 1. needful now, for the protracted examination of these straits, and this con- Encamped, 151. tinued execrable travelling, without either a glimpse of the sun or trace of Ice-noted in remarks. game, has almost chilled our hopes of rendering important service down

Fifty-ninth March

A.M. Observations.

Chronometer. h. m. ×.	<u>.</u> , ,,	Temperature. + 24° Index corrections, + 8' 20"		
11 20 28 21 30 22 2 5	44 11 50 18 30 24 40	Redoubt to Sun ⊙[. 11h. 32m. 0s. — ∠113° 44'		
24 07 26 10 27 00 27 31 29 24	35 50 49 50 55 00 58 50 45 11 50	Bearings. Muddy Mound 312° Redoubt 288 The highest land 133 The extreme 105		
For Variat h. m. s. 12 17 00	ф 33 00	Courses and Distances. 133° — 7 miles.		
18 30 20 00 21 00 22 30	33 00 31 30 31 00 31 30			

P.M. A strong west wind all day. Started at half-past eight, most cheerfully hoisting our sail to this "friend in need." On reaching the extreme West, 5 c. point, buried a depôt of seven days provisions. On my return here from Temperature +26°. the north-east I intend crossing to Emerald Isle.

6th June.—There is here a very considerable turn in the land, so much 2h. 0m. a.m. so, that our fair wind at starting now blew contrary. After going round a West, 5 0. m. hay and a second point, we encamped at half-past six. I walked for Temperature +24°. three or four miles over to the hills round the last bay; saw the tracks of a fox and a ptarmigan and of a few deer, the latter going along the beach; also saw some burrows of lemmings. The land is a mixture, or rather an alternation of gravel and clay; stones are rarely met with, except on some of the hill tops. Along the beach there are large heaps of pure mud West, 3. m. s lying upon gravel ridges, having evidently been pushed up there by the Temperature +26°. ice. I saw nothing of interest except some stones, which I take to be fossil wood; the pieces were small and only found in a few spots lying near each other, as if detached by frost.

About the same pots were some perfectly rounded pieces of sandstone, varying in size up to three inches in diameter. These hills are from 120 feet Travelled, 9 hours to 150 feet high and a mile from the sea, but the land in the interior is Innehed 4. Encamped, 14 h higher; the earth is dark colored, and the snow is thawing off it very fast; Distance, 13 miles. there is very little vegetation.

Finished the last of our fresh meat for supper this morning; the three reindeer and two oxen have supplied us with suppers, and an occasional breakfast since 15th May; we shall now consume 13th pemmican each daily, and for warming this, making tea for breakfast and dissolving snow, we shall use 31b. stearine and 5½ gills of alcohol.

Sixtieth March. Ice-smooth along shore.

Observations at Encampment.

h. m. s. 4 57 00	。 ○	Noon—snowing. Noon temperature, + 36° Index corrections, + 8' 20'			
58 50	45 30	For Variation.			
5 01 16	47 00	h. m. ×.			
08 00	48 50	5 45 5 \$ 308 30			
20 50	48 30	46 10 307 30			
24 00	47 40	47 15 307 00			
27 00	46 30	48 40 306 30			
28 00	45 40	50 00 306 00			
30 25	44 50	The last point bears 326°, 1 mile.			
32 38	43 00	1			

Journal of Commander M'Clintock.

	Temperature, + 24°.	Corrections, + 8' 20"
P.M Sights for T	lime.	Courses and Distances.
- ,	<u>o</u>	105° - 3 miles.
h. m. s.	· F "	100 - 13 .,
11 25 08	42 18 40	113 - 1 ,
26 35	09 10	121 - 1 ,,
28 30	41 55 50	156 - 15 ,,
30 10	44 50	173 - 31, ,,
31 18	<u>37 00</u>	<u> 326 - 1 "</u>

sh. 30m. p.m. W.N.W. 3 h.c. Temperature. + 25°.

2h. 30m. a.m. N.N.E. 3 m.o. Temperature, + 19'.

4h. 0m. am. North 2 m.s. Temperature, +15

Sixty-first March.
Travelled, 10 hours.
Lunched, 4.
Encamped, 14.
Distance, 104 miles.
Ice, noted in remarks.
"Satellite" absent 4 hours.

P.M. We have cleared the sledge and our knapsacks of every disposable article, intending to deposit them until our return here, from this our last cruize of discovery. We have 18 days meat and 20 days of everything else. Started at half-past eight. At nine o'clock halted for ten minutes to deposit our surplus clothes, &c., in a conspicuous mud heap. An hour afterwards I made out an ox with my spy-glass, at a considerable distance inland, so taking with me two men and the "Satellite" set off to procure fresh beef, the sledge continuing its course. This solitary bull allowed me to approach within 50 or 60 yards, but his massive horns so effectually shielded his body, that I waited for a more favourable opportunity to fire. He stood quietly rubbing the tips of his horns against his fore legs, and I sat on the bank of a ravine examining my caps and preparing to re-load quickly, when suddenly I heard his gallop and saw him coming on; fired both barrels just in time to stop him when 10 or 15 yards off. I then re-loaded, at the same time retreating slowly to a more respectful distance; fired again, and broke his shoulder bone; he now tried to limp off on three legs, but one of the men coming up with a second gun put him out of pain. This ill-favoured animal was small, very old, and very, very thin, nevertheless I felt truly grateful for such an opportune supply; it is quite wonderful how so large an animal could support life in such an extremely barren country. The slaughter and butchery occupied the three of us exactly an hour.

7th June.—Overtook the sledge at two o'clock, travelled across a wide bay steering by compass, the weather having become thick. The shore is low, there is scarcely any ice pressure on it, the ice is old, some that we passed through is "pack;" the snow is very deep, three feet in many places, but is not so soft as to make travelling difficult. Encamped at seven o'clock.

Courses and Distances. S. 5° E. - 2½ m. S. 17 W. - - 4½ S. 40 W. - - 3¾

	At Encampme	ent.
A.M. Sights.	。♀ ″	$Temperature, + 18^{\circ}$
h. m. s.	o 7 //	Correction, + 8' 20"
1 18 15	 57 15 40	
19 20	22 00	Bearings.
20 20	28 10	Dark patch on point - 133°
21 03	32 20	The extreme is about - 118
22 05	38 30	Islet Hill 157
23 07	44 30	Round Hill 214
24 25	52 30	The last visible extreme 344

9h. 0m. p.m. N. Westerly I. b.c. Temperature, +231

nh. om a.m. S.W. 3 c. Temperature, +22°.

Sh. 0m. a.m. S.W. 5 c. Temperature, +26°.

Sixty-second March. Travelled, 10½ hours. Lunched, ½ Encamped 13¾. Distance, 14 miles. Ice—old floe. P.M. The day has been fine, but temperature low. Started at nine o'clock. All this land is low and without remarkable features; excepting only the tops of hills and other exposed situations, there is deep snow over both land and ice. Commenced upon the fresh supply of beef at supper this morning; it is very remarkable that since the 6th May we have always had one fresh meal (the produce of the chase) daily and sometimes two; that the three reindeer at Point Wilkie were shot, a day or two before the first supply of beef and venison was consumed, and that the second supply of two oxen, and the third supply of one, happened precisely as the preceding stock was exhausted. This abundance of fresh meat has saved our penmican and therefore enables us to persevere longer in the search; it keeps up the strength of the men, and almost makes amends to us for the unusual difficulties of our route.

8th June.—Reached the opposite side of the bay, and travelled along shore under sail until eight o'clock, when we encamped. The coast is extremely low, the tide crack is often scarcely discernible; snow is deep, but tolerably hard and level; it is deepest close in shore, here at half a mile off it averages three feet in depth. The most distant land before us is another flat projection of the coast-line about 4 miles off.

Bearings at midnight, after having travelled 134°, 3\frac{3}{4} miles. Patch near the extreme, 94°; dark patch on point, 136°; Islet Hill, 181°; Round 134°. - - 33 miles. Hill, 221°; the last extreme, 336°; offshore, 1\frac{1}{2} mile.

Bearings at Encumpment.

Patch near extreme, 135°; dark patch on point, 250°; next extreme, 90°.

Started under sail at a P. M. Strong west winds with snow-drift all day. quarter before ten, travelling along shore from point to point.

9th June.—The wind increased, snow fell thick, and the land turned off West 6 cm.z. so that we were obliged to travel against the wind. Also Richard Warne Temperature, +23°. became sick with violent cramp and giddiness; upon this man's account I Temperature, +26°. felt it necessary to encamp at six o'clock. The weather gets worse, snow Sixty-third March. almost entirely covers the ice, here and there the top of a hummock appears; Taunched, 1. in the chance spot selected for our cooking pit, it is three feet deep.

> Bearings. The last extreme, 320°, next extreme, 171°.

Courses and distances. West, 33 miles. W. 1 N., 5 miles, S.b.W. 13 miles.

P. M. It has been blowing a very strong N.W. gale all day, with thick mist and snow drift, and as it still continues unchanged, we cannot start. 6h. 0m. p.m.
N.W. 8 m.z. Warne is better, but not quite right yet.

Issued to the men to read a few numbers of the "True Briton," which is one of the many instructive publications presented to the expedition by philanthropic friends; and now having nothing whatever to talk about except the cheerless subject of the weather, they really were a very great treat.

10th June.—Up to noon no improvement in the weather and but slender Temperature, + 23°. hopes of any, yet we must start this evening as detention here is intolerable; Noon. we have left behind all our warm clothes, we are chilled with inactivity, and cannot snatch another wink of sleep. That vicious old bull which I shot last is the toughest animal that I have ever attempted to eat; the process of mastication is lengthened out almost beyond the limits of one's patience, my teeth ache regularly for half an hour after each fresh Detained this day by weather. meat meal. The kettle full of permican is dispatched with perfect ease in less than five minutes, but a kettle full of this beef affords most active employment to the party for three quarters of an hour. To me, supper is the hardest task of all, but as quantity is appreciated rather than quality in this climate, and as the men prefer twelve pounds of this beef to six pounds of pemmican, I am most happy to have it for them.

P.M. More moderate. Started, at 6h. 20m. Travelled along shore, occasionally 6h. 20m. p.m. crossing over points; the coast continues extremely low, no ice pressure or North, 5 o.m.s. hummocks on the beach, and tide crack often imperceptible. From the top Midnight.
of one of the highest gravel ridges, about sixty feet, I saw land to the Temperature, +19°. north-east, and suppose from the lowness of the land and absence of pressure that we are advancing into a wide bay; subsequently this land proved to be an island.

island.

11th June.—Encamped at five o'clock. This land "streams off," as it Encamped, 141.

Encamped, 141.

Distance of the control of the c were, in flat rounded projections, and is so low that we cannot tell where a loe-old floe. point is, unless there happens to be some ice forced up on it; much of what 5h.0. am.

I saw from the ridge before midnight turns out to be only heavy hummocks Temperature, + 19°. Polar ice raised by refraction.

Snow effectually hides the ice; only the tops of a very few hummocks No. 18. W. 3 c.

Temperature, +34°. of Polar ice raised by refraction.

were seen above it during this march.

Sights for Time, A.M. 11th, Misty sky.

Chronometer. h. m. s.	。 " "	Temperature, + 25° Index correction, + 8′ 20″
1/ 59 18 12 00 52 2 17 3 21 6 22	49 35 40 · 45 20 55 10 50 02 00 21 20	For Variation. Mean of Four Observations. Chronometer. 10h. 36m. 0s. — ϕ 61° 0'
0 22	21 20	An apparently grounded hummock bears 202°.

Courses and distances. 94°. 90°. -33 ,,

9h. 45m. p.m. West 5 b.c Temperature, +26°.

Encamped, 14½.
Distance, 9 miles.
Ice—hidden by the snow.
Detained by sickness, 2 hours.

Midnight. N.W. 7 o.m.z.

Courses and distances. S.W. - - 3 miles. South -3 27 S.W. S.S.W.

8h. 0m. p.m.
N.b.W. 2 o.m.
Temperature, +26°.
Ih. 0m. 2.m.
N.N.W. 2 g.m.s.
Temperature, +23½%
6h. 15m. 2.m.
N.W. 4 g.m.s.
Temperature, +20%

Sixty-fifth March. Travelled, 10 h. Lunched. 4. Encamped, 14. Distance 10½ miles. Ice—old floe. P. M. Started at half-past seven, scarcely knowing in what direction to travel,—proceeded towards the apparently "grounded hummock," but which proved to be a hillock on the shore, therefore altered our course for a point seen through the mist.

12th June.—Encamped at ten minutes past six. The snow is getting softer, it covers every hummock; we sometimes go for miles without seeing any part of the ice over which we travel. We have not seen the land for the last four hours; so, to guide the sledge, I had recourse to the old plan of walking backwards before it, occasionally using the compass: this method answers well for slow travelling like the present.

Our journeying has become most monotonous, the land is uniformly low in the extreme, and covered with snow; there are no traces of animals, and an ever clouded sky. We have nothing to look at but a tiresome expanse of snow, even a good large hummock would be welcomed as an old acquaint-

Courses and distances.

```
202^{\circ} - - 3\frac{1}{2} miles.

196 - - 2 ,

143 - - 5 ,
```

Bearings.

The land travelled for makes like an isla	und,	its rigi	let tun	gent l	ea	rs 128	ļo
Extreme of the mainland (Prince Patri	ick's	Island	") -	-		- 233	indistinct.
73. 7	_		-	-		- 13°	
left tangent	-	-	-	-		- 28	18
Bearing of the "hillock on the shore"	•	-	-	-		- 302	00

Noon Observations.

Chronometer. h. m. s.	<u>· · "</u>	Temperature, + Index cor., + 8'	
\$ 21 9	70 38 50	P.M. For Time. Chronometer. h. m. s. 2 14 48 —— 15 50 16 40	Temp. + 22°
46 30	22 30		⊙ ice horizon.
48 19	20 30		° ' ''
50 56	18 40		13 48 10
51 59	16 30		46 20
53 00	14 50		44 20

Observed two spots on the sun; the second is unusually large, and about 3' within its right disk. I can almost make it out to consist of three spots, one large and two small.

8h. 0m. p.m.
N.W. 3 b.c.m.f.
Temperature, +24°.
2h. 0m. a.m.
S.W. 2 b.
Temperature, +18°.
7h. 0m. a.m.
W.S.W. 2 b.
Temperature, +20°.

Sixty-sixth March. Travelled, 10. Lanched, 3. Lacamped, 13. Distance, 101 miles. fee—as last night. P.M. Saw two ivory gulls. Started at a quarter past eight, at half-past ten the fog cleared off and we saw the land, which is evidently an island.

13th June.—Strong refraction; reached-the right extreme of this island at one o'clock, saw another island of considerable size in advance of us, also one about four or five leagues to the eastward. Prince Patrick's Island lies behind us and trends away to the westward; across from west to north beyond these islands there is a line of very heavy packed ice. Encamped at 6h. 40m. and finished the last of the tough beef for supper.

The point passed at one o'clock has considerable pressure upon it. In form it is a horse-shoe ridge about thirty feet high; within it the land is much lower, but rises gradually towards the centre of the island. It consists of coarse sandy gravel and stones, having a few pieces of granite and a good deal of light coloured quartz intermixed. No traces of animals nor any vegetation except minute lichens upon the stones.

A.M. Observations, 13th June.

Courses and distances.	Uhronometer. h. m. s. 12 34 19 35 05 35 43 36 22	⊙ ;, 53 21 40 26 00 29 40 34 00	h. nc. s. 12 29 50 31 00 32 15	+ 8' 25" iriation. \$ 50 00 50 01 50 15
Courses and distances.			33 45	49 45
145 $2\frac{1}{2}$ miles.	<i>37 03</i>	37 50	35 15	49 00
$115 2\frac{1}{2}$,	37 45	42 00	36 20	48 45
$106 5\frac{1}{2}$ "	38 38	7 50	38 20	48 30

Noon Observations (cloudy).

Journal of Commander M'Clintock

Chronometer. h. m. s. 5 30 00	. ⊆ 70 26 10	Temp. + 36°. Index cor. 8' 25" Extremes of the first island, which we have now passed:
3f 00 3f 56	25 50 25 20	Right extreme 253° Left , (Horse-)
32 52	24 40	Left " (Horse-) g ₁ shoe Point}
At 4h. 45m. the Extremes of Island. Right extreme Left	f the Eastern 351° 357	The second island now ahead of us: Right extreme 105° Left , 162
<u> </u>		Lost sight of Eastern Island.

The centre of an islet bears 62°, it subtends 21°.

P.M. Set off under sail at 7h.40m. for the right extreme of the second island, 7h. 30m. p.m. West, 3 he. after passing which we went on to its north-east point and built a cairn, Temperature, + 332. leaving in it a record. From here we discovered another island in the north-east, and islets lying off between north and east, with very heavy polar ice pressed in against their western shores. Continued coasting round this island, and from it back towards Prince Patrick's Island.

14th June.—None of these islands are more than 60 feet high; they are entirely composed of gravel. Saw many small pieces and a few large lumps of grey gniess upon all parts of them. On the beach were many bivalve 2.0. a.m. West, 4 o.f. and a few spiral shells, the colouring and hinges of the former were still Temperature, + 30°. perfect. Saw two birds' nests of former seasons; they were chiefly made of moss, and there was much more of it used in their construction than I have seen growing upon the whole of these islands: the broken pieces of eggshell were pale olive, with irregular dark brown blotches; small fish bones and bones of lemmings were strewed about.

Along the south-west sides of the islands and from one to two miles off 6.0. a.m. was the edge of very heavy packed ice, whilst here and there a huge hummock Temperature, +31° was forced in upon the beach; some of them were 35 feet high.

Across the centre of the second island off the coast, and on which we built our cairn, the land is scarcely above the sea. Here we saw many masses of blue sea ice far inland, half buried in the graves, which is a large of the ice was in the habit of making frequent Lunched, \(\frac{1}{2} \).

Encamped, 131.

Distance, 104 miles. masses of blue sea ice far inland, half buried in the gravel, which is tossed Travelled, 84 hours.

Sixty-seventh March.

The snow is daily becoming softer, and progress over it is made with Ice.—level alongshore.

Building a caira, 1 hour.

increasing difficulty.

We obtained some fresh water out of the holes in a mass of sea ice. These holes are formed by minute earthy particles blown off shore and collected in hollows of the ice, which they rapidly thaw deeper by absorbing heat from the sun. Encamped at six o'clock.

The bearings taken during this march are too numerous to insert.

At Encampment. Bearing of right tangent of first island, 283° second " 26 22

Noon Observations. Temperature, + 36°		P.M. 14th. Temperature, + 31°		
Index cor. + 8' 2	5"	Chronometer.	0	
h. m. s.	ა <u>⊖</u> "	h. m. s. 12 1 58 ——	。 	
5 5 15	- 70 31 20	2 34	5/ 10	
7 00	31 40	3 11	47 30	
9 40	32 00	3 47	44 00	
11 35	32 10	4 24	40 30	
13 05	32 20	4 54	37 00	
14 55	32 10	5 43	32 20	

Courses and Distances.

106°, 1\frac{1}{4} miles; 104°, 1\frac{1}{4} miles; 157°, 1\frac{3}{4} miles; 215°, 3\frac{1}{4} miles; 288°, 2\frac{1}{4} miles.

7h. Om. p.m. N.W. 2 c. m. Temperature. + 31°.

1,0 a.m. Westerly, 1 c.m.f. Temperature, +25°, 4,30 a.m. S.W. 3 o.m. Temperature, +31°.

Sixty-eighth March. Travelled, S¹₂ hours. Lunched, ½. Encamped, 15. Distance, 11 miles. Ice—noted in remarks.

7h. Om. p.m. W.N.W. 6 o.m.g.s Temperature, 31.

1h. 0m. a.m. N.W. b. W. 5 to 7 c.m. Temperature, 25°.

5h. 30m. a.m. N.W. 5 c. Temperature, 31 .

Sixty-ninth March Travelled, 94 hours. Lunched, ½. Encamped, 13½. Ice—in remarks. P.M. Foggy weather. Started under sail at a quarter past seven, passed the inner island, and travelled for the nearest part of Prince Patrick's Land.

15th June.—Passed two small islets and encamped upon the land at a quarter past four. For the first three hours there was a strong crust upon the snow and we made good progress; the ice traversed this march was covered with snow, except off the west point of the island where there are some huge grounded hummocks, and extending both ways from thence a line of crushed-up ice. Saw the marks of a seal's claws in the tide crack.

We are encamped amongst sand heaps which extend far out towards the islets. It is almost impossible to form a correct idea of the shape of this coast-line, it is so extremely low, and so deeply covered with snow; far out we see sand-heaps, and far inland we find masses of ice; the land and ice seem confusedly heaped together all about us, but two miles outside us the edge of the tremendous pack seems to rest upon the ground. We encamped early this morning, not knowing how to steer, the weather having become thick.

Bearings at Encumpment.

Intended position of a cairn, 42°, \(\frac{2}{4} \) mile; tangents of inner islet (the outer one is hidden by it) 161°, and 170°

Courses and distances.

277°. 4 miles: 287°, \(\frac{3}{4} \) mile; 288°, 5 miles: 220°, 1\(\frac{1}{4} \) miles.

A.M. Strong west winds and dark weather. Prepared the "Satellite," for a six-day trip to the westward, and the "Star of the North" for its return to our last depôt. The thaw so long deferred must very shortly commence and go forward with unusual rapidity; and having to recross the straits, I adopted this plan of getting my main party and sledge a part of the way homewards, the better to secure our retreat. If I am overtaken by the thaw whilst exploring to the westward, it will be but a small matter if we have to abandon our "Satellite" and fall back on the depôt. Green is to build a cairn, and leave 6 days' provisions in a conspicuous position near this, for my "Satellite" party. Proceeded with the "Satellite," manned by Giddy and Drew, at ten minutes past seven, Green at the same time proceeding homewards along shore, before a strong fair wind, the tent hoisted as a sail. After travelling for four hours amongst sand-heaps, we rounded an elevated gravel ridge, and saw what appeared to be another, which we also passed and found to be an island.

16th June.—Saw two other small islands and encamped inside the second one, on a small sand-heap at half-past five o'clock. Appearances were against us when we commenced this march, the dark threatening weather, high contrary wind with falling snow, sand heaps in all directions, and driving banks of fog, so that the land could seldom be seen; and the snowcovered land too, showed only as a low streak of bright white, with the top of an occasional bare ridge appearing through it at long intervals like a dark horizontal line. At our last encampment this decided land was about 1 mile within us, whilst the sand-heaps extended nearly 12 mile outside of us. Almost all this march has been over flat sand-banks covered with soft but level snow. A continuous line of very formidable hummocks has been seen in the offing. These sand heaps have a considerable intermixture of mud, probably washed off the land, whilst the Polynia Islands lying further off shore are all pure gravel. We also find here small pieces of grey gniess. On this little patch of earth I found the jawbone of a seal, and a few very small pieces of much decayed wood.

Numerous bearings taken this March.

	A.M. Obse	ervations.	
Chronometer.	\odot	Temp. $+25\frac{1}{2}^{\circ}$	Index cor. + 8' 25"
h. un. s.	°=', ''	Azimuth.	
1 56 00	61 12 40	h. m. s.	0 /
5B 44	16 10	2 13 00	φ 5 30
<i>57 28</i>	20 20	14 45	5 00
<i>58 08</i>	23 50	16 00	4 45
59 01	28 4 0	18 00	4 30
2 00 09	34 20	19 30	4 00
00 54	38 40		

37000	Observations	
/v nom	I IIIQDYYYYITYAYY	

Chronometer. Temperature, 36° h. m. s. Index correction +8' 25' 6 51 7 13 50 Courses and Distances. 8 10 14 00 miles. 13 00 15 10 253 33 15 34 15 40 18 40 16 00 243 3 21 00 16 00 280 1 23 45 15 50 319 25 35 15 20 26 50 15 00

Journal of Commander McClin

P.M. Started at seven o'clock for an islet in the centre of a deep bay, 7.0. p.m. N.W.3 b.c. round which the land rises to moderate elevation; found the islet to be an Temperature, 29°. oval ridge of gravel, its longest diameter about a quarter of a mile. Its most elevated part is to seaward and about 40 feet high, all within is a lagoon. Found here small fragments of drift wood, no tide crack or ice pressure.

17th June.—After taking bearings, &c., here, we travelled 7 or 8 miles 11.0m. a.m. to the next extreme of land, on rounding which we saw several islands West, 3 c.o. Temperature 281°. forming a chain a few miles off shore; these keep off the heavy polar pack, and within them we have ordinary old floe, but having much less snow upon it all the hummocks being bare. I have remarked that wherever the prevailing winds blow off shore, the ice is deeply covered with snow, and 5h 0m. a.m. where they prevail from to-seaward, as appears to be the case here, the ice West, 4 c.
Temperature, +28°.: is swept tolerably free from it. For the last three days we have obtained almost as much water as we required from holes in the ice, it is sufficiently good for use, although it certainly does taste of "the moss," as the men express it, that is, it has a soft and slightly brackish taste, as if

seaweed had been steeped in it. Encamped at a quarter before five o'clock. Travelled, 94 hours. The land is of a more considerable height; in some places a mile or two Encamped 13. inland, it may be 150 feet high; and the sand-heaps are now confined to the Distance, 141 miles. depths of bays and inner points of the islands. We had not been long in our bags before a heavy gale came on, bringing drift and thickly-falling snow in its train.

Bearings at encompment.

The last extreme point, 87°, 3 mile; the next ditto, 213°, 21 miles; last extreme point to right tangent of chain of islands, 15° 43'; last extreme point to left tangent of ditto, 84° 20'; numerous other bearings and angles taken.

Courses and Distances. 268°, 34 miles; 225°, 10 miles; 267°, 4 mile.

P.M. The weather is worse if possible, we cannot advance against this 5th 0.m. p.m. S.W. S o.s.z. gale not being able to see our way, nor will we retreat before it. It is very mortifying to be thus arrested within one march of our extreme, and to be unable to get a glimpse at the coast beyond that which we have actually Sh. Om. p.m. walked to; to-morrow we must commence our retreat. The little sledge turned Temperature, +28. up on its side forms the weather end of our hurricane house; one end of a ridge pole rests upon it, the other end on my compass stand. The sledge's sail Detained this night by thrown over this affords us shelter on three sides, and here we sit anxiously watching the weather, and catching in our spoons the drops which penetrate On this sand-heap there are many small fragments of decayed wood, and I have no doubt there is some of larger size and more recent importation on the outer islands, but now of course hidden by snow.

Midnight S.W. 6 o.s.
Temperature, 29°.

18th June.— Towards noon the weather began to improve.

Mean of Observations for variation, Chronometer, A.M. 10h. 29m. 34s. — \$ 58° 22'

P.M. I had intended walking a few miles further, but the weather became too W.N.W. 3 o.s. thick, so we reluctantly commenced our return at half-past six. Left a cairn Temperature, 33°. and record on a point near our encampment, then crossed overland into Satellite Bay.

19th June.—Encamped upon the south end of the island near our posi-Calm, o.m. tion of the 16th, at a quarter to six. The snow has become very soft and sticky, and many of the hummocks, although still appearing firm, are quite 6h.0m p.m. honeycombed within, so that one's foot sometimes goes down as much as Temperature, 48three feet before it treads on solid ice. We have had a very fatiguing journey. Water is easily found now.

Seventy-first March. Travelled, 10¹ hours. Lunched, 1. Encamped, 144. Distance 13 miles. Hadding } thour.

Sh. On. p.m. West, 2 o. Temperature 35 0h. 30m. a.m. W. b. S. 3 o g.s. Temperature, 28°.

Sh. 0m. a.m. W.S.W. 3 o.m.s Temperature, 34°.

Seventy-second March. Travelled, II hours, Lunched. 1. Encamped, 13½. Distance, 14½ miles. Courses and distances. 2½ miles. 5 99° 97° 57° 9h. 0m. p.m. SW. 3 ogs. Temperature, 327.

sh. 30m. a.m. S.S.W. 3 o c. Temperature 30°.

sh. 80m. a.m. South, 3 c.m.s. Temperature, 35°.

Seventy-third March. Travelled, 10½ hours. Lunched, ½. Lucamped, 13‡. Distance, 16 miles.

9h. 30m. p.m. S.S.E 4 c. Temperature, 32°.

4h. um. p.m. S.S.E. 3 c. Temperature, 31°. Sh. om. a.m. outherly, 2 0 g.m.

Temperature, 37°.

Seventy-fourth March. Travelled, 94 hours. Lunched, ½. Encamped, 12½. Distance, 14 miles, Ice-rugged old floe.

On landing here I was surprised to find mud and clay instead of the usual gravel ridges, and still more so at finding a good deal of moss with some grass. Saw six brent geese, the first of the season, one of them was shot; this island seems to be a favorite haunt of theirs; also saw a sea snipe, found some bones of a deer and traces of the fox and lemming. Several small black spiders were crawling about.

P.M. Calm and dull all day; heard the pleasing chirp of the snow bunting. Started at ten minutes past eight o'clock.

20th June.—Passed our encampment of the 15th at seven o'clock, and encamped at eight beside the cairn; found our small depót here. Almost all this march has been over the flat land. The snow is as soft as it can be, but fortunately the dreaded thaw has not yet commenced. ridges, which form the only raised portions of this coast, are generally halfmoon shaped, convex, and highest to seaward; they rise like islets to 40, 50, or 60 feet above the surrounding flat land. On looking inland from one of these, one sees only a boundless plain of snow, with here and there a dark patch showing: to seaward the shore is dotted with sand or mud heaps, confusedly mixed with masses of ice. Saw one glaucous and two ivory gulls, and the tracks of two lemnings. Placed a record in the cairn.

P.M. Started at half-past nine, and travelled from point to point with all speed.

21st June.—After lunch we were obliged to keep some distance out, as all the indentations of the coast were filled with broken-up ice. Landed and encamped at half-past eight.

Here I saw an ivory gull scated upon her nest on a bare patch of gravel near the beach; there was but one egg in it; the nest was exactly the same as those examined a few days ago, but in addition to the moss there was a little white down, and a few feathers within it.

This nest had served for former seasons, as there were bleached bones of lemmings strewed about it; there were also fresh pellets consisting of their bones and hair, proving that those little animals are preyed upon by these gulls, and until I had learned this fact in their natural history, was quite puzzled as to what they could subsist on at this season. Saxifragæ appositifolia grows here; we have not seen it to the northward.

Four ivory gulls and a snow bunting were seen.

Bearings. Lust extreme of land, 180°; next ditto, 356°; inshore, 1 mile. Courses and Distances .- 6°, 71 miles: North, 81 miles.

The sun has reached its greatest north declination, and thawing has just commenced! but in right good earnest; we have had two hours A flock of geese were seen passing to the eastward. of rather smart rain. Started at a quarter before ten.

22d June.—Rounded the bay in which we were detained by a north-west gale on the 10th. Crossed several points and much low land, and encamped at eight o'clock upon the only patch of ground we could find which was not made boggy by the thaw; there is rather too much water now. Caught a lemming, its brown summer coat was perfect; saw several of their tracks on the snow, and footprints of geese in the mud. We kept on the land nearly all this march, the snow upon the ice being too deep and wet for us. Here we find a scanty growth of moss in favoured situations. Both my men have badly inflamed eyes from snow-glare, one bright day would lay them up.

P.M. Observations.

	Temperature	+ 33°. I	ndex correction	i + 8' 25''
For Time.	For	Variation.	Courses	and Distances.
(<u>)</u> h. m	. s. °	, 0	
h. m. s.	7 " 1 26	$15 - \phi 193$	30 3	- 2½ miles.
12 37 43 36	16 00 27	45 192	00 357	- 2 ,,
39 00	08 50 28	45 192	00 353	- 1 ,,
39 45	04 20 30	00 191	30 327	- 14,
40 28	00 10 31	00 191	00 303	- / } ,,
41 31 35 8	53 50 <u>32</u>	00 190	30 286	- <u>1</u> ,,
			260	$-\frac{5\frac{1}{2}}{2}$,

P.M. Two brent geese were seen. Started at half-past eight. We continued sh. 20m. p.m. over the land for two hours, then commenced travelling round the great W.S.W. 3 c. Temperature, 33°.

bay crossed upon our outward journey.

23d June.—We crossed some of the little bays, but were obliged to go 2h. 30m. a.m. round most of the numerous indentations of the coast-line. Encamped at Temperature, 30°. seven o'clock, after a very disagreeable night's march, latterly against a 7h. 0m. am. strong wind with thick snow, which almost blinded us. Here in the depth W.S.W. 6 o.g.s. of the bay the thaw is much advanced; there are considerable pools of Seventy-fifth water along shore.

The land is tolerably high, and of a very dark colour.

lemmings, also saw two glaucous gulls flying to the westward.

Courses and Distances.

263°, 14 mile; 277°, 44 miles; 271°. 21 miles; 285°. 24 miles; 200°, 14 mile; 220°, 1 mile; 330°. 1\frac{1}{2} mile.

P.M. Started at eight o'clock. Waded through two shallow rivers, then r.M. Started at eight o clock. Waded inrough two shanow rivers, then travelled round "Torture Cove," a name that we at least felt it deserved. I Westerly, 1 o.g. shall not easily forget this night's march; although perspiring profusely as Temperature, 36° we laboured along plunging knee deep through water and snow, in tolerably equal proportions, yet my feet were most painfully cold; had they but been Calm, e.m. numbed I should not have felt the sharp points of the partially thawed ice Temperature, 31°. (technically "needle-ice") over which we were occasionally obliged to pass.

24th June.—Passed through numerous streams running off the land. 6h. 30m. a.m.
At half-past six encamped upon the mud-heap where we left our spare clothing when outward bound, it is now surrounded with water.

We have had a most laborious trying much the men thoroughly wet by Travelled, 10 hours.

We have had a most laborious trying march, the men thoroughly wet by Lunched, \(\frac{1}{2}\).

Splashing and tumbling down in the water. On opening the gutta percha Encamped, 14.

Distance, 11\(\frac{1}{2}\) miles. case in which was kept the only dry things the men had,—namely boot hose to sleep in—they were found to be wet; this was a disappointment after being nearly eleven hours wet and walking in ice-cold water. During the last four hours there was a thick fog, and there being no hummocks along the flat muddy coast-line, which as well as the ice for some distance out was flooded with water, we could scarcely tell how to travel.

Seventy-fifth March. Travelled, 10 hours. Saw several Lunched, 4.
Eucamped, 13.
Distance, 17 miles Ice-old floe.

P. 11. 24th

For Va	riation.	Bearings.
h. m. s.	4 2 1 20	N.W. extreme of land. 150° Next point - 27, 13 mile.
11 27 30 32 10	36 15 \$34 30	
33 10 34 10	38 /5 40 00	Courses and Distances. 345°, 2 miles : 8°, 1½ miles ; 352°, 8 miles.
35 00	42 30	

P.M. Three king ducks, two long-tailed ducks, and two brent geese seen 8h. 30m. p.m. Calin, b.c. flying to the north-west. Started at half-past eight. Travelled alongside Temperature, 35°. the tide crack where the water, having drained off, left level ice. rapidity with which both snow and water has disappeared is quite astonishing, the shore now looks as if the tide had fallen below its ordinary level. Excepting in the ravines and a few discoloured patches here and there, the land may be said to be cleared of snow.

25th June.—Reached the tent and party at half an hour after midnight; found them all well. They arrived here before the thaw commenced, and have shot two deer and a brent goose. All round this great bay the thaw 2h, 0m, a.m. has been more advanced than to the northward, where the land faces the Calm c. Temperature, 32°. north-east; this seems owing to the difference of aspect, as well as to the land itself, which is tolerably high, with dark steep slopes to the eastward. Kitson has walked some miles inland and reports having seen recent tracks of deer and oxen, and one ptarmigan, the only one seen northward of latitude 764, also many small pieces of fossil wood such as I picked up on some hills near here. The two deer shot were small, and had only just crossed over from Emerald Isle. Lemmings are so numerous that the men amuse themselves by hunting them. I picked up a small piece of drift wood this march, and found a very similar piece here, buried in the surface soil. On splitting or rather breaking it with an axe, found the interior to resemble hard stone, the same in colour and appearance as the rounded stones we dug up with it in building our cairn here. There are no stones on the surface, which

III.

Seventy seventh March. Travelled, 4 hours. Encamped, 15. Distance, 8} miles. Building cairn, 4 hours.

is a mixture of clay and gravel: 10 inches below the surface the earth continues frozen. Raised a large mound of earth nine feet high and 13 feet at the base; left in it a record, and small chart of recent Arctic discoveries. I named this point after "Henry Giddy," boatswain's mate, whose cheerfulness and zeal was most conspicuous during the last " Satellite" journey of 11 days. This man cut his thumb very deeply last night, and when I accidentally found it out, he told me "it wasn't a very ugly cut," and that he had "cut "a piece off it once before." I had to insist upon his carefully tying up the remainder of this mutilated thumb.

Bearings. The Redoubt. 292°; last point, 109°, 3 mile; extremes of Emerald Isle, 13° and 26°. P.M. Sights, 25th.

	7.34. Otylet		
h. m. s.	。 <u>⊖</u> ,,	Temp. 36°	Indec cor., + 8' 50"
9 33 2	56 11 00		nuth.
34 34	01 30	h. m. s.	٠ ,
35 38	55 55 40	9 56 40	ф 244-30
37 14	<i>44 10</i>	57 45	244 00
38 15	37 40	<i>59 00</i>	244 00
39 13	31 30	10 00 00	243 00
40 04	25 50	01 15	242 30

P.M. Snow fell throughout the day, but the weather now is beautiful. Started across the strait at a quarter before seven, for Emerald Isle; we have ten days' provisions to last us to Depôt Island, and we leave this low uninteresting shore without a particle of regret. Soon found the floe to be exactly in the condition we expected, the snow upon it partially thawed, about knee deep, and the lower six inches saturated with water; our progress therefore was extremely slow. The men worked uncommonly well, so that by frequent "standing pulls" and occasionally "digging out" they got the sledge along about two-thirds of a mile in an hour. A thick fog came on shortly after starting, and continued throughout the march.

26th June.—Encamped at half-past four this morning. We have traversed over different sorts of ice, rugged old floe pieces in some places and packed ice in others. Saw a skua gull flying to the westward, and tracks of lemmings as usual in all directions.

Green's log, whilst detached from me between the 15th and 24th inst.,

contains the following records of facts.

Started on the evening of the 15th before a strong fair wind with tent hoisted as a sail; travelled ten hours, made 18 miles, built a cairn, left a six-day depót for "Satellite" at the appointed place.

16/h. - Same fair wind, made the same distance, keeping about a mile off shore. 17/h .- Strong contrary wind, made seven miles; and, being uncertain about the course across the great bay, encamped after travelling for seven hours.

18th.—Calm and clear; had travelled considerably out of the way last March; travelled nearly twelve hours direct for the clothes depôt, and made about 12 miles; the thaw rapidly altering the state of the floc.

19/h.—Travelled for ten hours, made 11 miles, nearly reached the pro-

vision depót, and picked up the clothes in passing.

20th. Reached the depôt, removed it to Point Giddy and encamped there; made about 5 miles.

21st.—Remained quiet.

22d.—Removed nearer to the point, and sent men out to shoot.

23d.—Two small reindeer and a goose were shot.

No	on Observations,	26th June.
Chronometer.	<u>•</u> ″	Temperature, 30½° Index cor., + 8′ 50″
4 59 41 5 01 26	72 18 40 19 30	Course and Distance. 23° — 5 miles.
05 40 09 14 18 15	20 50 21 30 20 50	25 — 5 писка.
20 50 23 13	20 19 19 50	
25 10 26 12	19 00	

6h. 30m. p.m. N.N.E 2 b.c. Temperature, 28°. Midnight. N.N.E. 3 f. Temperature, 261°. 4h. 30m. a.m. N.N.E. 1 f. Temperature 2910.

Seventy-eighth March. Travelled, 9 hours. Lunched. 1. Encamped, 15%. Distance, 5 miles. Ice-noted in remarks.

P.M. For Time. P.M. For Variation. Temperature, 32° h. m. s. 1 2/ 15 ф 197 00 196 30 22 40 1. m. s. 11 31 26 42 43 30 23 20 196 00 32 32 36 00 24 /5 196 00 196 00 25 00 28 40 33 43 34 54 20 40 36 40 09 00

Journal of Commander M'Clintock.

 $]\odot$ to Redoubt, 11h. 42m. 30s.; angle, 56° 41′ 30″; index correction, + 8′ 50″. Redoubt to right tangent of Mclville Island, 95° 20′

to right tangent of Emerald Isle, 11° 54' Right tangent to left tangent Emerald Isle 28 34 31 20 refracted land

Started at 8h. 20m. this evening.

At midnight the sun was nearly ten degrees high; there was strong refraction, and we saw some distant land in the north-east, with three conspicuous hills: the redoubt is occasionally lifted up by the mirage, so as to appear like a very tall tower. Melville Island is in sight.

27th June.—Encamped at half-past six.

We are only one-third of a mile off shore, but the floc continues to be almost impassable, and the men are too tired to reach it.

This land is of the same description as that we have left; it is dark Encamped, 13. coloured, and rises with gentle slopes as it recedes from the sea. I can see Distance, 8 miles. three deer upon the hills.

Midnight, 26th June.

Meridian altitude of \bigcirc , 9° 49′ 30″; index cor., + 8′ 50″; height of the eye, 5 feet; temperature, 31°.

Bearings.

Left extreme of Melville Island, 347°. At 2h. 30m. A.M., the angle between the redoubt and right extreme of Melville Island, both being very strongly refracted,

At Encampment, 27th June.

The extreme of elevated land, before taken as the true extremes, 2° and 61°; the true extremes of the island are 88° and 311°; redoubt, 251°.

Mean of sights for variation, time, 12h. 13m. 30s. — ϕ 134° 0' Course and distance, 25°, 8 miles.

P.M. Started at twenty minutes to eight, landed, built a cairn and 7h. 30m. p.m. left a record in it, then proceeded along shore to the southward.

28th June.—Up to four o'clock our travelling along shore was good; it then became extremely difficult. We encamped in the depth of a bay at 1h. 30m. am. half-past six. Where we landed last evening we found the snow upon the Temperature, 33°. land tolerably firm, the water being confined in pools and hollow places; but as we advanced round the island, gaining a more southern aspect, the 6h, 30m, a.m. snow, became softer, and the water much more plentiful than was at all Temperature, 391. agreeable. Here the shores are covered with a mixture of snow and water knee-deep: the island is of rich dark clay; there is here all the ordinary varieties of Arctic vegetation, but moss abundantly predominates.

Saw six deer; some of them approached me without fear when without Travelled, 93 hours. Lunched, 1. my gun and away from the party, therefore I imagine wolves are strangers Encumped, 133. to them, and that here they enjoy peace as well as plenty; we also saw a Distance, 14 miles. seal and a few skin culls, and red phalarones. Some dood law in the lee as usual. seal and a few skua gulls, and red phalaropes. Some dead lemmings were Building cairn, & hour. found upon the snow along the shore: they appear to have died of exhaus-

tion after crossing the strait.

- P.M. Observations ..

	· /*• MI. UU0		
•		Index cor. + 9'.16	" Temp.
Chronometer.	<u>o</u>	Azimi	
h. m s. °	₹ "	h. m. s.	0, <i>1</i>
7 49, 9 , 65	30 00 - 1	7 56 45	ф 277 00
50 [*] 13	24 50	. 57 40	276 30
51 15	19 50	. 59 00	276 30
52 08 · ·	15 30	8'00 15	276 00
53 00	11 00	01 50	275 30

Courses and Distances.

311°; 2\frac{1}{2} miles; 4°, 1\frac{1}{2} mile: 325°, 1\frac{1}{2} mile; 26°, 1\frac{1}{2} mile; 28°, 3\frac{1}{2} miles; 52°, \$ mile; 54°, 2 miles.

8h. 30m. p.m. Northerly, 1 b.c. Temperature, 31°. 1h. 30m. p.m. N.W. 1 b.c. Temperature 31°. 6h. 30m. a.m. Northerly 3 c. Temperature, 36°.

Seventy-ninth March. Travelled, 9k miles.

Northerly, 2 b.c. Temperature 33.

Northerly, 1 b.c.

Eightieth March.

38°

Sh. 30m. Westerly, 2 c. Temperature, 35°.

3h. 0m. a.m. North. 3 o.m. Temperature, 32°.

8h. 0m, a.m. West. 2 o.s. Temperature, 36°.

Eighty-first March. Travelled, 31 hours. Lunched, —. Encamped, 19½. Distance, 3 miles. Building cairn, 1 hour. Walked, 9½ nules.

Course North.
Distance 2\{\) miles.

7h. 30m. p.m. N.N.E. 3 c.m. Temperature, 33°.

Midnight. N. 3 o.m. Temperature, 28½°.

5h, a.m West, 2 f. Temperature, 347.

Eighty-second March. Travelled, 8½ hours Lanched, ½. Encamped, 14. Distance, 6 miles. Ice—very rugged.

Course 319.º

6h. 30m. p.m. N. W. 4, o.m.s. Temperature, 33° Midnight. West. 3 o.c. Temperature, 294°. 4h. 30m. a.m. W.S.W. 6.c. Temperature, 294°.

Eighty-third March. Travelled, 9½ hours. Lunched, ½ Encamped, 14\. Distance, 5 miles. Ice—noted in remarks. Course 312°.

6h. 30m. p.m. WS W. 6 c. Temp. 35°

Oh. 30m. a.m. W.S.W. 6 c.m. Temp. 31°. 4h. a m. W. 6 b c. Temp. 33°.

Eighty fourth March. Travelled, 83 h. Lunched, 4. P.M. Started at twenty minutes to nine; travelling along shore being quite impracticable we ascended the land, and shortly before eleven o'clock crossed the point of the bay. Here there was no longer any continuous snow upon the land, so we struggled through deep sludge along the water-courses for some time, but at length were stopped altogether by a swift and deep stream; we encamped upon its bank at midnight.

29th June.—I proceeded with three men to ford the river, intending to walk to the next point distant four miles, and there bury a record under a cairn; we could not make much progress on the land, for the stiff retentive clay resembled a ploughed field after an unusual deluge of rain; we found the sledge upon the floe, although very deep, yet less tenacious and fatiguing. We effected our object, left a cairn five feet high upon the highest part of a ridge, about twenty-five feet above the sea, and 300 yards from it; under the cairn is a record and a chart of recent Arctic discoveries; took bearings and returned to the tent after a walk of nearly 10 miles, at a quarter to seven o'clock. Saw four deer this night, one of them was quite lame; as usual a lemming and two or three skua gulls were seen, but traces of the fox and ptarmigan are very rare. jections along this shore are mud, and are pressed up into little heaps; ice pressure is much more apparent here than on the west side of the island. There is one huge hummock here about fifteen feet high, which probably drifted in from the north-east.

Bearings at Encumpment.

N.W. extreme, 214°: nearest point on Melville Island, 319°: Cairn Point, 56°; at cairn, next extreme, 47°: distant 1\frac{1}{2} miles; centre of a hill, 61°; depth of last buy, 137°.

P.M. Thick mist with either snow or rain all day. Started across the strait for the nearest point of Melville Island at half-past seven. The grand thaw is now well advanced and progresses rapidly. The ice is now in its worst state for travelling over, there are numerous large pools of water on it, but fortunately now firm crusts of new ice form upon them at night.

30th June.—A very thick fog; encamped at 20 minutes before five o'clock. The men work very hard to cross this strait, for the seventh and last time. They have evidently lost flesh, but I cannot perceive any diminution of strength. Our appetites continue surprisingly good; as a proof, the last two reindeer were devoured in five meals!! but they were wretchedly thin and not full grown. We use two pounds of stearine and one and a half pints of alcohol for cooking in two days, and this boils our chocolate for breakfast and warms the pennican both for breakfast and supper.

Bearing, right tangent of Emerald Isle 106°.

P.M. Started at 6h. 40m. the land occasionally in sight.

1st July.—Encamped at half-past four. We have passed over different sorts of ice; in one place amongst some large hummocks we found the snow very deep and could only get along by digging the sledge out of it at every dozen yards. We are unanimous in considering this the coldest, shortest, most fatiguing, and most cheerless march we have ever had; ice-cold water, wet clothes, and a strong head wind, when combined with our miserably slow progress, we feel to be quite an equivalent for fifty degrees difference of temperature: it will be recollected that when we passed here about two months ago the temperature was nearly as much below zero as it is now above it. Nothing seen.

P.M. Started at 10 minutes to seven o'clock, and reached Cleverly Point just before midnight.

2d July.—We now travelled along shore, where the ice by the tide crack was tolerably well drained. Before we reached the shore the pools of water were so deep and cold, and the strong winds so keen, that the men were obliged to halt occasionally upon a dry patch of ice, to run about and warm their hands and feet; floc travelling is now almost constantly through water.

Encamped at four o'clock about three miles from Depôt Island. One seal, one glaucous gull, two skua gulls, two king ducks, a few phalaropes,

and five dead lemmings were seen; the latter were upon the ice outside a Encamp. 154.
Distance, 11 miles. continuous lane of water which runs along the shore.

To Point Cleverly 300° 41 miles from thence ulong shore.

Thronomes...
h. m. s. ϕ 9 29 15 — 73° 30'.

Extreme of long spic

Tungents of Depot Island 327°, 339°.

""" 214°. Visible extreme, 25°.

Bearings.

P.M. Started at a quarter past seven; reached Depôt Island and picked 7h.0m. p.m. up our provisions at a quarter past nine. Found there Mr.De Bray's cairn S.W. 1 c. Temp. 32°. and record dated 6th May, added our record to it and increased the size of the cairn. Found a good deal of grass on the island, and the purple saxifrage abundantly in flower.

3d July.—After leaving the island we travelled along the land over tolerably good ice. At three o'clock we had some little delay in passing the mouth of a river, which though wide and rapid is but shallow, as the mushroom-shaped masses of ice grounded in it sufficiently indicate. Off its 1h, 50m, a.m mouth we lost sight of the stream amongst what appeared to be extensive Calm, m.s. Temp. 32°. sand banks, but upon examination proved to be only a thin covering of sand left upon the ice by the first and highest overflow of the river; since then it has fallen considerably below the ice, and now noiselessly gliding along disappears beneath it. All along this shore numerous tiny streamlets discharge themselves into the tide cracks, those which run off the ice being as clear as crystal, whilst the ones from the land are of a rich dark chocolate colour.

Encamped at six o'clock. Not only upon Depót Island, but here also, 6h. 0m. a.m. there is abundance of moss and grass, and lemmings are proportionably Calm, b.c.m.
Temp. 33°. numerous. I saw here a small plant which we have not met with since leaving Disco Island in latitude 69° N.; and the Arctic willow, which we have not met with upon the lands recently visited to the north, grows here. During this march we have seen a few lemmings, glaucous and skua gulls, one ptarmigan, two seals and four deer. Alongshore we have found good travelling, but in crossing the bays we have had to go through continuous pools of water.

We met with some vesicular ice this morning; it resembled an aggregation of thermometer stems from two to six inches in length; their vertical columns tunched, \frac{1}{2}.

We met with some vesicular ice this morning; it resembled an aggregation of thermometer stems from two to six inches in length; their vertical columns tunched, \frac{1}{2}.

Travelled, 8\frac{3}{2}\thermometh.

Lunched, \frac{1}{2}.

Eighty-fifth March.

Travelled, 8\frac{3}{2}\thermometh.

Encamp. 13\frac{1}{2}.

Distance, 13 miles.

Removing depôt, 1 h.

strained his ancle, and Warne has a stiff knee. The ice described above has I believe been brought into that state by rain and is termed "needle." has I believe been brought into that state by rain, and is termed "needleice" by Canadian voyagers.

At Encampment.

.1.M. 3rd, for Time. Index correc	dion $+ 8'$ 55". Temperature, 33°.
$h. m. s.$ \odot	
12 16 35 52° 4 10"	Time, azimuth.
17 27 10 30	h. m. s. ° '
18 13 16 00	11 58 45 ф 34 00
19 02 21 20	59 20 34 00
19 43 26 00	12 00 15 33 45
20 24 30 40	
21 11 36 10	Bearings.
Noon Observations, Temperature, 41°.	Last extreme of land - 136°
h. m. s.	Last point of deep bay - 140
$5 20 - 72^{\circ} 50' 10''$	The next point - 53
4 35 51 30	Next extreme 69
8 45 51 20	أسيطة المجاورين مونتان ووساده ووسوده والمحافظة والمحافظة ووسيده والمحافظة والموسودة والمورودة المورودة
9 40 51 00	Courses and distances.
13 50 50 20	330°, 3 miles ; 270°, ½ mile.
19 40 48 20	Then from Depôt Island,

P.M. We have had a most beautiful warm day. Started at ten minutes 5.S.E. 3 b.c. past seven, crossed a pretty little cove, and travelled along under high land Temp. 35°.

317°, 3; miles; 316°, 6 miles.

Journal of Commander MClint ck.

2h. 0m. a.m. 8 S.W. 6 b.c. Temp. 42°.

%. 0m. a.m. .- S.W. 6 b.c Temp. 51%.

Eighty-sixth March.

Travelled, 5h.
Lunched, —
Enemp. 17h.
Distance, 5 miles.
Procuring meat, 5h.

Sh. 0m. pm. Southerly, 6 c. Temp. 13.

2h 1om a.m. Northerly, 1 o.r. Temp 32'.

6h. 40m. a.m W.N.W. 40 s. Temp 31

Lighty-seventh March Travelled, 10h. Lunched, 3h. Enemp. 144. Distance, 13 miles

5h. 20m. p.m. N.W. 3 h.c. Temp. 357. with rich mossy slopes. Ptarmigan appeared numerous, and I began to try how many I could shoot; but at a quarter past ten, when I had killed but four of them, three musk bulls and a reindeer were seen at some distance inland. Being desirous of giving the men a little rest (which two of them were much in want of), and also of adding fresh meat to our stock of provisions. I ordered the tent to be pitched, and leaving the lame men to complete this operation, set off with the rest. Two of the bulls were shot; the second one we were obliged to kill to prevent accidents, as he seemed determined to be mischievous. The third one still stood by his fallen friends, and was at length driven off for a couple of hundred yards, but not until he had been well pelted with clods, and hit several times upon the nose. This animal remained watching the dismemberment of his brethren, and only went off when that business was so far completed that they were no longer recognizable. The reindeer would not let us approach within 200 or 300 yards. Saw six or eight king ducks on the fresh water ponds, and shot two of them. Lemmings, ptarmigan, and skua gulls have now become common; I saw a family of drowned lemmings which a rapid had carr ed down, having probably flooded their burrows; the young ones were as large as mice.

There is abundance of sorrel with leaves of this year. The little buttercup, purple saxifrage, and a white drabæ are in flower; the saxifraga flagellaris is just bursting out. The hill tops are almost barren and quite dry, but all the rest of the land is saturated with wet, and covered with mosses and all the common plants as abundantly as about Bridport Inlet. There is very little snow left on the land, and scarcely any on the ice.

Courses and Distances.

53 — 2} miles.

48 — 2\$...
At Encomposent. Extremes of Land, 159 and 81.

4th July—P.M. It has been blowing a heavy south gale. Started at a quarter past eight. Found several dead flies on the ice, probably blown off by the gale; there were only two sorts of them, and these, together with a few small black spiders and one lively little worm about an inch in length, are all the insects that I have yet seen.

5th July.—Our midnight halts for lunch are always disagreeable. At the commencement of this journey we had to keep moving about to prevent our feet being flost-bitten, whilst we got through a few mouthfuls of frozen bacon as dexterously as we could with huge mitts on. At this season we have also to keep moving to prevent our feet getting benumbed, which they are always inclined to do after walking for hours through the ice-cold water; and just now our upper garments which have escaped the splashing are saturated by four hours rain. Under all circumstances we have one unfailing comfort, and that is the welcome "drop of grog," which constitutes the only enjoyable part of our nightly luncheons.

At In. 10m. rounded Grassy Cape; found there Mr. De Bray's cairn and record, dated 8th May. Encamped at 6h. 40m. We have travelled close along a low shore all this march. In the interior there is a lofty range of bills; nearer the coast the land is of moderate elevation, and from it low points run a long way out. A brent goose was seen; a very small piece of rotten drift wood found; two shrimps, and the vertebrae of two fish of the cod species, about 15 inches in length, were picked up on the ice. The ice is deeply channelled by the water lodged upon it, and is very slippery. When crossing over it from point to point nearly three-fourths of the distance lies through pools of water.

Bearings. Last cetreme, 130', 1 mile; Next ditto, 10', 1\frac{1}{2} mile.

r.m. Our rest here has been uncomfortable, as we have had nine hours snowing after six hours of rain; also some of the spare clothes and sleeping bags were wet by the sledge's splashing through the deep channels of water; and the tent, moreover, not being impervious to rain, has been dripping on us.

Much improved weather when we started at 9h. 20m. Found the travelling good.

6th July.—Encamped at 8 o'clock, shortly after rounding Flat Point.

We have kept close along shore all this march. The land is scantily N.W. 2 he. Temp. 35°.

clothed with moss, and has a pleasing appearance.

The range of lofty hills almost meets the coast a few miles further sharm and south; its elevation ranges between 800 and 1,100 feet. Seven or eight Variable, 1 h.c. scale a few skya gulls phalarones and bront more base been seen and Temp. 40. scals, a few skua gulls, phalaropes, and brent geese have been seen, and two of the latter shot.

Shaw and Warn have got the better of their ailments, but John Hiceles has very sore feet and a violent pain in his right side, occasioned, he thinks, Travelled, 10th. by dragging. There is no probability of his being able to work at the Lunched. 1 sledge any more.

Eighty-eighth March. Enemp. 13. Distance, 144 miles.

At Encumpment.

			V_{i}	ยานู กเเื้อ	ty.	Trm	perutu	re 40	•	Inde	cor.	+8'	55"
			.1.M.	for Ti	me.						For	Vari	alion.
7	ŀ		s.	•		0		h.	iñ.	8.			
:	7	27	1.5		61°	53'	40"	7	38	15	φ	రి	45'
		28	.;;		62	01	20		40	35	•	8	30
		29	18			0.5	<i>30</i>		42	10		7	<i>20</i>
									4.3	15		7	30
									. 49	35	_	7	00

Bearings. Hillock Point, 12°. Long Point, 136°. Noon Observations. Very misty. Temperature 37 \s.

1.	m.	8.	<u> </u>		
10	34	15	 72° 30'	50"	Bearings taken on Long Point at 1h. 40. A.M.
	37	00	31	50	
	39	35	31	50	Extreme of Grassy Cape 194°
	43	20			The bluff over Grassy Cape 196
	45	00	32	20	Left tangent of its table land 206
	48	00	31	50	The point called "Neel Extreme."
	50	1.5	31	30	seen from last encampment - 200
	54	00	30	30	in the second section and the second section in the second section in the second section in the second section is a section in the second section in the second section is a section in the section in the section in the section is a section in the section in the section is a section in the section in the section in the section is a section in the section in the section in the section is a section in the section in the section in the section is a section in the section in the section in the section is a section in the section in the section is a section in the

P.M. Our support his morning cleared off all our "small game," namely oh om pm. two geese, two ducks, and four ptarmigan; yet to fill up the kettle we Temp. 35° added sundry large slices of musk ox beef. The men say they would be added sundry large slices of musk ox beef. The men say they would be ashamed to devour the same amount of meat at home, even if it was southerly, 2 he. Temp. 35°.

7th July.—Having very good ice along shore, we made very fair progress, sounding Hillock Point at half past one. Here I picked up a few fossil sh. 0m. a.m. shells, which appear to have been shoved up by the ice along with light Calm. b.c. Temp. 42°. its lilac flower is now in full bloom. Saw 19 oxen in one herd; of these five Eightywere calves. Entered M'Cormick's Inlet at half past five, and encamped at Travelled, 10th, eight o'clock. Saw five reindeer here, and during the march a few ptarmigan, Lunched, th. Encamp. 14th. glaucous, and skua gulls, and several brent geese; one of the latter was Distance, 21 miles. shot. Kitson is lame from severe rheumatic pains in the left leg.

Eighty-ninth March.

Bearings at 5h, 25m, a.m. on the N.W. point of M Cormick Inlet.

North extreme, 174°; Hillock Point, 186°; next point (reached at 6h. 20m. a. m.), 343°; Middle Point (which is our south extreme), 354°; last of the W.N.W. range of hills, 265°.

Bearings at Encompment.

Next point up the inlet. "11', I mile; second point, 245", 3 miles; head of the inlet. 250°, about 8 miles; right tangt. Middle Island. 269°, 21 miles; left langt. (middle point), 28'; last of the W.N. W. range, 225°.

.1. W. for Time. O	For Variation.	
h. m. s. 63 13 10 38 46 17 40 39 31 21 30 40 28 27 10	h. no. 8	Temp. 43°. Index Corr. + 8' 55"

P.M. As the land called "Middle Point" appeared to be an island, I 10h, 0m, p.m. started alone to explore its inner extreme at 10h. P.M., sending the sledge Southerly, 2 o.c.r. Temp. 39. round its outer point.

4 D 4

5h 30m, a.m. S. Easterly, 2 o.r. Temp. 35°.

Nineticth March. Travelled, 7h. Lunched, 4. Encamp. 123. Distance, 12 miles.

9h. 0m. p.m. Calm. c. Temp. 37°.

6 h O m. a.m. S.E. 1 o r. Temp. 38 .

Encamped for rest, 24h,

6h. 0m. p.m. W.S.W. 4 c. Temp. 36°.

1h. 0m. a.m. Southerly, 1 o.s Temp. 33°.

6h. 0m. a.m. Easterly, 1 b.c. Temp 36° smaller ones farther up the inlet. Rejoined the sledge at three o'clock, after a walk of 12 miles. We then crossed over to Cape Fisher, and encamped close to our depót at half past five o'clock. This provision depót had recently been carried on from Point Nias by Lieutenant Pim. Picked up a few rather large univalve shells and the head of a fish resembling a haddock. The ice was extremely rugged and slippery, except where there has been an overflow and subsequent drainage as along the tide crack, and there it has been thawed down in such a manner as to leave the surface a closely-packed series of points, over which it is painful to walk in our single-soled and well soaked boots. Rain has fallen without cessation all this march. Four deer, one scal, and a few geese were seen. Middle Island is almost barren; a dark hard rock traversed by veins of quartz underlies the ordinary sandstone, but is exposed in the sides of ravines, &c.

Bearings at encomponent.

Right taugt, of Middle Island, 174. No astronomical observations were obtained. The bearings of points and islands in the inlet are too annecous to insert.

r.m. The weather cleared up at noon, having rained for the previous 14 hours. This rain, together with continual splashing through pools of water, completed our ducking most effectually. Having almost everything wet, I determined to stop here a day to dry and mend clothes and rest the men, delay being no longer a matter of consequence. This is the first day we have halted when the weather admitted of travelling for 95 consecutive days. Hieeles and Kitson are both in want of some such relief; the former chafed the skin off both his heels a fortnight ago, and the constant wet and walking has made them very obstinate sores. The latter suffers from rheumatic pains, which commence when he gets warm in his bag, and prevent his sleeping. We found the depôt rum to be two pints and a half short in quantity, and the cask having been left on its end, rain had lodged there, penetrated, and wet some of the "dry provender" (as they call the biscuits); the preserved meat also was mouldy. At 11 o'clock I set off to explore the inlet, take angles, &c., but was driven back by rain and thick mist. At three o'clock on the morning of

9th July, the weather spoiled my "angling," but not my "sport," as I shot a reindeer, and saw five others and nine or ten oxen. These animals were all moving southwards along the coast. I ascertained that Cape Fisher is almost an island; found several plants in flower, including sax, flagellaris and appositifolia, a ranunculus, parryia, and the common poppy. Saw the skeleton of an ox upon a very barren hill; its flesh and skin had long since vanished, and the hones were bleached by time, but the thickly matted bar and wool still lay strewed about, and through it a rich crop of fresh green grass had sprung up, in strong contrast with the ordinary vegetation. About here, and as far as Hillock Point, the land is but scantily clothed.

Bearing of east point of Middle Island, from encomponent on Cape Fisher, 174'; left laugh of Subine Land, 70°; land seen at short intervals to the right as far as 16°. The bearings, with estimated distances, taken up M. Carmick's Inlet, are very numerous and unimportant.

P.M. A fresh west wind has sprung up, and the rain has ceased. We have raised a substantial caira to six feet in height; in the centre of it is a large cask filled with earth, and having a staff standing in it. Our record, secured in a gutta percha case within a tin one, is buried in the cask.

From this cairn on the summit of Cape Fisher we could see the opposite land about Cape Mudge bearing E.N.E. Started at a quarter past six; followed close along the shore, rounding numerous little muddy points.

10th July.—Encamped at half-past five upon the ice, not being able to land, as the water along shore is continuous. We have passed only two places this march where landing could be effected without wading at least waist deep. All the ice within the tide crack has disappeared, therefore our travelling has been over the old hummocky floc. There is, however, much less water on it now, since numerous holes have thawed through, but attention to where one steps has on this account become very necessary.

For the last few days we have noticed a regular rise and fall of the tides. This morning it was high water at about half-past two; rise of tide two feet and a half nearly. Drainage off the land has greatly decreased, but is still quite enough to keep the surface of the water along shore fresh.

Hiecles and Kitson are much the better for their day's rest, but the former continues unable to work. Saw a few small flocks of geese, one flock of eight male king ducks, also one seal, and twenty reindeer in three herds.

The highest land upon the peninsula of Cape Fisher is 200 feet, south of it the land is low, and here it is very low. Far in the interior we can Travelled 101 h. see the "blue hills" of Sir Edward Parry, stretching away to the north-west Encamp. 13 h. Encamp. 13 h. towards the head of M'Cormick's Inlet. We have had three hours' Distance, 161 miles.

Detained by weather, 6h. snowing.

Journal of Commander M'Clintock.

Ninetv-first March.

A.M., Observations. 10th. Index corr. 8° 55", Temp. 37°. <u>.o_</u> For Time. , For Variation. h. ni. s. 5 23 17 -_ 47 43 20 + 33 00 φ 52° 0' 25 77 - 49 50 25 7 56 50 51 30 34 45 36 45 51 00 25 58 48 03 20 39 30 51 00 9 50 41 00 50 00

Bearings at 3h. 10m a.m. Cape Fisher, 151°. Travelled to encompment from thence, 305°, 3\(\frac{1}{2}\) miles.

At encompanent, last extreme, 125', 37 miles. Next extreme, 312', 1 mile. East extreme of land (Point Nius)! low and distant, 25°.

more so as, under existing circumstances, we are far from being at ease. The tent of necessity is pitched on the top of a hummock fully exposed to the gale, the flood has encroached all round it, and heavy rain comes pelting down in large drops which easily force an entrance through our well-worn Travelled, 6½ h. tent, so that we are all to a certain degree moist. If the prospect within is Lunched, - Encamped, 14½ h. Encamped, 14½ h. cheerless, that without wears a most gloomy and threatening aspect; thick Distance, 13 miles. mist veils the land, and the narrow limits of the lane of water which, although scarcely 80 yards wide, now resembles a dark angry sea, beating against the ice and sending its sprays above our tent; and the ice, being very much flooded by the rain, looks twice as blue and cold as usual: it would be rather awkward for us if it broke up just now.

11th July.—The rain having ceased, we started at half an hour after mid- Temp stife night, but showers occasionally fell for five hours afterwards. Encamped upon the ice at seven o'clock. We could not have landed, without swimming from 40 to 100 yards, at any time this march. Close along its edge the ice is well drained, but its surface has been deeply furrowed by the water which has drained off. Saw a brent goose with three young ones, also many deer. N. b. W. 6 c.

I counted thirty together, but think there were many more.

Bearings at encompaced. Last point, 183°, 2 miles; next point, 45°, 14 mile; north west extreme, 151°: east extreme. 60°; outer, islet 88°.

P.M. We commenced our march at nine o'clock along a tolerably straight coast for Point Nias, which came in sight after passing inside of two little Easterly, 1 f islets.

1. Temp. 32°.

12th July.—Encamped upon Point Nias at 4.40 a.m., found our "two day" depôt safe, also Sir E. Parry's parchment record, which Lieutenant Pim's party had dug up from beneath the monument, after several hours' labour; the following is a copy, retaining the same number of words in each line:

> This was deposited in the Month of June 1820, by a party belonging to His Brittannic Majesty's Ships HECLA and GRIPER, which wintered in a Harbour of this Island in Lat^{de}. 74° 47′ 15″ Long. 110° 47′ W.

A.D. 1819-20.

W. E. PARRY.

EDWARD SABINE. III.

4 E

P.M. At 2 o'clock it began to blow, snow and rain; from four until seven it 7h. 0m. p.m. blew a furious gale. With both these most disagreeable accompaniments, we are anxiously awaiting some mitigation in our favour that we may move on; the Temp. 32°.

Ninety-second March

Midnight. N. b. W. 7

Temp. 34°.

3 h. 0 m. a.k. N. N.W. 2 o.c. Temp. 33°.

5 h. 0 m. a.m. North, 2 o.c. Temp. 32'.

Ninety-third March.

Fravelled 7 h.

Lunched, ½ h.

Encamped, 12½ h.

Distance, 13 miles.

Rebuilding monument, 2½ h.

7 h. 0 m. r.x. Calm. c. 37°.

1 h. 30°m. 4.4 N.W. 1 o.m. Temp. 32°.

6 h. 0 m. a.m. N.W. 1 m.o. Temp. 32°.

Ninety-fourth March. Travelled 6 h. Lunched, —. In this record, as in the others of Sir E. Parry's which I have seen, the word "Britannic" is spelt according to the custom at that period. I carefully secured this record, together with one of this expedition, and a small chart of recent discoveries, positions of ships, provisions, &c., in a tin case within a small cask, and placed it in the centre of the monument, which we rebuilt.

The land travelled along this march is very low, stony, and barren, nothing seen except a skua gull, and a brent goose. The channel between the land and ice is neither so deep or wide as heretofore; we could have waded on shore in several places, or walked on shore dry upon the north-west side of Point Nias. I believe this striking change is owing to its northern and western aspect, whilst the shore travelled along on the two previous marches faces the east; a south-east aspect appears to be the most favourable for warmth and vegetation. We found the ice less rugged than hitherto, and lying against the shore without any indication of pressure. It was low water at half-past ten last night, rise and fall of tide is scarcely 21 feet. A few dead fish were seen on the ice; they appear to be the same species of small cod which abounds on the shores of South Greenland, the largest we saw measured 26 inches long. I was highly gratified at finding the site of Sir E. Parry's encampment when here in June 1821. It is close to the beach, and very near our own. We recognized it by the stones arranged for keeping down the sides of the tent; a few large ones were placed within as if they had served for seats or pillows. We picked up several pieces of white-line, rope-yarn, and wood; and whilst engaged in picking up these, the men made a still further and more startling discovery—the narrow-rimmed wheels of Sir E. Parry's cart have left tracks which are still wonderfully distinct in the soft wet earth, thinly coated with moss!! In one place these cart tracks are continuous for 30 yards, and they are also very distinct where the cart, having come from the eastward turned up to the encampment. I measured the distance between the tracks in several places; it varies an inch owing to the play of the wheels, but the average distance from centre to centre is five feet eight inches and a half. No lichens have grown upon the upturned stones, and even their deep beds in the soil where they had rested ere Parry's men removed them, are generally distinct; in two or three cases the form is still so perfect that we recognized at a glance the stone to which each belonged. The astonishing freshness of these traces after a lapse of 33 years, compel us to assign a very considerable antiquity to the circles of stones and other Esquimaux remains which we find sparingly strewed along the southern shores of the "Parry Group," since they are always moss-covered and often indistinct.

Point Nias. 12th July, P.M. Index correction + 8' 50". Temp. 37°.

For Tim	_	For Variation.				
h. m. s.	° , "	h. m. s. ° '				
4 2 58 -	45 57 00	4 21 30 ф 232 30				
+ 01	49 30	23 30 232 00				
1 52	42 40	25 15 233 00				
5 56	35 10	26 30 230 30				
7 04	27 50	28 1 0 228 00				
7 56	20 10	29 50 228 00				
8 51	13 40	32 30 226 00				
****		the part trade array again,				

P.M. Left Point Nias at half-past seven. The thaw has now proceeded so far that sledge travelling is difficult and uncertain.

13th July.—Halted for lunch at half-past one, and finding Hiccles unwell we encamped for the day. This man's affliction arose from spasmodic contraction of the passage from the bladder. He had been aware of it for the last six hours, but would not make it known lest we should stop our march upon his account. Twelve more long hours elapsed before it pleased God to afford him any relief from the intense agony which he suffered: during this time I had my full share of anxiety, and felt most truly grateful that his life was spared. My treatment consisted in warm fomentations and frequent doses of wine of opium, having the man so enveloped in furs as to be kept in a profuse perspiration; I also encouraged him to smoke between the paroxysms of pain.

Altogether he took 315 drops of wine of opium, which overcame his spasmodic disease but left the man quite exhausted, confused, and sleepy, yet

perfectly conscious of and grateful for his providential deliverance. Throughout this trying period, whilst we were in anxious suspense concerning him, Distance, 8 miles. Detained by sickness, 44 h. Detained by sickness, 44 h. In the evening he was able to take some tea and biscuit, so we prepared A few geese only have been seen. The weather has been foggy At half-past nine we started, having Hiccles on the sledge. I scarcely knew which of us felt most delighted at being again able to push Calm, em forward; as the leader of the party, all the trials, cares, the hopes and fears of the last hundred days seemed to me as nothing in comparison to my anxiety as the doctor of it for the last 18 hours.

14th July.—Landed at three o'clock in the shallowest place we could find, and about three quarters of a mile from the cart and depôt, which we

found all safe.

By half-past seven all the things were carried up to it and we encamped. As Hiccles says he feels very queer after his physicking, I gave him some aromatic spirit and aperient inedicine. All the snow is off the land except on the sides of ravines. Nothing seen except five brent geese and a glaucous gull. SE 3 bc. Built a conspicuous stone cairn here, of seven feet altitude and base; within it is the usual record in a gutta percha case within a tin one: we also left a record in an earthen jar beside the cairn.

Two of my compass needles have become quite useless; and the spare Travelled, 71 h. Lunched, 1h. needle without a card, which I always use for obtaining the variation, has Encamped, 14 h. latterly become sluggish.

For Time, A.M., 14th. Index correction + 9' 00". Temperature 41°.

h. m. s. h. m. s. 6 52 -- 52 55 00 6 45 30 \$\phi\$ 25 00 7 48 53 01 40 46 30 24 40 8 31 06 50 48 00 24 00 12 50 49 10 9 22 24 00 18 50 50 45 10 16 22 30 11 10 25 20 52 00 23 00 31 10 53 40 11 59 22 30 35 15 23 00

Noon, 14th. Index correction + 9' 00". Temperature 4710.

56 40

23 00

Tim	e.	0			Tim	ic.			Azi	muth.	
h. m.	8.	• =	"	ħ.	m.	8.	h.	m.	8.	٥	•
	30	71 28	40	10	52	14	10	56	00	ф 321	30
13	47	30	30		49	20		57	40	322	00
16	00	31	30		48	00		58	30	321	45
18	38	<i>3</i> 3	00		45	28		<i>59</i>	30	319	00
21	34	34	10		42	35	11	00	45	320	00
22	39	34	50		41	10		02	15	319	00
23	50	35	10		38	25		04	00	318	30
27	36	35	40		36	45				*	
28	50	36	00		34	12					
31	06	36	10								

Started at half-past nine. Soon found that the earth was too soft for our laden cart, so advanced with one half the baggage at a time; the S.S.F. 4 hc. Temp. 41°. cart wheels are only three feet in diameter, and their rims are narrow.

15th July.—Having reached the slope of the nearest hills, over which we must cross, I found it necessary to leave behind us our sledge, blanket bags,

and spare provisions, in all amounting to 550 lbs. weight.

These things were securely lashed upon the sledge and covered with a Temp. 414° macintosh. From the sledge the cairn bears N. 143° W. by compass, distant Iths of a mile. With great labour we crossed the hills and encamped upon their southern slope at half-past six. Hiccles felt very queer he says all this march. His system appears to be deranged; he requires rest and a regular this march. His system appears to be deranged; he requires rest and a regular course of skilful treatment; I gave him a sleeping draught and more aperient SSE 3 he.

Temp. 41°. medicine.

Shaw has a very sore toe, which is the cause of an inflamed foot and acute pains up the leg. Kitson has a rheumatic knee and a sore heel. After attending to the sick, and revolving over our prospects, I determined to

9 h. 30 m. p.x.

3 h. 0 m. a.m. S.E. I. b.c.m.

7 h. 30 m. a.x.

Ninety-fifth March.

Distance, 11 miles Building a cairn, 2 h.

9 h. 30 m. P.M.

3 h. 30 m. A.M. South 3 c

Journal of Commander M'Clintock

Ninety-sixth March

Travelled, 74 h.
Lunched, 4 h.
Encamped 124 h.
Distance 24 miles.
Depositing sledge, &c. 1 h.

8 h. r.v. 15th, S.E. 7 c.m.r. Temp. 41°. 1 h. 0 m. a.v. S.E. 7 c.m.r. 361°. 6 h. 0 m. a.v. S.E. 4 c.m.d. Temp. 38 . Encamped for rest, 24 h.

6 h. 0 m. r.m. W.S.W. 7 c.p.

1 h. 50 m. a.m. W.S.W. 5 c. Temp. 30 l

Ninety-seventh March.

Travelled, 94 h. Lunched, 4 h. Eucamped 11 h. Distance, 17 miles

5 h. 30 m. A.M. W.S.W. 2 o.m.d. Temp. 34°.

Noon. N.W.-ly 2 m.e. Temp. 46°.

4 h. 0 m. r.s. Northerly 1 b.c. Temp. 42°.

10 h. 30 m. P.M Calm. b.c m. Temp. 427.

Ninety-eighth March, Travelled, 91 h. Lunched, 2 h. Encamped, 5h. Distance, 18 miles.

2 h 30 m, A.M. Easterly, lo.m.f. Temp. 39°.

Ninety-ninth March. Travelled, 5 h. Distance-9 miles, rest here for one day, and then, taking only our knapsacks, packed with three days' provisions and a change of stockings, proceed for the ship.

Although we have only advanced 21 miles this march, yet another such one would knock up most of my party; the cart was continually sticking fast in the mud.

The whole country inland of us looks still more flooded and boggy. This state of the land was not anticipated; from its sandy character I supposed the water would have been drained off ere this—the middle of July—quite overlooking the very important fact that it is the surface soil alone which ever thaws; hence there is no escape for the dissolved snows except by evaporation and by ravines discharging into the sea.

16th July.—A.M. Blowing weather with frequent showers. The men say there must be some mistake, since neither snow nor rain fell yesterday. We certainly have had a vast deal of rain, snow, fog, and wind since the commencement of the thaw. Shaw's foot is much easier; he can put it to the ground and walk slowly without pain. Remained encamped this day.

r.m. Packed knapsacks for the march. Our remaining provisions, clothes, tent, and equipment were packed upon the cart, to be sent for at a future period if circumstances permit. Started at seven o'clock; thin drizzling rain. Shaw gets along with the aid of a stick, but the loose stones on the hill tops hurt his foot. Green has a rheumatic leg, which he can scarcely pull out of the soft mud in the hollows; all the others get along without difficulty.

17th July.—Waded across a rapid river in Separation Ravine, and encamped at 5h. 20m. A.M. The country is saturated with water: with the exception of some very scanty lichens growing upon the stones, we saw no vegetation to the north of the Stony Hills.

Took off our knapsacks, put on dry stockings, had supper and laid down to rest; we found it too cold to sleep. Nothing seen this march.

Noon. Temperature rose to 46°, yet the weather being dull and raw we felt itcold, since we were lying upon wet sand, and in clothes which had been rained upon during our march.

P.M. We were all up long before breakfast; started at 4h. 20m. The evening became bright and beautiful; we crossed the plain to Crooked Ravine in an hour and a half. This plain is well drained and the ground hard, but vegetation is still very scanty. So bright and powerful is the sun that we find the weather too warm for "heavy marching order." When approaching the Southern Hills at nine o'clock, we found vegetation becoming abundant, and saw five deer. For the next two hours we saw great numbers of small gnats, but after that they all disappeared. Reached the lake, and lunched at half-past 10.

18th July.—Encamped upon the north shore of Bridport Inlet at two o'clock. Since we came down to the inlet we have seen two hares, several brent geese and glaucous gulls, a banting, and a tern; the latter is the first we have seen. Buntings were rarely met with upon the lands we have visited.

After having obtained four hours' rest here, we breakfasted, and proceeded for the ship at seven o'clock. All along the shore there is a wide deep lane of water, except at the extreme of North-east Bluff, from which we were able to strike off for Dealey Island.

Reached the ships at noon, where we were received by Captains Kellett and M'Chire, and the officers of both our ships and of the "Investigator."

In conclusion, it is necessary to offer some remarks upon this long journey, in order that its leading features may be clearly understood, and the great exertions of my party fairly estimated. First then I must observe, that nearly three-tourths of the time was occupied by discovery, crossing and re-crossing channels, and amongst islands, where a want of previous knowledge of their geography generally compelled us to carry on the whole of our provisions. Secondly, owing to the numerous other important routes of search, the number of men allotted to each was so limited, that we were obliged to travel with much heavier loads than has ever

- Ý,

Journal of Commander M Clintock.

before been attempted. When leaving Point Nies on the 15th April, my two sledges, manned by 18 of the "Intrepid's" crew, were laden with weights amounting to 253lbs. for each man; and as this was the whole effective force of the ship, no selection for special service could be made. And lastly, the almost continual bad travelling not only impeded our progress, but rendered the journey a series of most laborious efforts for the whole period of 105 days; the ice was uniformly old, and with a very rugged surface, and the snow deep. We crossed Melville Island at the outset with great labour; on our return we found it impracticable for either cart or sledge, and were obliged to abandon our entire equipment.

These facts speak more for the men than any praise of mine, showing, as they do, the necessity for high physical attainments and strong mental resolve to endure cheerfully the necessary hardships, in order to triumph over the natural obstacles to so great an undertaking. Where all do well it is difficult to particularize, but George Green, quarter-master, captain of the sledge, deserves mention for his careful management of the provisions, and for the manner he acquitted himself when detached by me on three occasions to conduct a separate search. Until the last fortnight the health of the men continued excellent, but after that some of them began to fail, and for their sakes I felt deeply grateful for His providential care, when I saw them ence more within reach of medical aid. We enjoyed a total exemption from accidents, and were most fortunate in obtaining game, which enabled us to remain out ten days longer than I otherwise could have done; but no fuel of any kind could be got.

In proportion to our efforts, have we shared in the disappointment common to all who have sought after Sir John Franklin; with the solitary exception of the record and traces of Sir Edward Parry, at Point Nias, nothing has been found which could lead one to suppose that the shores we have searched had ever been visited by numan beings.

F. L. M'CLINTOCK, Commander H.M.S. "Intrepid."

ABSTRACT.

105 days absent. 1,030 geographical miles travelled in 99 marches. 860 6 hrs. travelled. 1403 hrs. rested. 44 3 hrs. lunched. 167.2 hrs. detained by weather. 49.1 hrs. about cairns, depôts, &c. - 10'4 geog. miles. Average distance marched 8.7 hrs. Average time marched Average time marched when not delayed by caims, \ 9'4 hrs. depôts, or procuring game Walking examination of bays, inlets, islets, &c. 62.5 geog. miles. 118. Travelled by the sledge whilst detached - 1210.6 The whole distance accomplished The whole distance accomplished - 1408. stat. miles. Extent of coast discovered and searched, commencing) 768 geog. miles. from Point Nins Cairns built and records deposited 22 in number.

TABLE OF ASTRONOMICAL OBSERVATIONS.

Date.	Latitud	le obse	erved.		ongitud onome			Err Slo		Ra Los	ite. sing.	Varia Eas	
April - 19 26 27 28 29 30 May - 1 2 4 5	75 76 75	51 19 27 29 29 23 16 10 52 42 28	752 46 03 52 14 28 26 02 21 52 27	111 114 - 115 116 - 117	50 19 22 56 32 57 22 44 06	" 06 03 46 09 14 13 00 00 31	F-1-1-1-1-1-1-1-1-1-1-1-1-1-1-1-1-1-1-1	37 38 38 38 38 39 	56 43 50 57 04 11 17 24 34	: : : : : : : : : : : : : : : : : : : :	TIIS. 8	136 135 128 126 128 117 118	50 42 21 00 25 23

Journal of	
Commander M'Clintock.	

Date.	Latitude observed.	Longitude Chronometer.	Error. Slow.	Rate. Losing.	Variation East.
	76 13 25 - 16 49 - 29 42 75 59 46 - 76 51 30 - 59 31 77 07 01 - 33 08 - 41 07	$\begin{array}{c ccccccccccccccccccccccccccccccccccc$	1 55	8 TH S 6 8 fresh rate. 4 58 7 7 7 7 7 7 7 7 7 7 7 7 7 7 7 7 7 7	121 57 122 15 114 06 129 27 138 20 137 20 138 00 138 53 140 43
1	6 - 26 05 Dead	117 21 39 reckoning.	!		133 45 131 22
2 2 2	Deadreckonin 2 - 16 03 5	g. 115 54 24	32 45 50	y , , , , , , , , , , , , , , , , , , ,	140 00 140 36
July -	$ \begin{array}{c ccccccccccccccccccccccccccccccccccc$	0 114 01 27 7 *112 43 44 0 111 55 00 -	$ \begin{array}{c ccccccccccccccccccccccccccccccccccc$	+ '63 	132 55 138 51 136 27 136 36 141 45 †147 15

Comparison of 297 Observations on the Temperature, taken significanceusly, upon this Journey and at Dealy Island. 1853.

	Dealy Island.	Yanahan ac				
]);	tes.	Latit	udes.	Mean of	74° 56′ N. Mean of	24 43 24 63 19 16 18 22 21 17 29
From	То	From.	То.	Temperatures.	Temperatures.	
April 12th - 21st - 21st - May 3d - 10th - June 1st - 6th - 12th - 16th - 24th - July 1st - 9th -	April 21st - May 3d - 10th - 31st - June 6th - 12th - 16th - 24th - July 1st - 6th - 15th -	75 30 76 00 75 30 76 00 76 30 77 00 77 30 77 00 76 30 76 00	76 0 76 30 76 30 76 30 77 00 77 30 77 45 77 00 76 30 76 00 75 30	- 4.17 - 2.74 + 2.05 +16.53 +24.90 +23.47 +28.91 +32.32 +32.17 +36.38 +36.31	- 1·58 + 3·73 +10·20 +18·14 +26·90 +31·77 +34·71 +36·02 +37·24 +35·14	

REMARKS.

The highest temperature registered was	-	-	+51°
at noon of the 4th July, wind S.E.	-	-	24
at 6. P.M. of the 16th April, wind N.W. The mean temperature throughout was		-	+18.20
A 141 of four perstille Was -	- alaam	alere)	75
On the 4th May, at 1h. 30m. A.M. (came temperature fell to	crear.	_	18
On the 19th May, at 2h. P.M., it rose to	- Com		+46

F. L. M'CLINTOCK, Commander,
And in charge of the party.

GAME LIST.

Musk	Oxen.	Reindeer.	een nnd e.	en.	.en.	Brent	Geese.	Du	cks.	Pare	nigan.
Shot.	Seen.	Shot. Seen.	Hares seen shot.	Seals seen.	Gulls seen.	Shot.	Seen.	Shot.	Seen,	Shot.	Seen.
		On Melvi	lle Island	, betwe	en the	4th Ap	ril and	l3th M	ay.		
2	59	2 29	1 1	- 1	- 1	-	-	-	-	9	16
		Again, o	n Melvill	e Island	i, betwe	en the	1st and	19th J	uly.		
2	30	1 74	1 -	15	31	3	107	2	18	4	12
		On Prince Patrick's Island, between 14th May and 30th June.									
3	5	5 8	1 1	2	12	2	20	l –	5	9	37
	, 	On En	erald Isla	ınd, bet	ween t	he 26th	and 30	th June	2.		<u> </u>
-	-	- 13	-	1	7	-	-	1 -	-	-	-
1			Total a	mount.	of Anir	nals mo	t with.				
7	94	8 124	2	18	3 3	ű	127	2	23	22	65

REMARKS.

No traces whatever of bears were seen. A few wolf tracks were seen, but only on Melville Island. No traces of oxen, deer, foxes, or ptarmigan were met with north of the 77th parallel, except in one instance, where a decayed bone of a deer and traces of a fox were found. Up to 77 N. fox-tracks were frequently seen; although we never saw the animal; lemmings were tolerably numerous. Three kinds of gulls were seen. The Ivory Gulls appeared first and were the furthest north, they began to lay before the thaw commenced; eight only were seen, all of them on Prince Patrick's Island; 17 Glaucous, and 28 Skua Gulls, the latter chiefly on Melville Island. Of the duck, three were "long-tailed," and 22 "king-ducks." Four or five red phalaropes, two see spipes, and one raven complete the list.

JOURNAL of the Second Overland Journey from Winter Quarters to the North Shore of Melville Island and Point Nias, with Sledges.

Having dried our fur blankets and sleeping bags, which, from being thoroughly wet, were hard frozen on our return, and also having had three days' rest, preparations were begun on the fourth day for our intended sledge journey.

Mr. Scott's party remained the same as before, with one exception. Bombardier Bainbridge remained behind, having hurt his feet in crossing the stony ground, and Thomas Hartnoll, A.B., substituted. My party was increased to 10 men, making in all 18 persons. Their names were:

H. M. Sledge "STAR OF THE NORTH," Commander M'CLINTOCK.

James Wilkie, Quarter-master. Henry Giddy, Boatswain's Mate. John Salmon, A.B. Richard Kitson, A.B. Richard Warne, A.B.

Joseph Smithers, Stoker. John Hiccles, Marine. Jeremiah Shaw, Marine. John Coombes, Stoker. Thomas Hood, Marine.

H. M. Sledge "Hero," Mr. R. C. Scort, Assistant Surgeon. George Drover,* Capt. Forecastle. John Cleverly, Gunner's Mate. John Drew, A.B.

Robert Ganniclift, A.B. William Walker, A.B. Thomas Hartnoll, A.B.

We were provisioned for 18 days; an ounce of Edwards's preserved potato was added to each man's daily allowance to mix with the preserved meat; and by way of trial, some onion and curry powders and some essence of coffee were taken, and (very properly) considered as luxuries. Provisions to replace those we had consumed from our depôt were also packed upon the sledges, and an additional quantity amounting to 10 days' allowance for 11 persons added to it.

The sledges were named by their crews "Star of the North" and "Hero." Also very handsome appropriate banners were given them by

Geo. Drover was subsequently exchanged for Mr. Thomas Purchase, senior engineer.

- S		<u> </u>	P. Grinill.
103	G. H. A. R. T., NG THE ROUTE PURSUED BY H. M. SLEDGES, No The MONTHIAND 附近路⑥, No The and 224 Oct 1832. L. M? CLINTOCK. COMM? M. M. S. INTREPID.	ducte the direction Ravines. 1 J. l. E	N D
801	SHEWING THE ROUTE PURSUED BY II. M. SLEDGES, behave the NONTHY AND BE behaver the The The STA Oct 1832. F. L. M? CLINTOCK. COMMP. H. M. S. INTREPID.	The	S L A S IL A S IL B S IL B S IL B IN A IOA
	SHEWIN "STA B C	NOT IA	T. T
601	5,000	Story Liller	Profit Coult High Parish Coult The Parish Coult High Parish Coult
01	L.F.	Stony Stony	
	RIPERGU	Stons Stons Plains	128 Jon 13
H.	LA ARO G	100 1 1 1 1 1 1 1 1 1 1 1 1 1 1 1 1 1 1	IIII
	и в с	3.2 1/1/2011/	S. N. O.

Captain Kellett, which had purposely been made for and presented to the expedition by a few young ladies (the friends of Sir Edward Belcher), whose highly commendable zeal cannot be sufficiently admired; unconsciously they have created an age of chivalry in favour of our long absent countrymen, and thereby promoted the grand object of the expedition. We are made to feel as did the crusaders of old, and most ardently do we hope to do honour to the work of their fair hands.

Each person was supplied with a pair of canvas boots and two pair of

The load amounted to 184lbs. a man.

Our silken banners were unfolded at seven o'clock this morning, and (being thereby inspirited) we set off soon after, although the weather was very unpromising; there was a strong wind blowing in our faces with much snow-drift. Almost immediately after starting, George Drover, Captain of N.N.W. 5 to 7, c.q.s. the "Hero," was taken ill, but walked on beside his sledge in the hope that it would be only a temporary indisposition. When two hours had elapsed without any improvement, I sent him back accompanied by Mr. Scott. Mr. Purchase, senior engineer, had come out to accompany us for a short distance, and now volunteered to fill the vacancy; I at once accepted his spirited offer, and he immediately put on Drover's drag-belt and commenced labouring at the sledge. The snow-drift was very thick, so that we only saw the land at intervals, but our former tracks were sufficiently distinct to guide us across the inlet.

Halted for a hurried lunch at one o'clock. At half-past two Mr. Scott overtook us, and went on with two men to pick up a small depôt of provisions which had been carried out previous to our return. Reached land at three o'clock, and encamped at five; nearly dark and blowing N.N.W. 8 miles. Hours travelled, 92. A reindeer passed near us and was fired at without effect. The travelling over the inlet was very indifferent, owing to the quantity of snow N.N.W, 6 c.m. which had recently fallen and been drifted into ridges. Mr. Scott Temp. -1°.

Thick drift. returned just as the tents were pitched with the depôt of two days,

provisions.

Our encampment is near the ridge between the inlet and the lake. Thomas Hood is unwell to-night from over-exertion and want of previous exercise in the open air.

A much more agreeable morning. Started at 8h. 15m. Find that both my compasses work very badly; their indications are not to be depended North, 1 o.g. upon within one or even two points. Erected a pole upon the ridge Temp. zero between the inlet and the lake, and crossed the latter. From this pole the low extreme of remarkable bluff in the inlet bears S.S.W., and the hollow between the hills through which we shall pass after crossing the lake bears N. by W. ½ W. 1½ mile. Hood is much better to-day, but unable to drag. Passed through the hollow; descended into and travelled up the first ravine. N. b. W. ½ W. 1½ miles. halting to lunch on its glacier at 1h. 45m.; a very keen north-west wind N.N.W. ½ mile. halting to lunch on its glacier at 1h. 45m.; a very keen north-west wind N.N.W. ½ miles. halting to lunch on its glacier at 1h. 45m.; a very keen north-west wind N.N.W. ½ miles. halting to lunch on its glacier at 1h. 45m.; a very keen north-west wind N.N.W. ½ miles. halting to lunch on its glacier at 1h. 45m.; a very keen north-west wind N.N.W. ½ miles. halting to lunch on its glacier at 1h. 45m.; a very keen north-west wind N.N.W. ½ miles. halting to lunch on its glacier at 1h. 45m.; a very keen north-west wind N.N.W. ½ miles. halting to lunch on its glacier at 1h. 45m.; a very keen north-west wind N.N.W. ½ miles. halting to lunch on its glacier at 1h. 45m.; a very keen north-west wind N.N.W. ½ miles. halting to lunch on its glacier at 1h. 45m.; a very keen north-west wind N.N.W. ½ miles. halting to lunch on its glacier at 1h. 45m.; a very keen north-west wind N.N.W. ½ miles. halting to lunch on its glacier at 1h. 45m.; a very keen north-west wind N.N.W. ½ miles. halting to lunch on its glacier at 1h. 45m.; a very keen north-west wind N.N.W. ½ miles. halting to lunch on its glacier at 1h. 45m.; a very keen north-west wind N.N.W. ½ miles. halting to lunch on its glacier at 1h. 45m.; a very keen north-west wind N.N.W. ½ miles. halting to lunch on its glacier at 1h. 45m.; a very keen north-west wind N.N.W. ½ miles. halting to lunch on its glacier at 1h. 45m.; a very keen north-west wind N.N.W. ½ miles. halting to lunch on its glacier at 1h. 45m.; a very keen north-west wind N.N.W. ½ miles. halting to lunch on its glacier at 1h. 45m.; a very keen north-west wind N.N.W. ½ miles. halting to lunch on its glacier at 1h. 45m.; a very keen north-west wind N.N.W. ½ miles. halting to lunch on its glacier at 1h. 45m.; a very keen north-west wind N.N.W. ½ miles. halting to lunch on its glacier at 1h. 45m.; a very keen north-west wind N.N. its head, where we encamped at six o'clock (N.N.W. 1 mile). Built a cairn 3½ feet high and left a bamboo pole in it, on a stony hill to the west of the tents; it overlooks the junction of this branch with the large ravine.

Started at 9h. 40m. Travelled across the plain (N.W. b. W. 3 miles), and then lunched at two o'clock. Mistook a tributary for the crooked ravine, and thus seriously curtailed our advance for this day, but at length got Calm, c.m.s. into the right track and encamped at half-past five. The ravine we first Third, got into runs to N.N.E.; near its head another small one commences, N.W. b. W. 3 m. but runs to W.S.W. ½', then joins the crooked ravine, which at this part of W. b. N. ½ N. 1.

Hours travelled, S. its course runs to the north. Had I travelled after lunch 1 mile W.N.W. towards a remarkable block of sandstone on the land north-east of the W.S.W. ravine, I should have made a direct course. I was much puzzled by the compasses, and the hazy state of the weather; passed a few fresh Calm, cm.
Temp. +8°. deer tracks to-day.

Journal of Commander M'Clintock.

Thursday, 7th October 1852. 7 h. 30 m. A.M.

Friday, 8th October.

Second Journey.

Saturday, 9th October.

Calm, c.m.s.

Third Journey.

Funday, 16th October.

AM. Cam. cm. Temp. —2°

Fourth Journey.

N. ½ mile. W. b. N. ½ mile. N.W. 1½ mile. N.W. b. W. 2 miles. Travelled, 9½ h.

г.м. Calm. c.m. Тетр. – 3.

Monday, 11th October.

Calm. bc

Fifth Journey.
N.W. b. W. 3 miles.
N. ½ mile.
Hours travelled, 9.

1.M. S.W. 2 c. Temp. - 3

Tuesday, 12th October.

A.M. Calm, o.m. Temp. - 5.

Sixth Journey. North, 4 miles. Travelled, 10h

P.M. North, 1 o.s. Temp. ± 5°. Favourable weather; started at 7h. 10m.

Travelled down the crooked ravine (north ½ mile), until it turned off to the castward, winding round the base of a precipice more than 150 feet high. Here we entered a branch ravine from the westward, and travelled up it (W. by N. ½ N. ½ mile) to where it divides; the principal branch leading to W.S.W., and that which we followed for half a mile further to the N.W., which brought us to our encampment, when, returning with the carts, we soon after reached the plain. As is usual for the first few days of a journey, the men suffer much from thirst; besides a pint of chocolate at breakfast an. half a pint of tea at supper, they have their water bottles, which hold two-thirds of a pint, filled three times a day; but several of these have burst already, in consequence of the water freezing within them, although carried inside our outer garments.

We proceeded across the plain (N.W. ½ W. 1½ miles) as nearly as our compasses would indicate: lunched at noon. After lunch we went on (W.N.W. ½ mile, N.W. 1 mile, and West ¼ mile), until we got into a large ravine running to the N.E., and not crossed on our former journey; in this ravine we encamped at five o'clock. Our compasses have done us quite as much harm as good to-day, they seem to get worse daily; the travelling compass can only be used in calm weather, as it freely admits the wind and the card spins round with great velocity, even the snow-drift penetrates and clogs the pivot. The "prismatic" one is not easily levelled upon the snow, and is deficient in magnetic force. I have anxiously watched for the sun, but it has not been visible to-day. A few deer tracks were seen, and I was surprised at finding the footprints of a ptarmigan up the snow.

Calm and tolerably clear, but no sun.

Mr. Scott and I set off as soon as there was sufficient light, to reconnoitre our position. At eight o'clock the sledges started to the N.W. After walking W.S.W. 4 miles, and N.E. 4 miles, I came upon our former track, at the foot of the stony range of hills; then mounting the hill to look for the sledges, saw them a mile and a half to the S.S.W., and rejoined them by three o'clock. We travelled north for the rest of the day.

The land which I walked over and saw to the westward is much cut up with ravines, in which there are steep cliffs at intervals, not exceeding one or two miles; these are connected with hollows containing sandbanks, and also hillocks rising in height to the general level of the country. Water seems to have been the chief agent in breaking up this country, and the drainage is all to the castward. I saw a great deal of clay ironstone in some few localities; passed some deer tracks, and heard the dismal howling of three or four wolves, which seemed to proceed from the most rugged part of the country, where the passes were few and narrow, and the chances of stealing upon their prey of course proportionably increased. Having no gun I kept a sharp look out for the wolves, and soon saw one attentively watching me from his retreat amongst the rocks. He approached by a circuitous route, disappeared behind a hill, and soon after showed himself before me, and trotted boldly up within easy gunshot; when I prevented any nearer approach by simply waving a handkerchief, and running towards him for a short distance. He followed me for a little time, but at a much more respectful distance.

The sledges had passed within sight of three animals, which probably were wolves. The sun appeared for a few minutes this afternoon; this glimpse was most valuable to me.

Encamped at half past five o'clock.

A dull misty morning; started at eight o'clock. We got along very slowly to-day, although the men worked with very great spirit, in consequence of the successive low stony hills in our course, but we generally managed to keep both sledges moving; the snow lay so thin on these little hills that the sledges were very seldom many minutes off the stones. Lunched at one o'clock. Heard the frequent howling of wolves in the same direction as yesterday, and saw a few deer tracks.

Encamped at half past six o'clock, after a very fatiguing day's work.

Joseph Smithers has been unwell all day, but is better to-night.

A clear morning, but no sun either to-day or yesterday; found much Wednesday, 13th October. better travelling to-day. At II o'clock came in sight of our cart and depôt; Calm, c we were travelling directly for them upon a N.N.E. course. Lunched at Temp. 4°: one o'clock. Saw the lofty eastern land very distinctly. At 2h. 15m. we halted near the depot, and stowed it together with the cart upon the sledges. To depot N.N.E. 4 miles.

Our load was now increased to 233lbs. a man; left a small cairn upon the Front stence N.W. 5 N. 5 N. hill where our depôt had been, and proceeded onward at 3h. 30m. This Detained removing depôt, 12h. cairn is a conspicuous object. Encamped upon the snow at half-past five, NW-1c the ground underneath being too stony to lie upon.

We have had a long continuance of this dull weather, so much more favourable for travelling than for taking observations, or in any way ascer-Started at 7h. 40m.; tried to drag the empty cart, taining our position. but the snow was so soft and in many places so deep that it sank up to the axletrees, so replaced it upon the sledges. We managed to get along with both sledges for most of the day, but our progress was miserably slow.

Lunched at 12h. 45m. near the little cairn built on a stony rise, upon our

first journey.

Encamped at 5h. 10m. near to our position on the 22d September. For rx. NW. 2 cm. the last mile I noticed a fox track very frequently crossing and re-crossing Temp. - 3°. the direction in which we were proceeding. It led to our old encampment, where several scraps of canvas, pieces of rope yarn, and empty preserved meat tins had been scratched up from beneath the snow. This animal must have either scented the old encampment, or the cart track leading to it, both of which were so perfectly covered with snow that every trace was obliterated.

We travelled through deep snow all this day.

A strong N.W. wind all night, but which fortunately fell light towards morning as the temperature was very low. Started at half-past seven; ascended for a short distance, and then followed the course of a large Temp. -13°. ravine to the north.

Lunched at 12h. 45m. The mist of the morning had cleared off, and sun was out, but the temperature was down to 18°, and there was just wind enough to make frostbites of frequent occurrence.

We followed down an eastern branch of this ravine which led more directly to the sea, but found it to become contracted, and filled with

At length we reached a part where the east side was so steep as to threaten an avalanche of stones, and the west side was faced with a glacier approaching the perpendicular, so that there was no turning aside out of the ravine. Just here, too, its bed of large boulder stones was clear of North, 4 miles. snow, and a short distance beyond, the glacier threw itself completely Hours travelled, 94. across the ravine. On examining it I found a low crooked passage, a continuation of the water course, beneath it, 60 or 70 yards in length, and nowhere less than four feet high; the removal of some snow and cutting a few steps being all that was requisite to make the passage practicable. Our sledges were unloaded where the snow ceased to cover the bed of the ravine, and everything carried through the tunnel and placed on top of the glacier, except the cart, which being too large to go through was pulled up by the drag-ropes over all Proceeded down the ravine without further obstruction, and encamped at half-past five o'clock. As day declined the sky became clear, and temperature fell to -28° at seven o'clock, but as night advanced it became considerably colder, the stars beautifully bright, and $_{\text{Calm, B.}}^{\text{N.W. 1 b.c.}}$ weather perfectly clear and calm. Used curry powder with our mess $_{\text{Temp. }-28^{\circ}}^{\text{N.W. 1 b.c.}}$ of preserved meat instead of the onion powder which we sometimes add to it; both are very agreeable, and I should think beneficial additions where so little vegetable food is used.

Although perfectly calm, the cold was such that very few of us could sleep last night. Sat up in our bags for breakfast, as a precaution against 9 o'clock frostbites in the feet. I ordered mocassins to be worn instead of the Calm, b.c.m. canvas boots for the future, being better adapted to severe cold. As day dawned the sky became obscured by mist, and temperature rose to 20° at seven o'clock. Started at 9h. 15m. Reached the north shore in an hour, about half a mile west of our depôt. The only trace of a visitor to it during our

Temp. - 1°.

Thursday, 14th October. Calm, o.c.m.

Eighth Journey. N.W. b. N. 4 miles. Travelled, 9 h.

Friday, 15th.

Noon. N.W. 2 b.c. Temp. - 18°.

Ninth Journey.

Saturday, 16th October.

Journal of Commander M*Clintock

Tenth Journey.

North, 1½ miles.

West, 3½ miles.

Hours travelled, 77.

Detained at depot, &c... 1½ h.

P.M. Westerly 1 c.m. Temp. - 6°.

Sunday, 17th October.

Nesterly 1 b.c. Temp. -8°.

Eleventh Journey. W. ½ N. 7 or 8 miles. Hours travelled, 9½.

Westerly 1 B. Temp. -7°.

Monday, 18th October.

W.S W. 3 bc. Temp. —

Noon. S.W. 4 c. Temp. -18°.

Twelfth Journey. W. b. N. 5 miles. Hours travelled, 6 absence was the track of one fox. Took away everything except one case containing biscuit, tea, chocolate, sugar, and tobacco, and one case of permican and half a case of bacon. Left here the cart, the cases of provisions being placed under it, and stones piled up all round.

This deposit is intended for the use of my party on return from the N.W.

in June or July 1853.

Having restowed our sledges by 12h. 30m., we proceeded along the beach to the westward.

The load now amounted to 237lbs. a man. Lunched at half-past one. Misty weather and west wind. Found very good travelling inside the tide crack.

It was quite dark when we encamped at half-past five; the temperature was rather mild.

I had walked some distance in advance this afternoon, and found a large piece of drift timber; it was the greater portion of a fir tree, the upper part having been broken off previous to its being thrown here. It was well above high water mark, but not embedded in the earth, perfectly straight, destitute of bark or branches, decayed on the outside, but quite sound within. Its whole length was 29 feet, its circumference at two feet above the roots was nearly seven feet, and at 24 feet above them four feet four inches. I brought back a piece, which cooked our breakfast next morning. This tree is about four miles west of our depôt.

Very pleasant weather, although too misty to see far. Started before it was quite daylight at 7h. 15m., and travelled over smooth ice inside the tide crack. There were very few hummocks along shore, and the ice in the offing did not appear to have broken up this season, nor was there any indication of pressure on the beach.

Near the tree, but much higher up the beach, I saw a granite block of dark colour and irregular form; its diameter was about six feet. Saw a few pieces of gneiss upon the shingle ridges above the beach, which were generally of a reddish colour. Small pieces of clay ironstone were also seen here in greater abundance, and mixed with the gravel. Lunched at 12h. 40m.

We find it a great relief to travel along shore once more, there being no toilsome ascents, no difficult passes, stony hills, nor snowy ravines; and no matter how thick the mist is, we cannot lose our way. We also get along much faster. At 1h. 30m, we rounded a low point with some conspicuous rocks on it. This proved to be Point Read, as very shortly after I distinguished a cairn on the next point, distant seven or eight miles, and which therefore is Point Nias.

Passed the tracks of five or six reindeer going along shore to the westward, and also of a fox hunting along the tide crack.

Scarcely any vegetation seen. On one or two inviting slopes the reindeer had been scraping away the snow in search of grass or moss.

Encamped at five o'clock, nearly dark. Made the usual distance of seven or eight miles to-day, and are nearly two miles west of Point Read.

Two or three antlers of the reindeer were seen.

A sharp head wind with low temperature this morning. Started at twenty minutes before eight o'clock. After an hour or so the wind shifted to the S.W., and sun came out. About 10 o'clock Sir Edward Parry's cairn upon Point Nias was very distinctly seen, resembling a beautiful white pyramid of much larger size than it really is. The sun shining upon the snow collected on its southern side gave it this appearance.

When we lunched, at half an hour after noon, the wind had freshened and temperature fallen to -18° . Proceeded up to the cairn, and dug away the snow from about it; we found that so much of its south side had fallen that its height was reduced to seven feet. No lichens had grown upon any of the stones forming this cairn; and such portions of them as had been embedded in the soil until removed by Parry's men, still retained their darker colour. Had I not known that it was built in 1820, I certainly would have assigned to it a much more recent date.

The depôt was carried up from the spot where we encamped (200 yards east of the cairn) at two o'clock, and placed against the cairn; it was then

covered over with stones which had fallen from it; it consisted of 32 packages, each of which was sufficiently strong to guard its contents from a fox or wolf, and the greater part were sufficiently strong to resist the attacks of a bear. The weight of the whole, including a pike also left here, amounts to 1900 lbs. A tin cylinder, containing a record, was attached to the pike. The tracks of reindeer noticed yesterday turned up a ravine to the eastward of Point Nias; no other traces of animals seen to-day. The evening became misty, and temperature rose to -14° . It is my intention to return West 3 cm overland from here, in the hope of finding better travelling, and shall either Temp. -14° . cross to the westward of Bounty Cape or into Bridport Inlet, according to the nature of the ground.

Journal of Commander M'Clintock.

We again have the same light N.W. winds which have prevailed, almost without intermission, since the Sth instant; and whenever the weather N.W. 1 cm. becomes clear, the temperature immediately falls: for instance, yesterday at noon the temperature was -18°, although the sun was then bright. The return of overcast weather is as certainly accompanied by a rise of temperature; this morning is misty, and temperature is up to -5°. Commenced our return journey at eight o'clock, travelling south at a very good pace. After going four miles south we came to very stony ground, South, 11 miles. Hours travelled, 84. and crossed several shallow ravines. When six or seven miles from Point Nias, we passed to the east of a little hill with rocky summit; southward of this the land is more level, but stony. There is less snow here than we found to the castward; it certainly is much softer, the sledge sinks into it and is dragged with great difficulty. We make very fair progress, as our sledges are almost empty, but the men complain of the succession of jerks occasioned by the runners coming against the stones, and say it is the most fatiguing road they have had yet. Four or five tracks of deer passing Calm, cm. Temp. -6°. westward were seen. Encamped at five o'clock. Calm, dull, and nearly

Tuesday, 19th October

Thirteenth Journey. (on return.)

Started at 7h. 40m. In the first six miles we crossed one deep and several The snow was everywhere soft, the ground very stony, South, 3 miles. shallow ravines. and only partially covered. Lunched at 12h. 30m.; a little snow falling; dark misty weather, unable to see beyond a few hundred yards. Crossed several fresh deer tracks, most of them going to the westward; saw a herd s. 1 W. 9 miles. of eleven, and fired two distant shots at them. The only other track seen Hours travelled, 9. to-day was that of one fox. The rest of this day's journey was over more level ground; the stones were arranged in patches, so that we could generally avoid them. Experienced considerable difficulty in keeping a Temp. -6°. straight course, there being a thick mist and no objects to steer by. My two compasses have by no means improved.

Wednesday, 20th.

Temp. -8°.

Encamped at five o'clock.

dark.

A fresh breeze, with much snow-drift, this morning. Two deer passed within shot of the tents. I fired without effect at them. This is the third time I have had occasion to regret the loss of my rifle. Started at 7h. 40m. Had the wind been contrary, we could not have moved, for it was much too North, 6 miles Temp. -16°. sharp to face.

The ground passed over to-day varied very much. For the first mile we had gravel, with patches of moss; we then crossed a ravine, and soon after entered a large one, traversing the country from east to west. travelled in for a short distance to the east, then followed up a tributary but also a large and deep ravine, for a mile to the south-eastward, when we left it and got upon a mossy plain; here we had good travelling for two miles, when another ravine was reached, beyond which we found the ground to be stony for the remainder of the day's journey. Severe weather; dark N.N.W. 6 c.m. Temp. at noon -10. and misty.

Thursday, 21st October.

Fifteenth Journey. This we S.E. \(\frac{1}{2}\) S. 8 miles.
Hours travelled, 8\(\frac{1}{2}\).

Encamped at half-past four. A very cold and windy evening. night's wind and low temperature has hardened the snow considerably. also lies deeper over this land, except in situations exposed to the north winds, which are perfectly free from snow. It was from the want of snow on the high grounds that we travelled so much in ravines to-day. Passed several tracks of deer going to the south-west.

Friday, 22d October.

North, 7 overcast.
Temp. -30°.
Sixteenth Journey.
S.E. b. E. 7 or 8 miles.
Hours travelled. 8

r.m. North, 2 c. m. Temp. zero.

Saturday, 23d October.

N.W. 1 b.c.m. Temp. — 6°.

Seventeenth Journey. E.S.E. 8 miles. Hours travelled, 84.

r.u. North 2 b.c m. Temp. -9°.

Sanday, 24th October 1852. The night calm and clear.

Calm. b.m.s. Temp. —3°. We had every inclination to commemorate the anniversary of glorious *Trafalgar* last night, but the low state of the rum can would not admit of it. The night was cold, so we packed ourselves as closely as we could and slept sufficiently warm, although it blew hard from the north.

Our fur robe has gradually become filled with frost, which is no longer concealed by the fur, but appears in extensive patches all over it, and this being thawed by the warmth of our bodies, is absorbed into the sleeping bags, so that when we sleep warm we are also moist. There is no remedy for this increasing evil, but we are fortunately near the end of our journey. When we started this morning a north gale was blowing, with dense snow drifts. We soon came to a ravine running east and west, its southern bank being very stony. We crossed it diagonally, and travelled for two miles up a branch ravine to the E.S.E., when it expanded into a valley, with low rocky cliffs on its southern side. These were broken at intervals, where enormous masses of sandstone had fallen.

Lunched at 12h. 30m. Still a strong breeze, but the temperature has risen to zero.

Travelled two miles further along these cliffs, which finally merged into low hills, and then ceased altogether. The drainage has hitherto been to the N.W., but shortly after passing these low hills we began to descend slightly, and crossed the head of a ravine running to the southward. Here also the stony ground terminated, and gravel supplied its place.

Encamped when quite dark, at five o'clock; more pleasant weather. As

night advanced the mist cleared off.

We set out in high spirits this morning at 7h. 10m. The stars were shining brightly, and there was no appearance of dawn in the east, but the weather was pleasant, and we anticipated much better travelling. After going S.E. by E. 13 miles we reached the eastern extreme of three small hills which lay to the southward of us. Here the land becomes almost a plain, and moss is plentiful. Three miles and a half E. by S. brought us through a short valley into a lower flat space of ground, and the haze clearing off we observed that the land before us was intersected by numerous deep ravines; it was also hilly, and all the elevated parts nearly destitute of We therefore entered a ravine which drained the flat just crossed. Lunched at 12.20; a fine day; sun out. We soon found the snow in this ravine to be both deep and soft, so that our progress again became slow and most tiresome. As we advanced, although the descent was inconsiderable, the sides became lofty and steep, and the windings of the ravine more numerous, but its general direction is E.S.E. I ascended a very high rounded hill on the south side, but obtained only a limited view of table land, nearly devoid of snow, and abundantly intersected by very deep ravines bad the ravine travelling might be, we were unable to change it for any other. Encamped at half-past four, nearly dark.

Latterly our fur blankets and sleeping bags have been rapidly getting more filled with frost; the latter are quite wet when thawed at night. Nor have we been able to prevent their getting into this state; the greatest care has been taken to protect them from the snow; the men's clothes brushed before coming into the tent, and the tent and floor-cloth repeatedly brushed. It is chiefly caused by the condensation of vapour from our warm meals, and of our breath, which falls in minute frozen particles. We have holes cut in the top of the tent to permit the escape of vapour, but the temperature inside is always low enough to condense it before it can ascend so high. The quantity of moisture from one's breath is surprising; the very small aperture we usually leave at the mouth of our bags to breathe through is coated with ice by the morning. Some of the men wear a loose over-all duck dress; the inside of this is covered with frost after a hard day's work in low temperature, and requires to be well brushed off.

A beautifully clear, calm night; mist came over, and the temperature rose. Started at 7h. 45m., a little fine snow falling; continued our march down the ravine through very deep soft snow. To-day we have land on both sides of us rising to 200 feet, and in some places to even 300 feet; the southern side is the most precipitous, and the northern one is in many places faced with glacier.

An artist might have a very delightful and instructive ramble here amongst these scenes, which are sufficiently wild and grand to raise one's admiration to enthusiasm, and, provided the latter would only keep his fingers warm, his ESE 6'.

Hours travelled, 87.

Eighteenth Journey.

portfolio would soon become rich.

The high land has very little snow upon it, and is perfectly barren. Our ravine is constantly turning off at right angles, so that we can never see more than half a mile in advance, but its general direction is E.S.E. Lunched at 12h. 30m.; temperature up to zero. Encamped at half-past four. The mist which came over at dawn this morning is now clearing off as night Temp. -3°. We are very near the outlet of the ravine; it resembles the bed of a river, and is 150 yards wide. Also the land on both sides is much lower, Saw a few fox tracks to-day; also the but still destitute of vegetation. fresh tracks of deer going to the S.W. I forgot to mention yesterday that I saw a herd of ten reindeer crossing to the S.W.; they were all without horns except one very large one, and were also remarkably shy. be easily accounted for, since the same herd had been fired at by a shooting party three days previous, and 15 miles to the eastward. From the numerous tracks we have seen going westward and south-westward, I suppose these animals are migrating in that direction. This has been a most laborious

The night was calm and bright, but mist arose with the earliest dawn of Monday, 15th October 1852. day.

day's journey, and the men, thinking each turn would be the last, have been

so often disappointed that they believe there is no end to this ravine.

A fox attacked our meat last night, but was overheard and driven off.

Set off for the ships at seven o'clock; it was bright starlight, but the Calm. b.c.m. sledges were as neatly packed and banners displayed with as much pride as if we were about to march into the "Great Exhibition," in broad daylight. We soon reached the mouth of the ravine, then crossed nearly two miles of low flat land, and got upon the ice at the head of Bridport Inlet, close to Travelled 4 hours. the northward of the remarkable bluff. It was daylight soon after eight o'clock; the mist cleared off and the day was beautiful. Travelled direct for the east point of Dealy Island, over which we could see the ships' mast-heads. Captain Kellett and several of the officers came out to welcome us back, and informed us of Captain M'Clure's record at Winter Harbour having been found, and of his having discovered the existence of a North-west Passage, but no trace of the missing expedition. Arrived alongside the "Intrepid" at 11h. 30m.; the sledge crews in perfect health, and with half a day's provisions remaining. On weighing our buffalo blanket and coverlet, found they had increased from 66 lbs. weight to 145 lbs; and each of the sleeping bags from 6½ to 10 lbs., giving an increase upon these articles of 118 lbs., due to the snow drift and moisture they had taken up in 18 days.

Nineteenth Journey.

It is highly gratifying to me to be able to speak in terms of praise of all those who have accompanied me upon this service; Mr. Scott, assistant surgeon, performed not only his professional duties, but those of an executive, with much zeal and cheerfulness; Mr. Purchase, senior engineer, did duty as one of the crew of the sledge "Hero," and shared throughout in the excessive labour of the journey; he came without any preparation whatever depending upon the knapsack of the man who returned sick, and whose vacancy he occupied: but such examples (although most valuable) were not needed; all did their utmost, apparently animated by the same spirited determination, namely, to triumph over the difficulties of the route, and lay the foundation of future efforts, if not of future success.

Number of days absent with carts - 18 7 Total 37. sledges Number of miles travelled with carts - 85 - 115 Total 200. Average length of a day's journey (exclusive of de-Average distance accomplished 6 miles. Detentions by weather and securing depôts 354 hours. F. L. M'CLINTOCK, Commander H.M.S. "Intrepid," Winter Quarters, Dealy Island.

A comparison of temperatures carefully registered between the 15th and 19th October upon the north coast, and at the ships, gives for the latter an excess of 3° F.; the mean temperature upon the north shore being 10½°, and in this inlet 7½°. Upon the north coast the wind blew from the W.N.W., whilst at the ships it was from N.N.W.

No. 6.

Journal of Mr. Nares, Mate. JOURNAL of the PROCEEDINGS of Her Majesty's Sledge "Fearless," detached from Her Majesty's Ship "Resolute," between 21st September and 16th October 1852, under the command of GEO. S. NARES, Matc.

Orders to Mr. G. S. Nares, Mate, Her Majesty's Ship "Resolute."

By Henry Kellett, Esq., C.B., Captain of Her Majesty's Ship " Resolute."

Taking under your command the Sledge "Fearless," manned with six men. and provisioned for twenty-five days, you will accompany Lieutenant Mecham, and follow his orders for your proceedings.

You will be most careful in seeing that your men are not unnecessarily exposed, and that you seek advice from Lieutenant Mecham, reporting immediately any casualty to him.

You will keep a journal of your proceedings for my information on your return.

Given under my hand on board Her Majesty's Ship "Resolute" in Winter Quarters, Dealy Island, 21st September 1852. (Signed) H. Kellett, Captain.

Her Majesty's Sledge "Fearless."



"DUM SPIRO SPERO."

JOURNAL of PROCEEDINGS from 22d September 1852 to 16th October 1852, G. S. NARES, Mate, in charge, under the Orders of Lieut.

Wednesday, 22d September.

Wind
The sledges having been stowed over-night, and everything got ready,
Taken started from the ship. Captain Kellett and several of the officers
Temp.

The sledges having been stowed over-night, and everything got ready,
Taken started from the ship. Captain Kellett and several of the officers
Time sledges having been stowed over-night, and everything got ready,
The sledges having been stowed over-night, and everything got ready,
Taken sledges having been stowed over-night, and everything got ready,
Taken sledges having been stowed over-night, and everything got ready,
Taken sledges having been stowed over-night, and everything got ready,
Taken sledges having been stowed over-night, and everything got ready,
Taken sledges having been stowed over-night, and everything got ready,
Taken sledges having been stowed over-night, and everything got ready,
Taken sledges having been stowed over-night, and everything got ready,
Taken sledges having been stowed over-night, and everything got ready,
Taken sledges having been stowed over-night, and everything got ready,
Taken sledges having been stowed over-night, and everything got ready,
Taken sledges having been stowed over-night, and everything got ready,
Taken sledges having been stowed over-night, and everything got ready,
Taken sledges having been stowed over-night, and everything got ready,
Taken sledges having been stowed over-night, and everything got ready,
Taken sledges having been stowed over-night, and everything got ready,
Taken sledges having been stowed over-night, and everything got ready,
Taken sledges having been stowed over-night, and everything got ready,
Taken sledges having been stowed over-night, and everything got ready,
Taken sledges having been sledges having been stowed over-night, and everything got ready,
Taken sledges having been sledges h in the bay obliging us to make a circuit round by the land. 4. Encamped on the land, three miles from the island east of Cape Bounty. Whilst cooking, the feeding spout of the spirits of wine lamp came off; lost 13 pints of spirits of wine in consequence; on communicating my misfortune, I found that each lamp was broken in the same place. This is a serious loss, but the allowance of stearine for the spring will make up for the loss of spirits of wine, otherwise we should have short allowance of fuel, which is little enough already.

7 A.M. Started. Found one of the uprights of our sledge missing; it having been broken before leaving the ship, and probably struck against a hummock on the previous day. Lashed both spare cross bars over weak part of runner. 10. Found an old floe between islands and Cape Bounty, extending about half a mile from the bottom of the bay. 12. Lunched

Thursday, 23d September. Wind - S.E. 3.o.c.s. Temp. - + 16°. Distance travelled - 10m.

close to heavy hummocks, aground 300 yards off Cape Bounty, forming Journal of Mr. Nares, Mate. a complete barricade round the cape. They must be aground in about 12 fathoms, as they are upwards of 30 feet high; young ice very smooth inside them, but on the east side of the cape we found it very much pressed up for about one mile. After lunch, the wind being fair, all the sledges made sail, by which the men were much relieved. After passing the grounded hummocks, the young ice became more dangerous; and at last broke with Mr. De Bray's weight. The sledges were instantly taken on to the land, but finding them dragging very heavy, removed the heaviest weights to the cart, and proceeded. 4. Encamped one mile east of Cape Halse. Sent a party back to bring up the cart.

7 A.M. Started with light sledges on the land, ice being too young to Friday, 24th September. risk them upon; but occasionally amongst small grounded hummocks it wind - N.E.T.c.m. was much thicker, and enabled the sledges to proceed close in shore; at Temp.

the same time a party was made up from each sledge's crew to draw the cart on the land. 3. Very heavy and searching snow-drift. People frequently getting frostbitten about the face; but by placing the warm hand against the part infected, the white mark instantly disappeared. Encamped on the land, two miles west of Cape Halse. The cart was twice overturned. The upper works and shaft are so badly broken as to be of no use without lashings. W. Halloran, venturing too far out on the young ice, fell in, but fortunately got out without trouble.

Wind and very heavy drift continued all night and this morning; but Saturday, 25th September. towards noon it suddenly fell nearly calm. Started with light sledges on Wind the young ice close to the shore; a party being made up to drag the Temp. +10° cart on the land, as yesterday. 1.30. Ice being much thicker, unloaded Distance travelled 10 m. cart, and proceeded with sledges on floe along the land. 2. Observed 22 musk oxen on the shore; sent a party away to endeavour to shoot one, but they returned unsuccessful. 7.30. Encamped on old floe one mile west of Point Wakeham; for the last 7 miles we have been travelling on an

old floe; several hummocks aground off Point Wakeham. 7. Started; steering in for Depôt Point. 9. Arrived. Loaded sledge Sunday, 26th September. with spring depôt. 12. Lunched. Exchanged cheers, and parted com- wind - - N.W. S. pany with Lieutenant Pim's and Hamilton's divisions. 2. Lieutenant Temp. - +22°.

Makeum started to visit Sin Edward Panya's sairm on the top of Sandatana Distance travelled - 10 m. Mecham started to visit Sir Edward Parry's cairn, on the top of Sandstone, but finding thick weather coming on, he returned to the sledges. Arrived at the head of Winter Harbour. Several remains of Sir Edward Parry's expedition on the beach. Old ice in the harbour. Left cart and two cases of pemmican on the beach. 4.30. Encamped quarter of a mile from the head of the harbour. Land gravel, partially covered with snow; sledges cutting into the gravel, making very heavy work, even when double manned

9 A.M. Started. Heavy snow-drift, both crews on one sledge; very Monday, 27th September. heavy work, as the snow was so soft the runners cut through into the Wind north westerly 5.cm. ground. 12. Lunched. Sent party back for the second sledge. 3 p.m. Temp. 12° Distance travelled 12° Distance made good 11 m. two miles N.W. from N.E. hill, hoping to make a better day's work with light sledges to-morrow. Land travelled over to-day consisted of moss and gravel mostly covered with specify specific and started and specific covered with specific specific covered with specific specific covered with specific spe and gravel, mostly covered with snow; the sledge always giving notice when a stone came in the way, and required a standing pull to get it over. Compass fittings very incomplete; the snow-drift and wind, getting inside through the two small holes left in the outside rim, causing the compass continually to turn round. Killed two lemmings.

Wind and heavy snow-drift continued all night, and this morning, Tuesday, 28th September. confining us to the tents until noon; when the wind suddenly fell light. Wind As the sledge had been placed to leeward of the tents the snow-drift Temperature Distance travelled had completely buried it, and obliged us to dig it out.

12. Started. Sledges still dragging very heavily, although lightened yesterday; and at last obliged both crews to be sent to one sledge as before. 3. Pitched tent in a ravine running to the S.E., and to all appearances ending in a gradual slope to the N.W. Sent party back for the other sledge and spring depôt. 5.30. Encamped. ptarmigan.

E. 2.c. + 18°. 44 m. Distance made good 14 miles. N.W. Course

Wednesday, 29th September.

Wind F.N.E.2.b.c.s
Temp. - +5
Distance travelled - 5 m.
Distance made good - 1½ m.
Course - N.W.

Thursday, 30th September.

Wind - E.S.E. 2. b.c. Temp. - +5°. to zero. Distance travelled, 4 miles. Course - N.W. b. W.

Friday, 1st October 1852.

Wind - - S.E. 3.q.
Temp. - +3°. to 4°.
Distance travelled - 5½m.
Course - N.W. b. W.

Saturday, 2d October.

Wind - West 3. b.c.
Temp. - + 8° to zero
Distance travelled - 3½ m.
Course - N.W. b. W.

Sunday, 3d October.

Wind - N.W. 4. b.c m. Temp. - $+2^{\circ}$ to $+3^{\circ}$. Distance travelled - $3\frac{1}{2}$ m.

5 A.M. Thick snow-drift. Lieut. Mccham, finding his rifle barrels missing, sent Charles Nisbet back to last encampment, to search amongst the snow that had collected round the tent in the drift. 9. Finding he did not return, sent parties out in the direction of Winter Harbour, to look for him. 11. Mist cleared off; observed Nisbet about a mile from the head of the harbour, he having been to the N.E. hill and the cart, during his wanderings. 12. Lunched, and proceeded with autumn provisions and tent gear, &c., under sail. Land much better for travelling, consisting of moss and grass, with a few stones, all entirely covered with snow; which is much harder than that we found closer to the shore. 3 P.M. Pitched tents, and returned with empty sledges for spring depôt. 7. Encamped. A herd of reindeer seen; one doe shot, and left to be picked up to-morrow.

The land appearing more level ahead, 8.30 A.M. started with whole cargo on the sledges, under sail; heavy work, but much better than before, the land being now all moss or grass, completely covered with snow. 12. Lunched. Observed a remarkable headland on north shore of Liddon's Gulf, bearing N.W., which afterwards proved a good mark to steer by whenever in sight, Lieutenant Mecham's compass not being trustworthy, and the glass of mine so badly fitted, that on putting the compass on the ground it invariably fell on to the card; on trying to remedy this; I unfortunately broke the glass. Saw about 50 reindeer, shot 2. On coming up to the carcass of the one shot yesterday, we found a wolf had visited it during the night, and caten nearly both the hind quarters. 5. Encamped

in a broad but shallow ravine running E.S.E.

8.30. Started with sledges under sail. Reindeer seen in numbers, but having as much fresh meat as we wanted, no more were shot. Land very level, consisting of moss and grass covered with snow, sledges travelling much easier. Passed two ravines, where we were obliged to double man the sledges until they were on the level ground again; the bed of the ravines are filled with stones, but the hard snow makes a good road on top of them. A pack of wolves passed a short distance ahead of the sledges, evidently chasing the deer at the time. Sunset, observed the land on opposite coast; the difference between the black and bare-looking headlands, and the plain of snow on which we were travelling, making it appear very close. The hills to the eastward form a chain about 15 miles long, commencing at Cape Bounty run N.W., slope gradually away until they meet the level land. The land between these hills and our encampment appears to be one immense plane with small ravines interspersed. To the westward a low range of hills are coming in sight, but they are some distance off.

8½. Started. The stones are now making their appearance again, and in consequence the work becomes heavier. Passed two ravines in the fore-noon running cast and west, and joining a larger one running N.W. and S.E. about ¼ of a mile on our right. 1. Lunched on a lake about ¼ of a mile diameter and 1½ feet deep; numbers of reindeer seen, two wolves and a fox. Land more hilly ahead. 5. Encamped. Lieutenant Mecham walked to the top of a hill two miles ahead, and saw the floe not far distant, which

quite enlivened everybody, land travelling being such slow work.

8 A.M. Started; course westerly down a shallow ravine towards the floe; as
we proceeded it ended in a stony mass, about 1 mile long. We were obliged

we proceeded it ended in a stony pass, about ½ mile long. We were obliged to lighten the sledges; built a cairn on the middle of the pass, with spring depot, and proceeded across a very fertile plane, surrounded by low stony hills, on which a herd of deer were grazing, then through another pass not so bad for travelling as Stony Pass, the sides being more perpendicular, and the pass narrower, the drift snow had collected on the east side forming a good pathway. The snow of last year had collected in such large quantities against the sides, that small glaciers had been formed, and the summer sun melting them had left a number of remarkable icicles reaching to the ground, with a cavity running inside about 5 feet in breadth. 5.30. Encamped in the bed of the river that runs through the two passes, about 1½ miles from the floc.

8.30. A.M. Started with one empty sledge and both crews back for spring N.W. 5. b.c.q. depôt, leaving tents pitched, with one man to look after them. 10. Arrived

Monday, 4th October.

at Stony Pass; packed sledge, and returned to the tents. 12.30. Lunched; Temp. stowed tents and sleeping gear on small sledge, double-manued it down Distance travelled to the beach. 3. Encamped. Sent party back for provision sledge. Lagoon about 200 yards to the eastward. Remains of Esquimaux encampment half a mile to the westward. 3.30. Observed the tide running into the lagoon, a lane of water being kept open by the strength of the current. Burnt some deer's dung for fuel, of which there was great quantities about; found it to burn very well, with the help of a little fat.

9 A.M. Observed the tide running out of lagoon, the lanc of water being Tuesday, 5th Oct. still open. Started on young ice for Cape Peechey; but 4 mile from the beach we found ourselves amongst some very old hummocks, younger ones Temp.

and ridges of snow joining them, which were so slippery the men could get no hold for their feet, and consequently we made very little way. 2.

Steered more towards Hooper's Island, in hopes of getting longer leads between the hummocks. 6. Encamped; floe no better, and by all appear-

ances the hummocks continue all the way across the gulf.

S.45. Started. As this was our sixteenth travelling day, and the floe Wednesday 6th October. being very bad for crossing the gulf, Lieut. Mecham gave up all hopes of Wind - Wes reaching Cape Beechey with the spring depôt; therefore we steered in for Temp. +12.

the genth share again making as the local Distance travelled -6 m. the south shore again, making as much way to the westward as the leads between the hummocks would allow us. 5. Encamped on good floe half a mile from the shore.

7.45. Started, with one sledge and all spring depôt, leaving the tents Thursday, 7th October. pitched, with both the cooks to look after them. The floe was very good Wind South 2 m for travelling, the young ice forming an excellent road between the hum-mocks and shore, about 50 yards broad, and sometimes increasing to 1 a Distance travelled mile opposite the small bights. 1. Arrived at Cape Hoppner, which was very well adapted for placing the depôt, several large hillocks having been formed, either by the pressure of the ice or by the washes coming down the The depôt was completely buried alongside a hillock; the surface being very dry, the labour of digging was very much reduced. A conspicuous cairn was erected on the side of the hill, immediately over the depôt. The land was very fertile close to the beach, forming a slope up to the foot of the hills about & a mile broad. A herd of deer was seen quietly grazing, without taking any notice of us until we advanced directly towards them; after passing them one buck followed us some distance, as if to see us clear away from the herd. Some musk oxen dung was seen, and two ptarmigan shot, and proved to be in excellent condition.

8. Started back for the ship; found the floe very good for travelling Friday, 8th October. close to the beach on young ice. 10. Arrived at a very conspicuous ravine, wind - N.W. 2 c. having a large black boulder in the middle of the entrance. To our great Temp. - +4. Distance travelled - 7½ m. joy, we collected upwards of I cwt. of coal in a very short time. Arrived at the mouth of a rivulet, running S.E. with the surface frozen over, 2 miles west of the lagoon; and, wishing to cross the land in a different track, we took advantage of it; but after proceeding about ; a mile the stones began to make their appearance, and forced us to try the land once more, which was found very good for travelling, being moss and grass, with a few stones, the light sledges running very well, as the snow is much harder now than we found it during our first journeys. Our course to-day has been towards the apparent easterly termination of the hills running along the south shore of Liddon's Gulf. 5. Encamped on the top of a hill 2 miles from the beach.

8. Started.: 10. Rounded the termination of the hills running along the Saturday, 9th October. south shore of Liddon's Gulf. 10.30. Arrived at a large ravine, running wind S.S.W., 300 feet deep, finding a small ravine running into it on the north side. The sledges were taken down with no trouble, as the snow was very Course hard in the bed. After dragging the sledges up the opposite side, we were greatly disappointed to see another ravine at our feet, as deep, but not so broad, as the former one. On arriving at the high land on the other side (at 2 p.m., having been 3½ hours getting ¼ of a mile), we found that the two ravines joined about ¼ of a mile N.W. of our track, and that the last one we crossed terminated, a little on our right, in a gradual slope; but the bed' of it being stony, I doubt if we should have made such good travelling as

" made good - 11 m .

Wind W. 4 b.c.

Distance travelled

Sanda 17 4 October.

Wind N.W. 3 b.c. - +7. 9 m. Distance travelled Course

Monday, 11th October.

Wind, calm. -- o.h.c. Temp.
Distance travelled - 6 m.

Tuesday, 12th October.

Wind, calm - o.b.c.m. Distance travelled - 10 m.

Wednesday, 13th October.

- N.E. 2 m.c. Temp. - +5. 12 m. Distance travelled

nursday, 14th October.

- North 3 c.m. Temp. - + 7.
Distance travelled - 13 m.

Friday, 15th October.

Wind, North 3 to 7 b.c.m. Temp. - - 3 to - 15. Distance travelled - 6½m.

Journal of Mr. Nares, Mate. we have done. The land, with the exception of the two ravines, was very 4.30. Encamped. 48 deer seen; but we were not able to get nearer than 100 yards. Table Hills were in sight at sunset.

8. Started; sledges under sails. Several deer seen. 10. Passed one of Commander M'Clintock's encampments. 1. Crossed a broad but shallow ravine—I think the same we passed on the 30th September. 3. Observing an apparent stone close to the westward of us, Lieut. Mecham set off to look at it, and found to his great surprise that it was a large boulder, about 10 feet high, and two miles from our track. Built a cairn on it; but, as it is situated very low, it might be easily passed without being seen.
4.30. Encamped. The land to-day has been very flat and fertile, but towards the evening the stones grew more numerous. The coal collected at the ravine in Liddon's Gulf burns very well, the large pieces being preferred, as the atmosphere appears to have taken the good quality from

8. Started, steering between Cape Bounty and Table Hills. 12. Passed a hill, which was at first mistaken for N.E. Hill; on looking back in the afternoon it only appeared a small rise in the land. 2.30. Passed a surveying cairn on the top of the hill on the west side of the head of Winter Harbour, from which we saw the land on the north shore of Liddon's Gulf; in fact, it has not been out of sight more than half an hour all the way across; this, and our only passing one of the small ravines we crossed on our outward journey, evidently showing we must have been on a high land during this journey. Sir Edward Parry found several ravines about five miles to the westward; therefore this must be the best track across, with the exception of the two large ravines we crossed on the 9th of October, which might be avoided by going a little to the eastward. N.E. Hill is no mark coming across the land, as it is not seen until within two miles. 4. Arrived at the head of Winter Harbour. Encamped. The land for the last two miles has been very stony, which might be avoided by starting a mile to the westward of the head of the bay, and steering for the small rise in the land we passed at noon. Observed the track of the sledges wherever we had passed over the uncovered ground during our outward journey.

Shifted depôt of pemmican one mile to the westward. 8 A.M. Started. 9.30. Arrived at Sandstone; found papers and chart of Her Majesty's Ship "Investigator," left here by Commander M'Clure, April 28th 1852; built cairn, and left notice of visit on top of Sandstone. 10. Lieutenant Mechan started for the ship, leaving me orders to visit Depôt Point. 2. Arrived at Depôt Point; built cairn and left notice of visit; found traces of Lieutenant Pim's return sledges. 4. Encamped one mile west of

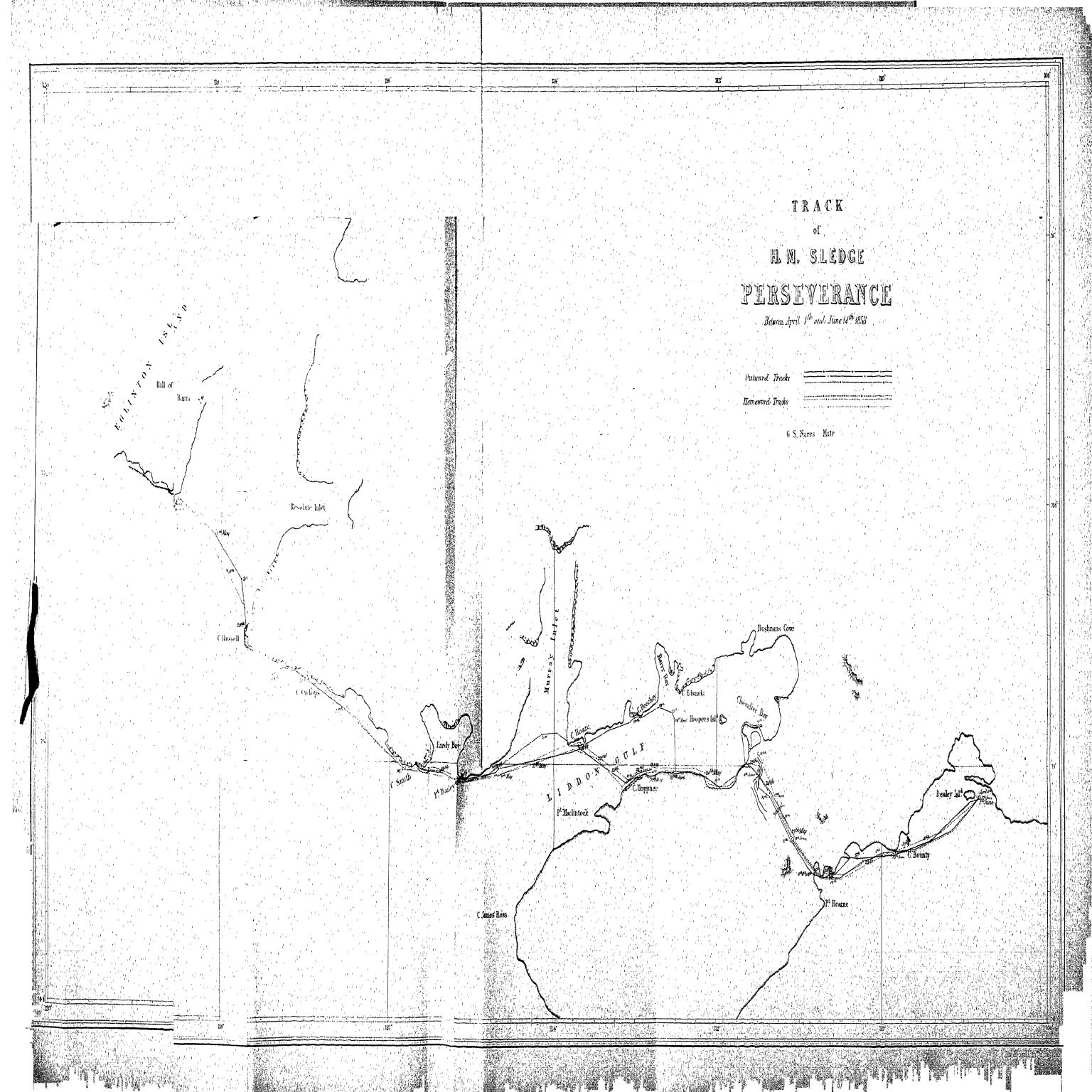
Point Wakeham.

8 A.M. Started, steering for Cape Halse. Noon. Observed track of Lieutenant Mecham's sledge. My compass being of little use, I determined on following it in case of thick weather coming on. 18 musk oxen seen on the plain east of Point Wakeham. 5. Encamped 3 miles west of Cape Bounty; young floe very much packed, but good for

8 A.M. Started, following Lieut. Mecham's track. 10. Rounded Cape Bounty inside hummocks, ice being very young close outside. 12. Arrived at the two islands during lunch. I walked to the top of the inner island. Observed the ships clear of Dealy Island and sledge "Discovery" about 5 Young floe not appearing safe, rounded north end of the miles ahead. 5. Reindeer seen in-shore; young floe very much packed.

5. Encamped 4 miles from Dealy Island.

8 A.M. Started; wind very high. 9. Crossed a small crack in the floe, which had opened a foot during the night. 9.15. Came to a crack about 100 yards across, running south out to seaward and W.N.W. in towards the land. Walked a mile out on the young blue ice, hoping to find a passage, but without success, the opening getting broader and taking a bend to the eastward. Returned to the sledge; went back on young blue ice 3 miles to the westward. 12. Crossed the floe towards the land. 2. Came to the narrowest part of the lane, it evidently being broader towards Cape Bounty. Unloaded sledge, placed about 200 lbs. weight on





it, and tried it on the young ice made during the night. Observing the ice Journal of Mr. Nares, Mate. to bend, but not to break, took weights off the sledge and got on myself. Tried to force sledge across the lane with a pike, the pike going through every time it was shifted. Succeeded in getting over to the opposite side, when the ice broke, sledge and myself going under water; men on the floe hauled sledge back. 4. Pitched tent and shifted clothing. 4.30. Finding floes had closed a little, tried the sledge again: Wm. Johnson succeeded in getting across. Hauled all the gear and men across, taking care not to have more than 200lbs. weight on the sledge at one time. 5. Very thick with snow-drift. Started in for the land, steering by the wind. 6. Came to an older part of the young ice, finding men frequently frostbitten in the face. Encamped. Had some cold bacon for supper and went to sleep. Wm. Johnson frostbitten in the hand.

10 A.M. Started, thick snow-drift steering N.E. by the wind; people Saturday, 16th October. frequently frostbitten in the face. 1. Observed N.E. bluff close to us, and traces of sledge on our first day's journey; followed old track towards the point of peninsula. 2. Weather cleared a little. Observed Dealy Island ahead. 3. Entered hummocks between island and peninsula. 4. Arrived on board Her Majesty's Ship "Resolute."

G. S. Nares, Mate.

No. 7.

JOURNAL of the Proceedings of Her Majesty's Sledge "Perseverance," detached from H.M. Ship "RESOLUTE," between the 4th April and 14th June 1853, under the Command of Geo. S. Nares, Mate.

Orders to Mr. G. S. Nares, Mate, H.M. Ship "Resolute."

By Henry Kellett, Esquire, C.B., Captain of H.M. Ship "Resolute."



"DUM SPIRO SPERO."

Journal of H.M. Sledge "Perseverance," attached as limited to Lieut. Mecham.

Taking command of H.M. Sledge "Perseverance," manned with seven men and fully equipped and provisioned, you will place yourself under the command of Lieut. Mecham, and follow his orders for your future proceedings.

On your return from Winter Harbour, if you have provisions that will allow of temporary delay, you will build cairns on conspicuous points, to assist any surveying party that may be at work, taking a round of angles from each, to all other cairns and conspicuous points in sight. Summit of C. Bounty and the nearest small island off it will be most useful positions, if cairns shall not have by that time been built.

In case you get game, do not forget that the ships may be in want, and to at your own party will require it to recruit after their arrival.

Lieutenant Mecham, to whom you were attached in the autumn, spoke

so highly of your exertion, zeal, and care of your party, that it is unnecessary for me to refer to these subjects, being confident that you will ably and

efficiently second him in his very important line of search.

Given under my hand on board H.M. Ship "Resolute" in Winter

Quarters, Dealy Island, 2d April 1853.

(Signed) HENRY KELLETT, Captain. Journal of Mr. Nares, Mate.

Monday, 4th April 1853.—First Journey, 7 a.m. Left the ship under sail, cheered the northern divisions, starting at the same time. Floe very heavy with soft snow, but in other respects very good. 4 P.M. James Butler, belonging to Mr. Mecham's sledge, having fainted, we encamped about three miles S.E. of the islands.

N.E. Bluff Cairn, N. 24° E. Summit C. Bounty, S. 73° W.

Course, W.S.W. 8' Wind, easterly, 2 o.m. Temperature, $+4^{\circ}$ to $+12^{\circ}$.

Second Journey.

Tuesday, 5th April 1853.—6.45 A.M. Started, steering outside C. Bounty. 10 A.M. Passed the islands, under sail. Wind, N.E.-ly. Floe very good, but heavy with soft snow. Saw 17 musk oxen close to P. Wakeham. 5.30. Encamped.

P. Wakeham, W. by S. ½ S. C. Bounty, E. b. N.

Course, W. by S. $\frac{1}{2}$ S. $-15\frac{1}{2}$. Wind, N.E.-ly 3. o.m. Temperature, -1° to $+6^{\circ}$.

Third Journey.

Wednesday, 6th April 1853.—6.45. Started under sail. Wind N.E.-ly. 3.30 p.m. Arrived at Depôt Point. Found Mr. Hamilton's depôt without much trouble. Examined cairn.

Packed one depôt for five days for

myself, containing-

Pr. meats, 25 lbs. Soup, 5 lbs. Biscuit, 40 lbs. Chocolate, 5 days. Rum, 27 gills. Bacon, 20 lbs.

for Mr. Mecham and three days for myself, containing-Pr. meats, 30 lbs.

And one for six days, three days

Soup, 6 lbs. Biscuit, 48 lbs. Tea and sugar, 3 days. Chocolate, 3 days. Bacon, 24 lbs.

Fuel in the casks. Wind, N.N.E. 5. c.q.s.

Distance, 7'. Temperature — 8°.

Fourth Journey.

Thursday, 7th April 1853.—8 A.M. Started, steering for Winter Harbour. Wind, N.N.W. 6 B.; very heavy drift, not able to see 100 yards. 2. Arrived at the land close to Sir Edward Parry's observatory. Loaded small sledge with the four cases of pemmican left here in the autumn. Double manned the sledges up the hill for half a mile. Found the land well covered with snow, but the surface being very soft, made the sledges drag heavily.

Tracks of reindeer or musk oxen on the hard snow. 5. Encamped.

Wind N.N.W., 6 B.c. heavy drift. Distance 5½'

Temperature — 17°.

Friday, 8th April 1853.-7. Packed sledges, but gale increasing pitched again in the same place.

Wind N.N.W. Temperature — 20°.

Saturday, 9th April 1853.—Gale of wind from N.N.W.; confined to the tent all day in consequence. Between 4 and 5 p.m. nearly calm, but too late to make a start. 11 p.m. Wind freshened up from the old quarter.

Temperature — 20°.

Sunday, 10th April 1853.—Gale of wind from N.N.W.; confined to the tent all day. Read prayers.

Temperature — 15°.

Monday, 11th April 1853.—9.30. Started, steering N.W., with only one sledge. Travelling is still very heavy work, although the late gale has hardened the snow very much.

Wind N.W., 5 c.Q. Temperature — 10°.

11.30. Sent party back for the other sledge. 2. Lunched. Started with one sledge as before, over a little better ground.

4.30 P.M. Pitched; saw a few reindeer. Sent party back for second sledge. 7.45. Encamped.

Fifth Journey.

Journal of Mr. Nares, Mate.

C. Bounty, E. & N. Table Hill, S.E. & E.

Ext West of Liddon's Gulf, W.N.W.

Wind N.W. 2 B.C. Temperature — 15.

Course N.W. 41 made good. Distance travelled, 13.

Wednesday, 13th April 1853.—6.45 A.M. Started, steering N.W.; the Seventh Journey. land well covered with snow, generally one foot in thickness. 9 A.M. Found ourselves skirting the large ravine we had so much trouble with in the autumn. Il A.M. The land looking fully ahead, struck down a small ravine running to the N.W., for a mile before reaching the large one. 3.30 p.m. Double manned the sledges up the west side of the large ravine. Made sail; wind, S.W.-ly 2 B.c. 6 p.m. Encamped on the top of a hill with a fine view of Liddon's Gulf. Saw four deer, but they proved to be very shy. Passed a great number of fox tracks during the day. herd of musk oxen close to the lagoon.

Course N.W. 8'.

Temperature + 8°.

Wind S.W. 2 B.c. Thursday, 14th April 1853.—Temperature — 10. 7.30 a.m. Sent sledges Eighth Journey. on towards the floe, Mr. Mecham and myself remaining to take sights. 12.30. Arrived at the head of the ravine running W.N.W. out to the floe. Left two three day depôts on the highest land close to the ravine. Several deer seen about, but all rather shy. 2 A.M. Lunched on the floe about 4' from the east extreme of South Land. 4 p.m. Passed Coal Ravine; collected about 90 lbs. of coal, the snow not having entirely covered the bed of the ravine. 6.45. Encamped 4' West of depôt. Wind N.W. by 4 B.C.M. Soon after we encamped, the mist which had been hanging about the north shore of the gulf cleared off, giving us a beautiful view; the land rises considerably inshore, but no land can be seen to the eastward. Saw a ptarmigan at Coal Ravine, and a herd of musk oxen inshore.

Temperature -Course westerly 9½.

Friday, 15th April 1853.—7.30 A.M. started. Temperature — 5°. Wind Ninth Journey. S.W.-ly, 2 c.m.s. Floe very good close to the land, but the snow is still very soft and heavy. During the forenoon, a great quantity of snow falling made the sledges drag heavily over the smooth ice, the men not being able to keep their feet. 5 p.m. Arrived at depôt, having taken sights on the floe 1 mile east of depôt. Pitched the tents. Arranged a 12-day depôt for Lieutenant Mecham, and 11-day one for myself.

Course W. by N. 9'.

Wind W. 3 B.C.Q.

Saturday, 16th April.—7.15 A.M. Started, steering across for the west Tenth Journey. entrance of Barry Bay. 1 p.m. Mr. Mecham's sledge was brought to a dead stop owing to the bad road. Double-manned one sledge. 4.30 p.m. Pitched tent. Sent party back for the second sledge. 7.15. Encamped. As we neared the north shore we found the depôt had been placed about 7' from C. Hoppner.

Wind westerly, 1 B. Temperature 33°.

Course N.W.-ly. 6' made good. 12' travelled.

Saturday, 16th April.—7.30 A.M. Started all hands on one sledge; Eleventh Journey. floe very bad. 10. Pitched, sent party back for the other sledge. 1.30 P.M. Encamped; Mr. Mecham having decided to change to night travelling on account of the strong glare, and several of the party having bad eyes. Distance travelled 6'.

Course N.W.-ly 2'. Temperature — 15°.

Wind S.E.-ly 2. o.m.

Sunday, 17th April.—9.45 P.M. Started; all hands on one sledge. Twelfth Journey. Snow still very dazzling to the eye, owing to the misty weather, which is

certainly worse than the strong glare of the sun.

Monday, 18th April.—1 A.M. Returned for the other sledge. After lunch, proceeded with single sledge as before. 7 A.M. Pitched tent on a level floe 1½ from the land. Sent party back for the second sledge. 11 A.M. Encamped. Jas. Peterel completely blind; and several of the party having sore eyes; used the wine of opium and bandage across the eyes. Crossing the entrance of Barry Bay, found the land ran to the northward and N.E. in two deep arms; the land round it steep and black? A low beach runs 4 G 4

Journal of Mr. Nares, Mate.

off from the west point for about one mile. The floe crossing Liddon's Gulf has been very heavy, the sledges not having been out of the hummocks the whole distance; but I think we have finished with them now.

Wind, S.E. ly. 1 o.m. Temperature — 10°. Course, N.W.-ly. 5' made good, 15' travelled.

Thirteenth Journey.

9 F.M. Started under sail. Wind easterly. Jas. Peterel dragging in the centre with his eyes bandaged. Floe very smooth, but heavy with soft snow. Midnight, finding the hummocks running close to C. Beechey, hauled inshore of them, and found good travelling, sometimes on the land and sometimes on the blue ice.

Tuesday, 19th April.—3.15 A.M. Encamped on the south point of C. Beechev.

Wind, Easterly. 3 o.s.

Fourteenth Journey.

Course, Westward. 5½ made good, 6' travelled.
6.15. Started under sail. Wind easterly. Steering for the opposite point of a bay 13' broad, with very high land on each side. The headland on the eastern side is about 700 feet high, and being very conspicuous must attract any one's attention coming from the westward. Saw two musk oxen on the western cliffs. Mr. Mecham shot a hare as we walked along the beach, which is very fertile.

Wednesday, 20th April.—5 A.M. Encamped 3 mile east of Cape Hoare. Peterel's eyes much better. At the west point of the bay passed to-day, the beach is about 100 yards broad, and the land 600 feet high; but towards the cape it runs lower with a broad and fertile plain running down to the floe, on which four musk oxen were feeding, but they proved too shy to allow us to get a shot at them. A mile to the eastward of the encampment a low spit runs off : a mile.

Course, W.S.W. 11' made good, 12' travelled.

Wind, Easterly 4 B.C.

6.15 p.m. Started. Wind easterly, 1 c.m. Rounded C. Hoare under sail close to the beach, a heavy range of hummocks extending off it for Smooth travelling close to the beach, but the snow very heavy.

Thursday, 21st April.—1 A.M. The mist clearing off, we found we were crossing a very large and deep bay, with Commander M'Clintock's apparent Island in the centre of it, but to all appearance there is no passage between The land about Cape Hoare is a remarkable range of it and the mainland. table-topped mountains, rising about 65 from the floe. At Cape Hoare the land turns abruptly to the northward. 5. Encamped. Calm; temperature + 5°. Floe, this year's make, covered with very deep and soft snow. Peterel's eyes are now quite well.

Course, W. 7'.

3 p.m. Temperature + 19°. 6 p.m. Started, steering for the western extreme of the bay. Temperature + 10°. Floe very smooth, but the soft snow made the sledges drag very heavily.

Friday, 22d April.—5 A.M. Encamped. Temperature + 10°.

calm, o.m.s.

Course, W.S.W. 9'.

From Spot Point the land turns more to the westward, and runs away so low that there would be great difficulty in telling the difference between it and the floe, if it were not for a pile of hummocks formed of young ice showing the margin of the land. At the furthest west two hillocks are seen rising about 20 feet above the low plain which extends 11' inshore to the foot of some low hills.

6 P.M. Started. Calm, c.m. 11. Rounded the low point seen this morning. The travelling being very bad, took the sledges inside the hummocks, but did not improve the road very much.

Saturday, 23d April.—6 A.M. Encamped at the south end of a very low The land for 2' inshore is low and very fertile; it then rises into a table-topped hill. Cape Sir James Ross has been in sight all night. Temperature + 10°. Wind, light air from the N.E., Cape Smyth bearing W. $\frac{1}{2}$ N. Saw 48 musk oxen during the night; found them all very shy. James Bailey's legs are much swelled this morning; put wet lint and oiled silk on them, with a bandage over all.

Course, S.W. 71/2.

Fifteenth Journey.

Sixteenth Journey.

Seventeenth Journey.

6 P.M. Wind northerly, 6 B.C. Heavy drift. Bailey's leg is a little better Journal of Mr. Nares, Mate. this evening, but he is unable to travel. Confined to the tent all day in consequence. Mr. Mecham shot a deer about 2' inland, and whilst we were bringing the carcass down to the tents I counted 80 musk oxen in sight at the same time. Saw Bank's Land from the top of a hill 12' inshore:

Sunday, 24th April.—Mr. Mecham walked up the inlet to the westward of us; found that it ran up about S', one arm turning N.E. Two of the men walked to the eastward. Shot a musk bull. Sent party with small sledge for the carcass. Midnight, wind east. Ther. — 19°. Deposited a 4-day depôt for my return with the best half of the bullock, not being able to carry it. Saw a raven during the day. Several of the men are complaining of diarrhoa; gave them sedative pills. Bailey's legs are much better this evening.

Monday, 25th April.—7 P.M. Started, steering to the westward across a Eighteenth Jonmey. large bay for Cape Smyth. The land all round the bay is overrun with Table Hills; one very high one, a mile inshore of Cape Smyth, shows itself

above the other land.

Tuesday, 26th April 1853.—3 a.m. Passed Cape Smyth; floe in the bay was formed last year, but much pressed up in some places; the snow on the surface very hard. The face of the cliffs, west of Cape Smyth, is nearly free from snow, owing to the last two days' sun. Moss very plentiful in the mouths of the ravines. Saw four ptarmigan; collected a little coal in the first ravine west of the Cape, but I did not see any in any of the others. 6 A.M. Encamped off the remarkable bluff seen by Commander M'Clintock, Cape Cyclops and the west land in sight. Bank's Land in sight to the southward. The floe from Cape Smyth is last winter's ice, with very little snow on the surface. The grounded hummocks are thrown up against the cliffs, leaving no passage between them and the land: found the snow-water quite brackish, but we are not able to procure better.

Wind very variable all night.

Course, West 11'. Temperature + 10°.

Bailey complaining a little of his feet.

6 P.M. Started, steering W.N.W for S.W. Cape. Calm B.C., temper- Nineteenth Journey. ature+10°. 7 P.M. Passed the Remarkable Bluff; it is about 800 feet high, and being much higher than the land on either side of it, it must have a

very conspicuous appearance from the southward.

Wednesday, 27th April 1853.—5.45. Encamped abreast Cape Cyclops, temperature+10°. Bailey has been on the sledge all day, Mr. Mecham taking weights off my sledge in consequence. Floe made last winter covered with hard snow. Between Cape Cyclops and the Remarkable Bluff a broad but shallow bay extends, with an extensive plain at the bottom. Several ptarmigan flew over our heads from the southward during the night.

Temperature at midnight — 4°. Calm.

Course, W.N.W. 13'

6.30 P.M. Started, steering for S.W. Cape. Floe very good close to the Twentieth Journey. land-hummocks, until we arrived about 6' from the Cape, when we were obliged to haul out for a mile owing to some large hummocks of old and young ice.

Thursday, 28th April 1853.—6 A.M. Encamped. Observed another head-

land open west of S.W. Cape.

Wind northerly 4 B.C., thermo mer + 15°.

Course, W.N.W. 14'.

Bailey walking alongside the sledge all night.

6.15 P.M. Started. Hummocks very heavy. Wind N.W.-ly 3 B.C. 9 P.M. Twenty-first Journey. Observed appearance of distant land bearing N.W. (compass.) Mr. Mecham climbed to the top of the cliffs, found that this land turns north for a short way, and then more to the castward. The coast of the new land is very much refracted, but appears to run N.E. and S.W., both ends turning to the westward, leaving a channel between us and it about 20' across.

Friday, 29th April, 1853.—At midnight hauled closer inshore, and found a better floe. The hummocks we have just left are generally formed of young ice, but have some pieces of very old ice amongst them. 5 A.M.

Rounded S.W. Cape.

4 H

III.

Journal of Mr. Nares, Mate

6.15 A.M. Encamped on the land 1' north of the Cape; heavy hummocks seen outside; a bluff in sight about 3' to the northward. The hills rise about 100 feet, 1 of a mile inshore of the encampment.

Course, W.N.W. 7'.
North 2'.

Twenty-second Journey.

7.30 p.m. Started, steering N. by E. along the beach, to clear the heaviest hummocks. Wind N.E. 2 n.c., thermometer +5°. 8.30. Took sledges outside the hummocks, steering for a remarkable hill on the land to the westward. 9. George Kelly was taken ill with a pain in his bowels; stopped the sledge, made some warm water, gave him some hot spirits and water with 15 drops of laudanum, which eased him for a short time, but the pain not going away, pitched the tent, made some warm tea, filled three water bottles with hot water and placed them on his stomach; this gave him great relief.

Saturday, 30th April 1853.—3 A.M. Kelly being much better, packed sledge and proceeded. 4. Observed a deep bay between Haycock Bluff and N.W. Point; the land continues high and steep to the N.W., and is about 15 miles distant. 5.30 A.M. Encamped close to Mr. Mecham's tent. Keily much better. Bailey's leg is nearly well, but it will not allow him to strain it at the sledge. The rest of the crew are still complaining of diarrhæa. The floc is very old, and travelling very heavy in consequence of the snow having commenced to rot underneath the upper surface; although it appears hard, it gives way as soon as any weight comes on it. The sun was seen above the horizon all night.

Course, N.N.W. 7'. Wind, N.E. 2 B.c.

7 P.M. Started, steering N.N.W. Floe very old. 9.30. Opened land north of N.W. Point. 11 P.M. Altered course to N.W. Men suffering much from diarrhea. Objects being much refracted, renders it difficult to make out either shape or direction of land.

Sunday, 1st May 1853.—5.40. Encamped. Floc very rotten on the surface. Land at the bottom of N.E. Bay appears high, with sloping hill running down to the floc. Land beyond N.W. Point apparently very high and distant.

Course, N.W. 71/2.

6.30 P.M. Started, steering for Spit Point. Wind northerly 1 B.C., thermometer + 10°.

Monday, 2d May 1853.—Having walked ahead of the sledges, reached the land at 1.30 A.M.; ascended a hill about 90 feet above the level of the floc. The land beyond Spit Point trends to the N.W., heavy pressure and pack lying off the coast. The north extreme of Melville Island appears to be very high and about 25 miles distant; the land about N.W. Point appears to be an independent island. 5.30 A.M. Sledge arrived. Encamped at Spit Point. Found a few pieces of petrified wood on the top of a hill close to the encampment. Shot 6 ptarmigan. Loaded Mr. Mecham's sledge with 42 days' provisions, leaving me 10 days to return to the depôt at Cape Hoppner, and a 3-day depôt for Mr. Mecham's return to be placed at S.W. Cape, Melville Island.

Course, W.N.W. $8\frac{1}{2}'$.

7 P.M. Started, both crews on Mr. Mecham's sledge. Wind northerly, 1 p.c.m. Bailey's leg still troubling him, left him with my tent. Found a line of heavy hummocks extending along the land close to the beach, with very old floe pieces pressed up amongst them. 10 p.m. Walked ahead of the sledge with Mr. Mecham, hoping to reach the top of some hills inland; but the time getting short, and thick weather coming on, returned to the sledge at 2.30 A.M. on

Tucsday, 3d May 1853.—2.30 A.M. Lunched. Exchanged cheers with H.M. Sledge "Discovery" and parted company. Received orders from Licutenant Mecham to return to Cape Hoppner, bring up his 12-day depôt to Cape Smyth, transport the cart to Liddon's Gulf from Winter Harbour, and from there to return to the ship. 5.30 A.M. Arrived at tent; encamped. Land appears to trend to the northward after passing the furthest point.

Temperature, 3 A.M. -5° . 10 P.M. -1°

Twenty-third Journey.

Twenty-fourth Journey.

Twenty-fifth Journey.

Dist. travelled.

6.30 p.m. Started, having built a cairn on the summit of Spit Point, and Twenty-sixth Journey. depositing a record left by Mr. Mecham. Steering across for S.W. Cape, Melville; Island found improved travelling by skirting close to the northward of the main pack.

Wednesday, 4th May 1853.—4 A.M. Encamped. Men still complaining of diarrhoa, but not so much as before.

Wind northerly 1 B.M. Temperature at 2 A.M.—5°.

Course, S.E. 13'.

6.45 p.m. Started. Calm, o.B.c., temperature + 12°.

Twenty-seventh Journey.

Thursday, 5th May 1853.—3.30 A.M. Cleared the line of hummocks extending along the land. 5.15. Encamped at the old encampment 1½ to the northward of S.W. Cape. Examined record in cairn, and deposited a notice for Mr. Mecham. Placed 3-day depôt close to the cairn. Wind, North 2 s.m., temperature + 3°.

Course, S.E. 9'.

Wind northerly during the day.

5.30. P.M. Started; wind S.E. by 1 B.C.S., temperature + 15°. Rounded Twenty-eighth Journey. S.W. Cape, following the outward track through the hummocks 1 S.

Friday, 6th May 1853.—1. A.M. Lunched; made sail; wind westerly. 1 B.C., temperature+11°. Struck off inshore of old track, and found a better floe close to the land. 4.15 A.M. Encamped about 4' west of Cape Cyclops. Course, S.E. by 15½'. Temperature—10°.

A great quantity of snow has disappeared from the face of the cliffs since we passed a few days ago. Temperature inside the tent at 2 P.M.+67°

6 P.M. Started, temperature +17°. Wind westerly, 1 B. 9.30. Passed our Twenty-ninth Journey. old encampment off C. Cyclops. 1.0. Observed the land about C. Sir J. Ross; flee very good, but the snow is much softer than we found it before.

Saturday, 7th May.—4.15. A.M. Encamped off a ravine west of Remarkable Bluff, in hopes of getting better water than when here on the 26th April. We found it brackish, although the snow was taken from the largest hummock near the tent and not \frac{1}{4} of a mile from the land.

Course, E.S.E. 195°.

4 P.M. Temperature +22°. Wind westerly, 2 B.C.

8. P.M. Started, steering along the land. Halted for 1 an hour at the Thirtieth Journey. ravine west of C. Smyth; collected about 59lbs. of coal.

Sunday, 8th May.—12.30. Passed C. Smyth, following old track across the bay for Disaster Point. 4.15. A.M. Encamped C. Smyth, west.

Wind S.E-ly, 2 B.

C. Jas. Ross, S.S.E.

Course, west $11\frac{1}{2}$. Read prayers.

Temperature+4°

6.30 P.M. Started, under sail, steering for Disaster Point. Wind W.N.W. Thirty-first Journey. 2 n.c.m. Temperature+9°. 10 p.m. Arrived at the Point; took up 4 days' depôt and some of the musk exen shot by Mr. Mecham whilst here in April. 10.30. Proceeded, steering E.N.E. for C. Hoare; saw several musk oxen in shore; shot 3 ptarmigan.

Monday, 9th May.—2 A.M. Temperature—1°. 5 A.M. Encamped. Calm B.C.; temperature+14°. C. Ross, S. ½ W.

Course, E.N.E. 4½'.

C. Smyth seen over Disaster Point, west. ——— East, 6'.

The floe in the bay is very heavy, if possible it is worse than when we

6.15. Started, under sail, steering for C. Hoare, wind westerly, tempera- Thirty-second Journey. 7 P.M. Wind shifted to N.E.; shortened sail. Midnight, ture+20°. temperature + 16°.

Tuesday, 10th May.—3 A.M. Rounded C. Hoare, inside the hummocks. 4. Encamped, wind variable, 2 s.c.q., temperature+12°. Saw a herd of musk oxen in shore, floe very bad at starting, but it gradually got better as we neared the cape. Course E.N.E. 16'.

2 P.M. Temperature + 34°. Wind northerly, 2 B.C.Q. 6.15 P.M. Started, Third Journey. wind Naby E., 2 B.c.o. Steering for C. Hoppner. 1 A.M. Calm.

Journal of Mr. Nares, Mate.

Wednesday, 11th May.—5 A.M. Encamped 1 a mile from the land about C. Hoppner; we found much better travelling crossing the gulf than before, when we crossed it more to the eastward.

Course, E. by S. 11'.

Thirty-fourth Journey.

6 p.u. Started, under sail, steering in for and along the land. Wind, west, 2 o.m., found smooth floc close in shore. 10 r.m. temperature+18°. Jno. Bailey complaining of a pain in his right side. 11 P.M. Pitched the tent. Bailey getting worse made some warm tea, which relieved him very much, filled all the water bottles with hot water and placed them on his Took the empty sledge on to the depôt.

Thursday, 12th May.—1 A.M. Arrived at the depôt. Loaded sledge with Lieut. Mechan's depót of 12 days, and my own 11 days' provisions. 6 P.M. Arrived at the tent. Encamped. Found Bailey much better.

Temperature+16°. Wind, west, 4 c.q.

Course, E. ! N. Dist. 15′.

I made up my mind to remain encamped for a day or two as Bailey is far from well, in fact for the last ten days he has either been carried or walked alongside the sledge.

Friday, 13th May.—2 A.M. Temperature+12°. Light snow falling. Shot a hare. Wind, S.E. 1 B.C.M.

Saturday, 14th May.—Wind, S.E.-ly. 2 B.c. Shot two hares. Noon, temperature + 42°. 6.30 p.m. Started, steering along the land for C. Hoppner. Wind, south, 1 B. 11.30. Hauled out from the hummocks and steered across for C. Hoare. Made sail. Floe very slippery and rotten on the surface. Directly after starting Jas. Peterel was taken with a pain in his legs, which obliged me to place him on the sledge for the day.

Sunday, 15th May.—Bailey is much better, but the pain in his side still troubles him. 3 A.M. Encamped. Rubbed Peterel's legs with a little rum, put some wet lint and oiled silk on it. Temperature +3°. Wind, southerly,

Read prayers.

Course, W. 1 N. Dist. 81.
Started, steering for C. Hoare. Weather misty, not able to see the sun. Wind, calm, 1 o.M. Temperature + 21°. Peterel was obliged to walk alongside the sledge all day.

Monday, 16th May.—Having now two sick men, I encamped early, 11' cast of C. Hoare. Saw a herd of musk oxen some distance in shore.

Temperature +22°. Wind, west, 1 c.

Course, West, 73'.

Thirty-seventh Journey.

6 P.M. Started under sail, steering for Disaster Point. Past C. Hoare 11/N. from the land outside the grounded hummocks.

Tuesday, 17th May.—5. Encamped. No sun out, temperature+17°. Wind, easterly, 3. B.C. Saw a herd of musk oxen on the west side of the inlet. Floe very bad the latter part of the night.

Summit Joy Bluff, N. L. Course, W.S.W. 151.

East extreme north shore, E.N.E.

5 P.M. Started, steering for Disaster Point. Wind, S.W.-ly 2, o.c.

Wednesday, 18th May.—Floe very rotten, soft, and wet, causing very heavy travelling. 3.30 A.M. Encamped 1' west of Disaster Point, found salt water outside the grounded hummocks off the Point. Calm, very thick fog, not able to see 100 yards.

Temperature +25°. Course, W.S.W. 10'.

Wind casterly during the day, 6 B.C.Q. 3 P.M. Temperature + 32°. 6.30 P.M. Started under sail, steering across Table Bay for C. Smyth. Wind easterly, 6 B.C.Q.M., temperature +29°. 9 P.M. Pitched 4' from the cape, took sledge on with 10-day depôt for Lieut. Mecham's return. Reefed the sail as we rounded C. Smyth, the men not being able to keep up with the sledge.

Thursday, 19th May.—Placed the depôt on the east bank of the first ravine west of C. Smyth. Collected a small quantity of coal, found water on the land at the foot of the cliffs, returned to the tent. Wind, east, 6 o.q.h. Dist. 12½' Temperature + 26°.

Started, wind easterly, 4 s.o.m.o., temperature +28°, steering by the wind

and sometimes by the old track for Disaster Point.

Friday, 20th May.—Encamped at Disaster Point, weather very thick, Wind, east, 2, temperasnowing very hard and very trying to the eyes.

1 2 1 2

Thirty-sixth Journey.

Thirty-fifth Journey.

Thirty-eighth Journey.

Thirty-ninth Journey

Fortieth Journey.

ture +28°, dist. 41'. 5 P.M. Started under sail, steering for C. Hoare. Forty-first Journey. Wind, west, 4 o.q.m., temperature + 30°. Saw a herd of musk oxen to the westward.

Saturday, 21st May.

3.15. Encamped, temperature + 24°.

Joy Head, north. Wind, west, 1 B.C. C. Hoare, E.N.E. Course, E.N.E. 144.

5 A.M. Temperature + 29°. The floe travelled over to-day is certainly the heaviest we have met with since leaving the ship, the soft snow being in some places 2 feet deep.

Started under sail, steering E. by N. for the hummocks off C. Hoare, Forty-second Journey, flow very heavy with soft snow. Wind 3 o.m.q., temperature + 30°.

Sunday, 22d May.—Passed C. Hoare outside the hummocks; altered course, steering across for C. Hoppner. Saw a herd of musk oxen on the north shore of the Gulf. Encamped, temperature + 20°.

Course, {E. by N.} 13¼. | Read prayers.

6 p.m. Started. Wind, W.N.W. 1 B.C., temperature + 27°. Saw a raven Forty-third Journey. and an ivory gull. 10 P.M. Entered a line of heavy hummocks which I found extended in close to the land; travelling very heavy.

Monday, 23d May.—1.30. Lunched ½ cast of C. Hoppner. Found the young floe overrun with water; took sledge inside the grounded hummocks. 5.15. Encamped on the land cast of C. Hoppner. Shot a hare. Wind,

east, 2 s.c., temperature + 20°.

Course, $\left\{\begin{array}{l} E. \frac{1}{2}S. \\ East. \end{array}\right\}$ 10½.

Four hares were shot during the day close to the tent; three more seen.

5.30 P.M. Started under sail, steering along the land outside the grounded Forty-fourth Journey. hummocks. Shot three hares; saw five more.

Tuesday, 24th May.—1 A.M. Lunched at old depôt place. Saw a herd of musk oxen with five young calves inshore; floe tolerably hard, but the water overflowing outside the grounded hummocks has taken away our usual road of blue ice along this part of the coast. 4.30 A.M. Encamped. Wind, 2 westerly, c.m.s., temperature + 18°.

Course, East 13'.
Started, steering along the land. Wind very variable, 1 o.m.s. Tempera-Forty-fifth Journey. ture + 22°, lately fallen snow making the sledge drag very heavily.

Wednesday, 25th May.—Encamped early at depôt, the men being very Saw a herd of musk oxen in-shore soon after starting. Wind N.E. 1 o.m.s. Temperature + 19°

Dist. 101/.

Started under sail, steering E. by S. Wind North, 3 o.s. Temperature Forty-sixth Journey. +26°. Midnight, crossed the large ravine.

Thursday, 26th May.—4.15. Encamped.

Course, E. by S. 3'. S.E. 3'.

Wind North, 2 B.C. Temperature + 19°.

Land entirely covered with very soft snow, even more so than when crossing in April. Bailey's legs are looking very bad. I determined to take him on board at once.

Blowing a fresh breeze from the northward during the day. 7 P.M. Started Forty-seventh Journey. under sail, steering S.E. Wind North, 3 B.C.Q. 10.30 P.M. Crossed the half-way ravine. Wind West, 2 B.c. Snow very heavy, but the sail helps the sledge very much. 5.15. Encamped. Temperature +25°.

Course, S.E. 8'.

John Bailey not being at all fit to travel over the land a second time, and Forty-eighth Journey. Mr. Mccham's provision depôts being deposited in the places he assigned for them, I resolved to return to the ship. 8.30 P.M. Started under sail, steering S.E. Wind westerly, 3 B.C.Q.

Saturday, 28th May.—1 A.M. Arrived at Winter Harbour; took three days' provisions from the depôt and crossed the harbour. 5.30 A.M.

Encamped \(\frac{1}{2}' \) East of Reef Point.

Course, S.E. 7'. Temperature + 23°. East, 21.

4 H 3

Forty-ninth Journey.

S P.M. Started under reefed sail, wind northerly, S B.C.Q. Temperature, +24°, steering for Depót Point.

Sunday, 29th May.—1 A.v. Lunched. Calm B.C. 5. Encamped. Wind North, 2 s.c. Temperature+27. Floe even, but very heavy. Bailey's leg pains him much; he has been on the sledge all day. Read prayers.

Course, W.N.W. 81/.

Fistieth Journey.

4.30 P.M. Started under sail, steering for Cape Bounty. Wind N.N.W. 5 n.c.o.m., with a heavy snow drift; floe tolerably good.

Monday, 30th May.—3.30 A.M. Encamped 11 East of Cape Bounty. Wind N.N.W. 6 B.C.Q.

Course, W.N.W. 8½.

Fifty first Journey.

Started. Wind N.N.W. 9 B.c.o., with a very heavy drift, steering by an old sledge track.

Tuesday, 31st May.—2 A.M. Saw the ships clear of Dealy Island. 3.30. Arrived on board Her Majesty's Ship "Resolute;" every one in good health, with the exception of John Bailey.

Course, W.N.W. 15'.

Orders to Mr. Nares, Mate, H.M.S. "Resolute."

H.M.S. "Resolute," 3rd June 1853. Marching by the new plan of travelling, you will proceed to Winter Harbour, there pick up the cart, carry it across the land, together with a small quantity of lime juice, depositing both in the position Lieut. Mecham has directed you.

You will endeavour to obtain the latitude at the position near the Lagoon where Lieut. Mechani got observations for time, informing him that you have or have not been able to obtain it.

For this service you will have four men and the necessary provisions. Having completed it, you will return to your ship with all dispatch.

The preserved meats at Winter Harbour are to be brought back.

(Signed) H. Kellett, Captain.

G. S. NARES, Mate, to Captain Kellett.

Sir,

I have the honour to inform you that, in compliance with your orders, I left the ship at 4 r.m. on the 3rd of June, with a sledge manned by four men under my orders, provisioned for twelve days.

I arrived at the cart in Winter Harbour early on June 5th, and at the depot in Liddon's Gulf on the 8th, having taken the Mer. altitude the day before at the same place Mr. Mecham took sights for time in April. The cart was left at the depot, together with the lime-juice, for Mr. Mecham's

Having a day's provisions to spare, I determined to proceed to the east extreme of the south shore, for the purpose of determining the depth of

Liddon's Gulf.

On the 9th June I encamped about 2 miles east of the Lagoon Point; and, it being a very clear day, I was enabled to see the head of the gulf, which I estimated to be 11 miles distant.

On the 11th June I again arrived at Winter Harbour, and on board Her. Majesty's Ship "Resolute" on the 14th June, the party all being in most excellent health.

A great quantity of snow had melted from the surface of the land since I crossed in the latter part of May.

A large and conspicuous cairn was erected on the summit of Cape Bounty.

I have, &c. G. S. NARES, Mate. (Signed)

Number of days travelling 61 Days detained by weather or sickness
Distance travelled - - Mean rate of travelling daily - -- 664 miles - 9.8, Mean rate of travelling daily -9.8 ,,

No. 8.

Banks Land.—Lieutenant B. C. T. Pin, between the 21st September and 8th October 1852, and 10th March and 19th April 1853. Lieutenant R. V. Hamilton, between the 21st September and 7th October 1852, and Auxiliary Mr. E. De Bray, Enseigne de Vaisseau, between 21st September and 7th October 1852. Auxiliary to Lieutenant Pin, Dr. W. T. Domville, Surgeon, between 10th March and 19th April 1853, and 5th May and 9th June 1852.

JOURNAL of the Proceedings of H.M. Sledge "John Barrow," detached from H.M. Ship "Resolute" between 21st September and 8th October 1852, under the Command of BEDFORD C. T. Pin, Lieutenant.

ORDERS to Lieut. B. C. T. Pin, H.M. Ship "Resolute."

By Henry Kellett, Esquire, C.B., Captain of H.M. Ship "Resolute."

Having chosen you for the important command for searching the coast of Banks Land westerly, and having placed under your command the sledge manned with seven men and provisions for twenty-five days; also having appointed an auxiliary sledge with six men to accompany you, under the command of Mr. De Bray, who has directions to follow your orders,

You will, as soon as you are in all respects ready, proceed in company with Lieut. Hamilton to Winter Harbour, pick up your depôt at Fife Harbour, and advance it to an eligible point on the south coast of Melville Land, for your crossing the strait next year.

You are not to cross the strait this year.

The time for your return will occupy your most serious consideration, that, from any endeavour to push your depôt in advance you do not risk by extreme exposure in the advanced state of the season the health of your Any accident now would be fatal to our exertions next spring.

Mr. De Bray's party will call for your careful supervision, that no misapprehension may occur on his part, or that of his crew; in fact, you are to consider them as part of your own crew, to see from your experience that the men take proper care of themselves to avoid frostbites, &c.

From my knowledge of your character and zeal, I am quite assured you will do all that can be done in furtherance of the object of your mission; and I have full confidence in your prudence and the lively interest you take in the welfare of your crew.

You will place a record of your proceedings at your advanced position, as well as at any intermediate points, keeping a journal of your proceedings for my information.

Commending you and those under your command to the protection of Providence for your health and safe return to your ship.

Given under my hand on board H.M. Ship "Resolute," in Winter Quarters, Dealy Island, 21st September 1852.

(Signed) H. Kellett, Captain.

Lieutenant B. C. T. PIM to Captain Kellett.

Her Majesty's Ship "Resolute," 25th November 1852, Dealy Island. I have the honour to forward for your information the following journal of my proceedings during the journey from Dealy Island to Cape Providence with the purport of laying out a depot for the benefit of spring travelling, as

directed in your memorandum of the 21st September.

Wednesday, 22nd September 1852.—The necessary preparations having been made, I started on the morning of the 22nd with two sledges, the auxiliary in charge of Mons. De Bray; the rest of the travellers, under the command of Messrs. Mecham, Hamilton, and Nares, in company.

Journal of Licutenant Bedford Pim. After exchanging cheers with the remainder of the ship's company, the five sledges proceeded through the hummocks (which extend from Dealy Island to the main), and then finding the young ice sufficiently strong made a straight course for Isthmus Bluff but, after passing that point, the proximity of water compelled them to keep near the land.

At noon the men were allowed half-an-hour for lunch, and at five o'clock, having travelled 15 or 16 miles, a low sandy point was selected for the encampment, and the tents pitched for the night. The cooking apparatus answered well, but I found the expenditure of fuel, on this our first trial, very considerable.

Wind westerly. Temperature + 18.

Thursday, 23d September 1852.—At half-past four the cook commenced operations, and by seven the breakfast was ready, the sledges were packed, and we took our departure for the islands off Cape Bounty. Upon a near approach they were found considerably to the eastward of that promontory, and very nearly joined to a long low point. The open water was so close to them that the sledges could not pass outside, but the narrow channel between them and the point was frozen over and enabled us to reach an old floe on the opposite side, where the travelling proved good. Off Cape Bounty the young broken-up ice again occurred, but soon changed into a smooth floc formed between some grounded hummocks and the land. At noon stopped to lunch and upon starting again set sail to an easterly wind. As we advanced the hummocks began to disappear, and the ice consequently became thinner and thinner, until at last M. De Bray, who was some distance ahead, broke through, and thus gave warning that it was time to make for the land. Our progress was now slow indeed, and proved very very hard labour, owing principally to the small quantity of snow. At 4.30 camped for the night on some rising ground, having accomplished about 10 miles. A pack of 10 ptarmigan was seen; out of them I succeeded in bagging six, which proved an acceptable addition to the evening meal. Wind variable in the forenoon, but easterly, in the afternoon. Temperature + 29°.

Friday, 24th September 1852.—At eight A.M. the tents were struck, and the cart brought by Lieut. Mechani packed with the heaviest articles taken from the sledges to enable them to drag more easily over the land; the work however proved most distressing, particularly to my sledge, which was the heaviest. I therefore determined to risk the passage of the young ice, and found by keeping as close as possible to the beach that it would bear. This answered well for about a mile, when a stony point, the water washing its base, compelled me to rejoin the other sledges at the top. After great labour, and the additional discomfort of a strong northerly wind and drift in the face (by which nearly all the men were frost-bitten and some lost the skin), the other side was gained, and I returned to the ice, which proved stronger than At 2 I found myself on an old floc, and at 2.30 encamped, to await the arrival of the other parties, which I had lost sight of some time in the heavy drift. After considerable difficulty the tent was pitched, and although affording but an indifferent shelter, every one was glad to take refuge inside. At a late hour the meal was cooked, but not before double allowance of fuel had been used.

Wind north, very heavy drift. Temperature +6°. Distance accomplished six miles.

Saturday, 25th September 1852.—The morning dawned without any abatement in the gale, but about noon the wind and drift went down and fine weather succeeded. I then walked back to the place where the rest of the tents were pitched and had my packages taken from the cart and replaced upon the sledge, which was dispatched across the floe to Point Wakeham, whilst I remained with one man to assist the auxiliary under M. De Bray. During the night the whole of the young ice passed over yesterday had been driven out to sea, and left but an indifferent road, it was some time therefore before the old floe was reached and my sledge overtaken. A herd of 15 musk oxen were seen, but the chase proved an unsuccessful one, but I was more fortunate in shooting a couple of hares. At 6.30 arrived at Depôt Point, Fife Harbour, where the tents were pitched and the provisions left by the ship found quite safe. 8.0. Discharged

a rocket to point out position to the other sledges. Distance 10 miles. Wind

north-westerly. Temperature + 10°.

Sunday, 26th Sept. 1852.—Every prospect of a fine day, people busily employed preparing depôts. 9.30. The other sledges arrived, having camped the previous evening on the floe. At 10.30 started for Cape Hearne, leaving a small depôt of bread, meat, rum, &c. to await our return. Mr. Hamilton soon followed with his depôt, and I observed Messrs. Mecham and Nares take the road towards N.E. hill. On the same day of the month and week Sir Edward Parry entered the place we are now leaving, a not a little curious coincidence. Off Cape Hearne a range of hummocks extended a long way to seaward and offered considerable impediment to our advance, but at 4.30 when we camped, only a short distance remained to be overcome. A large herd of musk oxen were seen on Point Hearne. Distance accomplished seven miles. Wind N.E. Temperature+16°.

Monday, 27th Sept. 1852.—Fine day, light northerly wind. At 7.0 the sledges were packed and soon cleared the remainder of the hummocks; the sail was then set, and with the advantage of an old floe we travelled quickly across a deep and broad bay. The open water was plainly visible about a mile distant, quite free from ice. At noon the old floe was passed; the road now lay over a very recent one, but the rapid progress of the sledges, driven quickly before the breeze, which had now increased to nearly a gale, greatly diminished any danger there might have been: the mast however, suddenly carried away, and compelled us to resort to the drag ropes again, and make as fast as possible for the land, which the drift had long entirely obscured from view. At 4.30 it was gained, but proved so low, that we travelled over it some distance, before the difference could be detected. 5. Camped, and with some difficulty succeeded in pitching the tent; supper, however, was not ready until nearly 10 o'clock. Distance 14 miles. Temperature + 10°. Northerly gale and drift.

14 miles. Temperature + 10°. Northerly gale and drift.

Tuesday, 28th September 1852.—Still blowing hard, all hands confined to the tent; this was of the less importance, as it enabled two men who had been very unwell to recruit their strength. In the afternoon the weather began to clear, and discovered the open sea less than \(\frac{1}{2} \) a mile distant it was too late, however, to start, but the tent was rebanked, and the people employed placing a cask of bread "en cache." Night calm and beautiful.

Temperature + 11°.

Wednesday, 29th September.—Daylight brought with it a sharp easterly wind with some drift, but not sufficient to detain us. At 8.0. started; the road proved very bad, for the tide, having overflowed the small portion of floe adhering to the land, converted the snow into sludge, through which the men sunk at every step, and had it not been for the favourable breeze, which enabled us to set sail, they could hardly have moved the sledge. At noon stopped to lunch near the commencement of a young floe, which seemed better travelling, and proved so, although not many inches in thickness; the sledges moved quickly however, and thus lessened the danger. At 4.0. Lieut. Hamilton, who was some distance in advance, was observed returning quickly towards us. Upon meeting, I was much grieved to hear that his sledge had broken through a weak place, but still floated. All hands at once proceeded to the rescue, and fortunately succeeded in extricating it; everything was-wet, and the larger portion of the provisions damaged; it therefore became necessary to consider the best course to adopt. once advised Mr. Hamilton to return to the ship, as the health of his men would probably be seriously injured, and then the spring party would be destroyed; however, the men themselves voluntarily came forward and expressed their wish to go on and place the depôt as far in advance as possible; Mr. Hamilton therefore determined to proceed. 5.0. Camped. Contributions of dry things were made for the sufferers, and we Wind N.E. Temperature biscuit supplied to replace that damaged.

Thursday, 30th Sept.—At 7.0. started. One of the men very unwell. The same sludgy snow as yesterday, and sometimes so bad that it became necessary to resort to standing pulls. At noon, however, a breeze freshened up from the N.E., and sail having been set, we were enabled to make much

III.

Journal of Lieutenant Bedford Pim.

> seen. N.E.

Temperature + 8°.

better progress. To seaward of the hummocks there was much less water than yesterday, young ice having formed during the calm; the N.E. wind however soon destroyed it, and also our hopes of having a decent floe to travel upon. At 2.30 camped, to allow Mr. Hamilton to overtake us. Shortly after three he joined and camped close to.

The low flat land, along which we have been coasting since leaving Cape Hearne, has now changed into a more elevated country. The hills then seen in the far distance now approach the shore, and 10 or 12 miles to the westward run into the sea, forming a headland which, from Captain Parry's description, I imagine to be Cape Providence. The vegetation here is abundant, and the numerous footmarks prove it a favourite pasture ground. Distance accomplished six miles. Calm during the forenoon, then N.E.-ly. Temperature + 19°.

Friday, 1st Oct. 1852.—At 8 packed the sledges and started. Day fine with a fair wind. A harder road and the assistance of the sail enabled the sledges for some time to travel quicker than yesterday, but the hummocks as we advanced gradually neared the beach, and soon actually rested upon it, thus leaving no space to travel upon: it therefore became necessary to proceed over the land, which, but lightly covered with snow, proved even worse than the sledge. Mr. Hamilton and I ascended the hills in the hope of seeing Banks Land but could not distinguish even the loom of it; the open water, washing the very base of Cape Providence, was plainly visible, extending many miles off shore as far as the old floe, only just thrown up to view by the mirage. I should judge the extent of water to be at least 15 miles. Innumerable tracks of hare were seen during the walk, in one place the snow was worn into a perfect highway; none of the animals were

At 4 camped, having accomplished eight or nine miles. Wind, light

Saturday, 2d Oct. 1852.—At 7. 0 started for Cape Providence, distant four miles. Mr. Hamilton having determined to return made a cache of his provisions, and commenced his journey back to the ship. After travelling about half a mile over bay ice, the road proved so difficult that it became necessary to employ the united strength of both crews to get one sledge along. At last by great exertion and labour Cape Providence was reached, where a complete stop was put to all further progress: the cliffs, rising rugged and perpendicular to the height of 500 or 600 feet, were joined at their base by high, peaked and glassy hummocks which, abutting into the sea, left no space even for a man to travel upon. I therefore directed the depôts to be taken off and placed en cache close to some large stone, under the bluff of the Cape, and in the meantime proceeded to the top of the cliffs, taking with me Michael Collins, the Captain of the sledge, but although aided by an excellent glass, nothing could be seen of Banks Land; a slight haze in the desired direction perhaps hid it from view. This haze, which had a dark appearance, no doubt gave indication of open water, and I believe there could not have been less than 20 miles of it. The season has been a wonderfully open one, and is not the less remarkable for the tardy approach of winter.

Exactly over the depót a small cairn was found covered with lichens and mosses, apparently an old one of Captain Parry's. Inside was a bottle, upon breaking which the leaf of an algebra book appeared; the most careful scrutiny, however, could not detect any writing upon it; the bottle (a small ale one) and cork looked quite new. I took possession of the leaf and cork, and placed instead a bottle and paper, containing a condensed account of the expedition, also the reason for placing a depôt at this place, and a request that the provisions might not be touched unless necessity compelled. The cairn was then considerably enlarged, and a staff with canvas flag placed upon top. There can be no difficulty, however, in distinguishing Cape Providence; it is the first headland coming from the eastward, and is moreover very remarkable for the curious appearance of its stratification, which resembles the ruins of some ancient building. I must not omit to mention the rapid current (1, 0 p.m.) running to the eastward, I should think 2½ or 3

miles per hour, and the seal sporting in the water.

LIST of Provisions "en cache" at Cape Providence

Names.	Mr. Pim.	M. De Bray.	Total.
Bacon	1bs. ozs. 108 0 225 0 108 0 156 0 3 4 6 Tins. 1 10 5 4 36 0 48 Gills.	1bs. 028. 110 0 80 0 136 0 140 0 6 8 5 Tins. 1 10 3 8 24 0 None. None.	1bs. ozs. 218 0 305 0 244 0 296 0 9 12 11 Tins. 3 4 8 12 60 0 48 Gills. 112 "

At 2.30 we commenced our return to the ship. The wind, which had blown from the N.E. during the forenoon, changed whilst securing the depôt to the westward, and blowing steadily enabled us to set the sail, and thus get over the difficult part of the road with ease. Five ptarmigan were seen, but were too shy to allow any one to approach within shot. At 4.0 our last evening's camp was passed, and at 5.0. pitched for the night about five miles from Cape Providence. Wind westerly. Temperature, +7°.

In performing the journey from Dealy Island to Cape Providence the sledges passed over at least 100 miles of ground; although from point to point the distance is only 72, yet the small quantity of ice met with made it necessary to follow the trendings of the land. The number of days on which we actually travelled was nine, making the mean rate per diem 11 miles, but it must be remembered how very much we were assisted by the favourable winds.

Sunday, 3rd October 1852.—At 7.30 made sail and started. 10.0. Passed our encampment of the 1st, and at 2.30. that of the 30th ultimo. The fall of the temperature (—5° during the night) had so hardened the sludge that, with the additional advantage of a fair wind, such rapid progress was made as to afford a considerable contrast to the outward-bound journey. At 4.0. camped; observed a large herd of musk oxen near the tent, and permitted Bidgood to go in pursuit, but he returned unsuccessful. To-day has been the finest we have experienced since leaving the ship. Distance 14'. Wind N.W-ly. Temperature zero.

Monday, 4th October 1852.—Wind still westerly. 7.0. Made sail and started, the young ice forming rapidly, and the sludge inside the hummocks quite hard. 10.0. Observed a large herd of musk oxen, probably the same seen last night; sent one sledge ahead and detained the other to carry any meat we might be fortunate enough to procure. Mons. De Bray, M. Collins, and myself went in pursuit. The herd numbered 25, and were divided into two parts, the first of which we approached and wounded a cow and calf, but not sufficiently to secure either; we then separated to continue the chase, and after some hard running I succeeded in bringing to bay a fine bull, wounded by my companion. While trying by loud shouts and violent gestures to drive him nearer the sledges, the animal made a desperate rush at me, and fortunate it was that I had taken the precaution to reload, as the second bullet only succeeded in stopping the infuriated animal when within five feet; even then it was necessary to fire three more balls into him before we could secure the prize, which we skinned, and loading ourselves with 50 or 60 pounds of the meat, returned to the sledge. March 1

Our encampment of the 29th ultimo was reached at 1.30, where the other sledge was overtaken. The men had opened the cache and secured the contents upon the sledge; they also gave me a note left by Mr. Hamilton, in which he informed me of the health of his crew, and that he had taken a few pounds of bread from the cask to make up his allowance. At 4.30 camped on the beach, made a fire of the staves of the cask, and enjoyed a stew of

Journal of Lieutenant Bedford Pim. musk oxen, which was pronounced excellent. Wind N.W.-ly. Temperature 7°. Distance about 12 miles.

Tuesday, 5th October 1852.—At 8.0 made sail and started, still favoured by a westerly wind. At 12.30 Cape Hearne was passed: shortly afterwards it became necessary to hand down the sail, as the course lay more to the northward. A great many musk oxen seen, generally close to the beach. A.M. 3.0. Depot Point, Fife Harbour, was gained, and just before we reached it Mr. Hamilton's sledge seen proceeding direct to Cape Bounty. The depót was quite safe except the bread, which was all gone, probably taken by Lieutenant Mecham; it was a disappointment, as but one day's allowance remains in the bag. Pitched the tents. One ptarmigan seen, but quite as shy as those at Cape Providence. Distance 10 or 12 miles. Temperature 48°. Wind N.W.

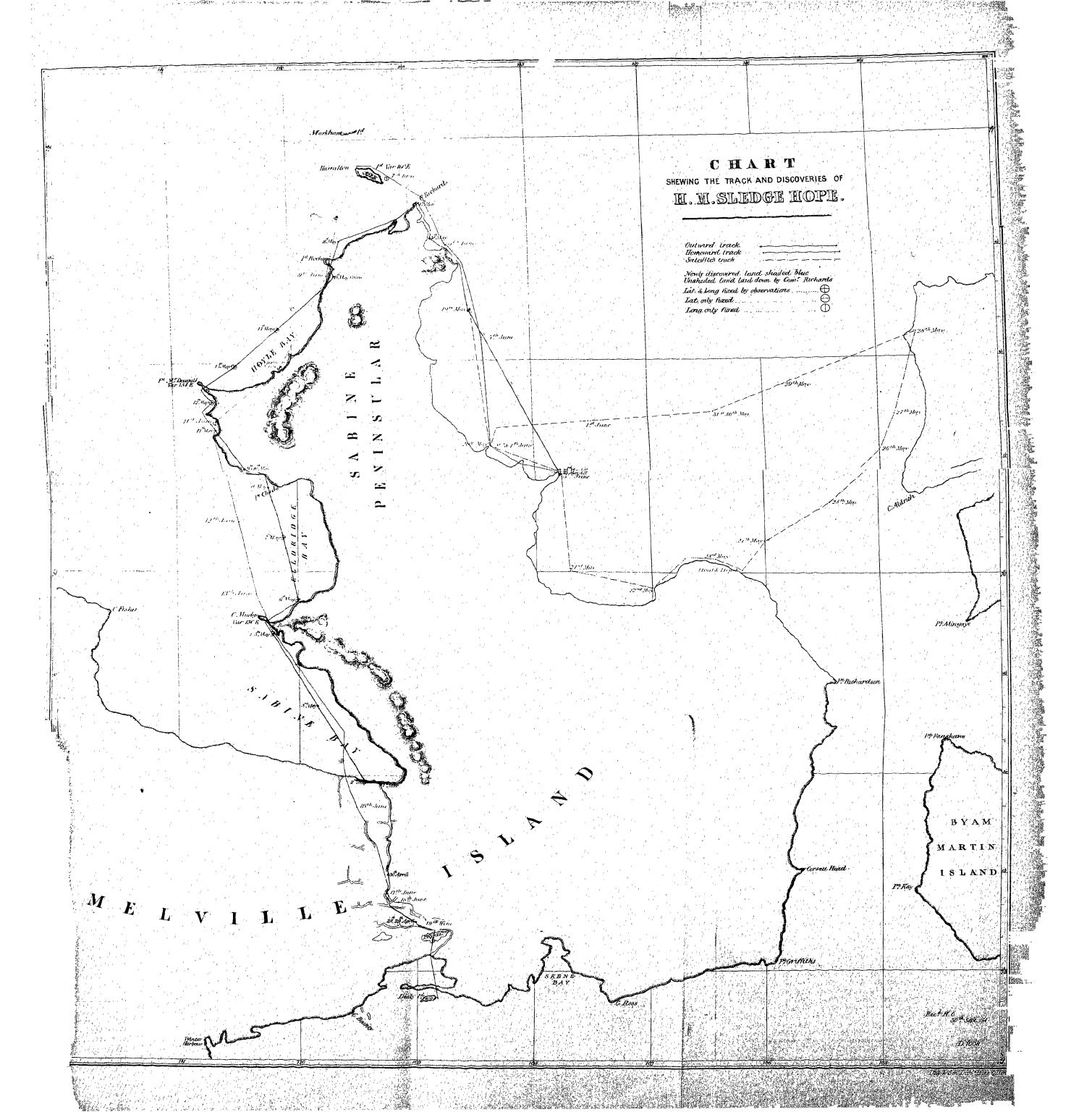
Wednesday, 6th October 1852 .- 7.30. Packed and started. Wind light but favourable; passed Cape Wakeham and the old floe. A new one lately formed now presented itself, but hove up in the most extraordinary manner; a gale of wind must have broken it into pieces, which, forced together, consolidated in the present irregular shape. However we launched upon it and found the work most laborious, but after several hours' toil reached the land at 6.0. P.M. and camped for the night, Cape Bounty about one mile distant. Wind north-westerly. Temperature +9°.

Thursday, 7th October 1852 .- Started at 7.30, coasting along the land inside the hummocks. Passed Cape Bounty, and at 10.0 arrived at the islands. but found that the floc on the other side over which we travelled before had been replaced by a very recent one, much broken up, and with water plainly visible in some parts. I determined however to cross it in the hope of reaching the ship, but the wind freshening from the northward with heavy drift, before we were half across, obliged me to make for the land, which was reached at 4.30 and the tents pitched; issued an extra tin of preserved meats in lieu of biscuit, none of which remained. Saw a herd of musk oxen near Cape Bounty while passing it in the morning. Wind N.W. Temperature +10 and 3°.

Friday, 8th October 1852 .-- 8.0. Started for Dealy Island; set the sail and hoisted the union jack. At noon we were met by the captain, doctor, and other officers, and most kindly welcomed. Mr. Hamilton had arrived the previous evening; his men, I was delighted to hear, apparently none the worse in their health. 2.15. Reached the ship after an absence of 17 days.

GENERAL REMARKS.

The great quantity of water met with during the late journey was remarkable, particularly about Cape Providence, where, as stated above, it extended nearly 20 miles off shore; at times the sea was covered with young ice, but the rapidity of the tides, assisted by the slightest wind, invariably destroyed it. I estimate the velocity of this current at least two and a half miles an hour, and it appeared to me to run much longer to the castward than the westward, whether ebb or flood I had no opportunity of determining. Several scal were observed sporting in the water, but of very diminutive size. The number of musk oxen seems to indicate that Melville Island is a favourite resort; they were always close to the beach, and probably exhausted the pasture before leaving, as we found the herds in nearly the same position after an interval of a week; they could be approached with ease, were not at all timid, and a hunter. with a little experience of their habits, could secure four or five before they effected their escape. One was shot about seven feet long and five feet in height; it was the only one I had seen sufficiently excited to act on the offensive; when killed, it proved in excellent condition, the contents of the stomach exemplifying the abundance of pasture, being completely distended with the products of mosses and lichens. No reindeer showed themselves, and only three hares, one raven, and 16 ptarmigan were seen; the two former and six of the latter were shot, the bares quite white and the ptarmigan rapidly losing their summer coat. These little additions to the ordinary diet contributed much to the comfort and health of the crew, of whom only one experienced any positive indisposition, if a slight



			•	
•				
	•			

diarrhœa which affected all is excepted. I must now revert to their conduct, which was throughout most admirable, evincing at all times energy and perseverance in the performance of the duty assigned; if an exception can be made in favour of any one, the captain of the sledge, M. Collins, I. Q. M., deserves it. His steadiness and experience, as well as perseverance in dragging the sledge (although suffering from the effects of a severe injury received on board the "Assistance" during the late expedition), afforded an excellent example to the rest of the men.

LIST OF THE MEN.

M. Collins, I.Q.M. J. West, C.M.T. John Gibson, C.C. Edward Bidgood, A.B. William Savage, A.B. Henry Richards, A.B. William Hannan, P.R.M.

ABSTRACT.

Number of days absent	-		-			-	17
Estimated number of miles	travelled	. ·		-	-	-	195
Mean rate per diem	-	-	-			-	11.5
Distance in a straight line	-	-		-		-	145
Mean temperature + 8°.							
Prevailing winds -	-		-		N	E. and	\mathbf{w}

BEDFORD C. T. Pm, Lieutenant, R. N.

No. 9.

N. E. Melville Island.—Journal of the Proceedings of Her Majesty's Sledge "HOPE," detached from H. M. Ship "Resolute," between the 4th and 17th April 1853, and the 27th April and 21st June 1853, under the command of RICHARD V. HAMILTON, Lieutenant.

Journal of the Proceedings of Her Majesty's Sledge "Hope," detached from H. M. Ship "Resolute," between 21st September and L'eutonant Vesey Hamilton. 7th October 1852, under the command of R. V. Hamilton, Lieutenant.

Journal of Lieutenant Bedford Pim.

ORDERS to Lieutenant R. V. Hamilton, H. M. S. "Resolute." By Henry Kellett, C.B., Captain of Her Majesty's Ship "Resolute."

DEEMING it of importance to search the coast of Banks Land east and west, and feeling that I shall be enabled to do so with the resources of the ship,

I have appointed you to the eastern part, and Lieutenant Pim to the western, with Mr. De Bray to assist you in advancing your depôt for an extended search in the spring.

Taking under your command the sledge "Hope," manned with seven

men, and provisioned and equipped for twenty-five days,

You will, as soon as you are in all respects ready, proceed in company with Lieutenant Pim to Winter Harbour, there pick up your depôt, and advance it as far as practicable towards Capes Providence or Hay, or the most eligible place for crossing the Strait next year.

You are not to cross the Strait this autumn.

You are aware of the rapid approach of winter, and the necessity there is for your considering how far you can with prudence proceed, bearing in mind that any casualty from exposure now would necessarily contract the number of points of search next spring.

You will keep a journal of your proceedings for my information, and

deposit printed papers on your journey.

You will aid Mr. De Bray with your experience in Arctic travelling, and watch narrowly that there is no misapprehension on the part of his crew with respect to his orders.

In the performance of this service I have full confidence in your former experience, your zeal and prudence, trusting that through the Providence of God you and your party may return in safety and health to your ship.

Given under my hand on board H. M. Ship "Resolute," in Winter

Quarters, Dealy Island, 21st September 1852.

(Signed) H. Kellett, Captain. Journal of Licutenant Vesey Hamilton. Lieutenant R. V. Hamilton to Captain Henry Kellett, C.B., H.M.S. "Resolute," Dealy Island.

Sir, H. M. S. "Resolute," Dealy Island, 23d October 1852.

I have the honour to forward a journal of my proceedings while in command of H. M. Sledge "Hope," from September 22d till October 7th. In reply to your question of the 16th regarding the practicability of crossing the strait and communicating with H. M. Ship "Investigator," supposing her to be still at the Bay of Mercy, I consider, from the large extent of water seen during my outward journey, and of which I have made a rough eye plan in my track-chart, that any attempt at crossing the strait this year would be perfectly useless, in fact it would be impossible. Mr. Nares's recent escape proves that the ice is not yet to be depended on.

I have, &c. R. Vesey Hamilton, Lieut. R.N.

JOURNAL of the Proceedings of H.M. Sledge "HOPE," from 22d September to 7th October.

Motto-AT SPES NON FRACTA.

Wednesday, 22d September 1852.—Captain Kellett addressed the travelling parties in a brief and appropriate speech, after which at 7. A.M. the following sledges departed amidst the hearty cheers of those who, much to their disappointment, were obliged to be left behind. Lieut. Mecham and Mr. Nares (mate) for Liddon's Gulf; Lieut. Pim, Mr. De Bray and myself for Capes Providence and Hay. At 7.30 the captain, having shaken hands with the officers, left us, with three hearty cheers from the men. Travelling very fair. 10. 30. Passed the N.E. Bluff. 12.30. Halted for lunch. 1. Proceeded. No traces of animals were seen by any of the officers who landed. 4.30. Encamped, having made an excellent day's work.

Thursday, 23d.—8.45. Started. Floe good. Saw 10 ptarmigan flying very high, probably on their way to the southward. 12. Passed C. Bounty. 12.30. Lunch, near a range of heavy hummocks mentioned by Capt.M'Clintock; between these and the land the ice smooth and young 10 inches thick close to the hummocks. 1. Made sail and proceeded. At 2 r.m. De Bray, while ascertaining the thickness of the ice, fell in. The sledges were immediately hauled in for the land ice. We found a long lane of water running close in shore, which compelled us "to take to" some very heavy land hummocks, and eventually to haul the sledges over the land, some of the heavier gear being carried on the cart. This was very laborious work. Encamped at 5 r.m. about ½, to the eastward of Cape Halse. Mecham and myself walked on about 3' to examine the ice; found it in many places only 2 inches thick. Pim shot six ptarmigan.

Friday, 24th.—7.30. Started, having previously placed the heavy gear on the cart, so as to enable the lightened sledges to cross the thin ice. We generally found where the land was good the ice was rough, and the contrary causing detentions, either the cart or sledges having to wait for the other. The wind freshened to a gale, causing a heavy snow-drift, and obliging us to keep a vigilant look-out on the faces of the men, many of whom were severely frost-bitten. 12.30. Halted for lunch. 1. Proceeded. Soon after, the wind and snow-drift increased so much, we could not see 50 yards ahead; lost sight of the sledges. To add to our troubles the cart upset, and carried away the frame-work, detaining us upwards of an hour re-lashing the gear. Finding we could make little progress in such weather, at 3. P.M. leaving orders to encamp, Mecham and myself walked on with two of Pim's men who had been with the cart. Found him encamped about 1½ miles ahead; the ice between us and him

7. Departure from ship.

Lunch, 12.30. Temperature +20. Wind, West 2 c.m Camped, 4-30. Distance walked, 15'. Made good, 9. Temperature 18+.

On march 8.45.

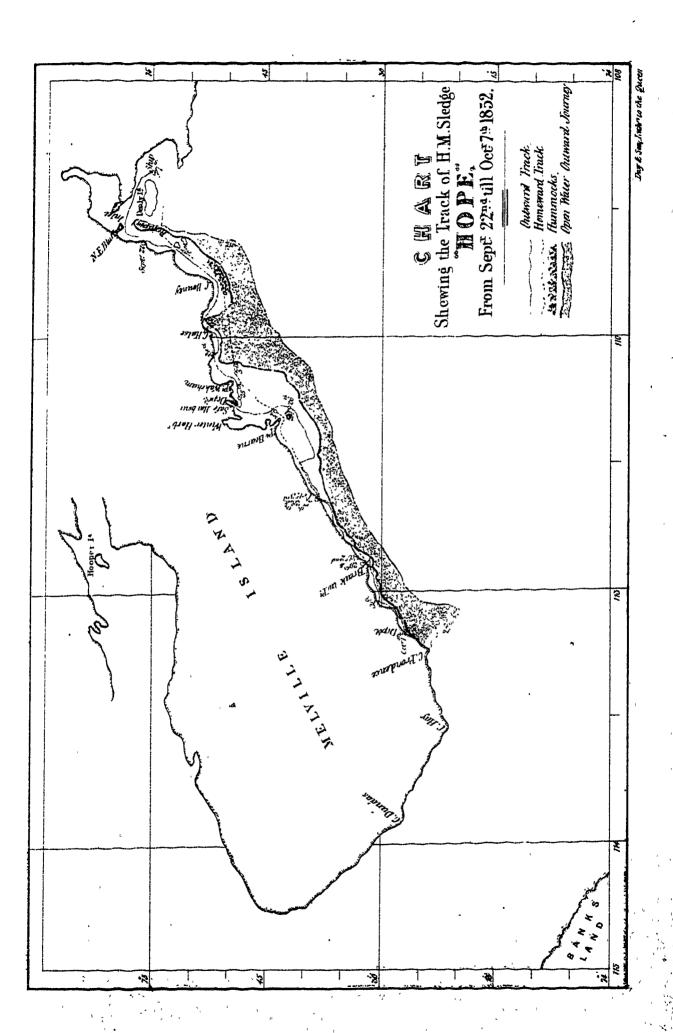
Lunch, 12,30. Temperature + 23. Wind, E.S.E. 1 c.m.


Camped, 5.80, Distance waiked, 10'. Made good, 8. Temperature 11 +. Wind E.S.E. 4 c.m.s. 7 p.m temp tent, 15 +.

On march 7.30. Temperature 7.8. Wind, N.N.W. 4 c.m.

12 30. Lunch. Temperature + 8. Wind, N.N.W. 7, 10. c.m.q. Heavy snow-drift.

Camped 3 pm. Distance walked, 6'. Made good, 3.





being quite safe for the sledges, although the water in some parts was Wind, N.N.W., 9 11 heq. within 50 yards of the shore. Owing to the violence of the wind we 6 p.m. were upwards of three hours pitching the tents.

Temp. tent, + 11.

一种 对产品等

Saturday, 25th.—During the night it blew a perfect hurricane I fully Temperature +12 expected to have had the tent blown down. About 11 it began to lull. Lunched, and at noon started the same as yesterday, the gale having blown nearly the whole of the land ice away. To the southward the sea was almost clear of ice. 1.30. Came to the land floe, loaded the 12. On march. sledges. At 4, accompanied by Tullet and Tilvey, went in pursuit of a herd of musk oxen; returned unsuccessful at 9 p.m. The chase having carried us beyond the bounds of prudence, we lost sight of the sledges; a rocket fortunately directed us to the tents, just as we had crossed three rows of heavy hummocks in a wild goose chase after the rising moon, which we mistook for a fire at the tents. Found the sledges had not been able to reach the depot, and had encamped at 7.30 about 2½ miles from it. 7.30. Camped. Pim and De Bray had reached it. Hoile strained his knee from falling good, 7. over a hummock.

Sunday, 26th.—8.20. Started. 10. Arrived at the depôt in Fife harbour; Temp. air +20°. commenced loading sledge, and filling up provisions to 25 days. 10.45. Pim
and De Bray started. Found on filling up bread that there was a deficiency. 10. Arrived at depôt.

I filled one white bag and a small daily allowance bag; these held at the Berot at Fife Harbour.

Bread 200 lbs.; I ought to have 96lbs., leaving me 26lbs. deficiency. I also

took 3 galls. 1 pt. of rum from the cask. The depôt, which I intend on Rum

Temp. air +20°.

1 tent +26°.

9.20. On march.
10. Arrived at depôt.

Bread 200 lbs.

Gis. Qts.

Spirit of wine 6 0
Rum

Temp. air +20°.

10. Arrived at depôt.

Bread 200 lbs.

Spirit of wine 6 0
Rum

Temp. air +20°.

10. Arrived at depôt.

Bread 200 lbs.

Spirit of wine 6 0
Rum

Temp. air +20°.

10. Arrived at depôt.

Spirit of wine 6 0
Rum

Temp. air +20°.

10. Arrived at depôt.

Bread 200 lbs.

Spirit of wine 6 0
Rum

Temp. air +20°.

10. Arrived at depôt.

Spirit of wine 6 0
Rum

Temp. air +20°.

10. Arrived at depôt.

Spirit of wine 6 0
Rum

Temp. air +20°.

10. Arrived at depôt.

Spirit of wine 6 0
Rum

Temp. air +20°.

10. Arrived at depôt.

Spirit of wine 6 0
Rum

Temp. air +20°.

10. Arrived at depôt.

Spirit of wine 6 0
Rum

Temp. air +20°.

Spirit of wine 6 0
Rum

Temp. air +20°.

Spirit of wine 6 0
Rum

Temp. air +20°.

Spirit of wine 6 0
Rum

Temp. air +20°.

Spirit of wine 6 0
Rum

Temp. air +20°.

Spirit of wine 6 0
Rum

Temp. air +20°.

Spirit of wine 6 0
Rum

Temp. air +20°.

Spirit of wine 6 0
Rum

Temp. air +20°.

Spirit of wine 6 0
Rum

Temp. air +20°.

Spirit of wine 6 0
Rum

Temp. air +20°.

Spirit of wine 6 0
Rum

Temp. air +20°.

Spirit of wine 6 0
Rum

Temp. air +20°.

Spirit of wine 6 0
Rum

Temp. air +20°.

Spirit of wine 6 0
Rum

Temp. air +20°.

Spirit of wine 6 0
Rum

Temp. air +20°.

Spirit of wine 6 0
Rum

Temp. air +20°.

Spirit of wine 6 0
Rum

Temp. air +20°.

Temp. air +20°.

Spirit of wine 6 0
Rum

Temp. air +20°.

Temp. ai my return to remove to Point Hearne if time will allow, consists of the articles named in the margin. Lunched. Noon, exchanged cheers with Preserved means solbs. Preserved means solbs. Proceeded. 3. Overtook Pim Noon, or march. and communicated with him about the deficiency of the bread; he said he Temperature - 20. Wind N.N.W. 2.c.m. had left 60lbs. behind. 5.30. Camped about 2, from Point Hearne. Accompanied by Silvey, went in pursuit of a herd of musk oxen; after an hour's walk succeeded in shooting a fine cow; the remainder of the herd, seven or eight in number, made off at a rapid pace; we took the Camped, 5.30. liver, heart, and about 20lbs. of meat. Whilst engaged in skinning the Distance from depôt. Walked 7. animal; a thick mist hid the tent from our view; we were obliged to Made good, 6'. strike off at random on the floe, and after wandering about, tumbling over hummocks for some time, we made up our minds to spend the night under a hummock. Just then we saw a light, bore up for it, found it had been hoisted at the tent some time before; the crew had been shooting to attract our attention, we had heard them once, but not hearing it repeated soon lost the direction while tumbling over hummocks. I never recollect suffering so much from thirst as on this and the preceding night. The narrow escape of these two nights has quite cured me of musk ox hunting after dark.

Monday, 17th.—The wind during the night freshened and temperature Temp. air + 10. lowered so much that our intended lodging would have been a cheerless one. Wind N. 6 c.m.s. 8.20. Made sail with a strong breeze on the quarter, steering (by guess) S.W. by S. My compass was useless, the wind getting in through the hole for the catch, causing it to spin round and round like a teetotum; in calm weather it was equally useless, never showing the same direction twice. The wind increased, causing so much drift that I soon lost sight of Pim. At 11.30 finding a large extent of open water very close to us, and the young ice only three inches thick, shortened sail and hauled up, N.W. (true.) 1.13. Lunched under the lee of a large hummock; proceeded at 1.30 under sail, following the trendings of the coast, as it was too thick to cross the ice; this greatly increased our distance. Wind increased so much as to endanger our pikes, Distance walked, 13'. Made good, 10. Wind worth, 7 10.c.m.q.s., very broad, pack about 3' distant. Hoile picked up about 4 lbs. of coal. heavy drift. Temperature, +10.

Tuesday, 28th.—Wind too violent to think of moving till 2 P.M., when it Detained by bad weather. lulled considerably. As it was still very thick and snowing heavily, I remained 9. a.m. encamped sending the men out to look for coal; the snow covering the men out to look for coal;

Wind north, 9 cm.q.s.

6. 50. On march,
Temperature + 18.
Wind, North 6 c.m.q.s.
1 15., Lunch,
Temperature + 19.
Wind, N.N.E. 6 c.m.q.s.

Sledge broke in.

Camped.
 Distance walked, 13'.
 Made good, 10.

Provisions spoilt:
Bread 126 lbs.
Tobacco 7.
Wet, but fit for useTen and sugar.

ground prevented our finding any, but very good turf was procured, which with the coal of yesterday made a very good fire. I have no doubt but that abundance of turf may be easily obtained between Winter Harbour and Cape Providence. 5 P.M. Observed Pim and De Bray encamped about 2' astern.

Weinesday, 29th.—6.50. Made sail, started; the late gale, in conjunction with spring tides and a heavy fall of snow, has made so much sludge (at times knee deep) that we frequently hauled the sledge over the land in preference to the ice. A raven flew round us and was considered a bad omen by the men, Hoile observing to me "that we were sure to meet with an accident," at which I laughed. 1.15. Halted for lunch; observed three herds of musk oxen, one of which contained 25 the other two about the same number between them. 1.35. Proceeded. At 4 P.M., while passing from an old floe to a young one, the soft snow preventing the junction being observed, the sledge broke in. To prevent it sinking, the pikes which fortunately were lashed together for the sail were thrust through the fore and after ends of the sledge, the ends of the pikes supporting it on the ice, which bent so much that near the edge we were standing ancle deep in water. Hoping to be able to draw the sledge out without unloading it I ran back to Pim and De Bray, who were about 3' astern, to warn them of the nature of the ice, and procure assistance; during my absence, finding the sledge sinking, the men cut the lashings and commenced unloading. In this work Hoile, Silvey, and Coglin were the leading men, standing up to their knees in water while passing the heavy cases off the sledge; they deserve great credit for this work from the imminent risk they ran of tumbling in and getting wet through, knowing at the same time that they had no dry clothes to shift in. Owing to the exertions of the crew only a case or two of preserved meats were lost. Pim's and De Bray's men assisted in landing our wet traps; as we were a mile from the shore, this occupied nearly two hours. Camped at 6 P.M. in company with Pim and De Bray; from their men we got all the clothes they could spare. Examined the gear; found the buffalo robe, haversacks containing all our spare clothing, and three blanket bags completely saturated the remaining bags were more or less wet. Fortunately our Mackintosh blanket robe was not wet; with this and De Bray's robe, which he very kindly lent, we passed the night very much better than could have been expected, considering the damp state of everything about us. A shepherd's plaid I had taken with me was very useful, being spread in the middle of the tent for those men who had no bags to sleep in, while those men whose bags were not so wet slept outside. I ordered an additional half glass of rum to be issued; this was to be drank in the hot tea before going to sleep. As a proof of its warming effects, I quote the words of Bacon, one of the men whose bag was unfit for sleeping in: "I never feels warm till I gets my rum and hot tea, and then I feels it to my very toes.

This extra issue I continued till my return to the ship.

Thursday, 30th.—8 A.M. Pim and De Bray departed for the westward, having supplied me with 30lbs. of bread. Immediately after breakfast, I surveyed the provisions and gear to ascertain if it would be practicable to continue my journey; Pim's advice, in which I partly concurred, was that I should return to the ship without delay. All our own bread and tobacco was saturated and unfit for use; the tea and sugar was also saturated, but we were obliged to use it, and found it very much better than could have been anticipated. On opening the depôt cases, I found nearly half the bread spoilt and part of the tea and tobacco. One depót case was filled with the good bread, five cases of chocolate, and seven cakes of stearine; the undamaged tea and tobacco I took for present use. The ice was then scraped off the buffalo robe; after this so heavy was it, that the eight of us could scarcely shake Finding matters so much better than I had expected, I determined to push on and endeavour to carry out my orders. I consider it due to my crew to state that this decision was mainly influenced by them; the zeal and spirit displayed by the men in unanimously declaring they would rather proceed than return, as well as their behaviour yesterday, cannot be too

Made a depót of our wet traps; and having repaired highly commended. 12.30. Started; found the land floe only 20 yards 12.30. On march broad in many places; the sledge was ankle deep; outside was a broad lane of water about 3' broad. 4. Observed Pim and De Bray camping. 5. Distance walked, 7' Encamped alongside them. Hoile, complaining of his sprained knee, Made good, 6.

Temperature + 5. damages, lunched. bandaged it up tightly, which gave him some relief.

Friday, October 1st.—Having last night spread our buffalo robe with the 7 am. hairy side downwards and the sail over it, found in the morning we were laying Temperature + 8. in a pool of water, which was scraped and shaken off; decided on having the Wind, N.E. 3 cm. hairy side up for the future. Silvey could not eat any breakfast; Bacon was wet through, and complained of being cramped: neither of these men 7.40. On march. had bags to sleep in. 7.40. Started; the sludge and unsafe appearance of the ice compelled us to haul the sledges over 2' of land. Observed Cape Providence about 7' off; the low land ceases about here, and is succeeded by a bold high land, with very little plain between it and the sca. 12.30. Lunched. 1. Proceeded; snow soft and deep. Pim and myself ascended 12.30. Lunch. about 400 feet above the sea, hoping to obtain a view of Banks Land; Pack about 8' or 9' off. the day was tolerably clear, but we did not see it. Numerous hare tracks, forming a complete highway three yards broad, in which the snow was completely trodden down, were seen ascending the hills in every direction, as if the hares were assembling in numbers either to pass the winter 4. Camped. together, or for the purpose of migrating. 4. Camped. Silvey and Made good 7'. Bacon have recovered; the men appear fagged with the day's work, which, Temperature + 7. although heavy, has been a short one.

Saturday, 2nd .- Turned out early and buried the depôt, consisting of the Depôt 4' east of Cape Proviarticles named in the margin; a staff, with a soup and boulli tin cut in the Potato case containing shape of a cross nailed to the top, was erected; a couple of hours were Bread 50lbs.

Occupied covering the depot with earth and snow. Cape Providence was Stearine 7 cakes.

Stearine 7 cakes. about 4' off. 7.30. Pim and De Bray proceeded to the westward. I should Primican, 4 cases, 160 lbs. have wished to have proceeded, but did not consider it advisable to risk the Preserved meats, 12 cases, 106 lbs. Preserved meats, 12 cases, 106 lb men's health in the present state of our sleeping gear; our bread also
(20lbs.) was not sufficient to enable us to return to the ship without 2 gale, 12 qts, 7.50. Proceeded. 7.50. On march.
Noon, passed our last night's encampment. 12.45. Lunched. 1.15. Pro-Calm. o.c.m.
conded-a light westerly wind enabled us to make sail. Found that part 12.45. Cannot. ceeded; a light westerly wind enabled us to make sail. Found that part 12.45. Lunch. of the floc over which we had passed two days previously had broken away, leaving a small space of water. 5.30. Encamped at "Break-in Point," Made walked, 16'. as it was called by the men. Found our wet traps and the provisions we Temperature +7. Wind, S.W., 3 o.g.m.s. had left had not been disturbed.

Sunday, 3rd.—Silvey complained of cold and damp. Bacon's trowsers 8.30. On march, were wet with the condensed vapour that fell from the upper robe. 8.30. Variable westerly airs. Started under sail, floe tolerably smooth: having clear weather we were able to make shorter cuts than on our outward journey. 1.20. lunched. 1.40. Proceeded; went in pursuit of three musk oxen, apparently old ones; could not get within rifle shot. These are the first I have seen that ran away before they were fired at: but as all the other herds had calves, I presume the defensive position taken by them was for the 5. Camped. Distance walked, 11'. purpose of affording protection to the calves. 5. Encamped on the Made good, 10. land; found a small quantity of coal. Temperature fell below zero for the first time.

Monday, 4th.—I found it very cold during the night; the men slept 7.15. On march. soundly and did not complain. 7.15. Started under sail; floe smooth. Winds, variable, from west-ward. 12.20. Lunched. 12.40. Proceeded. 2. Sent Hoile and Silvey to look 8. Took from Pim's depôt for the carcass of the musk ox shot eight days ago. Rounded Point 12. Lunch. Hearne and camped at 3.30. on the floe about 1' beyond it, to wait for Wind, W.S.W. 2. 5 c.q. the men, by which two hours fine fair wind was lost. They returned Camped, 3.30. Distance walked, 13'. at 4.30. unsuccessful; probably it had been eaten by the foxes or Made good, 11.

Temperature -2.
Wind, S.W. 5 c.m.q. very casily.

Tuesday, 5th.—8. Started. Floe very rough, consisting of rounded 8. On march. Temperature + 10. Wind, West, 4 c.m.s.

1.30 Lunch.
5. Camped.
Distance walked, 10°.
Made good, 84.

7. On march. Temperature +7. Wind, West, 3 c.m.

Lunch.
 Camped.
 Distance walked, 16'.
 Made good, 15.

7. On march

12. Lunch.

5.30. Arrived at ship. Distance walked, 13'. Made good, 94.

Good conduct of crew.

was soft and deep; after passing these the floe became better, enabling us to make sail. 1.30. Lunched; observed two sledges under sail about 5' off, apparently coming out of Winter Harbour. 2. Proceeded. 5. Encamped on the floe about $1\frac{1}{2}$ ' off Point Wakeham.

Wednesday, 6th.—7. Made sail and started. 9. Came to a floe of pressed up young ice; travelled over it direct for Cape Bounty. The pitching of the sledge over the hummocks carried our mast away; some of the men proposed the splint for a fish. This floe has probably been driven in by the easterly gales of last week; the whole of the space now occupied by it was open water on our outward journey, and the ice is too thick to have been formed since, being two feet thick in many places. Saw a herd of musk oxen, 14 in number, between Capes Bounty and Halse.

1. Lunched. 1.30. Proceeded. 2.30. Rounded Cape Bounty. 4.30. Encamped close to the northernmost of the two islands; ascended it to ascertain the state of the ice between us and the ship.

Thursday, 7th.—Expended our last lucifer, one of a box given me by De Bray after our sledge's immersion. 7. Started. Weather thick and misty, with a sharp N.W. wind in our faces, made the day's work anything but a pleasant one. A long lane of water running to the northward lengthened our route considerably; the whole of this ice appears to have been formed during our absence. Observed the ships at 11.30; sighted them at intervals through the mist during the march.

12. Lunched. 12.15. Proceeded.

5.30. Arrived on board the ship, all hands heartily glad of the change of quarters; some of the men for the last three nights having slept in their boots, in consequence of having no change of stockings, and the difficulty of getting the boots on in the morning.

To the providential fine weather we had after the sledge broke in must be attributed the good health and spirits of the men on their return; even a day's detention from had weather would have been severely felt.

In conclusion, I have now the pleasing duty of bringing before your notice Robert Hoile, Captain of the sledge (one of Dr. Bradford's crew in his 80-day journey) whose exertions for the common good and fertility of resource when anything went wrong could not be surpassed. William Silvey (quarter-master), and the remainder of the crew, I cannot speak too highly of.

R. Vesey Hamilton, Lieut. commanding party.

```
DEPOT OF PROVISIONS at FIFE HARBOUR.
                     For De Bray and myself.
                        I cask containing 90 lbs.
Bread, 200 lbs.
                                             85 ..
                       1 small potato case, 25 ,,
Spirit of wine,
                        1 lime juice jar containing 4 gals. 8 gls.
Spirit of wine, 6 \text{ gals. } 0 \text{ pts. } 0 \text{ gls.}
                        I stone jar
                                                         .. 24
                         I lime juice jar.
Rum, 4 gals, 12 gls,
                                                         .. 12
                             For anyself.
Penmican, 160 lbs.
                        4 cases, each containing
                                                            10 lbs.
Preserved meats,
                       20 cases.
  80 Ibs.
                 DEPÔT HEAT CAPE PROVIDENCE.
Bread, 50 lbs.
Stearine, 7 cakes
                        contained in one large potato case.
Chocolate, 5 cases
Penmican, 160 lbs. - 4 cases, each containing
                                                            10 lbs.
                                                            54 "
                   - 1 case, containing 1 ., ., .
Bacon, 106 lbs.
                                                            52 ,.
Preserved ments,
                    12 cases, each containing
                                                             ŀ "
  48 lbs.
                        1 stone bottle containing
                                                             1 gal. 2 gls.
Rum, 2 gals, 12 gls.
                                                             1 " 12 "
```

Journal of Lieutenant Vesey Hamilton

		Octw	ard Jou	rnev.	Homewalld Jouener.			NET.
Di		Dista	nce.	_		Distance.		
Date	·	Walked.	Made good.	Renarks.	Date.	Walked.	Made good.	Remarks.
Sept.	22 23 24 25 26 27 29 30	15 10 6 8½ 10 13 13	9 8 3 7 10 10	Departure. Going over land. Fair wind. Sledge broke through ice.	Going over land. Fair wind. " 4 " 5 " 6 Sledge broke " 7		13 10 11 8½ 15 9½ 67 67	Return com- menced. Arrival on board.
Tot		91	67	Cape Providence 4' off; deposit depôt.	Total - Average per day	170	8.4	

Remarks on Equipment.

I would recommend light canvas or duck as a substitute for the Mackintosh blanket robe. Mackintosh covering to the blankets; the texture being so close prevents the escape of the vapour, the blankets become saturated, freeze as hard as a deal board during the day, and at night thaw and drip on those underneath; mine increased in weight from 24 lbs. to 51 lbs. in 16 days solely from this cause.

Would I think be better without the brown holland; it was invariably Blanket bags. wringing wet in the morning, a considerable degree of force was required to separate one part from another before getting into them at night. It certainly answered admirably in keeping wind and drift out; part of the wet may be attributed to the dripping from the robe.

These were manufactured by Mr. Dale, Upper Thames Street, and were cooking apparatus. admirable in principle, but very deficient in workmanship; wherever solder could be substituted for rivetting or brazing, so as not to be perceived, it was done. The spout of the tea-kettle and the rim of the snow melter having fallen off was our first intimation that such was the case. De Bray's circular spirit lamp was rendered useless the first night in consequence of the heat melting the solder that connected the replenishing pipe with the lamp. Fortunately he had another spirit lamp; if he had been dependent on the other one alone, very much inconvenience would have been felt, and more than likely have rendered his return to the ship necessary.

This, as I have before mentioned, was perfectly useless. In addition to the compass. faults already noticed, with any wind the drift got in through the hole for the catch, and covered the surface of the card; the leather thong for the strap at the bottom of the case rendered levelling the compass, so as to allow the needle to traverse freely, a work of difficulty. Nor could any bearing taken with it be depended on to 5°.

The allowance, 121b., of stearine, or 12 pint of spirits of wine, per day, Fuel was not sufficient. I would recommend the allowance to be increased to 2lbs. of stearine, or 2 pints of spirits of wine, per day. The increased consumption I attribute to the kettles being of copper instead of tin, and stouter in every respect; they also hold rather more than 9 pints, instead of barely holding 8 pints, as on last cruise.

The clothing answered very well, except for the feet; the carpet boots Clothing. got wet through whenever we had any sludge to go through and became very heavy. If we had experienced any severe cold, we should have found them warm and comfortable. For the spring parties I think mocassins for the early part of the season, and canvas boots as it advances.

Increased Weight of Articles on return to Ship.

Article.	Weig	ht.	Remarks		
A dele	Before leaving. On return.		200 digitals		
Buffalo robe Haversacks, containing spare clothing Mackintosh robe Blanket bags	1bs. 25 7½ 25 6½	1be. 96 19 51	Had been completely saturated. Ditto ditto ditto From vapour and drift solely. Three of the driest weighed had been partly wet.		

Lieutenant R. V. HAMILTON to Captain Kellett, C.B.

ILM. Ship "Resolute," Winter Quarters,
Dealy Island, 20th July 1853.

I have the honour to enclose a journal of my proceedings while in charge of H.M. Sledge "Hope," employed in carrying out depôts for the use of the N.E. Melville or Sabine Island searching party, from the 4th to the 17th of April, on which day I returned to the ship; and from the 27th of April till my arrival on board at 7 A.M., 21st June, while proceeding to and returning from the rendezvous in latitude 76° 33′ N., longitude 104° 50′ W. The following is an abstract of my proceedings.

The data for laying down the newly discovered land from the cart to Cape Richards will be found in the journal, to which I must also refer for details. The rest of the land I travelled along is laid down from Captain Richards' rough chart.

You are aware of our proceedings till 10.30 a.m. of the 7th. Shortly after your departure the violence of the wind, against which we could make no progress, compelled us to encamp. We were detained till 8 a.m. of the 11th, when we again proceeded. During our detention the temperature in the day varied from -25' to -16', the wind continuing to blow steadily from the N.N.W. At 7.30 p.m. of the 12th, after a heavy day's work, we camped about 3' from the beach, and 3' from the cart.

The following morning Commander M'Clintock and Mr. De Bray parted company and proceeded to the westward. In compliance with your orders I then despatched Mr. Roche with H.M. Sledge "Beauty," to deposit eighteen days' provisions on the most conspicuous point he could find on Sabine Island, within five days' journey of the cart. He also had orders to erect a conspicuous mark near the depôt, and on his return leave directions for making it at the cart, for the use of the party about to proceed to the N.E., should it have left the ships before his return. I have much pleasure in recommending Mr. Roche to your most favourable notice. During our journey across the land he was constantly at the drag-rope, animating the men by his example, and owing to his exertions the "Beauty," with a weak crew, was enabled to keep up with the other sledges. His care and attention to the issue of provisions, fuel, &c., as well as to the health of his crew, is equally deserving of notice.

After depositing twelve days' provision under the cart, and leaving a record of my visit in the cylinder, I commenced my return at 1.30 p.m. of the 13th. Made rapid progress till noon of the 15th, when a south-easterly gale accompanied by a heavy snow storm and thick drift compelled me to encamp. During the night the wind shifted to the N.W., blowing as heavily as before: the temperature also fell considerably. Taking advantage of a temporary lull, I started at 3 p.m. of the 16th, but not being able to see 100 yards ahead, was compelled to camp at 7.30 p.m. The temperature at the time was -30, the lowest yet registered. We were all glad to take shelter inside the tent from the severity of the wind, the force of it at so low a temperature being felt through any quantity of clothes. The following morning was fine: we started at 8.30 a.m., and arrived on board at 7 p.m. of the 17th.

A.M. Surry (Cooper) had been useless at the drag rope for the last ve days. Being a very large man, and unused to the work, the protracted confinement to the tent, combined with the severity of the work, had debilitated him so much that frequently he could scarcely keep up with the The rest of the crew were in better health and condition than when they left the ship; their conduct has given me great satisfaction. The two herds of musk oxen seen before your departure from us were the only animals seen. Vegetation was rarely met with as we approached the northern shore.

In pursuance of your orders I again left the ship, April 27th, for the purpose of examining the N.E. coast of Melville Island, and proceeding to the rendezvous, accompanied by Mr. M'Dougal, in charge of H.M. Sledge "Erin," to assist me in crossing the land. Communicated at Polinya Lake with Mr. Roche returning from Cape Mudge, where he had deposited the provisions. Received from him the necessary directions for finding the At the Bamboo cairn we were detained 36 hours by a heavy gale from the N.N.W.

After this we had fine weather, and made rapid progress across the land. Camped within 2' of the cart on the beach, 2d May. The continuity of the land between the termination (on the chart) of Melville and Sabine Islands was ascertained. I was unable to obtain a set of sights. Having transferred the provisions from "Erin" and the cart to my sledge, I left the beach at 6 r.m. Mr. M'Dougal and his crew parted company at 9 P.M. on their return to the ship. I must here acknowledge my obligations to Mr. McDougal for his advice and assistance while crossing the land, as well as for his exertions at the drag rope. I also beg to recommend Mr. Ibbetts to your notice; having volunteered to take James Wilkie's place at the sledge, he displayed great zeal and alacrity in performing his share of the work. The crew of the "Erin" are also entitled to your favourable notice for their zeal and exertions.

I arrived at Cape Mudge May 4th. Obtained a tolerable set of sights for fixing its position. Left at I P.M. of the 5th, having completed my provisions to 45 days, leaving a depót of six days. My weights are now about 240 pounds per man, too heavy for making good progress, unless over a good floe. 200 pounds a man is quite sufficient for ordinary floes.

The land after Cape Mudge was very low and uninteresting. It was covered with snow three feet deep, which rendered it difficult to trace the exact coast line. I saw no signs of vegetation or animal life. A more uninteresting coast, or one so completely devoid of prominent objects till Cape Richards is passed, is rarely met with. The only pressure on any part of it was tidal, and from the appearance of the floe, I think it is very old, and rarely clears out. The prevailing winds are N.N.W., rendering it a lee shore. The surface of the floe was hillocky, honeycombed, and very unfavourable for travelling, as was also the weather, which was usually thick and misty. From the 13th of May to the 7th of June I had no opportunity of taking sights.

On the 15th May, while crossing the land near Point Roche, I saw a piece of drift timber standing upright on the summit of a low flat topped hill, about 300 yards from the sea, and 50 or 60 above its level. Thinking it might have been placed for a mark, I had a thorough search underneath it for documents, and also 10 feet true north. The vicinity was closely examined for signs of an encampment, but no traces were found either here or during the journey that could induce me to think any travelling parties had passed along this coast. From the appearance of the ice and trending of the land it is very unlikely that any ships have passed near the coast. No signs of any Esquimaux encampment were found.

On the 18th May in latitude 76° 44'N., longitude 108° 45' W., I communicated with Commander Richards, received the necessary instructions for finding Sir E. Belcher's despatches in latitude 76° 33'N., longitude 104° 50' W. Parted company, as he intended proceeding to Dealy Island. On the following evening, taking Hoile and Ross, the "Satellite," and nine days' provisions, I left the sledge to follow on to a point 25' distant, where they Journal of Lieutenant Vesey Hamilton. were to await my arrival. On the morning of the 21st I overtook Lieutenant Osborn, and proceeded in company to the rendezvous, where we arrived on the morning of the 28th May. I found Sir E. Belcher's despatches, delivered to Lieutenant Osborn the chart with which I had been supplied, and the journal of proceedings of H.M.S "Investigator," and commenced my return on the evening of the 28th. I am much indebted to Lieutenant Osborn for his kind assistance in repairing the "Satellite," also for supplying me with provision. I rejoined the sledge on the 3d of June, and commenced my return to the ship the same evening, deviating slightly from my outward route to examine Hamilton Island. The wind and weather was much the same as before (from N.W. and thick). Left Cape Mudge the morning of the 14th; the cart on the morning of the 16th. The work across the land for the first half was very good, after which, owing to the soft and muddy state of the land, it was very slow. On the morning of the 19th I sent Bombardier Ross, R.M.A., on to the ship with the despatches. On the following evening I left the sledge and gear about a mile and a half from Polinya Lake and walked to the ship, arriving on board 7 A.M. of the 21st June, all of us in excellent health. Two deer, a few hares and ptarmigan was all the game we procured.

In conclusion, I have much pleasure in expressing to you my satisfaction at the general good conduct and willing exertions of the men while under my orders. George Murray, Captain of the sledge, showed great care and attention to the issue of provisions, fuel, &c.; he deserves great credit for carrying out my orders during my protracted absence of 13 days most satisfactorily; also for keeping time very well, with nothing but the compass and a very rare glimpse of the sun. Hoile and Ross, the two men who accompanied me with the "Satellite," had by far the hardest work of the party. The motion of the "Satellite" in bad ice is a very jerking one, and

much worse than that of the big sledge.

Hoile had only returned from a 40 days' journey 10 days before leaving with me.

I have, &c.

R. Vesey Hamilton, Lieut. R.N.

ORDERS to Lieutenant R. V. Hamilton, H.M.S. "Resolute."

By Henry Kellett, Esq., C.B., Captain of Her Majesty's Ship "Resolute."

Circumstances not permitting me to take command in person of the party about to proceed for the search of the north-east coast of Melville or Sabine Island, I have great pleasure in being able to appoint ou to it, who have already manifested so much zeal in placing the depots for that purpose. You will therefore take command of H.M. Sledge "Hope," manned with seven men, and fully provisioned and equipped for this service, and under your orders the "Erin" with an officer and seven men, provisioned for 16 days.

When in all ways ready, you will proceed over the land to Hecla and Griper Bay; as the greater part of your difficulties will then be overcome, you will direct the officer in charge of the "Erin" to return to the ship immediately. From this point you will proceed across the bay, and follow the coast to the N.E.; should this lead you into Byam Martin Channel, you will cross it and still proceed easterly, so as to arrive at the rendezvous appointed by Sir Edward Belcher, in latitude 77° N., longitude 105° W. There you will not fail to deposit a record, giving all information you are in

possession of

As data for putting on paper the new coast you march along can be obtained without any delay for that purpose, you will not fail to obtain them. On your working chart you will daily, at the conclusion of your march, lay off your true course and estimated distance, sketching in the coast between, making notes as to the nature and character of the land passed; which, together with a journal of your proceedings, sketches, &c., you will transmit to me on your return. I will not hamper you with

further orders, you are so well aware of the object of your missionthe most extended and persevering search in this most important direction—being fully aware you will leave nothing unattempted to forward this service.

Journal of Lieutenant Vesey Hamilton.

Given under my hand on board H.M.S "Resolute," Winter Quarters, Dealy Island, 22nd April 1853.

(Signed) HENRY KELLETT, Captain.

Memoranda.

Working chart to be on the same scale and projection I have issued. Record to be deposited in conspicuous places; one in the cairn, and one true north from it

Points and headlands to be removed, and notation of angles as shown in

Log of proceedings to have noted in the margin for each 24 hours, the following data:

Course steered.

Estimated distance marched.

Encamped for rest

hours.

Lunch.

Securing depôt.

Marching

hours.

Temperature. State of ice.

Winds.

JOURNAL of the PROCEEDINGS of H.M. Sledge "HOPE," from 27th April till 21st June 1853.

Wednesday, 27th April 1853.

1.30. P.M. Started, accompanied by Mr. M'Dougal in command of H.M. Sledge "Erin," to assist us in crossing the land. Three hearty cheers was our last salutation from the ships. Notwithstanding a strong N.N.W. wind we made good progress, the late gale having While crossing the inlet several ptarmigan passed hardened the snow. us; these are the first that have yet been seen. After a heavy drag wind N.N.W. 4. 6. b.e.q. up the bill, we reached Polinya Lake at 7.30, when we camped, having made good about 8' N. by W. (true.)

Marching 6 hours.

Thursday, 28th April.

2 A.M. Started. Proceeded across the lake, on the north side of which I met H.M.S. "Beauty" returning from Cape Mudge, where Mr. Roche informed me he had deposited the provisions. He also gave me a rough sketch of the land, with directions for finding the depôt; these I afterwards found were very correct. A shoulder of musk ox which he had on his sledge was a very acceptable present. Double banked We were frequently the sledges, and took them up the hill in two trips. obliged to double bank while proceeding up Cairn ravine, from the number of patches of gravel which it was impossible to avoid. The drag up the hill was very heavy; we reached the cairn at 8 A.M. and camped. Most of us Encamped, 10½.
frost-bitten about the face, from dragging against a strong breeze with a Dist. walked, 13.
low temperature.

Soon after camping the wind freshened to a gale, rendering it impossible Wind N.N.W. 5. 7. be.q.z.
to make any headway on the story ground that from make any headway on the story ground that from make any headway on the story ground that

to make any headway on the stony ground that, from previous experience, I knew was before us.

Noon.

Wind N.N.W. 7. 10. b.c.q.z.

Friday, 29th April.

Towards evening the wind lulled, enabling us to start at 8 P.M. Procceding across a bleak plain N.N.W. (T.), at midnight arrived at the south Wind N.N.W. 7. 10. b.c.q. Detained by bad weather. 24 h. side of a steep ravine.

Noon.

Saturday, 30th April.

Here we had to lower each sledge separately down a steep incline, about 150 feet high. Proceeded a short distance in an easterly direction, and then turned up a steep ravine trending N. by W. (T.); in this we camped at 2 A.M., having made good N. by W. 5'. In this ravine we procured 4 K 4

2 A.M. Wind calm b.c.

Noon. Calm o.b.c. Hours marching, 10. Eucmp. 14. Course N. 7 W. Dist. 10'.

2 a.u Calm 0.bc.

Noon.
S.Easterly, 1, o.m.s.
Hours murching, 10,
Enemp. 14.
Course, M.G., North.
Distance, 14.

Noon. Wind S.E. 3. o.m.s. Hours marching, 9. Enemp., 15. Dist, walked, 10.

6 P.M. Temp. 0°. Wind S.S.E. 2. o m.

Midnight Temp. -2° . Calm o.b.c.

10 A.M. Temp. +16. Wind S.S.E. 3 b.c.

Noon.
Hours marching, 10.
Encorp. 14.
Course, M.G. N.N.W. J. W.
Dist. 124'.

Temp. 16-. Wind calm. o.b e. S or 10 lbs. of coal, and with a little trouble much more might have been easily obtained.

Started at 7 A.M. After leaving the ravine entered another undulating plain, across which we steered N.N.W. (T.) for a couple of hours, when we entered a ravine, the main branch of which at this place ran in a N.N.E., S.S.W. (T.) direction. Camped at 11 A.M.

Obtained a good meridian altitude, which gives the latitude 75° 14½′ N. Started at 8.30. P.M., made an excellent march down this ravine, in which the snow was in good travelling condition.

Sunday, 1st May.

Camped at 2 a.M. M.G.N. by E. 7'.

While tea was preparing I walked ahead for some distance, and was much gratified by finding a continuation of this ravine trending in nearly the same direction. Blue hills were also seen to the castward, which I take for the hills on Sabine Land.

Started at 6.30 a.m. Proceeded over a slight ascent, then entered the ravine previously seen. As the snow in this ravine was hard and smooth, and we had the advantage of a slight descent, our progress was as rapid as I could desire. From the summit of the neighbouring hills I saw the floe in Sabine Bay, and the hills on the opposite side of it.

At 11 a.m. I found our progress down the ravine was stopped by a perpendicular snow bank, 30 feet high, extending completely across the ravine. Camped about a mile from the beach, M.G. North 7'.

8 P.M. proceeded. Ascended a steep hill to avoid the snow bank. The fine weather with which we have been favoured for the last two days has changed to thick misty weather and a heavy fall of snow. Built a small cairn about ½' from the beach, as a mark for making the ravine when returning.

Monday, 2d May.

Steered along the beach till I a.m., when I saw the cart looming through the mist about 2' distant. Pitched the tents; and leaving the cooks behind to prepare a good stew of musk ox, with the rest of the crews proceeded to the cart for the provisions that had been previously left there. A depôt of six days was left to carry us over the land on our return. Reached the tents at 5 a.m., having walked about 10' since starting, although we have only made good four.

I was much disappointed at not being able to obtain a good set of sights here. Transferred the depôt from the "Erin" to the "Hope," and repacked the sledge.

Started at 6 P.M accompanied by Mr. M'Dougal and the crew of the "Erin." Steered for the extreme point of land to the northward (south). (C.) Five deer crossed the floe, proceeding to the eastward. As they passed within 500 yards of the sledge M'Dougal and myself tried to get a shot at them, but without success. 9 P.M. Exchanged three cheers with the "Erins," who then parted company on their return to the ship.

Resumed our now solitary course till 11.45, when we camped.

Extreme point of land to northward south (C.), made good. N.N.W. ½ W. (T.) 7'.

Tuesday, 3d May.

5.30 A.M. Started; snow soft and crusty. Steered south. (C.) Passed Roche's sledge track on his outward journey. Camped 9.45 A.M. M. G. N.N.W. ½ W. 5½'. Extreme point near Cape Mudge S. ½ W. 7 P.M. Started; snow soft and crusty. Soon afterwards observed the depôt on a hillock, near the termination of a low spit. I easily recognized it from Roche's sketch and description; his distance, however, is overrated.

Wednesday, 4th May.

Camped at 0.30 A.M. M. G. N.N.W. ½ W. 6½'. We were all so cold in our bags that we were heartily glad to start at 5.30 A.M. I saw a ptarmigan flying to the castward; also several lemming tracks 5' or 6' off shore.

Camped at 10.10 A.M., close to the depôt. M.G. N.N.W. & W. 61/.

M. A. O

60° 2′30″ Indifferent. 3.30 р.м. Sights for time and variation. h. m. s. 62° 20′ 00" O Hummock. $48 \stackrel{\bigodot}{4} 40$ 10 39 20 40 20 47 56 50 41 10 51 30 O Hummock 63 20 00

Temp. + 16°. Wind S.S.E. 3 b.c. Noon. Hours marching, 10h. 10m.

La Partie Continue de Carille Land Receive de

Enemp. 13h. 50m. Course, M.G. N.N.W. ½ W. Distance, M.G. 13.

Result of sights.

- 75° 50′ 55″ W - 110° 12′ 15″ W. - 153° E. Lat. -Long. -Var. -

Position of Cape Mudge.

- 4 56 50 00 △ Hummock toLow point △ Low point to depôt hillock - 114 50 00 Compass bearing hummock, N. 25 E.

As these sights were not as good as I could desire I waited another day, hoping to obtain a better set.

The Cape Mudge of Parry is a hill rising abruptly from a low plain which extends to the beach—a distance of $\frac{1}{2}$ or $\frac{3}{4}$. The real termination is a long low spit running out about 4' from the hill.

No traces of any animals were seen, and but little vegetation. ptarmigan were shot by two of the men.

Thursday, 5th May.

The day unfortunately turned out dark and gloomy, and I was unable to obtain sights. Employed the people in removing the tins from the penmican, Waited 24 hours for sights. bacon, &c. Buried a depôt of six days' provisions; also left our boots, spare clothing, and everything that we could spare, so as to lighten our load as much as possible. I have now 45 days' provisions on the sledge; this, with the assistance of game, will easily last 50 days. The weight per man is about 245lbs.

The weather was too thick to see more than $\frac{1}{3}$ in any direction. Steered south (C.) till 4.30 along a low spit, where the weather clearing a little enables me to see that, by crossing it, I would shorten my distance.

Steered S.W. by W. (C.) for a hill or headland I had momentarily seen on that bearing.

The snow was soft and very deep, and with the increased weight on the sledge our progress was very slow. Camped at 6.30 p.m. M.G. N.N.W. W. (T.) 2'; N.N.E. 2½'. Bearing of low point ahead, W. by N. (C.)

6.3 (F .a. Temp. + 1°. Wind N.E. 1 b.c.

1.30 A.M.

Noon.

Friday, 6th May.

1.30 A.M. Started; steered west (C.) along very low land, rising gradually Temp. to a height of 80 or 100 feet, about 1' or 13' inland. Camped 6 A.M. Wind N.E. 3 o.m. M.G. N. E. by E. \(\frac{1}{2}\) E. 4'.

Distance walked was 9 miles. Obtained a very good M. A.

Index error + 15"	м. л. О 61° 0′ 20″				
lo Low Point	49	OO	00		
10 34 34 35 49 36 20	49		50 00 50		
O Low Point	49	40	00		

Low Point bearing N. 39 E. (C.)

6.0 A.M. Temp. + 1. Wind N.E. 1 b.c.m. Noon. Hours marching, 10. Enemp. 14. Course, M.G. N.E. b. N.

Result of sights. - 75° 55′ 53″ N. - 110° 00′ 00″ W. - 154° E. Lat. -Long. -

Good sights.

Started 4.30 P.M. Steered for a low point to the northward S.W. by N. (C.) Walked to the land, which was a low flat plain, covered with snow too deep to discern any trace of vegetation. One or two uncovered patches consisted The floe we have been travelling over of a mixture of sand and fine gravel. since leaving Cape Mudge is old and honeycombed, and covered with a hard crust of snow three or four inches deep, which frequently breaks with the weight of the sledge, burying it up the bearer, and as one runner only generally breaks in, we are obliged to send two hands to lift the runner

Journal of Lieutenant Vesey Hamilton.

Temp. 9°. Calm o.b.c.

6.30 A.V. Temp. + 10°. Wind N.N.W. 1 b.c.

Distance, 94.

- 76° 4′ 55″ N. - 110° 7′ 00″ W. - 150°. E. Long. -Var.

bodily, while the other men, with a "one, two, three-haul," drag the sledge This not only adds greatly to the labour, but greatly impedes our The sastrugæ or snow wreaths, which are here high and at right angles to our course, also delay us considerably, from the circuitous route

we are obliged to take to avoid the heavier ridges. Camped at 10 P.M. M.G.N. by W. (T.) 53'.

Saturday, 7th May.

Started 2.30 A.M. Sastrugæ, hillocks of ice, and the snow-pits, being more frequent than usual, I camped at 6.30., half an hour earlier than usual, M.G.N. by W. 4'. Extreme point to northward S.S.W. (C.) Cape Mudge Bluff N.E. by N. 8.30 A.M. Obtained sights for time and variation.

h. m. s.	•	0	<u>~</u> ;=	"		
⊙ point		106	10	00		
3 58 00		51	40	10		
58 40			4.5	00		
59 23			48	40		
⊙ point.		107	10	00 C.	Bg. S.	4 S.W.

Took sights for short Int. double altitude, being too late for meridian altitude.

Steered for a low point S. by W. J. W. (C.) Started 5.30 P.M. We are about 3' off the shore, from which a low, flat plain extends inland about 4' or 5' to a flat-topped range of hills 200 or 250 feet high.

Camped at 11. P.M. M.G.N. by W. 3 W. 43'. Low point ahead S. 20 W. (C.) Bluff near Cape Mudge N. 25 E.

Sunday, 8th May.

4 A.M. Started. Steered S. by W. (C.) Floe very heavy. Weather too thick to see more than 1' in any direction. Camped 8 AM. N. by W. 1 W. 3'. Started 4.50. P.M. Steered S. by W. till 8, when I arrived at the north point of the bay, which, at the request of Mr. M'Dougal, I named Eldridge Bay; the point I called after Captain Chads, C.B., under whom I had served in the "Excellent."

Camped 10.30 P.M. M.G.N. by W. 3 W. 4'.

Monday, 9th May.

3.30 A.M. started, steering south (C.) across a low, flat plain, which I thought was the termination of a point. An occasional patch of gravel was the only indication of land, otherwise I should have thought I was on the floe till 7. A.M., when, finding I was ascending a hill, and the mist and drift preventing any view of the surrounding land, I camped, hoping for a change of weather before starting again. The wind freshened to a heavy gale soon after camping. M.G.N.N.W. ½ W. 2½.

Too much drift and snow to attempt getting under weigh.

Tuesday, 10th May.

Towards evening the wind lulled. Dug the sledges out of the drift, in which they were completely buried. Started 7.45 P.M. S. $\frac{1}{2}$ E. (C.) across a low plain, which was not easily distinguished from the floe.

Wednesday, 11th May.

Camped 1.30 A.M. M.G.N.W. by N. 41'. Started 5.45 A.M. A beautiful sky overhead gave promise of a fine day, but, as is frequently the case in this country, a thick mist round the horizon prevented anything more than ½' distant from being seen. Steered S. ½ E. (C.)

7.15 A.M. arrived at the floe, an occasional hummock being the only indication that such was the case. The breeze again freshening up against us, I camped at 10.15 A.M. M.G.N.W. by N. 3'.

Noon. Hours marching, 91. Enemp. 144. Course, M.G. N. b. W.

Result of sights.

5.30 P.M. Temp. -2°. Wind N.W. 1 b.c.

11 P.M. Temp. -5°. Wind W.N.W. 1 o.m.

Temp. - 1. 8 a.m. Temp. + 16. Calm, o.m.

Noon. ours marching, 91. Enemp. 14½. Course, M.G. N. b. W. & W. Distance, 74.

11 P.M. Temp. + 10. Wind, West. 2. 5. o. m.q.

3 A.M. Temp. + 5. Wind, W.N.W. 2. 5. o.m.q.

Noon. Hours marching, 9.10. Enemp. 14.50. Course, M.G. N.N.W. 1 W. Distance, 7'.

Temp. +15. Wind W.N.W. 8.10 o.m.q s.

Noon. Detained by bad weather 24h.

2 A.M. Temp. zero. Wind, N.N.W. 5 o.m.q.

10.30 A.M. Temp. + 12. Wind, N.N.W. 7.8. b.c.m.q. The gale lulling towards evening, I started at 10.4.7 F.M. Mours marching 101. strong breeze. Fortunately, the temperature was high, but we were all Enemp. 134. severely frost-bitten about the face. I did not think the wind so late in Distance, 74. Temp. +20°.

The land was occasionally seen. Apparently, our course is parallel to it. Wind, N.N.W. 7.10 b.c.q.

Thursday, 12th May.

Camped 3.45 A.M. M.G. N.W. by N. 4'. Saw the land trending in a W.S.W. (C.) direction for about 1'.

Started 8.30 A.M. Weather thick, as usual. Steered W. by S. ½ S. (C.) along very low land. Camped 11.30. M G. N.E. 2½'.

Obtained a fair meridian altitude.

 63° 12' 30". Index error + 30".

When the weather cleared up I found myself in the bottom of a small bay, my last march having done more harm than good, by taking me out Wind, N.N.W. 3 b.c. of the road. Started at 9 P.M. Steered S & W. (C.) along low land. This I found was a long low spit about \frac{1}{2}' broad. Observed high land to the N.E., bearing W. \frac{1}{2} S., apparently 12' or 15' off. Crossed the spit, reaching the floe on the east side at 11 P.M. Steered W. by S. (C.)

The land is very much distorted by mirage. A meridian altitude of the sun at midnight did not give a satisfactory latitude, placing me 3' south of my noon sight. The horizon was thrown up by refraction; and as the altitude was only 4°, it was impossible to compute the refraction correctly.

Friday, 13th May.

The fine weather we have had this march renders it much less fatiguing 3 A.M. Tel. P. 27 Tel. P. +5°. than usual. Camped at 2.45 A.M., M.G. N.W. by N. 1', N.E. 3 E. 3'. Tello. +5° Started 7 A.M.; steered S. b. W. (C.) about 3° off very low land, the Started 7 A.M.; steered S. b. w. (C.) about 3 on very low law, sastrugæ being at right angles to our course renders it rather circuitous.

Camped 11.45 A.M., M.G. N.E. ½ E. 3; took advantage of this fine Noon.

day to dry our wet clothes and robes, also to wash our hands, face Hours marching, 10. Enemp. 14.

Course, N.W. b. N. 1

Obtained york good sights.

M.A. <u>O</u> Index error +30" 63 3230 4.45 P.M. for Time and Variation.

0

h. m. 10 Hummock 127 55 11 50 21 25 00 51 40 18 30 52 40 10

O Hummock 128 △ Hummock to Peaked hill -△ Peaked hill to R. T. range of hills 30

L. T. -20 Entrance of land 50 45

Compass bearing, Peaked hill -- N. 54 W. Started 8.30 P.M.; steered W. b. S. 1 S. (C.); the floe was good at starting, but latterly was very bad, standing pulls being more frequent than

usual. Surrounding objects much distorted by mirage, the almost sure precursor of a gale.

Saturday, 14th May.

Camped 2.15 A.M., M.G. N.E. 5°; started 7.30 A.M. 8.30. Made Temp. + 12°. sail to a southerly breeze which fortunately sprang up in time to help us Calm, o.b.c. over the heaviest floe we have yet had. Steered W. b. S. & S.; camped Hours marching, 10. 11.45 A.M., M.G. N.E. 32; obtained a fair mer. alt.

> Index error + 30" 63 51 30

9 P.M. Started under sail, steered W.S.W. (C.), for apparent extreme of Temp. +12°. w land, which we reached on low land, which we reached on

11 P.M. Temp. +20°. Wind, N.N.W. 7 o.m.q. 4 A.M. Temp. + 10°. Wind, N.N.W. 5 b.m.q. Noon. Hours marching, 8. Encmp. 16. Course, N.W. b. N. 4'. N.E. 2\frac{1}{2}. Temp. +20°. Wind, N.W. 5 b.c.m.q. Lat. 76° 24′ 44″ N.

9 r.m.

Distance, 7. Temp. + 30°. Caim, b.c. Lat. 76° 29′ 32″ N. Long. 110° 28' 00' W Var. 154° E.

Encnip. 14. Course, M.G. N.E. Distance, 81. Temp. +20°. Wind south 4 b.c. Lat. 76° 34′ 39″ N.

Wind south, 4 b.c.m.

Sunday, 15th May.

4 AM. Temp. in sun + 10°. Wind S.S.E., 6 S b.c.q.z.

Noon.
Hours marching, 94.
Searching for documents, 2.
Enemp. 123.
Course, M.G. N.E. 54.
N. b. E. § E. 4.
Distance, 94.

5 A.M. Temp. + 14°. Wind S.W. 4 o.m.

9 30 A.M. Temp. + 20°. Calm, o.m.g.s.

Noon.
Hours marching. 8.
Burying depot, 2.
Enemp. 14.
Course, M.G. N. b. W. 1'.
N. b. E. 4 E. 54.
Distance, 64.

10 P.M. Temp. +147. Wind S.S.E., 3 o.m.g.

At 2.45 A.M. Camped on it at 3.45 A.M., M.G. N.E. & N. 6'. Started 7.30 A.M. under sail; steered S.W. across the land, hoping this was the termination of another low spit or point like Cape Mudge or Point M'Dougal. The drift was too thick to see more than ½' in any direction. Murray fell down in front of the sledge, which went over his foot, fortunately without doing any other injury than a slight bruise. At 10 a.m. I was astonished at seeing a small piece of drift wood, about 4 feet long, standing upright on the summit of a hill. Thinking it might have been placed there for a mark, although I was loth to lose so fine a breeze, I deemed it necessary to camp and have a thorough search for documents before proceeding any further. I dug a space large enough to contain an Edwards's potato case, and about 18 inches deep; the earth was then so hard that the pickaxe would not penetrate. I also dug 10 feet true north from the piece of wood without finding anything. vicinity was also closely examined for signs of an encampment, but neither here, nor in any part of the journey, were any traces found that could lead to the supposition that any parties had been on this coast; the appearance of the ice also leads me to the conclusion that no ships have passed near it. No signs of Esquimaux encampments were seen along the coast.

9.50 r.m. Buried six days' provisions, leaving the timber standing upright as a mark. The weather clearing up for a short time, I saw the floe about 200 yards off, the hill on which the depôt is buried being about

50 feet high. Started 11.50 p.m.: steered S. by W.

Monday, 16th May.

At 1 A.M. steered S.W. across a low point named Point Roche, after my assistant in laying out the depôts for this route. Built a small cairn on the beach, as a mark for finding the depôt on my return. Camped at 5.20 A.M. about 2' off shore. M.G. N. b. E. \(\frac{1}{2}\) E. 3'. Low Point ahead S.W. (C.)

9.30 a.m. Started, steered S.W. b. S. (C.) A considerable fall of snow during the night has made the dragging very heavy. The glare is so strong that Hoile is completely snow blind; several of the men partially so. Camped at 1.30 p.m. in consequence of the snow blindings; dropped wine of opium into the sufferers' eyes, and bathed the eyeballs with weak spirits and water, a remedy for snow-blindness I have generally found efficacious.

10. P.M. Started; steered west (C.) along very low land.

Tuesday, 17th May.

At 1 A.M. the weather cleared up. I saw a range of hills about 500 feet high running in a N.N.E. S.S.W. direction, apparently 5' or 6' off; they are the most conspicuous hills I have yet seen. I afterwards found that they were 12' or 14' distance. Our progress was tolerable till 3.30 A.M. when a few pools of water on the floe attracted my attention, and shortly after the leading men broke through an upper crust of hard snow, and were immersed up to their knees in water. As this was unpleasant, I went ahead to reconnoitre, and found a short distance ahead a crack about two feet wide extending for about a mile in a N.W. direction, and then turning sharp to the N.E.; the ice was so thin that I drove a bamboo through it easily. While waiting to find a road by which to extricate the sledge from this dilemma, a fine buck passed about 500 yards from us proceeding to the main land apparently from the southward to the northward. The floe in this spot appears to be of last year's formation, while from the absence of pressure and hillocky appearance of the ice we have hitherto travelled over, I should think it must be ice of several years' formation. To clear these cracks we were obliged to retrace our steps for some distance, and pursue our route inside the grounded hummocks, thereby increasing our distance considerably. 3.45. Lunched; 5.15. Proceeded. Discovered a harbour about two long and a mile in breadth, the floe in it was of last year's formation. In several places on the surface of the ice I was surprised by seeing a considerable quantity of sludge. While I was away from the sledge Murray saw a crack 12 feet wide and 100 yards in length close to the shore; as there was not a particle of ice on the surface of the water, this

crack must have opened quite recently. I named this harbour after Rear Admiral Murray; from the west point of it steered W. by S. ½ S.

Camped 8 A.M., on the land as the ice looked rather thin.

9.30 P.M. Started, ascended the hills, hoping to get a view to the westward; the misty weather baulked my expectations, and I was obliged to Hours marching, II-follow the trendings of the coast. I saw more vication that I have I have the I have the coast. follow the trendings of the coast; I saw more vegetation than I have yet Enemp. 121. seen on the north shore of this island. Soon after starting the snow NE 3. changed into a fine drizzling rain, a very unusual thing so early in the Distance, 11. changed into a nine drizzing rain, a vol, and saving Island at the 930 P.M. season; I afterwards found that they had had rain in Baring Island at the Temp. +24. Wind SSE 3 cm 4 same time. The land still continues low.

Temp. +14°. Wind S.S.E., 5 cm. Noon.

Wednesday, 18th May.

Finding the land trending N.N.E., and then N.E. (C.), almost the opposite direction to the one I wished to pursue, I camped at 0.15 A.M., Wind North, 4 on M.G., S. & E. 4' S. b. W. 2'. Soon after supper we were all astonished by hearing foot-steps approaching the tent; this proved to be Commander Meet Commander Richards. Richards and three men from his sledge. They had passed our sledge tracks about 3' off and followed them up; they had left the "Assistance" on the 10th April in Winter Quarters, Northumberland Sound, Lat. 76° 56' N. Long. 97° W. I returned with Captain Richards to his tent, and obtained from him a rough chart of his discoveries, with directions for making the rendezvous in lat. 76° 33" N., long. 105 W. He also informed me that Lieut. Osborn had left him that evening, and as he was going to examine a deep bay, I should probably overtake him at the boat depot, entrance of Byam Martin Channel. As he had seen heavy ice to seaward, he thought my best plan would be to steer from point to point till I reached the rendezvous. I parted company with Commander Richards at 10 A.M., he intending to proceed to the ship at Dealy Island. The weather was so warm that we were obliged to sleep outside our bags, for the first time Temp. 101. Temp. +29°.

Since I have been travelling. I overslept myself, and we did not start till Wind S.Easterly 3 om. 7.40 P.M. Steered for the only bluff headland we have yet seen, which we reached at 11.15. Left here a depôt for five days. Passed Commander Wind SE 5 oms Richards's depôt at midnight.

Noon. Hours marching, 5%.

Distance, 14.

Thursday, 19th May.

Lunched 1 A.M. Proceeded 1.20, following Osborn's track. The floe is old and hillocky with occasional good leads amongst it. Now that our weights are lighter we make very good progress. I am quite certain my veights were too much on leaving Cape Mudge, 200 or 210lbs. a man is Temp. +29°. Wind S.E. 6. 8 o.m.q. weights were too much on leaving Cape Minuge, 200 of 210105. a Minus wind S.E. 6. 8 o.m.q. quite sufficient. Camped 6.20 a.m. At 6 p.m. finding the weather was sufficiently fine to push on with the "Satellite," I set Hoile and Wilson to Moon. Hours marching, 10.20. Lunch, 0.20. Lunch, 0.20. Encamp. 13.20. Course, M.G. S.E. 5. S.E. 9. tent, 4 ft. high, 5 ft. broad, and about 9 ft. long.

Hoile and Ross were the two men I selected to accompany me, and taking nine days' provision, our sleeping bags, and a change of clothing Temp. 24°.

Wind S.E. 4 o.m.s. for the feet, we started at 10.30 P.M., having about 60lbs. each to drag.

I left orders with Murray to proceed to a cache of musk ox left by Commander Richards on a spit about 25' from our present encampment and there await my arrival, employing the men in shooting, &c.

The floe was formed of old glassy hillocks, and as there was sufficient snow to afford sure footing, without impeding us much, we made rapid progress although against a strong breeze.

Friday, 20th May.

Passed Osborn's first homeward encampment.

"Hope." Lunched 5 A.M.; started 5.45. Camped 9 A.M. close to a 10.15 spit, at Osborn's second encampment. Shortly before camping I saw two snow owls flying very close to the floe, probably in quest of lemmings, who snow owls flying very close to the floe, probably in quest of lemmings, who have frequently found five or six miles from the land. Notwithstanding the Making Tent, &c. 4 00. Encamped for rest, 9.30. Course, M.G. S.S.E. Distance, 19'.

Saturday, 21st May.

Reached the musk ox cache shortly after midnight; I took from it about 15lbs. of meat. Reached the depôt point at 8.15 A.M., where I

4 L 3

Journal of Lieutemant Vesey Hamilton.

.Hours marching, 12, Repairing damages, 13. Lunch, 3. Enemp. 95. Course, M.G. S.S.E. 9' S. b. E. 14. Distance, 23%. 8.10 r.m. Temp. 277. Wind W.N.W. 4 6 o m.q. 6 4.31. Temp. +24°. Wind W.N.W. 4 6 o m.q. Noon. Hours marching, 8.50. Lunch, 0.30 Enemp. 14.40. Course, M.G. E. b. S. Distance. 11'. 7 P.M. Temp. +31°. Wind, W.N.W. 4 o.m.s 5 L.M. Temp. - 21°. Wind, W.N.W. 4 o m.s. Noon. Hours marching, 9.10. Lunch, 0 30. cmp. 14.20. Course, M.G. N.E. 7. E. \(\frac{1}{2}\) S. 4.
Distance, 11. Temp. + 21°. Wind, W.X.W. 4 0.m.s. 5 A.M. Temp. + 20°. Wind, W.X.W. 2 o m.s. Noon. Hours marching, 81. Lunch, &c. 1. Enemp. 141.
Course, M.G. E. b. S. 5'.
N.E. b. N. 6.
Distance, 11. Midnight Temp. - 17°. Wind, N.L-ly, 4 o.m. 5.30 \u03b4 v. Temp. 20°. Wind N.E. 1 o.m.s. Hours marching, 8.40. Lunch, 0.45. Enemp. 14,35. Course, M.G. N.E. b. N. Distance, 11'. 7.30 P.M.

Temp. + 23°. Wind, N.W. 3 0,m.s. 0.30 A.M. Temp. + 17°. Wind, N.W. 4 0,m.s.

Temp. + 16°. Wind N. W. 6 o.m.s.

Enemp. 134. Course, M.G. N.E. & F.

Temp. + 17°. Wind N.W. 6.8 b.c.q.z.

6 1.31.

Noon. Hours marching, 91.

Distance, 10'.

8.15 P.M.

Lunch, 1.

found a record from Osborn stating that he had left it at 7.30 p.m. the previous evening. I left orders there for Murray, and determined on overtaking Osborn instead of proceeding direct to the boat depôt. The thick weather and quantity of fresh fallen snow will impede his progress, while I have the advantage of following his tracks. Lunched at 5, started 5.45. At 6.45 a.m. the sledge capsized over a hummock and carried away the poppets on one side, those on the other side were strained by a previous capsize; an effectual stop was thus put to our further progress till we had repaired damages. Leaving Hoile and Ross to repair damages I walked on to overtake Osborn and procure his tool bag, &c. to assist us. Reached his tent at 9.30 a.m. much to the surprise of Osborn. From him I received a hearty welcome, and as his carpenter's mate was one of the crew, he immediately started off, accompanied by another hand, to assist in bringing up the sledge.

They arrived shortly after noon, Hoile with his usual fertility of resource having made a capital temporary repair in a couple of hours, and then

pushed on to overtake me.

I delivered up to Osborn the charts with which I had been supplied and the journal of proceedings of H.M. S. "Investigator." After hearing the news I had to communicate, he determined on proceeding direct to the rendezvous and then to meet Lieutenant May and despatch him with the news to Sir Edward Belcher. I determined on accompanying him, as my sledge was sadly in want of a new set of poppets, which his carpenter undertook to make out of a spare batten by that time.

8.30 p.m. Having transferred my gear to Osborn's sledge and my men

to the drag ropes, we started under sail.

Sunday, 22d May.

Lunched 12.10. Started 12.40. Camped 5.50 A.M.

Started 7 P.M. Floe old and hillocky; the snow was hard and tolerably level.

Lunched midnight, wind W.N.W. three o.m.s.

Monday, 23d May.

Proceeded at 0.30 A.M. towards a large saddle shaped hummock which we passed at 4 A.M. Camped at 4.40. I saw a seal on the floe for the first time this year; but could not succeed in finding its hole.

7 P.M. Started under sail, steered for the boat depôt, which we reached

at 11.45; lunched. Temperature + 14, W.N.W. 4 o.m.s.

Tuesday, 24th May.

After lunch dug out the depôt 0.45 A.M. Started, steered S.W. by W. (C.) Floe level. Camped 4.45 A.M.; spliced the main brace in honour of Her most gracious Majesty's birthday.

7.45 P.M. Started; a bleak north-easterly wind has succeeded the warm westerly breeze, and as it is in our faces, is not a pleasant change.

Midnight, lunched.

Wednesday, 25th May.

Proceeded 0.45; observed the land about Cape Aldrich. Camped 5.10 A.M.

7.30 P.M. Started, observed the loom of land ahead, supposed to be the land near the rendezvous.

Thursday, 26th May.

0.30. Lunched. 1.30. Proceeded. The weather was too thick to see the land in any direction; travelling tolerable. 6. Camped. During the day it blew very heavily from the N.W., accompanied by a heavy drift, and with a blue sky overhead, a sight we have not seen for a fortnight.

8.15. P.M. Started rather later than usual, having waited nearly two hours hoping the wind would lull, as it usually does towards evening. The gale has raised a heavy sastrugæ, which being at right angles to our course considerably impedes our progress.

Friday, 27th May.

Luncined 0.45 A.M. Proceeded 1.45. Camped at 4.45., being unable to make any progress against this gale.

7.45. Started; wind N.W. 5 o.m.q.s.z. Observed a cairn on the Wind N.W. 4 o.m.s. indexyous hill at 11.30 p.w. rendezvous hill at 11.30 p.m.

Saturday, 28th May.

1 A.M. Lunched. 2. Proceeded. I went inland to the cairn, and took from it the despatches for the Admiralty and Captain Kellett from Sir Enemp. 151.
Course, M.G. N.N.E. Edward Belcher.

I saw a considerable quantity of vegetation on this hill, principally mosses and lichens. Osborn informed me that several hares had been seen on their outward journey.

At 7 A.M. crossed a low point, and observed the depot cairn ahead.

Camped about 4 from it at 7.25 A.M.

I received two days' provisions for eight men from Osborn, which will last me five. His carpenter has made an excellent job of the "Satellite," which Lunch, 1. is now much stronger than ever. I also acknowledge my obligation to Enemp. 124. Osborn for his kind assistance. Parted at 8.45 p.m. Steered W.S.W. (T.) Course, M.G. Distance, 11'. Enjoyed a fine evening at starting, but before midnight had the old thick weather again. Observed an appearance of land to the westward, probably the high land to the southward of Cape Richards thrown up by refraction.

Sunday, 29th May.

3.30 A.M. Lunched. Proceeded 4.15. Steered by the sastrugæ, as the Temp. +14. weather had become too thick to see any objects ahead. This method Calm, o.m. requires frequent checking with the compass; I frequently found myself a 7.30 A.M. couple of points out of the course. Camped 7.30 A.M. Blew heavily Wind, N.E. 3 c.m. during the day, but moderated towards evening.

8.30 p.m. Started. A considerable quantity of fresh fallen snow makes Enemp. 134

the work very heavy.

Monday, 30th May.

Hoile having slipped over a hummock, and sprained his knee so severely Wind, N. 4 o.m. to be unable to wall. I comed at 2 No. as to be unable to walk, I camped at 2.30 P.M.

A heavy gale from the N.N.W. sprang up soon after pitching. fresh fallen snow made so much drift that it was impossible to see five yards from the tent.

Hoile's knee was very much swollen. I made him rub it with salt and Course, W.S.W.

Distance, 10'. rum, and then bandage tightly.

Tuesday, 31st May.

Blew too heavily to make any movement till evening, when the wind Noon. Detained by bad weather, 24 h. began to full, the weather still continuing thick.

11 P.M. Started.

Wednesday, 1st June.

Lunched 5.30 A.M. The weather clearing up for a short time, I saw the Temp. +23°. bluff cape near Cape Richards. Proceeded 6.20 A.M. The latter part of Wind, W.N.W. 1 o.m. this march was very heavy, from the deep soft snow between the hillocks of ice, into which the sharp runners of the little sledge sank very deep. Cracks, into which we sank occasionally up to the hips, were also very numerous. Camped at 10 A.M.

Weather tolerably fine at starting, but soon became thick Wind, N.W. co.m. Started 10 P.M. A south-westerly breeze and heavy snow-storm were Hours marching, 10.10.

unpleasant concomitants to the march.

Thursday, 2d June.

The weather cleared up, and I saw the Lunched at 4 A.M. Started at 5. land to the westward of Antler Point, where the musk ox cache was, and where I expected to meet the sledge. Struck in for the nearest land, which proved to be the point where we had camped the morning after leaving the sledge. I hardly expected to have made so good a hit in the unfavourable weather we have had since leaving the rendezvous; as we only passed 3' Temp, +31° outside the cache point, if the weather had been clear I should have seen Wind, S.-Westerly, 1 o.m. it yesterday. Camped at 8 A.M. Shot two ptarmigan. Left the tent at Hours marching, 9. 9.30 P.M. being indebted for our breakfast to the atameter. 9.30 P.M., being indebted for our breakfast to the ptarmigan shot in the Encup. 14. morning. Proceeded in search of the sledge, which I expected to find either Distance, M.G. W.S.W. Distance, M.G. 16. at the cache or depôt.

4 L 4

0.45 A.M. Temp. + 16°. Wind N.W. 7. 9. o.m.q. Hours marching, 71. Lunch, 1. Distance, 6.

I A.M. Temp. + 18. Wind, N. 5 o.m.s.

SAM Temp. +18°. Wind. N. 5.8 h.c.z. Noon. Hours marching, 103.

Hours marching, 10. Lunch, 03. Course, M.G. W.S.W. Distance, 18' or 19'.

The Temp. +17°.
Wind, N.N.W. 7.10 o.m.
vards Noon. Hours marching, G. 6 P.M. Wind, N.N.W. 7.10 o.m.q.z.

> 11 19,11. Temp. +23. Wind, N.N.W. 3 o.m.

5.20 A.M.

10 771 Enemp. 13.00. Distance, 15'.

Walked, 19.

Journal of Lieutenant Vesey Hamilton.

Friday, 3d June.

Reached the tent at 3. A.M. I was very glad to find all the party quite well; they were heartily tired of their present encampment, having been 10 days at it, and the weather had been so unfavourable that they could not go any distance from the tent to look for game. Only three deer had been seen; of these one was shot, besides four ptarmigan. Two or three ducks were seen to-day by some of the men in a shallow fresh-water lake, the first water that has yet been met with. Enjoyed a good supper of venison steaks, which were certainly delicious. Murray deserves great credit for having kept time so well, having only an indifferent compass and very few glimpses of the sun to guide him. He was doubtful whether it was the 2d or 3d when I met him. I expected to have found them four or five days ahead.

Started 8.30 P.M. Crossed the land about half from the musk ox cache.

Saturday, 4th June.

Lunched 1.20. A.M. in a ravine close to a considerable pool of water. Started, 1.50. Reached our "Satellite" encampment at 5 A.M. Camped. Started 7.40 P.M. Steered for the Bluff Cape. I went inland hoping to procure some game. The ground in many places resembled a miniature rabbit warren from the number of lemming holes; it was very amusing to see these little creatures watching me from the entrance of their holes, evidently puzzled what to make of the intruder. Murray told me that several of them made themselves quite at home in the tent, running in and out without taking the slightest notice of any one, unless they were molested, when they immediately stood on their hind legs and struck out vigorously with their fore feet. Bacon and venison was greedily devoured by these little animals, to whom nothing in the catable line appears to come amiss.

A seal was seen on the floe; I made an unsuccessful attempt to get within shot.

Sunday, 5th June.

Lunched, 1.40 A.M. Proceeded 2.25. Camped 6.25 A.M. Numerous lemming and two hare tracks were passed during the march, several miles off the land.

7 P.M. Started under sail; the weather so thick as to prevent the land being seen, except the cape, which appeared at intervals through the mist.

Monday, 6th June.

Lunched 0.45 A.M. Proceeded 1.30. Shortened sail and hauled in for the cape; passed Captain Richards's depôt at 3 A.M.; from it I took some pieces of pure mica, part of a rock he had found. Camped 4.45 close to my depôt, which I immediately dug up, the wind by this time having freshened to a gale with heavy snow-drift, and although it is June we felt it very cold. 7 P.M. Started. As our course was against the wind and drift, we did not make much headway.

Tuesday, 7th June.

Lunched 1 A.M. 1.30. Proceeded. Towards morning the weather became fine and clear; steered for Hamilton Island, passing about 2' off Cape Richards. Camped 5.45; all hands complaining of inflammation in the eyes, owing to the drift beating against them during the greater part of the march Took bearings:—

Bluff Cape over Cape Richards, N. 15 W. Peak of Hamilton Island, S. 40 E. about 4' off. Right tangent ditto S. 35 E. ,. 4 ,. Left tangent ditto S. 65 E. ,, 2 ,

Too much wind and drift to take the mer. alt. I got a tolerable set of sights for time and variation at 6 P.M.

Started 6.50 P.M. Steered for the island, which is about 4' long and 1' broad. The northern extreme consists of a series of small peaks, not

1.20 A.M.
Wind, N.W. 3 o.m.s.
Noon.
Hours marching. S.
Lunch. 4.
Camped, 15 4.
Distance walked, 9 or 10'.
7.40. r.M.
Temperature + 25°.
Wind, N.X.W. 3 bc.

2 A.M.
Wind, N.N.W.1.o.
Noon.
Hours marching, 10.
Lunch, 3.
Camped, 131.
Course, M.G., N. b. W. 1 W.
Distance, 15'.
Temperature, + 30°.
7 P.M.
Temperature + 27.
Wind, W.S.W. 3 o.m.s.

1 A M.
Temperature, + 27°.
Wind, W. by S. 6 o.m
Noon.
Hours marching, 9.
Lunch, 7.

Digging up depot. ½.
Camped, 133.
Temperature. + 27.
Wind, W.S. W. 7.9. b.c z.
Course, M.G. N. by W.
Distance, 14.

7 P.M. Temperature + 27. Wind, N.N.W. 6.8. o.m.q. 1 A.M.

Temperature + 22. Wind, N.N.W. 4 o.m.s. 6 A.W. Temperature, + 19. Wind, N.N.W. 4 b c.n.

Noon.
Hours marching, 10.
Lunch, ½.
Camped, 13½.
Course, M.G. N. by W. 4½.
N.W. 5½.

N.W. 54. Distance, 10'. Latitude, 76° 54' N. Longitude, by mean of sight, 109° 8' 37'.

109° 8′ 37′. Variation, 161° E. Temperature, + 20. unlike volcanic peaks. One of these I ascended; from it Cape Richards bore N. 35 E. (C.) 6' or 7'. Extreme of main land to westward N.E. 1 E. (C.) The ground was soft and muddy, formed of a fine black mould. obtained a very good mer. alt. under the pole:-

<u>©</u> 19° 40′ 30″ Compass bearing S. 20 W. Midnight. Latitude. 76° 56' N. Variation, 160° E.

Wednesday, 8th June.

Lunched 1 A.M. Filled our kettles from a pool of water, of which, however, we could drink but little, as it had a strong taste of some mineral Temperature, +16. Calm, o.b.e. acid, I think sulphuric. All the water on the island had the same taste. Proceeded 1.40 AM. Built a cairn on top of one of the peaks, and deposited a record of my visit. I discovered a small island apparently 8' or 9' distant, bearing from south to S.S.W. (C.), and also picked up a few pieces of G.A.M. petrified wood. Steered N.E. 1. N. (C.) Floe very good. Camped 6 Temperature, +26. Wind, West, 1 o.c. A.M. Obtained an indifferent set of sights for time and variation.

1 AJC

h. m. s.

Noon.

Hours marching, 101. Lunch, 1.

O Peak - 90 51 Peak to left tangent, 19 30 Compass bearing S 71 W. Could not see the right tangent.

Mer. Altitude O 71° 39' 20" Lunch, 2.
Camped, 123.
Course, N.W. by W. 1 W. 5'
Rounding Island, 2.
S. by W. 1 W. 5.
Distance, 12.
S. r.m.

Latitude, 76° 49' 42" N. Longitude, 109° 35' 30" W. Variation, 147° E.

The variation differs so very much from any of the previous sights, that Temperature, +26. Wind, W.N.W. 3.5 amqs. I can only account for it by supposing the compass bearing to be wrong, as the true bearing of the island agrees very well with former angles.

Started under sail. Observed the land at intervals through 7.45 P M. the mist.

Thursday, 9th June.

Lunched 1.45 A.M. Proceed 2.15. Crossed Point Roche, and arrived Temperature, +27. Wind, W.N.W. 3.6. o.m.q.s. at the depôt at 4.15. Camped; built two cairns, and deposited a record of my proceedings under them. Dug out the depôt.

Started 9 P.M. under sail. Too thick to see more than ½ at any time during the day. Steered N. E. by E. along low land.

A range of hills about 5 inlend from the cairn and low.

A range of hills about 5 inland from the cairn run in a N.E. and S.W. direction, terminating abruptly at each extremity.

Friday, 10th June.

Lunched 3.15 A.M. Proceeded 4. Passed close to a low spit at 6 A.M. Temperature, +22. Wind. N.W. 4 o.m. that I had not noticed at the outward journey. Camped 8.15 A.M.

Obtained a tolerable sight for time; it was blowing too fresh for a set. Temperature, +27.

h. m. s.

Mer. Alt. indifferent 72 39 30

Started 9.45 p.m. under sail. Wind N.N.W. 3. o.m.d.r. Steered across a Course, M.G. S.W. ½ W low plain E. by N. ½ N. (C.) The weather was too thick to see ½ in any direction, during the march. Our progress is very slow owing to the quantity of fresh fallen snow, 18 inches deep, laying on the land.

Temperature, +26. Wind, N.E. 3 o.m.d. 8 A.M.

Lunched 3.25 A.M. Proceeded 3.55. Arrived at the floe 7.40 A.M. Temperature. +23. Wind, N.E. 1 b.c. Noon. Camped 8.15 A.M. Took sights for time and variation.

-				\odot	
h.	m.	s.		° 7 " Comp. Bs Hummock S. 21	.w.
				O Hummock 116 5	
3	24	19	-	60 10 10	
	25	00	-	14 50	
	25	29	-	19 40	
				10 Hummock 116 54	

Sun was obscured at noon. Took a single alt. for Lat. by reduction Wind, N. 5.3. o.m q.s. to Mer.

> h. m. s. 72 40 41 10 40 4 M

1.45. 1.31. Building eairn, and digging out depor. \\ 2. \\
Lunch, \(\frac{1}{2} \). \\
Camped, 13\(\frac{1}{2} \). \\
Course, M.G. S. by W. \(\frac{1}{2} \) W.

Distance, 9'.

Hours marching, 10. Hours marching, 10.
Lunch, ½.
Camped, 13½.
Course, M.G. S.W.
Distance, 11'.
Latitude, 76° 21' 55 N.
Longitude, 110° 38 W.
Variation, 157° E.
9 p.M.
Temperature

III.

Journal of Lientenant Vesey Hamilton.

9 P.M. Started. Steered N.E. & N. (C.) Land running parallel to our 10.45. Altered course to N.N.E. (C.)

Sunday, 12th June.

Proceeded 4 A.M. Camped S.15. Lunched 3.15 A.M. were nearly blind to-day, myself amongst the number for the first time since I have been in these regions. I attribute it principally to the hard particles of drift beating against the eye, thereby causing inflammation. Administered the usual remedy, wine of opium, and bathing the eye-lid in weak spirits and water.

8.15 P.M. Started under sail. Land about Point Chads 4' or 5' off. Cape Mudge N.N.E. (C.) Steered for it. Soon after starting, the weather

became as usual thick and gloomy.

Monday, 13th June.

roceeded 2.15. Camped 7.15. Cape Mudge Silvey was quite blind. I was nearly as bad, Proceeded 2.15. Lunched 1.30 A.M. N.N.E. (C.) 4' or 5'. and could not see sufficiently well to read off my sextant. much disappointed at not getting sights so near Cape Mudge. I was very

7.30. Depôt N.N.E. (C.) Started; steered N.N.E. for Depôt hillock.

Tucsday, 14th June.

Arrived at the depôt at 1.15 A.M. Dug out the depôt and built a cairn six feet high, leaving a record of my visit, also a document Captain Richards had left dated May 28th. Tilvey shot a brace of ptarmigan while we were building the cairn. Lunched 3.15. Started 4. The breeze freshened considerably, and the sledge went along as fast as we could walk. Camped 7 A.M. the glare becoming rather too strong for our weak eyes.

Started 7.30 P.M. The floe was much better than on the outward journey. We had, as is frequently the case out here, a beautiful blue sky

overhead, with a thick mist hanging round the horizon.

Wednesday, 15th June.

Proceeded 2.30. Lunched 1.45 A.M. At 3.30 observed the cart bearing N.N.E. (C.) Altered course for it.

Camped 6.30 л.м. Cart N.N.E. (C). 3'. Obtained sights for time and variation:

h.	m.	s.	o	<u>©</u>	"
2	20	8	54	20	40
	20	46		25	40
	21	48		31	_20

Could not see the land to get a time bearing. Sights for D. A. Could not get a good set.

> O Peaked Hill 106 h. m. S. 8 39 40 72 13 40 40 40 6 10 52 46 45 40 47 56 4340 49 12 34 30 51 5 28 20 O Peaked Hill 109 45

Compass Bearing, Peaked Hill N. 54 W. 8. P.M. m. S. 16 00 68 32 00 Comp. Bg. N. 84 E. Took a round of angles.

△ Hill to N.E. extreme (low) 1160 401 \triangle N.E. extreme to N.W. do. (low) 75 00 \triangle N.W. to cart 82 40 Cart to A Peaked Hill

The hot sun to-day has had effect on the snow, which 8 p.m. Started. is now soft and sludgy. Arrived at the cart at 10 P.M. By a note from Mr. De Bray I learnt the melancholy death of John Coombes, near Cape

3.30 AM. Temperature, + 26. Wind, N. 4. 6. o.m.q.s. Noon. Hours marching, 101. Lunch. 7. Camped, 123. Course, M.G. S. by W. 3. S. 4. E. 12. Distance, 15. Temperature, + 27°. Wind. N. 7. 9 o.m.g.s. 8 r.m Temperature in sun + 32°. Wind, N.N.W. 4 b.c.

1.30 A.M. Temperature, +24°. Wind, N.N.W. 4 o.m.s. Noon. Hours marching, 101. Lunch. 3. Camped, 13. Course, M.G. S. by E. Distance, 11'. 7.30. Temperature + 30°. Wind. N.N.W. 3 b.c.

3.30 A.V. Temperature + 32°. Wind, N.N.W. 4. 7 o.m.q. Noon. Hours marching, 83. Building carn, lunching. &c. } Camped, 121, Course, S. § E. 6'. S.E. by S. § S. 5'. Distance, 11'. 7. 30 P.M. Temperature + 34. Wind, N.N.W. 3 bc. 2 4.36

Temperature + 26. Wind. N.N.W. 2 b.m.

Noon. Hours marching, 101. Lunch, 3. Camped, 13. Course, M.G. S.E. by S.4S.114. Distance, 16. Lautude, 75° 32' N.

Longitude, 109° 39' 30" W. Variation, 151° E. 153° E.

8. P.M. Temperature in sun, 42. Wind, N.N.W. 2 b.c. h.

3

Fisher. Unlashed the sledge and placed everything on the cart, thinking Journal of Lieutenant Vesey Hamilton. we were going to cross the land without much trouble; I also placed Commander M'Clintock's depôt in my empty potato case.

Thursday, 16th June.

12.30. Lunched. Proceeded at 1.15. Finding after an hour's hard work Wind, N.N.W 4 a.m.s we had not advanced 50 yards, I gave orders to relash the sledge and pack the gear on it again, as there was sufficient snow for some distance ahead to enable us to make a little progress; intending to work the cart and sledge alternately, the former on the stony ground, the latter when we could find snow. Our weights are now heavier, (twenty days' provisions and the cart 850 lbs., about 200 lb. a man) in this the worst season for land work, than when we crossed before. I walked on to examine the road, and was both pleased and surprised to find so much snow on the land, at this advanced season. On my return I was much gratified at finding the sledge lashed, stowed, and making good progress before a fine fair breeze. The men had only been an hour and a half doing this. I was afraid the spun yarn lashings of the sledge would not hold in the severe work we were likely to have. I saw recent tracks of musk oxen that had been drinking at a small pool. Owing to the stony nature of the ground, our course was very tortuous, from W.S.W. to S.E. (true), and when we encamped at 8.45 we may have walked about 9', although only 6' were made good.

l was unable to keep up with the sledge during the last hour, having Stowing cart, Lunch, &c. 34. been suddenly seized with cramp in the feet, from which I did not quite Camped, 111.
recover for a couple of days. Our encampment is close to a small cairn Course, M.G. S.S.E.
Distance, 6.

recover for a couple of days. Our encampment is close to a shade of the pistance, of with sledge tracks near it running E.N.E. and W.S.W. (true.)

Started under sail at 8.50 p.m. To avoid the stony patches, which for Distance, 3. the first hour and a half were numerous, was a work of difficulty; after Wind, N.N.W. 3. 6 b.c.q.z. clearing these we entered an undulating plain; steered N. by E. (c.) across it.

To cart.

Course, S. \frac{1}{2} E.

Distance, o.

To cart.

To cart.

To cart.

Course, S. \frac{1}{2} E.

Distance, o.

To cart.

Friday, 17th June.

Entered a shallow ravine at 1 A.M. trending N. by E. (c.) Lunched 3.30 A.M. 3.20 A.M. Shot a fawn while lunching; skinned it, and started 4.40. Wind, N.N.W. 4 b.c. Shortly afterwards entered on another undulating plain; steered N. by W. (c.) 6.45. Entered the ravine M'Dougal had ascended on the outward journey. I was astonished at seeing several ducks, geese, and silver gulls flying about the ravine. The snow hitherto had been hard, and assisted by a fair wind we had made good progress. Camped 8.40, close to a large pool of water. We might have picked up a cwt. of coal in this ravine without any trouble; our weights being so heavy prevented me from taking any. The appearance of birds was fully accounted for by a short walk down the Temperature, +32. ravine. The snow we had on the northern part of the island is now succeeded Wind, N.N.W. 5. 7. c.m.q. Noon. by mud and water varied by an occasional patch of snow; in the pools Hours marching, 10½. several ducks were seen feeding, their nests were found on the sides of Lunch, skinning deer, &c. 1¼. Camped, 12½. Course, S.E. ½. S. 5.

The ravine. On approaching them the old birds pursue the same plan as Course, S.E. ½. S. 5.

S.S.E. ½. S. 5. the lapwings, pretending to be wounded, and when they have entired you S.S.E. 12. far enough from the nest, fly off. The nests are so well concealed that Walked, 20 miles. only two were found, although 40 or 50 birds were seen.

Started 9 P.M. I walked on, leaving the men to bring the sledge and Wind, N.N.W. 4 o.m. gear on. This ravine extended for about 1' further in the same direction, and then turned to the E.-ward. I followed this branch for about two miles, when, finding from the absence of snow and depth of the mud that neither cart nor sledge, even if empty, could descend it, I ascended the hills on the north side of it, those on the south being too steep for a portage, and finding that the snow as far as I could see would do for the sledge, I determined on making a portage up this side and trusting to fortune for a good lead. The wind has shifted to W.N.W., blowing a heavy gale,

accompanied by a snow storm.

Saturday, 18th June.

We did not clear the ravine till 1.30 A.M., when we commenced Wied, W.N.W. 7 9, o.m.c.q. carrying our gear up the hill. Lunched 3.30 A.M. Recommenced work at 4.15. Going back for the traps was the worst part of the work, as we had to face the wind and snow storm, the latter nearly blinding us. At 8.15 we camped on the edge of the plain. The hill was so steep that 4 M 2

Hours marching, 91.

Noon. Hours working, 104. Lunching, 3. Camped, 123. Course, M.G. S. by E. Distance, 2 or 21 miles. Walked, 10. Temperature, + 32. Wind, W.N.W. 4.6 o.m.q.r.

Noon. Hours marching, 91. Janching, 4.
Camped, 134.
Course, M.G. S.E. by E. 1'.
S. by E. 4.
Distance, 5. Walked 10.

the whole of us could scarcely drag the empty cart up; by taking advantage of occasional patches of snow we got the sledge up easier. Although this is the worst day's march we have yet made, it has been by far the hardest: not an uncommon event. Soon after camping we had heavy rain, which lasted the greater part of the day. I was astonished to find our thin tent kept it so well out.

Started 10 P.M. Steered N.N.W. for about half an hour over a plain tolerably well covered with snow. The plain on the south side of the ravine had no snow on it. Entered a broad shallow ravine running N.N.E. and S.S.W. (c.) for about $2\frac{1}{2}$. Thinking the hills to the southward were

those round the Polyna Lake, I walked on till I sighted it.

Sunday, 19th June.

As the weather was clear and every appearance of its remaining so. I despatched Bombardier Ross to the ship with Sir Edward Belcher's dispatches, and then commenced our old work of portages. Lunched 3.30 A.M. Recommenced work at 4.15. Camped at 8.15 A.M. about 12 from the provision over the lake, having in the last five hours made about a mile. With the assistance of the sail before a strong breeze, having the robes and a few bags only on the sledge, we were about an hour making this mile. The wheels of the cart would not traverse in the soft mud, even when it was empty.

Monday, 20th June.

Sent the men out shooting and then walked down to the beach to ascertain the state of the road ahead. I was surprised to find the ice detached from the shore at the head of Bridport Inlet. The bombardier must have had a longer walk than I had anticipated when I sent him on. A stream 20 yards broad and three or four feet deep is the cause of this detachment. I found that the mud was so soft and deep that we should have been at least five days reaching the beach, and probably six or seven more before arriving at the ship. I therefore determined on leaving the sledge and walking to the ship to-morrow.

On my return to the tent I found the men had come back from shooting,

having shot a hare, a few ducks and ptarmigan.

A few deer were seen, but were too wild to allow a shot to be got at them.

Shortly before midnight, having secured all our gear, we set out on our return, arriving on board the ship at 7 A.M. of the 21st, not having had a march in which we have enjoyed continuous fine weather since the 13th of May.

The chronometer by which the longitudes are determined is 137. Arnold and Son.

h. m. s. Its error on Melville Island, Dealy Island April 27th, was 7 6 54.8 June 27th - 6 56 49.6 Loss in 61 days - 0 10 5.2Daily rate, losing -0 0 9.92

The only sights I obtained to get a rate from, whilst away, was in latitude 76° 29' N. on May 13th, and on June the 10th 5' to the eastward of the former position.

h. m. s. May 13th S. M. T. 4 40 56 Chronometer showed -- 11 51 34 Watch fast on S. M. T. 7 10 38 June 10th, S. M. T. - 20 39 39 Chronometer showed - 27 44 10 4 31 Watch fast on S. M. T. - 7 +0 'diff. of long.—reduction to position of May 13th 1 28 $\widehat{7}$ Watch fast on S. M. T. 5 59 May 13th 7 10 38 Loss in 28 days - $\overline{\mathbf{0}}$ 4 39 Daily rate, losing 0 9.96

Distance walked, 15'. M.G. 12.

The variations are all determined by true bearings, but as the compass with which the bearings were taken, although a very good one for steering by, was not fitted with a sight vane, the bearings cannot be depended on to within 2° or 3°. I missed a Kater's compass more than anything.

Journal of Lieutenant Vesey Hamilton.

REMARKS ON PROVISIONS.

The old penmican, without sugar or currants, is by far the best for Penmican-travelling on. The sugar penmican caused diarrhoa, and was disliked by all the crew. The currant was liked, and is certainly more agreeable to the taste, but it does not go so far, and is not so satisfying as the old. I did not find the allowance, three-quarters of a pound a day, sufficient till we shot some game.

The rest of the provisions were excellent, both in quality and quantity.

REMARKS ON EQUIPMENT.

Good bamboos should be procured for this purpose, as they would be Tent Poles. both stronger and lighter than pikes, and, by fitting them outside the tent, they might be of sufficient length to answer for sheers and yards, thus effecting a considerable saving in weight.

For an extended party, felt robes covered with calico like the blanket Robes. bags would be better than skin robes, the latter rotting in the wet weather.

Spectacles should be supplied to every man. The wooden eye-shades spectacles.

supplied were useless.

The weight of the sail might be reduced by substituting brown holland sail. or calico for canvas. The whalebone brushes supplied to us are the only Tent brushes. article of the sort that have stood the "wear and tear" of the work properly, and cannot be praised too highly.

Mocassins answer admirably, and are by far the best things for travelling Mocassins.

in till the thaw commences, when canvas boots should be used instead.

A prismatic compass (the want of which I felt very much) should be Instruments. supplied to each party. The pocket compasses we are supplied with are very good ones for steering a course by, but are not fitted for taking accurate bearings.

Each party should have an artificial mercurial horizon. The circular glass horizons are not adapted for cold weather, or for using on snow,

where the level is constantly altering.

NAMES of the Men composing the Crew of H.M. Sledge "HOPE."

George Murray, Quartermaster, Captain of sledge. Robert Hoile, Sailmaker.
William Tilvey, Quartermaster.
David Ross, Bombardier, R.M.S.
William Colwill, Blacksmith.

Thomas Wilson, A.B. Jeremiah Coglin, A.B.

Jeremiah Coglin, A.B.	
WEIGHT on SLEDGE at different Periods	during the Journey. April 27th. May 2d.
Departure from ship 1120 lbs.	Weight per man 160 lbs. "5th. 223 June 16th.
", C. Mudge - 1715 ", cart 1400 ",	7, 245 , April 27th. 200 , May 2d.
Abstract of Distance	" 19th. " 28th.
From ship to cart	- 42 50 ", 16th.
" cart till departure with "Satellite" " "Satellite" to rendezvous	- 132 137 113 113
,, rendezvous till return to sledge ,, sledge till return to cart	60 60 - 150 150
" cart till return to ship	41 58
Total in geographical miles ,, English ,, -	538 568 - 627 663

The sledge travelled 27' after my departure, but being on the same route, I have not included it in the estimate of distance.

Journal of Lieutenant Vesey Hamilton.

Lieutenant R. Vesey Hamilton to Captain H. Kellett, C.B., H.M.S. "Resolute."

H.M.S. "Resolute," Winter Quarters,

Sir, Dealy Island, 20th April 1853.

I have the honour to report the proceedings of H.M. Sledge "Hope," while crossing the land in company with Commander M'Clintock, after your departure from us on Thursday the 7th. The increasing gale and low temperature, - 22°, soon compelled us to encamp, and detained us till Monday the 11th, when we again proceeded and reached the cart on the north side Tuesday evening. Next morning, after parting company with Commander M'Clirtock's division, all well and in good spirits, in compliance with your instructions I despatched Mr. Roche, with 12 days' provisions for his own crew, to leave a depôt of 18 days for the use of the N.E. Melville Island party, as near Cape Mudge as he could reach, in a journey not to exceed five days; leaving at the cart a statement of his reveredings, and marks for finding the days. proceedings, and marks for finding the depôt. From the manner in which he has hitherto conducted the duty entrusted to him, I have no doubt but that this service will be well carried out, and I have now the satisfaction of recommending him to your most favourable notice, for the care and attention he displayed in looking after his crew (who were mostly "green hands"), as well as his provisions. Of his exertions at the track belt for the first three days you were a witness; I can only add that they were the same after your departure, and to them I mainly attribute his sledge keeping up with the others. After assisting him for a short distance, I left him under sail with a good floc to travel over, and then returned, deposited a depôt for six days at the cart, also one for Mr. Roche's return.

At 2 P.M. on Wednesday afternoon I commenced my return, and after a detention in the tent, caused by bad weather, from 11 A.M. on Friday till 3 P.M. on Saturday, arrived on board the ship at 7 P.M. on Sunday the 17th, all the crew, with the exception of Abraham Surry, in good health. I have every reason to be well satisfied with their conduct. For a more minute detail I must refer you to my journal, which will be

transmitted at the earliest opportunity.

I have, &c. R. Vesey Hamilton, Lieutenant in command of Party.

Orders to Lieutenant Richard V. Hamilton, H.M.S. "Resolute." By Henry Kellet, Esq., C.B., Captain of H.M.S. "Resolute."

The object of your journey is to place provisions in depôt, in as advanced a position as possible (in a certain time), for the party to be employed in the search along the coast of N.E. Melville or Sabine Island. For this purpose you will take the command of H.M. Sledge "Hope," and under your orders H.M. Sledge "Beauty," manned each with seven men, and

provisioned for that service.

You will accompany Commander M'Clintock over the land to Hecla and Griper Bay for mutual support. On reaching the shore of the bay, you will despatch the "Beauty" in the direction of Cape Mudge, with as much provision as she can carry with speed; depositing the remainder, and returning yourself to the ship; bearing in mind that her outward journey is not to exceed twelve days. You will therefore, should your journey across the land be delayed by bad weather, or otherwise, so that the "Beauty" cannot cross to the land north of the bay in that period, deposit most securely all the provisions for the N.E. route, as well as what can be spared by yourself, on the most prominent part of the coast you make, raising a conspicuous mark at the spot.

Under the latter circumstance you will return in company to the ship,

with all despatch to prepare for your own separate mission.

Given under my hand on board H.M.S. "Resolute," in Winter Quarters, 2d April 1853.

HENRY KELLETT, Captain. (Signed)

JOURNAL of the Proceedings of H.M. Sledge "Hope," from the 4th to the 17th of April 1853.

Journal of Lieutenant Vesey Hamilton.

Monday, 4th April.

At 7 a.m. the following sledges' crews assembled alongside the ship, Temperature, zero. Wind, N.E. 1 o.m. preparatory to starting on their respective routes.

Division for North Shore of Melville Island.

H.M. Sledge	"Erin," Captain Kellett, C.B.	-	- 7	men.
	"North Star," Commander M	'Clintocl	k 10	,,,
•••	"Hope," Lieutenant Hamilton	1 -	- 7	, ,,
•••	"Beauty," Mr. Roche	-	- 7	• • •
•••	"Hero," Mr. De Bray -	-	~ 8	3

Western Division.

•••	"Discovery," Lieutenant Mecham	~	7	,,
•••	"Perseverance," Mr. Nares -		7	

in all 53 men, 47 officers, cager to renew the travelling operations. general feeling is best expressed in the graphic words of the boatswain to the Captain a short time ago: "The fact is, Sir, travelling is all the go, and them that's going pities the poor devils as has to remain behind." After exchanging cheers with the western division and the ship's company (invalids and the purser's steward),

At 7.20 A.M. we commenced our march, crossed the peninsula at 8.50, Temperature + 3. and arrived at the head of the inlet 0.30. Lunched. Shifted the depôts Wind, W.N.W. 3 o.m.s. that had been previously carried out from the cart to the sledges, and started 1.10. P.M. Ascended a gradually sloping hill for about 13, then descended a steep incline, arrived on a fresh-water lake about 2' long and 1' or 12' broad. Camped on the north shore at 5 p.M. The snow during the march Wind, N.E. 1 o.m. was soft and deep, adding greatly to the fatigue of dragging. Mr. De Bray Hours marching, 9. Course, MG. N. 4 W Distance, 91. Walked, 11.

Tuesday, 5th April.

5.40. Started. Double banked the sledges and dragged them up a steep Temperature, hill; soon after descending the opposite side, entered a ravine running in a wind, Vble. 1 o.z. W.N.W. (true) direction for 13 when we were stopped by a perpendicular bank of snow about 30 feet high extending across the ravine. To surmount this obstacle, we took the sledges up the most sloping side of the bank we could find; in three trips 39 men had as much as they could well manage to get the "North Star" up, the weight per man not exceeding 55 lbs. Soon after we entered a branch ravine, trending N. by W. (true) ½; the ascent being too steep to manage it single-handed, at 10.30 we again double banked, and by 11.50 had all the sledges up to the entrance. Lunched Temperature, +5. Wind, W.N.W. 3 o.m.s.

0.30 P.M. Proceeded across an undulating stony plain S. by E. (c.) N.W. W. (true.) Camped at 4 r.m. having only made about 5 good, after as heavy a day's work as I have yet seen in my travelling career.

Wednesday, 6th April.

7 A.M. Started; course the same as yesterday, the distance across the 7 A.M. Started; course the same as yesterday, the distance across the course, M.G. N.W. plain is about 4'. 9 A.M. Entered a branch ravine trending N. by W. (true) Distance, M.G. N.W. ½, then the main branch N.N.W. (true) for 1'. From this by a steep ascent we entered another plain, across which we steered N.W. ½ N. Temperature, -10. (true), S. (c.) Lunched 11.45 A.M. Proceeded 0.15 P.M. The weather was very thick and misty; this with a strong breeze and fall of snow in our faces prevented our seeing any distance; reminding of the old complaint of Arctic and glacier travellers, viz. "The want of some object on which to fix the eye, and the deceptive appearance both in size and distance of objects seen over an unvaried surface of snow." An unsuccessful chase after a herd of musk oxen was a relief to the monotony of the march. Distance across plain about 4'. At 2.30 P.M. by a steep descent entered another ravine, which trended for a short distance W.N.W. Hours marching, 1 Camped, 142. (true), then W.S.W. (true), then turned abruptly to the northward (true). Camped, 142. (true), then W.S.W. (true), then turned abruptly to the northward (true). About 1' up the latter branch we camped at 4.45 P.M.

Temperature, + 1. Tent + 6. Wind, N. 3 o.m.s. Hours marching, 9.40. Lunching, 40. Camped, 13.40'. Course, M.G. N.W. Distance, M.G. 5. Walked, 8.

Temperature, -10.

Temperature-10. Wind, North, 3 b.c. Hours marching, 94. Lunching, 1. Camped, 141. Course, M.G. N.W. by W. Distance, 5' or 6'. Walked, 8.

Thursday, 7th April.

7 A.M. Temperature. - 20. Wind, N.N.W. 35, be.q.z.

Noon.
Temperature, —18.
Wind W.N.W. be.q.z.
Hours marching, 3½.
Detained.
Course, M.G. N. ½ N.
Distance, 2′.

Detained by bad weather Temperature during day from -16 to -25. Wind, N.N.W. 5.9 b.c.z.

8 A.M. Temperature, + 16. Wind. N.N.W. 5 b.c. q m.r.

1 30 mm. Temperature, + 5. Wind, N.N.W. 5 b.c.q. r.

6 r.M.
Temperature, -7.
Wind, N.N.W. 3 h.c.
Hours marching, 81.
Lunch, 1h.
Camped, 15h.
Course, M.G. N. 1 W.
Distance, 6'.
Walked 71.

7 A.M. Temperature, + 14. Calm, o.b.

2 r.w Temperature, + 9. Wind, S.W. 2 b.c. 7 A.M. Received the depóts from Captain Kellett's sledge, and an additional hand, John Halloran, A.B., to assist us. Started; Captain Kellett and his crew assisting us. Cleared the ravine in about an hour, and commenced the ascent of a gradually rising plain, course N. ½ W. (true,) S.W. by S. (c.) The snow was soft and deep, the wind also blowing strong against us; our pace was little better than a snail's, even with the extra assistance of the "Erin's" crew. Consequently, when the captain parted company at 10.30 A.M., finding we were amongst stony ground, and the drift preventing our seeing the patches in time to avoid them, we pitched the tents to await a change of weather. Several of us were frost-bitten about the face, Bacon severely on both wrists. The highest temperature in the tent during the day was—18'.

Friday, 8th, Saturday, 9th, Sunday, 10th April.

The wind during these three days lulled at intervals, so much as frequently to induce us to think of starting, when it again freshened up too much to face at the present low temperature, on such bad ground. Commander M'Clintock suffered severely from snow-blindness. All hands complain of cold feet; the luxury of a hot cup of tea is much appreciated.

Monday, 11th April.

Much to the gratification of all hands, who declared the hardest day's work was preferable to this protracted confinement (8 people cooped up in a small tent 10 feet long by 6 feet 6 inches broad for 3\frac{3}{4} days), the wind lulled sufficiently to allow us to dig our sledges out of the drift in which they were buried and start at 8.30 a.m. Steered over an undulating plain N.\frac{1}{2}W. (true) S.W. by S. (mag.) As it was still too thick to see more than a few hundred yards round, we were much annoyed by frequent patches of stones; to cross them we invariably had either a "standing pull," or, as was more frequently the case, were obliged to double bank. Parry says these patches of stones, from the relief they offer to the otherwise unvaried surface of snow, forcibly reminded him of the description of the oases of desert. From the curses freely lavished on them by the men, such was certainly not the case with these.

1.30 P.M. Lunched. A. Surry I found was quite exhausted with fatigue and the protracted confinement to the tent, which probably has more effect on a large man like him than on a smaller man.

2 P.M. Started. The stony patches and consequently the labour greatly increased during the afternoon march. 3. Crossed a small ravine; double banked to ascend it. The evening was very fine, a change for the better much appreciated by all of us. Camped 5.30 P.M. at the entrance of a shallow ravine. Gave Surry a dose of aromatic spirit of ammonia and an opium pill.

Tuesday, 12th April.

The weather was beautiful to-day. Spread our robes and wet bags out to dry; before starting got the sheers up and bent the robes and bags to the yard, hanging the rest of our wet gear about the sledge. Surry was better this morning; he was of no use at the sledge. Started 8 A.M. The sledges when seen moving along a ravine very much resembled a perambulating Rag Fair; the fine weather has put all hands in capital spirits. From a hill near our encampment we saw the land of Sabine Island, and shortly after a cairn built by Commander M'Clintock in the autumn, thus proving most satisfactorily the correctness of his dead reckoning in the constant bad weather we have had since leaving the ship. This we passed at 9.30 A.M. Our course then lay over a tolerably level plain, the best travelling we have yet had; only an occasional "one, two, three, haul" being heard to-day, previously it had been almost incessant. Our course was N.N.W. (true) S. by W. (c.) for about 3½, when we passed another small cairn. Lunched close to it at 1.30 p.m. Proceeded at 2.10 on the same course for a slight hollow in the furthest hills about 13%. conspicuous object on this plain was a small hillock about 20 feet high, on which De Bray built a small cairn. 3.10. Double banked over some stony ground; then descending a steep hill entered the last ravine. A fresh

breeze springing up we trimmed our robes and bags to supply the place of a sail and made rapid progress. This ravine trended S.W. by S. (c.) N. (true) and is about 4' long. At 5.30 our further progress down the ravine was stopped by a perpendicular bank of snow 30 feet high extending completely across. After retracing our steps for some distance we double banked, and after 3 hours hard work succeeded in getting the sledges up We were then obliged to drag the sledges along the sloping a steep hill. side of the hill, a sharp look out being kept so as to slip the track belt in time, should the sledge, as was not improbable, "fetch way" down the hill. Camped at the bottom of the ravine about I' from the beach at The cart is about 1' to the eastward. All hands were 7.10 P.M. very tired from this last drag. Surry was quite exhausted. I thought we Temperature, -14. Wind. SS.E. 4 b.c. should have had to carry him back to the ship, not a pleasing idea, as he flours marching, 101. weighs about 220 lbs. I gave the same dose as last night. The idea that Lunching, 2my prescription was a correct one I believe did him more good than the Course, M.G. N. by W. Distance, 9½. medicine.

Wednesday, 13th April.

The land on the opposite side is apparently farther off than Parry has Temperature, -12. Wind, S.S.E.3 b.c. laid it down. I transferred three six-day depots to Roche's sledge and gave him orders to steer due north from the cart till he was near enough to the Despatched Mr. Roche to land to judge what would be his best plan for carrying out these depots, Sabine Island. which were to be deposited on the most conspicuous point he could find within five marches of the cart, leaving a conspicuous mark near the spot; and also on his return to the cart to leave directions for making the depôt for the use of the party about to proceed on that duty, should they have left the ship before his return.

8.30. Accompanied the "Beauty," leaving Surry behind. Exchanged three hearty cheers with Commander MClintock's division, which parted company and proceeded to the westward, all well and in good spirits. I gave Mr. Roche my chronometer, exchanged cheers and parted company at 10 A.M. with the "Beauty."

Returned and took a depôt of 12 days' provision, which were buried under the cart. Lunched at the now almost deserted spot where our tent was pitched; the contrast between the bustle and noise or the morning.

the present silence was very striking. I enjoyed my lunch in the sun, which Temperature in shade, -2.

"in sun or snow, +15.

"" on buffalo robe, +20.

"" on buffalo robe, +20. Found a considerable difference between the work of wind, S.E. 2 b.c. yesterday and to-day, the last 1½ hour's work of yesterday occupied us only Commence my return. Several deer or musk oxen tracks showed that some of those Distance, 6. animals had crossed our late path early this morning. With the exception Walked, 63.

The property of the contraction of the contr of the musk oxen seen previously, these are the only signs of animal life. Temperature, -7.

Vegetation on this northern shore of the island is very scarce. 6. Camped. Wind, S.S.E. 3 b.c.

Hours marching, 41.

Thursday, 14th April.

Started 6.30 A.M. Surry rather better, but unable to drag. Passed our encampment of the 11th at 9.30 A.M. After leaving it steered Camped, 134. more to the westward than on the outward journey; found the road a little improved. Noon; lunched. 12.30. Proceeded. 1.30. Passed "Detention" encampment; shortly after entered the ravine. Saw a recent fox Noon. Temperature, -5. track. 3 p.m. Passed our encampment of the 6th. 5.30. Camped on the Wind, N.W. 3 b.c. plain above the ravine, up which we had a heavy drag.

Friday, 15th April.

6. Started; having previously built a small cairn to mark the southern Lunching 1. Camped, 12\frac{1}{2}\frac{ entrance of the ravine. Steered across the plain for the next ravine, Course, M.G. which we entered at 8.30 A.M. The wind and drift increased very Walked, 17. much; for the first time since leaving the cart could not see the old track. After leaving this ravine we got amongst stony ground, and not being able Wind. S.S.E. 3 o.m.s. to pick a road camped 11 A.M. Bathed our eyes in weak spirits and water, to relieve the inflammation caused by the glare and drift.

Saturday, 16th April.

The wind shifted during the night to S.W., and then to N.W.; as this was Course, M.G. S.S.E. Distance, M.G. 5' or 6'. into the door of the tent we were soon covered with drift. About 3 P.M. the wind lulling slightly we started. The drift was so thick that I had great Temperature, -25 Wind, N.W. 7. 8 b.c.q.z.

Journal of Lientenant Vesey Hamilton

Accompanying
Mr. Roche, and
preparing depots
&c. 6.30.

Wind. N.N.W. 2 b c. Hours marching, 11.

Temperature - 6. Wind, S.S.E. 6. 9 o.m.s. Hours marching, 6.

Temperature, +29.
Wind, N.W. S. b.c.q.r.
Hours marching, 4.
Camped, 20.
Course, M.G. S.E. by E.
Distance, 4'.

S A.M. Temperature, - 16. Wind, N.W. 3 oan.s.

Hours marching, 10. Lanching, 4. Course, E. 6. S. by E. 9. Distance, 15'.

April 4th till 13th. ... 13th till 17th.

> Journal of Lieutenant Bedford Pm.

difficulty in choosing a road amongst the stony ground. Entered a ravine trending E.S.E. and W.N.W.; the drift here completely blinded us. I was compelled to encamp at 7 p.w.; the temperature was—29°, the lowest I have registered this cruize. The force of the wind at this temperature is felt through any quantity of clothes; some of the men were quite benumbed waiting while I was picking a road.

Sunday, 17th April.

Started 8.30 A.M.; the weather was thick and gloomy. It was very fortunate that I camped last night, as not 30 yards from our tent was a perpendicular bank of snow 30 feet high over which we should have fallen, as the drift was too thick to see five yards ahead, and as there were very large stones at the foot of the bank, the sledge must have been smashed. To avoid this we were obliged to keep well up the sloping side of the ravine, which was so steep that three men were obliged to keep their backs firmly set against the lower side of the sledge while the rest of the crew dragged it along. We went on in this manner for about ½ and then descended to the bottom of the ravine, where we found a tolerable road. Arrived at the lake at noon, and at the head of Bridport inlet, where we lunched at 2.30 P.M.

The late northerly gales have almost cleared the land of snow. 2.50.

Proceeded. 6.50. Arrived on board.

From ship to cart cart to ship	ES.	M. G. 44 46	Walked. 50 50
Total in geographical miles	-	90	100

R. VESEY HAMILTON.

No. 10.

JOURNAL Of the PROCEEDINGS of Her Majesty's Sledge "John Barrow," detached from H.M. Ship "Resolute," between 10th March and 19th April 1853, under the command of Bedford C. T. Pim, Lieutenant.

ORDERS to Lieut. B. C. T. Pim, H.M. S. "Resolute,"

By Henry Kellett, Esq., C.B., Captain of H.M. S. "Resolute."

HAVING appointed you to the command of the parties about to leave the ship for the Harbour of Mercy, consisting of seven men and one runner sledge, and one officer, two men, five dogs, and one runner sledge, and being desirous that these parties should leave as early as practicable, they have been equipped, for encountering the low temperature that may be expected, with every thing suggested by the most experienced that the ship can supply, and with as much provisions as they can drag.

Being in all ways ready, you will proceed with all despatch to Cape Providence, pick up your depôt, or as much of it as you can carry with safety, and proceed along the coast, taking advantage of the first fair weather to cross the strait for the Harbour of Mercy. To assist you in your first start, I have placed under your orders an officer and 10 men, who will have directions to assist you some distance on your way towards Cape Providence.

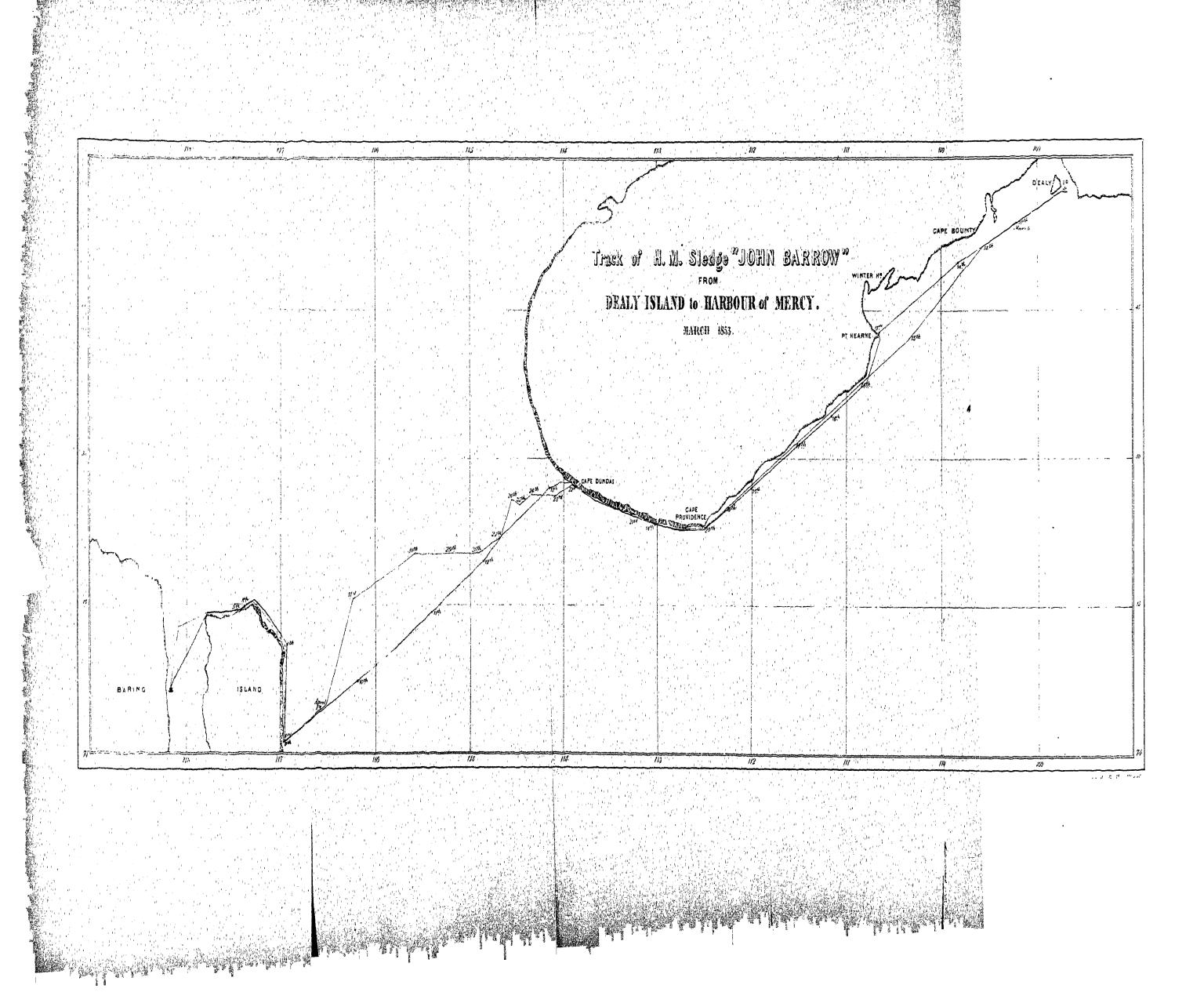
The first prominent object of your journey is to communicate with the

ships of Captain Collinson's expedition.

2d. Failing to communicate, to find out, either from records left at Harbour of Mercy, or from natives, what has become of them, in what direction "Investigator" has gone.

3d. To send me from Harbour of Mercy, on your arrival there, all the information you can collect respecting these ships, with a report of your own immediate movements.

The following instructions are intended to assist you in carrying out the above service, and for your guidance in the probable contingency of the "Investigator" having left the Harbour of Mercy. 1st. You are to be extremely careful of the health of your crew; in this you will be ably assisted by Dr. Domville, who has handsomely volunteered to accompany you, and whose advice you will seek and follow. 2d. You will be careful not to overload your sledges, so as to injure them, your men, or animals, not to waste the provisions by being obliged to get rid of any in consequence.



					1	f	>
			4				
	•						
				•			
							,

3d. On your arrival at the Harbour of Mercy you will show these orders and deliver the accompanying despatch to Captain M'Clure, and in his absence to any other your superior officer, following his orders for your future guidance. 4th. Should "Investigator" not be at the Harbour of Mercy, you will carefully examine all cairns for records, and if by any of these records you find the direction she has gone, you will follow her in that direction, as far as your provisions will admit. Should there not be any record found giving her direction, you will proceed to the eastward, and down Prince of Wales' Strait to the position of her depôt; should the depôt be found perfect, you may be assured that she has gone westerly and southerly for Behring's Straits (should the depôt have been removed you will only go as far as your own resources will allow, and not trust to obtaining game. You will complete your provisions from this depôt, stating in the record you will leave there that you have done so, the quantities and species, stating the same in all subsequent records. Being thus replenished, you will proceed towards the south point of Baring Island, in which vicinity you will probably meet both "Enterprise" and "Investigator." You will not fail to ascend the high point from which you will have an extensive not fail to ascend the high point, from which you will have an extensive view, and also to visit Capt. M'Clure's "Possession Staff," with black ball and record, which he describes in his despatches as being in lat. 71° 8' N. long. 112° 48' N. From the Esquimaux also, in your passage southerly, you will obtain every information, being careful in your communication with them that none of your party give any cause of offence. Your crew must not be allowed to communicate with them, except in your presence. will not give them spirits, and will leave their neighbourhood as soon as you have obtained from them all you require. I have fully weighed your proposition to march round the island, which is in my opinion impracticable with your force; you will therefore clearly understand it to be my orders that you do not attempt it; you will return to your ship by the route you go from her. Any records you find at the Harbour of Mercy you will copy, endorse the originals, replace them, depositing with them one of those you are supplied with. The copies, with your own plan of proceedings, you will send back to me by Dr. Domville, who you are not to detain, nor detach on any other service. For his return to his depôt at Cape Providence, you will provision him for 14 days. Sir Edward Parry states in his voyage that the ice in the strait was observed to be in motion on 20th June. will therefore be on the north side of the strait before that time, bringing back any provisions that you may not have had occasion to use. I have made these orders as full as possible, but still they may not embrace every contingency; I, however, place full confidence in your discretion, having a full persuasion of your ability to carry out this service, and of your zeal to attempt anything for the furtherance of the object of the voyage.

Given under my hand on board H.M.S. Resolute, Winter Quarters,

Dealy Island 9th March 1853.

		Signed)	HENRY	Kellett,	Captain.
М	EMC	RANDA.			
		Lat.	Long.	\mathbf{v}_{ar} .	
Dealy Island -	-	74.56	108.53	143°	E.
Winter Harbour -	-	74.48	110.52	128	
Harbour of Mercy -	~	74.06	117:54	110	
Princess Royal Islands -	_	72.46	117.54		

Variation to be used in crossing strait 119° E. compass course from east point of Harbour of Mercy to Cape Providence, N. 40° W. Signed, H. K.

> Lieutenant B. C. T. Pim to Captain Kellett, C.B. Her Majesty's Ship "Resolute," 27th August 1853.

I have the honour to report my return to the ship with the party under my command, April 19th, 1853, having succeeded in communicating with H.M. Ship "Investigator," at present in the Harbour of Mercy, Baring

The commencement of my journey was unfortunate. When scarcely half a mile from the ship, while crossing the hummocks of Dealy Island, the large sledge fell over on its side and was broken; another was substituted, but considerable delay was the consequence. A much longer

detention followed: during the night (March 10th) the wind freshened from the northward, and before morning blew a gale, which continued without intermission three whole days, and necessarily confined us to the tents. Fortunately the temperature rose from 51° to 36°, at which it remained.

The snow-drift soon accumulated around the tents, and formed a sort of embankment, which not only kept them firmly fixed in spite of the violence of the storm, but also assisted to exclude the piercing external air, which penetrated the inner lining and reduced the temperature of the interior to -20° . When the lamps were lit for the purpose of cooking it rose to zero, and even smoking made a difference; which fact induced the men to keep themselves almost constantly employed expending to bacco.

The morning of the fourth day proved fine to the great delight of all, but it was noon before the preparations for starting were complete, the cramped and benumbed state of the men after this long period of inactivity causing the delay. I am happy to say, that no very serious consequences arose from the inclemency of the weather. Sergeant Rd. Hobbs was the only sufferer, and him I was reluctantly obliged to send back.

sufferer, and him I was reluctantly obliged to send back.

Near Point Hearne I detached Mr. Roche and party, with orders to return to the ship; and I must take this opportunity of mentioning that

officer's zeal and cheerful alacrity as deserving every praise.

At Cape Providence my autumn depôt was found partially destroyed by bears, those destructive animals having broken open and rifled an iron case, besides injuring minor articles less strongly secured. Leaving a small depôt for the return journey, I pushed on for Cape Dundas, travelling over a fine level floe similar to that described by Captain M' Clintock when searching the same coast in 1851. At Cape Dundas another small depôt was buried. From the summit of the cliff I had hoped to obtain a good view of Banks Land and the intermediate floe, but was disappointed in consequence of the hazy state of the weather. Upon this high land a herd of musk oxen were observed, but although one was wounded and chased a considerable distance I could not secure it—a want of success attributed by the men to the visit of a solitary raven, which flew slowly overhead uttering its discordant croak.

The passage of the "Straits" proved even worse than was anticipated on board: hummocks followed hummocks in endless succession, over which I had to employ the whole force to drag one sledge; sometimes half the baggage was carried first and the empty sledges sent back for the remainder, and in one place it even became necessary to carry the things, as wood and iron could not have withstood such a test of strength. It afterwards proved that a better road lay to the right and left of our course, but the constant hazy weather limited my view to so short a distance that I was unable to see or avail myself of either.

On the morning of the seventh day, after leaving Cape Dundas, the large sledge was again broken, no doubt weakened by the constant straining during that time. Upon examination, I found the damage would require some hours to repair; and as time was of the utmost importance I determined to push on with the dogs for the Harbour of Mercy, leaving Dr. Domville with written directions to return by easy stages to Cape Dundas (distant 15 or 18 miles), taking with them the provisions, and there await my return.

The weather after the accident improved, as did also the floes, and although my route was circuitous in order to avoid the hummocks, I was enabled to make good progress. On the 6th April I arrived at the Bay of Mercy, and late in the afternoon reached H.M.S. Investigator, where, the vicinity of fellow-countrymen not having been suspected, my arrival

caused the utmost surprise.

The recital of proceedings since parting company with the "Herald" in Behring's Straits contained a series of hair-breadth escapes, and a full share of hardships. The crew had been on short allowance of provisions since Oct. 1st 1851, 11b meat and 3 of flour being the principal rations, a miserable pittance for hearty men in these bleak regions, where a more than usual amount of animal food is required. Preparations for the departure of half the ship's company were nearly completed; they were

to leave on the 15th inst., a part wending their way to Cape Spencer with the hope of ultimately reaching the whalers for conveyance to England, while a smaller party travelled up the Mackenzie, and through the Hudson's Bay territories for the same destination. My timely arrival, by pointing out a nearer asylum, prevented the necessity of undertaking such long and hazardous journies; the route therefore was changed, but the date of departure continued the same. With the remainder of his crew it was Captain M'Clure's intention to await the coming summer, during which it was expected the ship would be freed and effect the N.W. passage already discovered, and both officers and men looked hopefully forward to the accomplishment of so truly national an object, notwithstanding their long period of service and the hardship and privations which they had endured in the cheerless regions of the Polar Sea. Should this plan fail, Captain M'Clure would abandon his ship the following spring, and travel to Port Leopold, where he would find sufficient resources to enable him to reach home in safety.

During my short stay, my time was fully occupied in relating the occurrences of the past three years, even the most trifling things being of

interest to men so long isolated from the world.

The 8th inst was fixed for my departure, and Captain M'Clure having decided to visit our winter quarters and communicate personally with yourself, we both started on the morning of that day. James M'Donald, A. B., a sufferer from scurvy, was placed under my charge for conveyance to the "Resolute"; he bore the journey admirably, and even improved in general health, his only regret being his inability to make one of those to remain by the ship. The temperature on leaving was —41°, but the weather was now beautiful and proved continuous; the return journey was therefore comparatively easy, and by avoiding the hummocks, I was enabled to make good progress. On the morning of the 14th I arrived at Cape Dundas, where I found Dr. Domville encamped, with all the provisions safely landed; the crew had been successful in shooting five musk oxen, a most acceptable supply and no doubt the salvation of the dogs, which were now on the verge of starvation. At Cape Dundas I transferred the dog sledge to Dr. Domville, giving him directions to carry the intelligence of the success of the journey to you with all expedition. At the same time I started myself with the men, the large sledge being as good as ever, which Dr. Domville informed me was chiefly owing to the zeal and activity of Joseph Gibson and Joseph Parr. On the 19th I arrived on board (when I found that Captain M'Clure and Dr. Domville had only preceded me two or three hours), the whole party I am happy to say in excellent health and ready for any service.

I have purposely omitted any description of the coast of Melville Island; it would be superfluous after the detailed accounts of Sir Edward Parry and Captain M'Clintock. Game was not abundant; at this season probably the animals continue inland. About 25 musk oxen were seen, and a few hares; as mentioned above five of the former and three of the latter were

shot.

"Banks Land" is high and precipitous, bearing a striking resemblance to the coast line between Capes Providence and Dundas; it however appears barren. I did not observe any vegetation until the cliffs were passed; then indeed the land became low and undulating and wore a different aspect, the dwarf willow was very abundant. I also found coal, about 40ibs. was gathered in a very few minutes; a more lengthened search would no doubt have been rewarded with a plentiful supply. Traces of deer proved that they frequent the vicinity, but none were seen; I was equally unsuccessful when following the very recent track of a bear and two cubs.

I shall now offer a few remarks upon the state of the ice in Banks Strait. To the westward of a line drawn from Cape Dundas to Cape Hamilton, I could detect nothing but heavy unbroken old floe, appropriately named by Captain M'Clure "stupendous pack;" it was precisely as described by Sir Edward Parry, "resembling hill and dale;" some of the hills were 40 or 50 feet high and entirely denuded of snow. To the eastward of the above line there were many large pieces of this floe, but the general character was that of young ice, while off Cape Providence nothing but continuous young ice was to be seen. The hummocks it is almost impos-

sible to describe; they were very heavy and formed of thick ice, from which I infer the Straits were open at a late period of the year. The range over which I travelled must have been formed by considerable pressure, caused, I imagine, by a meeting of the tides. During last summer there was undoubtedly a considerable body of water in the Straits, sufficient I dare say to effect the passage, had not an immense floc completely blocked the entrance of the "Harbour of Mercy," and thus prevented the "Investigator" from making her escape.

Having commenced travelling somewhat earlier than usual in these regions, it may not be amiss to offer a few remarks upon the expediency of doing so as a general rule. Experience has proved that the intense cold of early spring may be successfully combated by adopting proper precautions, and I still adhere to the opinion expressed in a former letter, that, if necessary, the 1st of March is not too early to start; on the 17th of that month, 1850, while serving on board the "Plover," I set out on a journey which occupied 57 days without even a tent. It is however questionable whether there is any advantage to be gained by starting so very early in the season, as the extra weight of food and clothing necessarily delay the sledges considerably. A short journey, indeed, say 400 or 500 miles with dogs instead of men, could be most successfully performed during the month of March, or even earlier in cases of emergency. The inner tents I found to answer the purpose for which they were intended; they could not have been more severely tested than during the storm mentioned above when the temperature was 36° below zero.

I cannot finish this letter without mentioning the extraordinary performance of the dogs. These useful animals dragged about 1,000 lbs., and travelled with that load as fast as a man could walk; two men were attached to the sledge, but their services were only required over hummocky ice, where, of course, it would have stopped but for their assistance.

I have now to recommend the men serving under my command to your favourable consideration; where all did their duty alike it would be difficult to make a distinction. I shall not therefore attempt to do so, but merely state my entire satisfaction with their conduct during a journey diversified by many trying vicissitudes.

I have, &c. B. C. T. Pim.

JOURNAL.

Thursday, 10th March 1853.—8.30. A.M. Left the "Resolute," accompanied by the captain and officers of both vessels. The thermometer at 6. A.M. showed — 51°, but at starting had risen to —45° — 41°; this intense cold, however, did not prove inconvenient, the weather being perfectly calm. Upon passing the hummocks \(\frac{1}{4} \) of a mile to the southward of Dealy Island, my sledge fell over on its side, and all the poppetts were broken short off; this accident occasioned considerable delay, but at 11 A.M. the stores having been packed upon another sledge, we again proceeded. At noon the captain returned to have another sledge prepared, the one at present in use showing symptoms of weakness. At 1 parted company with the officers and men who had assisted us thus far on our road. At 4 I despatched Mr. Roche to the ship with one man and the dogs, to bring out the new sledge early the following morning. 5.30. Encamped about eight miles W.S.W. of the ship. The spirit lamps of the auxiliary party broke down at the first trial, and as every endeavour to repair or patch them up proved fruitless and occasioned some severe frostbites, I was reluctantly obliged to burn the spirit in an open tin, a very much more expensive mode of cooking.

Friday, 11th March.—During the night a breeze sprang up from the northward, which towards morning freshened into a heavy gale; the snow drift was so thick that an object 15 yards distant was completely hidden from view; we were therefore closely confined to the tents, no one being able to face the breeze. The following day it blew furiously, without intermission; at night occasional lulls in the storm gave me a hope of release the next morning, but disappointment followed, and Sunday was also spent as the two previous days had been. The gale, however, was broken, and

Monday, 14th March, proved fine, to the great delight of all the party, who were heartily tired of so long an imprisonment. During this detention of three days and four nights, the tents, although much shaken, afforded good protection from the storm; the snow-drift rapidly accumulating around them soon formed a sort of wall, and thus at once fixed the tents firmly in their position, and added considerably to the warmth of the interior. The temperature in the open air averaged - 36°, inside the tents it was - 20°, but we were enabled to increase it to zero when cooking; and even smoking made a considerable difference. I shall not enlarge upon the misery of this detention, suffice it to say the hardship was borne in the best spirit. 9.30 A.M. Mr. Roche arrived with the new sledge, and a letter of condolence from Captain Kellett; it was noon, however, before I was enabled to start, as the men were completely benumbed after so long a confinement in their bags. At 6 encamped about 3 miles S.S.E. of Cape Bounty, weather calm and clear, temperature - 26°. Although keeping some distance off shore, I found the young floe much broken up, and consequently our progress was less rapid than I had anticipated.

Tuesday, 15th March.—9 A.M. Started; as we advance, the leads (or

Tuesday, 15th March.—9 A.M. Started; as we advance, the leads (or open spaces of clear ice) in the young floe increase considerably in size, and prove good travelling, which with the assistance of a light easterly wind, just filling the sails, enable us to make rapid progress. At 6, when we encamped, 15 miles had been accomplished, making our position about 6 miles E. by S. of Point Hearne. Weather thick and misty, temperature

- 25°, the land indistinct.

Wednesday, 16th March.—This morning I determined to part company with the auxiliary party, and therefore ordered Mr. Roche to proceed to Point Hearne with the depôt prepared for that place, and then make the best of his way to the ship. One of the men belonging to my sledge, Sergeant Rd. Hobbs, R.M., being very unwell from the effects of our late confinement, I was obliged, most unwillingly, to send him back, taking John McLean, A.B., a volunteer from Mr. Roche's crew, in his place. The sergeant, who is an excellent man, was much affected by this decision, and begged hard to be allowed to go on, which, of course, could not be permitted. 10. Exchanged cheers and parted company. Aided by a light casterly wind, we soon lost sight of Mr. Roche's party, and at 3 reached the old floc at the western extremity of the hummocks off Point Hearne, where some difficulty was experienced in getting through, after which we proceeded close along the land. 6. Encamped near the grounded hummocks on the beach, having accomplished about 10 miles. The wind late in the afternoon drew round towards the north, the weather cleared, and the evening turned out a beautiful one. Temperature — 23°.

Thursday, 17th March.—9 A.M. Started. By keeping close to seaward of the hummocks found a good road; the sledges appeared to drag heavily without the sail, but as the morning advanced, a light easterly wind helped us a little; at noon it freshened, drew round to the northward, and sent them along at a good rate. 4. Observed a herd of musk oxen on the hills; started in pursuit, leaving orders to encamp at 5.30.; arrived within a \frac{1}{4} of a mile I was seen by the look-out bull, and the whole herd eight in number were instantly on the alert, and proved too wary to allow me sufficiently close to ensure killing one of them. Shortly afterwards they gallopped off, and I returned, luckily finding the tents, which were pitched not far from the beach, as, in the mean time, the wind had freshened considerably, with the usual snow-drift, and before midnight blew a gale, giving rise to the pleasant anticipation of another three days' detention. Wind N.N.W., temperature — 18°. At noon, by placing the thermometer in the

sun, it rose 6°.

Friday, 18th March.—A strong gale from N.N.W., accompanied by clouds of snow-drift, necessarily confined us to the tents, but a temperature of —5° made this imprisonment much more endurable than the previous one. Late in the afternoon (4 p.m.) the gale moderated, and as I was extremely anxious to obtain a supply of beef for the dogs, a party of volunteers with Dr. Domville at their head were despatched to have another trial at the musk oxen. Just before dusk they returned unsuccessful, having found the herd quite as much on the alert as yesterday. Wind moderate from the N.E.

Saturday, 19th March .- S. Started; marched close to the hummocks and found the floe still smooth and good; made rapid progress before a N. Ely. wind. Noon. We are now approaching Lieut. Hamilton's depôt, and to avoid passing it broke through the hummocks and proceeded along the beach; the road here proved very different from that we have left. Soft snow, into which the sledges sank up to the battens and occasional patches of gravel, delayed us much. At 5.30 the weather became so thick that I was obliged to encamp to avoid missing the depót which is within a short distance of us. Temperature zero, thick snow.

Sunday, 20th March .- The morning proved clear. Cape Providence very distinct about fourmiles, the depot also plainly visible about a quarter of a mile ahead. Sent Dr. Domville on with the "John Barrow," while I proceeded with the dog sledge to pick up Mr. Hamilton's depôt; found it in excellent preservation, not a sign of any animal having been in its vicinity. Packed the provisions on the sledge, and started for the Cape. 10.0. Arrived and found the men busy unpacking the depôt; they reported sad havoc among the provisions, evidently from the visit of bears and foxes; some of the preserved meat tins were found a quarter of a mile to the westward of the Cape. A potatoe case was bent double and completely rifled of its contents. A wooden box also broken open and the greater part of its store gone, besides many useful articles of my own. The following is a list of provisions lost or destroyed:-

Preserved meats, 52lbs.; biscuit, 112lbs.; cocoa, 5lbs.; sugar, 14ozs.;

tobacco, 1lb. 12ozs.; rum, 2 galls.; spirits of wine, 11 galls.; stearine 36lbs. During the rest of the day the people were employed packing the stores upon the sledges, and preparing a depót to be left for our return. In the meantime I ascended the cape, and found the cairn and staff undisturbed; the little bottle, however, was nowhere to be found, but, as the hole in the cairn into which it had been placed was evidently the abode of a fox his marks being plainly visible, I came to the conclusion that the anima must having taken it away. The cairn nevertheless was carefully removed stone by stone, but without finding any trace. On returning to the tents the depot was completed. It consisted of the following provisions:-Preserved meats, 44lbs.; pemmican, 40lbs; biscuit, 50lbs.; bacon, 212lbs.; cocoa, 5lbs. 8ozs.; sugar, 5lbs. 8ozs.; tobacco, 3lbs.; rum, 2 galls.; some spare clothing, mocassins, dogs' meat, and a Minić rifle with bullets.

The sledges were also stowed, that dragged by the men carrying a weight of 1,438lbs.; while the other drawn by the dogs was loaded with 1,288lbs. consisting of 40 days' provisions, fuel, &c. for three men, besides dogs' meat, and some bacon and penimican. The weather during the day has been remarkably warm (+10,) with an increase of 6° or 8° in the sun. Wind light from the eastward, weather misty and hazy, with occasional

Monday, 21st March.—Instead of rebuilding the cairn upon the summit of "Cape Providence," I placed the staff and flag upon the hummocks, as affording a more conspicuous mark to Dr. Domville on his return; a tin containing the usual notice was lashed to the pike. 9.0. Started under sail, with a fair north-easterly wind. The floe here is very good, the best I have seen, forming a narrow strip from the base of the cliffs about 600 or 700 yards to seaward; where nothing but broken up ice accumulated to a considerable height could be seen. The sledges travel as fast as the men can walk, while I beat up the beach with the hope of shooting a hare or two for the dogs, which I am now obliged to feed upon preserved meats. 6.0. Encamped, having accomplished about 14 miles. The search for game unfortunately proved unsucessful, not a single animal having been scen. Shortly before pitching the tents, the "wall" described by Sir Edward Parry was passed; it is now as related in Captain M'Clintock's journal, merely a pillar, and appears rapidly falling to pieces. Weather misty. Temperature + 20, every one of the party complaining of this unusual degree of heat

Tuesday, 22d March.—8.0. Started; the wind, which here appears to follow the trend of the land, continues fair. Hoisted the sail and made good progress over an excellent floe, which, however, perceptibly decreases in width as we advance; the boundary-line of hummocks is more and more rugged and intermingled with very old floe pieces, like frozen waves. solitary raven flew near the sledges, an event deplored by the men as an ill omen. 5.30. Encamped close to a cliff, which (as the narrow strip of smooth ice here almost ceases, just as described by Captain M'Clintock,) I take to be Cape Dundas. Observed the recent track of a bear. While the party were pitching the tents, Dr. Domville and I walked or rather scrambled to the top of the cliff, and came upon a herd of 11 musk oxen; I had a shot with my only bullet; a cow was the victim, but after falling apparently disabled, she got up and made off with the rest; having no more ammunition with me, she was lost. A subsequent chase, when replenished from below, proved also unsuccessful. The prospect from our lofty position was unfortunately obscured by a haze, which shrouded Banks Land and the floe, and prevented a satisfactory view of either; the little that was seen of the floe was most discouraging, nothing but hummocks and rough ice. Returned to the tents. The men, upon hearing my failure with the oxen, at once attributed the bad luck to the raven, and many were the male-dictions showered upon the ill-omened bird. During my absence a depôt of two days' provisions had been prepared; it was securely buried under the cape, and at a short distance a bamboo staff erected, having the usual notice lashed to it. The depôt consists of pemmican, 1 case; biscuit, 30lbs.; cocoa and sugar, 4 days for 8 men; tea and sugar, 2 days for 8 men; rum, 2 gallons.

Wednesday, 23d March.—At S A.M., started, and commenced the passage of the Strait, the men dragging 1,351 lbs., the dogs 1,201 lbs. Found the appearance of the floe from "Cape Dundas" had not proved deceptive; the ice was thrown up in the wildest confusion and almost impassible, being heavy hummocks of apparently last year's formation. After a day of severe toil succeeded in gaining about three miles. Wind S.E.; weather still misty and hazy, although overhead it is comparatively clear and the sun shines brightly, causing a glare most painful to the eyes. Temperature, - 5°.

Thursday, 24th March.—At 8 A.M. started, found the travelling a little better, large pieces of floe, principally old, intervening between the hummocks. Weather fine overhead, but the same provoking haze prevents my seeing any distance, and from the constant strain to the eyes is bringing on snow-blindness, a malady the pain of which can only be understood by those who have suffered from it. Accomplished about Wind S.E.; temperature, — 12°. four miles.

Friday, 25th March. — At S A.M. started. The floe, if floe it can be called, proved bad indeed: hummocks after hummocks followed each other in apparently endless succession, sometimes composed of very old, then young ice; on the former the surface was so glassy and uneven that the men could scarcely stand, on the latter the snow had filled up the interstices, into which men and sledges sank deeply at every step; in short, after a hard day's work we only accomplished 2½ miles W.S.W., that direction appearing better than the proper road. During the day I was obliged to employ my whole force upon one sledge at a time. One of the men, John Silvey, has taken a violent dislike to pemmican, which is the principal article of diet; although excessively hungry he cannot overcome this aversion, and is consequently unable to drag as well as the others, who enjoy a good meal of this highly nutritious and excellent food. Wind, S.E. Weather still hazy; temperature, — 13°.

Saturday, 26th Murch.—This morning we began work by breaking through some hummocks more formidable than ever; at last it became absolutely necessary to unload and carry our baggage over on the men's backs; it seems wonderful that the sledges have not been broken to pieces long since. After much toil succeeded in getting through, but at 5.30, when we encamped, only \(\frac{1}{2} \) a mile had been gained in a W.N.W. direction, although a large portion of the stores were some distance in advance. Wind S.E-ly, accompanied with snow; temperature, —5°. All the hummocks passed to-day were of young ice, and probably last year's formation.

Sunday, 27th March.—7 A.M. Started, beautiful day, quite calm. passed the depót left last evening; afterwards found the road much better, mostly young ice, the floc pieces of some extent intervening between the III. 40

hummocks. 2 P.M. Pitched the tents and went back with the empty sledges for the depot. 7. Returned to the camp, having altogether accomplished about 4 miles S.S.W. Temperature, -4°.

Monday, 28th March.—S A.M. Started; another beautiful day. Found the floe composed of alternate old and young ice, with hummocks thrown up at their point of coatact, through which it was necessary to double bank the sledges, and break a road. Ascended a large hummock, about 40 feet in height, from which I obtained a good view; about 3 miles to the E.S.E. the floe pieces were of considerable size, mostly young ice, in the opposite direction, on the contrary, the floe was old but also of some extent; I had therefore the mortification to find that I had actually been travelling during the thick weather over a regular vein of stupendous hummocks, when a few miles to the right or left would have cleared the greater part, and brought the sledges upon a comparatively good road. During the day, the mirage had so refracted distant objects that I felt sure Banks Land was plainly visible, but upon ascending the above-mentioned hummock the deceptive appearance vanished, and not a sign of land was to be seen. 6.0 p.v. Encamped, having accomplished about 4 miles W.S.W. Temp.—13°.

Tuesday, 29th March. 8.0. Started; weather thick, with snow; light S.E. Travelled more to the westward than the direct course, with a view of passing the hummocks and getting upon the old floe seen yesterday. 9.0 A.M. Weather cleared; Melville Island, and bluffheadland to the westward of Liddon's Gulf, plainly visible. 9.30. Breeze freshened, set the sail. 11.0 A.M. Arrived at some very heavy hummocks, in crossing which the large sledge fell over and broke every poppet on the right side; the constant straining and working must have weakened them. Unpacked, pitched the tent, and upon examination found the sledge so badly broken as to be unable to proceed without considerable loss of time. I therefore determined to push on with the dogs, as I considered it of the utmost importance to reach the "Harbour of Mercy" as quickly as possible. The following is a copy of my orders to Dr. Dom-

ville on my being obliged to detach him:

" Dear Doctor,

Tuesday, 29th March 1853.

"After our unfortunate accident I consider the only course to be adopted is for you to proceed back again to "Cape Dundas," with the wounded sledge. You must do this by slow degrees, taking the provisions on with you. I consider it best for you to remain there, snugly encamped behind some hummocks and await my return, which will be in less than a fortnight. Be particular in erecting a conspicuous mark with your sheers on the high land of Cape Dundas, as a guide for me. You are perfectly aware of my orders and the object of our journey, and I am sure I shall not find you less zealous in this trying position than you have been since leaving the ship. I shall leave the Harbour of Mercy with the utmost despatch, and perhaps overtake you before you arrive at Cape Dundas.

Yours truly, B. C. T. Pro.

"P.S. Be very careful of the provisions, and do not leave them exposed more than one night on the floc. Should the health of your men, or any other unforeseen circumstance, compel you to return to the ship, you will leave a notice dated, &c., at every encampment as a guide for me. Be particular in having the provisions well secured at Cape Dundas, and be careful that they are all brought to that place."

In answer to the above Dr. Domville handed me the following note:

" Dear Pim, 29th March 1853.

" In the unforeseen dilemma that we are now placed, I consider that the safest and most expedient course to be adopted, is to place the provisions in a strong snow hut on the floe where we now are, erect the sheers upon it, and take the bearing by compass, returning to the ship with the intelligence of our disaster as soon as possible. Your projected plan of transporting the things back to Cape Dundas and awaiting your return must of necessity leave two-thirds of the provisions exposed every night, during this period of at least a fortnight, and that without any other protection than a sail, we having been half that time with two sledges accomplishing our present journey, and consequently of necessity must be more with only one means of conveyance and that a dilapidated one. By this method Captain Kellett will be aware of the delay, and enabled to take such other steps as he may think Yours truly,

W. T. DOMVILLE. expedient.

(Signed)

"P. S. With a light sledge I could reach the ship and return to the provisions in less than a fortnight, the time which you surmise will be the period of vour absence."

In the meantime the wind had gradually freshened and now blew a strong breeze, accompanied by the never-failing drift, but having packed the dog sledge with twelve days' provisions and a depót, and enjoined the men to cheerful obedience during my absence, I parted company and pushed on to the westward. 6.0. Encamped, having accomplished about four miles west.

Wednesday, 30th March .- 8.0 A.M. Started: found the wind fresh from the N.W. with drift; temperature -18°; pushed to the westward to reach 10 A.M. Breeze increased to a gale with clouds of snow drift; the old floc. found it extremely difficult to make the dogs face it. 2.0 p.m. Encamped, frequent frostbites attesting the severity of the weather; however I had the satisfaction of gaining at least six miles, the old floe having been reached about 11 A.M.

Thursday, 31st March.—8.0. A.M. Started; very beautiful day, calm; temperature, 24°. Had a fine view both of Banks Land and Melville Island, which bear a most remarkable resemblance to each other, and appear as if separated by some grand convulsion of nature. As we advance the floe pieces increase in size and afford good travelling. 2.0 P.M. Arrived upon a very extensive young floe which bids fair to reach the shore. 5.0. Encamped, having accomplished about 11 miles W.S.W. As far as the eye can reach towards the western extremity of Bank's Land nothing but a chaos of hummocks is to be seen. To the southward and castward, however, the floes continue extensive; to-morrow, therefore, I shall be obliged to keep in that direction, and hope on reaching the land to find smooth ice, similar to that between Cape Providence and Dundas.

Friday, 1st April.—8 A.M. Started; weather thick and gloomy, with increasing easterly wind. 10.30 A.M. Passed the young ice and came upon a very old floc, resembling frozen waves; hoisted the sail, from which much assistance was derived. 6 P.M. Encamped; distance accomplished about 11 miles S. S. W. Temperature -13. During the day I have been very unwell, strength quite prostrated; scarcely able to walk with the sledge.

Saturday, 2nd April.—Found the wind had freshened to a gale from S.E. with heavy-snow drift, necessarily confining us to the tent, which was not so much to be regretted, as during the night my illness had increased and I could not have moved. The cause of this attack I am at a loss to conjecture, but its effects, great debility, &c., were felt some time. When at its height and in great pain, the captain of the sledge inquired with great simplicity "what he should do if I died," a question by no means

pleasant to a sick man far removed from any assistance.

Sunday, 3rd April.—The morning proved beautifully fine, quite calm; temperature -21°. Having enjoyed a few hours sleep, I determined to push on. 11 A.M. Started; the floes as we near the land becoming smaller, old ice predominating. 5.30. Passed the last old floe piece, and came upon the young ice attached to the beach. I was, however, disappointed in my expectation of a clear floe close to the land, as nothing but hummocks presented themselves. 6.30. Encamped close to the cliffs; proceeded to the beach and buried the seven days depôt and a case of pemmican, near which the yard was crected to mark the place. The land is of sandstone formation and appears extremely barren, not a vestige of vegetation to be seen. Observed an old bear track. Distance travelled about 7½ miles. Banks Land bears the most striking resemblance to the opposite side of the strait, possessing the same bold cliffs in pyramidical shaped masses, with a narrow strip of beach attached to its base. On the north side, however, pasture is abundant, which may be accounted for by its southern aspect.

Monday, 4th April.—Left a record at the depôt and started; weather thick and gloomy with strong south-easterly wind and snow. The road at first was pretty good, but as we advanced the hummocks became very heavy and at last obliged me to go close into the beach; here, however,

matters were scarcely better, in many places the ice had been literally driven 40 or 50 feet up the cliffs almost cutting off further progress. At 3 r.m., having cleared these impediments, commenced travelling upon the narrow beach, over which we were enabled to drag the sledge more easily; passed some old bear tracks. 6.30. Encamped; distance about 8 miles. Myself and men have been most anxiously on the look out for game to supply the dogs, their food having dwindled away to 25lbs.; but not a sign of a living animal was to be seen. Temperature -1°.

Tuesday, 5th April.—8. Started; fine day, light south-easterly wind; temperature -1° . 10 a.m. Arrived at the western extremity of the high cliffs, left the sledge, and with the two men scrambled to the top; from this elevation a good view was obtained of the land to the westward which is low, rising gradually inland, and forming round-topped hills. The western extreme of the Harbour of Mercy was visible, but I could not distinguish any cairns, or other evidence of the vicinity of the Investigator, from which (as the straits were undoubtedly open last year,) I conclude she has made the North-west passage. Although the ground was covered with footmarks and other traces of rein-deer none were seen, much to my disappointment, as I had built my hopes upon replenishing the stock of dogs' meat, and had taken the men with me in anticipation of bringing back a load of venison, which is reported to abound here. Off the Point the accumunulation of hummocks of every shape and size was surprising, and I really believe impassable; a short distance to the westward the floe appears On reaching the beach (2 P.M.) passed the tolerable for travelling. recent track of a bear and two cubs, so recent indeed, that I started off in pursuit hoping to overtake the animals, but after half-an-hour's walk I returned unsuccessful. 6 P.M. Encamped, having accomplished about 10 miles.

Wednesday, 6th April.—8 A.M. Started; kept close along the land weather thick and hazy, wind north-easterly, temperature -12° . advanced, I again ascended the highest land in the vicinity, but returned to the sledge as unsuccessful as yesterday. The men reported that during my absence they had seen deer to the number of 17; left the sledge and started in pursuit. Upon reaching the place, one of the men pointed out the animals, which upon a nearer approach proved to be three hares; they loomed very large through the mist, and with their long cars erect were easily mistaken for much larger animals. We were unable, however, to get within shot, and returned to the sledge much disappointed with our excursion. As we coasted the beach, numerous pieces of coal were seen; in one place about 40lbs, were picked up within the space of a few yards; the dwarf willow also abounds and attains a considerable size, forming with the coal an acceptable supply of fuel to a travelling party. 10.30 Arrived upon the sea ice and commenced crossing the Bay of Mercy; the young ice extended but a short distance from the land, and was met by a large solid old floe covered with hummocks. Having seen nothing to indicate the vicinity of the "Investigator," I now made up my mind that she had left the bay, and accordingly steered right across it with the intention of tracing the whole coast-line in search of her cairn. At 2 P.M., when already half-way over, Rt. Hoile reported that he saw something black up the bay; upon looking through the glass, I made out the object to be a ship, and immediately altered course for her, weather gradually clearing. 3 P.M. Lef the sledge and went on in advance. 4 P.M. Observed people walking about, and made out a cairn and staff on the beach. The old floe still continues; it is therefore not difficult to understand the reason of the ship being still here. 5 P.M. Arrived within 100 yards without being observed; then, however, two persons taking exercise on the ice discovered that I did not belong to their ship. Upon beckoning, they quickly approached, and proved to be Capt. M'Clure and Lieut. Haswell; their surprise, and I may add delight, at the unexpected appearance of a stranger (who seemed as it were to drop from the clouds) it is needless attempting to describe. One of the men at work near them conveyed the news on-board, and in an incredible short time the deck was crowded, every one that could crawl making his appearance, to see the stranger and hear the news. The scene which then presented itself can never be effaced from my memory, nor can I

Lieut, Bedford Pim meets with Captain McClure.

impress any idea of the joy and gladness with which my arrival was hailed. Captain M'Clure informed me that every attempt to obtain traces of the missing expedition had proved fruitless, after the most persevering search; also that nothing had been seen or heard of Captain Collinson's ship the "Enterprise." The recital of proceedings since parting with the "Herald" in Behring's Straits contained a series of "hair-breadth escapes" and touching incidents of what they had so long endured; the unfortunate loss of a large portion of beef compelled the captain to put the ship's company, during the second winter, upon short allowance, 3lb. meat and 3lb. flour daily, being the principal rations—a miserable pittance for hearty men in these bleak regions. This privation had been borne (18 months) as became British seamen, and now that nothing more could be done in furtherance of the great object of their mission, both officers and men looked forward in the coming summer to extricate their ship, and accomplish that truly noble and national undertaking, the "North-west Passage." To effect this, Captain M'Clure had portioned off the half of his ship's company who were least able to withstand a fourth winter, under the command of Lieut. Haswell; the greater number of these men were to leave for Cape Spencer on the 15th instant, take possession of the boat and provisions at that place, and from thence proceed on board a whaler, or any other vessel they might fortunately fall in with, for a passage home. The rest under Lieut. Cresswell would proceed down Prince of Wales' Strait, and endeavour to reach the "Mackenzie," from whence it would be comparatively easy to reach England. All these men were on full allowance, to prepare them in some measure for the long and arduous journeys they were about to undertake. Captain M'Clure himself, with the remaining half of the men, if unsuccessful in extricating the ship, would abandon her the following spring, taking their way to Point Leopold, down Lancaster Sound, and ultimately on board any whaler they might meet with. My arrival was happily in time to prevent these journies, by pointing out a nearer asylum on board the "Resolute;" accordingly the destination of the first half was changed to that ship, but the date of departure remained the same. There being still some time before the navigable season would commence, Capt. M' Clure determined to proceed to H.M.S. "Resolute," and communicate with Capt. Kellett, for which purpose a light sledge with seven dragging hands was prepared, and the morning of the Sth fixed for his departure, upon which day also I was to return to my The intermediate time was one of much excitement. Having been isolated so long (three years), each person had a host of questions to ask, one following the other in such rapid succession that I found it almost impossible to answer them. The first death in this little community had taken place the evening previous to my arrival, the good health up to that period being attributable to causes which it is needless for me to allude to. Game fortunately had been plentiful; 112 deer, 2 musk oxen (the only ones seen in the bay), besides hares and ptarmigan, having been shot; at this time, however, the animals were scarce, and but little had been killed, consequently there was nothing for the dogs, if I except the body of a wolf hardly worth the carriage.

Friday, 8th April.—6 A.M. Captain M'Clure left for H.M. Ship "Resolute," and at 8.30 I also departed, having Jas. M'Donald, a sufferer from scurvy, under my charge for conveyance to that ship. The day was calm and beautiful. Temperature — 38°. I was escorted some distance across the bay by Dr. Armstrong and Mr. Paine, and then followed Capt. M'Clure's route. Noon. Overtook him encamped; his system of travelling differs materially from ours, instead of 10 or 12 hours' constant work he travels six and rests six alternately. I should have thought the hours for sleep insufficient, but the men scem to like the method, and told the captain of my sledge they would surely beat us across the strait—not at all unlikely, considering the wretched state of the dogs. 4.30 p.m. Encamped. The invalid has borne this his first day's journey admirably, but I was compelled to encamp much earlier in consequence of his weak state. Distance about

16 miles.

Saturday, 9th April.—A beautiful calm day, temperature—21°. 8 A.M. Started, and at 11.0 once more overtook Captain M'Clure, who had passed my tent in the night. He was kind enough to give me some penmican for

the dogs, of which they stand greatly in need. 7 P.M. Encamped close to my depôt, took from it some bread and bacon, and one case of permican; re-buried the remainder. The dogs were much knocked up with this long day's work, but M'Donald has borne the journey as well as vesterday.

Sunday, 10th April.—Another beautiful day, temperature — 14°, calm. Upon leaving the tent this morning, I found the dogs lying about with their stomachs much distended; the provisions on the sledge were anxiously examined, but as nothing was missing I suppose they had caught a seal, hare, or perhaps a number of lemming; at all events they must have had a feast, which was a perfect Godsend after their late short commons. 8 A.M. Started, and having the advantage of clear weather I found a wonderful difference in the travelling, avoiding the hummocky ridges, and choosing a comparatively clear floc. Instead of following the old tracks I steered more to the eastward in pursuance of the advice given me by Captain McClure, who told me that last year he found the best road in that direction. 6 P.M. Encamped, having travelled about 13 miles E.N.E. Both the old and young floes were of considerable size, the latter predominating. The glare during the day has more or less affected the whole party with snow-blindness.

Monday, 11th April.—8 v.m. Started, still enjoying the same calm beautiful weather, temperature—17° Observed several lemming holes in the snow, but did not see any of the little creatures themselves. Noon, we were able to distinguish Melville Island. 6 p.m. Encamped, having travelled about 14 miles E.N.E. Floes similar to those passed yesterday. M'Donald is gradually getting better; I fancy the liberal scale of diet is of much benefit to him.

Tuesday, 12th April.—The fine weather has at length departed; the morning proved raw and misty with a S.E. wind; the glare on the surface of the snow is most trying, far worse than when there is an unclouded sky: 8.0. Started; by noon found the greatest difficulty in leading, being almost blind. 4.30. The breeze had increased to a gale with snow and drift; encamped. M'Donald much knocked up, although strange to say, quite free from snow-blindness. Distance accomplished about 10 miles E.N.E. Temperature, —7°. Floes principally old and apparently small, but unable to see any distance.

Wednesday, 13th April.—On turning out we were delighted to find a beautiful day. Cape Dundas very distinct; I could make out the cliff under which we had pitched on the 22d ult. S A.M. Started, and soon after passed our encampment of the 27th. Occasionally broke through some heavy hummocks, but by keeping to the castward found the floes comparatively level, principally young ice. 6 P.M. Encamped, a light N.W-ly wind gradually freshening. Cape Dundas about 5 miles. M'Donald has borne the jolting admirably, but has been and now is in great pain. During the day, the sun's rays were almost powerful enough to melt snow on the stack-cloth.

Thursday, 14th April.—8 A.M. Started; weather fine and clear. Wind N-westerly; made sail. Soon after starting, got among the shore hummocks. 9.30. Saw a man coming to meet us, from whom I learnt that the tent was pitched under the Cape and all the provisions safely brought in. Arrived, and found Dr. Domville and the party all well. Five musk oxen had been shot and a portion of the meat having been brought down to the tent, I was enabled to give the dogs a good feed; in the mean time the men were striking the tent and packing the sledge, which was remarkably well repaired, very much to the credit of Joseph Gibson and Joseph Parr; all the poppets had been reduced and the sledge was as strong as ever a result which could not have been expected under the circumstances. Noon; started again. As we walked along I communicated all the particulars relating to the "Investigator" to Dr. Domville, to whom I again gave charge of the dog sledge and directed to proceed with all dispatch to the ship, and imform Captain Kellett of our proceedings and the proximity of Captain M'Clure. Parted company, but being favoured with a fair wind, we came up to the dog sledge at 7 P.M., and encamped close to Dr. Domville's tent. Temperature -5°. Distance accomplished, about 19 miles.

Friday, 15th April.—7 л.м. Started; weather gloomy, with snow; calm. Noon; arrived at Cape Providence, took some bacon from the depót, and pushed on. Lost sight of the dog sledge, which I hope will arrive some time before Captain M'Clurc. 2.30. Weather cleared and became beautiful. 6 P.M. Encamped, wind freshening from N.W. Cape Providence about 9 miles S.W. by W.; temperature —12°.

Saturday, 16th April.—8 A.M. Started; weather misty, fresh breeze. Made sail and steered more off shore than before. Observed two herds of musk oxen, but did not go in pursuit. 6 r.m. Encamped. Point Hearne N.E. by N. about 11 miles. Temperature—18°.

Sunday, 17th April.—S A.M. Started; struck in shore to examine the depôt at Point Hearne; found the hummocks very heavy, and experienced considerable delay in consequence. On reaching Point Hearne found the depot quite safe. 6 r.m. Encamped about 2 miles N. by W. of the Point. Wind light from the N. W., weather cloudy, temperature—10°.

Monday, 18th April.—8 A.M. Started; weather thick and overcast, light N.-westerly wind; temperature, zero. 6 p.m. Encamped. Cape Bounty about 4 miles N.E. While pitching the tent saw a sledge which I suppose to be Captain M'Clure's; it was some distance to seaward, so I did not

communicate.

Tuesday, 19th April.—7 A.M. Started; determined to reach the ship to-Walked on in advance to pilot Captain M'Clure. At noon arrived at his tent and found that himself and Dr. Domville had left about an hour. I was extremely sorry Dr. Domville had missed the chance of being the bearer of the news to Captain Kellett, considering it would afford him gratification to do so. Proceeded to the ship, accompanied by Mr. Court, Second Master, and the rest of Captain M'Clure's sledge crew. 6 P.M. Arrived on board.

B. C. T. PIM, Lieutenant in command of Party.

TRAVELLING ABSTRACT.

Date.	Course and Distance.	Wind and Weather.	Thermometer.
1853. Mar. 10th 11th 12th 13th 14th 15th	W.S.W. 8 miles Confined to the tent Ditto Ditto Cape Bounty N.N.W., 2 or 3 miles Pt. Hearne W.b.N., 6 miles -	Calm, b. Northly, o q.z. Calm, b. Eastly 1.m.o. [Eastly, Northly 1 to 5]	-51,-41 -36 -36 -36 -26 -25
16th	S.W.b.W., 10 miles	m o.b.c}	-23
17th	Ditto 13 ,,	N.N.W., 1.6. o.q.s	-18
18th	Confined to the tent	{ N.N.W., N.E., 8 to 2. } q.s.b.c.m.	- 5
19th	S.W.b.W., 14 miles	N.Elv 3. 1. c.m.s.	Zero.
20th	At Cape Providence, arranging and packing depôt	Eastly 1. c.m	+10
21st 22d 23d 24th 25th 26th 27th 28th 29th 30th 31st Apr. 1st 2d 3d 4th	Near Cape Hay, 14 miles - Cape Dundas. 12 ., - W.S.W., 3 miles West, 4 , - W.S.W., 2½ , W.N.W., 1½ , S.S.W., 4 , - West, 4 , West, 6 , W.S.W., 11 , S.S.W., 11 , Confined to the tent Banks Land, 7½ miles Along the land to the westd. 8 miles	N.Ely 2. m.p.s. S.E. 2. m.b. S.E. 1. m.s. Calm, b.c. S.E. 1. m.s. b.c.m. N.W., 4 to 8 b.c. Calm, b.c. Eastly., 2 to 4. m.g. S.E., 6 to 9. m.o. Calm, b.c. S.Ely., 5. m.g.q.s.	+20 +5 -5 -12 -13 -5 -4 -13 -6 -18 -24 -13 -9 -21
5tlı 6+b	Ditto 10 miles H.M.S. Investigator 14 miles -	S.Ely, 3 l'.b.c.m N.Ely., 2. 3. c.m	$-1 \\ -12$
6th	Ditto Ditto	Northly. I. o. The	-12 -17
· 7th ;	Ditto- Ditto	Calm.	l — 11

Date.	Course and Distance	Wind and Weather.	Thermometer.
1853. Apr. 8th 9th 10th 11th 12th 13th 14th 15th 16th 17th 18th	Banks Land 16 miles Ditto Ditto E.N.E. 13 Ditto 14 Ditto 10 Ditto 13 Ditto 13 Near Pt. Hay 19 S.W.b.W.9.m. 18 miles Along the land 15 miles - Near Pt. Herrne 14 Near Cape Bounty 14 H.M.S. Resolute 20	Calm. b.v. S.E., 2.8. m.o.s. Calm, b.v. N.Wly. 2.3. b.c.m. Calm, m.g.s. N.W., b.c.v. N.Wly., 4. m.o. N.W., 1. c.m. N.W., 1. m.o. N.W., 1. m.o. Calm, o b.c.	-38 -21 -14 -17 -12 - 7 - 5 -12 -18 -10 Zero + 6
N	umber of days absent Ditto travelling outward Ditto detained by weather Ditto depôts and other causes Total detention - umber of days travelling homeward Ditto detained - istance in a direct line -	$\begin{array}{cccccccccccccccccccccccccccccccccccc$	lays

No. 11.

Journal of M De Bray, of the Jot RNAL of the PROCEEDINGS of Her Majesty's Sledge "Marie," detached from H.M. Ship "Resolute" between the 21st September and 8th October 1852, under the command of E. De Bray, Enseigne de Vaisseau.

Ditto actually travelled

ORDERS to Mr. DE BRAY, H.M.S. "Resolute."

By Henry Kellett, Esquire, C.B., Captain of H. M. S. "Resolute."

HAVING placed under your command the sledge "Marie," manned with six men, and provisioned for 25 days, you will place yourself under the command of Lieutenant Pim, and follow his orders for your future proceedings.

You will be careful that your men are not unnecessarily exposed; that you examine and inquire every night, before getting into your bags, whether any of your crew are suffering from frostbite, particularly in the feet

That you caution them against cating snow whilst travelling, receiving and inquiring from the experience of Lieutenants Pim and Hamilton any information you require.

You will keep a record of your proceedings, to be transmitted to me on your return.

Given under my hand on board H.M.S. "Resolute," Winter Quarters, Dealy Island, 21st September 1852.

(Signed) H. Kellett, Captain.

- 370

B. C. T. PIN. Lieutenant in command of Party.

AUTUMN TRAVELLING.

JOURNAL of PROCEEDINGS from the 22d September to the 8th October 1852, of H.M. Sledge "Marie."

Mr. De Bray

Joy. Hobbs.
M'Clean. Harbourn.
Patural. St. Croix.


22d of September.—Started from the ship at 7h., proceeding towards the west point of the peninsula over a floe covered with a few hummocks, and from there towards the N.E. bluff; the floe not being strong enough to

Halted for lunch at 0h. 15m. Immediately after, Hours travelled - 9h. Stopped for lunch - 15m. go in more direct lines. we proceeded in the direction of the two islands near Cape Bounty. Dist accomplished - 16 miles. Encamped on the mainland at 5h. Dinner at 6h. 7h. 30m. All the crew Wind N.-S.V. asleep, in good health.

Temp.

During the preparation of supper, the largest cooking apparatus was rendered useless from the melting of the solder. I would recommend that in future this defect be guarded against by braizing the metal. From this accident about a pint of spirit was lost.

23d of September.—Breakfast at 6h.; packed the sledge. Started at 7h. 30m., proceeding towards the channel between the two islands and the Stopped for lunch mainland, over a very smooth floc. At noon halted for lunch. Clear Dist accomplished - 9m. - 9 miles. weather; the breeze freshening from the eastward. Made sail, leading the Encomped for rest - 13h. sledge between a large range of hummocks and the land. Soon after, the Temp. - - - - +15



Cape Bounty, bearing E.N.E. (true.)

floe becoming dangerous by its thinness, we were obliged to reach the land, fortunately covered with snow. Encamped at 4h. 30m. The weather very Dinner at 6h. At 8h. all the crew asleep, gloomy, with snow at intervals. in good health.

Observed several hare tracks, and a flock of ptarmigan flying very high

in the direction of the S.W.

24th of September.—Breakfast at 6h. 30m. Packed the sledge. Started Hours travelled at 7h. 30m. A strong northerly breeze, with a violent snow-drift mixed Stopped for lunch 15 m. with gravel coming from the land, much impeded our progress; besides, Encamped for rest 14 h. the young ice was so bad that great caution was necessary. At 10 o'clock Wind 7 mines. to prevent any accident, we all unpacked our sledges and loaded the cart with the heaviest packages. Led the sledge over the land, and after a very hard labour encamped at 4h. Dinner at 6h. 30m. At 8h. all the crew asleep, in good health.

25th of September.—Breakfast at 7h. 30m. The wind still blowing. Hours travelled At 11h. the wind being over, lunched, packed the sledge, and started, Dist. accomplished - 8 miles. leading over the grounded ice, the young ice having disappeared during the Encamped for rest night, drifted by the wind. I joined company with Mr. Pim, who had Temp. encamped a mile further, and we proceeded towards Winter Harbour.

Observed a large herd of musk oxen; Mr. Pim and I went in chase, and fired, but without success. Encamped near the depôt of Fife Harbour Dinner at 8h.

Burnt a rocket in answer to another from Mr. Mecham and party. At 9h. all the crew asleep, in good health. During this we had cloudy

weather, with a light breeze from the westward.

26th of September.—Breakfast at 6h. 30m. Cleared off my depot and Stopped for lunch - 15m. that of Mr. Hamilton. At 10h. Mr. Mecham, Mr. Hamilton, and Dist. accomplished - 8 miles.

Completed my provisions with the ship's depôt; Encamped for rest - 14h. Mr. Nares join us. Completed my provisions with the ship's depôt; Encamped for rest packed the sledge, and proceeded with Mr. Pim-towards Cape Hearn. At Temp. the same time Mr. Mecham and Mr. Nares took their own direction. About Cape Hearn we found a bad floe with hummocks and deep snow Snowy weather with a light breeze from N.N.E. in the intervals. Encamped on the floe at 6h. Dinner at 7h. 30m. At 8h. all the crew asleep, in good health. 4 P

- 8h. 30m.

- N.-west. + 100.

I left at Fife Harbour 22 cannisters of preserved meats and two gallons

six gills of spirits.

27th of September.—Breakfast at 6h. 30m. Packed the sledge and started at 7h. 30m. Fresh northerly breeze with foggy weather. At 8h. being over a better floe. I made sail to join company with Mr. Pim, who was a little in advance. Drifting and falling snow. At 11h. I was in company with Mr. Pim. Observed Mr. Hamilton's sledge under sail between us and the land. At 4h. a point of the land in sight. As the floe was not good to pitch the tent, we proceeded towards this land. Encamped at 5h. 45m. Dinner. At 8h. all the crew at rest, in good health.

28th of September.—Breakfast at 7h. Blowing a strong gale from N.N.E. with a very thick snow-drift. We were obliged to encamp all this day. At 4h. the weather being a little clearer, I profited by the circumstance to brush all the inside of the tent, the sleeping bags, and the white Mackintosh, which were covered with snow coming in by the ventilators established on the top of the tent. During this operation I observed a large body of water extending about a mile from the shore, and an enormous berg drifting to the westward at a rate of three knots in an hour. Dinner at 6h. At 9h. the crew retired in good health.

29th of September.—Breakfast at 6h. 30m. Packed the sledge and started at 7h. 30m. with a violent snow-drift. Made sail over a very smooth floe covered with soft snow, which prevented our going very fast. At noon the weather a little clearer; some falling snow, with the wind

from the N.E.

Observed Mr. Hamilton at 2h. running along the shore. At 4h. 30m. the sledge of Mr. Hamilton disappeared suddenly; I had the presentiment of an accident, when I saw Mr. Hamilton running alone towards us. We learned then that his sledge had been through the ice, but that it could be drawn again. Mr. Pim and I sent our crews to help Mr. Hamilton. At 5h. 30m. the sledge was on the land, and at 6h. we encamped. Dinner at 7h. 30m. 8h. All the crew retired in good health.

As Mr. Hamilton had nothing dry to sleep in, the buffalo robe, sleeping bags, &c., being wet through, I gave him my white Mackintosh and all I

could dispose of, without any prejudice to my crew.

30th of Neptember.—Breakfast at 7h. Packed the sledge, and started at 8h., giving to Mr. Hamilton 30 lbs. of bread, and the rigging of my sail for his tent. We found the floe very bad between the land and a range of large hummocks, extending in a parallel manner to the shore at a hundred vards distance.

Outside of these hummocks existed a young floe broken in several

places, and the water at the horizon.

Encamped at 5h. 30m. Dinner at 7h. 30m. 8h. 30m., all the crew retired in good health.

Observed a great number of hare or fox tracks, and several herds of

musk oxen-

1st of October.—Breakfast at 6h. Packed the sledge, and started at 7h. with a light breeze from the N.E. Snowy weather. The floe was always very bad, and we were obliged to take the lead over the land several times. At noon, the weather very clear. Encamped at 4h., the men being very tired. Dinner at 6h. At 7h. 30m. all the crew retired in good health. Observed several herds of musk oxen. Mr. Hamilton left his depôt to our encampment, and make his dispositions to return on board.

2d of October.—Breakfast at 6h. 30m. Packed the sledge; started at 7h. 30m. over the land, the hummocks standing on the beach, and the water extending long way off outside the hummocks. Took leave of Mr. Hamilton. The lead being very bad, we were obliged to drag each sledge one after the other with the two crews on the same, and at noon we were at the extreme point of Cape Providence. As we could not go further, the water extending along the beach on the other side of the cape, we landed the depôt at this point, adding to my depôt 40 lbs. of bread and 13 canisters of preserved meats. About half a mile from the Cape Providence I picked up an empty half pemmican tin, which appeared to have been

Wind - N.N.E. Temp. - + 11°.

Hours travelled

Temp. -

Stopped for lunch - 15m-

Dist. accomplished - 16 miles.

Encamped for rest - 14h. Wind - N.N.W.

- 10h.

- - 10 .

Hours travelled - 9h.
Stopped for lunch
Dist, accomplished - 4 miles.
Encamped for rest - 15h.
Wind - - 15h.
Temp. - - + 8°.

Hours travelled - 9h, 30m-Stopped for lunch - 15m. Dist, accomplished - 7 miles. Encamped for rest - 14h. Wind - - 14h. Temp. - + 19°.

Hours travelled - 9h.
Stopped for lunch - 15m.
Dist. accomplished - 4 miles.
Encamped for rest - 14h.
Wind - N E.
Temp. - - - +8°

Hours travelled - 8h. 30m.
Stopped for lunch - 15m.
Dist. accomplished - 7 miles.
Encamped for rest - 14h.
Wind - - Westerly.
Temp. - - 7°

used to cook something; this tin was painted with brown colour. Packed Journal of M. De Br the sledge; lunched, and started at 1h. to return on board. Encamped at 5h. 30m. Dinner at 6h. 30m. At 8h. all the crew retired in good health. Clear weather; light breeze from the westward.



Cape Providence, bearing west (true).

My depôt at Cape Providence is composed with—

100 lbs. bread. 2 potato cases containing 12 ,, stearine. tea, chocolate, and sugar. 1 bag, ditto 40 lbs. bread 136 " 34 canisters preserved meats 108 " 2 pemmican cases 108 ,, 2 bacon cases 2 gallons, 16 gills of rum.

3d of October.—Breakfast at 6h. 30m. Packed the sledge; started at Stopped for lunch - 8h. 45m.
7h. 30m., proceeding towards the N.E. Fresh breeze from the N.W.; Dist. accomplished - 12 miles. make sail. Encamped at 4h. 30m. Dinner at 5h. 30m. At 8h. all the Encamped for rest -14h. N.W. crew retired in good health. Observed a large herd of musk oxen and a Temp -

great number of hare-tracks.

4th of October.—Breakfast at 5h. 30m. Packed the sledge and started Hours travelled at 6h. 30m. under sail, with a good breeze from the N.W. Observed two Dist. accomplished - 10 miles. herds of musk oxen. Mr. Pim and I went in chase immediately. We Encamped for rest -15h came about 30 yards of them and fired; a calf was wounded, but escaped Temp. - 75h - 17h with the herd. Soon after I fired my second barrel and wounded a bull; the animal could not go very far, and we came after him. Mr. Pim fired two other shots, and he was not yet down; but it appeared as if he could not go further. Mr. Pim then came very near him, when suddenly the bull charged him; fortunately he had reloaded his gun, and brought him to the ground with two other balls in his nose when within a few feet of him. Still he was not dead, and I was obliged to shoot him through the head. Immediately we began to skin the animal to take the best meat. Three men of my sledge, who were in expectation of our success, came soon, and we carried away all the meat that we could. During this time Mr. Pim's party had been forward to prepare a depôt of provisions that Mr. Pim had left on shore to lighten his sledge.

Encamped at 4h. Dinner at 5h. 30m., with musk oxen steaks. At 7h.

all the crew retired in good health.

5th of October.—Breakfast at 6h. 30m. Packed the sledges; started at Hours travelled 7h. 30m. under sail, the breeze fresh from the N.W. We found the sesame Stopped for lunch pist accomplished range of hummocks near Cape Hearne. Encamped at 3h. 30m. at Winter Encamped for rest Harbour. Dinner at 6h. 30m. At 7h. all the crew retired in good health. Temp.

6th of October.—Breakfast at 6h. 30m. Packed the sledge. Started at 7h. 30m. under sail, with a fresh breeze from the N.W. Cloudy weather. Hours travelled Stopped for lunch At noon we were obliged to furl the sail; the floe was composed of broken Dist. accomplished ice, and it was impossible to go in the same direction. At 5h. 30m. we Encamped for rest Wind took the direction of the land, and we encamped at 6h. Dinner at 7h. 30m. Temp. At 8h. 30m. all the crew retired in good health. Mr. Hamilton in sight

The sledge this day, when we were on the broken ice, capsized two or three times, and in the dark the knapsack of M'Clean was lost. The

- 9h.

15m. - 12 miles. - 15m.

14 miles. - N.W

Hours travelled - 8h. Stopped for lunch - 15m. Hours travelled Dist accomplished - 12 miles. I thick flannel.
Encamped for rest - 15h.
Wind - N.
7th of Octob

Hours travelled - 5h. 30m. up.
Dist. accomplished - 7 miles.
Wind - N. the - +9°.

contents were,-1 pair boot hose, 1 pair drawers, 1 pair sealskin mits, and

7th of October.—Breakfast at 6h. 30m. Packed the sledge. Started at - ·+10° to +3°. 7h. 30m., with a fresh breeze from the north, and drifting snow. a great alteration in the floe about Cape Bounty. This floe is now broken Encamped on the land at 4h. Dinner at 5h. 30m. At 7h. 30m. all the crew retired in good health.

8th of October.—Breakfast at 6h. 30m. Packed the sledge. Started at 7h. 30m., with a light northerly breeze. At 10h., the breeze freshing, make sail, taking our way in a straight line on the west point of Dealy Island. Very smooth floe. At 1h. we were all on board, a little tired, but in good health.

On board H. M. S. "Resolute," 12th October 1852.

E. F. DE Bray, Enseigne de Vaisseau.

Clearing out.		Going Home.	Difference.
Total hours travelled ,, distance accomplished - Mean per day	81 miles.	54h. 15m. 72 miles. 11 25 miles.	33 hours. 9 miles. $3_{1_{00}}^{3}$ miles.

No. 12.

JOURNAL of the Proceedings of Her Majesty's Sledge "James Fitziames," detached from H. M. Ship "Resolute," between the 10th March and 19th April 1853, under the command of Dr. W. T. Domville, Surgeon.

Orders to Dr. W. T. Domville, Surgeon, H. M. S. "Resolute."

By Henry Kellett, Esquire, C.B., Captain of Her Majesty's Ship "Resolute."

GLADLY availing myself of your volunteer service to second Lieutenant Pim on the journey to Bank's Land; feeling that you are, by your professional knowledge, almost a guarantee for the safety of this little party in reaching the Harbour of Mercy, without accident from weather; you will take charge of Her Majesty's sledge "James Fitzjames," with the men and animals attached named in the margin, accompanying Lieutenant Pim to the Harbour of Mercy; and after you have remained a sufficient number of days for rest, and received all the information that Lieutenant Pim can collect connected with the ships of Captain Collinson's expedition, you will return with the same to me, taking care that you leave the Harbour of Mercy with fourteen days' provisions.

Given under my hand, on board Her Majesty's Ship "Resolute,"

Winter Quarters, Dealy Island, 9th March 1853.

HENRY KELLETT, Captain.

DR. W. T. Domville to Captain Henry Kellett, C.B.

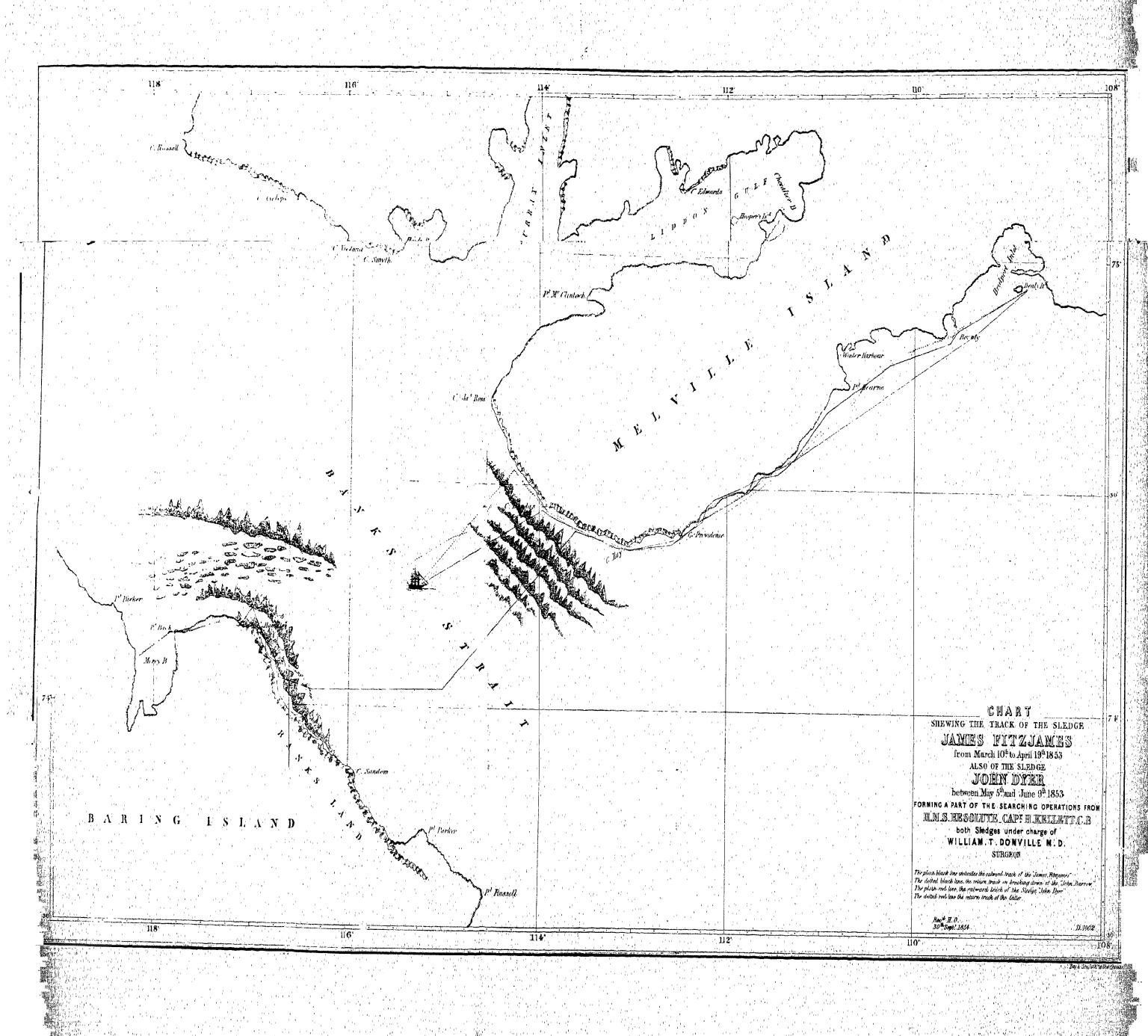
(Signed)

Her Majesty's Ship "Resolute," Melville Island, 20th April 1853.

I have the honour to subjoin a summary of the proceedings of the sledge and crew in my charge as second to Lieutenant Pim, which, in accordance with your orders, left Her Majesty's Ship "Resolute" on the morning of the 10th of March, for the purpose of proceeding to Bank's Land in search of the ships under Captain Collinson, C.B. Acting as I did in the capacity of an auxiliary, the details of the commencement of our journey are reserved for the journal of the above-named officer. Any description of the coast line passed is superfluous, excepting as confirmatory, after the able descriptions given by Commander M'Clintock in the parliamentary return, Sir Edward Parry in his narrative, and further described by your depôt parties of last autumn.

Adverse circumstances speedily followed our departure from the ship; first, one of the sledges breaking down, and secondly, the boisterous

Robert Hoile, Sailmaker. Emmanuel Bidgood, A.B. Five dogs.



weather which shortly ensued, which combined circumstances compelled our encampment and detention under Cape Bounty for four days. During this time, notwithstanding the force of the wind, which threatened the stability of our canvas habitation, and the low temperature of 36° below zero externally, and of -24° Fahrenheit within the tent, no injurious results followed, which is to be attributed to the inner tents and other coverings you so fully provided for our comfort and safety. On the 14th, the gale having abated, our journey was again commenced and proceeded without interruption until the 18th, when from wind and thick weather, we were again necessitated to encamp until the following day.

On the 20th, the depôts placed at Cape Providence in the autumn by Lieutenants Hamilton and Pim were severally reached and taken up. That of the latter, however, was found to have been partially destroyed by some wild animals, the marks from their teeth and claws being prominently visible on the exterior of some of the canisters of preserved meat, which had withstood their destructive efforts. On the evening of the 21st Cape Dundas was reached, where a depôt was established for our parties on the return journey, and further increased by other provisions than previously intended, in order to lighten the sledges, which the formidable appearance of the floe or peak in this locality indicated as expedient.

On the 22d, we started on our course for the Harbour of Mercy, which was soon found to be beset with every difficulty, every variety of hummocks and deep snow barring our progress in all directions, and requiring no small amount of perseverance to surmount. Some of the ridges, too irregular for the passage of a loaded sledge, required portages to be made, a mode of proceeding almost equally difficult, and dangerous to the limbs, from the men sinking to the middle through the soft snow, amongst the masses of forced-up hummocks. In addition to these obstacles, the weather was overcast and gloomy, narrowing the sphere of vision to a very circumscribed space, and precluding the advantage which might otherwise be taken by the selection of a good lead. In this tedious and monotonous manner we proceeded until the 29th, when a slight improvement taking place in the floc, and sufficient wind from the eastward to keep our sails full, led us to look forward with hope for better things, although the weather was still thick, with snow falling in large flakes. Shortly after noon our ardent wishes and expectations of "the good floe a coming" were doomed to be disappointed, the sledge of Licutenant Pim gliding off a glassy hummock and carrying away the lee runner. Being thus partially disabled, he considered it expedient to continue with all despatch upon the object of our mission, for which purpose the dog sledge and the two men under my charge were selected, and the remainder of the party with the broken sledge transferred with the following orders for my guidance: "Tuesday, 29th March 1853.

"After our unfortunate accident, I consider the only course to be adopted is for you to proceed back to Cape Dundas with the wounded sledge. You must do this by slow degrees, taking the provisions on with you. I consider it best for you to remain there snugly encamped behind some hummock, and await my return, which will be in less than a fortnight; be particular in erecting a conspicuous mark with your shears on the high land of Cape Dundas as a guide for me. You are perfectly aware of my orders and the object of our journey, and I am sure I shall not find you less zealous in this trying position than you have been since leaving the ship. I shall leave the Harbour of Mercy with the utmost despatch, and perhaps overtake you before you arrive at Cape Dundas. "(Signed) "B. C. T. Pim."

"P.S.—Be very careful of the provisions, and do not leave them exposed more than one night on the floe. Should the health of your men or any unforeseen circumstance compel you to return to the ship, you will leave a notice dated, &c. at every encampment as a guide for me. Be particular in leaving the provisions well at Cape Dundas, and be careful that they are all brought to that place."

The tent being pitched and the sledge unloaded, an examination of its defects was made. Three of the tenons found broken and forced out of

Journal of Dr. Domville.

the mortises, which were also split, as also the bearer much strained. The repairs were immediately commenced, and by the following morning completed, notwithstanding the severity of the weather, which had increased to a gale with snow and drift. For the manner in which this work was performed, great credit is due to Gibson, the carpenter's mate, and Parr, the captain of the sledge, who were necessarily much exposed. Having made an estimate of the weight of provisions, &c., left with me, I found that they amounted to 1,700lbs., an amount too great for stowage upon the broken sledge in one load. The carpenter, however, reported that it would well bear one-half, with which I thereupon determined to proceed, making when possible three journies during the day, in order to have the provisions under our eye every night, and avoid molestation by bears or other animals.

On the weather clearing up, I estimated the distance from Melville Island as 20 miles, but the old and experienced quartermaster, Silvey, and the captain of the sledge gave it as 25 miles, which was afterwards

found by our dead reckoning to be nearly correct.

30th. Blowing fresh from the westward with much drift. At mid-day, the sledge being repaired, at 3 p.m. started with our gear and tents, and, to advance as much of the unprotected meat as possible, each man and myself carried in our knapsacks (in addition to pulling on their part), twenty pounds of pemmican, the clothing which they contained having been deposited en cache with the remaining dry stores and dogs meat. The floe being good, we made progress, and accomplished three miles by 5 p.m., when, calling for volunteers, I returned for the remainder, leaving two hands to prepare our supper and pitch the tent. We reached our late encampment in an hour, after sharp walking, when, packing the sledge and taking advantage of the fair wind to make reduced sail, we again arrived at the tents shortly after seven, the wind having increased to half a gale with thick drift, which, in many places, had obliterated our track of the previous evening. From the severity of the weather and exposure thereto, I issued to the crew half a gill of spirits extra. The thermometer was, unfortunately, broken to-day.

31st. Started at 8 A.M., having packed the sledge the previous evening; worked through the mist N.E. In about an hour, the weather clear, enabling us to see the land. As the floe was good, we made fair progress. I therefore halted, deposited the provisions, and returned for the tent and other gear, which we brought up by 6 P.M. and encamped. Our course is considerably to the westward of our outward bound one, than which nothing could be worse, and as yet the floe is comparatively good, and looks continuously so into the land, apparently distant about 11 miles. I think we have gained five miles to-day, thus walking 15. The men in good spirits and working with an energy cheering to witness; a reaction upon the depression which all more or less felt upon the occurrence of our accident and consequent impediment to the hopes entertained of reaching Bank's Land, hitherto the *ultima thule* of Arctic travellers. About noon, the atmosphere became remarkably clear, affording a distinct view of the latter land, and that around the centre and two extremes of Liddon's Gulf.

1st April.—The morning setting in with a thick mist, a high wind from the N.E. and much drift, any movement in our broken down condition is rendered injudicious. Wind increased towards evening to a gale, justifying

the precaution of remaining tented.

2d. Gale continuous; several very heavy squalls during the night; much drift, and nothing visible beyond a few yards from the tent. About 4 P.M. the wind and drift abated, when the land became visible; the weather, however, not sufficiently settled to make a move.

3d. A beautiful clear day, without wind or drift, it having fallen calm during the night. Proceeded with the sledge and provisions at 7.30 AM., stopping at noon, and returning for the tent, &c. The distance thus accomplished I calculate at 5 miles, or 4½ good; it taking two hours of brisk walking with the sledge to return, when the tent was struck, and we again proceeded, pitching at 6.30 r.m., after 11 hours good work.

4th. Thick and misty, with snow and a freshening breeze, rendering it unadvisable to travel without the tent, we proceeded with it and part of the pennican. Floe fair; but a short passage through the high hummocks.

forming its crushed-up border, accomplished with some difficulty; it being at any time troublesome to discern the lead, as also to distinguish the irregularities of the surface of the snow. Went on until 2 P.M., when we camped; thus unavoidably separate from some of our stores.

5th. Under weigh at 6 A.M., returning for the provisions which we found all safe, reaching them after a sharp walk of two hours, direct from the land. On return to the tent, lunched; then struck it, and proceeded with it until 3 P.M., when it was again pitched, and the remaining provisions returned for, having all around us at 6 P.M. The weather now calm and beautifully bright. In consideration of the long day and hard

work, issued half allowance of extra spirit.

6th. Proceeded at 7.30 A.M. with tent gear, and part of provisions. Weather calm, but very misty, with snow; floe irregular, and travelling difficult. Proceeded inland until 2 P.M., when the weather became very thick, rendering it unsafe to proceed, for fear of breaking the sledge, or injuring the men, who were unable to see where they were placing their feet; and the provisions being distant, I did not deem it advisable to return by the sledge tracks for them, our route being only imperfectly

visible through the mist; the tent was therefore pitched.

7th. A clear morning. At 8.45 left with empty sledge to bring up provisions, reaching them in two hours; in doing which we found that our course of yesterday, although in thick weather, was good. On our return with the loaded sledge, while crossing a gentle declivity over a ridge of hummocks it suddenly swerved, owing to a hidden fissure, and broke down, when the runner originally broken on leaving the ship, again carried away; the poppet heads breaking short off. Detained two hands to unload sledge, remove lashings, &c., and sent on the rest to the tent; each man carrying from 40 to 50 pounds' weight on his back, and returning with the tool bag. All the repairs we were able to give having been completed, we again started at 3 r.m., arriving at the tent at 4.30. The day was fine and warm, which enabled us to apply the lashings with better effect; men working admirably. On leaving in the morning, all the blanket bags and buffalo robes were hung over the tent to dry and air, which they did well; the accumulated drift and snow melted and formed icicles from the edge of the skins; the bags also became dry and pliant, the latter for the first time since leaving the ship, hitherto it being capable of standing them on end, without any other support than that afforded by the frozen vapour with which they become impregnated from the heat of the body.

Sth. Left encampment at 7 A.M., with provisions for the land, which we reached at 1 P.M., and I judge about five miles to the westward of our depôt. Returned again for the tent and gear, and had all snug along shore a little past 7 P.M. The road at times very bad, over every variety of floe.

9th. Started at 8 A.M., bearing down towards the depot, and reaching it at 1.30 p.m., with a fair and strong breeze, which materially assisted, although not under sail. Here we found all secure; the staff alone, which was placed a few yards from the provisions, with a piece of skin attached as a flag, having been pulled down. No persons have been, and therefore surmise that Lieut. Pim has not recrossed the straits. Deposited our provisions, and left again with the intention of bringing up our remaining gear; but finding on our return to the tent that it was 5 P.M., the time would not admit, without great fatigue to the men, of reaching it before a We, therefore, remained; which was done the more reluctantly, finding we had nothing but frozen bacon and bread, and no lamp to melt snow, it having been moved with the other cooking apparatus taken on in the morning. Necessity, however, favoured invention; and, making a tin canister into a lamp, we cooked tea and bacon with the fat of the latter; another tin case cut in two parts serving for drinking vessels, which we used alternately.

10th. Left with tent at 8 A.M. for the depôt, where we arrived shortly after noon, finding all safe. The road was very bad, as yesterday, winding over an old floe of round glassy hummocks, which severely tested the sledge; the young floe, which had favoured us along the shore from Cape Providence, only extending from thence to about a mile beyond our depôt, which I estimate as about 10 miles from Cape Sir James Ross.

Journal of Dr. Donaille.

Had all the gear placed in the sun's rays, and repaired with three hands to erect beacon, as in orders. Raised a flag staff with pike and bamboo above, and another for a yard, to which we appended some black pieces of canvas and the Union Jack from above. Its stability for any lengthened period cannot, however, be depended upon, the ground being frozen and resisting any impression from the pickaxe; as a substitute, we collected a number of stones, and secured the stays and pole to them. Despatched two hands in search of game, who returned successful; a fine hare having been shot by Maclean.

11th. Having determined upon a complete repair of the sledge, commenced unlashing; and the carpenter employed to shorten the poppets from the part broken off, which was done with expedition, and one side of it completed by supper time. While thus engaged, a wolf paid us a visit, coming boldly within a few yards of the tent, and being unable to effect his detention from want of a gun, I chased him off; taking his departure, however, very unwillingly. He was thin and hungry looking, which was manifest from his running on seeing any dark object on the floc, however At 6 P.M. Silvey and Hannan, who had formed the shooting party for the day, returned, having succeeded in killing two musk ox calves, a steer and heiter of last year. An old cow, apparently the mother of one of them, they were obliged to shoot in self defence, she having approximated them with an impulse and attitude evidently belligerent. The two calves they skinned and bore in triumph to the tent, but with evident signs of fatigue; which might be inferred, from each carcase being about 150 lbs., and that carried over about four miles of rugged ground. They also killed three hares, which were carried in addition. Had an excellent repast from a kettle mess of tongues, livers, &c., not to disparage the pemmican.

12th. Carpenter's mate and two hands left to repair sledge and arrange gear; going myself with the remainder of the party to bring in the meat from the cow. On reaching the carcase, it was skinned, cut into quarters, and the bones taken out to save weight, and the meat cut in strips from along the back. Although killed four-and-twenty hours the carcase of the animal was quite warm from the power of the sun upon its dark coat; and the process of putrefaction had commenced in the interior, where a calf was found within a month of maturity. The ball had entered the left fore shoulder, traversed the heart, lungs, and fœtus, emerging at the right hip, where it dropped from beneath the skin when flayed.

13th. Completed the repairs of the sledge, which is now as strong as on leaving the ship, although not so high, from the necessary shortening of the poppets; had it firmly lashed with cod line, and all arranged for starting afresh upon the return of Lieut. Pim. Two hands went in pursuit of game, and returned with three hares. Several musk oxen were seen but not fired at, as I had forbidden the destruction of any they might

meet, having already more than we could consume or transport.

14th. Shortly before noon, one of the men who had started for the hills to sport, with directions to look out for our expected party, returned, and reported the approach of them; who were speedily with us, having a fair wind from the westward, and the sail set, which enabled the dogs to drag as fast as they could run. The intelligence he communicated of the position of Her Majesty's Ship "Investigator," in safety at the Harbour of Mercy, was welcome to all, and elicited general sympathy for the privations which her officers and crew had in common experienced, but still greater sympathy and regret at the want of any information of Sir John Franklin and his gallant associates. These particulars, together with many others connected with her proceedings, having been verbally communicated to me, I suggested to Lieut. Pim the propriety of again taking charge of my own sledge, and returning with all despatch, according to the purport of your orders. He complying with my request, I shortly after left, at 3 P.M., taking on a part of the provisions and stores from the large sledge, and an invalid from "Investigator," afflicted with scurvy, and in a state of great prostration, who subsequently occupied a seat on the sledge nearly the whole distance to the ship, which additional weights and the lagged condition of the dogs were material obstacles to a very rapid progress; but, notwithstanding these impediments, and the addition of the snow-blind condition of

Journal of Dr. Domville.

the two men, Hoile and Bidgood, as also myself, necessitating the alternate leading of the sledge—the intermediate interval being occupied pulling at the side of the sledge—the eyes bound round with a snow bandage, we arrived on board on the 19th, thus performing a distance of 100 miles in a direct line in five consecutive days.

From the number of times this return route has been passed over, but little remains worthy of observation; independent of which, time was fully occupied at the sledge, the traction requiring, from the circumstances

before mentioned, the combined assistance of all.

On the morning of the 19th, when encamped about four miles to the westward of Cape Bounty, we were surprised by the approach of Captain M'Clure and party, who had left Her Majesty's Ship "Investigator" a few hours before Lieut. Pim, and had been following close on our track for several days. It being near their halting time (their periods of work and rest being divided into six hours respectively), they shortly after encamped. Our own party now proceeded, leaving M'Donald to come in with his old shipmates; the gallant officer in command still continuing his progress and walking on with myself, notwithstanding the allotted period for rest had transpired. On nearing the ship, I preceded him for about a mile, leaving him with some of the officers who had come on in advance of yourself to welcome our return, that I might have the pleasure of communicating the success of your plans in the direction of Banks Land; which done, my duties terminated.

One of the most important characteristics of this journey has been the early season of departure, and the consequent low temperature. From the absence of any injurious results, evidence is afforded of the practicability of traversing these regions at any period of the year, provided sufficient light exists (and the supposition of the party being in sound health and not incapacitated from previous debility). It also illustrates forcibly the adaptation of the constitution of man to extreme atmospheric changes, circumstances being otherwise concomitantly favourable; the chief of which, in these regions, are an adequate supply of clothing to maintain the external heat of the body, and the plentiful exhibition of such food as will promote the calorifying process within. By your directions our resources in these respects were ample: the clothing being light and warm, not impeding the motion of the limbs during exercise by day; the double tent and buffalo skins forming an adequate covering by night; and the diet of good quality, the supply being equal to the demand, and consisting of a large proportion of animal food, and of that kind, namely, pemmican, the best adapted for the process of assimilation; most decidedly superior to preserved meats for supporting the powers of endurance, and more satisfying to the appetite. The following are the names of the crews of the sledges appetite. devolving upon my charge in the performance of these duties, and of whose conduct I deem it incumbent to bear testimony:-

Joseph Parr, Gunners' mate.

John Silvey, Ice quartermaster.

John Maclean, A. B.

Thomas Northhouse, A. B.

Henry Richards, A. B.

William Hannan, Royal Marines.

Robert Hoile, Sailmaker. Emmanuel Bidgood, A.B.

As captains of a sledge, Parr and Hoile were valuable from their steadiness; to which good quality the latter possessed a system of arrangement of stores and the general tent gear in an eminent degree, attributable to his ormer experience in Arctic travelling, he having acted in the capacity of a captain of the sledge, second to Commander M'Clintock on his journey to Melville Island in 1851. These services I have mentioned here in the hope that they may be sufficient, together with his general good conduct, to induce you to regain for him several years' time he has lost in the service from youthful indiscretion, and for which he is anxious.

To make distinctive mention of individual merit for willingness and endurance would be invidious, all having exhibited an earnest zeal and emulation to perform their duty with credit, and to merit your approbation, which I

trust they will receive.

I have, &c. WILLIAM T. DOMVILLE, Surgeon.

Journal of Dr. Domville.

The thermometer having been broke when we met with our accident, I have appended the temperatures of H.M. Ships "Resolute" and "Investigator" during the period of our absence, from which a fair average may be taken.

H.M. Ship "Investigator," Banks Land.

, 							,					
	2	4	6	8	10	Noon.	2	4	6	8	10	Mid- night.
March 1st - " 2d - " 3d - " 4th - " 5th - " 6th - " 7th - " 9th - " 10th - " 12th - " 13th - " 15th - " 15th - " 20th - " 22d - " 22d - " 22d - " 25th - " 30th - " 31st - " 31st -	-52 15 34 46 45 33 39 50 50 54 40 51 54 7 33 34 40 40 40 40 40 40 40 40 40 40 40 40 40	52 16 39 45 45 134 25 49 52 39 52 48 30 2 4 0 0 22 31	50 15 41 49 30 27 42 48 52 51 49 44 54 54 66 29 11 21 3 5 7 28 66 29	49 17 41 44 49 42 28 41 46 50 50 48 43 47 42 37 17 42 17 10 11 15 15 15 23	47 15 39 41 40 30 28 39 44 40 37 35 37 32 31 12 57 7 4 7 10 2 4 12 17	38 15 39 38 40 36 35 25 36 27 24 6 7 1 13 1 4 0 10 11 13 15	31 12 39 37 32 33 39 27 35 41 38 32 33 34 +3 -1 12 0 10 17 0 10 19 12	27 14 40 42 42 34 38 30 38 41 40 38 37 36 37 40 38 16 7 4 5 3 4 8 10 10 10 10 10 10 10 10 10 10 10 10 10	24 17 40 43 51 37 36 33 44 46 49 42 46 39 47 50 48 23 2 3 41 10 11 45 11 11 11 11 11 11 11 11 11 11 11 11 11	24 26 40 44 51 36 33 34 44 8 50 47 50 39 49 56 47 20 3 6 6 10 15 13 8 13 8 13 14 15 15 16 16 17 17 18 18 18 18 18 18 18 18 18 18 18 18 18	16 26 43 47 53 35 30 36 44 48 52 53 55 56 45 47 20 47 21 11 21 47 21	14 30 45 45 29 37 39 48 50 50 54 54 52 57 59 59 50 50 50 50 50 50 50 50 50 50 50 50 50
April 1st -	+2 -8 25 8 9 +1 -7 38 40 37 35 -4 -22 11 32 22 21 20 20 22 24 21 16 10	5 7 23 7 1 16 37 41 34 36 6 6 31 7 30 15 14 14 16 0 23 27 23 15 9 9 9 9 9 9 9 9 9 9 9 9 9 9 9 9 9 9	7 +6 21 5 5 1 17 28 30 31 31 8 4 29 10 17 3 10 13 12 6 22 19 15 10 4	10 5 17 1 2 12 27 25 21 21 4 1 17 13 13 10 5 16 20 13 15 16 4 5 16 4 5 17 18 18 18 18 18 18 18 18 18 18	12 12 14 +2 3 4 9 22 18 8 17 11 +7 8 13 3 4 9 13 14 14 15 16 17 18 18 18 18 18 18 18 18 18 18 18 18 18	17 22 10 4 +2 4 4 7 10 13 10 6 16 5 10 11 19 14 25 24 11 10 24 14	17 12 7 7 3 0 13 5 8 5 9 15 7 5 17 12 6 7 20 9 38 31 8 5 0 13 11 16 16 16 17 18 18 18 18 18 18 18 18 18 18 18 18 18	11 4 12 9 7 -2 13 8 13 8 7 16 11 7 0 16 0 6 19 9 35 19 6 6 0 14 14	8 -1 15 3 4 1 17 13 14 8 10 13 10 11 16 11 10 3 0 10 2 8 18 12	7 2 23 3 4 5 30 23 29 28 15 11 6 16 16 28 6 2 9 10 10 7 16 8 11 5 8 8 9 11 15 16 16 16 16 16 16 16 16 16 16 16 16 16	7 16 19 1 1 30 35 33 33 33 11 11 9 10 24 27 10 4 4 9 9 12 12 12 12 15 10 10 10 10 10 10 10 10 10 10 10 10 10	7 22 16 7 1 6 37 38 8 16 8 29 25 11 2 5 9 3 7 16 23 21 20 16 14 13 8

1						т		1		1		
	1	3	5	7	9	11	1	3	5	7	9	11
March 1st - " 2d - " 3d - " 4th - " 5th - " 6th - " 7th - " 8th - " 9th - " 10th - " 12th - " 13th - " 15th - " 15th - " 20th - " 21st - " 23d - " 24th - " 25th - " 25th - " 27th - " 28th - " 29th - " 30th - " 31st -	38 28 20 37 35 29 20 36 44 36 33 36 28 9 10 11 12 11 27 4 10	40 28 22 39 36 36 29 20 36 46 30 30 37 28 41 10 15 16 18 11 28 41 11	39 26 39 42 35 35 36 30 30 30 33 31 29 8 8 11 10 12 23 11 24 11	39 26 27 37 41 36 27 20 35 32 30 32 31 26 5 7 2 3 9 9 13 19 12 10 20 21 20 21 20 21 21 21 21 21 21 21 21 21 21 21 21 21	39 23 30 32 41 35 27 21 22 37 35 32 31 29 24 14 11 3 Zero. 17	33 20 33 30 40 35 27 96 28 34 33 30 32 34 27 24 10 6 11 7 +3 +3 +3 4 6	32 16 - 28 39 34 27 29 29 30 35 26 20 6 9 6 +1 16 7 +1 3 11 4 1	37 14 32 39 30 37 32 29 30 37 32 29 30 37 32 29 30 37 20 6 5 5 7 7 7 7 7 7 7 7 7 7 7 7 7 7 7 7 7	39 15 31 37 33 28 30 36 36 33 37 27 20 7 1 3 2 9 13 7 4 8 1	40 13 36 35 24 30 38 35 33 30 33 38 30 21 7 Zero. 2 -1 6 16 17 -1 3 13	41 12 34 36 37 33 21 34 40 36 34 30 35 40 29 9 3 Zero. 2 8 4 19 16 7 4 22 2 3 17	41 13 38 35 36 31 20 36 44 36 34 33 38 30 17 10 11 4 11 4 11 20 18 8 5 24 4 8 17
	1	3	5	6	9	12	1	3	5	6	9	12
April 1st -		17 10 4 2 4 4 4 13 20 7 14 12 13 9 1 6 1 18 4 2 15 2 5 6 5 7 3 5 5 5 6 7 7 8 7 9 7 6 7 7 8 7 8 7 8 7 8 7 8 7 8 7 8 7 8 7		19 13 22 5 5 14 18 16 14 11 11 3 6 12 12 12 14 14 14 14 14 14 14 14 14 14 14 14 14	10 8 +2 3 1 1 1 1 1 1 1 1 1 1 1 1 1	- 55 55 57 12 12 13 13 14 15 10 10 10 10 10 10 10 10 10 10		6 4 2 1 3 9 8 3 3 1 5 4 1 1 5 6 9 6 0 1 1 1 2 1 1 1 6 7 1 6		8 4 5 5 0 3 1 1 4 0 7 1 6 2 1 3 7 6 3 8 2 9 3 1 2 5 2 2 5 7 2 12 1 3 7 6 3 8 2 9 3 1 2 5 2 2 1 5 7 2 1 2 1 2 1 2 1 2 1 2 1 2 1 2 1 2 1 2	8 4 0 1 2 3 18 16 13 12 8 13 7 5 9 22 4 0. 9 1 6 6 5 5 5 5 1 5 6 10	8 41 1-3 19 17 15 15 15 15 15 15 15 15 15 15

Distance from Dealy Island to Cape Dundas

Cape Dundas to place of accident in Strait

Distance performed in returning to Cape

Cape Dundas to Dealy Island

Total number of miles from point to point

Total distance travelled

No. 13.

Journal of the Proceedings of Her Majesty's Sledge "John Dyer, detached from H.M. Ship "Resolute," between the 5th May and 9th June 1853, under the Command of Dr. W. T. Domynle, Surgeon.

JOURNAL of the PROCEEDINGS of the Sledge "John Dyer," in charge of Dr. W. T. Donville, Surgeon, H.M. Ship "Resolute," and a Copy of the Orders under which he acted; dated the 5th day of May 1853.

ORDERS to Dr. W. T. DOMVILLE, Surgeon, H.M.S. "Resolute,"

By Henry Kellett, Esquire, C.B., Captain of Her Majesty's Ship "Resolute."

Whereas the state of that portion of the "Investigator's" crew that have already reached this ship is such that I deem it necessary there should be a medical report on the remainder.

You will take charge of the runner sledge the "John Dyer," manned with six men, carrying with you such medical comforts and other stores as you think expedient, completing your weights to 200 lbs. per man, and proceed to the Harbour of Mercy, in company with Commander McClure, who has the necessary directions to hold such survey.

You will take charge of and bring over any invalids that it may be necessary to remove.

Given under my hand on board the "Resolute" in Winter Quarters, Dealy Island, 5th May 1853.

(Signed) H. Kellett.

Dr. W. T. Domville to Captain H. Kellerr, C.B.

Her Majesty's Ship "Resolute," Dealy Island, 15th June 1853.

I have the honour to submit for your information a few of the details of the journey to Bank's Land, undertaken in pursuance of the orders hereto prefixed.

The sledge having all the necessary equipments duly prepared, and the weights completed to 200 lbs. per man, by the addition of several sides of bacon, tins of Chollet's compressed vegetables, and Faudeille's solidified milk (the latter as comforts for the use of the sick or such other of our fellow labourers as might remain on board the "Investigator" after the fulfilment of the object of my mission), the sledge of Commander M'Clure being also furnished with as much of these useful articles of consumption as amounted to the same load, we started on the eve of the 5th May.

The system of travelling adopted was that of equal alternations of six hours for rest and six for labour, thus making two marches in twenty-four hours, instead of one as usually adopted. This mode of proceeding, from the experience of both methods, I consider well adapted for sledging with a heavy load, the men being unable to maintain their maximum powers of traction for the longer period, although well able to do so with a moderate load, but with the latter they infinitely prefer the prolonged hours of travelling and the concomitant time for rest.

The floe being good and the wind sufficiently fair to render our sails of benefit, we arrived at the depôt off Cape Providence on the evening of the 9th, reaching it during a march. We only remained sufficient time to take the articles of provisions directed, leaving others for use on our return. From some error in the report of provisions left here, a tin of bacon, upon which we had calculated when leaving the ship, was deficient, consequently the men were deprived of the usual allowance of meat for lunch. The rum taken from this depôt was also much deteriorated from being in a tin can which had formerly contained turpentine; this produced in several of the men such disorder of the renal functions as to induce them to forego their allowance of spirits after discovering the cause.

Shortly after leaving Cape Providence, when on the perfectly level ice Journal of Dr. Domville. which runs along the high land between this and Cape Hay, the right runner of the sledge snapped across in two places; this accident appeared to arise from the great curve given to it, and not sufficient bearing for the weights. From a spare batten a fish was made and the iron remaining intact, it was sufficiently repaired to proceed. Numerous hares were seen sporting about the slopes under the cliffs, especially at the mouths of the ravines. Captain M'Clure, Mr. Court, and myself shot six of them, but as we could not encumber the sledges with increased weights and were unable to afford the time to cook them, no more were destroyed. On the evening of the 10th having reached the land about four miles to the castward of our spring depôt at Cape Dundas, and the ice becoming hummocky and irregular, we struck off on our course across the floe, not however without some apprehension for the capabilities of my broken-down conveyance. We first set foot on the soil of Bank's Land on the 18th (having been coasting it for two days previous), dragging the sledge upon the land about four miles to the castward of Cape Hamilton, to avoid the immense hummocks and ridges of pressed-up ice which extend for three or four miles around this point.

In making our way through the crushed-up ice, amongst which it was difficult to find a footing, or even a passage, which we had to make in many places by cutting away portions of the hummocks with axes, Captain M'Clure and myself preceding and acting in the capacity of The narrowest part of these crushed-up masses was about half a mile broad, and to gain any distance all hands were necessarily employed upon one sledge, returning for the other, which now, although receiving the greatest attention in consequence of the previous defects, again broke down, the poppets breaking away in addition to the old fracture of the runner; this involved unpacking the sledge, and the portage of our load to the shore. On reaching it, we were detained a couple of hours repairing defects. The utmost that we could do only enabled us to carry a part of our load. Captain M'Clure, taking the remainder upon his sledge, proceeded. On following, we found him encamped about a mile along the shore, having pitched somewhat earlier than usual as a relief to the severe labour which all had been engaged in.

Near the spot where we first landed, numerous fragments of coal were picked up; the snow around beneath the cliffs was also much discoloured with a black detritus of the same substance. As there were more hands than could be employed relashing the sledge, I despatched "Hannan" up a small ravine to the top of the cliff, from whence he reported that he had found large quantities of coal; I accordingly followed him sufficiently high to verify the statement. The coal presented one immense block protruding from the surface; this, from exposure to the weather and the influence of frost and snow, was of a dull appearance, partaking more of the character of slate, exhibiting less bituminous matter when fractured and when subsequently exposed to ignition, than that found somewhat deeper; the surface of the latter when broken being bright and vitreous, with some of which we cooked our kettle mess. The quantity and facility of obtaining it was such as to afford a source of fuel to a ship within such a distance as could admit of the carriage being effected.

On preparing to start, we found that the sledges could not carry the weights. It was therefore arranged to leave the greater portion of the bacon with the tins of preserved potatoes, the former being suspended from the shears used for the sails, and to send a fatigue party for them from the ship, now distant about 25 miles.

Resuming our journey we continued our route along the land; but this could only be effected for about two miles, when the hummocks being forced in a wall-like manner upon what little beach existed, to the height of 30 or 40 feet close to the cliffs, which were precipitous and almost perpendicular, compelled us again to search for an opening upon the floe outside, where the path became again as difficult as before, the lofty hummocks extending around Cape Hamilton for nearly three miles; beyond this was a young floe, upon which the heavy polar pack had set down,

Journal of Dr. Domville.

crushing it into innumerable ridges, the interstices being filled up with soft snow, into which the legs of the men sunk at every step. Upon this we continued for about three miles to the westward of Cape Hamilton, where the floe becoming almost impenetrable, we were necessitated to return to the land, through an equally difficult road, for about 500 yards, placing all nands upon one sledge as before, and returning for the other. The destruction of the dilapidated sledge now appeared inevitable, and my anticipations were soon realized, a portion only of the difficulties being overcome when the final destruction of our conveyance occurred, it being rent into a dozen pieces, the bearing iron curling upon itself, and thus rendering any further attempts at repair utterly uscless. Portages were now made of our load, and all being transported we encamped on the beach, which was here of some extent, broad and level, receding to some low hills, which formed the outer boundary of the rising land, finally terminating, from two to three miles in the interior, in a mountainous ridge of upwards of a thousand feet elevation. The hours for rest having transpired, we were again under weigh, packing all the gear on one sledge, with the exception of a case of permission left to be picked up on our return. From this to the Harbour of Mercy we found fair travelling in comparison with that previously experienced, the beach continuing low and broad, covered however with soft snow, in many places converted into sludge from the rising of the tide through the numerous fissures along shore. The water from this source did not now freeze during the day. I may here mention, that we found water trickling down the cliffs on the 18th May, the first day of landing.

Progressing without further hindrance, we arrived at the Bay of Mercy on Saturday the 21st, and in about four hours after rounding Point Back were on board H.M.S. "Investigator." On Sunday, the day following our arrival, the men being present at divisions, your letter relative to the future distribution and order for survey on the officers and men was publicly read on the quarter deck, and a few explanatory observations of the intent thereof made by Commander M'Clure. On Monday, a strict and careful survey was held upon all, in the Commander's cabin, where I trust that such inquiries were made as to the past and present condition of the health of every individual as would fully accord with the strict injunctions to that effect conveyed in your memorandum. The details of the same, together with the conjoint opinion of Dr. Armstrong and myself, have been noted and enclosed with the proper documents relating thereto.

The consideration of the zeal and patriotic feelings inciting further efforts to effect a passage through the barrier to the completion of the circummavigation of the American continent is not within my province; not so however the material by which it is to be attempted. From observation of the state of all, which my detention on board for three days enabled me to make, the conviction necessarily followed that the time had arrived when measures in some degree commensurate with this position (rendered still more prominent from the great evil of scurvy pervading five-sixths,) could no longer be deferred with safety. For the removal or alleviation of this scorbutic taint no remedial measures remain, for even the very agents by which life is supported consist of those substances, the continuous and unvaried consumption of which are prone to aggravate and even generate the disease, especially from the form and state in which they are consumed, the pork being caten raw and the beef only slightly subjected to cooking; in fact, their diet is now reduced to that level which proved the bane of all our early navigators. To this aliment but little addition is now made in the form of game, the animals having become scarcer, and the powers of endurance on the part of the hunter effectually diminished from the deficiency of a ration which would enable him to bear the fatigues of the pursuit to a successful termination. Three winters have already been passed in these dreary solitudes; day by day every one becomes less able to sustain, and more incident to disease. An unsuccessful issue of any further endeavours at extrication would damp the ardour and wither the hope which now affords a temporary buoyancy to the spirits; this,

added to the general malaire concomitant with scorbutic disease, might result in such a combination of mental and bodily prostration as to arrest the development of any plans devised for safety on the termination of another winter, the cold of which is also another excitant of evil. With such incontrovertible data as may be adduced, not to anticipate or impugn the dispositions of an all-seeing Providence, further detention on the shores of Banks' Land could not but cause apprehension for the most fatal results. A passing allusion may be made of the provisions (of every description) which were excellent in quality, and appeared still to retain their virtue, but this could not compensate for the deficiency. The article lime juice deserves notice, from having been prepared by a particular process, which has fully succeeded in retaining for it all the flavour of the recent fruit. The internal economy of the ship, in regard to cleanliness and ventilation, appeared unexceptionable.

Having now to take our departure, it was decided that I should take under my care Mr. Sainsbury, an invalid with pulmonary disease, labouring under great debility and bodily prostration, as also two other invalid seamen, the one under treatment for scurvy, the other with numerous scrofulous abscesses; to receive them the tent was enlarged by the addition of one cloth, our numbers being now eleven instead of eight. In consequence of the existing depôts at Cape Dundas and Cape Providence no more provisions were taken than were necessary to carry us to the former, which I purposed taking on board, believing that this step would meet with your approbation, the intent for which it was there placed having been partially fulfilled. The small quantity of provisions carried did not however exempt us from a heavy burden, for it being now settled that the ship was to be vacated, few were wanting who had not something for the safe conveyance of which they were anxious; to meet this wish, the sledge's crew were too willing. The consequence was an accumulation of goods and valuables of every description, the appearance of the whole when loaded producing some hesitation as to the expediency of starting with it; but, as the several possessors were willing to incur the risk of abandonment on the floe to lighten our burden if necessary, the task was undertaken. On the evening of the 24th we started on our return, the officers and ship's company giving us three hearty cheers, which were as warmly responded. On leaving, it was my intention to have continued the system of six hours travelling, but we had only effected four hours of our march, and scarcely that number of miles, before the condition of my invalid companions rendered it necessary to encamp, to avoid exposure to the snow, which was now falling fast and obscuring distant objects.

On the 25th under-weigh at 4 A.M. Rounded Point Back and proceeded towards Cape Hamilton, travelling over the hardened snow and ice between the hummocks and the beach; progress slow and difficult from the deepuess of the snow, which although crusted on the surface yielded to our heavy load, in addition to which we now carried Mr. Sainsbury on the sledge, a position he was unable to vacate for the whole of the subsequent journey. Two deer were seen on the hills but were too wary to admit our approach. A light breeze from the eastward and misty. After our period of rest we again advanced, reaching about two miles to the westward of Cape Hamilton. During this route we observed a herd of a dozen deer but equally wild as the former; the hares were also numerous but very shy, bounding off immediately on hearing our approach. One ptarmigan was shot. Picked up the case of pemmican that was left here and deposited a case or miniature quarry of geological specimens in order to lighten our weight; placing it in a conspicuous spot that the more powerful force about to follow us might detect it with facility.

On the 26th passed Cape Hamilton, having up to this spot continued on the beach; but now, at the distance of half a mile from the Cape, finding the further progress arrested from the pack being pressed close up to the precipitous cliffs, we struck off for the floe, through the same difficulties as before described, and from this time took our departure for Cape Dundas, pursuing our course as the nature of the floe permitted. In crossing the

Journal of Dr. Domville.

strait but little variety presented itself to the monotony of the floe, rendered still more tedious by our heavy burthen, and frequent delays from the feeble state of our invalid, to whom little comfort could be afforded, stretched upon the sledge and necessarily dragged over every irregularity of surface.

On the 28th and greater part of the 29th we were detained by a strong gale with heavy drift, necessitating our encampment for that period. These difficulties being overcome we arrived at Melville Island on the 2d June, making the land about seven unles west of Cape Dundas, at the same spot as reached when returning from the scene of our disaster in the spring. The course followed crossing the strait, was, after sighting Cape "Queen Victoria," to keep it a little before the port beam until the eastern land of Melville Island was discernable, when we steered direct for the abovenamed spot.

At the depot we found all in the same condition as when left; even the head of a musk oxen had not attracted the attention of any of the carnivoræ. Our route along beneath the cliffs was now more cheering, having the note of the snow bunting to enliven the scene, which was now putting on the appearance of summer, vegetation becoming luxuriant, the pleasing green of the grasses being varied with the bright blossoms of the purple saxifrage, these affording a beautiful and grateful source of sustenance to the granivorae of which numerous traces were visible; also from time to time many of the animals themselves, frequent groups of hares gambolling together among the rocks, and herds of musk oxen, were daily passed; of these one musk cow was shot out of a herd feeding on the slopes near to Cape Hay, and upwards of twenty hares between this and Cape Providence. On reaching the latter the remains of the depot were taken on, excepting three cases of penimican left for the use of Commander M'Clure. The sledge which I obtained from the "Investigator" was exhibiting symptoms of frailty; the runner being protected for only one-half its length by iron was found to be nearly worn through Every care was therefore taken to avoid accident, but to no purpose, one runner being finally cut through by a sharp ridge of ice over which it was passing. We were now about eight miles to the westward of Point Hearne. Having no material to fish or splice the broken runner, the only alternative left was to divide the sledge transversly and strengthen the strongest portion. This done, I determined to proceep with all despatch to the ship, not deeming it prudent to incur the risk of another break down with my poor companion, who had now become utterly helpless.

Divesting the sledge, therefore, of every incumbrance excepting actual necessaries, our sail even being left behind and a blanket substituted as occasion required, we started for Dealy Island. The floe being good and the wind fair our progress was rapid, so that with our truncated sledge and jury rig we read ed the ship in three marches.

The objects of natural history seen in these journies have been large herds of musk oxen on the hills and slopes from Cape Bounty to Cape Dundas; numerous hares in the same locality; deer on Bank's Land between Point Back and Cape Hamilton, and ptarmigan, usually in pairs (at this season), on both shores of the strait. One wolf was seen in the spring journey during the protracted encampment at Cape Dundas; the animal closely approached the party while engaged repairing the sledge, but with some caution. On being chased with such missiles as were at hand he reluctantly made off, and with the same feeling on our part, but our only gun being absent with two of the hands shooting we were not able to detain him by this means.

On crossing from Point Hearne a bear was encountered. On descrying the sledge when at some distance he made rapidly towards it, but on shortening the distance between us slackened his pace and advanced more cautiously, stealing from hummock to hummock and carefully reconnoitering the sledge, behind which we had now all crouched to avoid observation, at the same time being prepared to receive him. He gradually came within about 15 yards of us, when I gave him the contents of a barrel of shot and ball near

the fore-shoulder. On receiving it he fell over on his side, but the cap having fallen from the other barrel, before another could be replaced he gathered himself up and made slowly off. I followed him for some distance, exhibiting unequivocal symptoms of weakness, but he still maintained sufficient strength to keep just beyond gun shot. The pursuit thus partaking too much of the "Will o'the Wisp" character, I was necessitated to return to my companions. An animal answering his description, about three parts grown, with a remarkably white coat, having been driven from the ship in this direction early in the morning it is not unreasonable to suppose that it was one and the same animal, this species having proved so scarce. Lemmings were found in great numbers both on the shore and floe during the latter part of May; the commencement of the thaw appearing to drive them from their holes, the water inundating and frequently drowning them in their sub-surface cells, both of the floe and land, either being alike selected for their habitation. On being pursued and finding no means of escape these little animals exhibit great pugnacity, stopping and sitting upon their haunches, strenuously defending themselves against the aggressor.

The birds seen were but few in number, consisting of the barnacle goose, king duck, burgomaster, herring gull, ivory gull, Iceland falcon, and raven.

In connexion with this subject, the safety of Sir John Franklin's heroic band becomes associated, the possibility and probability of self-maintenance by capturing these animals being advanced by those anxious and interested for their welfare. In this number none were more sanguine than myself; but a visit to these latitudes, and a consequent appreciation of the many fortuitous and unforeseen events which may occur without the power of any human foresight to avert, conjoined with some knowledge of the habits of the animals of the Arctic regions, have not failed to reverse the feelings of hope and lead to the conclusion, however painful, that the safety of those gallant men is no longer tenable. Allowing that they have avoided all casualties and escaped to some shore abounding with animal life, the power of capture, even by the most skilful hunters among them after the expiration of several seasons, becomes a question, as particularly evinced by the "Investigator," the game becoming scarcer and more difficult of access every year, and the powers and endurance of the pursuers sensibly diminished.

The existence of a land of plenty, if any, in these regions, is yet a mystery. Melville Island has certainly yielded a good supply, but by no means sufficient as a sole source of food to any number of men.

Much might be advanced on the above, but being irrelevant to the subject of this communication is for the present suppressed.

The following are the names of the men attached to the sledge "John Dyer" under my command:

James Wilkie (Ice quartermaster), Captain of sledge. Richard Hobbs (Serjeant R.M.) Wm. Hannan (Private R.M.) Thomas Northouse (A.B.) George Bell (A.B.) Henry Richards (A.B.) Emanuel Bidgood (A.B.)

On returning, our numbers were increased by three invalids from H.M. Ship "Investigator," viz. Mr. Sainsbury (mate), Thomas Morgan (A.B.), and Ellis Griffiths (A.B.)

To the good behaviour of the above I bear willing testimony; performing these duties cheerfully and patiently under their heavy burdens, which it is to be observed were never sensibly decreased, carrying provisions and necessaries on our outward journey, and on our return laden with property of all kinds, in addition to which, Mr. Sainsbury was compelled by debility to be borne upon the sledge.

Trusting that the above proceedings, as well as the general good conduct of the men, will ineet with your entire approbation,

I have, &c.
William T. Domville,

Surgeon.

Journal of Lientenaut Pim and Mr. Roche-Mate.

No. 14.

JOURNAL of the Proceedings of Her Majesty's Sledge "Murchison," detached from H.M. Ship. "Resolute," between the 19th May and 9th June 1853, under the command of B. C. T. Pim, Lieutenant.—Beechey Island. Mr. Richard Roche, Mate, between 7th May and 18th June 1853.—Across Melville Island, Lieutenant B. C. T. Pim, between 19th May and 9th June 1853.

Lieutenant PIM to Captain HENRY KELLETT, C.B., H.M.S. "Resolute."

H.M.S. "Resolute," Winter Quarters, Dealy Island, 16th August 1853.

Sir.

I HAVE the honour to report my return from "Hecla and Griper Bay" on the 9th June, having fulfilled the instructions contained in your orders of the 19th ultimo.

The journey across Melville Island proved a lengthened one. The unprecedented bad weather and heavily laden sledge, 214lbs. per man, necessarily delayed us considerably, and not having the advantage of assistance from other crews, hitherto enjoyed by every traveller on this route, I was compelled (over ridges and deep ravines) to make two and sometimes three portages with the baggage, a tedious process involving much loss of time.

The system of travelling so successfully practised by Captain M·Clure and his officers was adopted, with the slight alteration approved of by yourself. Instead of travelling six hours and resting six hours alternately throughout the twenty-four, I travelled six hours, tented four, then marched four, and encamped for the rest of the day, by which means the men enjoyed a longer sleep and the cook was enabled to provide warm meals, a comfort not enjoyed by the enterprising travellers of the "Investigator." This plan I think far superior to the old system of continuous dragging during the whole day.

The route chosen was on the whole good, the snow on the plains still forming a deep hard covering; in the bottom of the ravines, however, it was very soft, the difference of temperature at once pointing out the cause. Upon reaching "Hecla and Griper Bay," two miles east of Lieutenant Hamilton's cairn (vide chart), the coast proved so low that I was obliged to esort to digging for the purpose of ascertaining whether I stood upon land or ice. The land here trends gradually to the northward, and then joins Cape Mudge, making this part of the bay, therefore, smaller than was

hitherto supposed.

While still on the land I experienced a most unpleasant detention of 73 hours in the tent, the wind during that time blowing a whole gale from the northward, accompanied by clouds of snow drift mixed with fine sand, which we were unable to face. This imprisonment was followed after a day's intermission by another gale from the same quarter, confining us 56 hours more, making altogether five days and six nights. It is needless describing the discomfort and misery of this period; suffice it to say that the eight of us were huddled together in a space eight feet by six feet, with buffalo robes, &c., so wet that we were able to wring the water from them. I cannot speak too highly of the cheerful manner in which the confinement was borne by the men, although I regret to say most of them were considerable sufferers by it, and one man, on his return to the ship, was placed on the sick list in consequence.

During the last detention, when encamped near the cart, I was much surprised by the unexpected appearance of Captain Richards, H.M.S. "Assistance." He had met Lieutenant Hamilton in latitude 76° 45' N. longitude 107° 45' W., and learnt the position of the "Resolute," to which vessel he was now on his road. His party were in good health, but all their baggage was saturated with wet, in consequence of the late bad weather. Captain Richards considered himself most fortunate in not having the gale against him, as any detention in his circumstances would have been most serious. I furnished him with written directions for crossing the island, also a topographical chart, which I trust proved useful; after a short rest he proceeded on his journey.

Arriving at Port Nias, I could not but admire the cairn built there; it Lieutenant Pim and Mr. Roche Mate. resembled a solid piece of masonry, and proved a most conspicuous mark. Mr. De Bray had disturbed a few stones, and in pursuance of your orders I commenced removing the rest in search of the record left by Sir Edward Parry. After three hours and twenty minutes employment, the tin cylinder (6 in. long by 3 in diameter) was found, the paper copied, and the cairn restored to its original height, not it is true in a very workmanlike style, the limited time not permitting such scrupulous exactness as that practised by the builders. Nothing was seen of the coins buried there; but some bits of bone, part of a deer's horn, a quid of tobacco, and other things of a like nature, were taken possession of by the men and kept as relics. Leaving Port Nias I proceeded with Captain M'Clintock's depôt, &c., as well as Sir Edward Parry's cylinder, which were safely placed on Cape Fisher, from which place I started for the ship at 4 P.M., June 4th.

The journey was performed on nearly the same route as the outgoing until the island was about one third crossed, when I struck more to the westward, passing Captain M'Clintock's old tracks, and ultimately following those made by Captain Richards, which led me through the most remarkable ravine I have seen in these regions. Its dark frowning sides, nearly perpendicular, formed a grand contrast to the surrounding land; the bottom was very narrow, quite free from snow, and covered with large stones. mouth opened out only a short distance from the ice in "Bridport Inlet," after which we were soon on board, arriving at the ship about 11 A.M., June 9th.

The drift wood discovered in "Hecla and Griper Bay," was visited both going and returning, and a portion taken as fuel; it was however so saturated with wet that it was burned with extreme difficulty. The tree is 30 feet long by 7 feet in circumference, and is a pine, but of what particular species I cannot say. It is thrown well up on the beach; I should imagine deposited there during a very open season, or there could not have been sufficient agitation of the waves to drive it into its present position.

The difference of climate between the northern and southern shores of this island is indeed remarkable. On the one side but few signs of the approach of summer could be discerned, even a ptarmigan seen on Cape Fisher still retained its winter plumage; in short everything yet wore a polar aspect. The other side, having the advantage of a southern aspect, presented a very different scene; pools of water, muddy ground, and decayed snow everywhere attested the powerful influence of the present warm temperature.

On the morning of the 8th June the weather cleared up, having during the previous 20 days been nothing but a succession of mists, snow storms, and gales of wind. The sun never enlivened the dreariness of the scene, and only on three occasions showed itself through the dense atmosphere.

The vegetation met with during the journey appeared very backward, but it must be remembered that the general nature of the ground was barren in the extreme. The grass, which forms the principal food of the musk oxen, had assumed a greenish tint; the purple saxifrage was the next in advance, without flowers, however the sorrel had hardly begun to put forth its leaves, and the mosses had still a dark withered appearance the dwarf willow was scarce, and the poppy was not met with.

The country disclosed a succession of hills and ravines, with an occasional undulating surface of table land, which was crossed from east to west with extensive ridges of stone (sandstone), much worn from the effect of the weather. No lakes were met with. The sandstone stratum in the ravines presented a most curious appearance; it was fretted away (by the action of water), into every variety of shape, resembling rather the work of man than the operations of nature.

The shore from east to west of "Hecla and Griper Bay" was low and shelving, rising gradually inland for about 20 miles, when the island attains its greatest elevation. The southern shore presents a bold front and discloses a succession of openings from the numerous ravines. Coal was picked up, and proved most useful; it was generally found in lumps of three to six pounds, at the bottom of ravines and watercourses. On two occasions, I observed a large collection on the sides (northern aspect); each was composed of very small pieces which completely covered the ground, in many places sticking out on its edge, and was intermingled with ironJournal of Lieutenant Pim and Mr. Roche, Mate.

stone of so dark a colour that the men were only undeceived by the difference in weight. Thinking a vein of coal might exist, I dug down a few inches as far as the frozen subsoil, but did not increase our store by the experiment. The coal is very black, easily separated into layers like mica, and when broken does not soil the fingers; it burns with a bright flame, affording a powerful heat, and is much prized by the cooks, who always keep a good look out for it. I remarked that a piece which had apparently been exposed some time to the action of water in the bottom of a ravine, when burnt, appeared more slaty, and deposited a larger cinder with a greater quantity of white ash.

During the journey no musk oxen were seen; the small quantity of grass I imagine not holding out sufficient inducement for them to remain in the interior of the country. Reindeer were comparatively scarce; it is worthy of remark that the greater number were assembled on the southern shore, while those seen on the north side of the island were hastily bending their steps to the northward, probably seeking other lands with a milder aspect. The herds were composed of bucks and last year fawns; only one doe was seen (June 7th), she had a recently dropped fawn about the size of a hare and was extremely shy, running away at full speed, the little creature keeping by her side without apparent difficulty; she was without horns. ()f those which were shot (three in number), the coarse winter coat was fast falling off, and another of shorter hair and finer texture-appearing in its stead. The horns were of considerable size, about 2 feet, proving the rapidity of their growth (in the beginning of the month [May] they did not possess any); they were covered with soft downy hair and were easily broken, the blood oozing from the fracture, owing to the high degree of vascularity they possessed. Two hares and a few lemmings make up the list of quadrupeds seen. The first duck flew across "Hecla and Griper Bay" June 2d, shortly followed by brent geese. I was not, however, so fortunate as to procure any, although many flew past. A few ptarmigan and a snowy owl complete the list of animals seen during the journey. A ptarmigan upon being winged ran swiftly along the snow, and in a few seconds burrowed under the surface; its foot marks, however, proved an unerring guide to its retreat, and the bird was captured. It deserved a better fate, and I should have suffered it to escape had it not been wounded too badly to have a chance of recovery.

In conclusion, I have only to express my entire satisfaction with the conduct of the men; no distinction can be made when all did their duty alike cheerfully and well. The manner in which many days' detention in a wet tent during a gale of wind was borne, reflects the highest credit upon them, and will I trust meet your approbation.

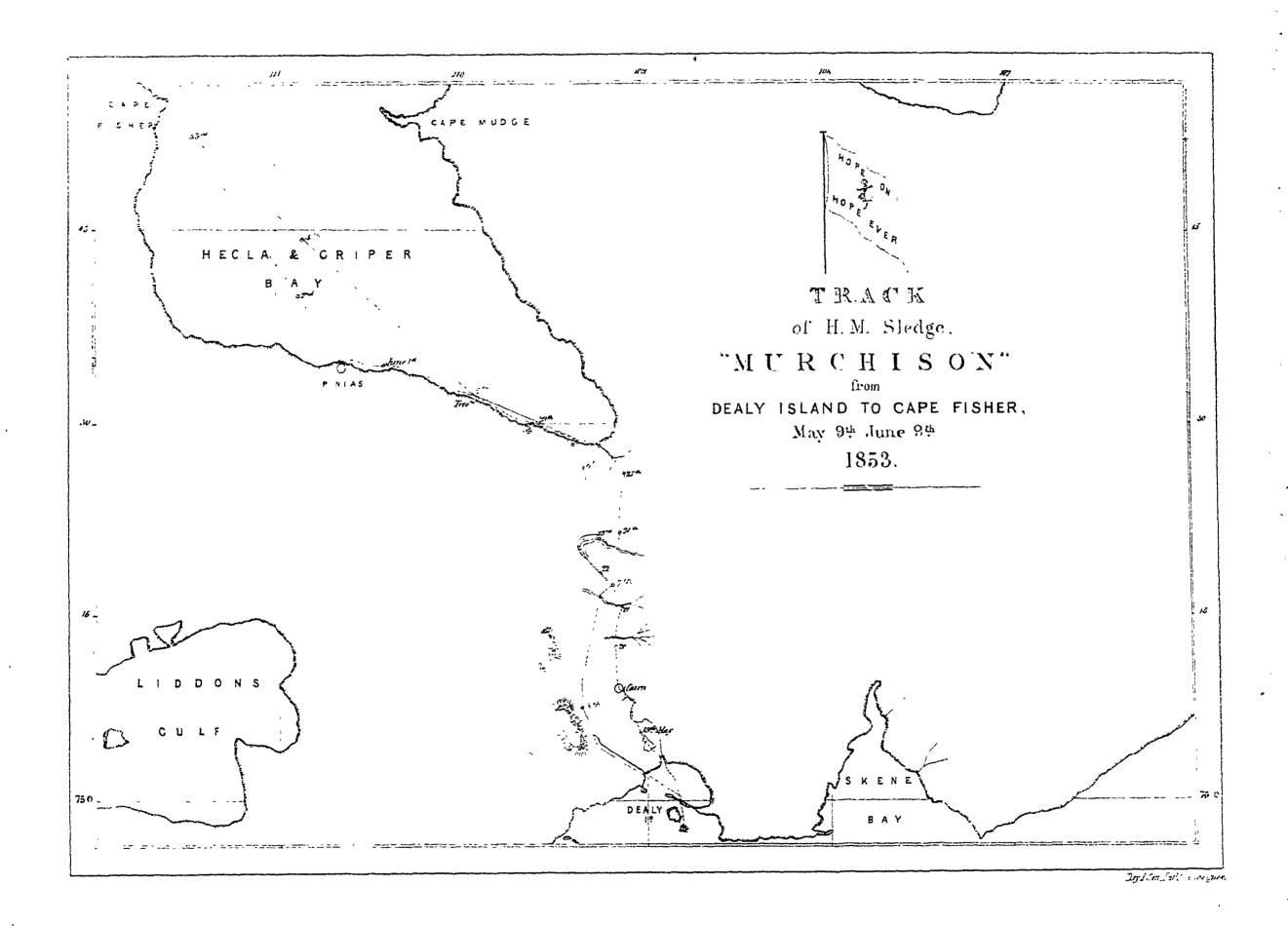
I have, &c. B. C. T. Pim.

Journal of Proceedings of H.M. Sledge "Murchison," while crossing Melville Island to Hecla and Griper Bay; between 19th May and 9th June 1853.

Thursday, 19th May 1853.—4.20 p.m. Left the ship to carry a depôt and cart across Melville Island to "Hecla and Griper Bay," for the use of the travelling parties about to return by that route. My sledge crew consists of the seven men named in the margin, assisted during the first day's march by three extra men and as many dogs. With so strong a party we proceeded rapidly across "Bridport Inlet;" about half way over, "Lion," one of the dogs remaining on board, overtook us, preferring hard work with his brethren to solitary ease at the ship. He arranged himself alongside the team, and when secured pulled away with the rest; his harness was completely bitten through, by which means he had effected his escape. Observed some small pools of water on the floe, and found the low land quite swampy. Shortly after 9 the cart was reached, and at 10 the "Polynia Lake" crossed. Camped to enable the auxiliary party to rest in the shooting tent. Saw 11 deer on the lake, a hare, and three ptarmigan, on the adjacent land; wounded the hare, but it escaped.

Friday, 20th May 1853.—2.30. A.M. Startel having rested four hours; weather gloomy with thick snow. 6. Reacted the bamboo cairn,

Jas. Corne hus, Boats, Mate.
Jos. Parr, G. Mate
Jos. Bacon, S. Cook.
Will Kluth, Cox. L.
Will. Mumford, Carp. cr.w.
Will. Gofard, G. Cook.
Jnb. Halioran, A.B.



and the control of the surpression of the surpressi

weather, rendered the task of leading most difficult; fortunately a light N.W. wind enabled me to keep the right direction. Over the stony ridges the dragging was very heavy, so much so, that it became necessary to remove the cart and go on with the sledge, a proceeding which occupied

and found the plain bare of snow. 6.30. Encamped half a mile north of the cairn, sent the three men and dogs back to the ship, saw about 20 reindeer.

4 P.M. Started; weather the same as in the morning; the snow, however, had accumulated upon the land to the depth of three or four inches and afforded a very passable road. Upon trial the compass proved defective, which, with the total absence of the sun, and the extreme thickness of the

much time. 10. Encamped; while pitching the tent saw two deer. Saturday, 21st May 1853.—2 A.M. Started, weather gloomy with snow. 2.30. Came to the edge of a deep chasm, which I take to be the "Crooked Ravine," dragged the sledge and cart to the bottom and ptched the tent. Sent the captain of the sledge to the westward while I walked in the opposite direction, hoping to find Lieutenant Hamilton's sledge marks; at 8 both parties returned unsuccessful. Observed the summit of a hill covered with small pieces of coal; they were unfit for use, crumbling to dust in the hand. Saw 16 deer and three ptarmigan; shot one of the latter. Weather very warm and at times so thick as to obscure the opposite side of the ravine. 4 P.M. Started; determined not to follow the intricate windings of the ravine, but pursue a direct course over the island. Took the cart up the opposite side, then made two trips with the sledge, and by this means gained the top, which has the appearance of an extensive plain; proceeded over it about north, left the cart and pushed on with the sledge. Arrived at the edge of a very deep ravine, pitched the tent and went back Saw two deer and shot one of them (a buck, the horns, soft for the cart. and covered with hair, were of considerable size). 10.15. The cart arrived.

Rested four hours.

Sunday, 22d May 1853.—2 A.M. Started and dragged the sledge and cart to a declivity down which they ran with safety; then, by adopting the same system as at the last ravine, arrived upon the opposite side, pitched the tent, weather clearing. 6.30. Beautiful morning, light wind from N.W. At the bottom of the ravine picked up a piece of coal about 10lbs. in weight. 4 p.m. Started; weather again overcast and as gloomy as ever, snowing fast, travelling over an extensive undulating plain. 6.30. Came to a broad ridge of stones; while dragging the cart over, a solitary deer trotted up within 150 yards and was shot (distance measured 127 yards). After passing this ridge found the plain well covered with hard snow. 10. Encamped; the sun peeped out for a few minutes, by which I found the wind still N.W.

Monday, 23d May 1853.—2 A.M. Started, plain gradually descending towards a ravine apparently of some size. 4.30. Entered the ravine. 6. Encamped. 5 P.M. Started; the snow at the bottom of the ravine very soft and dragging consequently heavy; found the ravine turn to the eastward and then S.E. 10.30. Encamped and ascended the hills in the vicinity in the hope of seeing "Hecla and Griper Bay," but the thick weather and fast falling snow completely obscured surrounding objects.

Tuesday, 24th May 1853.—2 A.M. Started again. I went to the top of the highest hill but could not see any distance. 6 A.M. Encamped still in the ravine, which I examined and found still turning to the S.E. 4 P.M. Weather much worse, but at S it cleared a little; dragged the cart to the top and then took up the sledge, snow falling uninterruptedly. Weather again as thick as ever; proceeded in a northerly direction, steering by the

wind, which is still from the old quarter.

Wednesday, 25th May 1853.—4.30. Saw six deer and five ptarmigan; shot a brace of the latter. 6 A.M. Encamped. 4 P.M. Started, strong breeze from N.W. with drift; travelling over undulating ground, gradually descending, from which circumstance I imagine we are very close to the coast. 8. Encamped, the breeze having increased to a whole gale with clouds of snow-drift, which in the present warm temperature wets as much as heavy rain. 26th, 27th, and part of the 28th, the gale blew with such violence that we were in momentary expectation of the tent coming down. At 9.30 P.M. of the 28th, however, the wind abated, and, to the great joy of every one, we were once more released. Weather much clearer, but

Journal of Lieutenant Pim and Mr. Roche, Mate.

snow still falling; proceeded over low flat land covered with snow. During this detention of 73 hours the eight of us were huddled together in one of the smallest tents belonging to the "Investigator," eight feet by six, the whole party being more or less wet. All the men complained of pains, stiffness, and other affections to which I need not here allude, myself so bad as scarcely to be able to walk.

Sunday, 29th May 1853.—3 A.M. Arrived at last upon the floe, about 2 miles east of Lieut. Hamilton's cairn; saw his sledge marks very distinctly, the late gale having blown all the loose snow off. 6 A.M. Encamped about three miles from the eart. 4 P.M. Started again, weather squally. 10. Encamped close to the cart; by this time the squalls had increased to a whole gale, which brought such clouds of snow-drift mixed with dust that we could not face it. Four deer passed close to the tent.

Monday, 30th May 1853.—Confined to the tent, gale as strong as ever, unable to see 20 yards ahead. 9. The cook reported a sledge close to the tent, which proved to belong to Commander Richards, H.M.S. "Assistance." He had met Lieutenant Hamilton on the 18th instant and was now on his road to the "Resolute." Gave him a chart and directions for crossing the land. He had made a straight course from Cape Mudge running before the wind, but all the clothes, bedding, robes, &c., were thoroughly wet. Obtained 4 days' allowance of rum, fuel, and pemmican, and learnt that the "Assistance" had wintered in lat. 76° 56' N., long. 97" 00' W. all well; only one death during the winter. Commander Richards' was the only extended party, although Captain Belcher himself contemplated the examination of "Jones Channel," the western entrance of which was near his winter quarters. No game had been met with, but 11 bears and a walrus shot.

Tuesday, 31st May 1853.—Confined to the tent, gale and drift as strong

as yesterday.

Wednesday, 1st June 1853.—Secured Commander M'Clintock's depót, and made a conspicuous mark with the two carts. 6 A.M. Started, and at 11 reached the tree, a portion of which was cut up for fuel, of which we stand much in need; encamped. 6.10 r.m. Started again and at 12:40 encamped about 3½ miles from Point Nias. Found the floe old ice and very hummocky with much soft deep snow, the under crust of which was quite rotten; some of the hummocks were covered with an upper crust of pancake ice placed on its edge precisely the same as on the "Polynia Lake."

Thursday, 2d June 1853.—4.40 A.M. Started and at 6.45 reached Point Pitched the tent and set the people to work to find Sir Edward Parry's record. Removed the cairn stone by stone and after 3h. 20m. labour found the cylinder; the tin case, 6 inches long by inch in diameter, was quite free from rust, and the enclosed parchment in perfect preservation.

The following is a copy of the record:

"This was deposited in the month of June 1820 by a party belonging to H.B.M. Ships 'Heela and Griper, which will this island in lat. 74° 47′ 15″ N. long. 110° 47′ 00″ W. A.D. 1819-20.

" "Brown Strike. (Signed) W. S. Parry. (Signed.)" to H.B.M. Ships 'Heela' and 'Griper,' which wintered in a harbour of

Returned to the tent and after packing the depot for Cape Fisher got into our bags. 6.0 P.M. Commenced rebuilding the cairn, which was raised to its original height; the stones however were merely placed roughly together, the limited time not being sufficient to restore it as before. 7.40. Started for Cape Fisher, leaving 2 days' provisions for Commander M'Clintock's party on the point. Wind S.W. light with snow weather as thick as ever; party on the point. found the snow much thawed and travelling heavy.

Friday, 3d June 1853.—1.40 A.M. Encamped, weather clearing a little. 5.45. Started again, Capes Fisher and Mudge in sight. 9.45. Encamped, weather very warm, saw a duck flying to the northward. 8 P.M. Started, light northerly winds with fine snow, floe bad, the men sinking deeply through the crust on the surface. 11.30. Pitched the tent and pushed on

with the depôt only upon the sledge.

Saturday, 4th June 1853.—2 A.M. Reached the point, and placed the provisions around a large stone on its summit; made as conspicuous a mark as possible, and placed a piece of drift wood on the top. Secured a cylinder containing Sir Edward Parry's record and Commander M'Clintock's letters, &c., to the handle of the rum can. Observed a large crack in the ice

extending from the point a long way to the castward. Saw a ptarmigan. 3.40. Returned to the tent and bagged. 4 P.M. Started on our return Lieutenant Pim and Mr. Roche, to the ship. Weather cloudy with strong northerly wind. Cape Mudge

distinctly visible, appearing like an island. 10. Encamped.

Sunday, 5th June 1853.—2.0 A.M. Started. Weather gloomy. 6.0. Encamped, very warm in the tent, cairn on Point Nias visible with the glass. 4 P.M. On turning out had the comfort of dry boots, stockings, &c., for the first time since leaving the ship. Started, passed the recent track of three deer going to the northward. 10. Encamped close to the tree, cut up some of the wood for fuel.

Monday, 6th June 1853.—2 A.M. Started, found the snow between the hummocks and the land much decayed, but no pools of water. Saw two deer and went in pursuit, but could not get within shot. 6.0. Encamped about half a mile to the eastward of the cart; two ducks passed the tent flying to N.W. Found the drift wood extremely difficult to light, being completely saturated with wet; the cook was employed 3½ hours preparing the dinner in consequence. 5.30. Started, 13 hours later than usual, owing to the difficulty of cooking with the wet wood. 8.30. Arrived at Lieutenant Hamilton's cairn and commenced our journey across the island. Weather very bad, blowing hard from the N.W. with snow and clouds of snow drift, but as we travelled right before the wind and expected to be on board in a day or two it was of no consequence rewetting our clothes. Encamped, blowing a whole gale; found it quite impossible to light a fire, luckily we have some spirit of wine remaining by which our kettle was boiled. Made a large cairn with the drift wood, which is quite useless.

Tuesday, 7th June 1853 .- 3.30 A.M. Started, and soon after lost Lieutenant Hamilton's sledge marks, which have served as a guide from his cairn; proceeded over an undulating plain, crossed by numerous ridges of stones. 6. The sun occasionally made his appearance, the weather also cleared a little overhead, but the thick drift prevented our seeing more than a few yards in advance. 6.20. Plain descending into a ravine which we entered and found to be the one I had followed on the outward journey. 7.30. 6.0 P.M. Started, following the course of the ravine. 8. Encamped. Observed Lieutenant Hamilton's sledge marks running in the same direction; they were nearly obliterated. 9.30. Left the ravine and proceeded upon the plain. 11.30. Passed my old encampment of the 22d ultimo.

Midnight, encamped. Observed a very bright parhelion.

Wednesday, 8th June. 4 A.M. Started. Weather fine, clear. Wind N.N.W. Steered to the westward of my old track about a S.S.E. course. 5. Reached and crossed a deep ravine; found on its southern side about 80 feet high a considerable quantity of coal in very small pieces, and at the bottom, several large lumps from five to six pounds in weight; picked up about 40 pounds for fuel. Saw a snowy owl, two brent geese, and two ptarmigan. 7. Passed a small cairn, which I imagined to be one erected by Commander M'Clintock. 8. Encamped. The snow is now rapidly disappearing, and vegetation seems forward; the necessity of picking the road however makes the track very circuitous. 6 P.M. Started. Observed two deer grazing in the vicinity. Went in pursuit, and after a long chase succeeded in shooting one. 8.15 p.m. Overtook the sledge, bringing the spoil with me. During my absence, the men had found a recent sledge mark, no doubt that of Commander Richards. water is now making rapidly pools in every direction. Saw a doe with her recently dropped fawn, also six geese, and two ducks. Midnight. Encamped.

Thursday, 9th June 1853.—4 A.M. Started. Weather beautiful, quite Entered a most remarkable ravine; its sides arose almost perpendicularly to the height of 300 or 400 feet, in many places scarcely leaving room at the bottom for the passage of the sledge. Ordered the crew to follow the ravine while I ascended the top, from whence I obtained a splendid view of "Bridport Inlet," "Dealy Island," and the ships. Found the ravine opened out about three miles to the eastward of "N.E. Arrived upon the ice of "Bridport Inlet;" gave the men an hour's rest, and then proceeded to the ship. Saw ten geese, an Arctic gull,

some ptarmigan, and snow-buntings. 11.15. Arrived on board.

Journal of

Journal of Lieutenant Pim and Mr. Roche, Mate.

COPY of ORDERS to Lieutenant B. C. T. PIM, H.M.S. "Resolute." By Henry Kellett, C.B., Captain H.M.S. "Resolute."

Taking under your orders a runner sledge manned with the six men named in the margin, and victualled for twelve days, you will proceed on Wednesday morning or evening (18th inst.) over the land into Hecla and

Griper Bay.

The object of your mission is to deposit the cart at present in the neighbourhood of the "Polynia Lake," at the cart on the opposite coast, to take out five days' provisions for Commander M'Clintock's party, together with their least and the accommander 12th. together with their boots and the accompanying letters.

This depôt you must have well secured.

Having performed this service, you will return direct to the ship, trans-

mitting me on your arrival a journal of your proceedings and remarks.

Mr. McDougall will supply you with a watch, compass, and the courses to be steered in crossing. Care must be taken in pursuing these courses, as a small deviation may lead you into a labyrinth of ravines, from which you would have a difficulty in extricating yourself.

Given under my hand on board H.M.S. "Resolute," Dealy Island,

17th May 1853.

(Signed) HENRY KELLETT.

FURTHER ORDERS to Lieutenant PIM, in charge of Party over Melville Island to Hecla and Griper Bay.

> Her Majesty's Ship "Resolute," Thursday, 19th May, 1853.

> > HENRY KELLETT, Captain.

In addition to your former orders, your party will consist of seven men (increased by John Halloran) and will be victualled for 16 days. You will be assisted out as far as the cairn on the top of the Lake ravine, that is, half a day's journey from the shooting tent. In addition to the depôt left at Point Nias by Mr. De Bray, you will take on Captain M'Clintock's limejuice and boots to Point Fisher. Copy Parry's record at Point Nias, and place it where M'Clintock can easily find it, and return to your ship.

(Signed)

TRAVELLING ABSTRACT.

Date.	Course and Distance.	Hours Travelled.	Date.	Course and Distance.	Hours Travelled.
May 19 20 21 22 23 24 25 26 27 28	Polynia Lake North 8 North 4 N.W 4 N.W., N., N.E., E. 8 S.E., N 6 North 5 Confined to tent - Confined to tent - Confined to tent - W., N.W., N.W., W. by N 10	5 30 10 00 9 15 10 00 9 30* 8 00 8 00 None. None. 2 30 12 00	May 30 31 June 1 2 3 4 5 6 7 8	Confined to tent Confine I to tent Near Point Nias 13 At Point Nias and N.W 11 N.W. and at Cape Fisher - 20 S.E. by S 16 S.E. by S 18 At Cairn & S. by E.15 S. by E.W.S. & S.E.15 S.S W., S.S. by E. and S.S.E 15 15 miles at the ship	None. None. 11 00 6 25 9 40 9 40 10 00 10 00 10 00 6 15

^{*} Detained one hour shooting a deer.

WEIGHTS.

					lbs.	oz.
Constant Weights	-			~	400	0
Commander M'Clint	ock's D	epôt	-	-	200	0
Sixteen days' provis	ions for	eight	men -	-	400	0
Cask of sundries an	d two ja	ırs lim	ejuice	_	150	0
Cart -		-	•	-	350	0
Total	-	-	-	-7)	1500	0
				•		
Weight pe	r man	•	-	_	214	0

Number of days absent -21 days = in hours 504.

- 99 hours. - 58½ " Number of hours travelling out

Ditto back detained by weather 129 - 160 miles. Distance in a direct line - -

Ditto actually travelled -- 180

B. C. T. Pim, Lieutenant in charge of Party. Proceedings of Mr. Roche, Mate.

PROCEEDINGS of the Beechey Island Party, under the direction of Mr. R. Roche, Mate, of H.M.S. "Resolute," between 7th May and 18th June, 1853.

ORDERS to Mr. ROCHE, Mate, H.M.S. "Resolute."

By Henry Kellett, Esquire, C.B., Captain of H.M.S. "Resolute."

It being necessary to decrease the number of the crew of the "Resolute," I have chosen you to take charge of the party, consisting of three officers and ten men, about to proceed to Beechey Island.

You will leave this to-day at 4. P.M. regulating your marches according to the routine which has so lately been followed with so much success.

Complete your provisions from the depôt at Point Griffiths, visiting and securing the different depôts on your journey to Beechey Island.

On your arrival on board "North Star," you will deliver my letters for Sir Edward Belcher to the commanding officer, who will cause copies to be made of them, seal, and transmit the originals to the Admiralty.

Should Sir Edward Belcher be within reach of Beechey Island, you will

request the commanding officer to give you the means of reaching him.
Your crew are to be employed in getting ("North Star") ready for sea, watering, ballasting, and landing provisions with the utmost despatch, having been given, agreeably with our custom, three days' rest after their arrival.

Your crew's clothing will be sent after them.

You will victual Licutenants Cresswell and Wynniatt, who have orders You are aware that the thaw commences in these to accompany you. You are aware that the thaw commences in these regions about 7th June. You will therefore use all despatch with due regard to the men's health.

You have so ably conducted every piece of service over which you had control, and so much to my satisfaction, that I shall not fail to place your merits before their Lordships.

You will also inform the commanding officer of the "North Star" that

your crow are all excellent men, without a stain on their character.

Given under my hands and seal, on board the "Resolute," Dealy Island, May 7th, 1853.

(Signed) HENRY KELLETT, Captain.

ABSTRACT of PROCEEDINGS during a Voyage to Beechey Island and back, from the 7th of May to the 18th of June 1853.

> H.M.S. "Resolute," Dealy Island, July 1853.

HAVING in pursuance of your orders left this ship on the evening of 7th of May, I proceeded to Point Griffiths, and took from thence all the provisions except two gallons of rum, which was put into one of the empty casks. The depót had been disturbed by bears, the post pulled down, and the casks tumbled about, but nothing had been injured.

On leaving Point Griffiths, the sledge was very heavily laden; but, with the exception of a few miles of hummocks, we experienced very good travelling, and reached Cape Gillman in 31 marches, having made Byam Martin Island about 5' to the northward of the Cape: we were also obliged to coast it up for about 7' on its eastern side, as the hummocks of young ice off the south point of the island were almost impassable.

After leaving Byam Martin Island, we kept a good young floe, with occasional high ridges of hummocks for 2½ days; but after that time (owing to thick weather) we got rather too far to the southward (I think we must have been close to the shoal seen by Sir E. Parry),

4 S III.

Sir,

Proceedings of Mr. Roche Maic.

consequently we had very bad travelling, and made but little progress, so that were in our fourteenth journey before we arrived at the Cape Cockburn depôt. At this place I found that one of the cases of preserved meats (containing 28 lbs.) had been broken open, and some of the tins abstracted; the remainder, amounting to about 14 lbs., I caused to be buried under the large bread cask. The rest of the depôt was in good preservation, but the bears had evidently been doing their utmost to break the casks and cases open; the signal post had been bitten as far up as I could reach, but owing, I suppose, to the ground being frozen, they could not succeed in pulling it down.

I left at this place a notice, stating where the "Resolute" was wintering, and also mentioning where the preserved meats were buried. Up to this time (21st May) I had followed your directions as to the new routine of travelling, but I found it did not work well with so large a party, such a long time being consumed in pitching the tent and relashing If I went to sleep at the short four hours' spell, I the sledges. very frequently overslept myself, and this obliged us to work rather too late in the morning, and thus exposed the men to the danger of snow-blindness. I therefore thought it necessary to pursue the old system of travelling for 101 hours, and I trust that this deviation from your orders will meet with your approbation. At Point Frazer, off which place we arrived on the 23d May, the first symptom of a thaw was observed, the sledge getting into a hole of sludge at the extreme of the point. A cairn with a bamboo had been erected by one of the officers of Captain Austin's expedition, and a tin cylinder placed in the The staff and cairn were both pulled down, and I picked up the cylinder containing the notice about 40 yards from the cairn; a bear had evidently destroyed this. At the head of "Ackland Bay," there is a large lake about 2½ miles in diameter, which I believe has not been noticed before. Off the pitch of Cape Cassell we encountered a great deal of sludge, but it was only for about two miles close under the high land. We encamped at the end of the 18th journey between Cape Cassel and Baker's Island.

Favoured by a strong north-westerly gale, we made very rapid progress for the three following days, making 17, 20, and 16 miles in a straight line, so that we found ourselves about two miles to the westward of Cape Martyr on the 27th of May. The floe inside Griffith's Island was beautifully level, not a sign of a pressure for about 9 miles; it seemed to have been frozen over in one night.

At Cape Martyr, Lieutenant Cresswell having kindly consented to remain with the sledge, and Lieutenant Wynniatt volunteering to accompany me with the "Satellite," I started with your despatches, taking with me A. Thompson (A.B.) and four days' provisions. We proceeded at a rapid pace and reached the depôt at Assistance Harbour in 7½ hours. The provisions were not in any way injured, but the staff had been pulled down and a jar removed to a little distance by bears. We stopped here for about \$\frac{1}{2}\$ of an hour for luncheon, and then proceeded, but we were about 8 hours in reaching the boat at Cape Hotham, the road being excessively bad.

The boat was covered with snow, but we managed to dig out the sails, with which we made a sort of tent, but did not enjoy much rest, as it was blowing a north-westerly gale.

At 9 P.M., having replaced the sail, and left the sledge and all our spare traps on the boats, (I having requested Lieutenant Cresswell to visit that place on his route), we started for the "North Star," taking with us a gun, spyglass, and a small quantity of provisions in a knapsack. The gale broke after we had been walking for about two hours, and as the floc was as smooth as a bowling green we made good way for about 6 hours.

As the sun began to get high, the glare became very painful to the eyes, it being a dull hot day. When about 15' from Beechey Island, we got amongst heavy humnocks of young ice, and these continued without intermission until we reached the island.

As Lieutenant Wynniatt was suffering from chafes, and consequently unable to walk fast, at about 8 o'clock I started ahead of my companions, being afraid that we might all get snow-blind. At 10 A.M. on the 30th May

Proceedings of Mr. Roche, Mate.

I reached the "North Star," and requested that some lime juice might be sent out to meet the party, as we had suffered very much from thirst. At 11.30 Mr. Wynniatt and A. Thompson arrived, and by night-time we were all three laid up by a severe attack of snow-blindness, rendering us totally unable to see for nearly three days.

Immediately on my arrival I delivered your despatches to Commander Pullen, and learned from him that no communication had as yet been received from Sir Edward Belcher. Thinking it useless at this advanced state of the season to go in search of the "Assistance" myself, I determined on writing a letter to Captain Pullen, expressing my wish to return, more particularly as it could be done without adding more than two persons to the number of the "Resolute's" crew, and there being late letters from England, besides information with which I imagined you might wish to be acquainted.

Lieutenant Cresswell reached the "North Star" at 4 A.M. June 2d. and at 9.30 A.M. the sledge arrived; all the crew I am happy to say in excellent health

Two or three cases of diarrhea occurred, consequent on the change of diet; but these only lasted about two days. I was most particular in guarding against snow-blindness; only one or two slight cases occurred, with the exception of myself, and I have to thank Lieutenant Cresswell for leading on several occasions, when I was incapacitated by snow-blindness.

leading on several occasions, when I was incapacitated by snow-blindness. I informed Commander Pullen that my crew were all men of excellent character, and I have great pleasure in being able to bear testimony to their

good behaviour and willingness to work whilst under my orders.

The dogs had been sent away on my arrival to meet my party, but they unfortunately missed the sledge and did not return until the 3d of June. Having chosen A. Thompson (A.B.) as my assistant for the returning journey, and made every preparation that I could think of, on the evening of the 4th June I received my orders, despatches, &c. from Commander Pullen.

GAME SEEN AND KILLED.

```
Killed.
On Melville Island:
  Musk oxen, one herd of 17
                                   1 cow and calf.
  Hares 3; ptarmigan 12
                                   1 hare. 5 ptarmigan.
Byam Martin Island:
  Oxen 2
                                - 2 musk oxen.
  Deer 2
                                   2 deer.
Cape Cockburn, I bear
                                - None.
Auckland Bay, 3 bears
                                   1 bear.
Cape Cassel, 1 bear
                                   1 bear.
Baker Island, 15 deer
                                   1 deer.
Cape Hotham, 1 hare
                                  l hare.
           (Could have procured more if required.)
```

ORDERS to Mr. R. ROCHE, Mate, H.M.S. "Resolute."

By William J. J. Pullen, Esquire, Commander of H.M.S. "North Star."

Considering it important that Captain Kellett should be made acquainted with the position of Her Majesty's ship under my command, and other circumstances, and you having volunteered to return with the despatches, together with Lieutenant Cresswell's favourable report of the ice for travelling, and the practicability of your reaching the "Resolute" in about twelve days, has determined me to despatch you with a light sledge and team of dogs for that purpose.

You will therefore proceed from this with the one man named by you this evening, provisioned for fourteen days, using every despatch on the route, bearing in mind that the season is advancing. Yet I have no doubt of its easy accomplishment with the light equipment and these "tried dogs."

Feeling every confidence in your ability for the performance of this duty,

I wish you a safe journey.

Given under my hand on board the "North Star," at Beechey Island, this 4th of June 1853.

(Signed) WILLIAM J. J. PULLEN, Commander. 4 S 2

Proceedings of Mr. Roche, Mate. 4th & 5th. 9 P.M. Left "North Star," the team consisting of five dogs, and we have 120 lbs. of bears' meat for them; the weights amounted to about 360 lbs. Blowing fresh from S.E. This was a very hard day's work, the hummocks being heavy. After 8½ hours travelling we encamped. Distance made good about 18′.

5th & 6th. 8.30 p.m. Weighed; about midnight arrived off Cape Hotham. Found a crack extending from the Cape towards the S.E.; its average width was about six feet, and we had to trace it along for some distance before we could cross over. On arriving at the boat, found that a bear had hauled the mast and sail down to the hummocks; replaced and made them fast to the thwarts. Rather heavy travelling on the land. At 4 a.m. the sledge broke down, the three after battens getting adrift. We therefore encamped about 5' from the depót at "Assistance" Harbour, which place we could have easily reached, had it not been for our misfortune. Made good 22'. 6th & 7th. Repaired sledge, and at 8.30 proceeded. Bears had been pulling the depót about. Here we picked up a small quantity of preserved meat and fuel (weight 22 lbs.), that I had buried here on my passage down, and restored the casks. 3 a.m. A bear took is about 2 out of our course, the dogs giving chase after him, but we were afraid to cut them adrift, it being a very thick fog at the time. 5.30. It being too thick to proceed, we encamped about 2' west of Cape Martyr. Sleet fell for the first time. Made good 22'.

7th. Fine clear weather, but blowing very fresh from the N.N.W., very good travelling. Started at 8.20 p.m. At 5.20, saw a bear with two very young cubs. Dogs ran off with sledge in chase, and we were obliged to cut them adrift, but they lost sight of bear amongst the hummocks and came back to the sledge in about one hour. Pitched; made good about 25'. Encamped about 3' to west of Cape Rosse. I have had the misfortune to lose my compass during this day's march.

Sth. 8.40. Weighed. 9.40. Dogs scented a bear and cub and set off after them; we were obliged to cut them adrift. They soon surrounded them and we succeeded in killing both; cut up the large one, filled our bags with bears' meat, and took the cub on the sledge for evening use. The dogs filled themselves and in consequence were unable to work, so that at 5.30 a.w. we were obliged to encamp, having travelled only 6½ hours, made about 17', about 3½' S.E. of Baker's Island. Observed about a dozen reindeer on the island but did not go after them. Sun excessively hot and a beautiful clear day.

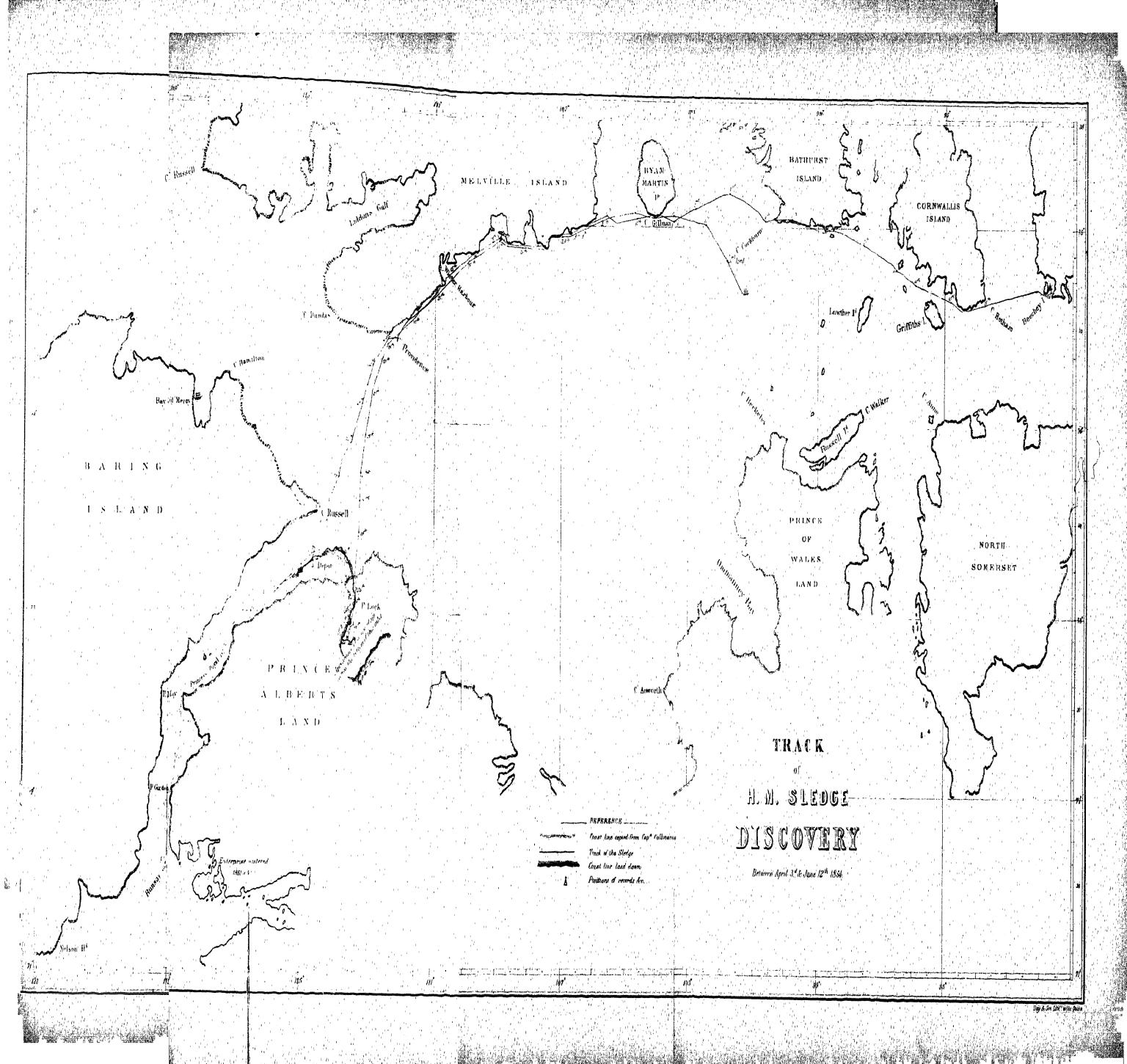
9th. 8.10. Weighed. Dogs worked well through heavy hummocks of both old and new ice. Westerly wind with showers of sleet and thick weather occasionally. 5. When between Moore Island and the land sighted a bear; slipped dogs in chase but he bolted into a hole of sludge, where we soon managed to shoot him, but not until he had wounded one of the dogs, fortunately not severely. On Moore Island we saw four reindeer, I went in chase but could not get near them, as they had been frightened by the firing. Made good 23'.

10th. 8.10. Weighed; about 1½ miles from Moore Island observed two or three holes of water with numerous ducks in them; floe hereabouts very rotten. Made very good travelling until we reached the land of Depót Point, where the snow was very heavy. 4.30. Encamped. The warm bears meat had made all the dogs unwell. Made good 18' miles.

11th. 8.20. Weighed; heavy travelling up to Cape "Cockburn." I went up to the top to look at the ice. Good floe to the northward and westward. Saw two hares and shot one ptarmigan (winter plumage). All the land covered with snow, more so than when we passed down; no sign of pools. Got about 11 miles W. by N. \(\frac{1}{2}\) N. of Cape Cockburn, and encamped at 6.20 A.M. Made good about 21 miles.

12th. 8.10. Started, blowing fresh from N.N.W. and very cold; kept well to the northward to avoid hummocks. 4.30. Encamped. Byam Martin Island in sight ahead, and Points Schomberg and Playfair on starboard beam. Made good 24.

13th. 7.10. Started, fine weather, but a thick fog came on, lasted about four hours; however we managed to steer very well by the sun and sastrugi. At 2 A.M. it cleared up, and at 3.40 encamped about three or four miles



Proceedings of Mr. Roche, Mate.

from either Cape Gillman or Point Langley. Snow still hard and no

signs of a thaw. Made good 19'.

14th. 7 P.M. Started, weather rather thick; had to coast Byam Martin from Point Langley to Cape Gillman; but I think on the whole we could not have come a better route across the channel. 3 A.M. Encamped on Cape Gillman. Shot four ptarmigan. A great deal of snow melted off the land, and the tops of old hummocks decaying, more like the advance of summer here than anywhere else. Made good 16'.

15th. 7 p.m. Weighed. Very heavy decayed old hummocks close in by Cape Gillman where the sand had blown off on the ice. Soon got on to good ice and made rapid progress. Saw several lemmings out in the middle of the straits; the dogs used to give chase after them and soon eat them up. At 5.20 A.M. encamped, I think about or beyond Point Griffiths. Made

good about 34'.

16th. 7.30 p.w. Weighed. Good ice for the first hour, but the rest of the day very hard work amongst sludge and pools of water. very rotten. 4.30. Encamped on gravel on a low point. Dogs and man very tired. Made good about 15'. Fresh northerly wind and cold, feet

and legs soaking. Freezing hard.

17th. 8 P.M. Weighed. Very bad travelling all day; young ice, not strong enough to bear, so we were up to our knees in water all day. Dogs fairly done. 11.30. Saw a herd of musk oxen on beach, went after them, but could not shoot any. Dogs attacked the sledge and eat the remnant of the bears' meat. Midnight, it came on very thick, and we could not see our way amongst large pools of water and heavy sludge. At 3 A.M. encamped about 11 off the land to wait for clear weather. Made good about 8.

18th. Noon. Weighed. Very nasty travelling, and heavy work up to our knees in large pools of water for the first two hours, after which we got a good floe, and made rapid progress. Most of the dogs lame, the young ice having cut their feet. We were obliged to cast Zury adrift. At 5 encamped on Point Palmer. Dogs being tired, determined on starting for the ship with the despatches, letters, &c. 6.30. Started. At 10 P.M.

arrived on board.

In conclusion, I beg to recommend to your notice A. Thompson (A.B.). His conduct throughout was most praiseworthy, and his previous acquaintance with dogs rendered him of great service to me.

I have, &c.

R. Roche, Mate.

No. 15.

Proceedings of Travelling Parties in 1854 under Lieutenant Mechan to Prince of Wales Strait and Ramsay Island; under Mr. Frederick J. Krabbé, Master, to Harbour of Mercy, Banks Land; under Lieutenant Hamilton to Beechey Island, and H.M.Ship "Assistance;" under Lieutenant Hamilton to Dealy Island (Letter of Proceedings); under Mr. Nares, Mate, rejoining "Resolute" from Beechey Island (Letter of Proceedings); under Lieutenant Haswell to Becchey Island (Letter of Proceedings).

JOURNAL of H.M. Sledge "Discovery" between 3d April and 12th June 1854, while detached from H. M. Ship "Resolute," under the Command of G. F. MECHAM, Lieutenant H. M. Ship "Resolute."

Lieutenant Mecham.

Journal of

Orders to Lieutenant G. F. Mecham, H.M.Ship "Resolute." By Henry Kellett, Esq., Captain of Her Majesty's Ship "Resolute"

Taking command of H. M. Sledge "Discovery," manned with seven men and, under your orders, Mr. Krabbé, Master, with his sledge and crew of seven men, both being equipped for this service, you will proceed to the Sailors' Home on Dealy Island, where you will re-victual both sledges by 4 S 3

Journal of Lieutenant Mecham. the scale on the back hereof, for a period necessary to perform the following service:

The object of your journey is to gain intelligence of "Enterprise,"

failing in that to leave information for her.

Being victualled, and the Home secured, you will proceed to the Princess Royal Islands, where you will deposit the accompanying records; also one of those with which you are supplied at any eligible place you may reach, Cape Peel and Russell if possible, returning to the ship without fail on or before the 10th June.

You will direct Mr. Krabbé to place a depôt for you at Cape Russell, having performed which service he is to proceed in execution of my orders to him, of which he is in possession. On your return you will look for orders at Dealy, and you will note on the record you leave there the quantities of provision you take from that depot.

I have not entered into any details of your journey, feeling confident

you will perform this service with credit to yourself.

Given under my hand on Board H.M. Ship "Resolute," in Winter Quarters, in Barrow's Strait, Cape Cockburn, N.E. b. N. 28 miles, 1st April 1854.

(Signed) Henry Kellett, Captain.

SCALE of VICTUALLING.

```
- .|lbs.
- 1lb.
Preserved meat
Biscuit
Boiled bacon
                                    - 11b.
Rum, concentrated
                                    - 1 gill.
                                                              Per man per day
                                    - 2 ounces.
                                                                 & gill con, rum
Putatoes
Chocolate
                                    - 1 ounce.
                                                                 from Dealy.
Sugar for ditto
                                    - 1 ounce.
                                    - | ounce | Every other
Tea
Sugar for ditto
                                    - | ounce |
                                                    day.
```

(Note.) Courses and distances marked in the margins are those made good, according to track in the accompanying chart.

JOURNAL of H.M. Sledge "Discovery," between 3d April and 12th June 1854.

FIRST JOURNEY.

Monday, 3d April.—A.M. At 7.45 received final orders from Captain Kellett and started with sledge "Discovery. Mr. Krabbé and party in company; ships' companies cheered us.

"Discovery's" crew. "Newton's" crew. Henry Giddy - B.M. James Tullett - B.M. Q.M. Richard Kitson A.B. Thomas Joy -Charles Nisbett - Thomas Manson -Leading Stoker. A.B. James Miles A.B. James Smithers Stoker.

Henry Richards William Walker A.B. Stoker. David Ross

Bombardier. Jno. Drew - A.B. Jer. Shaw - R.M. Sam. Rogers R.M.

A fatigue party under Lieutenant Pim dragged our sledges about four miles N.W. from the ship, and at 10, after an exchange of cheers, we parted company and proceeded to W.N.W. Ice very much pressed up but with occasional good leads. Wind increasing with thick mist.

P.M. Lunched. 0.30. Started. Floes becoming more open; sledges

travelling at a good pace. 4. Charles Nisbett fell and hurt his knee. From his manner and appearance he seemed to be completely fagged. Encamped; looked out at midnight for rockets in the direction of the ship.

Second Journey.

Tuesday, 4th April.—A.M. Charles Nisbett better this morning; weather cold and cheerless. 6. Started, following the best leads visible through the snow drift. 7.30. Entered very closely packed hummocks; dragging very laborious, the leads taking us considerably to the northward. p.m. 6.30. Lunched. 0.45. Started; wind very sharp and drift beating

very hard in our faces; travelling gradually improving. 3.30. Encamped.

S.W. 3 b c.m.

On march, 7h. 45m. Eunch, 30 Lucmp. 14. S.W. 131 miles. Made good.

N. W. 5 c.q.m. On march 94h. Lunch, 4. Enemp 15. N.W. 13 miles. S.W. 5 to 7 c.q.

THIRD JOURNEY.

Wednesday, 5th April.—A.M. 6.30. Started among close hummocks; s.s.w. 3 c.q.m. 7.30. Weather cleared up; found ourselves at the travelling very cold. edge of the bad ice with a perfectly level floe from N.N.W. to S.W. 10. Sighted Byam Martin Island.

). Sighted Byam Martin Island.

P.M. 0.30. Lunched; winds very squally and cold; travelled at a good Enemp. 13½.

Enemp. 13½.

W. b. N. 17½ miles. pace. 4. Encamped, unable to distinguish any point in B. Martin Island.

FOURTH JOURNEY.

Thursday, 6th April.—For the last two nights we have made our meal Volc. from W. to N.W. 5 c.q.m. off warmed bacon, which made myself and several of the crew very bilious and sick during the night. I therefore ordered the issue to be stopped until the piece of pemmican supplied to us is expended. It is certainly most unpleasant food to travel upon entirely. 5.45. Proceeded, steering On march, 104. for the southern point of the land. 10.30. Passed about one mile off Cape Enemp. 134. Gillman; heavy pressure extending about half mile off the point.

P.M 0.30. Lunched, steered west across Byam Martin Channel over level floe; weather bright and clear, but the wind variable from S.W. to N.W. Byam Martin Island is completely hidden by the snow. 4.20. Came to a Vble from N.W. to S.W. 4 b.c. ridge of pressure amongst which the snow was heavy and uneven; encamped; observed the land to northward of Point Griffiths.

FIFTH JOURNEY.

Friday, 7th April.—A.M. Since leaving the ship all of us have suffered Calm, o.b.c. great inconvenience from swollen ankles, which I attribute principally to our winter quarters being so inconvenient for taking long walks. all bandage every morning from the calf to instep, which gives great relief. Thomas Joy is also suffering from snow-uniquess, which dougles have travel blindfolded. 5.50. Started, threading our way through rather On march, 104-intricate hummocks, but by going a little to southward of our course we Enemp. 123. West, 18 miles. Thomas Joy is also suffering from snow-blindness, which obliges him to came to more open floes; sun very hot and glare most unpleasant.

P.M. 0.30. Lunched. 0.45. Proceeded, and soon after crossed a heavy ridge of pressure which cleared us of the hummocks; we therefore steered our course for land to westward of Point Griffiths, upon a level floe. Observed the patch of grounded ice near which the ship lay last autumn, also those about Point Griffiths. 4.15. Encamped. Having no tea the crew Calm, obse asked permission to use half allowance of cocoa in the evening. To this I consented, as I entirely agree with them, that a warm drink before laying down is the greatest comfort they can be allowed. N.N.W. \(\frac{1}{2} \) W., S.W. extreme W. \(\frac{1}{2} \) S. (true). Watering Point

SIXTH JOURNEY.

Saturday, April 8th.—A.M. Thomas Joy still complaining of sore eyes, Calm, o.b.c. although wine of opium has been used twice during the night. 5.55. Started upon a level floc. 8.45. Passed one mile south of Point Griffiths, observed two fresh bear tracks. 11. Crossed heavy hummocks and travelled over old ice, which had apparently been confined here by several large grounded masses about three miles off shore.

P.M. 0.30. Lunched. 0.45. Proceeded, threading our way through very On march, 8h. 45m. unpleasant hummocks and slippery ice, which caused great pain in our Enemp. 15h.

ankles. Finding the road getting worse, struck in for the beach. Mr. Krabbé Detained 24 to rest the crews.

informed me that Richard Kitson was unable to draw having a pain in his W. ½ S. 19 miles. informed me that Richard Kitson was unable to drag, having a pain in his chest and very sore knees. Encamped at three close to the beach. Served out wine of opium, bathed and bandaged our feet and ankles. Sam. Rogers rambled for two hours over the land, but saw no traces of game.

Sunday, April 9th.—Unable to travel on account of disabled state of Strong glare. the crews. Two men went over the land for some distance, but returned without any game.

SEVENTH JOURNEY.

Monday, April 10th.—A.M. This morning the invalids are all feeling North, 2 b.c. better; resumed our journey at 6. Kitson still complaining, I therefore directed him to walk beside, or sit upon the sledge as he felt inclined. Our route during the forenoon lay along the beach and occasionally on the ice, crossing the indentations in the coast. Towards noon, finding the pack

On march, 10h. Lanch, ½. Uncop. 131. W. 4 8, 19 miles.

Calm. .m.

Calm, b c.m.

Oa march, 10%, Lanch, 1. Friemp, 14%, West 16½ miles.

Easterly, 3 b c.

West 21 miles.

Last 6 cm. Snow-drift.

Encamped for provisioning, &c., 27h.

S.W. Seeq drin

SW. Seqs. drift.

On march, 5h, 30m, Lunch, ‡ Encamped 13‡ W.S.W. 6 miles, S.W. 4 he, S.W. 5 to 10 eq. close in with the land, we travelled over the plains, winding our way through the numerous patches of bare soil. Weather very warm.

p.m. 0.30. Lunched. 1. Opened Point Palmer to the westward. Struck off the beach through a gap in the grounded ice. Observed three bears' tracks. Travelled direct across the bay upon young and level floe. 4.30. Opened Burnly Inlet; encamped.

Eignin Journey.

Tuesday, April 11th.--AM. Seeing the necessity of giving Kitson as much rest as possible while our sledges are light, I ordered a bed to be prepared for him on his sledge. Floe level as before. Skene Bay is full of hummocks to the northward of Point Palmer. 10. Passed Point Palmer.

r.m. 0.30. Lunched abreast of Sportsmen's Pass. Travelled close along the beach. 3. Sighted Dealy Island and Cape Bounty. The cairn upon the summit of the former, although eased with snow upon the east side, forms a very excellent mark, and would be certain to attract the notice of any passex-by. 4.45. Encamped about 2½ miles east of the depót house. Walked over the point and shot a solitary reindeer, which was divided between the crews. From the hill I observed that the whole of the ice in Bridport Inlet, also that the old flees inside Dealy Island, were replaced by level young ice.

Wednesday, April 12th.—x.m. 7. Packed and started for Dealy Island. 8. Arrived at the house. The snow had formed in large banks all round it, leaving the trench clear. The south end we found banked up as high as the roof, but the top perfectly free. Pitched our tents close to the door and commenced digging away the embankment across the entrance. I directed Kitson to remain perfectly quiet during our stay here. The boat and engine were laying on the beach well clear of the ice.

r.m. Our progress at the door was very slow, as both our pickaxes were broken, and there still remained the greater part of the bank. The spar placed upright in front we broke while trying to pull it down. Had the door been fitted to open in, we might have entered without further difficulty, but as it was apparent that we should lose the whole day, I directed it to be taken off the hinges, and effected an entrance at 2 r.m. Commenced provisioning the sledges. Packed 24 days for "Discovery." Mr. Krabbé stowed an 11-day depót for use to southward all complete except rum, which I agreed to take from the Princess Royal Islands. The inside of the house we found in excellent condition, quite free from drift. We were obliged to light a fire upon the tank lid before it could be removed, and upon examination found the bread a good deal mildewed about the upper Mr. Krabbé drew my attention to the rum cask, which I found had a spile hole in the bilge and apparently about a quarter empty. The oil cask we scuttled in the bilge and found its contents in almost a liquid state. noted upon the plan the casks we had disturbed and left a list of provisions The ullages we placed along the wall. At 7, having completed our provisioning, replaced the door, spar, and banking, leaving the pickaxes and shovel outside. I also secured to the post a note for the next visitor, with information about the bread. During the night the wind continued blowing a gale, but changed suddenly to S.W. Some of the men visited the graves, and I walked up to the cairn; all was found exactly the same as when left.

Provisions taken by "Discovery."

			J		
Biscuit -	•	-	- 224 lbs.	Tea	- 3 lbs.
P. Meat	-	-	- 156	Sugar	19 .,
Bacon -	-	-	- 80 .,	Scal oil	- 8
Chocolate	-	•	- 13 .	Rum (fuel) -	- 2 galls.
Potators	-	-	- 26	Rum	- 96 gills.

NINTH JOURNEY.

April 13th.—I was much amused this morning at a fox that kept playing with and dodging the cook round the kettles. At 11 the gale moderated a little, packed sledges and started for Cape Bounty. Kitson is much better, but as Mr. Krabbé kindly volunteered to take his belt at the sledge, I directed him to walk beside us. I may also mention that Mr. Krabbé has always done so since Kitson's illness, which has enabled us to travel at our usual pace.

P.M. 2. Gale moderated. 4.45. Encamped six miles W.S.W. of Dealy Island. Floe very good. 8. Blowing a gale from S.W.-ward.

Journal of Lieutenant Mecham.

TENTH JOURNEY.

April 14th.—A.M. Kitson so much improved that he is able to take his place West 7 c.q. at the ropes. 6.30. Started, steering for Cape Bounty. Floegood but rather on march, 10h. Lunch, 20.

uneven. After our light loads from the ship the sledge drags very heavily.

P.M. 12.30. Lunched close to the outer island. 2. Passed Cape Bounty W.S.W. 114 miles.

upon level ice. 4.50. Encamped; Table Hills S.E. b. E. west extreme E. \(\frac{3}{4}\) S.

W.S.W. 3 b.c.

ELEVENTH JOURNEY.

April 15th.—A.M. 7. Started the sledges to the S.W.-ward and walked to Calm, o.b.c. the land with Mr. Krabbé. Found no game of any kind; but this locality has been visited by numbers of musk oxen, as we found the snow dug in several On march, 10h. Junch, ½.

places, and their traces very numerous. 10. Rejoined the sledges; found Enemp. 12½.

the hummocks running off about five miles south of Point Wakcham. S.W. b. W. 12½ miles.

Rounded them and storred for Point House was leaded.

Rounded them and steered for Point Hearn upon level floe.

P.M. 2. Observed the sandstone off Winter Harbour, and a herd of musk oxen grazing upon the hill at the back of it. 5.30. Encamped, Cape S.W. 4 to e.q. Bounty W. b. N. ½ N.; Fife Harbour S.E.

TWELFTH JOURNEY.

April 16th.—A.M. Weather very thick; iights very deceiving and gate painful to the eyes. S. Weather cleared up; walked into Winter Harbour, which I found had not cleared out last year. Visited the sandstone, examined the records, and deposited one noting my visit. Walked along the land to Point Hearne and waited for the sledges. Observed several owls, generally Enemp. 13½.

S.W. 12½ miles. April 16th.—A.M. Weather very thick; lights very deceiving and glare East, 4 c.m. perched upon the bolder or prominent masses of earth.

P.M. Rejoined the sledges and struck off to southward where the floes appear level and young. 4. Passed over enormous mass of grounded ice. From its summit a level floe could be seen in all directions to seaward, but along the land a ridge of heavy hummocks run parallel to the beach. Fasterly, 4 b.c. 4.30. Encamped.

THIRTEENTH JOURNEY.

April 17th.—A.M. 6. Started under sail, steering to S.W.-ward and skirting N.E. Communication the heavy hummocks occasionally visible through the snow and drift. Sledges

frequently keeping the crews at a rapid pace. The bad light, together with the heavy pulling across, causes great pain and irritation to the eyes.

P.M. Crossed occasional patches of hummocks. Although the wind S.W. 151 miles. assists us materially, the snow makes the work very heavy. 4. Weather cleared up; observed Cape Providence bearing S.E. by E. (comp.) 12 or 14

miles distant. The men all complain of very sore eyes, owing to the eddy wind before the sail blowing the snow against them.

FOURTEENTH JOURNEY.

April 18th.—A.M. 5.10. Started under sail towards Cape Providence. N.E. 4 b.c.q. 8. The wind being fresh from the northward and floe level struck off to SouthW.-ward. 11.30. Lunched.

P.M. Sighted a range of hummocks extending across our course. On march, 94h.

3. Entered them, but finding the glare too strong to pick any leads, we Enemp. 124. encamped. Found we had dropped both cooking apparatuses; they were, S.W. 154 miles. however, soon found about one mile back. As we are now commencing to travel to southward I intend changing gradually to night travelling. S.W. N.N.E. 6 c.m.s., drift. extreme land W. by N. 3 N. Cape Providence N. by W.

FIFTEENTH JOURNEY.

April 19th.—A.M. 3.30. Started with sail set. Unable to see more than 20 yards ahead. Travelling through most intricate hummocks, and blowing N.E. 5 c.m.s. drift. so hard that, in order to keep well off the wind, we found it necessary to take the hummocks as we met them, and make the best of it. The constant strain this work in such weather brings upon the eyes causes great irritation, so that before long I was perfectly snow-blind. I therefore walked blind- On march 6h. folded beside the sledge, leaving Mr. Krabbé to lead. 9.30. We became Lunch,— bewildered amongst a fresh set of hummocks, and finding no way to get 5h, from snow blindness. through them, encamped to await clearer weather. After a good dose of S.W. 4 S. 54 miles.

III.

Journal of Leutenant Mecham.

N.N.E. S c.q. & drift.

Easterly, 2 b.c. On march, 8½. Lunch, ½. Enemp. 12. S.S.W. 12½ miles. Calm, o.b.c.

On march, 9½. Lunch, ½. Enemp. 12½. S. b. W. 12½ miles.

East, 2 b.c. On march, 10½ h. Lunch, ½ h. Encamp. 12 h. S. ½ W. 11½ miles. Calm, A.M. o.b.c.

Calm, o.b.c.

On march, 74 h. Lunch, 4 h. Encamp. 14½ h. South 9 miles.

Calm, o b.m.

wine of opium all round, we gladly bagged our heads and found great relief in the darkness of our bags.

P.M. Towards the evening the weather cleared a little and sun came out, but no improvement appears in the road.

SIXTEENTH JOURNEY.

April 20th.—A.M. 3.30. The day being fine and clear we were enabled to pick our leads through the hummocks and soon came to more open floes. The ice from here is principally old and deeply furrowed by the thaw of many summers. Glare very strong. 12.30. Encamped. P.M. Spread out things to dry; no land in sight.

SEVENTEENTH JOURNEY.

April 21st.—A.M. 0.30. Started; floc tolerably good, but with occasional heavy ridges of snow drift and old hillocks. 3. Observed the sun rise. 7. Lunched; came to heavily packed old and young ice. 10.30. Encamped; no land in sight.

EIGHTEENTH JOURNEY.

P.M. 11. Started, travelling along leads through heavy hummocks and old floe ice. Midnight; thick mist came on which prevents our seeing any distance around.

Saturday, April 22d.—A.M. 4. Weather cleared up. 5.30. Lunched. Observed heavy hummocks all round us to southward. 6.30. Entered them; travelling very heavy and difficult. 9.30. Encamped; no appearance of land vet to southward.

NINETEENTH JOURNEY.

P.M. 9.30. Started through very close hummocks and deep snow. The ice about here seems principally to be of two kinds: old pieces of floe, known as polar ice, mingled with pack two or three years' old; this mixture forms as bad a road as possibly can be imagined.

Sunday, April 23d.—1. Cleared the hummocks and started on a level floe of last year's formation. 2. Weather came on very thick, which prevents our seeing more than 20 yards. Nothing can be more annoying than this style of travelling. The deceiving light, heavy hummocks, and deep snow is generally sufficiently troublesome, but in addition to this, it remains a perfect calm, and thick mist surrounds us. We are making but little progress, tumbling about among hummocks and snow, and traversing every point of the compass. I therefore encamped at 5.

TWENTIETH JOURNEY.

P.M. At 7 the weather cleared a little: observed appearances of land to the south-westward. Started through heavy hummocks, but the weather being clear we found better leads than before. 8. Thick mist came on again, just as we arrived at the edge of an extraordinary solid old floe.



View showing the surface of an old unbroken floe. The mounds are blue, and sloping at the summit. Heavy ridges and banks of snow obstruct the paths between them.

The mounds or hillocks upon this were of unusual size, varying in height from about 5 to 20 feet. Many could be selected much greater, but those over which we were obliged to cross were generally from 4 to 9 feet, with hard ridges of snow between them which concealed from view

On march, 10½ h. Lunch, ½ h. Encamp. 12½ h. South 8 miles. numerous deep cracks and holes. At the southern edge of this floe we found it fringed with a huge barrier of young packed ice. After making a passage with our pickaxes, we hauled the sledges over in safety, with the

exception of two poppets broken in Mr. Krabbe's sledge.

Monday, 24th April.—A.M. 3. Lunched, and proceeded upon young ice, which we found tolerably good. 7. Encamped; the land was observed Calm, about indistinctly with a glass, apparently about seven miles distant. From its position and appearance I suppose it to be that between Points Parker

and Russell, East ext. bearing East (comp.).

TWENTY-FIBST JOURNEY.

P.M. Weather clear and fine; observed Melville Island and the southern Calm, aba land quite clear.

N.W. Extreme, Baring Island, W.N.W.

Point Parker (found to be Point Peel), S.W. & W. Point Russell (found to be Point Loch), S. & W.

7.30. Started upon young ice very much pressed up, steering direct for

the east extreme of the land. Passed wolf and bear tracks.

Tuesday. 25th April.—3. Lunched. 6.30. Gained a level floe, and On march, 104 h. Camped about one mile off the beach.

Camped about one mile off the beach. encamped about one mile off the beach.

True Bearings at 5.30 A.M.

N.E. & E. East extreme, Melville (indistinct) -- N. ½ E.
- N.W. ½ N.
- S. ½ W.
- S. ½ E. A cliff on Melville Island -North extreme, Baring Island -(low) ditto Left extreme, A dark headland up inlet S.E. Left extreme, east side of inlet

Made preparations for depositing the depôt. Gave Mr. Krabbé written Calm, observed orders to proceed in execution of Captain Kellett's orders, and on his return to Dealy Island to employ any spare time in examining the damaged bread.

TWENTY-SECOND JOURNEY.

P.M. 7. Lunched, accompanied by Mr. Krabbé, and selected a position for the depôt. Walked over the hill to examine the country, leaving the crews to dig a hole and deposit a depot; found several traces of animals, apparently of last summer. At 10 we returned, found the work completed, and a cairn erected over the spot. Parted company with Mr. Krabbé and party. Steered along the land towards a low point bearing S.E. (T.) about 21 miles distant. Midnight; crossed grounded ice, and travelled to S.S.W.-ward upon a very level floe.

Wednesday, 26th April.—2. Landed to examine something bearing the Depositing depot, 3h appearance of a cairn. Found it to be only a small pinnacle of earth of natural formation. About the grounded ice the bears' tracks were very numerous, and in several places I found deep holes dug out by them leading On march 8h. to seal holes. Fox tracks were also very numerous. 6.30. Came to a very Encmp. 15. heavy ridge of hummocks formed of old ice. The weather came on very S. b. E. 4 miles. thick, and prevented my seeing the land distinctly, but it appears to run S. b. W. 8½. more to southward than that in the Prince of Wales Straits.

South 19 miles.

Journal of

Lieutenant Mechan

True bearings.

Right tangent, west land, N.N.W. Left tangent, east land, E. b. S. Extreme east land, S.S.W.

N.N.E. 5 cms.

TWENTY-THIRD JOURNEY.

P.M. Blowing very hard all day. Snow falling very heavily. Unable to see more than a few yards. 9.30. Started through the hummocks, but finding that they increased we hauled in for the land, and near the beach gained an open but old floe deeply covered with snow. Steered S.S.W. I On march, 5h. am very much puzzled about this, and fear some mistake has led us into the Enemp. 12. first inlet to the eastward of the straits, as, from the description given me by 30h. on account of bad weather. the officers of the "Investigator," I ought to find young ice in this neighbourhood instead of fixed old floes.

۵

Thursday, 27th April.—A.M. Wind increasing with very heavy snow and S.W. 24 miles. S.S.W. 44. drift. A S.S.W. course ought to take me across the straits, but at 2.30 I

Journal of Licutenant Mecham. came to a small boulder on the land. I therefore encamped to wait for clear weather.

P.M. The gale continued throughout the day with great violence, accompanied by a very heavy fall of snow. Cooped up in a tent in bad weather is of itself sufficiently unpleasant, but that, combined with the uncertainty of our position and loss of time at this interesting and important point of our journey, causes the greatest anxiety and annoyance, particularly as, should this prove to be the straits, this gale might be turned to advantage upon a S.W. course.

Friday, 28th April 1854.—A.M. Gale still blowing as violently as before. P.M. Wind moderated. Prepared for a start. Walked ahead to a grounded hummock, and observed that we were within a few yards of the beach. The hills just abreast of us terminate abruptly, and the land runs off in a plain which I traced as far as south. The hills on the eastern shore also terminate abruptly about S.E. by S., and a plain commences which appears to be connected with that from the west side. The weather was unfavourable for ascertaining this with certainty, but sufficient was seen to convince me that we were not in the Prince of Wales Straits. The appearance of the ice also impressed me with the idea that we were near the head of this bight. No tide ridge could be seen, but one unvaried plain of deep snow swept the southern horizon, the line of land only to be distinguished by an occasional time-worn hummock upon the ice. Being now 150 miles from the Princess Royal Islands, and ten days' provisions remaining, I informed the crew of the necessity of going upon half allowance until we had sufficient in hand to retrace our steps should the provisions not be found at the islands. Their only answer, after inquiring the distance, was "Oh, sir, we'll soon shorten that up 100 miles."

True bearings from hummock.

North extreme east land, E. b. N.
South extreme east land (high point), S.E. b. S.
South extreme west land (low point), South.
Ditto ditto (high point), S.S.W.
North extreme west land (indistinct), W. b. S. (comp.)

TWENTY-FOURTH JOURNEY.

P.M. 9. Started along the land to the northward. Snow very deep, and in long heavy ridges. Wind very sharp, with unpleasant snow drift.

Saturday, 29th April.—A.M. Wind very squally and cold, with occasional heavy gusts of wind. Shot a ptarmigan, the first bird seen this year. Followed the line of grounded ice, and encamped at 7.30, two miles from the depôt. The beach runs off in a succession of low points, and round the land there is a margin of heavy grounded ice.

TWENTY-FIFTH JOURNEY.

P.M. 7.30. Started. 8.30. Arrived at the depôt. Dug it up, rebuilt the cairn, and deposited a record. 9. Proceeded, steering N.N.W. ½ W. upon the low plains.

Sunday, 30th April.—A.M. 0.30. Lunched. Opened high land to north-westward. Shot two hares, and observed several more. They appear to make the grounded hummocks their principal haunts, probably from the excellent shelter they afford. Land gradually trends to the westward in a succession of low points. Walked for some distance ahead of the sledge, and partly opened a deep inlet or channel. This is indeed puzzling, as we cannot have travelled 55 miles in the two last journies, which must be the ease if this proves to be the Prince of Wales Straits. 7. Returned to sledge, and encamped. The land along which we have travelled to-day is quite flat for half a mile from the ice; it then rises to a range of clearly defined sloping hills.

TWENTY-SIXTH JOURNEY.

P.M. 8.30. Started. Walked on ahead of the sledge to examine our whereabouts. I had not gone far before I came upon several logs of drift wood. This was convincing proof that we are upon Point Peel. Midnight, opened the Prince of Wales Straits.

N.N.E. 10 c.q.s

N.N.E. 5 b.c.q.

N.N.W. 4 to 7 b.c.q.

On march, 10h. Lunch, ½. Enemp. 12. N.E. 11½ miles, N. b. W. 2½. N.N.W. 3 to 6 b.c.q.

N.W. 5 b.c.q.

Digging up depot, ½h. On march, 11. Lunch, ½. Enemp. 13½. N.N.W. ½ W. 7 miles. N.W. 3. W.N.W. 3. West, 1.

N.W. 2 b.c.

43

Monday, 1st May.

AM Compass bearing three or four miles past Point Peel. North extreme point, west land (rather low), S.W. Apparent nearest point, S.S.W. South extreme, S.S.E. South extreme. Albert Land, S.E. North extreme Albert Land (high point), N.W. North extreme Albert Land (very low), N.W. by W.

On march, 94h. Lunch, ‡. Enemp. 13‡. W. ‡ N. 8 miles. W.S.W. 6.

Passed Mr. Krabbe's encampment. Walked on to the next point, and rejoined the sledge on the floe, which I found level and hard. Enjoyed a Calm, c.b.c. good wood fire. 6.30. Encamped.

TWENTY-SEVENTH JOURNEY.

Blowing very hard all day. 8. Started. The distances performed during North 4 b.c.m. the last two journies convinces me that the land round which we have travelled is laid down too much to the eastward. Not having any means Depositing depot, 2h. of fixing my positions astronomically, I have laid down the coast between Lunch, 1.
this and Point Lock by estimated distances and compass bearings. 10. Enemp. 134.
W.S.W. 19 miles. Came to a range of hummocks running off the land for some distance. Landed and deposited the depot. Cape Russell bearing about N. b. E. Midnight, packed sledge.

Tuesday, 2d May.—Travelling at a rapid pace under sail. Ice a good deal pressed up, but snow hard, and travelling tolerably good. 6.30. Encamped. Cape Russell N.E. b. N. (true.)

TWENTY-EIGHTH JOURNEY.

P.M. Blowing a gale all day from N.W.-ward. 8. Started along the land, picking out the best leads among the hummocks. Midnight, wind moderated. N.W. 7 to 8 cq.m. Passed a low point, with very heavy pressure upon it, all of young ice. No old ice has yet been seen inside the straits.

Wednesday, 3d May.—A.M. 1. Weather cleared up and wind fell light. On march, 10h. Lunch, 1. Landed to examine the land. It is everywhere too deep with snow to Enemp. 14. make any satisfactory examination. Occasional patches of moss were W.S.W. 24 miles. seen, but probably where the snow is deep, there in summer the most Calm, o.b.c. vegetation will be found. Shot one brace of ptarmigan, and passed an old encampment, which I suppose to be one of "Investigator's" parties, which have traversed this coast. 6.30. Encamped. Right tangent, Baring Calm, o.b.c. Island, N.W. b. W.

TWENTY-NINTH JOURNEY.

Blowing very hard all day from the S.W.-ward. S.30. Started at a s.w. 5 b.eq. rapid pace. Weather exceedingly cold. Midnight, sighted the Princess Royal Islands distant about 20 miles. Landed upon Point Armstrong, and shot a fine willow grouse. These birds are much larger than the ptarmigan, and have dark reddish brown feathers from the head to breast, On march, 10h. a large red comb over the eyes, and the bill much more curved and shorter than the ptarmigan. Collected some drift wood, and struck off the S.W. b. W. 11 miles. W.S.W. 12.

Thursday, 4th May.—Floc very good and hard. 5.30. Made out the S.W. 6 cq.m. Snow drift. cairn. 7. Encamped about five miles from the island.

THIRTIETH JOURNEY.

Blowing very hard all day from the S.W.-ward. 8.30. Started direct for the large island. Wind very cutting and sharp. Passed through occasional patches of pressure. Midnight. Landed upon the large island, and walked to the summit. Found laying upon the ground near the cairn a large copper cylinder containing a union jack; it had been blown down On march 31h. from the staff. Took down a cylinder secured to the spar, and found it Enemp. 14. contained a document deposited from H.M. Ship "Enterprise" in August Provisioning sledge, 6. W.S.W. 7½ miles. 1851; also other papers left by travelling parties in 1852. On entering these straits and discovering this cairn, &c., she sailed up to Point Peel, returned, rounded Nelson's Head, followed the west coast of Baring Island to 72° 55′ N., and then returned and wintered in latitude 71° 35′ N. long. 117° 39' W. Further information of her would be found upon an island in 71° 36' N. 119° W. No traces have been discovered of the missing

N.E. 5 bc.q.

N.E. 5 h.c.q.

Calm, o.b.c.

On march, 10h. Lunch, ½. Enemp. 14½. 5.W. 15 miles. Fouth, 5. Calm, o b.c.

Calm, o.c.m.

On march, 104h. Lunch, ½. Enemp. 15½ South, 20½ miles.

Calm. o.c.m.

North, 1 c.m.

On march, 8h. Lunch, 4. Enemp. 12. South, 154 miles.

Calm, o.b.c.

Calm. o.c.m.

On march 12½h. Lunch. ½. Enemp. 12. South. 22 miles. Digging for record and rebuilding the cairn, 6h. expeditions. The records contained accounts of her proceedings after entering the ice off Point Barrow.

Friday, 5th May.—Walked down to the depót, met the sledge, and encamped. Found the boat all right and in very good condition. The provisions all correct, except two cases of potatoes wet and frezen, one cask of sugar quite soddened, two casks of cocoa mildewed, and the rum cask empty. We are fortunate in being near a coast where drift-wood is found, as we are now entirely without any other fuel. The remaining eight cases of potatoes were under the boat, and all in good order. Provisioned the sledge for ten days, leaving here spare robes, kettles, guns, ammunition, and every article of clothing and equipment we could spare, in order to make all dispatch in following up the traces. From the powder case I took about three ounces and a half of citric acid. Observed two reindeer, but they immediately started off to the main land. A fox visited us and committed great havoc among our necessaries; he also, in a most daring manner, came up to where the cook was attending to his fires, and ran away with a lump of preserved meat. There being no rum or bread here, I provisioned at 6lbs. of preserved meats daily.

THIRTY-FIRST JOURNEY.

A.M. S. Started, steering direct for Point Hay upon a beautiful floe, the men keeping at a good steady walk.

Saturday, 6th May.—2.30. Lunched; islands out of sight. 3. Landed upon Point Hay and shot a brace of ptarmigan. Travelled close along the land collecting drift wood. 6.30. Encamped opposite part of Dundas Bay bearing E. b. S. (comp.)

THIRTY-SECOND JOURNEY.

P.M. 9. Started steering direct for the opposite point of the bay in sight. Floe level, with occasional patches and ridges of hummocks. 11. A thick fog came on, got amongst heavy hummocks. Steered to the westward and cleared them.

Sunday, 7th May.—2. Weather cleared up; lunched and made sail to a light air from north eastward; observed old ice in Dundas Bay; travelling at a brisk walk. 8. Encamped; found we had lost the pickaxe. As we could not do without this article of our equipment at this part of our journey I most reluctantly ordered the crew to draw lots for the two who should return in search of it. The unlucky numbers fell to Tullett and Manson, who returned with it after a walk of about 13 miles, making their distance to-day up to thirty-four miles.

THIRTY-THIRD JOURNEY.

P.M. Slept in to rest the men who had been away. 11.30. Started, steering direct for Point Gordon. The hummocks rather thick, but leads tolerable through them.

Monday, 8th May.—A.M. Travelled close along the beach from Point Gordon in order to collect drift wood; shot four willow grouse. Passed great numbers of Esquimaux remains; about them the ground is strewed with chips, whalebone, charred wood, &c. The men also found the handle of a present axe. Land about here is low, but apparently favourable for game. At 8 encamped two miles south of Point Gordon.

THIRTY-FOURTH JOURNEY.

P.M. 8. Started, following the coast to the southward; weather gloomy and thick; snow deep, and travelling rather heavy. Observed three reindeer, but they immediately started off for the main land to westward.

Tuesday, 9th May.—A.M. Weather looking very threatening from the south-westward; observed appearances of an island about & point off the main land. 3. The land turned suddenly to the south-castward, and above the fog I could see high hills receding to the eastward. Weather cleared, and opened to our view the island about four miles distant. Walked on, and upon its summit found a ruined cairn, beside which lay a bottle and some pieces of wood. 9. Sledge arrived; encamped on the beach on south side of the island. Marked off the spot 10 feet magnetic north from the cairn, but after a long journey we are too tired to dig for the record until the evening. Upon the northern point we found great quantities of drift wood, but nearly all of it is too much

soddened for use. On the south side I found some pieces of drift wood and whalebone, but the whole beach is covered with large stones, boulders, and East, I cm.

P.M. 9. Commenced digging for the record. The ground we found very hard. After digging a space four feet square and three feet deep without success, I marked off a space being N.N.E. to N.N.W. (mag.) and commenced anew. This proved successful, for on the second blow of the pickaxe it pierced the cylinder through and through. A sudden yell announced the fact; the men evinced the greatest excitement and curiosity as I read over the documents, and immediate calculations were made as to the day of our

return, and the surprise the news would cause. Wednesday, 10th May.—Employed the men rebuilding the cairn, and went down to the tent to preparerecords and examine those found. They stated that the "Enterprise's" parties had examined the north and south shores of Prince Albert's Land, and one had reached Point Hearne on Melville Island, where sledge and foot marks were seen. After breaking out of her winter quarters on August 5th 1852, she was detained about here until August 27th. Her last record states Captain Collinson's intentions to proceed up a channel between Wollaston and Prince Albert's Land, up which one of her parties had travelled 130 miles. Natives were about the ship until November and returned in May. Fish were obtained in the lakes; hares and ptarmigan Easterly 3 c.m.s. throughout the winter. Her crew all well; no traces found of the missing expedition. The cylinder contained also a rough chart of the winter quarters and neighbouring coast, which I copied. Deposited an account of my proceedings, also a copy detailing the heads of "Enterprise's" proceedings together with chart found. I also deposited a record, positions, &c. of all depôts, together with a document and chart of discoveries supplied me from the ship. Buried these 10 feet magnetic north, and put a record in the cairn. I mentioned that no trace of "Enterprise's" parties had been found on Melville Island, also that the channel mentioned by Captain Collinson is supposed, by Esquimaux report, to be an inlet with two runs at its head. After mature consideration respecting the time of Captain Collinson's last On march, 4h. Lunch,—
visit to this spot, and the route followed by him from here, as well as my Enemp. 13½.
remaining resources (two days' provisions) I determined to commence my
return to the ship. Had lunch and prepared for a start. 3. Started, steering

Calm, o.b.c. direct for Point Gordon. 7. Encamped.

THIRTY-FIFTH JOURNEY.

P.M. 8.30. Started to the northward. Walked into the beach and placed upon the top of a large boulder a package of knives and implements On march, 10h. for the Esquimaux. Upon the handles and blades I had cut the position of Enemp. 122. the "Resolute" and "Investigator." As I walked along the beach I found North, 20 miles. very numerous remains of summer encampments.

Thursday, 11th May.—A.M. 3. Lunched. Travelled along the beach collecting firewood, which we found here in large quantities. 7. Encamped Calm. o.b.c. off Point Gordon; shot four ptarmigan and observed a seal.

THIRTY-SIXTH JOURNEY.

Travelling at a Calm, o.b.c. P.M. 7.30. Started to northward across Dundas Bay. brisk walk. Floe rather hummocky, but with very good leads through them.

Friday, 12th May.—3. Lunched. The land at the head of this bay runs On march, 11h. Lunch, ‡. very low, so that we could not distinguish the bottom of it; wind variable Enemp. 12½. North, 24 miles. N. to N.W. 5 b.e.q.

THIRTY-SEVENTH JOURNEY.

7.30. Started, floe rather hummocky and uneven. 10. Passed Point Calm, o.b.c. Hay and sighted the islands; observed two wolves following in our track.

Saturday, 13th May.—2.30. Lunched. 3. Proceeded, steering direct for Cunch, 1. Lunch, 1. the islands. Objects very much distorted by refractions. 6. Arrived at and Enemp. 12½. pitched close beside the depôt; shot seven ptarmigan. A wolf has retraced North, 6 miles. Our outward track back to this for 50 miles. Laid out all our traps to dry. N.E. 20 miles.

P.M. Opened the document given me for depositing here, and made the following additions to it.

Journal of Lieutenant MechamFirstly. A copy of the chart found at Ramsay Island.

Secondly. Noted down all the information respecting the movements of the "Enterprise" and her travelling parties in 1852; enclosed also a printed record detailing her movements after rounding Point Barrow to the end of 1851

Thirdly. A detailed account of my proceedings since my first landing on Prince Albert's Land, also the under mentioned list of provisions used from the depôt.

lbs. lbs.

Preserved Meats - - 122 Preserved Potatoes - 15

Chocolate - - 19 Sugar - - 19

Rum (no more found) 1 gall. Citric Acid - - 3½ ozs.

Left no rum. Two casks cocoa, two cases damaged potatoes, and one case damaged sugar, placed on the rise above the depôt. These documents I enclosed in oilskin, gutta percha, and a record tin, and that placed inside a large copper cylinder found here. The top I covered with a piece of our floor cloth; it was then securely lashed to the staff of the cairn upon top of the islands. Provisioned the sledge for five days, and arranged the depôt, &c.

THIRTY-EIGHTH JOURNEY.

P.M. 10.30. Started to the north-castward passing to castward of the islands.

Sunday, 14th May.—Wind very sharp and squally from north-eastward. Floe level and hard. 5.45. Encamped.

THIRTY-NINTH JOURNEY.

P.M. Blowing very hard until 4 P.M. 5.30. Started. Picked up a day's fuel at Point Armstrong; struck well off the land after passing it. Travelling at a good steady walk all night.

Monday, 15th May.—Ice rather hummocky, but snow hard, and travelling tolerably good. 4.30. Encamped. Prepared small sledge with four days' provisions for two. Made small robe into a bag for sleeping in.

FORTIETH JOURNEY.

P.M. Gave Tullett orders to proceed to the depôt, build a cairn, and collect sufficient drift wood to carry us over to Dealy Island. Then, should weather be clear, to steer west (compass) until Cape Russell bears S.S.W. (compass); then wait for me; or, should bad weather come on, to remain encamped at depôt. 7. Started, accompanied by Thomas Manson, A.B. Steered across the straits. Blowing very hard from N.N.W. with thick snow drift. Lost sight of eastern land. Travelling very hummocky, but making about two miles and a half an hour. Midnight, reached the opposite shore, and lunched.

Tuesday, 16th May.—Found better shelter close along the beach. Land very barren, but very little snow upon it. About 6 selected the lee side of a large hummock for our resting place. Placed the sledge on its edge with the sail along the bottom, and pegged down at our feet to keep the drift and wind off. After supper, got well into the large bag, and slept very soundly all day.

FORTY-FIRST JOURNEY.

P.M. 7. Started along the beach, over a succession of low points, keeping a good look-out for the cairn erected in 1850 by the "Investigator's" party. Midnight. Weather cleared up. Came to the north end of the pressure, about two miles from Point Russell. Built a cairn and deposited a record and chart, &c.

Wednesday, 17th May.—A.M. Struck off to southward across the straits to rejoin the sledge. 2. Weather cleared and sun shone out brightly 3. Arrived at the tent pitched at the depôt. Found a capital cairn built record deposited. Depôt stowed on the sledge, and sufficient wood collected to last us across to Dealy Island, which makes our sledge exceedingly heavy.

Northerly, 3 to 5 b.c.

On march, 7h, Lunch, ‡. Enemp. 12. N.W. 14 miles. North, 5 b.c.q.

North, 7 b.c.q.

On march, 10½h. Lunch, ½. Enemp. 14½. N. b. E. 11 miles. E.N.E. 15. Calm, o.b.c.

North, 5 b.c.q.

On march, 10h. Lunch, ½. Enemp. 12½. North, 14 miles. N.E. b. E. 14.

North, 7 b.c.q. Heavy drift.

North, 5 e.q.m.s.

On march, 8.
Lunch, 1.
Enemp. 15.
Joy sick, 6h.
E.N.E. 12 miles.
S. b. E. 16 miles.
Detached sledge made good 32 miles.

Thomas Joy complains of severe cramp in the stomach and Gave him some warm tea with some rum in it. Remained sickness. encamped.

Journal of Lieutenant Mecham.

North Point, Prince Albert's Land, N.W.b.N. (c.) Point Russell, W.b.S. S.E. South Point, ditto

Found bread a great luxury after being so long without it. A little rum Calm, o.b.c. I left here also a great treat after our temperance cruise to southward.

FORTY-SECOND JOURNEY.

Thursday, 18th May.—A.M. 0.30. Started on a beautiful floe, Joy walking beside the sledge. Found we neared the opposite land very fast. 5.30. Encamped. We are certainly more than half way across the straits, On march, 41. Lunch, 4. Lunch, 4.

N.b.E. Calm, o.b.c. S.W. b. W & W. N. extreme P. A. Point Russell App. N.W. pt. P. Albert's N.E. Next Point N.N.E.

FORTY-THIRD JOURNEY.

A most beautiful day, but exceedingly hot. 5.45. Started, steering N.N.E. (West C.). Travelling at a good rapid pace, although our sledge is heavily loaded with drift wood. Observed in a heavy snow bank four seal holes dug out by the bears. I have observed a great many of these about this coast. It at once shows the manner the bears find their food during the winter. Their extraordinary scent enables them to ascertain the locality On march, 104. of these holes; they then dig down through the snow, and keep them free Enemp. 131. from ice. In many places I have seen large spaces cleared to enable them N.E. 18 miles. to lay close and watch the holes. I have also observed that the foxes either keep company with the bears, or follow closely in their tracks, most probably for the purpose of feeding on the remnants of their prey.

Friday, 19th May.—A.M. Objects very much refracted. 2.30. Came Calm, o.b.c. to heavy pack formed of old and young ice, driven into all manner of shapes, and filled in with most tiresome banks of snow. 4h. 45m. Encamped. Point Russell, E.S.E. West ext. land, S.S.W.

FORTY-FOURTH JOURNEY.

Started to N.N.E., but found the leads led us to westward. East, 2 b.c. Followed them, and at 9, after very severe labour, gradually gained more solid ice, with occasional ridges of pressure.

Saturday, 20th May.—The high cliffs of Baring Island have a magni-On march, 10h. ficent appearance from this position. If they were seen on making the Lunch, 1. Enemp. 14. coast from the northward, it would be impossible to mistake the Prince of N.N.E. 14 miles. Wales Straits. 2. Observed appearances of land to the northward. Floe old and unbroken. 4.30. Encamped. Saw two ptarmigan fly over from the southward, towards Melville Island.

Calm, o.b.c.

FORTY-FIFTH JOURNEY.

Lost On march, 103h. Floe old, but not bad for travelling. р.м. 6.30. Started. sight of Baring Island, and observed Melville very plainly. Sunday, 21st May.—A.M. 1. Weather came on very thick, with snow N.N.E. 13 miles. and strong easterly winds. Came to pressure of old and young ice. 5. Encamped. East ext. Melville Island W.N.W. (compass.)

FORTY-SIXTH JOURNEY.

p.m. Blowing very hard all day. Weather very misty, and light East, 5 c.m.s. deceiving. 5.45. Started among hummocks heavily pressed up. The On march, 104. old floes are here small, but have caused great havoc among the young ice Lunch, 4. Enemp. 13. N.N.E. 13 miles. during the autumn and early part of the winter.

Monday, 22d May.—3. Weather cleared up and showed us Melville Island very plain. 4.45. Encamped. This beating snow and dull East, 5 cm.s.b. light has made the greater part of us snow-blind.

III. 4 U

FORTY-SEVENTH JOURNEY.

On march, 10th. Lunch, 1. Enemp. 14. N.E. b. N. 10t miles. r.m. Glare very strong and painful. 5.45. Started. Travelling through hummocks to north eastward, but crew working well, and making good progress.

Tuesday, 23d May.—1. Came to long leads of young ice, with occasional heavy patches and ridges of pressure. 4.30. Encamped six miles S. by E. of Cape Providence.

FORTY-EIGHTH JOURNEY.

East, 5 c.m.b.

On march, 10h. Lunch, ½. Encmp. 14. N.E. b. N. 17 miles. East, 4 c.q.o.

East, 5 c.q.m.s. On march, 103h. Lunch, ½. Enemp. 13½. N.E. 15 miles. N.E. 5 b.c.q.

N.E. 3 b.c.
On march, 10h.
Lunch, ½.
Enemp. 13.
Wind vble. and bailing, from
N.E. to N.W.
N.E. 20 miles.

Calm, o.b.c.

On march, 10h. Lunch, 20m. Enemp. 13. N.E. 19½ miles.

South, 7 c.q.s. Snow falling and drifting heavily.

Provisioning the house, 5h.

Glare very strong and snow soft, bearing appearances of approaching thaw. 6.30. Started. 10. Cleared the hummocks, and observed level ice as far as can be seen to castward.

Wednesday, 24th May.—Weather most unpleasant for travelling. Neared the grounded ice, and followed it to the eastward. Observed return track of Mr. Krabbé's sledge from the Bay of Mercy. 4. Encamped. Squeezed about a quarter of a gill of rum out of the can for each man to drink Her Majesty's health.

FORTY-NINTH JOURNEY.

Snowing very heavily all day. 6.15. Started. Travelling very deep and wet. Skirted hummocks along the beach, about two miles and a half off it.

Thursday, 25th May.—Sighted Cape Bounty and the cairn on its summit with a glass, although nearly thirty miles distant. 5. Encamped.

FIFTIETH JOURNEY.

6.30. Started. 7.30. Passed Point Hearne, and proceeded across Heela and Griper Bay for Cape Bounty. Set the sail.

Friday, 26th May.—Sur extremely hot, and glare very great. 5. Encamped five miles from Cape Bounty. Shot a ptarmigan.

FIFTY-FIRST JOURNEY.

6. Started; wind very variable and light. 10. Passed the islands off Cape Bounty. At starting could not observe Dealy Island, but with a glass could see the cairn showing like a large black mass. Snow gets harder as we open Bridport Inlet.

Saturday, 27th May.—4.30. Arrived at the Sailor's Home, Dealy Island. Found orders for us to proceed to Beachey Island, calling at Cape Cockburn for provisions. The journey from here to be performed upon reduced allowance of preserved meat (half a pound) and no spirits. The latter we have been without for three weeks. Could not comply with orders with regard to game, having only one ptarmigan. Mr. Krabbé left this yesterday, at 9 p.m.; Lieutenant Hamilton on the 21st. Nearly all of us had plenty of letters from England and the ship, relating all the proceedings since our departure. The accounts of the luxurious feeding up at the ship upon mess stock, Allsopp's ale, and various niceties, produced very watery lips among us, and did not increase our relish for short allowances. Very little rest was obtained during our stay, as all of us had plenty to amuse and excite us.

P.M. Provisioned the sledge for 11 days. Put in the record case the several documents marked to be left at Dealy: also a record containing the following information:

Firstly. An account of the proceedings of "Enterprise" and her parties up to the date of her last records.

Secondly. An account of my proceedings since leaving this in April; also the following list of provisions taken from this depôt:

Biscuit -	_	-	-	- 88	B. Bacon	,,	-	-	44
P. Meat .		•	-	- 44	Chocolate	-		-	10
Tea -	_		•	$-1\frac{1}{2}$	Sugar -	-	-	•	$13\frac{1}{3}$
P. Potatoes	5	-	•	- 11	•				~

The upper part of one pair of sea boots for repairing mocassins.

Found Mr. Krabbé had examined the bread in No. 1 tank; the remaining portion is in good condition. Secured everything inside the house, blocked

up the door and packed up. Left inside one sledge bottom, two four-gallon South, 7. aqa cans, and one small sledge.

COPY of ORDERS to G. F. MECHAM, Lieutenant.

By Henry Kellett, Esquire, C. B., Captain H.M. Ship "Resolute."

Having received orders to proceed to Becchey Island for further instructions with the crews of both vessels under my orders, you will, on the receipt of this order, use every exertion to reach Beechey Island with all dispatch, so that your men may be exposed as little as possible to the ill effects of travelling after the thaw has commenced.

For this purpose I have placed at Cape Cockburn a complete depót for

twelve days, which is ample to take you to Beechey.

You will, therefore, on no account lose time by attempting to reach the ships; they will be by that time abandoned, and their hatchways securely sealed. Your messmates will have packed such articles as they think you value or would be useful, which will be either taken on to Beechey, or placed under the boat at Cape Cockburn, left for your use.

You will not forget to leave at Dealy Island full information relative to

your present expedition.

The depôt at Dealy Island I am anxious should be as little broken into Rum is not to be touched at all, as it may be required for travelling fuel. Fuel to bring you to Cape Cockburn will be sent up to Dealy Island. In case of having game, the preserved meats are not to be touched at all, but under any circumstances half lbs. of that article per man per day is all that is to be taken.

Given under my hand on board H.M. Ship "Resolute," in Barrow's

Straits the 8th day of May 1854.

(Signed) HENRY KELLETT, Captain.

South, 7 c.q.s.

FIFTY-SECOND JOURNEY.

Midnight, On march, 6h. 3m. Snow falling very fast, unable to see ten yards ahead of us. wind shifted to westward, and weather cleared up. Made sail.

Walked East, 11 miles. Calm, o.b.c. Sunday, 28th May.—Left sledge to proceed along the land. Walked to Skene Bay, saw no traces of animals, and only shot one hare. Rejoined the sledge under Sportsman's Pass. Tullett informed me he had passed the remains of a gun which had burst; it was stuck in the snow close to Mr. Krabbé's track. 5.30. Encamped one mile S.W. of Point Palmer. Weather very hot indeed. Snow quite wet, every appearance of the thaw commencing.

FIFTY-THIRD JOURNEY.

P.M. Started 6.30. Weather oppressively hot, a damp Scotch mist falling. East, 5 cm. Vble. from eastwd. 2 to 4 c.o. Steered for opposite point of Skene Bay. Snow very deep and wet. Mid-Thick fog. night, passed through grounded hummocks and travelled along the beach.

Monday, 29th May.—Snow very much decayed on the beach; thaw
well advanced; travelling very unpleasant and heavy. 5.50. Encamped.

East, 12 miles.
E.N. 10.
East, 5.0.
East, 5.0.
East, 5.0.
East, 5.0.

East, 5 c.m.

FIFTY-FOURTH JOURNEY:

6.30. Started; found pools of water on the land; travelling tiresome and Vble, from eastwd. heavy; followed the land skirting the bays. 11. Sighted Mr. Krabbé's party ahead about one mile distant.

Tuesday, 30th May.—0.15. Cleared the hummocks. 0.50. Joined On march, 93. company with Mr. Krabbé; found his party all well; steered across Enemp. 131.

B. Martin Channel for Point Gillman. 4.30. Encamped close together, E.N.E. 20 miles. and discussed our proceedings since parting company upon P. Albert's and discussed our proceedings since parting company upon P. Albert's Land, north extreme Melville N. b. W. (T.)

FIFTY-FIFTH JOURNEY.

P.M. 6. Started, steering W. b. N. (comp.) Very thick weather with S.E. b.c.m.s. wet mist; leading against the wind very tiresome to the eyes.

Wednesday, 31st May.—A.M. Entered some hummocks and followed the Lunch, 2. Encoup. 13. best leads to the eastward; weather cleared a little; observed the nearest E. \frac{1}{2} S. 9 miles. point of Byam Martin Island about five miles off. 4.30 Encamped.

E. \frac{1}{2} N.8. point of Byam Martin Island about five miles off. 4.30. Encamped.

4 U 2

Journal of Lientenant Mecham.

On march, 101. Lunch, 1. Enemp. 13. East, 21½ miles.

South, 2 c.m.d. On march, 91. Lunch, ½. Enemp. 14½. E. b. N. 14 miles.

North, 2 co.m.d.

North, 5 b.c.q.

On march, 10. Lunch, §. Enemp. 13½. E. b. N. 17½ miles.

North, 5 o.c.

W.N.W. 5 b.c.q.

On march, 10. Lunch, ½. Enemp. 13½. E. b. S. ½ S. 19 miles.

W.N.W. 6 b c q.

N.N.W. 7 c.q.m. On march, 8. Lunch, \(\frac{1}{2}\). Enemp. 14\(\frac{1}{2}\). E. b. N. 6. N.N.W. c.m.s.

On march, 10. Lunch, ½. Encup. 14. E. ½ S. 20 miles.

Calm, o.c.m.

FIFTY-SIXTH JOURNEY.

P.M. Very misty all day. Wind strong from S.S.E.; At 4 P.M. it begun to drizzle very heavily. 5.30. Started. 7. Made sail. 9.30. Passed Point Gillman, just visible through the mist; steered west by compass.

Thursday, 1st June.—Travelling very wet and cold, our clothes wet through with the drizzle. Thaw has apparently regularly set in, snow drifting very fast. 4.15. Encamped. No land in sight.

FIFTY-SEVENTH JOURNEY.

Weather cleared up during the day. Observed Point Langly S.S.E., Cape Gillman E. b. S. 5.15. Started. Floe very sloppy. Came to hummocks with occasional leads through them, but snow very deep and heavy for travelling. Weather still very thick.

Friday, 2d June.—A.M. Walker complaining of sore feet. Hummocks thickening around us. Encamped at 3. Observed during the day Point

Langly E.S.E., Point Gillman E. & N.

FIFTY-EIGHTH JOURNEY.

Observed once during the day the land about Graham Moore Bay. 5.30. Started. Land hidden from view by dark heavy clouds. Weather occasionally very misty. Snow very soft and deep. 11. Entered very heavy hummocks, threaded our way through them as well as the thick mist and deep snow would allow us; hauled to northward towards some heavy grounded masses, which I suppose are in the neighbourhood of the shoal mentioned by Sir E. Parry.

Saturday, 3d June.—0.30. Cleared the hummocks, and travelled for about three miles upon level floe, and then entered more closely packed hummocks. Observed Cape Cockburn, steered directly for it. 4. Encamped, Cape Cockburn bearing W. 3 N. (comp.) 23 miles.

FIFTY-NINTH JOURNEY.

Weather fine and clear all day, with strong north winds. 5.30. Started; Weather came on very thick indeed with snow; travelling through most intricate hummocks; work most fatiguing and tiresome, sinking knee deep in wet snow at every step.

Sunday, 4th June.—A.M. Wind freshening up and drawing aft. Followed leads among rather heavier hummocks, found them taking us well to southward of the course for the Cape. Sledge running along with two men to steer it, keeping me occasionally at a run, and the crew some distance behind at a brisk walk. 4. Encamped; this wind has checked the thaw very much; the snow is now covered with a hard crusty surface. Observed the land about Cape Cockburn, W.S.W. five miles (comp.)

SIXTIETH JOURNEY.

5.30. Started, steering direct for the Cape. Crossed some heavy grounded hummocks, and travelled along the beach; weather very thick, unable to see more than twenty yards.

Monday, 5th June.—2. Arrived at the depôt and pitched; took up our twelve-day depôt. Looked under the boat for our clothes, but found they had been taken on.

SIXTY-FIRST JOURNEY.

Informed Mr. Krabbé of my intention to travel independently. 4.15. Started, following some old sledge tracks; weather very thick and oppressively hot; snow quite moist.

Tuesday, 6th June.—Travelling rather heavy among broken up ice. Floe appeared better outside, but our eyes being very sore I kept to the old marks. Midnight. While at lunch off Ackland Bay, the weather cleared up; observed the dog sledge between Moore Island and the main; came to very decayed ice with large pools of salt water on it close to Moore Island, and innumerable bears' tracks. 2.30. Encamped.

SIXTY-SECOND JOURNEY.

4.30. Started to the eastward; crossed some hummocks off the north end of the island, and travelled upon level floe. Observed Lieutenant Hamilton's dog party encamped; communicated with him and proceeded in company,

steering direct for Browne Island.

Wednesday, 7th June.—Made sail to a light wind from northward.
3. Encamped in company with Messrs. Hamilton and Krabbé; found the pemmican left for us at the depót quite sour and unfit for use. I therefore supplied it to Lieut. Hamilton for the use of his dogs, in hopes he might be able to push on to the ship with "Enterprise's" records in advance Handed them over to him and a note for Captain Kellett. Our meeting with Lieut. Hamilton is fortunate, as he has been kind enough to On march, 16. supply us with some musk ox meat; otherwise we should have had nothing Lunch, 1. at all for the remainder of the time. We have experienced a succession of E. b. S. 1 S. 18 miles. disappointments and failures in our provisions throughout the whole of this journey, which has been most annoying; and were it to last much longer, with the work we have had, would certainly prove very injurious to health. At present nearly all the crew are suffering from swelled legs and ankles, but with regard to their health they all appear quite well, except Nisbett N.E. 1 c.m. and Ranson, who have a nasty rash broken out upon their skins.

Journal of Lieutenant Mecham.

SIXTY-THIRD JOURNEY.

P.M. Floe level and tolerably hard. 4.30. Started, took about 50lbs. weight off Mr. Hamilton's sledge. Dogs went on in advance; steered direct for Browne Island, crossing a few occasional patches of pressure; saw two On march, 16. bears at a distance.

Thursday, 8th June.—A.M. Floe very good. 3. Encamped, centre Browne E. b. S. & S. 18 miles. Island N.E. 12 miles. Dogs encamped, 12 miles in advance; Mr. Krabbé 1 mile north-west. We are greatly puzzled how to manage for feet gear, all of ours being in pieces. Nisbett, Ross, and Joy have very sore ankles. All are complaining more or less of the same thing, caused, I fancy, Calm, o.b.c. principally from the numerous pieces of line and lacings required to keep their tattered boots on.

SIXTY-FOURTH JOURNEY.

P.M. Very heavy snow and drift with strong winds. 5.15. Started, Heavy snow-drift. steering W. (comp.) 6. Passed Lieutenant Hamilton's tent; he soon after On march, 6½. Lunch, ½. re-passed us. Midnight, came up to him, encamped; snow beating against Courselves very painfully. Encamped beside the dogs. our eyes very painfully. Encamped beside the dogs.

Friday, 9th June.—Blowing a heavy gale all day with a heavy fall of E.S.E. 11 miles.

SIXTY-FIFTH JOURNEY.

P.M. Very strong glare and oppressively hot; snow quite sloppy, great Calm, o.m. symptoms of immediate thaw. 5. Started. 8. Wind shifted to northward, Chunch, 1. and weather cleared up; found ourselves half-way between N.W. Point Enemp. 144.

Griffith's Island and Point Sherringham: made sail; observed Mr. Krabbé's Griffith's Island, and Point Sherringham; made sail; observed Mr. Krabbé's sledge three miles to westward. 11. Came to a broad crack, open 12 feet; run sledge over on some frozen snow in the centre.

squally; saw the cairns about Captain Austin's late winter quarters; sledge running too fast during the squalls for our cripples. 2.45. Encamped. N.N.W. 10 b.c.q. Tremendous squall. Dogs pitched two and a half miles ahead, Mr. Krabbé out of sight astern.

N.N.W. 7 c.q.

SIXTY-SIXTH JOURNEY.

P.M. Mr. Krabbé came up. 5. Started. 6. Came up to dog party. Finding we could go faster than the dogs, took sledge in tow and let dogs run loose. Obliged to keep two men sitting on the sledge to prevent it Lunch, 1. keeping us at a run. Passed Assistance Harbour; harnessed the dogs and Enemp. 14. E. 1/2 S. 10 miles. let them run beside us. Mr. Hamilton and I fell into a crack up to our E. 1/2 N. 10 miles. waists, nicely concealed by a smooth covering of snow.

Sunday, 11th June. A.M. Passed the bluffs and observed the boat upon N.W. 6 c.q.s. the beach; wind coming down in violent gusts; strengthened our sheers with Mr. Hamilton's tent poles. 4. Encampment, about two miles east of Rugged Bluff; Mr. Krabbe out of sight.

SIXTY-SEVENTH JOURNEY.

P.M. Left Mr. Hamilton in charge of my sledge, and proceeded with the N.W. 4 b.c.m. dogs at 6 P.M. for Beechey Island; set a sail on the sledge; crossed over a

4 U 3

On march, 10]. Lunch, ½. East, 30 miles. North, 5 c.m. crack upon some frozen snow. A wolf kept running beside us, which kept the dogs in a perfect fever of excitement, and one of us at a rapid run.

Monday, 12th June.—1. Entered the hummocks near Beechey Island and followed the sledge marks towards the cliffs. 4. Cleared the hummocks and travelled along the beach into Erebus and Terror Bay. 4.30. Arrived alongside the "North Star." Delivered despatches to Captain Kellett, and was immediately afterwards kindly welcomed by all hands as they emerged from the various cabins to learn the cause of the disturbance at so early an hour. My tale was scarcely told before the full team of dogs were on their way to Sir E. Belcher with the news.

ABSTRACT OF JOURNEY.

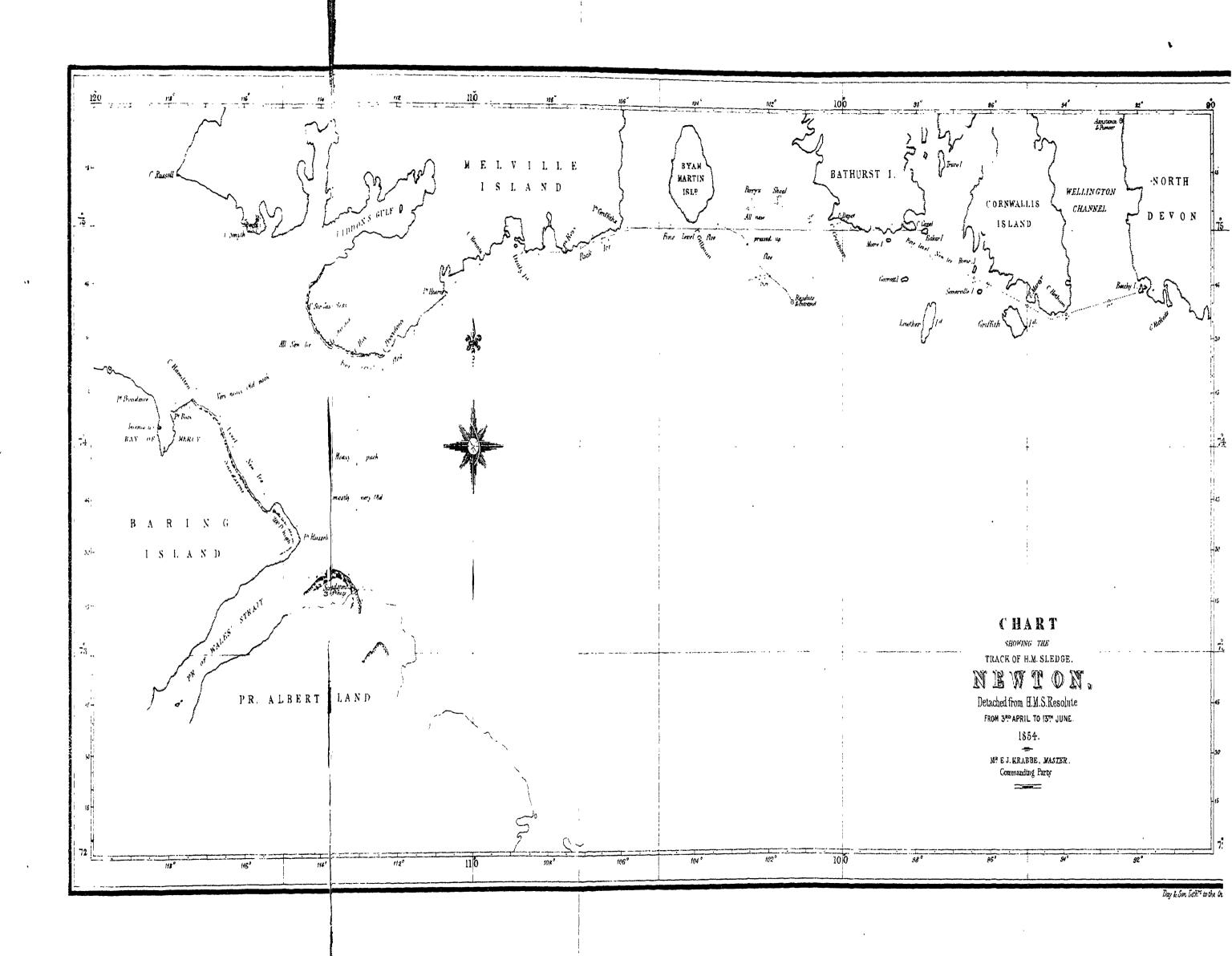
Travelled outward - 37 Detentions outward - 6 — Distant 499 Travelled homeward - 33 Detentions homeward - 24 — Homwd. 658
Travelled homeward - 23 — Homeward - 23 — Homeward
Days absent 70 Length of journey, geographical miles - 1,157 Journies lost by various or
detentions S. Length of journey, statute miles 1,336
61½ Number complete journies made.
Geo. miles. Stat. miles.
Average rate of travelling out per march, deducting 16.1 - 18.6 detentions
Average rate travelling home per march, deducting de- tentions, and 32 miles done by sledge while detached - 20.5 — 23.5
Average rate throughout journey, deducting detentions and detached sledge 20
Total distance done, divided by number days absent from 16:5 — 19
Average number hours travelling per day 9h. 25m.
Average time at lunch daily 25
Average time cooking, packing, and resting 13 22
Number of cairns built 4 in No.
Records deposited 7
Charts of discoveries and depôts, &c 4
G. F. Mechan, Lieutenant.
and the second s


Concluding Remarks.

Having nearly throughout this journey had some particular object in view which has hurried us from point to point, I have been unable to describe at any length the character of the coast traversed, or to make many observations upon the existence of animal life. Many portions of the lands are well known, and all have been visited and described as favourable for game. I must therefore conclude that our hasty passage has been the cause of our seeing so little. Five reindeer, besides a few hares, ptarmigan, and willow grouse, are all that were seen upon Prince Albert's Land; seven musk oxen, one reindeer, one hare, and a few ptarmigan, all on Melville Island; our stock of provisions has therefore had but little addition to it by the following game list: one reindeer, three hares, 30 ptarmigan.

I have endeavoured, at the principal points of the journey, to deposit, besides the records supplied me, every information I possessed. At the various depôts I have left detailed accounts of provisions taken from them, and, as far as our resources would admit, have re-secured any damaged portions, or attempted to remedy any evil that came under my observation. In conclusion, I will here mention that the conduct of the men under my command has throughout been most excellent. James Tullett, captain of sledge, has always shown himself to be a most trustworthy petty officer, and, while detached in charge of the sledge, carried out my orders with great exactness. This is now the fifth journey in which he has acompanied me in that capacity, and he is, I believe, the oldest sledge captain in the expedition.

G. F. Mecham, Lieutenant H.M.Ship "Resolute," commanding party.





JOURNAL of the Proceedings of Her Majesty's Sledge "Newton," detached from Her Majesty's Ship "Resolute," between 3d April and 13th June 1854, under the Command of Mr. F. J. Krabbé, Master.

Copy of Orders to F. J. Krabbé, Esq., Master on board Her Majesty's Steam Tender "Intrepid."

Taking command of Her Majesty's Sledge "Newton," manned with seven men, and provisioned for twelve days, you will leave this ship on the 1st April next (weather permitting), and proceed in company with Lieutenant Mecham so long as he requires your services, placing for him a depôt in the position he requires it, and proceed to the depôt in the "Bay of Mercy.

In the cairn left there you will deposit the record which you will receive from me, as well as one of your own describing the position you find "Investigator" in, the state of the depôt, and any information that might

be useful to a party visiting the bay.

From the "Investigator" you will bring back the articles of medical

stores mentioned in the accompanying list.

You will be most careful that those of your crew entering that ship are never out of your sight—that her hatches are closed as before, and that everything is left undisturbed; but should "Investigator" be found in such a position that the provisions on board her would be spoiled or destroyed, you will endeavour to place them, as well as the stores most useful to a retreating party, in safety on the shore.

The quantity of provisions you take away from any depôt is always to be recorded on the record you deposit.

Having performed this service, you will return to your ship (touching at

Dealy Island) by the 10th of June.

The zeal and ability with which you have executed all duties committed to your charge, both in last voyage and whilst under my command, give me great pleasure in being able to place this important service under your guidance.

Given under my hand on board Her Majesty's Ship "Resolute," in Barrow's Straits, Cape Cockburn N.E. by N. 28', 27th March,

1854.

HENRY KELLETT, Captain. (Signed)

Scale of Victualling from Depôt.

Biscuit	1 lb. 7
Preserved meat	3 lb.
Boiled bacon	$-$ - $-\frac{7}{2}$ lb.
Rum, concentrated	gill \ Per man,
Potatoes	2 oz. per day.
Chocolate	1 oz.
Sugar for ditto	1 oz.
	=
Tea Sugar Every other day	
List of Crew.	Abstract of Weights on leaving.
Henry Giddy, B.M.	Constant.* - 490 lbs.
James Miles, leading stoker.	12 days' provisions 282 lbs.
Richard Kitson, A.B.	Depôt case and bags 16 lbs.
John Drew, A.B.	
Joseph Smithers, stoker.	÷7)788
William Walker, stoker.	<u> </u>
Jeremiah Shaw, P.R.M.	= per man - 112 lbs.

MARGINAL REFERENCES.

- L. Time for lunch.
- M. Time on march.

 E. Time encamped, including packing, cooking, &c.

 M.G. Distance made good.
- D. Detention over the ordinary encamping time.

The detail of the weights of articles of equipment were left behind by me, and not brought away when ship was abandoned.-F. G. K.

First Journey.

N.N.W. 1 b.m. -31°.

L. 0h. 15m. M. Sh. 0m. M.G. { W.N.W. 5'. W.S.W. 3 c.m. E. 14h. 0m.

Second Journey.

S.W. 4-5 c.m.

L. 0h, 15m. M. 9h. 15m. M.G. { W.N.W. 7. N.W. by N. 7. E. 15h. 0m.

Third Journey.

W. by S. 4-5 b.c.q.m.

L 0h, 15m. M. 9h. 15m.
M.G. { W. by N. 13'.
N.W. 4'.
W. by S. 3-4 b.q. E. 10h. 45m.

Fourth Journey.

W. by N. 3 b.q.m. L. 0h. 15m. M. 10h. 30m. M.G. 20'. West. E. 13h. 30m.

Fifth Journey.

Calm, b.m. L. 0h. 15m. M. 10h. 0m. M.G. W. \(\frac{1}{2}\) S. 17'.

E. 13h. 45m.

Sixth Journey.

North, 1 b.m. Calm, 0 ,,

L. Oh. 15m. M. 8h. 45m. Calm, b.m. E. 14b. 0m.

W.N.W. 4 cm. 1 b.m.

N.W. 3-5 b.q.m.

D. 25h. 0m.

Seventh Journey. N.W. 2 b.m.

L. 0h. 15m. M. 10h. 15m. M.G. 18'.

Calm, o.b.

E. 13h. 15m.

Monday, 3d April 1854.—A.M. At 7.45 left the ships, in company with sledge "Discovery," under Lieutenant Mecham, and proceeded northward amongst rough pressed-up young ice. Lieutenant Pim, with the first division of Beechey Island sledge crews, accompanied us out, and dragged the sledges until 10.15 A.M., thus putting our crews in fresh at the time. The floc was here a little better than near the ships. Though only 5' distant we lost sight of them, from a mist hanging round the horizon.

P.M. 3.30. Nisbett, of the "Discovery," was suffering much from weak-ness of the knee joints, and unable to walk; so at 4.0 we encamped. The weather has been cutting and cold, the wind being against us. Ice all of

last year's formation, and much pressed up.

Tuesday, 4th April 1854—A.M. 6.0. Proceeded. The ice was much as yesterday. From 10 till 2 p.M. it was very heavy and rough; and then, after leading us to the northward, became much as before.

P.M. 3.30. After a heavy day's work encamped, the weather having been very biting and severe throughout the day. Ice all of last year's formation,

and much pressed up.

Wednesday, 5th April 1854.—A.M. 6.30. Proceeded. For the first two hours the same bad ground, and then suddenly came to smooth level floe, extending as far as could be seen westward and southward. 8. Saw Byam Martin to the northward.

P.M. 4. Encamped. The weather still cutting and cold, but able to go on well.

Thursday, 6th April 1854.—A.M. 5.45. Proceeded. A number of fox tracks seen. 10.30. Cape Gillman north, 13' or 2' distant. The hummocks extending from the land about a mile, and outside them everywhere fine level floe. The weather very thick and misty.

P.M. 4.30. Encamped. Walker, having felt his knee joint very weak,

bandaged it.

Friday, 7th April 1854.—A.M. 6. Proceeded.

P.M. 6.15. Encamped. Melville Island has been in sight, but rather indistinctly, since 10 A.M. The floc has been level, but deep snow on it, occasionally broken by a few hummocks.

Encampment { Point at which ship watered, N.N.W. & W. Southern extreme of Melville Island, W. & S. 5' or 6'.

Saturday, 8th April 1854.—A.M. 6. Proceeded. 9.15. Point Griffith north 1½ or 2′. The hummocks appeared about a mile off shore, and probably most of them aground. At 11 came to old floe, much pressed up, extending as far as could be seen all day, with small level spaces of new ice between, and large hummocks in all directions. Saw a fresh bear track, and a fox about 30 yards off us, which coolly seated himself on a hummock at that distance as we passed.

P.M. 3. Kitson complaining of great pain in the chest and legs,—and he, M.G. 13'. at 1 to 23 off Walker, and Joy being quite snow-blind,—encamped about 3' off shore, shore, amongst the hummocks. Kitson has, apparently to me, rheumatism in his chest and legs. Treated him and Walker as per medical directions.

> Sunday, 9th April 1854.—A.M. 5. Breakfasted. Kitson being still bad, and two or three of both crews suffering from snow-blindness, Lieutenant Mecham directed us to lie by to-day. Put four bottles of hot water on Kitson's chest, which appeared to give him a little relief. Read prayers to

> P.M. Two hands went on shore to try to obtain some game, but saw nothing.

> Monday, 10th April 1854.—A.M. 6. Proceeded. Kitson very little better, but able to walk. Passing along the beach, and sometimes over the low points eastward of Point Ross, the "pack" being heavily pressed on the shore here: a little young ice amongst it.

> P.M. 2.45. Passed Point Ross, and stood straight for Point Palmer. 4.30. Encamped.

Point Palmer, W. by N. Entrance of Beverley Inlet, N.W. by N.

Tuesday, 11th April 1854.—A.M. 5.45. Proceeded, steering for Point Eighth Journey. Palmer. Good smooth young floe; Skene Bay, however, apparently filled

with pressed-up young ice. 10.45. Passed Point Palmer.

P.M. Passed along shore at half a mile off. Ice of a mixed description, and generally pressed on the shore as you advance westward. 3.30. Sighted Dealy Island and the cairn from the end of the low sandy spit close eastward of Bridport Inlet. 4.20. Being still about 3' off the house, encamped near Lieutenant Tom's Point. The house was here seen distinctly with the glass, and that and the cairn free of snow-drift. Lieutenant Mecham went on the hill and obtained our first—and, as it proved eventually, last—deer, being the only one seen at this time.

Wednesday, 12th April 1854.—A.M. 6.40. Proceeded, 8.10. Arrived at Dealy House, and encamped close outside it. The house was very free of drift, a little only having accumulated about the door end, and even At Dealy Island. leaving the trench almost clear. I visited the cairn, and found a little hanging to the southward of it; the board and cylinder on cask were clear, and everything in excellent order. The roof of the house had no snow on it.

We commenced with our own two pickaxes and shovels to dig away

the embankment at the door, which was frozen as hard as a rock.

At the end of five hours' work, the three points of our pickaxes were broken, and door about three parts clear. We then tried to haul down the spar, and carried it away short off, having at the commencement carried away both drag-ropes of our sledges in the same attempt. We then took the door off its hinges, and entered. Everything was in excellent order, Abstract of weights on leaving and scarcely a particle of frost or drift in it.

We at once commenced provisioning, Licutenant Mecham completing "Constant" his sledge to 26 days, and myself to 22, with a depôt of 11 days for him, 22 days provisions and]

according to scale given.

On opening the left-hand bread tank, which had to be done by lighting Packages for do. a fire on the lid to thaw the edges, we found a small portion of the biscuit at that part about the spindle of the waste-valve to be wet and decayed, Taken by Lieut. Mccham having spread along the top of the tank a little also; otherwise the bread was all good. All bad that was seen was at once removed, and the lid replaced with grease.

On going to rum (No. 41) in the ground tier, we found an open spile- (Dealy Island.) hole in top, and two in the head, which were "weeping;" it was apparently a quarter empty. After we had finished, the spile-holes were well secured.

At 6.30. we were all completed, and the house door was again put on its hinges, leaving two pickaxes, a shovel, hammer, and chisel outside the door. The turf, which was like adamant, was piled against it, and we retired to our suppers. quite ready for a sleep.

A.M. The wind too heavy to proceed at the usual time. 10.30. Proceeded from off the Island towards Cape Bounty. Wind still puffy, but more moderate.

P.M.—4.40. Encamped.

Fine level floc Tenth Journey. W.N.W. 2 b.m. Friday, 14th April 1854.—A.M. 6.30. Proceeded. all through the bay. Wind very cold and severe.

P.M. 12.30. Lunched at the Islands. 5. Encamped 1½ westward off Cape Bounty; 1' off shore.

Saturday, 15th April 1854.—A.M. 6.50. Proceeded S.W. b. W. Mecham and I went on shore and found recent traces of musk oxen, and Eleventh Journey.

saw the cart tracks of autumn 1852, but saw no game of any kind. r.m. 3. Saw five musk oxen S.W.-ward of Winter Harbour. 5.30. Encamped 3' S.E. b. S. of Fife Harbour depôt.

Sunday, 16th April 1854.—A.M. 6. Proceeded under sail. Licutenant Mechan went in to examine Winter Harbour. Came to heavy pressed-up old ice, and passed through it to the beach, which we struck just northward of Point Hearne at 11. spit at 1' from its extremity. P.M. Lunched on the spit. 1. Mechani returned. 2. Got off the beach; ice very heavy and old, and much pressed on the shore here. Kept 1½' to 2' off shore.

West, 1 m. Vble. S.W. 2 m.

S.W. 2 m.

L. Oh. 15m. M. 10h. 20m. MLG. 18'. E. 14h. 20m.

South 5-6 q.s.z. M. 1h. 30m. M.G. 3'.

this .-

490 520 11 days' depot 268 48 1,326

7)1,230

Per man 176

96

South. 6 q.s.z.

E. 13h. 20m. D. 13h. 0m.

Ninth Journey. S.W. 3-6, q s.z. L. 0h. 15m. M. 5h. 55m.

M.G. 6'. S.W. 4-5 q.z. —7°. E. 13h. 50m.

" 4-6 b q.z. L. 0h. 15m. M. 10h. 15m. M.G. 11'. West. 1 b.c. E. 13h, 50m. Calm, o.b. E.S.E. 2.

L. Oh. 15m. M. 10h. 25m. M.G. 124'. S.S.W. 2 b. E. 12h. 30m.

9.30. Twelfth Journey. East S.E 2 c.m.

S.E. 2 b.m.

L. Ob. 15m. M G. 12½. E. 13h 20m.

Thirteenth Jon. ney. E.N.D. 3-5, o.m.z.s.

> L. oh. 20m. M. 10h. 15m. M.G. 15', at 11', off shore.

E.N.E. 3 c. E. 12h. 40m.

Fourteenth Journey. N.N.E. 4 b.s.

> J., oh. 15m. M. 9h. 25m. MG. 18'.

E. 12h. 10m.

Fifteenth Journey. N.E. by E 3-5 o.m s.

> M. 5h. 0m. M.G. S.W. ½ W. 9'. N.E. 5-0 4.Z. D. 5h. on. E. 13h. 0m.

Sixteenth Journey. E.N.E. 1-2 b.v. +107.

> L. 0h. 20m. M. 9h. 0m. E.N.E. 2 b.c. +20°.

> > E. 12h, 10m.

Seventeenth Journey.

E.N.E. 2 b c. -47. L oh. 15m. M. 9h. 45m. M.G. 9' E.X.E. 1 b. + 10'. E. 12h. 30m.

Eighteenth Journey. E. by S. 2 b c., f., b.c.

> J., Oh. 15m. M. 10b. 30m. M.G. S'.

East 2 b.m. +9.

E. 11b. 45m.

Ninetcenth Journey. Calm, 0 b m. f. L. Oh. 15m. M. 7h. 25m. M.G. 6'.

> Calm. of. +9°. E. 12h. 20m.

Twentieth Journey.

East, 1 b.m. L 0h. 15m. of. 10h. 15m. M.G. 10'.

E.S.E. 2 m. +4.

E. 12b. 30m.

Three snowy owls seen, and the same oxen as yesterday, 3' inland. 4. 30. Encamped 4' S.W.-ward of Point Hearne.

Monday, 17th April 1854.—A.M. 5.50. Proceeded. Fine level floe, all new, but rather heavy from the late fall of snow. A range of hummocks from 1' to 2' off shore all day, passing just outside them. Steering S.W. b. S. until 10 and the S.W. Very difficult steering from the thick weather, having no object in sight ahead anywhere. The sledge under sail, but sail too thin to be of much value.

P.M. A little less wind. 4.30. Encamped 1\forsigma' off shore.

Tuesday, 18th April 1854.—A.M. 5.10. Proceeded under sail.

Shaped course S.W. across the Straits for Cape Russell.

Noon. A cliff 3' west of Cape Providence N.W. 5' or 6'. The sail yesterday being too thin (calico), I had the macintosh floor-cloth fitted this morning and used it successfully, thus returning to the sailing gear of

\{ W. extreme of land W. b. N. \frac{1}{2} N. \} 3' W. of Cape Providence N. b. W. 6' P.M. 2.50. Encamped.

Encamped earlier than usual, wishing to bring ourselves into "night travelling" as soon as possible, snow-blindness being very prevalent with us all.

Wednesday, 19th April 1854.—A.M. 3. Proceeded through rough young ice, with occasional pieces of old floe. The weather of the last three days has been so very trying to the eyes that Mecham, at 7. A.M., was quite blind and obliged to give in. At 8.30. being nearly as bad myself, and two or three of the crew the same, the ice being very rough and weather thick, encamped. Sledge under sail all day.

Thursday, 20th April 1854.—A.M. 3.30. Pressed-up old and young floes. Since, 6 ridges only of large hummocks between large old floes.

10 A.M.

West extreme of land, N.W. 3 N. Cape Hay (?) North. A cliff 3' west of Cape Providence, N.N.E.

P.M. 12.20. Encamped.

Friday, 21st April 1854.—A.M. 0.30. Proceeded; mostly good dragging over heavy large old floes, with deep snow; occasionally lanes and floes of young ice between, showing it to have broken up last year; the young ice mostly heavily pressed. 7. Lost sight of land.

10.30. Encamped.

P.M. 11. Proceeded.

Saturday, 22nd April 1854.—A.M. Passing mostly amongst very old floes, the angular parts of the hummocks being entirely gone, and with the protuberances caused by the annual rising of the floe; being large glassy mounds from 2 to 10 feet high, having somewhat the appearance (on a gigantic scale) of the old "bull's-eye" as it formerly lay in decks, with the convex side upwards. Exclusive of these there were undulations in the floe level of 4 to 5 feet. 9.45. Encamped. The last hour the ice was very bad.

P.M. 9.30. Proceeded.

Sunday, 23d April 1854.—A.M. The first three hours very bad; heave old icc with somewhat higher mounds than yesterday. Then three miles of level new floe, with a few ranges of hummocks between, but thick fog prevented a straight course being steered.

5.10. Encamped in consequence of the thick weather, being quite

unable to steer amongst the various ranges of hummocks.

P.M. 8.30. Proceeded amongst very old ice, occasionally a short piece of new floe. The ice evidently of different years' formations, but some apparently very old, the glassy mounds being quite smooth and rounded, and from 11 to 12 feet high.

Monday, 24th April 1854.—A.M. Better ice, nearly all being new floe

Journal of Mr. Krabbé.

N. extreme of Banks Land W.N.W.
Point taken for Point Parker, S.W. & W. (Really Point Peel.)
Point taken for Cape Russell, S. & W. (Really Point Locke.)

7h. 30m. Proceeded. To-day, with one small exception, the ice was all Twenty-first Journey. East, 2 b. c + 9°.

new, and the first 7' very little pressure.

Tuesday, 25th April 1854.—Steering southward for the easternmost point of the land seen. This land is in sloping undulations, rising to a height of 200 feet at 1' inland. It was still by us supposed to be the land between Cape Russell and Point Parker, and the real opening of the Straits was considered as a very low bay westward of the latter point, whilst it afterwards proved to be "Albert" instead of "Baring" Land, and that taken for Point Parker to be Point Peel.

I have no doubt this was caused by the difficulty, or I should rather say, impossibility of steering a proper course amongst bad ice in thick weather. Through having some little doubts that evening, we could not conceive we had made a mistake, as the chart gave the distance across from Point Peel to Point Russell to be 33 miles, and it certainly was not near so much, and as we could see a piece of Melville Island, N. 19° E. of us, when we encamped, it was considered that, in the manuscript chart

we had, the cliffs had been continued too far eastward.

L. 0h. 15m. M. 10h. 25m. M.G. 18'.

2' off shore.

N. 46 W. Albert Land really. N. extreme of Baring Land, 6h. 10m. encamped A dark distant headland, S. 5 E. L. extreme of Eastern land seen, S. 40 E. Melville Island, seen N. 19 E. Variation per Azimuth, 105° E.

E. 11h. 50m.

D. 4h. 30m.

E.S.E. 1 b. c.

P.M.—After breakfast proceeded in to the land abreast, with both crews and one sledge, to land the depôt, placed it on the northern part of the Burying depôt, &c. round of a point or cape (Point Locke). We looked for the cairn said to be placed on Cape Russell, but of course did not find it.

10.30. Arrived at the tent from this duty, having parted with the

"Discovery" on the beach. 11. Proceeded.

Wednesday, 26th April 1854.—A.M. Passing over smooth good ice, or Loh. 30m. snow, along the beach. All along, immediately outside us, was pressedup ice of all ages, some floe pieces being very thick, whilst some had apparently been thrown there during the past season. Saw a bear's, fox's, and wolf's track, each following the other for about 6' or 7', the bear's being the oldest and the wolf's freshest. Saw two ptarmigan and a hare, with a fresh track of a young reindeer. This land has no indentations, but is a series of low points every mile or two, presenting a convex surface to the N.E.-ward.

M. 6b. 0m. M.G. 10'. N.W. Noon, N.E. 3-4 s.

5h. Encamped. Extreme of land S.E. and N.W. b. W.

E. 13h. 0m.

P.M. 6. Very heavy snow in soft flakes; and, being too thick to see Twenty-third Journey. properly, stopped for better weather. Having put our buffalo robe out to dry-to day, it got covered with thick soft snow, which rendered it rather unpleasant for lying ou.

At 11 more moderate and fairer wind.

11.20. Proceeded N.W. b. W. along the beach under sail.

Thursday, 27th April 1854.—3.30. Lunched at the west extremity of the point (Point Peel), the back land running east, and then steered S.W. and S.S.W. 2' round a small bay. Here we found several pieces of driftwood, a specimen of which I have brought, as I thought a query might arise as to whether this wood had drifted in with the Polar pack from N.W. ward, or come up Prince of Wales Strait from the American continent. Seing this wood almost confirmed me in the idea that we had been mistaken in our land-fall, and were really on Point Peel, but the weather was so thick that I could only see 1' or 2' at a time, and after going 2' past this bay, and then finding the coast still run W.S.W., I encamped at 6.0.

The hills here are steeper than at Point Peel, and go up in terraces

from the beach to about the same height of 100 or 200 feet. Two hares and a fox seen to-day. The former of these evidently live under the large hummocks on the beach, their forms being found there in abundance, and come to the beach to feed. ជាអង្គមន្ត្រាស់ ជាស្រាស់ ខេត្តម

D. by weather. 5h. 20m. N.E. by N. 6-8, q.s. 11h. E.S.E. 3-5, c.q.s.

> N.E. 5-3, z. L. 0b. 15m. M. 6h. 45m.

> > E. 12h. 30m.

D. 24h. 0m. N.E. to North 5-7, q s.z.m.

Twenty-fourth Journey. N.E. 1 b.c. +19°.

> L. Oh. 15m. M. 9h. Om. M.G. 17', viz.— N.W. to N. 14'. N.W. 3'.

N.W. 15. + 15 E. 15h, 30m. Twenty fifth Journey. N. W. 3 b c.

Midnight, calm, b.c.

L Oh 15m. M 9h 0m. M.G 18m

I 15h 40m.

Twenty-sixth Journey. Calm, o.b c.

> Iz. Ob. 15m. M. Sh. 65m. M.G. 15'.

S.5 W. 1 c m. Noon N.N.W. b q.s. E 14h. 30m.

Twenty-seventh Journey. N.N.W. 4-6, q o.z.

L 0h 15m. M 9h. 15m. M G. 16'.

N W 3-5, q.s. E. 14h, 0m. D. 24h, 0m. N.N.W. 7, z.q.s.

N.N.W. 7, z.q.s. ,, 5-8, o.q m.

N.W. 5-7, q.z.

N.W. 3-6 q.z. Noon.

P.M. 6. Breakfasted; N.E. 6 q.s.z. Midnight, North, 5-7 q.s.m.

Friday, 28th April 1854.—Weather still too thick to see more than a mile, with heavy squalls and drift. Placed the crew on two-thirds provisions, being now reduced to seven days.

10h. Supper. Weather clearing and gale abating.

P.M. Weather cleared up. Saw land about Cape Russell, N.W. 5.30. Proceeded, steering N.W. b. N. 11. Left the sledge and walked due west $2\frac{1}{2}$, when I was on Cape Russell with the following bearings from a low flat point:

North extreme of land (a sloping low point) N. b. E. ½ E. 1½' South (boulder) S.W.

Eastern land indistinct.

At this point I could find no cairn, neither could I on Point Peel. I have subsequently learned Captain Collinson had taken the records from them, and probably destroyed the cairns. I walked to the point 1½ northward, the beach being low, and rounded between the points of higher land. This land much resembles that of Point Peel, being about the same height, &c. Proceeded with sledge along the beach N.N.W. 3′, it having been brought previously N.W. b. N. 14′ to this point.

Saturday, 29th April 1854.—A.M. 2.45. Encamped on the beach.

P.M. 6.15. Proceeded. The N. extreme of land to eastward. N.N.E. (compass) = S.E. ½ E. Steering S.W. ½ S., or N.W. b. N. (true) along the beach, direct for N. extreme of cliffs just in sight. 10.30. Commenced crossing the low land of Point Parker, which extends out about 2' from the higher land. The hills within now lose their gentle slopes, and become somewhat abrupt, turning suddenly to the S.W.-ward, and following round the little bay westward of Point Parker, and about 4' from that point the cliffs begin exactly at the beach. They are here perhaps 300 to 400 feet high, and gradually increase as you go westward.

Sunday, 30th April 1854.—A.M. 0.30. After lunch proceeded off the land, and along the cliffs at 3' distant, on a beautiful new level floc. About 1' of this floe was pressed up heavily on the shore along the cliffs for a few miles. The rest of the floe was all good. The edges of the cliffs are straight, surmounted by hills of different forms. Saw a bear, but on his recognizing us, he started off at full speed, leaving a toe-nail

behind, as a memorial of his fright.

3.30. Encamped.

r.M. 7.10. Proceeded, keeping 2' to 3' off shore, along Banks Land, on a beautiful new floe; no pressure on the beach, except the old grounded hummocks, and none in any direction for 4' off shore. 11. Occasionally we crossed a small range of new hummocks, and a heavy looking range seaward.

Monday, 1st May 1854.—A.M. 4. Encamped 2' off shore.

N. extreme of Western Land, N.W. b. N. A slight turn forming a point, N.W. ½ W.

S.E. extreme of the cliffs, S.S.E.

These cliffs appear with quite straight edges at this part, intersected at 1 or 3 of a mile with a deep bold ravine, much like those of Melville Island. They appear in longitudinal steeps, branching off as they approach the beach, and have a beautifully regular appearance.

P.M. Proceeded, passing over new ice as yesterday, at 1' to 2' off shore.

Tuesday, 2d May 1854.—A.M. 1.30. Came to "pack," apparently of various ages, cemented together by young ice. Found a good passage inside it, however, at 1 or 2 cables' lengths off the beach. A heavy ridge of old discoloured hummocks on the beach, which is in some places only a few feet wide. 4. Encamped 3' off shore, just at the turn of the cliffs.

P.M. 6. Violent squalls off the land, and, although on short commons in the provision way, we were unable to proceed against the heavy drift and snow; breakfasted.

Wednesday, 3d May.—A.M. 1. Lunched from a bit of biscuit, being unable to afford bacon. 7. Supper.

P.M. 6. Proceeded amongst heavy pack ice of all descriptions, offering Twenty-eighth Journey. a few indifferent leads, but more frequently taking the hummocks as they W.N.W. 6 b.m.z.

During the last march, on approaching near the cliffs, I had noticed the whole floe strewed with leaves of the dwarf-willow, &c., and small thin scales of apparently coal. So this morning I entered a ravine, and immediately found in its bottom, as at Melville Island, abundance of pieces of it from 18 to 6 inches square, but somewhat thin; a good deal water-washed, but still some good pieces amongst it. As a general rule, it appeared to me to be much more finely laminated than that of Melville Island. It could be separated by the hand frequently from $\frac{1}{16}$ to $\frac{1}{8}$ of an inch in thickness, and the pieces I saw seldom exceeded two inches in thickness. burns well, however, and in the tent I could easily set a piece on fire, when in my hand, with a lucifer match, before it had finished burning.

Hitherto we had been a little off the cliffs, but now, being close under, we could see their structure more plainly, and a grander range of cliffs I

never remember having seen.

This was the highest part, and they rise here to an elevation of at least 700 feet; they incline backwards as they ascend to an angle of 15° from the perpendicular, leaving like turrets seven or eight rows of square towers, or blocks of sandstone harder than the rest, many of which are 20 to 30 feet in height, all placed so regularly at intervals from each other horizontally of 30 or 40 yards, and so perfectly level, that they seem more like the ruins of old fortresses, than placed there by the hand of nature. intervals between these towers is filled up by debris and streaks of snow, all lying with wonderful regularity. They are entirely composed of sandstone of different shades, and the strata eastward of this point dip at an ∠ of 5° or 6° to the S.E., whilst W.-ward they dip in the same proportion to the N.W.

I afterwards had the opportunity of comparing the cliffs of Melville Island in the neighbourhood of Cape Dundas with them, but found them not nearly equal in regularity, height, or beauty to these. I have brought specimens of the coal, and also of two different shades of the sandstone of which the cliffs are entirely composed, and which the coal was found among.

Thursday, 4th May 1854.—The land now began to trend away more westerly, but there were no indentations, merely a succession of points

right up to Cape Hamilton.

4.10. Encamped 5' westward of Cape Hamilton, 2' off shore. The cliffs now were much lower, leaving the hills on their summit at about the same height, but receding further backwards from each cliff as we advanced westward.

West extreme of cliffs W. ½ N., 3' or 4' East ,, S. E. b. E. ½ E. Cape Hamilton, X., W. b. N.

7. Proceeded, and at 9.20 found ourselves abreast Cape Hamilton, and Twenty-ninth Journey. close into it. The Cape is about 600 feet high, in abrupt terraces, terminating in a small patch of cliff about 100 feet high at its base, and which is the most western piece of cliff. No cairn was seen here, or in any place we have yet visited. All young ice around this place, sometimes much pressed and broken, and sometimes a level patch of a mile in extent.

Saw four musk oxen, 3' westward of the Cape, and went in to get one if we could, but though they allowed the man whom I took with me as a foil to approach within 50 yards, I could not get near them with my gun; such is the fault of having only one gun at a sledge. Found great quantities of coal here also. I searched for veins of this in each place I have visited,

but never saw any.

Friday, 5th May 1854.—A.M. Passing through a mixed "pack" of all ages, until the last 4'; when we had nothing but young ice, with good level leads among the ridges. Old pack showing to the northward. 4.45. Encamped.

Cape Hamilton, E. 1 N. Point Back, S.W. 2'. Encamped. Providence, W. 1 N.

Coal found.

The cliffs.

West, 6 z

I. 0h. 15m. M. 9h. 55m. M. G. 8'. W.N.W. 6-7, b.q.z.

E. 14h. 50m.

North, 4 c.m.

L. 0h. 20m. M. 9h. 25m. M.G. 12'.

N.N.E. 3 c.m. E. 12h. 15m.

Journal of Mr. Erabe.

Thirtleth Journey, N.N.E. 3 be, M. 5h. 50m, M.G. 11. Arrivel at ship.

(5th and 6th May.)
"Investigator."

State of holds.

At " Investigator."

Vble 3 c.m. zero.

First day's work. S.S.E. 3 s. +4°. The ship seen from Point Back, and a cask on the point, by one of the crew-

P.M. 5. Proceeded. At first on young floe, and then on a heavy old one, or "grey-back," as our men termed them. The outer edge of it running from Point Providence to Point Back.

10.30. Arrived at the ship. The inner edge of the old floe was here within 1/2, leaving smooth floe about the ship and beach, but still sufficiently glassy and "mound-like" to indicate it as of more than one season.

The "grey-back" was about 4' across here, and eastward of it, it left the same description of ice as about the ship, extending to the land and right up to Point Back. I could see no new ice anywhere.

The stacked spars on the beach I could see plainly with my naked eye at 4' or 5', but the cairn not until I was within a mile of it. The ensign and pendant were still flying, but in a wretched condition; a few remnants of the former remained on the head, whilst some 18 inches only of the latter was left, and that level with the top-gallant-mast head, the remains of it being around the mizen mast. There was a large accumulation of drift on the starboard or northern side, and we were able to walk in over her gunwale, in the waist. On the port side there was none, and sludgy ice only showing. Under the pinnace there was none, but a long ridge, as high as the gunwale, lay fore-and-aft in each waist; I saw no traces of animals about, except a solitary fox track on deck.

We soon opened the fore-hatchway, and on going below, I found everything in good shipshape order, and very little frost accumulated on the lower deck, except at the hatchways. The orlop deck overhead had a great deal, however; and on going to the store-rooms and holds, I soon found that the ship had leaked so much during the preceding summer, that she was full of solid ice to the level of the orlop deck forward, the tops of tanks in main hold, and to within 10 inches of the orlop beams abaft.

This at once decided me on clearing her of all useful stores, as per orders from Captain Kellett.

As our own kettles wanted repair, and tent furniture drying, I concluded I had better bring my crew in board; so allotting them a mess forward, and taking the captain's cabin for myself, we soon had fires in this place and the galley, with coal from the shore, that in the ship being frozen in.

Previously to bringing the men in board I had cautioned them respecting stores, &c., whilst on board, and strictly forbade any one entering a cabin unless in my presence, an order which I have every reason to believe was strictly adhered to.

The self-registering thermometer in cabin gave from zero to $+55^{\circ}$, but not being graduated below zero, of course the register was not much use. It was reset.

In the lockers of the cabin I found ale in bottles frozen and broken; stout frozen, but not burst; sherry a thick sludge and very sour; and port somewhat thick, but not frozen.

We tried after our supper to warm up some of the malt, but it proved quite undrinkable, even to sailors two years out from the land of beer. I gave them some sherry, however, but it was not much relished.

Saturday, 6th May 1854.—A.M. Having spread our gear to dry, over-hauled holds, &c., at 2.0 we had our supper, and retired for the day, the men making use of the hammocks and bedding found stowed on lower deck; for which most of them paid pretty dearly, however, if I might judge from their crying out with the cramp during the day; no doubt from dampness of the bedding.

I gave the crew their back provisions we were short of in coming in to the ship.

P.M. Although calling it a day's work, we still continued the system of working at night and sleeping by day, that we might when we had finished be ready for travelling.

3.30. Commenced work; preparing tackle and opening holds preparatory to clearing them, and after breakfast, cleared after-hold of all provisions. The blacksmith repairing our travelling kettles.

Sunday, 7th May 1854.—A.M. Landed the provisions got up to-day, and placed them by themselves, about 15 feet inland of those landed by "Inves-

tigator's" crew, all of which are visible above the snow, being in a very good

spot; brought on board some empty casks for putting biscuit in.

I took some angles to ascertain distance of the ship, &c. and visited the cairn, where I found the cylinders duly secured to the staff, and cairn in good order; and evidently no one had been there since the ship was aban-

S.E. Angle elevation of main-truck above starboard gunwale, 4° 31′ 30″ from the nearest point of the beach abreast 1° 24′ 30″ from cairn Ditto ditto 100ft. 6in. Height of truck to gunwale Gives eairn to ship S. 12° E. 1,400 yards. near point of beach to ship - - 426 ,...
The ship's head was N. 30° W. (true); she was heeling about 10° to star-

board, and a little by the head.

Under the stacked spars I found the stores, &c. stowed, and close to them, by themselves, the casks of rum, brandy and wine; these were much covered with drift (which prevented getting sufficient empty casks from under the platform without destroying it); the boats were showing clear, and their covers undamaged.

A few fox tracks were the only signs of animals having been there at all. On going to the spirit-room to get some spirits, I scuttled a working cask (it being frozen in, and unable to get at bung), and on pumping it out, found it to contain almost 3 gallons of port wine, not at all frozen, and being pretty good, I issued it to the crew in lieu of spirits. A cask partly full of lime juice in the after-hold was not frozen.

I sorted out thermometers to-day, and overhauled for journals, for bringing back to the ship. Lieutenant Haswell's was the only one I could find.

4. Supper.

P.M. 4. Landed a sledge load of casks, and then cleared slop-room of all slops, landing all whole bales, and leaving ullages in warrant officers' mess place. Then cleared port preserved-meat room of 1290lbs. of preserved meat, being all we could get clear of the ice; the starboard room was full of ice, and in them both, according to the accounts, there must be 3,300lbs. left frozen in. All wine and spirits, and a cwt. tin of potatoes are in same condition in the spirit room.

Monday, 8th May 1854.—A.M. Landed 1,550lbs. of meat. On opening a case of the doctor's in the main hold, to get four gallons of spirits of wine said to be there, the jar was found secured properly and upright, but Packing biscuit in casks ready for landing. I was personally employed nearly all day in packing the medicines as per list sent, all of which were brought, except one small powder which I could not find. The thermometers I packed with them, and all weighed 50lbs. 3.30. Supper.

4.30. P.M. Landed a load of biscuit and slops; then employed packing biscuit in available empty casks. Two hands making a sail and repairing Myself collecting a few botanical and zoological specimens from the cases in bread-room, but could not find the stoats. After dinner landed a load of biscuit, being in all 1,232lbs. in 12 casks; being all that could be obtained empty.

Tuesday, 9th May 1854.—A.M. Landed the remaining housings, a main course, and a royal; placing them on the casks, meats, and slops, and lashing a tarpaulin over all. Opened the rum on the beach, and took 6 gallons from it; and a case of potatoes, and took out 20lbs.; this was a good deal caked from wet. I took the case on board, and had it re-soldered

before replacing it. 4. Supper.

P. M. 4. Cleared bread-room of all bread, and stowed 1813 bags in the library. Employed clearing up everything under hatches, packing 16 days' provisions for sledge, making a sail for ditto, and cutting a hole under the stern for soundings.

7.20. Sounded in 11 fathoms. I therefore presumed the ship had dragged a little S.E.-ward, as the cable was hanging slack under bow, and thence could not be seen under the ice. Ship was in nine fathoms previously, I

believe.

Journal of Mr. Krabbe.

At " Investigator." First day's work.

South. 2 o.s.

Second day's work South. 1 s.

South 2, 0.5.

Calm, b.c.z. + 70.

" Investigator." Third day's work. South, 1 s.

Calm, b.c.

Fourth day's work. N.N.W. 2 b.c. + 10°.

Journal of Mr. Krabbe.

West, I b.c.

Fifth day's work.

N L 2 b.c. + 12°.

Wednesday, 10th May, 1854.—A.M. Deposited record from Captain rellett and from myself (a copy of which has been transmitted), in a guttapercha and tin cylinder, and secured it to the staff on the cairn. Put a board on the skids over the capstan, stating the time of the visit.

4.30. Supper. Gave the men (7 in number) three yards of duck each.

P.M. Employed preparing for travelling, and cleaning lower deck, captain's cabin, and ship generally.

Thursday, 11th May 1854.—A.M. Employed repairing personal clothing of the crew. 4. Packed the sledge, limiting each man's knapsack to an extra 5lbs. weight.

Abstract of Weights on leaving.

			7)	1,050
Specimens, journals, books, &c. 5lbs. per man extra in knapsacks	-	-	-	56 ,, 40 ,,
Medicines, &c. in cases	•	-	-	50 "
16 days' provisions and fuel, with I	ackages	-	-	402 "
A gun and gear, shot, &c	-	-	-	12 "
Constant weights as at first	-	-	-	490lbs.

Thirty-first Journey N. L. 1 b.c. r.m. 5.0. Breakfasted; then inspected the ship and saw fires and lights out, and ship clean and stowed as before. Saw the hatches in precisely the same manner.

5.40. Proceeded out of the bay. Crossed in the first two hours the heavy old floe, and got on good ice on eastern side of the bay, which led us right

up to Point Back, where we met the first young ice.

Midnight. Lunched at Point Back, and saw the cask deposited with record by the "Investigator." It was full, lying on its bilge and firmly frozen to the ground. I have since learned it had been placed on its head, filled with stones, and stones heaped round it; so no doubt it had been removed by a bear or other animal.

Friday, 12th May 1854.—A.M. Proceeded close along the beach, and latterly on it. I had an opportunity this morning of seeing two specimens of the Polar floe, thrown up on the beach close to each other. I took fair time in estimating them (being of course unable to measure), and am certain they were from 22 to 24 feet at least in thickness. One piece had one of those glassy mounds (mentioned in crossing the pack before) on it, of 10 feet in height; if they bear a constant proportion to the thickness of the floe, much that we crossed on 24th and 25th April must have been much thicker. 3. Encamped 4½ eastward of Point Back. I wandered about the land this afternoon, but saw no game.

P.M. 5.30. Struck off from the beach, and proceeded along shore amongst young ice and heavy pack. I went on the hills myself, and saw numerous tracks of ptarmigan.

Saturday, 13th May 1854.—A.M. I saw ten of these birds to-day, and shot seven of them. 1.20. Stopped and encamped close to Cape Hamilton, and took the party with me on to the first terrace, at the extreme of the cape, and commenced building a cairn. I sent one hand on to the summit to see for the cairn said to be placed here by a party from the "Investigator," as also to look for game. No cairn could be seen anywhere, but three deer were, although they were very shy.

4. Completed the cairn to a height of five feet, being five in diameter at its base; placed a broken pickaxe at its top, and secured the record case of gutta percha, with record enclosed, to it. The record was a printed one, with additional notice of landing the provisions, and the cause. The cairn is at a height of about 120 feet. Returned to the tent at 4.20.

P.M. 6. Proceeded. First 3' good young ice, rather crushed; after that very heavy pack; steering E. b. N. & N.

Sunday, 14th May 1854.—After very laborious dragging, at 3.45 encamped. Saw the cairn distinctly with the glass; it was seen with the naked eye at 4'.

L. 0h. 15m. M. 9h. 5m. M. G. 10'. Vbic. 1 b.c.m. - 6°. E. 14h. 30 n.

Thirty-second Journey. Calm, o b. + 25°.

> L 0h. 15m. M. 7h. 55m. D. Baileing Carn M.G. 7'.

Calm. C, +7'. E 13h, 40m

Thirty-third Journey. E.N.E. 2 b c. +6°.

> L. 0h. 15m M. 3h. 50m. M.G. 10'. E. 14h. 45m.

Cape Hamilton W. b. S. $\frac{1}{4}$ S. Extreme of cliffs S.E. $\frac{1}{2}$ S. Greatest turn in the direction of cliffs S. b. E. $\frac{1}{2}$ E.

Journal of Mr. Krabbé.

6.30. Proceeded E. b. N. 1 N., as well as the pack would allow me to Thirty-fourth Journey. Very heavy old pack until midnight, and then mostly young ice much pressed, with a few old floes intermixed.

E.N.E. 2 b.c. +2°.

Monday, 15th May 1854.—A.M. 1. Saw the high land of Cape Smyth N. b. E. 4.25. Encamped.

J. Oh. 15m. M. 9h. 40m. M. G. 8'.

Cape Hamilton, W. b. S. Encampment Principal point of cliffs, S.W. East extreme of ditto, S. b. E.

E.S.E. 2 cm. -2°. E. 13h, 35m.

P.M. 6. Proceeded. Very heavy old pack until 10 P.M. the mounds on Thirty-fifth Journey. it being 12 or 14 feet high. From 10 till 2 A.M. mostly young ice, not ESE 1 b.m. +4 much pressed, but deep snow on it, rendering dragging somewhat heavy All old afterwards.

E.S.E. 1 h.m. +4.

L Oh. 15m.

Tuesday, 16th May 1854. — Melville Island cliffs in sight. Nine ptarmigan seen flying northward, in two coveys. 2.30. High part of Cape Smyth N. & E. 3.45. Encamped. Bearings unable to be taken, from clouds hanging over the land.

M. 9h. 30m. M.G. { E.N.E 5'. East 4'. EN.E. 1 b.m. -4°.

P.M. Found our sledge to have two poppets gone in the mortice joints, Thirty-sixth Journey. probably during yesterday's heavy work, having had to cross full nine and ten feet passes amongst the monster hummocks.

E. 14h, 25m.

East, 2 b.c.

We lashed the heads afresh, and at 6.10 proceeded.

Cape James Ross, N.W. b. N. = N. $6\frac{1}{2}$ points E. = N.5extreme, N.W. W. W. High part of Cape Smyth, W.S. $\frac{1}{2}$ S. = N. $\frac{1}{2}$ E. \odot , S.S.W. $\frac{1}{2}$ W. N.W. giving 9½ points variation.

L. 0h. 15m. M. 9h. 50m. 3LG. 10m.

Most of the ice one or two years old, in large floes, with deep snow on them; but the best travelling since leaving Cape Hamilton.

Wednesday, 17th May 1854.—A.M. The same ice as before. 4.15. Steering E.N.E. since 9 P.M., when last bearings were taken.

E.S.E. 2 o.m. +13°. E. 15h. 0m.

P.M. 7.15. Proceeded. 10.30. High part of Cape Smyth under Thirty-seventh Journey. ⊙ N. 23° W.

E. by S. 2 b c.

Thursday, 18th May 1854.—A.M. Until lunch at 2.15, all level one or two years old floes, with deep snow; a few ranges of hummocks at each floe edge, but found less pressure here than in any other part of the straits. Banks Land in sight all day from the level floe. 5.25. Encamped.

L. Oh. 15m. M. 9h. 55m. M.G. 10'.

6.30. ⊙ Over R. extreme of Melville Island, E. ¼ S. L. extreme of N.N.E.

East, 1 b.c. + 3°. E. 12h. 35m.

P.M. 6.0. Proceeded. Steering E.N.E. for nearest part of the land. All Thirty-eighth Journey.

young ice to-day, for the most crushed up, much as that about our ships. Friday, 19th May 1854.—A.M. Found the work amongst the young broken ice very tiresome and unpleasant, giving very uneven and no ways

sure footing; sometimes the men when going steadily on, sinking suddenly

L. 0h. 15m. M. 10h. 0m.
M.G. { E.N.E. 71'.
East, 2'.

to the middle, with an occasional "barking of the shin" against some Saw seven ptarmigan flying into the land.

(R. extreme of land, S.E b. E. ! E. sharp piece below.

Calm, b.c. + 3°.

E.N.E. 1 b.c.

4.15. Encamped 3' off shore. C. Dundas (W. point), E. S. E. C. J. Ross (L. extreme), N. b. W. W. W. Visited by a fox, which inspected our cooking apparatus, but got his

E. 13h. 45m.

leg broken for his trouble.

E.N.E. 1 b.

P.M. 6. Proceeded. Steering for south extreme of the land, not seeing Thirty-ninth Journey. any in-shore lead.

10. After passing over some very rough young ice, found a lead inshore of beautiful level floe of last year's formation, with little snow on it, and kept it until 1 A.M.

Saturday, 20th May 1854.—A.M. 1. Obliged to take the sledge inside on the beach, at that part which last night's and to-day's bearings give as In the offing and right in to the grounded hummocks, the Cape Dundas. ice was all very heavily pressed, but entirely of last year's formation. At first we went tolerably along the beach inside the high ridge of grounded

III.

Journal of Mr. Krabbe.

L. 0h. 15m. M. 9h. 0m. M.G. 14'.

EN.E. 3 cas. + 12% E. 14h. 15m.

Fortieth Journey. E.N.L. 2 b.v.

E.N.E. z. c.

L. 0h. 15m. M. 9h. 0m M.G. 21'.

E.N.E. 3 os + 127.

E. 14h. 15m.

Forty-first Journey. EN.E. 2 es. +207.

> L. Oh. 15m. M. 9h. 30m. M. G { E.N.E. 14′. N.E. by E. 4′. E.N.E. 3 0 + 10′. E. 14h. 15m.

Forty-second Journey. N.E. 1 b.c. +12°.

> L 0h. 15m. M. 9h. 30m. M.G. 15'. Tast, 1 b.c. -5° E. 14h. 30m.

Forty third Journey. S.E. 3. og. +10° L. 0h. 15m, M. 9h. 0m, M.G. 15', E. 15'.

Forty-fourth Journey. East, vbie. 3-5, s.z. hummocks, but after half an hour we came to a part where the steep debris of the cliffs and the high hummocks met each other at such an acute angle, that it appeared impossible to get along; to go out on the floe was quite impracticable, as the ridge of hummocks was very old, and quite 30 and 40 feet in height at this part. But by literally crawling on hands and knees to prevent slipping, whilst the sledge made a somewhat crablike progress, we finally got out of our difficulties, and at 3 were on the floe again; after passing a little rough young ice, were once more on our good level floc.

3.45. Encamped 3' off shore, with the extremes of land 3' apart, and bearing E. \(\frac{1}{4}\) S., and N.W. b. W. \(\frac{1}{4}\) W. I considered I was now 2\(\frac{1}{2}\)' or 3' eastward of Cape Dundas, although which of these succession of points was the real cape it is difficult to say. That which I assumed was according to the bearings given in the Admiralty chart.

P.M. 6. Proceeded on beautiful level ice, with a little fan-like snow on it, just sufficient to prevent our slipping, but not to hinder dragging. This "tan-like appearance" being the first symptoms of the thaw I have seen on the floe, although on the shore water had been running down slightly, but had frozen again, at 2 A.M. this morning. I walked mostly on the beach yesterday and to-day, but saw nothing in the way of game.

At Cape Hay found the rough hummocks of the offing stretching in so as just to touch the cape, and, after barely allowing us room to pass along the tidal cracks for 100 or 200 yards, trended off S.-eastward, leaving a space 3' wide of clear smooth ice, at 2' or 3' eastward of Cape Hay, and thence it appeared to keep a width of 4' at least as far east as Cape Providence.

Sunday, 21st May 1854.—Saw a carcass of a ptarmigan lying on the floe, disembowelled and partially eaten by a burgomaster, and soon after saw two of the latter (glaucous gull).

A.M. 3.15. Encamped close to the beach 1' N.-castward of Cape Providence. Our men never lessened their first pace to-day, but since lunch walked rather faster than before. This was partly owing to the beautiful hard floe, and perhaps partly owing to a stimulant in perspective, having for once promised to "splice the main brace" if they reach Cape Providence that night; a promise I duly fulfilled.

One hand went in to see for some game, and we had the pleasure an hour after of seeing him a quarter of a mile off, standing by a slaughtered musk ox, his only companions having escaped. These animals, as also those seen at Cape Hamilton, were all bulls. We at once removed the hones from the meat, and these furnished a good meal to two ravens during the day.

P.M. 5.45. Proceeded. Snow very soft and sludgy on the young ice; we were gradually thrown off the land as we proceeded northward by the hummocks which line the shore here, leaving clear unbroken floe in the offing.

Monday, 22d May 1854.—A.M. 3.30. Encamped. Saw our outward-bound tracks during the last hour.

3.30. Cape Providence, S. 64 points W. Northern extreme visible, N.E.

P.M. 5.45. Proceeded, skirting the edge of the young ice, which continued to the shore as yesterday, about 2' in width. Good floe in offing.

Tuesday, 23d May 1854.—A.M. 3.30. Encamped about 13' southward of Point Hearne (the point being too low to see it behind the hummocks).

Cape Bounty, N. 58° E. per ⊙.
Ditto - N. 73° W. per compass, gives 11¾ points variation.

P.M. 6. Proceeded N.E. by E. for Cape Bounty, in sight. Fine level

new floe, pretty thickly covered with snow.

Wednesday, 24th May 1854.—A.M. 3.15. Encamped. Cape Bounty N.E. by E. 5'. "Spliced the main brace" in honour of Her Majesty's birthday

P.M. Heavy snow all day. 6.15. Proceeded. 8. Weather cleared up a little, and saw Cape Bounty. At 2' westward of Cape Bounty, when the weather cleared to the eastward, I wished to recognise the eastern land, which I could not see with my naked eye, when, on making use of my glass, the first thing that fell in the field was Dealy Island cairn, looming very large, and from it I could just distinguish a trace of the land: this was at a distance of 17'.

Thursday, 25th May 1854.—A.M. 1. Lunched, 1' south of the southernmost island. 3.45. Encamped 4' eastward of the islands.

Cape Bounty, N. 7 points W. Dealy Cairn, N. 5½ points E.

P.M. 6. Proceeded straight for Dealy Island—all good floe.

Friday, 26th May 1854.—A.M. 0.30. Arrived at the house, and commenced digging away remainder of banking at the doorway. 3.30. Entered, and received the orders of Captain Kellett to "proceed to Beechey Island at once, the ships having been already abandoned;" relative to the scale of provisions, &c., together with news from the squadron, letters from England, &c. Lieutenant Hamilton had left, we found, on the 21st May; but tent Dealy Island. had been pitched whilst we were clearing down the embankment, so we went at once to our supper, and tried to sleep, although for some of us vainly I know, the amount of news being too much for the brain to digest at once. Whilst marching to-day we saw a bear coming towards us from the northward; we stopped, and remained lying on the sleigh, perfectly still. He came up very fast to our track, at about 500 yards astern, which, having scented very carefully, he darted off full speed in the opposite direction, for he evidently had seen mankind before.

P.M. 5.20. Commenced packing provisions for 12 days, as per reduced Forty-sixth Journey. scale, viz., to \; lb. of preserved meats and no spirits, with other articles the same; and, having one day left on sledge, this completed us to 13 days. 9. Closed the house, and lunched. 9.30. Proceeded for Beechey Island. Set the sail to a light air from W.S.W. Passed around the outer edge of the low point at eastern entrance, there not being sufficient snow on it to cross it.

Saturday, 27th May 1854.—A.M. 3.30. Encamped 53' westward of Point Palmer. I passed over the land, and saw a wolf and nine ptarmigan, eight of which I obtained. William Walker went to get a few more after encamping, and on firing at the second bird burst his gun in numerous pieces, leaving a piece of the stock, about six inches big, only in his hand, the rest flying in all directions. By the greatest good luck he was totally unhurt. The gun was a private double-barrelled one, brought from the "Investigator" as a second sledge gun.

P.M. 6. Proceeded under sail, wind rather scant. 8.20. Passed Point Forty-seventh Journey. Palmer. 9. Heavy snow, steering by the dog-sledge tracks.

Sunday, 28th May 1854.—A.M. 3.30. Encamped, a few miles east of Point Ross, close to beach. All level floe until 2 A.M., then traversing young pressed-up ice.

P.M. 6. Proceeded, following tracks of dog-sledge, and groping our way Forty-eighth Journey. along the shore, crossing the low points and bays as they offered in the The first water seen on the land, at which the crew had a good course. drink.

Monday, 29th May 1854.—Very thick weather. 2. Lost the tracks of the dog-sledge; and, coming to some bad ice, and unable to see 100 yards, encamped.

P.M. 6.0. Proceeded over rather bad ice for a few miles. At 11 came to Ievel floe, 4' or 5' westward of Point Griffiths.

Tuesday, 30th May 1854.—A.M. 0.30. Saw Lieutenant Mecham's party astern, coming out from the hummocks. 12.45. Lunched. 1. Communicated with Mr. Mecham, the sledge going on. 4.15. Encamped, both sledges in company.

Right extreme of Byam Martin, E. by N. Indistinct. Right extreme of Melville Island, N. by W. Left extreme of Melville Island, W. by S.

Journal of Mr. Krabbe.

L. Oh. 15m. M. 9h. 15m. M.G. 12'.

NE., 3-4, eg.v. + 7°

E. 14h. 15m.

Forty-fifth Journey. N.N.W., 3 cg., +15° L Ob. 15m. M.G. 9'.

N.N.W. 4 b.c.g. +15°.

E. 14h. 0m. D. 7h. 0m.

W.S.W. 1 e.

M. 6h. 0m. M.G. 9m.

Calm c. +12°. E. 14h. 30'.

S.S.W. 4 c. +25°. L. 0h. 15m. M. 9h. 15m. M.G. 16'. W.S.W. 2 b-c. + 27°. E. 14h. 30m.

S.E. 5 o.m.s. L 0h. 15m. M. 7h. 45m. M.G. 11'.

East to S.E. 2 f. +25°.

E. 14h. 0m.

D. 2h. 0m. Forty-ninth Journey. S.E. 3 o.n. L. 0h. 15m. M. 10h. 0m. M.G. 171m.

S.S.E.-E.S.E. 3 o.g.m.

E. 13h. 45m.

P.M. Proceeded in company. Level floe, but soft snow on it; occasionally Fiftieth Journey. S.E. 5 o.m.s. a range of new hummocks. ,, ,, o.m.

L. 0h. 20m. M. 10h, 25m. M.G. 1834. S.E. 5 o.m.s. E. 12h. 45m.

Fifty-first Journey. South, 3 o.d.

> L oh. 20m. M. 10h. 25m. M.G. E. \ N. 20'.

S. by W. 2 d. +45°. E. 13h. 0m.

Fifty-second Journey. S.S.W. 3 c.m. +41°.

> L oh. 20m. M. 9h. 15m. M.G. E.N.E. 15'. S.S.W. 3 o.m.d. + 37°.

E. 14h. 40m. Fifty-third Journey.

L. 0h. 20m. M. 10h. 20m.

N.N.W. 3 c.

M.G. 13'. N.N.W. 3 e.g. 11, 13h. 20m.

Fifty-fourth Journey. W.N.W. 3-5 e.p.s.

W.X.W. 5-6 q c.p.s.

1. 0h 20m. M. 10h. 25m. M.G. 16'. W.N.W. 5 c.g.m. E. 13h. 15m.

Fifty-fifth Journey. N.N.W. 3 e. +36°. m.

> N.N.W. 3 m. L. oh. 20m. M. 2h. 25m. M.G. 14'. D. 2h. 0m.

> > E. 12h. 45m.

Fifty-sixth Journey. W.N.W. 1 f. L. 0h. 20m. M 9h. 55m. M.G. 19'. W.N.W. 2 f. +34°. E. 13h. 55m.

Fifty-seventh Journey. N.N.E. 2 c.v.

> L. 0h. 20m. M. 10h. 0m. M.G. 20'.

N.N.E. 2 c. v. E. 14h. 0m.

Wednesday, 31st May 1854.—A.M. Mostly young pressed-up ice. thick to see the land, but steering W. by N. (compass.) 4.45. Encamped. Heavy wet sleet and snow.

P.M. Heavy sleet and snow all day. 5.30. Proceeded W. by N. by compass. Fine drizzle the whole journey, forming a crust upon the snow, and wetting men's clothes through on one side. Water felt inside the boots for the first time, the thaw having now commenced in earnest, and most

suddenly. 10. Passed Point Gillman at $\frac{1}{4}$ off the hummocks.

Thursday, 1st June 1854.—A.M. 4.15. Encamped. No land in sight.

Sail set all day, and steering west latterly.

P.M. 5.15. Proceeded, on a level floe, west by compass, or E. $\frac{1}{2}$ N. Weather a little clearer. 8. Came to hummocky ice, with a few leads between.

Friday, 2d June 1854.—A.M. Rain, and very thick; all sludge on the floe-day. Walker's and Miles's feet much blistered on the soles from it. 2.50. Walker being unable to keep at the sledge, encamped. Bandaged the men's feet with flannel.

P.M. 5.30. Made sail and proceeded, sledges in company. From 10h. to 11h. very heavy hummocks, with the men sinking to their knees at almost every step.

Saturday, 3d June 1854.—A.M. 0.50. Lunched 2' south of Parry's Shoal, which has prevented pressure from the northward here, and left a clear level floe southward of it for a few miles. Weather clearing up, but land not seen distinctly. 4.10. Encamped.

P.M. Saw Cape Cockburn E. by S., but lost sight of it on starting, and did not regain it until after encamping. 5.30. Proceeded over rough heavy young ice, with an occasional piece of good floe.

Sunday, 4th June 1854.—A.M. The sledge under sail, and going by being steered; only the last three hours of the march having had pretty good floe. 4.15. Encamped. Saw Cape Cockburn E. by N. 7' or 8'. Each of the last three days a flock of geese has been seen flying westward.

P.M. 5.30. Proceeded. 9.At C. Cockburn. Entered the level ice, &c., on beach over a heavy range of grounded hummocks, and proceeded along it.

Monday, 5th June 1854.—A.M. 1. Lunched. 2.15. Arrived at the depot. Encamped. Employed taking and stowing the 12 days' provisions left for the sledges, and lifting the boat to see for clothing, but did not find it. 4.30. Supper. Saw very recent traces of the dog-sledge, and found Lieut. Hamilton's notice of having been here yesterday. The flannel bandages on men's feet I found to have been very useful, they having prevented any more blisters or greater tenderness, although they were certainly quite tender enough. Received a communication from Lieutenant Mecham, by which we proceed independently on our route.

P.M. 4.15. "Discovery" parted company. 5. Proceeded along the land, following old sledge tracks. 11. Passed west point of Auckland Bay.

Tuesday, 6th June 1854.—A.M. 3.15. Encamped 1/2 from "Discovery," between Moore Island and the main. Extreme of Moore Island, S.W. b. S. and E. b. E. Ice very rotten, with numerous pools and seal holes for the last mile.

P.M. 5.10. Proceeded; following tracks of sledges. 8.10. Came to Lieutenant Hamilton's tent, with dog-sledge, &c. Midnight; a large fresh

crack crossed, running N.E. and S.W., 1 to 2 feet wide. Wednesday, 7th June 1854.—A.M. 3.30. Encamped, Lieutenants Mecham and Hamilton in company. Tried the second case of pemmican (picked up at the last depôt) and found both equally bad and rancid; causing vomiting and diarrhoa in several cases, and hungry as we were, after this we

were never able to touch it. Supplied Lieutenant Hamilton with 32 lbs. of it for his dogs, which proved a great benefit to them.

Right extreme of Baker Island - S.E. ½ S. = N. b. W. ½ W. Right extreme of Brown Island - W. b. S. = E. b. S.

Left extreme of Lowther Island - N.W. ½ N. = S. b. E. ½ E.

Ariation 14 points W Variation, 14 points W.

P.M. 5.30. Proceeded, following tracks. All level floe. Found the Fity-eighth Journey. thaw much checked to-day, and a top crust of snow formed of 1½ inches in N.E. 1-2 b.c. thickness, through which your foot broke at every step, rendering travelling L. 0h. 20m. very laborious.

Thursday, 8th June 1854.—A.M. 3.50. Encamped 4 from "Discovery." Right extreme of Brown Island, E.N.E. 1/2; right extreme of Somer-

ville, S.E.

P.M. 6.10. Proceeded, following dog-tracks, E. b. S. & S. 10.10. Six of Finy-ninh Journey.

e crew being more or less snow-blind, and unable to stand the heavy ift and snow, which now penetrated to the pupil of the eye, causing a M.G. 6'. the crew being more or less snow-blind, and unable to stand the heavy drift and snow, which now penetrated to the pupil of the eye, causing a violent smarting pain, I encamped.

Friday, 9th June 1854.—A.M. Still snowing and drifting heavily.

P.M. 3.30. Proceeded W. b. S. & S. per compass. 6.14. Passed Lieuts. Sixtieth Journey. Hamilton and Meecham's encampments. 8. Fog cleared off, saw both sledges a few miles ahead. Crossed a crack three or four feet across, running northward from N.E. point of Griffith Island.

Saturday, 10th June 1854.—A.M. 1. Cape Martyr, north, 2' distant. 2. Encamped. Cape Martyr, N.W.; Point Cheyne, S.S.W; south point

of Cornwallis Island, E. b. S.

P.M. 3.15. Proceeded under sail; a hard crust on the snow, tiresome to Sixty-first Journey. men running. 5. In company with "Discovery." 6. Ditto, with dog-sledge, and proceeded nearly in company. Saw a wolf, which continued dodging the sledges throughout the day. Passing 1' off shore on level ice; a hummock being inside us, and to seaward.

Sunday, 11th June 1854.—A.M. 1.15. Encamped 1' westward of Dungeness, after a heavy day's work, and men much fatigued, although we

have had but little dragging and a level floe, but the crust on the snow we found very trying. P.M. 4. Proceeded under sail. 6.20. Passed "Cape Hotham Bay" at Sixty-second Journey. 15' distance. 7. Passed "Discovery's" last encampment. 7.15. Came to a

crack 10 feet wide, running south-eastward, partly covered with thick sludge formed by the drifting snow, with a foot or two of it just opened out. In attempting to run lightly over it, as we had all done with the other cracks, I had the pleasure of a thorough ducking, which detained us half an hour, whilst I had the somewhat cold and unpleasant task of shifting everything on the floe. Crossed finally, by making a bridge of our tent-poles, and launching the sledge over that, the men having jumped from the sledge when it was half over, with the other end held by remainder of crew. Sledges in sight ahead.

Monday, 12th June 1854.—A.M. 2.30. Encamped; Lieutenant Mecham's

sledge 3' ahead.

P.M. Instead of getting underway at our usual time I waited, so as not Sixty-third Journey. to arrive at the ship in the night time, until 8.45, when we proceeded for Beechey Island under sail.

10. Came to the first hummocks we had been among for some days, but

had nothing bad until 1 A.M.

Tuesday, 13th June 1854.—1. Found the ice pressed up much more, and passages through it very intricate. Passed in to the beach at the N.W. end of the Island, and at 5.30 arrived on board H.M. Ship "North Star," after an absence from our ship of 71 days. Found Lieutenant Mechan had proceeded ahead with the dogs, and arrived the day previous.

I am happy to be able to state that throughout the whole of this trip the men worked well and heartily, and gave me great satisfaction. Although many poor fellows suffered severely from that scourge of Arctic travellers, snow-blindness, and one very seriously from rheumatism in chest and legs, none would give in until literally driven to it. Their conduct whilst on board the "Investigator" deserves the greatest praise.

Frederick J. Krabbé, Master "Intrepid," commanding Party.

E. 14h. 20m. E.S.E. 6-8-0 a.z. D. 6h. 0m. 8 A.M. 4 s. E. 11h. 20m.

M.G. 19'.

E.N.E. 2 c. + 27°.

S.E. 1 £

L. 0h. 20m. M. 10h. 10m. M.G. 19'.

North 3 c.m. E. 13b. 15m.

N.N.W. 5 q.c.

L. 0h. 20m. M. 9h. 40m.

N.W. to North, 5-6 c. g. E. 14h. 45m.

N.W. 3-5, c.q.s.

L. &c. 0h. 50m. M. 9h. 40m. M.G. 19'.

N.W. 3-5 p.s.

E. 18h. 15m.

N.W. 3-5, q.c.

L. 0h. 25m. M. 8h. 20m. M.G. 15m.

N.W. 3 q.c.

Abstract of Travelling.

Number of days outward $ 32\frac{1}{2}$, homeward $ 33$, at "Investigator" $5\frac{1}{2}$	Number of marches outward - 30 Deduct for 21h. 10m. small detentions 2
Total number of days absent - 71	Number of full marches outward 28
· · · · · · · · · · · · · · · · · · ·	Number of marches homeward 33
Whole days detained by sickness, weather, &c +	Deduct for 19h. 30m. detentions 2
Ditto by various small detentions,	Number of full marches home-
as per margins 4	ward 31
Total detentions 8	Total number of full marches - 59
	Total number of full matches -
	Geographical Miles. Statute Miles.
Distance travelled outward - +28=Average of each march outward - Distance travelled homeward	397 451·1 - 466·5 536·9 16·11
÷31=Average of each march homeward	15.05 17.32
Total distance travelled	863.5 987.0
÷59=Average distance of each full march ÷65.5=Average distance per number of	14.64 16.73
days out and home, including all de-	13.18 15.07
tentions	
Total number of house &	Hours, Min. Days, Hrs. Min.
Total number of hours, &c., marching - 63=Average length of each march -	572 15 0 9 5
Total time lunching	16 25
→58=Average time of lunch	0 0 17
Total time encamped	837 20
÷Average time encamped	0 13 44
Detained out and home	136 40
	$\frac{1562 40 = 65 2 40}{1562 40}$
On board "Investigator"	5 19 10
Total time absent	70 21 50
T	7 70 1 7 4 7

List of Cairns built and Records deposited.

Records of depôts, chart, &c., and a record from myself, as per copy sent, in cairn in "Bay of Mercy."

Cairn built on Cape Hamilton, and printed record, with notice of landing provisions from ship.

Printed record, and full notice of state of the "Investigator," at the house, Dealy Island.

List of Game shot and seen.

					Shot	
Musk o	xen	-	-	-	- 1	Melville Island.
Hares	-	•	-	•	- 1	Ditto.
Ptarmi	gan	-	-	-	19	Melville and Baring Islands.
Foxes	_	-	-	-	- 2	Baring Island,
					Seen	
Musk o	xen	-	-	-	$-\left\{ rac{4}{3} ight.$	Baring Island. Melville Island.
Deer	_	-	_	-	- 3	Baring Island.
Hares	-	-		-	- 1	One of these on Melville Island.
Ptarmig	gan	~	-	-	- 45	10 on Baring Island and 17 on Melville, rest crossing the straits.
Foxes	_	-	~	_	- 6	. 7
Wolves	-	-	-	-	- 2	
Bears	-	-	-	-	- 2	Various narts
Ravens	-	-	-	-	- 2	Various parts.
Burgon	asters	3	-	-	- 2	
Snowy			-	-	- 3	
-						

Frederick J. Krabbé, Master "Intrepid," commanding Party.

Copy of Lieutenant R. V. Hamilton's Proceedings to Dealy Island, 8th May and 10th June 1854.

H.M. Ship "North Star," Beechey Island, 14th June 1854.

I have the honour to inform you that, in pursuance of your orders, I left H.M. Ship "Resolute" 7 p.m. 8th May. Till within a mile and a half of Byam Martin Island the ice was very hummocky, obliging us very frequently to make two trips with our load. The misty state of the weather and northerly trend of the leads obliged me to make the land near Point Langley, where I arrived on the morning of the 11th. Here I left a depôt of four days' provisions and all our spare gear, in order to lighten the sledge as much as possible. A northerly gale detained me until 1 a.m. of the 13th. I arrived at Point Griffiths at 4 a.m. on the 14th. I remained here till 10 p.m. of the 15th. Our hunting was completely unsuccessful; not a track of any animal was seen, and only eight ptarmigan. At the depôt I found about two gallons of rum, which I conveyed to Dealy Island for the use of the western parties, arriving there at 4 p.m. of the 18th. Our journey from Point Griffiths was made principally across the land, and although the splendid hunting grounds (of last year) about Skene Bay and Beverley Inlet were well examined, not a trace was seen; twenty-two ptarmigan were, however, shot. Everything about the depôt was in good order, as when the ship left; from the top of the cairn I had a good view of the surrounding plains, but as I could not see a musk ox, I proceeded to Cape Bounty, where I was fortunate enough to shoot two musk oxen and a few ptarmigan. I remained here 48 hours to rest and feed the dogs, who had been without food for two days. The hunting grounds were walked over, but only two tracks were seen (probably those we had shot). I finally left Dealy Island at 5 p.m. of 21st, having left the supplies, &c., for the western parties at the house.

As our provisions were nearly expended, I took from the depôt 8 lbs. bread, 4 lbs. bacon, and 3 oz. tea. I left Point Griffiths on 24th, and arrived at my depôt on Byam Martin Island on 27th, and left the same evening. Two of the dogs were now quite useless; the work was consequently very heavy for the other three, during our passage across the Austin Channel. The weather was also very bad; for three days we had almost constant heavy drizzle, and at last the snow was so saturated with wet, that for the last two days we were frequently sinking up to our hips in the sludge; in this the dogs had but little power, and our progress was very slow, generally about one mile per hour. Expecting to find good ice to the northward, I had gone considerably out of the direct course, and was much disappointed at finding the hummocks much heavier than they were farther south. With the exception of this channel, the ice from Dealy Island to Beechey Island is good. I arrived at the depôt near Cape Cockburn at 11 A.M. on 3d June, having for the last four days been without any provisions but meat, of which we fortunately had more than enough. Two of the dogs had been left behind during the last march, one of them rejoined, the other probably got bewildered and lost himself, as we never saw him again. I left the depôt at 10 P.M., 4th June, having taken from it 51bs of breed a piece of park from the cash. baving taken from it 5lbs. of bread, a piece of pork from the cask, 12ozs. of sugar, and 6ozs. of tea to complete my provisions to eight days, as it was impossible I could have reached the "North Star" sooner. Off Moore Island several large holes of water were seen; in one of these a bear had apparently been bathing; numerous tracks of these animals were seen, but although I was very anxious to procure one for the dogs none were seen. A solitary deer was seen proceeding from Moore Island to the main. On the following evening Lieut. Mecham and Mr. Krabbé came up with us, and we encamped together that exening. Lieut. Mecham being very anxious to send you the intelligence of the "Enterprise" as quickly as possible, supplied me with pemmican for the dogs, and also lightened my load; finding however that I could not keep sufficiently ahead to get much before him, we proceeded in company till the last march, when he pushed on with the dogs, and I arrived on board this ship with the man sledge at noon of the 12th.

Proceedings of Lieutenant Vesey Hamilton.

Four bears were seen during my journey, and none of these came within shot; and notwithstanding my local knowledge of the hunting grounds of Melville Island, and the time I was enabled to devote to shooting, not more than 300 pounds of meat was procured, and I should have found great difficulty in supporting my small party of one man and five dogs, on the much talked-of resources of the country.

I have, &c.

Captain H. Kellett, C.B., H.M.S. "Resolute."

R. V. HAMILTON, Lieut. (Signed)

No. 17.

JOURNAL of the Proceedings of H.M. Sledge "Express," detached from H.M. Ship "Resolute," between the 4th March and 12th April 1854, under the Command of R. V. Hamilton, Lieutenant.

Lieutenant R. V. Hamilton to Captain Kellett, C.B., H.M.S. "Resolute."

H.M. Ship "Resolute," Cape Cockburn, N.E. by N. 28 miles, April 20th, 1854.

I may: the honour to forward to you the Journal of my proceedings while detached from H.M. Ship "Resolute," for the purpose of communicating with Captain Sir Edward Belcher, Knt., C.B., and the "North Star." It is a source of great gratification to me to be able to recommend to your favourable notice the conduct of all under my orders. Notwithstanding the severity of the weather, and the hardships necessarily attendant on travelling at so early a period and in so low a temperature, the men were always cheerful ready and willing for any work required of them. Mr. Court and his crew (of whom he speaks in the highest terms) deserve great credit for their constant perseverance in travelling against the heavy head gales they encountered between the 13th and 22d of March, in which they were all severely frost-bitten.

Much as I regretted the loss of the services and experience with the dogs of my old fellow-traveller, Mr. Roche, his place was well supplied by Mr. Nares, whose cheerful example and exertions at the drag-rope entitle him to your approbation. I cannot sufficiently express my admiration at the fortitude displayed by Mr. Roche when he wasso unfortunately (and as we all imagined at the time, severely) wounded, and at the manner in which he kept up his spirits during our return to the ship, notwithstanding the severe jolting he experienced while crossing the different ranges of hummocks. On my return from H.M. Ship "Assistance," I was much pleased to find he was

so rapidly recovering.

For all details connected with the journey I must refer you to my I have, &c., journal.

R. VESEY HAMILTON, Lieutenant commanding Spring Parties.

JOURNAL of the Proceedings of H.M. Sledge "Express," from 4th March till 12th April 1854.

Saturday, 4th March.—Started at S A.M., accompanied by H.M. Sledge "Union" in charge of Mr. Court, (Acting Master, late H.M. Ship "Investigator,") and assisted by fatigue parties from the ships for four or five miles. Having given Mr. Court orders to proceed direct for Garett Island if the state of the ice would allow him, I shortly after leaving parted company from him, intending in pursuance of your orders to make the land about Moore Island. We camped that evening about 16' from the ship; shortly before, in passing through a range of hummocks, one of the runners of the sledge was broken.

Sunday, 5th March.—Having despatched Mr. Roche with one man and the dog to the ship for another sledge, I walked on for some miles to ascertain the state of the ice, and to pick out as good a road as could possibly be found amongst heavy hummocks, which in many places were piled up in

Temp. Max. —30. Mean -36. Min -41. Calm b.c.

huge masses to a height of 20 and 30 feet. A recent bear track was the only sign of animal life.

Max. -34.

Monday, 6th March.—In the forenoon, Bidgood and myself commenced Mean -38.6.

Mean -38.6.

Min. -41. carrying our gear on. Mr. Roche arrived at 11 A.M., the sledge was packed Calmob. and we were ready to proceed, when Mr. Roche's gun unfortunately went off by accident and shot him through the thigh. The sledge was immediately unloaded, and having bandaged the wound and applied what temporary remedies we could in a temperature 34' below zero, (both of us being frostbitten in the hands while so doing,) he was placed on the sledge, wrapped Max. -26. up in bags and ropes and conveyed immediately to the ship, where we Min. -377. arrived at 4 p.m., and my anxiety for his safety was greatly relieved by the Calmob c. favourable nature of the medical report.

Tuesday, 7th March.—Started at 10 A.M., accompanied by Mr. Nares instead of Roche; our dogs were reduced from nine to seven, in consequence Max. -22. of two of them having run away after a fit, increasing our weights from Mean -30.7. Min. -40. 77 to 100 lbs. a dog. We camped for the night at the position to which we Calm b.c.

had yesterday forenoon carried part of our gear.

Wednesday, 8th March.—The hummocks for the first two miles of our march were so heavy that we were obliged to carry half our load at a time, and then return for the other. For the remainder of the march we made but slow progress, three of us being constantly at the sledge to assist the dogs, who have but little power amongst hummocks; the weather was Max. -13. also so thick that we had great difficulty in choosing anything in the shape Mean -20. of a path. After a hard day's work we camped about 6' or 7' to the Calm f.m. S.W.-ward of Cape Cockburn.

Thursday, 9th March.—The day was fine, and having good ice we made Max. -28. fair progress, after making a double trip over the land hummocks (which Mean - 32.6. are in many places pressed up to a height of 60 feet). Camped about Min. - 35.

Vole. 1 b.c.

Vole. 1 b.c.

5' or 6' to the E.-ward of the Cape.

Friday, 10th March.—Having another fine day and hard snow to travel over, we made about 18', camping in Acland Bay. The dogs are frequently attacked with severe fits, which occasionally last some time and Max. -32. materially retard us (these fits lasted until our arrival at the "North Star," Mean -35.4. Min. -40. but on our return none of the dogs suffered from them, which I attribute Calm o. b.c.

to the good supply of bears' flesh at that ship).

Saturday, 11th March.—Left a record at Point Frazer containing information of the position of the "Resolute" and "Intrepid," &c. Passed a very recent sledge track proceeding to the E.-ward, and shortly after saw a tent pitched. On arriving at it, found that it was Mr. Court's party, who had pitched at 10 A.M., having had a strong breeze and thick weather, which with the lowness of the temperature (-40°) compelled them to camp, while our party although only 5' or 6' off, had fine weather till we opened out Max. M'Dougall Bay, when we had the wind very cold and sharp from the Mean -40.3. I therefore camped close to them, Barker Island being about 4' to Min. -44.
N.N.E. 5, 7, b.c.q.z. N.N.E. the E.N.E.

Sunday, 12th March.—Up to this period the weather although very cold had been fine, but to-day a strong N.-easterly wind accompanied by drift Max. -37. made our march a very cold one. We, however, having a good road, made Mean -41.4. Min. -44. 24' or 25', and camped about 8' or 9' west of Brown Island; the pace we N.-Ely. 5, 7, b.c.q.z. were proceeding at soon distanced the man sledge.

Monday, 13th March.—We encountered a short range of very heavy hummocks off N.E. Point of Brown Island which gave us two hours hard work, and fatigued the dogs so much that after a short march we camped

about 5' or 6' beyond the island.

For some nights, getting into our bags had been a work of time and labour, owing to the vapour from the body freezing between the bag and brown holland cover. On stripping the latter off, a layer of ice an eighth of an inch thick was found on the bag, which of course had to be thawed every night; after beating and scraping this off, our sleeping was much drier Max. than formerly, and less difficulty was found in getting into the bags. I Man -38.3.

Afterwards found that the craw of the "Union" had adented the "Union" had ade afterwards found that the crew of the "Union" had adopted the same plan, Vble. 1 o. and with the same result.

Tuesday, 14th March.—Having a heavy gale right ahead (E.S.E.) accompanied by a very heavy drift, we only succeeded in arriving at Cape III.

Temp.

Temp.

Temp.
Max. -29.
Mean -33'1.
Min. -43.
E S.E. 7, 9, 0.q.z.

Temp.

Max. -22.

Mean -25.

Min. -30.

E.S.E. 5, 8, oq. .z.

Temp.
Max. -17.
Mean -21.
Min. -25.
E.S.E. 4, 9, o.m.q.r.

Temp.

Max. - 18.

Mean - 23.9.

Min. - 27.

E S.E. 4, 9, o.m.q.r.

Temp.
Max. -27.
Mean -29.8.
Mir. -34.
N.Ely. 5, 7, b.c.z.q.

Temp.

Max. -27.

Mean -31.7.

Min. -36.

North-ly 4, 10, b.c.q.z.

Martyr, where we pitched for the night; all our sleeping gear, having been completely covered with drift during the march, became damper than was agreeable during the night. A bear (the only one during the journey) was seen in the forenoon, but would not allow us to get near enough to have a shot at him.

Wednesday, 15th March.—The gale still continuing, raised so much drift that the dogs could not have faced it, obliging us to endure the

miseries of a protracted confinement in so small a space.

Thursday, 16th March.—The gale having lulled in the morning, I communicated with Mr. Court, who had pitched on the previous evening about 2' astern of us. Shortly after starting the gale again set in with increased violence; in the squalls we scarcely moved, and as we were obliged to travel along the shore, the drift almost blinded both ourselves and the dogs. We however succeeded in reaching the depót at Assistance Bay, from which I took 20 lbs. of preserved meat to replace some permican left behind by accident. The bears had been rolling the casks about; a potato case containing sugar was the only thing they had succeeded in opening. Mr. Court having expended his provisions, on his arrival at the depôt, completed to four days of everything, excepting bacon.

Friday, 17th March.—The gale lulled slightly during the early part of the morning, and induced me to start, but it was only the temporary lull that precedes the fury of a gale, and we were soon compelled to pitch and

endure another protracted confinement.

Saturday, 18th March.—The wind shifted to the N.E. and somewhat abated its violence, and we again started. I left a cylinder at the boat near Cape Hotham, which does not appear to have been disturbed by the bears this winter. In Wellington Channel we found the wind blowing from the northward, which raising a heavy drift, rendered the work very fatiguing to the dogs, who lost no opportunity of shoving their snow-covered noses between the legs of the person ahead as a protection from it—frequently disturbing his equilibrium considerably.

We pitched 8' or 9' to the castward of Barlow Inlet, having, considering

the weather, made a very fair march (about 19' or 20').

Sunday, 19th March.—The morning being fine we made an early start, but as usual, as the day advanced, the wind and drift increased. Anticipating a heavy pressure off the southward of Beechey Island, I kept well to the northward, intending to go in through Union Bay. Till within 10' of the island the road was very good; it then became hummocky, and was at last so had that three of us at the sledge in addition to the dogs could scarcely (light as it was) get it through the hummocks, and we were obliged to push into the nearest land (Cape Spencer). The dogs were so exhausted that they frequently laid down, and it was only by a vigorous application of the whip that we could get them along. They, however, no sooner crossed the ridge of the island and saw the "North Star," than they started off, keeping us at a They, however, no sooner crossed the ridge of rapid walk. We arrived on board the "North Star" at 5 r.m., much to our gratification, as our sleeping gear was frozen so hard, and had accumulated so great a quantity of drift during the march, that even another night in so heavy a gale as was now blowing and at so low a temperature (-30°) would have been very unpleasant. Bidgood, who had left the "Resolute" with a nasty cough, was so bad during the last few days that I had been rather unxious about him. The rest of us, notwithstanding the severe weather we had encountered, were, with the exception of being severely frost-bitten in the face and slightly in the hands, much better for our trip.

Finding that H.M.S. "Assistance" had wintered 56' to the northward of Beechey Island, near Cape Osborn, and that Commanders Richards and Pullen had left the "North Star, the former on the 16th of March, bound for Assistance Bay, Cape Cockburn, and Dealy Island, the latter on the 18th for Capes Hotham and Bunny, and Leopold Harbour; and as, from the nature of the ice round Cape Hotham, it was extremely probable that Commander Richards would not call at the boat, and Mr. Court, by following my tracks, would pass him; I decided, after giving my dogs two days' rest (which they very much required), to proceed after Commander Richards, and by overtaking him before his arrival at Cape Cockburn, and informing him of the position of H.M. Ship "Resolute," save him an

unnecessary journey to Dealy Island. I left orders for Mr. Court on his arrival to transfer charge of H.M. Sledge "Union" to Mr. Nares, who was, as soon as his men were sufficiently recruited, to proceed with all despatch to H.M. Ship "Assistance," and deliver to Captain Sir Edward Belcher, Kt., C.B., the despatches of Captain Kellett, C.B., and also a letter informing him of my proceedings.

Proceedings of Lieutenant Vesey Hamilton.

Wednesday, 22d March.—I left H.M.S. "North Star" at 10 p.m., Temp. assisted by a couple of hands from her. About two hours after I met Mr. Mean -29. Court, who had communicated with all the western division, and given Min. -34. Commander Richards all information requisite to enable him to find " Resolute." I, therefore, returned to the "North Star," the following day to proceed myself to H.M.S. "Assistance," leaving Mr. Nares to return to the "Resolute" with the man sledge, and deliver to Captain Kellett, C.B., my letter of proceedings. Mr. Court's crew, like ourselves, had suffered severely from frost bites in the face and hands, and were pulled down by exposure to the severe cold we have experienced. Otherwise, with the exception of Thomas Wilson, they were quite well. He was frost-bitten and chafed in the heel, and was obliged to remain behind when the sledges left, as was also E. Bidgood, whose cough was rather troublesome to him. A heavy gale of wind from the N.W. rose that night, and continued with occasional lulls (in which I made two unsuccessful attempts to start) till the morning

Wednesday, 29th March.—Messrs. Grove, Pym, and Nares left at 9.45 A.M., bound for the westward. I left at 10 A.M., with seven dogs and one Mean -17. The dogs are so much improved by the abundant supply of bears' meat and good rest that they have enjoyed, that, with one hand on the sledge, the other who is ahead is obliged to run to keep ahead of them. Camped at 6 P.M. off the north point of Griffin Bay, having made about 32 (G. miles).

of the 29th.

Northerly 1 b.c.

Thursday, 30th March.—Started early, and after a bitterly cold march Temp arrived on board H.M. Ship "Assistance" at noon, where I delivered to Mean — Sir Edward Belcher, Kt., C.B., the despatches and letters with which I had Min. - S.Ely. 5.0. 9. been intrusted.

Monday, 3d April.—Received orders from Sir Edward Belcher, Kt., C.B., Max. -19. to proceed with all despatch to H.M. Ships "North Star" and "Resolute," Mean -26. and deliver to Mr. Pullen, commanding officer of the former vessel, Min. -34. Northerly 1 o. two letters, and to Captain Kellett, C.B., despatches and letters. I, therefore, left H.M. Ship "Assistance" at 9.15 a.m. At 2 p.m. I met Lieutenant Cheyne proceeding to H.M. Ship "Assistance, and delivered to him orders from Sir Edward Belcher, Kt., C.B., to return to the to him orders from Sir Edward Belcher, Kt., C.B., to return to the "North Star," and there complete to 40 days' provisions, after which he was to proceed to Cape Cockburn, and await there orders from Captain Kellett, C.B.

Tuesday, 4th April.—Meeting Mr. Jenkins (mate) on his way to the Max. -13. "Assistance," off Cape Spencer, in pursuance of Sir Edward Belcher's Mean -19. orders I directed him to return to the "North Star," arriving myself on Min. -28. board that ship at 10 A.M., and delivering to Mr. Pullen the letters from Sir Edward Belcher, Kt., C.B. In compliance with my orders I there copied two memoranda to be delivered to Captain Kellett, and received copies of them to be delivered to Commander Richards.

Wednesday, 5th April.—Having received 200lbs. of bears' flesh for the Max. use of the dogs, I left the "-North-Star" at 10 A-M. -Shortly afterwards Mean -12. a heavy gale from the S.W. arose, and greatly impeded our progress. At Min. -18. S.Wiy. 5 9 0.q.z. 3 P.M. I met Messrs. Grove and Pym returning from Assistance Bay. They had just shot a bear; I, therefore, camped with them, and gave the dogs a good feed. This was a favourable opportunity, of which they did not fail to avail themselves.

Thursday, 6th April.—Started at 7.30 A.M. The violence of the gale Max. -6. had abated, but till the afternoon it blew hard, accompanied as usual by Mean -13. Min. -20. a heavy drift, when it cleared up, and the evening was very fine. I met s.w. -7.1. b.c.q.r. Mr. Herbert (mate) returning from Cape Bunny. Camped at 3.30 P.M. off Assistance Bay.

Temp.

Max. —15.

Mean —19.

Min. —31.

Calm. b.

Temp.

Max. -16.

Mean -24.

Min. -32.

N.E. 13, b.a.

Temp.

Max. - 10.

Mean - 15.

Min. -26.

Calm. o.m.

Temp.

Max. - 6.

Mean - 11.

Min. - 18.

Calm. b.c.

Temp.

Max. -6.

Mean. -12.

Min. -20.

Westerly, 1. m.

Friday, 7th April.—Started at 6 A.M. Having a very good floe our progress was rapid, and we camped at 2 P.M., about 10' from Brown Island. The best floe I found was about mid-channel, between Cornwallis and Griffiths' Islands.

Saturday, 8th April.—Started at 4 A.M., passing to the westward of Brown Island about 7.30. A sharp breeze from the N.E. was not pleasant, but having a good floe and clear weather we made a good march. A bear was seen to leeward, but no sooner did he smell the dogs than he galloped off at a pace that rendered all hopes of procuring him vain. Pitched shortly after noon, about half way between Brown and Moore Islands.

Sunday, 9th April.—The weather was thick, and we were obliged to steer our course by the sastrugæ, which were fortunately very regular. Started at 4 A.M., and pitched at 11.30 A.M. off Moore Island to await the return of the dogs, having slipped them in chase of a bear. They were, however, unsuccessful, and returned rather fatigued after a couple of hours' run.

Monday, 10th April.—Started at 3 A.M., in a fog so thick that we were obliged to keep close along the land. Arrived at the depôt at 10 A.M., where I found a notice from Mr. Nares dated April 8th. I left here a bag of bears' meat (100lbs.) The snow across the plain was very soft and deep, and our progress was slow. Pitched at 12.30 P.M., about 2' to the castward of Cape Cockburn, on the smooth floe outside the grounded hummocks.

Tuesday, 11th April.—Started at 4 A.M., and arrived on board H.M. Ship "Resolute" at 1.30 p.M., having passed on my road Mr. Nares, and met the parties under Lieutenants Haswell and Pim. I delivered to Captain Kellett and Commander Richards Sir Edward Belcher's despatches and orders, &c. This last march was 34 g.m., or 40 English miles.

Names of Sledges' Crews. H.M. Sledge "Express."

Mr. Nares. Emanuel Bidgood, A.B. Alexander Thompson, A.B., and seven dogs.

H.M. Sledge "Union."
Mr. Court, Officer commanding.
Robert Hoile, Sailmaker, Captain Sledge.
Joseph Parz, Gunner's Mate.
Thomas Wilson, Sailmaker's Mate.
William Griffiths, A.B.
John Halloran, A.B.
William Hannon, P. Marine.
John Gibson, Carpenter's Mate.

ABSTRACT of DISTANCES.

Date.	From	То	D ist.	No. Marches	Average Dist, per March.				
March 7th to 19th ,, 29th and 30th April 3d till 11th	Resolute North Star Assistance	North Star Assistance Resolute	174 56 230	10 13 81 81	17·4′ 32·0 27·1				
Total distance geographical miles, 460 ,, English ditto - 520									

Lieutenant R. V. Hamilton to Captain H. Kellett, C.B., H.M. Ship "Resolute."

Sir,

Beechey Island, 23d March 1854.

I have the honour to inform you of my arrival on board this ship on evening of the 19th, having been 12½ days from H.M. Ship "Resolute", two of which were spent in the tent, owing to the bad weather we encountered. Finding that Commander Richards had left this for Melville Island on the morning of the 16th, with very heavily laden sledges, and as from the nature of the ice inshore round Cape Hotham it was

Proceedings of Lieutemant Vesey Hamilton.

probable that he would pass outside the Boat Depôt, where I had left a cylinder, I determined, after giving the dogs two days' rest (which they much required after the severe labour they had undergone), to leave this with a light sledge, and by overtaking Commander Richards before his arrival at Cape Cockburn, and informing him of the position of H.M. Ship "Resolute," save him an unnecessary journey to Melville Island. this intention I left on the morning of the 22d, but fortunately met Mr. Court soon after my departure. He had communicated with Commanders Richards and Pullen on the previous day, and as Commander Richards had a dog sledge to proceed with to H.M. Ship "Resolute," I returned to this ship, intending to leave to-day with your despatches for Sir Edward Belcher, on which service I had previously ordered Mr. Nares to proceed as soon after the arrival of H.M. Sledge "Union" as practicable. A gale from the northward, and a temperature of 21° has detained me to-day, and I am now only awaiting a favourable change to proceed. On our outward journey I was obliged to take twenty pounds of preserved meats from the depot at Assistance Bay. Mr. Court having been detained by the constant bad weather we have experienced since the 11th, only arrived here yesterday, having been obliged also to take four days' provisions (bacon excepted) from the depôt. I have now much pleasure in expressing my satisfaction with the conduct of the parties under my orders, Mr. Court having spoken highly of his sledge's crew. Emanuel Bidgood and Thomas Wilson (A.B.'s) are in the list, the former with a cough, the latter with a chafed heel. I shall proceed with Thompson only, but as I must return to this ship from H.M. Ship "Assistance," for dogs' meat, I shall take Bidgood back if he is well enough.

I have, &c.
R. Vesey Hamilton,
Lieut. H.M. Ship "Resolute," in charge of Sledge party.

G. S. Nares to Henry Kellett, Esq., C.B.

H.M.S. "Resolute," Cape Cockburn, N.E. by N. 27 miles. 17th April 1854.

I have the honour to inform you, that in compliance with your orders I left this ship on March 7th, in company with Lieutenant Hamilton, and arrived on board H.M.S. "North Star" at Beechey Island, on Sunday, March 19th.

In pursuance of orders received from Lieutenant Hamilton I left Beechey Island on the 29th with a sledge manned by six men, one man from Mr. Court's party being left on board "North Star," in consequence of having chafed his ankle on the passage down.

Being short of fuel at Cape Cockburn, I burnt one of the preserved meat cases left in depot, burying the tins carefully, and leaving a notice of the same.

On April 11th I met the two sledges under the command of Licutenant Haswell, about 15 miles from this ship; one sledge had broken in two places, but was made perfectly good before I left him. In the evening I met the party under Lieutenant Pim about eight miles from this ship, and I arrived on board H.M.S. "Resolute" April 12th, the party all in good health.

I have, &c., George S. Nares, Mate.

Lieutenant W. H. Haswell, in command of Sledge Party, to Captain Kellett, C.B.

H.M.S. "North Star," Beechey Island, 31st July 1854.

In compliance with your order I have the honour to acquaint you that on Friday, 7th of April, having been ordered by you to be ready to proceed on Monday, 10th instant, with my division of H.M.S. "Investigator's" men: consisting of Mr. Pain (purser), Mr. Ford (carpenter), and 20 men, in all 23 persons:

Proceedings of Lieutenant Haswell The resources of the ship allowed me two sledges, a dockyard-made tenman sledge, and one of the "Investigator's eight-man sledges, which had

been repaired on board "Resolute."

My equipment consisted of two "Investigator's eight-men tents, enlarged with a cloth of light canvass, and eight pikes; one pickaxe, two shovels, two sails, sheers, &c., complete; two mackintosh cloths, a robe and coverlet for each tent; one ten-men cooking apparatus for my tent; one eight-man cooking apparatus, made on board H.M.S. "Intrepid," with a small five-pint kettle and stand for Mr. Pain's tent. The men taking their own blanket bags.

Having completed and packed my sledges, we leit on Monday, 10th April, at 1.15 p.m., provisioned for 15 days, my weights being 180 lbs. per man.

We proceeded until 7.30 P.M. I found it necessary to tent in consequence of Henry May (quarter-master), an old man, failing. He continued weak, and was unable to drag during the journey. On the 11th, half an hour after starting, my "Investigator" sledge gave way, the port runner breaking in two in the centre; however we quickly repaired the damage (Mr. Ford, the carpenter, being with us), and in three-quarters of an hour were under way again.

Wednesday 12th.—A gale of wind prevented our travelling; being amongst heavy ice, a thick snow-drift, and unable to see the tracks, I considered it better to remain in the tent, having many weak hands and several com-

plaining.

Thursday, 13th, we again proceeded, tenting at "Cape Cockburn" in the evening. After this we had fair weather, and good and easy travelling,

until our arrival on board H.M.S. " North Star."

On Saturday evening at 8 p.m. tented under south end of Beechey Island, three-quarters of a mile from the ship, considering it too late to proceed on board that night. At 6 o'clock on Sunday morning arrived on board with my party all well, having made the journey in twelve and a half days with ease, and as much comfort as the nature of the service would allow to all.

I have, &c. W. H. Haswell, Lieutenant in command of Party.

ORDERS to Commander F. L. M'CLINTOCK, H.M. Ship "Resolute," and in command of H.M. Steam Tender "Intrepid."

By Henry Kellett, Esquire, C.B., Captain of H.M. Ship "Resolute."

Being unable myself to travel so quickly with dogs as you can, and Sir Edward Belcher's despatch received yesterday (which you have carefully read) requiring an immediate answer,

You will proceed to H.M. Ship "Assistance" with the dogs as soon as

you receive my letter in reply.

You are aware of the parties I have at this moment away, following out the object of this expedition, who cannot reach this ship before the 7th June. You are aware of the provisions at Prince of Wales Strait, and at Dealy Island; in fact you are so perfectly familiar with all my views and plans, together with the position of these vessels, and the almost certainty of their breaking out; that I send you as my representative, authorizing and enjoining you to give the fullest information to Sir Edward Belcher on all points connected with this branch of the expedition, and of the means I have adopted for the relief of Captain Collinson.

Having communicated with Sir Edward Belcher, and received from him

my final orders, you will return to me with all dispatch.

These orders you will present to Sir Edward Belcher.

Given under my hand on board H.M. Ship "Resolute," in Barrow Strait, Cape Cockburn, N.E. b. N. 28', 12th day of April 1854. HENRY KELLETT, Captain.

Memoranda for Commander M'CLINTOCK.

Should you meet any of "Assistance" sledges, show them my orders to Capt. Richards, and prevent them coming further west.

Sir Edward Belcher will inform you whether you are to bring back Bidgood and Wilson, as they are two of the men intended to remain by my ship, unless the medical officers say they are unfit.

Proceedings of Commander M Clintock

H. K.

Copy of Report of Proceedings, whilst detached to communicate with and convey Despatches to Sir Edward Belcher.

H.M. Ship "Intrepid," Barrow Straits, Cape Cockburn, N.E. b. N. 28 miles, 29th April 1854. AFTER receiving your despatches for Sir Edward Belcher on the afternoon of the 13th April, I immediately started upon my journey to H.M.Ship "Assistance," with Alexander Thompson (seaman) and a sledge

drawn by twelve dogs.

On the 14th we overtook the divisions of "Investigator's" crew under Lieutenants Haswell and Pim, and communicated to the latter officer your orders to endeavour to join Licutenant Haswell and to travel in company with him to the "North Star."

On the 17th, when near Cape Hotham, met sledge parties under Messrs. Grove and Pym, travelling to the "Resolute" with provisions; also Lieutenant Cheyne and party carrying provisions to Cape Cockburn.

In compliance with your orders I directed these three officers to deposit their provisions at Assistance Bay, and then return to the "North Star."

On the following day, when crossing Wellington Channel, met Mr. Herbert, conveying a sledge load of provisions to the westward; I also directed him to deposit them at Assistance Bay.

18th. Continued. Reached the "North Star" in Erebus Bay at seven o'clock in the evening, bringing in upon the sledge part of a bear as food for the dogs, which had been left upon the ice where shot by some of the " Assistance's " parties.

Next morning (19th) left the "North Star" at half-past nine, and at the same hour on the 20th arrived on board the "Assistance" near Cape Osborne. Delivered your despatches to Sir Edward Belcher, and afforded every information which he required relative to the position of H.M. Ships "Resolute" and "Intrepid," together with your views and intentions, &c. respecting them.

I remained two days and one night on board the "Assistance;" and then, on receiving from Sir Edward Belcher an answer to your despatch, and an order to return with all speed to the "Resolute," again set out on the evening of the 21st, and in 23 hours reached the "North Star."

23rd. Having given the dogs one day's rest here, I left the "North Star" at nine o'clock in the evening, and during this night's march across Wellington Channel passed nine sledge parties; four of these under Lieutenant Cheyne, Messrs. Herbert, Grove, and Pym, were returning to the "North Star" from Assistance Bay; two others, under Lieutenant May and Mr. Shellabear, were proceeding to complete the depôt of provisions at Assistance Bay; Lieutenant Pim and his division of the "Investigator's" crew were within one march of the "North Star;" and Commander Richards and party returning from the "Resolute" were met with off Cape Hotham.

I directed Mr. Shellabear to proceed to the "Resolute," after depositing his sledge load of provisions at Assistance Bay: he may be expected to

arrive about the 5th May.

24th. Met Commander M'Clure with the last division of the "Investigator's "crew to the castward of Assistance Bay; they had made good progress, and all appeared to be in good health and spirits.

27th. Reached the depôt and boat near Cape Cockburn, and left a memorandum for Mr. Shellabear and other officers proceeding to the

"Resolute," to complete to five days' provisions.

Owing to a recent fall of snow I was unable to reach the "Resolute" before 5h. 0m. P.M. of yesterday (28th), when I had the honour of delivering to you the despatches with which I was charged.

Whilst on board the "North Star" on the 23d instant, Lieut. Haswell and the first division of the "Investigator's" crew arrived.

4 Z 4

Proceedings of Commander M'Clintock. Almost the whole of the ice travelled over is smooth, and of last autumn's formation. Off Port Leopold Commander Pullen found a considerable space of open water early in this month; and Commander Richards found the ice so thin inside of Moore Island that some of his party nearly broke through it.

The distance travelled during this journey amounts to 460 miles, giving

an average of 31 geographical miles for each march of ten hours.

This, I believe, is the utmost our dog team could accomplish in the existing condition of the ice, and the slender supply of bears' flesh for their support.

Alexander Thompson thoroughly understands the management of dogs, and no means were omitted which could possibly render the journey more expeditious. Some days' rest is necessary for the dogs before they can be again employed.

I have, &c.
(Signed) F. L. M'CLINTOCK,
Commander.

To Captain Henry Kellett, C.B., H.M. Ship "Resolute."

IV.

Proceedings of H.M. Discovery Ship "North Star," Commander Pullen.

Journal of the Proceedings of Her Majesty's Ship "North Star" from England to Beechey Island. Arctic Expelition.

Early on the morning of the 21st April 1852 a movement was made amongst Get under weight the Arctic squadron at Greenhithe, when at half past four the "Lightning steam vessel took us in tow, and we proceeded down the River Thames. The other ships "Assistance" and "Resolute" each had a steamer, whilst the tenders "Intrepid" and "Pioneer" followed close after, steaming also. The weather was beautifully fine, with a light air from S.E., so we went on with bright hopes; but getting under weigh with the cbb tide it could hardly be expected that we should get down through a crowd of shipping without damage.

At 6.30 A.M. a river barge, trying to cross the "Lightning," who was towing Accident. us, failed, but she could neither get out of our way or we out of hers, consequently we came in collision, she striking our starboard bow, and was dismasted. Fortunately no other accident occurred, and at 9 we anchored at the Nore. The Nore. The "Basilisk" and "Desperate," two large steamers, were here, awaiting to take us on; so, after completing the transfer of the remaining provisions from the lighter which accompanied us, receiving a visit from Commodore Hope, the senior officer at Sheerness, and some of the admiral's family, we again got under weigh, and proceeded for the Orkneys, accompanied by the two large

The next day the "Basilisk" took the "Assistance in tow, the "Desperate" Steam squadron. the "Resolute," and the "African" the "North Star" the "Lightning" still to accompany us, but return after seeing us a certain distance. Towards Wind increasing, part evening, the wind had increased so much that our steamer could not keep ahead dant steamer, she not of us; but as the wind was fair we could make sail, and soon lost sight of her. being of power sufficient to tow with here to be senior officer, had made the rendezvous signal, breeze Ship running "Orkneys," and the "Lightning," returning, passed close too, communicated the on her. same, I made the best of my way to that place, particularly as the other ships were far ahead and nearly out of sight. During the night it blew fresh from the east, and a heavy sea on.

The wind continued fresh from eastward until the morning of the 25th, when we got sight of the Pentland Skerries, bearing N. by W. & W., and at three the Pentland Skerries. same morning saw coming up astern a large steamer, with a ship in tow; this we soon recognized to be the "Assistance;" when at 7 another steamer and ship "Resolute," with the two tenders in company; so the old "North Star," with only her own heels, has fairly distanced the others of the squadron, in this short race. However, they now had the advantage, for the wind being light they soon passed us, and by noon we were far astern. Captain Kellett could not help expressing what he felt, signalizing on passing, "Well done, North Star!"

In the forenoon we got a pilot for the Orkneys, but without more wind there Orkneys. was but little hope of our getting to the anchorage this day; when at 2 P.M. we saw the "Basilisk" coming towards us, so I concluded the others were safe in, and she was sent to help us on. She took us in tow, and at 8.50 P.M. on the evening of the 25th of April we anchored in Stromness outer harbour.

During our stay here the carpenters of the squadron caulked in our main deck ports, for by them a great quantity of water had got in, during the breeze, coming up. From the "Basilisk" we received a quantity of permican, besides

5 A

IV.

The Towed by steamer:

April 1852.

April 1852.

fifty bags of coal; so that we were pretty deep in the water, our draught being 17 feet 10 inches aft.

Leave Stromness.

A little after noon of the 28th we all got under weigh, and the two senior ships, in tow of the two powerful steamers, soon got out to sea; their tenders, being steamers, also followed close; but the old "North Star" was left to shift for herself, a matter of very little consideration, for there was a good breeze from the south, which, if lasting, will render us independent of any of them. In Hay Sound the wind fell to almost a dead calm, when, the tide beginning to make against us, we should certainly have drifted back again, had not Sir Edward sent his steamer the "Basilisk" to tow us out. At 7.45 we were close up with the rest, and astern of the "Resolute," who took in our tow ropes, the "Desperate" steamer having her already fast, and all proceeded in two lines, the "Basilisk" with the "Assistance" and tenders. The weather was almost calm, and the rain, which had continued nearly all the afternoon, had entirely beat down the sea, and we got on very fairly.

Towng.

In the evening of the next day we passed two fishing boats, and at 6.30 gota last glimpse of the British land that we are destined to see for some time.

ist May.

29th

Until the afternoon of the 1st of May we had been able to carry sail, but the wind then coming on from W. by N. we were obliged to take our canvass in. At 10 the next night saw that the "Assistance" had parted her tow ropes; shortly after one of ours gave way, when the "Resolute" cast off from the steamer, at the same time letting go our remaining warp, and we were soon under canvass. Reefed too, for a gale, to all appearances, was brewing. This did not look much like being able to communicate the next day, as the signal in the afternoon had been made, "Send letters to-morrow;" from which we may infer the steamers return immediately.

2d, Gale The next came, and there was indeed no chance of communicating except by signals, for the wind was blowing fresh from south, with a very nasty sea on. Both also were on the increase, so that at 8 A.M. we were obliged to take in three reefs of the topsails, then blowing quite a gale.

5th.

This gale only broke on the evening of the 5th, and abated completely on the morning of the next day, when at daylight we found ourselves far ahead of the squadron, and two of them quite out of sight. At 11 we fidded our top gallant masts, and ran back to join our consorts, all pretty near each other, but the "Basilisk," and she was nowhere to be seen; however, at 2 on the morning of the 7th, she rejoined. At 8 A.M. we could communicate with the "Assistance" by boat, and sending our letters to the "Desperate" steamer, both her and the "Basilisk" left us at 11 o'clock for Old England, giving us the usual salute of three cheers as they passed, and which was heartily returned.

Damages sustained in (sale.

In the gale we had lost one of our quarter boats, and received sundry other damages from a heavy sea. It struck us in the weather foot chains, drove the weather waist boat in against the davit, and stove her bow, broke up the roundhouse in fore chains, doubling the iron bands as if they had been paper, tore away forty feet of hammock netting and several of the ports, fell with such force in the midships boat that it stove some of her planking, and in its passage out to leeward so filled the lee quarter boat at the davits that the lower hook of the topping lift gave way, and she was smashed, breaking in her fall the arm of the topsail yard in the chains all to pieces. The wreck we were obliged to cut away entirely; and in fact such a quantity of water was on the deck at one time, causing the ship to labour so much, that I feared nothing less than the sacrifice of much of the weighty stores and provisions on deck to relieve her. The main deck too was flooded. Happily, however, at 8 o'clock the force of the gale was broke; and then only two of our squadron were in sight, far away astern.

21st

On the passage to the Whale Fish Isles but few occurrences of any interest were met with, more than seeing a dead whale (beluga borealis), the first ice, and the land which was sighted on the 21st of May. This land was so covered with snow that it was first supposed to be an iceberg, among the many we passed and were still passing, until a nearer approach the dark patches showed out, and all doubts were dispersed.

On the 24th of May it was seen perfectly distinguishable about Point Niakok. The wind was then light from N. E. by E. (against us), and when tacking off shore I got a cast of the lead in 42 fathoms on a soft muddy bottom.

On the 28th we crossed the Arctic Circle, and at 7 on the morning of the

29th got sight of the Whale Fish Islands. Ice was now around us in great quantities, floe pieces and bergs in every direction, and with the accompaniment of snow and chilly feelings we required nothing further to prove to us that we were entering the regions of cold weather. At 3 P.M. we got in, and anchored in a very snug and secure berth, with one anchor down and warps fast to the shore.

May 1852.

We were now visited by the Esquimaux, who were so anxiously watching Whale Fish Isles. us on coming in. A few Danes, resident traders, also honoured us with their presence. The settlement or station is on Kron Prins Island, and consists of only two miserable houses, besides the Esquimaux hovels, built of mud or turf. Many of these people were here, and behaved much better than any I have previously seen. The women were neat and clean about their dress and person, but the breeches do not improve. They all appear to their dress and person, but the breeches do not improve. They all appear to have profited by the example shewn them by the Danes, most of whom have Esquimaux wives.

There are three entrances to the anchorage. We came in by the eastern one, Anchorage. passing the N.E. point of Kron Prins with a good berth, to avoid the shoal patch there marked by Parry; stood well over to the eastern isle, along its southern shores, rounding its S.W. point near to, and anchoring close into the rocks in 94 fms. water, securing head and stern by warps to rings in the rocks on shore. The "Pioneer" anchored close inside of us.

This anchorage is situate in the channel lying nearly north and south between the two northern islands of the group, which channel is rather better than a mile in length and from one cable to one and a half in breadth, until you get to the north of a small isle (in the channel), when it opens out somewhat wider. This small island is called Boat Island, and lies directly in the channel, rather better than half way through from the southward, and the navigable passage which leads directly west of it is considerably narrowed, but it carries deep water through, with no hidden dangers, keeping its western shores aboard.

In the main channel, about one quarter of the way from the southern entrance, and nearly one third over from the western shore, is a flat sunken rock, the "Hecla's" rock of Parry, on which I got 12 feet at low water. In passing through the channel to the northward, keep close to the eastern or right shores until you get a little over quarter the distance through, or nearly half way to Boat Island, then steer for the western shores, to avoid the shoal water a short distance south of the isle, and run through the narrow part, inclining to the high steep cliffs. North of Boat Island you have plenty of water and room. The lead is a good pilot, recollecting that the "Hecla" rock is steep to, and We made the position of Boat Island but very the whole shores generally. little different from Parry.

Fine weather appears to have set in, for the day after we arrived was beauti- Weather. fully warm and pleasant, continuing throughout our stay of seven days, during which time a rapid thaw was going on, sending numerous torrents of water down over the rocks from the quickly melting snow, putting quite a different Rapid thawing. feature on the scene from what it was on our arrival; by this we were enabled

to fill up our water very soon.

Here we got all the gear for unshipping the rudder rove, and by way of Unship the rudder. giving the men a foretaste of what was before them it was unhung and got across the stern. We found the shoe or lower piece gone, which I can only account for by the ship lying on the ground, both at Deptford and Woolwich,

at low water; it was a very heavy job, and took all hands to accomplish it.

On the morning of the 5th of June we left this place, running through the Leave Whale Fish channel to the northward, and stood across for the island of Disco. At four Islands. in the afternoon we sighted the beacon on the outer or most western point of the harbour of Godhaven or Lievely, and by 11 o'clock that night we were all at anchor in the outer roads. The "Pioncer" in going in had fouled an iceberg, and lost her mizen mast.

The next day all went into the inner harbour, and we got on the northern Lievely. point of the narrow peninsula, and lay there a tide. As it fell the ship went over on her broadside; fortunately, however, the weather was fine, and no sea on, and we got off the next flood without any injury. Ran into the inner anchorage, with a steady W.S.W. breeze and snowing hard.

We stopped here four days, and got a survey of the snug harbour and outer anchorage. The rocks in the outer anchorage are rather in the way with a

June 1852.

working breeze. They are only covered at high water, and a break, with anything of a breeze, indicates there whereabout at that time, generally. They lie rather better than half way across from the southern shores, and are steep to on their southern side.

Anchorages.

The channel is to the south of them. The southern shores of the outer anchorage are also steep; but give the low point, on approaching and rounding it, a good berth. You may get snug anchorage in the harbour in from 7 fms. to 9 fms. water, completely land locked. Moor with hawsers to rings in the rocks. In the outer harbour we, the "North Star," anchored in 7 fms. water on a bank just to the westward of the rocks. The other ships lay in much deeper water; the "Intrepid" not more than quarter of a cable to the southward, in 14 fms.

Settlement

The settlement is on the south side of the inner harbour, with two or three very good houses (Danish), and the Esquimaux, too, are not bad; certainly far superior to any I have yet seen, and as a settler I have lived in worse. Two I went into were neat and clean, and arranged with some taste, and the women, —whether it was to do honour to our arrival,—were comfortably dressed, also neat and very clean.

Water.

Water can be got in abundance, but supplies of provisions can only be had from the Danes. How far that can be depended on I cannot say, especially for a large party. They are in a great measure themselves dependant on the annual ship from Europe.

Supplies

Whalers frequently visit this place, and then the Esquimaux all get a dance, and from the specimens we had on our quarter deck of their ability they certainly showed themselves no mean proficients; the ladies quite as well able to dance the polka as the common reel. Had it not been for the breeches, I could have imagined myself among a more civilized set. Singing, too, is

Whalers,

another accomplishment they have learned, and really perform very well.

We got here a supply of Esquimaux dogs, each of the large ships taking four, and at 9 o'clock on the morning of the 10th of June ran out of the harbour with a moderate breeze from the eastward. We worked to the eastward, Sir Edward Belcher intending to try the Waigate Strait; but in consequence of

Amusements

the heavy ice, and strong breeze blowing through it against us, we could not succeed, therefore bore up, and on the 19th June ran in for Uppernavik.

Leave Disco.

This place I cannot speak well of as an anchorage. It is the usual custom for whalers to make fast to the bergs that are generally found in the bay, when detained here any time. There were only two small pieces when we went in, and we were in doubt as to what would be done, when at 3 p.m. the "Assistance" made the signal not to anchor. At seven, however, Sir Edward Belcher did bring up within the largest piece of ice, and Captain Kellett soon after, with the "Resolute," made fast to the smaller piece. The "Pioneer" steam tender took a berth inside of him, fast to the same piece, and "Intrepid" and "North Star" stood off and on, anxiously waiting for some signal to direct us what to do; but as none was made I decided on running in, and pick up a berth some-

19th.

where, particularly as the weather was beginning to look very dirty.

Inffeulty in getting an Anchorage.

Standing in again, a boat was sent on with an ice anchor and hawser to fix on the large piece of ice, by which we might hold on by until I could see my way satisfactorily to take up a berth near the "Assistance." This, however, failed, for a heavy squall was on us as we got hold of the hawser, and it giving the ship so much way that we were obliged to slip and stand off again. Reaching out, the "Intrepid" passed us, and took up a berth in very deep water to the N.E. of the "Assistance." Standing in again, I preceded the ship, to sound, and satisfy myself as to the practicability of getting a berth, and the only one that I could see was available, with the knowledge I had of the place. After examining it, I returned on board, and made sail, passing outside the "Assistance," between her and the berg, and, rounding too close under her stern, came to with the small bower in 10 fms. water, and not finding the anchor hold, let go the best bower, and succeeded in bringing up with 46 fms. on small bower and 36 fms. on best bower. The wind was now blowing half a gale from S.S.W., top gallant masts were therefore housed, also crows-nest got down, and yards pointed to the wind; when, on looking over the stern, we saw to our dismay a heavy breat half a cable's length off, so we could not veer any more. Providentially, our ground tackle held on, notwithstanding the bad ground and indifferent shelter. Not so fortunate were some of our friends, for at 7.30 p.m. both the "Resolute"

Run in and enchor.

and "Pioneer" were adrift; the former with loss of jib-boom; the latter with

topmast.

Neither could regain their berth again, for the piece of ice was shattered, and no anchoring ground; both therefore made sail, and stood out to sea. At 10 the large piece of ice, to which our anchor and warp were fast, drove with the gale; a boat was sent to endeavour to recover them, but the ice broke up, turned over, and they were lost. At 1 the gale moderated, and at midnight was Gale moderates.

only a fresh breeze.

The next day was fine, and the "Resolute" and "Pioneer" ran in several Sunday oth. times, and showed themselves all-ataunto again. In the afternoon, at 50 minutes after 4, we got under weigh, the "Assistance" and "Intrepid" having gone out. We drew off the land with a light N.W. wind, and soon got into the dense fog which the other vessels were already obscured in, and sometimes we could hardly see the length of the ship. We could not say in what direction our consorts were, therefore hardly knew what course to pursue. to clear some islands, got a glimpse of the ice, very thick to the northward as far as we could see, and very soon after heard what we conjectured to be signal guns. They were replied to, and we bore away in the direction, in towards the land.

At 9.45 we got sight of the "Resolute," standing the same way, and soon after the rest of the squadron, apparently hove-to, close into the land. We joined them; when all made sail, and ran to the eastward amongst the Woman's Islands, to find a passage out to the northward. We were not successful; retraced our steps, and at 7.45 on Monday the 21st entered the stream-ice off Enter the ice. Uppernavik, Sanderson's Hope bearing N.E. by E. six or seven miles.

The weather still thick and foggy, with wind from E.S.E. At 4 P.M. it cleared; we passed Buchan Island, and at 8 Cape Shackelton bore north. To

the westward the ice appeared very thick, and to the northward the bergs driving about in an open sea.

On the 22d the weather was calm, and the steamers were brought into requisition. In the afternoon they lit the fires, and took us in tow in the following steamers towing. order:—The "Intrepid" and "Pioneer" lashed together, then "Assistance," "Resolute," and "North Star." There appeared to be a northerly set, for by the land we were advancing pretty fast, passing in quick succession the Sugar Loaf Island and other remarkable spots to the northward of it.

At 10.30 P.M. the three islands of Baffin were seen, and in a clear over the Baffin's island. land got a short view of the Devil's Thumb, the name given to a most remarkable feature in the land, and where the whale ships generally begin to battle with the ice. It was now thick and heavy, with no prospect of being able to stretch across for the west water yet. We held on our course northward, drawing up with the islands, when we met one of the usual accompaniments of these regions at this time of the year in the shape of a thick fog, and we were getting amongst much ice. At 2 A.M. cast off from the steamers, and set the fore and aft sails; when, at four in the morning, we had neared the islands so much that on the fog just lifting found we were much closer than was agreeable. We, Baffin's Isle. the "North Star," immediately laid the ships head to the S.W., and drove all clear into the stream-ice, getting no bottom with 40 fathoms of line. The "Assistance" and "Resolute" were so close that the former was only in 41 fathoms water, the latter 7 fathoms, and the steamers were obliged to tow them out of their precarious position. The wind now very light from N.E., with thick fog, and great quantities of ice about us; in fact, I think we may fairly say that we have entered the dreaded Melville Bay barrier. At noon, in a lift of the fog, we got the latitude 74° 7' N.

The steamers had us again in tow, and only cast off now, when we were any time detained by a nip, until the evening of the 30th June, when we got sight of the whole fleet of whalers (14 in number) lying inactive, detained by whalers seen.

Since we entered the ice, 23d, we have got pretty well acquainted with it, experiencing some of those occurrences which are ever attendant on such navigation, therefore were ready for anything we might encounter. The "Resolute" as yet has been the only sufferer, getting a very severe nip by the "Resolute" nipped sudden closing of the ice on the 26th, whereby her rudder was crushed. We were close astern of her at the time, lying under a point of ice which was a protection; and by dropping further to the south as the signal was made to dock,

June 1852.

21st

2 1d.

June 1852. No. 1. event.

we got savely into one before another move came on. This was the first serious event amongst us; however, the damage was soon made good; and it was also the first time we had used the saws. To most of us it was new work, and the "North Star," although the largest and heaviest ship, with the fewest hands, was the second in dock, "Pioneer" first. Unshipping the rudder takes up the most time, and fully occupies all hands; comparing it with that of the other ships, it is like a handspike alongside of a tooth-pick. In tracking also, we cannot compete with the others; our crew is too small, and to move her with the watch is entirely out of the question; it is work enough for all hands, consequently they can have no spell.

Chain cables were now not likely to be wanted, so they were unbent.

Wreck of "Regalia" whaler discovered.

Before reaching the whalers we had another specimen of the power of moving ice over wood and iron. On the 30th we fell in with a crushed ship, "Regalia," or at least the remains of one. The hull was under water, but the starboard bow was just showing, into which a large charge of powder was placed, which, on exploding, the ill-fated vessel was soon completely out of sight. Out of the remains of spars, &c. which had been fired (some smouldering when we reached them, remaining on the ice, and floating about,) we got some good picking of fire-wood; and on joining the other ships found her crew distributed amongst

Whilst employed about the wreck, the "Aberdeen" whale ship joined us, and the wind being very light she got the benefit of a tow by our steamer when we moved on.

July 1852.

On the morning of the 1st July the weather was fine, with a light breeze from E.N.E. No land could be seen, for it was very hazy in its direction. The whalers appeared to be making a move, which we followed by hauling out of our several docks, and shipping our rudders in readiness. It ended, however, in nothing more, the ice closing again, when we resumed our berths, and secured as usual.

Thus, until the 6th, we scarcely moved more than by the drift of the ice; and what that was no one could tell, for it has been so thick in the direction of land, with no observations until noon of the 5th. Latitude then 75° 15′ 30″,

longitude 61° 22′ W., and Melville Monument N. 53° 40′ E.

On the morning of the 6th there was a light air from N.W. 1 N., and the ice rather closing in than opening out. In the event of having to desert our ships, portions of provisions were got up and kept on deck, to be handy for getting into the boats in case of such a calamity; but God forbid that anything of the sort should happen; at any rate forewarned is forearmed, and we have seen

how powerful the foc is we have to contend with.

Shortly after 3 P.M. the ice opened out, and we could move on to where the whale ships were lying. The "Resolute" and "Pioneer" were leading, and making for the northern part or head of a bight, along the eastern side of which the fleet were docked. The "Intrepid" was next, and the "North Star," having held on to allow the senior officer ("Assistance") to pass, brought up the rear. Arriving at the head of this bight, there was not room for more than three vessels, so "Assistance," "Resolute," and "Pioneer" commenced docking there, whilst "Intrepid" and "North Star" were amongst the whalers; but before we could get to the place I had decided on for a dock there was a move amongst them, their crews pouring out like bees; hauling their ships out of dock, manning their tracking-lines, and crowding with all haste to the narrow lane of water which had opened out to the eastward of our position. To get to this water all were obliged to return a short way southerly, and pass us; therefore, getting Sir Edward Belcher's permission, I joined in the move, and became the fifth ship in the line. Now we felt the want of strength sadly to man the tracking-rope, for, there being no wind, our canvass was not available. However, the lane of water was very narrow, so that no one could well pass us; and the "North Star" being infinitely stronger than any of the whalers, they took care not to run foul of her, fully knowing that they would come second best off. They were, therefore, glad to get her out of the way, and as it could only be done by moving ahead, the ship astern of us, "Alexander," sent some of her numerous crew to our tracking-line.

On we went cheerily, and a most animating sight it was to see us threading our way through a narrow winding lane of water, only visible for any distance from the crows-nest. The high land of Cape Walker, and the remarkable peaks

Position. Preparations

A move

about it too were in sight, affording a relief to the monotony of the dazzling

whiteness of such a vast expanse of ice.

All this time the "Assistance," "Pioneer," and "Resolute" were detained by "Assistance," "Resoanip; for on getting to the head of the bight the ice closed home, and a tongue detained." outside would not allow them to get out again for some time, nor until much powder was expended, and the assistance of "Intrepid" called into requisition. Get free. They followed, but we were a long way ahead.

After a time three of the headmost ships hauled into a bight of the ice, and made fast, which induced us to think the lead was closed, therefore prepared to do the same; but the American whaler "M'Lellan," now leading, hauled more northerly (and made sail to a light N.E. wind) into a still narrower lane, when those ships that had made fast began moving again, but had lost their position, and we in the "North Star," by dashing close after the Yankee, became the second in the race.

This only lane did not lead us much further, having opened out gradually as we advanced, and in the course of an hour after turning into it contracted so much that the American was seen to shorten sail, and get his purchase to bear for heaving through, but it was rather more than he could manage, and all

astern of course were immediately stopped.

The "North Star's" bends being well down in the water, much broader than any of the ships astern, she made a block for all, until powder was had recourse to (so that all could close up), and it might possibly separate the crack. last, however, we could do no more; it would not open out; and we lost the chance at present of getting into a large pool of open water, not more than a quarter of a mile ahead, or to the N.E. It was rather after 11 P.M. when we stopped, and found ourselves in a small bight of the ice on the eastern side of the lane, through which we had come. The "M'Lellan" was a long cable's length to the north of us; and the "Alexander" (English whaler), who had slipped by us just at the last moment, rather more east, and not quite the same distance. The "Jane" of Boness was astern, and almost touching; then the Position of the whole "True Love," "Annie" brig, and a lot of others, all of a heap, not able to move ahead or astern. The "Assistance" and "Resolute," with their tenders, were next in order, having overtaken and passed some of the sternmost ships, now all brought up, and almost as helpless as ourselves.

The distance between the "Assistance" and "North Star" was about a quarter of a mile; and, I think, altogether, between the head and sternmost ship of the whole lot, there was a distance of a long three quarters of a mile.

The weather was now beautifully fine, with a light northerly air, and at midnight we were secured, and able to send every one to bed. I now consulted the master of the whale ship so close to us, on the practicability of docking; Difficulty in docking. he pronounced it impossible, saying that we would not find sufficient room to get the ice out (however much we might cut it up) to haul our ships in, so narrow was the channel in which we had been brought to so sudden a check. He thought, however, that there was nothing to be apprehended at present.

I now walked along the flow towards the "Assistance," to acquaint Sir. E. Belcher with our position, also the above opinion, and found them docking, as they had more room than the more northerly ships. Passing along the line again on my return, some of the whalers were making strenuous efforts to get some sort of dock; but how they were to manage it I hardly could see,

for five or six of them were huddled together like a flock of sheep.

Arriving alongside, I again sought the master of the "Jane," when, after a little conversation, we decided on working in concert, and, making an effort to get the two ships docked, therefore commenced, when, by using a pretty liberal supply of blasting powder, and much labour with the saw, we cleared out sufficient space to haul both vessels in by 6 h. 30 m. on the morning of the 7th,

in a place of comparative security.

All hands were again sent to bed, and I lay down myself, fully expecting to get at least four hours sleep. It was not to be though, for at 9 A.M. I was called with the unwelcome intelligence that the "M'Lellan," American whaler, was heavily ice moving, nipped by the ice, and her crew deserting her. The crew also of the second "M'Lellan" nipped. ship "Alexander," expecting a like occurrence, were also preparing by getting their boats well up on the sound ice, and their things in them. I was shortly on deck to look for myself, and was soon convinced how helpless the position of all was. The two northerly vessels were in a most precarious position, the ice

All stopped.

7th.

July 1852.

piling up about them, and throwing them into various positions, approaching each other in a manner that no human power could avoid their contact. The American was the westernmost ship, and heeling much to port, the "Alexander" a little within, or to the S.E., not appearing to drive so fast, but approaching us as well as each other, and I certainly felt very apprensive for our safety.

One of the mates of the American now came on board for help, and as I was about to send a party off, another messenger arrived, saying that they could do without; and before we could look round this last was succeeded by one more, to say it was of no use, the ship was bilged, and nothing now could be done. This was a clincher; however, the ice had stopped, and all were in hopes it

would remain quiet.

I sent off immediately to acquaint Sir E. Belcher with what had happened, and in the meantime commenced, together with the crew of the ship alongside, again to work on the ice, in an endeavour to get further in the floe to the eastward. It was heavy work; nevertheless, by eight o'clock that evening we had got so far in that we might fairly consider ourselves in safety.

Sir Edward had visited the American, and finding from the carpenters of the squadron that she could be sufficiently repaired to prosecute her voyage, they were forthwith ordered to commence; and by the aid of a few charges of powder the ice about her was rased, so that altogether by the afternoon she was upright, and again in a condition to go to work, much to the delight of her poor skipper.

Hopes were now entertained that the worst was over, and the wind in the afternoon come in from south and S.E. In the evening, and throughout the night, it was E.S.E., with every appearance towards morning of a change,

barometer falling too.

Early on the morning of the 8th the wind was fresh from S.E. with a dark and threatening looking sky, boding no good; and anxiety was depicted on many a countenance. There was indeed some cause for it, for at 4 the ice was again on the move, closing in on all very fast, and the poor American was once more to be the sufferer; this time past all recovery. She was nipped on the broadside, directly in the old place; and the water was soon pouring into her in a steady stream. She was also approaching fast towards us, and we could do nothing to prevent it, or get out of the way. At last she drove on to the "Alexander," and was brought up by her bowsprit holding fast under his forestay. Here for a short time she stopped, or rather the ice did, and all was still, but only for a very short period.

The wreck, as we may now fairly call her, by the next move in the ice, twisted the "Alexander" round, her head from being N.N.W. to S.W., and both surged to the S.E., when the "M'Lellan," by cutting his own forestay, carrying the others jibboom, and straining his bowsprit, shook him clear.

The Englishman, in payment, I suppose, for the damage he had done, shouted out, "Ah! you have got a very good windlass, which will suit me well, and as ours is a bad one I shall take it." So you may imagine what all were looking for, in spite of there being quite as much chance of any one being placed in the same predicament.

The "M'Lellan" was now lying with her head about N.N.E., the "Alexander" S.W., and both driving towards us. We were lying in dock with our head about west; so there was great probability of having both of them on board, when, fortunately the ice again stopped, but as the wind was freshening no one expected it to be at rest long.

In the meantime I made every preparation that was possible; the boats were lowered down, and hauled well in on the ice, royal and top-gallant yards sent down, and masts housed, and if the American should clear us, it would only be by a close shave across our bows; the jibboom was therefore got in on deck. The "Alexander," if she drove any more, would take us amidships, which we could not avoid. However, I was in hopes she would not, as what little she did move, after Jonathan shook her clear, was rather broadside on and to the eastward. In the event of any pressure from forward or to the westward, the ice astern was blown up, so that the resistance might be less.

I can fairly say that I have never been placed in such a helpless position before. Here man's efforts are of little avail; only one power can help us, and that help was not wanting. With the next move of the ice, the American came on us, but, most providentially, took the strongest part of the ship. It was

ice stationary.

Further cutting.

American repaired.

Lee moving again

"M Lollau" a wreek.

7.30. A.M. when her stern came in contact with our starboard bow, and on her "M'Lellan" drives head canting a little more to the eastward our cathead jammed into her quarter into us. (close abaft the mizen chains), and was broken close off, heeling us well over to port, and pressing heavily on the ship alongside. Fortunately again for her, there was a cessation in the run of ice, or I verily believe we should have crushed through the unfortunate "Jane" (whaler), stowed as our hold was, forming one solid mass, with the weight of another ship, fully as large as ourselves. Our poor dock mate would indeed have fared badly, with his empty hold.

Seizing this opportunity of quiet, I went to the "Assistance," to report occurrences. Sir E. Belcher returned with me, and stepping across to the quarter deck of the wreck from our forecastle, he suggested our getting the starboard bower chain out, pass it (outside) across the American's stern, along the side, and in on his port gangway, and make it fast round his main mast, then heave Precautions. We had scarcely secured it when another move came on, but the wreck was so effectually held that she could do no further injury. A few feet more, and our bowsprit would have gone, the "Jane" then would probably have been the sufferer, and that most seriously.

The American captain was in great distress, and to add to which his ship was crowded with numbers from the other whalers, by no means scrupulous in appropriating to themselves anything which took their fancy. It was however Wreck handed over soon put a stop to, for the master finally gave up the wreck to us, when by Sir E. Belcher's orders she was speedily cleared of all intruders, the pennant hoisted, and sentries posted to keep every one out.

Working parties now from each ship of the squadron were sent on board, and commenced clearing the holds, and transferring all provisions, stores, &c. to our decks for a survey, previous to distribution of all such as we took.

Throughout the remainder of the day the ice occasionally moved, and although it set close home it did the most northern ships no injury. Not so with some of the others, for many of them suffered scriously in the middle group. Their crews were preparing for the worst, by cutting up the ice, geing their boats, chests, bedding, &c. well in on the ice, also provisions. It was a bustling scene, although a melancholy one, and one for much reflection, to think that some if not all of these productions of man's industry might in a moment be a heap of wreck and ruin.

Until the morning of the 12th we had no move in the ice, although the weather weather has been frequently threatening. The wind was then E.S.E. light, but increased at noon, and although there was no perceptible movement in the ice, yet the wreck was evidently bearing her weight more heavily on us, from our increased heel to port. It hangs on us just like an incubus; but it was most fortunate for all the others that we were in a position to receive the shock, and so effectually check it. Had it been otherwise, many of them would have been broken up by this time; not another ship in the lot present would have stood, as the "North Star" has; she has well proved her strength, and the whalers seem to appreciate it, for I have heard them exclaim, on looking at her, if I may so speak, "keeping her shoulder to the wheel so resolutely," "Here is a ship that will see us all down!"

In the event of the ice moving with this increasing wind, I had it cut up in Southerly ships small pieces astern where it was heaviest, and in the afternoon the wind came slightly hipped. from S.E. b. S., blowing in heavy squalls, causing an increase of pressure; and learning that the southerly ships, together with "Assistance," "Resolute," and their tenders, had had a slight nip, I began to get very uneasy, knowing we could get no assistance from them, if required. In the evening the weather became more threatening, and I requested and got permission to cut away the masts of cut away masts and and scuttle the wreck, for it was the only way I saw of getting her clear of us scuttle wieck before the ice broke up, when it might be attended with serious consequences.

After getting the lower yards down, and scuttling her well down on the port run, the masts were sent over the side, when in a very short time, from the water pouring in so fast, with that already in her, she settled down very much, thus at once relieving the ship of great pressure.

On the morning of the 13th the wreck was evidently in her last throes. At two she gave a heavy roll to starboard, and pressed us astern, then surged a head, and sank well down, entirely clear of our hull; when the old ship sprung up from her leaning position relieved, and rattling her rigging, as if she sensibly felt it. At all events it was a great relief to us, and in the course of the day

13th.

IV.

July 1832

14th

Position.

White Bear

she sank further down in the water, her plank sheer just showing above the ice.

Nothing now was to be done but get all a-taunto again, and quietly watch the ice for an opportunity to move. We had all got a pretty good share of wood out of the wreck, and amongst other things was her lower mast, cut into lengths, and stowed on our decks wherever we could find space; rather a difficult job, for every place was now so full that we could barely find room to work the purchases for shipping and unshipping the rudder.

Our latitude on the 14th was 75° 23' N. and longitude 61° 39' 35" W. Very little difference in our position since the 10th, the high land about Cape Walker

Fog, rain, and snow all took their turn in visiting us, making everything cold and uncomfortable, and all were getting heartily tired of the detention, the whalers in particular, who were quite in despair of making anything of a decent cargo this year. The tedium of such inactivity was sometimes cheered by the appearance of a white bear, and by one in particular, who walked close up to the ships before he was discovered, and what was more, he got away from the numerous sportsmen who sallied forth to capture him.

On the 16th our latidude was 75° 9' and longitude 61° 23' W., showing a drift to the S.E., but yet no hopes of getting on. The land about Cape Walker

and Melville Monument plainly visible.

On the 18th we were driving to the N.W. with the pack, evincing a hope of soon getting out of durance. The latitude at noon 75° 15′ N.

20th.

The 20th was beautifully fine weather, and very warm too, the ice also opening out in all directions. In the course of the afternoon our squadrons were once more assembled close together, all ready for a further move to get northerly. The whalers had evidently made up their minds to go south and cross, giving up all idea of getting to the west waters by a northerly route in any reasonable time for fishing in Ponds Bay. It will be, for us, parting with the last links of Old England for a time; but most of them would be very glad of it, for they have found that the man-of-war would not let them do as they thought proper, in spite of their Greenland law. Our letters were therefore closed up, and put on board the "True Love" (Parker), that we might have nothing to detain us at the very first movement of opening out. Our latitude at noon was us at the very first movement of opening out. 75° 18′ 28″ N. longitude 61° 19′ 29″ W.

Letters for England.

21-t.

Wednesday 21st, latitude at noon 75° 15' N., longitude 61° 19' W., a drift to the southward; however the ice was opening out, and in the forenoon there was a move amongst the whalers. At 2 P.M. the "Assistance" made the signal, to close up, and our squadron could move on in a lane of water to the N.W. All the other ships were now under sail, going southerly, except one, the "Alexander;" and learning his intention on closing to go north, Sir Edward Belcher gave him the benefit of our steam, and he accompanied us all through Melville Bay. Great service he rendered us in the "North Star," for his crew being so much more numerous than ours, together we could get on very well in the tracking, when the two other ships with their tenders were away from us.

"Assistance" and "Pioneer" part company.

The "Assistance" and "Pioneer" went ahead of us the first day, and were never within speaking distance, except by signal on the 24th and 25th, or in sight after, until they came into the floe edge in Erebus and Terror Bay. Beechey Island.

The "Intrepid" therefore had at times three ships towing, and did her work well, when after numerous stoppeges by nips &c., which we would endeavour to open by powder and saws, and having received sundry scratches from each other, we once more got into open water on Sunday the 1st of August, a short way S.E. of Cape York, the N.W. extreme of Melville Bay. At noon our latitude was 75° 7′ N., Cape York bearing N. 85° W., distant

Seeing Esquimaux in the Bay S.E. of the point, we all ran into the floe edge, and held on for a short time while communicating, and found Sir E. Belcher had been here the day before.

Here for the first time we saw the red snow, but could not perceive that the colour was quite so bright as I have seen in a representation. Perhaps under other circumstances, a different light, for instance, or colouring matter stronger, the shades may show out more vividly. The Esquimaux too that we saw,—

Open water again. 1st August.

Red snow.

few certainly,—fall very short of what I have expected from the description. Esquimanx Those I have seen on the whole seaboard of Northern America are immea-

surably superior.

We sailed out of the bay in the afternoon, and stood along the coast to the north, watching for an opening to push through the ice for the west water. It was however too thick and heavy yet; and with "Resolute," "Intrepid" and whaler held on to the northward. Our last letters were sent on board the "Alexander" this evening.

The next morning a fog came on with a light wind from E. N.E., which at 6 began gradually to increase, and the mist would open into long lanes of clear space, allowing us to see obstructions to seaward. At 8 Cape Dudley Diggs bore N. 48° 40′ W., and Ragged Island N. 54° W. We were still running along the land with a favourable breeze, but no prospect yet of rounding the middle ice. At noon it was decidedly not so close, and the "Alexander" parts was gradually edging away towards it, when at 2 P.M. we lost sight of her company.

altogether.

At 3 the "Resolute" led off the land, all following; and until 50 minutes after 7 P.M. we were threading our way to the westward through a loose pack of heavy floc pieces, some of which we could not avoid, consequently received at times some heavy thumps. The fog too was so thick that we occasionally lost sight of our consorts, and both sailing better than the "North Star," so much off the wind, that they frequently had to shorten sail for us to close up. However, we were now in a clear open sea, with a fair prospect of soon getting into Lancaster Sound. At 6. 45. P.M. the Greenland coast was fading Lose sight of Greenfrom our view entirely, in the thick mist Rugged Island bearing S. 50 E., and land. the southern part of Wolstenholme Island N. 15° W. At 8 P.M. it was snowing thick and heavy.

What a good opportunity now offered for visiting Smith's and Jones' Sounds, for we were crossing the bay in a clear sea, with the exception of a few small berg pieces seen now and then; and until we got into Lancaster sound, on the Lancaster Sound. morning of the 4th little or none was met. How soon a steamer might perform

Where we saw the next ice in any quantity was between Cape Warrender Loose stream of ice. and the small islands off Beatrice Point, but nothing or not so far off shore to impede the navigation. It was all loose too, and would soon disperse. wind at the time was west, with every appearance of its increasing. The land

was thickly covered with snow, and several immense glaciers was seen.

At noon our latitude was 74° 41′ N., with Hope's Monument bearing N. 35° rosition.

40′ W., and Cape Osborne S. 80° W. The wind was now blowing strong from the westward, obliging us to reduce our canvass; but it was a point of sailing where the old man-of-war showed her superiority over the other ships. was not too much wind for her under such a reduction of spars and canvass as she has suffered by her jury rig. And neither is this the first time on a wind and a good breeze that it has been shown, that she can spare any one of the other ships much canvass. Off the wind, and without the breeze is very strong, they beat her; but who can wonder? such a heavy draught, 17ft. 10in., and little propelling power.

This day we had been several times obliged to shorten sail, run to leeward and back again to our consorts, when on passing the last time under the lee of the "Resolute," Captain Kellett hailed, and desired me to make the best of my way to Beechey Island, to meet the senior officer. We immediately brought ordered to proceed. the ship to the wind, and made all sail, and were soon far ahead again in the execution of our orders.

4th.

Our progress was slow towards Beechey Island, for we had a continued slow progress. succession of light variable winds, at which time the "Resolute" and "Intrepid" came up, and once the former vessel was nearly within hailing distance. This was on the morning of the 7th, when a light breeze springing up from Part company with S.W. we left them astern again.

We were never any very great distance off the land, therefore had a very good view of it; but it has been so well described by former voyagers that I shall not attempt it. Like them, too, our compasses were very sluggish, and observations not always to be had. In latitude 74° 24' N., with Cape Hurd bearing N. 73° 32′ W., I made 118 W. variation.

August 1852.

Croker Bay shut up.

We were sufficiently close into Croker Bay to make out the continuation of land all round; so no hopes of a passage to the north, if any was ever thought of, will be found there.

of, will be found there.

This appears to me to be a very open season, for the small quantities of ice we have seen would hardly lead one to suppose that we were sailing in so high a latitude. Judging from these circumstances, and the northern shores of this strait being so free of ice, and approachable, all large cachés ought to be made there.

Northern shores, Lancaster Sound best for Deplits. What the southern shores may be in that particular remains yet to be proved, for all our large depôts are there; for instance, Port Leopold and Admiralty Inlet. Those shores we have only yet had a glimpse of; but the prevailing northerly winds would be likely to send all the ice there, and keep it so to a very late period of the season. In fact such has been the experience of former voyagers.

On the morning of the 9th we were off Cape Ricketts, which bore N. 74° W., with the usual accompaniment of a light wind; but most anxiously hoping for a strong breeze (we cared not from what quarter), to waft us on to our desired haven. At S o'clock it came fresh and fiery from the north, which enabled us to make a close and rapid course along the land. At 9 we opened out Beechey Island, and at noon tacked, and stood in for Erebus and Terror Bay. As we closed the land, saw the ice extending in an unbroken line from Point Riley to the island; the ship therefore at a convenient distance was hove to, and I pulled in, to sound, and look out for a good berth. I landed a little to the castward of Point Riley, and on ascending the steep bank (a partial ravine) found at the top a pile of stones, with a pole standing in the centre. On the pole was lashed a tin cylinder, which I opened, and found it contained a paper left by one of Captain Austin's expedition in search of Sir J. Franklin. It was I think in rather an out-of-the-way position, and where I never should have thought of looking for a cairn. It was purely chance that led me to it. I kept

On Point Riley there were two other cairns, one a cask, which had been well rummaged before, for the stones used in its erection were widely scattered; the other a long pole blown out of a pile of stones, also lying loose and scattered. Nearly at the top of this pole was one of Edward's potato tins sadly battered.

the tin, &c., to give Sir E. Belcher on his arrival, for it was now very evident

he was not where we had expected to find him.

I could not find any document, therefore pulled along the edge of the floe for Beechey Island; when, after getting a few casts of the lead, made a signal for the ship to come on, and at 3 p.m. she made fast and secured to the ice. In the evening I walked over the floe, and landed on Beechey Island, thinking it possible that the "Assistance" and her tender might have been here, and finding the season so very open, Sir Edward had pushed on, after leaving a document for our guidance; however I searched in vain, therefore could only conclude that he was behind somewhere.

From the summit and western part of the island I had a good view up the Wellington Channel, and as far as the eye could reach was open water. To the S.W. and about Cape Hotham the ice appeared still heavy. Returning, I visited the cairn on the low ridge of the island facing Union Bay (which was full of ice), and found the bottle in which the papers had been put lying on the ground; consequently I took it on board, for the senior officer's inspection when he arrived. The next place I came on was the graves; sad and simple memorials of British energy and perseverance. Where is the part of the world you will not find similar? Arriving on board I found the master had nearly made the side cuts of a dock, and was working hard to get in.

At 10.30. P.M. the "Resolute" was seen coming, in tow of her tender the "Intrepid." The wind light from N.N.E. with a clear sky.

At 2 o'clock on the morning of the 10th our dock was finished, so we hauled in and secured; about the same time the "Resolute" made fast to the floe, and at 10 A.M. hauled up alongside of us, to take on board the remainder of her provisions. Previous to this, Captain Kellett, not finding the "Assistance" here, sent his tender, the "Intrepid," out to look for her, touching at Port Leopold, and from thence along the coast to the eastward.

The weather still very fine, with a light wind from E. by N. After breakfast, we commenced getting provisions up, and transhipping them to the "Resolute;"

Sight Beechey Island.

Caire found.

Point Riley.

Make fast to the floe edge.

Wellington Channel

Cairns and graves.

"Resolute" in sight.

10th. Raul into dock.

7 Ith.



F+ Pitzjames Baillie Hamilton Id Sutherlands Ray P'Eden PI Philips Issistance and Puneer P Manning Off then point M Bellot lost his life A tracing of the Court line of Wellengton Channel Shewing Communior Pullers track of journey to Assistance in October 1033 ape Grennel H. Halle Commenter HMS Worth Star · Sowedin عامل الميان المالك المحالدي توسرا when, on the morning of the 11th, she had got her quantity out. At 4.30 p.m. August 1852 the "Assistance" was seen coming in, towed by the "Intrepid," and at 7 she "Assistance" and made fast to the floe astern of us, and the steamer came alongside for her "Intrepid" arrive provisions, which she had completed by the next morning.

When the "Assistance" made fast to the floe, I went on board, to report my

proceedings to Sir Edward Belcher, and handed to him all the documents I had found at the cairns. From him I learned that he had sent his tender, the "Pioneer," to Admiralty Inlet, and, if possible, to bring off some of the coals deposited there by Mr. Parker, or the "North Star," when out before.

At 11 A.M. on the morning of the 12th the "Assistance" hauled alongside, "Assistance" hauls and began taking in her provisions. The "Intrepid's" crew employed getting alongside to provision.

patent fuel up.

Whilst we were getting the provisions transferred, Sir Edward and Captain Kellett were with a large party searching the island for any traces of the lost ones, but returned in the evening without any success.

Unsuccessful search.

From this time, morning of the 12th, we were all steadily employed all day, and watch and watch by night, completing the "Assistance's" supplies, also of her tender "Pioneer," which vessel arrived on the morning of the 13th, having been unsuccessful in the errand on which she was despatched, in consequence of the heavy ice.*

Continuation of Commander Pullen's Journal, Her Majesty's Discovery Ship "North Star."—From March to December 1853.

In the early part of March we had very severe weather; cold too, the thermometer falling much below 40-; but as I had intended starting on the 10th, everything was ready; a heavy gale, however, detained us, and it was not until well on in the month that I could leave. Mr. M'Cormick's journal of proceedings in Baring Bay, last September, I only got on the 4th of the month, and a request to forward it, together with an enclosure, to Sir Edward Belcher, proposing further search in a different direction and with increased means.

My opinion on this proposition I gave in my letter of proceedings, dated 21st March 1853, considering it inadmissible; also that Mr. M'Cormick's services were no longer required; in fact I had decided on not giving him any

party for further search, without I received orders from Sir Edward.

During this detention gravelling the dock was therefore carried on, and was good practice for the men about to travel.

On the 7th another of our dogs died.

On the night of the 12th, it was only by the interposition of a merciful Pro-Narrow escape of vidence that we were spared the dreadful calamity of losing the two medical Surgeon, and Tonis. officers. In the morning Mr. McCormick, surgeon, had told me that he should Assistant Surgeon. not probably be back by the dinner hour (2 o'clock), as he had seen either ptarmigan or tracks of them, and, wishing to get some for specimens, would follow them up. Imagining his experience sufficient in any emergency, and that his judgment would prompt him to turn back directly for the ship if any symptoms of change were visible, and the weather being fine altogether, I had no objection. The thermometer at the time he left was 32 -. At 10 o'clock I was at the head of the bay with the master, when, observing the fog gathering up from the southward, with a dampness in the atmosphere, remarked that a change was about to take place in the weather, and directing a telescope towards Caswall's Tower saw Mr. M'Cormick and Toms walking in that direction, accompanied by two young dogs. I then learnt that the latter officer had got permission to go to the eastern shores of the bay, which was not out of signal distance.

At 6 P.M. the wind was still light from S.E., with misty weather, and the No signs of medical thermometer had got up to 21-; when at 7 it was so thick, and no signs of officers.

March 1853.

5 B 3

For continuation of this part of Commander Pullen's Journal (viz., from 14th August 1852 to the end of February 1853,) see Parliamentary Papers presented to both Houses of Parliament, 1854, p. 103.

March 1853.

Party sent off.

Signals

Mr Alston returns unsaccessful.

Second party return with the doctors.

Arrangements for leaving for Point Phillips.

either officers or dogs, I began to get seriously uneasy. Muskets were then fired and gong sounded occasionally. At 8 o'clock a rocket was sent up, and as we could see from the ship the high land along the northern shores of the bay, I felt a little relieved (for it was sufficient to guide any person to a desired spot, with his faculties about him); but when I arrived without either of them appearing, and thermometer falling again, now at 25-, I ordered a party out immediately, consisting of Mr. Alston, mate, Mr. Shellebear, second master, and five men, with sledge, furnished with buffalo robes, means of getting a fire. and a warm drink of chocolate, taking the precaution of seeing all well clad underneath their skin dresses.

Rockets, maroons, and the gong were now kept going every half hour

throughout the night.

After midnight it fell calm and cleared, but at daylight of the 13th no signs of either searchers or searched for. Another sledge was despatched with seven men, and tent, fully equipped, &c. for all contingencies. Before they had got out of hail, Mr. Alston and his party hove in sight, and all most anxiously watched their meeting, in hopes both would return; but alas, no! and my heart fairly sank within me, for I could now only conclude that some accident had

happened, and we should hardly see both if one alive.

When Mr. Alston arrived, he reported that he had at first wandered in the fog, when, eventually picking themselves up near the northern land, had followed it along to the eastward until they came to the beach of the low and level plain between the high land leading towards Caswall's Tower. As the fog had not cleared, and much snow was drifting, they stopped, erected a snow wall, under the lee of which, by constant moving about, they with difficulty kept themselves tolerably warm until daylight. This was rather discouraging, for if those so well clad had felt the cold, the two away, with barely more than their ordinary daily clothing, I hardly expected could have safely got through the night; in fact, I do not believe Mr. M'Cormick had more extra clothing on than a comforter round his neck. Mr. Alston I desired to hold himself in readiness to go off again at 8 o'clock with another party in preparation; but happily the second one came back with the lost ones, and I was relieved from the anxiety of a night such as I hope never to go through again.

The look of these officers was enough to convince any one of what they had suffered, and light as Mr. M'Cormick made of it, he could not hide that it had He stated that the uneasiness and trouble it would give was the cause of his auxiety; for having dug down into the snow with knives, and covered themselves over with the loose stuff, he considered they were safe. He said, too, that he had seen our rockets, and knew his position from a glimpse he caught of the pole star. Then why not come on?

On the 17th the weather began to settle, and bid fair to continue fine; every preparation was therefore made for starting the first opportunity, having pretty nearly completed the outline of the bay, to show the position of the ice and "Mary," yacht, which will more fully illustrate the impractibility of doing what the surgeon has proposed. Putting aside altogether the position in which the ship is placed, there is sufficient evidence to show that the plan has not been well considered. She will at all events require every portion of strength we can muster to get her afloat again, for the ice has formed so completely about her and under her that there can be little doubt of her being raised off the Time, however, will shew us that when we begin to work. I do not expect to be able to do anything until May; at least, as far as cutting ice goes.

On the 19th everything was ready, and arrangements made for sending off the second party, together with what was to be done for the release of the ship,

I therefore determined on leaving on Monday the 21st.

The temperature for the month of March. Maximum 19.7+. Minimum 46.5-. Mean 13.28-.

FIRST JOURNEY TO CAPE BEECHER, &c.

On Monday the 21st of March, at 4 P.M., a party of twelve men and Mr. Alston 21st March 1853. (mate) were ready, with equipment and provisions, to start on the projected journey to Point Phillips and Cape Beecher (Wellington Channel), the two extreme places of rendezvous named in Sir Edward Belcher's orders to me, when, after asking from a merciful God a blessing on our endeavours, and protection in the many perils, we proceeded.

The strength of the party was fourteen, including myself, two sledges, and Strength of party. five dogs, all remaining of the ten we mustered after the "Prince Albert" left, the others having died during the winter. Each person was victualled for thirty days, and the team being yoked to the first (heaviest) sledge and six men, Leave the ship. leaving six for No. 2., our start was a very fair one, all in good spirits, and no

doubt of favourable results.

Half way across Union Bay was the termination of the first stage; and it First stage. being so close to the ship that, after seeing the tents pitched, and evening meal

in preparation, I returned on board for the night.

Having previously given reasons for commencing travelling so early, and the Opinions, plans. &c. plans to be pursued, I have little further to say now, more than that of feeling a difficulty from the ship's position of detaching so many parties to be simultaneously at the several places appointed. My visiting the extremes, and depositing all necessary documents, will be a great object gained; and although I cannot make certain of getting to the furthest point, Cape Beecher, still I think it will be a better time for crossing from Cornwallis Island to the northern shores by the islands, or, on the contrary, the northern shores to Cornwallis, as the case may be, (for one party must do all the work,) than at a later period, for Captain Penny found open water about the islands early in May.

Mr. Shellabear I intend should leave on the 20th of April, and my return, I trust, will not be beyond that time. He will visit Point Phillips only, leaving Cape Beecher for a future time when it can be performed by boat, unless he should find nothing at the former place, and Captain Penny's boat near to open water, so to enable him to launch her into it. That, however, I hardly think will be the case at so early a period. Mr. Goodsir was travelling along the coast long after the ice about the islands was open. Perhaps from its having been so mild a winter the ice may be sooner out of Barrow's Straits, and

Wellington Channel again well open.

Mr. M'Cormick, the surgeon, having finished with Baring Bay, and given up Mr. M'Cormick. all idea of anything further to be done in its vicinity, all exploration on his part is at end. My opinion on his new proposition has already been given; and the more I reflect on what Commander Inglefield has done, with a tracing of his work before me, I can only say there appears to be nothing in that direction to be accomplished. The chances are also against having such a good season,

and a certainty of not having steam power.

On Tuesday morning, after receiving from the master the weights on each sledge, and handing to him orders for his guidance during my absence, I left the ship; and on arriving at the tents found all prepared, with sails set to a Weather, b. c. light breeze from S.E., so we moved on to Cape Spencer, inclining to the Therm. 14. + to 10. westward, where the ice appeared better for travelling than near shore. About 10 p.m. noon, and having been for some time getting over hummocky ice, our sledge Sledge breaks down. broke down. Fortunately the progress had been so slow that we were not far from the ship. I therefore sent Mr. Alston back, and in the space of about Get another sledge four hours he rejoined, and we pushed on again. The bad travelling still from ship. continued, and no prospect of getting better or further progress to-day, was short, barely reaching to abreast of Cape Spencer, a distance of not more than four miles from the ship.

On looking over the account of weights, I found that on the first sledge there was 1,532 lbs; on the second 1,422 lbs. This included everything. course provisions for dogs was a large item, but in that we were short nine days, trusting that we might at least kill one bear to make up for the deficiency. We could dispense with nothing; and allowing 300 pounds for the dogs, there remained 2053 lbs for each of the six men to drag on No. 1. sledge. The second sledge had a larger share, 237 lbs. for each of the six, yet they kept pace with us, Mr. Alston using the belt frequently, thus reducing their labour. The

22d.

5 B 4

March 1853.

dogs in such travelling were of but little use. The constant weights were

23d.

Man sick.

Recovers.

Proceed. Therm. 8 a.m. 8-. Noon 6+. Bad trawelling.

534 and 552 lbs.

When we stopped this evening, one of the runners of No. 1. sledge was found sprung, the carpenter was therefore sent for from the ship, and joining us the next morning soon remedied the defect. Even then I thought our beginning was to be more unfortunate, for before breakfast one of the men, a marine, was taken so ill with pain in his stomach, that I feared to take him on. A substitute was sent for, but before he could arrive the sick man had so far recovered, after a good drenching with warm cocoa, and a little stimulant in the shape of spirits of wine (for the rum was not just at hand), and pleading to go on, that I would not wait longer, and sent in by the carpenter returning the intelligence.

Mr. Alston I had sent on in advance with directions to make for the opposite shores, Cornwallis Island, as I saw no hope of getting northward along the land on the eastern side; when, after a hard and laborious forenoon, and having partially to unload the sledge twice, I managed to get up with him, waiting on a small smooth floe piece, where all were glad to get a rest. While the people were taking the lunch, I got a good look round from the highest piece of ice I could find; and whichever way I turned as far as eye could reach was the same unvarying prospect of heavy hummocky ice. In truth I was beginning to doubt the feasibility of going on; but considering the urgency of the case, and every appearance of the fine weather continuing, I determined on not giving up until every particle of sledge was useless, and, however slow the progress might be, keep Mr. Alston and two men ahead to clear the route, whilst I took on one sledge at a time with the remainder of the party. We accordingly commenced, and by dint of perseverance managed at 4.30 to get one sledge a distance of about 2½ miles off the land, and certainly not more than six from the ship. After a little rest, the second was brought on, but it was not until 6 o'clock that both were together, when all hands were so tired that supper was no sooner swallowed than every man was into his blanket bag to recruit for the next day; for although the last thousand feet had somewhat improved, much heavy work was before us yet. I never had such travelling in all my life; and if any one had asked me, after looking at the route, whether it was possible to be accomplished, I should have said no.

24th.

29th. 8 a.m. Ther. 64 8 p.m. 16-. Calm.

Hazy travelling.

Sledge breaks.

Lucamp.

All day the weather was thick and foggy, except for a short time in the evening, just lifting to show us the land; and although the course had been a very winding one, we had been able to move together, and soon got on what we might consider fair ground for travelling, only occasionally passing over heavy hummocky stuff, which was apparently lying in belts, more or less in width, as I conclude either current or wind had acted on it. From the view of the land, we appeared to be about five miles in a N.W. direction, although it is very certain that we had gone quite as much again in order to keep on the good floes. Prospects were however beginning to brighten; and from this up to the 29th at noon our road and rate of travelling had been pretty fair, and considering that we were not more than three miles from Cape de Haven, although much heavy ice between us and it, I hoped to get into it that night, and make a deposit of part of our loads, so that we might get on more advantageously. Such, however, was not to be the case, for the ice was indeed worse than it looked in its heavy continuous hummocky masses, particularly along the shore, so that it seemed impossible to surmount it, and no other road was open. After hard labour, and having to clear a road, we managed to get one sledge within half a mile of the shore, from which spot, seeing about one hundred feet further on, and close outside the heavy grounded masses, a space whereon both could advance together, to attain which I was cheering the men on, when the runner of the sledge broke in two places, and at the very moment we were clearing the worst part. This was indeed unfortunate, but there was no help for it; when, after bringing on the other sledge, we encamped on a very rubbley and uncomfortable situation.

On looking at the broken conveyance, I saw that the wood work was rather rotten, the lower runners too slight, and the mortice holes for the stancheons, instead of being right through, ought only to be half way. It gave me much cause for anxiety, and consideration how I was to carry out my further arrangements, for this mishap had in a great measure disarranged them.

The next morning early it was very fine, but soon clouded over, yet the

thermometer rose, and kept up throughout the day, with no wind.

After having the sound sledge lightened, I proceeded with all but two men for the land, which after a little difficulty was reached; and leaving Mr. Alston to bring on the rest of the equipment, I went on to explore for our further advance; and as I was returning he came up to me with the intelligence that our remaining sledge was broken, and before all our gear had been brought up. Other sledge breaks. Carrying was now had recourse to, so that it was late in the day before we got all our things together again.

March 1853.

These accidents rendered me almost powerless, either for proceeding or Plans. returning; and having no spare runners or tools to make good our defects, even were it possible, it became a matter of anxious consideration as to how I should get on, for going back was very much against my inclination, particularly as the glimpse I got of the ice in advance from the point I had been at was more favourable for journeying on. The wrecks were therefore submitted to a careful survey; and finding one runner of each sledge unbroken, although shaky and of different lengths, I resolved on proceeding with them, hoping for a better road (a worse than that already travelled we could hardly find), and trusting that with very great care we might yet accomplish our purpose successfully. But to take on all hands was impossible; to send them back equally so, for Ther. sam. 1there was nothing to carry their equipage on, although it might be possible to Noon 3+.8 p.m. 2make something of the broken remains; so I determined on leaving four here with the dogs, to await my return, proceeding with Mr. Alston and the remaining eight, and taking only fifteen days provisions, confidently hoping from the lightness of the load to reach Cape Beecher and get back again within the contemplated time; if not, short allowance could only be for a day or two. Visiting the boat in Abandon Bay, I gave up under these circumstances.

From the highest point at the back of what I take to be Cape Rescue, got a good view of the prospect every way, also bearings of Capes Spencer and Bowden, both thrown up by refraction. These bearings place this point not Latitude 75° 16' E. only to the southward but eastward of what the chart shows by nearly eight miles; but I can hardly fancy it is so far out, yet I consider the distance I have come much less than the chart gives. Longitude I had no means of ascertaining, further than by the bearings, for the chronometer stopped on the night of the 25th, and to cold alone could I attribute it. The land back of Cape Rescue, measured by aneroid barometer, I made 342 feet above the ice.

On the morning of the 31st it blew strong from N.W., with heavy snowdrift, so that was impossible to go on. The thermometer stood at zero. William Blowing hard. Therm. 8 a.m. - 0. Harvey, boatswain's mate, was the man I intended leaving in charge; therefore Noon 4+. gave him directions to look out on the eastern shores, in the event of our not being able to return by the same route. A smoke ball was to be the signal, Arrangements which if he saw after fifteen days he was to make the best of his way to the ship, leaving here encaché the two gutta percha cases of bread, besides all other stores he did not require, taking only just sufficient to carry him to Beechey Island. Six days I considered would be ample, and the dogs would be well able to drag their gear on the small sled it was possible for them to make out of the remaining portions of the broken runners, and which I directed him to get done.

At 2 P.M the gale so far moderated that I had the sled loaded, and moved Wind moderates. The travelling was pretty fair, occasionally passing over hummocky proceed patches or belts; when at 30 minutes after 5 P.M. we stopped, not quite half way between Cape Rescue and the next point to the N.W., which is marked in the chart Point Decision.

Ther. 8 p.m. 10-.

We were now considerably within a line from Rescue to Decision, and seeing Wind light from N.W. in the bottom of the bay these two points form a deep inlet, I walked towards the western shore, and up the gradually ascending land north of the entrance for about eighty feet, when it became somewhat level, forming a kind of spur from the higher land. Proceeding on to the southward for a short distance, I saw directly under me what certainly is, if water enough, and which I cannot doubt from appearance, a very snug and well sheltered harbour, with ice as smooth as a carpet. The extreme of the land I was on was to the S.E., and formed a point of the harbour's mouth, the northern coast of which trending to the westward for a considerable distance, then round to S.W., so that from an Helen Haven.

IV.

April 1853.

inner point on the southern shore overlapping I could not see the head. opposite shore was high and steep, being a continuation from Point Rescue, turning sharp round to the westward. This inlet I consider to be Helen Haven, and although I cannot see the island marked nearly on the line between Cape Rescue and Decision in the charts, supposed it to be covered with ice, for outside of this line the ice is very heavy, and in several places piled up as if something was underneath it.

Ther.in tent 7 a.m. 4 + . Outside 17 - . Noon

The next day we got up to Point Decision in time to get a meridian altitude and bearings, and for the first time found traces of others having been here, taking out of a small pile of stones on the point one of Mr. Goodsir's notices, dated 14th June 1851, on his return from the westward. The latitude of Cape

Decision was 75° 21′ 4″ N., Cape Rescue bearing S. 27 E.

The travelling was decidedly better, and following round another bay, or only indentation, I should say, sometimes on the floe, sometimes on the land, we came to a low shingly tongue of land about ½ past 4, and stopped for the night. Cape Decision bore from this point S. 42° E. five or six miles; and I should also say that it is the Point Manning of the Americans, from its agreeing with the description, yet I see no island off it, nothing but one immense pile of ice,

which may probably cover it if low.

2d. Ther. in tent 7 a.m. 8 -. Outside 20.5 -.

Ther. S p.m. 22-.

The next day proceeding, and still alternating from land to floe; at 3 o'clock in the afternoon we were making for a beach between two high bluffs, the good floe just finishing; when, on surmounting the ice forced on the shore, saw two very distinct poles protruding well out of the snow, which on getting close too proved to be from a boat. This was quite unexpected, and had the floc continued good, as it began with us an hour hence, we certainly should have passed it, particularly as it was not here that I should have looked for Captain Penny's boat, which I concluded it to be, and the large sled was close too on which she had been carried. I always thought this boat was much further to the westward, and from the position assigned her in what is called Abandon Bay the whole southern shores of Baillie Hamilton Island are visible. As yet we have only had a glimpse of one point of it, the S.E., and that not from this spot; in fact the island is entirely shut in from this by the trending of the The eastern shores of Wellington Channel are visible for a considerable way south, but I hardly think myself yet up to Point Phillips. Cape Decision bears from the boat S. 43° E., distant in a straight line from our travelling about 11 miles, which makes the latitude of the boat 75° 29' N. At all events, to-morrow being Sunday, a day I have up to this time endeavoured to keep quiet, I decided on encamping here; and while the people were uncovering the quiet, I decided on encamping here; and while the people were uncovering the boat, and getting supper ready, I walked along the steep land, which sloped directly down to the very narrow beach (now covered with piled ice) to the northward for about three miles. Here, from the high land, with an elevation of about 400 feet, and at the back of a bluff point, I got a good view round, not only of a large portion of the southern shores of Baillie Hamilton Island, but the whole of the northern shores of Wellington Channel quite round to what I call Cape Osborn, with the exception of the low part about Baring Bay. After getting a few bearings, I returned to the camp, and found that Mr. Alston had laid bare the boat; handing to me notices both of Captain Penny and Mr. Goodsir's visit, which were copied and replaced.

Position of boat.

Mr. Goodsir's visit, which were copied and replaced.

The provision of which Captain Penny speaks was very deficient. Bread there was about 50 lbs., which was very damp, 3 lbs. of tea, 3 one lb. cases of soup, and a little salt, was all we found; a short ten days' provision for a boat's crew at any rate of victualling. A little tobacco, and lots of old worn-out dethes beets and are blanked. clothes, boots, and one blanket with the Hudson's Bay mark of three points on it, which I allowed my men to take for fect-wrappers, the two pair being hardly sufficient. Captain Penny in his notice called the place Abandon Bay; and seeing nothing whatever of the islands from it, I conclude that the position assigned the boat in Mr. Arrowsmith's chart was caused by an oversight.

To-day I got a meridian altitude, which places the boat further north by a mile than my D.R. does. With this latitude, bearings, and estimated distance, I place Point Phillips in the position the Admiralty chart does, as far as latitude goes. The trending of the coast too agrees; but the position of Baillie Hamilton I make widely different. However, the point I visited last night must be Point Phillips, and it is there I must look for a record from the "Assistance," and leave notice of our visit.

Lat. of boat 75° 30' 12" N.

Now to account for the difference from the chart I make of the positions of Points Rescue and Decision, and then agreeing so nearly with Point Phillips. The latitudes were from actual observation; the longitude from bearings; but both agree so well with my travelled distance from Beechey Island that I cannot think it very far out. I may yet have an opportunity of testing it, for if I find nothing at Point Beecher, or does the party which follows, then in the summer it must be visited again. Again, between Point Decision and where I found the boat, there appears to me a long piece of coast omitted, the chart giving the distance to the bend in the coast as little more than four miles, whereas I make it 11 by time, &c. travelling; and certainly, as before shown, does not differ much from the observed latitude.

Not far from the boat I made a caché of two cases of pemmican to lighten the Ther. in tent this sled; also deposited in the boat fourteen cases of preserved soup, with other small articles not actually required, which relieved us of about 90 lbs; when on Monday morning we resumed our onward journey. The wind was fresh from S.S.E., when after getting over much bad travelling, both on the floc and land, we came to a good extent of pretty level ice, extending apparently from the northern shores of Cornwallis Island across to Baillie Hamilton, and were therefore enabled to make sail, which greatly eased the men, and we got on rapidly. At noon I got the latitude, 75° 35′ 6″ N., a little to the northward Ther. 6+. of Point Phillips, and to the westward close in shore, but it was still in sight not far off. However, rather than go back to search for the "Assistance's" notice now, which I made certain of finding there, I pushed across for Baillie Hamilton Island, leaving the close examination until my return, although I had narrowly scrutinized every point as I came along. It is possible that the "Assistance" did not pass through this southern channel; yet, having no certain information to the contrary, I felt it my duty to take it.

This evening when we stopped we were at least half way across the Southern Ther. 8 p.m. 11—.

M'Rae Channel having accomplished a greater distance to day then on Wind light from or M'Rae Channel, having accomplished a greater distance to-day than on s.s.w. any former occasion; easily accounted for, from the road being better than we have ever yet had, and able to carry sail the greater part of the time; 12 miles I consider the distance gained. Point Phillips bore S. 34° 14′ E. and Cape Washington N. 33° 43′ E.

Cape Washington IV. 33 43 L.

This morning the weather was beautifully fine, with little or no wind, and
floe still good. We started with a fair hope of soon getting on the island. At Ther. in tent 7 a.m.
7+. Outside 6+.
Noon 6+. Lat. 75°
Noon 6+ skirting the shores of the island, we got into the land a little to the northward and westward of Cape Vesconte; travelled along the shore, rounded a low point, crossed a shallow bay, and passed over the extreme of a low broad point N. 81° E. which I call Graham Gore, and encamped on the ice north of it, with a fine smooth floe appearing to stretch far in the direction we wished to travel.

The next morning the weather was still fine; and, with the prospect before us

Ther. in tent 11+. of a good floe to travel on, started in high spirits, and got over a good deal of Outside 8 a.m. 2-ground while it remained so, from three to four miles off the shore. However, Wind fresh from E. before noon, we got amongst the hummocks again, and for the next two days Ther. noon 2.5 + it was a repetition of the same laborious work that we had experienced off 8 p.m. 10-Capes Spencer, De Haven, and Rescue. When the channel between Dundas and Baillie Hamilton Islands opened (which it did on the afternoon of the 6th), the snow amongst the hummocks was so soft, with every appearance of firmness, that we were never sure of our footing, but constantly falling mid leg deep, which for the men dragging was really dangerous work, and our advance became proportionally slow. This was not the worst of it, for the ice in many places showed strong symptoms of being very rotten; and in one spot I found, over a very thin crust of ice, a hole through the drifted snow of not more than four inches in thickness to the water; the snow generally too, since we have got amongst the hummocks, sludgy and soft; quite enough to excite unpleasant feelings, and it was rather more than I expected at so early a period.

On the evening of the 7th, after having made but a very short day's journey, in consequence of the bad road, we were encamped about two miles off the C. Beecher N. 28° W. west shore of Dundas Island, when one of the men discovered on its high Wind fresh, east south land a tall and conspicuous mark of a dazzling whiteness, and showing Ther. 8 a.m. 8—. Noon 2—. 8 p.m. 5—. So distinctly against the clear blue sky that I could say it was a monument Wind light, east. just newly white washed. With the glass too it retained the same appearance; and not knowing whether Centain Pennsy the only former visitor of these islands. and not knowing whether Captain Penny, the only former visitor of these islands, 5 C 2

April 1853.

Pt. Phillips S. 37 E. C. Washington

Ther. 8 p.m. 0.5+.

April 1853.

that we are certain of, had left a cairn, I determined on leading the sled, and walk in to examine it the next morning. There was a latent hope among all that it might lead to some intelligence of the missing ones; possibly also the "Assistance." At all events we might see a better road from the highland than we could from the highest hummocks near the tent, for, turn which ever way you would, there was just the same unvarying prospect, giving no hope of getting over more ground than we have done this day, I am sure not more than three miles.

Sth. Wind light, N.W. Ther. S am. 14-.

Bad travelling.

Ther. 8 p.m. 15-.

3th. Calm. Ther. 8 a.m. 17-.

Many hales of open

The morning was fine, but rather cold; thermometer standing at 14—. 8 o'clock we set off for the land, and after a fatiguing walk reached it; ascended the hill, and it was not until we came close up to the object that we could rightly make out whether it was man's or nature's doing. That was soon decided, for on clearing away the drift snow, which gave it the white appearance, and with which it was completely enveloped, discovered it to be a pile of stones standing at least eight feet high, and having in its centre a wine bottle, containing, to the disappointment of all, nothing more than one of Mr. Penny's notices. I replaced it, leaving also a line saying who else had been there; then returned to the sleds which we reached about noon, tired out, and with the unpleasant conviction of having lost half the day in running after what might as well have been put in a more accessible place. Some experience though we had gained, for from the high land I saw that no lead to the northward was practicable for us at a greater distance off shore. In shore we must come, but to get there, short as the distance was, would occupy us the whole remainder of the day, so bad had we found the route, not only hummocky, but a great quantity of soft snow, exhibiting every appearance of a solid surface through which I had been no less than three times, and got wet quite over my shoes. But there was no help for it; Cape Beecher was to be reached; when, after each taking a pannican of warm soup, we began, and by dint of steady perseverance got over the difficulty, encamping at 5 p.m. close in on the western point of Dundas Island, having accomplished not more than two miles. I walked into the shore, and as I rose on the high land the prospect before me became more cheering. Directly in the line to Cape Beecher there appeared a long stretch of pretty level floe, exciting a very pleasurable hope of being able to reach it with one days' travel; for it now became a matter of very grave consideration, having only seven days' provision left of the 15 we had started with from our depôts; and it was impossible to say how much longer we might be getting into the Cape. Since noon of the 6th we have not travelled more than eight miles, and not knowing what yet may be before us, determined to get to the rendezvous, took the precaution of reducing the Reduce the allowance, allowance to two thirds, which I was happy to see did not come on the men unexpectedly, for they saw the necessity of it, and worked on with the same unabated good will. Our greese too, for fuel, as well as spirits of wine, was nearly all expended, and soon we shall have to take everything cold. Worse than all, for warm meals are most desirable in this weather, and with such work. This morning was very fine, with no wind, but clear cold bracing weather.

> channel between Dundas Island and the northern land, with every appearance of the good floe leading directly up to Cape Beecher. Bears were now seen for the first time, but too wary to allow of our approaching near enough to get a Numerous tracks were passed, intersecting each other in every direction. In fact this really appeared to be their hunting ground; for other unmistake-able evidences in the shape of numerous holes of open water, with ice of very ominous thickness, and remains of seals carcasses in every direction, were met with, fully showing that this is one of their first localities, and where we may soon look for a disruption of the ice. At one large hole a huge walrus was lying, but our approach alarmed the creature, and he plunged into the water immediately. At some of the holes the ice was not more than a couple of inches in thickness.

At 8.20 we moved on, with good hopes that this day would see us terminating

our onward journey. We soon cleared the heavy ice, and opened out the

As we drew towards Cape Beecher, the ice again was getting very hummocky, consequently the travelling bad; when at 3 p.m., finding that we were making such little progress towards the desired spot, with no hope of the route improving, I made up my mind to encamp, and go in the next morning, carrying the despatches only, so as to lose no more time in the laborious effort of

Heavy ice, ngain stop and encamp.

endeavouring to get in with the sled. The cape was about two miles off in a N.N.W. direction, and close up to it the ice was piled in heavy masses. I could see no cairn or signs of any person having been there from where our tent stood; but to the castward of it, on the summit of a steep bluff point (Majendie), was a pile of stones which I supposed to be the cairn built by Mr. Stewart of the "Sophia."

This day I did not stop to get either observations or bearings, for I was too anxious to get on; but I had determined to go back by the eastern shores of the islands, if possible, hoping to find a better route for travelling, for we had never been able to get into Baillie Hamilton Island after leaving Cape Graham

Gore; and the leading over such ground was most trying to the eyes.

This morning was a dark and dreary one; snow had fallen during the night, and now there was every appearance of fog coming on. But we had no time to Walk to Cape spare, therefore, at 9.30 A.M., I took Mr. Alston, six men, with implements for Beecher. digging, and the despatches, and began the walk in for the cape. It was a fatiguing one, for it was nothing else but clambering over huge masses, and drawing our wearied limbs out of the treacherous snow, stopping occasionally to get breath, and wistfully looking to the land, but a short distance off, yet we seemed to get no nearer. At last, at \(\frac{1}{2} \) past 11, we reached it, and after a good look round, without finding any traces of others having been here, we began to Deposit the despatches. dig a hole to bury the despatches in.

Whilst the men were about this, Mr. Alston and myself made an attempt to Unsuccessful attempt visit Sir R. Inglis Bay; but the snow was driving so heavily, with the strong Bay. gale directly against us, that it was with great difficulty we managed to get over two miles, at which time the fog was coming on so thick, and considering our having to return to a tent lying amongst such a mass of confusion, without the least to guide us, for compass was of no use, that I gave it up, and turned

back for the point again.

It was 3 p.m. before we reached it, and finding the despatches buried, a good Return to tent. pile over them, with staff and flag flying, that, tired as I was, the march back to the tent was immediately commenced. This was imperative on us, for it was only just clear enough to allow of our seeing the N.W. point of Dundas Island; the tent was completely hidden by the ice. However, we went on until I began to doubt of our reaching our camp that night, without we struck our sled-track to the southward of where we had stopped, and run it up. But that was only a hope, for it was very possible that it would be completely covered over, so heavily had the snow been driving all day. To make matters Heavy walking. worse, I could hardly see a step before me, and the men were no better, for it was that nasty, dull, gloomy weather when you cannot really distinguish distinctly a track over snow, and we were floundering about amongst hummocky ice and treacherous soft stuff, with the unpleasant prospect of having to spend the night with nothing but heaven's now gloomy canopy for a covering. To our numerous musket signals we could get no response. At last, all thought they heard the clashing of kettles, and although it was nothing more than imagination as we afterwards found at ill it already at the contract of the contract tion, as we afterwards found, still it cheered us on; when, most fortunately, one fellow, better sighted than the rest, got a view of the top of the tent, just peering over a lower hummock, and in half an hour we reached it, wearied and tired out, for I can safely say I never had such a walk in all my life. It was half Reach the tent past six when we got in, and although the thermometer was pretty low, 6 +, all my under clothing, flannel, was wet with perspiration, from anxiety more than exertion. We were glad to get our supper and into our bags, with a comfortable assurance that to-morrow would see us on our return, after having successfully accomplished what we came for.

This night we had four days provision, full allowance, left, so it was high Provision remaining. time to think of returning; although I should have been tempted to go on one more day, had it been necessary, for we had a small quantity at Captain Penny's boat, from which we had been only six complete days. We should feel the loss of fuel more, and now it was nearly all done.

We commenced our return journey this morning at 8 o'clock. The weather was cloudy and temperature high, with a light northerly wind, dying away Return. There in tent 21+. entirely as the day advanced. Intending to return by the eastern side of Outside 14+. Un the islands, I made for Cape Collins; but after a great deal of fatigue, and the successful attempt to get eastward of islands. The control of the road by which we had come, with the intention of trying to get eastward of islands.

April -853.

April 1653.

Ther. 5 p.m. 7+.

Bears, seals, and walrus seen.

again by the middle channel. We struck our old track, nearly obliterated by drift, just as we were shutting in the northern shores of Dundas Island, and, although we had experienced some heavy travelling, managed to get half way down the western shores of it at half past four, when we encamped among the hummocks, just leading into a smooth floe, extending for about a mile, or nearly, to the S.W. point of the island.

In our course we had passed many large holes of open water, and tried for soundings in one with 20 fathoms of line, but no bottom. Two bears were seen, one feasting on the nearly-demolished carcase of a walrus; we disturbed his repast, but could not get near enough for a shot. Not so with some other animals, for just as we had given up the chase of bruin, a large dark mass was seen lying perfectly quiescent to the westward. It was conjectured to be either seal or walrus slain by the bears, for some of the men went so far as to say they saw them quietly feasting on the carcase; however, Mr. Alston and myself started off immediately, when, on drawing near, perceived they were two immense walrusses, so sound asleep, and snoring so loudly, that we might have got near enough to stab them with knives. We took a position at the back of the largest, about a dozen feet off, and deliberately fired four barrels into him. It awoke them immediately, and appeared so paralyzed that they seemed not to know what to One, however, greatly protected, and lying end on to the hole, with his head resting on the other's body, soon backed into the water and disappeared. The other could hardly move, and made vain efforts to get round end on, and do the same, so that we made sure of the prize, and were considering what an ample supply of fuel it would afford us; quite enough to take us to the ship, and would be most welcome. We were, however, premature in our anticipations, for the animal had moved a little, and the two replenished barrels I now poured in appeared fairly to pitch him into the water, where he sank like a stone, if not dead, wounded past all recovery, and we gazed with disappointed feelings.

Dangerous position.

Ther. 8 p.m. 7+.

Accident, Mr. Alston breaks through the ice.

It was not until now that the danger of our position was discovered, for in the excitement of the moment we did not notice that the ice all around us was rotten and watery, open in holes and immense large cracks, and I soon found myself ankle-deep in water. The sled and men were at least a mile off, and did not appear to see our signals; but, thank God, we got out of the predicament, once more on solid ice, and joined the party just before they encamped.

Having been frustrated in getting to the eastward of the islands by the northern channel, I purposed trying the middle one; but the next day, on attempting it, our efforts were still as unavailing, for the ice was not only heavily piled, with soft snow between it, but much was open under the light crust. And Mr. Alston, in the forenoon, fancying he was stepping on firm ground, went through into the water; fortunately the surrounding surface, close too, was a little firmer, enabling the sled to stop immediately, and allow him to change.

This happened while we were making for the direction in which our old track lay, for from the way in which the ice was piled, and its treacherous nature, it was high time to give up the attempt, and return to that route, although bad, we knew more of than in another direction. After the accident, I would not walk ahead of the sled, my usual practice for guiding, without carrying a long pole, with which I had detected many places over which the sled could not go. At length, seeing to the west of us a small space of smooth floe, with a considerable quantity of watery and open ice intervening, I was considering which way to get to it; at last, after well sounding with the pole, rejecting many courses, I stood, as I fully expected, on the soundest part, waiting for them to come close up, when the ice went from under me, and I was fairly immersed in a very cold bath. So sudden was the shock, and so cold the water, that it took away my breath, and I had no time to lay my stick athwart, that it might catch over a larger surface to hold by, for it went down straight with me, and was of no use. Indeed, had not assistance been most providentially so near at hand, there is very little doubt of what the consequence would have been. It was only through God's mercy that the whole party did not get in with me, so rotten was the ice about. Luckily, too, the thermometer was not so low,—only at zero,—as it had been; for to stop the sled was out of the question, and might have been attended with sad results. But, being quick in

Another accident, I break through.

getting out of such a ticklish position on to the solid ice, I got a change before

suffering more inconvenience than feeling very cold for a time.

The travelling for the next two days was very little improved, until we got into our old track, not quite obliterated, a little to the north of Cape Graham 6-and 6+. Gore, and we encamped on the evening of the 14th, to the southward of it, on the beach of the island. A fresh gale from the N.W. had sprung up in the afternoon, causing the snow to drive in such dense clouds that seeing beyond a quarter of a mile was impossible, and we could not have faced it had it been the other way. The morning of the 15th was, however, fine, with wind from the same quarter, but so moderate that the drift was very trifling, and we could see Noon 8 -- Cornwallis Island distinctly. We therefore bid good-bye to Baillie Hamilton Island, and made as direct a course as possible for Point Phillips. As the day Crossing the South grew, the wind increased, and setting the sail we got on at a pretty fair pace, Channel. the men stepping out cheerily, for they were getting heartily tired of the reduced allowance, and so keen of late had become their appetites, that I verily believe double allowance of pemmican would not have come amiss, although some could not eat it on first setting out. Their spirits too I had reduced, for our fuel was expended.

At half-past four we got into the land about two miles W.N.W. of Point Reach Cornwallis Phillips, and pitched our tent in a heavy gale of wind from N.W., with such 7dense snow drift that we had great cause for congratulation in getting so well

and timely across.

The next morning, the gale was at its highest, and the drift so thick that it Heavy Gale. was hardly safe to venture on the floe, but we could not lay by, so proceeded, and for the whole forenoon I do not suppose that we could see more than one hundred yards in advance at any one time. At last I was obliged to make for the land again, and get along on it the best way we could, but did not reach it before we had put a climax to our misfortunes, by breaking our only remaining Sled breaks down. It occurred in extricating ourselves from some heavy ice, among which we had been led by the impossibility of seeing a sufficient distance to take a clear lead. However, there we no help for it, and it was a matter of surprise that it had not occurred before, as the lower runners were so much worn that the least thing appeared capable of breaking them. To remedy this defect now was the difficulty, at least so far as to take us to Abandon Bay, where the large sled still was, that Captain Penny's boat had been brought up on. It was now our only resource, and to reduce it to a convenient size would be rather a task, for tools we had none, further than a small axe and our knives; but I felt thankful that such means were within our reach. The wreck was immediately unloaded, turned up, and by the help of a boarding pike cut in two pieces. We succeeded in making it so far available that at six o'clock that evening we got into Abandon Bay, after a most heavy and fatiguing job; for where the accident Arrive in Abandon happened was not more than five miles distant from this. At any rate it was a Bay. consolation in knowing that we had performed successfully the mission for which we had left the ship in every way, having deposited to-day the duplicate despatches at Point Phillips, and now we had the means of remedying in a great measure our misfortune. Provisions too we also had, for on the outward journey two cases of pemmican had been left, and there was bread in Captain Penny's boat. Fuel there might be sufficient in the remains of the boat sled, but doubtful if enough to take us to the ship. At all events we got a warm meal now, but it Ther. 10 p.m. 6 Wind N.W. was ten o'clock before we got into our bags.

The next day was Sunday, and necessity obliged us to work. The gale not wind N.W. 6. having abated, with still as much drift, it was impossible to do anything outside Ther. 10 a.m. 6-. the tent, and from a want of tools, and severe cold, it was evening before we finished our job. A small axe, a notched knife for a saw, and the men's clasp knives, were all the implements, together with plenty of seizings. We had Sted making. managed to make a machine sufficiently well for our purpose, and although Ther. 7 p.m. s-.

unwieldy hoped it would take us to the ship.

The travelling must indeed have been very different when this boat was brought up from what it is now. On such a conveyance, and such a distance, it would take all my ship's company to accomplish it without ruination to both, I can safely say myself, that I have never travelled such a road. The boat was Dimensions of original a 25-foot whale boat. The sled runners were of solid pine, 2 inches thick, and sled.

I foot 3 inches in depth, put together, the whole length 17 feet, and 5 the breadth. Six stretchers, two of which, the main ones, each 5 feet 3 inches long,

April 1953.

April 1853.

61 inches broad, and 2 inches thick; the remaining ones were the same length, half the breadth, and 12 inches thick. On the two main stretchers were checks of 3 inches deal, extending the whole length of sled. The weight altogether was 270 lbs. We had reduced it about half.

Wind N.W. Ther. 8 a.m. 10-.

On Monday morning the wind had considerably abated, and although blowing fresh the drift was not quite so heavy. It was still from N.W.; when, having got our new conveyance loaded up, and considering that we had every bit of wood remaining to carry, the weight was rather against a very rapid progress; however we got sail on, and at 9 made a very fair start.

Wind N.N.W. Ther. 8 p.m. 11-. 19th. Ther. S a.m. 9 -.

This travelling, from the late snow drift, had so much improved that we got over about ten miles that day, and on the afternoon of the 19th encamped off Cape Rescue, where twenty days previous I had left four of my men to await my return. They were gone, having left a notice, with some of their provisions they had cachéed, to say, that from my protracted absence they had imagined we had not been able to return by the same route, but gone down the eastern

8 p.m. 10-. Wind right, North.

20th.

shores; they therefore left for the ship on the 18th.

These men having only taken six days provision, and finding a small eaché of one of Captain Penny's parties, our depôt here was much better stocked than I expected to find it. We only took just sufficient to last us to the ship, considering six days ample, with the improved travelling; and on the morning of the 20th, having closed up all snugly again, we made for the eastern shores of Wellington Channel. On the afternoon of the 22d we got into Cape Bowden, and finding our caché made there last September all safe, proceeded the next day, and reached the ship on the afternoon of Sunday, 24th, after an absence of thirty-five days, returning without a single frost bite, and no snow blindness, with the exception of a little weakness in the eyes of two of the distant party, from the glare of the sun being so powerful for the last three days. Harvey, too, was affected, but entirely his own fault, from not using the proper remedies.

Cape Bowden.

Arrive on board. Condition of party.

24th.

The master informed me, that feeling apprehensive of my being still detained, and that if he longer delayed sending off the party to proceed next they might not have time to reach Point Phillips by the appointed date, which had been arranged before I left and learning from Harvey, who arrived at the ship the morning of the 22d, the disasters we had met with, and time took in crossing r. Shills' car sent off. the channel, immediately despatched Mr. Shellabear, the 2d master, with thirtyfour days provisions and four dogs to Point Phillips, and endeavour to communicate with me if possible. But as I kept in shore, travelling by day, and he outside, travelling by night, we passed each other, and it being my wish now for him to go to Cape Beecher by the eastern shores, I therefore sent two men out with a hand sled, and two days provision to endeavour to recall him. They returned unsuccessful, finding him too for in advance, stating that his track led well to the westward Under these circumstances, it will be requisite to send a party out again, unless Mr. Shellabear gets to Cape Beecher either by the islands, or keeping well to the eastward cost of them. Passing to the westward will be utterly impossible. I would not have ventured back again, after I got into Cornwallis Island, on any account; and in my notice at Point Phillips I stated that it was dangerous to attempt it. The change which had been effected in the short time that had elapsed between our going and returning was very apparent, particularly at that one spot spoken of on the 11th. We passed close to it, going, on the 9th, when no symptom of open water was discoverable. It was most fortunate that I travelled so early; but I would not do it again without heavy snows had fallen during the winter, so to fill up the spaces between the hummocks, and lessen the dreadful work we experienced on first crossing the Wellington Channel. No person passing over the ground we travelled, going. would, coming back, over at least 45 miles of the same, say he had been over it before. The drift did all this, and it has also put a very different feature on "Erebus" and "Terror" Bay from what it wore from the 29th September 1852 to February 1853.

By my latitudes and bearings I make a difference in the channels, contracting them very much, and Baillie Hamilton Island I bring bodily to the caseward; its western shores too are rather different from what the chart shows. Unfortunately, my chronometer stopped from the extreme cold, so longitude I cannot say anything about more, than from bearings; but latitudes were all observed. I make the distance between Beechey Island and Cape Beecher 114 miles, in as

straight a line as could be travelled by the route we took; not that I mean to say we could make it a straight line in our journeying by a long way, for there was too much hummocky ice in the way. I think I may say that we actually travelled 120 miles. The chart gives the distance 136 miles, the straightest

April 1853.

Going to Cape Beecher we were 109 hours on the drag ropes; returning, 914; Time of travelling. and 8 hours was generally the portion of a day kept the men going. For 32 hours I do not think we averaged more than 2½ miles during the daily travelling, or S hours, and 123 miles was the longest day's journey we made over fair floe, and occasionally wind.

To the northward of Cape de Haven, as far west as we could see from Point Descriptive. Phillips, the land loses that steep mural cliffy appearance which the capes on the east and to the south in Wellington Channel; present neither have I seen any of the land so high. Cape Rescue is the turning point of Wellington Channel, or where the land begins to trend westward, and with Cape Grinnel on the east forms about the narrowest part. The latter point is difficult to discover without a latitude, or even then, for its position is as likely to be out as its opposite, Cape Rescue.

The land at the back of Cape Rescue is moderately high; 342 feet I made it by ancroid barometer. Facing to the eastward it is steep, but not like Cape de Haven, which is rocky, and much steeper. These two points may be known by the latter forming the northern boundary of a deep bay, and north of it the coast begins to lose the cliffy appearance. Point Decision is about the same height as Cape Rescue. These two points form the bay in which Helen Haven is situated.

At Point Decision the coast turns nearly west, and, with a low shingly point and Abandon Bay, form two indents, for I can hardly call then bays. This low shingle point, I think, is Point Manning of De Haven, and is on a strait between Decision and Abandon Bay, nearly half way. The whole distance I call II miles. Abandon Bay is rather a misnomer; it is nothing more than a straight shingle beach (coast), extending back for about half a mile with a gradual ascent, when, rising abruptly to a moderate height, connects by a gradual sweep two high bluffs rounded at the crown, and steep down to the beach. These, I expect, gave rise to its name bay; for the back land, being covered with snow, at a distance hardly shows, but throws out the two bluffs in good relief. The connecting beach is not seen until close to it.

The bearing between Point Decision and Abandon Bay is N. 40° W., and from the latter the coast turns up N. 34° W.; when, at a distance of about 4 miles, you come to what I call Point Phillips, and the coast bends more westerly, forming, with another bluff point, another such bay as Abandon Bay. From this point, which I call Phillips, I first got a view of Baillie Hamilton Island, west of Point Washington, which bears from Point Phillips nearly north 12 or 13 miles distant. Cape Washington is steep, perpendicular, and not easily mistaken. It is the extreme of the island to the S.E., and the first seen from All the southern shores of the island are steep; and Graham the southward. Gore Point on the west is a low broad point, gradually rising as it falls back to a moderately steep bank or cliff. For about a mile on the southern side of it was the only point of Baillie Hamilton Island that we could get into.

Dundas Island is high, and the N.W. point, Point Little, a steep perpendicular cliff.

At Cape Beecher the coast turns abruptly north, and the long point slopes down gradually from a steep cliff, which we first saw in latitude 76° 0" N., bearing N. 28° W., about 12 miles off.

SUMMARY of DISTANCES travelled. March and April.

Distance from travelling an	ship at I d wester	Beechey n side	Island of islands	to Ca	pe Beed	her by	floe -	Miles. 119≩
Returning	~	-	•	•	-	•	-	$120\frac{7}{4}$
								240
Distance to Ca	pe Becc	her fro	m ship in	a stra	aight lir	ne	-	112

IV. 5 D April 185%

I found all well on board the ship, except Mr. M'Cormick, the surgeon, who had fallen down one of the hatchways, and broken a rib, with a trifing case or two of boils. The house was finished, with the exception of painting, and a few other things which will be better for waiting for a more advanced period. The position of the ship was a little altered, as far as direction went, her head more to the northward, but she had a slight heel to starboard, and appeared more raised than when I left. The heavy ice under the bows had been cleared away, and in the line of dock ahead all the snow dug down to the solid floe, and strewed with ashes, with everything in a state of forwardness for the release of the ship as far as could be possibly expected. My chief anxiety was now for Mr. Shellabcar and party, for it is not at all unlikely that he might, when on the ice about the islands, on his advance to Cape Beecher (for my notices left at the boat and Port Phillips will clearly indicate that he must get there if possible), find himself cut off from either advance or retreat; but that I will not anticipate; yet nothing can be done until such a time elapses to justify such conclusion.

As soon as the men recovered from the effects of their journey, they joined those remaining on board in the preparation for the release of the ship, which I looked upon decidedly as our hardest task; and I must confess, knowing our strength so small, misgivings of entire failure would often present themselves to my thoughts They became more frequent as the work advanced, for the ice about the ship was particularly heavy; however, they were kept to myself, and perseverance, with a determination to leave nothing untried, I was well satisfied could only dispel them.

Part of the winter housing was removed on the 23d of April. gravel, with which the upper deck had been covered, was cleared off, and everything in a fair way for commencing with the saws when the time arrived that it would be of service. From the stem of the ship to a distance of 260 feet in a N.E. direction, which I call the dock, ashes were strewed over a breadth of 60 feet, after all the packed snow and heavy ice directly under the bows, which had been forced up, was removed, leaving almost a level surface of bare floe. From the extreme point of this dock the canal commenced turning off sharp to the southward, and stretching cut towards Barrow's Straits in as direct a line as we could find, of smooth ice and clear of hummocks. This outer part we had gravelled in February, but no effect was visible yet, or for some time after were there any signs of its having at all penetrated through.

While I had been away the ice appeared to have sunk, or the ship was raised, for all above the surface looked immensely high. I was doubtful, too, whether any water was under her bottom, or that all there was a solid body of ice. This I had no means of proving yet, for the ice was set close home on the ship's side, and I did not like removing any of the banking at present, for she had taken a heel of one degree to starboard. This lift after a while, however, increased, and appeared to have the effect of loosening the ice from her bilge in some places, on the port side particularly, under the mizen chains, where also was a large hole. Down through this hole one man went, and reported when he came up that he had got as far forward as the gangway, but found no

ice fast to the bottom, or water underneath.

The weather still too cold to make any attempt with the saws, and the occasional falls of snow drifting would cover up all the dirt and refuse we had spread, so that no signs of what had been done was at all apparent, and the work seemed to be endless. However, other duties equally indispensable were gone on with, such as caulking, which appeared to be very requisite in those parts that we had not been able to protect from frost by the banking,—finish Northumberland house,—and refitting the rigging as far as possible in the present temperature, - all of which latter duty was accomplished by the 21st, to the rattling down. It was most fortunate that we had not lost this opportunity, for about that time came on such a continuation of cold and stormy weather that it was hardly before July that we had any weather fit for working about More weight was also taken out of the ship, and placed alongside, so that I do not think more than 100 tons remained in her altogether.

On the 3d of May a bear passed under the stern, but being early in the morning none went after him. Again, on the 5th, two came into the bay from the north, and directly they got sight of the ship came on towards her. These three bears are the only living animals we have seen here this year; and it was a

May 1853.

Bear seen.

sight for us, after such a long and weary detention in these most desolate of regions, for, without exception, I cannot compare any part of the world I have ever seen before to this, for its barren and desert-like solitude. Animal life, Searchy of animal life. indeed! We may well speak from experience of its scarcity, not only here but the Wellington Channel, &c., which Captain Penny represents as so teeming with animal life. God help any poor fellows that have such to depend upon for their subsistence. I should wish for nothing better than to have some of those gentry at home, who talk, but not over wisely, on subjects here, and to go over the ground I have lately travelled on, the very same Captain Penny has visited, and with only their hunting to get them their daily food. Faith, they would soon sing a very different song.

How is it that all human beings have deserted these places years and years Probable cause of ago? Are we not constantly falling in with traces of them; in their dwellings, desertion regions. bones, &c.? Only a few days ago I picked up at Point Innes, in the veritable watch tower, from under the stones, &c., a human jaw bone; and how old is it? God only knows! it is worn, broken, and bearing evident signs of long lying where I found it. The remains of dwellings also bear sufficient evidence of

where I found it. The remains of uwenings and bear states of descrition?

I may yet go over the same ground again at a later period; for it is clear that Cape Beecher must again be visited, as I hardly think Mr. Shellabear will Chance of visiting Cape Beecher again. reach it. I hope to do the journey, too, myself, and shall therefore be able to judge of the difference of seasons in these localities, so teeming with animal life.

But, to return to the bears: they must have been very hungry, for on getting on the floe, off the narrow ridge of Beechey Island, they came on towards us at a swinging pace, and by the time we got our dogs on board, and guns ready to receive them, they were nearly two thirds of the way to the ship. Walking directly to the dirt heap and a small cart, both well within musket range, they soon got the contents of some of the guns. A rush was made by dogs Bears killed. and all hands, when a general chase ensued, finally ending in the capture of both a female and full grown cub. They were soon skinned, and hung up to the triangles, much to the gratification, I have no doubt, if we could have understood them, of our dogs, for not one of the men would touch the flesh of On asking a petty officer who was with me in the boats from the "Plover," how it was no one had tried the bears, as the officers had done, he replied, "Oh, sir, our provisions are good and we are satisfied." Now this very fellow had thought the flesh of the black bear, also the barren ground bear, (the latter like the polar bear in his feeding,) very good, so I was rather surprised at the answer. However, when I came to consider the hard and leatherlike dried deers' meat and indifferent penmican, it vanished; although the flesh of this young bear I considered better than the other.

Another bear was captured on the 10th of May, which is the amount of our

hunting in these parts in that line this year.

On the 16th May the weather was very fine but cloudy, and there was Thawing. evident signs of thaw going on, for on the starboard side of the ship where the sun had full power her black sides were beginning to show out bright and glossy, from the many drains of snow water pouring down it; she also heels more that way (starboard), but no water appears to be under her, or does any yet come over the ice with the increasing tide, except just at the bows.

On the 17th we commenced digging under the stern, and to clear away the Digging at embankice close about. After removing all that had been forced up, and laid the ment astern, &c. 12 feet mark bare on the stern post, the water flowed in with the last quarters flood, and impeded our work; nevertheless it was found after a time that it had

the good effect on the ice of rotting it away gradually close to the ship.

Through a hole we had opened at the N.E. end of the dock we found the Thickness of ice. ice to be 5 ft. 8 in. in thickness, but this we knew only to be for a short space; nearer, and all about the ship, it was heavy, and lying on the ground, forced together by pressure, and greatly increased during the winter.

On the 18th, at high water, the tide rose nearly up to the 12 feet mark on the stern post, and from the ship rising up to only 13 degrees heel from the two she had of late gone to I was in hopes the water would soon work its way forward, and the tides, now rising, was in our favour.

Mr. Alston, mate, I sent away to-day (18th) to examine Gascoine Inlet as a Gascoine Inlet as a winter harbour. His report on his return was favourable, as far as he could winter quarter preferable to this.

May 1853.

May 1853.

judge. Of course it was full of ice; but I have always considered it a far preferable spot to this; in fact, if we do get off safely, and I receive no further instructions from Sir Edward, and am to remain out another winter, there I shall place the ship, unless the movement of the ice is very different this year from what it was last. That, however, it is impossible to form an idea on at such an early moment.

Return of party from Wellington Channel, On the 21st Mr. Shellabear returned, and, as I expected, he had been unsuccessful in his attempt to reach Cape Beecher by the western side of the islands (Baillie Hamilton and Dundas); he had therefore tried the eastern, and was also foiled; when, after remaining five days over the allotted time at Point Phillips, he returned. The crew were now all on board, and, with the exception of three men on the sick list, and one or two unfit for working on the ice, all was in readiness to commence with the saws.

Commence sawing.

On the 23d we commenced cutting at the head or N.E. point of the dock, but even then, from our deficiency of strength for working both saw and parbuckle together, and lowness of temperature glueing the pieces cut so firmly fast again, that our progress was very slow; I therefore discontinued it for a time, and began to dig down the embankment alongside. We commenced aft, and on getting as far forward as the main chains and down to the bilge not a drop of water had made its way along beyond that large place we had opened under the stern, and where the tide was showing up to the 12 ft. 2 in. mark.

Digging at embankment.

The whole of the banking on the starboard side was at length removed, except a small quantity of about 20 feet by 18 over for support, in the event of nothing being under her, but not the slightest symptom of water to half way between the fore and main chains was at all apparent; and on further examination, digging away with ice chissels, &c., the ice was supposed to be close down to the ground. A pole which we passed in two places down, and touched the keel, came up as dry as it went. Thus was it more apparent that no water was under her, which I certainly expected would be found with these tides. The vessel also appeared to be more raised by the level surface of the ice, but still it was almost impossible to say for certainty, for such heavy and irregular masses were formed about her. By the removal of the banking we were enabled to caulk well down on her bilge, but it, as well as all parts that had been protected by the piled stuff, required little more than hardening home.

Banking removed.

On the 26th, close under the port counter, and not more than five feet from the stern post, a small hole was discovered in the ice, through which we could see the gravel; the lead was immediately dropped in, and we found at high water 13 ft. 8 in., whereas on the stern post there was only 12 ft. 2 in. Now, as long as we could get any soundings last fall, after the ship was driven on shore, the latter place showed the most water; it is therefore pretty clear that the ship is entirely resting in a complete cradle of ice, and instead of its having sunk she is raised by it at least 18 inches off the ground; thus her high appearance; also, that there was no water in this cradle, or could get in while the ice was fast to her bottom, for what we chipped from her bilge with the chisels showed every mark and indentation as if placed for the very purpose of getting the form of her bottom.

Difference of depths in small space.

Ship cradled in ice.

The small hole under the counter was in a sort of well, which, after our digging, the action of the water had increased to considerable size; therefore, to get it (the water) further along and to the gangway, where the portion of the banking had been left for support, a trench was dug close by the bilge into which the tide might flow, and acting with spread ashes, under sometimes a

the banking had been left for support, a trench was dug close by the bilge into which the tide might flow, and acting with spread ashes, under sometimes a warm sun, a visible change was soon apparent in the ice becoming honeycombed, and wasting gradually but slowly away. The banking on the port side was removed, leaving an equal portion there too (as on the starboard side), but she soon showed symptoms of leaving it, hy getting over to three degrees of heel to starboard. She being raised off the ground I did not think so much of, as I considered the heat she would throw off and her weight would soon work down the ice. My chief object was to get her over on her beam ends, and down as easily as possible: my reason for keeping those portions of the banking at the gangways. Sail was set with every breeze, in hopes it would loosen her in

Greater heel.

her icy bed.

On the 28th the thermometer was up to 42+, and thawing was going on very rapidly, making many pools of water on the ice, especially in the line of dock, where several cracks were opening, through which the tide would rise above the

Ther. high. Cracks in the ice, &c. 28th. floe, and lay on it for several hours, thus doing us good service, shewn by its wearing deep hollows, in which the water would always remain, and frequently

exhibit a thin coating of ice.

At high water this morning the depth in the small hole was 13 ft. 10 in, No increase of water whereas at the stern post it was still 12 ft. 2 in., so it is very evident that she is at stern post. off the ground, but whether so at all times of tide I cannot be certain of. Or can it be possible that the tides lift her and the icc close about her altogether? Not at all improbable, for a large crack very near, and the whole length of the ship on the starboard side, has lately opened wide. All this, however, cannot be fully determined until the remaining portions of the banking are removed; just enough to support her in her present upright position, should there not be ice enough under the bilge. Therefore, to be on the safe side, I shall let it remain until a better tide offers, and then only remove it at the last quarter of the flood, so that she may have the whole of it to ease her down.

On the 30th of May I was most agreeably surprised by the arrival of a party Party from "Resofrom Her Majesty's ship "Resolute," also two officers, Lieutenant Creswell and lute." Mr. Wynniatt, mate, from the "Investigator," Commander M'Clurc, which "Investigator" found. ship had so far completed the long sought for north-west passage as to be now

within 170 miles of Captain Kellett's winter quarters at Melville Island.

In their present position (new land they have discovered, and named Baring Island), Mercy Bay, on the north shores of Baring Island, they have been detained since September 1851, which circumstance was discovered last autumn by one of the "Resolute's" travelling parties picking up at Winter Harbour a notice which was left by the "Investigator's" travellers in 1851.

Mr. Roche, mate of the "Resolute," was in charge of the party, consisting Mr. Rocke. of Mr. Chandler, boatswain, and ten men from his own ship, not exactly invalids, but complaining, and to await here the opportunity for passage to

England.

These men were truly an accession to our strength, and although some were frequently in the sick list, all, I can fairly say, did us good service. Mr. Roche was charged with despatches for Sir E. Belcher; and as my parties had not been able to communicate with him, nor found any notices in their travels to indicate his whereabouts, I saw no hope of forwarding them, except to Cape Beecher by the next party. Under these circumstances, I determined on sending to Captain Kellett intelligence of this ship's position. Mr. Roche volunteered for this service. Therefore, knowing that one who had been over the ground would be much better than a stranger, having no officer here to send, and Lieutenant Creswell's favourable report, I prepared a light equipment, all our dogs (five in number), and on the 4th of June sent him off, with Thompson, Mr. Penny's "Resolute." driver, and 14 days' provisions, which, with the large cachés on the route, I deemed sufficient for the purpose.

On Monday we again began to work with the saws, and, with the accession Commence again with to our strength, were able to use the parbuckle at the same time, thus clearing saws.

out as we cut.

The parbuckles first used were rope, but from the constant chafe and cutting Parbuckles. by the ice chain was substituted, and answered very much better. On the parbuckle we had the fish tackle, and a single luff. The ice as it fell back was received on two rough spars, shifting ways, and launched to the rear, when very soon both sides of the dock presented a numerous collection of large blocks of ice, many of which we had to break up and sledge away to make room for others. As we approached the ship the ice became much heavier, consequently the work slower, when, to assist, powder was brought into play.

The line of dock for 260 feet was directly ahead; and the greatest obstructure.

tion in it was the heavy floe piece spoken of last year, now touching the stem, extending the whole breadth of the dock, 60 feet, and as much more along its length. It was aground at all tides, in fact so was the ice for some distance Heavy ice every way, beyond that which we had weighted ourselves last fall for keeping the ship in her upright position. That to starboard, lying over where the small bower anchor was, although not on the ground so heavy that neither it

and about twenty fathoms of chain did I ever expect to recover.

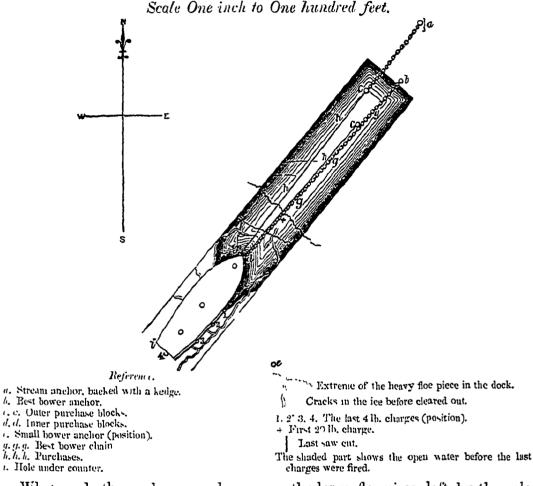
The purchases this time were greater than those of last year. In the first Purchases, &c. place, instead of the chain necklace about the ship, one of the 6-inch whale line hawsers was passed three times round her, and on it rove two 16-inch double blocks. The best bower anchor was buried in the ice at the head of

May 1853.

June 1853.

June 1853.

the dock, with just sufficient of the chain to reach the ship, pass through the hawse hole, and round the windlass. A little to the left of the best bower, about 60 feet further to the northward of it, the stream anchor was buried, backed with the largest kedge, and a large chain strop, part of stream chain, so as to lay a little within the first swivel of the best bower chain; here, to this strop, was lashed a 15-inch treble block. To the first shackle of the best bower chain another 15-inch treble block was lashed. Two whale lines were now rove; a 5-inch for the starboard, and a 4-inch for the port purchase; standing parts fast to large toggles in the spare hawse holes, falls led through the working ones, and brought-to to the windlass and capstan.



What made the work now so heavy was the large floe piece left by the gale which drove us on shore last year; so greatly had it increased during the winter that in that part nearest the ship it was on the ground at all times of tide, and at least 17 feet in thickness. The saws had very little effect on it, for we could not work them to advantage, as they touched the ground in the downward cut. In this piece there were several cracks, and one in the lowest part, where the water came through, and lay the greatest part of the tide, slowly affecting the ice by rotting and wearing it away; but it was very bad for the men when the sawing came on those parts, as the greatest part of the time they had to stand in the water. Now the twenty-pound cylinders were tried, the first by placing it within about three feet of what was now the outer edge, and, as the immediate part was on the ground, the powder could not be got underneath, it was therefore well jammed in with small ice and fired, but it certainly had not the effect which I hoped for; in fact the mass altogether too heavy at present. Chipping with axes and chisels was then resorted to, and the next heavy charge nearer the outer edge had a much better effect, but it took 140 lbs. of powder to rend up the whole piece.

Effects of exposure on single pieces in and out of the water.

The ice was now all sawn and broken up close to the stem, a small lock piece across the forefoot only remaining, and a great quantity had been parbuckled out and strewn thickly on both sides of the dock, requiring some little manœuvreing among it to get to the edge of the cuttings. The sun, too, was making a visible impression (decreasing) on these exposed pieces, also on that lying detached in the water, which when packed close up to the N.E. part of the dock left a considerable space clear ahead of the ship, in fact, the only open water to be seen anywhere within a visible distance, and not even a sign of ice

moving, nor opening out, either in Wellington Channel or Barrow's Strait, up to

this time, the middle of June, could be detected.

With the aid of a few 4 lb. charges we had shaken the ice very much under Ferther obstruction. the stem, also on either bow, scaling off a good portion of the upper surface, when there appeared only to be holding her in the cradle the lock across the forefoot from the nine feet mark down, which as the tide got low would fall back so that the eight was distinctly seen. Now, at this particular spot, we could only work effectually with saws and axes at the last quarter ebb or first of the flood; so I determined on trying more of the 4 lb. charges, and blow it out; accordingly the holes were dug, and they were fired, bursting with such good effect that they not only blew out the lock but shattered much ice about her bilge aft to the starboard fore chains, besides several cracks nearly to the

gangway.

It was now the 23d, and much more work appeared yet to be before us before we could possibly hope to get the ship afloat,—certainly not before the next springs; and as it was now three days after the full of the moon the tides would be taking off. Lately I had observed at the highest tides not more than 11 ft. 10 in. indicated on the stern post, a decrease of four inches from what has formerly been shown there, whereas in the small hole under the port counter there was still the same, 13 ft. 8 in. This I was at a loss to account for, hardly thinking that the ice so close to the slip had been sufficiently lightened or so detached from the main floe as to force up with the tides and lift the ship with it, although from other circumstances something of the sort was evidently the case. One symptoms of strainof these circumstances was the apparent straining of the hull visible only at certain times of tide, and observed not only by myself but the master. As the tide rose the ship now rose with it from the three to only one half a degree of heel to starboard at high water, and lost those appearances chiefly at the port gangway and starboard bow, but she looked as if trimmed well by the head. On considering these circumstances, it appeared to me that the ship from aft forward to the gangways was held and supported by the ice always, all before that only getting sufficient support when the tide was up; hence the cause of the appearance of straining, and more evident at the low water on the gangway

To find out how far this was really the case, and the cause of the decrease in Means for ascertaining the cause of difference depth at the stern post, whereas under the counter the soundings were the same, the cause of depth, &c. I had a hole dug in the ice close to the stern post, in which was placed a graduated pole resting fairly on the ground. In the cabin a spirit level was secured and adjusted, both noted at the low-water mark, and closely watched with the When the tide got up to the usual mark, 11 ft. 10 in., on the stern post, it stood, showing at the same time a like depth on the tide pole, where it went on increasing until high water, giving then the same soundings as in the small hole under the port counter. The level in the cabin, too, after the tide Floating power of ice. small hole under the port counter. The level in the cabin, too, after the tide had reached the 11 ft. 10 in. mark, began to waver, gradually moving to the other end, where at high water the bubble became stationary, thus clearly indicating that the difference of depth was caused by the ice lifting the ship fairly off the ground, acting on her like an immense camel, and, as it was only on the starboard side the ice had been so reduced and cracked, as the tide increased it

lifted her upright.

The remaining banking at the gangways was now removed; and I have no Further proceedings. doubt that, could we have cleared the long ragged crack which had opened fore and aft on the starboard side, and enlarged the whole dock considerably, we might have hauled all out together, and shook the ice off in the deep water. We had now satisfactorily proved that on that side from a little before the gangway right aft all ice was fast to her bottom, and as the tide fell she would heel to starboard, and her weight close home this long crack. I do not mean that we could not clear this crack. It was the time it would take, and as that to us was of so much consequence I adopted a more expeditious measure, and

which proved every way effectual.

Two saws were manned, one to commence from forward, the other from aft, Progress. and a straight clear cut made through the ice within this large crack, crossing also two others lately made nearly at right angles to the ship's side. The line of cutting was within three feet of the vessel, and a series of holes were dug in it through to the ground; when, as the whole mass floated up with the tide, three four-pound charges were ignited in the foremost ones, and exploded with such success that as far as the gangway, the ice was so shattered that by the

June 1853.

23d.

Jane 1853.

evening of the 25th we had cleared it all out, leaving a narrow space of open water alongside of sufficient size to allow of the ship moving on end with a good high tide, and clear of those detainers abaft. I had reason to think also that no ice was sticking to her bottom from the gangways forward.

Further intentions.

I was now considering how far prudent it would be to remove any more of the remaining ice with the spring tides so distant—well on in July; however, as the present ones, although taking off, were still good at night, and there being yet four holes in the cut, I determined on trying with the next high water whether the charges placed so to blow off in quick succession might not only loosen the remaining ice from her bottom but shatter the whole remaining bed, which would indeed be a great point gained. It was perhaps a desperate remedy, but ours was a desperate case, and there was no saying when we should move her to anything like certainty, for now the work was becoming discouragingly slow and tedious, and we might not possibly get her off while such masses stuck to her bottom until the whole body of ice moved out of the bay and took her A circumstance most decidedly to be avoided, for from last year's experience we have no reason to think that it will be otherwise.

I could not say that I felt very sanguine of success in the present state of the tides, and I was doubtful too whether the proximity of so many charges exploding so quickly after each other might not injure the ship. However, there would be nearly 18 inches of water under her at the first shock, as well as a great deal about her which would tend to deaden the effect; and it was well worth the trial, if only to get her more speedily on her beam ends. Another circumstance too was, that the men were beginning to feel the constant effect of working in water, and standing about with wet feet in so low a temperature, for the sea boots supplied were miserably unfit for what they were intended, and the assistant surgeon had also reported men at various

times unfit for work on the ice.

26th.

State of crew.

It was high water this morning at 2.35, every hand was therefore on deck at 2 o'clock. Sail immediately set to a light breeze from E.S.E.; purchases manned, and hove tant; when abreast of the starboard gangway, close to the ship, in No. 1. hole (see diagram), a 4 lb. charge was placed, and others held in readiness. At this time there was 14 feet six inches water at the stem, but only the 11 ft. 10 in. mark covered on the stern post, the ship nearly upright, and very much by the head, showing that she was off the ground abaft. was ignited, and its explosion most anxiously watched for, which was followed by so good a result, no other than causing the ship to tremble, and breaking up a good portion of the ice, that I had the remaining canisters in directly, keeping the purchases up the whole time to as taut a strain as they would bear. No. 2. was in the whole half way along the main chains, No. 3, the mizen chains, and No. 4. abaft, and close up to the stern post, with their fuzes ignited, being so cut that their explosion might follow each other so quickly that the commotion credits up, and or wave created might be kept up so long as possible. The bursting of the charges was followed by most gratifying results, in the rending asunder the icy grasp by which the ship had so long been held, that she appeared to rise as if relieved, then settling down, and with a sally to starboard crushing with her own weight the small ice, and forcing huge slab-like pieces on end out of the water, as if mounting up her side, and with a taut strain on the purchases by the men kept jogging at them, that she sprung ahead, and the slack so quickly hove in, with hurraling, and shouting "She is going," that by 4 o'clock we had got her 42 feet on end. The ice was now the obstruction, jammed close up to the N.E. part of the dock, which before we could in any way remove her heel was again on the ground. However, as we had been affoat for quite half an hour, and with the pleasant assurance of knowing that release was in our power, that the ship had sufficient support on the starboard side (the way she was heeling) to prevent her falling on her beam ends as the tide fell, and it being Sunday, I let all remain quiet for the present.

ship moves ahead.

Distance gained.

On examining those large pieces that had been broken and forced out by explosion and ship's weight, they showed convincing signs of where they had been so long adhering, by bearing on their inner portions a perfect smooth and moulded form, showing the black marks and seam-like impressions they had taken from the ship's bottom.

With the afternoon's tide of the same day, after getting a few pieces of ice out, we made another effort to get the ship ahead, but there was not water sufficient to float her. In fact it is only with the night tides now, after removal of more of the floe pieces, that we can complete what we have so successively begun.

Monday morning the 27th, at high water, we got the ship ahead 21 feet; when, the ice (loose) again stopping us, we had to clear it out, and pass some of it astern, before we could make another move; however, on the afternoon of the 30th her stem fairly butted the head of the dock, and she could lay affoat at all tides, there being 3½ fathoms under her at low water. Thus after having lying nine long months on the ground, and the greatest part of that time held power-less in what you may call a complete ice berg, have we got our ship once more It was a subject for rejoicing and to be thankful for, for it has indeed been a time of uncertainty and wearing anxiety. How all have got over it so well, God only knows, and it is to Him that all thanks and praise are due for bringing us safely through such a time of trial. I trust never to be subjected to such again.

Frequently, as the winter advanced, and we were getting her upright, with comfortable assurances of the stability of our work on her holding up for some time at 3 or 4 degrees after the tide had left her, when all of a sudden would come a tremulous motion, and down she would go with a heavy crash, upsetting all that we had taken so much trouble to build up, so that it had to be gone This too happening sometimes in the night when lying in bed, Doubts. after a hard day's toil, with anxiety preventing the much-coveted slumber, a fancied security lulls you off into a troubled dream, from which you are suddenly awoke by a feeling that she is falling down. How convulsively have I grasped the lee board of my bed, in unutterable anguish and doubt as to whether we should get her up again, for if she had only bilged, and the water are in the world soon have become a mountain of ice and there is no gazing got in, she would soon have become a mountain of ice, and there is no saying what we should have done. The walls of the house, then, as they stood, would have been our only refuge, where we might have got through the winter; but it would have been a fearful trial for some.

This we may say has been a circumstance unparalleled in Arctic navigation; and when it is considered that the "North Star" is the largest ship that has ever wintered in these regions, and with so small a crew, 41 in all, none can say that we have an easy or idle time of it, nor "holding on the slack," as some of our kind friends have most facetiously termed our part in the expedition.

The ship's draught of water, now we had got her affoat, was found to be Ship's draugh of 14ft. Sin. forward and 14ft. 2in. abaft, so, if we had not kept the strain on the water. purchases we did, and up to it, as she moved on the explosions, I doubt it we should have got her off so soon, for 13ft. 10m. was the greatest depth we ever had at the stern post, and as far forward as the gangway, when it began to

My first object, after getting the stores on board which were lying on the ice Further proceedings. alongside, besides the spare rudder (put together during the winter) shipped, was to ascertain what damage she had sustained in her bottom. This could Sweep the bottom.

No damage ascert. only be done by sweeping; and the hawser meeting no obstruction in many tained. passes fore and aft along the keel, more than from a few pieces of ice still sticking to her, soon worked off, and her making such little water, that I concluded she had received no material injury. This was indeed most satisfactory; for from the time she got on shore up to January, the crashing which took place when she fell, the splitting and grinding noises heard in every part of the ship going on under her bottom, was sometimes alarming.

Our losses have been very little; but one thing I never expect to get; that is, Probable loss. the small bower anchor we were riding by when the gale came on; also twenty fathoms of the chain, for the ice lying over it is hummocky and heavy; and I see no hope of its recovery, without the ice, when it drives out, as it did last year, does not take the buoy, which I mean to have put on the chain, along with At all events efforts are now making for its recovery.

The weather throughout the month of April was fine, with only one gale of Weather during the very great severity, which lasted for nearly three days, on one of which the quarter, April, wind was continuous throughout with heavy snow drift, the other two lulling occasionally. The wind was N.W.W., and W.S.W., 7 and 8 the strength. Winds between N.N., W., and S.S.W. have been the most frequent this month, and generally during the breezes, snow thick and heavy, besides the drift. The lowest temperature at the ship was 15.6.— But it was lower with me

June 1853.

27th.

travelling in the Wellington Channel, down to 22.—, on the first of the month; whereas on that day at Beechey Island it only fell to 10—.

. إنالا

The month of May has certainly not been a pleasant one, except for a few days about the middle of it, which was the only good opportunity of refitting the rigging, &c.; even then we could not complete it, for it came on so cold and raw that everything became stiff and rigid. This weather was accompanied with much snow and sleet, especially on the last days of the month. Winds from the westward have been the prevailing. Those from south to east generally light; once above 6, but only for a short time; hardly ever beyond 4. On one occasion a strong breeze from N.W. 8 and 7, but only for a short time.

Wild Fowl, &c.

Jane

On the 22d May a flock of duck were seen winging their way to the northward, flying very low, and a day or two after two or three glaucus gulls were hovering at ut the south cliffs of Beechey Island. One or two seals came into the dock directly we got the water open at the head of it, and one was shot. We never saw any after so near. One previous was seen in the fire hole. On the 28th the thermometer was up to 42- in a light S.E. wind with thick snow. This temperature did not continue long. June set in with thick snow weather, continuing heavy for the first four days, during which time the wind was from all quarters, never steady at one for any length of time. E.S.E. the strongest (8). After this the weather got milder, improving daily, and thawing going on rapidly, making the walking on the snow very heavy, and water showing on the ice, especially where we had gravelled. Dovekies too began to make their appearance, flying past the ship, and we occasionally got a few. The winds from every quarter throughout the month, except S.W., seldom or ever exceeding 4 in strength.

Temperature for the Quarter, and Mean of each Month.

	Maximum.			Minmum.	Mean.
April		-	31.+	15. —	1.83.+
April May	-	-	45. +	4.—	19.+
June	-	•	52.+	25.+	36.8.+

July 1853.

Second Journey to Cape Beecher and back between 11th July and 11th August 1853.

Preparations.

Boat sled, provisions, &c.

Intentions.

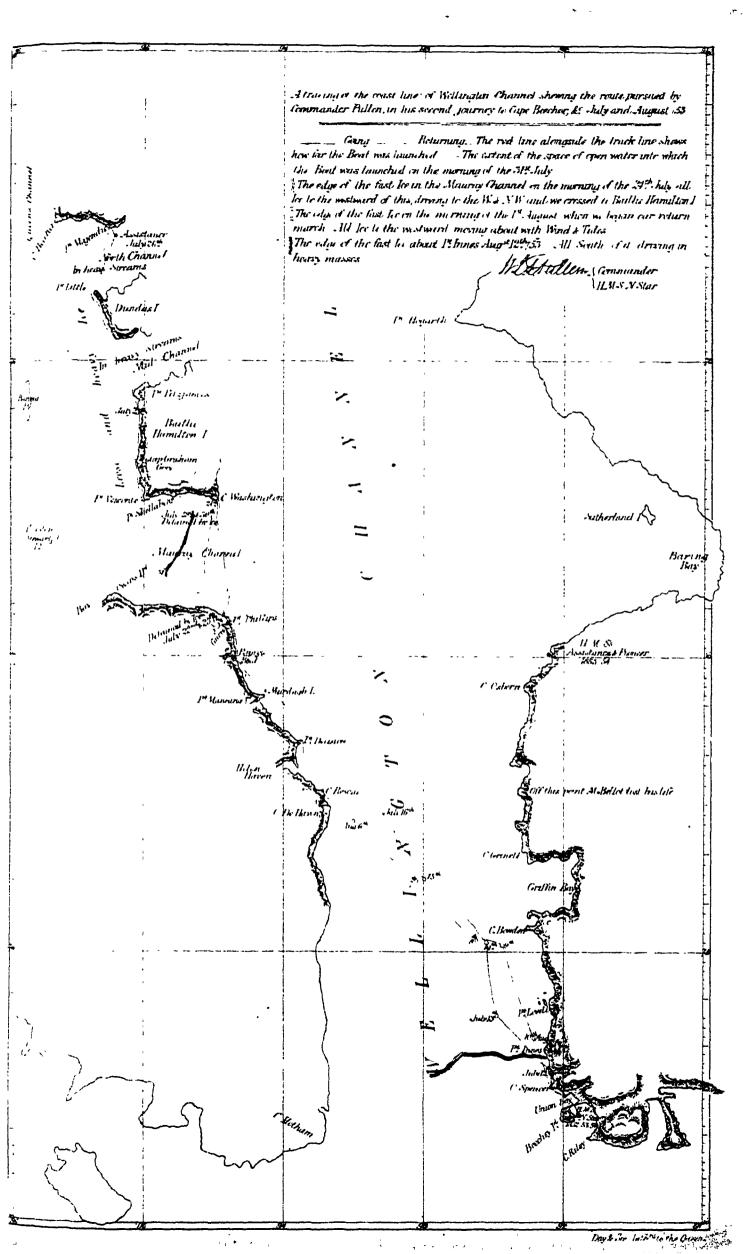
2.2.(...........

Leave for Cape Beeche-. I was now able to leave the ship for the performance of that journey I had before contemplated, and which was so necessary, as no account or traces yet had been found of Sir Edward Belcher's division. Preparations were therefore made; and considering how likely it was that from the state in which I had found the ice last April much open water would be met with, and a boat required, the gutta percha one left by the "Prince Albert" was forthwith repaired, and a solid sled constructed to carry her on. The sled was made of 3 in. pine, its length 17 feet, depth 2 feet 6 inches, and breadth 5 feet, weighing, with boats, oars, masts, &c., 385 lbs. The weight of the boat was 670 lbs., provisions, gear, &c. 1,683 lbs., making the whole amount 2,738 lbs., or 274 lbs. for each of the ten men I took with me. An officer, Mr. Shellabear, second master, was also of the party, mustering altogether twelve each, victualled for twenty-one days, besides that already en eaché.

My intention on reaching Captain Penny's boat at Abandon Bay was to launch her, Mr. Shellabeer and five of the men to proceed along the coast to the westward, while I with the remainder visited Cape Beecher; and write again, either there or Port Phillips, as circumstances might direct. I also should visit Houston, Stewart, and Baring Islands, if possible.

I deferred leaving as long as I could, for there was much water on the ice, particularly in Union Bay, and I was in hopes that the springs coming on would be the means of draining it off; but they having such little effect I could delay no longer, and on the evening of the 11th July I sat out on our wet, journey; and to avoid the glare of the sun, and have the full benefit of his heat for drying our wet clothes, boots, &c., we travelled at night.

There was a great deal of water on the ice, causing it to look like an archipelago of small islands in many places. Sometimes by making a circuit we



			•
		,	
	٠		
			n

managed to avoid several of the larger pools, but it added greatly to our daily journeys. However, we made up for it by getting pretty dry spots to encamp on, and, which I consider a most essential point to be gained, comfortable and

We met with several large holes, quite through the ice, and tried for soundings in most of them, with forty fathoms of line, the whole length, but could not get bottom. In one about four miles off Cape Bowden, the ice was not more than two feet in thickness, but bore the appearance of having worn away very much, as well as the surface ice, showing quite different from what it did last April. Others again we saw four and six feet thick.

On the morning of the 17th at 1h. 15m. after having wandered some time Reach Cape Ther. 4 a.m. 41+. from the direct course in a thick fog, we got into Cape Rescue, and encamped. It was Sunday; I did not therefore go on until the afternoon of the next day, in consequence of which I was enabled to get observations for fixing the position of the point. The latitude differs somewhat from what I got in April; but I Lat. 76° 16' 12" N. can account for that; it was then very cold for observing; now comfortable, of Cape Rescut. and you could arrive at accuracy; but I defy any man, however good an observer he may be, to be certain of his sights when the temperature is so low that you feel yourself fairly freezing. I have tried it often, with the metal of the instrument guarded, but have seldom escaped without feeling it, or got Ther. 3.15 a.m 36+good results. 34. - was the lowest temperature I ever observed with.

The caché of provisions we left here last April was opened for examination; Wind southerly. and much of the bread was found wet. It was picked out, and the good dried as

much as possible before replacing it again.

It was 2. 30. P.M. before we moved on, and with a good floe at 5.20 were off Point Decision. In the cracks, where open water was showing here, we saw dovekies for the first time since leaving Point Innes, and a few were shot. Wild fowl Moving on, the wind came up fresh from S.E., and drove the sled along under sail at a pretty good rate, over ice not very smooth, certainly, but quite at the rate of five miles an hour. We could not, however, continue it long, for off the low Point Manning we found much open water, and long stretches of thin Much open water. rotten ice, which obliged us to make wide detours, to avoid getting in the water. Numerous ducks and dovekies were in this water, but so shy, particularly the former, that it was impossible to get near them. Seals too were occasionally seen. They also gave us a wide berth, and were very watchful. I cannot say that I should like to be dependent on either for my daily meal.

On Tuesday afternoon, the 19th, we reached Abandon Bay in a heavy down- Ther. 2.30 p.m. 43+. pour of rain; in fact it had been showery for the last twelve hours, and wind veering from S.E. to S.S.E., blowing strong occasionally. The thermometer was down to 34. +; so with our wet garments it was sufficiently uncomfortable.

The boat I found full of water, occasioned chiefly by the snow thawing Penny's boat which was in her. She was accordingly baled out and cleared, and everything spread so that it might dry the first opportunity. All powder in the tin cases was useless, and the clothes worn out cast-off garments, &c. The case of pemmican Mr. Goodsir had buried was now found, but nothing else, as I had expected, having understood that some fuel (grease) had also been cachéd there.

I thought it better to move on, and ascertain how far we should have to drag the boat over ice, before I ventured to disturb her. Accordingly, after passing and encamp. Reach Point Phillips, and encamp. over much uneven floe, at 1h. 10 m. of the morning of the 20th we encamped on the low shingle beach about Point Phillips. We were some time getting on shore, for it was high water, and the ice all along the beach affoat, lying some distance off, which, together with the leaky state of the boat, from the severe jolting over so rough a road, we could not put much in ner at a time, therefore had to make many trips. While the tents were pitching I got a view of the ice to state of ice the westward, and was fully convinced that we could make no further move with the sled; and the loose ice too being close home to that fast, there must be some move in it before we could get on by water. The boat was therefore hauled up ready for repairing, which she certainly much needed. It was now raining very heavily, but quite calm. However, at 11 it cleared up, and I went to the top of the highest land, and got a good view of the further intended route to Cape Beecher, viz., westward of Baillie Hamilton and Dundas Islands, and for at least 10 miles to the westward there was open water, with only a few

July 1853.

18th.

July 1853.

Foint Phillips, Lat. 75° 33′ 7″ N. Long. 94° 22′ 32″ W. Variation 114′ 20′ W.

21st.

Ther. 3 p.m. 33. + .

Mid. 33. +.

loose pieces of ice driving about (with the light westerly wind) between Cornwallis Island and the southern shores of the former. It was also clear to the westward of Baillie Hamilton, but not to the eastward.

From Cape Washington, the S.E. point of Baillie Hamilton Island, almost in a straight line directly across to about half a mile N.W. of where we encamped, was the edge of the fast ice; but for some distance within this boundary, or to the eastward, it appeared very rotten, and would soon break away. I hastened back to the camp, and had the boat been fit would have started immediately; but it was impossible, for all the patching we had given her before starting had so cracked and separated by the shaking that she was just like a sieve; so there could be nothing done until she was finished, and we were getting on as The grease fast as our imperfect means and want of firewood would allow. lamps were not sufficient to heat the irons. In the mean while I got the latitude, and a set of equal altitudes for time, which, with others on my return, enabled

me pretty correctly to fix the position of Point Phillips.

The boat was not finished until late on the 21st, and as the wind has come from the N.W. lately the whole channel was full of ice, looking again as if it would never move. Under these circumstances I determined on not making use of Captain Penny's boat, but proceed in the gutta percha one alone for Cape Beecher, taking five men and Mr. Shellabear; the rest to remain here until I returned. I did not expect to be absent more than six days, notwithstanding the unpromising aspect of things, fully hoping that a shift of wind would soon open a passage for us to cross to Baillie Hamilton; tides too might act favourably, for one of the "Lady Franklin's" parties speak of the flood coming strong from the westward; we may then infer that the ebb will be to the westward. I cannot myself speak from experience; but having found they rise sufficiently high to allow of our proceeding by tracking; inside or between the beech and floc, I decided on taking advantage of it to get westing, and seize the first chance for crossing this southern channel. After leaving orders with the petty officer in charge to explore the country, and endeavour to pick up some game to assist their provisions (failing which, and I not returning in time, to replenish from the penmican and bread in Abandon Bay, only 4 miles off), at 10.30 p.m. we moved on by tracking inside the heavy floe ice.

22d. Ther. 4 a.m. 33. +.

Ther. noon 40.+ .

23d.

Obstructions to our advance.

At half-past one the next morning we were brought to a standstill, for the N.W. wind had driven the ice so completely in on the shore, and filled up the channel, that we could not get either one way or the other; a thick fog came on too, so that we had nothing left us but to encamp, having only gained about a couple of miles. At 4 h, the fog cleared off, and we saw that unless the wind fell or changed there was no knowing how long we might be detained. Towards noon there was decidedly an improvement, for the wind moderated, but the ice was yet too heavy to move, and was also close packed; the thermometer at the same time rising to 40 +, with snow falling soon after, I was in hopes a change would follow. At midnight the wind was light from N.N.W., and forty minutes after we got the boat in the water, and were gradually gaining westing by narrow lanes of water, threading our way among heavy hummocks and floe-ice close to the shore. We had rough work of it, and at 4h. the ice was closing in on the shore. However, we got quite far enough to the westward, but to attempt crossing would have been certain destruction; we therefore hauled the boat up, and pitched the tent. The tide too was on the ebb, and setting strong to the westward, the ice passing quite at the rate of 2, miles an hour, with a light northerly wind, so that by half cbb I expected we might have a clear passage, and get across. In this I was disappointed, for, although there was an open space of water to the eastward at 8 h. this morning, and leading apparently across, the fog was so thick that I did not like to venture. The wind was now light from the westward. At 10 h. the tide had evidently turned, for it soon showed a rise; moreover the ice was driving as fast castward as it was at an earlier period west, closing up all open water, and there was no possibility of moving yet. The thermometer was getting up now, and stood at 51.2 +, with a light wind from the E.N.E., which gradually veered until 8 r.m., when it settled at south, with rain, and continued all night.

On Sunday morning the wind was still southerly, and the ice driving fast to the westward, with the ebb tide, and off shore with the wind. At 5 it was well off shore, and opening out to the eastward, but packing in on the southern shores of Baillie Hamilton Island. Our breakfast was soon ready, and every

Wind changes. 24th. Ice opens out, and we cross the South Chan-

preparation made for a start; when 6.40 p.m., having so much open water, notwithstanding the rain and thick haze, we shoved off, and made sail to a moderate S.E. breeze for Cape Washington. We found the passage clear, and the weather brightening up; we could see either shores. The ice we met in detached pieces was going fast to the W.N.W., with the ebb tide, and of course those hummocks showing a larger surface faster than the floe, having the assistance of the wind, at all events the speed of none I should say came up to

At 9h.32m, we landed under the high bluff of Cape Washington, having run a distance of about 11 miles in a N. by E. course true. I landed close to the heavy pack, still fast, and could see from some of the highest hummocks as well as the land that large pieces in the channel were streaming off, and following the broken-up floc to the westward. All along the southern shores, as well as the eastern of the island, the ice was still heavily packed, and on the latter it has never moved this season; and being anxious to make the most of the open water I shoved off again. The tide, however, was on the change, and before we could get through to the open water the loose stuff driving in on the shore closed in on us so rapidly that we had barely time to haul up on a floepiece to save the boat from being crushed. All was now closing up, except Return to the shore. that well out in the channel, so we again made for the shore; and it was not until after much hard labour, hauling over ice and making portages, that we succeeded in reaching it, and encamped close to the western part of the high bluff of Cape Washington. It was forty minutes after 10 h. when we got on shore, the rain pouring heavily down, and continued steadily so until midnight. Feeling desirous of examining into the state of the ice on the eastern shores of the island, whether it might not be possible to get to Cape Beecher or return by that route, I walked along the beach in that direction, passing close under the high bluff of Cape Washington, the cliffs seeming to be alive with a rookery of kittawekes. From the extreme point I gained about 3 miles along the shores from the cape. Saw nothing to convince me that the route was practicable, for the ice was heavy and hummocky; no symptoms of open water, therefore not available for either boat or sled travelling. It did not exhibit the slightest indication of having or would move in any reasonable time, and it was forced so well in on the shores that not even inside it could be found water for such a light boat as ours. I had great reason to think that I had been most fortunate in not succeeding last April in getting into that route, as I attempted, on my return from Cape Beecher.

On my return to the tent, saw that all water was closed up again by the ice driving fast to the castward, and packing close in on the southern shores of Baillie Hamilton Island, leaving no hope of our being able to get further on Ther. 6 p.m. 35+ this day, we therefore remained in camp until a quarter to three on Monday morning, when (with the high tide), finding water sufficient inside the ice to Move on to the west float our boat, we moved on with a tracking line, pulling and poling occasionally as circumstances allowed. Sometimes we had to launch over the ice, and were stopped frequently for hours together. At length, by taking every advantage also of the tide and ice opening out, at 10 p.m. the same night we landed on a low point a short distance south of Point Fitzjames, and encamped. In this run Progress. we were greatly assisted by the wind after getting round, and about a couple of miles beyond Point Vesconte, where we had the last launch over the inshore

ice.

Inside the moving masses further north we could generally get along, and the water being smooth, with a fair wind, our progress was proportionally rapid. The tide on the ebb was going with us, but so close in shore as we kept we did not feel its full strength. It had taken a northerly direction after passing Baillie Hamilton Island, and all the ice now in sight, except the grounded masses in shore, was in full motion for the Queen's Channel at not a greater rate than 24 miles per hour.

The next morning, at 6h. 40m. we shoved off again for Cape Beecher, crossed the channel between Baillie Hamilton and Dundas Islands (middle channel) Move on. through much stream ice, kept close along the western shores of the latter island, and at 11 h. 35 m. landed at Point Little for lunch. On stepping out of the boat I turned towards Cape Beecher, when my attention was attracted by the appearance of ships, but thinking it occasioned by the mirage throwing up and distorting the heavy hummocks I had previously found on that spot, I

July 1853.

26th.

July 1853.

" Assistance " and " Pioneer " seen.

walked along the shores to the eastward, to endeavour to shoot some dovekies I saw, to add to our stock, when the objects presented the same appearance. I returned immediately to the boat, when with the glass saw at once that it was ships, and distinguishing a steamer concluded them to be the "Assistance" towed by her tender the "Pioneer." Lunch was no more thought of, with an exclamation of pleasure every man pulled off his outer frock, we shoved off, and they bent to their oars with a right good will.

The distance across this northern channel was seven miles, much ice was streaming to the N.W. in long narrow lanes, through which we fortunately found patches of open water to allow of our passing, but all our firing could not attract the attention of the ships, nor did they see us until we got well into the clear space of open water about two thirds of the way across, when they stopped, and at 12h. 30m. I had the pleasure of shaking hands with Sir Edward Belcher and all his officers on board their ship "Assistance," now fast to the land floe off Point Majendie.

This was a most opportune circumstance, more than we or they at all expected, and satisfactory to me in being able to communicate personally with the head of the expedition, after a separation of better than eleven months. Two or three hours later we should have missed them, for they were on their way to Beechey Island by the eastern route, and there was yet much open water in that direction.

Despatches, &c. at Cape Beecher. I learnt that their parties had first visited Cape Beccher on the 24th April, but only found the cask of newspapers I had buried there on the 10th. The despatches, &c. in a Normandy pippin tin, and placed close alongside the cask, had been overlooked, notwithstanding my notice intimating that such had been left, consequently the officer returned without them, but being sent back he succeeded in discovering them.

In that second trip despatches had been buried where I had left mine, for my party when it was visited again. The "Assistance," however, on passing the point now, on her return, found them still remaining en eaché, therefore took them on board, with the intention of carrying them herself to Beechey Island. It was then I first saw them from Dundas Island.

From Sir Edward I learnt that much new land had been discovered, but no traces whatever of the missing ones; he also told me that he was going to Beechey Island by the eastern route, and should now only stop to get his despatche ready for me, it being my intention to return as I came, so to pick up my men left at Point Phillips.

He had at first intended keeping me with him, considering the eastern route the most practicable, and much easier for myself and party to return to Beechey Island by his ship. On this point, however, I differed, not thinking it likely that they would get down before us, in consequence of the state m which I found the ice to the eastward of the island. This opinion I gave Sir Edward, and also that I considered, from what I had observed, that passing down the western shores of the islands was the most likely way, remarking that "I do not think you will get down otherwise." My suggestion was not taken. Therefore, after receiving orders to proceed to England, &c., with the crew of the "Investigator," on their arrival from Melville Island, should there be no vessel from England at Beechey Island when I got there, all despatches intrusted to me relating to our proceedings since last letters were sent home, I shoved off on my return, with the heartfelt hope of soon seeing home once again.

Most of the people in both ships confidently expected to be at Beechey Island before us. I could not give any of them such hope, and I received directions that should we be within sight of each other on the way I was to join. They got under steam, the "Pioneer" towing the "Assistance," and I shoved off; they to pass to the eastward of the islands and for the eastern shores of Wellington Channel; I for the same route we had come. I pulled in for Point Majendie, and landed there, not only to get observations but build cairns and deposit notices of the visit. This detained me until past noon, as I did not wish to leave before. I got some sort of sights, indifferent as they were in consquence of the thick weather; however, their results were, latitude 76° 12′ 47″, and longitude 95° 12′ 9″ W., with Point Little, or the N.W. point of Dundas

Opinion given.

Receive orders,

Leave "Assistance" on return.

Position of Point Majendie.

The position of Cape Beecher was July 1853. Island, bearing S. 15° 10′ W. (true). latitude 76° 13′ 30″ N., longitude 95° 38′ W.

Beecher

I now commenced my return, leaving Point Majendie about half-past twelve, Returningunder oars. We crossed the channel with little or no wind, and ice still drifting about in heavy streams, through which we had no great difficulty in finding a way. Passed close down the western shores of Dundas Island, crossed the middle channel, where there was also much driving ice, and that night, at 7h. 40m., landed on Baillie Hamilton Island at the same spot (close by Point Fitzjames) that we had encamped on before. The ice was still in the same state, driving about with the wind and tide, leaving in the north and middle channel wide spaces of clear water, but to the west of the islands it was pretty close in heavy masses, and at various distances off shore. There was however, inside, water,

28th.

and room enough for any navigable purpose. The next morning, Thursday, there was a thick and heavy wetting fog hanging about, obscuring everything; quite calm, with thermometer standing at 39.+. We could not, however, stop for it to clear, for the men at Point Phillips would soon be getting short of provisions, (I had replenished from "Assistance and with anything of a lead and such calm weather I knew we could reach them by midnight at the furthest. At a quarter to 6 A.M. we shoved off, threading our way cautiously among the heavy masses, when at 8h. 30m. it cleared off greatly, and we could make a better advance. At 10 A.M. I landed at Cape Vesconte, and half way up the hill got a good view of the channel for some distance across, but the fog was not sufficiently cleared to allow of our seeing Cornwallis Land. At any rate there were long leads of water to the S.E., and being very auxious to get across as soon as possible I determined on making the attempt. The wind at the time was light from N.W., so at 10h. 40m. we shoved off, under both sail and oars, and a fair prospect of making a good run. Soon, however, the fog, instead of going on clearing, was again coming thicker, and I do not suppose we had got more than four miles off the land when we suddenly found the boat encircled with heavy criving ice, and were compelled to haul up on the best floe piece as fast as possible. In a very short time every visible space of water, as far as the eye could see, was closed up, with that unpleasant sound of grinding and crashing as the pieces met going on around us at a fearful rate, worse from being hid, thus unable to conjecture how soon it might come upon our frail boat. At length the fog cleared, and we fully saw our position; not any immediate danger certainly, but still enough to show you how requisite it was to be active and keep your senses about you. The channel was completely filled from shore to shore, and the island shores Critical position. were the nearest, not more than four miles distant, but the masses between us and it were so heavy and in constant motion that to walk to it, much more get the boat along, now our only resource, was impossible. Wind and tide could only open us a passage, and the former not exceeding a moderate breeze, or it would be the worse for us; and in this jeopardy were we kept moving about, Detention. only to get on a smooth floe as the pack drifted and damaged our several localities, until 7h. 30m. of the evening of the 30th, when detected to the southward from a high hummock a long stretch of smooth floe apparently terminating in open water. The wind at this time was from south, and had been blowing lightly all day, which I do not doubt was making water on the southern shores, and the ebb tide now running, the ice would be opening out and spreading. That, however, I did not wait for, but determined on making a push for that we now saw, and forthwith began to launch the boat. We passed over Launch over the ice. a good deal of heavy ice; forced through small pools full of brash and small pieces; when at 11h. we reached the smooth floe; pushed on most vigorously, and at forty-five minutes after one on the morning of the 31st I had the satisfaction of again getting the boat in her own element, on a broad sheet of open Reach the open water. water four or five miles from Cornwallis Island, and six to the westward of Point Phillips. After such work we could not expect our boat to have escaped scathless; fortunately it was nothing more than what we could remedy by constant baling, for the ice with the fresh southerly breeze was now driving fast to the N.W., and increasing our distance every moment, until we were off it; when on making sail we ran along the land to the S.E., and at four o'clock reached Point Phillips, where I found my men all well, but getting very anxious Point Phillips at our protracted absence. They had made use of the bread in Penny's

5 E 4

July 1853.

boat, but had not been successful in getting game; in fact they had not seen any.

State of ice, &c.

I found the ice broken away from the main floe about three miles further to the castward than when I arrived here on the morning of the 20th, and for a considerable distance within the outer edge the floe appeared very rotten, evincing signs of a speedy disruption on this southern shore. To the north and N.E. it was as heavy as ever. Within a very irregular arc of a circle, touching Cornwallis Land about a mile S.E. of Point Phillips and Baillie Hamilton Island a mile or so north of Cape Washington, all to the westward of that by noon was a clear and open sea.

Gutta Percha Boat
ft. in.
Langth over all 23 to
Keel - 20 to
Breadth, extreme 6 4
Depth - 2 4

August 1st, 1853.

It took us nearly all day to repair the boat, which, by-the-bye, I must say is the best that could possibly be had for this purpose. We could not have got on with any other (say a whale boat) so well, or in so short a time; besides, her peculiar material insuring lightness, that she was easily handled, the crew of five men hauling her up on the ice in a much shorter time than double the number could have done with one in common use; and the distance she was launched was accomplished in half the time; she was not unlike a snake, pliant and light, and so giving to the irregularities of the surface that the men were comparatively little fatigued. The requiring repair so constantly was entirely from not having the proper material or means for putting it on. Much of the sound gutta percha had frequent hard rubs and rough contact with lumps of ice, but showed no other signs of injury generally than a slight indentation. I would strengly recommend them for this service, or in fact any other. She not only pulls and sails well, but is stiff under canvas, bow and stern alike, with a good flat floor.

I got observations again here, which gave me data for fixing the position, and which I have noted on the 20th. The temperature, while travelling this mouth, was as follows:—maximum 54.+, minimum 30.5+, mean 38.8+.

This morning was about the finest we have had on the journey, and we were moving betimes, preparing for our return, and all hoping for a final departure from such frozen scenes as were around us, for, turn which ever way you will, there is the same convincing reminder of what part of the world you are in. At 2. 30 A.M. we were up and moving about; when, at 3h, an object to the northward attracted my attention, and seemed as if coming fast towards us through the ice, bearing also the exact resemblance of a boat pulling. look with the glass did not undeceive me, when I concluded insmediately that it must be a boat from the "Assistance," coming in with something that had perhaps been forgotten. To make sure, I shoved off immediately, and, having nothing in my boat but the crew, we rapidly neared the object, and discovered it to be (standing alone) a large black hummock of ice. I got on the ice near it, and as far to the north as the eye could reach there was no sign of anything or indication of a speedy disruption of this ice. I therefore returned, loaded the boat, and at 4 h. 30 m. shoved off with the sled in tow; pulled up for the firm floe, harded the sled up, got the boat on it and lashed, and commenced our return march to the ship

Sled in use again.

At length the floe got so had and unsafe, with the sled breaking through, and all getting their share of wetting, that I was obliged to make in for the shore. This rotten ice extended as far as we could see towards Cape Bowden, over a cery wide surface; and I feel confident that a steamer could have forced her

very wide surface; and I feel confident that a steamer could have forced her way through it, with an occasional application of powder to shatter the heavy pieces. The water on the ice was most plentiful, and we had much difficulty in getting to the inshore ice of Abandon Bay, before again proceeding on our

The breeze was light from W.S.W., and we could make sail, but were soon obliged to take it in, for, getting amongst lanes of water and thin rotten ice, it was impossible to keep the course I intended, namely, direct for Cape Bowden.

course, now by the shore, &c.

Before reaching Point Manning we came to a very large space of open water, and were obliged to launch the boat to get along. Close off the point I now saw a low shingly spit, which must be the small island named by the Americans Murdagh Island, when they were driven up this channel, and is the furthest point they reached. In our charts it is erroneously placed off the bay formed by Points Rescue and Decision, and looked for there in my first journey to and from Cape Beecher, but not finding it concluded that it was hid by floe. It is now only partially uncovered, having still much heavy ice piled on top of it.

Bad state of ice.

Murdagh Isle.

The Point Manning, too, was perfectly distinguishable now, its description answering so well that I could not mistake Point Decision for it, as I had done It was then covered with snow; now bare, and on my former journey.

everything seen plainly.

We rounded the point under oars, and for a long time got along inside the heavy ice at high water by tracking; after which we hauled up on the floe, and proceeded with sled, and fifteen minutes before one on the morning of Thursday the 4th we landed at Cape Rescue. The ice was a mile off this latter point at the ebb tides, but returning again with the flood; and on either side for a Ther. 3 p.m. 33-8 +. considerable way was open water, with loose ice floating about in it. At Point Point Decision. Lat. 75° 21′ 24″ N. Decision it was also in the same state; and, having encamped there on the Long. 93° 51′ 46″ W. morning of the 3d, I sezed the opportunity of getting a set of sights for time, which, with the latitude obtained last April, fixes its position.

August 1853.

On examining the cairn and provisions deposited at Cape Rescue, found the Cairns at Cape Rescue. hears had broken in, and committed sad havock amongst the bread. I therefore moved the stores to another spot close up under the hill, on a line of compass bearing N. 34° 30′ W. Here there were plenty of large stones to build with. At the original spot it was nothing but gravel, where now two cairns were raised merely to attract notice, and containing the bearing of the Ther. 6 p.m. 36. +. provisions.

(COPY of NOTICE).

" Cape Rescue, July 17, 1853.

"Captain Pullen arrived here early this morning on his way to Cape Notice in cairm. Beecher, having left the "North Star" in Erebus and Terror Bay on the 11th, with a party of ten men and an officer, with boat and sled. Proceeded on the 18th.

"The above party arrived here on their return on the morning of the "4th August, having met the "Assistance" and "Pioneer" off Point Majendie. Sir E. Belcher intended passing down the eastern shores of Wellington

Channel to Beechey Island.
"On a line N.34° 30' W. by compass, underneath the second heap from "this, and close under the rugged part of the hill, is deposited 70 lbs. of " pemmican, 50 lbs. of bread, and some grease, all removed from this, bears having broken in on a former occasion. The cairn on the beach also directs " to the provisions."

Between this cairn and the one with the provisions. Underneath, directly on the line of bearing, was a large heap of gravel serving as a line of direc-The cairn on the beach was close by where the tents stood, and Cairn on beach. where we had landed; a tin was placed in it, directing to the provisions; and in case in either cairn it should be lost, several empty tins were about each with the bearings, and the words marked on them "Look for provisions."

Strong winds, accompanied with rain and snow, would not admit of our leaving this until Saturday morning, during which detention the spaces of open Wind N.W. water about the point became more enlarged, or more ice broke off from the floe, thus wasting away the quicker.

It was 10 A.M when we shoved off, and the flood tide making was driving all state of ice. the loose ice in on the shore, and opening out the loose stuff, causing much loss of time and difficulty in getting along with the sled, dangerous also until we got on to the sound floe; but there was no avoiding it, and to get on with sled or boat alone was impossible. Neither was the progress or state of travelling much improved when we got on the sound floe, for the surface water has so increased that to get along a distance of even 30 feet dry travelling was a rarity, and having to walk in the heavy sea boots was dreadfully fatiguing. They also were totally unfit for what they were intended, badly made, and of Ther. 32. + and 36. +. bad material, just like brown paper. Our feet constantly wet; and when the water got over the tops,—a frequent occurrence,—the cold was so intense that I was always obliged to stop, off boots, and wring out my stockings; and this was generally an occurrence, even under ordinary circumstances, of twice a day. At length on the noon of the 11th we reached the edge of the fast ice off Reach the extreme of

11th,

The open water was in long lanes, stretching apparently across the channel to Cornwallis Island, and the heavy floe pieces driving about in it, closing home, and opening out with movements of tide and influence of wind. We

August 1853

Active on board

Captain Inglefield

Concluding remarks.

were just in time to reach the water open, and were enabled to get round Cape Spencer by boat, and on to the fast floe in Union Bay, where, getting her once more on her carriage, we reached the ship at 5 h. 30 m. that afternoon, after absence of thirty-one days, with all the party in perfect health, but rather tired, having had throughout a most fatiguing and wet journey. Her Majesty's steam sloop "Phænix." Commander Inglefield, and "Breadalbane," transport, were lying at the floe edge.

From the appearance of the ice in Wellington Channel, all of a heavy character, no cracks in it, showing little signs of disruption other than a quantity of water in pools, so generally covered with young ice that I have sometimes found hard to break in walking among it, the advanced period of the season, and much ice in Barrow's Strait, leads me to think that Wellington Channel will not clear out completely this season; and the ice in several places

measured five and six feet in thickness, through smooth floe only.

This, however, is impossible to be certain of, for there is no knowing what a strong wind may effect, or when one may come on. Tides too have their share in it, and the best, I think, great at the full and change, with anything of a breeze. At all events, from what I have seen I consider that the western route as far as Cape Rescue is the preferable, and the most likely one to get earliest to Beechey Island, compared to the eastern shores. A more advanced position may be obtained by a ship, and the large space of rotten ice, so far as Cape Rescue, with steam at command, offers but little obstruction; then cut into the heavy ice inside the line between Cape Rescue and Point Decision, to await a further opportunity, perhaps not far off. A strong breeze from either S.E. or N.W. might probably clear it out at the time of spring tides.

In the Mauray Channel both cbb and flood follow the direction of the land. To the westward of the islands cbb to and flood from the Queen's Channel or Polar Sca, perhaps Davis' Strait, through Jones' and Smith's Sounds, &c. In the strength of tides, &c. I cannot vouch for more than 2½ knots in moderate weather; certainly not over 3 with a breeze in same direction. Heavy pieces of ice having a large surface above water, with a fair wind and tide, certainly will go fast, which may perhaps account for Captain Penny's imagining they are so

strong about these islands.

While detained so long on the ice between Baillie Hamilton and Cornwallis Islands, the tide appeared to have but little to do with the movements of it. It looked more like the wind acting on the high hummocky stuff, similar to a number of sails spread purposely to catch it.

The weather throughout was fine, occasionally, however, a heavy shower of

rain, but never lasting very long.

Winds were from all quarters, the strongest generally S.E., but never such as to cause detention, unless accompanied with thick snow or fog. Sunshiny days were few and far between; but the temperature two or three times was what we might call oppressive for travelling, the thermometer showing 53°. The minimum temperature was 29°; the general range 32° to 36°.

SUMMARY of DISTANCES travelled.—July and August, 1853.

Distance travelled	from	ship	at	Beechey	Island	to	Cape	Miles.
Beecher by floe	-	-		-	-	-	•	$121\frac{1}{2}$
Returning -	-		-	-	-			118
	W	hole l	Dist	ance	-	-	-	2392
Distances to Cape 1	3eecher	in st	raig	ht line	-	-	•	112

LATITUDES and LONGITUDES, &c., astronomically obtained.

		Latitude.		Longitude.	√ariation.		
		. , ,,		, ,,,	0 , ,,		
Cape Rescue	•	75 16 13 N.	-	93 42 29 W.	-		
Point Decision	-	75 21 24	-	93 51 46			
Penny's Boat	-	75 30 12		,			
Point Phillips	-	7 5 33 7	-	94 22 32 -	144 20 0.W.		
Point Majendie	-	76 12 47	-	95 12 9			
Cape Beecher	-	76 13 30	-	95 38 0			
•				* * * * * * * * * * * * * * * * * * * *	•		

W. J. S. Pullen, Commander, H.M's. Ship "North Star."

Tide: Ac

Weatner, &c.

August 1853.

The ice had only eased off in Barrow Straits on the 1st of August 1853, making a wide lane of open water at the floe edge, a short distance outside a line from the south cliffs of Beechey Island to Cape Riley. Two casks with notices were sent adrift directly, being the first we have dispatched this year.

The "Phœnix" and transport arrived on the 8th, barely finding open water "Phœnix," &c. sufficient to get along close on the northern shores. They had got into Lancaster Sound on the 27th July, and were obliged to go into Dundas Harbour, Croker Bay, to await the breaking up of the ice; and it was not until the 6th August that they could put to sea again, under steam; so the chances were against a sailing vessel getting to Beechey Island so soon.

On the 9th, both the "Phoenix" and transport were able to move to Cape Riley, and discharging went on expeditiously, inasmuch as the "Breadalbane" could lie alongside the rocks. Barrows Straits was pretty clear then, streams of ice only driving about with tide and wind, the latter from N. N.W. and N.W., light; however, the wind came in fresh on the 10th from S.E. and set the ice again in motion, moving to the westward, in on the northern shores, and drove the two vessels from their berth. They regained the floe edge again, about a mile east of Beechey Island, and were getting the stores, &c on shore to the house when I arrived on the 11th. The ice then in Barrows Straits was driving about in heavy masses, but a few lanes of open water were to be seen to the S.E. Both the new arrivals had already had a taste of the dangers of these regions; enough to warn them that they were not lying at Spithead. Each had received a slight nip.

The transport had brought out stores and provisions for the squadron, and all hands were therefore busily getting them on shore. There was every prospect of its being a very long job, for they were at least two miles from the house, and a little more from us; and having to sledge everything over the ice, with plenty of water in large pools on it, and the winding course to be pursued, increased the distance. The bread too, packed in nothing but the common bread bag, was liable to get wet and damaged.

Commander Inglefield was away leaving his ship two days after he arrived, having gone up Wellington Channel for the purpose of meeting me, and getting the sooner any intelligence I might be in possession of respecting Sir Edward Belcher's movements. Mr. Alston, mate of the "North Star," had gone with him. Commander Ingle-It is therefore probable that he would make for Cape Rescue direct, where I field's movements had left a notice stating where the "Assistance" was likely to be found, the gourse she was pursuing also where and when I meeted from her (27th July) course she was pursuing, also where and when I parted from her (27th July). Commander Inglefield, on reaching Cape Rescue, I thought might go on to Point Hogarth; but when I learnt that he had taken with him two boats, a whale boat and dingey, and only four men, I knew he could not get far with them. He might possibly go on with the dingey, and I had some idea of sending a party out to endeavour to overtake him, but on second thoughts considered it more advisable to send on at once to Sir Edward, more particularly as Commander Inglefield had not taken with him all the despatches.

As I had no officer to send with this party, I requested Mr. Elliot, the 1st Lieut. Bellot, French Lieutenant, and in command of "Phænix" pro tem., to furnish an officer; but charge of Dispatears. having none acquainted with the ice travelling, he suggested that M. Bellot, the French Lieutenant now in the steamer, would undertake the service. Knowing this officer as I did, and his knowledge gained of these regions while in the "Prince Albert," I considered he would be the most fitting person for the office; but being a foreigner I felt a delicacy in sending him, or giving him orders. However, he came to me some little time after, and readily volunteered his services, when a party was forthwith prepared. They were ready by the See B2. No. 95 (Finevening of the 12th. M. Bellot came on board, when giving him merely a letter closure) for his guidance, urging the necessity of keeping the castern shores of Wellington Channel close aboard, at 10h. that night he started for Point Hogarth, with four men and a small sled, lightly equipped, taking all the despatches brought out by "Phænix."

Amongst other reports I received from Mr. Pullen, master, was the recovery Recovery of S.B. of the small bower anchor and part of the chain, all of which I had given up as Anchor. The anchor was now hanging safely at the bows, so that the position in which we had been placed last year and throughout so long a period has not been attended with any loss of stores, &c., or, as far as we can yet see or find

August 1853.

See tenor of orders from Sir E. Belcher, July 26, 1850.

Draught of water aft 15 ft. 7 in., forward 15 ft. 2 in.

Position of " Phornix"

out, any damage to the ship. In fact she is in as good a condition now, for any service for which she may be required, as when we left England.

Returning home I think we shall hardly realize this year, for it now comes to that paragraph in my orders received from the senior officer, that should a ship arrive from England you will retain your post. There is a ship here. therefore do what I had been ordered to perform, namely, take home the crew of "Investigator," on their arrival from Melville Island, &c.; but by what I learn of Commander Inglefield's intentions respecting his stay, he will get away as soon as he possibly can, expecting the "Breadalbane" to be discharged before the 1st September. This is the period fixed upon for my departure. Of course then I cannot go, without either the "Phænix" gets away, and a vessel from the westward reaches this after she is gone. The latter as prospects go at present, I deem very improbable; the former not likely to get away before the 1st, as I hardly think the "Breadalbane" will be cleared by that time; at all events there is but little hope of our seeing home this year. Everything, however, will be ready. ship is well advanced in the canal, and we only require the getting on board from Northumberland House a few more provisions, as all had been previously landed, but 9 months for my own crew (41), while I was away, as I had ordered, never thinking that I should meet the "Assistance," and be ordered home. This we can complete when the men have done with the transport, for all are now busily engaged discharging her. On the morning of the 12th I went to the floe edge, and on board H.M.

On the morning of the 12th I went to the floe edge, and on board H.M. steam sloop "Phaenix," and saw that they were not lying in a convenient position for discharging, or was there a better one to be got in the present state of the ice. It was still moving about, but fortunately keeping a short space outside them. They were certainly in no immediate danger; but I must say I would rather have seen them in dock, and could not but help expressing surprise to Lieutenant Elliot that they had not cut in on arrival. He then gave the reason of having been to Cape Riley, and that they were getting on much faster there, landing stores; and, considering it myself, under existing circumstances, the best place, told him he had better get there when possible. Now, however, it was out of the question, and in the obstruction to it consisted their safety in their present position. To the costward of them, and stretching far out beyond Cape Riley, was a tongue of heavy bay ice, which protected them from any driving to the westward, and being within a line from the S.W. point of Beechey Island to Cape Riley any ice driving out of Wellington Channel and eastward as well as from Barrow Straits would pass outside, assisted off by the ebb tides of the bay.

Ice moves in the bay.

On the evening of the 14th the ice made a slight movement in the bay, and the next morning several wide spaces of open water were observed on its northern and eastern shores.

The wind when the ice first moved was 1 in strength from E. by S., but it gradually got up to 4, and at midnight, a stiff breeze, 6, lasting until 4 A.M. the next morning, when it fell again to a moderate breeze.

This move in the ice was, if I may so say, lateral, or across the bay, for it closed our canal, greatly reducing its breadth fortunately it stopped before it

came home to our bilge, but a hundred yards astern it was close too.

A strong north or N.W. wind would soon drive the ice off the north

Direction of move Probable effect of wind on ice, &c

A strong north or N.W. wind would soon drive the ice off the northern shores of Barrow Straits, and not at all unlikely out of this bay, and we should certainly go with it. To shake it off in the bay or hold against it would be an impossibility, but outside, with plenty of room, and a moderate breeze from same quarter, between north and south round by west, I should feel under no apprehension of not regaining the anchorage, or getting into Gascoine Inlet. dangers would be in going out; as I apprehend that as the ice moves southerly out of the upper part of the bay, from its shape is set over to the westward, and likely to jam you in on the shoal ground under the south cliffs of Beechey Second, a shift of wind to south or S.E., after outside, before you had got clear of the hamper, would be liable to detain you in it; perhaps get a good nip; even a calm would be bad, for then you have the whole influence of the tide, without knowing exactly its set. This is the time when a steamer has the advantage; and now even, with the ice only easing off from the mouth of the bay, one might work her way easterly, as we can see from the summit of the island leads in that direction. To or from the westward I see no hope of anything being able to go or come.

The winds most frequent now, and which do the greatest damage, are from August 1833 quarters between east and south; and the ice outside is not only heavy, but in general state of ice. continued motion, wind and tide both acting on it, so that the scene outside is ever changing, but never clearing.

How different from what it was last year; then all open water; now all crowded with ice. I fear much it will be a very late season, and it certainly looks very doubtful indeed whether we shall get any intelligence from Melville Island by travellers, &c., -much more by ship.

On the 16th the ice outside eased off from the mouth of the bay, taking a great portion of the long tongue piece intervening between the two vessels at "Phoenix" and the flow edge and Cane Riley. They were therefore enabled to get to it and "Breadalbane" the floc edge and Cape Riley. They were therefore enabled to get to it, and their berth. discharge, taking a berth outside close to the rocks a short way east of the extreme point.

Commander Inglefield returned on the afternoon of the same day, and on Commander Inglereporting myself to him, I learned that he had only reached Cape Rescue, and field's return. on opening my documents left on the 5th of August knew where to look for Sir E. Belcher. Further onward, however, he did not think it prudent to go, in consequence of the quantity of open water and bad state of the ice in every direction, therefore made the best of his way back to his ship. The route pursued, after crossing from Cape Spencer to the west shores of Wellington Channel by boat, was along the shore, walking from a little north of Barlow Inlet to Cape Rescue. Commander Inglefield stated that he saw no chance of the ice clearing out of the Wellington Channel this season.

Although the present position of the two vessels is not a very snug one, Opinion as to the fitthere is no immediate danger, but at the first move of the ice they must get new of the two vessels for this service. away from it. At present, with the wind northerly, it keeps clear, passing outside. I would rather see them in dock with us, for neither appear to be the sort of crast for this service. The "Phonix," in the first place, is too long and unwieldy; and to unship her screw is a work of hours instead of minutes. One is already damaged, and her false stern post shaky. The transport appears to want strengthening, and I expect the ice in a run would walk through her like brown paper.

They did not retain their position long, for on the morning of the 17th a moderate breeze from West and S.W., the ice was closing in on the point, and moving rapidly westward. They, however, appeared to be gainers by it, the "Phonix" and "Breadalbane" at least, for she got inside or north of the point, and secured to "Breadalbane" move again. some of the large grounded floe pieces in a very snug berth as long as the bay ice held fast; the "Phænix" at the floe edge, about a cable's length to the westward of her old position, with much heavy ice about her. Well within the bay the ice was opening out among the heavy hummocky stuff, all the floe moving away. Off Northumberland House two or three loads of provisions had been deposited among some of these heavy masses before the vessels went into Cape Riley, therefore we were now obliged to send for all our crew from the discharging vessel to get them on board. They had only been landed there in consequence of so much water making along shore and in the direction to the "North Star." Boats therefore were in use to remove them.

17th.

The wind on the evening of this day came round to S.S.E., but by midnight was blowing a perfect gale from S.E. 8 to 9 in strength in fearfully heavy gale. squalls. God help the two outside vessels; we could do nothing for them, not even see them, for the dense fog obscured everything. When at 2h. the next morning it broke away for a short time, and we got a view of both vessels, the transport snug and in safety, but the steamer in a very nasty berth, for the ice appeared very much pressed up about her, and nipping severely. Fog again shut them out, and suspense was again renewed, soon more particularly drawn to our own ship, and it was most providential that we had got the men aboard in time.

18th.

The ship was well secured with hawsers and ice anchors, and all was going on well, when at 4.20 A.M., in very heavy squalls, one of the anchors on the port side sprung completely out of its bed, and two of the starboard warps parting, the ship drove astern to the N.W. for about 200 yards, when, bringing up diagonally across the canal, and healing with the blast, that such a crashing grinding noise ensued that I really thought she was on shore again. Thank God it was not the case, for on getting on deck it was some comfort to find yet six fathoms of water under her, and all caused by the hawsers parting; August 1873.

Gale breaks

Union bay clears See letter, 17th Aug and reply. when in driving astern one of the port warps acting as a spring she broke into the ice, and finally brought up, completely jammed. On looking over the stern there were strong symptoms of being more damage done than we had bargained for, for the rudder appeared so surrounded with ice, and lying almost flat across the stern, that I thought it was gone, our new one too, which would have made matters worse, as we should have had a long job to replace it; happily, however, it turned out nothing of great consequence, for on getting the ship once more on end, with her head to the southward down the canal, when the breeze moderated the back piece was only found to be a little split. At 8 the gale had broke, the fog cleared away, and we could see both the Phœnix and Transport, the latter still in her berth inside Cape Riley, and not apparently having moved; the steamer surrounded with heavy packed up ice, but showed no indication of injury. At 11h. 30m, she signalled "in the pack." and the weather moderating so much in the afternoon that I sent a party to endeavour to reach her, and ascertain what, or if any, damage had been received. In the evening her medical officers were able to come up to us, to examine the state of our men brought forward as unfit to remain out longer, when I learnt that the vessel had been severely nipped, but was all right now.

At 9h. this morning it was seen that Union Bay was perfectly clear of ice.

On the morning of the 17th I received from Commander Inglefield a letter, requesting my opinion as to how I should act if in his place, under the orders he had received from the Admiralty, and with reference to the general order I had handed him from Sir E. Belcher to the respective captains, &c. In reply, I said that under existing circumstances I should carry out the Admiralty orders, considering that they were so imperative, the backwardness of the season and state of ice, so likely to detain a ship, even a steamer with a full complement of a sloop of war, that it was the most advisable thing to do. At the same time I did not think the "Breadalbane" would be cleared of her cargo at the rate the work had yet progressed, until the commencement of September, the time Sir Edward Belcher had appointed for being here.

Other circumstances too I had to consider in this answer. In the first place, the risk of having surh a large number of men (157) quartered on us here; moreover they were not supplied with the necessary fit out for a winter, and they could only be supplied from what the "Phænix" brought out, which would render nugatory the purpose for which she came; secondly, should she remain to the very last, then go away, and get caught outside, like the Americans, the chances were very much against their getting so well out of it as their schooners, for the steamer's size is very much against her

amongst ice.

I think there is still but a very slight probability anything reaching this from the westward there can be no cause of detention on that account, for Sir Edward's orders are the only point to be considered, and its being under one of those peculiar cases where you must be guided by circum-

stances.

19th. Walk to "Phonix."

Probability of see breaking out of the bay.

Beasons, &c

On the 19th the wind was moderate from South and N.S.W. I therefore walked to the "Phænix" at Cape Riley. As the ice in the outer part of the bay was adrift, I was obliged to take a small boat (dingey); when leaving at 10 o'clock it was past noon before I could reach the steamer, after much launching over floe pieces, and forcing through brash ice, and narrow lanes of water. She was lying nearly in about the same position they had taken on the morning of the 17th, now surrounded by an accumulation of heavy masses, so broken up that there was hardly a piece of ten yards over, making quite a labour to climb over it to get on board. Apparently she had received no injury, although many heavy nips. The tide was now on the ebb, the ice opening out, and clearing from the vessel; and from the very great change I saw coming down that the last breeze had made in the floe well into the bay, it was not at all improbable that with the ebb after the next high water, the loose stuff would move out, in fact perhaps the whole in Erebus Bay.

My reason for thus thinking was the broken-up state of the ice generally in the bay, and the forthcoming high water (after midnight), the highest of the present springs, would so loosen all remaining hold it had of the shore that with the following ebb I saw not how it could be otherwise. It was also likely that we should all go with it; and the transport, from being in the S.E. part of

the bay, with the westerly wind, although light, was in the worst position. However, at present there was no help for it, but I mentioned it all to Commander Inglefield; and there being many openings to the westward, besides all the ice Fruitess attempt to about the S.E. shores of the island in detached pieces, under steam he might well force through it, and get in very close to the "North Star." The fires were immediately brought forward, and hanging the rudder commenced, which latter operation took so much time that before they were finally ready to make the move all egress was stopped by the ice not wholly closing in about her but to the westward. She had drifted too with the ebb tide, and only eventually succeeded in hauling in to the grounded masses lining the rocky shores castward

August 1853.

of Cape Riley. Here, about 11 o'clock, I left her to walk back to my own ship, requesting Leave "Phoenix" Commander Inglefield (senior officer) to allow the men exchanging with our invalids, &c. to accompany me, and take their clothes, in the boat I had brought down with me in the morning. The "North Star" was then distant from the "Phænix" about 3 miles; accordingly we all started (passing the "Breadalbane," still within Cape Riley), when; after getting not more than half a mile on the ice, I found it so much broken and forced up into heavy hummocky masses that it was impossible to get a light boat, much more a loaded one, along with any degree of safety; I therefore sent them back to await a more favourable send men back opportunity; proceeding myself with two men to carry a plank for crossing places we could not vault over.

Towards midnight we were getting pretty well up towards Beechey Island, and a mile to the southward of the ship on a large floe piece, separated all round, and which we had been able to cross to by paddling a smaller piece with the To get across this, and on to the masses grounded close in under the island, we could easily walk up to the ship; but unfortunately on reaching its Critical position. opposite edge we found such a wide open channel that we were cut off entirely from the fast ice, and our frail island driving out to sea. We retraced our steps, but it was uscless, for the ice had so opened out in every direction that we could fine no separation narrow enough to bridge with our plank, only ten feet The greatest part of the time coming up from the "Phænix" there had been thick foggy weather, hardly cleared yet, making it very probable that we might not be seen from the "North Star." However, after trying in vain for some time to get hold of a loose piece to ferry one at least to the fast ice, and shouting most lustily, happily I saw a flag hoisted on board, soon followed by a Boat sent to our boat launching over the ice, and coming to our assistance. They reached us, and we joyfully left our watery island, pulling close up to the ship through a large and wide space of open water, arriving on board at 30 minutes after mid- Arrive on board. night of the 19th, from a most unpleasant position; and I learnt that the quartermaster had just caught a glimpse of us as the fog broke, while we were wandering round the detached floe-piece.

From the state of the ice over which I had this night walked, I felt convinced there would be a move out directly the ebb tide made strong The wind was from W.S.W., only a moderate breeze, certainly; but during the whole afternoon it had been blowing fresh from W.N.W. and N.W., and the ice seemed much loosened about all the shores.

Close in on the S.E. shores of Beechey Island, and half a cable within where the "Mary" yacht lay, were several pools of open water, so that it was possible to get her afloat once more, and the first time since she was hauled up on the

23d August 1852.

At 1 on the morning of the 20th the transport made the signal that she was driving out with the ice. We could render her no assistance, for it was impossible for men with boat or alone to get to her, and we might soon require all hands for our own preservation, for the critical time was fast approaching, in fact begun, by the ice driving south-easterly in the bay, and opening out as it got room outside. At 2 A.M. the effect of the tide was fully felt, for all began Ice in the bay moving, to move bodily out, and taking us with it. We did not, however, go far, as that and the ship with it portion between the ship and the island shore was suddenly arrested, after which no further move on the western side of the bay, north of the cliffs of suddenly stopped. Beechey Island, took place this day.

20th. Transport driving out.

At 8 A.M. the wind was in from S.S.W., blowing strong, and the transport was well out in the strait to the S.E., apparently retaining her position. At 9 the wind Transport brought in had fallen considerably, when the "Phoenix" was seen to steam out towards the again by the "Phoenix."

August 1850.

Preparation

Melancholy news of Lieut. Bellot.

Accident from breaking up of the ice in

"Breadalbane," take her in tow, and bring her into the land, making fast again by the heavy grounded masses, and close to the rocks east of Cape Riley, where she went on discharging her stores again.

All our heats were now got alongside, and hoisted up ready for a move; and the weather clearing up and getting fine, all the invalids, &c. were got in readiness to go on board the Phonix.

At 1h. 20m. P.M. two men were seen walking along the northern shores of the bay, and making many ineffectual attempts to get on to the ice, much separated from the beach by this last driving. A boat was immediately sent away for them, and we discovered with our glasses that it was William Harvey, boatswain's mate, and William Madden, A.B., two of the four men who had left the ship with Lieutenant Bellot on the night of the 12th with the despatches for Sir E. Belcher in Wellington Channel. From not seeing the remainder of the party, I concluded that some of them must be very much knocked up, and not able to get on, thinking that theirs had only been a case of abandon the sled by reason of the state of the ice, influenced doubtless by the gale on the night of All conjectures were soon, however, settled, when at 2 h. 30 m. they arrived on board, and I heard the distressing intelligence that poor Lieutenant Bellot was drowned. The two men were dreadfully foot-sore and weary, and it was not until after they had got a little refreshment, and somewhat recovered from their depression, that I got the account of what had occurred, which I give as near in their own words, a substance of their account, separately taken, and must come to the sad conviction that the gallant little Frenchman had met a watery grave.

This melancholy event occurred in the gale of wind which came on on the night of the 17th. They had got as far up as Cape Grinnell, without any diffi-Wellington Channel. Lient. Bellot drowned. culty, travelling always within a very short distance of the land, when they came to a large space of open water, besides many cracks about. was increasing, M. Bellot determined to make for the land by the india rubber boat, when she was accordingly put into the water, Harvey and Madden taking the first turn. They took with them the end of a small line, so that on landing they bent on another, thus having one either way to haul backwards and forwards, and went on rapidly landing their things. Everything was soon on shore; all, to the sled, tent, and its gear; when Maden hailed, "The ice is " going off, Sir; you had better get in as fast as possible." Lieutenant Bellôt however desired them to let go their line, when he hauled the boat on the ice, put her on the sled with remaining gear, and endeavoured to get to windward, with the hope, I suppose, of finding some ice more sheltered and yet fast, or to make up for drift in getting on shore. In consequence of the strength of wind, they could not do it, for it was quite as much as they could do to stand against it, and it was seen that they were endeavouring to keep on good sound ice.

The whole body of ice was now driving rapidly off the land with the S.E. gale, and the two men on shore, finding they could do nothing to assist those going with it, got on the highest land, and watched them for the next two hours, or until hidden by distance and thick snowy weather. In the vicinity of this place they remained for about six hours, in hopes that the others might by some means get on shore. None however appearing, and hope dying out, they cached everything which they got on shore and could not carry, shouldered the letter bags, and commenced to walk back to the ship.

It must have been some time on Friday night that they reached Cape Bowden, opened the caché there for refreshment, then lay down under a large hummock on the beach, to rest and sleep, previous to resuming their journey. It was barely light on Saturday morning when they roused up again, and seeing some one approaching from the road they had come, hailed, and were answered by Hook. Johnson soon followed, when they learnt that poor Bellôt was drowned, and in the following manner:

After making the ineffectual attempt to get on shore, they selected the best floe piece, and commenced among some hummocks to make a sort of shelter against the bitter blast. There they sat down to wait events, not doubting but that they should reach the shore again when the gale was over. After a little while Lieutenant Bellôt walked round the hummock, perhaps to look out, but being absent longer than Johnston liked, he got uneasy, and went to look for him, but he was not to be found. Looking about, he saw the stick M. Bellôt

Johnson and llook reach Cape Bowden.

August 1853.

always carried when walking, on another piece of floe ice, separated from where he stood by water, as if washed up by the sea, then beating most furiously from the effect of wind. He (Johnson) hailed repeatedly, but receiving no answer, came to the conclusion that his officer had fallen into the water, and Melancholy news; was drowned Hook and himself now prepared for further efforts for reaching Lieux Bellot drowned the shore, and as both knew there were provisions on the western shore, and where (having been at Cape Rescue) with the ice driving N.W. they made as direct as possible for Point De Haven. It could not have been long before they found themselves off it; but there was so much water between the floe and the beach, with no means of crossing it, that they were disappointed in getting anything to eat. They now turned back for the eastern shores, and reaching a large grounded berg piece, off what had been pointed out to them as Point Hogarth, they got on it, and waited for six hours watching for an opportunity to get on shore. A piece of floe at length passing inside was checked by its extreme ends taking the beach and the berg, thus they got on shore, when almost immediately the large piece of ice floated off.

This must have been Thursday night, late; and having had nothing to cat since their first meal on Wednesday evening, together with the hard run they must have had to accomplish the distance in so short a time, they could be no less than greatly fatigued. A long distance too was yet before them ere they could satisfy their hunger, so they commenced their return journey, and from the water being so close in they had frequently to climb cliffs, and get inland to get on. Finding no provision where Harvey and Madden landed, they eventually reached Cape Bowden, so worn with fatigue and hunger that they could come

on no further, until somewhat recruited.

Harvey and Madden here left them early on Saturday morning, and gave me this account, together with all the despatches I had sent by them, and which

poor Bellôt got on shore by the very first opportunity.

A walking party was sent off immediately under the command of Mr. Shellabear, second master, to assist the two remaining men; but as they kept close along by the beach, whilst the relievers passed over the ridge of Cape Spencer and within Point Innis, they missed each other; however, Johnston and Hook arrived on board on Sunday 21st, about noon.

The account Johnston gave was the same; in fact that already related was the substance of what he told Harvey on reaching Cape Bowden; but I give

additional particulars elicited by questions, &c.

M. Bellôt's reason for telling the man on shore to let go the line was in consequence of so much small loose ice drifting between the shore and the floe they were on that he was fearful of injuring the boat, also expecting to get on shore further to windward.

Among the hummocks where they got shelter, M. Bellôt talked to them of the snow houses they built when he was travelling with Mr. Kennedy of the "Prince Albert," encouraging them to try here, and showing them the way, &c.

While sitting down to rest, Johnston remarked, in the course of a conversation on their position, that he was not afraid; he knew how the American schooners had been driven about in the pack, and got all free again. Poor Bellôt replying, "Yes; he who trusteth in the Lord no harm shall come to him."

Bellôt had not left them more than four minutes when Johnstone went to look for him, and saw only his stick. He considers that the strength of the wind was more than he could resist, and was blown into the water by it, where, from his dress, heavy sea boots, together cramped, sitting so long wet and cold, he could have but had little power to help himself, and must have sunk immediately. The temperature with us during that gale was ranging from 33. to 34.+ on our upper deck; much less I expect with him so exposed. Johnstone himself, a large and heavy man, was frequently obliged to lay down to prevent the wind blowing him along.

On finding no hope of Lieutenant Bellot's safety, he returned to Hook, and told him what he thought had happened, also remarking that "Now we must do something for ourselves. I am not afraid, for I know the Lord will sustain us; thus doing everything to cheer up his companion." When, as before related, they crossed the channel to Point De Haven, returned, and most providentially

got on shore on the castern side of the channel.

This is the substance of what the men related, and such is the confidence I have in Johnston's veracity that it is with much pleasure that I can speak of 5 **G**

August 1853 Melancholy news; Licut, Bellot drowned.

him as a good and deserving man. There is a moral worth about him seldom met with in men of his class, and I have noticed it on journeys as well as other times. I thought at first it was all cant; but I judged wrongly, and am

most happy to say was deceived.

All the men but one agreed at there being no danger in travelling as they were up to the very last. This exception (Madden) says that he thought it was dangerous, but did not mention it. Now Hook is the man that I should have said would have been the first alarmed, for I really think that had not a man like Johnston been with him he would have sunk under it all. The distance alone that they went over from the time they were driven off, Wednesday night to Saturday morning, was no less than 54 miles, and to such a critical position when driving on the ice they could not shut their eyes. They must indeed have run hard to accomplish it in so short a time; and then having 18 miles more to travel after reaching Cape Bowden, we cannot wonder at their worn and haggard look when they reached the ship. Their getting on shore again was really providential, for as they say (on landing), turning to look at from what they came, it was fast driving into the Polar Sca; an occurrence truly to make a lasting impression on the most careless and indifferent of men.

I think what M. Bellôt took for Point Hogarth was really Cape Osborn, for the distance was too great to get over in so short a space of time, had it been the former; besides, from Point Hogarth they would have been driven upon the northern shore of Wellington Channel, without a chance of getting to Point De Haven on ice. The distance across the channel to De Haven from the vicinity of Cape Osborn is about 14½ miles. Supposing them to have been drifted five miles before they started, and back again to where they landed 19, which they must have fully gone to avoid cracks, hummocks, &c.; on to Cape

Bowden 20 more; and thence to the ship 18; in all 71, miles.

Poor Bellot's last remark to Johnston was rather singular, and characteristic of his idea of his duty. "Nothing makes me more happy than to think that "I am not on shore, for, considering it to be the last duty of an officer to be at the post of danger, I would rather die here, on the floe, than be there,

" on the shore, to be saved."

Deeply unfortunate as is such an occurrence, yet it affords me a melancholy gratification in knowing that confidence was not misplaced in the gallant Frenchman; and the men speak of him in the highest terms. He was well appreciated by all on board this ship; and it was not the first time that we knew of his zeal and devotion in the cause we are engaged in. I feel his loss most acutely, and received a shock that time only can dispel. He was a

character that any one might feel a pride in being associated with.

The afternoon of the 20th was beautifully fine still weather. I therefore took advantage of it, and sent all men from the "Resolute," as well as 17 of our own, to "Phænix," for passage to England. A few of these 17 were invalids, and the remaining ones wishing to return home I thought it better to let them go. However, we got an equal number in exchange, so that we have the standing part of a new ship's company, when I include Mr. M'Cormick, surgeon, and Alston, mate. Lieutenant Cresswell and Mr. Wynniatt, mate of the "Investigator," were also transferred to the "Phænix." In lieu of Mr. Alston I got another mate, Mr. Jenkins; and Mr. Osborne, a supernumerary midshipman, for Arctic service, completed all arrangements.

I had made the signal to Commander Inglefield, acquainting him of the melancholy event just recorded, and sent the evidence of Harvey and Madden by Lieutenant Creswell; also a letter requesting his opinion as to how far it was advisable to sent off another party to again attempt reaching the

" Assistance."

In the evening the "Phœnix" and transport shifted their berth further westward, both getting within Cape Riley; but the steamer was obliged to haul out

again, and lay at the floe edge further west.

Shortly after midnight of the 20th the ice in the bay began to drive, taking us with it. It did not again go far, and we were once more secure for a time. Not so the "Phœnix" and transport, for they were increasing their distance from Cape Riley, apparently driving westward, in ice which appeared heavy and closely packed. In the bay there were still a few lanes of open water, and much of its northern shore was free; the wind at the time was light from the eastward. At 2h, 15m, we lost sight of both "Phœnix" and transport outside of

llis last remark.

Send invalids, &c. to "Phoenix."

Letter to Commander Inglefield.

"Phonix" and "Breadalbane" shat berth.

,514

Beechey Island. At 3 h. 30 m. observed steamer coming to the eastward again under steam, but she was soon stopped by the heavy ice. The "Breadalbane" was nowhere to be seen. I therefore concluded that she was in some snug berth; perhaps got into Union Bay; in which I felt rather confirmed in seeing Men seen on the about noon two men walking along the northern shores of the bay, thinking north shores. immediately they were from her, perhaps some of those men that were coming to us in exchange who I had sent back to the transport after the unsuccessful attempt to get up from Cape Riley on the night of the 19th. I should have been very glad at seeing them all on board, for, having sent our men away, we were miserably short, and with the ice making such frequent moves I felt very anxious. It was soon discovered that they were Johnston and Hook, the two remaining men of Lieutenant Bellot's party. A boat was immediately sent for them, and we soon had them on board safe. Their account follows after that of the two first arrivals; and I also learnt that they had not seen Mr. Shellabear. On the point of telegraphing to the "Phænix" the arrival and accounts of these

inquiry; no loss of life. During the greater part of the afternoon the "Phœnix" was seen working her saws, as if endeavouring to cut into a large floe piece, but apparently with Towards evening the ice opened, and she could steam in towards State of ice from Cape Riley, taking a berth a short way east of the point. At 10 that night I Beechey Isle. got a report from the summit of Beechy Island, by one of the ice quartermasters, that the ice was driving south, and one of the "Breadalbane's" boats was visible in the pack.

The four men just returned from this last unfortunate trip in Wellington Harvey, Madden, and Channel, appearing so worn from fatigue, lost all spirits, and in the list, with Hook exchanged. small probability of their being well for some time, that I asked them if they wished to go home. All but Johnston replied in the affirmative. So, on the first opportunity of communicating with Commander Inglefield, I requested men to replace them, which will make, with those already gone, twenty working hands. It will be for us a supply of fresh blood for another campaign, and not before wanted, for the physical capabilities of the old hands appears not to have improved since leaving England. However, I must say they have done their work, and that it has been quite enough to try them in such a climate. From its very nature, the necessity was greater for keeping them constantly at it, or we should never have accomplished the release of the ship. It can therefore hardly be wondered at that they should so dread the thought of another winter; for I dare say they could see well enough that there was but small chance of their own ship going home this year.

At 2 h. 30 m. on Monday morning Mr. Shellabear returned, and having Mr. Shellabear missed the party, he went on to within about 3 miles of Cape Bowden before returns. turning back. He reported the ice in Wellington Channel as being all adrift, driving fast to the southward, leaving large open spaces of water in every direction. No signs either of "Assistance" or "Pioneer."

Early in the morning the ice was opening out at the mouth of the bay, when "Phonix" gets into at 7h. the "Phœnix" was endeavouring to work in amongst it, and by dint of perseverance was successful, taking up a berth at the floe edge now well within the line from Cape Riley to the southern cliffs of the island, and not far to the S.E. from the "North Star."

The morning's report of the state of the ice from the summit of the island was,—Wellington Channel clear on its eastern shores, and ice driving S.W. also in Barrow's Straits; in fact we can see more open water now than we have ever before had this season.

All the men in lieu of those we had discharged came on board to-day from Mention "Phonix. the "Phonix." greatly to my relief; and Licutenant Cresswell, who accompanied them, delivered a verbal reply to my letter to Commander Inglefield of the 20th instant; saying, that he did not consider it prudent to send off another party for the purpose of endeavouring to communicate with Sir Edward Belcher.

The wind at 6 P.M. was backing to the north, and freshening. The evening State of ice. report from the summit of Beechey Island was, that the ice was clearing out of Wellington Channel as fast as possible, and drifting to the S.E. The outer part of the bay showed a great space of open water, all the loose stuff having

August 1853.

men, corroborative of the others, a signal was seen flying at her mast head, "Breadalbane" lost which gave us the astounding news of the entire loss of "Breadalbane." On

August 1853.

driven out and off shore with that in Barrow Straits. At midnight all the ice in the bay was stationary.

Particulars, &c

The particulars of the "Breadalbane" foundering were startling enough. Everything had gone down in her, except the men on board. Crushed, sinking, and completely overwhelmed in the short space of 15 minutes; and that too almost in a calm, for the wind was only 2 in strength from east. most providential that no lives were lost; many, I believe, had a narrow escape. only roused out of their hammocks in the forecastle as the ice was crashing through her bows. Some of the men coming to us had been sufferers in worldly effects, as well as others belonging to the "Phoenix." One officer lost everything; just time to get out of the vessel. The loss to the Government was a quantity of provisions and coals for the Arctic squadron, besides 100 tons belonging to the "Phonis," leaving her with not more than four days to take her to Disco before she can get more. Many of the magnetic instruments were also on board. Our loss was a dingey, the shattered wreck thrown away by Mr. Kennedy of the "Prince Albert" as useless, and repaired by our carpenter.

Thus nearly within hail has this sudden and overwhelming occurrence passed, and almost before our eyes. It was most fortunate for all that there was no wind, and the "Phænix" so near. We could not have got near them; and it is wonderful to me that the steamer escaped; it was indeed a very narrow one. In a moment, without any warning, was the destroyer on them, without

any possible effort of theirs to avoid it.

Such may have been the fate of the ships of those gallant fellows we have so vamly looked for, and not at all unlikely out of this bay. Impressions of these sorts are recorded in my journal last February, and they come again with redoubled force after more experience. I see nothing to prevent such an occurrence; if not here, in a worse place, or further from land. With all our searching up to this very time, we find no traces of documents, and Sir E. Belcher's parties find none where they have been.

Our finding no document here does certainly look to me as if none was ever meant to be left; not intending to go beyond this on an onward move. People may talk as they will, and we may go on searching and searching, still they will

not be satisfied, until more lives are risked, perhaps lost.

I have heard it affirmed that the cairn on top of the island on its southern part may have been scarched in such a manner that possibly a document was overlooked, thrown out, fallen over the cliff, and deposited in the debris below. I hardly know what to think of the person's sense, for such a thing is impossible. In the first place, the centre of the cairn is 100 feet within the beginning, if I may so call it, of the cliff, over a gravelly surface, with a gradual descent to three feet at the outer part: thence, actually to the edge of the cliff, 56 feet, rough and uneven, with the like descent. Now supposing anything had been thrown out of this cairn, it must have been very small to have blown over this distance. In fact I think nothing else but a single piece of paper could such a thing happen to. Nor could a person stand at the cairn, and throw his shovelfull of stuff he might have gathered up to the edge of the cliff.

As to the direction of the tides, I cannot yet come to a conclusion, for with such a body of ice closing all waters up it is impossible to find out. Thus much, however, I can say, that the ebb comes strong from Union Bay, through the narrow passage between the castern point of Beechey Island and the main, thence on a south course through Erebus Bay to Barrow Straits. Its greatest strength is felt on the west part of the bay, which is the reason for the ice along the S.E. shores of Beechey Island clearing out first, or as far into the bay as where the "Mary Yacht is now lying. It was clear there when we arrived in August 1852, and also this year before the eastern shore, and for a distance from half to one cable's length off. Now on the eastern shores of the bay it does not clear cut, except just about Cape Riley for a very limited space, and on the eastern light of the bay the rush of water from the lagoons, fed chiefly by the melting snow, makes an inroad in the floe. Into these lagoons the tide flows also, and with the high tides and falling comes out pretty rapidly; yet with all that, on the S.E. shores of the island the ice goes first.

Now the ice usually moves with the springs at the ebb tide, which, rushing through the narrow channel from Union Bay, forces the whole bodily south, going out all right until that part on the eastern shore of the bay brings up at

Opinions, Se

Tides, &c

Cape Riley, surges over to the western side on Beechev Island shore, and if it cannot get room holds fast. Three times have we driven up to this date, and that is the way in which the ice has been checked, together with a narrow strip of the main floe between us and the island, held fast by the heavy grounded masses in it. It was nearly separated in the first instance by our sawing to get out. The canal was then wide. Now by these moves it is very much narrower; nearly home to our sides as we lay, but astern for about a cable's length close

Now I have often thought, since these moves in the ice, how easily a ship might, while hauling out of her winter berth through a canal, be caught by one of these moves, and set hodily in on the shoal water under the shores of Beechey Island. I do not think she would get off again in a hurry. This, however, I shall look on as one of those cases Sir Edward Belcher has directed my attention to in one of the letters he gave me off Cape Majendie in July last; but I have thought more of it since the "Breadalbane" was lost, not a single vestige of which unfortunate vessel was to be seen a few hours after she went down, but her long boat out in the pack to the S.W. of Beechey Island.

For the next two days the wind was continuous from quarters between west and north, blowing sometimes fresh, and changes were constantly going on in the state of the ice both in Wellington Channel and Barrow Straits. The last accourts from the summit of the island, 11 A.M. 24th, was, that both channels were cear, but much ice was about Cape Hotham, and long lanes of water from

it to the south and S.E.

During the fresh breezes the ice would sometimes move in the bay, break off at the outer edges, and drive out to sea, and we could communicate by boat

with the "Phænix" through our canal right out.

The despatches were now being all collected and scaled up for transmission, Close despatches. for Commander Inglefield had intimated to me his intention of leaving directly; when, at 11h. 30m, on the morning of the 24th, he went to the summit of Beechey Island with one of our ice quartermasters. Unfortunately it came on so thick before he got up that he could not see any distance; however, he had been kept acquainted, either verbally or by signal, with the various reports received from our look-outs. On his return he told me he should leave this afternoon, as soon as all the letters were closed. When I remarked that, having so much open water in Wellington Channel, Sir Edward Belcher might possibly be here in a day or two; also that he (Commander Inglefield) would be likely to meet ice from the head of Baffin's Bay thus early, which, if caught in, might be of serious consequence, with so few coals on board But he seemed resolved to go, which I trust will prove to be about the best thing that could have been done, for although now the sea looks clear there is no knowing how long it will remain so, from the immense quantity of ice in these regions. It may be the only chance; and from the great bodies of snow still in the country it is very probable there will be an early close to all navigation. To be caught with no less than 157 people on board would be ruination. I therefore closed up all despatches, went on board with them at 3 P.M., and the "Phænix" steamed out of the bay, "Phænix" leaves. all very glad, I've no doubt, at leaving such inhospitable regions, for throughout their sojourn here they must have had no small share of anxiety. I cannot but help saying that I was as much pleased myself, for I have been in a constant state of fever about her as well as my own ship; but it is the cause of a disappointment to many, for the hopes of seeing home this year must no more be thought of.

Off Cape Riley I left them, with an open sea to the eastward, and calm weather, bidding fair for a good run out of Lancaster Sound, and on my return landed at the point. I had taken with me two casks containing notices, which they would put overboard on getting a little more off the land. The provisions and coals landed appeared sufficient for any work we might yet have to do in these regions; for I think we may conclude that all search is over, as far as Wellington Channel is concerned.

The result of the labours of the Melville Island division remains yet to be seen, from which I think we are as far off as ever, and altogether I fear they will have much difficulty in getting back with the ships. The poor "Investigator's" crew will feel the disappointment much in not getting up to go home by the steamer or other vessel.

August 1853.

23d and 24th.

August 1858. 25th. Wind light from the south and S.E. by E. during the day, bringing the ice all back again, and Barrow Straits crowding fast; however, it is not yet sufficient to stop the steamer.

Gale.

27th

Up to this time no appearance of Sir E. Belcher or any of his hoats, and I begin to feel anxious, for there has been so much water of late in the Wellington Channel, as far up as we could see, that I cannot imagine anything but accident to cause detention. I therefore determined on sending a boat off to Point Hogarth. One was therefore prepared; but a grle coming on from S.E. at midnight I was obliged to give it up. This gale was sometimes up to 9 in strength, accompanied with snow and thick misty weather, which clearing on Saturday morning, when the gale broke, we saw that every space of open water visible on the 25th was now covered. The outer part of the bay was completely full of heavy hummocky pack-ice; and God only knows what would have been the fate of the "Phænix" had she been lying where she was three days ago, and I hope she is safe out of Lancaster Sound. Heavy nips are but a short distance from us; but most fortunately there are some heavy floe-pieces as fenders, and the inshere ice apparently so firmly held by the grounded masses among it that we are all right for a time. Wellington Channel and Barrow Straits are closed, as far as we can see. Union Bay is open, and for a winter quarters I consider it a far better place than this. Two ships might lay in the small bight on its northern shore in 4 fathous water, almost touching the beach, and land-locked. They would have to moor, head and stern, until the ice made, and we have always seen this bay clear first. For the next two days there was no change in the ice anywhere,—all heavily

Barrow's Straits and Wellington Channel closed. Union Bay preferable to this

packed, until midnight of the 29th, when a few lanes opened out in Barrow Straits. The wind has generally been from E. by S. and S.E. by S. no very great strength. Once I was in hopes that a N.W. wind had commenced, but it only continued for a couple of hours, very light, then calm. The ice then began to drive into Union Bay, set in by the tide from Wellington Channel, heavy and hummocky, except in the one sheltered spot, and the shoal water; the latter kept clear by the ice being of too great a draught.

Union Bay closed again.

Strong breeze.

Early on the morning of the 30th the wind was from N.W., freshening up until noon, when it was blowing 6 in strength. It soon made a move in the ice, for at 8 AM. it was easing off in the bay and Barrow Straits, and driving fast to the eastward; but Wellington Channel was still closed.

Head-board to memory of Lieut. Bellot.

A party was sent on shore to-day, to dig amongst some sawdust, but nothing found. A head-board was placed by the graves, "To the memory of the gallant but ill-fated Lieutenant Bellôt of the French Navy."

fee moves in the bay. Heavy nip on the ship.

Union Bay was now completely full of heavy ice, and at 4 P.M. that in Wellington Channel was moving eastward, packing heavily on its shores. At 6 p.m. the wind was still blowing strong from the N.W., when at 6h. 30m. the ice in this bay made a move, closed in our canal, and gave us a heavy nip, heeling the ship ar least 3 degrees to starboard. Hawsers were run out, and ice anchors immediately set, for the purpose of heaving out, if possible, for the floe-edge was clear, and I was in hopes we should get there before another move, and dock in; when, if all did drive out, we might the more readily get clear, and under We could not effect it, for the nip was too heavily on us. It did not however increase; but it was not until we blew off several charges (4 lbs.) the ship was released. At 9h, the ice close about eased a little, but moving was out of the question, for all egress was blocked by a surge of the outer portion bodily to the westward, close up to those heavy grounded berg-like pieces which were driven in by the gale that drove us on shore last September. These pieces line the S.E. shores of the island, extending nearly in to abreast of Northumberland House, and are from two to three hundred feet off shore, some of them lying in half a fathom of water inside, and three out close to. It was fortunate that we did not move, and get out that far. At midnight the gale was 8 in strength; ice stationary in the bay.

31st Land despatches All the despatches that we had on board from England for the other ships of the squadron were landed to-day, and placed in the house, in the event of our being driven out, and any one coming here before we got back, &c. On over-hauling the biscuit landed by the "Breadalbane," no less than 896 pounds were found damaged, and obliged to be surveyed. The temperature for this month

has been pretty high; that, however, did not last long; one day only. Maximum 44 +, minimum 25.5 +, mean 34. +.

September 1st.

August 1853.

Wind still fresh from W.N.W. and N. by W. throughout the day, but at midnight it moderated. As the ice was stationary in the bay, and open water Send a boat to Cape to allow of a boat getting to Cape Riley, one was sent there, to bring up all Riley. tallow landed by the "Phœnix," as the bears might find means of breaking into the casks. We were obliged to launch some distance, though, before we could get her into the water.

The ice in Wellington Channel was still heavily packed on the western Send a boat up Welshores, but the eastern being free, and continuing so, Mr. Shellabear, the second master, was sent off with the whale-boat on the 2d to endeavour to communicate with the "Assistance." The 2d was the day fixed on for the "North Star" sailing for England, Sir E. Belcher saying in his orders to me that he should either be here himself or send before that time, with his last despatches. I have therefore reason to think something serious has been the cause of his detention; for so far, as we have been able able to see into and up the Wellington Channel, there have been times when a ship could get on in perfect safety.

On the 3d the young ice was making in all the still water, almost strong enough to bear walking on; and as the ice had completely shut us in by the last move from all communication with any open water that might be made by the ice drifting, and the fast floe edge being about a mile south us, I commenced cutting a canal from it up to the ship, so to ensure our getting out, should the Sawing a third canal bay not clear, or we be required to return to England.

On the 4th snow and sleet was falling fast in the morning, and young ice 4th. strong enough to bear. In Barrow Straits the pack was apparently driving to

the S.E., but in the afternoon it was coming fast into the bay, and from the summit of Beechey Island Wellington Channel was seen to be closely packed.

Wind S.W. in the evening.

Early on the morning of the 5th there was a light air from E.S.E. and S.E., with the ice driving fast to the north and west. Wellington Channel closely packed, with the exception of a few lanes towards Cape Hotham. In the afternoon some heavy hummocky ice was seen drifting eastward, close across the mouth of the bay. I conjecture that it came out of Wellington Channel, for I have seen much of it there, and only in certain spots; none in Barrow Straits. Wind in the evening N.W.

On the 6th the wind was light from north; calm occasionally. The Barrow Strait ice is close into the bay floe edge, well within the line from the southern cliffs of Beechey Island to Cape Riley, and so much young ice has made lately, with all the old inside fast to the shore, that I do not think there will be any more moves in the bay this year. There are yet a few spots open at the head of the bay, with very deep water; but in our canal, what we cut out one day we generally find so hard frozen next morning that we can waik

In the afternoon the wind came in from S.W., light, but towards evening it became squally, and much snow fulling. From the top of Boechey Island a few lanes of open water were seen on the western shores of Wellington Channel.

Early on the morning of the 7th the wind suddenly shifted to N.W.; blew strong with heavy squalls, and it appeared to make no impression on the bay Much snow having fallen last night, everything begins to assume quite a wintry appearance. Both Wellington Channel and Barrow's Straits are full of icc. The thermometer down to 17. +.

From so much ice now accumulated in Wellington Channel, I fear that this Doubts about the boat second effort to get to Sir Edward Belcher will not succeed. I fully expect to reaching the "Assistance." see Mr. Shellabear back every day without his boat, for I strongly suspect he will have to abandon her. I trust nothing worse will occur. We have already had sad mishaps, and I hope there will be no more.

On the 8th of September the wind still blew strong from N.W. No hope of anything from either Wellington Channel or Melville Island, for the ice has completely closed over all open water, except a narrow and short lane towards Cape Hotham. In Barrow Straits also there were a few lanes, and clear at the floc edge; I therefore took the opportunity of sending two casks adrift, containing notices. These I expect will be the last for the year. The temperature of the sea was 28.+. The wind at the floe edge was from west while in the bay,

3d.

5th.

6th.

7th.

8th.

August 1853.

and at the ship fresh from N.W. Towards night it was snowing occasionally, with heavy squalls.

Closing of the season.

It is pretty evident that winter is fairly set in, and the season has not only been a had one, but very backward. How different from the last year, for it was at this same time we had open water; now every space is closed up with The sawing to open the nip gets on very slowly, with such a low temperature; the young ice so quickly forms that it is impossible to keep open water without constant watching, and breaking up the thin crust. Wellington Channel appears to be a sealed book; and God only knows what has become of the "Assistance" and "Pioneer." The "Intrepid" too I have given up long ago. Even if she did arrive now there would be very great difficulty in getting through Lancaster Sound. We may indeed safely say that we are booked for another winter. Disappointed as we may feel, yet I trust it is all for the best. One thing I hope I may count on as certain, and that is, freedom from the terrible anxiety endured last year.

Oth. Mr. Shellabear returns.

On the morning of the 9th, much to my relief, Mr. Shellabear and his party arrived, and, as I thought, have had to abandon their boat. He had got as far as the entrance of Griffin Bay, when the ice became so heavy that he could not proceed, therefore returned to Cape Bowden, where the boat was hauled up and lett. From this they walked back to the ship by the land, for the ice was so broken up and loose that there was no travelling on it. No signs of either "Assistance" or the Pioneer; nor any hope of their getting down this Fragments of Breed-year. Mr. Shellabear had found fragments of the "Breadalbane" at two places in the Wellington Channel; first at Point Innis the day he left, and the second a few miles to the south of Cape Bowden.

albane.

10th Give up sawing ice.

On Saturday I gave up cutting any more, for it was impossible to keep water open; and the time was gone by that it would be safe for any vessel to leave this for England. Not the slightest hope can now be entertained of a vessel getting here from any quarter; a boat possibly might, but it would be a hard and dangerous job for those concerned in the work. All our ice gear was gathered up, and preparations made for the winter-

View from summer of Beechey Isle and Cape Spenser.

On Sunday I was on the summit of Beechey Island, and on Monday at Cape Spencer. I could see from either much open water on the western shores of Wellington Channel; but everywhere else was closed. From the ridge within a mile or two of Cape Spencer I got a good view to the northward at the back of the high land of Point Innis. I could not only see Cape Bowden, but far beyond it, where the ice appeared to be stretching completely across the In the narrow open lead on the east side of Wellington Channel much heavy ice was driving up and down with the tide.

Union Bay.

How different is the appearance of Union Bay from what it was last year, after the ice formed, in the fall. It then froze over smooth and like a carpet; now it is full of heavy hummocky ice, except in the small bight on its northern It has never been out since driven in on the 30th ultimo from Wellington Channel by the N.W. wind, and I expect never will, until next I anticipate heavy travelling over it by-and-by.

Erebus Bav.

Erebus Bay, too, wears a different aspect. All the heavy ice driven in last year is now so worn down and filled in with drift and snow so smooth that you can hardly recognize it for the same. We shall be able to move about this time with something like ease in comparison with last year; in fact the contrast is so great that we anticipate a more comfortable ship this forthcoming winter; but there is one thing we cannot escape, which is, that weary, dull, monotony, from being so long shut up in darkness. No one knows what it is but those who have spent more than one winter in Arctic regions.

I 6th. errival of Commander Osborn.

On Friday morning a travelling party was seen coming towards us from Union Bay, which we immediately concluded to be from Wellington Channel, and very soon I had the pleasure of welcoming on board Lieutenant, now Commander, Osborn, of the "Pioneer," tender to Her Majesty's ship "Assistance," and learnt that the vessels were detained by ice to the northward of Cape Osborn, say about 50 miles from this.

News from Wellington Channel

Commander Osborn handed me despatches for England, but they were too late, also letters addressed to the senior officer here, which was myself, wherein I learnt to my surprise that Sir E. Belcher was doubtful of my being alive.

The cause for this was, that on reaching their present position they discovered on a floe piece of ice the india rubber boat poor Bellot had with him, also a chart and several other things seen in my possession when I was with them in July. Hence the supposition; and Commander Osborn was sent on to take my place, should it be the case. Thank God it was only a supposition. But for His merciful protection in many instances it would have been reality.

Sir Edward yet hopes to get free, and speaks of October as being a month for navigating these seas. In that I cannot agree with him, for even now I consider

that it would be a most hazardous thing to attempt to get out of Barrow Straits or Lancaster Sound. Last year, fine as it was, I should have been very sorry

to have attempted it after the 20th.

As Commander Osborn's orders were to get back as soon as possible if all right, and wishing to get further instructions from the senior officer in the altered state of affairs, I determined on paying him a visit. A sled and party was

therefore prepared, and on Saturday at noon we left the "North Star.

This first night we stopped on the low point from Cape Spencer, and pitched Strong Wind the tents in heavy snow, with a hard gale from N.N.W. It continued throughout Change in the sea. the night, and a very great change was seen in the ice next morning. As far as the eye could stretch to the S.W. was an open sea; the outer part of Union Bay was clear, the bases of the cliffs on the western shores of Beechey Island were washed by the sea, and well to the south nothing could be seen but loose driving ice in the open water. We moved on, and found much difficulty in Much open water. getting along about Point Innes, for the ice close in to the cliffs was so broken up in large hummocks, quite affoat, that our only road lay over the glacier, and that so steep that a single false step would have precipitated all over the cliffs of at least 150 feet perpendicular height. However, we surmounted all difficulty, but it was very slow work. Got down on the floe to the north among heavy grounded masses, and on the afternoon of the 19th encamped about three miles on the south side of Cape Bowden. The wind had now been blowing constantly from north and N.W. since Saturday night, making great havoc among the ice. This night, Monday, it blew again very hard; when on Tuesday morning there was so much open water in Wellington Channel that I thought it not improbable that the northern shores of Barrow's Straits might yet clear sufficient to allow boats, if not ships, to get from the westward. This determined me on going Return to ship. back, as in the event of such arrivals my presence would be required; and as to Commander Osborn, considering that he had got over the worst part of the journey, I gave him all the despatches from England, together with a letter from myself to Sir Edward Belcher, and left him, and on the afternoon of the 21st got on board the "North Star" again.

From the master I learnt that they had had a great deal of windy weather, chiefly from N.N.W.; thereby much open water seen both in Wellington Channel and Barrow Straits, in fact almost as clear as the day the "Phonix" left. Now, however, in Wellington Channel, I could see from the high land back of Point Innes the line of ice distinctly to the southward and S.W.; and the wind on the 24th being at south, and constantly from quarters between it and cast, never exceeding a moderate breeze, sometimes calm, with a low temperature for the remainder of the month of September, all navigation was stopped, and travelling too, either from or to the westward. The water was close up to the base of the Cape Spencer cliffs, so that a boat was obliged to be sent to bring the men on board. Barrow's Straits was also closing again fast; so I sent off on the morning of the 23d, to the "Assistance," Mr. Shellabear Senda party to and a party, with these further particulars of the state of the ice after this "Assistance" continuation of a strong wind. Furthermore, proposing myself to travel to the "Assistance" at a later period, I intend to leave the ship on the first of

October.

IV.

Mr Shellabear's party took with them a bale of blankets, also some fresh meat (sooms) which we had received from the "Phœnix," and which would be quite as acceptable to the crews of the two ships in Wellington Channel as they were to us. Commander Osborn had taken all the remaining mutton, &c., and I intended to take more sooms, with parcels from England, that they might not feel so much the disappointment of the unexpected detention in their unenviable position.

The temperature this month has seldom been above the freezing point, and never below zero. Much snow has fallen in the latter part of it, from which, being so soft, and often thawing or getting sludgy, water flowing through the cracks; the travelling is most fatiguing. Hardly any wild fowl have been

September 1853.

Proceed into the Wel-

19th

20tlı

October,

seen, and those few going to the southward. Bears we have seen none of later A solitary wolf was prowling about the ship for a few days in September. So much for animal life.

Temperature for the Month.

Maximum 33.5+. Minimum 3.7+. Mean 18.0+.

October came in with a hard gale from S.E. and heavy snow. From this quarter the wind, however, did not last long, moderating on the afternoon of the first day, and flying round to S.W., thence W.S.W. and N.W., snowing still, until Sunday the 2d in the morning, when it was north, fresh, and pretty steady. At noon it flew to N.N.E., and blew a perfect storm, 9 in strength, moderating on Monday night; when the next morning I commenced my journey.

Journey along the Eastern Shores of Wellington Channel to Her Majesty's Ship "Assistance" and back between 4th and 22d October 1853.

4th. Leave for the " Assis-

Return to ship.

5th. Leave and take another route.

Difficulties of road.

6th.

I left the ship at half-past 8 A.M., with a light breeze from W.S.W.; got through Union Bay with much difficulty, when off Cape Spencer saw a large space of smooth floe, where we hoped our pace would be greatly improved. Break through the ice. This was covered with much drift snow, so that we did not know of its treacherous nature until the sled and several of the men were scrambling in the An old floe piece, luckily, being close too, all got out again, and on it safe, with nothing more than a good wetting, not only of themselves but much of the provisions, clothes, &c. This we could not dry again, and, not being more than three miles from the ship, I returned to her, with the view of replacing our supplies, getting clothes dried, and resuming the journey on the following day.

Wednesday was a thick misty day, with a light southerly wind, and as it was running too much a risk to attempt the ice about Cape Spencer yet, I determined on going over the ridge. I therefore left the ship at 1 past 8 a.m., taking with me two officers and ten men, besides the dogs and regular crew, to assist in getting up the steep and almost perpendicular ascent to the summit of the We got pretty well to the foot of it, although there was a great deal of bare gravel to get over, when the most difficult part commenced. Stand upright or walk we could not; it was a complete climbing adventure; and, what was more, the best place we could find, to get on. Fortunately there was a great quantity of snow on the gravel. We were three hours at the least at regular standing pulls, and had only accomplished two thirds of the way up when we were obliged to encamp. I say standing pulls; but it was not; it was a sitting pull, for every man was obliged to take that position to prevent himself going head foremost to the very bottom. We mustered 18 men, 2 officers, and self; 8 were the regular crew, besides the dogs, now of no service whatever. The weight was not so very heavy, for we carried only a week's provisions, which, together with tent gear, &c., bedding, spare clothes (a change), bale of blankets, bag of sooms, and two boxes, weighed not more than 1,600 pounds. The bale of blankets we were obliged to drop; and it was only by many fleets that we got up that far at last. As it was necessary that the men returning to the ship should have daylight, I sent them off in time, with orders to return in the morning; when we got fairly over the ridge by noon the next day.

The height of this ridge averages at least 600 feet, and very steep to on either side. I should be sorrow to have that part of the journey to go over again. If the deep valley, partly through which we went, was clear the whole way, it would save no less than three miles of the distance to Cape Bowden.

The extra men I took on so far as the beach, a quarter of the way between Cape Spencer and Point Innes, before sending them back; and that night I encamped about a mile on the S.E. side of the point.

The ice about this point was in a very similar state to what I found it on the 18th of last month. I therefore kept further back on the high land, thus avoiding part of the glacier; but, having so much gravel to drag over, we could only take half a load at a time, which made it slow and tedious. It was, however, accomplished; when getting on a good floe we made up for it.

Get over the ridge.

Ice about Point Innes.

At Point Lowell I deposited some extra provisions we had; when, shortly after leaving it, I met Mr. Shellabear returning from the "Assistance." He was Caché accompanied by Lieutenant Cheyne and Mr. Grove, mate, both of the senior Meet Mr. Shellabear, and officer's ship; the latter in charge of the sled party taking the former gentleman's the officers, &c. things to "North Star" sent by Sir Edward for service. Mr. Ricards also, assistant surgeon of "Pioneer," was appointed surgeon vice M'Cormick, gone home in "Phænix;" and Mr. Toms, assistant surgeon, at present in "North Star," by this latter arrangement was to return to his own ship (the "Assistance") with Mr. Grove.

October 1853.

Scrawling a few lines to the commanding officer of "North Star" to have these orders carried out, we parted company. The next morning I passed Cape Bowden, traversed Griffin Bay, keeping well into its bight in consequence of the heavy ice, passed the low point off which poor Bellôt was drowned, and on Monday evening encamped on the southern shores of a deep bay, 7 or 8 miles to the southward of Cape Osborn.

10th.

We had now been just six days from the ship, and being victualled only for that time, besides what we had cachéd at Point Lovell, we had barely enough remaining for to-morrow. All this we should have avoided had we not deposited the provision on the road; but who could foresee our having such a route to travel over. If it had been anything decent we should have been at the "Assistance" to-night; and at any rate, if we get no worse road, early to-morrow morning.

It was blowing a fresh breeze from E.S.E. when we stopped to encamp, which by midnight had increased to a moderate gale. The next morning it was blowing a strong gale from S.E., with such a dense snow-drift that at times I could not see more than 100 feet in any direction. However, I had taken a good view of the opposite shores of the bay last evening, and finding that the onward sledge tracks were not obliterated, and having only provision enough for the day, I decided on pushing on.

The tent was immediately struck, sledge packed, and we started, travelling Gale and snow drift. for the first mile over a good level floe, and no difficulty in following the track. As we drew out into the middle of the bay, from somewhat under the shelter of the high land on the southern shores, we felt the full force of the gale; and getting soon after among the heavy hummocky ice, where much drift was accumulated, the track was entirely effaced. The northern shores could not be seen. When, after travelling about amongst the snow drift and heavy ice, not able to face the bitter blast, hardly stand up against it, and labouring to no purpose, I resolved on pitching the tent. The smoothest part at hand was accordingly selected; but it was not until the tent had been frequently torn from the grasp of the men that they succeeded in getting it up in a sort of way. At any rate it was a shelter all were glad to get under, and the gale strengthening drove the snow about in such fearful quantities, and accumulating about our frail covering, that I began to think we should find ourselves closed in a sort of living tomb. A boarding-pike at one end broke through, and down came the tent, together Uncomfortable posiwith the space within so gradually contracting that throughout the whole of the tion. twenty hours thus imprisoned we were continually backing the snow off as it encroached, to keep room sufficient to lay down in. Stand we could not, nor could we get the tent up again, and keep it so; and what was worse, the thought of the ice breaking away was constantly presenting itself to my mind, when another calamity, nay worse than that of the 17th of August, would have certainly been our lot, for no earthly power could have aided us,—a circumstance that might have happened if the wind had only held to the E.S.E. instead of S.E., for I could at times feel a trembling of the ice from the sea surging underneath. The anxiety of this night was almost unbearable; but, God be thanked, it had an end; the daylight came, and at 8 o'clock the gale had so moderated that we were able to get out and look about us, when there Gale breaks was no doubt of who was our protector that terrible night.

The tent was down altogether in a very short time, and we made the best of our way to the shore, from which we could more fully see how critical had been our position. All the smooth ice we had passed over yesterday was gone, replaced by an angry and troubled sea, which washed the very bases of the cliffs and shore we left behind us yesterday morning, and not more than a hundred yards from where our tent stood the ice was all broken away, and the

October 1853.

sca lashing the outer parts of that remaining with such unabated fury that it was heaving and surging, evincing evident proofs of a rapid disruption.

We could not get more than half a mile this day, for the gale was yet fresh, and so much drift that I was compelled to encamp. However, the next day it moderated. We moved on, occasionally passing along sloping banks of hard packed snow on the sea face of some steep cliffs, a few having their bases so washed with water, from the ice driving away in the gale, that there was no alternative. Cape Osborn stopped us completely, for it was so smooth and slippery over its steep glacier facing, that I and one of the men, even with the boarding-pikes, had great difficulty in getting over it. The sled was therefore halted. The men desired to encamp. I went on; when, after a walk of three miles, I got sight of the "Assistance" and "Pioneer." They must have seen me much about the same time, for when I got nearly abreast a boat was waiting, at 4.30 pm. of the 13th I was safely on board.

Reach the "Assistance."

Reporting myself to Sir E. Belcher, I told him where I had left my party, and in want of provisions; when a boat was sent for them immediately, for there was open water all along the shore to where they were, and about 11h. the

same night they arrived.

I now learnt that the "Assistance" had not made much of a move towards Beechey Island after I left them in July last, when the gale of the 17th of August, which broke up the ice, drove them to the N.W. They had been placed in a perilous position, which they happily escaped, and got safely into a small harbour, east of Cape Majendie, and named it Port Refuge. This they were not able to leave until the 31st of August, by cutting out, but with a fair prospect of soon being at Beechey Island, being the next day (1st September) in open water, under all sail, and running seven knots. Ice though is met with when you least expect it, and so it was with them; for on the evening of the very same day they received a final check, and not much more than a distance of 50 miles from that place on which their hopes were centered.

A few days after the ice opened out, but it would only allow them to warp close in towards the land; when something dark was discovered on the ice, reported from the crow's nest as a coal bag and officer's cap, which on close

inspection turned out to be poor Bellot's india rubber boat, &c.

They knew nothing then of the sad story attending it, and many therefore were the conjectures as to the cause of its being where they found it, and in such a condition. Time only could unravel the mystery; and, strange too, near about this tell-tale of something ominous were they obliged to secure again to the heavy grounded masses of ice in 6 fathoms water, 3 miles N.E. of Cape Osborn, and about 100 yards off shore. Here I found them; having on the morning of the day I got on board only regained it, after having been driven off by this last gale. The "Assistance" had her lower yards and topmasts down.

An instantaneous move from this, with so much open water, they might possibly get into the bay to the southward of Cape Osborn, which I represented to Sir Edward; but the next morning it was not practicable, so much ice had made during the night; and on looking round this, their present position, although very open, I considered could hardly be bettered without running great risk, unless you could make sure of getting fairly into Griffin or Union bays. This I also reported by letter, at the senior officer's request; and, as he had not his despatches or orders ready for me, I remained until Monday.

As it was now pretty evident that no ship could get to Beechey Island this season, either from this or from the westward, it was most desirable to communicate with Captain Kellett the first possible opportunity for travelling next spring (1854). I volunteered for the service; when directions to that effect were given; also that the crew of the "North Star" were to lay out cachés of provision along the southern shores of Cornwallis Island, &c. Orders, too, were given me for Captain Kellett; and on Monday afternoon I said good-bye once more to the Wellington Channel division of the expedition, and commenced my return journey.

I completed from the "Assistance" six days provision, besides a quantity for caché at some convenient spot on the route. Mr. Loney, the master, was to accompany me until he met Mr. Groves returning from the "North Star."

From the time occupied in getting on shore on Monday the 17th, half ice, half water, we only made a short distance with the remaining daylight, encamp-

14th.

See B * 80, 1850.

Orders, &c.

Commence returning to "North Star."

ing that night on the northern side of Cape Osborn. The water seen here on the 13th was now covered with a thin surface of ice, over which we got in two trips; each time the sledge drawn by the dogs at a quick pace; the men, all but the driver and one hand, spreading out, so that the weight was over a larger surface. By this means we got over many similar places, and the ice bent and shook fairly under us, sometimes only bearing; but from a new surface constantly presenting by the quick and rapid movement, the sledge only got into the water once, although it would bubble up in the tracks as it passed on.

The second day of leaving the "Assistance" we reached, in the afternoon, Meet Mr. Grove, 15th. the deep bay south of Cape Osborn, and saw Mr. Grove and his party crossing on their return. We encamped together, and taking from him the next morning an extra case of pemmican, to avoid the necessity of opening any caches on the route, we each resumed our travelling; and Mr. Loney returned to his

ship.

The afternoon of this same day I cached the provisions brought for the purpose from the "Assistance" on the low broad point off which Lieutenant Bellot was drowned; moved on, and on Saturday evening got on board Reach the ship, 22d.

the ship.

We were able this time to travel on the ice, on rounding both Point Innes Travelling, &c. and Cape Spencer, but it was very bad at the former. All will, however, improve throughout the winter, levelled off with snow drift, &c.; and as there are three cachés on the route, we only being five days on the return, I fully expect the first spring travellers will easily get over the distance between us and the "Assistance" in four.

I found all well on board, and those officers and men lately joined settling Effect of last gale on for the last state of the bay and the bay are bay and the bay are bay and the bay and the bay are bay are bay and the bay are bay and the bay are bay are bay are bay and the bay are bay are bay are bay and the bay are bay down comfortably in their new habitation. From the master I learnt that the ship ice both in Wellington Channel and Barrow Strait had been moving about occasionally, but no signs or hope of any arrivals. On the night of the last gale, the wind being from S.E., was therefore blowing into the bay, driving the ice in Barrow Strait to the northward, and pressing it closely home on the ship, giving her a very heavy nip, and heel over from two or three degrees. the gale moderated, the pressure was eased off by cutting and blasting; housing got over, and winter preparation commenced.

October 1853. 18th.

Summary of Distances travelled, October 1853.

						Miles.
Distance travelled from	ship at Beec	chev Islan	nd along	r the eas	tern	
shore of Wellington	Channel to	H.M. s	hin " Å	ssistance	" in	
latitude 75° 31′ N.		_	r	_		53
ratified 19 21 14.	-	- ,	•	•	•	-
Returning -	•	-	-	-	-	52
•					-	
						105

DISTANCES travelled in Wellington Channel in 1853.

In March and April	•	-	-	-	- 240
July and August	-	•	-		- 239½
October -	-	•	-	•	- 105
					584 <u>₹</u>

On the 25th a tide register was commenced; and as it would be very desirable to have one going throughout the winter that could be noted without Tide register. that exposure which would attend one away from the ship, I brought her into play, so that nothing more had to be done, after the affair was adjusted, but the person on watch at certain periods note to what a telltale indicated. talked with Sir Edward Belcher about one, and got some good hints, besides seeing the machine he had in use last winter; but merely from its taking time to get into working trim, and our carpenter's crew consisting only of a carpenter's mate, with plenty else for him to do, I adopted the most simple plan, and from what I saw through a week's trial have every reason to think that it will answer the purpose.

Miles.

October 1853. Descriptive of tide pole. The ship was lying in 6 fms. at low water, with her head N.E. by E. true, and hard frozen in, with no appearance of the ice again moving. A little beyond the main chains on either side small anchors were dropped through large holes in the ice, having a three-inch well-stretched whale line bent on to each; the line then reeves through blocks attached to outriggers in the chains, so as to have the weights directly plumb to the main rigging nearly to the futtock shrouds, in and down abaft the mainmast, to within three feet of the deck, when two 56 lb. weights were hitched on; these weights traverse on a fixed iron rod abaft the mast, and a graduated board so placed that as the whole body of the ice and ship rises and falls, the telltale fast to the weights gives the number of inches or feet, ebb or flow, as the case may be, in certain portions of time. The greatest difficulty was in keeping the holes in the ice clear. Performed three or four times a day, and as the temperature got lower it was done oftener. That the rope may not be nipped, a pole was lashed up and down so that its ends are always above and below each surface.

Weather.

Up to the end of the month the weather was fine, with little or no wind. No visible movement in the ice has anywhere been detected, but many pools of open water, and apparently disconnected floes (except by brash and small stuff), were seen, so that no attempt could be made to cross the Wellington Channel.

The ice appears to be generally small; none of that heavy hummocky stuff like last year visible in any direction, for which reason I think, if there are no more moves, and plenty of snow falling, our travelling will be good next spring.

The temperature for the month.

Maximum 24.5+. Minimum 11.5. Mean 6.92+.

November and December.

As long as daylight lasted, and weather allowed of our going from the ship, no opportunity was lost of noting particularly the movements of the ice, both in Barrow's Strait and Wellington Channel, and throughout the whole time I saw no chance of crossing the latter channel to Cape Hotham without running too great a risk.

The last view we got of the ice was on the 1st of December, but then only for a short distance, say two or three miles. Previous to this there was very frequently moves; but the ice is all of such a very light character, and clear of large hummocks, that we could get no conspicuous part or piece to fix on for marks to ascertain if and in what direction it drove during the hours of darkness.

Gales.

The first November gale came on on the morning of the 3d, when it veered to N.W. by N., and blew itself out twenty-four hours after. This I expected would cause a move in the ice; accordingly I went first to Cape Riley, thence about two miles along the coast to the eastward; and as far as I could see towards Lancaster Sound and southward there was only occasionally a piece of hummocky ice interspersed over a large surface of what to appearance bid fair to be a beautiful level floe, for, with the exception of these few hummocky pieces, all in those directions was smooth young ice. All the old stuff appeared driven to the westward, apparently not passing east of a line directly south from Erebus Bay, and as far across the strait as I could see. In Wellington Channel very little move was detected.

Move in the ice.

On the mornings of the 22d and 29th of November there was evidently a move in the ice somewhere, for we could hear distinctly from the ship a grinding crushing noise apparently as if at the mouth of the bay. It must have been tide alone that caused this noise, for there was little wind either time to affect the ice. On the first occasion it was at the last quarter ebb, on decreasing tides; the second, the last of the flood on the increasing tides.

Move in the ice.

The weather altogether, throughout both November and December, has been fine, and although the thermometer (same) has shown a lower temperature than last year, particularly in November, we have found the ship more comfortable. This may be attributed to her having water instead of ice under her.

Winds and weather. &c.

The winds most prevalent have been between north and west, 10 the strongest, but never lasting any very great length of time. A few strong breezes from south and S.E. have also visited us, but not such a continuation from these quarters as last year. In fact its opposite appears to have taken its

ARCTIC SEA EREBUS BAY SURVEYED BY COMM; W. J.S. PULLER 1854 Northamberland House 74 42 10 H. H.W. F. & C. O. 6 . Springs Rise 1 f104 in Means Rise 1 f154 in Eathorne line 10 WELLER CTOX LHVZZZEF

turn. But supposing we had gone home we might have stated with perfect

truth S.E., &c. winds were the prevailing ones.

The year was closed with a very high temperature, the thermometer at midnight of the 31st being up to 19.5+, with a strong E.S.E. wind, rising too as the wind increased until 10 the next morning, when it stood at 25+, with the wind 7 in strength. Both wind and thermometer then commenced falling.

Temperatures.

November, Maximum 8.0+ Minimum 38.0 Mean 16.53. December, 20.0 +24.91. ,,

> W. J. S. Pullen, Commander, H.M. Ship "North Star."

Commander Pullen's Journal, "North Star," January to October 1854.

The second gale in January commenced on the 4th from N.W., and throughout the month there has been a constant succession of them, and fresh breezes, which has made it a most bitter cold time. In one gale, 8 in strength, the

thermometer was down to 42.,—or 74. below the freezing point.

Although the temperature has never reached so low as it did last year, yet the cold has been most keenly felt, and from the mildness of the two last months of the old year I was in hopes we should have got over the winter without keeping the Sylvester stove going all night, especially as our coals are very low,—barely enough to last through March. But it would not do. We held on as long as possible; and it was not until actually driven to it that the fire was kept up all night. Still it makes little difference, for the cold has so ponetrated everywhere that there is no driving it out. Drefts from every so penetrated everywhere that there is no driving it out. Drafts from every crevice; ice forming where it never did before; and I hear many complaints of how cold it is. Such is the effect of wind with a low temperature.

We have not been able to get away from the ship to walk, for a long time, sometimes outside; and the daylight, too, seems not so strong as it was last year, through any part of time since it fairly commenced. Last year I was at Cape Riley on the 15th of January, and from the 24th we were digging over the already searched places on the island. This year we could no more attempt

it than we could fly.

Temperature of the Month.

Maximum 25.+. Minimum 49.5—. Mean 32.36—.

February came in blowing, and continued until the afternoon of the 4th, when the wind hauling round to S.E. soon effected a change, but the thermometer still keeps low.

February 1854.

January 1854.

On the 6th we got sight of the sun just above the horizon from the floe. Sun seen. Parties had been to the summit of the island once or twice previously, but in

consequence of the thick weather they had the walk only for their pains.

On the 14th, the thermometer getting up a little, the Sylvester stove was Night fires discondiscontinued through the night, yet in the latter part of the month it was very tinued. cold, the wind penetrating everywhere. In fact I have felt the last gale more than I like to acknowledge, and the ship was colder than ever I have known Happily the gale did not last long.

On the 6th I walked to Cape Riley, seizing the opportunity of a beautiful day, and no wind; when, although the temperature may be so low, still the cold is never so keenly felt as when with wind at a much higher temperature. At this time the thermometer was 47.—,or 79. below freezing point, yet it was no drawback to a thorough enjoyment of the walk, after being so long confined to the regular quarter deck pace alongside. This visit was chiefly to see how State of ice in Barrow Straits. 5 H 4

February 1854.

far the ice had changed in appearance, &c. since last November in Barrow Straits; but, from the shortness of the daylight, I could not get beyond the point, and the distance I could see, for want of good light, was so short that I could not form a very good idea of it. However, on the 22d I was again in the same direction, and able to extend my walk to that point east of Cape Riley from which I had seen so much smooth level floe in November. It was very different now; all broken, and piled in hummocks similar to that part of the strait further westward, either driven from these, or caused by the pressure. All along the shore too there is a visible change.

Arrangements for travelling.

Every preparation has been going on of late to get the parties ready for the travelling, so that all might go off with me at the earliest opportunity. All was ready by the 25th, and four sledges loaded up; three with at least forty days provision; two carrying, besides, 100 rations each for depôt; the 4th the provisioning one, carrying 200 rations, with only twenty days' provision for her crew, but to return to the ship for more after leaving her load at Assistance Harbour. The two sledges with 100 rations each would accompany me westward; one as far as Allison's Creek, and the other Cape Capel; make their caches, then return towards the ship; when, on meeting No. 4. sledge, relieve it of the additional supply, which was to be deposited in equal portions at Cape Rosse and Assistance Bay. By this means I expected to get over at least 700 rations, and establish a chain of depôts for any parties coming from the westward. Any further supply would be completed by Captain Richards, who was coming to "North Star" with a large party.

On the afternoon of this same day (25th) a gale came on from north and N.N.W., and lasted until Sunday evening, when it broke. Monday the 27th coming in fine, and the temperature getting up to 18., I was in hopes the weather would continue fine, and we might get away on the day I had fixed on, viz., the 27th; but the wind in the afternoon began to puff up, and the snow drift was thickening. At 3 o'clock it was 6 in strength; when I determined to wait for a more settled change both of winds and weather, and temperature got up. Fortunately I had so decided, for at a quarter after 4h., much to my astonishment, who should arrive but Commander Richards, just in time too, for the wind was steadily increasing, and at midnight it was blowing a gale. He had left his sledge off Point Innes, coming on in advance for assistance; but in consequence of the weather no one could go out until the afternoon of the next day, when the gale abated. Soon after this relief had started, the sledge crews arrived without their gear, having left all about Point Innes, for the weather was rather too severe to remain out when so near. They had passed the relief without seeing them, in consequence of the dense drift; and they too returned in the evening, not able to find the sledge. A party was therefore sent out directly it was clear, and brought all in safely.

On the 4th of March Lieutenant May arrived with a second party; and I considered that from the state in which some of these men came in that it was rather too early to commence the travelling, particularly for extended parties. One of Mr. May's men was in a worse condition than any of Captain Richards's, although he had more moderate weather. At all events it was most fortunate I did not get away, for it would have been worse for us, as we should have had the wind abeam; whereas they had the wind aft, and a certain refuge to come to. I think we must have come back.

Captain Richards brought for me fresh instructions from Sir E. Belcher, countermanding those given last October, and directing me on a different route. Alterations in my arrangements were therefore obliged to be made. Provisions, &c. got off from the house, to supply Captain Richards's party; and all was bustle and activity.

In this month two foxes were caught; one in a trap, the other on the upper deck by one of the dogs. They have been very scarce this season; for the last, at this date, we had more than doubled the number. Our game lists are indeed very low at either time; certainly not sufficient to say that this place is teeming with animal life.

Arrivals.

				-		•	
					•		
				`			
					• .		
						•	
		•					
•	•						
	•						i,

A TRACING

OF THE COAST LINE OF PARTS OF

MORTH DEVON, CORNWALLIS ISLAND

AND NORTH SOMERSET,

SHEWING THE ROUTE OF COMMANDER PULLEN with a sledge party,

FROW H. M. SHIP"NORTH STAR"

IN EREBUS BAY,

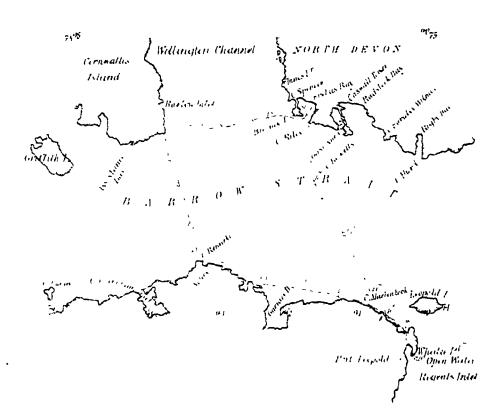
acress

WELLIZOTOX CHAYYEL BARROY STRAIT.

TO PORT LEOPOLD

THENCE BACK TO THE SHIP, IN MARCH AND APRIL, 1854.

Distance travelled 190 Miles



Animals, Birds, &c.	Seen.	Killed.	Remarks, &c.
	3 in number Not known -	None 600	On the eastern side of Erebus Bay in August 1852. Between the time of arrival in August 1852 and latter end of September 1852.
Ptarmigan	- 12 in number	7 in number	In September and October 1852. One caught by a dog in December 1852, and one seen in July 1853.
Foxes	- 27 in number	26 in number	Caught in traps between November 1852 and February 1853.

Account up to the end of March 1853.

Bears - Dovekies Hares Ptarmigan Geese Ducks Foxes -	•	13 in number Not known - Do Do	410 in number 13 in number	Shot in the latter part of 1853. Shot between June and September 1853.
--	---	--------------------------------	-------------------------------	---

Average weight of a dovekie is 10 oz., ptarmigan 1 lb., geese 4 l, ducks 3 l. fox 6lbs.

In this list I do not include what was seen by the travelling parties. Even that will not increase them greatly. In all my journeys up to this very time I have only seen 4 bears, 6 walrus, 5 hares, about 20 seals, and about 5 narwhal in the Wellington Channel. Dovekies and ducks, and a few brent geese I saw there in July and August 1852, were rather a difficult matter to count, but so wild that we could not spare time to get at them. At all events 50 dovekies and a brent goose has been the outside of what has there been shot. Since coming through Melville Bay I have seen neither loom nor auk. Gulls plentifully about the cliffs of Beechey Island, also molymoks; tern no particular locality; but few kittawekes; a rookery in the cliffs of Cape Washington, Baillie Hamilton Island.

In August 1852, on our first arrival here, white whales were plentiful. 1853 we saw none. Seals also were numerous in 1852, just when the ice was breaking out of the bay, in the latter end of August; also in Maxwell Bay.

Temperature for the month.

Maximum 14. 0—. Minimum 50.— Mean 34. 33.—.

Journey to Port Leopold via Capes Hotham and Rennell.

On Monday the 13th of March all were ready again for proceeding; but the temperature still kept down; only occasionally rising together with the wind; so that it was not until the morning of the 16th that we could get away. The weather was fine, and we mustered rather a large party, seven sledges in all, Commence journey. four from "Assistance," and three from the "North Star."

Our route lay along the southern shores of Beechey Island, close in to the cliffs, until we got to the S.W. point. Here, ascending the steep way to the summit, and getting well up, we saw that from this point was about the best lead, and less obstructed by hummocks to strike off to the floe ice, but rather in a devious direction from the direct course to Cape Hotham. We had no choice, and soon found that bad was the best, for we had not got among the hummocks long before one of the "Assistance's" sledges broke down. The carpenters, however, soon put it to rights, and before we had finished lunch we were all ready to proceed.

As we got on, our prospects certainly did not improve, the road getting worse Bad route. and worse, so that we were obliged to keep men ahead clearing, and take each sledge on with a double crew. At length my sledge broke down, and I hardly got back to it, being ahead at the time, when another of the "North Star's" was sledges break down.

March 1854.

March 1854.

Return to ship

reported as broken. Both were completely unloaded, and on examining into the defects found they would be more effectually repaired on board the ship than by the carpenters working in such an exposed locality and at such a low temperature; and as the ship was not far off I turned back, Captain Richards in the meantime going on with all his party. Mr. Shellabear, 2d master, and in command of the second broken sledge, accompanied me, leaving the equipment, tents, &c., and four men, to await our return.

About 3 h. 30 m., we reached the ship, and commenced the repairs at once; when at 1 h. 30 m. Mr. Jenkins (mate) came back with his sledge in a worse condition than either of the two former ones, reporting that two of "Assistance's" had met a similar fate; but having so many carpenters they were able to repair them. All ours were taken in hand, and one so far completed next morning that about 8 h. 30 m. it was sent off in charge of Mr. Shellabear. The two others were finished, and on Saturday the 18th I was enabled to proceed again.

On my way to the tents I met some of the men coming in with a bear they had killed, and which had very unceremoniously turned them out of one before he was shot. It is about the largest I have seen.

I had now reduced the loads on each sledge; in fact it was a case of necessity, for really they were so weighted, averaging no less than 260 lbs. the man, that I hardly expected we should get along without more accidents, for the route before us did not look promising. It was fortunate that our mishaps commenced so soon and near to the ship.

After having loaded up we proceeded, and by 2 o'clock the hummocks were decidely decreasing, and a better prospect was opening out before us, but from such heavy weights our progress was slow. In the afternoon, too, the wind began to breeze up from N.N.W., and temperature falling, soon showing its effect on the men's faces, they getting severely frost bitten; when at 4 h. I was obliged to stop, just after passing Captain Richard's camping place of the night previous. At 5 h. the wind was blowing a fresh gale from N.N.W., with the thermometer down to 23.5—.

The next day the wind was still fresh, but not being directly in our faces we managed to move in the required direction until about noon, when, with an increase of wind, the drift had become so thick that it was quite impossible to see even a very short way in advance; we were therefore obliged to seek our only shelter in the tents. They were soon up, end on to the wind, but a frail protection from such biting blasts, and now there were no hummocks to get under the lee of; they were few and far between.

On the next day we could not move, and the thermometer was still falling. Mr. Jenkins had pitched his tent a short way from mine, and on visiting them in the morning I learnt that some of the men had been fro-t bitten during the night while in their bags. They were fortunately recovered in time, and no bad symptoms resulted, and the gale abating, on the 21st we resumed our journeying.

It was not until the afternoon of the 25th that we got to Cape Hotham, for winds had again detained us, making a loss of nearly three days in the short distance of 30 miles, and with the thermometer at so low a temperature the cold was severely felt. Many among the party could neither eat nor sleep, and the effect was beginning to tell on them.

Off Cape Hotham I found Mr. Shellabear waiting my arrival, and in the evening Lieutenant Cheyne encamped with us, on his return to the "North Star" from Assistance Bay, with disabled men, &c. Crossing Wellington Channel, I had met Mr. Court, acting master of "Investigator," on his way to Beechey Island. He was from the "Resolute," she having left Melville Island last Autumn with her tender "Intrepid," and on her way eastward was detained by ice, now fast, about 18 miles S.W. of Cape Cockburn. All the remaining crew of the "Investigator" were on board the "Resolute." They had deserted their ship in the summer of 1853.

From Mr. Cheyne I learnt that Commander Richards had made an alteration in the arrangements we had set forth with, and instead of extending the depôts to Cape Cockburn, leave all provisions at Assistance Bay. Licutenant May and Mr. Herbert, mates, were despatched to the S.W.; the former to Cape Walker, the latter to Cape Bunny; and as Mr. Shellabear, now with me, was also to deposit his extra provisions at the latter place, I therefore decided at once

Sledges repaired, and proceed.

Bear killed.

19th. Ther S a.m. 26 -.

Ther. 7 p.m. 29 -5. 20th

Meetings. Intelligence.

New arrangement

on making a direct course to Cape Rennell, which would be in accordance with

my last orders from Sir Edward Belcher.

Two of the crew of my sledges also suffering from the severity of the weather, Send one slodge back I directed Mr. Jenkins to return with all speed to the ship with the disabled men, depositing the provisions he was charged with by those left by Captain Kellet at Cape Hotham.

This was the first time in all my Arctic travelling that I have ever had occasion to send men back, and can truly say that so far it had been the most severe time I ever experienced. I hardly thought that those men remaining untouched could hold up much longer, unless a change in weather speedily came on. It was only by continual and cautious close watching that I got so far so well, for on the very evening of the first day I left the ship, in the first breeze, so many of them got frost bitten that I had thoughts of returning altogether, and await a more seasonable time. One man's face in particular I saw just in time to remind him that rubbing was required, for a broad white strip passed over the nose, covering the whole, and cheeks, and, strange, he did not know it until I told him. It was indeed a time for keeping a sharp look-out.

On the morning of the 26th, after all arrangements had been completed, Move on exchanging men, &c., we commenced our separate marches; but still the bitterly northerly wind prevented again our getting far, the drift at noon being so dense that we were constrained to pitch the tent. Fortunately it lulled at 2 o'clock, and we could proceed, Mr. Shellabear bearing off to the S.W. for Cape Bunny, whilst I made as direct a course as possible for Cape Rennell. Mr. Jenkins had parted early in the morning.

The travelling was getting very good, apparently on young ice, with occa- Reach North Somersional belts of hummocks; when on the afternoon of the 31st, after one complete set. day's detention by a gale, we got into the land of North Somerset. Although the weather was fine, there was a haze about the land, obscuring it, so that I afterwards found I had deposited the notice for Cape Rennell rather to the eastward, yet on a conspicuous point, leaving a flag stuck in to the cairn. To get to this point and into the land we had much difficulty; in fact we only accomplished it by taking half our lading at a time over the hummocks.

Our course was now for Port Leopold, and, although occasionally favoured by fair winds, our progress was not so rapid, for the ice was broken up the greatest part of the way. Sickness too was another cause of detention, for at noon of the 5th, after having travelled the first half of the day in extreme pain from rheumatism, I got so bad that I was obliged to stop the sledge, pitch the tent, and get into my blanket bag as fast as possible, and not more than half a day's journey from our destination. One of the men too was also unwell, but happily the next morning both had so far recovered as to be able to proceed, and at 11 h. 30 ml. on the morning of the 6th arrived at Whaler Point, Port Arrive at Port Leo-Leopold.

We pitched the tent in one corner of what was remaining of the frame of State of provisions. the house, and by nailing up a few pieces of the housing lying about we got shelter from the northerly winds, which blew almost continually while we remained. Conceiving it most desirable to examine into the state of the provisions left by Sir James Ross, I forthwith commenced to dig them out of the snow; rather an undertaking, for we had only the one shovel, not finding, as I expected, a single instrument of the sort among all the stores there deposited. However, by noon of the 8th we had uncovered nearly every article, and opened many casks for examination, when much of the provision I saw was getting unfit for usc. The brine in the saltment casks was in hard and solid masses, the meat quite rusty and yellow, and one piece I boiled was hardly One cask of bread opened was damp and mildewed, and some of the best we took to bring us back was, on soaking, tough and leathery. Tea, pease, and barley, suct and chocolate, good. Vinegar, sugar, and flour I did not open, as it is hardly possible that the latter could have suffered, packed in such good casks; and, judging by finding the remaining sugar so good under the upper surface in the cask Mr. Kennedy speaks of as having been broken into by bears, all that unopened cannot possibly have deteriorated. Cranberries, pickles, and limejuice casks open, and their contents lying about in all directions; whether by the frost or other agency. The bungs and spiles were out,

April 1854.

and much of the contents lying about quite useless. One cask, marked blanket bags, on turning over was found to contain nothing more than old newspapers; and counting over the number of casks I could find, they amounted to 282, ten of which were empty; just 22 short of what Sir J. Ross's list gave.

Only the skeleton of the frame of a house standing, with not a particle of the covering up, and what little we found remaining, which was dug out of the accumulated snow, was in narrow strips, hardly sufficient to give us good shelter.

The coals were buried under the snow; the coke in bags, and, as far as I could judge, short as to weight. Some of it I made use of for the purpose of thawing and drying our blanket bags, for they were more like deal boards than anything I can compare them to on our arrival; and I think the being able to get good fires the means of averting much sickness among us, for all our sleeping gear was in such a state from the severe weather we hitherto had, that it was a most difficult job to make use of, the bag in particular. All were beginning to feel the effects of so much dampness, increased again by the disposing at night about your person, for the purpose of thawing and drying, your socks or foot wrappers, moccasins, and shawls. It was a continued chilly bath, and while the severe cold lasted not one got much sleep.

The preserved meats were all Mr. Goldner's supply, and I must do him the justice by saying that out of the 12 or 14 cases I opened for use only one was bad; they all, however, seemed short of weight; and the carrots, although

looking good, were sodden with water.

The boat appears to be in rather a precarious position; rather too close to the point on which there has been forced a quantity of ice; and one piece, 30 or 40 feet in height, looked as if it would almost fall into her. I think it not unlikely that the point may have given way considerably.

The steam engine is close to the boat, and apparently uninjured.

Open water seen from Whaler Point. The open water in Regent's Inlet was seen directly on my arrival at Whaler Point; but, considering it such an unlikely thing, so early in the season, I did not give it much attention at the time, thinking that it was merely a shingle spit lightly covered with drift snow. While we were employed turning out the casks, something drew my attention to it, and thinking it bore a strange appearance for land, I could not keep my eyes off it, and from its being quite calm there was not a ripple to be detected, nothing but a dark dull leaden colour, and as if lightly dusted with white powder. One of the men suddenly looked up from his work, and saw a bear watching us. We gave chace, when bruin made for this dark surface, and got away from us among hummocks; but I saw that this could not possibly be land, also extending for a greater distance than any could possibly be in the direction. To fully satisfy myself, I walked towards it with a few stones, which, on throwing on it, satisfactorily revealed that it was not other than water covered with a very thin sheeting of ice, not too thick, however, to prevent a seal popping his head up, and swimming about freely, and staring at me with quite as much astonishment as I did, at such a refreshing sight, at so early a season of the year.

For the next three days of my stay here it occasionally blew fresh from N.W. and north, and the open water was always visible, but not to its full extent, for a dense vapour (barber) was lying over it. However, on the morning of the day I left, the fog had so thinned and raised that I could see quite a clear sea all between east and south for a distance of from 4 to 5 miles. One of the great northern divers was also seen in full flight to the south, passing over the water just outside the line of the ice forming a narrow strip between it and the land southerly, and so close did the water appear to come into the land north of Whaler Point that I hardly think we could have got

round Cape Clarence conveniently with the sledge.

The flag staff was standing all fast, and to it was lashed the tin cylinder containing the notices left by the several parties who had visited the place. It took me nearly all the time I was there to copy them. Fast writing in such cold weather is certainly no easy task. The sealed packet I was charged with was also placed in the cylinder, with a flag left flying on the staff.

Among other few things I could not find was tallow, which the lists notify as having been left Every search was made without success, for the stock we

Winds, &c.

started with was nearly gone, so great had been the expenditure caused by the strong winds so frequently experienced. Fortunately, a cask containing a small portion of oil was there, which gave us sufficient to bring us back to the ship.

April 1854.

We commenced the return march on Monday the 10th, passing through the Commence return. harbour, and over the narrow strip of land at its head. The weather was fine, with a light northerly air, and our progress throughout the day was good. gale from N.N.W. stopped us the greatest part of the next day, and it was not until nearly noon of the 12th that we reached the caché of provisions at Cape M'Clintock. Here I found that I could go no further, for I was again stopped by illness and attacked with the rheumatism, and it became so bad, particularly in my chest, gale, that the least move would so affect my breathing that I was obliged to get into my blanket bag at once. This was the more annoying as a fair wind was coming on at the time.

This was the second time I had been so attacked, and it became a matter of discussion among the men of how I was to get back. They at last considered that they could drag the sledge very well with me on it, as it was becoming light. It was proposed to me; but preferring to depend on my own legs, they could only hope that by the next morning I should be better, and able to get on.

It was a disappointment, certainly, losing a fair wind; but I felt the pain coming on in the morning at starting, and thinking it would wear off, did not heed it until obliged. However, I gave up all thoughts of going further west, which I had some idea of doing on leaving Port Leopold. In the evening a gale sprung up from south, and continuing all the next day, that by the morning of the 14th, on its completely falling, I had so far recovered that I was fully able to proceed.

We immediately bore off from the land, making as direct a course as possible for Cape Riley; when, just clearing the first or inshore belt of hummocks, another gale came on from west, causing us a detention of another half day. Proceeding when it moderated, on the evening of the 17th we reached the Reach the ship. ship in Erebus Bay, decidedly none the better for my trip, for I was obliged to go to my bed, nearly snow blind, and so reduced in flesh that on getting weighed a day or two after found that in the short space of forty days I had lost no less than 16 lbs weight. It has been without exception the hardest and most severe time I have experienced in Arctic travelling.

It has been a very different spring from the last, for then our travelling was comfortable, this the reverse; in fact; I think no parties ought to be out before We might have done all our work in much less time, for the constant detention from weather was terribly against us.

From the state of the ice, as far as I can judge, and the quantity of open Concluding remark. water seen at Port Leopold, there is a fair prospect of an early opening. To the south and west, after getting clear of the hummocks generally belting the shores, both crossing Wellington Channel and Barrow's Strait, the ice was found apparently to be young, and travelling good. Getting into the shores of North Somerset, east of Cape Rennell, we had some trouble; only able to take half a load at a time; and across from Port Leopold to Erebus Bay was rather hummocky, interspersed here and there with patches of smooth floe. I saw altogether throughout the journey but little old ice, and chiefly on the shores of North Somerset; and the hummocks in the channel were chiefly composed of young ice, crushed and piled up by pressure, with a great deal of soft snow among it, making the journeying most fatiguing. Fortunately, our sledge returning was very light. However, I think this soft snow is favourable to an early break up.

April 1854. Temperatures taken on the journey to and from Port Leopold between the 18th of March and 17th April 1854.

Date		Temperature generally at S.A.V. and T.F.V.		Remarks, &c.			
18th M	arch 1854		23.5-	Wind fresh from N.W. at night.			
19th	_	26.0-	29.5	At 5 P.M. gale came on from N.N.W.; much drift.			
20th	57	31.0	32.0	Gale and heavy drift; wind N.W.; stopped all day.			
21st	22	28.0	30.0	Wind moderate from N.W.			
22d	27	30.0	31.5	Fine; wind N.W.			
23d	**	29.0	28.0	Strong wind; much drift; stopped all day.			
24th)*)*	29.0	24.0	Strong wind, N.N.W.: no moving until 11 A.M., when the wind lulled, and we were enabled to travel until 4 P.M., when gale came on again.			
25th	**	24.0	27.0	Fine morning: strong breeze; in the afternoon heavy drift: wind N.N.W.			
26th	27	23.0	28.0	Fresh breeze from N.N.W. Sent Mr. Jenkins back with disabled men. Proceed with Mr. Shellabear, and stopped 4 hours by gale.			
27th	••	34.0	18.0	Wind strong, N.N.W., crossing Barrow Strait.			
28th	,,	28.0	19.0	Wind strong : stopped all day ; heavy drift ; wind west.			
29th	••	11.0	10.0	Moderer N.N.W. wind. Best travelling day we have yet had.			
30th		15.0	11.0	Fine morning; light wind from east.			
31st	••	21.0	32.0	Got into the land, and deposited notice.			
1st Apr	il 1854 -	29.0	32.0	Fine weather. One man sore eyes.			
2d *	••	31.0	23 0	Wind light from N.N.W.; fine weather.			
3d	,•	25.0	27.0	Fresh wind from W.N.W.			
4th	,,	29.0	17.0	Wind light from west.			
5th	,,	12.0	6.0	Wind light from N.W. Stopped half the day by illness; myself and one man.			
6th	19	2.0	8.5	Wind light from east; fine weather; open water seen.			
7th	17	11.0	19.0	Weather fine; wind light from N.W.			
Sth	,,	15.0	17.0	Fine weather; wind light from N.W. In the morning gale; in the evening much open water seen outside.			
9th	29	10.0	15.0	Gale from northward.			
10th	,,	9.0	17.0	Fine weather; wind light from north. Leave Port Leopold.			
11th	••	15.0	11.0	Gale from N.W.; move on till 10 A.M., then obliged to stop.			
12th	,•	9.0	2.0+	l			
13th		1+	2.0+	la a la			
14th	,• •,	5.0	10-	Fine morning; wind W.N.W.; move on until gale stopped us again.			
15th	••	12-	7.0	Fine weather; move on.			
16th	••	3.0	4.0+	Fine weather.			
17th	**	9.0	_ `	Hazy weather. Reach the ship in the evening.			

DETENTIONS ON ROUTE.

Going - { From ship to Cape Hotham - 2 5 by gales. Cape Hotham to land of North Somerset - 1 4 do. Eastward to Port Leopold - 1 0 by illness. At Port Leopold - 3 0 gales, and examining into state of Prosion.

Returning - { Port Leopold to Ship - 1 5 gales. 3 0 by illness. 4 do by illness. 5 do by illness. 6 do by illness. 7 do by illness. 8 to 9 hours, including stoppages, has been my usual travelling daily. 8 do by illness. 8 to 9 hours, including stoppages, has been my usual travelling daily. 8 do by illness. 8 to 9 hours, including stoppages, has been my usual travelling daily. 8 do by illness. 9 do by illne

W. J. S. Pullen, Commander, H.M's. Ship "North Star."

The duties principally at the ship during my absence consisted chiefly in fitting and equipping travelling parties, employed making depôts of provisions between Beechey Island and Cape Cockburn, also at Cape Bunny, the turning

point of North Somerset into Ommanney Inlet. Some parties had performed one trip, and were therefore sent off again, so that on my arrival few people were

remaining on board.

On the morning of the 18th, Commander M'Clintock of Her Majesty's steamer Arrivals and depar-"Intrepid," "Resolute's" tender, arrived on his way to Sir E. Belcher with tures, &c. despatches. He left the next morning, returned on the 22d, and on the evening of the 23d went off again to the "Resolute," with orders for Captain Kellett. I had also received orders to send off all available men to assist in getting stores, &c. on shore and to this place from the ships to the westward. Those on board, and others as they came in, were accordingly despatched.

April 1854.

On the morning of the 23d Lieutenant Haswell of Her Majesty's ship "Investigator" crew "Investigator" arrived with two sledges; on the 24th Lieutenant Pim of arrive, "Resolute" arrived, in charge of another portion; and on the 27th Commander M'Clure arrived, with the remainder of his crew thus having on board all the "Investigator's" but one man, left behind at the "Resolute" in a very deplorable state. Those men remaining on board, of our crew, are very few; and although we muster strong in numbers, yet many of them are feeling the effects of the long stay in such a climate. We have also men from the other ships, unfit for service; in fact Sir E. Belcher had desired all those to be retained.

On the 25th Commander Richards arrived from the "Resolute," leaving again on the 29th for his own ship, the "Assistance," in Wellington Channel.

On the 27th of April we commenced to dig down and remove the banking Remove banking. from the ship; also making preparations for the accommodation of any other parties arriving on board. The "Investigator's crew," &c. are all berthed on the

On the 28th Lieutenant Pim was despatched with a small party to Cape Hotham, for the purpose of assisting parties from the "Resolute" across the channel, having one of the marquees pitched for his abode, and two boats in the event of water making before they arrived. One was the whale boat, which Captain Kellett left on his way to Melville Island in 1852; the other, one of our cutters, which Mr. Court took over on the 2d May.

May 1854.

Arrivals and departures were now continually occurring from both "Assistance" in Wellington Channel and "Resolute" to the westward, but all are looking anxiously for that time when we shall be set free, and once more wending our way from such inhospitable regions.

Coals we were under the necessity of getting occasionally from Cape Riley; but now, having a number of men, I determined on getting up at once a sufficient supply to take us to England, and commenced our preparations for

cutting out when the time arrives that we could work the ice.

The weather still keeps cold and chilly. Although the thermometer does get up, it appears, however, to be rising gradually, which I trust will be in favour of the forthcoming season. Winds we have occasionally strong, both from quarters between east and south and north and N.W. The latter are the coldest; still we all feel a sensible change. In the latter end of May the sun began to affect the ice; many cracks were showing, and thaw would sometimes The walking on the snow was heavy and fatiguing.

The first sign of life was the twittering of a snow bunting heard on the 21st of April, and on the 12th May one was seen. On the 18th of May a bear was seen; the first in the bay since last year. The wolf, so frequently a

visitor in the winter, now only makes occasional visits.

On the 19th of May Lieutenant Pim was brought in on a sledge from Cape Accident. Hotham, with his left hand badly wounded, from the gun bursting with which he was shooting a bear; and on the afternoon of the same day, Mr. Domville, surgeon of the "Resolute," arrived with the last of the "Investigator's" crew, the poor fellow who was left in such a deplorable state. The doctors now hold no hope of his recovery. Mr. Domville reports that M. De Bray, the French M. De Bray. officer, is following with invalids from the "Resolute;" and, not being far off, I sent a party out the next day to assist him.

On the 20th a survey was held by the medical officers, 3 surgeons, and survey. 1 assistant, on all parties present on board the "North Star." They find but few fit for a prolonged stay in these regions.

On the 21st a gull was seen flying about the ship; so we soon expect an accession to the number. Water, too, cannot be far off.

May 1851

Early on the morning of the 22d the man Morgan, the remaining one of the "Investigator's" from the "Resolute," breathed his last. He was buried on the morning of the 24th, Commander M'Clure performing the Funeral Service.

25tl.

On Sunday the 28th, Lieutenant Cheyne, Mr. Jenkins, mate, and Shellabear, second master, arrived from the "Resolute," and reported that Captain Kellett may be expected this evening. Mr. Grove of "Assistance" also arrived in the afternoon from Wellington Channel, with invalids and despatches; and at 6 P M. Captain Kellett arrived, with a large party of officers and men from the "Resolute," his own ship and tender, "Intrepid," in fact all the ship's company, with the exception of two parties away travelling.

During the whole of this day it was snowing; in fact for the past week the weather has been generally soft, the light snow melting, and making everything soft and sludgey. A quantity of provisions, however, were got up from Cape

Riley before the floc became flooded.

On the 2d of June Lieutenant May arrived from the "Assistance," with dog-sled, and an order from Sir E. Belcher for more men, in lieu of the invalids he sends; so when Mr. May left again on the 5th to return, but few of our original left. The "Assistance" has now 22 out of the complement of 40.

On the 3d a gale came on from the N.E., soon shifting to N.W., and continued uninterruptedly until the 5th, sometimes blowing fresh, with soft weather; still the snow does not appear to go off the land. There is certainly a greater quantity about than there was last year at this time. The water, though, round the ship, is fast accumulating; and the dirt and ashes, with which we have marked the canal, is making inroads also on the floe.

News of H.M. Ship News of L "Interprise

Proceeding of: Enter-

On the 9th a party of men were sent into Wellington Channel, to bring back the whale boat; and on the morning of the 12th Lieutenant Meecham arrived from the westward. The accounts of his proceedings are truly interesting, irrespective of the short time in which he has performed his journey, for he brings intelligence of the "Enterprize" having found her notices on the Princess Royal Islands in the Prince of Wales Strait. This was in 1851, and finding Commander M'Clure's notices, they had deposited one by it; and, meeting so many impossibilities to get through this strait to the northward, they had hore up, and went south, passing round Nelson's Head or Cape Erebus of Baring Island, along its southern shores up the western to as far north as 72° 4' N., when the ice again stopped them early in the month of Sentember. Finding no harbour, they retraced their steps, and finally took up their winter quarters in a bight on the southern shores of Prince Albert's Land, on September 14, 1851, and in latitude 71° 35′ N., longitude 117° 39′ W.

In the spring of the following year travelling parties were dispatched, and one reached Point Hearne of Melville Island, but were obliged to leave their sledge on their return, in consequence of the hummocky state of the ice, in latitude 73° 44' N. and 114° 30' W.

On the 3d of August 1852 they left their winter quarters, but were detained some time by ice in latitude 71° 39', longitude 119° 5' W. A notice was found on a small island in latitude 71° 49' N. and longitude 119° 0' W., dated 15th May 1852, that Captain Collinson's intention was to pursue the channel separating Wollaston from Prince Albert's Land.

They speak of several natives visiting them in their winter quarters (where they were frozen in on the 24th of October), and they left them on the 9th of November. They were quiet and inoffensive. Needles, knives, and saws were in great demand; but they had little to spare in exchange. Tobacco Throughout the winter Captain Collinson got ptarmigan not in demand.

and hares.

The temperature in their winter quarters, monthly, mean 20°, latitude 71° 35′ N., longitude 117° 39′ W.

The "Enterprize" may now be in England, So much for all this good news or else struggling with the ice to the southward, endeavouring to get along the shores of Wollaston Land, and pass through some of the many channels leading north. Who knows but that they may have got up the Victoria Strait of Rac, through Bellot's Channel, and home to England. At all events, we have had some certain intelligence of them, and know pretty well that they cannot be in very great danger. Captain Collinson winds up one of his latest

June 1854.

notices with this cheering remark, "Little or no sickness has occurred, and we are in a fit condition for hard work."

A dog-sledge was sent off immediately to acquaint Sir E. Belcher with this intelligence, M. De Bray, the French officer, in charge.

M. De Bray.

In the evening of the 12th, Lieutenant Hamilton of the "Resolute" arrived from the westward, and on the 13th Mr. Krabbe, master of the "Intrepid," came in also from the westward. The latter officer and been to Baring Bay, to visit the "Investigator," and found her still in the position she had been left, but had made a great deal of water, for much ice was in her hold, and water was nearly over the orlop deck.

On the 14th a party of officers and men went off towards Caswall's Shooting party out. Tower, to endeavour to shoot some game; and the same evening Lieutenant Haswell returned from the Wellington Channel, bringing the boat left at Cape Bowden last year. He reports having seen many cracks, Good symptoms. I hope. We saw none last year. Large pools of water only on the ice.

On the 15th dovekies were seen about the south cliffs of Beechey Island, and we may hope that the weather has begun to change for the better. Wind light from North and N.W.

On the 16th the dog-sledge returned from the "Assistance," bringing orders from Sir E. Belcher to send other boats across Wellington Channel to Cape Hotham, for the purpose of assisting Captain Collinson and crew. Rather a mistake, I think, for I can hardly think he will be found in that vicinity.

Sunday the 17th was the warmest and most pleasant day we had for the year, but it did not last long. However, the next day the Sylvester stove was put out altogether, and the funnel unshipped.

21st, Midsummer day; not much like one, certainly; and no one I am sure Weather. can say that we have had such weather as to remind us of its approach; yet neither was there any appearance of its following, for early in the morning it blew strong from N.N.W., apparently the last of a heavy N.W. gale, which had been blowing for the preceding few days, accompanied, too, with much drift.

On the evening of the 22d a boat was dispatched to Cape Hotham, which had only arrived in the morning from the Wellington Channel, on a sledge of a peculiar construction, which unfortunately broke down shortly after leaving the "Assistance," causing the crew great trouble and difficulty in getting the boat I was obliged to send a crew with another sledge out to meet and assist

On that same day Commander Osborn arrived from the "Assistance" with the dog-sledge. He brought no intelligence, further than an order for him to be borne as supernumerary for wages and victuals, and passage to England.

On the 27th, from the high land on the eastern side of the bay towards Caswall's Tower, I got a good view through Radstock Bay along the coast to eastward as far as Cape Hurd, but no signs of water was visible. In the straits every part was fast closed. The next morning the report from the summit of Beechey Island was favourable; cracks in the ice had made at the mouth of the There was one also from the S.W. point of the island, both it and the more easterly ones stretching to the S.E. Mr. Osborn, midshipman, who returned from Cape Hotham in the course of the forenoon of the same day, 28th, states that the crack from the S.W. part of the island was from 4 to 5 feet in width.

The last day of the month closed with a strong south-easterly breeze and gloomy weather; not much like summer, so completely are we surrounded with ice and snow. The month has certainly not been a pleasant one, and throughout we have had many strong breezes both from N.W. and S.E., frequently accompanied with snow, generally turning into rain; good for the ice, and pools of water were showing thick on it.

The shooting party which went away on the 14th returned, but their success was not very great; however, just sufficient to afford each man 1 a lb. of game a day. Altogether they had shot 5 hares, 9 geese, 7 ducks, 1 ptarmigan, and 28 dovekies.

IV.

them in.

Temperature for the last quarter.

		Maximum.	Minimum_	Mean.	
3 5		4.1.1	-	10 04 1	
May	-	- 44.+	.5	13.94 +	
June	-	- 51.	19.+	30.80	
July	-	- 47.	29.	37.50 +	

July 1954.

July came in with light variable winds and gloomy weather.

On the 3d we commenced with the saws to cut round the ship, and relieve her from the ice, that she may be completely water-borne, and the draught of water obtained.

Parties were despatched in all directions for the purpose of endeavouring to secure something in the shape of fresh meat. Dovekies appear to be the only things attainable; however, they are good eating after such a long spell on ship's provisions. In fact, anything now for a change; even the seals occasionally shot were not despised, and find many admirers. But very few bears have been seen in the bay, and only two were shot last month.

In the evening of the 3d a dog-sledge was sent off to the "Assistance;" Mr. Roche, one of the mates of the "Resolute," in charge. They will certainly have a wet journey, for the water on the floe in Wellington Channel appears to have accumulated greatly.

On the 5th Lieutenant Chevne was stationed on the top of the island to watch the movement of the ice. A tide-gauge was at the same time kept going, together with means for ascertaining the set of current at the mouth of the bay, on a plan of Sir Edward Belcher's, which, after long trial, proved quite ineffectual, either from there not being sufficient current to influence the vane, or that from so much ice being about too many eddies are produced.

The ice about the ship at an average distance of 10 feet off was very heavy, and we make but little progress with the sawing. I therefore commenced closer from the fire-hole; but it was not until after we had got some pieces out that we could make much advance. It was not, however, till the 19th that the ship was fairly free from the ice, and we could get her real draught of water, 15 feet 7½ inches aft, and 15 feet 6 inches forward. From our having to parbuckle out, break up, and carry away, was also a great cause of detention; and it was only at the latter part of the month that we could turn the ship's head round to the S.E. In these operations powder was frequently brought into use, giving the ship at times a heavy shake. The general average of the ice was 6 feet in thickness, 3 feet 6 inches being about the least and 12 feet the greatest; but after getting into the line of direction of canal it became thinner. Until the ice outside eases off, and we can commence from the outer part, I fear our progress will not be very quick.

Various reports have been received throughout the whole of the month of cracks in the ice, and water making along shore, but no perceptible difference outside, as far as the eye can reach from the summit of the island still the same

white and glistening prospect.

The wind, too, has been constant from those quarters between east and south, precluding all probability of there being what we may fairly call an early season; such, I mean, as that on our arrival in 1852. All things seem against it; the weather cold and gloomy, and little thawing resulting, with no winds likely to help the ice out, that many long faces are shown, and doubts felt of whether we are to get away from this.

Two bears passing through the bay early on the morning of the 13th very incautiously came too near the stern, and were shot. The quietness I expect

emboldened them, for we do not get them often so close.

The dovekies increased greatly as the month drew on, but towards the latter end were getting scarce, for even the most indefatigable sportsmen got but few then, and keeping a supply was impossible; however, the few got afforded a most agreeable change to the diet, and the sick appear to have reaped much benefit from the change it has given them.

A sick man from Cape Bowden was brought in on the 14th, with symptoms of scurvy. Fortunately he soon got round again, thanks to the attention of our large medical staff.

About 2 on the morning of the 17th Sir E. Belcher arrived from the northward, bringing with him a party, 31 officers and men, also 2 boats and 3 sledges,

He speaks of there being many cracks in Wellington Channel; some requiring the aid of a boat to cross and likewise get on shore.

North or N.W. winds, strong too, appear to be what we want now to start

Much rain fell on the afternoon of the 16th, but towards night it ceased, and the light wind blowing at the time from east and S.E. veered to N.E. by N., leading all to hope that the long-wished-for north-western were on the eve of visiting Beechey Island once more; but no, it was only a catspaw, and returned again to the old quarter.

Frequently have we been disappointed in this way; in fact, on one or two occasions it has blown lightly from the desired quarter, followed with a like

On the 21st, Mr. Loney, who had come down with Sir E. Belcher in charge

of chronometers, left on his return to the "Assistance."

On the morning of the 24th, Mr. Court was sent out, to station himself on the ice in Wellington Channel west of Beechey Island, about two miles distant, to observe the strength and set of current during the next three days at the change He returned on the evening of the 26th, with satisfactory results, of the moon. but reports no movement in the ice.

We had now completed provisions to three months for 200 men, being a few more than we bear on the ship's books at present. It is sufficient, however, to take us home, if we can get out in any reasonable time, or we do not have any increase to our numbers. Either is impossible to decide on. Time only can tell.

The last day of the month, and yet no move in the ice. Last year at the same time we could say that it had opened out; now there appears little hope; nothing but the cracks widening and closing from the effects of tide and continued winds between east and south, certainly mostly prevailing this month, blowing fresh sometimes, with cloudy and unpleasant weather. The north and N.W. winds are what we want, for the ice appears all ready for a move.

Temperature for the month.

Max. 51.+. Min. 32.+. Mean 39.16.+.

August came in with thick misty weather and a moderate breeze from S.S.E. By noon it was warm, although the thermometer was not higher than 34° on No change in the ice, nor slightest appearance of a speedy disruption in fact all the cracks are closing.

Saturday the 5th. Throughout the last week no change in the wind; other than that it sometimes blows strong with the thick foggy weather. Our canal work does indeed get on but slowly, the parbuckling out and breaking up really

occupying more time than cutting.

On Friday the cables were bent, but when we shall use them there is no knowing, the thermometer still keeping low, the temperature on the floe seldom

getting above 38°.

On the 7th Sir E. Belcher mustered the ship's company, together with those from the abandoned ships, so that now we are in full force, yet a great many of the men are fit only for light work immediately about and on board the ship. The "Assistance" and "Pioneer," the others of our disjointed expedition, are yet to come. Whether they will reach this far God only knows. I trust so, for the loss of so many ships will certainly take the polish off what has already been done.

Two parties were sent off this evening under Mr. Krabbe and Mr. Court, the

former to Cape Bowden, the latter to Cape Hurd.

On the 8th a wider crack was opening out and closing at the mouth of the bay; but the main body of the ice appears to be driving westward, the spring tides evidently affecting it, showing very apparent in shore. The barometer, too, higher to-day than it has been for some time previous, so that the prospect seems to brighten.

Heavy nips now began to show at the mouth of the bay, caused by the effect of tides, &c. Early on the morning of the 10th it had eased off very much, so that there was no getting out without a boat to the usual places were the shooting had been carried on; the game list, however, made a pretty fair show, Game account although nothing to speak of among so many. Dovekies were the principal supply, amounting in round numbers from the first one shot on the 13th of July

July 1854.

24th.

31st

August 1854.

7th.

August 1854.

to the last on the 10th of August, by the regular employed sportsmen, 1,810. The other game were chiefly got at a distance from the ship, and by the parties sent away. With the exception of the three bears and four seals, they consisted of three hares, three brent geese, three pintail ducks, two eider ducks, and a red-throated diver.

Thinking that we might make more progress with our sawing from the floe edge towards the ship, the saws were moved out there, but, after working all day with really but little effect in such heavy ice, the triangles were brought in again, and the sawing resumed directly ahead of the ship, to work out.

11th. News from " Assiszance " Early on Friday morning a man arrived from Point Innes, dispatched by Mr. Krabbe, now on his return from Cape Bowden, with a letter from Commander Richards of Her Majesty's ship "Assistance." This letter says that they were blown off by the last gale on the 8th, since which they have advanced to about two miles to the southward of Cape Osborn, so we may expect to see them soon as the ice clears out, if a north or N.W. wind does not drive it in on them again from the Queen's Channel. Captain Richards speaks of its being clear in that direction, yet a smart N.W. breeze may soon bring it down, and possibly drive them on shore.

An answer from Captain Sir E. Belcher was sent off to Captain Richards in the afternoon by Lieutenant Chency, who returned again the next day. Mr. Krabbe, from Cape Bowden, also reached the ship. Mr. Cheyne reports that the ice in Wellington Channel was all on the move, and that apparently to the

northward of Cape Bowden the water is open.

On the 12th the weather was fine, with a light northerly wind, which towards noon increased and drew to the N.W. Much open water was seen outside,

the main body of ice driving eastward.

On Sunday, after divisions and church service, we resumed our work of sawing, and one triangle was at work to cut in from the outer edge of the ice. Finally, on the 16th, all were removed there, more especially as we had come completely to a block with that cut about the ship. At first the sawing got on but slowly, so heavy was the ice, some pieces at least 14 feet in thickness; however, by Sunday evening the 20th we had opened out a free passage from the ship to the floe edge. Powder had been to us of great assistance, and most fortunately, with what we had got from the "Phœnix," when out last year, we had a sufficiency. The whole length of our canal, as cut by saws, was 3,800 feet, breadth 45.

Barrow Straits well epen.

20th.

Canal open.

Outside, now, in Barrow Straits, there was showing a good open sea, in fact had been so since the 17th, after the clearing away of a heavy floe piece which had come from the westward, and hung at Cape Riley. It was apparently the cause of stoppage to a quantity which had accumulated on its western edge.

Commence hauling

Scizing the opportunity now, while the canal was open, of getting to the floe edge, I commenced to haul the ship out, and had got about half way when a large crack opened out in the ice between us and Beechey Island, which caused the outer pieces to surge, and close the canal at the southern part, and stopped us; fortunately the wind was but light, and continued so; when next morning, with the saws and a little powder, we cleared the obstruction, and got the ship once more in open water at the floe edge.

At the flow of the 21st.

On the morning of the 17th, Mr. Court, the acting master of the late "Investigator," returned from Cape Hurd, where he had been sent in the early part of the month by the senior officer's orders, to await the arrival of any vessel from England; but as none had made her appearance, and his provisions getting short, he returned, reporting that the ice had only just broken away in the vicinity of Cape Hurd. Mr. Court took a boat with him when he left the ship, but in consequence of the ice he was obliged to leave her about Cape Ricketts, and perform the rest of the service he was despatched on foot, having taken no sledge. He had had rather a difficult job of it, both himself and men being obliged to carry everything. They had, however, reached about ten miles east of Cape Hurd, where they had found (from Mr. Court's description) the remains of the dead tree I had found and left there on my return from Maxwell Bay in September 1852.

We had again completed our provisioning, but to a larger amount, having of late been able to employ the boats in the service. Coals too had been brought up from Cape Riley in the same way, and deposited close by the house, in the event of any parties arriving from Captain Collinson's ship, and no

one being there to receive them; for it was the general surmise that we should

soon make a move for England.

On the morning of the 22d Sir E. Belcher left Beechey Island with his boat Senior officers leave for his ship in Wellington Channel, taking with him Commander M'Clintock, for Wellington Chan-Dr. Lyall (surgeon), Mr. Court (acting master), and Mr. Scott (assistant surgeon), the three latter officers being volunteers to remain out should he, Sir Edward decide on leaving any poorle with the china interval. Sir Edward, decide on leaving any people with the ships, instead of abandoning

August 1834.

The stowage of the house was now in completion, and every thing placed therein likely to injure by remaining outside. A few articles necessary for parties arriving were also landed from the ship, and every preparation made for a sudden move, which it was impossible to calculate on as to time when it might take place. The ice at the floe edge of the bay was broken up and very rotten, streaming off in large pieces, and apparently only requiring a strong N.W. wind with a good tide to send all the ice out. Union Bay had cleared out on the 24th, with the exception of a very small quantity in the bight on its northern part; but as far as could be seen and learnt from the reports from Point Innes, the ice was not so clear in Wellington Channel as we had been led to suppose. The southern extent of it was seen stretching from the land a considerable way south of Cape Bowden across to the western shores. This gives no hope of the two ships "Assistance" and "Pioneer" getting down this tide; perhaps not this season. But the first springs in September (6th) may possibly do something towards their release.

On the 23d the rudder was once more shipped, and fortunate, too, for on the Put to see. afternoon of the 25th such a fresh breeze was blowing from S.W., making so much sea at the floc edge, thereby breaking up the ice, and making our position very precarious, that I slipped and stood out to sea, arst recalling the parties from the house and stationed on the summit of the island to watch for ships

coming either way.

All night we kept standing off and on between Cape Riley and Beechey Return to floe, 26th. Island, and the next morning, the 26th, the wind moderating, and hauling to the NW., I stood in, and at 5h. 35m. again made fast to the floe edge. ship had not been long secured when a boat was seen coming from the Wellington Channel, round the S.W. point of Beechey Island, which we soon saw to be Sir E. Belcher's gig. She pulled into the canal, when at seven the senior landed at the house, and on communicating with him soon after, he informed Assistance and Pionecr me that he had abandoned the ships; the crews were now on their way abandoned. down: that I was to receive them all on board for passage to England, and to Preparations to be made for their crews. repare accommodation for him.

All was now bustle and activity, to make the necessary arrangement; not that we were unprepared for such an event, but still there were hopes that it would not occur. All hope had been given up of any arrivals from home, so late as the season was; but still, from appearances, and the rapidity with which the ice had cleared out, there was good reason to think that the season was not only good, but likely to continue long open and clear; more yet, volunteers too, both of officers and men, I've no doubt might have been had to remain with the two vessels.

At 11.30 A.M. Sir E. Belcher came on board. All the boats were hoisted up, and at ten minutes after noon of the 26th we made sail from the floe edge, standing off and on, waiting for the arrival of the boats from the deserted ships, Leave the flow edge. now hourly expected, then to sail for England.

It was a most joyful announcement, although tinged with a certain gloom at leaving so many gallant ships behind us. However, we were not the judges of the propriety, and only had to obey. With so many people on board, 263, all told, we were rather crowded; but, thank God, it cannot last long, and such inconvenience all can readily put up with, when the prospect so soon of dear home is before us.

The weather was rather hazy, with a light westerly wind, and we were most anxiously watching the S.W. point of the island, for the arrivals, to make sail; when at 1 P.M. two came alongside, with Commander Richards. We were at the time standing off to the southward, when in a lift of the haze a steamer was seen coming round Point Riley. This was indeed as joyful as it was unlooked Sail in sight. for, at so late a period, for all idea had been given up some time ago of anything of the sort occurring. However, we were all most agreeably disappointed, and

Angust 1854.

Arrival of Captain in_lefield an I Commander Jenkins. every eye and glass was turned in the direction of the welcome arrival. The ship was immediately hove to, a boat sent away, and as the steamer closed perceived that she had another ship in tow. Very shortly their numbers were flying, and we learnt that it was our old friend the "Phœnix," accompanied by the "Talbot," Commander Jenkins.

They were soon close up, and Captain Inglefield, in command of the former, was a welcome visitor again on our quarter deck. The first salutation almost was:—War with Russia; England and France united. We also learnt that the "Talbot," Commander Jenkins, was loaded with stores; and that no accounts of Captain Collinson had been received in England. These and other circumstances rendered our return to the floe edge necessary; and the steamer taking us in tow, it was reached at 4 o'clock, and we all made fast eastward of the entrance of the canal. Preparations were immediately commenced for filling up the house with provisions, stores &c.; landing boats; in fact every thing likely to be wanted by Captain Collinson, should he arrive, either with or without his ship.

All the crews of the "Assistance" and "Pioneer" had now arrived, and were housed on board the "North Star," completely crowding our decks; when Sir E. Belcher gave orders that the greater portion of his own ship's company and the "Resolute's" were to be discharged into the "Phænix" and "Talbot," the "North Star" retaining the remainder, besides our own crew of 41, consisting of the "Investigator's" and invalids from each, in all numbering 124, which gave us elbow room; and the sooner to get all arrangements completed

we kept at work all night.

At 1h. 30m. on the afternoon of the 27th every preparation was completed, the last of which was that of paying to poor Bellot's memory, the gallant Frenchman, that tribute of respect his many sterling qualities deserved. Mr. Barrow had sent out a marble tablet to be creeted to his memory, which was accordingly done, and a military salute fired over the spot, after which all embarked, cast off from the floc, the steamer taking us in tow, and proceeded out of Barrow Straits.

The wind was light and variable between N.N.E. and S. by E., settling late in the afternoon to E. by N., so that we got on slowly; however, it was in the

right direction and decidedly from no pleasant region.

Throughout Monday the wind was light from south and E.N.E., the "Phœnix" towing both ships at an average rate of about 3 knots. The weather was fine, which, together with a good open sea, we had no reason to think that we should not have a favourable passage home. We passed close along the land, getting a good view of the high mural cliffs, and several inlets, showing as possessing good shelter and snug winter quarters. Sail could be occasionally made as the wind veered.

On the morning of the 29th we got into the loose pack, apparently extending across Lancaster Sound from Cape Warrender and into Croker Bay. The idea, therefore, of going into Dundas Harbour, which I believe was contemplated, was abandoned, and we stood across for the southern shores of Lancaster Sound. Sail could be made occasionally, but nearly the whole forenoon we were towed amongst loose ice on a very devious course. In the afternoon we got the sea pretty clear, with long leads to the S.E., and standing on for Admiralty Inlet. At 4h.45m. came to in 5½ fins., between the main land and Inner Wollaston Island, and a short mile from the former. The boats were got out immediately, and sent to the place where Mr. Saunders, in command of the "North Star" when out before made, made the depôt, to bring off any coal still remaining. The provisions had been broken open by some persons unknown, and the little remaining was strewed about, quite unfit for any use. Both the "Phænix" and "Talbot" required water. They were therefore completing it, whilst our boats were taking the coals to the former. By midnight all was finished, the boats hoisted in, and the ships ready for sea again, but no move was made by the senior officer.

Throughout the day the wind had been S.E. and eastwardly, moderate the greater part of the time, but in the evening it was light with the barometer falling.

On the morning of the 30th the wind was fresh from S.W. (6), which placed us on a lee shore, with not more than 4½ fms. under our stern. The barometer was still falling, and having completed what we had come for, the signal to weigh was most anxiously looked for; none, however, was made, nor any

27.4a Publist to memory of Licent Bellon

Leave the floe edge. Perchey Islan L

Anchor, Wollaston

50th.

indication shown of a move in the steamer. At 4 h. 30 m. the 1st reef of the topsails were taken in, top-gallant yards sent down, and we veered to 25 fms. on the small bower. At 6h. 30m. the wind increasing, we veered to 40 fms., and Gale. shortly after dropped the best bower under foot. The "Talbot" was astern of us, and close to, with two anchors down, and the "Phœnix" on our starboard quarter. At 8h.30 m. the top-gallant masts were housed, wind veering from south to S.S.W., and blowing in heavy squalls. At 11h. the small bower cable parted, Cable parts. and the ship began to drive fast, the best bower cable was veered out, but the anchor did not appear to hold, as if dragging over a rocky bottom; at length she brought up with only 31 fms. under the stern. The sheet anchor was Critical position. immediately cleared, and the remaining cable of the small bower bent, and it was let go. The top-gallant masts were got down on deck.

As we had neither bower or more chain remaining, the stream anchor was got up and bent as a last resource, the "Phœnix" in the meantime had made an attempt to tow us off into deeper water, with a nine-inch hawser she sent us, but she had not the power, and was obliged to anchor again. The warp, however we kept fast, and by springing the ship more to the northward before letting go our sheet anchor we got deeper water, 5 fms. being under the stern. In the afternoon the wind began to lull and haul to the N.W., when the ice

was seen driving in from the straits, yet there was no indication of a move. At 3h. we weighed the sheet anchor, and hove in on the best bower chain. The barometer was rising, but the wind was gradually falling; when at 4h. the towing warp was taken from the "Phœnix." Soon after the signal was made to weigh, but the steamer not succeeding in getting ahead to take us in tow, she was obliged to slip the hawser, consequently we had to heave it all in again. It was a heavy job, for it was perfectly evident that the warp had fouled something on the bottom; when, to the surprise of all, an anchor, flues up, was Recover a lost anchor. sighted, which proved to be the one the "North Star" had lost when here last, in 1850. The chain too was also recovered, which by 9h. we had got in and All towed to sea. secured, were all under, and "Phonix" towing us out to sea.

Thus have we had another narrow escape from destruction. It was indeed by a merciful interposition of the Divine Providence that we escaped; had the anchor not brought up when it did nothing could have saved the ship; and had we fouled the Talbot (she passed very close) she would have gone too. Why

we remained after accomplishing what we came for no one knows.

Our course was along the land, occasionally running amongst loose pack ice 31st, off Pond's Ray. on our way to Ponds Bay, which on the afternoon of the next day we got off. The weather at the time was quite calm, and very fine, the wind having gradually fallen from a moderate N.W. wind as the day drew on.

Here the steamer cast us off, while she went into the anchorage, taking Mr. Mertsching, the interpreter, for the purpose of communicating with any natives they might see. About 10 P.M. she rejoined us again, and I learnt that Temperature for the no Esquimaux were to be found, nor anything worthy of notice. The month.

"Phonix" took us in tow cosin and proceeded for Codhorous T. Max. 50. + . Min. 27. + . "Phonix" took us in tow again, and proceeded for Godhaven or Lievely, Mean 36.98+. Island of Disco.

On the morning of the 1st of September several large bergs were seen. The wind was light from E. by N., but at 6 it veered to N.W. gradually, breezing up until 7h.30m., when we all hove to. A little after noon we filled again, and Lat noon, 72° 47′ N. bore away, steering along the western coast, all under sail. In the evening the Long. 73° 20′ W. wind falling, and from E.N.E., the "Phœnix" took the "Talbot" ' in tow, making a signal to us to carry all sail to enable us to keep up. We now appeared to have got completely in the vicinity of bergs, but little or none of pack ice was seen.

About 6h. on the morning of the 2d we entered a stream of loose ice, and throughout the day were running amongst it, occasionally getting long leads, Enter the pack. Lat. noon, 71° 26′ K. and much water. Our course was rather devious, ranging from S.W. S. S. to Long. 67° 39′ W. S.S.E. (compass), to avoid collision with the larger pieces. The steamer had taken us in tow in the morning, the wind having completely fallen. western land was distinctly in sight all day, but apparently so belted with ice that there is no approaching it. The wind during the day had been light and variable from N.E. to N. by W. (compass), with calm, so that our sails were of little use.

The morning of the 3d of September was fine, with light and variable winds, Lat at noon 70° 54' N. to which sail was made, and shortened, according to circumstance. The ice still Long. 63° 15' W

August 1854.

September 1854.

September 1854.

in loose streams, but in greater quantities than yesterday, until the afternoon, when about 4h. we got into a good open sea, with nothing but large bergs in sight, and passed close to, occasionally. Early this morning a bear was seen swimming about very close to the ship.

Clear of the pack

We now considered that we had fairly got through the pack, and that it was an open season; certainly very different from what we had been led to expect by the "Phœnix," for Captain Inglefield, on his arrival at Beechey Island, gave us to understand that we should find it very difficult, in fact expressed a doubt of getting through Baffin's Bay, also that his ice master, Mr. Manson, had written to him to that effect. We have, notwithstanding such opinions, found it the contrary; easy of navigation. It is true that we had steam to aid us, but without it the only difference would have been that we should not have got through so fast, and have had a little more work.

Sight Greenland

On the morning of the 4th the wind was from S.W. blowing rather fresh, and obliging us to furl all our square sails. At 5 30 A.M. the land of Greenland was seen, and we were in the east water, with nothing more to fear from pack ice; bergs, though, were numerous about; but those I trust we shall avoid,

although the "Phonix," in her close shaving one, very nearly placed us on it.

At 8 30 a.m. the breeze had increased. The "Phonix" cast both ships off, and made signal to proceed to rendezvous (Lievely). All therefore made

sail, and hauled close to the wind.

The steamer soon distanced us, and in the evening we lost sight of her. "Talbot" at 8 P.M. was to the westward, about three miles distant, standing down the coast, with apparently a light wind, whereas we had but little, close in shore, about two miles from Blackhook on a N. by E. & E. bearing (compass). Shortly after 5h. the next morning the "Talbot" was lost sight of; and it was not until Sunday morning, the 10th, that we anchored in the outer anchorage of Lievely.

Both the "Phonix" and "Talbot" had arrived, the latter on the evening of Friday the 8th, having had light winds since the evening after the "Phonix" left, but from being further off the land than we were she did not feel the effect

of tide or current, which we had to contend with.

Rock off Lievely.

Anchome

Off Lievely we saw very distinctly the rock laid down in the chart, bearing S. 42° W. 8 or 9 miles from the beacon. It broke very heavily at the time, with only a light wind (eastwardly). It shows very indistinctly on the chart; in fact nearly covered up with the writing. Mr. Newton, the ice mate, late of "Investigator" and an old whaler, said he never knew there was such a rock there. We passed inside of it, within half a mile, and saw the break a long way off, appearing not unlike a whale spouting.

I had anchored in the outer part of the harbour or roads, from the inability of turning the ship in against the strong breeze and tide against us, coming to with the anchor we had picked up on the 30th of August in 7 fathoms, and only bringing up when we had veered to 72 fathoms, then getting no less than 41

fathoms under the stern.

When I got on board the "Phænix" I found the "Talbot" close lashed alongside, and had been supplying the steamer with coals, &c. She was com-

plete, and they would proceed to sea to-morrow.

Not considering the position I had anchored in a good one, I mentioned to Sir E. Belcher my intention of going out to sea, if the wind still continued so fresh, and stand off and on until they joined me; to which he assented, when I returned on board, and made all preparation for slipping.

Captain M'Clure now left us, and joined the "Phœnix," taking his steward

with him.

In the afternoon the wind fell light, and came in from the westward, but towards 4 h. it suddenly flew round to the eastward, and blew again n strong puffs Weigh, and put to sea. out of the harbour. I decided directly on going to sea; the anchor was therefore weighed, and we ran out, standing off and on during the night, waiting for our

On getting the anchor, we found one of the flues completely broken off, so perhaps it was fortunate that we went out to sea.

On the morning of the 11th we ran in, and hove to close off the beacon. At 8 40 A.M. the "Talbot" was seen coming out, followed soon after by the "Phonix;" when all made sail to the southward, with a fine fresh breeze from northward, and by the aid of towing as the wind fell light the next evening we

11th

were off Holsteinberg. None went in, as was expected, but kept on our course to Off Hoisteinberg.

the southward, all under sail only, with a light northerly wind.

On the morning of the 15th we saw the last piece of ice in the shape of large Lastice seen. berg, Cape Farewell bearing about S. 78 E. at least 310 miles distant. Several displays of aurora lately had been witnessed, generally followed by a breeze, especially when flying about in quick and rapid corruscations.

On the 16th a breeze came up from S.E., with evident symptoms of its increasing to a gale, when at a quarter past 10 h. in the forenoon the "Phœnix," who had kept us in tow since 7 o'clock the previous evening, cast off, and all made sail. In the afternoon it was blowing a gale from S.S.E., and the "Phœnix," under steam as well as sail, was out of sight and ahead at 4 o'clock. Lose sight of consorts. The "Talbot" was on our weather beam, but at midnight she was not to be

16th.

seen. The next day, the 17th, the gale was increasing, and from the eastward, with a heavy sea on, and the ship labouring heavily. In the afternoon a sail was seen on the weather beam, which we concluded to be the "Talbot." It was very hazy at the time, and she was soon lost sight of again. Later in the afternoon a sail was seen bearing W. by N., but she was also lost sight of. At 5 h. 30 m. another was seen on our lee quarter. Whether this last seen was the "Phœnix" it was impossible to say, for the gale was too heavy to attempt communicating in any way. At 8 h. we hauled up to S. by E.

Gale still heavy, and wind drawing more northwardly, the next day, but nothing in sight. The sea was very heavy. From N.E. In the evening, near about 8 h. the wind suddenly fell light, and dark and heavy clouds hanging to the S. W. looked like a shift of wind from that quarter. It did not, however, but breezed up again, and drew gradually round by north to westward, with still the heavy N.E. sea on, causing the ship to roll heavily, and strain very much. In fact all the first part of our passage since parting from the "Phœnix" was a continuation of gales and strong breezes from all quarters, following each other in quick succession, until noon of the 25th, when it fell at S.S.W., gradually hauling to S.E. and east, when our progress became very slow. On the noon of the 2d a light breeze sprung up from south, backed to west and N.W., gradually increased, and we made the land 55 minutes after noon of the 4th. It was the Make the land, 14th.

18th.

Lizard, bearing N. \(\frac{1}{2} \) E. 5 or 6 leagues distant.

W. J. S. Pullen, Commander, H. M. Ship "North Star."

Extract from Orders dated 26th July 1853.

I give you great credit for your exertions for the great, and, as I may say, as an engineer, peculiar tact, you have displayed throughout the trying service you have gone through, during the stranding of your vessel, and the means adopted for her recovery; and I would wish that this should form a distinct letter, classed under its separate heads, in order that their Lordships and the profession may understand the sagacity which an ice life, in another region truly, has enabled you to bring successfully into play on the late occasion.

I have but barely time to conclude, wishing you a safe and pleasant journey to your ship, and if I should, from casualty, not be able to reach or communicate with you before you depart, a safe voyage, and the approbation of their Lord-

ships.

Given on board H. M. Ship "Assistance," in Wellington Channel, this 26th July 1853.

Commander Pullen, H. M. Ship "North Star." EDWARD BELCHER, Captain, Commanding Arctic Expedition.

Journal, in Two Parts.

First Part.—Letter, and stranding of ship. Second Part.—Getting off, and recovery of anchor. No. 1.—Separate Report of the Stranding and Recovery of Her Majesty's Ship "North Star."

Her Majesty's Discovery Ship "North Star," Beechey Island, 26th August 1853.

Beechey Island, 26th August 1853.

1. In compliance with the desire expressed in a passage of your orders to me, and which I received off Cape Majendie (head of Wellington Channel, Arctic Seas), I hastened to lay before you a separate account of the stranding and every means used for extricating the ship under my command from the position in which she was unfortunately thrown by circumstances over which no human power had any control, also how she was kept in an upright position, without shores, and in safety, throughout a long and dreary period of nine months.

2. Imperfect as such a narrative may be, not pretending to any facility with the pen, yet I trust it will be understood, and fully show others who may possibly find themselves in a like position, that, however apparently helpless it may appear, or small your means, there will generally be found a way of getting out of it. Ours, I will venture to say, has been one unparalleled in Arctic

regions.

3. For the commendations you have been pleased to bestow on me I feel grateful; but I cannot forget to state that my executive officers have been equally sharers in the difficult task, particularly Mr. Pullen, the master, and Mr. Shellabear, the second master; the former an officer of some standing, and the latter having had experience amongst ice before. And, in conclusion, I shall not now, or hope ever, forget, that had not a merciful God stretched forth His hand at the proper time and continued His help throughout no earthly power could have averted our entire wreck.

I have, &c., W. J. S. Pullen, Commander.

To Captain Sir Edward Belcher, C.B., Her Majesty's Ship "Assistance," Commanding Arctic Squadron.

NARRATIVE OF THE STRANDING AND RECOVERY OF HER MAJESTY'S SHIP "NORTH STAR" IN EREBUS AND TERROR BAY, BEECHEY ISLAND, ARCTIC REGIONS. Winter of 1852 and 1853.

Anchorage. Weather. Movements of the ice.

The "North Star," in September 1852, was lying in Erebus and Terror Bay, watching most anxiously for the final closing of what had evidently been a very open season, and when the ice would set sufficiently fast and firm to enable us to cut in a short distance, to take up our final berth, and house over.

to cut in a short distance, to take up our final berth, and house over.

The ship was lying in 7 fms. of water, on a bottom with a slight coat of gravel over a stiff mud or marl, riding by the small bower anchor, sixty fathoms of chain out, and about a quarter of a mile from the shore, well within the line between the southern part of the cliffs of Beechey Island and Cape Riley.

For the last week in September much old broken ice had driven into the bay, and pretty frequently throughout the month the sheltered parts had frozen over, but the slightest breeze would soon break it up, and we could go about with the boats. Noon of the 27th, much heavy ice was seen driving to the westward outside, but the bay at times was pretty clear. In the evening, the wind springing up from E.S.E., large quantities passed in, striking the ship heavily as it came in contact.

Heavy gale. Ship drives on the ground.

Early on the morning of the 28th of September the wind veered to S.E., blew fresh occasionally, and the ice was increasing, not in quantity but in weight, driving fast into the bay, and lining the whole northern shores as well as the eastern shores of Beechey Island. However, at 3 A.M. it was still, and out to seaward was a complete mass of heavy old floe pieces heaped together in chaotic confusion. All was still until six in the evening, when, on the wind breezing up from S.E. by E., the ice was again in motion, and piling up around

us in large masses. In this way did it continue until 8 r.m., when the wind fell, and I was in hopes that no more movements would take place, particularly as the barometer showed no indication of change in weather; the aneroid is the one I speak of; a most valuable and sensitive instrument; it has been rising since midnight of the 27th; the weather, too, was beautifully clear, with not a cloud in the heavens. At 10h. the ice was pretty thick in the bay, all heavy floe pieces, when at 10h. 30m. a gale came on from S.E., up to 8 in a moment, and once more a movement commenced, although I had reason to think that the bay was completely full. The ice now passed us rapidly, and it was impossible to avoid collision; still the ship rode well, and there appeared no very great strain on the cable. At 10h. 45m. there came on such a quick succession of heavy squalls that began to feel apprehensive for our safety, for with the weight of ice now pressing on the ship, together with the gale, the cable stretched out like an "iron bar," all lighter ice running up on it, and parting, whilst the heavier stuff closed in about the bows, adding so greatly to the strain that I fully expected to see it part. Veering I felt to be out of the question, as it would give the ice such additional impetus that we could not possibly cheek up again. To let go another anchor equally useless, for it would never reach the bottom; and as I considered both ground tackle and holding good, with the strain steady, though heavy, our best chance was to hold fast, for the ice apparently being so close packed throughout the whole bay, it might possibly receive some check. At 10h. 50m. there was an increase in the wind, and so much strain that I determined on trying the other anchor; the best bower was therefore let go; but, as I anticipated, it lay alongside, and ranging aft towards the gangway, but no impression made, as far as going through on the ice. We could do nothing more. The yards had been long braced to the wind, and topgallant masts on deck. All that was now remaining was the quarter deck housing, with a clear passage right through; so it could hold but little wind. Our situation was indeed a helpless one, and the ship trembled under the pressure. I felt it could not last long; the chain must cither part or the anchor drag, and the vessel be driven in, and perhaps crushed among the heavy stuff, for the ice passing by us appeared of enormous size, magnified doubtless by the glare of light from a brilliant moon in a cloudless sky. There was no occasion to turn the hands up, for all were on deck, and saw no effort could prevent whatever fate awaited us. We had an enemy to contend with that no human power could check, and I am happy to say that all were calm and steady. At 11h. the ship began to drive; the water, from 7 fms. in which she was lying, was soon shoaled to 41 fms., with still heavy pressure (yet I thought the ice not moving so rapidly). At 11h. 20m. she took the ground astern, when her head was immediately forced round to the N.E. as if she had been on a pivot under her heel, and nearly over on her beam ends, wrenching the rudder, which was choked, into splinters, about the sheave hole, broadside to, and nearly on top of a shoal patch, just about 1,400 feet from where the anchor was let go. This brought the wind on the beam, and the ice still running I fully expected to see it either coming up over the side or through the ship's bottom. The gale, too, was now 9 in strength, snowing hard, with a dark and stormy looking sky. Barometer still steady.

At 11h. 50m. it was about high water, very nearly, too, the highest springs, and as it slacked off the ice must have eased, for the ship began gradually to rise, so that at midnight she was nearly on an even keel. The well was instantly sounded, and found all right. The ice quartermasters sounded round the ship whilst the men hove up the best bower, still on the ice, and a taut strain on the small bower, well out, and broad on the beam, or southward. The soundings were as follows, viz.: 13 ft. 6 in. on starboard bow, 14 ft. on starboard gangway, and 13 ft. 3 in. on starboard quarter, 11 ft. only on port bow, 12 ft. on gangway, and

same on the quarter.

Preparation in the event of having to desert the Ship.

After the anchors were secured, a quantity of provisions, &c. were got on deck, and placed all ready for handing into the boats, although the chances were much against many, if not all, getting to the shore, in the state the ice was, and the dark and heavy weather evincing evident signs that the gale was not over yet. As the tide fell the ship went over on her port broadside to a heel of 25½ degrees at low water. Life lines were therefore got up, and deck battened, to

carry on the necessary duties, for bad as the prospect was I still hoped we might yet get off, as we had so often experienced the effect of the wind upon the ice; yet it had never been so heavy as what was in now. All, I think, trusted to this; but our small crew (41) was principally against us; yet the men knowing this full well, and that it could not be possibly effected before next springs, worked on cheerfully in the new and very novel kind of labour.

Clearing holds, &c. Preparations. Effects of tide on ice.

September 29th, 1852.

All were now busy clearing holds, and getting provision on decks, for landing when we can see clearly the way before us; for there was so much snow falling in the long continued squalls that it was not until 9 o'clock, in a lull, that an attempt could be made. One thing favourable was, the ice being stationary, and we were a little more than a thousand feet from the shore. A party which was sent to explore returned with such discouraging reports of the road being so hummocky, and the number of large and wide fissures, partially filled up with sludge and snow, deceiving some to their cost, that, considering it too dangerous to risk either accident or loss, I deferred it to a more fitting time. On sounding round the ship again at the high water, and finding the deepest ahead, with enough within a dozen feet of the stem to float her, preparations were begun for heaving-off. At 11 h. the weather cleared a little, and there was seen lying in the entrance of the bay a large berg, besides several small ones, which I doubt not greatly aided in pressing the ice in. The chain pumps had been rigged, and tried directly the ship righted again; but happily she made no water yet. The main deck ports were all barred in and caulked, with everything well secured for any contingency. At 1.15 p.m. it was high water, and, sounding round the ship, we got different depths from what we obtained last night, caused most probably by the ice. Now we got 13 feet on starboard bow, and 12 feet 6 inches on port. The ice being loose and sludgey about the bows, a strain was hove on the small bower cable, but it had no effect whatever on the ship, the anchor coming home as she fell with the tide. At 2 h. the ice in the bay, about a quarter of a mile to the eastward, was seen driving to the southward, forming a narrow lane or pool of open water. This could only be caused by tide coming through the channel between Beechey Island and the main, for the wind was still blowing hard from S.S E. 8. At low water the least depth we got was 6 feet on the port bow. At 10h. the gale was up again to 9, with heavy snow; however, the ice remained stationary, and at midnight the gale fell once more.

Gale breaks. Able to land stores, &c. Purchases rove. Examination of state of ice in bay.

The gale broke very early on the morning of the 30th, and as the tides were now taking off I could do nothing towards moving the ship more than heave Finding the fissures in the ice were now taut on the small bower anchor somewhat filled in and frozen hard, and after bridging many places with planks, we commenced landing stores, &c. We were constantly employed with dogs and men about this service until the afternoon of the 8th, with the exception of the intervening Sunday, and a day that it blew so hard from the southward and eastward, with thick falling snow, that we could not see our road. However, we had managed to get altogether 35 tons out of the ship and on shore. This I considered sufficient to lighten the vessel, and as there was a probability yet of being driven out to sea I would not get any more out. The purchases were all ready and rove by the 11th; the first was the stream chain and cable. anchor was carried out and buried in the ice, therefore soon frozen in, at about twice the ship's length to the N.E. by E. (true). The cable was brought into the small bower hawse-hole, and to the windlass, with the double purchase on. The remainder of the chain was passed round the ship for a necklace, and to it, Ten feet within where the at the stem, a 16-inch double block was seized. stream anchor was buried a large toggle was placed in the ice with a chain strop round it, to which was attached two 17-inch single blocks, and one of our own top blocks. A 4-inch hawser (whale line) was rove, the standing part fast to the necklace, and the fall led in through the port hawse-hole, thence aft to the capstan. These blocks originally belonged to the "M'Lellan" whaler. We little thought, when we took them, that we should so soon have to use them. The lower yards and topmasts were housed.

I felt very anxious to get over the ice, and examine into its state, and perhaps be better able to form an opinion on the position we were in, and the chances of getting off this winter. This I could not effect until the 30th of September, and then only by a view from the shore, for the ice was in so many places separated by wide fissures, and wind occasionally blowing in heavy gusts, that it was hardly possible otherwise. I got on shore abreast of the ship, and walked along the eastern shores of Beechey Island to the northern part of the bay, and, although I could not see much of its outer boundary, had a good view well across to the eastern shores, and saw quite sufficient to convince me that, however bad our present position was, it might have been worse. The bay, with the exception of that one spot of open water left clear by the ice driving out yesterday, now about a mile in length, and certainly not more than 300 feet in breadth, is covered over with old broken-up heavy masses, and forced up into hummocks from 10 to 12 feet in height, with occasionally single berg-like pieces at least 20 feet above the surface. I felt most thankful for having been so close inshore before driving; for I am confident, had we been only half a cable further to the eastward, we should have had this heavy ice to contend with, driven sooner, and now in all probability lying a helpless wreck amongst it. It would have been impossible to have resisted its pressure, and it would have either gone over or through us, after bringing up at the head of the bay, whose whole northern shores exhibit ice lying heap upon heap in inextricable confusion. Close along the eastern shores of Beechey Island, in the bend formed by the long, low, and narrow point, is a good extent of smooth floe, where we might possibly have laid snug; but the difficulty would then have been in getting out again, against which I hadbeen so cautioned. Again, riding there with the strong cast and N.E. winds, which we have had very frequently, we could not possibly veer without tailing on the ground. Proceeding on towards Union Bay, found, when I got sight of it, that it was completely clear of ice. It was only a few days ago that I was walking on it. On the 5th of October I had another examination, and from the summit of Beechey Island, from its N.W. part. I saw Wellington Channel closed, excepting a few short lanes of water here and there. The ice was very hummocky. A thick coating of new made ice covered Union Bay inside a line from Cape Spencer to a short distance west of the "Resolute's" cairn on Beechey Island. From the southern part of the island I got a good view of Barrow Straits, exhibiting a great portion of open water yet, but large quantities of heavy sailing ice. A continuation of the wind, then blowing N.W., although light would seep make a clear see a semawhat stronger would drive the ice and light, would soon make a clear sea; somewhat stronger would drive the ice out out of Erebus and Terror Bay; indeed, we expected something of that sort before a final close of the season, and prepared for it by lying out warps, &c.

The lane of open water to the eastward of the ship, which opened out some few days ago, extended like a river quite to the edge of the ice, and joined that in the straits.

Some of the floe pieces about the ship were very heavy; one on the port quarter, close to, 15 feet in thickness; another, a little more distant, 20. The one on the port quarter may possibly have prevented her driving further on the shoal; for at low water, when she falls over, she lays almost touching it. At at a later period, 12th October, I was again walking on the ice, and this time out towards the strait. The long line of open water was now frozen over, showing a solid smooth floe. On either side of it the ice was piled in heavy hummocks. From abreast the point of coast within Northumberland House, from one half to a cable's length off the beach, was an accumulation of heavy berg pieces and hummocks, formed by the piling of crushed ice, 20 to 50 feet above the surface level. It would have been certain destruction to anything amongst it; tremendous indeed must have been the pressure, and all along the whole southern and western shores of the island was the like endless confusion. Now, supposing we had been lying further out, and driven in amongst it, nothing could have saved us. No boats could have got over such stuff in such weather as on the night of the gale, or at any other time.

First heave on the purchases. Sawing and parbuckling.

The first heave we got on the purchases was at noon on the 13th October. The tides had been gradually getting up, every preparation was made, and we were looking anxiously for the highest, which we found generally to be on the afternoon of the second day after the full and change of moon; but winds influence them greatly, north or north-west increasing them. On the 13th at noon it was high water, the greatest depth being 13 feet. The purchases were then only hove to a taut strain, and we continue blowing the ice up and clearing it away from about the bows; but from the lowness of the temperature, ranging for the last few days between 6.— and 7.+, the process was very slow, for so much sludge remaining added greatly to the speedy formation of the young ice. However, if we could only move the ship three or four feet ahead with the first efforts, I should consider our getting off certain before the winter finally set in; and by the end of this month, October, if not able, we must give it up for the season.

On the morning of the 14th, at twenty minutes after midnight, the tide was higher than we have yet had it; so, all being ready, purchases manned, and charges placed (4 lb.), we have taut, then blew up, so completely shattering and loosening the ice about the bows, through which we might have hove the ship at least eight feet on end, but unfortunately there was not sufficient water. The tide soon beginning to fall, it was given up at once. On the afternoon of the same day there was a higher tide, which we had expected and prepared for, were ready, and made every effort, but it was equally fruitless; we could not move the ship, notwithstanding the depth of water was greater than at any previous time. There was 14 feet 8 inches on each bow, 13 feet 8 inches on starboard gangway, 13 feet 2 inches on port gangway, and 13 feet 10 inches by stern-post. The least water was therefore amidships. The tides were now taking off, and finding, from the low temperature, so much difficulty in keeping any space open that we cleared, I feared very much that we should not get off until the spring of next year; but as I could not think of giving up as long as we could work on the ice, I determined on trying what we could do with the saws and parbuckles, in an attempt to clear out a dock. Although I knew it would freeze over again, yet we might get clear of this heavy floe lying directly in our way, measuring from seven to eight feet in thickness, when we could more easily break out the young ice, and open the water when the next high tides drew on, which would be on the 29th. Should our efforts be then ineffectual, we must give it up for the season.

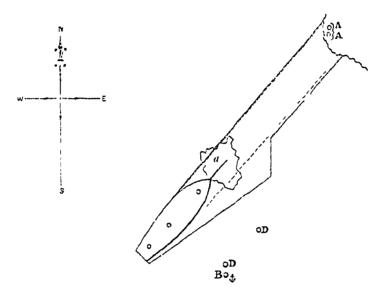
We commenced on the morning of the 14th, with the saws, close under the bows; and on the same evening had only cut and parbuckled out a space of twelve feet by ten, when we came close on the heavy stuff, consequently progress became slower. We began on the piece before mentioned directly in the line of dock, old and solid stuff, from thirty by forty feet over, and seven to eight feet in thickness, which, grounding at low water, our saws would make but little impression on it. Finding this to be the case, and the ice outside still in the same line, much thinner, the triangles were removed; but, notwithstanding more progress was made, with the thermometer at so low a temperature, the water froze nearly as fast as it was opened, greatly accelerated by the sludge and small stuff, which could never be effectually cleared out, really occupying more time than the actual sawing, and the work of the previous day had to be gone over again frequently before we could commence where we had left off. This was by no means encouraging; and however reluctant I might be to give up entirely, the time was not far distant when there would be no choice. Doubts too were intruding of whether our strength was sufficient, for a crew of 41 (including officers) is indeed a small complement for so heavy a ship (500 tons) at the best of times in these regions, but being placed in such a position the want of strength was sadly felt; and I feel confident that three times the number would have found it a hard job, constantly at it too, to clear a dock out, and keep it open to heave into by the next tides (29th).

At all events, I determined on making one more effort, by placing the whole of our strength in another part, where, could we clear the ice out, the probability of moving the ship was greatly in our favour. This once effected, however small, we might so shatter the ice with four-pound charges that

heaving through it to a sufficient depth of water to float in might be

accomplished.

This new place was on the starboard side of the ship, where the ice was of more uniform thickness, although heavy; but from the very circumstance of its being open and broken close to, caused by the vessel's rising and falling with the tide, the work would not be so heavy, consequently more progress would be made; the small bower anchor was also in a good position. We therefore commenced on the 18th close aft on the starboard side, about ten feet from the ship's quarter, cutting in a line so as to open a space for her to pass on the starboard or south side of the large floc piece; then, by keeping a little to port (to clear another floe piece), and once and a half more her length in the original line of dock, or to the N.E., the desired place would be gained, making the whole distance to be accomplished three times the length of the ship. (See diagram.)



The dotted line, first dock. a, heavy floe piece. The dark line, the second cuts, only partially accomplished, to C. AA., purchase blocks and stream anchor. B, position of small bower anchor. DD, toggle in ice with long strops for mast-head tackles.

Although the difference in depth of water in the new cut for about 12 feet broadside off was but slight, still it was the great object to get clear of the heavy floe piece. We therefore set to work with a will, and laboured incessantly until the 29th (the day of the highest tide). And having only got a little before the forechains, with the space we had already opened frozen over solid, and nearly as thick as when we began, with loose and large pieces amongst it that had been forced from under the main ice by tide, was sufficient proof of the inutility of continuing any further attempts for getting the ship afloat this season. I therefore gave up the idea, feeling it more imperative on me to do so as the work in such weather was beginning to tell on the men; their feet frequently getting wet; and there not being sufficient time, from the period of leaving off work to commencing again the next day, to dry their single pair of cloth boots, I ordered the second pair to be issued, particularly as there was work yet before us of no ordinary kind, and requiring every energy to accomplish it.

The saws were laid aside, and our sole attention was directed to this work, viz., an endeavour to keep the ship on an even keel without water under her (the least we have had was four feet), for this constantly rising and falling with the tide, as she has hitherto been doing, would soon make her quite uninhabitable, if not prevented. It had in the first period of our disaster been ameliorated by the heat from the small stoves; but as the season advanced it was getting as bad as ever. The winter housing we had now over complete, working at it with four men at the same time the others were

sawing outside.

Oct. 1852.

Thoughts of how to keep ship on an even keel. Steps taken to accomplish Premature conclusions. Success in the endeavour. Deepest water. The rudder unshipped. Winds and temperature.

To keep the ship on an even keel when the tide left her, shoring naturally recurred to me; but a moment's reflection told me at once that here it would never do, for with the ice rising and falling they would soon be displaced, and down would come the ship, with every probability of never rising again. then came to my recollection the scores of times when employed as an assistant under Captain now Admiral Owen in the survey of the Bay of Fundy I had when in command of one of the tenders, laid high and dry alongside of wharves, &c., in dock, without doing more than give a heel in; and the idea struck me, that could such a thing be got here it would answer our purpose well, and keep the ship in an upright position quite as effectually as wood and stone. One difference was, and that a material one; we were large, they were small. However I determined on trying it, for to lie with a heavy list for at least eight months in such a season was a most serious thing for contemplation, and the greatest difficulty I felt would be in getting a solid foundation to build on.

To effect this, I first proposed filling the water and all other empty casks we had, and placing them a certain distance, say twenty feet, from the port side of the ship, the side she always fell on; and when the contents froze as well as themselves (by means of poured water) build on the intervening space, until such a mass accumulated that no tides would float it off the ground, and finally increased to such a wall that the ship might lay against it without the fear of her weight breaking it down, even when assisted by strong winds. This work was carried on at the same time as the sawing. Every piece of ice parbuckled out, &c., was broken up, and thrown in on the port side of the ship wherever an open space presented, thereby filling up under the bilge, and so increasing the whole with the accumulated weight that large pieces cracked from the main body, freely admitting water as the tide rose, and overflowing, the rapid freezing soon forming it into a solid and immoveable mass, that not even springs could affect.

For the first tide or two after commencing the weight of the ship crushed all down, but so slowly that I apprehend no damage could have been received: when, being about to place the easks, found we were gaining, having worked to such purpose that on the evening of the second day after commencing this unusual method of keeping a ship on an even keel at low-water she was held up two degrees from the extreme heel of 251 degrees consequently our casks were now not being required.

In another way, too, we appeared to have derived benefit from the piling and filling up the vacant spaces, for the ice had apparently acted as a wedge, and somewhat forced her to starboard, for the soundings on that side were more regular and a trifle deeper. This was indeed good news, especially after our former labours having so failed, and we carried on the work with renewed vigour, finally getting her up to 73 degrees of heel by Saturday the 30th October. This I considered quite sufficient, and took no further steps to lessen it; but a strong breeze coming on the same day gave the wall a good trial. It yielded a little, for she went over to 91 degrees. The piling in consequence was renewed for a time, when the wind, S.E. and S.S.E., again falling, the ship came back to

7至 degrees.

I now looked upon the outside work as completed, the ship safe, and certainly in as snug a position as could possibly be expected, under circumstances; her interior condition, too, was improving. All gear was therefore unrove, masthead tackles, which had been got up in hopes they might help in keeping her up, but were never used with any strain, stowed away, and I was congratulating myself on the completion of a most toilsome job, for this season at any rate, when at low water on the morning of the 8th of November the ship was only heeling 53 degrees. Now, as no piling had been going on outside lately, nor had there been any northerly winds of strength sufficient to influence the ship's position in any way, I could only conclude that it was caused by the rapid formation of the ice on the port side; and having no bank on the starboard side, we might be forced over before we were aware of it, with no helping our-

We therefore set to work again to build a wall of ice on that side (the starboard), which kept us pretty constantly at work until the afternoon of the 3d of December; the only interruptions being caused by the gales, and unshipping the rudder. Even with the wind only blowing moderately, with the thermometer at so low a temperature, it would drive all on board.

The heaviest gale during the latter work commenced on the evening of the 9th November, from S. by E., 7, and increasing to 10, continued for eight and forty hours, accompanied with such heavy gusts that I really apprehended serious consequences. Happily, however, the wall on the port side stood firm, and when the gale moderated we went to work again. This was the second trial of the stability of our work.

On the 12th, close by the stern-post, we got a depth of 13 ft. 10 in., which was the most we had in the fall of the year; just one inch more than she drew when she left Chatham for Deptford to take in provisions. So, even if we could possibly have got open water, I doubt if she would have got off without taking a greater quantity of stores out of her than had already been landed.

During the tides in the middle of November the ice about the stern and rudder worked so much, or at least caused the rudder to work so much, that, notwithstanding the carpenter's representation against cutting it off where sprung or shattered, that I determined to have it done, for it was the only way in which we could unship it; and one morning, finding it had been raised a couple of inches in the gudgeons, preparations were forthwith commenced by clearing away the ice about it. We then cut through the shattered part, and, not without much trouble, got it up on the floe.

It may be asked, why was not the rudder unshipped before? Simply because there was no knowing how soon we might be driven out to sea, when so much ice was driving about the bay. To be driven on shore, as we were, was never for a moment contemplated, when a sufficient depth of water was not to be had. Nevertheless it was tried on the 20th of October, but unsuccessfully; and rather than cut it, from the carpenter's representation I let it remain, but when it began to work so, and if allowed to remain not unlikely cause injury to the stern-post, there was no alternative. It was a heavy job, and took us two days to accomplish.

What could have induced those who built it to place such an immense Wholelength, 29st. 4 in. sheave in it I cannot imagine. If strength was required, which appears to have Head to neck, 10 ft. Diameter of sheave been the consideration, that rendered it nugatory, for it was there that it went it find in the when the ship took the ground. A small hole to take the pennant is all that Thickness of sheave, is required, for it is only wanted to lift the rudder out of the gudgeons; the Weight of sheave head and heel tackles do the rest.

Our work for this year I considered over. It is true it might have been sooner accomplished but for the many interruptions by wind. At those times it was so cold that no one could stand it, which, with the shortness of daylight hours, (having lost the sun entirely on the 11th November,) was not in favour of the speedy accomplishment of such work as fell to the lot of so small a Again, having, for one side, broken up all the hummocks close about us, we had to make a wider circuit for material for building the walls about the ship. However, we had all good reason to thank God that we had so effectually completed it by the 3d December. Thus, by taking advantage of every tide, a complete dock was formed. To me it has been a time of great anxiety, for when she crushed the wall down on the port side so completely I really began to fear for the result of our endeavours. And now, from the many trials the structure has had without failing by strong breezes, the satisfaction is increased; and I hope we may fairly count on having for a spell a freedom from such toil and wearing incertitude.

I shall conclude this first part with the winds and temperature during the

three first months of our lying on the ground in this bay.

The last few days of December the wind has been between E.S.E. and S.S.E., sometimes blowing very fresh, but throughout the whole month from south, and by east to west, pretty fairly distributed. November from south to S.E. has been the prevailing quarter, the strongest from S.S.E. (8.) From N.W. a day and a half only, and but light. October, N.W. winds for the greatest number of days, strength never exceeding 3. The S.S.E. winds was again the 5 M

Dimensions of the

strongest, but not of long duration; S was the force, and lasted only a day and a half. The breeze commenced from S.E. However, I did not consider it a windy month. September I shall conclude, as it was the disastrous month. N.W. winds we had on the greatest number of days, but the strongest S.E. and S.S.E., which drove us on shore. Winds from quarters between west and south we get but rarely What we do get altogether I think are local, influenced by the high lands above us.

The man temperature for

		Sing mum.		Minimum.		Mean.
September was	-	20.8+	-	31.5+	-	11+.
October -	-	13.1_{\pm}	-	29 +	-	9.5 -
November -	-	3.12 -	-	$16\pm$	-	21
December -	-	23.7 -	•	8+	-	36

No. 2.—Introduction to Part Second.

Entering on this second part of the narrative, I cannot omit mentioning the efficient help some of the few men sent from Her Majesty's ship "Resolute" for passage to England rendered in the operations for releasing the ship from her long durance in such an unusual predicament, thereby enabling me to commence my second journey to Cape Beecher earlier than I could have done had I had only the crew to work for her release.

Other circumstances, too, were against the speedy and successful accomplishment of work requiring all the strength and energy of those engaged in it. Many of the men proved unfit for Arctic service, being repeatedly reported by the medical officers unfit for travel or work on the ice, although not on the sick list; consequently the work fell more heavily on the others, and there were only a certain number that performed all the journeying, instead of getting a spell, which it was my desire to ensure them.

Commencing our travelling so early was entirely in consequence of the ship's position, for so much was to be done in preparing for her release that it was requisite to get it over as soon as possible, and with no more hands than were actually necessary. Had I waited for the time to which my attention was directed for beginning that essential duty, our parties would not have got to Cape Beecher, consequently Sir E. Belcher would have been quite in the dark as to the accident until the latter end of July, when I met him by mere chance off Cape Majendie.

A material difference would have been made in the travelling route, which would have obviated the necessity for a second journey, if I had got the document deposited by him (Sir Edward) at Point Hogarth in the fall of 1852, which the first party leaving this ship for Wellington Channel shortly after the "Assistance" did not find, notwithstanding their reported visit to that point.

Canal marked out. Rigging refitted, &c. Heavy ice. Purchases, and their arrangements. Diagram, &c. Commence sawing. Slow progress. Banking partially removed. Ice about the ship. Means for detaching it.

In the beginning of 1853 arrangements were made for an early commencement of the travelling duties, so that we might have all hands to work for the release of the ship when the time arrived that we could fairly commence.

The dock was marked out, and gravelling, &c. began in February; and, as I meant to lead the first party of travellers myself, visit Point Phillips and Cape Beecher, I purposed starting on the 10th of March; but heavy breezes and a low temperature, 46°—prevailing then and for some time after, I did not get away until the 21st.

Orders were left with Mr. Pullen, the master, to proceed as fast as possible with the work in hand, such as finishing Northumberland House, clearing away the heavy piled ice, which would occupy a considerable time; when, on my return, I found all things in as advanced state of preparation as could be

expected. The huge mound that had been forced up under the bows nearly to the bowsprit was for the third time dug down to the solid ice, also the hard packed snow cleared off ahead of the ship, laying the solid ice bare, whereon ashes were spread, but it was a long time before any signs were visible of their making any impression on the hard mass.

A line from the stem of the ship, in a N.E. rather northerly direction, stretched nearly along the centre of what I called the dock, 260 feet in length and 60 in breadth. From its extreme point the canal commenced, turning out sharp south towards Barrow's Strait, in as direct a line over the thinnest ice as we could find clear of hummocks. This canal was gravelled for nearly two miles, the dock part having only the ashes, and on it we should first commence with the saws.

April 1853,

While I had been away the ice appeared to have sunk considerably, or the ship to have been raised, for all above the surface looked immensely high. I was doubtful, too, whether any water was under her bottom, or that all there formerly was a solid body of ice, which I had no means of proving yet, for the floe was set close home on her sides, and I did not like to remove any of the banking, as she had taken one degree of heel of starboard. This list after a while increased, appearing to have the effect of loosening the ice from her bilge in some places on the port side, particularly under the mizen chains, and leaving a large hole. Down through this hole one man went to explore, and on coming up reported that he had been as far forward as the gangway, but found neither ice fast to her bottom nor water underneath.

May 1853.

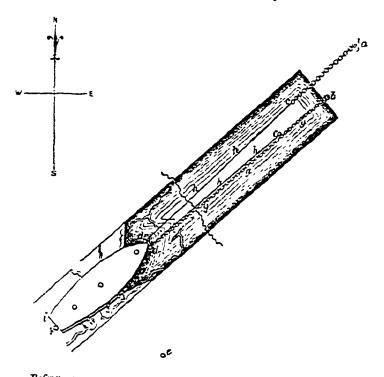
The temperature yet was too low, and weather such that we could not hope to make any impression on the ice, nor keep any water clear that we might open out; other duties were therefore proceeded with, such as refitting rigging, getting lower yards and topmasts up, in the few fine days which offered; after which there came on, and continued so long, such disagreeable weather, that it was most fortunate we had finished that necessary work, at least the most essential part, for on attempting to mend the rattling we were obliged to desist, and could not resume it again until July.

The line of dock for 260 feet was directly ahead of the ship, and the greatest obstruction in it was the heavy floe piece, with which we had so much trouble last year. It now touched the stem, extending the whole breadth of the dock, and as such more along its length, and a ground at all tides. In fact so was the ice are some distance every way beyond that which we had weighted ourselves last fall for retaining the ship in her upright position, and that to starboard lying over where the small bower anchor was, although not on the ground, so heavy that neither the anchor and about 20 fathoms of chain did I ever expect to recover.

The purchases this time were greater than those of last year. In the first place, instead of the chain necklace about the ship, one of the 6-inch whale line hawsers was passed three times round her, and on it rove two 16-inch double blocks. The best bower anchor was buried in the ice at the head of the dock, with just sufficient chain to reach the ship, pass through the hawse-hole, and round the windlass. A little to the left of the best bower, about 60 feet further to the northward of it, the stream anchor was buried, backed with the largest kedge and a long strop, part of stream chain, so to lay a little within the first swivel of the best bower chain. Here, and to this strop, a 15-inch treble block was lashed, and another also at the first shackle of the best bower chain. Two whale lines were now rove, a 5-inch for the starboard, and a 4-inch for the port purchase, standing parts fast to large toggles in the spare hawse-holes, falls led through the working ones, and brought-to to the windlass and capstan.

To further lighten the ship, all the remaining cables were got out, and laid on the ice, together with a quantity of provisions also, and what was of no inconsiderable weight, the spare rudder, put together during the winter, so that altogether I do not think we had much more than 100 tons of dead weight in her.

Scale one inch to a thousand feet.



References.

- a. Stream anchor, backed with a kedge,
 b. Best bower anchor.
 c. c. Outer purchase blocks,
 d. d. Inner purchase blocks,
 e. Small bower anchor (position).
- g. g. g. Best bower chain. h. h. h. Purchases. i. Hole under counter.

- Extreme of the heavy floe piece in the dock.
- Cracks in the ice.
- 1. 2. 3. 4. The last 4 lb. charges (position).
- + First 20 lb. charge.
- Last saw cut.

The shaded part shows the open water before the last charges were fired.

It was not until the 23d that we could commence with the saw, and even then, from deficiency of strength for working both it and parbuckle together, with lowness of temperature glueing the pieces cut so firmly fast again, that our progress was very slow. I therefore discontinued it for a time, and began to dig down the embankment on the starboard side; when on getting as far forward as the main chains and down to the bilge not a drop of water came up as the tide rose, nor did any appear to be under the ship. However, I still went on removing all piling from that side, except sufficient for support on the gangway in the event of no ice being under her, and appearances were the same. On a trial with two poles, thrust down at two different places, and fairly touching the keel, they came up as dry as they went. She also appeared to me as if raised off the ground.

On the 26th, in a large hole that we had dug about the stern post, and which would fill as the tide rose, a smaller one was discovered under the port counter (about five feet from the stern post), through which we could see the gravel. The lead was dropped in, giving a depth of 13 ft. 8 in. at high water; whereas there was only 12 ft. 2 in. at the stern post. Now last year, after the ship was driven on shore, and as long as we could get soundings at this spot, the deepest water was always found at the latter place. I therefore conclude that the ship is resting in a complete cradle of ice, and off the ground abaft; hence the cause of her appearing so high above the surface. By these depths she is raised no less than 18 inches; and that nothing but ice is underneath, so firmly, and close stuck to her bottom, as to prevent water getting along from either aft or forward; and all that we chip off with the ice chisels shows every mark and indentation, as if placed by some one anxious to get the mould of her bottom.

Now to get the water along to the gangway a trench was dug fore and aft, close by the bilge, into which the water might flow; and acting with spread ashes, under sometimes a warm sun, a visible change was soon seen in the ice becoming honeycombed, and gradually wasting away.

The banking on the port side was now removed, leaving an equal portion on the gangway as to starboard, when she soon showed symptoms of falling from it by getting over to a heel of three degrees. The being raised off the ground I did not think so much of, as I considered the heat she would throw off and her weight would soon wear down the ice. My chief object was to get her down on her beam ends, and that as easily as possible (my reasons for leaving those portions at the gangways). Sail was therefore set with every breeze, and recourse had to every means we could think of, to loosen her in her icy bed.

May 1853.

Party from "Resolute." Parbuckles, &c. Heavy floe-piece. Powder used, and the effect. Dock cleared. Further obstructions. Clear the forefoot of ice. Decrease of water at stern-post. Means for ascertaining the cause. Floating power of the ice.

On the 30th of May a party arrived from the "Resolute;" when as soon as the men recovered from the fatigue of their journey they were set to work with our own, and with such an accession to our strength we were able to work both saw and parbuckle at the same time, speedily showing spaces of open water in our dock.

The parbuckles we first used were rope, but from the constant chafe and cutting by the ice small chain was substituted, and answered very much better. On the parbuckle we had the fish tackle and a single luff; the ice as it fell back was received on two rough spars, shifting ways, and launched to the rear, when on both sides of the dock there was such a numerous collection of large blocks of ice that we were obliged to break them up and sledge

away to make room for others.

As we approached the ship the ice became heavier, consequently our work much slower, particularly when we got to the heavy floe piece, which had so greatly increased during the winter that at that part nearest the ship it was on the ground at all times of tide, and at least seventeen feet in thickness. The saws had very little effect on it, not being able to work them to advantage, for they touched the ground in the downward cut; and water coming through the cracks, lying the greatest part of the tide on the ice, in which the men were obliged to stand, made it bad for them at so low a temperature, I therefore determined on trying the 20lb. cylinders. One was placed within about three feet of what was now the outer edge, and as the immediate part was on the ground the powder could not be got underneath, it was therefore well jammed in with small ice, &c., and fired; but it certainly had not that effect which I hoped for. In fact, the mass altogether was too heavy. Chipping with axes and chisels was then resorted to, and the next heavy charge, nearer the outer edge, had a much better effect; but it took 140 lbs. of powder to rend up the whole mass.

The ice in the dock was now all sawn and broken up close to the stem, a small lock-piece across the forefoot only remaining; and a great quantity had been parbuckled out, visibly showing the effect the sun had on it while so exposed. The remaining quantity in the water, loose, was also rapidly decreasing; and when it was all packed close up to the N.E. extreme of the dock a considerable space of open water was shown ahead of the ship; in fact, the only open water to be seen anywhere within a visible distance, for not even a sign of ice moving or opening out either in Wellington Channel or Barrow's Strait up to this time, middle of June, could be detected.

With the aid of a few 4 lb. charges we had shook the ice very much under the stern, also on either bow, scaling off a good portion of the upper surface, when there appeared only to be holding the ship in the cradle the lock-piece extending from the nine feet mark down. When the tide was up it would close home to the stem, but on falling would lay back sufficiently to allow of our seeing the eight feet mark. And as we could not work at it effectually except for a short time, first of the flood and last of the ebb, I determined on blowing it out; accordingly the holes were dug, and some 4 lb. charges were fired; bursting with such good effect, in not only blowing out the lock but shattered much ice about her bilge aft, to the starboard fore chains, also made cracks to the gangway.

It was now the 23d, and much more work yet appeared to be before us before we could get the ship affoat; certainly not before the next springs; and as it was now three days after the full of the moon the tides would be taking off. But lately I had observed that at the highest tide not more than 11 feet 10 inches was indicated on the stern-post, a decrease of four inches from what

June 1853.

23d.

June 1953.

has been formerly shown there; whereas in the small hole under the port counter there was still the same 13 feet 8 inches. This I was at a loss to account for, hardly thinking that the ice so close about the ship had been sufficiently lightened or so detached from the main floe as to be forced up with the tides and lift the ship with it, although from other circumstances something was evidently the case. One of these circumstances was the apparent straining of the hull (visible only at certain times of tide), observed not only by myself but the master. As the tide rose the ship rose with it from three to only half a degree of heel to starboard at high water, and she lost those appearances chiefly at the port gangway and starboard bow, but still looked as if trimmed by the head. On considering this, it appeared to me that the ship from aft forward to the gangways was held and supported by the ice always, all before that only getting sufficient when the tide was up; hence the cause of the appearance of straining seen at the gangway and bow as if twisted or drooped at low water.

To find out now how far for this was really the case and cause of decrease of water at the stern post, I had a hole dug close abaft it, and a graduated pole placed so to rest fairly on the gravel. In the cabin a spirit level was secured and adjusted, both noted at low-water mark, and closely watched with the rising tide. When the tide got up to the usual mark, 11ft. 10in. on the stern post, it stood, showing at the same time a like depth on the tide pole, where it went on increasing until high water, when it gave the same sounding as in the small hole under the port counter. The level in the cabin, too, after the tide had reached the 11ft 10in. mark, began to waver, gradually moving to the other end, where at high water the bubble became stationary; thus clearly indicating that the difference of depth was caused by the ice lifting the ship fairly off the ground, acting on her-like an immense camel; and as it was only on the starboard side that the ice had been sufficiently reduced and was so cracked that as the tide increased she got nearly upright.

Remaining banking removed. Sawing and blasting. Result. Considerations and decisions. State of crew. Disposition of charges, and their effect. Cradle breaks up, and ship moves ahead. Distance gained. Stopped by ice. Obstructions cleared at the head of dock. Draught of water. Sweep the bottom. Journey to Cape Beecher. Recovery of anchor.

The remaining banking at the gangways was now removed; and I have no doubt, could we have cleared a long ragged crack which had opened fore and aft on the starboard side, and enlarged the whole dock considerably, we might have hauled out together, and shook the ice off in the deeper water. We had now satisfactorily proved that on that side from the gangway aft it was all fast to her bottom; and when the tide fell she would heel to starboard, thus with her weight closing home this long crack; and as the time it would take to clear it was of great consequence to us, I adopted a more expeditious measure, and one that proved every way effectual.

Two saws were manned, one to commence from forward, the other from aft, and a straight clear cut made through the ice within the large crack, crossing also two others, lately made, nearly at right angles to the ship. This line of cutting was within 3 feet of the vessel, and a series of holes were dug on it through to the ground; when, as the whole mass floated up with the tide, three four pound charges were ignited in the foremost ones, and exploded with such success, that as far as the gangway the ice was so shattered that by the evening of the 25th we had cleared it all out, leaving a narrow space of water alongside of sufficient size to allow of the ship moving on end with a good high tide, when cleared of those detainers further aft. I had reason to think also that no ice from the gangway forward was sticking to her bottom.

I was now considering how far prudent it would be to remove any more ice, with the spring tides so distant, well on in July. However, as the present ones were still good at night, although taking off, and there being yet four holes in the cut through to the ground, I decided on trying with the next high water whether if the charges placed so as to blow off in quick succession might not only loosen the remaining ice from her bottom, but shatter the whole of the frozen bed, which would indeed be a great point gained. It was, perhaps, a desperate remedy, but ours was a desperate case; and there was no saying

when we should move her to anything like certainty, for now the work was becoming discouragingly slow and tedious, and we might not possibly get her off while such masses stuck to her bottom, until the whole body of ice moved out of the bay, and took the ship with it; a circumstance most decidedly to be avoided, if possible; but from last year's experience we have no reason to think it will be otherwise, if we do not get her off.

I could not say that I felt very sanguine about moving her by these means in the present state of the tides; and I was doubtful, too, whether the proximity of so many charges exploding so quickly after each other might not injure the ship. At all events there would be nearly 18 inches of water under her, as well as a great deal about her, at the first shock, which would tend to deaden the effect; and it was well worth the trial, if only to get her the more speedily on her beam ends.

Another thing, too,—the men were beginning to feel the effect of the constant working in water, and standing with wet feet in so low a temperature, for their sea boots supplied were miserably unfit for what they were intended, and the assistant surgeon had also reported men at various times unfit for work on

It was high water this morning at 2 h. 35 m.; every hand was therefore on deck betimes, sail immediately set to a light breeze from E.S.E., purchases manned and hove taut, when, abreast of the starboard gangway, close to the ship in No. 1. hole (see diagram), a 4lb charge was placed, while others were held in readiness.

At this time there was 14 ft. 6 in. water at the stem, but only the 11 ft. 10 in. mark covered on the stern-post, the ship nearly upright, but by the head showing that she was off the ground abaft. No. 1. was ignited, and its explosion most anxiously watched for, which was followed by such a good result, no other than causing the ship to tremble, and breaking up a good portion of ice, that I had the remaining canisters in directly, keeping the purchases up the whole time to as taut a strain as they could bear. No. 2. was in the hole half way along the main chains, No. 3. the mizen chains, and No. 4. abaft, close up to the stern-post, with their fuzes ignited, having been so cut that their explosion might follow each other so quickly that the com-

motion or wave created might be kept up so long as possible.

The bursting of the charges was followed by such gratifying results in the rending asunder of the icy grasp by which the ship had been so long held that she appeared to rise as if released, then settle down, and with a sally to starboard, crushing with her weight the smaller ice, forcing huge slab-like pieces on end out of the water as if they would mount up her side, and with the taut strain on the purchases by the men kept jogging at them, that she sprung ahead, and the slack hove in so quickly, with hurraing and shouting "She is going!" that by 4 o'clock we had got her 42 feet on end. The sawn ice was now the obstruction, jammed close up to the N.E. part of the dock, which, before we could in any way remove, the ship was well on the ground. However, she had been afloat for quite half an hour, and with the pleasant assurance of knowing that release was in our power, that she had sufficient support on the starboard side (the way she was heeling) to prevent her falling on her beamends as the tide ebbed, and it being Sunday, I let all remain quiet for the present.

On examining the large pieces that had been broken and forced up by the explosion and ship's weight they showed convincing signs of where they had been so long adhering, by bearing on their inner portions a perfect smooth and moulded form, showing the black marks and scam-like impressions they had

taken from the ship's bottom.

With the afternoon's tide of the same day, after getting a few pieces of ice out of the dock, we made an effort to get the ship ahead, but there was not water sufficient to float her; in fact it is only with the night tides now, after removal of more of the floe pieces, that we can complete what we have so

successfully begun.

On Monday morning the 27th, at high water, we got the ship ahead 21 feet, when the ice (loose) again stopping her, we had to clear it out, and pass some of it astern, before we could make another move. However, on the afternoon of the 30th, her stem fairly butted the head of the dock, and she could lay afloat at all times of tide, there being 31 fathoms under her at low water, after lying June 1858.

26th

nine long months on the ground, and the greatest part of that time held power-

less in what you might call the foundation of an ice berg.

The ship's draught of water now, we had got her afloat, was found to be 14 ft. 8 in. forward and 14 ft. 2 in. abaft; so if we had not kept such a strain on the purchases, and up to it, as she moved on the explosions, I doubt if we should have got her off so soon, for 13 ft. 10 in. was the greatest depth we ever had at the stern post, and as far forward as the gangway, when it began to deepen.

July 1853

My first object, after getting the stores alongside on board, was to ascertain what damage she had sustained in her bottom, which could only be done by sweeping; and the hawser meeting no obstruction, in many passes fore and aft along the keel, more than from a few pieces of ice still sticking to her, but soon worked off, and making so little water, that I concluded she had received no very material injury. This was indeed most satisfactory, and I was enabled to leave again for Cape Beecher, with the good news for Sir E. Belcher, if I should meet him. Most fortunately I did, off Point Majendic, about 10 miles east of the former place, and on parting I received orders to return to England; that, however, was prevented by Her Majesty's steam ship "Phœnix" being at Beechey Island, from home, when I arrived.

August 1853

From Mr. Pullen, the master, I got the gratifying account of the recovery of the small bower anchor and part of its chain, which we had almost despaired of getting; so we have lost nothing, and the ship is in as good a condition and as

ready for any service as when she left England.

This we may say has been a circumstance unparalleled in the annals of Arctic navigation; and when it is considered that the "North Star" is the largest ship that has ever wintered in these regions, and with so small a crew, 41 in all, some idea may be formed of the difficulty we have had in successfully accomplishing such a job. I trust never to be engaged in such again.

Recovery of small bower and part of chain.

On making up my reports for Sir E. Belcher, I called on Mr. Pullen for an account of the manner by which he had so successfully recovered the small bower anchor and chain; when in reply I got the following letter, which I append to this report. The operation was carried on in a similar manner in which the fishing-nets are set under the ice in Hudson's Bay territory, and which my men were obliged to carry on for their subsistence throughout the winters of their sojourn, 1849, 50, and 51, on the Great Bear and Slave Lakes.

Mr. Pullen's Letter (Copy).

Her Majesty's Ship "North Star," Beechey Island, Sept. 9, 1853.

Sir,

In compliance with your request, to state the proceedings relative to the recovery of the small bower anchor and part of chain, almost given up as lost, from lying under an accumulation of winter ice to those masses driven in by the heavy gale of wind on the night of the 28th September 1852, which combined pressure was so heavy on the ship that the anchor started, and she was driven into the bay, until finally brought up on the shoal patch of ground,

I beg to inform you, that a few days after you left for Cape Beecher, and I had got the ship's head fairly down the canal, towards the floc edge, and well clear of her old position on the shoal, where we had been lying for the winter, I was enabled to put a small party to assist the ice quartermaster's to try for

the anchor's recovery.

In the first place I endeavoured to cut a narrow trench in the ice about forty feet long, as near over the anchor's position as possible, to sight it; also get a creeper down to hook the hight of chain. But after working three or four days to little purpose, in consequence of the ice being so heavy and thick, 5 to 6 feet, seven or eight men on the sick list, and the actual necessity of working one triangle, I therefore tried the following plan. A purchase was put on the end of the chain lying on the ice where we had slipped it, and hove well taut. A hole was then dug through the ice about 10 fathoms from the dock edge, towards where the anchor lay. Through this hole a small whale line was

passed for a hauling line, by means of a long pole (boat-hook staves lashed together) under the ice to the dock, where it was hooked and hauled up to the cable. By it a 5-inch whale line was drawn back, the end at the dock bent on to the chain, and 12 fathoms of it hove up through the hole, and secured. Thus, by fleeting on from hole to hole, in a similar manner, until the cable grew a short stay, when another purchase tripped the anchor, and it was boused up to the under surface of the floc in a depth of 5 fathoms of water. After enlarging the hole, and getting another heave on the purchase, the anchor could be unstocked. Finally, it was got on the ice, transported to the ship, and into its old berth at the bows, much to the satisfaction of all hands. I had never expected to see it there again.

I beg to recommend Peter Finnrey, ice quartermaster, whose exertions in digging the holes and getting the lines along (both laborious and tedious) was the chief means of our success; for our small number, and plenty to do, did not admit of my giving him much help; and I am enabled to say that our being placed in such an unfortunate position has not been attended by loss of either anchor or cable, nor any other stores, and as far as I can judge any material injury to the ship. The rudder is the only thing that has suffered;

now replaced by the spare one.

I have, &c.
(Signed) F. C. Pullen, Master,
H.M.S. "North Star."

Commander Pullen, H.M.S. "North Star," Becchey Island.

W. J. S. Pullen, Commander.

N.B.—I have great pleasure in bringing to your notice the ice quartermaster recommended in the above letter, whose conduct during his service in this ship has been most exemplary, and his exertions during the time she was in her critical position call for my special recommendation.

W. J. S. P.

Proceedings of H.M.S. "North

REPORT OF PROCEEDINGS.

Her Majesty's Ship "North Star," off Ramsgate, October 6, 1854.

I have the honour to report to you, for the information of the Lords Commissioners of the Admiralty, the arrival of Her Majesty's ship under my command from the Arctic regions, and beg to enclose a copy of my orders and a track chart.

(2.) I left Lievely Harbour, Disco Island, on the 11th September, in company

with Her Majesty's steam ship "Phœnix" and her tender the "Talhot."

(3.) On the 16th of September, in about latitude 59° 40′ N., longitude 52° 2′ W., we lost sight of the "Phœnix" ahead, then under steam and all canvass, with a strong breeze from the southward; "Talbot" in company on the weather beam. At midnight, however, the wind having freshened to a gale, with thick weather, lost sight of "Talbot" The next day the gale, still strong from S.E., with a heavy N.E. swell, a sail was seen on the weather beam, and shortly after two on the lee quarter, but too distant, with such thick hazy weather, to signalize, or make out who or what they were. Night closing in, nothing more was seen of them. As the gale still continued, with a heavy N.E. sea, both my consorts, one having steam at command, and the other sailing better, out of sight, and in all probability in advance, I determined on taking the southern course by the English Channel. The wind continued strong and favorable till we reached the parallel of 51° 20′ N., when it fell light, and veered to the S.W., gradually hauling to S.E. and east until noon of the 2d instant, when a light breeze sprang up from the southward, backed to west and N.W., gradually increased, and we made the Lizard on the 4th, at 1 P.M., and passed through the Downs the next morning.

(4.) I have brought home the officers and company of Her Majesty's ship "Investigator," with the exception of the Captain, who proceeded in the "Phœnix," together with some supernumeraries from the other abandoned ships,

the men chiefly invalids.

IV.

Proceedings of H.M.S. "North Star."

(5.) We are now off Ramsgate, with the tide against us, and little or no wind, and endcavouring to pick up a tug, and make the best of my way to Woolwich.

I have, &c.

W. J. S. Pullen, Commander.

To the Secretary of the Admiralty, London.

By Captain Sir Edward Belcher, C.B., Commanding the Arctic Squadron.

Whereas it is probable that stress of weather or other circumstances may cause a separation of the squadron, but which you are to do your utmost to prevent, making or shortening sail to keep company with the sailing vessel, which may be distanced by the "Phænix,"

You will endeavour to reach Great Britain in the parallel of 60° N., taking the northern or southern course, as the winds may render expedient, by Orkneys

or English Channel, for your destination (Woolwich).

You will in either course communicate by letter with the Secretary of the Admiralty, sending a copy of these orders, and you will demand, in pursuance of their Lordships' commands, all journals and documents relative to this expedition, which you will forward, under scaled cover, marked "Journals, &c.," to the Secretary of the Admiralty.

You will confer with and be advised by any officer (your superior) on board the vessel under your command, or any superior commanding any other vessel.

the vessel under your command, or any superior commanding any other vessel.

Given under my hand, on board Her Majesty's steamer "Phœnix," this
10th day of September 1854.

(Signed) EDWARD BELCHER.

Commander Pullen, H.M.S. "North Star." (And Commander Jenkins, "Talbot.")

PROMOTION Of OFFICERS Serving in the Arctic Squadron, under the Command of Sir Edward Belcher, C.B.

Admiralty, 21st October 1854.

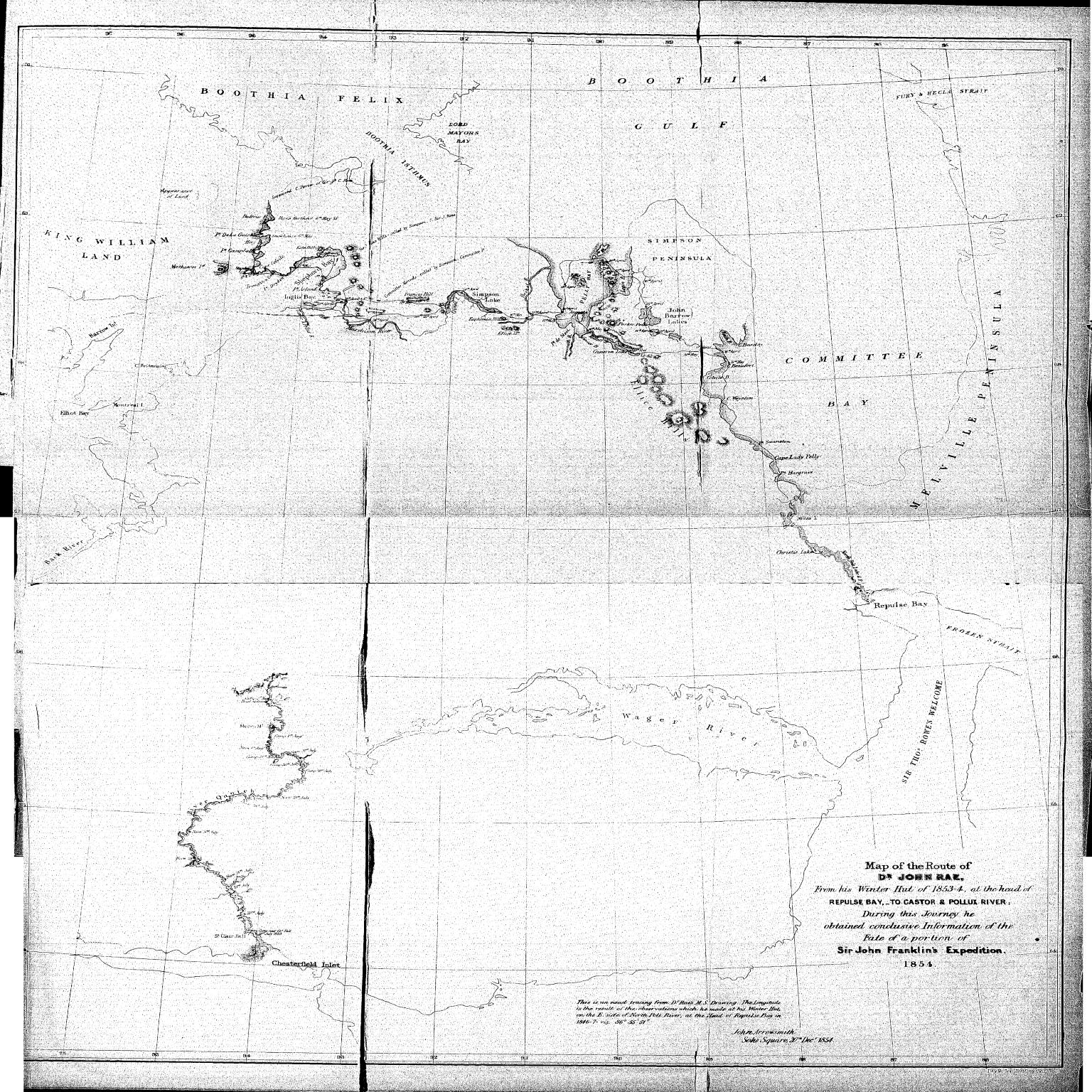
Promotion of officers of the squadron

The under-mentioned Officers of Her Majesty's Ships "Assistance" and "Resolute," and their Steam Tenders "Interno" and "Pioneer," under the Orders of Captain Sir Edward Belcher, C.B., have this day been promoted.

Commander George H. Richards Commander F. L. McClintock	} to be Captains.
Lieutenant Walter W. May Lieutenant George F. Mecham	to be Commanders.
Mr. Francis B. Herbert Mr. Fred. W. Pyne Mr. George S. Nares Mr. Robert P. Jenkins	to be Lieutenants.
Mr. John B. Ricards Mr. Robert C. Scott - Mr. William Shellabear -	to be Surgeons.to be Master.
Mr. James Lewis Mr. T. Richards	to be Paymasters.

By Command of their Lordships,

(Signed) W. A. B. Hamilton.



-,-.

Proceedings of Dr. Kae, Chief Factor, Hudson's Bay Company.

No. 1.

Srr, Repulse Bay, July 29, 1854.

Proceedings of Dr. Rae.

I have the honour to mention, for the information of my Lords Commissioners of the Admiralty, that, during my journey over the ice and snow this spring, with the view of completing the survey of the west shore of Boothia, I met with Esquimaux in Pelly Bay, from one of whom I learnt that a party of "white men" (Kabloonans) had perished from want of food some distance to the westward, and not far beyond a large river containing many falls and rapids. Subsequently further particulars were received, and a number of articles purchased, which places the fate of a portion (if not of all) of the then survivors of Sir John Franklin's long-lost party beyond a doubt, a fate as terrible as the imagination can conceive.

The substance of the information obtained at various times and from various

sources was as follows:-

In the spring, four winters past (spring 1850), a party of "white men," amounting to about forty, were seen travelling southward over the ice, and dragging a boat with them, by some Esquimaux who were killing seals near the north shore of King William's Land (which is a large island). None of the party could speak the Esquimaux language intelligibly, but by signs the natives were made to understand that their ship, or ships, had been crushed by ice, and that they were now going to where they expected to find deer to From the appearance of the men, all of whom, except one officer, looked thin, they were then supposed to be getting short of provisions, and purchased a small scal from the natives. At a later date the same season, but previous to the breaking up of the ice, the bodies of some thirty persons were discovered on the continent, and five on an island near it, about a long day's journey to the N.W. of a large stream, which can be no other than Back's Great Fish River (named by the Esquimaux Oot-Koo-hi-ca-lik), as its description, and that of the low shore in the neighbourhood of Point Ogle and Montreal Island, agrees exactly with that of Sir George Back. Some of the bodies had been buried (probably those of the first victims of famine), some were in a tent, or tents, others under the boat, which had been turned over to form a shelter, and several lay scattered about in different directions. Of those found on the island one was supposed to have been an officer, as he had a telescope strapped over his shoulders, and his double barrelled gun lay underneath him.

From the mutilated state of many of the corpses, and the contents of the kettles, it is evident that our wretched countrymen had been driven to the last

resource,—cannibalism,—as a means of prolonging existence.

There appears to have been an abundant stock of ammunition, as the powder was emptied in a heap on the ground by the natives, out of the kegs or cases containing it, and a quantity of ball and shot was found below high-water mark, having probably been left on the ice close to the beach. There must have been a number of watches, compasses, telescopes, guns several (double-barrelled), &c., all of which appear to have been broken up, as I saw pieces of these different articles with the Esquimaux, and, together with some silver spoons and forks, purchased as many as I could get. A list of the most important of these I enclose, with a rough sketch of the crests and initials on the forks and spoons. The articles themselves shall be handed over to the Secretary of the Honourable Hudson's Bay Company on my arrival in London.

None of the Esquimaux with whom I conversed had seen the "whites," nor had they ever been at the place where the bodies were found, but had their information from those who had been there, and who had seen the party when

travelling.

I offer no apology for taking the liberty of addressing you, as I do so from a belief that their Lordships would be desirous of being put in possession at as early a date as possible of any tiding,—however meagre and unexpectedly obtained,—regarding this painfully interesting subject.

5 N 2

Proceedings of Dr. Rae.

I may add, that by means of our guns and nets we obtained an ample supply of provisions last autumn, and my small party passed the winter in snow-houses in comparative comfort, the skins of the deer shot affording abundant warm clothing and bedding. My spring journey was a failure, in consequence of an accumulation of obstacles, several of which my former experience in Arctic travelling had not taught me to expect.

I have, &c.

John Rae, C.F., (Signed)

Commanding Hudson's Bay Company's Arctic Expedition.

The Secretary of the Admiralty.











LIST of ARTICLES purchased from the Esquimaux, said to have been found at the place where the party of men died of famine in spring 1850, viz:

1	silver	· table	fork	-	-		-	-	Crest No. 1.
4	22	,,	do.	-	-	-	-	-	,, 2.
1	"	"	spoon	-	-		-	-	,, 3.
1	"	,,,	do.	Mott	o, " <i>Spe</i>	ero meli	ora."	-	,, 4.
1	"		rt do.	-	-	-	•	-	,, 4.
1	"	table		-	-	•	•	-	,, 5.
2	"	, ,,	do.	•	-	-	-	-	,, 5.
1	27		rt do.	-	-	-	-	-	,, 5.
1	"	table	spoon	-	-	-	-	-	5.
1	"	tea	"		•	-	-	-	,, 5.
1	"	table	fork, witl	ı initial:	8	-	-	-	H.D.S.G.
1	22	77	do.	27	•	-	-	-	A.M.D.
1	"	"	do.	"	-	-	-	-	G.A.M.
1	"	33	do.	59	•	-	-	-	J.S.P.
1	"	desse	rt spoon	"	-	-	-	-	J.S.P.
1	"	. ,,	do.	"	•	-	-	-	G.G.
1	"	table	spoon	19	-	-	•	-	I. T.
1	"	tea	do.	19	-	-	-	-	A. M'D.
1	"	table		,,	-	_	•	-	$\mathbf{I.T.}$
1	smal	l silve	r plate, c	ngrave	d "Sir	John 1	Franklin,	, K.	C.H." A star or
	orde	r, wit	h motto,	"Nec	aspera	terren	t," on (one	side, and on the

reverse M

2 pieces gold watch cases.

8 pieces, silver watch cases, one of these with initials which cannot be clearly deciphered.

1 piece of a watch marked "James Reid."

1 case, pocket chronometer, silver gilt, and dial.

1 small silver pencil case.

1 piece, silver tube; part of a catheter, I believe. (J.R.)

I piece, some optical instrument.

1 old gold cap band. 1 surgeon's scalpel.

Several sovereigns (two), shillings (four), and half-crowns (two). 2 pieces (about 7 inches), gold watch chain.

2 leaves of the Student's Manual.

1 surgeon's knife.

2 common knives.

1 woman's knife, or cobler's.

1 pocket compass box.

1 ivory handle of table knife, marked "Hickey."

1 small narrow tin case, marked "Fowler" (?)

do. no top, marked "W.M." Sundry other articles of little consequence.

1 piece of flannel under vest, marked F.D.V. 1845.

1 albata plate table spoon.

I have, &c.

(Signed)

JOHN RAE, C.F.,

Repulse Bay, July 1854.

Commanding Arctic Expedition.

Admiralty, October 24, 1854.

Received from Dr. Rae the articles enumerated in the foregoing list.

(Signed)

JOHN BARROW.

No. 2.

Mr. W. G. Smith to the Secretary of the Admiralty.

Hudson's Bay House, October 23, 1854. SIR,

By direction of the Governor and Committee of the Hudson's Bay Company, I have the honour to hand copy of a letter from chief factor John Rae, written on his arrival yesterday from York Factory, Hudson's Bay.

Dr. Rae having already reported to the Lords Commissioners of the Admiralty the fact of his return to England, and of his having brought with him certain articles belonging to Sir John Franklin's party, the Governor and Committee will not advert further to the subject herein, than to state that they will be happy to place the several articles in question at the disposal of the Lords Commissioners.

I have, &c.

(Signed)

W. G. Smith,

The Secretary of the Admiralty.

Assistant Secretary.

No. 3.

Dr. RAE to the Secretary of the Hudson's Bay Company.

Tavistock Hotel, Covent Garden, London,

October 22, 1854.

Sir, I have the honour to acquaint you for the information of the Governor, Deputy Governor, and Committee, that I arrived here to-day at 3h. P.M., having landed from the Honourable Company's ship "Prince of Wales," (32 days from

York Factory,) this morning off Deal. I regret to say that my expedition has been unsuccessful in its object as regards the completion of the survey of the West Coast of Boothia; on the other hand, information has been obtained, and articles purchased from the Esquimaux by mc, which clearly prove that a portion, if not the whole, of the then survivors of Sir John Franklin's long-lost party died of starvation in spring 1850, at no great distance to the north-west of the mouth of Back's Fish

River. Among the articles purchased from the natives (all of which, accompanied by a list of them, will be found in the York Packet Box,) are, a small silver plate, with "Sir John Franklin, K.C.B." engraved thereon, a star of the Hanoverian Order of Knighthood, and a number of silver spoons and forks, on which are marked the initials of several of the officers of both ships, viz., Captain Crozier, Lieutenant G. Gore, Surgeons and Assistant-Surgeons Goodsir, Peddie, and M'Donald, &c. We passed last winter at the head of Repulse Bay in snow houses without suffering much privations, having by great exertion in the autumn collected a sufficient stock of fuel, venison, and fish, to place us beyond the reach of want for the cold season.

I beg to apologize for not having a detailed report of the expedition and a chart of my discoveries (amounting to about 200 miles), prepared for the perusal and inspection of the Honourable Committee; but my duties were so various, and required such constant attention from the time of my leaving Repulse Bay on August 4th, until my arrival at York Factory on the 30th of the same month, and the voyage across the Atlantic has been so stormy, that I have not been able to complete these documents, but hope to place them in your hands in a day or two.

In conclusion, I may remark that the conduct of my men was, generally

speaking, excellent, and the whole party enjoyed perfect health.

I have, &c.

To the Secretary of the

Hudson's Bay Company.

(Signed) JOHN RAE.

No. 4.

SIR,

Admiralty October 24, 1854. Having laid before my Lords Commissioners of the Admiralty your letter of the 23d instant, placing at their disposal the articles belonging to Sir John Franklin's party, brought to England by Dr. Rac, I am directed by their Lord-

ships to express their thanks to the Governor and Committee of the Hudson's Bay Company for the same, and to request you will inform Dr. Rae of their Lordships high approval of the services of Dr. Rae, who has set at rest the

unfortunate fate of Sir John Franklin and his party.

My Lords take the opportunity of making known to the Hudson's Bay Company their anxiety in regard to the safety of Captain Collinson of Her Majesty's ship "Enterprise," and their opinion that it is by no means improbable that that officer may be compelled to abandon his ship, and to endeavour

to reach the Mackenzic River.

Under such circumstances my Lords would be obliged if the Company would take such further steps for the safety of any of the crew of the "Enterprise" as the Company may deem necessary to adopt, the officers and crew consisting of about 65 persons; and should the present store of provisions and warm clothing, or comforts, at the post of the Mackenzie be of limited extent, my Lords request the Company will adopt every possible means of insuring the necessary supplies by the earliest opportunity.

(Signed) W. A. B. Hamilton.

W. G. Smith, Esq., Hudson's Bay House.

No. 5.

SIR,

Hudson's Bay House, October 26, 1854.

I have the honour to acknowledge the receipt of Captain Hamilton's letter of the 24th instant, and shall have much pleasure in communicating to

Dr. Rae the approval of the Lords Commissioners of the Admiralty.

With reference to the possibility of Captain Collinson being compelled to make his way to Mackenzie's River, I beg to state that we are of opinion that no difficulty will be found in supporting any number of people that he may bring with him among the different posts on Mackenzie's River, as we believe that an ample supply of provisions, clothing, &c., has been forwarded for such a contingency.

I have, however, directed that a copy of Captain Hamilton's letter be forwarded by to-morrow's mail to Sir George Simpson, and that he be informed that any measures which he may think desirable to adopt to carry out the wishes of the Lords Commissioners will meet with the hearty concurrence of

the Governor and Committee.

I have, &c. JOHN SHEPHERD, (Signed) Deputy Governor.

Right Hon. Sir James Graham, Bart., G.C.B., M.P., &c. &c.

Admiralty.

No. 6:

Hudson's Bay House, December 1, 1854. SIR.

Br direction of the Governor and Committee of the Hudson's Bay Company, I have the honour to enclose, for the information of the Lords Commissioners of the Admiralty, Dr. Rae's detailed report of his expedition to the polar regions during the past and present years.

W. A. B. Hamilton, Esq., &c. Admiralty.

I am, &c (Signed) J. G. Smith, Ass. Sec.

York Factory, Hudson's Bay, September 1, 1854.

SIR. I have the honour to report for the information of the Governor, Deputy Governor, and Committee, that I arrived here yesterday with my party all in good health, but, from causes which will be explained in their proper place, without having effected the object of the expedition. At the same time information has been obtained and articles purchased from the natives, which prove beyond a doubt that a portion, if not all, of the then survivors of the long-lost and unfortunate party under Sir John Franklin had met with a fate as melancholy and dreadful as it is possible to imagine.

By a letter, dated Chesterfield Inlet, 9th August 1853, you are in possession of my proceedings up to that time. Late on the evening of that day we parted company with our small consort, she steering down to the southward, whilst we

took the opposite direction towards Repulse Bay.

Light and variable winds sadly retarded our advance northward, but by anchoring during the flood, and sailing or rowing with the ebb tide, we gained some ground daily. On the 11th we met with upwards of 300 walrus lying on a rock a few miles off shore. They were not at all shy, and several were mortally wounded, but one only (an immensely large fellow) was shot dead The greater part of the fat was cut off and taken on board, which by myself. supplied us abundantly with oil for our lamps all winter.

On the forenoon of the 14th, having a fair wind, we rounded Cape Hope and ran up Repulse Bay, but as the weather was very foggy, completely hiding every object at the distance of a quarter of a mile, we made the land about seven miles east of my old winter quarters. Next day, midst heavy rain, we ran down to North Pole River, moored the boat, and pitched the tents:

The weather being still dark and gloomy, the surrounding country presented most dreary aspect. Thick masses of ice clung to the shore, whilst immense a most dreary aspect. drifts of snow filled each ravine, and lined every steep bank that had a southerly exposure. No Esquimaux were to be seen, nor any recent traces of Appearances could not be less promising for wintering safely, yet I determined to remain until the 1st September, by which date some opinion could be formed as to the practicability of procuring sufficient food and fuel for our support during the winter, all the provisions on board at this time being equal to only three months consumption.

The weather fortunately improved, and not a moment was lost. Nets were set, hunters were sent out to procure venison, and the majority of the party was constantly employed collecting fuel. By the end of August a supply of the latter essential article (Andromeda Tetragona) for fourteen weeks was laid up; thirteen deer and one musk bull had been shot, and 136 salmon caught. Some of the favourite haunts of the Esquimaux had been visited, but no indications were seen to lead us to suppose that they had been lately in the neighbourhood.

The absence of the natives caused me some anxiety, not that I expected any aid from them, but because I could attribute their having abandoned so favourite a locality to no other cause than a scarcity of food, arising from the decr having taken another route in their migrations to and from the north.

On the 1st of September I explained our position to the men, the quantity of provisions we had, and the prospects, which were far from flattering, of

getting more.

They all most readily volunteered to remain, and our preparations for a nine months' winter were continued with unabated energy. The weather generally speaking was tavourable, and our exertions were so successful that by the end of the month we had a quantity of provisions and fuel collected adequate to our wants up to the period of the spring migrations of the deer.

109 deer, one musk ox (including those killed in August), fifty-three brace of ptarmigan, and one scal, had been shot, and the nets produced fifty-four salmon. Of the larger animals above enumerated, forty-nine deer and the musk ox were shot by myself, twenty-one deer by Mistegan, the deer-hunter, fourteen by another of the men, nine by William Ouligbuck, and sixteen by the remaining four men.

The cold weather set in very early and with great severity. On the 20th all the smaller and some of the larger lakes were covered with ice four to six inches thick. This was far from advantageous for deer shooting, as these animals were enabled to cross the country in all directions, instead of following

their accustomed passes.

October was very stormy and cold. About the 15th the migrations of the deer terminated, and twenty-five more were added to our stock. Forty-two salmon and twenty trout were caught with nets and hooks set in lakes under the ice. On the 28th the snow was packed hard enough for building, and we were glad to exchange the cold and dismal tents (in which the temperature had latterly been 36° or 37° below the freezing point) for the more comfortable shelter of snow houses, which were built on the S.E.S. side of Beacon Hill, by which they were well protected from the prevailing N.W. gales. The houses were nearly half a mile south of my winter quarters of 1846–7.

The weather in November was comparatively fine, but cold; the highest, lowest, and mean temperature, uncorrected for error of thermometer, being respectively 38° and 18° 3 below zero. Some deer were occasionally seen, but only four were shot; some wolves, several foxes, and one wolverine were killed, and from the nets fifty-nine salmon and twenty-two trout were obtained.

Our most productive fishery was in a lake about three miles distant, bearing

east (magnetic) from Beacon Hill or the mouth of North Pole River.

The whole of December, a very few days excepted, was one continual gale, with snow and drift. When practicable, the men were occupied scraping under snow for fuel, by which means our stock of that very essential article was kept up. The mean temperature of this month was 23° below zero. The produce of our nets and guns was extremely small, amounting to one partridge, one wolf, and twenty-seven fish.

1854. On the 1st of January the temperature rose to the very unusual height of 18° above zero, the wind at the time being S.E., with snow. Our nets, after being set in different lakes without success, were finally taken up on the 12th, only five small fish having been caught. The thermometer was tested by freezing mercury and found to be in error, the temperature indicated by it being

4°5 too high.

The cold during February was steady and severe, but there were fewer storms than usual. Deer were more numerous, and generally travelling northward; one or two were wounded, but none killed. On two occasions (1st and 27th) that beautiful but rare appearance of the clouds near the sun, with three fringes of pink and green following the outline of the cloud, was seen, and I may add that the same splendid phenomenon was frequently observed during the spring, and was generally followed by a day or two of fine weather.

During the latter part of the month preparations were being made for our spring journies. A carpenter's workshop was built of snow, and our sledges were taken to pieces, reduced to as light a weight as possible, and then re-united more securely than before. The mean temperature of February, corrected for error of thermometer, was 39° below zero; the highest and lowest being 20° and 53°.

On the 1st of March a female deer in fine condition was shot, and on the 9th and 10th two more were killed. Three men were absent some days during this month in search of Esquimaux, from whom we wished to obtain dogs. They went as far as the head of Ross Bay, but found no traces of these

pconle.

On the 14th I started, with three men hauling sledges with provisions, to be placed in "cache" for the long spring journey. Owing to the stormy state of the weather we got no farther than Cape Lady Pelly, on the most northerly point of which our stores were placed under a heap of large stones, secure from any animal, except man or the bear. We returned on the 24th, the distance walked altogether being 170 miles.

On the 31st March, leaving three men in charge of the boat and stores, I set out with the other four, including the interpreter, with the view of tracing

the west coast of Boothia from the Castor and Pollux River to Bellot Strait. The weight of our provisions, &c., with those deposited on the way, amounted to 865 lbs.,—an ample supply for sixty-five days.

The route followed for part of the journey being exactly the same as that of spring 1847, it is unnecessary to describe it. During the two first days, although we did not travel more than fifteen miles per day, the men found the work extremely hard; and as I perceived that one of them (a fine active young fellow, but a light weight) would be unable to keep pace with the others, he was sent back, and replaced by Mistegan, a very able man, and an experienced sledge hauler. More than a day was lost in making this exchange, but there was still abundance of time to complete our work, if not opposed by more than common obstacles.

On the 6th April we arrived at our provision "cache" and found it all safe. Having placed the additional stores on the sledges, which made those of the men weigh more than 160 lbs. each, and my own about 110 lbs., we travelled seven miles farther, then built a snow house on the ice two miles from shore. We had passed among much rough ice, but hitherto the drift banks of snow, by lying in the same direction in which we were travelling, made the walking tolerably good. As we advanced to the northward, however, these crossed our track (showing that the prevailing winter gales had been from the westward), and together with stormy weather impeded us so much that we did not reach Colvill Bay until the 10th. The position of our snow house was in latitude 68° 13′ 5″ N., longitude by chronometer 88° 14′ 51″ W., the variation of the compass being 86° 20′ W. From this place it was my intention to strike across land as straight as possible for the Castor and Pollux River.

The 11th was so stormy that we could not move, and the next day, after placing "en cache" two days provisions, we had walked only six miles in a westerly direction, when a gale of wind compelled us to get under shelter. The weather improved in the evening, and having the benefit of full moon we started again at a few minutes to 8 p.m. Our course at first was the same as it had been in the morning, but the snow soon became so soft and deep that I turned more to the northward in search of firmer footing. The walking was excessively fatiguing, and would have been so even to persons travelling unincumbered, as we sank at every step knee deep in snow. Eight and a half miles were accomplished in six and a half hours, at the end of which, as we required some rest, a small snow house was built, and we had some tea and frozen pemican.

After resting three hours we resumed our march, and by making long detours found the snow occasionally hard enough to support our weight. At 30 minutes to noon on the 13th our day's journey terminated in latitude 68° 23′ 30″ N., longitude 89° 3′ 53″ W., variation of compass 83° 30′ W. At a mile and a half from our bivouac we had crossed the arm of a lake of considerable extent, but the country around was so flat and so completely covered with snow that its limits could not be easily defined, and our snow hut was on the borders of another lake, apparently somewhat smaller.

A snow storm of great violence raged during the whole of the 14th, which did not prevent us from making an attempt to get forward; after persevering two and a half hours, and gaining a mile and a half distance, we were again forced to take shelter.

The 15th was very beautiful, with a temperature of only 8° below zero. The heavy fall of snow had made the walking and sledge hauling worse than before. It was impossible to keep a straight course, and we had to turn much out of our way so as to select the hardest drift banks. After advancing several miles we fortunately reached a large lake containing a number of islands, on one of which I noticed an old Esquimaux tent site. The fresh footmarks of a partridge (tetrao rupestris) were also seen, being the only signs of living thing (a few tracks of foxes excepted) that we had observed since commencing the traverse of this dreary waste of snow clad country. To the lake above mentioned and to those seen previously the name of Barrow was given as a mark of respect to John Barrow, Esquire, of the Admiralty, whose zeal in promoting, and liberality in supporting many of the expeditions to the Arctic Sea are too well known to require any comment, further than that he presented a very valuable Halkett's boat for the service of my party (named by him the "James Fitzjames"), which, unfortunately, by some irregularity in the railway baggage trains between

London and Liverpool, did not reach the latter place in time for the steamer, although sent from London some days before. Our snow hut was built on the edge of a small lake in latitude 68° 31′ 38″ N., longitude 89° 11′ 55″ W., variation of compass 82° 30′ W.

The difficulties of walking were somewhat diminished on the 16th by a fresh breeze of wind which drifted the snow off the higher ground, and we were enabled to make a fair day's journey. Early on the 17th we reached the shore of Pelly Bay, but had barely got a view of its rugged ice covering before a dense fog came on, and we had to steer by compass for a large rocky island some miles to the westward, and stopped on an islet near its east shore until This luckily happened some time before noon, and the fog cleared away. afforded an opportunity of obtaining observations, the results of which were, latitude 68° 44′ 53″ N., longitude by chronometer 89° 34′ 47″ W., and variation 84° 20′ W. Even on the ice we found the snow soft and deep,—a most unusual circumstance. The many detentions I had met with caused me now, instead of making for the Castor and Pollux River, to attempt a direct course towards the magnetic pole, should the land west of the bay be smooth enough for travelling over. The large island west of us was so rugged and steep that there was no crossing it with sledges, we therefore travelled along its shore to the northward, and stopped for the night within a few miles of its northern extremity. The track of an Esquimaux sledge drawn by dogs was observed to-day, but it was of old date.

The morning of the 18th was very foggy, but after rounding the north point of the island it became clear, and we travelled due west, or very nearly so, until within three miles of the west shore of the bay, which presented an appearance so rocky and mountainous that it was evident we could not traverse it without much loss of time. As the country towards the head of the bay looked more level I turned to the southward, and after a most circuitous walk of more than sixteen miles we built our snow house on the ice five miles from shore. Many old traces of Esquimaux were seen on the ice to-day.

On the 19th we continued travelling southward, and our day's journey,

about equal to that of yesterday, terminated near the head of the bay.

20th April. The fresh footmarks of an Esquimaux with a sledge having been seen yesterday on the ice within a short distance of our resting place, the interpreter and one man were sent to look for them, the other two being employed in hunting and collecting fuel, whilst I obtained excellent observations, the results of which were—latitude 68° 29′ 28″ N., longitude by chronometer 90° 18′ 32″ W., variation of compass 98° 30′ W. The latter is apparently erroneous, probably

caused by much local attraction.

After an absence of eleven hours the men sent in search of Esquimaux returned in company with seventeen natives (five of whom were women), and several of them had been at Repulse Bay when I was there in 1847. Most of the others had never before seen "whites," and were extremely forward and troublesome. They would give us no information on which any reliance could be placed, and none of them would consent to accompany us for a day or two, although I promised to reward them liberally. Apparently there was a great objection to our travelling across the country in a westerly direction. Finding it was their object to puzzle the interpreter, and mislead us, I declined purchasing more than a piece of seal from them, and sent them away, not, however, without some difficulty, as they lingered about with the hope of stealing something, and, notwithstanding our vigilance, succeeded in abstracting from one of the sledges a few pounds of biscuit and grease.

The morning of the 21st was extremely fine, and at 3 A.M. we started across land towards a very conspicuous hill bearing west of us. On a rocky eminence some miles inland we made a "cache" of the seal's flesh we had purchased. Whilst doing this our interpreter made an attempt to join his countrymen; fortunately his absence was observed before he had gone back very far, and he was overtaken after a sharp race of four or five miles. He was in a great fright when we came up to him, and was crying like a child, but expressed his readiness to return, and pleaded sickness as an excuse for his conduct. I believe he was really unwell, probably from having eaten too much boiled seal's flesh,

with which he had cen regaled at the snow huts of the natives.

Having taken some of the lading off Ouligbuck's sledge, we had barely resumed our journey when we were met by a very intelligent Esquimaux

driving a dog's sledge laden with musk ox beef. This man at once consented to accompany us two days journey, and in a few minutes had deposited his load on the snow, and was ready to join us. Having explained my object to him, he said that the road by which he had come was the best for us, and, having lightened the men's sledges, we travelled with more facility. We were now joined by another of the natives who had been absent seal hunting yesterday, but being anxious to see us had visited our snow house early this morning, and then followed up our track. This man was very communicative, and on putting to him the usual questions as to his having seen "white men" before, or any ships or boats, he replied in the negative, but said that a party of "Kabloonans" had died of starvation a long distance to the west of where we then were, and beyond a large river. He stated that he did not know the exact place, that he never had been there, and that he could not accompany us so far.

The substance of the information then and subsequently obtained from

various sources was to the following effect:-

In the spring, four winters past (1850), whilst some Esquimaux families were killing scals near the north shore of a large island, named in Arrowsmith's charts, King William's Land, about forty white men were seen travelling in company southward over the ice, and dragging a boat and sledges with them. They were passing along the west shore of the above-named island. None of the party could speak the Esquimaux language so well as to be understood, but by signs the natives were led to believe the ship or ships had been crushed by ice, and that they were then going to where they expected to find deer to shoot. From the appearance of the men (all of whom, with the exception of one officer, were hauling on the drag ropes of the sledge, and were looking thin,) they were then supposed to be getting short of provisions, and they purchased a small seal or piece of seal from the natives. The officer was described as being a tall stout middle-aged man. When their day's journey terminated they pitched tents to rest in.

At a later date the same season, but previous to the disruption of the ice, the corpses of some thirty persons and some graves were discovered on the continent, and five dead bodies on an island near it, about a long day's journey to the north-west of the mouth of a large stream, which can be no other than Back's Great Fish River (named by the Esquimaux Oot-koo-hi-ca-lik), as its description and that of the low shore in the neighbourhood of Point Ogle and Montreal Island agree exactly with that of Sir George Back. Some of the bodies were in a tent or tents, others were under the boat, which had been turned over to form a shelter, and some lay scattered about in different directions. Of those seen on the island it was supposed that one was that of an officer (chief), as he had a telescope strapped over his shoulders, and his double-

barrelled gun lay underneath him.

From the mutilated state of many of the bodies, and the contents of the kettles, it is evident that our wretched countrymen had been driven to the last dread alternative as a means of sustaining life. A few of the unfortunate men must have survived until the arrival of the wild fowl (say until the end of May), as shots were heard and fresh bones and feathers of greese were noticed

near the scene of the sad event.

There appears to have been an abundant store of ammunition, as the gun-powder was emptied by the natives in a heap on the ground out of the kegs or cases containing it, and a quantity of shot and ball was found below high-water mark, having probably been left on the ice close to the beach before the spring thaw commenced. There must have been a number of telescopes, guns (several of them double-barrelled), watches, compasses, &c., all of which seem to have been broken up, as I saw pieces of these different articles with the natives, and I purchased as many as possible, together with some silver spoons and forks, an order of merit in the form of a star, and a small silver plate engraved Sir John Franklin, K.C.H.

Enclosed is a list of the principal articles bought, with a note of the initials, and a rough pen-and-ink sketch of the crests on the forks and spoons. The articles themselves I shall have the honour of handing over to you on my

arrival in London!

None of the Esquimaux with whom I had communication saw the "white men" either when living or after death, nor had they ever been at the place

Proceedings of

where the corpses were found, but had their information from natives who had been there, and who had seen the party when travelling over the ice. From what I could learn there is no reason to suspect that any violence had been offered to the sufferers by the natives.

As the dogs in the sledge were fatigued before they joined us, our day's journey was a short one. Our snow house was built in latitude 68° 29' N, and longitude 90° 42′ 42" W, on the bed of a river having high mud banks, and which falls into the west side of Pelly Bay about latitude 68° 47' N, and longitude 90° 25′ W.

On the 22d we travelled along the north bank of the river (which I named after Captain Beecher of the Admiralty) in a westerly direction for seven or eight miles, until abreast of a lofty and peculiarly shaped hill, already alluded to, and which I named Eilice Mountain, when we turned more to the northward. We soon arrived at a long narrow lake, on which we encamped, a few miles from its east end, our day's march being little more than thirteen miles. Our Esquimaux auxiliaries were now auxious to return, being in dread, or professing to be so, that the wolves or wolverines would find their "cache" of meat and destroy it. Having paid them liberally for their aid and information, and having bade them a most friendly farewell, they set out for home as we were preparing for bed.

Next morning provisions for six days were secured under a heap of ponderous stones, and we resumed our march along the lake. Thick weather, snow storms, and heavy walking sadly retarded our advance. The Esquimaux had recommended me, after reaching the end of the chain of lakes (which ran in a north-westerly direction for nearly twenty miles, and then turned sharply to the southward), to follow the windings of a brook that flowed from them. This I attempted to do, until finding that we would be led thereby far to the south we struck across land to the west, among a series of hills and valleys. Tracks of deer now became numerous, and a few traces of musk cattle were observed.

At 2 A.M. on the 26th we fell upon a river, with banks of mud and gravel twenty to forty feet high, and about a quarter of a mile in width. After a most laborious walk of more than eighteen miles we found an old snow hut, which, after a few repairs, was made habitable, and we were snugly housed at 6h. 40m. A.M. Our position was in latitude 68°25′27″N., longitude 92°53′14″W.

One of my men who, from carelessness some weeks before, had severely frozen two of his toes, was now scarcely able to walk, and as, by Esquimaux report, we could not be very far from the sea, I prepared to start in the evening, with two men and four days provisions, for the Castor and Pollux River, leaving the lame man and another to follow at their leisure a few miles on our track to some rocks that lay in our route, where they were more likely to find both fuel and game than on the bare flat ground where we then were.

The evening of the 26th was very fine as we commenced tracing the course of the river seaward, sometimes following its course, at others travelling on its left or right bank to cut off points. At 4 a.m. on the 27th we reached the mouth of the river, which, by subsequent observation. I found to be situate in latitude 68° 32′ N. and longitude 93° 20′ W. It was rather difficult to discover when we had reached the sea, until a mass of rough ice settled the question beyond a doubt. After leaving the river we walked rapidly due west for six miles, then built our usual snug habitation on the ice three miles from shore, and had some partridges (tetrao mutus) for supper at the unseasonable hour of 8 a.m. We had seen great numbers of these birds during the night. Our latitude was 68° 32′ 1″ N. longitude 93° 33′ 48″ W., being 3′ 38″ N. and about 40′ E. of Simpson's position of the mouth of the Castor and Pollux River.

The weather was overcast with snow when we resumed our journey at Sh. 30m. P.M. On the 27th we directed our course directly for the shore, which we reached after a sharp walk of one and a half hours, in doing which we crossed a long stony island of some miles in extent. As by this time it was snowing heavily, I made my men travel on the ice, the walking being better there, whilst I followed the windings of the shore, closely examining every object along the beach.

After passing several heaps of stones which had evidently formed Esquimaux caches, I came to a collection larger than any I had yet seen, and clearly not intended for the protection of property of any kind. The stones, generally

speaking, were small, and had been built in the form of a pillar, but the top had fallen down, as the Esquimaux had previously given me to understand was the case.

Proceedings of Dr. Rae.

Calling my men to land, I sent one to trace what looked like the bed of a small river immediately west of us, whilst I and the other man cleared away the pile of stones in search of a document. Although no document was found, there could be no doubt in my own mind and in that of my companion that its construction was not that of the natives. My belief that we had arrived at the Castor and Pollux River was confirmed, when the person who had been sent to trace the apparent stream bed returned with the information that it was clearly a river.

My latitude of the Castor and Pollux is 68° 28′ 37″ N., agreeing, within a quarter of a mile with that of Simpson; but our longitudes differ considerably, his being 94° 14′ W., whilst mine was 93° 42′ W. My longitude is nearly intermediate between that of Simpson and Sir George Back, supposing the latter to have carried on his survey eastward from Montreal Island.*

Having spent upwards of an hour in fruitless search for a memorandum of some kind, we began to retrace our steps, and after a most fatiguing march of fifteen hours, during which we walked at least thirty miles, we arrived at the snow hut of the men left behind. They had shot nothing, and had not collected sufficient andromeda for cooking, but had been compelled to use some grease. The frost-bitten man could scarcely move.

Early on the morning of the 29th, during a heavy fall of snow, we set out for the mouth of the river, which was named in honour of Sir Roderick Murchison, the late President of the Royal Geographical Society, and, after losing our way occasionally in attempting to make short cuts, we arrived at Cache Island (so named from an Esquimaux cache that was on it), within two miles of the sea, at 8 a.m., and stopped there, as it blew a gale with drift.

As soon as we got under shelter and had supped preparations were made for starting in the evening for Bellot Strait. An ample stock of provisions and fuel for twenty-two days were placed on two of our best sledges, and I hauled on my own small sledge my instruments, books, bedding, &c., as usual.

On the evening of the 29th the weather was so stormy that, although we were prepared to start at 8 o'clock, we could not get away until past 2 on the following morning, when, after travelling little more than five miles, a heavy fall of snow and strong wind caused us again to take shelter.

Our advance was so much impeded by thick weather and soft snow that we did not arrive within a few miles of Cape Porter of Sir John Ross until the 6th May. In doing this we had traversed a bay, the head of which was afterwards found to extend as far north as latitude 68° 54′ N. Point Sir H. Dryden, its western boundary, is in latitude 68° 44′ N., longitude 94° W. To this bay the name of Shepherd was given in honour of the Deputy Governor of the Honourable H. B. C., and an island near its head was called Bence Jones, after the distinguished medical man and analytical chemist of that name, to whose kindness I and my party were much indebted for having proposed the use and prepared some extract of tea for the expedition. This article we found extremely portable, and as the tea could be made without boiling water we often enjoyed a cup of that refreshing beverage, when otherwise from want of fuel we must have been satisfied with cold water.

From Point Dryden the coast, which is low and stony, runs in a succession of small points and bays about ten miles nearly due west, then turns sharply up to the north in latitude 68° 45′ N., longitude 94° 27′ 50″ W., which was ascertained by observations obtained on an island near the shore. The point was called Cape Colvile, after the governor of the Company, and the island, Stanley. To the west, at the distance of seven or eight miles, land was seen, which received the appellation of Matheson Island, as a mark of respect to one of the directors of the Company.

Our snow hut, on the 6th May, situate on Point de la Guiche, was, by good observations, found to be in latitude 68° 57′ 52″ N., longitude 94° 21′ 58″ W. One of my men, Mistegan, an Indian of great intelligence and activity, was sent six

[•] A number of rocky elevations to the north of the river were mistaken by Simpson for islands and named by him "the Committee."

miles farther along the coast northwards. By ascending some rough ice at its extreme point he could see about five miles farther. The land was still trending northward, whilst to the north-west, at a considerable distance, perhaps twelve or fourteen miles, there was an appearance of land, the channel between which and the point where he stood being full of rough ice. This land, if it was such, is probably part of Matty Island, or King William's Land, which latter is also clearly an island.

I am happy to say that on the present as on a former occasion, where my survey met that of Sir James C. Ross, a very singular agreement exists, con-

sidering the circumstances under which our surveys have been taken.

The foggy and snowy weather, which continued upwards of four days, had occasioned the loss of so much time that although I could easily have completed a part (perhaps the half) of the survey of the coast between the Magnetic Pole and Bellot Strait or Brentford Bay, I could not do the whole without great risk to my party, and I therefore decided upon returning.

Having taken possession of our discoveries in the usual form, and built a cairn, we commenced our return on the night of the 6th. Having fine clear weather we made long marches, and at Shepherd's Bay, having got rid of the sledge which I had hitherto hauled, I detached myself from the party, and examined the bay within a mile or two of the shore, whilst my men took a

straighter route.

Thick weather again came on as we entered the bay (named in honour of Sir Robert H. Inglis) into which the Murchison falls, and we had much trouble in finding the mouth of the river. Here the services of my Cree hunter were of much value, as custom had caused him to notice indications and marks which would have escaped the observation of a person less acute and experienced.

On the 11th May, at 3 A.M., we reached the place where our two men had been left. Both were as well as I could hope for; the one whose great toe had been frozen, and which was about to slough off at the first joint, (thereby rendering the foot very tender and painful when walking in deep snow,) had too much spirit to allow himself to be hauled. One deer and eighteen partridges had been shot, but, notwithstanding. I found a greater reduction in our stock of provisions than I had anticipated, and I felt confirmed in the course I had taken.

The day became very fine, and observations were taken which gave the position of "Cache" Island, where our snow but was, latitude 68° 32′ 2″ N.,

longitude 93° 13′ 18" W.

Having completed my observations, and filled in rough tracings of the coast line, which I generally did from day to day, we started for home at 8.30 p.m. The weather being now fine, and the snow harder than when outward-bound, we advanced more rapidly, and in a straight direction, until we came to the lakes, about midway in the isthmus, after which, as far as Pelly Bay, our outward and homeward rutes were exactly alike. We reached Pelly Bay at 1 a.m. on the 17th, and built a snow house about 2½ miles south, and the same distance west, of my observations of the 20th April.

Observing traces of Esquimaux, two men were sent after supper to look for them. After eight hours absence they returned with ten or twelve native men, women, and children. From these people I bought a silver spoon and fork. The initials F.R.M.C., not engraved, but scratched with a sharp instrument on the spoon, puzzled me much, as I knew not at the time the Christian names of the officers of Sir John Franklin's expedition, and thought possibly that the letters above-named might be the initials of Captain M'Clure, the small "c" between

the M.C. being omitted.

Two of the Esquimaux (one of them I had seen in 1847) offered for a consideration to accompany us a day or two's march with a sledge and dogs. We were detained some time by the slow preparation of our new allies, but we soon made up for lost time, and after a journey of 16 geographical or about 18½ statute miles we arrived at the east side of the bay in latitude by reduction to the meridian 68° 23′ 10″ N., longitude 89° 58′ 39″ W.

It may be remembered that in the spring of 1847 I did not trace the shore of Pelly Bay, but saw it from the summit of one of the lofty islands in the bay. Desirous of being always within rather than of exceeding the limits of truth, I, that year, placed the head of the bay about ten miles north of what it ought to

have been,—a mistake which will be easily accounted for by those who know the difficulties of estimating distances in a snow-clad country, where the height of the land is unknown.

The width of the isthmus separating Pelly and Shepherd Bays is fully sixty

geographical miles.

In the evening, before parting with our Esquimaux assistants, we bought a dog from them, and after a most friendly farewell resumed our journey castward, and found on a long lake some old snow house, in which we took up our lodgings. Here a set of good observations placed us in latitude 68° 12′ 18″ N., longitude 89° 24′ 51″ W., variation 81° W.

On the morning of the 21st we arrived at Committee Bay, from thence our route to Repulse Bay was almost the same as before, and I shall not therefore advert to it farther than to mention that we arrived at our winter home at 5 A.M. on the 26th May, having, from the better walking, travelled in twenty days the distance (less forty or fifty miles) which had taken us thirty-six days to accomplish on our outward journey.

I found the three men who had been left in charge of the property quite well, living in abundance, and on the most friendly terms with a number of Esquimaux

families who had pitched their tents near them.

The natives had behaved in the most exemplary manner, and many of them who were short of food, in compliance with my orders to that effect, had been

supplied with venison from our stores.

It was from this time until August that I had opportunities of questioning the Esquimaux regarding the information which I had already obtained of the party of whites who had perished of starvation, and of eliciting the particulars connected with that sad event, the substance of which I have already stated.

In the early part of July the salmon came from the sea to the mouths of the rivers and brooks which were at that date open, and we caught numbers of them, so that occasionally we could afford to supply our native friends with fifty or one hundred in a night. As is the usual custom at the Hudson's Bay Company's inland trading posts, all provisions were given gratis, and they were much more gratefully received by the Esquimaux than by the more southerly and more favoured red man.

We had still on hand half of our three months stock of pemican and a sufficiency of ammunition to provide for the wants of another winter. We were all in excellent health, and could get as many dogs as we required, so that (D.V.) there was little doubt that a second attempt to complete the survey would be successful; but I now thought that I had a higher duty to attend to, that duty being to communicate with as little loss of time as possible the melancholy tidings which I had heard, and thereby save the risk of more valuable lives being jeopardized in a fruitless search in a direction there was not the slightest prospect of obtaining any information. I trust this will be deemed a sufficiently

good reason for my return.

The summer was extremely cold and backward; we could not leave Repulse Bay until the 4th of August, and on the 6th had much difficulty in rounding Cape Hope. From thence as far as Cape Fullerton the strait between Southampton Island and the main shore was fully packed with ice, which gave us great trouble. South of Cape Fullerton we got into open water. On the evening of the 19th calms and head winds much retarded us, so that we did not enter Churchill River until the morning of the 28th August; there we were detained all day by a storm of wind. My good interpreter, Wm. Ouligbuck, was landed, and before bidding him farewell I presented him with a very handsomely mounted hunting knife intrusted to me by Captain Sir George Back for his former travelling companion, Ouligbuck, but as the old man was dead I took the liberty of giving it to his son as an inducement to future good conduct, should his services be again required.

A three days run brought us to York factory, at which place we landed all well on the forenoon of the 31st August. I am happy to say that the conduct of my men, under circumstances often very trying, was, generally speaking, extremely good and praiseworthy; and although their wages were higher than those of any party who have hitherto been employed on boat expeditions, I thought it advisable, after consulting with chief factor William Mactavish, to

give each a small gratuity, varying the amount according to merit.

Procecilings of Dr. Rae.

In conclusion, I have to express my regret that I was unable on this occasion to bring to a successful termination an expedition which I had myself planned and projected, but in extenuation of my failure I may mention that I was met by an accumulation of obstacles beyond the usual ones of storms and rough ice, which my former experience in Arctic travelling had not led me to anticipate.

I have, &c. Archibald Barclay, Esq., (Signed) JOHN RAE, C.F. Secretary, Hudson's Bay House, London.

List of Articus purchased at Repulse Bay and Pelly Bay, said to have been found with the part of Sir John Franklin's party who starved to the west of Back's River in 1850.

of Back	ks River	r m 185	0.						
l sīl	ver table	fork	-	~	-	•	- (Crest No	o. 1.
4,	, ;,	do.	-	-	-	-	•	3 1	2.
1 ,	•	do.	\mathbf{M}	otto, " Å	Spero me	liora"	•	37	4.
2,		do.	-	•	•	-	-	,,	5.
1,	docen	t do.	-	-	-	-	-	, ,,	5.
l,	terble	e do. w	ith in it i	als	•	-	-	H.D.S.	
1 ,		do,	12	-	-	-	-	A.Mcl	D.
1 ,		do.	12	-	-	-	-	G.A.N	ſ.
1 ,		do.	17	-	-	-	-	J.T.	
1 ,		spoon	-	-	-	•	- (Crest No	. 3.
1 ,		Ĝο.	\mathbf{M}	otto, " S	Spero me	liora"	-	31	4.
1 ,		do.	-	•	-	-	-	27	5.
1 ,	ton	do.	-	•	-	-	-	27	5.
1 ,,		do., ir	itials	-	-	•	-	J.S.I	
1 ,,	doveor		2)	-	-	•	-	J.S.1	· .
1 ,,		do.	• 9	-	-	-	-	G.G	ì.
1 round silver plate. Sir John Franklin, K.C.H.									
1 star or order.									
2 pieces gold watch case.									
1 case, silver gilt, pocket chronometer and dial.									
7 pieces, cases of silver watches.									
1 small silver pencil case.									
1 piece of silver tube.									
1 piece of an optical instrument.									
1 old gold cap band.									
2 pieces (about 2 inches) gold watch chain.									
2 sovereigns.									
1 half-crown.									
4 shillings.									
2 lear	ves of th	ie Stude	ent's M	anual.					
1 surgeon's kuife.									
1 scalpel.									
2 knives.									
1 ditto, women's or shoemaker's.									
1 pocket compass box.									
1 ivory hundle of a table knife, marked "Hickey."									
l narrow tin case, marked "Fowler."									
1 ,, ,, case No cover. W.M.									
Sundry other articles of little consequence.									

No. 7.

13, Salisbury Street, Strand, 2d December 1854.

SIR. Should the report of my recent expedition to the Arctic Sea (a copy of which has been forwarded to the Admiralty by the Hudson's Bay Company) be considered worthy of a place in the next Arctic Blue Book, would you have the kindness to cause this note to be appended to it.

As my visit to Repulse Bay in 1853 was an unexpected one, I had not carried with me any charts or documents from which I could learn the longitude I had assigned to that place in 1846-7, and my memory was at fault.

Proceedings of Dr. Rae.

The result of a few very indifferent lunar observations made during rather cold weather, giving longitude 86° 44′ W., was what I had to rely upon; and on this longitude as a starting point all the positions mentioned in the report of my spring journey in 1854 are dependent.

Since coming to England I have computed (I could not do so sooner, having

no Nautical Almanac for 1854) a number of good lunar observations taken last summer with the sun both cast and west of the moon, the mean resulting longitude from which is 86° 49′ W. The longitude of nearly the same spot obtained by me in 1846–7 was 86° 55′ W.

In copying my chart I shall leave to Mr. Arrowsmith the choice of these longitudes. If he adopts 86° 49′ all the positions in my discoveries of last spring will require to be shifted 5′ to the west. If longitude 86° 55′ is adopted these positions will have to be moved 11′ or a little more than four miles of actual distance to the west, consequently my report and chart will differ from actual distance to the west; consequently my report and chart will differ from each other to the greater or less amount above given according to which longitude is employed.

I have, &c. (Signed) JOHN RAE.

To the Secretary of the Admiralty.

No. 8.

DISPOSAL of the Relics brought to this Country by Dr. Rae and presented to the Admiratry by the Hudson's Bay Company.

Disposal of the Relies.

GENTLEMEN,

December 2, 1854.

With reference to the relies of Sir John Franklin and his party brought to this country by Dr. Rac, I am commanded by my Lords Commissioners of the Admiralty to observe that, from the deep interest attaching to this ill-fated expedition, and the national sympathy that has existed in their behalf, a value belongs to these relies which, in the opinion of my Lords, would render them worthy of a place among the Naval relics already deposited in Greenwich Hospital. It is therefore with such view that my Lords have presented these relies to you for disposal.

The Commissioners of Greenwich Hospital.

I am, &c. R. OSBORNE. (Signed)

No. 9.

SIR,

Greenwich Hospital, December 7, 1854. We have to acknowledge the receipt of your letter of the 2d instant, together with the case which accompanied it, containing the relies of Sir John Franklin and his party brought to this country by Dr. Rae; and we beg to acquaint the Lords Commissioners of the Admiralty that we shall place them in a conspicuous part of the Painted Hall for the inspection of the public.

We have, &c.

(Signed)

George Tierney.

Ralph Osborne, Esq., M.P.

HENRY HART. W. O. Pell.

No. 10.

Hudson's Bay House, September 27, 1854. Sir, I AM directed by the Governor and Committee of the Hudson's Bay Company to transmit to you, for the information of the Lords Commissioners of the Admiralty, the enclosed extract of a letter from Sir George Simpson, dated Fort Garry, Red River Settlement, 30th June 1854.

5 P

I am, &c.

Ralph Osborne, Esq., M.P.,

&c.

Admiralty.

V.

(Signed) A. BARCLAY, Sec.

EXTRACT of a DESPATCH from Sir George Simpson to the Governor, Deputy Governor, and Committee of the Hon. Hudson's Bay Company, dated Fort Garry, Red River Settlement, 30th June 1854.

"I may the satisfaction to inform you that the instructions which were " given last winter to the officer in charge at Red River, to forward to M'Kenzie " River a supply of clothing and provisions for the use of any parties who may " seek refuge at the Company's posts in that quarter from exploring vessels now " in the Arctic seas, were received in sufficient time to enable the three boats "conveying those supplies to take their departure on the 1st instant, under the charge of Mr. D. A. Harrison, apprentice clerk. The crews are reported to be efficient; and as the season is favourable I have little doubt the boats will " be enabled to proceed to such point on the M'Kenzie River to deliver their cargoes as chief trader Anderson may think most expedient, and to return to "this place before the close of the navigation."

No. 11.

Expedition to the Mouth of the Back River.

said to be.

PROCEEDINGS of the Hudson's Bay Company in organizing an Expedition to proceed to the Arctic Regions.

Expeditions to be sent by the Hudson's Bay Company to the spot where the bodies are

October 27, 1854. Sir,

With reference to the report of Dr. Rac, transmitted by the Governor and Committee of the Hudson's Bay Company on the 23d instant, I am commanded by my Lords Commissioners of the Admiralty to express their carnest anxiety that the Company, through Sir George Simpson, their resident agent, should take immediate steps for organizing in the most effective manner two expeditions on an adequate scale, to be sent into the Arctic regions as soon next spring as the weather will permit.

The first expedition must proceed to the mouth of the Back River, and institute a diligent search throughout the islands and space pointed out by the Esquimaux to Dr. Rae as the place where in 1850 a portion of the crews of the "Ercbus" and "Terror" were last seen, and where by the same report it

is stated that they perished.

Every effort should be made to find some of the Esquimaux who themselves saw this body of Englishmen, and in 1850 communicated with them. Diligent search should be made for any records which may have been deposited by Sir John Franklin or his officers in that neighbourhood; every exertion must be exhausted on the spot to find traces of the survivors, if happily they exist; and if not, every portable relic which may serve to throw light on the fate of these gallant men should be brought home.

Any proofs of wreck which might show where the "Erebus" and "Terror" were lost would be valuable; but the principal object of this expedition is to ascertain whether there are any survivors of these two ships' companies; whether the report made to Dr. Rae be true; and if true, whether any remains can be discovered on the spot which may further explain the proceedings and

events which terminated so fatally.

Their Lordships desire me to enclose you herewith a memorandum drawn by Sir G. Back, which gives an outline of the measures in his judgment necessary to render the search confided to this expedition most efficient.

But their Lordships, having indicated the objects in view, are disposed to leave

the arrangements in detail to the honour, zeal, and discretion of Sir George Simpson and of the Hudson's Bay Company's servants.

My Lords are confident that a wise selection will be made of a person competent to command the expedition, who is inured to such hardships and perils, and who is accustomed to communicate with the natives. It will be an honour to be selected, for it is one in which the feelings of the British nation are deeply interested, and the fate of Sir John Franklin and his men has been regarded for years with intense anxiety both in Europe and America.

The second expedition must also be fitted out without delay, and be ready

to proceed as soon as possible to the mouth of the Mackenzie River.

The object of this expedition, is to communicate, if possible, with Captain Collinson, and the crew of Her Majesty's ship "Enterprise." Copies are enclosed of the last information received from Captain Collinson, and a memorandum Expedition to the

prepared in this office is also transmitted.

It gives an outline of the course considered most likely to have been taken by Captain Collinson, and of the measures to be adopted by the expedition for rendering him assistance, and for making provision for his wants, if they should fail to fall in with him on shore, or to establish a communication with his ship.

My Lords rely with confidence on the aid which they hope to receive from

the servants of the Hudson's Bay Company in this emergency.

The British public will cheerfully bear the whole expense of these two expeditions, of which the Company will be pleased to keep an account, and to the credit of which advances will be made from time to time by the Company.

The servants of the Company who may be selected to serve on these two expeditions may be assured that it is the wish of the British Government, and its declared intention, to pay liberally for the service to be rendered, and to reward especially any acts of signal daring and distinguished merit.

Alexander Barclay, Esq., Hudson Bay House. I am, &c. (Signed) W. A. B. HAMILTON.

Mouth of the Back River-

No. 12.

109, Gloucester Place, Portman Square, October 27, 1854.

In recommending the best mode of organizing an expedition to the mouth of the Back River, I may mention that the whole of the details are so well known to Sir George Simpson, with whom I co-operated, that it is scarcely necessary to refer to them.

In obedience to your wishes, however, I may briefly state that, instead of a boat, I would suggest on this occasion that two canoes be chosen, somewhat

shorter, though equally broad with those in common use.

Outfits and pemmican, with the usual stock of provision to fall back upon late in the season, will be required to be deposited at the east end of Great Slave Lake, either at Fort Reliance, or at a fishing station a little to the westward.

The two canoes complete should be at the Back River not later than the end of June 1855, and cachés of pemmican should be made at different places along

the route for the support of the party on its return.

The arrangements which the knowledge and experience of Sir George Simpson will enable him to make, render these remarks almost superfluous, and I have full confidence, under his able direction, that the thorough examination of the coast at the mouth of Back River will be satisfactorily completed next year.

I am, &c. (Signed) GEO. BACK.

The Right Hon. Sir James Graham, Bart., G.C.B., M.P.

No. 13.

Sir, Hudson's Bay House, October 31, 1854.

I am directed to acknowledge the receipt of your letter of the 27th instant, with its enclosures, and to inform you that the Governor and Committee, enter-

ing warmly into the feelings expressed by the Lords Commissioners of the Admiralty respecting the organisation of the two expeditions to be fitted out for the Arctic regions, forwarded full instructions to Sir George Simpson by the mail of Saturday last, urging him to spare no exertion to carry out their Lordships' wishes to the fullest extent; and they have no doubt that these instructions will be promptly attended to.

Dr. Rae has drawn up a memorandum for the guidance of Sir George Simpson, a copy of which is enclosed. He has, at the same time, recommended that certain instruments, &c., should be forwarded from this country for the use of the expeditions; and the Deputy-Governor, having understood at the recent interview which he had the honour to hold with the Lords Commissioners, that

Mouth of the Back River.

Expedition to the any instruments that might be required would be furnished by their Lordships, should the Company desire it, I am instructed to request that their Lordships will be pleased to give the necessary orders that the instruments mentioned in the accompanying list be placed at the temporary disposal of the Company.

The Governor and Committee are desirous of forwarding these articles by the packet to leave Liverpool on the 4th proximo; and they will, therefore, feel obliged if the necessary orders be issued to enable them to accomplish that

object.

I am further directed to state, that particular orders will be forwarded that the utmost care be taken of these articles, and that they be returned to the Lords Commissioners on the completion of the proposed service.

W. A. B. Hamilton, Esq. Sc. &c-&c. Admiralty.

I have, &c. (Signed) W. G. Smith, Ass. Sec.

The following articles will be required by the officers who are to command the expeditions about to be sent in search of Captain Collinson, and of any further traces of Sir John Franklin's ill-fated party:

2 good pocket chronometers.

2 small sextants (or as portable as possible).

2 artificial horizon, ditto.

2 prismatic or azimuth compasses, small size; say 3 to 4 inches diameter.

2 spirit thermometers, graduated to 60 or 70 below zero.

2 telescopes, small, but good.

2 small cases mathematical instruments, as light and portable as possible.

2 sets of the best charts of the coast from the McKenzie to Back's Fish River, and of the Arctic regions generally.

I copy of Sir George Back's narrative of his descent of the Fish River.

2 Nautical Almanacs for 1855, reduced to the smallest bulk, compatible with the requisite details for computing solar, astral, and lunar obser-

1 Copy of Raper's Navigation.

2 Esquimaux vocabularies.

(Signed) John Rae.

Hudson's Bay House, 27th October 1854.

MEMORANDA regarding the Efficient Equipment of the Expeditions to be sent in search of Captain Collinson's party on the Arctic Coast, and of any further Particulars touching the Fate of Sir John Franklin and his People.

There were three boats loads of provisions sent to McKenzie River district last summer, on account of Her Majesty's Government, which, if provisions are scarce in the district, should be available for these expeditions. These stores can be replaced from Red River settlement in summer 1855, if requisite.

In the event of there being no spare sails, sheeting, or canvas, at Athabasca, it might be as well that sails of Russia or duck sheeting be made at Red River, and forwarded by sledges to Athabasca.

These sails should be lugs, two for each boat, and of a size to suit a boat 22 feet of keel in length, and 7 feet 6 inches beam.

William Ouligbuck should be sent from Churchill for the canoe party by the Back River; and, if no other interpreter can be procured, one of the Churchill Esquimaux might accompany Ouligbuck, whose services would be useful with

the boat party down the McKenzie.

An assortment of beads, files, knives, daggers, thimbles, fish-hooks, needles, hoop iron, axes, ice chisels, &c., should be carried to the sea by each party for presents to and to barter with the Esquimaux.

One or two of the Esquimaux of Back River should be engaged by promise

of large reward to accompany the canoes to the sea, and point out the scene Expedition to the Mouth of the

Among the men known to me at Red River and elsewhere whom I would

recommend to be engaged on this important service, are,—
Thomas Mistegan, steersman of boat "Norway House;" Murdoch McLellan, middleman, ditto; John Fidler, steersman of boat "Red River;" James Johnston, bowsman and fisherman, ditto; John McDonald, middleman, ditto; Jacob Beads, bowsman and carpenter, ditto; Charles Kennedy, bowsman and carpenter, ditto; Samuel Sinclair, ditto, ditto; Henry Fidler, middleman, ditto.

Mr. Bernard Ross, in McKenzie River, has some knowledge of astronomy,

and can take and compute observations for latitude and chronometers.

Chief Trader Anderson, in charge of the same district, knows, I believe, how to use the sextant.

·Hudson's Bay House, 27th October 1854. (Signed) JOHN RAE. Back River.

No. 14.

SIR, Admiralty, November 7, 1854.

With reference to your letter of the 31st ultimo, respecting the two expeditions to be fitted out for the Arctic regions, under the directions of Sir George Simpson, to be sent in search of Captain Collinson and H.M.S. "Enterprize," and of any further traces of Sir John Franklin's party, also enclosing a list of instruments, &c., required for the expeditions, I am directed to acquaint you that the articles required were sent to the Hudson's Bay House on the 2d instant.

My Lords take this opportunity to express to the Governor and Committee of the Hudson's Bay Company how sensible their Lordships are of the exertions made by the Company on this occasion, and how much the public service has been promoted by the promptitude and energy with which the suggestions of this Board have been met by the Company

W. G. Smith, Esq., Hudson's Bay House.

(Signed) W. A. B. HAMILTON.

No. 15.

Admiralty, November 8, 1854. SIR,

Mr Lords Commissioners of the Admiralty having received authentic accounts of the safe arrival of H.M.S. "Enterprize" in Clarence Harbour in August last, I am to inform the Governor and Committee of the Hudson's Bay Company that there will not now be any necessity for sending an expedition to the Mackenzic River.

Allen Barclay, Esq., Hudson's Bay House.

(Signed) W. A. B. Hamilton.

No. 16.

Hudson's Bay House, November 9, 1854. Sir, I have to acknowledge your letters of the 7th and 8th instant.

The Governor and Committee will forward to Sir George Simpson, by the mail of to-morrow evening, a copy of your letter of the 8th, recalling the instructions for sending an expedition down the Mackenzie River; and as I presume that the Lords Commissioners of the Admiralty will not consider it necessary to keep in depôt any store of provisions, clothing, &c., in that district, I should be glad to receive an authority for their being taken over by the Hudson's Bay Company at an estimate of their value according to their condition (as arranged in Mr. Osborne's letter of the 5th December 1853, respecting a previous store of similar articles), after the expenditure required for the expedition down the Back River can be ascertained.

Expedition to the Mouth of the Back River.

I shall be obliged by an early answer, that I may be enabled to write to Sir George Simpson by the mail of to-morrow, if possible, which, from the course of communication with that district, may save a year in getting the matter adjusted.

W. A. B. Hamilton, Esq., &c. &c. &c. Admiralty.

I have, &c. (Signed) A. Colvile, Governor.

No. 17.

Ix reply to your letter of this day's date, requesting an authority for the Hudson's Bay Company to take over, at an estimate of their value, and according to their condition, the store of provisions, clothing, &c., in depôt in the district of the Mackenzie River, Lam desired to state, for the information of the Governor and Committee of the Hudson's Bay Company, that their Lordships entirely concur in the said proposition.

A. Colvile, Esq., Hudson's Bay House. (Signed) I am, &c.
J. J. Dyer,
Pro Secretary.

No. 18.

Sir, Hudson's Bay House, December 7, 1854.

I am directed by the Governor and Committee of the Hudson's Bay Company to enclose, for the information of the Lords Commissioners of the Admiralty, copies of the instructions given by Sir George Simpson, for equipping the expedition to the mouth of the Back River in search of further information respecting the fate of Sir John Franklin, and the crews of the "Erebus," and "Terror."

The Governor and Committee think that Sir George Simpson has done all that was in his power towards this important object, and trust that it will receive the approbation of their Lordships.

W. A. B. Hamilton, Esq. &c. &c. &c. Admiralty.

I have, &c.
(Signed) W. G. Smith,
Assistant Secretary.

Copy of a Letter from Sir Geo. Simpson to Messrs. James Anderson, and James Green Stewart, Honourable Hudson's Bay Company's Service, Northern Department, Rupert's Land, dated Lachine, 18th November 1854.

DEAR SIRS,

The mystery which had so long enveloped the fate of the expedition commanded by Sir John Franklin having been partially solved by the information given by the Esquimaux last winter to Dr. Rac, Her Majesty's Government has decided that an effort shall be made to follow up the clue thus unexpectedly obtained, and at the same time to rescue the survivors, if any, of the party of whites who were seen near the outlet of Back's River, or at least to procure any records they may have deposited at the place where they are reported to have

perished.

The execution of this deeply interesting service has been confided by Her Majesty's Government to the Hudson's Bay Company and their officers, and I have now to inform you that you have been appointed to the first and second command, respectively, of the expedition which is to be employed upon it. Her Majesty's Government lay much stress on the selection of the persons who may be honoured with this command, and in nominating you I have had in view your tried zeal, discretion, and perseverance in surmounting difficulties, as well as your experience in dealing with the native tribes, and the important fact that you are inured to the hardships and perils which must necessarily attend a service of this description.

2. Before proceeding to detail the organization of the proposed expedition, I Expedition to the will briefly state its scope and object. By the annexed copy of Dr. Rae's report to the Sccretary of the Admiralty, it appears that last spring, while at Pelly Bay, he met some Esquimaux, who informed him that in the spring of 1850, some of their tribe who were hunting at King William's Land, saw a party of forty white men travelling southwards towards the Arctic coast, dragging with them a boat and sledge; that they reported their ships had been lost in the ice, that they appeared to be starving, and that later in the same spring their bodies were found by the Esquimaux, some on the mainland, and some on an island at a day's journey distant from the mouth of a large river called Oot-ko-hi-ca-lik, which there is little doubt is Back's River. Dr. Rae did not meet with any of the Esquimaux who had seen the white men, but from those who gave the information he purchased various articles of silver plate, &c., which had been in possession of the unfortunate party, bearing the names and initials of officers belonging to the missing expedition. It is under these circumstances the British public and Her Majesty's Government are anxious that the spot indicated as that at which was closed the career of so many of our gallant countrymen should be explored, in order to test the accuracy of the information already obtained, and to gather, if possible, further details, by the discovery of any written records which may have been deposited on the spot, and which, possessing no value in the eyes of the natives, possibly remain untouched, hearing at the same time particularly in mind the faint hope that

some of the party may have survived who may yet be rescued.

3. It is proposed that the expedition to be employed on this service shall be assembled and organized at Great Slave Lake (Fort Resolution) in June next, from whence it will descend Back's River to the coast, and after exploring the mainland and islands, and communicating with the natives, retrace its steps up the river in sufficient time to reach winter quarters at the east end of Great Slave Lake. As almost the whole navigation is river-way, it is proposed that, instead of boats, the expedition shall make use of canoes, to be constructed at Fort Resolution and Athabasca during the ensuing spring. These canoes Dr. Rac recommends should be rather shorter than the usual north canoe, but of the same breadth of beam, &c. The party is to be composed of two officers, twelve canoe-men, and two Esquimaux interpreters and hunters. You must take your departure from Fort Resolution immediately the navigation of Great Slave Lake opens; and I think you should employ three canoes, bearing the fourth as a reserve in case of accidents. My reason for recommending the use of three canoes, although you have only crews for two, is, that it is very desirable you should take with you as large a supply of provisions as possible, and you will be sufficiently well manned for descending the current. On reaching the coast, one cance should be deposited in a place of safety, available in case of accident to the other two while exploring the coast and i slands; and when ascending the river on your return, your cargoes will be so much reduced, that two canoes will be ample for your conveyance.

4. It will be an important part of your duty to open a communication with the Esquimaux, and particular inquiry should be made for any who may have seen the party of white men in 1850. In the first instance, you must endeavour, by those means which your experience in the Indian country will suggest to you as most effectual, to secure the good will, and afterwards, by the offer of liberal rewards, draw from them all the information they possess. On your way down the river, you should induce two or three of the Esquimaux with whom you may meet to accompany your party to the coast, as their presence would greatly facilitate your intercourse with those you might subsequently fall in with. To secure this point, and, in fact, in all your dealings with the natives, you must treat them with great liberality, allowing no mere consideration of outlay to deprive you of any the most remote chance of furthering the objects

of your expedition.

5. On receipt of this despatch, Mr. Anderson will resign the important charge he now holds in McKenzic River to any officer who may be on the spot, to relieve him of it (in which, as in all other respects, the Company's interests are to be made subservient to those of the expedition), and proceed without delay to Slave Lake, where it is to be hoped he may arrive before the navigation opens, otherwise, so essential is it to take advantage of every day of the brief

Back River.

Expedition to the Mouth of the Back River.

Arctic summer, Mr. Stewart must proceed without him in the chief command of the expedition, selecting any person who may be at hand for his second.

Mr. Stewart, when this reaches him at Fort Carlton, by the hands of a party who will be sent thither from Red River Settlement en route to join the expedition, will likewise resign his charge to his assistant, and accompany the Red River party to Athabasea. It is intended he shall be joined by post-master William McKay, now at Egg Lake; but failing him, Mr. Stewart may select and take with him any properly qualified clerk or post-master within reach, whose duty it will be to assist in the preliminary arrangements at Athabasca and Great Slave Lake, and in the event of either Mr. Anderson or Mr. Stewart being prevented proceeding on the expedition, he will accompany the other as Should be not be wanted in that capacity, he is to proceed in the course of the summer to the cast end of Great Slave Lake with a boat laden with provisions, warm clothing, net thread, and ammunition for the use of the expedition on its return from the coast, such supplies to be furnished from those in depôt at the company's posts in McKenzie, and for their own trade or for Her Majesty's Government, from Athabasca or other neighbouring districts, on which point you must make the necessary arrangements before leaving the coast. Another heat's cargo of the same description of supplies will be forwarded from Norway House next summer as far as Fort Resolution, where they will be held as a reserve for the expedition, subject to your orders. In the crew of the boat which is sent to meet you at the east end of Slave Lake, should be two good deer hunters, whose services may be turned to profitable account.

6. As soon as Mr. Stewart reaches Athabasca, he must see two canoes built, and also forward instructions to Fort Resolution to build two more there.

The despatches for Mr. Anderson, which he will convey as far as Athabasca,

should be from thence forwarded to that gentleman at Fort Simpson, without

the loss of a single day.

7. Instructions have been transmitted to Churchill to forward from thence to Athabasca this winter the Esquimaux interpreter William Ouligbuck, and another Esquimaux, who on an emergency could also act as interpreter. The remainder of your party will consist of men now at Red River and Norway House, who have been with Dr. Rae, and who will no doubt be willing to join in this service; there will also be forwarded from hence three of our most experienced and trustworthy Iroquois voyageurs. Should any of the men on whom we rely to make up the party not be forthcoming, you are at liberty to avail yourselves of the services of any of the company's servants in McKenzic River, Athabasca, or elsewhere, who may be qualified for, and willing to enter upon such duty, for which they will be entitled to the same scale of remuneration as those men who are specially engaged.

8. By Ouligbuck's party there will be forwarded from York Factory to Athabasca a Halkett's india-rubber boat, left there by Dr. Rae, which may prove useful; also an assortment of articles suitable for presents to the Esquimaux, principally the finer descriptions of iron works. Similar assortments, as also some tea, chocolate, sugar, and tobacco will be forwarded from Norway House

and Red River Settlement.

9. By the foregoing scheme of operations, you will observe it is supposed you will accomplish the objects of the expedition in the course of one summer, but in case you may find that impossible, and that there are sufficient grounds to justify your prolonging the search to a second season, you should be prepared to pass the winter of 1855-6 on the coast, renewing your explorations in spring and summer, and returning to Athabasca in the autumn of 1856. If, in your opinion, it would be incurring too much risk to endeavour to maintain so many people on the coast through the winter, you are at liberty to send back one canoe and some of your men, and it is left discretionary for one of yourselves to return at the same time, as health and other circumstances may seem to render expedient. You will of course take care to be well provided with arms, ammunition, and nets, and in the event of your wintering on the coast, you should follow the example of Dr. Rae in eking out your store of provisions by such additions as the meagre resources of the country may afford.

10. There are forwarded herewith a small assortment of astronomical instruments and some charts, which have been furnished by the Lords of the Admiralty, for the use of the expedition, and which at the conclusion of the service are to be returned. You will of course keep a detailed journal of your proceedings,

take observations for latitude and longitude as frequently as possible, and as far Expedition to the as your opportunities admit, collect information respecting the country you may visit likely to be of interest to the scientific world, bearing in mind that such matters are of secondary consideration, and must not be allowed to interfere with the main objects of your expedition. Should you discover any traces of Sir John Franklin's party, you will carefully collect and bring back with you whatever may be portable, more especially manuscripts; such articles will most probably be found in the possession of the natives, from whom they should be purchased at any cost. Should you fall in with the remains of any of the unfortunate men who are reported to have perished on the Arctic coast in the spring of 1850, you will have them decently interred, erecting over them a cairn of stones to mark the spot, in which should be deposited a written memorial of all that is known of their career and melancholy fate.

11. Having gone with sufficient detail into the arrangements of the expedition, I will conclude by stating that your proceedings will be watched with deep interest by the whole civilized world. The Lords Commissioners of the Admiralty, in addressing the Company on the subject, desire that those who may be selected to serve on this expedition may be assured that it is the wish of the British Government, and its declared intention, to pay liberally for the service to be rendered, and to reward specially any acts of signal daring and distinguished merit. As a further incentive, if any be wanting, I may add that the Governor and Committee, already cognizant of your past meritorious conduct, have it in contemplation to promote you both in their service in the course of the present winter; and, from their wonted liberality, I feel assured they will mark in a substantial manner their appropriation of any extraordinary, real will mark in a substantial manner their approbation of any extraordinary zeal manifested on the present occasion. Most of the men to be employed on the expedition have previously served under Dr. Rac, whose admirable tact in the command of his people is proverbial, and was highly conducive to the success of his various expeditions. You cannot do better than follow his example on this point, treating the men with kindness and consideration, and maintaining subordination more by your influence over them than by a resort to strict discipline. I have so much confidence in your long experience in the country that I feel it unnecessary to caution you against incurring needless perils in the prosecution of this service; at the same time I rely on your sparing no efforts to distinguish yourselves by success, and so as to earn for the Honourable Company and their officers the approbation of Her Majesty's Government and the English public.

With the most sincere good wishes for your safety and success,

I remain, &c. G. SIMPSON. (Signed)

Mouth of the

Back River.

Extract of Letter from Sir George Simpson to Mr. James Green Stewart, dated Hudson's Bay House, Lachine, November 18, 1854.

"By my official letter addressed to Mr. C. J. James Anderson and " yourself, you will see that a party of men for the expedition will be sent from Red River, and that Post-master W. McKay is to accompany them. "When that party reaches Carlton, you must lose no time in your preparations, "but, making over your charge to any person Mr. Ballenden may send to relieve you, or if no one be sent, to your assistant (Spencer), push on vigorously with them to Athabasca, from whence you are to forward the " dispatches for Mr. Anderson without loss of time.

[&]quot;You are left a full discretion as to the employment of the people who accompany you at Athabasca and Fort Resolution before the navigation opens, and as to all minor details and arrangements. You will be able to proceed from Athabasca to Fort Resolution some time before you can get through Great Slave Lake, but everything should be perfectly ready to make a start the very first day the lake breaks up, whether Mr. Anderson has arrived or not. The success of the expedition will depend very much on your forethought and judgment in the arrangements you make for providing " against every possible contingency, and until Mr. Anderson joins you, these " arrangements must be made on your own sole responsibility; so that should " anything miscarry through defects therein, your reputation will suffer. The

Expedition to the Mouth of the Back River.

" construction of the canoes should claim your particular attention; and you " must consider the chances of your wintering on the coast in 1855-6, and " make provision accordingly, taking care your party are properly armed and " supplied with ammunition, net thread, tobacco, and other matters which your " experience will suggest. You should also decide where your reserve stores " of provisions are to be deposited, so that you may know where to fall back " upon them, and when the boat under McKay shall proceed to meet you on

"I hope Ouligbuck's party from York and Norway House, with the supplies

"they are taking on, may reach Athabasca soon after yourself.
"You will understand you have carte blanche to draw on any post within " reach for supplies of goods or provisions, or for the services of the Company's " servants; nothing is to interfere with the efficient equipment and organization " of the expedition?

> Hudson's Bay House, Lachine, Nov. 18, 1854.

DEAR SIR,

THE enclosed copy of an official despatch, addressed to Messrs. Anderson and Stewart, will make you acquainted with the arrangements connected with the expedition to be employed next summer to visit the Arctic coast at the outlet of Back's River, in order to follow up the search for Sir J. Franklin's party at the point where it was reported by the Esquimaux to Dr. Rae forty persons perished in 1850. This important service, which excites the most lively interest in England and America, has been left by Her Majesty's Government entirely in the hands of the Company and its officers, and as that circumstance has been publicly announced, I trust no effort will be spared in this country to carry out the arrangements with a zeal and completeness that shall redound to the credit of the Company's service.

The following men who have served under, and are recommended by, Dr. Rae, you will have to engage on any terms that will be a sufficient inducement for them to join this expedition, viz. John Fidler, James Johnston, John McDonald, Jacob Beads, Charles Kennedy, Samuel Sinclair, and Henry Fidler. If any of them are not forthcoming, you must replace them by the very best men for the work who can be found in the settlement; if accustomed to canoes,

it would be desirable.

With as little delay as possible after this reaches you, I hope not exceeding two days at the utmost, the people engaged by you, with four Iroquois canoemen, who will be sent from hence, should be dispatched for Carlton, where they will place themselves under the orders of Mr. Stewart, who will lead the party for the remainder of the journey to Athabasca. There is also to be attached to the expedition, Post-master William McKay (a son of James McKay, the old Saskatchewan guide, and now either at Egg Lake or Touchwood Hills), who will either accompany Mr. Stewart's party or that from York with Ouligbuck the Esquimaux interpreter, as may be most convenient, which will depend on where he may happen to be stationed; the York party will of course be later than Mr. Stewart and follow the usual route from Norway House via Moose Lake and Cumberland. You must make the best arrangements in your power to supply Post-master McKny's place, and also, if you can, send some person to succeed Mr. Stewart at Carlton, who might take charge of the party of servants from Red River for the expedition. If you have no one to send, Spencer must take charge of Carlton until Mr. Sinclair can make better arrangements.

You will forward by the expedition servants to Athabasca, an assortment of goods suitable for trade with the Esquimaux, consisting of beads, files, knives, daggers, thimbles, fish-hooks, needles, axes, ice chisels, &c., also some tobacco, tea, chocolate, and sugar, and you should see that the men are properly

equipped for the service, in as small a compass as possible.

Next summer it will be necessary to forward an additional boat with the Postage la Loche Brigade laden with supplies for the expedition, say pemmican, flour, tea, sugar, net thread, ammunition, two or three bales of blankets and warm clothing, and such other articles as your experience may point out as likely to be required in the event of the party remaining out two the cartesian at about in 1897-8- James Beaus (307) This cargo is to be deposited at Great Slave Lake, and held subject Expedition to the Mouth of the

to the orders of Messrs. Anderson and Stewart.

With this general outline of the arrangements, aided by my instructions to Messrs. Anderson and Stewart, I leave you all matters of detail, for giving them effect as far as they depend on you, relying with confidence on the zeal and experience of yourself and all other of the Company's officers to do all that

may be possible to ensure the success of the undertaking.

I transmit this packet under the charge of Mr. James Bissett, clerk of the Company's service, who will start from hence to-morrow, accompanied by four Iroquois canoe-men, viá St. Paul for Red River, where I trust they may make an early arrival. The letters for York and Norway House should be sent forward immediately, so that the people and supplies to be provided from those places may reach Athabasca before the navigation opens, which can only be accomplished by great promptitude in making the arrangements, and diligence on the march.

A duplicate packet will be despatched in the course of a few days by mail, via St. Paul; and so important is this service, that you will be pleased to send expresses with the duplicate letters to Carlton and Norway House, in case of

any accident to the originals.

Mr. Bissett is to return by the same route he goes up by.

I remain, &c.

GEORGE SIMPSON. (Signed)

John Ballenden, Esq., Fort Garry, Red River Settlement.

EXTRACT of LETTER from Sir George Simpson to George Barnston, Esq., dated Lachine, 18th November 1854.

"THE unexpected information respecting the fate of Sir John Franklin's " party, which was conveyed to England by Dr. Rae, has created great sensation. Her Majesty's Government immediately decided, in accordance " with the public sentiment on the subject, that an expedition should be sent " next summer to the mouth of Back's River, to make a search for traces of " the party of whites who, it is reported, perished there in 1850. The mode of carrying out this service, and all the arrangements connected therewith, " have been left entirely to the Company, the Government undertaking to " defray all expenses, and to reward distinguished merit, on the part of the Company's people employed thereon.

"The scheme of the expedition which has been decided on, is to organise a party of two officers, twelve canoe-men, and two Esquimaux interpreters, at Great Slave Lake, in June next, who will proceed in three canoes down " Back's River to the coast, to explore the mainland and adjacent islands, and " communicate with the Esquimaux, returning to Great Slave Lake the same " season, if possible. The officers appointed to this duty are Chief Trader Anderson and Mr. J. G. Stewart. Among the men recommended by "Dr. Rae are two who were with him, and now at Norway House or the " adjoining Mission village, viz., Thomas Mistegan and Murdoch McLellan, " and I have to beg you will immediately secure their services for this new "expedition by the offer of such wages as may be a sufficient inducement for

I fix no limits; you will understand the men are wanted, " them to join it. and act accordingly.

"They should be in readiness to proceed to Athabasca in company with "William Ouligbuck and another Esquimaux interpreter, whom Mr. Mactavish," " in the accompanying packet to his address, is instructed to forward to Norway

House with the least possible delay.

"Ouligbuck's party will bring with them some supplies for the expedition, and from Norway House you will forward three or four 'pieces,' consisting of goods suitable for traffic with the Esquimaux, say, beads, files, knives, "daggers, thimbles, fish-hooks, needles, axes, ice chisels, and such other articles as your experience will suggest; also some tobacco, tea, and sugar. " If either of the two men pointed out by Dr. Rae are not forthcoming, you " must endeavour to supply his place by some really good hand. Thomas

" Mistegan is reported to be a trustworthy pushing fellow, and I presume

-i actus "Unch" bound me Torish _ Rupedy Ho - 1897-8

Back River.

Expedition to the Mouth of the Back River.

" would be qualified to have charge of the party from Norway House to " Athabasca; but if you think otherwise, you must send with them William " Anderson, or any other good man about, in whom you have confidence, and " who could expedite the march. At Athabasca they will find Mr. Stewart, " who will arrive there before them with a party from Red River, viá Carlton and Rapid River, and under whose orders they will act.

"In all the arrangements which devolve upon you, you have carte blanche to carry them out in the manner you think most likely to ensure success, without reference to expense or the inconvenience that may be occasioned " to the Company's service, as we are pledged to Her Majesty's Government

" to use every exertion to carry out their views.

"An extra boat is to accompany the Postage la Loche Brigade next summer " laden with provisions, clothing, &c., for the expedition, which are to be deposited at Great Slave Lake, subject to the orders of Messrs. Anderson and Stewart.

"On Mr. Anderson's withdrawal from Mackenzie River, Chief Trader " R. Campbell will succeed to the charge, unless his services be required on "the expedition, in which case Mr. Anderson is authorized to employ him " thereon, and make some other arrangement for the charge of the district."

EXTRACT OF LETTER from Sir George Simpson to William Mactavish, Esquire, dated Lachine, 18th November 1854.

"Her Majesty's Government have decided that an expedition shall be " forwarded to the mouth of Back's River next summer, to prosecute the " search for the remains of Sir J. Franklin's party, at the point where, according " to Dr. Rae's information, they were last seen by the Esquimaux. The organi-" zation and entire management of this expedition is confided to the Company. " It is to start from Great Slave Lake in June next, under the command of " Chief Trader J. Anderson (a) and Mr. J. G. Stewart, the party to consist of " twelve men and two Esquimaux interpreters, in three canoes. We require for "this expedition the services of William Ouligbuck, Dr. Rae's interpreter, who I " have to beg you will summon from Churchill with all possible despatch, and " forward to Athabasca this winter, where he will find the expedition party " assembled. He should be accompanied by another Churchill Esquimaux, who " could on an emergency also act as interpreter. The main object of the " expedition being to communicate with the Esquimaux tribes on the coast, it " would be imprudent to trust to one interpreter. "Dr. Rae states he left a Halkett india-rubber boat at York, which you will

" forward to Athabasca by Ouligbuck's party; you will likewise forward by " them, for the use of the expedition, an assortment of portable goods suitable for " presents to, and traffic with the Esquimaux, consisting of beads, files, knives, "daggers, thimbles, fish-hooks, needles, axes, ice chisels, &c. &c., say to the " extent of two "pieces" or more, if the party can convey them, bearing in mind

" the necessity of their making an expeditious march to Athabasca.

" To this assortment should be added a moderate supply of tea, chocolate, and " sugar, and any portable articles belonging to Dr. Rae's late expedition, which " you may think likely to be serviceable.

" At Norway House, Ouligbuck's party will be reinforced by two men for the " expedition, Thomas Mistegan and Murdoch McLellan, their loads being " increased by a supply of tobacco, and another assortment of articles for trade " with the Esquimaux.

" The Government desire that no expense be spared in carrying out this " undertaking, and you will act accordingly, forwarding everything your experi-" ence may suggest as necessary or desirable; and in order that Ouligbuck may not be delayed on the march by being overloaded, you may send as large a " party with him as may appear desirable, the employment of two or three extra " men and dog-sleds being of no consideration as compared with the gain of a few " days on the journey to Athabasca."

DEAR SIR.

Hudson's Bay House, Lachine, November 18, 1854.

Expedition to the Mouth of the Back River.

THE services of Mr. Stewart being required on an expedition to the Arctic coast next summer. I have directed him on receipt of my despatches to proceed forthwith from Carlton to Athabasca, making over his charge to any officer Mr. Ballenden may send from Red River to relieve him, or, if none be sent, to his assistant Spencer, until you can make other arrangements.

Further details of the expedition will reach you from other sources; the Government has placed it entirely in the hands of the Company, and all their resources are to be made available for this important service. In whatever way you can render any assistance to the undertaking, I count on your cordial co-operation. The officers commanding the party, Messrs. Anderson and Stewart, have carte blanche to call upon every district within reach to contribute goods and people when required.

William Sinclair, Esq., Fort Edmonton, Saskatchewan District. I remain, &c. (Signed) George Simpson.

Dear Sir,

Hudson's Bay House, Lachine, November 18, 1854.

I see to refer you to Mr. Stewart for information respecting an expedition to be fitted out in the country next season, and placed under the joint charge of Mr. Anderson and himself, for the purposes of making a search for traces of Sir John Franklin's party at the mouth of Back River; the party are to rendezvous at Great Slave Lake, in time to start from thence for the coast as early as the navigation admits.

Mr. Stewart is to get two canoes built at Athabasca, and two are also to be constructed at Fort Resolution, and I have to beg you will tender him your best assistance in this, as in all other arrangements connected with the expedition, bearing in mind that everything is to give way to this important undertaking. In the event of the services of any of the officers or servants in Athabasca district being required for the expedition, Mr. Stewart is authorized to avail himself of them.

Mr. Stewart and a party of men will proceed to Athabasca this winter; and a second party with Ouligbuck, the Esquimaux interpreter, will be sent from York and Norway House, and I hope will be with you sometime before the navigation opens.

John Bell, Esq., Athabasca.

I remain, &c. (Signed) George Simpson.

DEAR SIR,

Hudson's Bay House, Lachine, November 18, 1854.

Mr. Stewart will acquaint you with the arrangements that have been made respecting an expedition to be forwarded, by way of Back's River, to the Arctic coast next summer, to search for traces of Sir John Franklin's party at the place they were last seen, of which Mr. Anderson and Mr. Stewart have the command.

Mr. Stewart, with a party of men engaged for this service in Red River, will proceed to Athabasca this winter; and a second party, with Ouligbuck, the Esquimaux interpreter, will also be forwarded thither from York. To both of these parties you will be pleased to render every necessary aid and facility for the expeditious prosecution of their march, it being very important they should reach Athabasca some time before the navigation opens. In whatever way you can facilitate the arrangements of the expedition, you will be pleased to do so, as Her Majesty's Government have placed the entire management of this undertaking to the zeal and experience of the Company and their officers.

I remain, &c

George Deschambeault, Esq., Ile à la Crosse, English River: (Signed) George Simpson.

Expedition to the SIR, Mouth of the Back River.

ments, charts, &c., furnished by H.M.'s Government

New York, December 17, 1854.

WE yesterday received, per the "Asia," the Assistant Secretary's favour of the 3d instant, on the exhibition of which to our Collector of Customs, a free Contents:-Instra- permit was at once granted for the box and parcel forwarded by Messrs. Moiver; and getting possession of them without any delay, we were enabled to forward them by express to Sir George Simpson last evening. He should receive them to-morrow morning.

We are, &c. (Signed) Maitland, Phelps, & Co.

A. Barclay, Esq., Secretary, Hon. Hudson's Bay Company, London.

No. 19.

Hudson's Bay House, December 11, 1854. SIR. With reference to my letter of the 7th instant, on the subject of the expedition to the mouth of the Back River, I am directed by the Governor and Committee of the Hudson's Bay Company to inform you, that they have this day received advices from Sir George Simpson, stating that Mr. Bissett, of the Company's Service, and three Iroquois voyageurs, left La Chine at 4h. A.M. on the morning of the 21st ultimo, for Red River Settlement, via the Minesota Territory, U.S., and that they had reached Chicago on the morning of the 25th.

W. A. B. Hamilton, Esq., Secretary, &c. &c. Admiralty.

I have, &c. W. G. SMITH, (Signed) Assistant Secretary.

(Signed)

R. OSBORNE.

No. 20.

Admiralty, December 12, 1854. SIR. I HAVE received and laid before my Lords Commissioners of the Admiralty your letter of the 7th instant, enclosing copies of the instructions given by Sir George Simpson for equipping the expedition to the mouth of the Back River, in search of further information respecting the fate of Sir John Franklin and the crews of the "Erebus" and "Terror;" and I am directed to express their Lordships' thanks to the Governor and Committee of the Hudson's Bay Com-

pany, and to acquaint you that my Lords are much satisfied with the instructions issued by Sir George Simpson, and the arrangements he has made.

W. G. Smith, Esq., Hudson's Bay Company.

P.S.—I have further to thank you for your letter of the 11th inst., reporting the departure of Mr. Bissett and three voyageurs from the Red River Settlement.

VI.

Behring Straits Expedition.

From Captain Houstoun to the Secretary of the Admiralty.

Her Majesty's Ship "Trincomalee," San Francisco, September 20, 1854.

SIR,

(Received November 8.) I have the honour to inform you that, in obedience to the orders of my Arrival: Lords Commissioners of the Admiralty, directing the Commander-in-Chief in Port Clarence. the Pacific to detach a ship of his squadron to reach Port Clarence at the opening of the season, viz. the 25th of June, Her Majesty's Ship under my command arrived in that port on that day. We found the "Rattlesnake" there, Commander Trollope's arrangements for wintering in Port Clarence, all well. instead of Grantley Harbour, had been most successful.

The four live cattle and twenty live pigs, with vegetables (potatoes, onions, and pumpkins), which we got at Honolulu, reached in the best condition: the fodder for the cattle being nearly expended, I recommended Commander Trollope to use them for his ship, reserving the pigs for the "Plover:" this was

The "Rattlesnake" made a trip to Point Spencer, for a supply of drift-wood for the house which their Lordships have directed to be built on the spit of Grantley Harbour. On her return, we gave her all the assistance she required, viz. watering her, making good her defects, and exchanging officers and men; and on the 15th of July she sailed, hoping to be of use assisting the "Plover."

On that day Mr. Kellard, our carpenter, with eight of his crew, and other artificers landed to work at the house during the absence of Mr. Oliver, the

carpenter, and the artificers of the "Rattlesnake.

On the 17th I started, accompanied by Mr. Norway, the master, and other officers, with our gig and second cutter and their crews, and a baidar with an Indian guide, to go up the river Age-e-puk and elsewhere, on a discovery and surveying trip; we were not fortunate, although away 14 days; we had such very bad weather that we did not get more than 50 miles from the ship, and whenever we particularly wanted the sun it did not show. The sea, which gets up in Grantley Harbour, and also in the lake before you enter the river, is a very trying one for boats.

We observed, in all directions, coal. We were successful in our sport, so far Coal. as grouse, ptarmigan and plover, but only saw two deer; we shot a few hares also. We returned to the spit house in the night of the 31st of July, and very early on the 1st were surprised and delighted at the arrival of the "Plover:" (she had seen nothing of the "Rattlesnake"). Her commander, officers, and men generally were in the best health; they had experienced the most severe winter, which was concluded by the ice entirely disappearing days before it

usually commences even to move.

I gave Commander Maguire a copy of their Lordships' orders: after due Commander Maguire, liberation he determined to return to Point Barrow for another winter; I con"Flover." deliberation he determined to return to Point Barrow for another winter; I con-It is undoubtedly possible that the "Enterprise" may fall back on Point Barrow; we know it is an open season thereabouts; it may not be on the Atlantic side.

Commander Maguire and every one of the officers of the "Plover" were perfectly satisfied with the state of their ship, as to her capability of returning. She makes no water, and although it is true she has some bad timbers, her three and a half-inches of doubling is perfectly sound, as are her many strengthening pieces. We then commenced victualling and storing her, supplying the place of such men as were invalided or desirous of leaving, and making good her defects; these were entirely blacksmiths, and confined to the wear of her heating apparameters. ratus, funnels, forge, &c. VI.

5 Q 4

The provisions we gave her were of the very best description, especially Hogarth's preserved meats, and the very superior bread made for Her Majesty's ships on this station, by Mr. Walker, the contractor at Valparaiso.

ships on this station, by Mr. Walker, the contractor at Valparaiso.

During all the time the "Plover" was at Port Clarence, her crew were on fresh provisions, and they took away six very large hogs, with potatoes,

onions, &c.

Commander Trollope. Her Majesty's Ship "Rattlesnake" It was not until Saturday the 12th, that the "Rattlesnake" returned; I had been more than usually anxious for her, for she had all the "Plover's" letters. I then arranged with Commanders Maguire and Trollope, that Saturday the 19th should be the day of departure, that is, for the "Trincomalee" and "Plover." I thought we could afford that time for writing letters, and relaxation and change, so necessary, especially for the "Plover's" crew after their long isolation, and on that morning we both started. The wind was favourable for the "Plover," and so it remained the next day, and I have every reason to think she made good progress, and I calculate she would get into her winter quarters easier and earlier than in either of the preceding years.

As the wind was contrary for us, after going a few miles down the bay, we anchored, getting away with a north-westerly wind early on the morning of

the 21st, and arrived in this port on Monday the 18th instant.

Lieutenant Moore and Mr. (now Lieutenant) Gordon.

Lieutenant Moore, invalided from "Rattlesnake," and Mr. Gordon, mate, returning home from the "Plover," being desirous of getting to England with all despatch, I have given them permission to go viâ Panama, and take advantage of their doing so, to forward in their charge, this letter, and all the Arctic Despatches we have. Mr. Gordon's long service in the "Plover," in the arctic seas, especially the two last years, wintering at Point Barrow, have given him great opportunities of acquiring much valuable information and great experience, which he has not failed to profit by, and their Lordships may depend upon his opinions and statements.

He has generally been an active participator in all extra and detached and

difficult services.

I have, &c.
(Signed) WALLACE Houstoun,
Captain.

The Secretary of the Admiralty.

Proceedings of Her Majesty's Discovery Ship "Rattlesnake," Commander HENRY TROLLOPE.

Commander Trollope to the Secretary of the Admiralty.

(No. 4 of 1854.)

Her Majesty's Ship "Rattlesnake," Port Clarence, Bherings Straits, July 6, 1854. (Received November 17, 1854.)

Sir, 1. I BEG to acquaint you for the information of my Lords with the proceed ings of H. M. Sloop "Rattlesnake," since the 4th September 1853. H. M. S. "Amphitrite," Captain Frederick, sailed from Point Spencer on Tuesday 6th September. On Thursday 8th the "Koh-i-noor," (George Devine, Master,) a The "Koh-i-rolonial trading schooner of 135 tons, arrived, and I took advantage of her return trader. to Hong Kong to write, and enclose a paper which her supercargo, Mr. Gustav Overbeck, had copied from some notices in the possession of the natives near Serdze Kamen, on the coast of Asia; the existence of these papers in French and Russian is so far satisfactory that it proves even in that distant part, so remote from the Kolyma, steps have been taken by the Russians to relieve the crews of any shipwrecked vessels. And as this was made known accidentally, it may be Russian aid. inferred like measures have been taken further west. As the "Koh-i-noor" was not going direct to Hong Kong, but intended to visit an establishment for making cocoa-nut oil, collecting tortoiseshell, &c., at Bornabi, or Ascension, one of the Caroline Islands, I send a copy of the French part of the paper.

" Messieurs les Etrangers,

"Les croiseurs m'ont donné connaissance de votre naufrage près de la " côte de l'empire Russe. C'est pourquoi je vous prie de m'avertir en ecrivant " sur le papier de quel pays vous étes? Quel est le but de votre croisière " sur la mer glaciale? Par quel moyen pensez-vous revenir à votre patrie? Et " ne vous faut-il pas quelque secours?

" (Signed) FERDINAND CHMIELOWSSKIEY."

Sredne Kolymsk, Le 24 Mars 1853.

The "Koh-i-noor" sailed on the 12th September, we also went to Point Jackson and collected a very fine load of timber for building the house, return- Drin timber. ing with it to Grantley North Spit on the 14th September. From being in Port Clarence we derive one great advantage, in being able to go in the ship and collect the drift timber; we can do three times as much work, and the exposure to wet and cold is not to be compared. We went twice to Point Jackson, twice to Point Spencer, and once went outside altogether, for the greater convenience of rafting off timber. During September the weather was generally fine, the prevailing wind N.E., occasionally fresh, but a dry pleasant smooth water wind.

2. On the 5th October we returned from our last loading trip, and found Grantley Harbour partially frozen over; on the 11th we were obliged to discontinue watering from the shore, the streams being frozen, and took up our position for winter quarters in the north-east bight of Port Clarence, in five fathous winter quarters: water; soft muddy bottom, 1,500 yards from the shore, one anchor down, 75 Port Clarence.

fathoms of chain out.

October 15.—Withdrew the carpenters and blacksmith from the house; hauled the pinnace up, and commenced housing in. The weather began to get very cold + 23° Fahrenheit, and I believe we felt it more inconveniently than even in mid-winter, when it was 63° lower, or -40°.

Drift ice made its appearance in Port Clarence, (Grantley harbour was hard frozen over); our boats going to and fro, were obliged to make a circuit occasionally, although with the oars and two spades in the bow as paddles, they were

generally able to get through the sludge and young ice.

October 17. —Lighted the Sylvester stove. Captain Parry in 1821 says that the stove in the "Fury" consumed only five pecks of coal, (or less than 100lbs.) by a constant fire through the 24 hours; but I found that our consumption was far more extravagant; in 10 hours (and I seldom kept it in more) 250lbs, were consumed: for this reason we very seldom burnt coal, but used wood, which, although it did not afford equal heat, was very comforting; but using coal at that rate was out of the question, for we should have had none left by the spring. I cannot help thinking that some error existed in the construction of the stove, for I paid particular attention to it, and had a trustworthy petty officer always in charge; the utmost regard was paid to the directions Messrs. Sylvester gave me, but it always appeared too much heat escaped by the smoke funnel, instead of being distributed through the ship by the hot-air tubes; it was, nevertheless, the great-

est possible comfort and advantage to us.

October 19.—The thermometer went down to + 12°, but on the next day it rose to + 30°, and the change was most grateful, as we had a great deal to do in the open air. We began to procure water by melting snow; with attention, I believe, pound for pound may be produced; that is, allowing the gallon to weigh 10lbs., 100lb. of snow will give 10 gallons of water; I saw this done at the coppers, and never tasted better water. More or less, every 10lbs. of snow will require 10 or 12lbs. of wood: we used pine or fir, and not of very good quality, being, in fact, drift wood, often sodden and decayed. At first we always got the snow from the land; but on one occasion, a very heavy snow drift came on, and it was impossible to go any distance from the ship: we therefore tried the snow from the ice, and found the water equally good. It saved a vast deal of trouble, as instead of going nearly a mile we had only to go 150 yards from the ship. Throughout the winter, and until May 14th, we supplied ourselves with water in this easy manner.

October 28.—The housing in was completed, the sludge and young ice form-

ing so rapidly that boats were unable to leave the ship.

A native, in his caiac, was compelled to take refuge, being unable to get on

shore; two deer were seen on a floc to the southward.

3. October 29.—I regret to state that we lost John Dadd, coxswain of the pinnace; he had been attacked with inflammation of the lungs in the middle of September, and from the first, Mr. Foster, the assistant-surgeon, thought that the symptoms were unfavourable. His excellent conduct in the ship caused him to be deservedly regretted by every one.

October 30.—Ice passing the ship with a strong ebb tide, the cable cutting it

with a loud crashing noise.

October 31.—The native went on shore in his caiac, but a boat with oars could hardly have done so, without wasting much time; I dare say an hour and a half to go less than a mile.

November 4th.—The weather was very mild, thermometer 32°. The ice entirely disappeared from Port Clarence, after having been hemined in with it for

November 6th. - We buried the body of our late shipmate, John Dadd, close to the grave of the surgeon of a French whale ship, Monsieur Morin, of the "Nancy," who died July 9, 1851.

November 7. - The boats went on shore for snow, Port Clarence being still clear

of ice.

On the 8th and 9th, communication was again cut off by the ice coming in from seaward. On the 10th we were visited by the natives with their dogs and sledges, and after this we walked on the ice as on the land; it was to-day six inches thick.

I was desirous to have her head to the N.E. and thought we should have had to cut a dock for her, as she remained for four days with her head E.S.E. hemmed in, the ice not sufficiently strong to bear, although it kept her head in that direction with a canal-like channel astern; but on the second freezing she took up the position, head N.E. without any effort on our part, and so remained throughout the winter.

On the 15th November the cutter and dingy were hauled up on shore, and bant of up with snow. Between the 19th November and the 7th December the

Snow water.

Sylvester's stove.

John Dadd dies.

Natives.

weather was very cold and severe, -29°, -25°, -21°, or 61°, 57°, and 35° below the freezing point.

December 7.—Some of the ship's company performed Sheridan's farce of Winter Amusements. St. Patrick's Day. They succeeded admirably, although we had quite forgotten any dresses for the ladies; the rehearsals and preparation, as well as the acting,

gave us all much amusement and gratification.

December 20.—The tide rose four feet above its usual level, it did not appear to affect the ship, which was borne up by the ice and rose with it, but communication with the shore was almost cut off; the ice broke away from it, and was in some places twenty feet separated; we broke a sledge in trying to land, and were obliged to give it up. At the stage of the control

The site for the house built by the "Plover" in 1850 was not a good one, it was always wet and very inconvenient for communicating with from Port Clarence; it was besides altogether ruinous. I have therefore selected for our house, the days gravelly seed the largest the house the dry gravelly soil near the lagoon, on the northern spit forming . . :

Grantley harbour.

The provisions remaining in the Plover's house have been brought off and surveyed, the lime juice and vinegar were hard frozen, and their strength very much evaporated; the lime juice on being melted made a very pleasant drink, a proof how much its virtue had gone. The vinegar, except two or three gallons in the centre, which appeared the essence, was almost entirely useless. The whole cache has been taken on charge, and will be replaced in the spring, with the exception of pork instead of beef, which is certainly a better meat for a cold

mate. Christmas day fell on Sunday, and on the Monday a very fair game of cricket was played on the lagoon, 11 of a side; in the evening a masquerade took place, in which many characters were admirably sustained, I had great

difficulty in recognizing many.

On the Monday following, New Year's day, the same sort of amusements again took place. During this week I issued our last potatoes, which I had

reserved on purpose.

4. I had heard and read that communication was maintained by means of dogs and sledges, from King-a-ghee near Cape Prince of Wales, with the Diomede Islands and Asia, and as I thought their Lordships would be desirous of having the fact ascertained, I determined to go there and endeavour to cross Behring's Strait, when I might have found out whether the natives near East Cape travel any distance, or whether they could give any sort of information as to Sir John Franklin or those sent in search of him.

I therefore left the ship on the 9th January, 1854, accompanied by Mr. Ste-Commander Trollope. venson, master's assistant; and Too-tar-shik, a native guide; the weather Sledge journey. promised well on our departure, for it was a hard dry day; but on the 10th, 11th, and 12th, it blew so fresh from the S.E. and the snow drift was so heavy, that proceeding was impossible, and we were glad to gain the shelter of a native hut; we had a sledge and eight dogs, provisions for 16 days, and a sledge skin, as it is called, that is, five or six deer skins sewn together, to spread over flexible rods or poles, so as to make a tolerably warm sort of hut for sleeping in at night. I do not estimate the travelling distance at more than 65 or 70 miles, but the snow was very heavy, the days short, and our dogs not particularly good, and round Cape York and Cape Prince of Wales, the ice was so heavily packed that we often doubled the direct distance. We fell in with a native, his wife, and child on the road: they had only two dogs to their sledge, but they travel so much lighter than we'do, that they made better work of it by far than we did: they were of great assistance, for our native—guide as we called him—had never been in this part before. We did not, however, reach King a ghee until the 18th January ... I was much amused with the eagerness of the woman, who beckoned me on with a sort of anxious pride, to be the first to show me the place while endeavouring to describe all its glories; "it is a sort of capital in these parts," and has four dancing houses as they are called, which are large and comfortable tupucs, 18 or 20 feet square, lighted and warmed with seal oil lamps, kept up apparently by the public, and used not only for dancing at night, but working or lounging in the day time. I have seen people at work, repairing two sledges, which had been handed in through the window or hole in the roof. On our arrival, the whole population of the upper village turned out to see us; men, women, and children, I daresay 150 or 200 in miniber, holloing ishriek-

Sledge journey.

Commander Trollope. ing, and tumbling one over one another. Although we were only two in number, they did not attempt to pilfer, in fact, they assured us in the beginning that they did not steal, "peshak tig-a-lig," whether they were equally observant of the next commandment, I do not know, for in the same breath they warned us not to go to their neighbours, for that they were "an-ghe rov-rak tig-a-lig," We had a sort of introduction to one of the principal people great thieves. from Kaimoky, a man well known to us, and on inquiring for him, his wife come out, and very civilly invited us into her tupuc. I was quite pleased with the comfortable, neat, and even cleanly appearance of the interior, lighted up and warmed with two brilliant seal oil lamps, the wicks formed of dry moss placed in a row at the edge of a trough, fed by a piece of blubber hanging up, so as to be just within reach of the flame, but the odour was at first intolerable.

> On ascending the conical hill which distinguishes Cape Prince of Wales, it was apparent that we could not hope to reach Asia this year, for we could plainly see the ice slowly drifting to the northward, and in fact as we rounded the Cape the open water was visible within a mile and a half or two miles of the shore; but although disappointed in this object, I am not sorry that I went, as it has opened a communication with an advanced post, and if any one visits Asia these people do; but I imagine it is by sea, in the baidars, of which we saw five or six very fine ones, thirty-eight and forty feet long, seven broad. I stayed nearly three days, as I had arranged that Mr. Henry Gilpin, clerk, accompanied by Edward Hill, ropemaker, should come and meet me with a further supply of provisions. He arrived on the 19th, having been one day less on the journey—that is, travelling—and had not been detained at all by Our mocassins were all worn out, and everything we had on was wet, so that it would have been almost impossible to have returned sooner, and I was, besides, desirous of making inquiries, and wished to raise some curiosity in the natives as to our object. The tupuc (they call every dwelling place a tupuc; my cabin under the poop, the lower deck, or a skin tent, are all tupues) in which we were received was the abode of two brothers, very fine looking men, who each had two wives, and two children, one by each wife; the husband going to bed between his two wives, each child with its own mother. As we slept three nights there we beame well acquainted with their domestic arrangements, which I have described further in the journal, as I noted it at the time.

> They appeared to be living in great plenty and abundance. A delicious small fish caught in numberless holes dug in the smooth ice on the north-cast side of the cape with hook and line, and rich seal soups and stews form their chief, and indeed, as far as we saw, their only food; and although uncleanly, they are very far removed from being degraded: on the contrary, they are most intelligent and ingenious. Their clothes are uncommonly well made, handsomely and even tastefully ornamented; and their manner to us showed a great deal of natural civility and politoness; but they certainly do stink abominably, --nevertheless I lived three days in their tupue, and in spite of the odour and many things that went against our habits, was most grateful for the shelter and warmth their habitation afforded; but when a person is cold and wet, with no dry clothes to put on, and the temperature -30° (some 40° below the freezing point) he learns to be thankful for many things he never valued before, and to be less affected by minor discomforts.

> I do not think they comprehend our object in wintering here, their ideas are so limited and their notions so entirely confined to obtaining food, providing for their wants during the winter, and bartering for tobacco, knives, needles, &c., and a few articles, such as rings, beads, bells, and so forth, that they cannot conceive our having any other motive than barter—it is thrust upon us on all occasions—and as we do buy many things such as sledges, walrus hides, snow shoes, skin coats, &c., they are in a measure borne out in thinking so.

> January 21.—We set out on our return to the ship, rewarding our hosts (husbands, wives, and children), I think, beyond their hopes—beads, tobacco, shirts, and knives, and thimbles and needles were liberally given them, while we endeavoured to explain that if they met any Nalloo worg-a-met enoot, that is, stranger men in want or distress, and relieved them, the Angheeroorak domaalik, great chief, Victoria would amply repay them.

> Although I believe the natives have very vague and imperfect ideas of our object in being here, still I think they cannot but be impressed with our quiet.

Natives.

and orderly conduct, and also with our power, for they constantly see us mustering at quarters, and are fully aware of the advantages of fire-arms; in this will consist the chief advantage of our wintering here, convincing them how able and willing we are to reward those who assist or befriend us; but, beyond that, this position is far too remote from the scene of action to hope that we can be of any direct assistance in the search for Sir John Franklin.

As I have sent the journal I kept during the trip, I will only add that I Mr. Gilpin, clerk. returned on board about 5 P.M. on the 27th January, having been 19 days absent. Mr. Gilpin, I regret to say, was severely frost-bitten in the face; and I beg leave to state that I feel greatly indebted to him for his conduct and exertions on this occasion, as well as on all others more immediately connected

with his duty.

5. As Sir John Franklin's original rendezvous with Captain Beechey was appointed at Kotzebuc Sound, I thought it would be satisfactory to their Lordships if Kotzebue Sound was visited, and the depôt of provisions left there by H.M.S. "Plover" in 1850 examined. I therefore sent Mr. W. R. Hobson, mate. (mate), accompanied by Henry Toms, A.B., and William Lee, A.B., (provisioned for 38 days, with two sledges and nine dogs) to make all inquiries from the natives, examine the depôt, and leave a record of his visit with any native, or at the "Herald's" information-post on the summit of Chamisso. started on the 9th February 1854, and on the 5th March I received a note from him dated 19th February, stating that his guide had deserted him, and that he had been obliged to offer the double-barrelled gun as a reward before he could induce another to take his place. I regretted to hear that this extremely high reward, the greatest in fact we have to offer, had been promised; but, under the circumstances, could not but assent: it was a case of necessity, as proceeding without one in such a country would in all probability have hazarded the party, or, at all events, the success of the journey. The guide who deserted him was a man who had been treated with great kindness in the "Plover," and had been strongly recommended to me in consequence. It fully proved what I had long felt, that it is better to keep the natives at a distance, and not to let them become too intimate. The hangers on about the ship generally become, if they are not so at first, worthless, encroaching, and intrusive, which was precisely the case with this man.

February 14. St. Valentine.—The ship's company performed "She Stoops to Conquer." It went off admirably; but Thomas Arnold, marine, as Tony Lumplein, and Edward Carter, captain of the main top, as Mr. Hardcastle, would have done credit to any boards, let alone the Royal Clarence Theatre, as the starboard side of the galley was styled by our manager. I believe it afforded great amusement to all; the mute attention and wonder of some who

had never seen a play before was in itself a picture.

6. March 21.—As Mr. Hobson had not returned, and the time for which he was provisioned had expired, I sent the master, Mr. Bourchier, accompanied by Mr. Bourchier. Edward Hill, ropemaker, and Henry Reynolds, sailmaker, to meet him. The Edward Hill, ropemaker, and Henry Reynolds, sailmaker, to meet him. weather had been very severe both in February and March, -35°, -40° for some days, and — 18° for weeks, and I could not but feel anxious on their account. Mr. Bourchier had a sledge and six dogs, with provisions for 21 days, besides an additional quantity for eight days for Mr. Hobson. I was gratified by their all returning on the 27th March in good health. Mr. Bourchier fell in with Mr. Hobson on Friday 24th, about 10 A.M., a mile or two beyond Kek-to-a-luk, a tupuc 17 or 18 leagues E.N.E. from Port Clarence. Mr. Hobson arrived at Chamisso on Saturday March 4, and left it on the 6th March, having found the depôt apparently untouched, but the boat in fragments. This, however, was known before. The natives showed some curious traits of superstition, but altogether were not unfriendly, although they suffered from pilfering occasionally. Being well supplied with the means of barter, they had abundance of food-venison, ptarmigan, hares, and fish, besides a deer shot by the guide with the gun which was to be his own. He served them well and faithfully, and was in every way a contrast to the man that accompanied them from the ship.

Mr. Hobson left a record of his route, with a notice of our being here 10 feet magnetic north from the "Herald's" information-mark on the summit of Chamisso Island; but heard nothing whatever as to any Europeans. As his journal, which I enclose, enters into all particulars, I will only add that he showed both energy and perseverance in overcoming no ordinary difficulties, and that it gives me

much pleasure to bear testimony to his merits, as well as to those of Henry Toms. - 12 - 1 Par 20 20 20 20 12 12 12 1 The Matter 10 8

and William Dee, of whom he speaks most highly.

7. In January and February, during the heavy snow drifts, a bank, eight feet high, formed, leaving a trench 15 feet wide between it and the side. The weight of the ship caused an eddy wind, which prevented it coming nearer. Dr. Sutherland relates in Captain Penny's voyage that the dogs were able to race: over the tilt cloth, the "Lady Franklin" and the . "Sophia" being so much The post on which the thermometer was placed was at first too high; and we had a box on which to stand to read off. It gradually got too low, and in March it was buried altogether, the top being two or three feet below the snow; it is now, as I am writing (May 10), beginning to appear again. A howling alley also, that we formed with snow walls five or six feet high, entirely disappeared in the drift. On shore, the place could not be recognised. Five or six stacks of wood, 12 feet cubes, were level with the surface. We did not strike lower yards and topmasts, but kept topsails, courses, and jib bent. The top gallant masts, spare jib boom, driver boom, bentinck boom, stud and sail booms, &c., and small rough spars, were used for housing in; the top gallant rigging below in the hold. A great proportion of our salt provisions were on shore, as the main hold required to be clear, on account of the Sylvester stove.

Shooting parties.

8. We have been in the habit of sending out shooting parties every day, and if we did not bring much game, both health and spirits came from these excursions; but at various times, between December and May, we have been indebted to Mr. Bourchier, Mr. Spark, Mr. Hobson, Mr. Newman, and Samuel Drowley (blacksmith), for 12 deer, giving about 1,300 pounds of venison. Thaveralso heen in the habit of lending guns to two or three of the natives, with the understanding that, if they shot two deer, they were to bring one to the ships In this way we procured about 500 pounds more. The venison was served-out. in licu of salt meat, and on Christmas-day, and New Year's-day as an extrac We have also had during the winter and spring, I may safely say, nearly a thousand pturmigan brought to the ship, which I permitted the people to barter for, as they only came by twenties and thirties at a time. The people went to the sledge instead of the bum boat, the only difference being that beads, but tons, tobacco, and shirts was the means of exchange. These ptarmigan are exceedingly good and extraordinarily abundant: the natives take them in nets, which they spread before them about two feet from the ground, and then encircle from behind, gradually driving them forward, and as they run along the ground they fall into the snare. We also procured some fish, but not in any great quantity. But the ship's provisions have been so excellent, that these additions, acceptable and beneficial as they no doubt have been, were hardly Mr. Hogarth deserves our best thanks for his preserved meats; the vegetables, the cranberries, and the pickles are excellent, but the two last diminish in quantity, although not in quality. Every cask is found about, one The carrots and parsnips are as good and fifth less than its stated contents. well flavoured as when taken out of the ground. The mustard and raisins have both deteriorated; both ought certainly to be packed in tin. The raisins were originally a very good fruit, but they have now been 18 months in the ship, and have had a double voyage through the tropics. I think if they had been packed in tin they would still be good. "Edward's" preserved potatoes have been most valuable to us, particularly on our travelling excursions; they are so casily cooked, and make such an excellent addition to the permitan. The French dried potatoe and dried carrot are also very good, but they require more cooking? The French carrots and apples which gained the prize at the Exhibition have the advantage of being very compact and portable; the latter have been much valued for the sick.

Hogarth's preserved meats.

Edward's potatoes.

I beg leave to enclose the scale of victualling that has been adopted, and the reasons I have had for deviating from the established scale, which will, I hope, meet their Lordships' approval. 一下にの、後ゃらいから、一性から年齢を成れ、有機調整に

9. April 7 and 8.—We brought the "Owen" over. "Owen" was the manie Captain Kellett gave to the "Herald's" decked pinnace. She had been left near the Plover's house, and we now brought her to the spit, where we are build ing. She requires a good deal of repair, but she is coppered; is larger than our pinnace, and altogether better adapted for communicating with other places than any boat we have. When the house is finished, Lintend to get her put to rights

" Owen" pinnace

and leave her for the use of any party that may take refuge here, in compliance

with that part of their Lordships orders.

10. April 17.—We began to make it summer by partly removing the housing. Approach of summer. The weather was beautiful—the snow beginning to disappear from the hills. Some of the men suffered from snow blindness, but the cases were not severe or of long continuance. The snow on the ice still continued hard and binding, making admirable roads. The spare rudder, topmasts, spars, and boats were brought off from the shore. The curpenters commenced caulking the upper deck and repairing the boats on the ice. The gig had been raised.

and repaired on board buring the winter.

May I.—The housing was removed altogether, the spare rudder hoisted in, Sylvester stove discontinued, main hold stowed, sails unbent (not in the least damaged by having been frozen on the yards all the winter), and we commenced refitting and caulking the ship outside: Water now began to form round the ship, although she was still hard and fast, upborne by the ice, but she lay as it were in a pond, two or three feet deep, 15 or 16 feet broad all round, which was the trench I have before described. The bank of snow began to disappear; the snow round the dirt-heap began to melt and form in great pools of water; and at some little distance from the ship, where the snow was not so thick, the ice began to show out again. Every day we could see more of the land from the snow melting. The channel into Grantley Harbour was open and covered with flocks of wild fowl and gull. The blacksmith worked with his forge on. the ice, and the boats were painted there.

11. May was a gloomy month; frequent snow showers and sleet; although.

the thermometer did not fall below 24°. The first rain came on the 13th May. The ice began to get dangerous, and several accidents occurred, not altogether without risk, as the tide or freshes from Grantley Harbour generally ran

strong, sometimes as much as two and a half knots an hour.

May 22. We began to cut out; but before we had half finished the task Cutting out the ship detached herself from the ice and was once more affoat. We found she had been upborne by the ice; for, on being released; she went down in the

water five inches forward and nine inches abaft.

12. May 29.—A party under Mr. Oliver, the carpenter, landed to go on with the house. We had to dig the workshop and sawpit out, as there was still six or eight feet of snow in it, and on many parts of the spit; but its disappearance began now to be rapid. In landing the provisions for the party, we had a very narrow escape, from the ice breaking through; as it was, we damaged some biscuit and flour, and lost some preserved meats. There were several natives round the ship at the time, and when they observed our mishap they started for the shore with the utmost haste, without offering to aid us, although when they arrived in safety they showed some anxiety for ours. After this, weidid not communicate over the ice, although the natives for some days afterwards continued to make wide circuits outside the ship, between it and Point Spencer, where the ice still continued firm:

June 1.—We were fairly released from the ice; that is, there was open water open water in all directions round the ship, although heavy floes still drifted about us. A double cayeck came off with three natives. By a present of tobacco and biscuit, I got them first to take the caulker's hammock on shore, and then to take the man himself, to go on with the house. Both landed dry and easily. This was our first communication by water this year. On the following day we landed in the cutter. The ice went away almost as easily assit came, occasionally, coming across the bows and jerking the ship, but not violently. At other times, as the tide was strong, we were able to give her a sheer with the helm so as to let the pieces pass on the one side or the other. The ice, on breaking up, was 3 feet 9 inches thick. During May the natives brought quantities of a species of flounder to the ship. Wild onions also were found in abundance on the spit. Plover, snipe, duck, geese, a crane a swan and now and then a ptarmigan, which had completely changed their feathers, were brought on board by the sportsmen. We had a visit from the people who received us so kindly at King-a-gliee. Ar-nauk-looke told me, without being asked that a threemasted ship or vessel had passed the straits about the 20th or 22nd May.

Water melted from the underneath part of this ice was perfectly fresh and good.

It may have been some whaler. He had not communicated with her; and, at this early period, I almost doubt its truth, although I cannot imagine any possible

motive he could have for deceiving us.

13. We are on the best possible terms with the natives; they are friendly and most inoffensive. They appear amable, but we have everything to give and do not require much from them in return. They are always asking for something to eat—more as children sometimes do than from absolute want, I believe, although at times, like all improvident people, they are pinched; but food is abundant. Deer, ptarmigan, wild fowl, fish, seal, are all to be procured, if people will only take the trouble to do so. They move about, both in winter and summer, with the utmost independence; and it is interesting to observe how speedily they make themselves at home, and collect all their comforts and necessaries about them.

June 18. The ice has apparently entirely left Port Clarence.

June 21. The pinnace went to Point Spencer to bury information at the station there, and also to examine the wood on Point Jackson, as I find we have

not enough to go on with the house.

14. June 25.—H.M.S. "Trincomalee" arrived in 27 days from Honolulu, by which I received their Lordships' orders for the ensuing year. In pursuance thereof I propose, with Captain Houstoun's permission, to sail on the 15th July, and skirt the ice between Asia and America, so as to be off Icy Cape, Wainwright Inlet, or Point Franklin, about the 30th July or the 1st August, and endeavour to fall in with the "Plover," or communicate with her at Point Barrow.

15. The only vessel we have seen is the "Phiel," a schooner of 93 tons, belonging to Honolulu. She is trading for skins, whalebone, and tusks; was off St. Lawrence Island on the 1st June, and on the following day off Point Rodney, but the closely packed ice prevented her farther progress; ran back to St. Lawrence Island, coasted all round it, stood over to Cape Tchapline, and arrived here on the 26th June. She had collected 4000 lbs. tusks, 3000 lbs. of whalebone, and 200 or 300 skins—marten, sable, and others.

16. June 30.—Captain Houstoun has replaced the officers and men who were considered by the surgeons unfit to remain in this climate, besides having brought up most bountiful supplies of fresh beef, pigs, vegetables, and all other stores that we can require, which however will not be transferred until our return from the northward with the "Plover," when we shall ascertain what Commander Maguire may require, and supply both vessels at the same time.

I enclose a state and condition of this ship,

And have, &c.,

HENRY TROLLOPE (Commander).

To the Secretary of the Admiralty, London.

Enclosure 1 in Commander Trollope's Letter to the Secretary of the Admiralty.

JOURNAL KEPT BY COMMANDER HENRY TROLLOPE, DURING A TRIP FROM H.M. SLOOP RATTLESNAKE IN PORT CLARENCE TO KING-A-GHEE, A VILLAGE FOUR OR FIVE MILES ROUND CAPE PRINCE OF WALES. January 9, 1854—January 27, 1854.

Monday, January 9.

Sledge Journey round Cape Prince of Wales.

At 1 P.M. I left the ship with a heavily laden sledge, 8 dogs, and Tootashik, a native (well known to us) generally living at Tok sook or Tup-kukt a-tany. Mr. C. W. Stevenson, master's assistant, was the only person who accompanied me from the ship, as I started with the hope of being able to reach Asia by way. Ikmaak-litt or Ratmanoff, the largest of the Diomede Islands; the natives do not know the islands by other names than Ikmaak-litt and Ignalitke. We had 16 days provisions, and I arranged that Mr. Gilpin should follow us on the 14th with an additional supply, in the event of our being detained longer than we expected. He went with us as far as Sin-na-ra-mute, the native village, about four or five miles distant. As we started so late we made this our first stage for the night, and we did not arrive until after dark. The whole population, about 50 or 60, turned out to receive us, and allowed us to go into the Poa-Halley-

Arrival of Her

Majesty's Ship
"Trinconnice."

Natives.

tupue, that is, the dancing-house, where we laid down our buffalo robes and Sledge Journey round fearnought sleeping bags for the night. These dancing-houses, as they are termed, are peculiar features in the domestic arrangements of these people; they are not by any means applied to dancing only, but are made generally useful as workshops and lounging places throughout the day; we found two sledges in it at this time; the entrance is through a burrow-like hole, through which we are obliged to go on our hands and knees, and then to rise up through a large hole in the floor. It is also occasionally made use of as a sweating-room; they remove the boards and light a fire in the middle, when they strip and sit over it as long as they can bear it, sweating, rubbing and scratching themselves for hours together; it is not by any means an agreeable process to witness, although doubtless very beneficial to them, for they are a dreadfully dirty people, and this village is, I think, as miserable and poor as any I have seen. We had a very animated dance at night in honour of our arrival, great action with both arms and legs, but little grace exhibited; as they get animated and excited they accompany the dance with a monotonous kind of chaunt, yah yah! yah yah! yah yah! yaw yaw, yah! something like the negroes carrying burdens at Rio Janeiro, only not so loud. After some time they get very warm, and invariably slip their skin frocks or coats off and dance in their breeches, which just come up round the hips; they appeared to enjoy themselves very much, and did not attempt to steal anything, although all our things were more or less much exposed; they assured us they would not when we first arrived.

They were much annoyed at not receiving a present, but I had arranged for Mr. Gilpin to make it when he came to meet me. I was sorry when I heard it,

but Mr. Gilpin made it up to them on his way to join me.

Tuesday, January 10.—An unpromising day: from the dogs not having been properly fastened up they had gone back to the ship, and we were obliged to send for them; this delayed us until it was too late, and then it came on to blow so fresh from south-east, with a heavy snowdrift, that we could not stir outside the tupuc. I never understood what a snowdrift really was before, and

how perfectly helpless a man becomes if exposed to it.

The two following days were nearly as bad, and here we were within five miles of the ship in a native tupuc, hardly able to stir outside the place, thankful for the miserable shelter it afforded us; the last day we witnessed the sweating-bath, and a most disagreeable sight it was; they are certainly terribly dirty, I never thought I could have endured close contact with such filth before. One boy was abominably strong in odour, and he took a great funcy to us, and not only stayed with us all day, but would persist in nestling up to us at night, sleeping in the dancing-house, when all the others went away. While remaining in this village, the smell from one of the tupues was so offensive, that, without exaggeration, I was afraid to pass to leeward of it; the first time I did so it was almost too much. God help them! the climate is much excuse for them, and I fear we should be nearly as bad in like circumstances with the few means and appliances they have; as it is, I have certainly read of (and even seen) people living even in greater filth and wretchedness in London and Paris than these poor people do.

Friday, January 13.—Before daylight, although it was nearly 9 o'clock, we started on our road; I could not have endured another day, although the weather was very bad, but what with the boy close to us, and the dogs underneath us almost as near and hardly separated by the miserable boarding of the floor, the smells and stinks during the night were something uncommon, and urged us on our road. On looking more closely at our team, I find one of our dogs is only a pup belonging to the guide, requiring to be fed but not able to draw much. A nutive sledge accompanied us, with a man, his wife, and child, a little girl six or seven years old; they had only two dogs, but they kept ahead of us always; but their sledge was very light compared to ours. We had 14 days provisions, candles, lantern, cooking utensils, spirits of wine, spade, hatchets, tobacco for bartering and presents, and all sorts of comforts, while they had nothing but a skin or two for sleeping under at night, a few wooden utensils for cooking in, very light and few in number, and the child, who also got out and walked when the road-was unusually heavy. The day was so thick that we could hardly see 100 yards around, sleeting and snowing, thawing as it fell, for the thermometer was only + 24°. When we got beyond Point Jackson the ice

sledge Journey round became very hummocky, 10 or 14 feet high. Within Port Clarence it was per-Cape Prince of Wales feetly smooth-

It was after dark when we stopped for the night, having got as far as the end of the lagoon that skirts the north shere of Port Clarence; the water of the stream near it was flowing, and partially fresh. The native woman got up a fire in no time with a little charcoal, which they never travel without, and their own strike-a-light, a thing we rarely meet now-a-days, lucifers having put them out of vogue, but they are most useful, and sometimes indispensable as a stand-by; the man got the skin tent ready; the child sung and laughed, and as she was a good humoured little thing, she did good in her way by cheering us all up. We unpacked our sledge, and commenced rigging the tupuc* or hutthese tupues are made with flexible rods or poles, stuck into the ground and secured at the top so as to form an oval about seven feet by six, over these is thrown the sledge skin, as it is termed, that is, five or six deerskins sewn together, the fur is inside and the skin out. This forms a tolerably warm protection against the cold; it is but small for three people, particularly when a lantern comes to be hung in the middle, and some of the provisions, &c. which cannot be safely left outside are handed in; but it is a shelter, and at the end of the day we are prepared to welcome it. So here, in the desolate shores of Behring Straits, were two families located with many comforts and all the necessaries of life around them; the first thing is to select a good site for the tupuc, the next thing to clear away the snow for a foot or more outside the intended size of the hut, so that the poles can be placed in the ground and the snow piled up round the sledge skin when it is thrown over, to keep the wind from blowing underneath; one generally in the meantime undertakes the fire, collects wood, and puts some snow in the kettle to melt, taking care not to put it on too fierce a fire at first, or until there is a little water melted, for fear of burning it, a most serious misfortune, which one of our parties experienced to their great discomfort. We found abundance of driftwood here, a great thing for the fire; we had some preserved meat, hot tea, biscuit, and grog; and although the sleet had wet everything we passed a very comfortable night. These skin dresses which we had on are very effectual in keeping out the cold, more so than almost any amount of woollen clothing; but they, like the people, stink abominably. We were travelling to-day about eight hours, estimated distance 12 miles.

Saturday, January 14.—Temperature + 25°. Up at 7 o'clock, an hour and

a half before daylight; packed up and prepared for starting, but did not do so after all until near 11, on account of a heavy snow drift. Found the ice very heavy travelling. At times great care requisite ere we could move the sledge down between the hummocks. Ice much more heavily packed after leaving the sandy flat between Point Jackson and the rugged cliffs forming Cape Getting dark ere we could find a place with drift wood. Mr. Stevenson told me the natives had pointed out a gull, but I rather doubt it myself at this season; I neither saw it or heard it, although I did hear some ravens, the only living thing we met on the road, which is most account, which is much as the cold does the body. We did not country chills the spirit almost as much as the cold does the body. We did not the country chills the spirit almost as much as the cold does the body. The pleasure accomplish more than six miles to-day, having started so late. The pleasure not of pitching the tupuc, but of getting it pitched, is great. The first blaze of the fire is cheering beyond measure, and hanging the light up in the tent, and passing a dish of hot pemmican fried with Edward's preserved potatoe into it, after having arranged the buffalo skins, is a well-carned pleasure. I do not think a will of run of the runnel strength, the much on these think a gill of rum, of the usual strength, too much on these excursions; something in the middle of the day is almost necessary, and it is not always convenient or possible to stop to make tea, and at night one feels very glad of a glass I only had the half gill and a bottle of brandy, and had not taken any for the guide, but we soon found that we could hardly take it ourselves and not give him a taste, particularly in the middle of the day, as he worked hard at the sledge; one thing to be considered is, that as he had never been accustomed to it it was not so necessary to him.

Sunday, January 15.—II. Epiphany. Read the Prayers and Psalms. Temperature __ 25°. Started about 9 A.M. New moon, but no change in the

These people call every dwelling place a tupue; the cabin under the poop, the lower deck, a skin tent, or their own winter hits, are all tupues.

weather, frequent snow showers, very heavy travelling on the sea ice, sinking Sledge Journey round deeper than the angles with the snow-shoes on and up to the Lynce without Cape Prince of Wales. deeper than the ancles with the snow-shoes on, and up to the knees without The steep cliffs come down to the sea with apparently no beach whatever, and consequently not a particle of drift-wood. The ice packed very heavily in some parts. The cliffs in the rocks are for three or four miles inaccessible; at last we came to a ravine or small valley, in which we thought was a tupuc, but we where mistaken; neither was there any wood for a fire, we therefore went on, and, guided by the native, came to a tupuc which we were told existed about this part; it was not inhabited, and appears to have been built on purpose for wayfarers, as there appears a constant communication between Sinnaramute and King-a-ghee. It was not very dirty, and we found some wood. The native family took one side, and Mr. Stevenson, myself, and our native took the other. The fire was made in the tupuc, which nearly smoked us out. Altogether, I would rather have had our skin tent with the fire outside. We were very late in getting in to-night, being nearly 8 when we got the water boiled and tea made. We took pork with us, boiled on board, so that it was ready at once, and I think every body relished it more than the cold preserved meat, although the latter was very good fried with pemmican.

Monday, January 16.—Temperature + 2°. Yesterday we estimated the distance at nine miles. At 8.30 A.M. left the tupue and descended the valley which we had not seen on the previous night: it has frowning cliffs and is very narrow and ravine-like. Our last night's shelter is on the right hand, looking north-east, the direction in which it trends; there is little to point out its situation, and, unless it was well-known, would in all probabilty be missed, as in fact the

snow now all but covers it.

Our road lay again along the sea ice. which was very rugged immediately outside, but smooth where we travelled close to the rocks. Whether we were on a beach or not I could hardly say, I think not. The natives still in company with us, mostly a-head of us; but, as I said, they have so much fewer wants; on the other hand, they were always glad to come and have some of our supper.

and the child came in regularly for some biscuit.

To-day we saw the sun for the first time for a month or five weeks, but it caune on to blow very fresh, and the cold was severe (thermometer +2°). Dogs making very good work of it, although the travelling was heavy. Snowshoes indispensible. A water sky showed to the south-west, but the weather was too thick to speak decidedly. After a walk of five miles, came to the flat beach off Cape York. Dogs going very well. Stopped for a quarter of an hour at three tupues called King-a-wic or King-how-common, immediately under a conical hill, with a broad valley to the westward. Through this valley a considerable river runs, which most probably unites with a stream from Schismareff Inlet, thus forming the promontory of Cape of Wales into an island. The mountain appears detached altogether from the range to the eastward, but, seen from seaward, they make very much in the same range. These tupues form a sort of outlying station for the Sinnaramute people: they come here to catch seals, and also to get fish through holes in the ice. We understood that when the wind comes fresh from the north-east, to which the open valley behind entirely exposes them, they go to the tupuc we slept in last night for greater

We saw Cape Prince of Wales indistinctly, for the weather still continued

very thick; the sunshine was but a passing gleam.

The ice was very rugged, but, although the sledge was on its broadside more than once, we righted it again without causing much delay. They are packed and secured with reference to these casualties. After going about two miles on this rugged ice, we turned on to the cliffs and had comparatively smooth ground to travel over. Finding a good place for the tent, and hearing from Inneraya, the native who was in company, that there was no wood for some distance, we halted and pitched our tent an hour before sunset, making amends for last nigh when we were three hours after sunset before we reached the tupuc.

The night was fine but cold; temperature + 9°. We estimated the distance to-day at eight miles.

Tucsday, January 17.—Temperature + 4°. Got up at six. Considered we

were about 10 miles from King-a-ghee, we found out afterwards that we were 15. The peaked mountain over the Cape was in sight sometimes, but it was still too thick to see objects distinctly. Got our snow-shoes off, as we travelled along

Stedge Journey round the stony heach or cliff above the beach, where there was little snow; it was a great relief to get them off when it was practicable, but it would be impossible to get on without them, it would be nearly as bad as walking in water. Lee very heavy and hummocky on the shore. Passed three very prominent graves and four or five deserted tupues. Snow-drift very high against these places. Very thick mist. Passed the base of a very steep hill forming like a square shoulder apparently rising up to the conical hill of Cape Prince of Wales, which occasionally showed out. After some rough travelling and turning once or twice off the beach, we came out on a flat level plain. We understood from the natives, for we soon found that the man we had engaged as a guide had never been here before, that King-a-ghee was at the end of this beach; we soon found out our mistake. The drift-wood was now abundant. Several large casks thrown overboard from some whaler, the jawbone of a whale, the head of a porpoise, and quantities of blubber, on which our dogs cast longing eyes. now approached the foot of the cliffs I have before mentioned as a square steep and rugged shoulder. Our farther progress along the land was impossible, and the sea ice was so rugged and hummocky that we found, with only an hour more of daylight, we should have every prospect of spending the night upon the ice, where we could neither get fuel nor pitch a tent. We therefore determined to defer our farther progress until the morning, more particularly as we thought proceeding in the dark would endanger the sledge. It was most fortunate that we adopted this resolution, for, from what we saw on the following day, we should most certainly have met with an accident.

We estimated our travelling distance to-day about nine miles.

We were in great want of dogs food: these poor creatures are always half starved by the natives, and I am afraid we did not treat them too well: they eat the most revolting food, it is beyond description. We now found some walrus hide, which we cut up in strips; they devoured it as if it had been horse flesh; they always cat the harness, the snow shoes, or belts for dragging the sledge if they are not stowed away. To-night, one found its way into the tent and runninged out a piece of pork, which he began to yaffle with great goodwill; some one going in, he ran off with it, but we were also sharp set, and gave chase and rescued it, it was our last piece, and I am not sure that the fear of

losing it did not give it a keener relish in spite of the dog's teeth.

Wednesday, January 18 .- Femperature + 11°. Up very early. Started before daylight but were obliged to stop when we got on the sea-ice, it was so rugged that we could not go on; the dogs had got hold of some blubber during the night and caten too much of it, so that they could hardly move. We made very slow work from this and the extreme ruggedness of the ice: the actual distance perhaps was not 5 miles, but I am sure we went 11 or 12. We mounted a hill, while we stopped to rest the dogs, and soon saw that all hopes of visiting Asia this season were at an end; we could distinctly see the ice slowly drifting to the northward, certainly not more than two miles distant. The cliffs were extraordinarily broken, jagged pinnacles, coming down perpendicularly to the water's edge, the square shoulder forming its eastern termination still very prominent as a wall-like cliff, it is I think, the

rounding point of the cape that is the extreme west of America.

The weather was unpromising, but as we approached King-a-ghee, cleared up, becoming at the same time much colder, but the sun shone out and cheered us up. It gave us much pleasure to meet several sledges going to the southward for wood, it was like approaching a town when the vehicles and traffic become more numerous; the child had been dressed and adorned by its mother in anticipation of our arriving, and I was quite amused by the eagerness with which the woman beckoned and hastened me forward to be the first to show me King-a-ghee, while endeavouring to explain all its glories. The place is a sort of capital in these parts and has four dancing houses, which is a very expressive manner of estimating the extent and population of a place. The ice had been very rugged to the southward of the cape, so much so, that we had great difficulty in getting on at all, and the sledge was capsized more than once, in fact the passes were so narrow and difficult that I was surprised that the sledges, heavily laden as they were, were not broken, which mishap did in fact occur on On one occasion, our only passage was between the cliff and an immense boulder or detached mass, it was so narrow that we narrowly escaped being jammed; but on rounding the cape the change was great, the ice was as

smooth as in Port Clarence, studded with innumerable holes, each surrounded stedge Journey round by a snow wall, within which people were fishing; our arrival seemed to attract Cape Prince of Wales. a good deal of attention, and as we neared the village, the whole population turned out to meet us; men, women, and children, the latter shricking and shouting wrestling and tumbling one over the other with great glee; the anglers left their rods and lines, which they very dexterously haul up and wind on a short rod about two feet long, and accompanied us up the steep bank on which the upper village stands; we afterwards procured from them a few fish, which appeared to me a species of Capoline; they were very delicate good eating. The people clustered round us as an English crowd would have done round an Esquimaux, although we were fully clad in the native dress. We had a sort of introduction from a man well known to us, who lives on Grantley Harbour—" Kai-mo-ky," and our guide, on inquiring for him, found he was away for seal, but his wife, a very nice-looking woman, invited us in; I was quite pleased with the neat, tidy, and even clean aspect of the interior, the floor smooth, clean swept and polished, two cheerful rows of lamps or lights, burning almost with the brilliancy of gas, gave the place a most comfortable and warm feel, most grateful to us cold and wet as we were; still I must say the odour was intolerable, a mingled smell of urine and burning seal blubber. As the master of the house was absent I determined not to take up our abode at present, but to have a look through the village. The crowd around us was great, but they assured us "Petak-tig a-lig." that they did not steal, but that their neighbours in the lower village were "Anghee-roo-rak tig-a-lig," that is, great thieves. I suppose they observed that we were keeping a watchful eye over our sledge, and wished to set our minds at ease, and I must do them the justice to say that we lost nothing, nor did they offer even to pilfer anything that I am aware of. King-a-ghee consists of two villages, between which there appears to be some little rivalry; the one we took up our abode in is the upper one, situated a hundred feet or so up the hill, while the other is on a low spit, extending to the N.W. and N.N.W. I estimated the number of inhabitants at about 200 or 250 in each; there were from 20 to 30 tupues in each, and in each tupue there are at least 6 or 8 people, and in many 8 or 10; but these sort of estimates must be We were followed by at least 150 people, and very civilly invited very vague. into the dancing houses, poa-llalley tupues, as we came to them: these were very far superior to the one at Sin-na-ra-mute, where we were detained so long, the entrance or passage higher or broader, so that it was sufficient to stoop low instead of going down upon hands and knees; the interior was really clean and cheerful, a spacious room 20 feet square, with brilliant lights in troughs of seal oil, the wicks formed of moss placed in a row at the edge, and fed by a piece of blubber hanging within reach of the flame; the light was excellent; I was reminded of the jets of gas often seen in shop windows, and the heat was far more than I could have believed, outside the temperature was -25°, and within it was + 36°. They were exceedingly civil, seating us down on the raised dresser or bench, which went all round, bringing some excellent water, which in this country is as great a civility as offering a glass of wine would be in England, and also some scal-stew, which I tasted and found very good, leaving no disagreeable taste or flavour; I was not hungry or I should have had no objection to have eaten more. There were eight or ten people in the place making snow-shoes, fitting spears, arrows, &c.; we went into two others which were not quite so large, and equally comfortable. I could not but admire the arrangement, it seemed to me a sort of club room, and I really think it would be very desirable could we have in our towns and villages places of this sort, where people might go and work or read, supported by all, and open to all; certainly these people are a lounging race with many idle hours on their hands, while in England every man's time is generally occupied; still I think it might be adopted with advantage.

We were treated with equal civility in the lower village, although their neighbours did give them a bad character. The more we saw of the people the more we admired their clothing; the furs were excellent, handsome, and even tasteful in ornament; the children fat, rosy, and happy, continually wrestling

with each other.

Towards evening we were on the ice to witness the arrival of the sledges with the seal that had been caught; they are quite different to the draught sledges. It was quite animating to see them coming in, each with four dogs, at the rate of Cape Prince of Wales.

Sledge Journey round six or seven miles an hour; these sledges are called drawing sledges, are very small, will only hold one person, and carry hardly any luggage,* in fact, it would be difficult to place anything except what a man actually has on in them, but they are well adapted for speed; between them and the draught sledges there is no comparison, one is a light gig, the other a heavy waggon.

It came on to snow and sleet, and we therefore were glad to take shelter. Our sledge was unpacked, and most of its contents sent into the tupuc: although our things were much exposed, and the people crowding around us, we lost nothing. Our hostess was very civil in putting our things away, and notwithstanding the odour, which is at first intolerable, we were grateful for warmth and shelter. Our things were damp and unpleasant from the continued sleet and snow; this; although not so injurious as if we had had woollen clothes, is still sufficiently disagreeable; our mocassins also were thoroughly saturated, and sadly wanted repair, so that it really was with no slight thankfulness that we felt ourselves safely housed; they certainly have the secret of keeping their houses warm, and this without even doors, but by means of a long, low, narrow passage, looking from above more like a rabbit hole than a place for human beings; a hole in the roof is covered with a piece of the transparent gut of the walrus, admitting a very tolerable degree of light, a screen of the same sort hangs before the inner entrance of the apartment. The passage is always below the inhabited part, and the aperture communicating with it is not a bit bigger than is absolutely necessary, -in fact, encumbered with clothes, one has to squeeze and turn to get in at all; this is the secret of the warmth of their tupues, the entrance is so small, and there is only one, so that there is no thorough draught, and they are besides buried in snow. The continual burning of the lamps keeps up a warmth that to us was most grateful, although at the same time it cannot be denied that the stink is abominable. We took our wet skin dresses off and hung them up to dry. Most of our traps were left in the outer passage, but they made no objection to our taking anything into the tupuc itself or household apartment. The man was still absent, but the woman gave us every welcome, and set to work to mend our mocassins, the walrus hide soles of which had been worn out, even a woollen sock was mended, with a piece of fawn skin, which Ed. Hill, to whom it belonged, said he should preserve as a curiosity. About an hour after sunset the men came in, we found that we were in the house of two brothers, Ar-naarklooke and Ecmown, each of whom had two wives and two children, one by each The passage was common to both, as was a cooking house, a miserable dirty hole six or seven feet long, and three or four broad, with a hole in the roof for the smoke; but on the right hand of the passage, another branched off leading to Ecmown's apartment, which appeared in all respects perfectly distinct from his brother's. Ar-neark-look on hearing who we were weicomed us with great civility, indeed with a good deal of natural politeness. They had been very successful in catching seal, bringing in three. The women went out and thanked them most cordially. It seemed they pulled off their wet things and sat down on the floor, with nothing whatever on but their breeches, a pretty good proof how warm and comfortable the place must have been, the thermometer outside being -20° (52° below the freezing point).

The women soon brought the dinner in, hot and hot at intervals of 20 minutes, it consisted of large pieces of scal stewing in rich gravy, and looked very good; seven or eight sat down on the floor, and began to cat away with great gusto; fingers in the dish, knife at the mouth, with which they sliced away in a manner that had we tried it, our lips, noses, and fingers would have been in great danger: the last dish was hot gravy sonp, which they helped themselves to in wooden ladles holding about a saucer-full, apparently as hot as they could well I tasted it, and found it very good, and I particularly dislike anything in the least rank or fishy: of this I could not perceive the least taint. After dinner a very animated conversation took place between them, which we by their motions, and a word here and there recognized, were quite able to follow as being a description of the sport they had had, and their success with the seal: it made me think of a sportsman in England describing being in at the death. The women attended on the men, and had probably eaten before they returned,

I have, however, since seen that they do pack two or three, and sometimes even four sealskin bags on these sledges, which would hold a tolerable amount of warm clothing and provisions; but such things as instruments or cooking utensils would not easily be carried.

but a young child about three years old was given a piece of blubber, roasted Cape Prince of Wales. Over the lamp, looking exactly like a lump of fried fat pork. He eat away, never taking it away from his mouth, but cutting it occasionally close to his mouth, with a short knife; he was fat and chubby, with a belly like a negro child fed on cassava. I was astonished to see this child two or three hours afterwards suckling with his mother,—they wean them very late. The little animal put down his lump of blubber while at dinner, calling out lustily, Ark-hun! Ark-hun! (Mother! Mother!) who put a wooden drum-like tub made of the bark of the birch towards him, which he placed close to his papa at dinner with his sealhunting friends, sat down, —, and ran back to his blubber again. The utensil in question was as near his father on one side as the dish of seal soup was on the other; the odour is not surprising after seeing this.

We had crowds of visitors, a succession of evening calls, most likely attracted by our being there; but about 9 o'clock they all departed, and we were left alone with the family. A sort of shelf or dresser extended along one side of the house or room, (which was about 14 feet square, in the centre about nine feet high, but at the caves not more than five),—on this we slept. My bed was a fearnought bag, an excellent thing in these travelling excursions, as it makes mattress, blankets and all in one. We had the pleasure of being able to take our clothes off, which we had not done for the last 10 days; and the place, as I have said before, was so warm, that we did not feel the want of much clothing. As for washing it was out of the question, I disregarded it altogether; indeed I only took a comb with me.

The people of the house slept on deer skins underneath our dresser, the man went to bed between his wives, each child with its own mother. I suspect like our Saxon ancestors, they go to bed naked; at all events contrary to our custom, they got under the skins with their shirts off, but their breeches on. Both men and women wear breeches, but the coats or frocks of the women are differently cut in the skirts.

On the morning of the 19th January we received a very civil message from Ark-roo-ark, one of the chief people in the lower village: his tupuc was at the extreme of the spit (of which I made the eye-sketch adjoined). We therefore went down to call upon him. His tupuc was much the same as the one we were in; it did not appear to me quite so tidy and comfortable. He had two wives, and a host of children or dependents; for these people very often adopt children and bring them up as their own. The sledges coming in and departing formed a very animating scene. They travel fully four miles an hour, and when they brought in three or four scals behind them, the excitement was

We saw some very fine baidars on stages, some 38 or 40 feet long, and seven feet broad. It is with these, I imagine, they communicate with the Diomede Islands (that is, Ikmaaklitke and Ignelitke), and not over the ice, which appears very uncertain, and in fact, as we could understand them, it requires the combination of very calm and very severe weather ever to render the passage We found several articles of Russian manufacture among them, especially knives, kettles, and mugs,—good strong manufacture, but not quite so neatly finished as English goods, not on that account the worse for these people. Their dresses, we understood, came from Asia, and, as I said before, they are really handsome, and tastefully ornamented. On returning to Ar-naark-looke's tupuc, I was glad to find that Mr. Henry Gilpin had arrived with Edward Hill and an additional supply of provisions. About 2 P.M. the town turned out to see him, as they did to see me. He was wet and cold, and his mocassins wanted repair, therefore I determined to wait another day. He was received into Elmown's apartment, so that we were both under one roof, although living with distinct families. We were very fortunate in pitching upon such a tupuc, for I did not see any we should have liked so well.

The country between King a-ghee and Schismarief Inlet is not much inhabited. It is called the Tass-cockte country, and is frequented for hunting and shooting. We endeavoured by all means in out power to explain to them, that our object in wintering here was to succour some of our countrymen who are in want and distress; but I doubt if we made much impression. Their ideas run altogether upon barter, or providing for their immediate wants, and all their intercourse with European or American ships has so entirely possessed them

Sledge Journey round with this idea that they thrust it upon us continually. I have been so deceived Cape Prince of Wales. by reports, and, on enquiry, have found such ignorance of the means of communication or of affording any explanation, even in simple things, that I have long given up placing reliance on what is told me by people professing to speak and interpret. The jargon that goes on between us and the natives is sometimes amusing enough, but if anything serious is on the tapis, it is not by any means satisfactory. The people seemed to study and watch us continually, to wonder at us and the things we occasionally produced. They were particularly struck with our reading, surprised that our attention could be so riveted by what to them must have seemed so devoid of purpose Writing also seemed to I was doubly glad to fall in with Mr. Gilpin, for, owing to the heavy snow-drift on our starting, we had been so delayed that we should have been pressed for provisions.

Although unsuccessful in our object, I do not regret having come. Kinga-ghee is an advanced post, and if any people communicate with Asia they do, and are therefore more likely to spread the knowledge of our wintering here than any others. They are, besides, an intelligent race, and though uncleanly, very far removed from being degraded: in fact, the reverse. They are intelligent and ingenious in a very high degree-displayed in their habitations, in their boats, their sledges, and their weapons. I also think they are an amiable people. I never remember hearing any quarrelling or harsh words even between them, although one or two instances of stabbing have been mentioned, which I have reason to believe took place. One arose from jealousy, caused by success in shooting. I think they contrast very favourably with the natives of "Vancouver's Island."

I have said they are uncleanly, and they certainly are so; but I do not think them by any means indecent or even immodest, although their ideas about marriage are not strict; in fact, they only maintain a connexion as long as it is agreeable, but while the connexion lasts they are, I believe, faithful.

I must state what happened on one night when I was at King-a-ghee. I saw the lady having a wash in one of their wooden bowls or dishes. I said to the person who was with me, it being a rare sight, "She is having a wash! you had better lend her your soap." "It is of no use, sir," he replied, without moving a muscle. "Why not?" I asked. "Soap won't take with that, sir," said he again. "Why, good heavens!" I said, "you do not mean to say she is washing in urine?" "She is, sir; I saw it, and smelt it too,"—and so did I as an awful whiff came across me at the time. She washed bereef so did I, as an awful whiff came across me at the time. She washed herself with it from the waist upwards, nose, ears, and eyes; then the child was called and went through the process. The fact is, they have no patent boilers or kettles, and therefore as they drink a great deal, they make nature supply the place. I particularly remember it, because my handkerchief fell down close to her, and she wiped herself with it, and then returned it to me. I was fain to make her a present of it, although it was my only one. No wonder that, with this and the seal oil lamps, and all the wants of nature being performed in so confined a spot, the odour is overpowering. Nevertheless, I lived for three days among them.

Friday, January 20, was a very bad day, but we could hardly have started had it been otherwise. We procured a quantity of dogs' food by barter; a supply of mocassins and "coppitocks," that is, tight overall frocks made of the gut of the walrus, which go outside the fur diesses, and in snow-drifts keep the snow from penetrating under the fur. They are of very essential use.

On the night before we started, after our host's acquaintances had taken leave, I collected all the family in our apartment, and began to make the two husbands, the four wives, and the four children a speech, endeavouring to make them understand the object of our being in Port Clarence, of the "Plover's" being at Point Barrow, and that if they relieved any of our countrymen they would be amply rewarded by the great chief Victoria. I also left them some tins, with the ship's name stamped upon them, enclosing a paper, stating the particulars relating to the ship, and requesting any one to whom they showed it to give them some trifling present. How much of this they comprehended, or will ever act upon, I can hardly say; but the concluding part they at all events understood, for it consisted in making all round, husbands, wives, and children, ample presents. We gave them, beyond their hopes I think, knives,

shirts, tobacco, beads, rings, bells, &c.; they certainly appeared very much Cape Prince of Wales.

gratified, and, I think, altogether our visit left a good impression.*

Saturday, January 21.—Temperature, minus 11°. Although the weather was still very bad we started, the whole town again turned out to speed the parting guests, and with much shouting and shricking dragged our sledges about 300 yards on the road round the cape, that is, the sca ice. We had sad work in returning through the heavily packed ice, and broke our sledge very seriously, which caused us much detention. In the end, however, I was not sorry, as it gave us another trait in these people's habits. We passed several sledges returning to King-a-ghee with wood, for, as I think I before said, there is no wood to the northward where the village is situated, but they are obliged to go five or six miles to the southward, round this heavily packed ice, to get every bit of firewood they use. This is a sad drawback; but no doubt the advantages of fishing, and having the open water so near, with the smooth ice on which to drive their sledges, amply counterbalances it. The circumstance, I imagine, tends to prove the existence of the northerly current, and also that the wood found in such abundance mostly comes from the southward. It was quite dark ere we got on the land, and we pitched our tent as quickly as we could, having been on the road about seven hours, although we had done little more than six miles;

but it was equal to 12 of any other part of the journey.
Sunday, January 22.—Temperature +13°. We had to repair our sledge, and just as we had finished it, and were going to have prayers, we were surprised by three arrivals from King-a-ghee. Ark-roo-ark, the chief of the lower village, was one; they had heard that we had broken our sledge, and had brought another to barter with us, if we found it necessary to replace it. Although I believe it was in the regular course of trade with them, I must say I was much pleased with the promptitude with which they came to remedy our mishap; however they wanted too high a price for it, and we made ours answer sufficiently well. Our friends in the upper village had warned us that these people were thieves, and we certainly suffered some losses; Mr. Gilpin lost his flint and steel, and one of the men lost his knife. We, some three or four months afterwards, took justice upon this thief, by laying violent hands on his spear, telling him when he brought the knife back we would restore the spear. He had two or three companions with him to whom he shouted out lustily while this act of justice was being performed, but they refused to assist him, and he mounted his sledge and started off full speed to ruminate on our mode,

or ideas, of justice.

I was certainly glad to get quit of them, and after making Ark roo-ark a present, we packed up and started. Our journey lay along the land, which was very favourable for travelling. Being Sunday, and the arrival of the natives having interfered with the morning service, we pitched early, having travelled about six hours, and accomplished nine miles of our homeward journey. We had dinner, read the prayers and psalms for the day, and retired to rest. I was

g.ad to be free from the natives, they are not pleasant companions.

Monday, January 23. +4°.—Our dogs began to fail; it was also snowing the whole day. Passed our fourth sleeping place on the outgoing journey about 1 r.M.; passed near the deserted tupues, but it was so thick that we could hardly see 100 yards around. Our native guide, or rather Mr. Gilpin's guide, was invaluable to us. His name is Pow-y-anna, and he certainly worked hard and well. I walked on before the sledge, as it was always necessary to have some one 20 or 30 paces ahead of the dogs to encourage them. If he saw me taking a wrong lead among the heavy, hummocky ice, he would shout out, "Hoy! Holloppey Solloppey!" waving me to go into a better track. That was the way they pronounced my name. Others were nearly as bad—"Gilpin" was "Killowpin," "Hobson" was "Apshin," "Sharp," "Sharpey," and so on. The way was very tedious, we were often up to our knees in sludge and drift-snow, notwithstanding the snow-shoes. When dark, I determined to push in for the land, and pitch the tent in the first available spot. For the first time we found no drift-wood, although I afterwards, understood from Mr. Gilpin

we found no drift wood, although I afterwards understood from Mr. Gilpin

^{*} Spades, small hatchets or bill hooks, butchers' knives with sheathes, glovers' needles, would be admirable things for bartering with these people; but all ought to be of good quality, strong and serviceable. No one knows the ill-will, suspicion, and distrust, engendered by bartering with inferior, had articles, made to sell and not to use. VI. 5 T

Sledge Journey round that Pow-v-anna could have taken us a little further and shown us some; however, we had the spirits of wine to fall back upon, and we did very well. Our sledge was in a very bad condition, and I regretted not having taken advantage of our King-a-ghee friend's offer. We were, however, so near King-a-wic or King-how-common that Pow-y-anna went early in the morning and borrowed a sledge from the tupues, with which we proceeded, having three sledges instead Three crows passed us; such is the silence and death-like stillness in these regions that even such a sight and sound is worthy of note.

> Tuesday, January 24.—Thermometer, zero in the morning; -26° in the evening; -30° at midnight. Snow and sleet all day. Felt almost wet through, even with double skin coats on; towards night it cleared, but the cold became intense, and wet as we were, our clothes became encased as it were with ice. I was most anxious to get into the land, for the sea ice was still rugged and sludgy, so that every five minutes or so we were ancle deep in what seemed to penetrate every pore. The sudden clearing up, pleasant as it was, being accompanied with such severe cold made us feel it bitterly; and Mr. Gilpin was seriously frost-bitten in the face while preparing the dinner and getting wood for the fire. These sudden changes, accompanied with a keen wind, try more than a far lower temperature. Our resting place was in an open valley, exposed to the north. I was quite thankful when the wind went down. The tupuc in which we slept going up was not a mile distant, but I had no wish to try it again, more particularly as Mr. Gilpin told me in his journey up he had slept there, and had been joined by two other parties, who so filled the place that he could not stir out the whole night; and that, in accordance with their usual habits, the stench became almost overpowering. It is not pleasant to dwell upon these things, but it is impossible to understand what these people are, and how revolting they at times become, without doing so.

> Wednesday, January 25.—Thermometer —35°. A beautiful day, but very Thermometer—28°, travelling along the rugged cliffs of Cape York, or that part of the coast between the valley beyond the Tussue and Cape York. Ravines, steep cliffs, with little or no beach, characterize this part. No driftwood is to be met with, and it would not be easy to get upon the land in any part, or to find 20 square feet of level ground. Snow very soft and heavy. Even with our snow-shoes we sank continually above the ankles. Just at sunset we got in upon the beach skirting the northern shore of Port Clarence, and again came on abundance of drift-wood. A remarkable double peaked points out, stands by itself in the centre of this valley, which, like that at Kinga-wic, has every appearance of having been the bed of a river; but there is no

> stream of any magnitude hereabouts. We were all suffering from diarrhea. Natives were worse than we were. Mr. Gilpin suffered very much. Some were inclined to attribute it to the penmican, but it was more likely the exposure and over exertion:--the remedy, morphine, is almost as bad as the disease, it produces such a distressing drowsiness, when we feel at the same time that every exertion is absolutely necessary. Our dogs also began to give way, and were failing fast; from the first they were not by any means powerful. The day was so clear that we distinctly saw Ratmanoff or Ikmaaktlitke, one of the Diomede Islands. We were now about 18 miles from the ship, and had travelled nine hours, accomplishing about 12 miles. Temperature -35°.

> Thursday, January 26.—Temperature minus 32°. A dark and gloomy The night had been beautiful, but piercingly cold. The inside of the tupue was encased in ice. We were rejoined on the night before by our companions on the up journey, Inneraya, her husband, and child. They only left King-a-ghee on Monday, but, as I said before, they are so much lighter as to luggage than we are, that they invariably make better work than we do, and they also understand how to manage the dogs better. They had but three and sometimes only two: we had five to each of our three sledges; not-withstanding their two dogs had less work than ours. The travelling was very good now we were on the Point Jackson beach. The natives creet numerous marks on these flat beaches, to guide them as they go when the snow is deep and the drifts heavy. We also came across some of the stacks we had made in September and October, when we were wooding down here in the ship. We got over about 10 miles to day. Temperature minus 20°.

> Friday, January 27.—Temperature —23°. We packed up for the last time, and about 10 A.M. got sight of the ship. Travelling was heavy. Men and

dogs were both complaining. The two natives were both suffering much, Sledge Journey round and they had been of great assistance to us. We did not go into Sinnaramute, Cape Prince of Wales but kept on the outer beach. However, Pow-y-anna sent some seal and a bag containing hard frozen oil to his wife, by one of his neighbours whom we met on the road. We found the ice had in many parts separated from the land, leaving broad cracks, sometimes nearly a foot in width; these having been filled with snow, could not always be distinguished, and the sledges got into them every now and then, causing us much delay. Temperature minus 24°. About 5 p.m. we got on board, and were glad to find all well. James I. used to say it was too great a luxury for a subject to scratch himself; I felt it to be as great a luxury as I ever enjoyed. All our clothes were actually lousy; therefore the pleasure of taking them off and having a wash may be easily imagined.

ORDERS TO AND PROCEEDINGS OF Mr. GILPIN, Clerk, H.M.S. "Rattlesnake." Enclosure 2 in Commander Trollope's Letter to the Secretary OF THE ADMIRALTY.

MEMORANDUM.

Her Majesty's Ship "Rattlesnake," Port Clarence, January 9, 1854.

As you have expressed a great wish to be employed on any travelling party that may be necessary in carrying out our orders, and as I am desirous that an officer should meet me on my return from examining the state of the ice in Behring's Straits—I wish you to prepare to start on Thursday the 12th instant, taking with you Edward Hill, ropemaker, and Pow-c-anna, a native of Sin-a-ra-mute, as a guide, and proceed to King-a-ghee with the provisions and presents, (the lists of which are prepared), and wait three days for my return; making all enquiries that your knowledge of the language may enable you to express, and endeavouring to ascertain whether any idea exists among the natives about Sir John Franklin's expedition, or that the object of the "Rattlesnake's" wintering in Port Clarence, and the "Plover" at Point Barrow, is to afford assistance to our shipwreeked or distressed countrymen tance to our shipwrecked or distressed countrymen.

I should wish you to pay liberally for anything, keeping an account of the same; and taking some papers expressing our object in wintering here, to give to the chief at King-a-ghee; also bring a tin case to leave a record of our visit, with an information-board, to be placed in a conspicuous spot at Cape Prince of

The route you will follow, will be that usually taken by the natives, branching off from the coast after leaving Cape York. I shall be employed at least three days after arriving at King-a-ghee, so that I shall expect to meet you there; but as I shall leave information with the chief of my proceedings; should I be absent when you arrive, you can occupy two or three days in examining the land to the northward, (particularly observing the state of the ice,) and in endeavouring to explain to the natives the object of our search; but as I should be sorry to miss you, or be in doubt as to your proceedings, I do not by any means wish you to prolong this search beyond three days.

If I do not return on Wednesday, 18th January, I should wish you to remain at King-a-ghee until you have only five days provisions left, when you will leave the week's spare provisions for us with Ar-nark-look (Kaimoky's friend) or with Ark-roo-ark, the chief, as you may find best, and return to the ship with all the information you can acquire as to our proceedings, the wind or weather, or any thing that, may tend to show when it it probable that we shall return, or if it is

necessary that we should receive more assistance from on board.

To Mr. Henry Gilpin, Clerk, (Signed) Henry Trollope, Commander.
H. M. S. "Rattlesnake."

Enclosure 3 in Commander Trollope's Letter to the Secretary

OF THE ADMIRALTY.

Her Majesty's Ship "Rattlesnake,"

R, The compliance with results of the Secretary 1999 (1999).

Port Clarence, January 28, 1853. In compliance with your orders of the 9th instants directing me to proceed to the native village King-a-ghee, at Cape Prince of Wales, to meet you with a supply of provisions for yourself and party, and presents for the natives, I beg leave to enclose herewith a journal of my proceedings for your information.

Commander Henry Trollope, II. M. S. "Rattlesnake."

I have, &c., (Signed)

HENRY GILPIN, Clerk.

Mr. Gilpin's Journal.

Her Majesty's Ship "Rattlesnake," Port Clarence, January 28, 1853.

Sunday 15th. January 1853. Temperature 25 + .

Left the ship at 8 A.M. for King-a-ghee; stopped at native village Sin-a-ra-mute for half-an-hour to get a second sledge-skin, and to give presents to natives in compliance with Captain's orders; all much pleased. Proceeded on the lagoon, but sledge sinking deep in sludge ice we were on one occasion, obliged to take all the provisions, &c. out of the sledge, and carry them 20 yards in advance to Got on the beach; snow soft and deep; bad travelling; get it out of the ice. stopped at 4 P.M. for the night; supposed distance made, good 15 miles.

Temperature 31+. Monday 16th. Temperature 19 c.

Started at 8.30 A.M., struck across lagoon to get on outer spit, stopped three times by sledge sinking deep in sludge ice; party of natives joined us on their way to King-a-ghee: too thick to see any distance; travelling on spit uneven; and bad ice outside, hummocky, as far as I could see, apparently firm. An abundance of excellent drift-wood all along the spit, some very good large spars. Passed over a river on to the land about four miles from Cape York; stopped at 3.30 P.M. about two miles from Cape York; supposed distance gone, 11 miles.

Temperature 22 +. Tuesday 17th. Temperature 21 - .

Started about 7.30, a very disagreeable morning, very dense fog, which continued all day; snow very soft and deep, travelling very heavy; stopped at native but at Ag-go-luk; after getting all our gear into but, and making comfortable for the night, was disagreeably surprised to hear that a sledge with eight natives were coming; passed a most disagreeable night in a small hut with 18 other persons. Supposed distance gone, eight miles.

Temperature 25 4. Wednesday 18th.

Started about two hours before daybreak; two native sledges in company, snow soft and bad travelling over the land; for about three miles on the ice smooth and good travelling; stopped at three natives huts (King-ow-wuk) to shift some of our gear to an empty sledge going to King-a-ghee. From this place, as far as the eye could see, the ice very hummocky; proceeded over it for about two miles, then got on the land, where we found it very fair travelling. Stopped on the high land about 4 P.M.; supposed distance gone about 18 or 19 miles. Saw two hares, the only living things since leaving the ship.

Temperature 18 +.

Started at 8.30, proceeded along the beach for about two miles, when we

Thursday 19th. Temperature 20 1 .

attempted to go over the land to King-a-ghee; but finding the snow too deep and soft, continued on the beach, and from thence on the ice round Cape Prince of Wales; ice more hummocky and worse travelling than hitherto; had great difficulty in getting the sledge along. Observed the ice two or three miles from the shore drifting through the strait to the northward and castward. ravens about the high land. In the morning, on the beach, saw three ton casks, one with a small quantity of oil in it, also large pieces of whale, no doubt left by some whale ship. Arrived at King-a-ghee about noon; found here Commander Trollope and Mr. Stevenson, they having arrived the previous day.

Since leaving the ship have not seen any brushwood or tree of any description

growing. Friday 20th.

Fine clear day. Observed the open water in the strait, about two miles from the shore, also the ice drifting fast to the northward and eastward. Found the natives very attentive and civil, not inclined to steal; huts large and clean. Natives do not appear to know why we are wintering at Port Clarence, nor were they aware of the "Plover's" being at Point Barrow, or that any of our countrymen had lost themselves. As well as I could understand, they stated that it was very uncertain when it would be possible to cross over to the coast of Asia on the ice; they told me they did so when the weather was very cold

Saturday 21st.

Temperature 284

11 A.M. started from King-a-glice for the ship with the captain, found the snow soft and deep, ice very hummocky; had much difficulty to get sledges along; snowing fast all day, with a fresh breeze in our faces. Stopped about 4 P.M. on the spit close to Cape Prince of Wales; found my sledge broken in three places; distance gone, about six miles.

Got up soon after daylight, shortly after several natives arrived from Kinga-ghee, on driving sledges, to know if we required any assistance, as they heard one of our sledges had broken down. Repaired sledge. Just before leaving found some of the natives inclined to steal, Mr. Stevenson having lost his knife and I my flint and steel. Started about noon; snow soft, and bad travelling, made but little way; stopped about 3 P.M., having gone about six miles.

Sunday 22d.

Started about 8.30, but owing to the snowdrift the last few days, found it very bad travelling, strong wind in our faces all day, snow falling fast. A most disagreeable day. Stopped about a mile from King-ow-wuk, about sunset;

Monday 23d. Temperature 22 +

distance gone about eight miles.

L'emperature 18 +.

Bitter cold morning. Outline of land from Cape Prince of Wales to Cape York very distinct, everything frozen hard; much snowdrift during the night. Pow-e-ana, native, borrowed a sledge from people at King-ow-wuk, thinking we should do better with three sledges; travelling bad, sinking up to our ankles in the snow with snow-shoes. A most beautiful day. Stopped at sunset a short distance from native hut at Ag-go-luk; supposed distance gone eight miles.

Tuesday 24th. emperature 0.

Fine day, ice hummocky, snow soft and deep, sledge sinking below the runners; stopped soon after sunset about three miles to the southward of Cape Wednesday 25th Temperature 24-York, on the land. Joined by three natives on their way to Sin-a-ra-mute;

Wednesday 25th.

supposed distance gone 11 miles. Suffering from diarrhœa.

Thick day, small snow falling, good travelling. Mr. Stevenson, Tou-tarshik, native, and myself, suffering from diarrhœa. Stopped on the spit at Mr. Stevenson, Tou-tar- Temperature 26-, sunset; distance, about ten miles—about 12 miles from ship.

Thursday 26th Temperature 26—.

A beautiful day, good travelling. Arrived on board the ship about 4 P.M. Temperature 28-All well.

Friday 27th.

I beg respectfully to suggest, that in the event of any other parties being sent away, one gill of spirits and half an ounce of tea should be supplied as a

Temperature 22 -.

daily allowance for each person. I have much pleasure in stating that Edward Hill, ropemaker, conducted himself much to my satisfaction, and the native, Pow-e-anna, proved himself a an excellent willing man.

HENRY GILPIN, Clerk.

Orders to and Proceedings of Mr. Hobson, Mate, H.M.S. "Rattlesnake," and Mr. Bourchier, Assistant Master.

Orders to, and Proceedings of, Mr. Hobson, Mate.

Enclosure 4 in Commander Trollope's Letter to the Secretary OF THE ADMIRALTY.

> Her Majesty's Sloop, "Rattlesnake," Port Clarence, February 9, 1854.

Sir, As I consider that it will be satisfactory to their Lordships, if Kotzebuc Sound was visited, and the state of the caché left there by H.M.S. "Plover" in 1850 examined, it is my direction that you proceed to Chamisso Island, by the following route, Toop-cut-atawne, Tok-sook, Cove-e-aruk, Kek-to-a-luk, Ko-gru-park, Oboli, Show-e-yuk, thence to the head waters of the Spafarief, on to Spafarief inlet, and across the Sound to Chamisso Island. As far as we can discover, this route appears tolerably easy, with the farther advantage of being much frequented by the natives.

Kotzebue Sound was the original rendezvous agreed upon with Captain Franklin and Captain Becchey in 1826 and 1827; and on the "Investigator" leaving the "Herald" in August, 1850, it was not definitively settled whether Kotzebue Sound would, or would not, be the wintering place for the "Plover," therefore it might possibly happen that Sir John Franklin or Captain M'Lure might seek it as a rendezvous; it is with this view that I send you there.

You will be supplied with every comfort we can give, and I trust entirely to your care and caution in preserving yourself and your men from frostbite, and other casualties; remembering how much may be done, and has been done in far more difficult circumstances, and how utterly want of forethought may mar every effort, and seriously interfere with the more important destination of the ship.

You will be accompanied by Henry Toms, A.B. and William Lee, A.B.,

and will have provisions for 38 days.

Orders to, and Proceedings of, Mr. Hobson, Mate. On arriving at Chamisso you will examine the place marked in the chart, near the cliff, close to the left hand or north-west root of the spit, on the N.E. side of the island, as the spot in which the provisions were buried, and as far as may be, satisfy yourself that they have not been disturbed, but without attempting to dig them up. You will then ascend to the summit of the island, and nail an information-board on the post erected by the "Herald," burying, 10 feet magnetic north from the post, a tin cylinder with an account of your proceedings, the date of your leaving the ship, of your arrival at Chamisso, and anything you may consider useful in aiding a party to reach this ship.

You will keep a journal of your proceedings, with an account of the weather, &c., and any remarks, however simple, that tend to give knowledge of the country, its contour, the trend of the valleys, the height of the hills, rivers, trees, brushwood, drift-wood, &c., the number of inhabitants, their food and clothing the number of dogs they keep, &c. must always be useful and interesting. Pay particular an cution to the state of the ice in Kotzebue Sound, in Spafarief

Bay, as well as between Choris and Chamisso.

You will use the utmost care in issuing and economising your provisions, and as you are amply supplied with the means of barter, procure, whenever it is possible to do so, venison and fish; so that in the event of being detained by had weather, you will not be distressed for food; with this view you will of course refrain from using your own store, when other food is to be had.

Pay liberally for anything you may buy, or for any assistance you may receive from the natives, and cultivate a good understanding with them, endeavouring as far as you can, to make them understand that our object in being here, is to relieve our distressed and starving countrymen, and that any assistance they grant them, will be amply repaid.

You will keep an account of your expenses, both as regards presents and

barter, for my information on your return.

On Sundays I wish you to start an hour later in the morning, and pitch your tent an hour earlier, so that you may have time to read the prayers and psalms for the day, morning and evening.

After remaining a day at Chamisso, and making every inquiry in your power of any natives you may meet, I wish you to use all despatch in returning to

the ship by the speediest and most practicable route.

(Signed)

HENRY TROLLOPE, Commander.

Mr. William R. Hobson, Mate, H.M.S. "Rattlesnake."

Enclosure 5 in Commander TROLLOPE'S Letter to the SECRETARY OF THE ADMIRALTY.

MEMORANDUM.

Her Majesty's Sloop "Rattlesnake," Port Clarence, March 21, 1854.

As Mr. Hobson and party were only provisioned up to this date, and as we hear no tidings of his return as far as Tox-sook; I am desirous of sending a farther supply to meet him at Show-e-yuk, about 35 or 40 leagues distant. I therefore wish you to proceed in that direction on Tuesday, March 21, taking with you Edward Hill and Henry Reynolds, provisioned for 21 days, with a farther supply of eight days for Mr. Hobson, Henry Toms, and William Lee.

You will make every inquiry on your road to avoid the chance of passing him without being aware of it, and leave the letters I have given you at Cov-e-arick, Kok-too-a-luk, Ko-groo-park and Oboll, or any other place you may consider advisable, with such further intelligence of your own proceedings as you may consider would be of service to him on his return. On arriving at Show-e-yuk, you will of course make all inquiries, and if unable to elicit any information from the natives, as to Mr. Hobson, you will, after remaining one or two days, leave the provisions (with whoever you consider most trustworthy), and a letter detailing your proceedings for Mr. Hobson's information, and return with all speed to the ship.

After leaving Show-e-yuk, I do not know which route Mr. Hobson pursued, therefore I do not wish you to proceed beyond that place, unless indeed you have certain information as to his position, when you would of course endeavour

I need hardly repeat the necessity there is for taking due care of yourself and Inceed hardly repeat the necessity there is for taking due care of yourself and Inceed hardly repeat the necessity there is for taking due care of yourself and Inceedings of the men accompanying you. On no account omit changing at night, always keeping dry socks and inocassins for that purpose, even if you have to put wet ones on re-commencing the journey. I always wish the Sunday observed by reading the prayers and psalms for the day, and also, if practicable, by making a shorter journey than on other days.

Given under my hand on board Her Majesty's Sloop "Rattlesnake," Port

Clarence, March 21, 1854.

(Signed)

HENRY TROLLOPE,

Mr. Thomas Bourchier, Acting Master, H.M.S. "Rattlesnake."

Commander.

Enclosure 6 in Commander Trollope's Letter to the Secretary of the Admiralty.

H.M. Sloop "Rattlesnake," Port Clarence,

Sin, April 11th, 1854.

I have the honour to inform you that, in pursuance of your order, dated February 9th, 1854, I have visited Chamisso Island and examined the site of the provisions left there by H.M. sloop "Plover" in 1850, burying a record of my having been there, ten feet magnetic north from the pole erected by H.M.S. "Herald," with information as to the route that should be pursued by a party retreating upon this vessel. We reached Chamisso on Sunday evening, March 5th, having followed the route laid down in your orders, as far as Show-e-yok, which lies about 120 miles to the north-east of this place, after which it was no further practicable.

The coast was struck about \$5 miles to the westward of Cape Deceit, on the ninth day after leaving Show-e-yok, at which place my guide deserted me, and I obtained another with considerable difficulty, for the reward of a double-barrelled gun. The road by which he led me is little frequented by the natives, of whom very few were met with. After a careful examination of the place, I am convinced that the depôt is unbroken, but the notice painted on the rock overhead is nearly effaced, and at present illegible. The only word I could distinguish was "provisions," with the date (1850), and a few straggling letters. It would, probably, be more legible when the frost is off the ground. The fragments of a heavy clinker-built boat, completely destroyed, are strewed about the place. We started on our return to the ship on the 6th. Met Mr. Bourchier with a supply of provisions for us on the 24th, and reached the "Rattlesnake" at 6.30 p.m. of the 27th March, having been absent 47 days, and travelled 560 miles. During the whole time we have enjoyed perfect health, and returned none the worse for the severity of the weather we experienced.

Our progress has been much delayed by bad weather, and the loss of our dogs, which, notwithstanding that we were able (with one short interval) to procure them ample food, with only two exceptions fell victims to a distemper

prevalent amongst the native dogs.

Our treatment by the natives has been hospitable, and our intercourse with them most friendly, with the exception of those at Show-e-yok, who robbed us, and on our second visit seemed much inclined to molest us, the particulars of which are given in my journal.

which are given in my journal.

I do not think that they comprehend the object of our visit, and seem to pay little attention to promises of future reward for assistance they may render to

people whose business or situation they are unable to understand.

The ground we have passed over is an almost unvaried succession of low rounded hills, composed of morass; no vegetation is seen, except on the banks of the rivers, which are tolerably thickly clothed with dwarf willow. I have seen nothing that would bear the name of a tree in the whole distance travelled. I herewith forward a journal of my proceedings, with such remarks as I have been able to make on the heads pointed out in your orders. I can suggest no other improvements in the victualling of any future parties that may leave the ship than that the meat taken should be equal parts of preserved meat and penmican, and an increased allowance of Edwards preserved potatoes. The

5 T 4

rum should be concentrated, as we found that, when reduced, it froze with a

comparatively high temperature.

Cug-i-oc-to-uk-

In conclusion, I beg to recommend to your favourable notice the two men who accompanied me, namely, Henry Toms (A.B.) and William Lee (A.B.) Their conduct during our absence from the ship has been most praiseworthy; they were active, willing, and cheerful throughout.

I have, &c. William R. Horson, Mate H.M. Sloop "Rattlesnake."

JOURNAL OF THE PROCEEDINGS OF Mr. W.R. HOBSON (MATE) AND PARTY UNDER HIS CHARGE, WHILST TRAVELLING FROM PORT CLARENCE TO CHAMISSO ISLAND, AND RETURNING TO THE SHIP. Between February 9 and March 27, 1854 (inclusive).

Journal of Mr. Hobson. Mate, from Port Clarence to Chamisso Island and back.

Thursday, February 9, 1854.—Thermometer - 33°. Started from the ship at 7.30 A.M., with two sledges, nine dogs, and provisions for 38 days, accom-

panied by Henry Toms (A.B.) and William Lee (A.B.)

On first starting we had no difficulty in getting on, but in crossing Grantley Harbour found the snow heavy and our strength insufficient. After trying every method I could devise, without success, we were obliged to quit one sledge and drag the other to the beach, returning for the second as soon as we landed; this caused a delay of not less than two hours. One of the sledge dogs here refused work; he had shown symptoms of illness before leaving the ship, I therefore had him cast off to return if he can. Found the travelling along the beach easier, but still had great trouble in getting both sledges along together. At sunset we were about two miles from Tup-cut-a-toui, and the dogs so fagged as to be unable to get on, we were therefore obliged to put all our strength on the heavy sledge, leaving the other; shortly after doing so, met Tudlig, who is to be our guide, and reached Tup-cut-a-toui, about 5.30, from which place I despatched a native and four fresh dogs to bring up the light sledge; it arrived in about an hour and a half. We put up here for the night. Time of travelling 10 hours; distance about 10 miles. Several deer were seen in the distance during the day. The number of natives at this place is about 30, present at all of whom are suffering from coughs.

February 10.—Thermometer - 30°. Packed and started about 8 A.M., accompanied by Tudlig and his wife, having borrowed one dog. The morning was clear, with a keen N.E. wind, which we lost on entering the gorge; found the travelling very good. The ice had in many places fallen away from the beach, in such a manner as to appear that the water has fallen considerably since its first being frozen over; several hares were seen whilst passing through the gorge, where the cliffs are high and steep; it is the mouth of the river

At 11.30 reached Toesuc, a village of three huts; I tried to purchase a dog there but without success; there were only three about the place. Foreseeing a night in the snow, I procured a set of benders, to make a hut with. Proceeded after remaining about half an hour in the village. Shortly afterwards a herd of II deer passed almost within gun-shot distance of the sledges. We were now crossing a large sheet of water, almost a lake, called by the natives I-mou-ruk, where the travelling was very heavy. At four o'clock, having reached the last point where we could obtain brushwood, pitched for the night, under the lee of a cliff. Our hut is made with seven slight bent poles or benders, and the sledge skins, which are each six deer skins sewn together. The poles are fixed in the snow, bent over at the top, and lashed, forming a circular framework about four feet high in the centre, and covering just sufficient space to allow five per-The snow shoes are stuck into the snow between the poles sons to lie upon. to prevent the lower part of the skins from being pressed in. The sledge skins are then thrown over, and snow heaped round the sides to keep the wind out. When procurable, a little dry brushwood to lie upon. This is the native plan, to which we add our tent bottom, which is a great improvement. Time of tra velling eight hours; distance about 11 miles. Going out of the hut a little

before 12 o'clock, I observed the thermometer standing at - 39°, with rather a

good aurora. On taking the glass inside it rose to +05°.

February 11.—Thermometer—36°. Packed and started at 6.30 a.m., crossing the lake. On our right hand the Kig-li-wi-ak hills rise almost abruptly from the margin, whilst on the left the land is low, and composed of the low rounded bills which seem to be the main feature of the country about here. I observed a deep gorge leading to the eastward, through the Kig-li-wi-ak range. After travelling about two hours, found the second sledge considerably in the rear; stopped, and sent the dogs back; on its coming up shifted the weights, and gave them one of our dogs. Arrived at Cuv-vi-i-rook at 6.45. after 12½ hours of heavy dragging, during which time we travelled about 18 miles. Put up for the night at a descreted hut; there are seven here, all large. The inhabitants are absent now, hunting.

February 12—Thermometer — 34°. Read prayers. Started at 8.30. In getting the sledges down a steep bank, the light one (No. 4) broke down, and was taken back to the hut, where I left it, and the sledge skin lent by Ki-mo-ki; packed everything on the remaining sledge and proceeded; it was nearly ten o'clock before we got away. Struck the banks of a river called by the natives Cug-i-oe-to-uk, almost immediately up which we travelled, at times striking across the land to avoid a bend of the stream. The travelling generally was very heavy, it being at times as much as we could do to start the overloaded sledge. At 3.30 arrived at two huts called Hung-i-ow-ret, where there are about 30 inhabitants, children forming the greater part of the number. The banks of the river are thickly clothed with brushwood (dwarf willow), amongst which a great number of ptarmigan were seen. As we are informed that the road to Kek-to-a-lek is very bad, I resolved on not pushing on. I am not altogether sorry that we have made such a short day's work, as it is Sunday, and our clothes want drying; the dogs will be none the worse for a little rest. The huts here are small and dirty, but the people seem tolerably well off; they have abundance of hares, ptarmigan, and fish, and a good many dogs. Read the evening service.

February 13.—Thermometer — 40°. A clear calm morning. Started at seven, having bartered seven ptarmigan. Found the road overland so bad as to force us to keep the course of the river, which was pretty fair travelling, but increases the distance much. The banks are thickly lined with brushwood and literally teaming with ptarmigan. The sledge running tolerably lightly, I got out of harness and shot three; I could easily have killed many more, but they sat on the bushes in places where they would have fallen into thick snow and been lost; even shouting at them would not make them fly. At 1 P.M., passed Kek-to-a-lek, which is deserted; opposite this place we found clear running water, where the river had been dammed, seemingly for the purpose of fishing. 3.30 arrived at Noo-kei-row-e-lek, two inhabited huts; the people seem well off, but refuse to sell anything for dogs' food; I therefore fed them on ptarmigan, reserving the remains of what was brought from the ship as a stand by. Shortly after our arrival a man brought in four hares he had just snared. There are about 15 inhabitants here; they will by no means permit us to put anything on their fire, although there is a large one in the hut; there seems to be some superstition against it. They have many dogs, but refuse to sell any. Time of travelling, nine hours; distance, 16 miles. The temperature has been so low to-day that some brandy I had with me was frozen, no uncommon occurrence with the reduced rum.

February 14.—Thermometer — 22°. Started at 7 a.m., a fine clear morning, with a light northerly breeze. Found the travelling good, making considerable progress along the river. 8 30, struck across a piece of land where the road was better than any laud travelling we have yet met with. On striking the course of the stream again we were obliged to take the dogs out and lower the sledge down a steep bank. Since starting this morning, we have been passing some strange peaks on our right; one on the top of a slightly rounded hill has much the appearance of a ruined fortification. The banks of the river are less thickly clothed than nearer the mouth. A few ptarmigan were seen. During the day we passed two inhabited huts, at the first of which we were unable to procure dog's food, but succeded in getting some large fish at the second. It was about 3.30 p.m. when we passed this hut, and Tudlig, who had become exceedingly lazy and useless, wanted to remain; I however determined on pushing on. He remained behind on pretence of getting his moccassins mended, saying he would follow. After travelling until dark, we saw two deserted huts and a

VI. 5 U

Mate, from Port Clarence to Chamisso Island and back.

Journal of Mr. Hobert, mondar, which I supposed to be Ko-gru-poik, the place I wanted to fetch, and prepared to remain there for the night. When the sledges were unpacked and the last cleared. Tudlig, and his wife, who had also remained behind, came up and told us we were not at Ko-gru-poik; it was too late now, so we had to make the best of it. The hut we chose, although better than the other, is little short of rainous. We found it excessively cold during the night, from which cause my watch stopped; this will prove a great inconvenience. Time of travelling, 11 hours; distance, 15 miles.

Wednesday, February 15.—Thermometer — 22°. Packed and started about 8.30, having made a later start than usual, from misjudging the time. Passed Ko-gru-poik about 11.30, and pushed on without stopping, hoping to reach Obell to-night: the road, however, became so heavy as to plainly show that we had but little chance of doing so. The river, as it narrows, is less clear of snow, and the travelling consequently heavier. Took the land at 3.30, and pushed on until nearly dark, when, getting into heavy snow, and the dogs, from sheer fatigue, refusing further work, I found that it was useless to attempt proceeding, our strength being barely sufficient to start the sledges; we therefore pitched for the night, under the lee of a low hill. Our hut is made in the same way as when we first slept on the snow, except that we were forced to substitute the tent bottom for the sledge skin left at Cuv-vi-e-rook, and had nothing to lie upon but a buffalo skin. I am sorry to see a mist over the hills this evening, which I have observed to be a certain forerunner of wind. Time of travelling 9 There being no wood near, we were obliged to hours; distance, 12 miles. content ourselves with some frozen pork and tea boiled by the spirit lamp.

February 16.—Thermometer—23°. Started without breakfast at about 9, only intending to reach Obell to-day. Shortly after leaving our camping place a strong north-easterly wind sprung up, sweeping across the plain that extends for a great distance before us, with a cutting severity that I have not before experienced; we were passing along some rather high cliffs, which were almost hidden from us by the snow drift; we got on with great difficulty, the dogs almost refusing to face the snow drift. Reached Obell at about 3 P.M., having come six miles in as many hours, with exceedingly hard labour. One of our dogs died almost immediately we arrived; he gave up work, and seemed to be taken ill exactly in the same way that the other one we lost was. a man ill in the hut we put up at, apparently with cold and asthma, the women therefore refuse to sew anything for us, although our mocassins are much out of repair. I hear that a child has died here lately. We had much trouble in procuring wood and making a fire; the people will not suffer us to cook in the hut. As far as I can discover, this superstition is in some way connected with their catching deer; they do not seem at all willing to explain it. During the evening an old man performed a strange incantation for the recovery of the sick man. Scating himself before the fire, in a crouching position, he commenced shaking a skin between his hands, and rapidly uttering strange guttural sounds, seemingly only a few words, which he constantly repeated, being occasionly joined by others of the party, but only in ejaculations. My knowledge of the language is insufficient to allow of my catching the sense of what he said. This lasted for more than an hour and a half, during which time the chief performer never for an instant ceased shaking the skin, or altered his position in the slightest. About 12 o'clock at night I was awakened by one of the natives lighting our candle, and, without speaking, turned round to watch proceedings. The sick man was groaning much, and seemingly in great pain; an old woman passed a skin band round his head, with a stick attached to it, which she used as a handle to lift and lower his head by; at times he permitted this to be done, but at others obstinately refused, on which she pronounced a few words (always the same), the only one of which I could catch was their name for the evil spirit (Ee-ri-goek). There are three huts at this place, and about 50 inhabitants, a large proportion of them children. They seem well off

for venison, clothing, &c., but have few dogs, which they refuse to barter.

February 17.—Thermometer—17°. A light air from the northward. Started from Obell about 7.30, having had much difficulty in getting Tudlig out of the lut; he is exceedingly lazy and sulky, and evidently disinclined to proceed. Shortly after starting the sledge capsized in going down a steep bank. I rather suspect Tudlig, who was leading the dogs, did this for the purpose, as he made a sharp turn in a manner that no one so much acquainted with the management

of a sledge as a native must be would be likely to do by accident. When we Journal of Mr. Hob were righting and restowing the sledge, he laid down and refused to assist. Clarence to Change On first starting, we followed the river for a short distance, then striking across Island and back a low hill, we got upon an extensive plain, where our progress was slow from the heaviness of the road. Several small rounded hills spring from the plain, having much the appearance of islands. A great number of deer were seen during the day; towards the evening, a herd coming rather near, I despatched Tudlig to try and shoot one; he fired a good many shots without success. About five we again struck a bend of the river; shortly afterwards the sledge, shooting rapidly down a steep bank, broke the ice, and remained fixed; we all got wet up to the knees. I was much afraid that frost bites would be the result; this was fortunately not the case. I think the low temperature caused the water to freeze on our mocassins too quickly to penetrate much. We were forced to unload the sledge, and take it some distance round before we could get sound ice. I attribute the weakness of the ice in this place to rapid springs. It was nearly 8 o'clock before we reached the hut, all a good deal tired, having had 12 hours most laborious dragging, and made about 14 miles. The name of this place is Poc-loc-low-reuc. There is one large hut inhabited, and several more or less ruinous in the vicinity. There are about 25 people here, who seem

well of, but have few dogs, which they will not part with.

February 18.—Thermometer—22°. On packing the sledge this morning I discovered that it had been so seriously damaged by its capsize yesterday, and the descent through the ice, as to render it uscless for us to proceed with it; one of the runners was snapped and all the arches broken; I therefore exchanged it with a bunch of small blue beads and eight hands of tobacco for another, the best I could get, but much inferior in quality to our own. Packed and started about 8.30, having bartered a double haunch of venison, two hares, and three ptarmigan. Morning fine and clear, with a light northerly wind; found the travelling heavy. Arrived at Show-e-yok (a village of four huts) shortly after 3 o'clock, having travelled about seven miles in six hours and a half. This being the last village met with for several days we remained here to get a supply of dogs' food. huts here are two and two, considerably detached, so as almost to form two distinct villages. The inhabitants are well clothed and have a large supply of venison, which they seem ready to barter; of dogs they seem to have no more than they require for their own use, I have been unable to barter one. The natives here are less civil than we have found them elsewhere, and evince a

strong disposition to steal anything they can lay hands upon.

February 19.—Thermometer -25°. The natives being troublesome I dispensed with reading prayers; packed and was ready to start about 8 o'clock, when I discovered that Tudlig had made up his mind to proceed no further. nor could I prevail upon any man in the village to become my guide, even for the reward of a gun. Truly, the native reports of the road are far from encouraging; they describe it as hilly and unfrequented, without brushwood, or any possibility of procuring supplies. I can gain no information as to the probable number of days it will take to reach the coast. As a last resource, I started off for the hut I slept at last night, in rather a despairing mood, and repeated my offer of a double-barrelled gun, which to my great joy and surprise was accepted by an old man named Ow-wock; the only preparation he required to make was putting a supply of dry grass and tobacco into his bag, and he was ready to accompany me; resolved not to part with him again. We returned together to Show-e-yok, and start to-morrow morning.

I wrote a short account of our proceedings to Commander Trollope this evening, which I intend giving Tudlig to deliver.

February 20.—Thermometer -20°. The guide I engaged yesterday told me this morning that a man in the village would lend me a capital sledge. I quickly struck a bargain with him, giving 10 hands of tobacco and a shirt. Another man lent me a dog, for which I gave five hands of tobacco and a few blue beads. I considered it better to take both sledges with me. Whilst packing the sledges, I discovered that our axe, two large knives, and some tobacco had been stolen. I succeeded in recovering the axe and one knife, but could get no clue to the other things. Some small gear was also taken, amongst which were a spoon, some matches, &c. Started about 7.15; finding the road better than I expected; there was a sharp N.E. wind which rendered travelling very unpleasant, especially as our road was across some hills. Lee got his nose

Journal of Mr. No ison. Mate, from Port Clarence to Chamisso Island and back.

and wrist frost-bitten, but not severely. Our progress was good, the snow being very hard frozen; several deer were seen whilst on the hills. About 2.30 struck the course of a stream called by the natives E-nu-lu-muk, which I think is a tributary to the Cug-i-oc-to-uk; before we got into the course of the river our guide stopped and made a small fire, for what purpose he would not tell me. The snow being blown off the river we made great progress along the smooth ice. There are a great number of large stones along the banks and but little brushwood. Shortly before stopping for the night a pack of at least 40 hares started from a small patch of brushwood; I tried to get a shot at them, but without success. Pitched for the night at 4 r.m. under the lee of a cliff close to a patch of dry brushwood. On opening the siedges we discovered that at least 30lbs, of biscuit had been stolen from us at Show-e-yok, which is a most serious loss. A great number of hares were seen along the banks of the river. Time of travelling 83 hours; distance about 14 miles.

February 21.—Thermometer—28°. Packed and started about 7.15, with a good road. For the two first hours we were able to keep the dogs at a smart trot. As we got further up the river found the snow lay heavier on the ice and the banks less stony. The land on both sides of us is still a succession of low rounded hills, composed of morass. The course of the stream is rather circuitous, but enables us to make good progress. One fox, a great number of ptarmigan, and the tracks of many deer and some wolves were seen during the day. The weather has been dark and gloomy. Towards the afternoon a stiff north-westerly wind sprung up, which, however, from the shelter afforded by the banks of the river, did not incommode us much. At about 3.30 we came to a bend where the stream winds back nearly in the direction from which we had been coming. Shortly after passing this, saw a small deserted hut, where, as it was now blowing very hard, with a considerable snow drift, I determined on passing the night. The hut is called E-tum-ner-it, and is the smallest that I have yet seen: it seems not to have been inhabited for a long time. Time of travelling, 8% hours; distance, 13 miles.

February 22nd.—Thermometer—15°. Blowing nearly a gale from N.N.W. with so heavy a snow drift as to render it impossible to travel. The hut had been bitterly cold during the night, but by raising a large fire we contrived to keep ourselves warm at the expense of being almost suffocated with the smoke. On going down to the sledges in the evening, for the purpose of feeding the dogs, I found that they had torn the tent bottom, which we use as a sledge skin, so much as to allow them to drag out a bread bag, in which some of their food is kept. Towards night the wind fell, and the weather assumed

a better appearance.

February 23.—Thermometer + 4°. Shortly after waking this morning, received a call that soon put us upon the alert. Toms, who had gone down to the sledges, called out to me that they were both gone, and that he thought he could see them some way down the river. I could attribute this to no one but the natives, and remembered that our fire-arms had not been brought into the hut. Arming ourselves with heavy sticks, we started in pursuit of the supposed maranders, but were glad to find the sledges safe at the bend of the river. After satisfying myself that the contents were untouched, we dragged them back to the place they had been left at. It turned out that our guide had removed them during the night, to be out of the way of the dogs and snow drift. Packed and started at about 8.30, having been some time delayed refitting our harness, &c, which the dogs had torn to pieces during the night. They gnawed the canvas and rope to pieces, besides afterly destroying two pairs of snow shoes that had been left within their reach. After following the course of a small stream, which falls into the river near where we slept, for about three hours, we commenced the ascent of a steep hill, up which we were obliged to take the sledges separately. It was two o'clock before they were both up. Shortly afterwards we struck a small mountain rill, the course of which we followed until about four, when we came to some old deer snares, and pitched near them. They supplied us with wood for cooking. There are the largest pair of deer's antlers near them that I have ever seen, save those of the moose, which they nearly approached in size. The hills we are crossing are excessively barren; nothing but a little withered grass and stunted brushwood (the latter very scarce) is to be seen. Time of travelling, 7½ hours; distance, 8 miles. Both of the men are complaining much

of their eyes, from the effect of yesterday's smoke. The day has been dark and Journal of Mr. Hobson Mate, from Port

gloomy, with a light easterly wind.

February 24.—Thermometer—3°. Packed and started at 7.30. A most Island and back, unpleasant morning, with a light easterly wind and snow-fall, which increased as the day advanced. For some miles we travelled over a succession of low rounded hills, composed (as indeed all the land about here is) of morass. At 11 A.M. struck the course of a stream, the same we followed yesterday afternoon, here much increased in size. It hears the appearance of the head waters of a small river, which must lead us to the coast soon. After travelling down it for three hours, brushwood again began to make its appearance, and a few ptarmigan were seen. A slight break in the weather showed us a rather high and sharply outlined peak, hearing nearly west from us. About 4 P.M., finding a convenient place, we made our hut by the left-hand bank of the stream, near a patch of tall dry brushwood. Time of travelling, 8½ hours; distance, 15 miles. February 25.—Thermometer -8°. Packed and started at 7. A considerable

fall of snow had taken place during the night, which makes the travelling very heavy; the wind still continues to the eastward. Whilst following the course of the stream many ptarmigan were seen. At 1 p.m. struck across a hill to the eastward, up the steep part of which we had to drag the sledges separately; after getting them up, we continued ascending a gentle slope until about 3, when we commenced the descent, and camped at about 4.30 at the foot of the hill, near a small lagoon where there is brushwood. Time of travelling 9½ hours;

February 26.—Thermometer -- 3°. Read prayers, packed and started at 8; wind from the S.E. with a light fall of snow; travelling tolerably easy. are two remarkable peaks visible to the westward of us, which I suppose to be either the Asses or False Ears. At 10 reached an extensive plain which stretches as far as we can see before us. We here met two natives, the first seen since leaving Show-e-yok. Shortly after 12 arrived at Kip-lik-tok, a village of four buts: the only needle there are two means and arrived at Kip-lik-tok. four huts; the only people there are two women and some children, who are particularly dirty and ill clothed; the men are all out hunting. There seems to be a good supply of venison in the place. There are very few dogs about. I observed that before we entered the village the women lit a small fire in the track we were to pass over; they hailed the guide to stop until it was done; I was unable to discover the meaning of this, but conclude it is some superstition regarding the arrival of strangers. We purchased a hare, about 15lbs. of venison, and some dogs' food, for a little tobacco and some needles. They would by no means permit us to chop the dogs' food with the edge of an axe, but had no objection to its being broken up with the back; I have noticed the same thing at other villages. As it was early in the day, I only remained about half an hour, and then pushed on until 3.30, when we pitched by the banks of the river which we had struck again at Kip-lik-tok, but did not follow as it is very winding. We saw a very large quantity of deer on the plain, and met one native who was hunting. One of our best dogs refused work this morning, but I hope may recover, as he took his food greedily. Time of travelling 7 hours; distance 12 or 13 miles. Read the evening service.

February 27.—Thermometer - 22°. Started at 7.30; travelling across the

plain, at times crossing a bend of the river, which is called by the natives Pittock, and steering for a low point about 10 miles distan About 12 passed a village. which we are told has been lately described, on account of three men having died there. 1.30 passed the last brushwood that is in sight; we therefore put sufficient on the sledges for cooking, and pushed on; reached the point seen in the morning about 3, and stopped at 4 under the lee of another, about a mile-and a half further on. The ground we have been passing over for the last two hours is averagingly rough, and in summer is I should imagine, an extensive hours is exceedingly rough, and in summer is, I should imagine, an extensive marsh; there is no high land to the northward of us, and altogether the place has the appearance of a river's mouth. I expect to strike the coast to-morrow; the road has been very bad all day. Time of travelling S₂ hours; distance

11 or 12 miles.

February 28.—Thermometer -3° . Packed and started at 8, with one sledge, and ten days' provisions, being convinced that we are close to the coast, and not many days' journey distant from Chamisso. I left the other in a conspicuous place near where we slept, and buried the remaining provisions and every thing else we could spare close to it. For two or three hours after starting we

larence to Chamisso

Clarence to Chamisso. Island and back.

Journal of Mr. Hobson, were tray elling over a frozen marsh; about 11 we had emerged on to clear ice; I broke and tasted it, and found it perfectly salt. About 2, we were abreast of a low point, and after rounding it found the land trend to the southward considerably; I therefore conclude we are to the westward of Cape Deceit. Not a vestige of brushwood is to be seen; the hills, which are low and rounded, are bare of anything approaching vegetation; the ice in some places rough and slightly packed. In the afternoon the dog borrowed at Tup-cut-a-toni gave up work; as he was evidently dying, and in much pain, I shot him through the head. The dog that was taken ill vesterday gave us much trouble to get him on; I fear he will not lest long. Pitched for the night at 4.15 close to the beach, wherewe found plenty of drift wood, most of which seems to have been thrown up some time. Whilst we were making our buts, &c. a number of deer passed near us, I despatched the native to try and shoot one; he returned in about an hour and a half in great glee at having succeeded. This being his first attempt with the gun, I am very glad that he has got one, as I am thus supplied with a good stock of dogs' food. Time of travelling 81 hours; distance 15 or 16 miles.

March 1-t.—Thermometer + 20°. Started with the empty sledge at about 6 A.M. to bring in the carcass of the deer shot yesterday, leaving one man to cook breakfast. On coming up to the place where it was buried, we found a wolf prowling about; he slunk off without giving us a shot at him. Cutting up the venison, and selecting what we wanted, occupied us until 8, when we started, having buried about one third of the whole in a secure place, which we marked by putting up a pole. The travelling was very good all day. We have been passing shallow bays, the headlands of which are high stony cliffs, which, from their ragged frozen surfaces and the masses of ice collected about them, present much the appearance of ice cliffs. The ice is rough and much packed, especially abreast of the points just referred to; by keeping well off those we had a smooth road. The day has been dark and gloomy, with a fresh south-westerly breeze. During the afternoon four high peaks were seen inland some miles distant. About 4 P.M., finding we could not reach the point of the next bay before dark, kept in for the beach, which we reached in half an hour, and pitched under the lee of a steep bank. There is plenty of drift wood here. A great number of deer were seen during the day. Several native graves have been passed, and here and there we crossed an old sledge track; a native fishing net and drinking cup were also seen, indicating the vicinity of natives. travelling 8½ hours; distance 13 or 14 miles.

Thursday, March 2 — Thermometer +5°. Packed and started a little before seven: morning gloomy, with a strong south-easterly wind. Found the travelling better than we have yet had it. The land we are passing along is a succession of high cliffs of the same description as those seen yesterday, with shallow bays between, on the beaches of which there seems to be abundance of drift wood. The ice is much packed, especially inshore, but by keeping out a little we got smooth travelling. In many places immense blocks are thrown up under the cliffs. I should think, from appearances, the ice must have been broken up by a heavy gale of wind, after obtaining considerable solidity. About 12 passed a point, off which there is a very remarkable rock, distant about 200 yards, and leaning slightly towards the cliff. Adjoining this there is a perfect wall of ice, formed of heavy pieces, and extending nearly to the shore. At this place we had much difficulty in threading our way through the rough ice. As soon as we opened the bay, a village on the heights was observed, which at first seemed to be uninhabited. A fox was prowling about within a few yards of a hut, and a couple of ravens were perched on the stage where skins, &c are kept. Concluding from this that there was no one there, I was on the point of sending a ball at the fox, when a woman appeared from the hut. The wind having freshened considerably, and the snow drift and fall being considerable, I decided on remaining here for the night, although it was yet early. I was glad to meet natives, for the sake of gaining certain information as to the distance we are from Time of travelling six hours; distance 10 miles. The name of this Chamisso. village is Kip-pel-lik. There are two huts in repair, and two ruinous; only one The people here are one man, three women, and three children; is inhabited. two of the latter are perfectly blind, and the third seems to have defective eyesight. The remainder of the people are absent seal hunting; they have left no dogs or sledges here, and the inhabitants seem to have but a scanty supply of food. We are informed that Chamisso Island may be reached in one day from here; but that we shall probably spend one night on the ice, as it is a very long Journal of Mr. Hobson Mate, from Port

day's journey.

Thermonicter — 16°. Blew very hard from the south-cast during Island and back. March 3.the night, with a considerable fall and drift of snow. Towards the morning the wind fell, and the weather cleared, and by daybreak became very fine; the wind had shifted to the N.E. We saw Chamisso Island from the heights before The people here have treated us with great civility, and promise to sell me a supply of blubber for the dogs on our return. Packed and started by Found the travelling better than I expected, considering the quantity of snow that has fallen. As we drew out from the land, found the ice rough and packed, caused, I should think, by shoal water. After passing through six or seven miles of this, we again got upon smooth ice, and continued travelling until 7.30. I intended to push on to Chamisso, but was obliged to pitch at that time short of our mark, as since sunset the weather has become thick and overcast, and we got amongst rough ice, lost sight of the land, and had nothing

to guide us. Time of travelling, 12½ hours; distance, 20 miles.

March 4.—Thermometer + 20.° A dark gloomy morning, with a strong easterly wind and much snow-drift. Started at 6.45, and reached, as we thought, Chamisso Island about 9 o'clock, having travelled five miles. I immediately ascended to the highest point to bury the information, but on arriving there was disappointed to find that we were on Choris peninsula, instead of the island a slight break in the weather showed the right place, and we could disisland; a slight break in the weather showed the right place, and we could distinguish the pole on top of it; there is a large pile of stones here, I suppose one of the "Herald's" surveying marks, which in the gloom we mistook for the information-post. As the weather has become very bad I resolved on not taking the sledge across, but tried to reach Chamisso Island myself; the snowdrift and fall, however, increased to such a degree that I was obliged to relinquish the attempt. The place that our tent is pitched is a sandy bay, extending to the northward of Cape Garnet, which has, I believe, received the name of Blubber Bay; there is a good deal of wood standing up along the beach, seemingly for the purpose of fire wood; the only drift-wood I saw was a fine straight young pine-tree, that would have made a mast for a large boat.

March 5.—Thermometer—26°. Blew very hard from the E.S.E. with a heavy fall and drift of snow. The morning was so had as to prevent our starting, although I am most anxious to do so, as we have very little dogs' food with us, and not enough of our own provisions to give them a single feed from it. Read the morning service, and afterwards, there being a slight improvement in the weather, I attempted to cross to the island, accompanied by Toms, with the materials for burying the information-cylinder; but when midway between the land and Chamisso Island, the wind freshened again, raising so great a snow-drift as to prevent our seeing 20 yards. We were therefore obliged to retrace our tootsteps, which we did with much difficulty, the snow-shoe tracks being filled up: fortunately two of the dogs had followed us, and their feet having sunk deeper than ours, enabled us to find our way back. At about 3.30 the weather cleared sufficiently to allow of our striking the tent and pushing across to Chamisso, which we reached about 5.45 and pitched under the steep cliffs at the northern point. I intend, weather permitting, to make an early start to-morrow, so as to reach Kip-pel-lik, without sleeping on the icc. Read the evening service.

March 6.—Thermometer + 25°. Started for the information-post at 5 o'clock, accompanied by Toms, leaving Lee to go on with the sledge as soon as he could get it packed, he got away about half an hour afterwards; I hoped by starting thus early to reach Kip-pel-lik to-day, but was doomed to disappointment. reaching the summit of the island we immediately commenced to nail up the notice, and bury the cylinder in which is the following information:-

"Her Majesty's Sloop 'Plover,' Commander Rochfort Maguire is wintering at Point Barrow.

"Her Majesty's Sloop 'Rattlesnake' is wintering in Port Clarence with the view of affording assistance to Sir John Franklin's expedition, and the crews of the vessels under Captain Collinson, sent in search of him.

" HENRY TROLLOPE, "Commander H.M.S. 'Rattlesnake.

[&]quot;, Port Clarence, February 9, 1854."

Journal of Mr. Hobson, Mate, from Port Clarence to Chamisso Island and back. "Chamisso Island, Kotzebue Sound was visited by a party from H.M.S. Rattlesnake;' we left the 'Rattlesnake' in Port Clarence, on Thursday February 9, 1854, passing through the following places, each place forming one day's journey, with the estimated distances annexed.

	Miles,
'Tup-cut-a-tam	- 10
Snow near Tocsuc -	- 11
Cuv-vi-e-rook -	- 18
Shung-e-ow-ru -	- 09
Noo-kui row-i lik -	. 16
Hut near Ko-gru-pack	- 15
Snow near Obell -	- 12
Obell	- 06
Poc-loc-low-rel-ec -	- 14
Show-c-Yok	- 07
Delayed for a guide -	
Snow -	- 147
Deserted Hut	- 13 On River E-nu-lu-nuk.
Delayed by weather -	
Snow	- 087
Snow	14 or 15 (F. pp. lp. ppl. and Pit tools
Snow	14 or 15 E-nu-lu-nuk and Pit-tock.
Snow	10 103
Snow	13 or 14 On River Pit-tock.
Snow	15 or 16)
Snow	13 or 14 On sea coast.
Kip-pel-lek	- 10
On sea ice, near Chamisso	- 20
Chamisso Island -	- 05
Oliginized tolaid	

"We arrived at Chamisso Island on Saturday March 4, 1854, and placed this record of our proceedings 10 feet magnetic north from the 'Herald's' mark on the summit of the island, and propose returning to the 'Rattlesnake' on the same day.

"WILLIAM R. Hobson, "Mate, in charge of the party.

" As far as Show-e-yok, a better route would be made by sleeping at the following villages:—

"Tocsuc - 16 | Ko-gru-puck - 16 to 18 | Cuv-vi-e-rook - 24 | Obell - 10 to 11 | Show-e-yok - 21'

The coast is struck just to the eastward of some high cliffs, near which there is a village on the heights called Kip-pel-lek; after three days' journey down the coast, a deep inlet will be seen which is the mouth of the river Pittock; two villages are here met with, at the last of which, Kip-lik-lok, a guide should be obtained for Show-e-yok. Between these places no natives are seen, and no supplies can be obtained. The date given here for our arrival at Chamisso, is that on which we reached Point Garnet; the weather prevented our starting on the same day, but as this can be of little importance, I made no alteration on discovering my mistake. The "Plover's" bottle was not sighted, although our cylinder must be close to it. The earth has evidently been disturbed, although not very lately, and we found the remains of a small fire that had been lighted over the place. I conclude that the "Plover's" information must be buried under a large stone which we were unable to remove. Besides the "Herald's" mark there is a small slab here, put up by a Russian vessel several years before. While we were thus employed, a change took place in the appearance of the weather. The wind, which had been light from the E.N.E., had freshened considerably, and the morning and the sky became overcast and threatening. We now proceeded with all speed to the spot were the provisions are buried. I find that, to all appearance, nothing has been touched. We dug up some

fragments of a large boat, apparently clinker-built. She must have been Journal of Mr. Holliterally smashed to atoms. For some time I could discover no notice of the Clarence to Chami presence of provisions, but at length saw something painted on a large flat Island and back. stone, high up on the cliff. Climbing up to this, I was able to make out the word "provisions" without difficulty, as also the year when they were placed there (1850), but nothing else was legible, except a few straggling letters. I spent some time in scraping and rubbing the face of the rock, in the hope of reading the notice, but without success. It might possibly be read when the frost is off the ground. It was 9 a.m. before we had finished, and there being now a considerable fail and drift of snow, we went round to our last nights' sleeping place, and struck the sledge track at once. Following this, we passed between Puffin Rock and the island. In a very short time it became difficult to follow the track, so rapidly was it filling up. It also became apparent that the wind had shifted or the sledge swerved from its course. On catching the sledge, which we did after three and a-half hours' rapid walking, I consulted the compass, and found that both had been the case. Travelling being no longer practicable, we were obliged to pitch at about 1 P.M., having been under weigh about 7½ hours, and travelled about 14 miles, although, I fear, in a very circuitous direction. The dogs had the last food we had last night. If the weather permits us to reach the village to-morrow, this will not matter much, but the evening is most unpromising; the snow drift and fall have increased,

and it blows a perfect gale from the south-westward.

March 7.—Thermometer — 2°. The morning even worse than last night.

The south wind, snow-fall and drift, are almost blinding, but the falling temperature gives some hopes of a change. I begin to feel considerable uneasiness about the dogs, and judge it prudent to reduce our own allowance, as we have not much provisions with us. At 12 the weather cleared a little and we made a start, but there was still a snow drift and the most cutting wind I ever experienced blowing in our faces: these, however, decrease as the afternoon advanced. Pitched about 5.30, having travelled seven miles. We found that we had wandered considerably out of our course yesterday. Pock (the white dog) died yesterday: he has been evidently failing for the last week. I had him skinned, and tried if the other dogs would eat him, but nearly all of them

refused.

March 8.— Thermometer — 10°. Spent a most wretched sleepless night. I do not think that one of the party, natives included, slept half an hour during The wind had shifted to the northward, and the drift-snow, the whole time. finding its way through the torn tent bottom, which had now become the weather side of the hut, was so deep inside as to bury a large canteen. From the late high temperature, and snow drift, our clothes and skins became wet and are now frozen as stiff as boards. In the morning there was still a considerable snow-drift, but the wind fell as the sun rose, and we started about half-past eight. Our spirits of wine were exhausted, so we were unable to cook anything. The men being cold and cramped, I served out half a gill of rum a-man, off which, and a little raw pemmican, we breakfasted. About 10 we met a Spaf-a-rief native, who had been out sealing. He promised to bring some seal and blubber to Kep-pel-lik, for barter.

We reached the village about 1.30, right glad to do so, having travelled ten miles in five hours—thus passing over 31 miles for the 20, which is about the distance between Chamisso Island and this place. I remain here for the night as our clothes require mending and drying. The dogs worked better to-day than I should have deemed it possible to do after so long a fast as they have had. They were perfectly ravenous when fed. I got some moccassins at this place, but had much difficulty in getting them to sell me sufficient

blubber to last the dogs to Kip-lik-tok.

March 9.—Thermometer -18°. Started about 7, having got our clothes in a manner dried and mended, the weather was exceedingly fine, with a light north-easterly wind, travelling very good. We did not stop until after 6 p.m. when inding a convenient place for camping, we pitched for the night. Time of travelling 11 hours, distance 22 miles. Our last provisions were used to night, but we pick up the venison we buried, early to-morrow, which will be more than sufficient to last until we reach the sledge we left behind. All our biscuit is out to-day, although it has been used with the greatest economy since our loss at Show-e-yok.

Journal of Mr. Hobson^a Mate, from Port Charence to Chamisso Island and back

Friday, March 10.—Thermometer - 2°. Blowing very hard from E.N.E. with a considerable fall and drift of snow, started shortly before 6, and reached the place where our venison was buried about 9: on approaching the place it became evident that we had been forestalled, as deers' bones was strewing the snow in all directions: on coming up to where it should have been we found that a wolf had been beforehand with us, and left nothing but the skin and one shin bone perfectly cleaned. There was now nothing to be done but to push on for the other sledge, which is within reach of a long day's work. After getting into the inlet at the mouth of the Pit-tock, being nearly before the wind, we made sail on the sledge, with a buffalo skin, which I think helped us a little. We were forced to stop short of our mark about 6 P.M. as the snow-drift was so thick as to hide everything from our view, and we feared getting embayed: I do not think we can be far from our sledge, as notwithstanding the travelling has been bad, and the weather worse, we have made a long day's work and considerable progress: my only fear is, that from being obliged to keep the left hand land on board, we have got into a bay we noticed here in passing the other

way. Time of travelling, 12 hours; distance, 18 miles.

March 11.—Thermometer -5°. We were all awakened about 2 o'clock this morning by the sledge skin blowing off the top of our hut, the wind had shifted to the north-west, and blew very hard with a great snow drift: daylight brought no improvement, we tried to make a start but could not face it, I have not seen such drift since we have been out. We have been compelled to remain here all day, our condition is far from enviable; the hut is full of snow, and we are cold, hungry, and without the power of helping ourselves; the native seems to feel it most: he is sitting with his head buried under his coat, knocking his feet together, and looking the picture of misery, he has not moved or spoken

during the whole day although he is generally most loquacious.

March 12.—Thermometer - 15°. The weather having cleared during the night, started at 6.30, and came up to our sledge in about an hour; we immediately set to work upon some raw pork and pemmican, the first food we had tasted for more than 60 hours. Packing both sledges we proceeded until about 12, when striking the course of the river Pittock in a place where there is brushwood, we stopped for an hour and a half, and cooked some dinner or which we were all much in need. Proceeded at 1.30, and shortly afterwards had to kill one of our dogs, which was taken with a fit, she tore the tent bottom a good deal with her teeth, and bit three of the other dogs severely. 2.30 passed the village seen on the 27th of last month, it bears the appearance of having been very recently inhabited. The travelling was very heavy in many places: during the afternoon we had the assistance of a native we met returning from hunting, I gave him a hand of tobacco for his trouble. Camped about 5 by the bank of the river. Time of travelling nine hours, distance 11 or 12 The wind has been very variable, and a good deal of snow fell in the A great many decr were seen. Read the evening service.

March 13.—Thermometer + 3°. Started at 6.45, and reached Kip-lik-tok about 1 r.m., having had heavy and most disagreeable travelling, the wind is from the north-eastward, very fresh, and there is a great snow-drift. We remain here for the night, as I want a large supply of dogs' food and as much as I can get for ourselves. Time of travelling, six hours; distance, seven miles. There is only one of the huts inhabited; the people in it are four men, four women, and two children, they do not seem very anxious to sell venison, but I have nevertheless succeeded in obtaining a fair supply. I feel the want of knives much in bartering, I have used all my own, and all that the ship supplied, with the exception of one which I keep as a stand-by. I was forced to borrow one from the guide to-day, he had sold me a pair of moccassins for it some time ago. The wind and snow-drift have increased greatly since

our arrival.

March 14.—Thermometer—20°. Blowing very hard from E.N.E.; the wind exceedingly cutting, with a considerable snow-drift, which prevents our starting from here, the dogs work being over a hill, and much exposed. I care less than I otherwise should about the delay, as we have procured a considerable supply of venison and hares, and are still getting a little more. Our clothes and sleeping gear are in very bad order, and we shall get them mended and partially dried by remaining a day in the village. About 2 p.m. the weather cleared, and shortly afterwards we might have started, but it was too late in the day.

Started at 6-15, having obtained about Journal of Mr. Hou March 15.—Thermometer—18°: 70lbs. of venison, 6 hares, 3 ptarmigans, and sufficient offal to last the dogs Mare, from Port two days. I also bartered one dog, which I had much difficulty in getting. Island and back. The wind was fresh from W.S.W. (right in our faces), and increased until 11 o'clock, at which time it blew nearly a gale, raising a considerable snowdrift. I have noticed that about here these winds are far keener than the northerly ones, and to-day we found it worse than anything we have yet experienced. At about 9 A.M. we commenced mounting a hill, over which we only got the sledges by exerting our utmost strength. The dogs would scarcely face the wind, and it was quite painful to us to do so; the native guide had his face much frost-bitten. If there had been any place near where we could have found the slightest shelter, I should certainly have pitched, but as there was not, we were forced to proceed. Shortly after noon the wind dropped, and we were able to get on a little better, but still had very heavy travelling. At about 6 P.M. we had got over the hill, and struck the course of the river at the foot of it; we were glad enough to pitch, which we did, by the banks near some dry brushwood. This has been the most fagging day's work of any we have had since leaving the ship. Time of travelling, 112 hours; distance, 15 There is a very beautiful aurora this evening, the thermometer has fallen to -36°, and the wind, which is now very light, shifted to the northward.

March 16.—Thermometer—33°. From the frozen state of our buffalo skins and sleeping bags, and the sudden fall in the temperature, we spent a wretchedly cold night. Packed, and started at 6.30; a fine clear morning, with a light north-easterly wind. Following the course of the river, we found the travelling so heavy that we could make scarcely any progress, I therefore abandoned the small sledge, and packed everything on the other, which is not particularly heavy now. We soon got into a better road, and made good progress. At about 5 P.M. we came to the last brushwood that is seen on this river, and Time of travelling, 10\,\text{hours}; distance, 17 miles. There pitched close to it.

is a very beautiful aurora again this evening.

March 17.—Thermometer - 34°. Started about 6.30, having felt the cold again very much; our skins are in such a state that it is impossible to waap them round us. The morning is beautiful, with a light north-east wind. About two hours after starting we commenced ascending the hill, up which we first had to drag our sledges separately. On this side it is a very gentle slope. We kept the water course, instead of the hill sides, and found the travelling excellent. The snow is so hard frozen that the runners do not sink in the least, and the gradual ascent is scarcely felt with our light sledge. Within less than a quarter of a mile of the top we lost the watercourse, and had a steep bit of hill, but soon got to the brow, where we again saw the Kig-li-qui-ak hills. They seem almost like old friends to us. The hill being steep here, the sledge descended very rapidly; we at times had to throw ourselves on the fore part of it to prevent its running over the dogs. It was about 4 o'clock when we again struck the course of the E-nu-lu-nuk, and in an hour and a half reached E-tum-ner-te, the small hut, where we were weatherbound on the 22d of last Time of travelling, 11 hours; distance, 25 miles. Many tracks of wolves were seen during the day.

March 18.—Thermometer—25°. Started about 6.30, keeping the course of the river, and made the same journey as our corresponding one in coming except that we travelled about six miles further down the river in hopes of reaching Poi-loc-low-ree-ec to-morrow. I wished to avoid sleeping at Show-eyok if possible. A great number of ptarmigan were seen during the day. At about 4 P.M. we passed the patch of brushwood from which we started a large pack of heres when going up the river, and now saw a still larger one in the same place, certainly not less than 60 together. After this, at every bend of the river that we opened, they started by dozens from amongst the stones. I should think that between two and three hundred must have been seen during the evening, we could not get within range of them; we also saw the tracks of several wolves and a few deer. The day has been very clear, with a light northerly breeze and considerable glare. Pitched about 6 p.m., having travelled 113 hours, and made about 19 miles. We used the last of our spirits to-day,

and lost another dog. Started about 5.30, hoping to reach Poi-loc-low-ree-ec, which is about 16 miles distant from our sleeping place. A

Island and back.

Journal of Mr. Hobson, the foot of the hill we should have crossed over to Show-c-yok. Met a native, who told me they were driving deer on the hill above, and that by going up we should turn them; I therefore consented to keep the river, which, he said, would not delay us much. At about 11, we reached a hunting hut, where I bought a double haunch and some small pieces of venison, five ptarmigan, and some dogs' food; they seemed to have a large stock of the former. Shortly after leaving this we struck across a hill, and found that the round we had taken, instead of delaying us a little, had led us several miles from our course. guide not knowing the position of Show-e-yok, we should have been late in getting there had we not met a native about two o'clock, who pointed out a sledge track to us. We have, however, spoiled a day's work, as I fear that we cannot reach Obell to-morrow. Reached the village (Show-e-yok) about 4.15, having travelled 102 hours, and passed over at least 18 miles for the nine which we should have gone had we followed our former route. We had to cross a small stream near here, which is overflowed for some distance, I suppose from the presence of springs. A very great number of deer were seen to-day, and one wolf followed up a small herd. The snow is literally cut to pieces by deer's tracks. The wind has been from the north-eastward, and freshened a good deal towards evening. Show-e-yok, at present, is indeed the land of plenty, their stages are literally loaded with venison, and there is an immense quantity buried about the place. A man brought me a double haunch as a present directly we arrived. The hut that I am in at present is crowded with natives; they have an immense fire in it, and are eating venison as fast as they can cook it, with appetites that seem insatiable. I have been obliged to commence writing in self-defence, as they are literally overwhelming me with pieces, and I prefer waiting for my own dinner; they are too busy to barter with us to-night. When we arrived, all the village came out to meet us; they dragged our sledge in, and seemed to think it rather strange than otherwise that we should have returned.

March 20.—Thermometer — 15°. Turned out before daybreak, intending to start at once; breakfast at Poi-loc-low-rec-ec, and push on for Obell. In this, however, I was foiled; the sledge had yet to be bought, and this was not to be accomplished so easily as I had imagined. After considerable delay and difficulty, I thought I had satisfied the owner, and went outside the hut, where I presently bartered as much venison, and as many fish and ptarmigan as we could carry. We were just lashing up the sledge when the man to whom it belonged came out and wished to return what had been given to him for it. Anxious to start, I gave him some more beads, but he was still unsatisfied. Whilst he was hesitating about the price, the man who had lent me a dog (which died the day before yesterday) came up; I had already remunerated him, but he noisily made a further demand. A young native, who had been very troublesome on our former visit, commenced throwing things off our sledge; this was the signal for a sort of attack. The sledge would soon have been stripped had I not interfered to prevent it. The man who commenced pushed me back two or three times, but was not strong enough to prevent my interposing myself between the sledge and him: the men doing the same, they could touch nothing without attacking us, which I feared, from the growing excitement amongst them, that they were inclined to do. I immediately gave the owners of the dog and sledge a large bunch of beads, even making each man express himself satisfied before quitting my hold of them, lashed up and left the village as quickly as I could. Had weresented, or not resisted their conduct, I think a skirmish would have been the consequence, in which, from their numbers, we should probably have been overpowered, although our firearms were at hand. It is worthy of note, that although the Obell and many river natives are congregated here, all but the Show-e-yok men stood aloof, and showed no disposition to interfere; as we were leaving the village, venison, ptarmigan, and fish were almost forced upon us; I could have bought 1,500lbs. of the former without the slightest difficulty. We had been so much delayed that it was nine o'clock? before we were away, so I had to content myself with reaching Poi-loc-low-ree-ec, abreast of which place, we got into the river, wetting ourselves nearly to the knees; we reached the hut about 2 p.m. As it is now deserted we were able to raise a large fire in it to dry our clothes. A great number of ptarmigan and deer were seen during the day; a great number of the former, and two or three of the latter might have been shot without leaving the sledge. Time travelling,

There has been a fresh north-easterly breeze Journal of Mr. five hours; distance, seven miles.

Mate, from Port

all day, and the travelling has been heavy.

March 21.—Thermometer —8°. Started about 7 A.M.; travelling along the Island and back course of the river for a short distance, and then across the plain which divides The snow on the plain was rather heavy, but the we ther has the two villages. been beautiful; there was a light north-casterly breeze all day, and the glare was so great we were glad to use the snow spectacles for the first time; we complained of heat to day, and were glad to be without skin coats whilst actually dragging at the sledge, but felt the cold directly we stopped; at about three we reached two hunting huts near Obell, and remained there half-an-hour. The people gave us some boiled venison, in return for which I made them some small presents of tobacco; reached Obell at four, and found it, as we had been led to suppose, deserted in consequence of several people having died there lately. Time of travelling 81 hours, distance 15 miles. Awakened in the middle of the night, I observed our guide sitting up in a corner of the hut, and asked him why he could not sleep: he told me that it was hard to sleep in a hut where any one had died, and could not be persuaded to do so.

March 22.—Thermometer -8° . Whilst we were at breakfast this morning two women came to the hut with venison, &c. for sale, which I got from them for a mere trifle; started at seven, a beautiful morning with a light north-easterly breeze and considerable glare; found the travelling very heavy; arrived at Rogru-pack about 5; it is still deserted. Time of travelling 10 hours, distance 10 Our best dog died shortly after reaching the village: we have only two left that are worth anything, and those much fallen off. A good many ptarmi-

gan were seen during the day.

March 23.—Thermometer -2° . Started about six; our progress during the early part of the day much impeded by the ice on the river being, in many places, overflowed; about nine we were brought to a full stop, the ice being weak all round us, and no passage out to be found; had to make a run for the shore, which we did with the ice cracking and water springing at every footstep: after reaching the land, dragged the sledge along a steep snow bank formed against the side of a cliff, with difficulty preventing a capsize; after this was passed we got upon smooth ice, and made good progress until one, when we came to a hut inhabited by two old men, who seem ill off and have nothing to barter. river now again became difficult to pass, and continued so for a mile and a half, whenwe got on to the wide part of the stream, and no more water was met with, but the snow was so heavy that we made but bad travelling with our weak team of dogs, and had to keep the stream which increased our distance much; stopped at about five at a deserted hut called Oa-te-ue, having travelled 11 hours, and made about 15'. A great many ptarmigan seen during the day.

March 24.—Thermometer +2°. Started at 6.30 and reached Noo-kui-row-

e-lic in about two hours; being unable to barter anything there, we only remained Shortly after leaving we passed through a patch of brusha few minutes. wood, where there was a track barely wide enough to let the sledge pass. The snow here was exceedingly deep and soft, causing us much labour to get the sledge along; a considerable bend of the river is cut off, however, by crossing here. Shortly after getting on the river again we saw another sledge coming towards us, which was soon made out to be Mr. Bourchier and party, with eight days' provisions for us. Our ship's provisions were all out, but we had sufficient venison and pturmigan on the sledge to carry us to the ship, even if we failed to get anything more. We were exceedingly glad to meet the supply sent us, as our biscuit has been out since the 9th, and spirits since the 19th of this month; the tea and sugar lasted till the 21st, and I kept a small quantity of meat as a stand-by, until we obtained a supply at Show-e-yok. We met Mr. Bourchier about 10.30, three miles from Kik-to-a-lik, which we reached about an hour and a-half afterwards, and decided upon remaining there for the night. Time of travelling, 5½ hours; distance, 7 miles: We met some natives, who were passing on the river at a place where it is dammed close to the village.

March 25.—Thermometer + 12°. Started at eight, having packed everything that we are not likely to use on Mr. Bourchier's sledge, and taken the eight days provisions for us. He lent me a dog to enable us to keep up with him. There was a strong north-casterly wind and slight snow-drift, but the travelling was very fair. Arrived at Shung-e-ow-ret about 11, at which place we remained for nearly an hour, and bought one hare, 15 ptarmigan, and two large fish, as

5 X 3

ate, from Port Clarence to Chamisso Ishand and back.

Journal of Mr. Holson, well as some dogs' food. The water by the banks of the river is brackish here, which is not the case five miles further up the river. Shortly after leaving the village, I was obliged to shoot another dog; she was evidently dying in much pain. Reached Cuv-vi-e-rook about four. Time of travelling, seven hours;

distance, 12 miles. A herd of deer were seen close to the huts.

March 26.—Thermometer + 15°. Read the morning prayers; started about 5.30, having a long day's journey before us. A few deer were seen in the morning. The wind from E.N.E. during the day. We continued travelling until about seven, when we reached Toc-suc, and stopped there for the night. Time of travelling, 13 hours; distance, 24 miles. The huts are very small, and full of natives; a number of them turned out of the hut we are in to make room

for us, sleeping outside themselves.

March 27.—Thermometer + 18°. Started about six, and stopped to cook breakfast at 7.30 in the gorge, where there is a little brushwood. After remaining two hours, we again started; sighted the ship about 11, and reached Tup-cut-2-taut at 12. After remaining there nearly an hour, we pushed on for the ship, which we reached at 6.30 P.M., having been absent 47 days, and travelled 560 miles. During the whole of the time we have been travelling, not an hour nas been spent out of harness by any of the party, myself included. Our dogs, which were not very good when we left the ship, have all died, with the exception of two; we lost one to-day, making the ninth that has died. Time of travelling, 9½ hours; distance, 16 miles.

WILLIAM R. Hobson, Mate.

A TO EN EN EN EN TO STATE I STATE OF THE ENTER OF THE

Enclosure 7 in Commander Trollope's Letter to the Secretary OF THE ADMIRALTY.

> Her Majesty's Ship Rattlesnake, Port Clarence, March 28, 1854. (Received November 17, 1854.)

Proceedings of Mr. Bourchier, Acting STR.

I have the honour to report to you, in compliance with your orders, dated the 21st instant, I left the ship at eight o'clock in the morning of that day, with provisions for Mr. Hobson and his party.

Owing to the inefficiency of the dogs our travelling on the first day was very heavy, we did not arrive at Lox-suk until half-past six in the evening; on getting up the next morning, I found that one of the dogs brought from the ship had run away; I succeeded in hiring two more from the natives, and, having already two from another native of this place, I deemed it advisable to hire a boy named Oo-ternia, for a large knife, to proceed with us as a leader for the sledge, the dogs following him more willingly than they would strangers.

While crossing the great lake called I-mow-ruk, we met a native who told us he had seen the track of two sledges, and three people which had passed to the northward of us before daybreak: followed the track and were led out of our route to Cove-e-a-ruk: had consequently to sleep in the snow, finding in the

morning that we had encamped about two miles from that place.

We started at sunrise on the morning of the 23rd, having spent the night On our arrival at the village, found it deserted by the rather miserably. natives: saw Mr. Hobson's sledge that he had left on his way to Chamisso; to it I attached one of the letters given me by you for his information, and pro-

ceeded on to Shang-e-ow-rel, where I stopped for the night.

Passed through Kek-toa-a-luk about nine o'clock on the morning of the 24th; left there, as you directed, a letter for Mr. Hobson; secured it to a post, as there are no natives at this place. On getting about a mile and half from the village, saw a sledge coming down the river, which proved to be Mr. Hobson and party, all well; returned with him to Kek-too-a-luk, where we spent the night and then started for the ship. Passed through Cove-e-a-ruk on the 25th: slept at Lox-suk on the 26th, and arrived on board last night at 7.30 P.M.

> I have, &c. THOMAS BOURCHIER, Acting Master.

From Commander Trollope to the Secretary of the Admiralty.

Abstract of Proceedings from 6th September 1853 to 30th June 1854.

Her Majesty's Sloop "Rattlesnake," Port Clarence, July 6, 1854. (Received November 17, 1854.)

SIR,

In addition to the detailed account of our proceedings, it may be continued in the Majesty Ship "Rattlesmake."

Abstract of Proceedings of the Majesty Ship "Rattlesmake." venient to their Lordships to have an abstract of the longer letter.

September 6, 1853.—"Amphitrite" sailed from Point Spencer.

September 12.—" Koh-i-noor," trading schooner, sailed for Bornabi and Hong Kong.

October 5.—We returned from our last wooding trip, having been five times

to Point Spencer, Point Jackson, and once outside.

October 11.—Streams frozen over; discontinued watering; took up our position for winter quarters in the north-east bight of Port Clarence.

October 15.—Ice began-to-form; withdrew carpenters and blacksmith from

the shore.

October 29.—John Dadd, coxswain of pinnace, died (inflammation of the ags). lungs).

October 30.—Port Clarence covered with ice; confined to the ship by it.

November 4.—Port Clarence entirely clear of ice. Supplying ourselves with water by melting snow.

November 6.—Buried the body of the late John Dadd.

November 9.—Frozen in for a full due; natives came to us over the ice in sledges, with dogs:

December 21.—Disruption of the ice from the shore, caused by a very high

tide and mild weather.

January 9, 1854:—I went to King-a-ghee.

January 15.—Mr. Gilpin followed, with a further supply of provisions.

January 27.—Both returned without any intelligence, and without having been able to communicate with Asia, the open water extending within two miles of Cape Prince of Wales.

January 28.—Surveyed and brought on board provisions from caché in

Grantley Harbour.

January 29.—Mr. Hobson and party went to Kotzebue Sound.

March 21.—Mr. Bourchier went with provisions to meet min on my March 27.—Both returned to the ship without having obtained any intelligence, or met with any tidings of Europeans. The depôt of provisions untouched.

April 10.—Brought the "Owen" over from "Plover's" house in Grantley

Harbour, to the house we are building on the North Spit.

April 17.—Got the rudder off, boats, spars, &c.; began to take the tilt cloth off.

May 1.—Discontinued Sylvester's stove; got the tilt cloth off; unbent sails;

caulked ship.

May 14.—Discontinued using snow water; refitting; repairing boats, sails, &c.; painting the boats on the ice. Water began to form round the ship in

large pools or ponds, but she was still up-horne by the ice.
May 22.—Began to cut the ship out; but before we had finished she disengaged herself from the ice, and went down in the water five inches forward

and nine inches abaft.

May 29.—Party under Mr. Oliver, carpenter, landed to go on with the house; had a very narrow escape of losing a sledge load of provisions and four men, by the ice breaking through in going on shore; some of the provisions and stores were lost.

June 1. Open water round the ship; first communication by water this year, by a native Caiac, who landed the caulker to go on with the house.

June 2.—The cutter landed with stores and provisions. Sound still encumbered with ice; obliged to haul the boat upon shore if she remained, and to hoist her up immediately on returning to the ship, to avoid the large floes as they came drifting down.

5 X 4

Abstract of Proceedings of Her Majesty's Ship "Rattlemake." June 10.— Sheered the ship occasionally to clear the floes; when they struck her, it was not with any violence. The boats were occasionally detained in coming off and going on shore by the ice.

June 18.—Ice has apparently entirely left Port Clarence.

June 21.—Sent Pinnace to Point Spencer to bury information; and to Point Jackson with the carpenter to examine the nature and quantity of the drift-wood there.

June 22.—Swung ship for deviation.

June 24.—Observed a ship between King's Island and Point Spencer. About 7 P.M. lost sight of her again in the mirage.

June 25.—Sunday. Made our number to H.M.S. "Trincomalee," Captain

Wallace Houston; 27 days from Honolulu.

June 30.—Captain Houston replaced those officers and men who were considered by the surgeons unfit to remain in this climate.

I have, &c.

The Secretary of the Admiralty, London. (Signed) HENRY TROLLOPE, Commander.

FURTHER PROCEEDINGS of Commander Trollope, H.M.S. "Rattlesnake."

Commander Trollope's Letter to the Secretary of the Admiralty.

(No. 8 of 1854)

Her Majesty's Sloop "Rattlesnake," Port Clarence, Aug. 18, 1854. (Received Nov. 17.)

SIR,

I BEG to acquaint you for the information of my Lords, with the proceedings of H.M.S. "Rattlesnake" since my last letter of July 15th.

During our cruise to the northward we have closely skirted the pack between Asia and America, without having even seen a ship, or, I regret to say, anything

could give the slightest clue to the fate of Sir John Franklin.

Track chart enclosed.

It was my desire to have examined the more distant peaks seen by Captain Kellett in 1849; but the ice has prevented our approaching within 60 miles of Herald Island. We sailed from Port Clarence on the 15th July, beat through the Strait on the following day, passing between Krusentern and the Fairway rock, with a fresh breeze from N.N.W.: on the 17th July we had a fine view of both continents, and stood for Serdze Kamen with the wind at N.E., falling in with the ice heavily packed off that Cape, and extending to the northward between the 172d and 173rd degree of west longitude. We skirted it very closely, seeing very few whales but countless herds of walrus, until we were in 70° 8′ north, and 173° west, standing through much sailing ice, and trying several lanes;—the ice made a sudden trend to the eastward about 15 or 20 miles south of Herald's shoal; in 168° west, it again took a northerly direction, and we followed it to 71° 45′ and 165° west, with a strong southerly breeze, when the ice again trended to the eastward. As it was now the 28th July I was desirous of being on the American coast, to keep our appointed rendezvous with the "Plover" off Point Franklin or Wainwright Inlet. On the 29th we made the land about Point Belcher several hours before we expected to do so, proving the existence of a strong north-east current: the wind was dead on shore, and far too fresh to admit of landing. On Sunday 30th July it fell calm for seven or eight hours, during which time in a fog we drifted to the north east two miles an hour. Very fortunately it cleared up in the afternoon, and we were able to get observations both for time and latitude, which put us in 71°10′ and 157°10′. I was now desirous to make the land, and sighted Cape Smyth about 7 p.m., the ice closely packed on the shore, and the main pack some four or five miles off, but apparently closing round to the low sandy neck running up to Point Barrow. The natives from the village on Cape Smyth were attracted by the ship, and I thought they were endeavouring to launch a baidar; I doubt, however, if it was practicable. was very desirous to have communicated with them, but the position of the ship was not by any means desirable. I imagine I saw a lane three miles off shore, through which a properly fortified ship might have passed, but with our overhanging channels I did not like risking being beset; the weather was threatening also, the wind dead on shore, and the pack evidently closing in on,

the lane through which we had entered. From the masthead we could see into Further Proceedings Elson Bay, and I reluctantly gave up the prospect of going round Point "Rantlesnake." Barrow, when the ice would not permit the ship to go farther to the north-cast, without entering a narrower lane than we were already in. With the idea that some of the "Plover's" might be at Cape Smyth, I fired a gun and showed our number, for I could not imagine that she was released at this early period (30th July).

The wind was still from the westward, and notwithstanding the experience I had had of the strength of the current, in endeavouring to maintain a station off Point Franklin the ship was set into the depth of Pearl Bay, and between the 1st and the 4th August she was in a very critical position: the hands were constantly called for three nights, which, as we only number 17 in a watch, was very trying to the men; but to hold our own we were obliged to carry a heavy press of sail, treble reefed topsails and courses, when I would gladly have seen her under a close reefed maintopsail and forestaysail; but we were beset, tacking in 10 fathoms, and the ice evidently setting down upon Point Franklin, and a short hollow sea that tried every rope and spar to the utmost. I am glad to say that we had no mishap, and succeeded in getting to the westward before

the ice set down upon us-

On Sunday, 6th August, we were between Cape Collie and Point Belcher, the pack having set down on the coast very considerably. The wind fell light, and the current was so strong that I had no other resource but to anchor about 10 or 12 miles north of Cape Collie. On the 7th I went on shore, and was, on landing, overwhelmed with printed and written papers (presented by a most friendly, obliging, but particularly dirty set of natives), which had been distributed by Captain Maguire and the officers of the "Plover," by travelling parties, between the 31st May and the 23d July. I do not know whether I was more pleased or surprised to hear that she had actually passed this place on her way to Port Clarence on the 23d ultimo. I was so fully impressed with the idea that it was not possible for her to be released before the first week in August, that my great anxiety was that she should not pass us. I distributed presents and rewards, erected a mark, and returned on board. A light northeast wind carried us off the land, from which the ice had now cleared away, but in 71° north, and 162° and 164° west, we again fell in with it. I was now most desirous of joining the "Plover," and made all sail to the southward, sighting Cape Lisburn on the 9th August, and passing the straits in very thick weather on the 11th, without seeing land, until we hauled up for Cape York. We entered Port Clarence in the evening, and had the pleasure of finding the "Plover" in company with the "Trincomalee," all well, she having arrived on the 1st August.

The "Plover" had experienced a very severe winter, and Commander Maguire anticipated a longer detention even than in 1853, but the reverse was the case—another proof of the extreme uncertainty of the seasons and the

movement of the icc.

The "Plover" has been completed with stores and provisions (41 men for 540 days), and being in every respect ready for sea, will sail on the 19th

August for Point Barrow-five days earlier than in 1853.

In obedience to their Lordships' orders, I propose to leave Port Clarence about the 10th July 1855, again skirt the pack between Asia and America, and be off Wainwright Inlet about the 23d July; there look out for the "Plover," and return with her to Port Clarence; then return to the northward, and endeavour to ascertain if any tidings have been received of Captain Collinson, and at the end of September or beginning of October, having placed all our spare stores and provisions, &c. in the house, proceed to San Francisco and Valparaiso.

With the assistance of Captain Houstoun, the house is now nearly completed. I have sent a plan of the channel into Grantley Harbour to Sir Francis Beaufort, which will show how ill adapted it is for a ship drawing more than 14 or

15 feet of water.

I beg leave to enclose a state and condition of this ship, and

I have, &c.

Secretary of the Admiralty, (Signed) Henry Trollope, Commander. &c. &c. &c.

From Commander Trollope to the Secretary of the Admiralty.

Reporting the Arrival of Captain Collinson, C.B., at Port Clarence, and Safety of the "Enterprise."

(No. 9 of 1854). Sir, Her Majesty's Ship "Rattlesnake," San Francisco, September 25, 1854. (Received November 17.)

Further Proceedings of Her Majesty's Ship "Rattlesnake," and reporting the sufety of Her Majesty's Ship "Enterprize." 1. I BEG to acquaint you, for the information of my Lords, that H.M.S. "Enterprise" arrived at Port Clarence at 11 p.m., on Monday 21st August 1854. Captain Collinson considered that it was of importance that the speediest intelligence should be communicated to their Lordships of the safety of the ship, and desired me to lose no time in proceeding to San Francisco, and forwarding his Despatches.

During the three years he has been unheard of, three men have died—William Driver, ship's cook, on the 14th May 1852; William Greenaway, A.B., 14th November 1853, and William Cheeseman, private, Royal Marines, 29th June 1853; but Captain Collinson himself, and the remaining officers and crew,

59 in number, are in good health.

As the "Plover" only sailed on Saturday 19th instant, Captain Collinson determined to follow and recall her, and having completed his immediate wants of provisions and stores up to three months, and taking an anchor and 60 fathoms of chain from this ship, sailed at 3 p.m. on the 22d. for the straits and Point Barrow.

2. The winter of 1851-2 was passed by the "Enterprise" in a sound called by Captain M'Clure, Walker's Bay, in Prince Albert's land, latitude 71° 35′ north, 117° 35′ west; but she had previously been to the head of Prince of Wales' Strait,* and finding the ice impenetrable, tried the west coast of Baring Island as far as 73° north, where it was equally so. They found numerous traces of the "Investigator's" track, and also of her depôts of provisions; but I grieve to say no clue whatever as to Sir John Franklin.

Having found the ice impracticable through Prince of Wales' Strait, and also round Baring's Island, Captain Collinson on being released from the ice on the 5th August 1852, tried the Dolphin and Union Strait, and found winter-quarters 1852-3, in Cambridge Bay, Wollaston (69° north, 105° 30′ west), on September 26. Travelling parties went as far as 70° 15′ north, and 102° west, where they discovered that Mr. Rae, of the Hudson Bay Company, had been

searching before them.

The winter in this place was very severe, the mean temperature of January 1853, being 30°. They were released on the 5th August, but no farther advance to the eastward could be made; after being set to and fro by the ice, by baffling currents and westerly winds, they reached Camden Bay on the 26th September, where they were frozen in 1853—4, latitude 70° 08' north, longitude 145° 30' west.

3. On the 2d July 1854, natives from Barter Island, produced papers printed on board the "Plover" at Point Barrow, dated July 4, 1853, by which they learnt that the "Investigator" had not been heard of since 1850; they also fell in with a quiet well behaved people called the Rat Indians, and by their means obtained information of the Hudson Bay Company's fort on the Youcon, in about 66° north, and 150° west.†

10th July the coast water opened sufficiently for a boat to proceed along the shore; Lieutenant Jago went in the whale-boat to communicate with Commander Maguire, and prepare supplies to enable the "Enterprise" to go to the "Investigator's" assistance. The whaleboat much damaged by the ice, reached Elson Bay on the 24th, only four days after the "Plover" had sailed; they found the cachés much disturbed and some of the bread eaten.

The "Enterprise" was not released until the 15th July, and was then much delayed by the ice, so that she did not round Point Barrow until the 9th August, when she picked up the whale-boat. I believe Mr. Jago saw the

. L /

^{*} Within 90 or 100 miles of Winter Harbour, Mclville Island.

[†] The position of this fort appears doubtful; I do not know its exact site.

"Rattlesnake" off Point Barrow, but so far off, that in the damaged state of the Further Proceedings boat he could not attempt to come off; indeed at the time he mentions having of Her Majesty's Ship "Rattlesnake." seen a ship (about noon on the 30th July) we were six or seven leagues distant.

Captain Collinson passed Icy Cape and Point Hope on the 10th, but was baffled by calms and southerly winds, so that he did not reach Port Clarence until 11 p.m. on the 21st August.

- 4. His crew are looking in most admirable health; meeting him was to me like welcoming one from the dead; it was so unexpected, that in the darkness of the night, after being actually on board, I could not believe it was the "Enterprise" until I recognised Captain Collinson and asked if it was really him. Except meeting with Sir John Franklin himself, I do not know anything that could have given me greater pleasure.
- 5. Captain Collinson desired me to embark all the stores and provisions from the house; but as I had more time to consider the matter than he had, I thought it better not to break up the caché entirely, as it is not impossible that both "Enterprise" and "Plover" might be caught in the ice during 1854-1855. is perhaps not probable, but it is certainly possible, and with this view I left a small store of provisions in the house (as by list enclosed). Of this deviation from my orders I hope their Lordships will not disapprove, more particularly as Captain Col inson gave me to understand that he should, under favourable circumstances, return to Port Clarence, when he could embark the caché.

From the enclosed lists of provisions it will be seen that, even should the "Enterprise" and "Plover" be detained in the ice during the ensuing season, they will have, although not full allowance, amply sufficient to secure health and

comfort during the winter.

The "Plover" has 540 days for 41 men, or 294 days, on two-thirds allowance for 100 men (the number in both ships). The provisions in the "Enterprise" will extend this as follows, for both crews, 100 men, on twothirds:—

> 420 days Cocoa, 400 Sugar, 370 Tea, " 370 Rum, " 460 Beef and pork, ,,

Bread or flour, in lieu of bread. 470 ,,

besides the various articles in the "Plover" called special comforts.

Captain Collinson did not appear to entertain any doubt of his being able to recall the "Plover" before the end of the season, and his opinion is of great value; but the wind was from N.W., and continued so when we left.

The "Enterprise" is not the least altered in appearance; the copper is much rubbed, which of course affects her sailing; but I did not hear it par-

ticularly mentioned.

6. We sailed at 8 P.M. on Wednesday 23d August, and arrived off the Aleutian Isles on Monday 28th, when the wind fell light and hauled round to the southward, with calm and fog, so that we did not pass through the Amoukhta Channel until the 31st of August. After being much detained by east and southeast winds, and, on nearing the coast by thick fogs, a momentary clear on the morning of the 24th September enabled us to get a bearing of the Farallones, and to pick up an anchorage off the entrance of San Francisco in 14 fathoms. Punta Boneta E.N.E. (true), 6½ miles. We received intelligence that war had been declared against Russia, and that the Amphitrite and Trincomalee in company with a French frigate, had only left the port on the previous day. An American pilot, who gave us the information, on hearing that we had been engaged in the search for Sir John Franklin, offered his services gratuitously, in the name of all the pilots; and I could not but be much gratified with the spirit which induced them to make this handsome offer of assistance, and told him I should certainly mention it to their Lordships. The pilot who came on board was Mr. Peter M'Nally. I did not, of course, express any wish for him to come, but felt that it would be uncivil not to accept the offer.

We anchored in Saulsalito Bay, San Francisco, at 9 A.M. In compliance with their Lordships' orders, I shall lose no time in proceeding to Valparaiso, and

hope to sail to-morrow.

Further Proceedings of Her Majesty's Ship "Rattlesnake.;

Captain Collinson told me that, after re-calling the "Ployer," he intended to proceed to Hong-Kong.

By the "Trincomalee" I sent full accounts of our proceedings during the

winter, and also of our cruise to the north.

I beg leave to enclose a state and condition of the ship.

I have, &c.

HENRY TROLLOPE, Commander.

Enclosure 1 in Commander TROLLOPE's Letter to the SECRETARY OF THE ADMIRALTY.

Her Majesty's Ship, "Enterprise,"

Port Clarence, August 22, 1854.

SIR. As I does it very important that their Lordships should be acquainted with the intelligence of the safety of the "Enterprise," it is my direction that you use all despatch in embarking the stores and provisions from the house on Grantley North Spit, and proceed to San Francisco and Valparaiso, endeavour-

ing by all means to save the September mail.

As Her Majesty's Sloop "Plover," only sailed on Saturday the 19th instant, I shall sail in Her Majesty's ship "Enterprise," and endeavour to fall in with her prior to her arriving at Point Barrow, or to follow her there, and return with her to this port; from thence, I propose proceeding to Hong Kong, while the "Plover" will go Valparaiso.

Commander Henry Trollope, H.M.S. "Rattlesnake."

(Signed) R. Collinson, Captain. Proceedings of Commander Maguire, Her Majesty's Discovery Ship " Plover," Behring's Straits Division of Arctic Search.

Commander R. Maguire to the Secretary of the Admiralty, reporting Proceedings.

Her Majesty's Discovery Ship "Plover," Port Clarence,

Proceedings of Commander

Maguire.

August 18th, 1854.

I have the honour to report to you, for the information of my Lords Commissioners of the Admiralty, the proceedings of Her Majesty's discovery vessel "Plover," during her second winter passed at Point Barrow, 1853-4.

In accordance with my last communication, dated from the outer roads of Port Clarence, the 24th of August, 1853, I proceeded to sea at 3h. A.M. the following day shaped a course for Behring's Strait, and passed through the eastern channel at noon, with a light wind and strong favourable current. the afternoon we were boarded by a boat from the American whale ship "R. Morrison," of New Bedford, lying to a kedge waiting for a wind to take her over the current to the southward. The only intelligence we received was, that they considered the season a month later than any former one they had experienced; and giving them the information they required as to where the most whales had been met with and the position of the ice, we parted company.

Our passage to the north was delayed by contrary winds, although much assisted by the current, and it was not till the morning of the 29th we made Point Hope, where I have to for a short time for a party of Esquimaux, landed there by us on our passage to the southward from Point Barrow. appearance of them, we proceeded onward, and entered the ice in loose streams on the morning of the 31st, and previous to noon, when we observed in lat. 70° 22′ N., long. 161° 30′ W.; we had to stand to the S.E. in order to gain more open water. During this, a very fine day and nearly calm, we were surrounded with whales and walrus, and it seemed to me that a ship in pursuit more open water. of the former might have made good her cargo without incurring much risk

from the ice, as it was light and open.

On the following morning we found ourselves amongst very heavy ice, and by forcing our way to the S.E., gained open water, making the land about Wainwright Inlet at 10h. A.M. the same day. We hove-to off the Sea Horse Islands in the afternoon, to allow two native oo-mi-aks to come up; we found most of them were old acquaintances from Cape Smyth, who came on board in their usual clamorous style, and did not lose much time in making known their wants of tobacco, &c. We could gain no satisfactory intelligence from them as to the state of the ice to the northward, and their boats becoming in danger from the ice getting closer, they were sent away; and we pursued our course, assisted by a strong favourable current, with thick foggy weather, making it difficult to avoid the grounded masses of ice along shore. In this way we were carried, stern in, to a heavy piece, of a cubical form, the bowsprit being saved by a smaller piece of ice intervening, and we were drifted past at the rate of two miles an hour.

I would gladly have made the ship fast, as we were approaching a very shoal point (Cape Franklin), and night coming on, but we were carried along at too quick a rate to afford a chance of doing so without incurring considerable risk of getting separated from some of our people. Passing the cape in four and a half fathoms, we had a clear run for six hours, when we were again stopped by the ice in Peard Bay; and by the evening of the 2d September, to avoid being beset in the event of a change of wind, the ship was warped and forced through five miles of close ice, and secured to a grounded floe, within one mile of the shore. The next four days were passed in exposed positions close to the shore, making a few miles whenever an opening occurred, young ice forming in the night of sufficient thickness to hamper the boats materially in laying out the warps. Frequent fogs, however, caused us to take wrong leads; and when the weather cleared up, we could see from the cliffs on shore a clear lane of water outside, without being able to take advantage of it.

It is under such circumstances, when the shore offers no shelter, and the lanes

5 Y 3

Proceedings of Commander Magnire. of water are too narrow for a ship to beat in, that steam becomes so available, particularly in this passage, where, if a ship is caught in a breeze from the westward, she would be very fortunate if not forced on the beach by the ice.

Whilst thus detained off Refuge Inlet, I sounded along shore, and found the beach sufficiently steep to allow the ship to be bauled within her own length of the shore, which was so far satisfactory, as I considered our chance of lightening the ship, and hauling her up where we were, was preferable to that of getting out again to the southward, if the unfavourable state of the ice should prevent

our advancing.

Visiting the inlet, we found it most vexatiously wanting, to people in our situation, in depth of water at its two entrances, both of which were so shoal that it was with difficulty we got the boat inside, although there is a depth of thirteen and fourteen feet close to on the outside; otherwise its appearance is everything that could be desired. Some natives approaching us from the northward, I landed in that direction, being anxious to communicate with them, and found they were from Cape Smyth, who, seeing the ship under sail in the morning, came down the coast to visit us. The head man of the party was an old acquaintance, who had made himself very useful and friendly when we transported our boats over the ice in the previous July. He proposed returning on board in our boat, which I willingly acceded to, and brought also a companion for him, imagining that I might by that means get some useful information as to the state of the ice to the northward. I think, however, we give them credit for more knowledge in that way than they possess; and for ship work, we have found their experience of no value.

The next morning, after some hours with the warps, we gained a lead of open water, and ran for two hours to the N.E., when the weather became so thick that we lost our lead for the land, and although abreast of Cape Smyth, we had three or four miles of close ice intervening. Endeavouring to force our way through the slackest part, the ship became beset, and drifted to the N.E. at the rate of two miles an hour, with thick foggy weather. In a partial clear, a little after noon, open water was made out from the mast head to the northward, and soon afterward Point Barrow and the heavy ridge of ice hummocks off it, the current setting us fast past them. All sail was made to bore towards the hummocks, either to force our way between them or to make fast to avoid being carried off the land; the closeness of the barrier as we approached precluded any hope of the former, and the rapid rate the current was carrying us made our approach a business of some hazard in the event of being brought in contact with the grounded icc. The wind favouring us, we succeeded in making the ship fast to the grounded berg, in 73 fathoms, and between 20 and 30 feet high, where we held on against a drift of heavy ice, from which the ship sustained some severe pressure; a shift of wind relieved us of this inconvenience, and left us undisturbed for the night.

The natives of Point Barrow having made us out previous to our seeing the land from the ship, came off in their oo-mi-aks; the lane of water between the hummocks and the land being about four miles, hauled their boats up on the ice, and walked across to the ship. The head people were allowed to come on board before we were secured, much to the satisfaction of the two men from Cape Smyth, who had become rather anxious about getting on. As our visitors were for the most part those who make the eastern journey to Barter Point, we were surprised to see them back so early compared with the former years; but as we found afterwards that the winter set in much earlier, it may be supposed they anticipated the season. They soon mentioned having performed all our commissions relative to distributing printed notices of the "Plover's" position and intentions amongst the eastern Esquimaux, who in their turn had promised

to give them to the Mackenzie River tribe.

By this means it is possible that any parties travelling along the coast from the ships may receive them. A very intelligent man, of Point Barrow, who clearly understands, through the medium of Mr. Simpson the surgeon, the purpose for which the "Plover" was stationed there, and who, previous to setting out, was desired particularly to make the inquiry, informed us that none of the castern people they met had ever seen or heard of ships being on any part of the coast they frequent; making it probable that the "Investigator" and "Enterprise" have not communicated with the shore to the westward of the Mackenzie from the time of their leaving the Return Reef of Sir John Franklin, where they were visited by the natives of Point Barrow, in their successive

years of passing, 1850-1. Our informant and two others had procured muskets from the eastern people on their last journey, making up the number to four amongst the Point Barrow tribe, all of the Hudson's Bay Company's manufacture. Gunpowder was much asked for in consequence, and tobacco was not forgotten in their rejoicings at seeing us again.

By 2h. A.M. the following morning, the wind had cleared a passage for us through the hummocks, and with the earliest daylight, 3h. A.M., we stood through into the open water; making a few tacks to windward we were in a position to weather Point Barrow, and steer for the passage into Elson Bay. In doing this there was much difficulty in hitting the narrow channel, from a late fall of snow obliterating the marks and deceiving us as to distance. From this cause the ship took the ground on the south side, but was easily warped off with a kedge, and by noon of September 7th, we were anchored in Elson's Bay, considering ourselves very fortunate, as it was far from certain at one period of our passage that the ice would admit of our proceeding. The ship had been severely tried, and bore the marks of some heavy rubs, but strange to say, she leaked less than when she left Port Clarence.

I now proposed securing the ship without loss of time in her winter quarters, to enable me to take the boats to the eastward to examine the passages through the chain of islands in that direction (the "Plover's" group) for a ship channel, and to collect wood for building a house. A succession of easterly gales, however, prevented our doing either, and sludge ice forming in the bay as early as the 11th instant, I abandoned the idea of taking away the boats; and on the 17th, the ice having set permanently fast, the ship was moved into her winter quarters, near the position occupied the former year, and there housed in.

On the completion of the latter, and of a house built on the neighbouring spit to receive our deck load of provisions, the decks were cleared, and a winter routine established, calculated to afford the necessary cleanliness, occupation, and exercise, to ensure good health, which I am glad to say the crew have

enjoyed.

To carry out their Lordship's instructions, relative to depositing notices of our proceedings and intentions, and of the store of provisions to be left at Point Barrow, I made a sledge journey as far as Cape Halkett, distant 100 miles, considering it the most extreme position we could gain at that season, between the 7th and 18th of October, which is a very favourable period for ice travelling, as the snow has not then attained a thickness to cause an impediment. We buried 120 lbs. of permisen at Cape Halkett, and left two separate marks to point it out. Marks with notices cut on boards were also placed on several prominent headlands, for the guidance of any parties falling back.

Compared with last year the winter set in with great severity, the ship being frozen in ten days sooner, and the temperature falling below zero on the 28th of September, sixteen days earlier than in the previous season. This winter was altogether colder than the last, with a considerable less fall of snow and the sky generally clearer, but there is some reason to consider it nearer the mean climate of the place. Associated with this was a more frequent display of aurora borealis, suggesting the idea of this phenomenon being connected with

terrestrial radiation.

With the low temperature was also remarked the absence of southerly gales and strong breezes near the solstice; but these, though later, were not altogether absent, commencing on the 10th January; the thermometer rose to within five degrees of the thawing point, and the wind at S.W. on the morning of the 13th, blew with such force as to drive the ice completely off the coast, as in December, 1853. leaving the ship within two cables' length of the open water.

The sun was invisible for sixty-six days, re-appearing on the 21st of January, and during the spring months a hazy state of the atmosphere gave rise to frequent parhelion, which on several occasions were more numerous than I had

before observed.

On the 8th of April a circle of white light surrounded the horizon at the same altitude as the luminary, and upon it were counted as many as ten images, diminishing in brightness as they receded from the sun towards the opposite point of the horizon, which was occupied by a pillar of white light. Below the sun was also a white spot and a faint display of prismatic colours above.

sun was also a white spot and a faint display of prismatic colours above.

The conduct of the natives during our second winter has been a very pleasing and satisfactory contrast with their former behaviour. We found them on our return as quiet and orderly as any civilized community, entering into the regu-

Proceedings of Commander Maguire. lations made for the time of visiting the ship without any show of opposition. The result has been a most amicable intercourse, no occurrence taking place to cause the slightest misunderstanding. Owing to their want of success in killing whales in the autumn, and during the winter a similar bad fortune in catching seals from a greater prevalence of westerly winds closing the open water, they have suffered severe privations from the want of food and fuel, and many deaths have occurred in consequence.

No attempt could be made on our part to afford general relief to such a large number. In some cases of disease, and to those who had lost their supporters

by sickness and disaster, assistance was given.

A very melancholy case of the latter occurred on the 2d of October, when three men, who were out on the ice, sealing, were carried away by a portion of the floe suddenly breaking adrift; and as the wind was blowing along the land, they were carried down the coast, often within view of it, and lived without sustenance the extraordinary time of twelve days, when the wind brought them in contact with the land ice between Icy Cape and Cape Lisburne, where they reached the shore. Two of the party, who were elderly men, died soon afterwards, although they had previously met with a store of walrus flesh; the third man eventually returned home, a shadow of his former person, and died also some days afterwards of disease of the lungs. Mr. Simpson, the surgeon, was unceasing in his attendance, carrying him daily some nutritive food and wine, to endeavour to restore his strength, but without avail.

As five natives have been carried out and lost from Wainwright Inlet this winter, and two cases having occurred at Point Barrow in our first winter, one of which was fatal, it seems to be a casualty they are more or less accustomed to.

In consequence of the general scarcity of food, they availed themselves of the first possible opportunity of carrying their oo-mi-aks over the ice in the spring to the open water, and launched them in pursuit of whales as early as the 26th of April, ten days sooner than they had commenced on the former year; yet with fine weather, and an open sea in their favour, they met with no success in proportion to their wants. A few of them attributed their want of good fortune, through some superstitious belief, of which they have a good many, to the presence of the ship, and others to the then prevailing easterly winds making the open water too extensive; the true cause of the falling off in their supply, I think, may with better reason be attributed to the sea being fished out by the large number of vessels that annually enter Behring's Strait in pursuit of whale.

Several of the officers wishing to avail themselves of invitations they had received from the principal boat owners to accompany them in a trip and witness their method of capturing whale, I gave them permission to do so; and although none were fortunate enough to see a whale struck, it gave the natives an idea that we placed every confidence in them, and tended to strengthen the good feeling existing between us. The officers have described their conduct to them as considerate beyond their expectations, showing that our good opinion of them had not been misplaced.

By the 21st of June the whaling oo-mi-aks were all brought to the land, when an interval of ten days' festivity took place to celebrate the return of the boats

and the preparations for the summer's excursions.

We received invitations to witness some of their dances, and the officers and portions of the crew attended at three. I availed myself of one of these occasions to distribute some of the presents supplied for the purpose, requesting them in return, through the medium of their chiefs, to supply any of our countrymen with food, if they should meet with any in distress along the coast whilst on their extended journey. This request was repeated quickly from one to another, and answered with a general shout of acquiescence, and I believe it would be fulfilled to the extent of their means, which, I am sorry to say, is very precarious and not to be relied on.

I may here remark, that in speaking to the Esquimaux of the time since the "Investigator" and "Enterprize" have been heard of, they invariably answer, "Oh, they must have got on the land by this time," tantamount with them to being quite safe, as the region where they could not make out subsistence

must be barren indeed.

On the 2d of July the eastern expedition, consisting of fifteen oo-mi-aks, carried on sledges with seventy-five people, pitched their tents close to the ship, and printed notices, containing information of our position and provisions buried, &c., prepared for distribution amongst the eastern Esquimaux, were given to

Proceedings of Commander Magnire.

each of the men, who were requested to make inquiries whether any white people or ships had been met with or heard of by the Mackenzie River tribes. As the Point Barrow people are now well aware of the circumstances connected with the ships gone to the eastward, and the object for which we were stationed there, I think they may be depended on; and should any parties have reached the shore to the westward of the Mackenzie, it will be known at Point Barrow on the return of the natives at the end of each summer.

I made a further distribution of presents on this occasion, which included a small supply of gunpowder to those provided with muskets, this article at all other times having been withheld from them. They received also a liberal supply of preserved meat tins, much prized for cooking and other purposes, which put them in a disposition on setting out, that would, if their professions are to be relied on, prove very beneficial to any of our unfortunate friends who may happen to fall in with them on their journey.

During two winters passed at Point Barrow, I saw there was much information that was new and interesting to be gained from the natives, of whom very little was previously known; and as their intercourse extends to Point Barter on the east, and to Point Hope on the south, a distance of eight hundred miles of coast line, they form the connecting link with the eastern people, the particulars

of which are new and interesting.

In acquiring this knowledge, I found Mr. Simpson, the surgeon, who has now passed his fifth winter in these regions, the most successful; his knowledge of the language and untiring attention, enabling him to gain as good an insight of the people as an intercourse of two years afforded. I therefore requested him to draw up a statistic account of the tribes we have been in communication with for their Lordships' information, and I have much satisfaction in placing before

them the result of that officer's industry and research.

As soon as the temperature would admit, the carpenters were employed making a runner sledge, and preparations made for an extended journey to the eastward. It is a matter of great regret that the frequent movements of the ice during the winter and spring preclude any attempt to travel upon it, and that our efforts to assist in the search for the crews of the ships already in the ice should be necessarily confined to the coast line eastward, and even that is so frequented by the Esquimaux in the summer, that they would be almost certain to hear of strangers if they had arrived on the coast.

Since hearing of these people having discovered the cache left by Captain Moore at the Scahorse Islands, after some of the tins were exposed by the wash of the sca in a gale, they have become fully aware of our practice of depositing provisions in this way. It is therefore with great anxiety and some misgiving I entrust food in localities almost certain to be visited by them, and which are besides of a nature offering correducths unequality.

which are besides of a nature offering scarcely the means of concealment.

A spring travelling party, consisting of Mr. Gordon, mate, eight seamen and myself, with one runner sledge, reached as far as Point Berens in the month of April, and returned to the ship on the 5th of May. In consequence of the river Colville flowing in May, the journey could not prudently be deferred until the low coast line became visible by the thaw, and therefore but little could be added to our previous knowledge of it. I was surprised to meet a party of four Indiana colled by the Esquipment Karnachura at Point Borens who followed Indians, called by the Esquimaux, Ko-yu-kun, at Point Berens, who followed our track from their hunting ground at the mouth of the river Colville; as I had on my former journey seen no traces of the coast being frequented by them at this season, and had the assurance of the people of Point Barrow, that neither Indians nor Esquimaux ever visited it except in the summer. Presuming on the certainty of these assurances, I had provided my party with only two guns, and seeing these strangers each armed with a musket, and being in some measure warned by the attack on the Russian post of Derabin, and the murder of Lieutenant Barnard by the same tribe, I did not carry out my intention of going on to Return Reef, but contented myself with noting our visit and position on the post erected by Commander Pullen and Lieutenant Hooper in 1849, and distributing notices amongst the Indians. I was unfortunately also unprovided with articles for presents or barter, so I fear the impression we made was not so favourable as could be desired. Indeed, their disappointment at not being able to trade (as they evidently considered that our journey could have no other object) was but too plainly shown in their countenances to be mistaken.

On this journey, which I feel sorry to say was not attended with any beneficial results such as we anticipated, conspicuous marks, with boards

VII.

Proceedings of Commander Maguire.

attached to them, having the necessary information relative to the "Plover's" movements and provisious buried cut on them, were placed on the several head-

lands in compliance with their Lordships' instructions.

Having understood verbally from Commander Trollope, that he would be off Wainwright Inlet as soon as the ice might be expected to clear away, I was desirous of opening a communication with him, and dispatched Lieutenant Version with a travelling party, consisting of Mr. Hull, second master, and eight men, on the last day of May. Lieutenant Verson was directed to proceed in the first instance to Wainwright Inlet, and having erected marks sufficiently conspicuous to be observed from the sea, and distributed notices amongst the natives, he was at liberty to travel as far in the direction of Icy Cape as he judged prudent from the appearances there of the thaw.

In that part of his journey he was directed to make inquiries of the natives telative to the rivers that discharge themselves into the sea, as we have been informed of one flowing from the Colville towards Icy Cape. Information was also to be obtained, if possible, of the position of the veins of coal on the coast, washings of which are abundantly strewed along shore as far to the northward as the Scahorse Islands. The second master, Mr. Hull, was sent to obtain a practical acquaintance of the coast line, the sameness of which offers no marks to fix the position of a ship passing it. On our passage to the northward last year, some discrepancy occurred in the bearings and distances of the land as seen from the ship when fast to the ice in Peard Bay, and as it was marked in the chart, which it was desirable to have cleared up.

Licutenant Vernon arrived at Wainwright Inlet on the 7th June, having fulfilled his instructions; then proceeded towards Icy Cape the following day, but he was stopped by the depth of the pools of water on the ice, and returned to the ship on the 15th. The land floe between Point Barrow and the Seahorse Islands was found to be all of this winter's formation, to the distance of half a mile from the land, where the ridge of hummocks commences, which extending a mile further, placed the open water about a mile and a half from the shore.

Mr. Hull was enabled to ascertain by observations and angles that the coastline between Refuge Inlet and Point Belcher has been drawn too far to the northward and westward, the error in Peard Bay amounting to six miles

N.W. by N.

This journey was particularly useful in giving us the native names of the different points and winter huts, and in establishing the identity of the river falling into Wainwright Inlet with that reported by the natives to be a mouth of the Colville.

Judging from the severity of our second winter compared with the first, and from the published accounts of experienced people on the subject, who describe the openness of the summer as being much governed by the temperature of the previous winter, and as in our former year we did not get clear of winter quarters, after a mild winter, until the night of the 7th August, I deemed it prudent to place the crew on two-thirds allowance of provisions for five months, so as to enable me to take advantage of the whole open season; otherwise it would have been necessary to have deserted the ship on the 21st August; only 14 days later than the time of our being released on the former year, to ensure a probability of our reaching Port Clarence by the boats, in compliance with their Lordships' instructions; as this step would be necessarily attended with much difficulty, I determined to remain by the ship under every circumstance, feeling certain of being released sooner or later, the last few days of the two previous years being the most favourable, of which I should not have been able in the former case to have availed myself; and, remaining after the 21st August, it was necessary to take into consideration the possible contingency of another winter without further supplies.

This privation was necessarily much felt by every individual on board, but, I have much pleasure in stating, was borne with a very good feeling; and although it had the effect of weakening the physical force of the crew, this was restored by our shooting parties, who, after the birds came, provided weekly a good supply of wild fowl, which were served out in addition to the

ship's provisions.

I may here remark, that the supplies of provisions received for the last two years have been excellent in quality, particularly one of preserved meat received from Her Majesty's Ship "Amphitrite" in 1852, manufactured by Messrs. Dickson, Hogarth, and Co., of Aberdeen. They bore no high-sounding title,

Proceeding Maguire.

being plainly styled boiled beef; and the cannisters being strong, few instances occurred of any proving unfit for use. In the second year the supplies received by Her Majesty's ship "Rattlesnake" were most liberal, but the cannisters were slighter than those of the former supply, and were more frequently damaged, particularly the preserved vegetable, many tins of which were unfit for issue, although the cannisters showed no external sign of injury, and the vegetable presented a wholesome appearance, but had become quite acid and unfit to be eaten. The salt meat of the older supplies have invariably come under the limits of the circular in boiling, and instances have occurred of a four pound piece not exceeding one pound when boiled; the same may be said of the beef received from the "Rattlesnake," and, in some instances, the pork also.

A good deal of this waste has been attributed to the fact of its being frozen, as it is necessarily stowed on the upper deck while at sea, and landed when in

winter quarters.

The dried vegetables is an admirable invention, and was found invaluable by the travelling parties cooked with the pemmican. The vegetables preserved in this way, although much concentrated and made easy for stowage, retain quite as much of their original flavour as those preserved in the more bulky form of tin cannisters. The potatoes prepared by the same method are not spoken so favourably of, as they require a good deal of boiling, and do not, when cooked, possess much of the flavour of the fresh root. Edwards' potato is certainly preferable, although a little more bulky for stowage; this is made up for by its other good qualities.

The pickles and cranberries were of the best description, but ran short of their respective weights as much as one-third, which is of consideration where

another supply is not available.

Until the 11th of May the low temperature of the season continued, but during the remainder of that month it rose very considerably, and gave great hopes of an early season for navigation. June and the first part of July was also warmer than the same period of the preceding year, and easterly winds prevailing to a greater extent; the sea as far as could be seen along the coast from Cape Smyth not only remained open, but the passage forming the entrance to our winter harbour became freed on the 15th of the latter month.

In the meantime the subject of building a house and burying provisions, in accordance with their Lordships orders, for any parties falling back on Point Barrow after the ship had left, was a subject of serious consideration, being beset in an increased degree by the same difficulties and apprehensions I have already mentioned in reference to making caches along this coast, within the

range of a numerously populated settlement.

The point of the spit near the ship seemed the best adapted, and without doubt the only available position likely to be visited by parties retreating for relief, should any come this way; and on it, as soon as the natives who travel eastward every summer had passed, I had a house constructed by placing posts of driftwood on the highest part, to be above the wash of the sea, stretching between them skins and tarpaulins to form the walls, against which an embankment of gravel was thrown up. The roof was also made of driftwood, so as not to excite the cupidity of the natives, and covered with skins and tarpaulins.

The purpose of building the house was explained to them, and they promised to preserve it in the same state we left it until our return, or the arrival of "Kalitt-sin" people, as they call the crews of the "Enterprize" and "Investigator."

One of the end posts of the house was left about twenty feet high, so as to be conspicuous, and on the ridge of the spit towards the village, distant 106

yards, a similar post was erected, and a direction board placed on each.

Provisions, consisting of two months' permission and preserved ments, and one month's bread, tea, cocoa and sugar, &c., for a party equal to the "Plover's crew (41), with a small cask of spirits, were buried in three separate portions: one inside the house, and one on each side of it, at different distances, in a line with the two posts, in the hope that if one should be discovered by the natives he other two might escape their notice.

he other two might escape their notice.

Papers of directions were then printed and distributed amongst the people remaining at the village, promising them a reward on delivery to any white people who might arrive there.

Having thus fulfilled my instructions to the best of my abilities and judgment,

on the night of the 19th of July, I considered my next duty was to take advantage

Proceedings of Commander Maguire. of the first easterly breeze to get out of winter quarters and proceed to the southward; and having recalled a shooting party then encamped on the mainland, six miles distant, I sailed from Point Barrow on the evening of the 20th of July, being eighteen days earlier than I was able to in the previous year, after a mild winter.

In the first part of our passage we had moderate but contrary winds and thick weather, but the sea was so much clearer than on any of the previous years, we met with no obstruction from ice, and on Sunday, the 23d, the sky cleared up and at noon we were able to make out the marks at the entrance of Wainwright Inlet, erected by our travelling party in the previous month, and on the north spit of which nineteen natives' summer tents could be counted from the ship. Lieutenant Vernon landed and succeeded in placing a board on the mark, and distributed notices amongst the natives of the "Plover's" having passed. He was followed on board by several boats filled with natives, for whom I waited in order to make them presents, and allow them to barter their peltry.

To them papers of the same purport were given (as had been done the day before off the Scahorse Islands, to the crews of two boats that came alongside) under the promise that they should be delivered to any other ship they might see on the coast; thus ensuring the information of our having passed being received by Commander Trollope, should the "Rattlesnake" have sailed from

Port Clarence before my arrival there.

Several days of strong west and south-west winds followed, in which we had to carry a press of sail in order to hold our own, twenty-five miles north of Cape Lisburne. On the 29th, we picked up a strong favourable wind at N.W., and off Point Hope, on the 30th, we boarded the American whaleship "Gideon Howland," of New Bedford, who gave us a confused account of the state of affairs in Europe, and of one of the Discovery ships having made the north-cast passage.

We carried a strong favourable breeze to the southward, passing through Behring's Straits in the afternoon of the 31st and arrived in Port Clarence at 2h. A.M. of the 1st of August, where we had the happiness to find Her Majesty's ship "Trincomalee," the "Rattlesnake" having sailed for the northward to

meet us on the 15th July.

On receiving my instructions for the ensuing year, it was with sincere pleasure I found that Captain M'Clure had been so successful and had received such timely support. But I regret not being able to give any further information relative to the progress of Her Majesty's ship "Enterprize," which ship I think must necessarily be obliged to take the same course along the north shores of America as the "Investigator." Her success in doing so, however, has not been the same, or Captain Collinson must have overtaken Captain M'Clure when stationary in 1852, or communicated with him by travelling parties in the spring or summer.

In taking the responsibility their Lordships have been pleased to confer on me relative to remaining another year at Point Barrow, I gave the subject the deliberation its importance deserved; and although I am of opinion that it is unlikely, from the progress to the castward Captain Collinson must have made along the coast in 1851, that he will return by the western route, I thought such an event was possible; and whilst there was a hope of being of assistance to him under such circumstances, it was determined, with the approbation of the senior officer present, Captain Wallace Houstoun, that the attempt should be made to return to Point Barrow, the "Plover" being thought by myself and the officers on board as capable of doing again, in what we consider a favourable season, what she had already done under unfavourable circumstances, together with our experience of the three former years in making that passage; and although her state cannot be pronounced as good, are in every respect, with the exception of a few changes which have been made, capable of bearing another winter in this climate.

It may appear unaccountable that we should not have heard of Captain M'Clure from the natives after passing Jones Island (Return Reef); but as they assert that there are no inhabitants on any part of the coast between Point Barrow and Demarcation Point, where Sir John Franklin noted some winter Esquimaux huts, except the summer travelling parties from these two extreme positions who meet yearly at Barter Island, and as Captain M'Clure by his track chart does not seem to have touched near Point Demarcation, the chain of communication with the different tribes was interrrupted: it would require a

lapse of several years for the news to be brought by the slow mode of native communication from Cape Bathurst or Point Warren to the Point Barrow parties visiting Barter Island. It is not too much to hope that in the course of another winter some information relative to the progress of the "Enterprize" may be obtained from the natives at Point Barrow. It may be a matter of interest to know that the chief met with by Captain McClure at Jone's Island in 1850, possessing a musket made by Barnett (1840), is the same who so pertinaciously followed Commander Pullen in the previous year, and upon whom he had to fire, and who also figured so disagreeably on board the "Plover," is now our great ally O-mig-a-loon, the chief at Point Barrow.

On the 12th August the "Rattlesnake" arrived, five days from Cape Collie, where they had obtained information of our early and unexpected release from Point Barrow on the 20th July. All our Arctic supplies having been received from her, and there being no further cause for our detention, it was determined by the senior officer we should return to Point Barrow on the 19th August.

I beg leave to take this opportunity of saying how much I feel indebted to Captain Houstoun for the most cordial co-operation in supplying our defects,

and in giving us all the assistance we could require.

In the opening of the season 1855, I propose returning to Port Clarence in accordance with their Lordships' orders, and proceeding to San Francisco withou much loss of time, in order to avoid the heavy gales that may be expected later in the season. Commander Trollope, in Her Majesty's ship "Rattlesnake," proposes to remain until the end of September, so that the latest intelligence may be brought from Port Clarence. This arrangement will render it probable that we shall both arrive at Valparaiso about the same time.

Permit me, in conclusion, to express my highest admiration of that zeal which has characterized the conduct of all on board, both officers and crew, and of that

perfect unanimity which has at all times existed.

Enclosed is a "state and condition" of this ship made up for to-day for their Lordships' information.

I have, &c. (Signed) Rochfort Maguire, Commander.

Commander Maguire to the Secretary of the Admiralty, reporting Proceedings.

> Her Majesty's Discovery Ship "Plover." San Francisco, Oct. 31st, 1854.

AGREEABLY with my last communication, dated August 18, 1854, I have the honour to acquaint you, for the information of my Lords Commissioners of the Admiralty, that I proceeded to sea from Port Clarence on the morning of the 19th of August, for the purpose of again wintering at Point Barrow. passed through Bhering's Straits in a dense fog about midnight of the same day. and, favoured by a very open season, reached our destination at noon of the 28th, without having been in any way impeded by ice.

On our passage to the northward, we boarded three American whale ships, two off Point Hope and one off Icy Cape, the latter being the most northerly position we had seen any in previously. But, to our surprise, on arriving at Point Barrow, we found four in the offing, whose appearance there was afterwards The great falling-off in the number of these vessels frequenting accounted for. the Arctic Sea is remarkable, the number this year being forty-five, against upwards of two hundred said to have been there two years ago. This seems to be owing to the want of success last year, leading to the belief that the sea is in

a great measure fished out.

On our arrival we were soon made aware by the natives of a boat party having reached that place from the "Enterprize" three "sleeps" after our leaving; and on sending a boat to one of the ships in the offing with a letter to their Lordships containing this information, we received the very pleasing intelligence of the "Enterprize" having passed out to the southward. This was most fully established by the fact of the whale ships then off Point Barrow, the first to penetrate so far having done so at the recommendation of Captain Collinson, who fell in with them on his passage to the southward off Point Hope, and by following his advice they had succeeded in getting round Point 5 Z 3

Proceedings of Commander Maguire.

Proceedings of Commander Maguire. Barrow and making a considerable increase to their cargoes. It is satisfactory to state that they got away again without any accident, as they followed us out and parted company off Icy Cape. They had made all their arrangements for wintering in case of being caught by the ice, and had inspected the anchorage at Point Barrow, receiving from Mr. Hull, second master of the "Plover," the officer who surveyed it, the necessary directions for entering the channel, which has been much facilitated by beacon marks placed on the neighbouring island. By this means, in the event of the fishing being extended so far, it will be known to the adventurous whalers that a port of shelter will be found there, the nearest one to the southward being Kotzebue Sound, distant five hundred miles. To render these directions more complete, they were supplied with one of the charts of the anchorage sent out to the "Plover" this year. The newly compiled charts of the Arctic Sea, so liberally supplied from the Admiralty, were also given to several of the ships we met with, and were esteemed a great favour.

On the evening of our arrival, Her Majesty's ship "Enterprize" hove in sight off the Point, and we had the gratification to find Captain Collinson, the officers and crew, all in good health. He did not anchor, as he intended standing off and on until the morning, when the "Plover" was to join company, and return to the southward. This arrangement was not carried out, in consequence of a shift of wind obliging the "Enterprize" to leave the offing for fear of the ice closing, and it also prevented the "Plover" leaving the anchorage. Advantage was, however, taken of a favourable breeze on the second day afterwards, when we sailed; and under very favourable circumstances, meeting with no detention from ice, reached Port Clarence on the morning of the 9th of Sep-

tember, twelve hours after the "Enterprize."

On the point of sailing from Point Barrow, whilst waiting for the light air from the eastward to strengthen into a breeze, five native oo-mi-aks were observed coming in from that direction. These we found to belong to the chief O-mig-aloon and several others who had gone away to meet the eastern people at Barter Island in the beginning of July, and having visited the "Enterprize" near the Colville River on their outward journey. Our deck was soon crowded, as it had been the same month two years before, by the same people, but who now entertained very different feelings. Then our visitors were insolent and thievish, they were now quiet and obedient; and having been so long accustomed to the appearance of everything about the ship, their cupidity was no longer excited by what met their eyes. As our weighing anchor was delayed for an hour to allow time for taking leave of our visitors, the scene was one of great bustle, and considerable trade was carried on; the crew on the one side being anxious to procure specimens of native manufacture, and the Esquimaux, on the other, eager to make the most of their last chance of procuring a stock of tobacco. The usual restrictions being removed and free trade proclaimed, large stores of bartering goods provided for a winter soon made their appearance, and raised the prices tenfold what they had been some months before. Many inquiries were made for parties who had not yet arrived, as it so happened that some of the most friendly were still absent. Amongst them was one called Erk-sin-ra, a man of considerable influence at the settlement, who had borne a uniformly good character throughout the two years of our intercourse, and who, by the steadiness of his conduct and friendly disposition, had the good fortune to acquire the favourable opinion of every one on board the ship.

While observing the seamen literally heaping their presents with characteristic generosity on the natives around them, I could not but participate in the regrets I heard expressed for the absence of Erk-sin-ra and others, who had been our best and most constant friends. So highly was this man esteemed above his fellows, it is perhaps not too much to say, that had he been present, he would have probably received gifts equal in value to one-half given to all the others.

have probably received gifts equal in value to one-half given to all the others. The "Enterprize's" boat party took up the provisions buried at Point Barrow, leaving some of them in the house; and it is satisfactory to find that the natives left them comparatively untouched, a piece of forbearance we should not have given them credit for, knowing the value they set upon food of any description, particularly ours, with the nature of which they are well acquainted.

Their Lordships will be aware that Captain Collinson wintered only 200 miles in direct distance to the eastward of the "Plover's" position at Point Barrow. It is a matter of deep regret that I was not fortunate enough to reach that part

of the coast with our spring travelling party, the extent of whose journey it will have been seen I was obliged to limit, in consequence of meeting with a party of armed Indians. As this meeting was quite unlooked for, and contrary to our experience of a former year and to the information gained from the Esquimaux, we were quite unprepared for it, and not in a condition to remain in their vicinity. It is gratifying, however, to know, that in addition to the printed papers of the previous year distributed amongst the Esquimaux travelling to the eastward, Captain Collinson obtained from those Indians, whom we looked upon with suspicion, the latest news I could give; the notices, dated April 1854, having been forwarded to the coast on the chance of meeting a ship, by one of the Hudson's Bay Company's officers. These papers having been delivered on board the "Enterprize" on the 20th July, Captain Collinson was made aware of the "Plover" being at Point Barrow, and had he been in need of assistance, that he could find it there.

At Port Clarence the "Enterprize" was supplied with what remained of our fresh provisions, consisting of six live hogs and some fresh potatoes, as well as a proportion of the liberal allowance of the stores provided as special comforts Captain Collinson relieved the "Plover" also of her deck-load of provisions and everything else that tended to lumber her, so as to leave the ship in the

best possible trim for making the passage to Valparaiso...

Previous to leaving Port Clarence, the house built by Commander Trollope, of the "Rattlesnake," was given to a native Esquimaux chief, by Captain Collinson, as the best means of preserving it for the benefit of affording shelter to any shipwrecked crew who may require it. The natives having already commenced tearing down the inside planking, by giving it to a person of authority, its further destruction, it was thought, would be prevented.

I regret to add that they extended their depredations to some spare sails, &c., left there on our previous visit, in charge of the "Rattlesnake," only the smaller and least valuable portions of which were recovered by sending a boat to the place they were reported to have been carried; but even these were cut up so as to be rendered useless to us. My previous opinion of this tribe was that they were trustworthy, but in this instance their conduct offers an unexpected contrast to the forbearance of the Point Barrow tribe, in whom we

had no faith, when strongly tempted by our provisions left exposed.

As neither the "Enterprize" nor the "Plover" could hoist in the decked boat left at Port Clarence by Her Majesty's ship "Herald," in charge of the "Plover," she was also placed under the protection of the same person to whom the house had been given. Her gear, spars and sails, were buried in casks under her bows, where she is hauled upon the spit, and a notice painted on a board nailed to her side specifying that she was left for the accommodation of any

shipwrecked crew requiring her use.

On the morning of the 16th of September, our arrangements for departure being complete, the "Enterprize" and "Plover" weighed in company from Port Clarence, at 7h. A.M., cleared the heads of the harbour soon after sunset, and parted company at 10h. P.M., steering opposite courses to reach the same destination.

On quitting the field of Arctic search in Behring's Straits, I beg leave to express the joyful satisfaction that was felt on board the "Plover" on hearing the news of the safety of Captain McClure and his companions, together with his great success in taking the "Investigator" to within so short a distance of the "Resolute." This was heightened in no small degree soon afterwards by the appearance of Captain Collinson with the "Enterprize;" which had been so long in the Arctic regions. Ungrateful we should be, not sincerely to rejoice in the safety of all the ships engaged in the search for Sir John Franklin; yet the feeling is saddened by the thought that it has pleased an all-wise Providence to allow the fate of the "Terror" and "Erebus" to remain shrouded in mystery:

I have to inform you, that on parting company with Captain Collinson, he gave me authority (a copy of which is enclosed) to proceed to the Sandwich Islands, instead of San Francisco, in consequence of the leaky state the "Plover" was represented to be in; but on getting to sea, and encountering strong winds with a heavy sea, her leaks were found to offer no obstacle to proceeding by California; and as the passage by the Sandwich Islands would have delayed our arrival at Valparaiso at least one month, I considered it best, in order to avoid that loss of time, to proceed as ordered by the Admiralty.

5 Z 4

Proceedings of Commander Maguire.

Proceedings of Commander Maguire.

Their Lordships are already in possession of the opinions given by the different surveying officers who have examined the condition of this ship's hull, and I now enclose an account of her present state from the carpenter, Mr. Seath (who has served four years in the ship and is fully competent to give a good opinion), in order that they may have the fullest information I can give, from which to form a conclusion as to what she may be considered fit for, and to frame final orders for her, if not already done.

As the communication by steam is now very rapid, such instructions can be received at Valparaiso by the time the "Plover" arrives there.

The passage from Behring's Strait to San Francisco has only been remarkable for its unusual length. With the winds generally variable and light, the Alentian Islands were made on the 26th, and the same day with a moderate wind from N.W. we passed through the opening between the islands of Amontka and Seguam, long. 172° W. A light wind continued until the 28th, when it freshened at east, veering round by south to west on the 29th, when the ship tresnence at east, veering round by south to west on the 29th, when the ship had to be rounded-to; this was succeeded by light and variable breezes until the 5th October, when it freshened at S.E., and continued for several days, settling into a light air at N.E. From the 10th until the 15th a light E.S.E. breeze prevailed; strong N.W. winds followed during the 16th and 17th, succeeded by breezes of variable force, chiefly S.E., until the 26th, when we were again favoured by N.W. and N.E. winds which brought us off the port of San Francisco on the 27th. From a pilot boat that now hailed us, we first heard the intelligence of our being at war. By noon the following day we reached the intelligence of our being at war. By noon the following day we reached the anchorage at Sansalito.

Having in compliance with their Lordships' orders visited this port, and taken on board the necessary supplies of water and fresh provisions to be in readiness to sail on Thursday morning, the 2d of November, it is my intention to proceed with this vessel to Valparaiso on that day, unless ordered otherwise by the

senior officer present.

This communication, which brings to a close the Arctic portion of this ship's service, is now concluded, that it may be forwarded by the mail of to-morrow, the 1st November; and I beg at the same time to enclose a letter which I have thought it my duty to write to inform their Lordships of the high estimation I have formed of the conduct and character of the officers I have had the pleasure I have, &c. to command.

(Signed) ROCHFORT MAGUIRE, Commander.

Report upon the Plover.

21st October 1854. In compliance to your orders on the condition of Her Majesty's Sloop "Plover":-

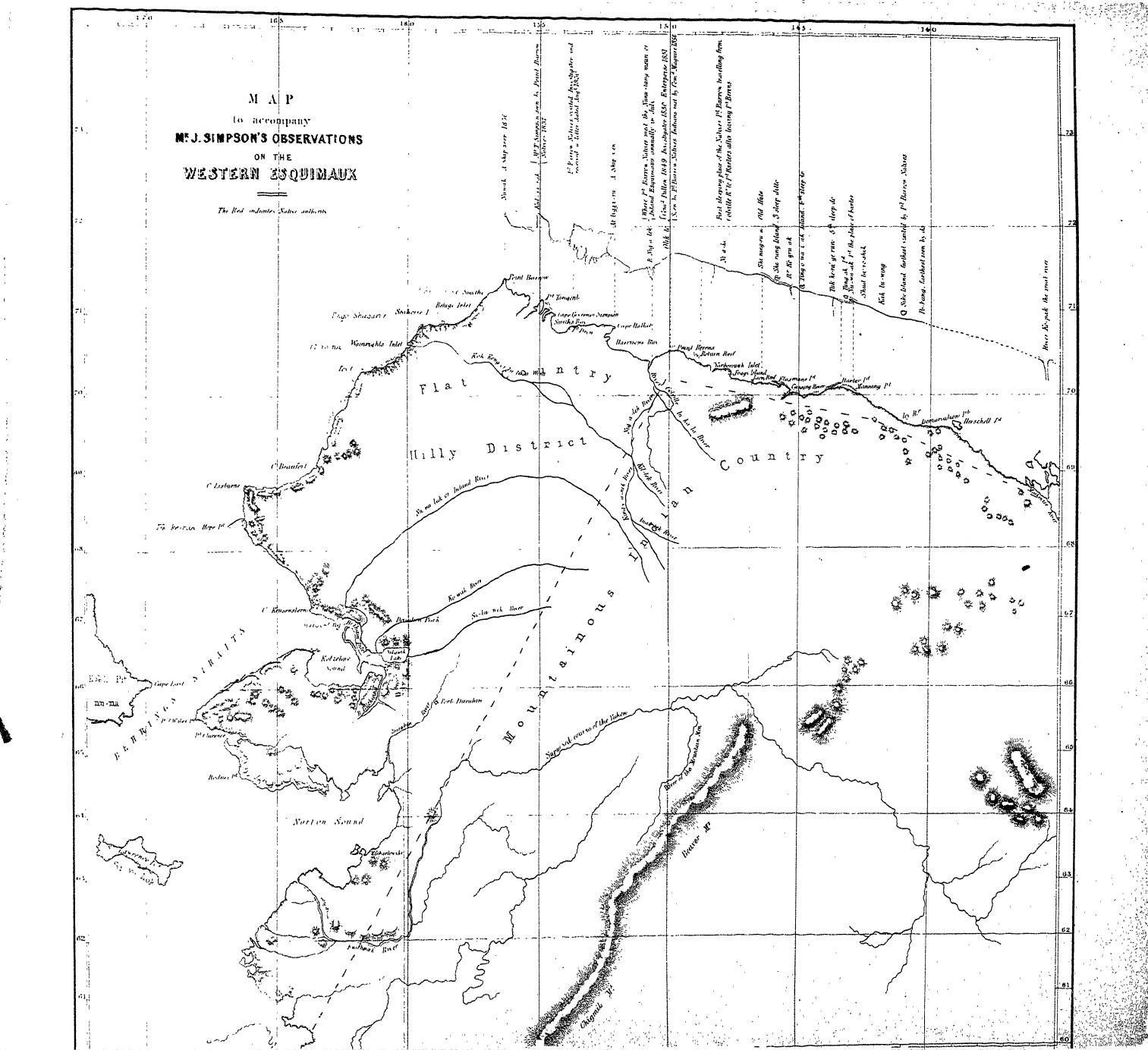
Having joined the ship in 1850, and in the spring of 1852 the ship was hove down to the ice to about 37 degrees, to examine her bottom, and found the copper in a bad condition; and after repairing it, or as far as our materials would allow, there still remained some bad copper under water, but could not exactly be ascertained; I doubt by this time but what the seams in the bilges are in a had condition.

Having been at several surveys on the ship, and what I have seen and experienced myself on board, the ship is defective. The timbers are in general bad and defective. Stern timbers rotten and bad; stern-post appears to be started or strained. Doubling is good; plank under doubling, bad and defective; hooding ends aft, bad and defective. The fastenings are strong, and the ship is strongly bound.

At sea she sails and steers very badly, 'scending heavily, rolling and lurching heavily. In a heavy sea the ship working badly, so as to endanger her spars. She is, in general speaking, an uneasy ship.

In a strong breeze and 'scending heavily her leakage in twenty-four hours is about fifteen inches; in fine weather and smooth water three and a half inches. A heavy gale I have not experienced in her at sea.

After a careful and minute investigation of the above statement, I consider, in strict speaking, the ship is not seaworthy; but I think she is quite fit to make any passage from port to port, unless she had to contend with uncommon bad weather. John Seath, Acting Carpenter.





MEMORANDUM.

In obedience to their Lordships' instructions, dated January 11, 1854, you will proceed to Valparaiso; but the leaky condition of Her Majesty's ship under your command, and there being no pitch here to remedy that defect, rendering it prudent to avoid the strong gales of wind which it is likely she would be exposed to by calling at San Francisco, you have authority to proceed to the Sandwich Islands instead.

Given under my hand, on board Her Majesty's ship "Enterprize," at Port Clarence, the 14th of September 1854.

RICHARD COLLINSON, (Signed) Captain and Senior Officer, Commanding Behring Straits Expedition.

Extract of a Letter from Commodore Charles Frederick, dated H. M. S. "President," San Francisco, 15th November 1854.

THE Prize Ship "Sitka," with the Plover's officers and crew, and invalids, together with a few prisoners, will sail hence on the 23d instant, for Valparaiso and England.

Captain W. A. B. Hamilton to Commander Maguire.

Admiralty, 10th November 1854. Having received and laid before my Lords Commissioners of the Admiralty your letter of the 18th August, detailing the proceedings of H. M. discovery vessel "Plover," under your command during the second winter passed at Point Barrow, 1853-4, and reporting your arrival at Port Clarence, I am commanded by their Lordships to express to you their satisfaction at the whole of your proceedings.

> I am, &c. W. A. B. HAMILTON. (Signed)

Observations on the Western Esquimaux and the Country they inhabit; from Notes taken during two years at Point Barrow, by Mr. John Mr. John Simpson, Simpson, Surgeon, R.N., Her Majesty's Discovery Ship "Plover."

Narrative of Surgeon.

Proceedings of Commander

Magnire.

The term Western Esquimaux is usually understood to apply to all the people of that race who are found to the west of the Mackenzie River, but as they form two distinct communities, whose nearest respective settlements are separated by an interval of three hundred miles of coast, it is proper to state that the term is at present restricted to the more western branch. The tract of country exclusively inhabited by them is that small portion of the north-western extreme of the American continent included by a line extended between the mouth of the Colville River and the deepest angle of Norton Sound, and the coast line from the latter through Behring Straits and the Arctic Sea back to the Colville. The seaboard for a little way to the south of Norton Sound is also occupied by a few scattered families of the same race. As these people divide themselves into numerous sections, named after the portions of land they inhabit or the rivers flowing through them, it will be convenient, before speaking more particularly of themselves, to give some account of the country as described by them; and that this may be more easily understood, a map will be almost indispensable, distinguishing upon it by red ink whatever depends solely upon native authority. The information is principally derived from the people of Point Barrow, some of whom have travelled and lived for a time in different localities, and from strangers who came to visit them during the time of the "Plover's" stay at that place.

By Captain Beechey's survey, the south and western part of this district will be seen to be mountainous and deeply indented by arms of the sea, but the northern and more inland portions have been examined to only a short distance from the coast. The natives of Point Barrow describe the latter as uniformly

VII.

Narrati of Mr. John Sampson, Surgeon.

low and full of small lakes or pools of fresh water to a distance of about fifty miles from the north shore, where the surface becomes undulating and hilly, and further south, mountainous. The level part is a peat-like soil covered with moss and tufty grass, interspersed with brushwood, perfectly free from rocks or stones, and only a little gravel is seen occasionally in the beds of rivers. The bones of the fossil elephant and other animals are found in many localities, and the tusks of the former are used for some purposes. Small pieces of amber are also frequently found in the pools inland, or floating on the sea, to which they have been carried in the summer by the floods. The whole is intersected in various directions by rivers, which are traversed by boats in the summer and by sledges in the winter. Many of the streams seen from the coast become united, or have a common origin in some pool in the interior, and sometimes offer a short channel from bay to bay, deep enough for boats, which thus avoid a more

circuitous and inconvenient passage round the coast.

The largest and best known rivers are four, all of which take their rise far to the south-east in a mountainous country, inhabited by Indians. northerly of these is the Kang'-c-a-nok, which flows some distance westward, then turns northward, receiving on its right bank two tributaries, called the A'-nak-tok At a distance of probably one hundred miles from the coast it divides into two streams, the eastern of which follows a nearly north course to the Arctic Sea, one hundred and forty miles east of Point Barrow, where it has been identified with the Colville. It bears the native name of Nig'-a-lek Kok, or Goose River, and is said to receive a large tributary at thirty miles from its mouth, called the It'-ka-ling Kok, or Indian River, coming in from the mountains The other division flows through the level country nearly due west to fall into Wainright Inlet, ninety miles S.W. of Point Barrow, when it is named Tu-tu-á-ling, but is more generally known as Kök or Köng, "the River." The next is called the Nu-na-tak', also a large river, whose source is very close to that of the Colville; but instead of turning, like the latter, northward, it pursues a westerly course through the heart of the country; then, bending to the south and a little east, falls into Hotham Inlet, near its opening into Kotzebue This certainly, in the estimation of the Point Barrow people, is the most important river in their country, and gives its name to by far the larger portion of the inhabitants of the interior. At one point of its course it approaches so near a bend of the Colville, that boats can be transported in less than two The Kó-wak is the next in order as well as days from one river to the other. in size and importance, chiefly on account of a few mineral substances procured in its neighbourhood, and held in esteem by the natives of the coast. It also flows westward, and then bends southward to join Hotham Inlet near its eastern end. The fourth is the Si-la-wik, which, having a more southerly origin, follows a more direct westerly course, and empties itself into a large lake, communicating with the castern extreme of the same inlet near the mouth of the Kó-wak. All these rivers have been identified by different officers from the "Plover" having visited their embouchures, and those falling into Hotham Inlet were found bordered with large pine trees. The natives add, that trees also grow on the banks of the rivers in some parts of the interior. The other rivers along the north and north-west coast are small and hardly known, except to persons who have visited them; and the Buckland and others to the southward, are but little spoken of by the people generally, although aware of their existence.

The largest settlements are at Point Barrow, Cape Smyth, Point Hope, and Cape Prince of Wales, which are never altogether deserted in the summer; but besides these, there are numerous points along the coast, as at Wainright Inlet, Icy Cape, the shores of Kotzebue Sound, Port Clarence, and Norton Sound, where there are smaller settlements or single huts, occupied in the winter but

generally abandoned in the summer.

The inhabitants state, that the sca affords them several varieties of whale, only one of which is usually pursued, the narwhal (occasionally), the walrus, four different sorts of scal, the polar bear, and some small fish; the inlets and rivers yield them the salmon, the herring, and the smelt, besides other kinds of large and small fish: and on the land, besides abundance of berries and a few edible roots, are obtained the reindeer, the imna (an animal which nearly answers to the description of the argali or Siberian sheep, the hare), the brown or black bear, a few wolverines and martens, the wolf, the lynx, blue and black foxes, the beaver, musk rats and lemmings. In summer, birds are very numerous, particularly

geese in the interior and ducks on the coast. The ptarmigan and raven remain throughout the winter, and the latter is the only living thing we know to be rejected as food. Black lead, and several varieties of stones for making whetstones, arrow heads, and labrets, and for striking fire, are also enumerated as the produce of the land and articles of barter. The articles in common use, for which they are indebted to strangers, are kettles, knives, tobacco, beads, and tin for making pipes, almost all of which come from Asia. English knives and beads are also in use, and within these few years, at Point Barrow, the Hudson's Bay musket and ammunition. The skin of the wolverine is held in high esteem, and is, like the English goods, procured from the Indians, occasionally directly, but most commonly through their more eastern brethren at Barter Point. The latter also supply narwhal skins, large lamps or oil burners, made of stone, which form

part of the furniture of every hut.

The great trading places are King-ing, at Cape Prince of Wales, Se-en'-a-ling, at the mouth of the Nu-na-tak, Nig'-a-lek, at the mouth of the Colville, within their own country; and Nu-wu-ak, at Point Barter, to the eastward, between all of which there is a yearly communication. It might be expected that the Russian ports near Norton Sound would supply the Russian goods, but such is not the case, as they are all, or nearly all, brought from the Kokh'-lit Nuna, as they call They say four or five Asiatic boats cross the Straits after midsummer, proceeding from East Cape to the Diomede Islands, and thence to Cape Prince of Wales, where trade is carried on with people belonging to the neighbourhood of Norton Sound, Port Clarence, &c. The boats then proceed along the shore of Kotzebue Sound until the high land, near Cape Krusenstern comes into view, when they steer by it for Hotham Inlet, and encamp at Se-sú-a-ling. At this place, towards the latter end of July, people from all the coast and rivers to a great distance meet, and an extensive barter takes place among the Esquimaux themselves, as well as with the Asiatics, amid feasting, dancing, and other cnjoyments. A large proportion of the goods falls into the hands of the people living on the Nu-na-tak, who carry it into the interior, and either transfer it to others, or descend the Colville with it themselves the following year, to meet their friends from Point Barrow. At the Colville, the same scene of barter and amusement takes place in the latter part of July, and early in August the goods are carried to Point Barter by the Point Barrow traders, to be exchanged for the English and other produce of the cast. The Nu-na-tung'-meun, or Nu-na-tak people, thus become the carriers of the Russian kettles, knives, &c., to be found along the north coast, and being known only by name to the inhabitants east of the Colville as the people from whom these articles are procured, it is easy to perceive how Sir J. Franklin and Mr. Simpson were led to conjecture that a Russian port existed upon that river, and that the agents residing there were called Nu-na-tang'-meun. The word Nu-na-tak appears to signify "inland," from its being commonly applied to persons coming from any part of the interior; but they do not use any corresponding word to comprehend the different tribes on the coast.

The number of inhabitants within the first-named boundaries does not, from all we can learn, exceed 2,500 souls, and is probably little more than 2,000, all of whom have the same characteristics of form, feature, language, and dress, and follow, with little variation, according to the locality, whether on the coast or in the interior, the same habits and pursuits. The remarks which follow, therefore, though more particularly referring to the people of Point Barrow, will be equally

applicable to them all.

Point Barrow is the northern extreme of this part of the American continent, consisting of a low spit of sand and gravel projecting to the north-east. Its length is about four miles, and it is little more than a quarter of a mile in average breadth, but expands considerably at the extremity, where it rises to about sixteen feet in height, and sends out to the E.S.E. a low narrow ridge of gravel to a distance of more than two miles, succeeded in the same direction by a row of sandy islets, enclosing a shallow bay of considerable extent. The assemblage of winter huts is placed on the expanded and more elevated extremity, where there is a thin layer of grassy turf. It is called Nu-wuk, or Noo-wook, which signifies emphatically "The Point." No doubt the settlement owes its existence to the proximity of the deep sea, in which the whale can be successfully pursued in the summer and autumn, and to the great extent of shallow waters around, where the seal may be taken at any season of the year. The number of 6 A 2 Narrative of Mr. John Simpson, Surgeon.

inhabited huts in the winter of 1852-3 was fifty-four, reduced to forty-eight in the succeeding year in consequence of the scarcity of oil to supply so many fires, besides a few others which do not seem to have been tenanted for several years, and two dance houses. The total population at the end of 1853 was 309, of whom 166 were males and 143 females. The older people say their numbers are much diminished of late years, a statement to the truth of which the remains of a third dance house and the number of unoccupied huts hear silent testimony. The latter are in some degree taken care of as if to preserve the right of ownership, and to prevent their being pulled down. Further, a disease, which from description seems to have been influenza, is said to have carried off no less than forty people in the commencement of the winter of 1851-2. In 1852-3 the births we heard of were four or five, and the deaths about ten; and within the last twelvemonth, when our information was more accurate, we noted only four births, but no fewer than twenty-seven deaths, most of which occurred from famine, reducing the population at the present time to 286. The settlement at Cape Smyth, about ten miles distant, consisting of forty huts, and having about three-fourths the inhabitants, has been reduced in a more than proportionate degree, having lost forty people since July 1853. Some of these had fled in the depth of winter from their own cold hearths to seek food and warmth at Nu-wúk, where, finding no relief, they perished miserably on the snow. These people are by no means the dwarfish race they were formerly supposed to be. In stature they are not inferior to many other races, and are robust, muscular, and active, inclining rather to spareness than corpulence. The average height of men was found to be , the tallest individual being 5 feet 10, inches, and the shortest 5 feet 1 inch. The heaviest man weighed 195 lbs., and the lightest 125 lbs., and the average weight of was The individuals weighed and measured were taken indiscriminately as they visited the ship, and were all supposed to have attained their full stature. Their chief muscular strength is in the back, which is best displayed in their games of wrestling. The shoulders are square or rather raised, making the neck appear shorter than it really is, and the chest is deep; but in strength of arm they cannot compete with our sailors. The hand is small, short, broad, and rather thick, and the thumb appears short, giving an air of clumsiness in handling anything; and the power of grasping is The lower limbs are in good proportion to the body, and the feet, like the hands, are short and broad, with a high instep. Considering their frequent occupation as hunters, they do not excel in speed, nor in jumping over a height or a level space, but they display great agility in leaping to kick with both feet together an object hanging as high as the chin, or even above the In walking, their tread is firm and elastic, the step short and quick; and the toes being turned outwards and the knee at each advance inclining in the same direction, give a certain peculiarity to their gait difficult to describe.

The hair is sooty black, without gloss, and coarse, cut in an even line across the forehead, but allowed to grow long at the back of the head and about the ears, whilst the crown is cropped close or shaven. The colour of the skin is a light yellowish brown, but variable in shade, and in a few instances was observed to be very dark. In the young, the complexion is comparatively fair, presenting a remarkably healthy sunburnt appearance, through which the rosy hue of the cheeks is visible; before middle life, however, this, from exposure, gives place to

a weather-beaten appearance, so that it is difficult to guess their ages.

The face is flat, broad, rounded, and commonly plump, the cheek bones high, the forehead low, but broad across the cycbrows, and narrowing upwards; the whole head becomes somewhat pointed towards the crown. The nose is short and flat, giving an appearance of considerable space between the eyes. The eyes are brown, of different shades, usually dark, seldom if ever altogether black, and generally have a soft expression; some have a peculiar glitter, which we called gipsy-like. They slope slightly upwards from the nose, and have a fold of skin stretching across the inner angle to the upper eyelid, most perceptible in childhood, which gives to some individuals a cast of countenance almost perfectly Chinese. The eyelids seem tumid, opening to only a moderate extent, and the slightly arched eyebrows scarcely project beyond them. The cars are by no means large, but frequently stand out sideways. The mouth is prominent and large, and the lips, especially the lower one, rather thick and protruding. The jaw bones are strong, supporting remarkably firm and com-

monly regular teeth. In the youthful these are in general white, but towards middle age they have lost their enamel and become black, or are worn down to Mr. John Simpson the gums. The incisors of the lower jaw do not pass behind those of the upper, but meet edge to edge, so that by the time an individual arrives at maturity, the opposing surfaces of the eye and front teeth are perfectly flat, independently of the wear they are subjected to in every possible way to assist the hands. The expression of the countenance is one of habitual good humour in the great majority of both sexes, but is a good deal marred in the men by wearing heavy lip ornaments.

The lower lip in early youth is perforated at each side opposite the eye tooth; and a slender piece of ivory, smaller than a crow-quill, having one end broad and flat like the head of a nail or tack to rest against the gum, is inserted from within, to prevent the wound healing up. This is followed by others successively larger during a period of six months or longer, until the openings are sufficiently dilated to admit the lip ornaments or labrets. As the dilatation takes place in the direction of the fibres of the muscle surrounding the mouth, the incisions appears so very uniform as to lead one to suppose each tribe had a skilful operator for the purpose; this, however, is not the case, neither is there any ceremony attending the operation.

The labrets worn by the men are made of many different kinds of stone and even of coal, but the largest, most expensive, and most coveted, are each made of a flat circular piece of white stone, an inch and a half in diameter, the front surface of which is flat and has cemented to it half of a large blue bead. back surface is also flat, except at the centre, where a projection is left to fit the hole in the lip with a broad expanded end to prevent it falling out, and so shaped as to lie in contact with the gum. It is surprising how a man can face a breeze, however light, at 30° or 40° below zero, with pieces of stone in contact with his face, yet it seems from habit the unoccupied openings would be a greater inconvenience than the labrets which fill them.

Their sight is remarkably acute, and seemed particularly so to us, who often experienced a difficulty in estimating the true distance and size of objects on the snow. Their hearing also is good, but we doubt if it possesses the same degree of acuteness. Of the other senses we have not been able to form an opinion.

While young they are generally well formed and good-looking, having good eyes and teeth. To a few, who besides possessed something of the Circassian cast of features, was attributed a certain degree of brunette beauty. Their hands and feet are small, and the former delicate in the young, but soon become rough and coarse when the household cares devolve upon them. Their movements are awkward and ungainly, and though capable of making long journeys on foot, it is almost painful to see many of them walk. Unlike the men, they shuffle along commonly a little sideways, with the toes turned inwards, stooping slightly forward as if carrying a burden; and their general appearance is not enhanced by the coat being made large enough to accommodate a child on the back, whilst the tightfitting nether garment only serves to display the deformity of their bow legs. Beyond the front view of the face, they seem utterly regardless of cleanliness; and though careful in arranging the beads in their hair, they seldom use a comb either for comfort or tidiness. A sort of cleansing of the body generally is occasionally practised, but it is far from deserving the name of ablution. It is but fair to state that we believe they might be easily taught habits of cleanliness, but these could be attended to with the greatest difficulty, as they have no more water in the long winter than is just sufficient for their drinking and cooking. Around Michælowski, in Norton Sound, some of the women wear cotton garments next the skin; and on bath days, after the people of the Fort had done, they eagerly availed themselves of the opportunity when allowed to wash both themselves and their clothes.

The hair is worn parted in the middle from the back to the front and plaited on each side behind the ear into a roll, which hangs down to the bosom and is wrapped round with small beads of various colours. Length of hair generally accompanies softness of its texture, and is considered a point of female beauty. The ears are, with very few exceptions, pierced to support, with ivory or copper hooks, four or five long strings of small beads suspended at a distance from the ends, which hang free, leaving the middle part to fall loosely across

Not unfrequently the ends are long enough to be each fastened the breast. Mr. John Simpson, back in another loop to the hair behind the cars.

Fortunately for the appearance of the countenance, it is not deformed by the perforations in the lip, but instead it is marked with three tattooed lines from the margin of the lower lip to the under surface of the chin. The middle one of these is rather more than half an inch broad, with a narrower one at a little distance on either side, diverging slightly downwards. The manner in which tattooing is performed is by pinching up the skin in the direction of the line required, and passing through it at short intervals a fine needle, in the eye of which is a small thread of sinew blackened with soot, as in ordinary sewing, except that the thread is pulled through at each stitch. The narrow line on such side is the result of one seam or series of stitches, but the middle one requires three or four such close together. It has been supposed that this operation is performed at a particular period when the girl verges into womanhood, and some of the natives profess that this is the case, but inquiry does not substantiate the supposition. A single line is frequently seen in mere children, and the three in very young girls, whilst a few are not marked until they seem almost full grown women, and have been called wives for a considerable time. irregularity exists with regard to the age at which the lip is perforated for labrets in boys, who as soon as they can take a seal or kill a wolf are entitled to have the operation performed. But, in truth, no rule obtains in either case; some, led by the force of example, submit to it early, and others delay it from shyness or timidity. A man is met with occasionally without holes for labrets, but a woman without the chin marks we have never seen.

The men's dress is simple and convenient, consisting of a frock reaching nearly half-way to the knee, with a hood, and confined at the waist by a loose belt, having the tail of some animal attached to it behind and breeches tying below the knee over long boots or mocassins, which also tie at the ankle. These garments are double, the inner being generally made of fawn skin, and worn with the fur inwards, and the outer of the skin of the half or full-grown animal with the hair outwards. To make the hood set well to the face, a triangular slip of skin is necessary to be inserted on each side of the neck, with long points extending down the breast; and these pieces being usually white, form with the darker skin of the coat a contrast which readily catches the Around the face is a fringe, frequently of wolf or wolverine skin, on good coats, and the skirt is hemmed with a narrow edging of a similar kind; some have also a border of white, with straps of the same colour on the arm near the shoulder. There is commonly an ermine skin, a feather, or some such thing, which acts as a charm, attached to the back. The skins of various other animals, besides the deer, as the fox, musk-rat, marten, dressed bird skins, &c., are also used in making coats. The breeches are also of deer skin, or sometimes dog or scal skin, occasionally ornamented with a stripe of white down the outside or front of the thigh. The boots are most frequently of the dark skin of the reindeer's legs, or this in alternate stripes with the white skin of the belly, extending from below the knee to the ankle, with soles of white dressed sealskin, gathered in neatly around the toes and heels, having within a cushion of whalebone scrapings or dried grass, between them and the reindeer stockings, which are next the feet. They are particular in the arrangement of the skins; thus the round spot of indurated skin on which the hair is stiffer and whiter than that around it just below the hock of the animal, is always placed over the inside of the ankle bone in men's mocassins at Point Barrow, and over the outer in women's; but they say the reverse is the custom at Point Hope. Over these a pair of ankle boots of black seal skin, dressed only so far as to remove the hair, with soles of narwhal skin, is worn on the ice. The hands are protected by deer skin mittens, with the hair inwards; but for cold weather and working on the ice, the thicker skin of the polar bear, with the hair outwards, is preferred, as it is warmer and less liable to injury from getting wet. The whole dress is roomy, particularly the coat, which has the sleeves large enough to allow the hands to be withdrawn, one of the greatest comforts that can be imagined in cold weather. In winter a cloak of dark and white deer skins is worn over the shoulders, held on by a thong across the throat, and gives the whole figure a very gay appearance. According as the wind is in front or on one side, the cloak can be turned as a protection against it. The usual belt is

Surgeon.

made of the smaller wing feathers of ducks, after the plumes are torn off, partly sewed and partly woven with small plaited cords of sinew, taking care to keep Surgeon, the glossy back surface of the feathers outwards, and their ends, which form the edges of the belt, are confined by a narrow binding of skin. In some of these there is a checkered appearance produced, by alternate rows of black and white feathers; but the white tapsi, or belt, is certainly the gayest. The pipe bag on one side, and the knife on the other, suspended to the girdle supporting the breeches, may be considered part of the usual dress. For procuring fire, the flint and steel is used in the North, and kept in a little bag hanging round the neck; and in Kotzebue Sound the pipe bag contains two pieces of dry wood, with a small bow for rotating the one rapidly while firmly pressed against the other, until fire is produced. In the absence of these, two lumps of iron pyrites are used to strike fire upon tinder, made by rubbing the down taken from the seeds of plants with charcoal. The tobacco bag, or "del-la-mai-yu," is the constant companion of men, women, and even children, and is kept also at the inner belt.

In summer, as their occupations are more in boats, the dress is somewhat The feet and legs are incased in water-tight seal skin boots, and an outside coat of the same material, or of whale gut, covers the body; or these are made all in one, with a drawing string round the face. The least valuable skins are also used at this time, as they soon become soiled and filthy with

blubber, becoming quite unfit for a second season.

It would be impossible to enumerate the varieties of dress we witnessed at the grand summer dance, when, among new skin coats, might be seen the clean white cotton shirt and the greasy and tattered Guernsey frock, besides others made up of odds and ends, such as cotton or silk handkerchiefs procured at the ship, shewing that they were bound by no rule as to dress on the occasion. the head of every dancer, however, was a band supporting one, two, or three large eagle's feathers, which, together with a streak of black lead, either in a diagonal line across or down one side of the face, gave them a more savage appearance than they usually exhibit. Many of these headbands were made of the skin of the head and neck of some animal or bird, of which the nose or beak was retained to project from the middle of the forehead. The long beak of the great northern diver formed the most conspicuous of these ornaments. Another head dress, which is looked upon with superstitious regard, and only worn when engaged in whaling, consists of a band of deer skin ornamented with needle-work, from which are suspended around the forehead and temples, in the form of a fringe, the front teeth of the im'-na, a sort of deer, which has been before mentioned as inhabiting the interior.

Snow-shoes are so seldom used in the North when the drifted snow presents a hard frozen surface to walk upon, that certainly not half a dozen pairs were in existence at Point Barrow at the time of our arrival, and those were of an Inland, and near Kotzebue Sound, where trees and underwood inferior sort. grow, the snow remains so soft it would be impossible to travel any distance in the winter without them. The most common one is two pieces of alder, about two feet and a half long, curved towards each other at the ends, where they are bound together, and kept apart in the middle by two cross-pieces, each end of which is held in a mortice. Between the cross-pieces is stretched a stout thong, lengthwise and across, for the foot to rest upon, with another which first forms a loop to allow the toes to pass beneath; this is carried round the back of the ankle to the opposite side of the foot, so as to sling the snow-shoe under the joint of the great toe. As the shoe is thus suspended at a point a little before its centre, the heel end trails lightly over the snow at each step, whilst the toe is raised over any slight unevenness in the way. Some are five feet long by fourteen inches wide, rounded and turned up at the toe, and pointed at the heel, neatly filled in before and behind the cross-bars with a fine network of sinew, or of very small thong made from the skin of the small seal, nat-sik.

of very small thong made from the skill of the shall seal, hat sik.

The women's dress differs from the men's in the mocassins and breeches forming a single close-fitting garment tied round the waist, as well as in being more uniformly striped, and the coat in being longer, reaching to below the knees in a rounded flap before and behind. The back of the coat and the hood are also made large enough to contain a child, whose weight is chiefly sustained by the belt. For common use and among the poorer people, the inner one is made of bird skins, and among those who are better off of deer skin, and is 6 A 4

Narrative of Ir. John Simpson, Surgeon.

plain. In winter, when out of doors, an outer coat of thick deer skin is worn, and in summer a light one of the skins procured during the summer when the animal is changing its hair. For dress occasions, one is worn by those who can afford it which is made of patchwork, always according to one invariable plan as to the shape and principal seams; but there is considerable variety allowed in the arrangement of the white and different shades of fawn skins of which it is made, besides a countless multitude of strips and tufts of fur sewed to the back, shoulders, and front of the garment, producing always a pleasing effect, and indicating considerable industry on the part of the seamstress.

The woman's tapsi or belt is made from the skin of the wolverine's feet, with the claws directed downwards and placed at regular intervals. Near Kotzebue Sound a belt of a different kind is much in use, consisting of a piece of skin, of proper length, having the front teeth of the reindeer, adhering to the dried gum of the animal, stitched to it; so that the second row of teeth overlies the sewing on the first, and so on, beginning at each end and joining at the middle. A belt of this description is about two and a half inches broad, and has from fifty to sixty rows of teeth. The other personal ornaments, besides the beads in the hair and ears, are rings of iron and copper for the wrists, and on dancing occasions their wealth is displayed in broad bands of small beads of different colours. arranged according to the taste of the wearer, attached by one end to the coat at the neck, and by the other to the middle of the front skirt. Large beads seem to be used only by the men, some of whom were vain enough to display them in strings round the head or hanging in front of the coat, and we remarked that no part of the materials procured from the ship was used as clothing by the women. Buttons were the only ornaments they seemed to adopt for the belt, and to fasten the beads in their hair.

Instead of a knife the women wear at the inner belt a needle-case, which is merely a narrow strip of skin in which the needles are stuck, with a tube of bone, ivory, or iron to slide down over them, and kept from slipping off the lower end by a knot or large bead. Their pipe is commonly smaller and lighter than the men's, and they do not carry it in a bag, but in the hand or inside the coat at the back; and the flint and steel is not so general with them, as their work is seldom out of doors except in company with the men. They have a singular habit of wearing only one mitten, protecting the other hand under the flap of the coat, or drawing it inside the sleeve, in preference to carrying a second.

The shape of the coat serves to distinguish the sex of children as soon as they are able to walk alone, but the woman's form of mocassins is used by boys until

they are well grown.

The physical constitution of both sexes is strong, and they bear exposure during the coldest weather for many hours together without appearing inconvenienced, further than occasional frost-bites on the cheeks. They also show great endurance of fatigue during their journeys in the summer, particularly that part in which they require to drag the family boat, laden with their summer tent and all their moveables, on a sledge over the ice.

Extreme longevity is probably not unknown among them; but as they take no heed to number the years as they pass, they can form no guess of their own ages, invariably stating "they have many years." Judging altogether from appearance, a man whom we saw in the neighbourhood of Kotzebue Sound could not be less than eighty years of age. He had long been confined to his bed, and appeared quite in his dotage. There was another at Point Barrow, whose wrinkled face, silvery hair, toothless gums, and shrunk limbs indicated an age nothing short of seventy-five. This man died in the month of April 1853, and had paid a visit to the ship only a few days before, when his intellect seemed unimpaired, and his vision wonderfully acute for his time of life. There is another still alive, who is said to be a few years older.

Before offering any remarks on the character of these people, it should be premised that the subject is approached with great diffidence, lest we should give erroneous views respecting them; for although we have resided two years within three miles of their largest settlement, we could never wholly divest ourselves of the feeling that we were looked upon by them as foreigners, if not intruders, who were more feared than trusted; the more favourable points of their character were not therefore brought prominently before us, whilst from being frequently annoyed by petty thefts, false reports, broken promises, and

Narrative of Mr. John Simpson, Surgeon.

evasions, we perhaps too hastily concluded that thieving and lying were their natural characteristics, without attributing to them a single redeeming quality. Yet, as we became better acquainted, we found individuals of weight and influence among them, whose conduct seemed guided by a rude inward sense of honesty and truth, and whom it would be unfair to judge by a civilized standard, or to blame for yielding to temptations to them greater than we can conceive. A leaf of tobacco is a matter of small value, yet the end of it sticking from one's pocket amid a knot of natives at Nu-wuk, would be a greater temptation there, and would more surely be stolen, than a handkerchief or a purse seen dangling from one's skirt in a London mob. And when the parental and filial duties are so carefully performed, it would be hard to deny the existence of even a spark of generosity.

In disposition they are good-humoured and cheeerful, seemingly burdened by no care. Their feelings are lively but not lasting, and the temper frequently quick, but placable. Of their placable temper, an instance occurred in September An old man, of some consideration at Nu-wuk, had with his wife been alongside the ship, and in the crowd were refused admittance; the woman also, by some accident, had received a blow on the head from an oar. By way of retaliation, a day or two afterwards he tried to send away our watering party from a pond near the village; and finding our men took little heed of him, he set about persuading his countrymen to expel the strangers "for stealing the water." Captain Maguire seeing the disturbed state of his feelings depicted in his countenance, advanced to meet him, and at once presented him with a needle. The man's embarrassment was extreme. Trifling as the present was, it flattered him out of more than half his anger, and he dissipated the rest in a long talk, the people seating themselves in a ring, and requesting the captain and his companions to take a place in the centre, when the old man and his wife—his better half—explained the bad treatment they had received at the ship. In the mean time the boat was laden, and the distribution of a little tobacco left a momentary impression that we were angels.

Their conjugal and parental affections are strong, the latter especially, whilst the children are still young; but beyond the sphere of their own family or hut they The loss of a husband, a wife, or a child, makes no appear to have no regard. permanent deep impression, unless the bereavement leaves them destitute of the comforts they have been accustomed to; indeed, it is not rare to find a woman unable to give an accurate account of her children including the dead; yet, when their afflictions are brought to mind by inquiry, the cheerful smile leaves the face to be replaced by a look of sadness, and the tone of voice becomes doleful. Under the real or pretended influence of grief, acts of violence are sometimes committed by the men, and thefts at the ship were occasionally said to be prompted by domestic sorrows. Though thankful at times for favours, they prompted by domestic sorrows. seldom offered any return, and gratitude beyond the hour is not to be looked Perhaps it is not too much to say that a free and disinterested gift is totally unknown among them. On making a present to a stranger, it was not uncommon to see him put on a look of incredulity, and repeatedly ask if it

were really a gift.

VIII.

They vied with each other for a long time in pilfering from the ship, whilst among themselves honesty seemed to prevail; but as we came to know them better, and were able to detect delinquents, our losses became fewer, and we learned that thefts from each other were not unfrequent, so that we arrived at the very unsatisfactory conclusion, that it is the certainty of detection that prevents theft. Many articles, such as spears and other implements, are left exposed, and run no risk, as they would certainly be recognised by many others besides the owner; but when food, oil, tobacco, or such other things as would be difficult to identify, are concerned, the case is different. In the long passage leading to the winter hut, many articles are kept which could be easily taken unknown to the inmates; but during the day some neighbour would be sure to see the thief, or, if the deed were done at night, his foot-marks on the snow would tell the tale. It is in the stormy, dark nights the Nu-wuk burglar goes his rounds, trusting to the snow-drift to obliterate his foot-steps. His visits are not unprovided against, for a trap is laid in most huts, not to catch the marauder, but to alarm and drive him away. This is effected by placing a board with a large wooden vessel on it, in such a position, that both may fall on the slightest touch, thereby making sufficient noise to arouse the household.

Narrative of Mr. John Simpson, Surgeon.

some of whom get up, re-adjust the trap, and retire again. We were also informed of instances as they occurred, of stealing from each other seals left on the ice, and in one case a net was taken up and carried off to Cape Smyth.

It is almost natural to expect that falsehood should follow to conceal theft, and we found it here accordingly. To invent stories disparaging to others was a practice some addicted themselves to without any conceivable motive, and the women backbite each other and talk scandal very freely. Their confidence in our honesty soon became unbounded, and goods brought to the ship and not disposed of, were frequently left behind; yet though they knew our engagements would be fulfilled, when a bargain was made they appeared uneasy until the payment was effected. Selfish gratification at the present moment is all they seem to live for, and no promise of a reward however great would induce them

to deviate from their usual life for any continued period.

If they do not possess courage of a daring character, they have given us no reason to look upon them as cowards. When the crew of Mr. Shedden's vessel, the "Nancy Dawson," landed on the ice to shoot birds, the handful of men whose tents were in the neighbourhood advanced, bow in hand, to meet them and drive them back. Some of these men have since explained, that fearing the guns, they thought it better to oppose the landing of the strangers than trust them on shore before knowing them to be friends; adding, that "Mr. Martin was a good man, who said they were friends, and made the ship's people put away their guns." After committing a robbery at our storehouse, they attempted to direct attention to the Cape Smyth people as the thieves, although the track left by dragging some sails had been followed to near Nu-wuk. When this was pointed out, and a threat made to send an armed force to recover the stolen property, they turned out to the number of eighty men, with bows and spears, and advanced within musket shot of the ship, rather than stand a siege in their own dwellings. We have learned enough from them to believe they at first looked upon us as a contemptible few whom they could easily overcome, and certainly would have attempted it but for fear of the fire-arms; but since then, they have gone to the opposite extreme, and invested us with greater powers than we really possess. On trifling occasions some of them have shown a degree of obstinacy which renders it probable, that if once engaged in a fight they would not readily give in, at least if there was anything like equality of weapons; and, under any circumstances, they might be expected to defend their homes to the last extremity.

Being in the habit of making frequent journeys of four or five days without taking more than two days' provisions, they appear to rely on the kindness of others as they pass, and as this is perhaps never denied, hospitality to strangers may be esteemed a duty. We are of opinion, however, this has its A man of good name would have no difficulty in procuring food and shelter while travelling through any part of his country, as, where he ceased to be known by his own reputation, he would be accepted as a guest on mentioning the name of his last entertainer; and we have never entered a strange hut without inquiry being made as to what sort of food we used, and generally some of their best was set before us, or an apology made that they had nothing to offer which we would relish. But an Esquimaux never undertakes a distant journey unless he well knows the people he is going among, or he goes in company with others on whom he can depend for a welcome. In a society so large as that at Point Barrow, it is impossible that different families should be at all times totally independent of each other, and the successful hunter of today lends to his neighbour, who, when the luck turns, repays the favour; but dealings of this kind are practised no more than necessity requires. A man returned during the hunting time to the village, and his own but being closed, he lived with a relative for four or five days; in return for which, when the season was over, that relative and some of his family spent a whole day in the other's hut, where they were entertained with rein-deer flesh, which was then very scarce.

For the tender solicitude with which their own infancy and childhood have been tended, in the treatment of their aged and infirm parents they make a return which redounds to their credit, for they not only give them food and clothing, sharing with them every comfort they possess, but on their longest and most fatiguing journeys make provision for their easy conveyance. In this way we witnessed among the people of fourteen summer tents and as many boats,

Narrative of

one crippled old man, a blind and helpless old woman, two grown-up women with sprained ankles, and one other old invalid, besides children of various ages, carried by their respective families, who had done the same for the two first during many successive summers. Here, again, the tie of kindred dictates the duty, and we fear it would go hard with the childless. When a man dies, his next of kin supports his widow; or if unprovided already, he may make her his wife unless he allows her to be taken by a stranger. Omban children are and wife, unless he allows her to be taken by a stranger. Orphan children are provided for in the same way, and adoption is so frequent among them that it becomes almost impossible to trace relationship; this is, however, of no importance, as the adopted takes the place of a real child, and performs his duties towards his benefactors as if for his own parents. Grief is sometimes made the excuse for violence, but it is also assuaged in a nobler manner by adopting the children of the deceased, or a stranger's orphan, to whom the name of the lost one In this manner O-mig-a-loon the principal man at Point Barrow, the same who followed and annoyed Captain Pullen at Point Berens, adopted an Indian infant which fell into his hands by accident while grieving for his father, then recently dead, whose name the youth now bears. We have never heard of the sick or aged being left to perish, though at Icy Cape we saw a woman lying dead in a hut, who had been subject to bad treatment, as evidenced by the bruises on her Within her reach were placed food and water, which we were willing to look upon as proofs that it was not intended she should die of starvation. One instance of infanticide came within our knowledge during the last winter; but a child, they say, is only destroyed when afflicted with disease of a fatal tendency, or, in scarce seasons, when one or both parents die. In the case alluded to, both these conditions were present. They state that children are rarely put to death at Nu-wuk, though frequently in the inland regions; as if by pointing out its greater frequency there, they palliated the crime among themselves.

Having but little food of a nature adapted to supply the place of milk, it is no unusual thing to see a boy of four or five years old take the breast; and the indulgence with which children are treated is attributable in some degree to the difficulty in rearing them. We have seen a child of four years old demand a chew of tobacco from his father, and, not receiving it immediately, strike him a severe blow on the face with a piece of wood, without giving offence. It is not improbable that such indulgence should have a permanent effect on the temper and character of the people. The children fight with and bully each other in their play, but among grown-up men or women we have never seen anything approaching a quarrel; and, as a general rule, they are particularly careful not to say anything displeasing in each other's presence. If a man gets angry or out of temper, the others, even his nearest friends, keep out of his way, trusting to his recovery in a short time. Wherever we have met them at a distance from the ship in small parties, they have proved tractable and willing to assist when required; but when the numbers were large they were mischievous bullies, threatening to use their knives on the slightest provocation, and, instead of giving assistance, would rather throw impediments in our way. We hardly think them likely to commit wanton cruelty or to shed human blood without a strong motive, vet we would be unwilling to trust to the humanity of a people whose cupidity is easily excited, and who are accustomed to no restraint save their own free When murder is committed, as it sometimes is, it is in retaliation for injury, real or fancied; and then the victim is stolen upon while asleep and overpowered by numbers, or he receives his death wound unawares from some one

In point of intelligence, some exhibit considerable capacity, and in general they are observant and shrewd. As a people, they are very communicative, those of most consideration being generally most silent; and wisdom is commonly imputed to those who talk least. They possess great curiosity, and are chiefly attracted by whatever might be useful to themselves. In this way a gun would be a study they seemed never to tire of, particularly the lock; and the blacksmith when working at the forge was, perhaps, as great an attraction as there was on board the ship. They soon began to appreciate prints and drawings, and latterly often borrowed books of plates to amuse them at home, always taking great care of them, and returning them in good order. When shown the construction of a pair of bellows, a few appeared to perceive and admire the mechanism at once, whilst to many it remained quite a mystery to the end. They were totally unable to comprehend how the sounds were produced from a

flute, and it was highly amusing to see one of the most intelligent among them, Mr. John Simpson, who fancied there was some trick practised, examine the fingers and lips of the musician to find out the deceit. Every article that fell under their notice became the subject of inquiry as to what were its uses, the material it was made from, how it was manufactured, and if it pleased them much, the name of the maker. At first they exhibited some caution in receiving information, and went slyly from one to another asking the same questions; but latterly they ceased to do so. A perfect stranger, especially if young, and allowed to roam at large about the ship, would in a short time be able to name almost every one on board, but in a way hardly recognisable. One boy at the end of six months could count on his fingers as far as ten, mastering the letter f in four and five tolerably, but still with great effort; and learned a few other words. A number of others tried at first to follow his example, without success; and it was remarked that "pease soup" was the only English word generally known and distinctly pronounced. The majority have a strong sense of the ludicrous, and readily nounced. observe personal peculiarities, which they will afterwards describe with great Some of them are tolerable mimics, and their efforts are sure to meet with applause, especially when the subject is a stranger; but among themselves they are very discrect in the exercise of this faculty. A few of the men showed some quickness in interpreting the drift of our inquiries respecting their superstitions and usages; but for the insight we gained of these we were usually indebted to the women, especially the younger ones, who, besides being more communicative, displayed more readiness in this respect, for the first information, which, being afterwards confirmed by the older men, served as a clue to guide further inquiry.

A man seems to have unlimited authority in his own hut, but as, with few exceptions, his rule is mild, the domestic and social position of the women is one of comfort and enjoyment. As there is no affected dignity or importance in the men, they do not make mere slaves and drudges of the women; on the contrary, they endure their full share of fatigue and hardship in the coldest season of the year, only calling in the assistance of the women if too wearied themselves to bring in the fruits of their own industry and patience; and at other seasons the women appear to think it a privation not to share the labours A woman's ordinary occupations are sewing, the preparation of of the men. skins for making and mending, cooking, and the general care of the supplies of provisions. Occasionally in the winter she is sent out on the ice for a scal which her husband has taken, to which she is guided by his foot-marks; and in spring and summer she takes her place in the boat, if required. Seniority gives precedence when there are several women in one hut, and the sway of the clder in the direction of everything connected with her duties seems never disputed. In the superintendence of household affairs the active mother of the master of a hut or of his wife must be a great acquisition to his family, from her experience and from the care and interest she displays in their management; and, as her natural desire is to see her children happy around her, she exerts herself to promote their well-being and harmony.

It is said by themselves that the women are very continent before marriage, as well as faithful afterwards to their husbands; and this seems to a certain extent In their conduct towards strangers, the elder women frequently exhibit a shameless want of modesty, and the men an equally shameless indifference, except for the reward of their partner's frailty. In the neighbourhood of Port Clarence this is less the case than farther north, whilst on the Island of

St. Lawrence it is, perhaps, more so than on any part of the coast.

The state of wedlock is entered at a variable time, but seldom in extreme youth, unless as a convenience to the elders, who desire an addition to the household. The usual case is, that as soon as the young man desires a partner, and is able to support one, his mother selects a girl according to her judgment or fancy, and invites her to the hut, where she first takes the part of a "kir-gak" or servant, having all the cooking and other kitchen duties to perform during the day, and returns to her own home at night. If her conduct prove satisfactory, she is further invited to become a member of the family, and this being agreed to, the old people present her with a new suit of clothes. The intimacy between the young couple appears to spring up very gradually, and a great many changes take place before a permanent choice is made. Obedience seems to be the great virtue required, and is enforced by blows when necessary, until the

In the ordinary course of events life runs man's authority is established. smoothly enough, and is only checkered by a few lover's quarrels or fits of Mr. John Simpson, sulkiness; but it occasionally happens that the husband finds his regard unrequited, and he either trusts to time to overcome her indifference, keeping a strict watch over her conduct, or he treats her with severity. The consequence of this is, her return to her friends, whither he may follow and drag her back to his hut. Repeated occurrences of this kind may take place and end in permanent harmony; but if his treatment has been cruel, which it seldom is to their view, and her relatives not interested in enforcing the union, she is taken back and protected from his further violence. We have been assured it sometimes happens that several men entertain a passion for the same woman, the result of which is a fight with bows and arrows, ending in the death of some of the aspirants, and she falls to the lot of the victor. A man of mature years chooses a wife for himself, and fetches her home, frequently, to all appearance, much against her will; but she manages in a wonderfully short time to get reconciled to her lot. A union once apparently settled between parties grown up is rarely dissolved, though we have seen a woman and her child residing with her relatives, having been deserted by her husband, for what reason could not be ascertained. The woman's property, consisting of her beads and other ornaments, her needle-case, knife, &c., are considered her own; and if a separation takes place, the clothes and presents are returned, and she merely takes away with her whatever she has brought. Unless she has proved an untameable shrew she need not be apprehensive of remaining long single, as the proportion of males to females in the population is more than eight to seven, besides which several of the leading men have each two wives.

Bigamy is evidently looked upon as a sign of wealth, and is in many instances analogous to the adoption of children. Thus, if a man is a trader and well off, he may require the assistance of another woman to work up his peltry into coats for the next market; or his wife may be nursing, and cannot well perform all the duties that usually devolve upon the mistress of a large establishment. Under such circumstances he may take home as an additional helpmate some elderly widow, and both parties will be benefited by the arrangement. This is, however, not always the motive, and no little jealousy is sometimes excited by the introduction of a younger and better-looking woman to the establishment. The practice is, after all, not very common, as only four men out of a population of near 290 at Point Barrow had each two wives. There were four also at Cape Smyth, where the population is smaller, and several at Point Hope. At the latter place one was particularly mentioned as having no less than five wives, and although it is the only instance of polygamy we heard of, it serves to show that custom has put no limit to the number of wives a

native of this country may have.

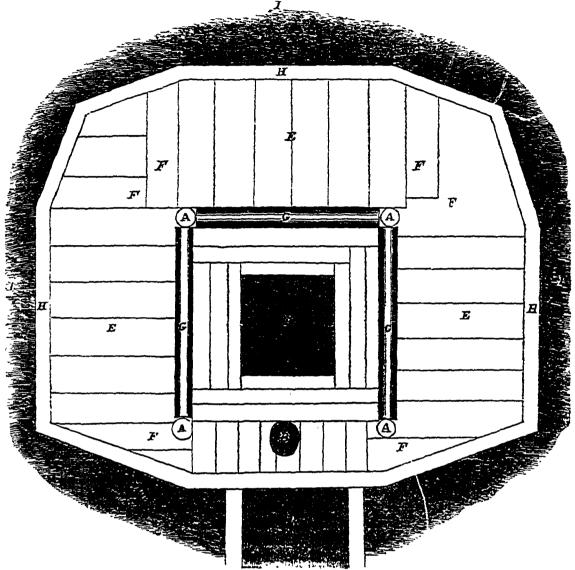
The age at which the women are married is probably in general fifteen to sixteen. They do not commonly bear children before twenty; and there is usually an interval of four years or more between the births. They relate, apparently with little hope of being believed, that some years ago a woman at Cape Smyth had two children at one birth. For one woman to have borne seven children is a rare case, and for five to live to maturity still more rare. any one in the ship were stated to be the ninth or tenth child of one family it excited their astonishment, and if to this it were added that seven or eight of them were still alive, they became incredulous. A couple is seldom met with more than three of a family, though inquiry may elicit the information that one or several "sleep on the earth." From this and the great care and indulgence with which those of tender years are treated, it may be inferred that the greatest mortality takes place under the fifth year, but it does not appear that there is any particular form of disease to which they are, before this age, peculiarly liable; the condition of the mother, however, according as the season is one of abundance or scarcity, has by their own account a material influence on the health of the offspring. During first pregnancy great solicitude has been observed on the part of the husband for his wife, although there is no reason to believe childbirth anything but easy. In the particular instance alluded to, from the delicate appearance of the woman it was fancied that every precaution was taken to guard against premature labour, three cases of which came under notice in the last winter.

Narrative of Mr. John Simpson, Surgeon.

į

Previous to proceeding further with the usages and occupations of these people, it will be well to give some idea of their habitations.

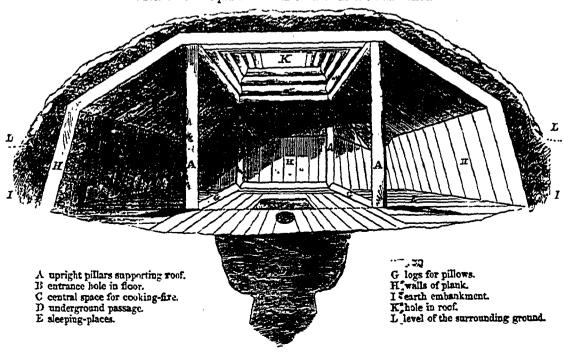
Ground Plan of E-quimanx Hut at Hotham Inlet.



- A upright pillars supporting roof. B entrance hole in the floor. C central space for cooking-fire. It underground passage. E family sleeping-places.

- stone lamps.
 logs to rest the head on during sleep.
 walls of thick boards.
- earth embankment.

Interior of Esquimaux Winter Hut at Hotham Inlet.



The winter huts at Point Barrow are not placed with any regard to order or regularity, but form a scattered and confused group of grassy mounds, each of Mr. John Simpson, which generally covers two separate dwellings, with separate entrances; some, however, are single, and a few arc threefold. Behind each are placed a number of tall posts of driftwood, with others fastened across them, to form a stage on which are kept small boats or kaiaks, skins, food, &c., above the height to which the snow may be expected to bank up in the winter, and beyond the These posts show out very plainly against the horizon in the winter, when everything beneath is covered with snow, and in all seasons may be seen at a considerable distance, long before the huts themselves become The entrance to each hut is from the south by a square opening at one end of the roof of a passage twenty-five feet long, and has a slab of ice or other substance of convenient shape to close it at pleasure. The passage, which is at first six feet high, descends gradually until about five feet below the surface of the ground, becoming low and narrow before it terminates beneath the floor of the hut. Near its middle on one side branches off a recess, ten to twelve feet long, with a conical roof open at the top, forming an apartment which serves as a cook-house, and on the other is commonly enough a similar place, used as a store or clothes' room. The "iglu" or dwelling-place is entered by a round aperture in the floor on the side next the passage, and is a single chamber of a square form, varying in size from twelve to fourteen feet from north to south, by eight to ten from east to west. The roof has a double slope of unequal extent, that on the south side being the larger, with a square opening or window, covered with a transparent membrane stretched into a domeshape by two pieces of whalebone arched from corner to corner, and is generally a little more than five feet high under the ridge. The smaller part of the roof has between it and the floor a bench, on which a part of the family sleep at night, and sit or lounge during the day. The walls are of stout planks, placed perpendicularly, close at the seams and carefully smoothed on the inside; the floor and sleeping-bench are the same, whilst overhead are small rounded beams, also smoothed and scraped, sustaining the weight of the earth heaped on top. As the bench and the sleeping-place beneath do not in many instances exceed four feet from the wall to the cross beam at the edge, which serves as a pillow, the occupants cannot be supposed to lie at full length, but this limited extent of the bed-place gives greater space in the other part of the hut, which is thus left nearly square, and is generally occupied by the women sewing or performing other household duties. The entrance and bed-place are at opposite ends, and on either hand is an oil-burner or fire-place, having a slender rack of wood suspended over it, on which articles of clothing are placed to dry, also a block of snow to melt and drip into a large wooden vessel. Beneath the last again are other vessels for different purposes, some of them frequently containing skins to undergo preparation for being dressed. These vessels are each made of a thin board of the breadth required, bent into the form of a hoop, and the ends sewed together neatly with strips of whalebone, the bottom being retained in its place by a score like the end of an ordinary cask. The oil-burner is the most curious, if not the most important piece of furniture in the establishment. It is purchased ready made from the eastern Esquimaux, who procure it from a more distant people. It is a flat stone of a peculiar shape, three to four and a half feet long, and four inches thick, pointed at the ends by the union of the two unequally convex sides, somewhat like the gibbous moon. The upper surface is hollowed to the depth of three-quarters of an inch to contain the oil, leaving merely a thin lip all round, and several narrow ridges dividing the hollow part both lengthwise and transversely. It is placed on two horizontal pieces of wood fixed in the side of the hut, about a foot from the floor, with the most convex side towards the wall, the other being that where a broad flame of any extent required is sustained from whale or seal oil by means of dry moss for wicks. When the length of one side of a lamp of this description is considered, it will readily be conceived that not only a good light but also a great deal of heat may be produced, so that the temperature of a hut is seldom below 70° of Fahrenheit, though we have hardly ever seen a flame of more than a foot in extent; and, as great care is taken to keep it trimmed, no offensive degree of smoke arises, though the olfactories are saluted on first entering by a combination of scents anything but agreeable. Ventilation is not altogether neglected, as there is near the middle of the roof a hole in which a funnel of stiff hide is

Narrative of Mr. John Simpson, Surgeon. inserted, to carry off the vitiated air from the interior of the hut. When the place is much crowded or the temperature too high, a corner of the membrane can be raised, but we have seen it more speedily effected by the master of a house at Nu-wuk, in this impatience to contribute to our comfort, by making an incision with his knife through the middle of it—a proceeding which did not seem to be entirely approved of by his wife, to whose lot it would doubtless fall to repair it.

Such are the usual habitations on the coast of the Arctic Sea, but there are also others of a greater extent and different form, one of which, near the entrance of Hotham Inlet, Kotzebue Sound, is worth mentioning, more particularly as it bears some resemblance to one described by Sir John Richardson, on the east side of the Mackenzie River. The outside did not differ in appearance from the others, except in size, as indeed they were all pretty well covered with snow, but the interior was in shape something like three sides of a cross, twenty feet by sixteen, with a roof sloping down on all sides like that of a verandah, from a square framework in the centre, supported by four straight pillars, one at each corner, seven feet high and eight feet apart. The quadrangular space in the centre was covered with loose boards, which were removed when the fire was required for cooking, was bounded by logs stretching between the bases of the pillars and rounded on the upper surface to rest the head upon during sleep, and had above it the usual square aperture answering alternately the purpose of a chimney and a window. Three sides of the house formed as many recesses, five and a half feet from the logs stretching between the pillars to the walls, and were occupied at the time of our visit by six families, each family having their own lamp in the intervals between the recesses. The fourth side was only two feet deep, and left space for little more than the entrance hole in the floor and a few nousehold utensils. The walls were only three feet high and inclined slightly inwards the better to support the sloping roof, which, like them and the flooring of the recesses, was made of boards nearly two feet broad, quite smooth and neatly joined. The whole building was remarkable for the regularity of the form of the interior, and for the mechanical skill displayed in the workmanship. Huts of this description may be looked upon as a combination of coveral, each recess representing a separate establishment; united in this form for mutual convenience, and are used where driftwood is abundant, the large cooking fire in the middle of the building imparting its warmth to all around. But the rushing down of cold air, and the smoke not always ascending, proved sources of greater discomfort to us whenever we visited them than the close atmosphere of those in which oil only is burned.

A modification of the last form, built of undressed timber, and sometimes of very small dimensions, with two recesses opposite each other, and raised about a foot above the middle space, is very common on the shores of Kotzebue Sound, but on the rivers, where trees grow, structures of a less permanent kind Then the smaller trees are felled, cut to the length required, and split; then laid inclining inwards in a pyramidal form, towards a rude square frame in the centre, supported by two or more upright posts. Upon these the smaller branches of the felled trees are placed, and the whole, except the aperture at the top and a small opening on one side, is covered with earth or The entrance is formed of a low porch, having a black bear-skin hanging in front, leading to a hole close to the ground, through which an unpractised person can hardly creep, further protected from the breeze by a flap of deer-skin on the inside. In the hilly districts, near the source of the Spafareif River, this sort of snow-covered hut was in use, and the inland tribes on the Nu-na-tak, are described as living in dwellings of a similar kind, constructed of small wood, probably built afresh every year, and not always in the same locality. A stranger approaching a village of this description, if the numerous footmarks happened to be obliterated by a recent drift or fall of snow, might readily pass by unconscious of its existence, unless he happened to catch a glimpse of the black bear-skin doors, which are all turned in the one direction.

Snow or ice huts are seldom used except for short intervals, and they are then made very small, consisting of two chambers, the outer one of which serves as a cook-house, and is entered from above by an opening closed at pleasure by a slab of snow. The communication between this and the inner one is by a passage close to the floor, no larger than necessary for one person to creep through. The roof of the inner apartment is about five feet high, with

a window facing the south, having beneath it a small lamp and rack for drying clothes; and on one side the snow is raised two feet from the ground, and Mr. John Simpson, covered with boards, on which the skins are laid to form the bed.

Narrative of Surgeon.

In fixed settlements, like those of Point Barrow or Cape Smyth, there are other buildings which seem public, though nominally the property of some of the more wealthy men. In the former of these places there are two still in existence, and in the latter, three. The largest is at Nu'-wuk, and is eighteen feet by fourteen, built of planks stuck upright in the ground, and the crevices filled up with moss. The roof is similar to that of the other huts, only higher, and there is no sleeping bench within, but a low seat all round the four walls. It has the usual subterranean passage for entrance, but the window in the roof is often used as a door. Unlike the other huts, they are placed on the highest ground, and are readily distinguished by not being built around, or covered with earth. They are altogether constructed with little care, and evidently for only occasional use. A house of this description is called a Kar-ri-gi, and used by the men to assemble in for the purpose of dancing, in which the women join, for working, conversing and idling, whilst the boys are unconsciously learning the customs and imbibing the sentiments of their elders.

In summer they live in conical shaped tents of deer or scal-skins, according as they are inland or coast people. Four or five poles, from twelve to thirteen feet long, slung together by a stout thong passing through holes in their tops, are spread out to the proper size, and within them, at a mark on each, about six feet from the ground, a large hoop is fastened. Smaller poles are then placed between the others in a circle on the ground, and leaning against the hoop to complete the frame of the tent. The skins are in two parts, each having a long corner sewed into a sort of pocket to fit the top of the long poles, over which one is placed above the other from opposite sides, so as to surround the whole framework, and allow the edges of one set of skins to overlap those of the other, and be secured by a few thongs. A large flap is sometimes cut in one side to form a window, fitted with a transparent membrane, over which the flap of skin may be replaced as a blind during sleeping time. A tent of this kind is called a "tu'-pak," and makes a very comfortable summer abode, one side of which can be kept open to any extent, according to the weather; it is easily transported, and may be set up or taken down in an incredibly short time.

Commencing with the first new moon after the freezing over of Elson Bay, which took place on the 24th of September, 1852, and on the 16th of September, 1853, the Point Barrow people divide the year into four seasons, which they call O'-ki-ak, including October, November, and December; O'-ki-ok, January, February, and March; O-pen-rak'-sak, April, May, and part of June; and O-pen-rak', the remaining part of June, together with July, August, and The successive moons, to the number of twelve, are also named by them, evidently in reference to their own occupations, to the phenomena observable in the season itself, or in animals, such as their migrations, &c., though we have been able to make out the precise meaning of only a few of These vary a little in different localities, but the setting in of the winter being taken as the beginning of the year in all parts of the country, and the summer moons being but little noticed, no confusion seems to result. Taking them as they occurred in the last season, 1853-4, each tad'-kak or moon was given us as follows:-

I. 1853, Oct. 2, Shud'-le-wing, sewing.

Nov. 1, Shud'-le-wing ai-pa, sewing. II.

Nov. 30, Kai-wig'-win, rejoicing. III. "

Dec. 30, Au-lak'-to-win, departing (to hunt the reindeer). V. 1854, Jan. 28, Ir'-ra shu'-ga-run sha-ke-nat'-si-a, great cold (and) new sun.

Feb. 27, E-sek-si-la' wing. VI. 27

Mar. 28, Kat-tet-a'-wak, returning for whale, (from VII. hunting ground).

April 27, Ka-wait-piv'-i-en, birds arrive. VIII. May 26, Ka-wai-a-niv'-i-en, birds hatched. IX.

June 25, Ka-wai'-lan pa-yan-ra'-wi-en (young) birds fledged. X.

July 25, A-mi-rak'-si-win. Aug. 23, It-ko-wak'-to-win. XI. XII.

As the new moon of September falls on the 21st of the month, it will require Mr. John Simpson, an early setting-in of the winter to make that the first moon of the next year.

For denoting time they also have expressions equivalent to yesterday, to-day, to-morrow, merning, afternoon, evening, &c., but these are not by any means precise; and in speaking of events a year or more past, they use two terms, ai-pa'-ne, which seems properly to mean two years ago, (ai'-pa, two,) but may be as readily applied to twenty; and al-ra'-ne, in the olden time, which is exceedingly They have frequently declared that they keep no account of the years as they roll, and "never number them, as they do not write like us," so that it is next to impossible to get anything like exact dates from them. In describing the direction of any distant place they are equally vague, using the term a-wa'-ne, westward, or along the coast toward Icy Cape or Point Hope; ka-wa'-nc, eastward, or towards the Colville or Makenzie rivers; pa-nc, south, or landward; and u-na'-ne, north or scaward.

The seasons, as mentioned above, seem to guide them almost instinctively in their different occupations, and it will not perhaps be amiss to enumerate the

principal ones which employ their time throughout the year.

In the month of September they have almost all assembled at the winter huts, amongst which they pitch their seal-skin tents, living in them in preference to the yet damp underground ig-lu's, and are constantly on the look-out for whales, killing also a few walrus, bears and scals, until the winter has fairly set in and the sca become shut up with ice, which generally takes place about the middle of October. During this time most of the women remain in comparative idleness at home, "as it is not good for them to sew while the men are out in the boats;" but so soon as these are laid up for the winter, the sewing, together with cleaning the skins, commences, and is most industriously carried on for two months following. The men are now also engaged in setting nets under the ice for seals, in catching small fish with hook and line, through holes in the ice, or in preparing implements used at other seasons. As mid-winter approaches, the new dresses are completed, and about ten days at this season are spent in enjoyments, chiefly dancing in the kar-ri-gi, every one appearing in his or her best attire. This time of the year being one in which hunting or fishing cannot well be attended to, and no indoor work remaining to be performed, is perhaps sufficient reason why it should be chosen for festivities in the high latitude of Point Barrow, when the sun is not visible for about seventy days; but it may not equally explain the prevalence of the same custom about the same period in Kotzebue Sound, lat. 66, when the rein-deer might be succesfully pursued throughout the winter, the people then collecting from many miles, around, to hold a festival in the neighbourhood of Cape Kruzenstern. amusements being concluded, a few set out early in January, but it is later when the larger parties take their departure for the land in search of deer, scattering themselves over the flat ground at a variable distance of three to eight or ten days' journey from the village, and hollowing out dwellings in the deep snow-drift under the banks of the rivers, through the ice of which they make holes for catching fish by nets and for obtaining a supply of water. occupies the majority of the people until April, the few who remain at home receiving supplies from time to time, besides spearing a few seals by watching for them as they come to breathe through the cracks in the ice; or, if it is not in a favourable state for this near the shore, they make snow houses to live in among the grounded masses in the offing. Having brought home the spoils of the chase, in the end of April they commence preparing their boats for launching and the implements used in capturing the whale, which gives employment for the men. The women are now also busily engaged in making water-tight seal-skin boots and other articles of dress appropriate for summer wear. Towards the end of May, birds, chiefly eider, and king ducks, engage much attention from the whole population as they pass over the village northward, in rapidly succeeding flights of one to two hundred birds, alternately male and female. The whales having disappeared and the birds passed, a short interval is allowed to prepare dresses for another festival, which takes place in the end of June, and occupies six or eight days, when the dancing is performed in the open air. Early in July more than one-third of the community take their departure in a body to the eastward, to make the long journey to the Colville River and to Barter Point, many of the others following in small parties to scatter themselves over the land in search of deer, and over the lakes and rivers

for birds and fish. About one-fourth of the population remains at the village, catching abundance of small seals, but chiefly looking out for those of a larger Mr. John Simpson, size, and walrus, until the whales re-appear in the end of August, soon after which, most of the travellers return from their wanderings to commence another year. At midsummer, when the sun has been some time above the horizon, the snow becomes soft and the rivers begin to flow, so that travelling or the pursuit of game is too fatiguing to be successfully carried on; this season, therefore, like midwinter, becomes necessarily one of comparative idleness, or is only spent in

Such is a brief sketch of the ordinary annual routine of the occupations of the Esquimaux of Point Barrow, but it is to be remarked that unusual success or the reverse in hunting or fishing, more especially as regards the whale, must always modify it in a great degree. Thus, in 1852, no less than seventeen whales were said to have been taken, sufficient to afford the poorest and most improvident abundance of food and fuel for the winter, and in the succeeding spring, out of their superabundance of deer, a very considerable number was brought to the ship for barter; whilst in 1853 only seven whales, and those mostly small ones, were killed, giving rise to such want of the necessaries of life in the last winter that many families were obliged to use the decayed flesh and blubber of a dead whale which had been stranded on Cooper's Island, about twenty-five miles distant, more than two years before, and had remained up to this time neglected. But even this resource failed them, and many, as has been before mentioned, perished of famine. In the former year, at midwinter feasting and dancing were constant for nearly a fortnight, and during October, November and December, the number of seals offered for sale at the "Plover" was very great; but in the latter they had none of these amusements, at least in public, as they had not oil enough to spare for warming and lighting up the dance huts, and up to July only a few scraps of seal were brought to the ship. The want of oil also prevented some of the most wealthy men from going to hunt the deer in the winter, and consequently none but a few pounds of venison were brought to the ship for barter, the supply being hardly adequate to their own wants.

From some of the more intelligent men, it appears that they consider the last season one of uncommon privation, and that of 1852-3 was one of unusual abundance. Tracing back the years on the fingers, with some patience, it could be made out that in 1851-2 whales abounded, in 1850-1 the narwhal supplied the place of whale, giving them plenty of food and skins for covering their 1848-9 was one of scarcity, as was also 1843-4. This, so far as it may be depended on, makes three successive fifth years to be seasons of unusual In 1837, Mr. T. Simpson remarked the number of fresh graves on Point Barrow, but no satisfactory account of the season preceding that could be obtained, and it was too remote to be recalled with anything approaching certainty by even those who remembered that gentleman's visit.

The summer journeys to the eastward are, in regard to the expedition of more interest than any other part of their proceedings, as during them they have already had intercourse with the "Enterprize' and "Investigator," of which they have informed us, as will be seen by the map; and it is in their future journeys in the same direction we may hope for their being able to obtain further intelligence of those ships or their crews.

Having cleared out most of the furniture from the ig'-lu, and filled up the window with pieces of timber and other lumber placed on their ends, so as also to obstruct the entrance hole in the floor, the um'-i-ak or large boat is put upon a sledge, u'-ni-ek, when it is secured by a few cords or thongs, and in it are stowed the summer tent with all its furniture, the baggage of the whole family, the children and old people, together with the kai-ak's or canoes, and all their fittings belonging to the men and boys of the party, making a very considerable weight to drag. On a low sledge, ka-mó-tik, of a stouter structure, are generally carried their seal skins, filled with oil for barter. The party consists on the average of six persons, four of whom are generally all who can drag, and are distributed, three to the large sledge and one to the ka-mó-tik. If they possess dogs, these are distributed also to assist where most required, and there appears to be as much care taken as possible to adapt the load to the strength of each individual. The ice at this season is much decayed and uneven from the formation of pools on its surface, and the labour of dragging a heavy load on a

6 C.2

Narrative of

Narrative of Mr. John Simpson, Surgeon.

sledge is very great; but, fortunately for them, it seldom lasts more than four or five days, during which they appear to travel at the rate of ten miles a day. Fourteen parties, with as many boats (the aggregate number of souls being seventy-four), passed the ship in this way on the 3d of July last, which is four days earlier than in the preceding summer. On the fourth day they arrive at Dease Inlet, which, from the rivers flowing into it, is then a sheet of water, and the mode of transport is reversed, the sledge being now carried in the ú-mi-ak, and the small boats towed. In favourable seasons the journey may be continued by paddling or tracking the boat along the shore, between which and the ice there is generally a narrow lane of water, until they arrive at Smith's Bay. Here the laborious part of their journey is sure to end; the sledges are left behind, and to make room in the large boat for the oil skins, the men get into their kai-úks. They enter a river which conducts them to a lake, or rather series of lakes, and descend another stream which joins the sea in Harrison's Bay, within a day's journey and a half of the Colville. Whilst passing these streams and lakes they are enabled to supply themselves abundantly with fish of large size by nets; a few birds are also taken, and occasionally a deer. About the eleventh day they encamp on a small island, within half a day's journey of the bartering place, and the different parties probably wait for each other there to enter the river in company.

The Colville River is described as having four mouths, the western of which is very shallow, but the second is a good deep channel, and is therefore followed until they get into the undivided stream, on the left or west bank of which they see the tents of their friends, the Nu-na-tang'-meun. Six, eight, or ten days, for precise numbers could not be obtained are spent in bartering, dancing and revelry, on a flat piece of ground, on which the tents of the two parties are ranged opposite each other between two slight eminences, about a bow-shot apart. The scene is looked forward to by every one with pleasant anticipations, and is spoken of as one of such great excitement that they hardly

sleep during the time it lasts.

About the 26th of July this friendly meeting is dissolved, the Nu-na-tang'meun ascending the Colville homewards, and the others descending its eastern mouth to pursue their journey to O-lik'-to, Point Berens. In consequence of their occupying a great deal of time in hunting to provide supplies for the remainder of the journey, they spend four or five days in this short distance, which does not exceed twenty miles. Proceeding from Point Berens they travel four sleeps, as marked in red ink on the chart, to a place called Ting-owai'-ak (Boulder Island of Franklin), where the tents are pitched and the women and children left. Three boats are then selected, and additional benches placed in each for the accommodation of its crew, now increased to fifteen including one or two women. The fifth sleep is within a short distance of Barter Point, from which they start prepared for a hostile or a friendly meeting as the case may be, but it is uniformly the latter, at least of late years. conduct of the Point Barrow people in their intercourse with those of the Mackenzie, or rather Demarcation Point, seems to be very wary, as if they constantly kept in mind that they were the weaker party, and in the country of strangers. They describe themselves as taking up a position opposite the place of barter on a small island to which they can retreat on any alarm, and cautiously advance from it making signs of friendship. They say that great distrust was formerly manifested on both sides by the way in which goods were snatched and concealed when a bargain was made; but in later years more women go, and they have dancing and amusements, though they never remain They state that on leaving Barter Point the wind long enough to sleep there. is always easterly, and making sail on their boats, they can go to sleep. the first day they pick up the women and children with their tents, and return to Point Berens on the second. They now cross Harrison's Bay in a direct line before the breeze to Cape Halkett about the 10th of August, some taking the route through the rivers by which they had gone eastward and others proceeding along the sea coast. Should the previous whaling season have been successful, they spend the time until September in fishing and catching deer; but should the opposite have been the case, they make no delay beyond what is necessary for procuring supples to bring them back to Nu-wúk, in order to make up in the autumn for the deficiency of the summer.

The traffic, which is the main object of this yearly journey, has been already

alluded to, but some more details of it may not prove uninteresting. At the Colville, the Nu-na-tang'-meun offer the goods procured at Se-su'-a-ling on Kot- Mr. John Simpson, zebue Sound from the Asiatics, Kokh-lit' en'-yu-in, in the previous summer, consisting of iron and copper kettles, women's knives (o-lu'), double-edged knives (pan'-na), tobacco, beads, and tin for making pipes; and from their own countrymen on the Ko'-wak River, stones for making labrets, and whetstones, or these ready made, arrow heads, and plumbago. Besides these, are enumerated deer and fawn skins, and coats made of them, the skin, teeth, and horns of the im'-na (argali?), black fox, marten, and ermine skins, and feathers for arrows and head dresses. In exchange for these, the Point Barrow people (Nu-wung-meun) give the goods procured to the eastward the year before, and their own sea produce, namely, whale or scal oil, whalebone, walrus tusks, stout thong made from walrus hide, seal-skins, &c., and proceed with their new stock to Point Barter. Here they offer it to the Kan'g-ma-li en'-yu-in, who may be called for distinction Western Mackenzie Esquimaux, and receive in return, wolverine, wolf, imna, and narwhal skins (Kil-lel'-lu-a), thong of deerskin, oil burners, English knives, small white beads, and latterly, guns and ammunition. In the course of the winter, occasional trade takes place in these with the people of Point Hope, but most of the knives, beads, oil burners, and wolverine skins, are taken to the Colville the following year, and, in the next after, make their appearance at Kotzebue Sound and on the coast of Asia.

From what we know positively of the trade thus far, we are inclined to believe there is a tolerably regular yearly communication between each Esquimaux tribe and their neighbours of the same race on either side. It seems highly probable the pan'-na, or double-edged knife, described by Sir W. E. Parry as in use among the tribe he met at Winter Island, may have been of Siberian origin, from being of the same form and identical in name with that brought by the Asiatics to Hotham Inlet, where they receive in return oil burners, or stone lamps, which we have often seen in their tents in 1848-9, of a shape corresponding exactly with the drawing in that gentleman's journal of his second voyage; they bear also a similar name, kod'-lan, and are said to be brought from a very distant eastern Supposing a knife of this kind made in Siberia, to be carried at the usual rate, we compute it would not arrive at Winter Island before the sixth year, and, having been exchanged the year before for a stone lamp, this might come into the hands of the Asiatics on the ninth. The knife would remain the first winter in the possession of the Reindeer Tchuktchi (or Tsau'-chu), the second with the inland Esquimaux, Nu-na-tang'-meun, the third at Demarcation Point with the Kang'-ma-li-meun, the fourth with the East Mackenzie, or the Cape Bathurst tribes, and on the fifth possibly fall into the hands of the people who make the lamps. The lamp, returning the same way, would remain the sixth winter at Cape Bathurst, the seventh at Demarcation Point, the eighth at Point Barrow, the ninth in the interior, and be received by the Asiatics on the following summer.

For a very large portion of our information, we have been indebted to a man called Erk-sin'-ra, who has sustained a most excellent character throughout the whole time the "Plover" remained at Point Barrow. He drew the coast line eastward as far as he knew it, giving the names of many places, some of which he described so minutely as to be undeniably identified with those mentioned in Sir J. Franklin's journal, and laid down in his chart. Erk-sin'-ra's coast line has been drawn in red, parallel to that copied from the Admiralty chart, and a dotted line marks each place where the two were made out clearly to correspond. What seemed to us most singular was, that whilst his description of the coast agreed so minutely in many particulars with the narrative and chart of Messrs. Dease and Simpson, he denied the existence of the Pelly Mountains, and maintained most positively that there are no hills on the west side of the Colville visible from the sea; and at length said, "We never saw them, but perhaps you might with your long spy-glasses." He was the head man of the first party Commander Pullen met at Point Berens on the 11th of August 1849, and gave O'-lik-to as the name of the place where the post was erected. By a letter dated H.M.S. "Investigator," 8th of August 1850, received from a native of Point Barrow, to whom it had been given at Point Drew, that ship must have passed Point Berens on the 9th or 10th of August, when she also was seen by Erk-sin'-ra. As he was on both these occasions on his return from that bartering place, the 6 C 3

Narrative of Mr. John Sumpson, Surgeon.

first week in August may be confidently assumed as the usual time of the two tribes meeting at Barter Point.

Among the few remarkable features of this dreary coast is a large stone, about four sleeps from Point Barrow, near Point Tangent, and gives the name of Black Rock Point to the projecting land off which it lies. It is mentioned by Mr. J. Simpson as the only stone of large size he met with on this part of his journey. The natives assert it is a "fire stone," and fell from the sky within the memory of people now living. No one saw it fall; but one woman, about sixty years of age, said she travelled that way yearly as a girl, when there was no stone there, and that in returning one summer, her people were much surprised to see it, and believed it had fallen from the sky. Should it prove a meteoric stone, the story of its age might be true enough; but at present it is doubtful. It is said to enlarge and present a full rounded appearance at times, when deer are plentiful in the neighbourhood, as it feeds upon them, killing and devouring a great many at a time. No doubt those animals are instinctively guided in their migrations by particular states of the atmosphere; and as the tides are much influenced by the winds, it is not impossible that the, should most abound in that locality when the tide is low, giving an apparent increase to the size of the stone.

We were anxious to get the history of the "Old Huts," marked by Sir J. Franklin in longitude 146° 20' W., but could ascertain distinctly no more than that they were the remains of an ancient Kang'-ma-li settlement. In connexion with this, our informants gave an account of the modern origin of the trade at Barter Point, agreeing with that given by Sir J. Franklin, to the effect that it was established within the memory of people recently dead, whilst their intercourse with the inland people by the Colville is of ancient date. But from their having traditions of the Eastern people relating to a remote period, we think it probable that it was only renewed in recent times, having been previously kept up by a tribe inhabiting the "Old Huts," whose parties visited the Colville on the west, and met the Mackenzie people on the east of their own country. From the well-known hostility of the Red Indians to the Esquimaux, it may be conjectured that the settlement was destroyed by them and the inhabitants put to death; and that after some time had elapsed, the people of Point Barrow would be induced to extend their journeys eastward further in search of those whose goods they had been accustomed to receive, and at length meeting with other people, none of whom they had ever before seen, the establishment of a regular trade, as at present existing at Barter Point, would be the result.

Point Hope is generally visited by parties in the winter, who perform the journey in fifteen to twenty days, returning to Nu-wúk at the end of two moons. From that Cape, therefore, to a little beyond Barter Point, a distance of about 600 miles, is the extent of coast with which the Point Barrow people are actually acquainted, and their personal knowledge of the interior may be said to extend to fifty miles. But besides this they also know, by report, the names of more distant countries and their inhabitants; thus the people they trade with at Barter Point are called Ka'ng-ma-li en'-gu in, whose winter huts are probably at Demarcation Point; among them they have occasionally seen a few Ko-pan'gmeun, Great River (Mackenzie) people, whom they distinguish by having a tattooed band across the face. Beyond the Mackenzie is a country called Kit-te-ga'-ru, and further still, but very distant, one inhabited by the people who make the stone lamps before spoken of. So far they speak with confidence, and then relate the story of a singular race of men living somewhere in that direction, who have two faces, one in front and the other at the back of the In each face is one large eye in the centre of the forehead, and a large mouth armed with formidable teeth. Their dogs, which are their constant companions, are similarly provided, with a single eye in each. This fable seems to refer to the tribe of Indians, who are said by their neighbours to see the arrows of their enemies behind them.

Of the Indians they know but little personally, having only seen a few on rare occasions; but they appear to know them well by report, both from the Ka'ng-ma-li-meun and Nu-na-tan'g-meun. Under the general term It'-ka-lyi, they describe them as a dangerous people, well-armed with guns, who reside in the mountainous districts far away to the south and east of the Colville. The inland Esquimaux also call them Ko'-yu-kan, and divide them into three sections

Narrative of Surgeon.

or tribes, two of which they know, and say they have different modes of dancing. One is called It'-ka-lyi, and inhabits the It'-ka-ling River, east of the Mr. John Simpson. Colville; the second, It-kal-ya'-ru-in, whose country is further south; and the third, whom they have never seen, but only heard of as the people who barter wolverine skins, knives, guns, and ammunition to the Esquimaux at Herschel Island, for Russian kettles, beads, &c., together with whalebone and other sea These three tribes, they further say, are all dressed alike, and are fierce and warlike, but not cannibals like other Indians they have heard of. They are, without doubt, the mountain Indians to whom Sir J. Franklin makes frequent allusion in his narrative of his journey westward from the Mackenzie River, a tribe who have had but little intercourse with the Hudson's Bay Company; and Mr. J. Simpson, travelling the same coast in 1837, also mentions them as but little known. As the name Ko'-yu-kan, by which they are known at Point Barrow, is the same as that given to the tribe in whose treacherous attack on the Russian post at Darabin, Lieutenant Barnard lost his life in 1851, and as some of their coats and other portions of dress offered for sale at the "Plover" in 1852, were of the same make and material as the suit in the possession of Mr. Edward Adams, of the "Enterprize," the companion of Lieutenant Barnard, there can be little doubt they are one and the same people. seems probable, they are also the same who destroyed the Hudson's Bay post in 1839, in latitude 58°, they occupy a great extent of country between the Colville and Mackenzie rivers, and range from near Sitka to the Arctic Sea. It is at all times desirable that great caution should be used in drawing inferences from mere sounds in an unwritten language which is but partially known, yet it seems worthy of remark, that the Esquimaux word, Kok, a river, if pre-fixed to the name Yu-kon, will bear a strong resemblance to the name Ko'-yukan, given by them to the Indians inhabiting the country through which the You-con flows. They also know by report the people of Cape Prince of Wales, Kin'g-a-meun, and the Kokh-lit' en'-yu-in, Asiatics, who come to Kotzebue

Some traditions they have besides which refer to a land named Ig'-lu, far away to the north or north-east of Point Barrow. The story is, that several men, who were carried away in the olden time by the ice breaking under the influence of a southerly wind, after many sleeps arrived at a hilly country inhabited by a people like themselves who spoke the same language. They were well received and had whales' flesh given them to cat. Some of these wanderers found their way back to Point Barrow, and told the tale of their After some time, during a spring when there was no movement in the sea ice, three men set out to visit this unknown country, taking provisions on their backs; and having performed their journey without mishap, brought home confirmation of the previous accounts. Nothing further could be learned concerning this northern expedition except that each man wore out three pairs of mocassin soles in the journey; and since then there has been no communication with the Ig'-lun Nu'-na, but they believe some others who have been carried

away on the ice may have reached it in safety.

We could never find any who remembered having seen Europeans before Mr. J. Simpson's visit in 1837, but had heard of them as Ka-blu'-nan from their eastern friends; more recently they heard a good deal of them from the inland tribes as Tan-ning or Tan'-gin. This probably refers to the Russians, who have regular bath days at their posts, and is derived from tan-nikh-lu-go, to wash or cleanse the person. They also apply other names to us, apparently of their own invention; one is E-makh-lin, sea men (this is the name of the largest of the Diomede Islands); another is Sha-ke-na-ta'-na-meun, people from beneath the sun (en'-gu-in a-ta'-ne Sha-ke'-nik); but the most common one is Nel-lu-an'gmeun, unknown people (nel-lu-a'-ga, I do not know.)

To themselves they apply the word En-yu-in, people, the plural of ē-nyu'k, a person of any nation, prefixing, when necessary, the name of their nu-na or

country, as, Nu-wu'ng-meun, that is, Nu-wu'k En'-yu-in, Noo-wook or Point Barrow people; Ing-ga-lan'-da-meun, Englishmen. Lately those met with in Grantley Harbour and Port Clarence have adopted the epithet Es-ki-mo'.

In addition to the notice of the phases of the moon, they possess sufficient knowledge of the stars to point out their position in the heavens at particular seasons, and we believe use them as guides sometimes in travelling. They look upon them Narrative of Mr. John Simpson, Surgeon.

as fiery bodies, as proved in their estimation by the shooting stars, which they look upon as portions thrown off by the fixed ones. They form them into groups, upon as portions thrown off by the fixed ones. They form them into groups, upon them names many of which they explain. The star Aldebaron, with the cluster of the Hyades, and other smaller ones around, are called Pa-chukh-lu-rin, "the sharing-out" of food, the chief star representing a polar bear just killed, and the others the hunters around, preparing to cut up their prize, and give each hunter his portion. The three stars in Orion's Belt are three men who were carried away on the ice to the southward in the dark winter. were for a long time covered with snow, but at length, perceiving an opening above them, they ascended farther and farther until they became fixed among the stars. Another group is called the "house building," and represents a few people engaged in constructing an ig-lu, or winter hut. But perhaps their most complete myth refers to the sun and moon, who, they say, are sister and brother. Given as we received it, it runs as follows: "A long time ago, in a country far away to the eastward, called Pin'g-ō, the people held a winter festival, when one of the women, tired of dancing, left the company and retired to rest in her own hut. Before she had gone to sleep, she perceived some one enter, who blew out the light, and lay down beside her. Being desirous to know who her stealthy visitor was, she smeared her hands with soot from the lamp within her reach, and secretly blackened his body, that she might know him again among the dancers. After he had gone, she returned to the dance-house, and peeping in, saw to her horror that the man whose person she had marked was her own brother. She retired in great grief to the open air, but soon returning to the dance-house, she went into the middle of the assembly, and with a woman's knife (o-lú) cut off her left breast, which she gave her brother, saying, 'All this it is good that you should eat.'* They then went out, and both ascended slowly towards the heavens in a circular path, he with his dog going first and she following, and when nearly out of sight separated, the man by name Nellu-kat'-si-a Tád-kak, to become the moon, and his sister, Sigh-rá-a-na, to become the sun, still dripping with her own gore, as may be seen occasionally in cloudy weather, when she looks red and angry." The moon is considered cold and covered with snow, on the white surface of which may be traced at the full the figure of the man perpetually travelling with his dog, whilst the lady sun enjoys the warmth of an eternal summer."

In some of their pursuits, necessity compels the men of different establishments to combine their strength, as in taking the whale, and in such circumstances, some must take the lead. It would seem an easy step from this to the permanent ascendancy of individuals over the others, and some have accordingly considerable weight in the community; but there is nothing among them resembling acknowledged authority or chieftainship. A man who has a boat out in the whaling season, engages a crew for the time, but while in the boat he does not appear to have any control over them, and asks their opinion as to where they should direct their course, which, however, they generally leave him to determine, as well as to keep the principal look-out for whales. The chief men are called Ome'liks (wealthy), and have acquired their position by being more thrifty and intelligent, better traders, and usually better hunters, as well as physically stronger and more daring. At the winter and summer festivals, when the people draw together for enjoyments, proficiency in music, with, general knowledge of the customs and superstitions of their tribe, give to the most intelligent a further ascendancy over the multitude; and this sort of ascendancy once established, is retained without much effort. As they combine to form a boat's crew to pursue a common prey, so will they unite to repel a common enemy, but it is only when danger is common they will so unite; their habits of life leaving them perfectly free from the control of others, and making them dependent solely on their own individual exertions for a livelihood; they are bound together as a society only by ties of relationship and a few superstitious observances, and have no laws or rules excepting what custom has established in reference to the spoils of the chase. It cannot be doubted that their Ome'liks have considerable influence, more especially over their numerous relations and family connexions, and may use some art to maintain and extend

^{*} This is not given as a literal translation, but we believe it conveys the meaning. The Esquimaux words are "tu-man'g-ma mam-mang-mang-an'g-ma nigh'-e-ro."

Narrative of Surgeon.

it; yet O-mig'-a-loon, the most influential man at Nu-wu'k, the same who headed the party against Commander Pullen, at Point Berens, after informing us that Mr. John Simpson a lad of eighteen had deceived us, and got food by telling a false tale of distress, would not for some time repeat his statement in the presence of the youth.

Invisible spirits (sing. turn'-gak; plural, turn'-gain,) people the earth, the air, and the sea; and to them they apply similar notions of equality, attributing to none superior power, nor have they even a special name for any that we could learn. These turn'-gain are very numerous, some good, some bad; they are sometimes seen, and then ususually resemble the upper half of a man, but are likewise of every conceivable form. Their belief in ghosts seemed proved by the circumstance that two young girls who left the ship in the twilight of a short winter's day, turned back in breathless haste on seeing a sledge set up on end near the path to the village. They told the story of themselves next day, saying they were frightened, having mistaken the sledge, which was not there in the daytime when they had passed, for a turn'-gak. They are concerned in the production of all the evils of life, and whatever seems inexplicable is said to be caused by one of them. One causes a bad wind to blow, so that the ice becomes unsafe; another packs the ice so close on the surface of the sea that the whales are smothered; and a third strikes a man dead in the open air, without leaving any mark on his body; or a fourth draws him by the feet into the bowels of the earth. These are evil genii; and the good ones are little better, as they are very liable to get offended and turn their backs on suffering humanity, leaving it at the mercy of the worse disposed. Their dances and ceremonies are all intended to please, to cajole, or to frighten these spirits. most curious ceremony that came under observation was performed at the village in the course of the last winter, when food had become very scarce in consequence of the ice continuing very close from a long continuance of northwesterly winds. On the sea beach, close to one of the dance-houses, a small space was cleared, and a fire of wood made, round which the men formed a ring and chanted for some time, without dancing or the usual accompaniment of the tambourine. One of the old men then stepped towards the fire, and in a coaxing voice tried to persuade the evil genius, from whose baleful influence the people were suffering, to come under the fire to warm himself. When he was supposed to have arrived, a vessel of water, to which each man present had contributed, was thrown upon the fire by the old man, and immediately a number of arrows sped from the bows of the others into the earth where the fire had been, in the full belief that no turn'-gak would stop at a place where he received such bad treatment, but would depart to some other region, from which, on being detected, he would be driven away in a similar manner. To render the effect still greater, three guns were fired in different directions, to alarm the spirits of the air, and make them change the wind. For the same object they several times requested the ship's guns, eighteen-pounders, to he fired against the wind.

When our poor friend O-mis-yu-a'-a-run, commonly called the water-chief, from having accused us of stealing the water from the village, was carried away with two others on the ice to near Cape Lisburn, in the beginning of the winter, his wife had a thin thong of seal-skin stretched in four or five turns round the walls of the ig-lu, and anxiously watched it night and day until she heard of her husband's fate. They believe that so long as the person watched for is alive and moves about, his turn'-gak causes the cord to vibrate, and when at length it hangs slack and vibrates no longer, he is supposed to be dead. Having heard something of the hourly observations of the movements of a magnet suspended by a thread in the observatory, the old dame sent Erk-sin'-ra to see if its movements had any connexion with her husband's case.

Thunder is a rare occurrence at Point Barrow, but not altogether unknown to its inhabitants, and they say the sound of it is caused by a man spirit, who dwells with his family in a tent far away to the north. This Esquimaux representative of Jupiter Tonans is an ill-natured fellow who sleeps most of his time; and when he wakes up he calls to his children to go out and make thunder and lightning by shaking inflated seal-skins and waving torches, which they do with great glee until he goes to sleep again.

They do not entertain any clear idea of a future state of existence, nor can they apparently imagine that a person altogether dies. Although death is a subject they dislike to talk of, we have heard the sentiments of several upon this, and the nature of the soul. About the last they differ a good deal, but they

Narrative of Mr. John Simpson, Surgeon. all agree in looking upon death as the greatest of human evils, and would invariably "rather bear the ills they have, than fly to others that they know not of." The soul is a turn'-gak, they say, seated in the breast, or rather in the lungs, and seems closely allied to the breath; from it emanate all thoughts, which as they rise the tongue gives utterance to. Even as to its unity they hold different notions, for one person told us a man had four turn'-gain in his breast; and another, that wherever a man went there was in the ground beneath him his "familiar spirit," which moved as he moved, and was only severed from him in death. However this may be, in death the body sleeps and the spirit descends into the earth to associate with those which have gone before, and subsists on bad food, such as roots, stones, and mosquitoes.

In order not to offend the spirits of the departed, their bodies are wrapped in skins and laid on the earth beside others already there, with the head to the east at Point Barrow; but for this direction there is no general rule. As his clothes and other portions of property he habitually used, including the sledge on which he was carried, would bring ill-luck to any one else who took them, they are left with the body in a torn or broken state, and the family to which he belonged keep within the hut for five days, not daring to work lest the spirits should be offended; and instances can be readily adduced where they believe death to have happened to persons who infringed the custom of mourning five days. Diseases are also considered to be turn'-gaks, and so hurtful do they think the touch of a corpse, that it is unwholesome to smoke from the same pipe or drink out of the same cup with any one who was the wife, mother, or other near relative of a deceased person; this, they say, is because these relatives from tending the sick person become tainted by his breath, and another by using the same pipe or cup might acquire the disease.

John Simpson, Surgeon, R.N.

The SECRETARY OF THE ADMIRALTY to Commander Maguire.

Sir,

Having laid before my Lords Commissioners of the Admiralty the observations made by Mr. John Simpson, Surgeon of Her Majesty's Discovery Ship "Plover," under your command, relating to the Western Esquimaux and the country they inhabit, taken during two years at Point Barrow, I am to desire that you will express to Mr. Simpson their Lordships' satisfaction at the information conveyed.

I have, &c. (Signed) R. Osborn.

• •



Proceedings of Captain Collinson, C.B., Her Majesty's Discovery Ship Enterprize, Behring Strait Division of Arctic Search.

Captain Collinson, C.B. to the Secretary of the Admiralty.

Sir,

VIII.

Her Majesty's Ship Enterprize, Port Clarence, August 22d, 1854.

I have the honour to report the return of Her Majesty's Ship under my command from the Arctic Regions, without, I regret to say, having accomplished their Lordships' instructions. Enclosed is a condensed narrative of my proceedings since leaving the port on the 10th of July 1851, together with track charts, by which their Lordships will perceive, that our progress to the northward and eastward the first season was effectually stopped by a barrier of ice, at the northern end of the Prince of Wales Strait, in latitude 73° 30' N. and longitude 114° 35′ W. on the 31st of August; that I then returned to the southward, and traced the west face of Baring Land, as far as 72° 52' N. and 125° 24' W. without finding a place sufficiently sheltered for winter quarters, and eventually was frozen in, in a bay in Prince Albert Land, near the entrance of the Prince of Wales Strait, in latitude 71° 35' and longitude 117° 39'. In the ensuing spring travelling parties passed through the Prince of Wales Strait, and then separating, one succeeded (after undergoing much hardship) in reaching Melville Island, but were not able to get as far as Winter Harbour. The other pursued the north face of Prince Albert Land, and found the coast trend to the southward, reaching an inlet in 72° 45′ N. and 113° 40′ W. A third party traced the coast of Prince Albert Land to the southward, where a broad inlet separating it from Wollaston Land was discovered. The ice broke up, and permitted us to move out of our winter quarters the first week in August, but kept us embayed in its vicinity until the first week in September; when I followed up the track of the Southern expedition, thinking it would lead me into the centre of this Archipelago: but finding Prince Albert and Wollaston Land joined to Victoria, forming one large island, I availed myself of the short remnant of the season, pushed through the Dolphin and Union Strait, and succeeded in reaching Cambridge Bay, where I thought I could best carry out the tenor of their Lordships' orders, before we were overtaken by the winter.

A travelling party traced the eastern coast of Victoria Island in the ensuing spring, but owing to the hummocky nature of the ice, did not succeed in reaching further than latitude 70° 26' and longitude 100° 45'. Having previously fallen in with a cairn erected by Chief Factor Rae, which gave me the first intimation that the ground we were now upon had already been examined. Leaving Cambridge Bay on the 9th of August, we experienced some detention from the ice opposite to the Coppermine River, and again at Cape Bathurst, which was passed on the 31st from wherea until to the most of Havelet which was passed on the 31st, from whence until to the west of Herschel Island we found a comparatively open sea, but here our progress was stopped, nor could we succeed in getting further than the west end of Camden Bay, where in 70° 7' N. and 145° 29' W. we passed the third winter. An attempt was made to explore to the northward in the spring, but failed, owing to the impracticable state of the ice. On the 2d of July, a party of Barter Island natives came to us, bringing with them a notice printed on board the Plover, at Point Barrow, and dated July 4th, 1853, by which I learnt that the Investigator had not been seen since 1850. As it therefore appeared probable she was still shut up on the west face of Baring's Land, and that instead of returning to Point Barrow after depositing the last information we had picked up respecting her movements, Captain M'Clure had passed the winter of 1852 to the north of the farthest point visited by us, whence the close seasons of 1852 and 1853 prevented his escape, I determined upon opening a communication with the Plover at Point Barrow, immediately the coast water would admit of a boat's proceeding, so as to enable Captain Maguire to return to the south, and procure all the provisions in his power, so as to equip me to return to the eastward this season. Lieutenant Jago was accordingly despatched in a whale boat on the 10th, and succeeded in reaching Point Barrow on the 24th, whence by the native account 6 D 2

the Plover had sailed two days previous. The ship left Camden Bay on the 20th, reached Point Barrow on the 8th August, but being detained by southerly winds, only arrived here last night, when I found the Plover had returned to Point Barrow; where it is my intention to follow her immediately, so as to ensure her withdrawal this season. I have directed Commander Trollope to embark the stores and provisions deposited on shore here with all despatch, and then proceed to San Francisco, where I hope he will arrive in time to save the September mail.

I have great satisfaction in reporting that the conduct of the ship's company merits my warm commendation, and that they have cheerfully undergone the

privations to which these voyages are liable.

I have to regret the death of two seamen and one marine, whose decease cannot be ascribed solely to the effect of climate: on the contrary the health of the ship's company, as will be seen by the accompanying Tables, has been remarkably good, the average number per cent, on the sick list being six; nor have we been seriously afflicted by the searcy, which, under the favour of God, I attribute in a great measure to the good quality and abundance of provisions their Lordships caused us to be supplied with.

Having communicated with the Plover, it is my intention to make the best

of my way to England by Hong Kong and the Cape of Good Hope.

I have, &c.

(Signed) RICHARD COLLINSON, Captain.

LIST OF ENCLOSURES.

	e of Proceed		•	-	-	•	-	-	-	p. 2
	ick Charts;	contain	ing the	ship's tr	ack and	the ro	ite of th	e travel	lling	4.
parties		-	-	-	-	•	-	-	-	7
Drawing	and Descri	ption of	Two A	Articles	purchas	ed from	the nat	ives of	Vic-	
toria I	sland, and a	part of	a comp	anion l	atch or	door fr	ame, four	id unon	one	
of the	Finlayson	İslands	, and w	hich m	ay have	belon	ged to t	the mis	sing	
$_{ m ships}$	-	-	-	-		-	-	-	-	
Meteorol	ogical Abst	ract; av	erage d	aily nun	aber of 1	the sick	, &c.	-	•	8
Copy of a	a Notice de	posited o	on the P	rincess	Royal Is	les by	Command	der M'C	lure	9
Copy of :	a Notice de	posited c	n the E	ast Coas	st of Vic	ctoria Is	land by	C. F. R.	ae -	9
Copy of	a Paper giv	en by I	Ir. Har	disty, of	the H	udson I	Bay Post	Youcon	ı, to	
	ıt Indians		•	•	-	-	•		-, -	9
										-

NARRATIVE of the Proceedings of Her Majesty's Ship Enterprize.

July and August, 1851.

Meet the ice.

Round Point Barrow in the pack.

Progress along the American coast. Leaving Port Clarence on the 10th of July 1851, we reached Hope Point on the 15th, Icy Cape the 18th, and Wainwright Inlet the 19th, where our progress was stopped by the ice, there not being a navigable channel between it and the Seahorse Islands. While waiting at the edge of the pack for it to open, we were caught in it. and thus carried by the current to Point Barrow, which was doubled on the 26th; the ice then slackening, by dint of considerable labour, we reached open water on the American Coast, near Tangent Point, on the 31st. Here we found the land water, varying from two to eight miles in width, the water gradually deepening to 9 fathoms at that distance, the mainland being fronted by low sandbanks, to which in some cases the depth of water admitted of our approach within half-a-mile.

On the 1st of August we were visited by two Oomiaks, bringing venison and geese, which they readily exchanged for tobacco, and upon the 2d two more came off; the latter had in their possession a doll, which, in my opinion, was received by the same people from me at Point Hope last year, or else has been

transferred along the coast (a distance of 400 miles) by barter.

On our arrival off Manning Point on the 8th of August, the effect of the Mackenzie River became visible, the channel between the pack and the land increasing to 50 miles, at which distance from the shore no bottom was obtained at 150 fathoms. Here we experienced considerable difficulty in steering the ship; even the boats ahead being unable to prevent her being turned round frequently.

A great quantity of drift wood was seen, and one tree, 68 feet long, picked up. Augustand September After sighting the pack edge frequently, and occasionally entering the bights, so as to obtain an extended view to the northward, the Pelly Islands were seen Sight the Pelly Islands upon the 20th, and two islets discovered to the E.N.E. of them.

A favourable wind deterred me from communicating with the shore at Cape Bathurst; casks, however, and cylinders containing information of our progress,

were thrown overboard daily.

On the afternoon of the 26th of August Cape Parry was in sight, and during Discover Baring the first watch a bold steep bluff (Cape Erebus) was discovered to the north-Hauling up to close this land, we entered a strait on the 28th, in which Enter the Prince of on the following day two islets (with a beacon on the largest) were seen. On landing, I found a whale boat and depôt of provisions, with a notice from Commander M'Clure (a copy of which is enclosed). Continuing our course through the strait, we reached the north end at midnight on the 30th, when another Reach the morth end beacon was seen on the south shore, where similar information to that deposited of the Strait. on the Princess Royal Isles was found.

Here in latitude 73° 30' N. and longitude 114° 35' W. our progress was barred Stopped by the ice. by large fields of ice, leaving no coast water in which a ship could navigate either to the eastward or westward. I then returned to the north shore, with a Return to Cape Exchus view of anchoring in a small cove we had seen, and obtaining a more extensive view from the land. This, however, we found, had filled with ice since the previous day, which was now rapidly streaming in on both shores. After looking in vain for a sheltered spot, until we were too close to the Investigator's depôt, I determined to avail myself of the remainder of the season in searching for a

wintering place on the west face of Baring's Land.

Rounding Cape Erebus with this intent on September 3d, we found the coast. September and Octotrend to the north, with deep water close to the shore. After examining an inlet, which proved too shallow for our purpose, we reached a long low point in West coast of Baring 71° 53' N. and 125° 10' W., on which a cask containing information from the Land. Investigator, dated August 18th, 1851, was found. Then proceeding to the north we found shallow water, having only five fathoms six miles from the shore. On the 7th an islet in latitude 72° 54' and longitude 125° 12' was fallen in Terror Islet. with; the close vicinity of the main pack and number of large floes between it and the shore rendering it nearly impracticable to turn to windward among . them, induced me to terminate our progress for the season. I accordingly sent Lieutenant Phayre to deposit information, and a small quantity of provisions (20 days for eight men), and then returned to the point where we had found the Investigator's cask, which I hoped would prove sufficiently sheltered for our winter quarters. On examination, however, it was found too shallow. I had then to return further to the south, and eventually found a well sheltered spot on Prince Albert Land, near to the entrance of Prince of Wales Strait, in winter quarters. 71° 35′ N. and 117° 39′ W. Shortly after our arrival, we were visited by a tribe of central Esquimaux, who, from a small axe and a pemmican tin in Natives. their possession, were the same people mentioned by Commander M'Clure. They remained in our neighbourhood until the second week in November, but had little to spare; nor did we detect any articles whatsoever about them to indicate their having been in communication with any other white men besides the

Investigator's travelling party.

Before we were finally frozen in, which did not take place until the 21st of October, boats were detached to the north and south of our position to erect marks, so as to guide any parties to the ship. In the latter direction a sound 60 miles deep was discovered; the narrowest part of the isthmus between us and it proving only four miles across, we obtained a considerable supply of wood from thence. A notice deposited by the Investigator's travelling party was found

on the south point (Cape Wollaston) of this sound.

During the winter, which proved mild, a few hares and ptarmigans were obtained, and early in April depôts of provisions for the travelling parties were laid out. On the 12th the Southern expedition (under the command of Lieut. Jago) Expedition towards left to explore the coast towards Wollaston Land, which was found to maintain a Wollaston Land. southerly direction until latitude 70° 38' when it assumed an easterly trend. He eventually reached latitude 70° 38', and longitude 112° 48' (previous to which, on an islet, in latitude 70° 32′ and long. 115° 25′, a cylinder deposited by the Investigator's travelling party was found), where a party of Esquimaux, about 80 in number, were met with: they proved not to be the same that

Spring of 1852.

Spring of 1852.

Expedition through the Prince of Wales Strait.

Island

Party reach Melville

Return of the natives.

September 1852.

Victoria, Prince Albert, and Wollaston Lands form one island.

Enter the Dolphin and Union Strait.

had been with us in the autumn, but the two tribes had been together during the winter, as some of the presents were recognized; otherwise they showed no sign of having been in contact with Europeans. The sound from here appeared to be 20 miles wide, and its termination easterly was not seen. Lieutenant Jago returned to the ship, after an absence of 49 days, and merits my warm commendation to their Lordships for the manner in which he conducted this service. The Northern expedition, consisting of two sleighs (one under my own, the

other the command of Lieutenant Parks, left on the 16th of the same month, pro-

ceeding through the Prince of Wales Strait together until the 5th of May, when he was detached with orders to reach Melville Island if possible, and rejoin me on

the 22d, while I proceeded along the north coast of Prince Albert Land towards Cape Walker, eventually reaching latitude 72° 45' and longitude 113° 40'; here there is a deep bay or inlet. Lieut. Parks not making his appear-

ance at the rendezvous on the date appointed, I set out to meet him, and succeeded in reaching his second night's encampment; when my provisions being exhausted, and thinking he might have passed me (which proved to be the case) by keeping close to Prince Albert Land, I returned and reached the ship on

the 6th of June. Lieutenant Parks, on the third day after leaving me, came upon hummocky icc, through which it was impossible to drag the sleigh. Leaving the tent and it behind, he set out with his party, carrying their provisions on their backs, and succeeded in reaching Cape Providence on the 16th. Here he left a portion of his men to rest, and went forward with two of them towards Hearne Point, meeting with sleigh tracks, and the marks of three men's footsteps. Hearing the next day the howling of Esquimaux dogs, as if being put into harness, and having no arms, did not deem himself in a fit condition to have any communication with the natives: and being so far from his people, although very loath to do so, he was obliged to return without reaching Winter Harbour.

After suffering severe privation from lack of water and provisions, he reached his tent on the 21st; starting again on the 23d, he made for Prince Albert Land, in hopes of picking up driftwood, and obtaining game, and must have passed within eight miles of me on the 24th; but his people being very much exhausted, and one of them obliged to be carried on the sleigh, he did not reach the rendezvous until the 31st, and the ship on the 29th of June, having been absent 75 days. Two of his crew on their arrival were suffering from frost-hites, one of whom had to lose a portion of his foot. Lieutenant Parks appears to me to have done all in his power to alleviate their distress, and to reach Winter Harbour.

The natives returned on the 25th of May, bringing with them some bags of scal oil (which was purchased); they remained in our neighbourhood until we lest, which the ice did not permit us to do until the 5th of August. In the meantime a fair supply of game was obtained, and latterly, by means of Halkett's boats and our seine, a good number of fish from the lakes.

The season of 52 proved a close one, the ice remaining packed, both on Prince Albert and Baring Lands, until the first week in September, when we were enabled to enter the inlet examined by Lieutenant Jago, and which I hoped would conduct us to the centre of this archipelago; we, however, reached the head of the gulf, which is in latitude 70° 25′, and longitude 111° 0′, on the 13th, and having thus established the fact that Victoria, Prince Albert, and Wollaston Lands were joined, I came to the conclusion that the most suitable place for our ensuing winter quarters would be the south-east extremity of this large island.

Entering the Dolphin and Union Strait with this view, the mouth of the Coppermine River was passed on the 21st; and after a hazardous navigation, owing to the increasing period of darkness, and absolute inutility of the com-Reach Cambridge Bay, passes, succeeded in reaching Cambridge Bay on the 26th of the same month.

In hauling into a bay which promised to afford us shelter, we had the misfortune to get on shore, and before the ship could be lightened sufficiently by landing our provisions, the young ice made, and we had to wait until it was sufficiently firm to bear our casks; nor did we succeed in getting the ship affoat without severe labour.

Shortly after our arrival we were visited by a tribe of Esquimaux, mustering in all about 200, and apparently with more provisions to spare than those we had seen last year. It was evident that they had had little or no communication

Natives.

with white men, but they had in their possession more implements of brass and Winter, 1852; Spring iron than those seen at our last winter quarters. Amongst these are two, which, as they may have belonged to the missing expedition, I transmit a detailed European articles in description of :- One of these is a portion of a connecting rod (iron) pro- their possession. bably belonging to a steam engine; the other seems to have been part of a large metal crutch, on which are faint traces of a broad arrow; the former may have been obtained from the Victory, and the latter from the boats at Coppermine

The natives remained in our vicinity throughout the whole winter, and may be looked upon as a well-behaved people, who would not harm a distressed

Before the winter set in, Lieutenant Jago deposited information at Cape Colborne and Back Point, and as soon as the ship was afloat, I visited the American continent for the same purpose, so that no parties could pass us. The season proved one of the most severe ever experienced in these regions,

and we obtained scarcely any game until June.

Early in April provisions were laid out for the exploration of the east coast of Exploration of the Victoria Island: and leaving the ship, accompanied by three sledges, on the east coast of Victoria 12th of the same month, we found the coast trend to the southward of east, until we reached the 102^d meridian, when it turned to the north; but before the 69th parallel was again reached we fell in with the junction of the old and new ice, raising hummocks of that description as to render the road impracticable for sleighs. Under these circumstances we were seldom able to leave the shore, and under the necessity of following many of its sinussities. This delayed our progress so much as only to enable us eventually to reach an islet in latitude 70°26' N., and longitude 100° 45', from whence no land was seen, except to the southward, and the pack so rough as seldom to admit of our making more than half a mile an hour. Having four days' provisions left on our return to Victoria Island, we traced its shore, which here assumed a westerly direction, as far as

latitude 70° 12′ N., longitude 102° 0′ W.
In 70° 3′ N. and 101° 0′ W., we fell in with a cairn crected by Chief Factor Rae, from which we obtained the first intimation that any parties had preceded us in the search; and our observations tend to corroborate his, (viz.) that the ice, except in extraordinary seasons, does not leave the east coast of Victoria Island, to the northward of 70°. We reached the ship on the 31st of May,

after an absence of 49 days.

In the course of a visit to the Finlayson Islands, and in a bay on the east side Find part of a doorof the largest islet of the group, a fragment of a companion hatchway or door-frame or part of a companion hatch on the frame, bearing unequivocal marks of having been fitted from Her Majesty's the Finlayson Islands. stores, was found (a drawing and description is herewith transmitted); it does not appear to have formed part of a boat's fittings: otherwise it might be presumed to have belonged to Dr. Rae's party, whose boats crossed here from the continent; nor does the boatswain of this ship, who served in the Erebus during the antarctic expedition, recognize it as a portion of the fittings of that vessel.

In addition to game, a plentiful supply of salmon (whereof 1,100 were cured

for sea) was obtained after the first week in July.

The ice began to move on the 25th of that month, but did not permit our Leave Cambridge Bay. putting to sea until the 10th of August; we then found the straits free from ice, until abreast of the embouchure of the Coppermine River, where we were detained by it until the 23d, and on the following day were compelled to slip Detained by the ice abreast the Copperfrom our anchors twice, owing to heavy floes coming across the hawse.

Clerks Island was passed on the 28th, without our seeing it, and we now found the compasses begin to traverse, and of some use in shaping our course.

After passing through a clear sea, we again came in with the ice off Cape and again at Cape Bathurst. Bathurst, and had some trouble to reach the land water, which extended two miles from the shore. On the low point of the Cape some Esquimaux were seen, who, after some hesitation, put off after us; but being anxious to clear the Baillie Isles before dark, I did not wait to communicate. The ice proved so cross off Cape Dalhousie (affording a strange contrast to the open sea we had found here at the same period two years previous) that we could not run during the night. When morning broke on the 1st of September, we pushed through the pack, and reached a comparatively open sea (the temperature of which rose to 36°), and we again experienced some difficulty in steering the ship, owing to the

6 D 4

Stopped by the pack in the neighbourhood of Herschel Island, and driven back to Kay Pourt.

Reach Camden Bay.

undertow, but succeeded in passing Herschell Island on the 5th; when at midnight we were again stopped by the pack, and a westerly wind occurring, were driven back in it as far as Point Kay, from whence some natives came off, who, both by their costume and avidity for tobacco, belonged to the Western or On approaching Manning Point the second time, we Behring Straits tribe. again found the ice close, and in attempting to bore through a point were beset; the ice, however, broke up the following morning, and we pursued our course to the westward for a short distance, when it again became impracticable, and we made fast to a large floe aground, where we rode out a strong breeze from the castward, which lasted until noon of the 12th. On the wind moderating, the ice slackened a little. Anxious to avail ourselves of any opening, we cast off, and after a navigation rendered extremely intricate, owing to the vast number of grounded pieces of ice encumbering a circuitous channel, through which the admirable obedience of the ship to her helm carried us, we gained an open water in Camden Bay, and again had the satisfaction of making a straight course, at the rate of six knots, towards our destination. When, however, we arrived at the western extremity of the bay, the pack was again found to rest on the shoals, and in attempting to round a point, we got into our own draught, and narrowly escaped the shore. I then hauled off, and seeing that the pack was impervious, made fast to a grounded floe in seven fathoms water.

()ur only hope of extrication now was a westerly wind, which did not occur with sufficient force to separate the drifted pieces until the young ice had made, and it was evident we were fixed for the winter.

Observations placed us in latitude 70° 8' N., longitude 145° 29' W.; our position, although an exposed one, I felt every reason to be satisfied with, the floe (the largest in the neighbourhood) affording us a breakwater to the eastward, and ensuring us protection so long as it held together.

As soon as the ice admitted (October 3d), I walked on shore, and found the chain of low sandbanks 2½ miles distant, and the mainland 4½, on which was a quantity of drift timber, of which we immediately began to lay in a supply, as upon examination of the coals in Cambridge Bay, it was found that we had not taken on board at Woolwich the quantity of coals demanded by 18 tons. I had also to reduce the allowance of rum to one half (viz. to the present establishment), and tea and sugar one sixth; the only other article we were in want of being oil; fortunately a large proportion of our candles remained, so that eventually we had light sufficient.

I attempted to get to the eastward, in the hopes of opening a communication with the Esquimaux, but owing to bad weather did not succeed in reaching further than 35 miles from the ship; numerous summer huts were fallen in with, but the natives had all migrated, and we thus lost an opportunity of obtaining some fresh food and their society, both of which would have been advantageous to us during the winter. The occupation of bringing off wood was an advantage until the days became too short, and the ship's company then settled down to their winter occupations with great cheerfulness. With a skittle alley, a billiard room, and a theatre for amusement the winter passed away more lively than many had hoped for; and a very mild January contributed greatly to the general health, which proved superior to that of the preceding years.

A prevalence of bad weather in the spring prevented our exploring parties leaving the ship until the 25th of April, when with three sleighs (two of them provisioned for 6 and the other for 27 days) I left the ship with the intention of pushing to the north in search of land or open water; the road, however, proved so very rough, that on the third day I had to abandon my purpose, and return to the ship, one sleigh breaking down previous to our arrival on board.

In May, I made an excursion to the Romanzov chain of mountains, and reached a ridge 1,600 feet above the sea, but a continuance of foggy weather greatly hindered our operations, and prevented my obtaining the extensive view I had entertained as the object of my trip. Ptarmigans began to be numerous in May, and by establishing a house on shore, we not only obtained a sufficient supply for the sick, but were enabled to have a general issue of game carlier than in any other season.


On the 2d of July, a party (41 in number) of Esquimaux arrived from the castward in two Oomiaks, and among them were several buttons stamped in 1852, and intended for distribution along this coast, as well as a notice printed on board the Plover, at Point Barrow, and dated July 4th, 1853, by which we

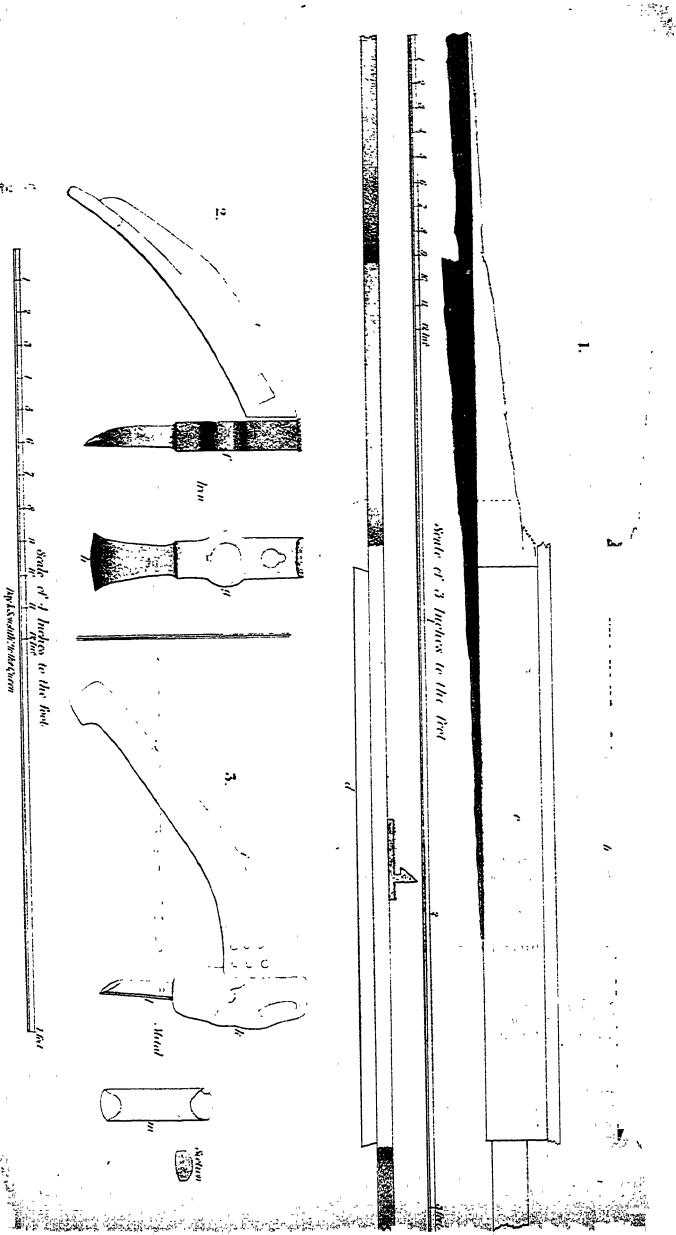
Frozen in in lat, 70° 8' N., long. 145° 29' W.

Occupation previous to the winter.

Failure in an attempt to proceed to the northward.

Visit to the Romanzov Mountains.





learned that at that date the Investigator had not been seen, and it was therefore probable she was shut up on the west face of Baring Land throughout the close season of 1852; and as we had found a much larger quantity of ice about Cape Bathurst last season than in 1851, it might so happen that she had not been liberated. With this impression, I determined on opening a communication with Commander Maguire, so as to enable him to proceed at once to the southward, and collect a sufficient quantity of provisions to admit of my returning to Baring Land this season. It was not however, until the 10th, that the land water made sufficiently to permit a boat to proceed, when Lieutenant Jago was despatched in the whale boat. By dint of launching he reached Point Barrow on the 24th. The Plover by the native account having sailed two days previously, and the boat being much strained, he remained in the Plover's house until our arrival.

The ice about the ship broke up on the 15th, but did not permit our leaving Camden Bay until the 20th, when we had another visit from the Esquimaux, who on this occasion brought several Indians with them. The chief produced a paper (a copy is enclosed), dated Hudson Bay Company's Establishment, Fort Youcon, June 27th, 1854, by which we obtained information that the Plover had passed the preceding winter at Point Barrow. Being delayed by westerly winds, the ship did not reach the latter until the 8th of August, and on picking up the boat, found that the natives had begun to disturb the caches of provisions. On the 12th of August, being to the southward of Point Hope, we fell in with five American whalers, and communicated with the John and James Andrews; and upon the following afternoon crossed the arctic circle, but owing to calms and southerly winds did not reach Port Clarence until 10h. 30m. p.m., on the 21st of August, where we found Her Majesty's ship Rattlesnake, and heard that the Trincomalee had sailed the same morning for Vancouver Island, and that the Plover had returned to Point Barrow on the 19th instant.

(Signed) RICHARD COLLINSON, Captain.

Description of Three Articles on board Her Majesty's Ship Enterprize, which may have belonged to the missing Expedition.

No. 1, a piece of wood, picked up on the east side of the largest Finlayson Island, latitude 69° 2′, longitude 105° 56′ W. a represents the upper side, 51 inches long by $3\frac{3}{4}$ inches in its broadest part, $\frac{3}{4}$ of an inch thick: both ends are broken, and worn apparently by being washed against the rocks. This side has been painted dark lead colour, and then black. b is a copper hasp for securing the latch of a door, fastened on at 13 inches from one end by three screws; on it is the Queen's mark \(\chap \) c, the lower side of the same; that part coloured white being a batten 24 inches long, $2\frac{1}{2}$ wide, $\frac{3}{4}$ thick, chamferred at both ends, as seen in the side view d, and secured to the large piece by copper nails: the batten has been painted white, and that portion coloured green in the Drawing has had a coat of that colour, and over it subsequently a coat of white paint; that portion left uncoloured is bare.

No. 2 is an iron implement, purchased from the natives of Cambridge Bay, Victoria Island, in October 1852. e, handle of deer's horn. f, iron implement, 7 inches long. g, side view of the same, showing the two key-holes; the point, h, has in all probability been hammered to its present shape by the natives.

No. 3, an implement with a mixed metal point. *i*, a deer's horn handle. *k*, musk-ox's horn socket. *l*, the metal point. *m*, side view of the same. On the flat side, as shown in the section, are also faint traces of a broad arrow.

The metal is similar to that of which rudder pintles, belaying pins, and boat's crutches are cast in the dockyards.

RICHARD COLLINSON, Captain.

ABSTRACT showing the average daily Number of Sick, the Temperature, the Number of Days the Thormometer was above the freezing Point, below Zero, and Mercury frozen, the Thickness of the Ice, and the Range of the Barometer in each Month, from September 1851 to August 1854. II. M. S. Enterprize.

,	-								1																								
Date.	Sej	ptemb	ier 18.	September 1851 to August 1852	ust 18	53	ا مہا	Lati	Latitude Longitude	1711	36 N. 40 W.		September		1852 to August 1853	gust 18	953	-	Latitude	Latitude Longitude	69 105	, 13 N. 12 W.	dog:	tembe	r 1858	September 1858 to August 1854	1st 18.	}	~-	Latitude Longitude	ı	70 1-15	8 N. 20 ≪.
	'7:	1	empc	Temperature.	No.	of Days	2	·	-	Barometer,	ter,	7	ř	Temperature.	ature.	Z,	of Days	<u> </u>	<u>-</u>	7	Barometer,	2	.1	1,1	Temperature.	iture.	No.	of Days	2	73:	Pag	Barometer.	
Month and Quarter,	Average No. of Sic	Maximum.	Minimum.	Меав.	Thermomreer was also, of freezing.	Thermometer was	That Mercury froze.	Thickness of the Lo	Maximum.	.muminild	Mean	Average No. of Sic	.mumixaM	Minimim.	Mean	Thermometer was above freezing.	Thermometer was below zero.	That Mercury frose.	Thickness of the lo	Maximum	Minimum	Мен	Arenze No. of Sic	Maximum.	Minimum	ylem.	Thermometer was	Thermometer was	That Mercury frose.	Thickness of the Io	-mumizal(-mumiall&	Jien
October	0 80	+84 12	-23 2 -33	3 +7.56 8 -5.37	9	101 193	00	0 0 G	inch. 30.25 30.97	inch. 29·34 29·62	inch. 29·917 30·169	5.9	+ 24 23	25.5	+9.95	00	101 253	၀	R. In. 1 0 0 1 7 3	Inch. 30 · 60	inch. 29.50 29.97	Inch. 29-999 30-073	4.5	+2+	0 SS	89.6+ 99.0+	0	151	20 m	E ~ 00	inch. 1 30:78 20:78 30:78	Inch. 20.26	ineli, 99 : 915 80 : 871
December -	3.0	0	48	8 17.46	•	283	3	2 10	1031-16	59.63	30.188	3.5	ŝ	ģ.	91.97	°	£.	<u> </u>	2 83	30 - 43	29 - 14	29 - 960	1.7	i	5	10.98-	0		-	2 1.2	30.41	20-15	20.832
4th Quarter	5.6	34	48	5.42	-	583	8	ī	31.16	29.34	30.091	4.5	14	#	-11.3	0	651	101	1	30.67	29.02	30.001	3.63	+34	- 61	-11.7	o	F	~.		30 · 78 21	20-15	80.056
January February March .	9.8	+ 19	-44 42 45	1 19.29 16.89 23.29	000	27.4 27.4 29.8	87.4	1 4 40	30.75 31.02 51.10	29-18 28-95 29-66	29-978 29-918 30-232	0.40 0.01	- 13 + 1 15	- 53 48 51	37.75 30.73 17.58	000	31 274 264	28.4	20 0 0 0 0 0 0 0 0 0 0 0 0 0 0 0 0 0 0	30.43	29.22 29.41 29.56	29·840 29·996 30·17 <i>5</i>	1.97 9.71 4.56	+27 -5 +16	47.	-16·19 81·80 20·00	000	25 25 25 25 25 25 25 25 25 25 25 25 25 2	- 38	000	40.79 30.52 31.08 21	29.63 29.47 29.31	30 · 186 30 · 038 30 · 037
1st Quarter	9.53	10	45	19.82	0	844	1,1	1	31.10	28.05	30.043	4.03	13.	53	28,69	0	84.5	273	i	30.67	29.33	30.003	3.41	27	150	22.66	1	814,1	164		31 .08 26	18.68	30.088
April May June	7.4 8.8 9.9	31 43 46	11 11 11 11 11 11 11	1 16.85 1 16.85 8 32.53	0 24 164	2,40	000	5 1 5	30.52 30.37 30.25	29·57 29·50 29·52	30 · 105 30 · 07 1 29 · 892	5.0	19	23 + 16	3·43 18·03 32·75	94	187	000	2007 2003	30.60 30.41 30.32	29·65 29·43 29·63	30.083 30.093 29.832	5.77 3.10 2.8	15 47 46	00 + 00 + 00 +	-0.0 +82.09 32.37	0 3 5	181	000	6 2 7 9 4 5 5 5 5 5 5 5 5 5 5 5 5 5 5 5 5 5 5	30.40 20 30.50 20 30.35 20	20.02 20.50 20.50	29 · 928 29 · 980 29 · 980
2d Quarter	4.87	46	61 5	19.83	19	7.4	1	1	10.52	29.50	920.08	1.97	52	23	15.78	20g	193	0	1	30.60	20.49	30.033	8 • 92	+ 47	- 26	27 - 23	273	164	0	1	30.20 30	30.00	20.016
July	4.4	19	1 82	41.82	18	0	0	4 10	30.14	4 1030-14 29-45	29 -831	9.9	56	92	49.05	91	0	0		30.09	29.95	151.68											
August (a) - September (b)	4.6	45	5 8 8	42.63	2,5	00	00	00	30.32	29·65 29·45	29.965 30.065	8.4	51 37	126	36.83(d) 27.52(d)	74	co	00	200 000 88	30.25	29.45	29·946 20·931											
3d Quarter	4.37	19	8	8 87.95	503	0	0	1	30.40	29-45	29.954	3.97	56	Ξ	95.8	67	0	0	1	30.30	20.02	20.878											
Mean	3.84 per Cent. 6.3	+ 61	1 48	0.8+	<u>\$</u> @	70} 1504 11		5 74g	31-16	31-16 28-95	80.038	4.36 per Cent. 7.1	95	-58	+2,85d		874 1693	38	80 80	10.67	30.67 29.05	20.074											
(a) 19 days only in this month are taken for the meteorological register.	only in	1 this	mont	h are take	in for t	be m	eteor	logica	ıl regia	rter.						-	3	We	len Ca	mbrid	ge Bay	on the 1	N VIO	ugust,	b pui	(4) We left Cambridge Bay on the 10th August, and during the later part of the month were mariguting	later	part o	E Be	HOTT	h were	nvignt	8

(c) Allowing for the 19 days omitted in August, and the 15 days in September, the number of days the mercury stood above the freezing point for the whole year will be 100 instead of 70. (b) 15 days in this month, the ship being at sea, and near the pack,

(d) We left Cambridge Bay on the 10th August, and during the later part of the month were unvigating amongstive; consequently the temperature given for this month will be too low; also only 4 days of September were actually spent in Cambridge Bay; the mean temperature of that month will be too low. I therefore assume +3.0° as the mean for the year.
Quantity of game brought on beard from September 1852 to August 1853;—Beart, 2;* deer, 1; hares, 18; duets, 657; playing about 54 tons. Quantity of game brought on board from September 1851 to August 1852: -- Bears, 4; deer, 5; hares, 127; foxes, 22; seals, 5; ducks, 232; ptarnigans, 118; geese, 47; divers, 12; cranes, 9; gulls, 32; fish, 1,153.

. 1 killed by the travelling party, but not brought on board.

Copy of a Notice deposited on the Princess Royal Isles by Commander M'CLURE.

This staff and cairn were erected by a party from Her Majesty's Discovery ship Investigator, that was beset in the ice north-east four miles from it upon the 18th of September 1850, and wintered in the pack with perfect safety.

The N.W. passage was discovered by a travelling party across the ice upon

the 26th of October, in latitude 73° 31' N. and longitude 114° 14' W.

There is a depôt of provisions, ammunition, and a boat S.W. from this mark upon the east side of the pond.

Driftwood may be obtained upon both shores of the mainland, but it is most abundant upon the eastern.

Game is plentiful from the first week in May.

No intelligence whatever has been found which can throw the least light upon the fate of the missing expedition under Sir John Franklin.

Esquimaux are to be met with about 90 miles to the southward upon the eastern shore, who are a friendly and simple tribe.

The eastern shore is named Prince Albert Land.

The western shore is named Baring Land. This strait is named the Prince of Wales. Crew all well and in excellent spirits.

Dated on board Her Majesty's Discovery ship Investigator, frozen-in off the Princess Royal Islands, latitude 72° 50' N., longitude 117° 55' W., 15th of June 1851.

(Signed)

ROBERT M'CLURE, Commander...

Copy of a Notice deposited on the East Coast of Victoria Island by Chief Factor RAE.

> Latitude 70° 2' 30" N., longitude 101° 18' W August 13th, 1851.

A party of ten men and two officers of the Hudson Bay Company A party of ten men and two officers of the Hudson Bay Company descended the Coppermine River in the latter end of June, in two boats; found a changel of open water along shore on the 5th of July. Came along the coast castward as far as Cape Alexander; were detained there some days, as the ice in the strait was still unbroken, when they crossed over by the Finlayson Islands to Victoria Land, which was found to run nearly east to longitude 102° 40′ W., when it turned up to the north. Here is a deep and irregular-shaped bay, between latitude 69° 15′, and 69° 40′, in longitude 102° 3′ W. The boats were arrested by ice in latitude 69° 43′ N., and 101° 24′ W. (?) 3-a walking party traced the coast 35 miles farther nearly due north. The only walking party traced the coast 35 miles farther, nearly due north. The only particular worthy of notice was an island, seen about five miles long and four miles from the shore. Much of the ice was still unbroken, and was pressed close to the shore by a continuance of north-easterly winds, which will probably make our return difficult. As far as regards the object of the expedition (a search for Sir J. Franklin and party), we were quite unsuccessful.

JOHN RAE, Chief Factor, H.B.C., (Signed) Commanding Expedition.

Note.—To-morrow I return to the boats.—J.R.

Copy of a Paper received from the Chief of the Rat Indians in Campen Bay, on the 20th of July, 1854.

Fort Youcon, June 27th, 1854. The printed slips of paper delivered by the officers of H.M.S. Plover, on the 25th of April 1854, to the Rat Indians, were received 27th June 1854, at the Hudson Bay Company's Establishment, Fort Youcon; supposed latitude 66° N., longitude 7° 55′ W. The Rat Indians are in the habit of making periodical trading excursions to the Esquimaux along the sea-coast. They are a harmless, inoffensive set of Indians, ever ready and willing to render every assistance they can to Whites.

(Signed) W. Lucas Hardisty, Clerk in Charge.

Captain Collinson, C.B., to the Secretary of the Admiralty.

Her Majesty's Ship Enterprize, Port Clarence, September 14th, 1854.

In accordance with my letter transmitted by H.M.S. Rattlesnake, on the 22d ultimo, I left this port on that date, reached Point Barrow upon the 28th, the Plover having arrived the same morning. After communicating and obtaining despatches, we returned and anchored here on the 8th instant. Having completed water, and taken a quantity of provisions and extra stores which their Lordships had caused to be put on board that vessel for our use, it is my intention to proceed as soon as the wind will admit to Hongkong, and from thence to England. The Plover being very leaky in her topsides, and there being no pitch wherewith to caulk her, I have directed Commander Maguire to call at Honolulu instead of San Francisco, on his passage to Valparaiso, as he will thereby avoid the heavy gales of wind which prevail at this season on the N.W. coast of America.

The caches left by Commander Trollope having been disturbed by the natives, all the provisions have been removed. The Herald's decked pinnace, with her gear complete (the latter buried under her bows), has been left upon the beach, and with the excellent house erected by the Rattlesnake may prove

serviceable in the event of any of the whale ships being shipwrecked.

The wintering of the two vessels in these seas has been productive of a most friendly feeling among the Esquimaux, and will, I have little doubt, leave a lasting impression. More particularly has the judicious conduct of Commander Maguire effected a total change in the inhabitants of Point Barrow and its neighbourhood, which, now that the fishery is opened to that point (five vessels in consequence of my recommendation having fished off there with success this season), and in all probability it will be carried in fortified vessels to the Mackenzie, will prove of great importance to the safety and health of the crews employed, not only with respect to supplies, but ensuring safety and transmission along the coast in the event of any disaster. On meeting the Enterprize to the east of the Colvile, the Point Barrow people produced venison and geese, saying they had been told by Maguire to bring them to us.

I have, &c. (Signed) RICHARD COLLINSON, Captain.

Captain Collinson, C.B., to the Secretary of the Admiralty.

Sir, Her Majesty's Ship Enterprize, Hong Kong, November 9th, 1854.

I have the honour to acquaint you that Her Majesty's ship under my command arrived here on the 1st instant, after a passage of 44 days from Port Clarence. The ship's company are, I am happy to say, enjoying the same degree of health as when we left the ice.

The extra stores and comforts which were obtained from the Rattlesnake and the Plover have, I have no doubt, contributed to this effect, and I hope to pass through the Tropics without their suffering so much as might be

expected from change of climate.

After a stay of a fortnight, it is my intention to proceed to the Cape of Good Hope by the Straits of Sunda.

I have, &c. (Signed) RICHARD COLLINSON, Captain.

Captain W. A. B. HAMILTON to Captain Collinson, C.B.

Sir,
Admiralty, November 8th, 1854.
I have received and laid before my Lords Commissioners of the Admiralty your letter of the 22d August last.

The intelligence it contains of the safe arrival of the Enterprize, under your command, at Port Clarence, relieves my Lords of great anxiety, and has been received by them with much satisfaction.

I am, &c. (Signed) W. A. B. HAMILTON.

A COMPENDIUM

OF THE

Travelling Operations during the Spring of 1853 by the Officers and Crews of Her Majesty's Ship "Resolute" and Tender "Intrepid," Captain Henry Kellett, C.B., commanding the Western Branch of the Arctic Searching Expedition under Captain Sir Edward Belcher, Knight C.B.; compiled from official Documents, and respectfully inscribed to his Captain, by George F. M'Dougall, Master of H.M.S. "Resolute."



A COMPENDIUM of the Travelling Operations during the Spring of 1853 by the Officers and Crews of the Arctic Searching Expedition under Captain Sir Edward Belcher, Knight C.B.; compiled

Note.—The Words and Figures printed in Italies

of Her Majesty's Ship "Resolute" and Tender "Interpid," Captain Henry Kellett, C.B., commanding the Western Branch from official Documents, and respectfully inscribed to his Captain, by George F. M'Dougall, Master of H.M.S. "Resolute."

were written with Red Ink in the Original.

		110(6,)	ine words and A faires printed in Annes	tere written wr	th fied ink in the Original,	•	1			
NAMES AND RANK OF PARTY.	Sledge. Direction distinguishing of Flag and Motto. Route.	Date of Date. Date of Marches. Number of Marches. Date of Marches.	Transfer of the control of the contr	Furthest Position attained; Date of reaching it,	Diett from Ship. Tratel'ed. Arorage daily Rate. Arorage Length of Marchest. New Chan Line dis- correct and evidored.	Cairns hall and Bewards deposited, Charts containing late Discoveries, and Usefficia of main Deposits. Mark Ozen	Harmigen. Grezo. Ducks. Joren. Lemmines. Francisco Control of Co	Temp.	Thus first fell. Thus first obarred. BENARK S. S	
Bedford Fim. Lieut. Gun. Mt. Gun. Mt. Gun. Mt. John M'Lean. Henry Richard P.R.M. William Hann Thos. Northouse. A.B. Ice Q M. John Silvey.	E / Pelandia Hemit	Varch 10. 24 123 113 23 23 1 1 10 April 19.	5 9 14 318 17 25 367 120 62	Ray of Mercy, Barmer Johnsl. Lett. 749 of N. Long. 1170 50 W. Var. 1050 E. April 6.	107 00 89 112 -	-		- 242 + - 44 341 19 44	Lieutenant Pim's sledge being March, when about 20 miles of da, he transterred his part and proceeded with the doc al Mercy, where the "Investiga hi "Clure, was found on the 6th	disabled on 29th W. of Cape Dun- 10 Dr. Donwills edge to the key-of tor." Commander 1 April.
Wm. T. Domville. Surgeon. And 3 Robert Holle. Sail. Equiman Emanuel Bidgood. A.B. Dogs.	"Den Velante."	Viareh 10	S 9 14 238 25 - 953 168 5 739	20 miles S.W. of Cape Dundas, March 29, At Cape Dundas, per order, from April 9 to 14.	105 20 70 106 -	5 - 200 -	30 8	242 + - 44	Dr. Domville, with Lieutenand disabled sledge, did not reach 9th April: after walling five of by Lieutenant l'ini, on his bor news of "lavestinator." Drebarge of the dogs, was the fit the news.	Pim's party and stage Dundas until of lays, be was joined neward route, with Donaville, nature at the communicate
Richard Roche. James Cornelius. Philip Thomas. Thomas Manson. William Culve George Bell. C. F. Cas. Serg. Richard Hobb. M.B. A.B. William Sava	To net as auxiliary in alore parties, fi three outward join nies; then to return Procuious 40 days. "Man Dien est ma Roche."	- Varch 20. 7] 3 10] 6] 0] 1 10	5 9 14 611 53 - 65 53 156	s Miles South of Point Hearne. March 16. Thence to the ship.	33 68 6'8 10'5 -			- 100 10 44	Mr. lioche accompanied the ab five miles south of Point Hea a depit on the Point, he retu- the 28th March, on which do observed to dissolve.	ove parties to about the After placing the After placing the After placing and the After place and the Aft
Henry Kellett. Capt. Caulk. Thomas St. Cr William Johnson. C. F. Cas. A.lt. John Halloran James Cornelius. Rederick Brooks. Cap. Can. Can. Pin. William Kluth	parties, and advant depait sledge for S.J. Captain's own.	April 4. 31 4 71 6 31 4 10	5 9 14 57 3 - GI 76 120	About midway between the ship and licela and Graper Itay. April 7.	20			210 + - 18	The first doe was seen by this April.	s party on the
F. L. M'Clintock- George Green. Henry Guldy. John Salmon. Richard Kitson. Commr. A. B. A. B. Richard Warn Pr. R. M. John Hielle. Jeremiah Sha	liav, thener explo	To April 4. July 48. 75 30 105 99 82 1 92	4 10; 14; 861 H 40 915 167 P IST	Point M'Clintock, Prince Partick Idand. Lat. 770 22 N. Long. 1180 20 W. June 17 and 18.	108 1148 11:0 11:6 768 229 4328 12:7 13:4 886	22 4 7 7 124	1 22 5 2 - 10 - 65 127 23 - 10	227 + - - 24	June 21 At Point Nias noticed marks of in 1839. No trace, whatever or bears. Part of a drift tre Rect. 22 feet long ann 7 in ein No appearance of open water Patrick's Island.	Parry's cart-wheels of either Expiriment, to found near Points cumference at base, ir to the north of
Emile De Bray. John Cleveriy. Samuel Dean. Robert Gannielift. William Walker. Thomas Hartsell. A.B. Ensigne Dea. Car. Mt. Stoker. Stoker. Joseph Smith Joseph Smith Joseph Smith Thomas Hood	AND AND COURSE OF TOURSE OF THE Propisions 30 day	May 18. 20 16 45 38 9 3 19	4 101 144 342 19 - 361 170 TE	Cape De Bray. Melville I-land. Lat. 750 lW N. Long. 110° 45' W. May 2.	140 581 7.0 10.0 162 440 8.0 11.6	5	1 5	73 230 + 24 24	Mr. De Bray observed a solitar cavern near Point Nias; no Fools of water and sludge is latitude 50 30 N. on the statical saling into one of the pools su On the 12th May John Coomb upon the fice.	
George F. Mecham Lieut. A.B. Joshua Butle James Tullett. Bu. Mt. A.B. Thomas Man A.B. Pr. R.M. Wm. Humph Charles Niebett. A.B. Pr. R.M. Samuel Roge	on. Const of Melville land, and any n lands beyond. Propugues ', day	April 4. 54 40 91 86 10 3 10	4 92 133 862 36 10 917 124 54 - 34 2 120	Prince Patrick Laland. Lat. 770 67 N. Long. 1290 307 W. May 20.	210 1006 10·7 11·7 680 243 1163 12·3 13.5 785	20 4 7	16 40 5 4 2	73 220 + 33	On Prince Patrick Island, about soveral larch trees were found soil. At and near Cape Man cayed wood were picked up, seen a perfectly schole musk of black calf.	t 10' from the sea party butted in the uning pieces of de- At Cape Swith was ox grazing
George S. Narcs. Mate. Cap. Hild Jas. Le Pete Thomas Joy. Ice Q.M. A.B. William Grif Thomas West. C. M. T. A.B. William Sav George Kelly. C. F. T. Pr. R.M. William Ball	iths. I.sent. Alecanm S.W. Const of M yille Island. Desires folds	June 1.	4 94 138 505 25 - 530 78 100	Cape Narca. Edintoun Island. Lat. 79 72 N. Long. 1190 30 W. Var. 1070 E. May 3.	123 540 9'3 10'6 - 181 630 10'9 18'4 -		12 5	01 220 34 33	A few ploces of petrified wood we shore of Egintoun Island, in The fice in Laidon's Guil appethere for years, being compounded hillocks. The line Melville and Estimatoun Island similar to that in Laidon's Guil	4 511 14
V. Hamilton. Lieut. Cooper. A oralism St. Joseph Bacon. Sh. Ck. Bikmr. Momentary David Boss.	ruite across tile in to "liecia and Grij	April 4. 0 41 131 9 9 2 2 9	5 95 144 814 4 5 904 123 - U.S. (1.1.1.1.1.1.1.1.1.1.1.1.1.1.1.1.1.1.1	South shore of Heela and Griper Hay. Lat. 790 20' N Long, 1000 40' W. Var. 134 E. April 13.	ST 90 6.6 10.0 45 102 7.7 11.6	1		- 220 + 5	The march across the land was consequence of the quantity of Detained in tents by a N.W. g to the lith. Temperature was 50 minus, being 30 lower that on hoard, attributed to being level of the sen.	vary fatiguing fresh fallen enow. nile from 7th April rying from 110-2ta a the temperature 800 feet above the

June 4.

Philip Thomas. 5 F. C 70 Alex. Thompson. 1º I: M. John Harbourn. Henry Smith. Richard Roche Mate. and five Esquimaux dogs Alex. Thompson. Off. Clk

And five Esquimant dogs

William Kluth.

William Mumfor

William Goford.

John Halloran

William Walker.

Thos. Northouse

George Gibbe.

Henry Richards.

Philip Thomas.

William Mumford.

William (ofen).

R. V. Hamilton.

George Marray.

William Silvey.

to F. M'Dongall.

William Blocks.

William Johnson.

James Cornelius,

W. T Denville.

James Wilkie.

Richard Hobbs

Thomas Vertleen

Richard Roche.

Samuel Cresswell

Robert Wynniatt.

Thomas Chandler

Will, H. Richards.

William Dean. Joseph Parr.

Bedford Pim.

Joseph Parr.

George Nares.

Thomas Jos.

Thomas West.

G. I M'Dougall.

William Griffiths

James Wilkie.

John M'Lean.

Jos. Bacon.

Janus Cor schus.

Rob. Helle.

Lieut.

li Mate.

urzeon

ler Q. M

recant

\.l:.

Lieut

Lieut.

iun. Mt

Lieut.

Bt. Mt.

Sh. Clk.

C. V. T.

Master

Ice Q. M.

A.B.

A.B.

Cox. P.

C. Crew.

A.B.

Ice Q. M .: R. Std. Alex Johnson.

A.I.

A.B.

A.B.

Gnn. Mt. Off. Cik.

Mate | A B

Mon Dien est ma Roch JOHN ROBB.

"Toujours Pret."

" Hope on, Hope ever." PERSEVERANCE. Consev eart from Winter Harbour to Liddon's Gult for Lieut. Mechani's return. Provisions 12 dans

a Dittin alila tatta FRACER.

June 14

Note.—The Force employed on the above Service amounted to 84 Officers and Men and 10 Do

Captain Henry Kellett, commanding the Western Branch of the Arctic Se

T		1	_	T)	re	T ·	XC1	- E	ше	ives	ern .	Bran	ch of	the	Ar	etic	Sea	rch	ing :	Exp	edit	ion u	nde	г Сар	tain	Sir	Edwar	d Belcher, Knight C.B.—continued
		-					VETT	_			les, and				G A	7 20 1	-				Meat	leaving	-	MET	EOI	OL	OGY.	
Furthest Pattaine		1	En	GRA	rnı	CT E-	-STA	707	rĸ.	deposited	geover!			!	1	1					Pounds of	1 5	L	Temp.				50 m children 1 m fin
Date of reachin	•	District Court of the	race man sub.	Travellal		Average dally linte.	Average Length of	New Coast I las Al	covered and explored.	Calrus built and Heeonla	Chants containing late Discoveries, and Position of main Depote.	Much Oxen.	Helmleer.	Harve		· tarringan.	nec.e.	Duck.	Plover,	Lomnings,	Estimated Number of Pot	Draguing Weight per Man	Maximum.	Minimum,	, ,,,,	rovaling Winds.	Rain Hrst fell. Thaw Arst observed.	HENARKS, 4e.
Cape Mud. Lat. 729 51 Long. 1109 12 Var. 1549 E April 17.	a-t.		- 1	150 17:1	1		[0°0			-		10	- 6				-		-		122	195	+ 10		1		il	on Cape Mudce 6 musk oxen were seen. Mr. Roche shot one and severely wounded another; the latter was found a few neeks afterwards by Lecutenam Hamilton's party, but the fieth w unit for use). The swithern slope was, at hi early period, covered in many places with mose. April 21st, first ptermigan seen on south shore of Heein and Griper Ray.
Appointed Rendravia. Lat. 76° 89' Long. 1040' 20' May 28.	N. 1	11:	ŧ	:80 (7:3	1		12°0	1: 1:ph	. #	3	1	-	*	-	16				-		Inc	150 250	+++	16	***************************************	1	slav 1	A deer was observed crossing from Hamilton Islands to Cape Richards. Lieutenant Hamilton tell mith to unmander Islands of H.M. Ship "Asia-rance," on the 18th May, about 5 miles S.E. Cape Richards, and from three proceeded to rendersons. Water-fowl and gulls breeding in ravines on return.
Frint Read, From Read, Hecks and Grip Bay.	f jet	43	1			1 1	- 1	-		1	-	-	-	-	-	_						190	+ **	; ; ; 16			' 1	Accompanied Lieutemant Hamilton across the land to Heela and Office Bay. 5 deer were seen certaining over towards Cape Mudge, the land Griper Bay in 25 hours; two and one third marches.
Bay of Merey Baring Island May 21. Detained on boa 3 days.	ļ	133 179	ł	- 1		11 11		•			-	1 20	- 14	120	ارا 10	12	-	-	Innunerable.	53	5	200	÷ 40	+21			1 18 He 5	water found on the land the same day. C elifs found in miles S.F. of Cape Hamilton, at an elevation of 400 ket. Musk oxen and harevery minerous on Melville lakand on return. No carraitvora seem; and remains of musk oxen left. Cape Dumbas two months previous untouched.
North Star, Beechey Island	ł			1 2		10	1			-		4	1	9	D	:(° 1)	ear	•		749			44	+21				inley ice was first observed near Point Frazer of the 24th May, and water the following day nearly Lap Capel. 2 musk oven killed, and deer scenarion Byam Martin Island. One deer killed, and many more seen on Baker Island. Ducks firseen near Cape Martyr, 25th May. Bears annurous.
Returned on board "Resolute after 44 days absence. June 18.		5K 2/			1	29.	ŧ	-	-	-	***************************************					(\$ 1	enr	,				+ 4		#1		June	e 7 Jul	ne 5th. A large crack was observed near Caperior fotham: average width 6 feet. The bears? Children count in that journey would be have been does. Here observed on taker and Moore Island. A little sleet on the half in the country of
Point Hearne. Way 12.	# 4-	!	9-2 80	1	- 1	16°0	! -		-	-				-	2	-	-	-		2	-	+:1		+5 -			Lost	t one of the dogs that had strayed from the tring a gale of wind.
Cape Fisher, leds and Griper Bay, Junes,	70 87	ĺ	80 08	s.	1	7.0 11.5	, -		-	•		; 3		. .		5	-	_	-	196	em		1	+:n			Duri wit tan pur ('.) Nin	ing a detention at Point Reed, communication the Communication of H.M.S. "Assistance," on his way to the "Resolute", or "head project of communicating with Captain Kellett, Took Parry's recond from cairn on Points, and dug for coins, but none were found.
Heath of arry's Lucoon. Lat. 73° 7' N. ag. 111° 50' W. June 9.	45	İ	- (11.5 15.0	1	Į	-		-	-	1 50	- 3	- 1	25		3	ł	-		2	150	+ 43	+ 23		Ju	ne / /	Liter	crossing the land from Liddon's (sulf the snow) fast disappearing from the land on the sor t; such was not the case in Liddon's (sulf, for appearance of a tinw was perceived. Wither present the control of the control
2 miles S.W. Point Hearne. June 18,	45 62	10.	1	0°5.		- r	-			1	- 2	2	1 &	8 30	<u>-</u>	7 20	2	2	15	4	50	+ 46	# 30		June	51	Off Cap	lemmings innumerable at Winter harbour, tion at Parry's observatory 1139 E. ditthicking in 11850 by 50. Bounty several large holes were observing, the men were wading through extensive of water, often reaching as; highly as the c.

ABSTRACT OF TRAVELLING OPERATIONS for AUTUMN 1852 and Spring 1853.

		No	le,-	-The	Wo	rds :	and l	igu	es p	rinte	d in	Itali	icn w	rere	writ	ten	with	Rec	l In	k in tl	e Ori	ginal	•	
,		Day	- alr	ænt.	tr. Geo:	istan avell grapi Valu	rd; heaL	Gro	w Co Line Lrap (alu	', hical.			apie ppa 1		ınd		elling ing			Quan o Ment	r -	Ми	scell.	
Officers' Names.	Rank.	Auturn 1852.	Spring 1853.	Total.	Antuma 1852.	Spring 1973	Total.	Explored.	Not Explored.	Total.	Musk Oven.	Reindeer.	Hares.	Bear.	Ptarmigan.	Geese.	Ducks.	Plover.	Lemmings.	Autumn 1852. Spring 1863.	Total.	Cairns built, Ro-	Coveries, with I'osi-	Remarks.
Henry Kellett -	Capt.	-	-:	7:		50	3B 3V	-		-		-	-	-	-	-	-	-	-	-				
F. L. M'Chntock -	Com.	41	107	1 15	ıl .	1	1370	700) 809	77		7	- 7	- ,	-	- ور	- .;	- 2	-	-	1629	1625)	#2	4	During the Autumn 1853 Com. M'Clintock crossed the land to "licela and Griper Bay" with Spring depots.
Geo. F. Mecham -	Lieut.	25	וני	117	1	1	1190	(30) (2)	-	775 (34)	;	3	 16	-	: 40	- J	- ;	ו ו		185 1270	1460	26	4	Lieut. Mechan carried out a depot to South Shore of Liddon's Gulf for operations in Spring.
Bedford Pun -	Lieut.	17	62	7113	173	550		-		-	1	- 8	2	-	G ;	- 5	1 1	-	-	188 196	384			This officer laid out a depot for Spring traveling near Cape Providence.
R. V. Hamilton -	Licut.	16	118	7	16:	1	>13 973	170	ļ	170 196	1		-	-	2 16	2	1 1	-	-	168 136	301	4	1	Lieut. Hamilton placed a depôt near Cape Pro- vidence, in readiness for the Spring.
Geo. F. M'Dougail -	Master		19	19	-	205	205 A47		-	-	-	2	-	-	- 8	-	7	1 21	-	154	154	1	1	Remained on board the ship to perform executive duty.
Will, T. Domville -	Surgeon		76)	763	-	239 640				-		-	30	-	- 5	-	-	-	-	1239	1239	1	-	As second to Lieut. Pim's Bank's land party; af- terwards repaired on board "Investigator" to hold medical survey.
Rich. Roche -	Mate	-	781	7\}	1	21011	100 100		-	-	6	- ,	2	- 5*	- 14	-	-	-	-	1086	1086	-	-	Laid out depot on Cape Mudge, and left for Beechey with party; re- turned with letters, &c. from Com. Pullen.
Geo. S. Narcs	Mate	25	œ	91	181	565		-	-	-	- ,	-	- 12	-	2 30	-	- 5	-	-	2 304	306	2	-	Accompanied L. Mecham as auxiliary in the Au- tunn of 1852 and Spring of 1853.
Emile De Bray -	Enseigne de Vaisseau	17	45	122	175	ļ	55G 642	-		-	-	- ,	-	-	 5	-	-	- 11	-	73	73	5	-	As second to Lieut. Pim' in Autumn of 1852, and, in the same capacity to Com. M'Clintock 1853.
Wm, H. Richards -	Clerk in Charge		5)	5}		80			-	-	-	-	-	-	- 2	-		-	-		_ 2			Sent to arrange and shift depots, and cut names of ship and tender on sandstone boulder.
	Tota	lls	•	-{			7411 8559	1550		1618	2;	3	2 63	5	15	15	-18	4	-	5-13 6094		-		7
Gran	ь Тотал.		•	•	-	-		-	-	<u> </u> -	26	26	65	5	159	15	18	4		6637	6637	61	10) · · · · · · · · · · · · · · · · · · ·
7.0	From 3d S	h-ple			Last toy		ptem	ber 1	9 6 3	4					•		ssued ravel			Meat 1	Acco:	UNT;	•	lbs. 13,302 6,637
R H B	usk Oxen eindeer ares ears	:	•	• • •	· ·	•	- - -		14	5							niit mall				otal	•	•	2,406 5,138 27,483
F	olves oves - commings	•		٠.	٠.		- I	- nnun		51														15-

35. 1. 0							114	Travelling	6,637
Musk Oxen		•	-	•	•	-		Unfit for use	2,406
Reindeer	•		•	•	•	-	95	Small Game, &c.	5,138
Hares .		-	•	•	-	-	146	Smail Gaine, &c.	J,100
Beurs -		-	•	•	-	-	G	Total	27,483
Wolves	•		•	-	•	-	3	' 	
Fores -		•	•	•		-	51		
Lemmings		•	-		-	Innun	erable.	ANIMALS.	
Ptarmigan		-	•		-	-	711		
Geese -		•	-	-	-	-	128	Average Weights employed:	lbs.
Ducks -		•	-		_		229	Musk Ox	166
Plover -			• 1			-	16	Reindeer	60
Hanks -					-	-	2	Hare	8
Owls -		-		-	-	-	1	Ptarmigan	1
Ravens					-	-	2	Goose	21
Seals -		•	•	•	•	-	2	Ducks	21

