


IMAGE EVALUATION TEST TARGET (MT-3)



Photographic Sciences Corporation

23 WEST MAIN STREET WRBSTER, N.Y. 14580 (716) 872-4503

STATE OF THE STATE

CIHM/ICMH Microfiche Series. CIHM/ICMH Collection de microfiches.



Canadian Institute for Historical Microreproductions / Institut canadien de microreproductions historiques



(C) 1981

Technical and Bibliographic Notes/Notes techniques et bibliographiques

Ti

pi of fil

O be the side of fine side of

Ti sh Ti

M di en be rig re m

| original copy when which mereproduce | itute has attempte copy available for sich may be bibliog nay alter any of the ction, or which ma Il method of filmin | filming. Features graphically unique grimages in the ny significantly ch | of this o, ange | qu'il de d poin une mod | image rep | possible d laire qui s bibliograp produite, d dans la m | de se prod cont peut- hique, quo ou qui pe éthode n | eurer. Le être uni il peuve uvent ex | s détails ques du nt modifier | |
|--------------------------------------|--|---|-----------------------|-------------------------------------|---|---|---|---|-------------------------------------|--|
| 1 / 1 | ioured covers/ uverture de couleu | ır | | | | d pages/ e couleur | | | | |
| | Covers damaged/ Couverture endommagée | | | | Pages damaged/ Pages endommagées | | | | | |
| | vers restored and/ uverture restaurée | | | | | estored an estaurées | | | | |
| | ver title missing/ titre de couverture | manque | | | | iscoloured écolorées, | | | | |
| | Coloured maps/ Cartes géographiques en couleur | | | | Pages detached/ Pages détachées | | | | | |
| | Coloured ink (i.e. other than blue or black)/ Encre de couleur (i.e. autre que bleue ou noire) | | | | Showthrough/ Transparence | | | | | |
| | loured plates and/onches et/ou illustr | | • | | | of print va inégale de | | sion | | |
| | und with other ma lié avec d'autres de | | | | | supplement | | | aire | |
| Bla epp | Tight binding may cause shadows or distortion along interior margin/ La reliure serrée peut causer de l'ombre ou de la distortion le long de la marge intérieure Blank leaves added during restoration may appear within the text. Whenever possible, these have been omitted from filming/ | | | | Only edition available/ Seule édition disponible Pages wholly or partially obscured by errata slips, tissues, etc., have been refilmed to ensure the best possible image/ Les pages totalement ou partiellement obscurcles par un feuillet d'errata, une pelure, | | | | | |
| lor: ma | se peut que certain s d'une restauratio sis, iorsque cela étr s été filmées. | n apparaissent de | ns ie texte, | | etc., ont | été filmé a meilleur | es à nouv | eau de | façon à | |
| | ditional comments mmentaires supplé | | | | | | | | | |
| | | | | | | | | | | |
| | n is filmed at the re ment est filmé au 1 | | | | | | | | | |
| 10X | 14X | 18X | | 22X | | 26X | | 30X | | |
| | 12X | 16X | 20X | | 24X | | 28X | | 32X | |

The copy filmed here has been reproduced thanks to the generosity of:

Library Division
Provincial Archives of British Columbia

The images appearing here are the best quality possible considering the condition and legibility of the original copy and in keeping with the filming contract specifications.

ails

du

difier une

nage

rata o

elure.

Original copies in printed paper covers are filmed beginning with the front cover and ending on the last page with a printed or illustrated impression, or the back cover when appropriate. All other original copies are filmed beginning on the first page with a printed or illustrated impression, and ending on the last page with a printed or illustrated impression.

The last recorded frame on each microfiche shall contain the symbol → (meaning "CONTINUED"), or the symbol ▼ (meaning "END"), whichever applies.

Maps, plates, charts, etc., may be filmed at different reduction ratios. Those too large to be entirely included in one exposure are filmed beginning in the upper left hand corner, left to right and top to bottom, as many frames as required. The following diagrams illustrate the method:

L'exemplaire filmé fut reproduit grâce à la générosité da:

Library Division
Provincial Archives of British Columbia

Les images suivantes ont été reproduites avec le plus grand soin, compte tenu de la condition et de la netteté de l'exemplaire filmé, et en conformité avec les conditions du contrat de filmage.

Les exemplaires originaux dont la couverturo en papier est imprimée sont filmés en commençant par le premier plat et en terminant soit par la dernière page qui comporte une empreinte d'impression ou d'illustration, soit par le second plat, selon le cas. Tous les autres exemplaires originaux sont filmés en commençant par la première page qui comporte une empreinte d'impression ou d'illustration et en terminant par la dernière page qui comporte une telle empreinte.

Un des symboles suivants apperaître sur la dernière image de chaque microfiche, selon le cas: le symbole → signifie "A SUIVRE", le symbole ▼ signifie "FIN".

Les cartes, planches, tableaux, etc., peuvent être filmés à des taux de réduction différents. Lorsque le document est trop grand pour être reproduit en un seul cliché, il est filmé à partir de l'angle supérieur gauche, de gauche à droite, et de haut en bas, en prenant le nombre d'images nécessaire. Les diagrammes suivants illustrent la méthode.

| 1 | 2 | 3 | | 1 |
|---|---|---|---|---|
| | | | | 2 |
| | | | | 3 |
| | 1 | 2 | 3 | |
| | 4 | 5 | 6 | |

EN ROUTE TO THE

KLONDIKE

A SERIES OF

PHOTOGRAPHIC VIEWS

CHILKOOT PASS
SKAGUAY TRAIL
LAKE LINDERMAN
LAKE BENNETT

Part VI.

THE TEST STEETS AND A STREETS

ST. MICHAELS

DAWSON CITY
FORTY MILE CREEK
YUKON RIVER

ARTHUR AR

かたわたわたわたわたわたわたかたか

W. B. GONKEY GOMPANY

CHICAGO # NEW YORK

People's Series. - Vol. 6, No. 32, April 2, 1898. Issued Weekly. Annual Subscription, \$13.00. Entered at the Post Office at Chicago as second-class matter.

GONTENTS

THE REAL PROPERTY.

At Silver Bow Basin.

Principal Pert of Alaska.

A LOS CARROLLES

At One Time a Saloon.

THE MENT

In Takou Inlet.

RIVENT ENGECOME

A Magnificent Scene

WEETH AND ADDRESS

Owned by Indiana.

THE PUNNICE RANGE

A View from Sitka

THIRDY AVENUE

A Peaceful Quarter,

ONLY OF SEREN

The Capital of Alaska.

SHEEL AT NEW

Photographed from the Harbor.

THE CHEEK CHURCH

A Beautiful Interior.

A FINE DONE THAT

Near the City.

FORT WRANKLE

Mary for the Mark

THE MUR CLASSER

For Abuse Sea Level

ANOTHER VIEW

From the Street to Dock

TOTEN PALES

The state of

N WRARIE RANGE

him the Water is Color.

THE CRAVE OF BUCK-SHAW

OME HOLEN CARRIES

NATIVE SCHOOL COLLEGE

NOIAN MENCHANTS

EPOUR AT MATELE

U.S. Bellef Espellers.

APLANTING AND CONTROL

TORE FROM THE SECOND

A Punite Walnus



La Roche, Photo, Scattle, Wash.

HYDRAULIC MINING, SILVER BOW BASIN.—Four miles from Juneau, at the head of Gold Creek, lies Silver Bow Basin, where the first quartz discoveries where made by Juneau and Harris. Here the development of immeral properties has been steadily proceeding, with most encouraging results. Much of the ore is what is termed "strictly free milling"—no concentrators being used; and an infailing water suppoly enables work to be carried on all the year round. The lode is located continuously from two to three claims in width, for a distance or over six miles with surface croppings all the way. Following still farther east locations have been made along high ranges through intervening valleys and over ridges to Takou Inlet, a distance of fully eight miles.



La Roche, Photo, Scattle, Wash.

JUNEAU.—This is the largest town in Alaska, and is situated at the base of Juneau mountain, upon a narrow shelf of ground which seems to have been formed by lands'ides from the mountain side. It is increasing in extent—being built over the water and presenting a very strange and picturesque appearance between the sea and the precipitous snow-seamed mountain. It was first settled in 1880 by Joseph Juneau and a party of prospectors from Sitka, who were seeking the mineral belt in the direction indicated by Professor Muir. Camping on the present site of the town, they found rich placers and promising ledges in the vicinity. On their return to Sitka with news of this discovery a rush was made, and the town rapidly developed.



La Roche, Photo, Seattle, Wash.

LOG CABIN PRESBYTERIAN CHURCH, JUNEAU.—One of the giories of Alaska has been the earnest work done in the cause of religion. A unique Presbyterian church building is here shown in the foreground, while a more modern Episcopal structure is seen on the left in the background. There is also a prosperous Greek church here. The log cabin church has long been famous as a picturesque landmark, but its days are numbered, and a new building will soon replace it. It is built entirely of great, rough hewn logs, and was one of the first uniners' homes erected in Juneau. For a number of years unoccupied, it was later used as a lodging house, a blacksmith shop, and, it is said, also as a saloon.



La Roche, Photo, Scattle, Wash.

STEAMER QUEEN TAKING ICE, TAKOU INLET,—In the summer, during the excursion season, immense fields of floating ice are oftentimes met with, and will always be found in the neighborhood of the great glaciers. It is from these floating ice fields that the steamers secure their supply for table use and refrigeration. The method employed is here shown—a huge block being taken in over the ship's side. The great net which is used in handling all sorts of merchandise is submerged beneath a cake of ice, a rope with hook is lowered, attached to the net, and the ice is then lifted from the water by the donkey engine in the usual way. The ice, although floating in salt water, is all breakage from the great glaciers, and it is unsurpassed for table use,



La Roene, Photo, Scattie, Wasa.

SITKA, ALASKA.—In 1880 gold was discovered in the vicinity of Juneau, but the first discovery of gold in this part of Alaska was made near Sitka in 1873. Considerable excitement followed, and miners from the Cassiar regions in British Columbia and the northwest territory began to invade the southeastern coast of Alaska, and prospecting was actively prosecuted. Since then the growth of Sitka has been steadily progressing, and instead of assuming the proportions of a big city of mushroom growth, its life is everything that could be wished in the way of building up a representative city, and it thoroughly merits the honor of being the capital city of Alaska.



a Doube Dhote Souttle Wash

SITKA AT NIGHT,—This photograph was taken at 9:30 P. M. It pictures a very busy part of the town, where shipping is the main feature. The dark wooden structure, from which the pier proceeds, is the United States naval store house. Sitka is situated on Batanof Island. It was long the headquarters of the Russian-American Fur Company, and the capital of Russian-America, then called New Archangel. When Alaska was ceded to the United States, Sitka was a collection of log huts, about one hundred in number. Its inhabitants are mostly Creoles. The rainfall at Sitka is said to be greater than in any section of the world outside of the tropics.



La Roche, Photo, Scattle, Wash.

INDIAN AVENUE, SITKA.—The store of the Sitka Trading Company shown in the photograph is a well known trading post and is popular with the Indians. While awaiting their turn to do business with the proprietor of the store the Indians sit about on the sidewalk in gloomy silence, which is characteristic of native titles in these parts. In the Sitka district the magnificent forests furnish fields for lumbering as an industry, but in the barren by form the occupation of the Indian is to fight and trap the the bear, the fox, the otter and the other animals whose fur will bring a group in the markets of the world. Salmon canning is a great industry in some parts.



La Roche, Pooto, Senttle, Wash.

A DRIVEWAY NEAR SITKA,—In the neighborhood of Sitka one can find some of the prettiest scenery and some of the wildest scenery imaginable. When the weather is fine, delightful excursions are in order, and the forest lends itself to the most enjoyable of picnics. Valuable lumber districts cover great sections of the islands and southern portions of the mainland of Alaska and the mountain ranges, and the lumber trade must soon prove one of the chief industries of Alaska. Of late, however, the other industries of Alaska have sunk out of sight because of the gold fields excitement. When travelers were asked two or three years ago what were the principal pursuits in Alaska they replied that fishing and hunting were, but things have changed since then.



La Roche, Photo, Scattle, Wash.

INTERIOR OF THE GREEK CHURCH AT SITKA.—The most conspicuous object in the town is probably the Greek church. It is built in the form of a Greek cross; has an emerald dome over the center and a bell-tower surmounted by a cupola. The interior is a mass of gold and silver; the wood work is handsomely carved and richly gilded. It is the most ancient and interesting of the three Greek churches in the United States. Alaska having belonged to Russia, accounts for the existence of a Greek church in Sitka, the inhabitants of which soon developed a taste for the Christian religion as taught by the Russian missionaries who went into Russian-America and established mission stations at various points.



La Roche, Photo, Scattle, Wash.

MOUNT EDGECOMB. This mountain is at the southern extremity of the island, in front of the bay of Sitka. Vessels northward bound follow the channel dividing the island from the larger Barroof island on which is the city of Sitka. There is magnificent scenery in all directions for miles around; but the great snow-capped Mount Edgecomb towers into the sky and rears its commanding head like a giant sentinel in charge of a vast region of natural beauty and massive grandeur. From the first island in the Prince of Wales Archipelago to Mount St. Elias, the many islands and the strip of mainland forming the southeastern part of Alaska, consist of never ending variety and surpassing beauty.



La Roche, Photo, Senttle, Wash.

THE PINNACLE RANGE.—This magnificent range of mountains was photographed from the city of Sitka. When king frost reigns with undisputed sway, the white coated mousters stand out in wondrous beauty forever silently and unceasingly performing their duty as geographical landmarks, dividers of territory, or at least monuments to the wonders of nature. In 1867, when the United States government paid Russia \$7,200,000 for the territory of Alaska, many people looked upon the deal as being foolish and a waste of money, for which comparatively no return seemed likely. Already Alaska has paid back her , include money four times over in gold alone.



La Roche, Photo, Scattle, Wash.

MUIR GLACIER, ALASKA.—This photograph was taken from an elevation of 1,800 feet. No glacier is more popular among tourists than the Muir. It has a frontage of 9,000 feet, and an average height of 200 feet. The icy field tributary covers over 300 square miles. Its daily movement is about forty feet, pieces breaking off and falling into the water below with the crash of thunder. The common rate of flow of the Alpine glaciers is from ten to twenty inches a day in summer, and about half that in winter. A glacier usually carries with it accumulations of stones and dirt called morames, which are designated according to their position.



In Rocke Photo Souttle Wash

MUTR GLACIER - ANOTHER VIEW.—This is as it was seen from the deck of the steamer Queen, and gives one a good impression of the glacter as it appears from a front view. The glacter proper consists of solid ice, deeply crevassed, where broken up by irregularities in the slope or direction of its path. The geological theory of a glacter is that large parts of the frigid and temperate zones were covered with ice during the glacial or ice period, and that by the agency of this ice the loose materials of the earth's surface, called drift or diluvium, were transported and accumulated. There is no country in the world where one has a better opportunity to study and theorize on glaciers.



La Rospe Photo, Senttle, Wash.

IN WRANGH..i. NARROWS.—Steaming at the flood through these Narrows seems like the passage or a chain of lovely lakes. The shores here are well wooded and in places there are vistas of lawn like grass. I arther on the samery becomes of a more impressive granater, the mountains varied and beautiful in outline and covered with snow. The trust gladers appear here, and in the summon monts-or douting ice. The Le Conte glader high upon the mountain side, the larger Preason glader and the Barrd are passed in turn. After steaming through the long Stephens passage, bounded on the west by warming Island with its Snow mountains and mornious ledges of gold bearing quartz, the traveler reaches Takou Inlet.




La Roche, Photo, Scattle, Wash.

FORT WRANGEL.—The fort is near the mainland, one hundred and thirty miles north of the southern boundary line of Alaska. It was at one time a metropolis of the Cassiar mining district and the busiest town in Alaska. The mmers who ascended the Stickeen River each spring, to the number of four thousand, returned in the autumn, in good seasons, with an average of \$1,500 each. The government buildings, costing many thousands of dollars, were twenty years ago sold for a few lumdred, and long since fell into disuse and decay. Wrangell, however, is now profiting by the universal Klondike excitement and coming again into prominence with a certainty of speedy and permanent development as a starting point to the gold fields.



a Roche, Photo, Seattle, Wash,

METLAKAHTLA.—This progressive little city is situated on the east side of Annette Island. It is one of the first ports of call on the southeast coast of Alaska. It is owned and governed entirely by Indians, and perhaps there is no place in the world with so remarkable a history. The ancestors of the present inhabitants, some forty years ago, were blood-thirsty savages. Now we find their descendants with peaceable natures and a wonderful adaptability to modern civilization and its arts. Not only have they municipal government and a thriving little city, but a Christian spirit guides them in all they do. Forty years ago it was dangerous for a white man to put his foot ashore.



La Roche, Photo, Scattle, Wash.

TOTEMS AT KASA-AN, ALASKA.—About twenty-five miles from Metlakahtla is the quaint Indian town of Kasa-an, famous for its totem poles. They are in their way as significant as the obelisks of Egypt, for they are indeed most fearfully and wonderfully carved to immortalize the achievements of some proud Indian family. If tradition says that a great great-grandfather killed a bear, the dead or dying bear is pictured upon the scroll of fame. The tribe is indicated by a figure at the extreme top, the family history follows in these peculiar hieroglyphics of the Indian, and after weeks of patient and perhaps loving toil, the proud descendant of an historic race rears aloft this emblem of family greatness.




La Roche, Photo, Seattle, Wash.

REINDEER AT SEATTLE.—These reindeer, which were in Woodland Park, Seattle, when the photograph was taken, were shipped from Lapland by the United States Relief Expedition, about which so much was said in the newspapers. The herd of reindeer alone cost the United States government \$50,000. Besides the 537 reindeer the relief expedition brought 418 reindeer sleds, 511 sets of harness, and between 3,000 and 4,000 bags of moss, the only food the reindeer had on the voyage. The herd of reindeer was purchased by the government, and were intended to be used for the relief of the miners of the Yukon; but the alarming reports of starvation which had been spread about, were found to be without foundation.



LAPLANDERS AND CHILDREN.—These people are the reindeer herders and drivers with their wives and children. They all accompanied the reindeer from their native land. The party included forty-three Laplanders, ten Fi ins and fifteen Norwegians. Among the herders are some celebrities. Sam Johannson Baltic is a Lap, who crossed Greenland with Nansen, and wears a medal given him by King Oscar II. Also among them is the northermnost mail carrier in the world, John Peter Scalogare, a Finn. He has carried the mail on his back for eight years to Cape Norway, five degrees north of the Arctic Circle. Although these people are mostly short and stumpy, they are very strong and hardy, with powerful limbs.



Copyright, 1897, by La Roche, Scattle, Wash

THE GRAVE OF KUCK-SHAW, TAGISH CHIEF,—On the occasion—f a friendly visit to the Chilkoots, this chief drank so immederately in celebration of the event that it killed him. After the photographer had made this view of the grave which is remarkably well cared for by the Chilkoots, the widow of the chief grasped him by the arm and dragged him into an adjoining cabin, where she eagerly exhibited an efficial letter from a government naval officer recommending her to the benevolently inclined as the widow of one who had always been a tirm friend of the white man. Some one has playfully put a bullet through an upper pane of glass; while the clock, which can be seen in the window, chronicles the passage of time alike for the living and the dead,



La Roche, Photo, Scattle, Wash,

INDIAN CABINS AT YAAS BAY.—These are the homes of engages of the adjoining cannery, which furnishes the principal occupation for nearly all of the Indians in this section during the season. They are found to be more reliable workmen than the Indians in the United States. The men are mostly engaged a candidary the fish, the squaws in causing them, while Chinamen make the caus. All steamships in Alaskan parts are very largely loaded and unloaded by Indians, and they are requirely employed in various duties. The people here are rather primitive in their habits and habitations, but live their simple lives undisturbed by the tumult and toil of fortune, fame or fashion; and peace and sweet content are frequently found in their midst.




La Roche, Photo, Scattle, Wash.

ALASKAN SCHOOL CHILDREN.—These children are natives of Port Clarence, and when the photograph was taken they were en route to the Indian school at Carlisle, Pa. Although the natives are spoken of as Indians they are different from the red aren of the United States in appearance, habits and customs. One can easily believe them to be of Japanese origin. They have a Moncolian cast of features, and, unlike our Indians, they are naturally intelligent with industrious habits, keen in trade, with good mechanical ideas and quick to learn, while some are very skillful in carving wood, hone and metal. Their greatest resemblance to ordinary Indians is their profound superstition. Some of their beliefs are really extraordinary.



La Roche, Photo, Scattle, Wash,

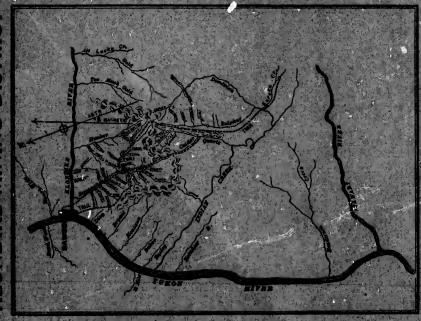
INDIAN MERCHANTS AT TREADWELL MINES.—For tensears the people of the United States seemingly never thought of the native races of Alaska. Governor Brady states that in 1877 to every for help went up, even from the military officers. It was responded to, feebly at first, but more carnestly and generously year boyear for the past twenty years. Everywhere the missionaries found the natives practicing witchcraft in all its cruel forms. Almost every manifestation of human depravity mer their gaze as they went among them. This has been largely changed, and there the missions have been well conducted, the change has been from darkness to light. Now, the Argonaut finds the native can figure as quickly as he can himself.



La Roche, Photo, Scattle, Wash.

HOME FROM THE KLONDIKE. One need not have a very active fancy to imagine the sensation caused in Seattle when the first ship loads of returning Klondikers arrived. The fame of the Klondike had preceded them, and many of the newly made mining kings found that the trumpet blasts of fame had forestalled them in every corner of this wide land. Not only were the returned miners besieged with inquiries as to the truth of the many reports about the gold fields, that had gone forth, but countless would be unitators besought them for small favors, such as advice that would enable them to lay hands on the most available Eldorado, and sometimes even the temporary loan of enough money to take them to the land of placer, uning,

G DISTRICT CONDIKE





A SPECIAL COVER


Made of best English silk finished cloth has been prepared by the publishers of the Photographic Views, "En Route to the Klondike," for the purchasers of the portfolios.



Embossed on the Front Cover in Genuine Gold Leaf

A Beautiful Design







The Title Is Also
Embossed
on the
Back Bone of Cover
in
Genuine Gold Leaf



A HANDSOME BOOK FOR THE TABLE OR LIBRARY.

Any bookbinder can bind the Series of Portfolios in this cover at a very nominal price. Upon receipt of 50 cents, in stamps or postal note, the cover will be sent, charges paid, to any address in the United States.

W. B. CONKEY COMPANY, 341-351 Dearborn St., CHICAGO.

Route to

Is Also ssed

he of Cover

old Leaf



ote, the cover

CAGO.

