

CIHM/ICMH Microfiche Series.

CIHM/ICMH Collection de microfiches.



Canadian Institute for Historical Microreproductions / Institut canadien de microreproductions historiques



Technical and Bibliographic Notes/Notes techniques et bibliographiques

The Institute has attempted to obtain the best original copy available for filming. Features of this copy which may be bibliographically unique, which may alter any of the images in the reproduction, or which may significantly change the usual method of filming, are checked below.

-

L'Institut a microfilmé le meilleur exemplaire qu'il lui a été possible de se procurer. Les détails de cet exemplaire qui sont peut-être uniques du point de vue bibliographique, qui peuvent modifier une image reproduite, ou qui peuvent exiger une modification dans la méthode normale de filmage sont indiqués ci-dessous.

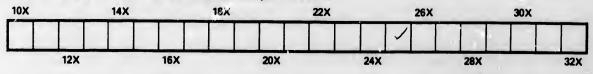
C

s T v

A debrin

X	Coloured covers/		Coloured pages/
2	Couverture de couleur		Pages de couleur
	Covers damaged/		Pages damaged/
	Couverture endommagée		Pages endommagées
	Covers restored and/or laminated/		Pages restored and/or laminated/
	Couverture restaurée et/ou pelliculée		Pages restaurées et/ou pelliculées
	Cover title missing/		Pages discoloured, stained or foxed/
	Le titre de couverture manque	4	Pages décolorées, tachetées ou piquées
	Coloured maps/		Pages detached/
Ľ	Cartes géographiques en couleur		Pages détachées
	Coloured ink (i.e. other than blue or black)/	5	Showthrough/
	Encre de couleur (i.e. autre que bleue ou noire)		Transparence
	Coloured plates and/or illustrations/		Quality of print varies/
	Planches et/ou illustrations en couleur		Qualité inégale de l'impression
	Bound with other materia!/		Includes supplementary material/
	Relié avec d'autres documents		Comprend du matériel supplémentaire
	Tight binding may cause shadows or distortion		Only edition available/
	along interior margin/ La reliure serrée peut causer de l'ombre ou de la		Seule édition disponible
	distortion le long de la marge intérieure		Pages wholly or partially obscured by errata
	Blank leaves added during restoration may		slips, tissues, etc., have been refilmed to
	appear within the text. Whenever possible, these		ensure the best possible image/ Les pages totalement ou partiellement
	have been omitted from filming/		obscurcies par un feuiller d'errata, une pelure
	Il se peut que certaines pages blanches ajoutées		etc., ont été filmées à nouveau de façon à
	lors d'une restauration apparaissent dans le texte, mais, lorsque cela était possible, ces pages n'ont		obtenir la meilleure image possible.
	pas été filméas.		
	Additional comments:/		
	Commentaires supplémentaires:		

This item is filmed at the reduction ratio checked below/ Ce document est filmé au toux de réduction indiqué ci-dessous.



The copy filmed here has been reproduced thanks to the generosity of:


Harold Campbell Vaughan Memorial Library Acadia University

The images appearing here are the best quality possible considering the condition and legibility of the original copy and in keeping with the tilming contract specifications.

Original copies in printed paper covers are filmed beginning with the front cover and ending on the last page with a printed or illustrated impression, or the back cover when appropriate. All other original copies are filmed beginning on the first page with a printed or illustrated impression, and ending on the last page with a printed or illustrated impression.

The last recorded frame on each microfiche shall contain the symbol \rightarrow (meaning "CON-TINUED"), or the symbol ∇ (meaning "END"), whichever applies.

Maps, plates, on rts, 6°c., may be filmed at different reduction ratios. Those too large to be entirely included in one exposure are filmed beginning in the upper left hand corner, left to right and top to bottom, as many frames as required. The following diagrams illustrate the method:



L'exemplaire filmé fut reproduit grâce à la générosité de:

Harold Campbell Vaughan Memorial Library Acadia University

Les images suivantes ont été reproduites avec le plus grand soin, compte tenu de la condition et de la netteté de l'exemplaire filmé, et en conformité avec les conditions du contrat de filmage.

Les exemplaires originaux dont la couverture en papier est imprimée sont filmés en commençant par le premier plat et en terminant soit par la dernière page qui comporte une empreinte d'impression ou d'illustration, soit par le second plat, selon le cas. Tous les autres exemplaires originaux sont filmés en commençant par la première page qui comporte une empreinte d'impression ou d'illustration et en terminant par la dernière page qui comporte une telle empreinte.

Un des symboles suivants apparaîtra sur la dernière image de chaque microfiche, selon le cas: le symbole → signifie "A SUIVRE", le symbole ▼ signifie "FIN".

Les cartes, planches, tableaux, etc., peuvent être filmés à des taux de réduction différents. Lorsque le document est trop grand pour être reproduit en un seul cliché, il est filmé à partir de l'angle supérieur gauche, de gauche à droite, et de haut en bas, en prenant le nombre d'images nécessair. Les diagrammes suivants illustrent la méthode.



1	2	3
4	5	6

étails as du nodifier ar une ilmage

1.5

errata to

pelure, in à

32X

ate the the cases of the end of a



PETITION AND LETTER

OF THE

Great American & Furopean Short Line Railway,


IN REGARD TO THE

COMPLETION OF ITS AIR LINE

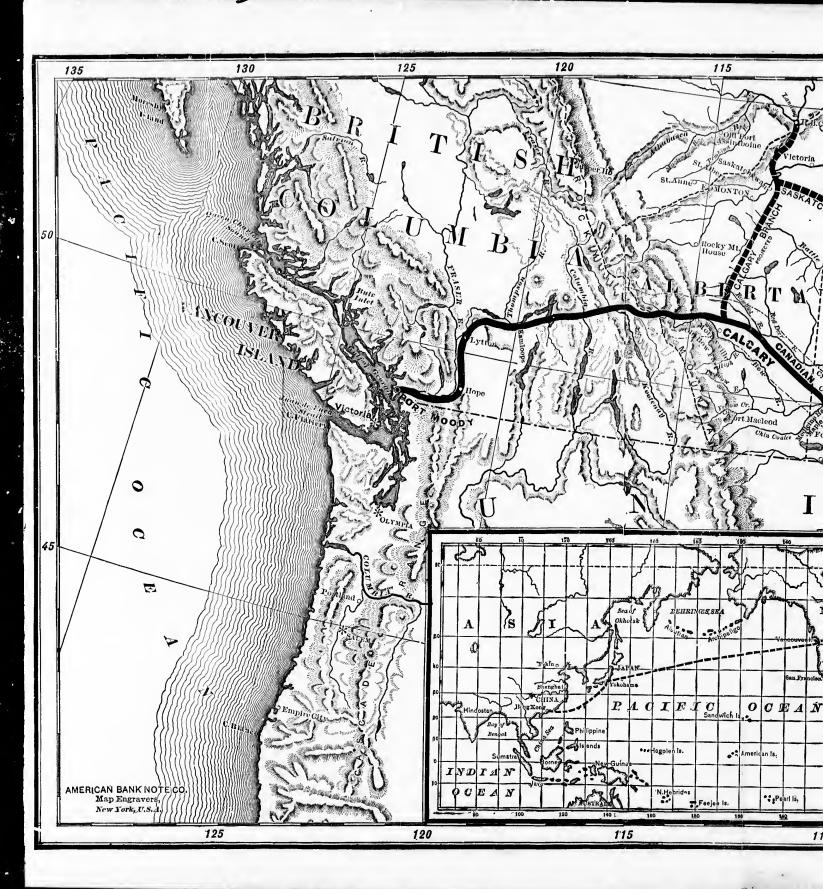
FROM

MONTREAL TO LOUISBURG, C.B.

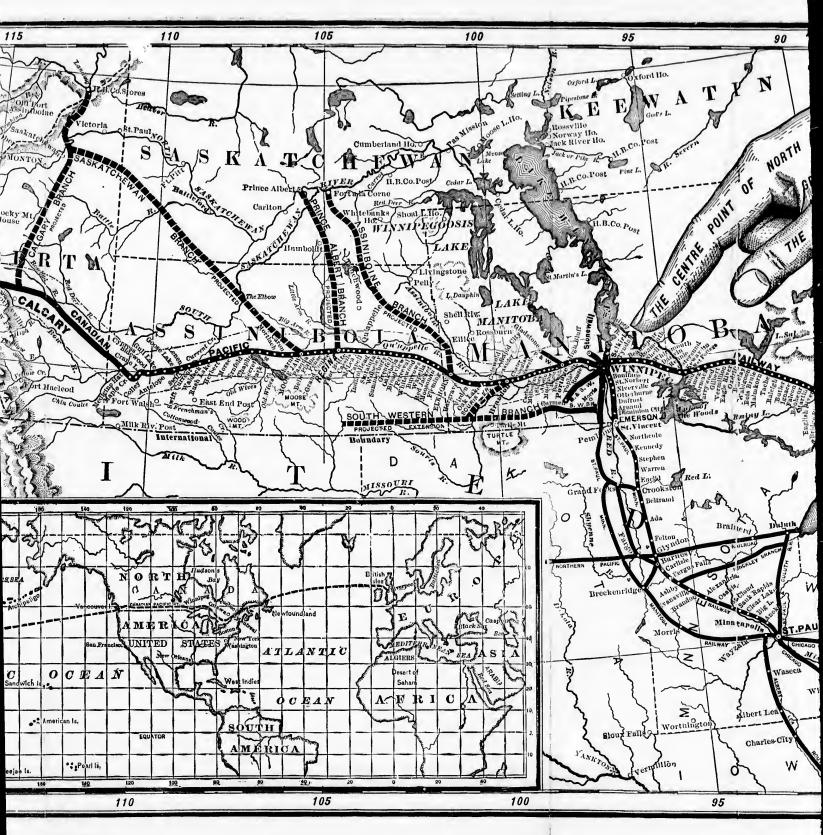
Ottawa, April 18th, 1883.

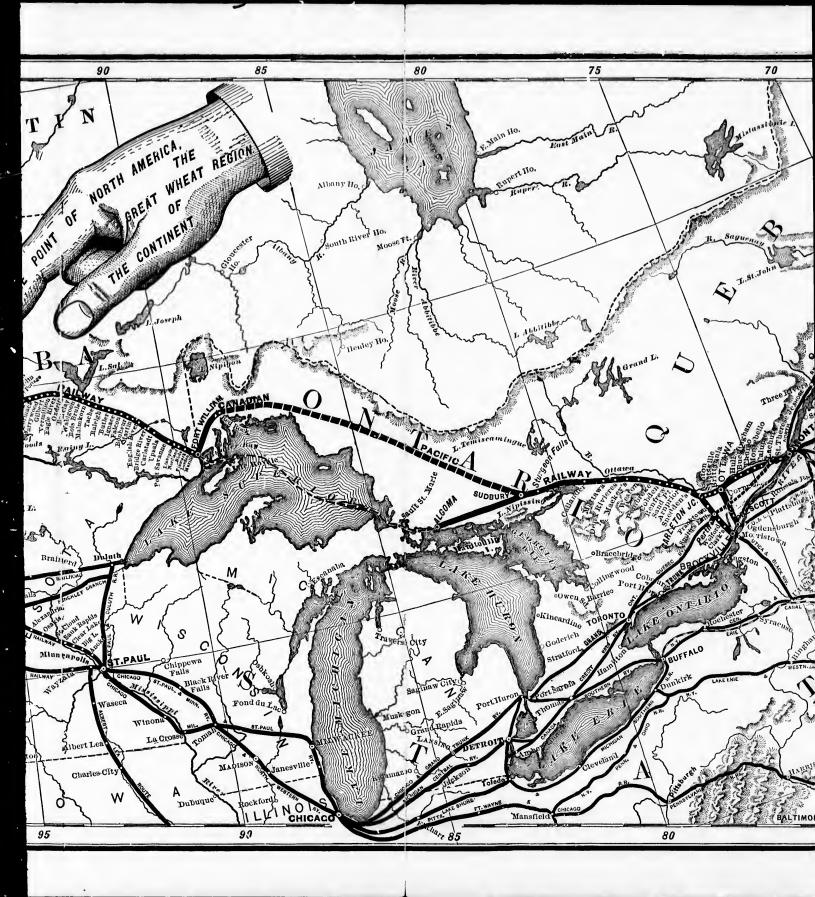


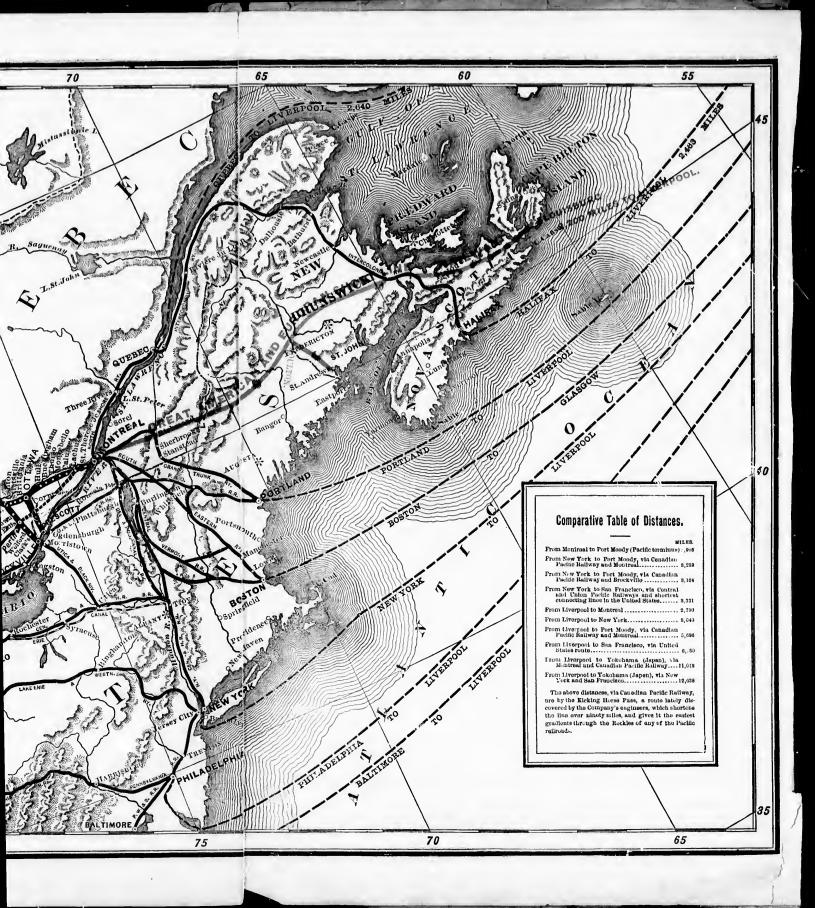




Mr. F









This Company

Ist.---the Domin 2nd.---3rd.---Trunk Air through th Brunswick, Eastern Co Europe; d making the 4th.— foundland meantime forming a c 5th. time, there some 308 n 6th.— wise, and c 7th.—' that your I to connect 8th. ing some 90 on July 28t in operation 10th.---route, as co second only of the Inter A HE.

To HIS EXCELLENCY THE GOVERNOR GENERAL IN COUNCIL.

This Petition of the Great American and European Short Line Railway Company HUMBLY SHEWETH :

1st.—That your petitioner is a Company duly incorporated and organized under an Act of the Dominion Parliament passed 7th May, 1882.

2nd .- That it is also incorporated by an Act of the Colony of the Parliament of Newfoundland.

3rd.—That the object of the said Acts is the formation and construction of a National Trunk Air Line under one management, from the termini of the Canadian Systems at Montrea¹, through the Province of Quebec, across the State of Maine, through the Provinces of New Brunswick, Nova Scotia and Cape Breton, and the Colony of Newfoundland to a point on its Eastern Coast, above the ice and fog limits, thereby giving the shortest and safest transit to Europe; drawing the bonds between the Dominion and Newfoundland closer and closer, and making the Maritime Provinces the great highway between the Eastern and Western Continents.

4th.—That your Petitioner has not sufficient data in regard to the Cape North and Newfoundland portions of its line to undertake their construction at once, but proposes to build in the meantime in the Island of Cape Breton only its branch to Sydney or Louisburg, thereby forming a continuous Air Line from Montreal to Louisburg.

5th.—That the total length of this Air Line is about 764 miles; and that at the present time, there are on different portions of it, but owned and controlled by separate companies, some 308 miles in operation, and 109 miles under construction.

6th.—That your Petitioner proposes to acquire these portions, either by purchase or otherwise, and consolidate them into its own Company.

7th.—That the negotiations for the acquisition of the completed portions are so far advanced that your Petitioner is in a position to begin the immediate construction of the links necessary to connect them.

8th.—Your Petitioner would call your special attention to the fact that it is now constructing some 90 miles of its Railway in Nova Scotia under a contract made with Your Government on July 28th, 1882.

9th.—That by the completion of its Line across Maine, it will connect with Lines already in operation, and become the Royal Mail route to the Maritime Provinces and Europe.

10th.—That the completion of the construction and consolidation of Lines on the proposed route, as contemplated by this Company (Your Petitioner), is of the greatest National importance, second only to that of the Canadian Pacific, and it will be the natural extension of that road and of the Intercolonial to the winter Scaports of the Maritime Provinces.

HE 2810 .G73A46

111050

11th.-Your Petitioner believes that the completion of its system through Cape Breton water have a greater tendency to draw the Colony of Newfoundland into the Dominion than any oth Refe argument that can be used.

 $\mathbf{2}$

12th.—Your Petitioner desires most respectfully to call your attention to the difference overnm between the subsidies granted to the Canadian Pacific, and in fact to all other railways built in times of I hay Dominion, and to the subsidy under which this Company is building and asking for.

13th .-- Your Petitioner therefore prays that you will grant it a cash subsidy to aid in 12 distance The completion of its Lines proportionate to their relative cost of construction, as follows :-- For # construction and completion of those portions of its Air Line between Montreal and Louisbutruction not to exceed 295 miles, the sum of (\$1,200,000) one million two hundred thousand dollaformatic will be distributed as follows :----

Acco a.--In the Province of Quebec, between Marie-ville and Lennoxville, about 55 miles, t to Mont sum of \$3,200 per mile, a total of \$176,000.

b.-In the irovince of New Brunswick, between Fredericton and Bay Verte, about connection At C miles, the sum of \$3,200 per mile, a total of \$384,000.

c .-- In the Province of Nova Scotia, between Bay Verte and Pugwash, about 40 miles, ille and c At L sum of \$3,200 per mile, a total of \$128,000.

d.-In the Island of Cape Breton, between the Straits of Canso and Sydney or Louisbu. O., on t From about 80 miles, the sum of \$6,400 per mile, (as the cost of construction will there be more the f New Bi double the other portions specified,) a total of \$512,000.

At H 14th.—Your Petitioner further prays that you will grant it an adequate Postal subsidy ohn. Th the carriage of Mails, after the completion of its Line to Houlton.

15th .- Your Petitioner further prays that you will grant it free running powers over a the Ver mileage Intercolonial Kailway, between Salisbury and Painsee Junction, at which points it intersects From joins that Railway.

16th .- Your Petitioner further prays that you will grant it a cash subsidy for the constructom them of a Line from a point, either at the Straits of Canso, or on its Line to Louisburg, in the direct the St. From of Whycoqamah and Cape North, not to exceed 30 miles, a sum of \$6,400 per mile, a tota e will run \$182,000. At Me

And your Petitioner, as in duty bound, will ever pray, &c., &c.

alifax. The Great American and European Short Line Ry. sie Verte,

By CHARLES L. SNOW,

Chief Engineer and Gen'l Manager

OTTAWA, CANADA, April 16th, 1883.

į,

rince Edy From instruction

on to the The St izen over

From

pressly fo From t

the harbe

propose The m nexed, ar

irg will be

Cape Breton wirk, on than any oth

Referring to the petition of this Company, asking for certain subsidies, from the Dominion to the differensivernment, to aid in the completion of its projected Railway from Montreal through the Proilways built in tinces of Quebec, New Brunswick, and Nova Scotia, to Louisburg, Cape Breton.

ng for. I have the honor to submit a map of the route with tables showing its length and the saving osidy to aid in the distances over all other existing, projected or possible lines.

follows:—For the route as shown having been adopted by the directorate of my Company, and its concal and Louisbutruction determined upon, provided the aid asked for is granted, I have prepared for your thousand dollarformation a brief statement of the details of its location, and the advantages which we consider will be to the whole Dominion of Canada.

bout 55 miles, t. According to the arrangements which have been perfected, our trains will run out of and to Montreal over the tracks of the South Eastern Railway, as far as Chambly, and make close

Verte, about ponnection with the Canadian Pacific over the new bridge. At Chambly we will acquire the branch which the South Eastern have built as far as Marieabout 40 miles, ille and complete it to Lennoxville.

At Lennoxville we acquire the International Railway as far as constructed to Moose River, Iney or Louisbu, O., on the western border of Maine.

here be more the From this point we will build across the State of Maine to Houlton, on the western border f New Brunswick.

Postal subsidy At Houlton connection will be made with New Brunswick Railway for St. Andrews and St. bhn. The Cistance from Montreal to St. Andrews will thus be 385, against 340 miles to Boston

g powers over a the Vermont Central, and 300 to Portland via the Grand Trunk Railway, but these differences ints it intersects mileage as against our line will be more than compensated by our low grades and flat curves. From Houlton we will run over the New Brunswick Railway to Woodstock Junction, and

for the constructom them acquire the Fredericton Branch of that Railway to Gibson, opposite Fredericton, urg, in the direct the St. John River.

per mile, a tota From Gibson we will build to Salisbury, a Station on the Intercolonial Railway, and thence e will run through Moneton over that Railway to Painsee Junction.

At Moncton we will make connections with trains from Quebec and St. John, and for alifax. From Painsee Junction we will build to the Eastern Border of New Brunswick, near cort Line Ry, are Verte, at which place connection will be made with the Cape Tormentine Railway for rince Edward Island.

W, - and Gen'l Manager - instruction to New Glasgow.

> From New Glasgow we will acquire the Halifax and Cape Breton Railway now in operaon to the Straits of Canso.

> The Straits, at the location of the proposed ferry, are about 2,700 feet wide, are never ozen over and remarkably free from ice. Through cars will be crossed upon boats built pressly for that purpose, as is done at many places in the United States.

> From the Straits of Canso we will build over the most practicable and advantageous route the harbor of Sydney or Louisburg. These ports are already connected by a railway which propose to acquire.

> The miles in operation, under contract and remaining to be built are shown in table "A" nexed, and if the subsidy asked for be granted, the entire line between Montreal and Louisirg will be in operation by January 1st, 1885.

Our Company was formed for the purpose of building and operating a Railway from Montreal to Cape-North, in the Island of Cape-Breton, running a line of steamers thence to Cape-Ray, the nearest point in Newfoundland, and constructing a road across that Island to Bonavista on its extreme eastern coast in order to obtain the shortest possible ocean route to Europe for the transportation of passengers and mails from a point which should be above and beyond the fog and ice limits, that renders the passage which all steamers have to make from off Cape-Race, Newfoundland, to the Atlantic ports, so dangerous.

However it is not the intention of my Company to undertake the construction of the Cape-North and Newfoundland portions of its projected line until further investigations are made in regard to its practical ability, but to acquire and construct the shortest possible line from Montreal to Louisburg, Cape Breton, as marked upon the accompanying map, and it is for that purpose only that assistance is now asked.

I need scarcely call your attention to the fact that at the present day, only that route which insures the shortest and quickest transit can successfully compete with all rivals in the matter of mails and passengers, and up to a certain distance (which is yearly becoming greater) of freight as well. The enormous volume of traffic between Western Canada and Europe will naturally find its way by that route in the case of mails and passengers, which makes the quickest time between the Continents—and in the case of freights by that route which gives the shortest distance to the sea board.

It is with a view of showing the advantages of our Line in these respects that the annexed table of distances "B. & C." is submitted. That table will hold good for all points west of Montreal, as all traffic must pass through that city.

I think that our Line meets the wishes of all Canadians who favor a National Port as compared to an American one and who prefer that Canadian freights, passengers and mails should be shipped and received at their own Ports rather than at those of the United States.

The Maritime Provinces are practically separated, so far as quick Railway transit is concerned, from Western Canada by the geographical intrusion of the State of Maine. Still more by the fact that the shortest routes to the Canadian sea boards (as shown by the map) are occupied in part by separate small companies and being operated for Local purposes they only act as feeders for American roads.

None of those Companies possess the strength necessary to construct the roads which would unite them.

This my Company proposes to undertake, and to acquire as many of those smaller roads as lie in its projected route, to consolidate them into its own system, and to operate them as a National Trunk Line.

You will also observe that, as our road will directly compete with all lines leading to American Ports, its business will be essentially Canadian.

By our route the fine harbors of St. John and St. Andrews will be brought (within a-few miles) as near to Montreal, as the nearest American Harbors of Portland and Boston are to that city—so that similar freight rates can be offered by our road and the business kept in Canadian Territory.

While these Ports will be the natural outlet for Canadian freights, Louisburg which possesses one of the finest land-locked harbors in the Dominion, and open all the year around will be the port for the shipment and reception of mails, passengers, and express freights to and from Europe. By our line the Island of Cape Breton will be given a railway communication with the rest of Canada, and its wonderful mineral deposits open for development, but this can only be afforded them—from a commercial point of view—by a Company building and operating as we propose a great through line.

Assuming that railway travel is faster than steamer in the proportion of three to one, and the speed of an express mail train at 45, and that of a steamer at 15 miles per hour—such a train would run from Louisburg to Montreal in 17 hours, while a steamer would take 70 hours. That is, if a steamer bound for Montreal would touch at Sydney or Louisburg to land her mail and passengers, they would be in Montreal 53 hours, or over two days ahead of that steamer. The converse is also true as mails and passengers would be enabled to leave two days after a steamer had left Montreal and catch her at Sydney or Louisburg while she is coaling there.

In like manner in a steamer bound for St. John or St. Andrews, mails and passengers landed at Louisburg would reach Montreal in 26 hours, and if bound for Halifax, 17 hours quicker than if landed at those Ports.

Comparing our line and time from Louisburg with the present ones from Halifax, as a winter route for mails and passengers, you will ascertain that we will save 29 hours in their transit to and from Montreal.

Ist-Because we will join the railway systems of Central with Eastern Canada by the shortest possible line.

2nd—Because we will open the ports on her own scaboard nearest to her railway and commercial centres for the shipment and reception of her freights.

3rd—Because we will create in her territory the universal route and short line for mails and passengers to and from Europe.

4th-Because we will bring all the Capitals of her Maritime Provinces the nearest possible to her own Capital.

5th—Because we will complete the complement of her Pacific Railway to the Atlantic Ocean and form with it a grand continuous and short railway line between the most extreme ports in her Dominion.

6th-Because our line will produce and promote a great expansion of trade of all kinds between Western Canada and the Maritime Provinces.

Hoping then that the Government may consider the completion of a trunk line of 800 miles of railway in its territory as proposed by us of sufficient national importance to grant the aid asked for.

I have the honor to be

Most respectfully

Your ob't servant.

PUGWASH, N. S., April 17, 1883.

CHARLES L. SNOW,

Chief Eng. and Gen. Manager -

Gl. Am d. Eu. Short Line Ry.

TO THE HON, SIR CHARLES TUPPER, K.C.B.

Minister of Railways and Canals.

5

TABLE "A,"

6

Miles in Operation, under Contract and to be Built, to complete Air Line between MONTREAL and LOUISBURG.

Division.	From	То	Length of Division.	*Miles in Operation,	Miles under Construction,	Miles to be Completed,	Total Distances from Montreal.
	Montreal		163 130	90	73	120	163
New Brunswick	Moose River, P.O Houlton	Baie Verte	221	108		130 113	293 514
	Baie Verte Canso		170 80	80	60	30 S0	684 764
		Totals	761	278	133	353	- 764

Total in operation Jan. 1st, 1884 411

Balance to complete..... 353

TABLE "B."

Comparative Statement of Distances of present and proposed Routes

BETWEEN

	MONTREAL		ST. ANDREWS,	LIVERPOOL.
Via a a a	G. T., I. C. Ry., St. John and Grand South G. T., I. C. Ry., Rivière du Lenp and N. F G. T., (Danville Jimetion) B: M. and N. B Megantie Route, (Mattawankerg), B. M. un Gt. A. and E. Short Line , (Houlto	Ry Ry	. 562 6 . 544 4 . 370 4	WLES, 3,565 3,293 3,274 3,100 3,115
Via 	MONTREAL G. T. and I. C. Ry.,	. Ry. John and Maine Maine	588 4 585 " 412 "	LIVERPOOL. 3,485 3,328 3,325 3,152 3,150
Vin ä u u	MONTREAL (J. T. and I. C. Ry., Rivière du Loup, N. B. E and E. S. L. Ry., and E. S. J. Ry., (J. T., Boston and Maine, St. J. and M., and Megantic Route, B and M., St. J. and M., a Gt. A. and E. Short Line Ry	y. (Woodstock Junction,) and <i>Grt. A</i> 1 I. C. Ry nd I. C. Ry	. 610 . 675 . 512	
Via " "	MONTREAL ⁴ Intercolonial Railway Grand Teunk and St, John Rivière du Loup, Gt. A. and E. S. L. Ry, a Megantic Route, and St. John and I. C. Ry, Gt. A. and E. Short Line and I. C.	nd I. C. Ry.	, 862 " , 800 " , 700 "	LIVERPOOL. 3,325 3,342 3,280 3,180 3,133
Via a	MONTREAL 1. C. Ry, and Truro ⁶ ⁶ Oxford and <i>Gt. A. and E. S. L.</i> Rivière du Loup and <i>Gt. A. and E. S. L.</i> Gt A. and E. Short Line Ry		, 964 ** , 890 *	LIVERPOOL. 3,234 3,204 3,130 3,004

TABLE "C."

Distances saved by GREAT AMERICAN & EUROPEAN SHORT LINE over Existing Routes.

BETWEEN .		Vin Shortest Present Route.	Via Gt. A. & E. S. L.	Miles saved.	
Montreal	and	Fredericton	561	379	188
44		St. Andrews.	544	005	
	66	St Labo		385	159
**		St. John.	585	410	175
		Moneton	666	174	190
**	"	Charlottetown, P.E.I. (Cape Tormentine)	784		
	66	Pinton		543	241
"		Pieton	834	581	253
		namax	845	653	192
"	"	Louisburg or Sydney	994	764	230

