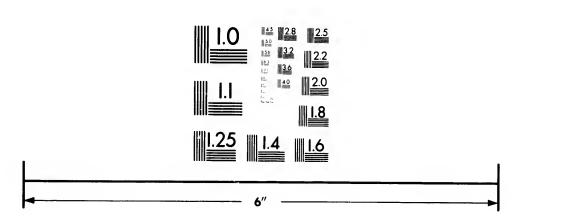
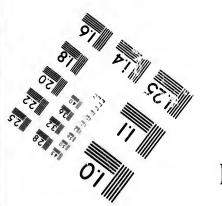


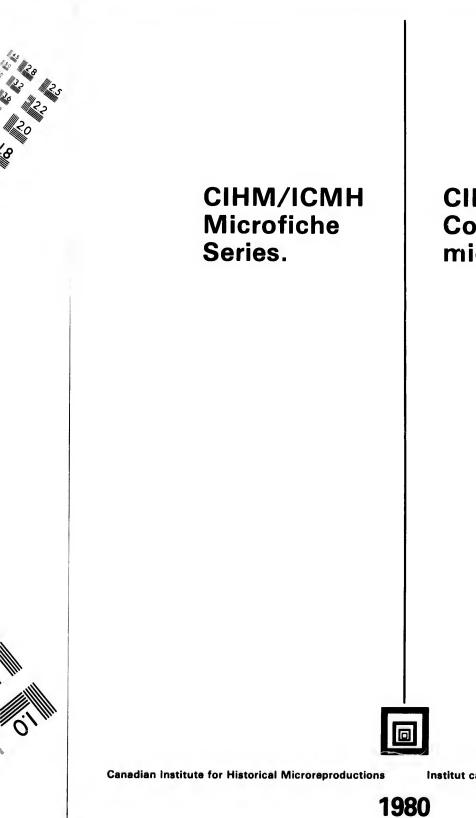
IMAGE EVALUATION TEST TARGET (MT-3)





Photographic Sciences Corporation

23 WEST MAIN STREET WEBSTER, N.Y. 14580 (716) 872-4503 Ca



CIHM/ICMH Collection de microfiches.

Institut canadien de microreproductions historiques

Technical and Bibliographic Notes/Notes techniques et bibliographiques

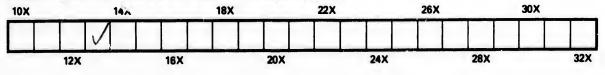
The Institute has attempted to obtain the best original copy available for filming. Features of this copy which may be bibliographically unique, which may alter any of the images in the reproduction, or which may significantly change the usual method of filming, are checked below.

.

L'Institut a microfilmé le meilleur exemplaire qu'il lui a été possible de se procurer. Les détails de cet exemplaire qui sont peut-être uniques du point de vue bibliographique, qui peuvent modifier une image reproduite, ou qui peuvent exiger une modification dans la méthode normale de filmage sont indiqués ci-dessous.

	Coloured covers/		Coloured page 3/
	Couverture de couleur	\leq	Pages de couleur
	Covers damaged/		Pages damaged/
	Couverture endommagée		Pages endommagées
_	• · · · · · · · · · · · · · · · · · · ·		Pages restored and/or laminated/
	Covers restored and/or laminated/		Pages restaurées et/ou pelliculées
	Couverture restaurée et/ou pelliculée	<u> </u>	rages lestaurees et ou periodies
	Cover title missing/		Pages discoloured, stained or foxed/
	Le titre de couverture manque		Pages décolorées, tachetées ou piquées
	Coloured maps/		Pages detached/
	Cartes géographiques en couleur		Pages détachées
	Coloured ink (i.e. other than blue or black)/		Showthrough/
	Encre de couleur (i.e. autre que bleue ou noire)		Transparence
	Coloured plates and/or illustrations/		Quality of print varies/
	Planches et/ou illustrations en couleur		Qualité inégale de l'impression
	Bound with other material/		Includes supplementary material/
	Relié avec d'autres documents		Comprend du matériel supplémentaire
	Tight binding may cause shadows or distortion		Only edition available/
	along interior margin/		Seule édition disponible
	La reliure serrée peut causer de l'ombre ou de la		
	distortion le long de la marge intérieure		Pages wholly or partially obscured by errata
			slips, tissues, etc., have been refilmed to
	Blank leaves added during restoration may		ensure the best possible image/
	appear within the text. Whenever possible, these		Les pages totalement ou partiellement
	have been omitted from filming/		obscurcies par un feuillet d'errate, une pelure,
	Il se peut que certaines pages blanches ajoutées lors d'une restauration apparaissent dans le texte,		etc., ont été filmées à nouveau de façon à
	mais, lorsque cela était possible, ces pages n'ont		obtenir la meilleure image possible.
	pas été filmées.		
	Additional comments:/		
	Commentaires supplémentaires:		

This item is filmed at the reduction ratio checked below/ Ce document est filmé au taux de réduction indiqué ci-dessous.



Th to

Th pc of fil

Or be th sid ot fir

si: or

Th sh Tl w M

er be riç

re m The copy filmed here has been reproduced thanks to the generosity of:

Library Division Provincial Archives of British Columbia

The images appearing here are the best quality possible considering the condition and legibility of the original copy and in keeping with the filming contract specifications.

Original copies in printed paper covers are filmed beginning with the front cover and ending on the last page with a printed or illustrated impression, or the back cover when appropriate. All other original copies are filmed beginning on the first page with a printed or illustrated impression, and ending on the last page with a printed or illustrated impression.

The last recorded frame on each microfiche shall contain the symbol \longrightarrow (meaning "CON-TINUED"), or the symbol ∇ (meaning "END"), whichever applies.

Maps, plates, charts, etc., may be filmed at different reduction ratios. Those too large to be entirely included in one exposure are filmed beginning in the upper left hand corner, left to right and top to bottom, as many frames as required. The following diagrams illustrate the method:



L'exemplaire filmé fut reproduit grâce à la générosité de:


Library Division Provincial Archives of British Columbia

Les images suivantes ont été reproduites avac le plus grand soin, compte tenu de la condition et de la natteté de l'exemplaire filmé, et en conformité avec les conditions du contrat de filmage.

Les exemplaires originaux dont la couverture en papier est imprimée sont filmés en commençant par le premier plat et en terminant soit par la dernière page qui comporte une empreinte d'impression ou d'illustration, soit par le second plat, selon le cas. Tous les autres exemplaires originaux sont filmés en commençant par la première page qui comporte une empreinte d'impression ou d'illustration et en terminant par la dernière page qui comporte une telle empreinte.

Un des symboles suivants apparaîtra sur la dernière image de chaque microfiche, selon le cas: le symbole → signifie "A SUIVRE", le symbole ♥ signifie "FIN".

Les cartes, planches, tableaux, etc., peuvent être filmés à des taux de réduction différents. Lorsque le document est trop grand pour être reproduit en un seul cliché, il est filmé à partir de l'angle supérieur gauche, de gauche à droite, et de haut en bas, en prenant le nombre d'images nécessaire. Les diagrammes suivants illustrent la méthode.



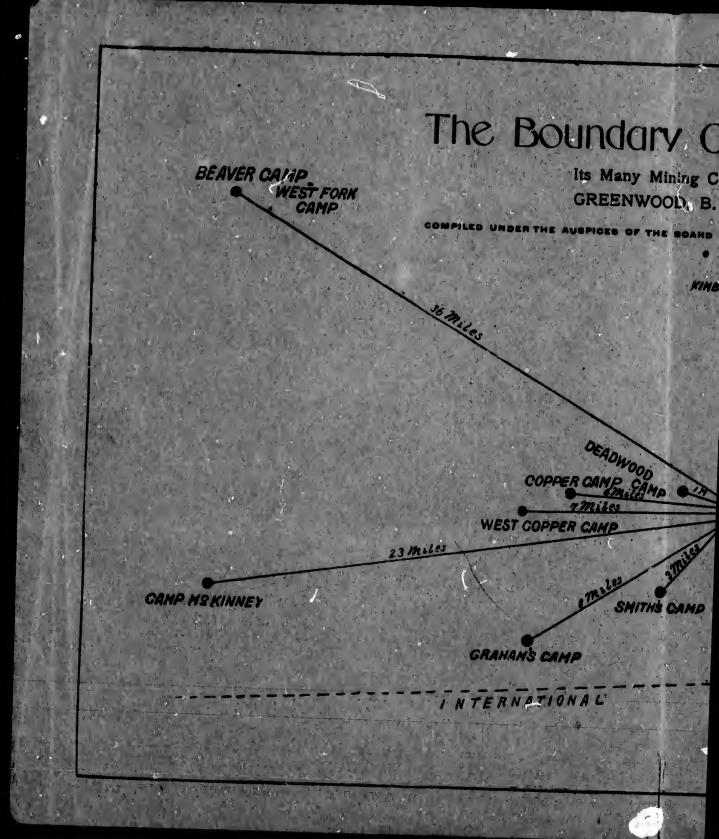
1	2	3
4	5	6

ails du difier une nage

rata D

elure, à

32X



dary Country

Many Mining Camps and their relation to ENWOOD, B. C.

FASS CREEK ES OF THE BOARD OF TRADE OF GREENWOOD. CAMP KINBERLY CAMP LONG LAKE PROVIDENCE CAN CAMP SUMMIT CAMP BROWNS CAMP 12 miles striles " Ailer miles 10 miles WELLINGTON CAMP ADWOOD 6m2203 GREENWOOD CAMP. 4/3miles SKYLARK CAMP iles MP T Miles SMITH'S CAMP GRE GENTRAL CAMP BOUNDARY SPOKANE ENG. CO.

In all a largel conditions of the condition of the concentration and sidered a sidered

÷.

With advanta

BOUNDARY DISTRICT

CITY OF GREENWOOD

TN all new mining districts the location of business centres are largely, if not altogether, determined by natural and economic conditions, and whatever enterprising men and capital combined may do to temporarily stimulate the growth of townsites they cannot alter or overcome natural tendencies of business to concentrate at the most favorable points. Geographical rela-tion and general easy access to the various mining camps, considered as a whole, must be regarded as the controlling factors. just as Nelson has become the commercial centre of East and West Kootenays, and Rossland, a mining town and a mining center, with their futures in all probability determined as such. It is claimed for Greenwood that it occupies just such a position in relation to the whole of the great Boundary District, and of the new country developing west of it as far as Hope Monutain. It is the very centre of the big mining camps of Boundary District, so situated, in fact, that if a stream of water were set flowing from any of them it would find its way to Greenwood, and it is near enough to the big country west of the Kettle River to command the trade of the whole of it when developed.

A Mining and Trade Center.

With respect to such considerations, Greenwood has already the advantage of a good start. It is established, and is well on the

way. But in addition to that, it possesses, by virtue of its position, the advantages of combining in its future the possibilities of a mining as well as of a trade centre, or, in other words, of becoming a Rossland and a Nelson in one. That is to say, it is situated locally adjacent to the principal mining camps of the Boundary District, of which it is now admittedly the center, and has a commanding position in relation to the prospective trade of the whole country already referred to. It has wholesale houses which do a large business in supplying minor points in the district; it has the branches of three of the leading banks of the Dominion, where practically all the banking of the surrounding country is done, and it is likely to have in the near future a wholesale depot for mining material and supplies, with machine shops and foundry in conjunction. In addition to the smelter already being crected by the B. C. Copper Co. in Greenwood, smelters will be erected a few miles away, at Midway, and at Boundary Falls and at Grand Forks as soon as mining development warrants.

Greenwood's Position.

To be more explicit in regard to the position of Greenwood, it may be stated that it is situated on Boundary Creek, about nine miles from where that now well-known stream enters the Kettle River at Midway. It was from this somewhat insignificant stream that the whole country from Christing Lake to the K cttle River, on the west, has come to be known as the Boundary District-in itself a significant fact, because it was the almost phenomenal and incredible extent of the ore deposits in the mountains on either side of the creek surrounding (Freenwoodthat has determined the future of this section of British Columbia, and given to it its general character as a miner: 1-producing area. The Boundary country is as well known to the mining world now as Trail or the Slocan. The valley is from a quarter to a mile wide, and it was, to quote a recent publication, at the point where Twin Creek joins Boundary Creek that "Robert Wood, a pioneer of the province and an enterprising business man, when he came in from Vernon, decided the trade of the surrounding mining camps could be diverted." Elsewhere is described somewhat fully the various mining camps, the mineral

179258

characteristics of the district, and the geographical relation of this city thereto. Its position and natural advantages have been its standing advertisement to the world, and it has grown and prospered substantially. Every mine and mining camp will be the nucleus of population in proportion to the size of the payroll, and every town in connection in the Boundary country means just so much more population tributary to Greenwood, which will in the future more or less depend upon these smaller towns for its trade. Such places as Eholt, Phenix, Summit City, Boundary Falls etc., which are springing into existence, owing to their proximity to mines, or to a smelter, have all more or less prospects of becoming towns in reality as well as in name, and the more snecessful they are as towns the greater will be Greenwood's future. The citizens welcome the advent of all the towns that the district can support, and the mines are sufficiently rich to create an immense population in time, because in the very nature of things they will not be rivals to Greenwood, but rather accessories to its growth.

Some History.

Otto Dillier pre-empted the present townsite of Greenwood in August, 1894, and his interests were secured by Robert Wood, one of the owners of the townsite and the legitimate "Father" of the city. He surveyed the site, built roads to the principal mining camps, crected a hospital, and graded streets, expending large sums of money in general improvements. Since then the progress has been steady and uninterrupted-greater probably during the past six months than ever before, the population having doubled in that time. The means of communication which the city and district have had to depend upon up to the present is that primitive one, the stage. Stage lines were established as the country has opened up in various directions, but the principal means of ingress and egress was via Bossburg and Marcus, on the Spokane Falls and Northern railway, in Washington, passing Cascade City and Grand Forks en route on the one side; and by way of Penticton, where connection is made with the C. P. R. system in British Columbia, travelling through Midway, Rock Creek, Camp McKinney, on the other. The old Dewdney trail passes through from the Coast to Fort Steele near Greenwood, but has never been used of late except as a trail for pack horses and prospectors. All supplies, mining machinery and freight of whatever nature have been hauled in by freighters from either of the two extremes mentioned at a rate of freight varying from 1½ to 3 cents per pound. From Bossburg it is 60 miles and from Pentieton it is 100 miles to Greenwood, so that some of the difficulties of pioneer life and some of the obstacles to development may be understood and appreciated. Under such circumstances the rise and growth of Greenwood from a cipher of four years ago to a city of 2,500 at present is not a record to be ashamed of.

In Relation to Railways.

Recently, the construction of a railway into the district and through the city itself has had a stimulating effect undoubtedly. and has done much to assure its future. The Columbia and Western, which is part of the C. P. R. system in B. C., is really an extension of the line from Rossland to Trail by way of Robson. on the Columbia River, and westward south of Christina Lake, and generally along the line of the International Boundary, with Penticton, or more properly Vernon, in the Okanagan Valley, as the ultimate terminus. The railway is constructed an far as Midy ay, aine miles from Greenwood, at present, and the grading and track-laving are completed as far as that point with trains running into Greenwood. The Canadian Pacific Railway Company has built branch lines to all the principal mining camps in the vicinity of Greenwood, so that the products of the mines may be shipped to the smelters as soon as the main line itself is completed. The fact is in itself the best guarantee of the prospeets and the bona fides of the camps in question. All the country west of Greenwood as far as Hope, on the main line of the C. P. R., is richly mineralized, and now that prospectors are pouring through it and capital is becoming interested, railways are sure to follow in their wake. There is, therefore, every reason to conclude that Greenwood will ere long have several lines of railway to further its interests as a distributing centre. Some of the richest prospects in gold and copper yet found in British Columbia have been uncovered in Similkameen, besides the placers in that district are rich in gold and platinum. Then, again, up the North and West forks of the Kettle River, and the country betwee prospeattenti in, im descrift one, is topogra as Bo centre, establi

Gr levei, v of the i salubri class h of larg wholes and for mile i and a f and res tial an in pro ample with th is conn local to represe North ness in passed the del premiu gregati nite fo higher the dis ack horses freight of rom either ying from s and from f the diffivelopment umstances four years shamed of.

istrict and doubtedly. mbia and ., is really of Robson, tina Lake. dary, with Valley, as an far as h grading vith trains Iway Comc camps in mines may line itseif of the pros-I the coune of the C. re pouring is are sure reason to es of rail-Some of the 1 Columbia ers in that n, up the ie country between and north of them, which is all tributary, excellent prospects and great bolies of rich ore have been discovered, and attention is being directed thither, and as soon as railways are in, important developments will take place. All the country described, or rather referred to in a general way, is practically one, is in the same mineral belt, possesses similar climatological, topographical and metallurgical conditions, and will all be known as Boundary. Its trade will be controlled by one important centre, and Greenwood is just far enough west with its already established connections and forward growth, to be that place.

What Greenwod Possesses.

Greenwood is pleasantly situated about 2500 feet above sea level, with a climate which partakes of the general characteristics of the interior plateau of British Colambia, which is invariably salubrious and pleasant. It has two newspapers, several firstclass hotels, several sawmills and brickvards, besides a number of large firms, doing, as has already been stated, a jobbing and wholesale as well as a retail trade. There is a good public school and four churches. Three of the main streets can be extended a mile in a straight direction. Water works have been installed, and a fire brigadelias been organized. All the business blocks and residences are frame buildings, many of them quite substantial and ornate in appearance; but brick and stone buildings are in process of erection, and for such class of structures there is ample material easily available. The city has communication with the outside world by means of long distance telephone, and is connected by two lines of telegraph as well. It has also two local telephone systems, with a third in prospect. The banks represented are the Banks of Montreal, Commerce and British North America. Nearly all the insurance companies doing business in Canade have their agencies here. A by-law has been passed to provide for the inauguration of an electric light plant, the debentures in connection with which have been sold at a premium. Numbers of families are coming in, so that that aggregation known as society is rapidly being crystalized into definite form, and home life is beginning to be felt. Living is not higher than the average in the interior towns, notwithstanding the disadvantages in the way of communication. With the advent of the railway, the social organism will have been fully developed. The city has already that adjunct of city life, "The Club," well appointed and possessing a large membership.

Progress From Larly Days.

Boundary Creek was known in the early sixties at the time of the Rock Creek excitement. It was prospected, and quantitities of gold were found and taken away, but it did not prove rich enough to satisfy those early miners, who flocked hither and thither searching for Williams Creeks and Klondikes. As usually occurs, however, a few of the pioneer prospectors who came for gold took up ranches and settled here and there along the Kettle River Valley, in which frequent beautiful and fertile stretches of land are found.

The first quartz locations were made in 1886, but after that. things moved along slowly until 1896, when a sudden awakening, took place and prospectors came in from all sides, and many claims were staked in all the camps. At lirst, however, notwithstanding the big showings on the surface, very few mining men took stock in the camps about Greenwood. They were too low grade, and there was then but little prospect of a railway coming to make treatment at a low rate possible. Some of the biggest properties now being developed were passed over by prospectors as practically valueless. Most of them were re-steaked after being abandoned. It is a characteristic of the ore bodies in this district that they usually improve in value with depth, and this particularly the case with such mines as the Mother Lode, the bond on which was frown up because of the low values revealed in the surface ore. Finally capital began to come in, and deep sinking was undertaken, with the result which we see to-day.

BOUNDARY MINING CAMPS.

The Boundary Creek Mining District (popularly, although not officially so-called) embraces that portion of the province of British Columbia included between the North Fork of Kettle river on the east, the Main Kettle river on the west, the international boundary on the south and extending northwail about twenty miles in all some four hundred square miles of territory, drained by the Kettle river and its numerons tributaries. Greenwood is the centre of the district.

Topography.

Topographically, the district consists of a series of low rounded hills, greatly in contrast to the precipitous, rugged peaks of the Kootennys, having a general northerly and southerly trend, and seldom reaching an altitude of over 5,000 feet above sen level, cropting in the northermost mountains, where the peaks are higher. These mountain peaks are goperally well timbered, and numerous small streams come down their valleys and gullies, thus affording good timber and water for mining purposes. Through the district, and more especially on the south and east slopes, many of the hills are covered with bunch grass ranges, giving good food for stock, while in the larger river valleys grain, vegotables and fruits are raised.

Geology.

Extending up Boundary creek for several miles above Greenwood and one mile south are the hornblende-granite rocks. These granites are found on the east and west sides of the creek, piercing the schists, quartities and crystalline limestones, which are found flanking them on the east and west. Further west are the sandstones and shales in which occur the coal seams of Kettle river. Numerous dykes of diorite, porphyry and other eruptive rocks are found crossing these granites and schists, usually in an easterly and westerly direction.

Deadwood Camp.

Deadwood camp lies between two mid three miles west of Greenwood, and is reached by wagon road. As in many of the other camps, the ore here is principally chalcopyrite, carrying gold and silver values, although a few of the well-known properties here show but a little copper, and consist of nearly all iron pyrites carrying good gold values. Some of the ore bodies in this eamp are of large extent and high assay value, and are showing up most satisfactorily under development. This undoubtedly will become one of the great copper-gold camps of British Columbia.

One of the best known in the district and the most developed property in this camp is the Mother Lode. This property has been steadily developed since the spring of '96. The immense ore body disclosed thereby has been so satisfactory that the owners, the B. C. Copper Co., have started the construction of a 250-ton smelter in Greenwood. This is to be completed in six months. Several notable strikes of copper ore have been made on this property since. Among the other well-known preperties are the Sunset and Morrison, npon which recent strikes have been made, and the Backhorn.

Copper Camp.

Copper camp is situated at the head of Copper creek, at a distance of six miles from Greenwood. The copper deposite here occur in contact with lime and porphyry and show large surface outcrops of iron oxide (red hematite) and quartz; in some cases native copper, caprite and copper glance are distributed through this capping more or less uniformly. Some excellent copper valnes are obtained in this camp. King Solomon and Big Copper are the best known claims in Copper camp.

Smith's Camp.

Smith's camp is from two to three and one-half miles south

nd we dest he ore ride, p conside The which e propert

Gra of Kettl wood. camp, g Som kotably

Wh easterly line, T ores, ca tetrahed lirst clas ing assa second c with son ing of t are the the Copper-g

Wel Greenwe here is c ore' bod arens, a serpenti es, which r west are s of Kettle eruptive ally in an 1.1

es west of my of the , carrying yn properly all iron lies in this re showing doubtedly of British

developed operty has immense that the truction of eted in six opeen made properties rikes have

reek, at a posits here rgo surface some cases al through copper val-Big Copper

miles south

nd west of Greenwood. It holds the distinction of baving the dest continuosly held claim in the district—the "Nonsuch." he ores in this camp occur in veins from one foot to eight feet ide, giving good values, and in some case high silver values, considerable amount of development has been done here.

The Republic group, a free milling quartz property, on which considerable work has been done; and the Ruby, a copper property, are the well known properties of this camp.

Graham's Camp.

Graham's camp is situated one and a half miles north of Kettle river and about ten niles southwesterly from Greenwood. There are some extensive surface showings of ore in this camp, giving high copper values, with some gold and silver.

Some very fine copper ore has been taken from this camp, notably from the Texas, Bruce and Lygia.

White's, or Central Camp.

White's or Central camp, is situated about six miles southeasterly from Greenwood, and near the international boundary line. The ore is in two general classes, i. e., the silicious or quartz ores, entrying gold and silver in galena, blende, pyrites and tetrahedrice, and the heavy sulphide ore carrying copper. Of the tirst class, the ore occurs in veins up to ten feet in width, and giving assays up to \$40 gold and 200 onnees silver per ton. Of the second class, the ore bodies are large and give good copper values, with some gold.

• Of the quartz ore class the No. 7, Jack of Spades, and Mabel are the best known.

The Lincoln, City of Paris, and Lexington are typical of the copper-gold ores of the camps.

Wellington Camp

Wellington camp eight and one-half miles southeasterly of Greenwood, is reached by a good wagon road. The country rock here is of a dark feldspathic nature, while some of the principal ore'bodies' occur in gabbro, which appears in quite extensive areas, and in the case of the Winnipeg vein, the enclosing rock is septentine; this, however, is merely an altered gabbro. The ores in Wellington camp carry good gold values, as high as \$1,000 gold per ton have been obtained, and some of the ores carry considerable copper.

The ord is massive pyrrhotite with some copper pyrites, quartz and mispickle. The Golden Crown and Winnipog are the best known and most developed chains here. The ore bodies are from two to eight feet wide and of a high grade gold value.

Greenwood Camp.

Greenwood, camp showing the most development, and probabthe best known camp in the district, lies six miles east of Greenwood City, and at an elevation of 2,000 feet above the 5×40 . The ore of this camp occurs in large bodies, and in nearly al cases shows with any depth a general sameness of appear 5×40 . i.e., chalcoyrite with hematite (micacors iron), and some from pyrites mixed with calcite and some quartz in a greenish eruptive rock, showng considerable alteration and sometimes having a schiscose structure. In some cases the ore bodies along their trend are capped with magnetic iron-oxide through which is disseminated in varying quantities (though as a rule small percentages) copper pyrites.

From development thus far carried on, it appears that these ore bodies occur in contact with line and dio ω , that have a general northorly and southerly trend, and an ω^{*} , end, i.e., From a large number of surface assays taken precisionally from Greenwood properties, it can be said that one to ten per cent. copper, \$1 to \$10 gold and one to six ounces silver, give a close valuation of surface ore; three to five per cent. copper, and \$1 to \$15 gold has been obtained from some of the claims upon average sampling of sever feet of ore. Some very high grade ore is found in this camp, assays giving from 15 to 20 per cent. copper and up to \$150 gold per ton. Some of the ores in the camp are self-fluxing, possessing the required percentage of iron, silica and line, and all will be well adapted for smolting.

About 300 men are employed in the mines of this camp, and work on an extensive scale is being carried on by the Dominion Copper Co., and the Granby Consolidated Co. Here are located the Knob Hill, Old Ironsides, Brooklyn, Stemwinder, Victoria, Show Shoe, Gold Drop, War Eagle, and Monarch, all well known properties.

Sammit Camp

is situated about eight mlles north-east of Greenwood. This camp is famous for its copper ores. The B. C. property, which is owned in Montreal, gives promise of heing one of the biggest and richest copper mines in the West. The ore body is very wild and consists of solid copper pyrites and pybrrhotite, carrying from 10 to 16 per cent, copper, and 8 to 10 ozs, silver per ton. There have been taken out in development 10,000 tons of copper ore that will curry 12 per cent, copper. There are in this camp some very promising copper properties, on many of which development is proceeding. The C. &. W. R. in building its spars through this camp, cut through some fine ore bodies, notably on the Oro Denero and Emma. The B. C., R. Bell, and Oro Denero are the principal properties here.

North of Summit camp about two miles is Pass creek along which some noteworthy discoveries of copper have I en made. The best nown being probably the Rathmullen; adjace , to this are also the Seattle and Pathlinder.

Long Lake Camp.

Is situated north of Greenwood about seven miles. The first discovery was made there in May, 1889. The ore is quartz with various sulphides and tellurides and free gold occurring in vens from two to eight feet wide. The most extensively developed property is the Jewel, in which 11,000 tons of ore has been blocked out. Among other well-known claims may be mentioned the Lakeside, Enterprise, North Star and C. O. D.

Other Camps.

Skylark camp adjoins Greenwood on the east and southeast, and embraces about eight square miles of territory. Here are located some very rich claims. The richer ores occur in small veins, usually from a few inches to a foot or fifteen inches in width, and assay values run up to \$300 gold and silver per ton. Shipments have been made from several claims in this camp.

Providence camp lies adjacent to Greenwood, the claims lying on both sides of Boundary creek, and extending northward a mile or so above the town. The veins in this camp as a rule are small but of very high grade. They are found in the hornblende granites and altered sedimentary rocks. Shipments of ore from Providence camp have been made to American smelters, yielding high gold and silver returns. The Gold Bug, the property of the Boundary Mining and Milling Co., is now shipping high silvergold ore.

Seven miles up Boundary creck by wag ϵ tool is Kimberiy camp. A large number of claims have been located in this camp, but as yet development has gone or in only a small way, as no large companies have taken hold here, the ore here generally is heavy sulphides (copper and iron), and some pyrrhotite.

In West Copper camp, nine miles northwest of Greenwood, a number of claims have been located. The ore is arsenical pyrites in a silicious gaugue, giving gold assays up to \$36 per ton.

A very promising country is being opened up in the upper reaches of the Main Kettle River. In the vicinity of beaverton on the West Fork are some exceptionally flue showings on which developments will be carried on this winter. At Canyon Creek on the Main Kettle are extensive deposits of ispinickle and north of this again is the "Lottie F," a very rich copper prospect. This country is comparatively in its infancy but is attracting a great deal of deserved attention.

Wagon roads are being built connecting it with Greenwood and in the very near future much more will be known of this region.



e from elding of the silver-

oberly camp, ta na lly is

ood, a writes

upper serton which Creek and prosacting

1wood f this

