CIHM Microfiche Series (Monographs) ICMH
Collection de
microfiches
(monographies)



Canadien Institute for Historicel Microreproductions / Institut canadien de microreproductions historiques

(C) 1995

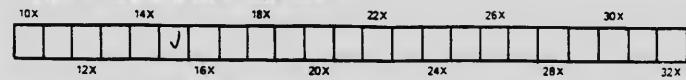
Technical and Bibliographic Notes / Notes technique et bibliographiques

The Institute has attempted to obtain the best original copy available for filming. Features of this copy which may be hibliographically unique, which may alter any of the images in the reproduction, or which may significantly change the usual method of filming are checked below.

L'Institut a microfilmé le meilleur examplaire qu'il lui a été possible de se procurer. Les détails de cet exemplaire qui sont peut-être uniques du point de vue bibliographically unique, qui peuvent modifier une image reproduite, ou qui peuvent exiger une modifications dans la méthod en normale de filmage sont indiqués ci-dessous.

	Coloured covers /		Coloured pages / Pages de couleur
۳	Couverture de couleur		Octobroo pages / Fages de Codiedi
	Cover demand /		Pages damaged / Peges endommagées
	Covers damaged /		
_	Couverture endommagée		Pages restored and/or laminated /
	Covers restored end/or laminated /		Pages restaurées et/ou pelliculées
	Couverture restaurée et/ou pelliculée		and the second second second
	Codverture restauree evou periiculee		Pages discoloured, stained or foxed /
	Cover title missing / Le titre de couverture manque		Pages décolorées, tachetées ou piquées
	Cover une missing / Le une de couverture manque		
	Coloured many (Co. Ac., Co., Lt.)		Peges detached / Pages détachées
	Coloured maps / Cartes géographiques en couleur		
	Only world industry and another than the same than the sam		Showthrough / Transparence
	Coloured ink (i.e. other than blue or black) /	نگ	
_	Encre de couleur (i.e. autre que bleue ou noire)		Quality of print varies /
			Qualité inégale de l'impression
\square	Coloured pletes end/or illustrations /		
ت	Planches et/ou illustrations en couleur		Includes supplementary material /
			Comprend du matériel supplémentaire
	Bound with other material /		
لبا	Relié avec d'autres documents		Pages wholly or partielly obscured by errata
			slips, tissues, etc., have been refilmed to
	Only edition available /		ensure the best possible image / Les pages
	Seule édition disponible		totelement ou partiellement obscurcies par un
	Tight binding may cause shadows or distortion		feuillet d'errata, une pelure, etc., ont été filmées
	along interior margin / Le rellure seriée peut		à nouveau de feçon à obtenir la meilleure
	causer de l'ombre ou de la distorsion le long de		image possible.
	la marge intérieure.		
	ia marge interieure.		Opposing pages with verying colouration or
	Disply loggen added the increase water times were annual		discolourations are filmed twice to ensure the
1	Blank leaves added during restorations may appear		best possible image / Les pages s'opposant
	within the text. Whenever possible, these have		ayant des colorations variables ou des décol-
	been omitted from filming / II se peut que certaines		orations sont filmées deux fols efin d'obtenir le
	pages blenches ejoutées lors d'une restauration		mellleur Image possible.
	apparaissent dans le texte, mais, lorsque cela était		
	possible, ces pages n'ont pas été filmées.		
	Additional comments /		
ш	Commentaires supplémentaires:		

This item is filmed at the reduction ratio checked below/ Ce document est filmé au taux de réduction indiqué ci-dessous.



The copy filmed here has been reproduced thanks to the generosity of:

National Library of Canada

The images eppearing here are the best quality possible considering the condition and legibility of the original copy and in keeping with the filming contract specifications.

Original cop as in printed paper covers are filmed beginning with the front cover and ending on the lest page with a printed or illustrated impression, or the back cover when appropriate. All other original copies are filmed beginning on the first page with a printed or illustrated impression, and ending on the lest page with a printed or illustrated impression.

The lest recorded freme on each microfiche ehell contain the symbol —— (meening "CONTINUED"), or the symbol V (meening "END"), whichever epplies.

Meps, pietes, cherts, etc., mey be filmed et different reduction retios. Those too ierge to be entirely included in one exposure ere filmed beginning in the upper left hend corner, left to right end top to bottom, es meny fremee es required. The following diegreme illustrate the method:

L'exempleire filmé fut reproduit grâce à le générosité de:

Bibliothèque nationale du Canada

Les images suivantes ont été reproduitss evac le plus grand soin, compte tenu de le condition st de le netteté de l'exempleire filmé, et en conformité evec les conditions du contret de filmage.

Les exempleires origineux dont le couverture en pepier est imprimée sont filmés en commençant per le premier plet et en terminent soit per le dernière pege qui comporte une empreinte d'impression ou d'iliustretion, soit per le second piet, selon le cas. Toue les eutres exempleires origineux sont filmés en commençent per le première pege qui comporte une empreinte d'impression ou d'iliustretion et en terminent per le dernière pege qui comporte une teile empreinte.

Un des symboles suivents sppereître sur le dernière image de chaque microfiche, selon le ces: le symbole → signifie "A SUIVRE", le symbole ♥ signifie "FIN".

Les certes, pienches, tebieeux, etc., peuvent être filmés à des taux de réduction différents.
Lorsque le document est trop grend pour être reproduit en un seul cliché, il est filmé à partir de l'engle supérieur geuche, de geuche à droite, et de heut en bes, en prenent le nombre d'images nécesseire. Les diagrammes suivents liluetrent le méthode.


1 2 3	1	2	3
-------	---	---	---

_		
	1	
	2	
	3	

1	2	3
4	5	6

MICROCOPY RESOLUTION TEST CHART

(ANSI and ISO TEST CHART No. 2)






APPLIED IMAGE Inc

USA

1 ast Main Street
R r. New York 14609

(, +82 - 0300 - Phone (716) 288 - 5989 - Fax







Cutting Fall Wheat at Swan River

The best fall Wheat District in Manitoba. See description of Swan River and Swan River Rural Municipality on pages 59 and 67.

Opportunities in Manitoba

1914



Containing Extracts from Seaton's Annual



Heaton's Provincial Booklet Series
Copyright by Bracet Heaton
Teronto, 1913

HEATON'S ANNUAL

Tenth Year

CONTENTS 1914 EDITION

DIRECTORIES. - Official Directory (Memhers of Senate, House of Commons, Provincial Legislatures, Titled Canadians, Government Officials, etc.) Canadian Railways, Canadian Steamship Lines, Registry Offices (i.e., for Deeds, Chattei Mortgages, etc.). Banking Towns (showing Branch Banks, Railway Connection, Population, etc.). Insurance Directory (List of Insurance Companies Licensed to do Business in Canada in Every Line, with Financial Standing, Scilcitors, Customs Brokers and Head Office, etc.).

Forwarders. COMMERCIAL INFORMATION.—Postal Rates, Trust Companies, Taxes on Commercial Traveliers, Regulations affecting Joint Stock Companies, Foreign Corporations, Patents, Trade Marks, Copyright, Exchange Tahles for all Countries, Weights and Measures, Freight and Other Tahles, Raiiway Fares Toronto and Montreal to all Commercial Towns in Canada, etc.

CUSTOMS INFORMATION .- The Official Tariff with Alphahetical Index, Orders-in-Council, 4,500 Departmental Rulings, Decisions of Customs Board and Customs Regulations all revised to date of publication, Customs Ports and Outports, Treaties with France and Japan, Beigium, Holland, Italy, West Indies, etc.—This is recognized as the standard work on Canadlan Customs Law.

DESCRIPTIONS OF TOWNS .- A Gazetteer of all Towns with Population of 1,500 and over in Eastern Provinces, and 400 and over in the West, compiled from official returns from the local Boards of Trade, giving Population, Shipping Facilities, Hotels, Existing Industries, Municipal Statistics, Power Rates, Inducements offered to New Industries, also Special Opportunities for New Industries and Business Openings, and Iliustrated Advertisements of Progressive Towns.

AGRICULTURAL AND FRUIT DISTRICTS .- A concise description of districts in each Province to which immigratlon is attracted, Price of Lands, Dominion and Provincial

Regulations Affecting Crown Lands, etc., Local References. GENERAL INFORMATION.—A mine of concise information officially revised by the Dominion and Provincial Governments, arranged in Encyclopædic form.

PRICE (Cloth Bound) FIVE SHILLINGS

For sale by all leading booksellers; Heaton's Agency, Publishers, Toronto; and Simpkin, Marshall, Hamilton, Kent & Co., Limited, Ludgate Hill, London, Eng

Opportunities in Manitoba

General Information

The Manitoba Agri-AGRICULTURAL COLLEGE. cultural College, opened at Winnipeg in 1906, has proved a great success. In 1913 larger quarters were secured on the Ted River, just south of the city. The new huildings there with up-to-date equipment, have cost three million doliars. The College confers the degree of Bachelor of Science in Agriculture after five winters spent in the institution, a dipioma at the end of three winters; and a diploma in Home Economics after two winters' study. Annual tuition fees for residents in Manitoha, \$10; for non-residents, \$30. Charges for inhoratory fees, necessary books, laundry (personal effects), and suits for dairy and workshop, amount to \$26.50. Board and room in residence at the College, \$4.25 per week. The College opens on October 28th and closes first week in April. for annual calendar.

AGRICULTURAL TRAINS. In connection with the Manitoha Agricuiti" 1 College the province has established a system of pricultural trains, equipped with a special staff of instructors and lecturers, which are run

over practically every line in the province.

Total area of Manitrha to-day is 251,832 sq. miles. In 1912 the province was extended northwest to the 60th parallel and eastward to a line drawn from the northeast angle of the original houndaries of the province to the most northeasterly portion of Island Lake, thence northeast to intersect the southern shores of Hudson Bay in longitude 89 degrees. This district is 178,000 sq. miles, i.e., over 4,000 sq. miles larger than the old province of 7. anitoha.

REA CULTIVABLE. The province, exclusive of the northern area added in 1912 has over 30 million acres of AREA CULTIVABLE. iand that can he cultivated to advantage, about 5 million of which is under cultivation. Total acreage under grain was 5,821,864 acres and total grain crop 160,232,487 bushels in 1911. In 1912 total acreage was 6.235,557 acres (see Grain Crops, page 16).



Proposed Parliament Buildings, Winnipeg

CLIMATE. Climate conditions are uniform throughout the province. There is much sunshine. Summers are warm. Winter starts suddenly in November or Decem-The coid is steady, with a clear, dry atmosphere. Snow on the prairie averages 1 ft. deep. Chief rainfali is in June. According to the table compiled for Heaton's Annual by the Meteorological Office at Toronto, the mean annual by the Meteorological Office at Toronto, the mean annual temperature at different points is as follows: Brandon, 33.9; Channel Island, 30.9; Eikhorn, 33.7; Emerson, 35.9; Hiliview, 32.7; Minnedosa, 34.1; Portage la Prairie, 35.2; Russell, 31.3; Sourisford, 33.8; St. Aihans, 31.4; Stony Mountain, 33.8; Treherne, 34.9; Winnipeg, 34.9. See under "Rainfail" helow.

The following are retail prices at COST OF LIVING. Winnipeg, in May. 1013, as given in the Dominion Lahour Gazette: Bacon, 35c.; heef, 16c.; hread, 5c.; hutter, up to 40c.; cheese, 20c.; coal, per ton (2,000 lhs.), \$9.00 to \$11.10; coai oil, 25c; coffee, 35c.; eggs (per doz.), 25c.; fish (fresh), 12½c. lour, 3 1/5c.; lard, 18c.; milk (per quart), 10c.; mut , 24c.; pork (salt), 18c.; potatoes (per hushel), 67c.; rice, 6c.; sugar, 6½c.; starch, 8c.; tea, 35c.; vinegar, 10c.; wood (per cord), \$7.00. Rent varies greatly. Average rent of a house in Winnipeg of 4 to 6 rooms is \$12.00 to \$30.00.

rroposed raruament buildings, winnipes

DOMINION HOMESTEADS—HOW TO MAKE SELEC-TION. Homesteads in the prudic provinces are heing rapidly taken, up Write J. Bruc Valker, Commissioner of Immigration, Winnipeg, for map showing the location of homesteads available in Manitoha, report on character of the soil and a description of any district. Choose a iocality and make alternative selections of homesteads. Then apply to the Dominion Lands Agent in that iocality.

DOMINION HOMESTEAD REGULATIONS. The land is surveyed into townships 6 miles square, divided into 36 sections of 640 acres each. Sections 11 and 29 are reserved for school purposes, sections 8 and 26 helong to the Hudson Bay Co. Other sections are available for homesteading. Any person who is sole head of a family, or any male over 18 years old, who is a British subject, or deciares his intention to become a British subject, or a widow with minor children of her own dependent on her for support, may, on paying \$10, ohtain entry for a quarter section (160 acres more or iess) of Dominion Lands in Manitoha. Applicant must appear in person at the Dominion Lands Agency or suh-agency for the district. Entry hy proxy may be made at any agency for a father,



A Typical Farm in Manitoba. See pages 45 to 77

mother, son, daughter, brother or sister, if eligible, and when duly authorized by the prescribed form. Duties: erection of a habitable house, 6 months' residence and cultivation of land in each of 3 years. A homesteader may live within 9 miles of his homestead on a farm of at least 80 acres, solely owned and occupied by him or by his father, mother, son, daughter, brother or sister, or upon a homestead entered for and occupied by them within the prescribed distance. Before applying for patent, homesteader must break 30 acres and crop 20, part of work being done each year. If residing in vicinity, as stated above, he must break 50 acres and crop 30 acres.

EDUCATION. A School District may be formed as soon as there are ten children of school age in a section. The Government grants to public schools consist of 65c. per day for 200 days' operation each year. In a number of cases the rural districts have been consolidated and children are conveyed to the schools from their homes. Greater efficiency is thus secured. In 1911 the attendance of the public schools was 80,848.* There are in the province 8 free Collegiate Institutes, 6 Collegiate Departments, 14 free High Schools and 53 free intermediate schools.* In 1911 126 teachers attended the Provincial Normal School at Winnipeg. In June, 1912, Manitoba University at Winnipeg had 12 professors, 2 assistant professors, 9 lecturers, 3 demonstrators and 746 students. See also "Agricultural College," page 3.

FISHERIES. The total value of Manitoba and Keewatin fisheries in 1911-12 was \$1,113,486, of which Lake Winnipeg contributed \$568,338, Lake Manitoba \$130,630 and Lake Winnipegosis \$177,689. The catch included whitefish \$362,908, pickerel \$325,644, besides pike, perch, tullibee, catfish, goldeyes, etc. It is expected that valuable sea fisheries will be developed in the Hudsoo Bay lately ac-

quired by the province.

FORESTS. In Northwest Manitoba the true forest extends as far as Duck Mountains. There is timber for fuel and building on the eastern slope of the first steppe, and fuel is found skirting the rivers and lakes. In the extreme east the forest extends 80 miles into the province and there are some saw mills. In the west there are small forest areas. Timbered areas exist on the Turtle Mountains and the Brandon Hills. The principal trees are white spruce, black spruce, aspen (or white poplar), balm of gilead, birch, jack pine and tamarac, also sparingly, basswood, green *Owing to a change in the school year, later returns were not available before going to press.



Prize Shorthorns bred in Manitoba

ash, Manitoha mapie, white elm and hurr or scruh oak. The Dominion lands are administered by the Department of the Interior. Area of Dominion forest reserves, 357 square miles.

FREIGHT RATES. The following table shows the freight rates per 100 ihs. on wheat to Port Arthur from points in Manitoha and from points in the Western Provinces, with the equivalent per acre on a crop of 20 hushels:

Winnipeg, Man.—10c. \$1.20 per acre
Boissevain, Man.—13c. 1.56 per acre
Brandon, Aita.—13c. 1.56 per acre
Edmonton, Aita.—25c. 3.00 per acre
Lethhridge, Aita.—23c. 2.76 per acre
Battleford, Sask.—23c. 2.96 per acre

The following figures show the freight rates per 100 ihs. on live stock between Western Provinces and Manitoha

to Winnipeg Market:

rize Shorthorns bred in Manitoba

Edmonton, Alta., 40c., Virden, Man., 19c., difference 21c. on an animal of 1,400 weight, \$2.94; Lethbridge, Alta., 43c., Deloraine, Man., 20c., difference \$3.22; Calgary, Alta., 45c., Melita, Man., 19c., difference 26c., or \$3.64.

HUDSON BAY ROUTE. From various expert opinions, optimistic and the reverse, it may be concluded that the Route is open for navigation from about the 15th July to ahout 15th Oct. The C.N.R. have huilt a line from Winnipeg to The Pas on the Saskatchewan River. From there the Dominion Government will build a line to Fort Churchill, 465 miles, or Port Nelson, 397 miles. This route will effect an average saving of 970 miles on the distance from the Western wheat fields to the Atlantic seaboard. Distance to Liverpool from Fort Churchill is 2,926 miles; from Montreal, via Belle Isle, 2,761, and via Cape Race, 2,927 miles; from New York, 3,079 miles. Work is heing actively prosecuted on the harhor at Nelson. Write for pamphlet "Hudson Bay Route" to the Dept. of the Interior, Ottawa.

IMMIGRATION—ASSISTANCE TO FARM HANDS. The Grain Growers' Association of Manitoha has formed a \$5,000 fund to advance passage-money to farm hands and domestic servants who lack means to emigrate to Manitoha. Farmers requiring heip must apply to the Department of Agriculture, either directly or through the Association, and make a 'eposit of \$50.50, which will he deducted from the employee's wages. The heip will go straight to the farmer under the Government's direction.



Reaping Wheat in Manitoba. See paragraph headed "Wallace Municipality-Elkhorn District-R. De W. Waller" on page 77.

LAKES. The larger lakes in the province in order of magnitude are: Winnipeg, part, 3,536,000 acres; Manitoba, 1,163,000; Winnipegosis, part, 836,000; Dauphin, 128,000; St. Martin, 80,000; Shoal, 65,000; Swan, 54,000; Waterhen, 53,000; Dog, 41,000; Lake of the Woods, part, 38,200; Ehh and Flow, 25,000 acres.

Reaping Wheat in Manitoba. See paragraph headed "Wallace Municipality-Elkhorn District-R. De W. Waller" on page 77.

MANUFACTURES. According to 1912 returns of the Dominion Census office the value of Manufactures in Manitoha was \$12,927,439 in 1900, \$53,673,609 in 1910—an increase of 315.19 per cent.

MINING. Cement is being manufactured at Bahcock, s. of Winnipeg, Gloucester County. Good hrick clays in unlimited quantity are obtainable from the shales of the Pierre Series. Cement materials east of Lake Winnipeg and near Arnold. Several seams of lignite or hrown coal have heen found on the northern flank of Turtle Mt. in the southwestern part of the province, hut no active mining has heen undertaken. Large deposits of gypsum have been found in the townships lying north of Lake St. Martin. The deposits are worked hy the Manltoha Union Mining Company. The crude gypsum is shipped from the mines (Gypsumville) north of Lake Winnipeg,

where it is ground and calcined and sold as wall plaster. Salt is found at Salt Creek west of Lake Dauphin, Salt Point, south end of Lake Winnipegosis, at mouth of Swan River and many other places.

MOUNTAINS. The mountain elevations are the Porcnpine, the Duck and the Riding Ridges in the west; the Turtle and the Tiger Hills in the south. The highest point in Manitoba is in the Porcupine Mountains, 2,500 feet.

NORTHERN MANITOBA. The new District added to Manitoha (see under Area) contains Port Nelson and Fort Churchill, the only two ports of Hudson Bay. It is practically unexplored, but is known to contain large areas of clay land where vegetables and barley do well and wheat can be grown, also merchantable timber, pulpwood, iron, gold, copper, and other minerals. Write for pamphlets, "The New Northwest" and "The Hudson Bay Route," to the Secretary of the Dept. of the Interior, Ottawa.

POPULATION. According to the Dominion census returns, the population of the province was: In 1881, 62,260; in 1891, 152,506; in 1901, 255,211; in 1911, 455,614; of which 250,056 were males, 205,558 females. Between 1901 and 1911 the rural population increased 70,511; the urban 129,892.

RELIGIONS. In 1911 there were in Manitoha 86,578 Anglicans, 13,792 Baptists, 2,997 Congregationalists, 31,042 Greek Church, 10,636 Jews, 32,730 Lutherans, 15,600 Mennonites, 65,897 Methodists, 103,621 Presbyterians, 73,994 Roman Catholics.

NATIONALITIES. In 1911 the chlef nationalities represented were: British 266,415, French 30,944, German 34,530, Austria-Hungarian 39,665, Belgian 2,453, Dutch 2,853, Indian 7,876, Italian 16,277, Jewish 10,741, Polish 12,310,

Russian 7,761, Scandinavlan 16,419.

RAILWAY TRANSPORTATION. Manitoha had 1,900 miles of railway in 1910, over 4,000 miles in 1912*. It is crossed by three transcontinental lines: the C.P.R., C.N.R. and G.T.P. (See also under Hudson Bay Route).

RAINFALL. According to the table compiled for Heaton's Annual, 1913 edition, by the Meteorological Office in Toronto, the average annual rainfall in inches at different points is as follows: Brandon, 17; Channel Island, 17; Elkhorn, 17; Emerson, 22; Hillview, 22; Minnedosa, 17; Portage la Prairie, 17; Russell, 17; Sourisford, 14; St. Alhans, 17; Treberne, 17; Winnipeg, 21.

*Returns for 1913 not available before going to press.

ter.

Salt

Wan

lne.

rtle

t in

to

and

It

urge

well

Der,

rite

son

ior,

re-

81,

55,-

Be-

70,-

gil-

142

600

ms,

ted

30.

53,

10,

900

It

R., e).

n's

in

ent

lk-

17:

St.

RIVERS. The rivers all run from the eastern and western sides of the province to the lower levels in the middle, draining into Hudson Bay. The principal rivers are: Red, Assinihoine, Winnipeg, Pemhina, all having several tributaries.

SCHOOL LANDS. These comprise Sections 11 and 29 ln every townshlp in Manitoha, that is, approximately. They are administered by the Dominion Government in trust for the province and can only he disposed of by sale at public auction to the highest hidder, subject to a certain upset price. The area of school lands sold in Manitoha up to 1st April, 1913, was 641,179.76 acres for \$6,237,398.33, or an average price of \$9.73 per acre. The area remaining unsold at that date was approximately 7,500,314 acres. The revenue from school lands is invested in Dominion securitles and the interest thereon paid annually to the provinces for educational purposes.

SALES. Sales are held yearly, provided the conditions are favorable, the lands being first inspected and valued to determine the upset price. Terms: One-tenth cash and halance in nine equal annual instalments, with interest at 5%. Scrip or warrants are not accepted in payment. There are no settlement conditions.

LEASES. Leases of these lands are issued for the following purposes: For coal mining for a term of twenty-one years, at a rental of \$1.00 per acre and subject to a royalty of five cents per ton; for petroleum and natural gas for twenty-one years, subject to a payment of rental for the first year at 25 cents per acre and at the rate of 50 cents per acre for the subsequent years; for fire clay for a term of twenty-one years, subject to rental at a rate of \$1.00 per acre, not more than forty acres being leased to any or person; for hay purposes for a term of five years, subject to the payment of rental at the rate of 25 cents per acre.

PERMITS. Permits are issued for the purpose of grazing stock on School Lands, covering one year ending the 1st of April, hut renewable from year to year at the option of the Department. The rental under such permits is six cents per acre in Manitoha.

SPORT. The black hear is common in wooded parts. Coyotes are ahundant generally. Virginia, or white deer, are found across Northern Manitoha, weight about 300 lhs. Mule deer are only occasionally found in the province, average weight a 5. Antelope, at one time common, are no longer found it. Manitoha. Wapiti, or elk, found in the northwestern and central portions of the province, are said



Apples, Crabapples and Plums are successfully cultivated in the Morden District. See Morden and Stanley Rural Municipalities on pages 32 and 57.

to he more numerous now than at any time during the past fifty years. The full-grown huck weighs 600 lhs. and occasionally over 1,000 ihs. The woodiand carihoo is found in wooded districts in the northeasterly portion. It is intermediate in size hetween the eik and the white tail deer. Lynx and wild cat are found throughout the wooded parts. Foxes are abundant. Woives are common. Beaver are increasing annually. The Canadian goose, the North or Brant goose and the Wavey or White The Canadian goose are the most common hreeds. Of duck, maliard. canvas-hack, widgeon, teal, blue hill, red head, merganser, and spoon hill are found in White Water Lake, White Mud Lake, Pium Lake, Maple Lake, Oak Lake, Lake Manitoba and Lake Winnipeg, as well as other waters. Prairie chicken are common. Partridge (wood grouse) are found in the wooded districts.

WAGES. Africultural Laborers: Receive \$25 to \$40 a month with hoard in the summer months; \$10 to \$20 in winter. In harvest time skilled harvest men receive \$30 to \$50 or \$2 to \$3 a day, subject to deduction on account of wet weather. General Laborers: \$2 to \$3 a day without hoard. Lumbermen in logging camps \$30 a month with hoard. Mechanics: At Winnipeg as follows: Brickiayers and masons 70c. per hour, with a 7 or 8 months' season; plasterers, 65c.; carpenters, 35c. to 55c.; sheet metal workers. 45c.; tailors, coats, \$27 per week; pants and vests, \$8 to \$10 per week; compositors, minimum per week of 48 hours, in news offices, \$25; in job offices, \$20. Domestics: Cook, general, \$15 to \$35 a month, with hoard and lodging.

Agriculture

ALFALFA. The Department of Agriculture has established 20 demonstration plots of half an acre each and upward in various parts of the province, with satisfactory results in every case. Many farmers are making this crop one of their staple products. In 1912, 13,806 tons of clover and alfalfa were obtained from 6,572 acres. Apart from its value as a cured fodder it forms a most desirable pasture.

BEEKEEPING. The luxuriant vegetation, and the increasing cultivation of a number of varieties of clover, make bee culture easy and profitable. The market is large in the home cities. The highest record at the Provincial Department of Agriculture is 9 lhs. per day for 10 to 14

days, and 120 lbs. per year. The industry is largely on the increase.

CATTLE. There is an increasing demand for stockers. An immense crop of coarse grains and fodder is easily raised. With a greater supply of help greater attention will be paid to feeding fat cattle. The Manitoba Cattle Breeders' Association hold an annual sale of pure-breed cattle at Brandon. In 1912 there were 429,274 cattle in the province, and by June, 1913, the number had increased to 456,936. All live stock is on the increase.

CHAMPION STEERS. Glencarnock, the big Angus steer, declared the champion of the 1912 International Live Stock Exposition at Chicago, was reared by J. B. McGregor, of Brandon, Man.; weight 1,412 lbs. This steer was sold for 50c. per lb. on the hoof. At the Dominion Fair at Brandon, 1913, Manitoba took 1st prize and gold medal for the best 10 beef cattie exhibited by any province.

DAIRYING. The dairy industry is expanding, and in 1913 a substantial increase of creamery hutter is expected. In 1912 the output of creamery butter was 2,931,138 lbs.; value, \$820,718.64; average price per lb., 28c. Dairy butter, 4,333,905 ihs.; value, \$1,014,158.14; average price per ih., 23.4c. Cheese, 536,618 lbs.; value, \$69,760.34; average price per lh., 13c. Total value of dairy products, \$1,904,637.12. In 1911, the output of dairy butter was 4,547,827 lhs.; creamery butter, 3,090,579 lbs.; cheese, 560,725 lbs. The decrease in the 1912 output is accounted for by the increasing consumption of cream and milk, as such, in the city of Winnipeg, the value of which in 1912 was at least \$750,000.

FLAX. The high prices prevailing for flax induced many farmers to sow more of it in 1912 than in other years. In 1912, 196,315 acres were under crop as against 85,836 acres in 1911 and 41,002 acres in 1910. The area under crop in 1913 was 115.054 acres.

FODDER CROPS. Of cultivated grasses the yield in the province in 1912 was: Brome, 47,337 tons from 25,152 acres, average 1.8; rye, 28,315 tons from 17,473 acres, average 1.6; timothy, 192,783 tons from 114,899 acres, average 1.6; clover or alfalfa, 13,806 tons from 6,572 acres, average 2.1. In 1913 an increase of over 17,000 acres in grasses and clovers was recorded.

FRUIT GROWING. Plums, currants, raspberries and strawberries do well. Crabapples are pientiful, and some varieties of larger apples have grown to maturity and do

well, producing good returns. Over 40 varieties are now grown at Nelson hy A. P. Stevenson.

GRAIN CROPS, 1912. The estimate of the yield of the four principal grain crops of Manitoba, prepared from returns received by the Department of Agriculture of the province from about 770 corr spondents, is as follows.

Acres sown. Bust s per acre. Yleid, hushels Wheat... 2,823,362 20.7 58,433,579 Oats.... 1,939,982 ... 46.0 87,190,677 33,795,191 Barley... 962,928 35.1 , 196, 315 13.6 In 1911 the total yields of the four grains were: Wheat, 61,058,786 hush., average per acre, 18.29. Oats, 73,786,683 bush., average 45.3. Barley, 23,999,239 hush., average 31.5. Plax, 1,205,727 hush., average 14.0. The total grain crop of 182,357,494 hushels in 1912 shows an increase of about 22,000,000 bushels over the total in 1911.

HORSES. The Clydesdale breed predominates. There are many Percherons, Shires and Standard Bred horses. Many horses are imported from Ontario. In 1912 the horses in the province numbered 273,395. Present prices rule high. A good pair of Clydesdales will hring \$600.

POULTRY. In 1912 farmers disposed of 167,438 turkeys, 71,951 geese, and 779,850 chickens. Insufficient eggs are produced for home consumption; Imports from Ontario and Minnesota are large. Some turkeys and chickens are imported from Ontario. Of hens, Plymouth Rocks, Wyandottes, Rhode Island Reds and Orpingtons are best adapted to withstand the Western winter; of ducks, the Pekin, Rouen and Indian Runner do hest; of geese, the Embden and Toulouse, and of turkeys, the Mammoth Bronze are the most commonly raised.

ROOTS AND VEGETABLES. Potatoes, parsnips, carrots, cucumbers, cahhages and cauliflowers grow to a very large size. Root crops are not largely grown for feed. In 1912, 10,734,612 hush, of potatoes were grown from 51,878 acres, an average of 206 hush, to the acre. Of other roots, 3,895,118 hush, were grown from 14,109 acres, an average of 276 hushels to the acre.

SHEEP. It is doubtful if there are more sheep in the province than there were 20 years ago. This is attributed to the loss from prairie woives, and the expense of proper fencing, which necessitates the maintenance of large locks. The Winnipeg market is supplied chiefly from the Western ranches and New Brunswick. Shropshires and Leicesters



Marrows grown in the Red River Valley, see page 77.

are the popular breeds. Total sheep in province, 37,227 in 1911. Average annual wool clip, 135,500 lhs.

- SWINE. With the development of mixed farming more hogs are being raised. In 1911 the number of hogs in the province was estimated at 192,386. The daliy average received at Winnipeg is about one-sixth of the capacity of the four packing houses at Winnipeg, which partially supply the requirements of the province. The most common breeds are Berks, Yorkshires and Tamworths.
- THRESHING OUTFITS IN OPERATION. In 1912, 3,686 threshing outfits were employed in the province, as compared with 3,193 in 1911.
- WHEAT. The ideal temperature for wheat is a mean summer temperature of 60 degrees. This extends as far as latitude 65 degrees. The greatest yield is nearest the northern limit of successful growth. Wheat from Fort Chippewegan at latitude 59 took first prize in Philadelphia in 1876. Wheat from the Peace River Valley took first prize in the World's Columbian Exhibition at Chicago in 1893. In the northern latitudes four and five grains are found to the cluster, as against two grains usual in the wheat fields of the United States. This is due to the winter frosts, summer rains and the soil, of which the chief ingredients are nitrogen, potash and phosphoric acid.
- SPRING WHEAT. The leading varietles are Red Fife and Marquis, which grade hard and are known as Manitoha Hard Wheat. They fetch a higher price than any other varietles grown. The Marquis, a recent development, matures about 15 days earlier than Red Fife. A crop of over 81 hushels to the acre is reported at the Dominion Government Experimental Farm at Indian Head. This variety won first prize for the best hushei of wheat grown in America at New York in 1911 and at Lethbridge in 1912. Prejude wheat, an extraordinarily early variety. has given exceilent results at the Experimental Farms and is likely to hecome popular. The following is a comparison of official returns of the leading Wheat States of the Union and the Prairie Provinces. Average yield in hushels per acre for period 1901 to 1911: Dakota, N., 11.7; Dakota, S., 11.9; Iowa, 162; Kansas, 13.4; Minnesota, 13.2: Nehraska, 17.5; Washington, 22.4; Wisconsin, average yield, 1901 to 1911, in Alberta, 19.87; in Saskatchewan, 19.34; in Manitoha, 18.65 hushels.

BIRTLE the Beautiful and Bountiful



The best mixed farming district in Western Canada

For opportunities offering at Birtle read description on page 24, and see descrip-tions of Birtle and Ellice Rural Municipalities on pages 60 and 61. Write for further information to

Secretary, Birtle District Board of Trade, Birtle, Manitoba

WINTER WHEAT. Sown in August, It grows to 6 or 8 inches in the fall, passes through winter without damage and is ready for the reaper from the 1st to 15th of August. In Alherta and in some parts of Manitoha and Saskatchewan it is accounted a safe annual crop. The area found capable of growing this grain successfully is every year extending northward. The leading variety is Alberta Red. which was grown originally from Turkey Red Wheat introduced from Kansas.

PROFIT PER ACRE BY CONTRACT WORK. The following estimate is regarded as fair by practical men to whom it has been submitted. It shows the cost and profit per acre on a crop of wheat on say 25 acres: Preparing land for reeding, \$4; drilling, 20c.; hinder harvesting, 75c.; threshing and delivering 1 acre of 22.50 hushels at 8c., \$1.80; entire cost of wheat crop delivered to the elevator, \$6.75; add interest 8% on land at \$20 per acre, \$1.60; taxes (land, school and road) per acre, ahout 20c.; total cost per acre say \$8.50; profit crop average say 22.50 bushels per acre at 75c., \$16.87. Net profit per acre clear of all expenses, \$8.37.

Secretary, Birtle District Board of Trade, Birtle, Manitoba



Travel Distances from Winnipeg Mileage by Nearest Route

Atlanta, Ga., 1,594
Berlin, Ger., 5,522
Boston, 1,754
Buffalo, 1,390
Chicago, 863
Cleveland, 1,207
Constantinople, 8,756
Denver, Colo., 1,345
Detroit, 1,135
Dublin, 4,436
Dulutb, 325
Glasgow, 4,624
Hong-Kong, 8,167
Liverpool, 4,659
London, Eng., 4,859
Minneapolis, Minn., 453

Montreal, 1,424 New Orleans, 1,704 New York, 1,810 Ottawa, 1,304 Paris, 5,141 Pittsburg, 1,340 Portland, Me., 1,721 Quebec, 1,596 St. Lonis, 1,034 St. Paul, Minn., 453 St. Petersburg, 6,538 San Francisco, 2,318 Seattle, Wasb., 1,547 Sydney, 9,326 Toronto, 1,287 Wasbington, 1,838

To Canadian Points West of Winnipeg

Banff, Alta., 919 Brandon, Man., 133 Calgary, Alta, 837 Camrose, Alta., 778 Canora, Sask., 302 Cardston, Alta., 824 Carman, Man., 52 Castor, Alta., 1,036 Cranbrook, B.C., 958 Daupbln, Man., 178 Edmonton, Alta., 792 Edson, Alta., 922 Estevan, Sask., 298 Fernie, B.C., 895 Field, B.C., 974 Grand Forks, B.C., 1,202 Greenwood, B.C., 1,225 High River, Alta., 858 Hosmer, B.C., 888 Humboldt, Sask:, 425 Indian Head, Sask., 316. Kamloops, B.C., 1,233 Killarney, Man., 165 Lacombe, Alta., 950 Letbhridge, Alta., 758 Macleod, Alta., 790 Medicine Hat, Alta., 657 Melville, Sask., 279 Minnedosa, Man., 134

Moose Jaw, Sask., 399 Moosomin, Sask., 219 Morden, Man., 81 Nanaimo, B.C., 1,632 Neepawa, Man., 116 Nelson, B.C., 1,095 N. Battleford, Sask., 572 Phœnix, B.C., 1,213 Portage la Pr., Man., 54 Prince Albert, Sask., 541 Red Deer, Alta., 931 Regina, Sask., 357 Revelstoke, B.C., 1,104 Rossland, B.C., 1,150 Salmon Arm, B.C., 1,167 Saskatoon, Sask., 466 Sicamous, B.C., 1,149 Souris, Man., 150 Stettler, Alta., 1,000 Swift Current, Sask., 509 Taber, Alta., 726 Vancouver, B.C., 1,483 Vernon, B.C., 195 Victoria, B.C., 1,560 Wainwright, Sask., 666 Watrous, Sask., 408 Wetasklwin, Alta., 978 Weyburn, Sask., 314 Yorkton, Sask., 278

Boards of Trade Register

When Writing to a Local Reference, Mention Should be Made of Heaton's Annual

This Gozelleer is revised every year and includes certified official returns from local Boards of Trade and the municipal outhorities of towns where no Board of Trade is established. Information is given generally as received. The Editors reserve the right to use information obtained from other reliable resources and to edit the returns made, but they cannot, for obvious reasons, from their own knowledge, vouch for the absolute occuracy of every detail in each case. As a general rule, entries in this register are confined to towns over 400 population in the West. Exceptions are made in special cases. Where possible, a reliable local reference is given, who will supply further information upon request.

ABBREVIATIONS.—Tel., Telegroph; Ex. Express; m., miles; Pop.,* Populotion according to Returns of Census, 1911; Pop., estimate of Moyor or local Board of Trade. Alt., Allitude—ft. obove the seo level. Altitudes are given as furnished by the Dominion Meteorclogical Office of Toronto.

Chief Town of County Judicial District marked ¶
Towns represented among Illus. Advertisements marked ‡

ALEXANDER, on C.P.R., 149 miles w. of Winnipeg. Hotel, Grandview \$2, restaurant. 3 church (Ang., Pres., Meth.), 1 school, 4 elevators, (159,000 hushels), telephone, lumber yard, livery stable, several stores, 1 hank. Pop. 500.

SPRCIAL OPPORTUNITIES.—Grist mill, general store.

ALTONA, on C.P.R., 64 miles from Winnipeg. Hotel, 4 elevators (151,000 hushels), flour mill, telephone, hank, 2 livery stables. Pop. 450.

SPECIAL OPPORTUNITIES.—Druggist, tailor. Write

Sec.-Treas. Rhineland Municipality, Altona.

BALDUR, on C.N.R. branch line. C.N.R. Ex. Tel. C.N.R. 60 miles s.e. of Brandon. Hotel, Baldur. 4 churches, intermediate school, 1 hank, 3 elevators. Large shipments of cattle and horses. A local option town. Alt. 1,408. Pop. 450.

SPECIAL OPPORTUNITIES.—Dairying, veterinary sur-

geon. Write Sec. Bd. Trade.

TBEAUSEJOUA, on C.P.R. hetween Kenora and Winnipeg. 35 miles. Dom. Ex. Tel. C.P.R. Government telephones. Hotels, King Edward, Beausejour \$1.50. 4 churches (R.C., Luth., Ang. and Pres.), public school, elevator, pressed hrick co. and glass factory. Electric power. A good farming country. Pop. 847. Write power. Sec. Bd. Trade.

BINSCARTH, on C.P.R., 155 miles from Portage la Prairie, Dom. Ex. Tel. C.P.R. Hotel, Royal \$2. 3 churches, school, hank, 4 elevators (250,000 hushels), lumher yard. livery stable, 2 hlacksmiths, garage, 2 doctors, 2 drug stores, 2 general stores and 8 others. Pop. 459.

SPECIAL OPPORTUNITIES .- Tailor. Write Agent C.P.R.

TIBIRTLE, on Bird Tail Creek, 195 miles w. of Winnipeg, on C.P.R., Man. N.W. Ry., and C.P.R. Hamlota Branch. Dom. Ex., Tel. C.P.R. 2 hotels. 4 churches, consolidated public school, Indian Industrial School, 2 hanks, local and long distance telephone, town lighted hy gas, 4 elevators, flour and grist mill, machine shop, 2 lumber yards, newspaper, 3 livery stables, moving picture show, spring water, no saloons. An ideal mixed farming district. Pop. 550.

SPECIAL OPPORTUNITIES .- Strawhoard factory, flax mill, creamery, development of water power on Bird Tail Creek. See Birtle and Ellice Municipalities under "Rural Municipalities," and Illus. Advt. Write Sec. Bd.

Trade.

TBOISSEVAIN, on C.P.R. and G.N.R., 48 miles s. of Brandon. Dom. Ex., G.N.R. Ex. Tel. C.P.R. and G.N.W. Hotels, Ryan House \$1.50, Queen's \$2.00. 5 churches, good high school, 2 hanks, 4 elevators, 1 mlll, electric light. A fine wheat-growing district. Alt. 1,683. Pop. *918.

SPECIAL OPPORTUNITIES.—Brick plant, flour mill (300

bhls. daily) for sale. Write Sec. Bd. Trade.

BRANDON, on Assinihoine River, 133 miles w. of Winnipeg, on C.P.R., C.N.R., G.T.P.R., G.N.R. Dom. Ez., C.N.R. Ex., Can. Ex. Tel. C.P.R., C.N.R., G.N.W. Hotels, Prince Edward of C.N.R., Cecil, Empire, Imperial and 12 others. 16 churches, Brandon College affiliated with Baptist University at Toronto, Ladies' College, husiness college, Normal School, collegiate institute, 6 public schools, separate school, convent, Ruthenlan Training School, Indian Industrial School, Land Titles office, general hospital, Provincial Asylum. Court House,

10 banks, 3 daily papers, motor fire department, 28 miles water mains, 23 miles sewers, 29 miles granolithic side-walks, electric street railway owned by city, electric light and power plant, central steam heating plant, gas and power plant. Industries include flour, oatmeal, gasoline engines, grain grinders, windmills, pumps, fire engines, portable sawing machines, steel plate hotair furnaces, trip hammers, store counters, show cases, school desks, church pews, pulpits, sashes and doors, leather, harness, saddlery, tents, mattresses, lightning rods, fanning mills, corduroy coats, furs, hats, guide helts, hricks, cement blocks, fireworks, lenses for eye glasses. cigars, butter, cheese, confectionery, ice cream, breweries, temperance heverages, etc. Nearly all the important farm implement manufacturers of Canada and the U.S.A. have distributing houses. 20 wholesale houses. Centre of a rich agricultural district; including 289 small towns, villages and hamlets. Pop. 17,280.

SPECIAL OPPORTUNITIES.—Manufacture of soap, boots and shoes, hats, brooms, paints, mattresses, implements, carriages and automobiles, sewer plpe and bricks, biscuits, cereals, cans, strawboard, tannery, canning plant. Openings in almost every line. Write Commissioner,

Brandon Commercial Bureau.

TCARBERRY, on C.P.R. and C.N.R., 28 miles e. of Brandon. Dom. Ex., C.N.R. Ex. Tel. C.P.R. and C.N.R. Hotels, Western, Royal, Alexandra. 3 churches, public and high schools, 3 banks, 4 elevators, flour mill (not operated), 2 planing mills, 2 newspapers, 4 livery stahles, 2 general stores. Town owns electric light plant and waterworks system. Good farming district. Alt. 1,258. Pop. *878.

SPECIAL OPPORTUNITIES.—150 hbl. flour mill for sale. Fruit stores, implement dealers, hlacksmiths. Write

Sec. Bd. Trade.

Deg.

tele-

lool,

etrie

/rite

irie.

hes.

ard.

drug

peg.

nch. soli:

nks.

gas,

nher

how.

dis-

flax

Bird

nder

Bd.

s. of

and 2.00. mlll.

.683.

(300)

inni-

Ez.,

N.W. erial iated

lege, tute,

nlan

litles

ouse.

TCARMAN, on Boyne River and C.N.R., C.P.R. and G.N.R., 58 miles s.w. of Winnipeg. Dom. Ex., C.N.R. Ex. Tel. C.P.R. and C.N.R. Hotels, Victoria \$2, Starkey \$2. 5 churches, high school, opera house, dist. office Man. Govt. telephones, Land Titles office, hospital, 3 banks, fine park. Town owns water, sewerage and electric light systems. 4 elevators, tile and sewer pipe works, flour mill, 2 newspapers, creamery, 4 livery stables, sash factory. Alt. \$72. Pop. 1,500.

SPECIAL OPPORT NITIES.—Flour mill, wire fence factory, hrick yard, steam laundry, cement works (large

marl deposits 18 miles), paint works, foundry. offers free sites for factories and exemption from taxes.

Write Sec. Bd. Trade.

TCARTWRIGHT, on C.P.R., 149 miles from Winnipeg. Dom. Ex. Tel. C.P.R. Hotel. 3 churches, intermediate school, 3 elevators (85,000 bushels), hank, newspaper, creamery, livery stable, laundry, automobile livery and garage. Pop. 400.

SPECIAL OPPORTUNITIE .- Grist mill, dentist, veterinary, carpenter, tailor. Write Clerk of Municipality or

Sec. Bd. Trade.

CRYSTAL CITY, on C.P.R., 130 miles s.w. of Winnipeg, on Crystal Creek. Dom. Ex. Tel. C.P.R. Hotel, Manitoba \$2. 4 churches, 2 hanks, 5 elevators (171,000 bushels), newspaper, livery stable. Duck shooting at Rock Lake, 12 miles. Alt. 1,513. Pop. 630.

Special, Opportunities.—Brick and cement plant,

Write Sec. Bd Trade.

CYPRESS RIVER, on C.P.R., Souris hranch, 95 miles w. of Winnipeg. Dom. Ex. Tel. C.P.R. Hotel, Clarendon. 3 churches, 5 elevators (150,000 hushels), lumber yard, newspaper, 2 livery stables, 1 hank, 1 high school.

1,232, Pop. 500.

¶DAUPHIN, on Vermilion River and C.N.R., 178 miles n.w. of Winnipeg. C.N.R. Ex. Tel. C.N.R. Hotels, King's, Grand View, C.N.R., \$1.50, \$2. 7 churches, collegiate and 2 public schools, hospital, opera house, 4 hanks. Town owns elec. light, gravitation water system and sewerage. Flour mill, saw mill, 4 elevators, 2 machine works, creamery, 2 sash and door factories, mineral water factory. rink. Good fishing in Lakes Dauphin and Winnipegosis; big game in Riding Mountain Forest Reserve. Pop. 5,000.

Special Opportunities.—Dauphin has raw material for cereal mills, hiscuits, furniture, tannery, glue, hinder twine, cheese, hutter, hrewery, soap, strawboard, pulp, hricks, pickles, packing house. Write Sec. Bd. Trade.

¶DELORAINE, on C.P.R., 202 miles s.w. of Winnipeg. Dom. Ex. Tel. C.P.R. Hotels, Palace \$1.50, Revere House \$1.50. 2 banks, 5 churches, school, machine shop, shoe factory, gas co., 1 flour mill, 6 elevators, newspaper. Alt. 1,644. Pop. *808.

Note.—C.N.R. Greenway Extension to he completed

to Deloraine in 1914.

Special Opportunities.—Elec. light plant, general store, dressmaker, creamery. Write Sec. Bd. Trade.

DOMINION CITY, on Rousseau River and C.P.R., 56 miles s. of Winnipeg. Hotel, Queen's \$1.50. 3 churches, school, opera house, 1 hank, 4 elevators (80,000 hushels), 1 flour mill, telephone, newspaper, 2 livery stables. Alt. 787. Pop. 500.

SPECIAL OPPORTUNITIES .- Creamery, lawyer, haker,

dentist.

ELGIN, on C.N.R., 167 miles s.w. of Winnipeg. C.N.R. Ex. Tel. C.N.R. Hotel, Elgin. 1 bank, 5 churches. Alt. 1,530. Pop. 500.

TELKHORN, on C.P.R. main line, 200 miles w. of Wlnnipeg. Dom. Ex. Tel. C.P.R. Ahundant supply of good water, 8-roomed high school, large industrial school, county court, hank, 3 churches, printing office. Hotels, Rosehery \$1.50, Manitoha. 2 lumher yards, 3 lmplement agents, 2 livery stables, garage, drug store, municipal telephone, cement sidewalks, agricultural society, grist mill, 3 elevators, shipping 400,000 hushels in 1911-1912. A fine mixed farming district. A.F. & A.M., C.O.F. and I.O.O.F. societies. Race track, rifle association, lawn tennis and cricket clubs. Alt. 1,630. Pop. 600. See Wallace Municipality under "Announcements" on page 77, and illus. Advt. Write J. Mooney, Sec. Bd. Trade, Elkhorn.

Norg.—Proposed main line of G.W.R. is shown to

touch Elkhorn with branch from N. Dakota.

TELM CREEK, on C.P.R. Souris line and hranch to Carman, 46 miles w. of Winnipeg. Hotels, Grandview, Wayside. 4 churches (Ang., Pres., Meth., R.C.), 1 school, 3 elevators (70,000 hushels), 1 hank, 2 livery stables, restaurant, laundry, 4 general stores, 8 others. Pop. 400. Write Clerk of Grey Municipality, Elm Creek.

TEMERSON, on Red River and C.P.R., C.N.R., G.N.R., N.P.R., and Soo line. Dom. and C.N.R. Ex. Tel. C.P.R., C.N.R. Hotels, Russell House \$1.50, Anglo-American \$1.50. 5 churches, 2 public schools, hank, elevator, farming, dairying and ranching, cement block plant, lumber yard, 2 livery stables, 10 stores, newspaper. Alt. 792. Pop. 1,055.

SPECIAL OPPORTUNITIES. - Dentist, contractor, creamery.

Write Town Clerk.

TGILBERT PLAINS, on Valley River and C.N.R., 198 miles n.w. of Winnipeg. C.N.R. Ex. Tel. C.N.R. Govt. 'phone, long dist. local and rural. Hotels, Commercial, King Edward \$1.50. 3 churches, consolidated

aipeg. mediaper.

Town

taxes.

terinty or

and

nipeg, Hotel, 1,000 ig at

olant,

es w. ndon, yard, Alt.

miles otels. ches, ouse. stem maneral

uphin orest terial Inder

pulp, đe. ipeg.

evere shop, aper.

leted

neral

ELKHORN.



Elkhorn is situate in the famous hard wheat belt of Western Manitoba. Crop failures are unknown. A mixed farming district. Virgin lands can be bought at a reasonable figure near Eikhorn. Read descriptions of Eikhorn and Wallace Municipality on pages 2, and 75, and write

of Trade, ELHHORN, MAN. Board SECRETARY, school, brick yard (cap. 31/2 millions), newspaper, creamery, lumber yard, 3 livery stables, 4 elevators (130,000 bushels), 2 hanks. Plan is projected to make an artificial lake for power and picturesque resort. Neighborhood supplies marl brick clay, spruce, tamarack, poplar. Big and small game. Alt. 1,314. Pop. 575.

SPECIAL OPPORTUNITIES.—Flour mill, beet sugar factory. Ahundant water power available, easily developed.

Write Sec. Bd. Trade.

¶GIMLI, on Lake Winnipeg, on C.P.R., 59 miles n. of Winnipeg. Elec. Ry. to Selkirk, 37 miles. Dom. Ex. Tel. C.P.R. Hotels, Lakeview, Gimli. 2 cburches (Luth., Unit.), high school, Govt. telephone, 10 lumber vards, newspaper, 3 livery stables, 4 stores, park. Large quantities of wood from mills on the Lake are brought here and reshipped. Pop. 600.

Note.—\$30,000 school will be completed in 1914. SPECIAL OPPORTUNITIES .- Saw mills, planing mills,

lawyer, hank. Write Sec.-Treas. of village.

TGLADSTONE, on C.P.R. and C.N.R., 35 miles from Portage la Prairie. Ex. and Tel. C.N.R. Hotels, Alhambra and Travelers \$1.50. 4 churches, public school, 2 hanks, 3 elevators, sasb and door factory, brick factory, flour mill, machine shop, creamery, telephone, 2 livery stables, newspaper. Alt. 884. Pop. 782. Write Sec. Bd. Trade.

¶GLENBORO, on C.P.R., 105 miles s.w. of Winnipeg. Dom. Ex. Tel. C.P.R. Hotels, Leland, Queen's. 4 churches (Ang., Pres., Luth., Metb.), 3 elevators (90,000 busbels), telephone, lumber yard, 2 banks. Alt. 1,231. Pop. *400.

GRAND VIEW, on C.N.R. main line, 30 miles w. of Dau-phin. C.N.R. Ex. and Tel. 5 elevators, lumber mill (120,000 ft. per day), machine shop, 2 banks, botel, intermediate schools, \$10,000 theatre, waterworks, sewers, granolithic sidewalks. Centre of fertile farming district. Duck Mountains on north, heavily timbered, abounding with game. Alt. 1,431. Pop. *637.

SPECIAL OPPORTUNITIES .- Brick yard, grist mill. creamery, stave factory, box factory. Write Mayor or Sec. Bd. Trade.

IGRETNA, on C.P.R. and Midland div. G.N.R., 70 miles from Winnipeg. Dom. Ex., C.N.R. Ex. Tel. C.P.R. and G.N.R. Hotels, Queen's, Anglo-American \$1.50. 6 elevators (103,000 busbels), telephone, lumber yard, 1 hank, newspaper, livery stable, customs and immigration office, 3 churches (Pres., Luth., R.C.). Alt. 829.

THAMIOTA, on C.P.R. Miniota hranch, 50 miles n.w. of Brandon. Dom. Ex. Tel. C.P.R. Hotel. 6 elevators (162,000 bushels), flour mill, 3 churches, 2 hanks, large public school, telephone, acetylene gas for domestic light, 2 lumber yards, newspaper, 4 livery stables, 2 large stores, 4 implement warehouses. Alt. 1,696. Pop. *565. SPECIAL OPPORTUNITIES.—Butcher.

THARTNEY, on C.N.R. and C.P.R. Estevan hranch, 40 miles from Brandon. Dom. Ex., C.N.R. Ex. Tel. C.P.R. and C.N.R. Hotels, Avondale, Imperial \$2. 4 churches, school, 2 hanks, opera house, 6 elevators, brick plant, telephone, 2 lumber yards. Seven lakes within 20 miles furnish good goose and duck shooting. Pop. 630,

SPECIAL OPPORTUNITIES.—Development of electric power in Souris River, flour mill idle for lack of capital. Write Sec.-Treas. Bd. Trade.

THOLLAND, on C.P.R., 86 miles w. of Winnipeg. Dom. Ex. Tel. C.P.R. Hotel. 5 elevators (330,000 busbels), flour mill, telephone, lumber yard, livery stable, newspaper, 1 hank. Alt. 1,237. Pop. 500.

SPECIAL OPPORTUNITIES.—Creamery, elec. light, brick plant, good clay nearby, hutcher. Wrlte Sec.-Treas. of Victoria Municipality, Holland.

of Winnipeg. Dom. Ex. Tel. C.P.R. Hotels, Leland. Grand Central, Melville. 4 churches, 2 banks, town hall and opera bouse, 5 elevators (137,000 husbels), 2 livery stables, newspaper, gymnasium. flour mill, cement block plant, 2 lumber yards, 1 sash and door factory, 1 machine shop, telephone, electric light and power plant, public and bight schools, a ladies' brass hand. An exhibition beld here annually. Fine lake bere, makes a good summer resort. Alt. 1,625. Pop. over 1,010.

SPECIAL OPPORTUNITIES.—Creamery, laundry, garage. Write Sec. Bd. Trade.

MACGREGOR, on C.P.R., 78 miles w. of Winnipeg. Dom. Ex. Tel. C.P.R. Deer Station on G.T.P., 34 mile distant. Hotels, Stanley \$1.50, Grandview \$1.50. 3 churches, bank, newspaper, 3 elevators, creamery, wheat and grist mills. Pop. 700.

SPECIAL OPPORTUNITIES.—Flour mill, brick plant, dentist, good botel. Write Sec. Development League.

T\$MANITOU, on C.P.R., 102 miles s.w. of Winnipeg. Dom. Rx. Hoteis, Cassin House, Ellis House \$1.50. 5 churches, public and Normal schools, new \$30,000 consolidated school, county court, opera bouse, skating and curiing rink, acetylene gas for domestic use. Cement sidewalks, good fire protection. Agric, society, newspaper, 2 banks, 5 elevators, flour mill, 2 liveries, garage, 2 lumber yards, 5 implement agents, tailor, 2 barness sbops, 3 general stores and 15 others. Surrounded by rich mixed farming district. Abundant supply of exceptionally pure water at from 10 to 30 feet. Pop. 639.

Norg.—Nat. gas bas been discovered in large quantities 10 miles from Manitou. Boring operations commenced in July, 1913. Land Tities office, new post office, and

Customs House expected in 1914.

329.

of tors

ght.

res.

40

Γel.

\$2.

OTS.

kes

ng.

tric

m.

ls), ws-

ick of

.w.

nd.

wn

2

nt

ΓΥ, VeΓ

An

es

re.

g. 3/4 0.

У.

t.

SPECIAL OPPORTUNITIES.—Oatmeal mill, creamery, aerated water plant, brick plant, photographer, pork packing, furniture dealer. See Pembina Municipality under "Rural Municipalities" and Illus. Advt. Write Sec. Bd. Trade.

MELITA, on Souris River and C.P.R., 67 miles from Brandon. Dom. Ex. Tel. C.P.R. Hotels, Metropolltan, Commercial \$1.50. 4 cburches, collegiate and high school, Land Titles office, 3 parks, one on Souris River used for plenies; 5 elevators (161,000 busbels), flour mill, brick plant, cement block plant, telephone, 2 lumher yards, 2 banks, 2 newspapers, crea.mery, 3 livery stables. There are strong indications of natural gas. Alt. 1,410. Pop. 750.

SPECIAL OPPORTUNITIES.—Electric light plant. Write Sec. Bd. Trade.

MIAMI, 80 miles s.w. of Winnipeg, at foot of Pembina Mts., on Miami-Somerset branch of C.N.R. Ex. and Tel. C.N.R. 3 churches, 3 elevators, 1 lumber yard, several stores, 1 hank, 1 school. Good district for mixed farming. Pop. 400.

MINNEDOSA, on Little Saskatchewan River, a div and terminal point of C.P.R. Minnedosa branch, 79 miles w. of Portage la Prairie. Dom. Ex. Tel. C.P.R. Hotels, Tremont \$2, Manitoha \$1.50. 5 churches, 2 banks, 5 elevators (126,000 hushels), 3 lumber yards, electric light, telephone, 1 newspaper, 3 livery stahles, sash and door factory. Centre of Northern Judicial District. Alt. 1,671. Pop. 2,000.

SPECIAL OPPORTUNITIES.—Out meal mill, brick plant strawboard mill, starch factory. 1,000 b.p. electric power

developed. Town offers free altes, cheap water power and partial tax exemption to new industries. Write Sec. Bd. Trade.

MORDEN, on Cheval Creek, Midland Ry. connecting with G.N.R. to south, on C.P.R., 81 miles s.w. of Winnipeg. Dom. and G.N. Ex. Fel. C.P.R. and G.N.W. Hotels, Arlington \$2, Manitoba. 5 churches and synagogue, large public and high schools, 2 hanks, electric light plant owned hy town, 3 elevators (90,000 bushels), up-to-date creamery, chop mill, flour mill, cement hlock plant, telephone, 2 lumber yards, 1 newspaper, 3 livery stables, pump factory, court house and jail, veterinary surgeon, garage, hospital (22 beds), Nurses' Home and isolation hospital. Good farming district. Cement deposits 14 miles distant. Alt. 988. Pop. 1,500.

Norg. -\$20,000 post office and customs house to he

completed in 1914.

SPECIAL OPPORTUNITIES.—Dalrying and mixed farming.

Write Sec. Bd. Trade.

MORRIS, on C.P.R., C.N.R., G.N.R. and N.P.R., 40 miles a. of Winnipeg, on Red River. Dom. Ex., C.N.R. Ex. Tel. C.P.R. and C.N.R. Hotels, Commercial, Cecil \$1.50. 7 churches, school, 1 hank, 4 elevators (120,000 hushels), hrick plant (delity output 50,000), telephone (largest exchange in Maritcha except Winnipeg), 2 lumber yards, newspaper, 3 livery stables, 2 machine shops, municipal gas plant, 3 general stores. Alt. 773. Pop. 700.

NOTE.—In 1914 will be huilt C.N.R. cut-off from Portage la Prairie to Vita, and hridge crossing Red River

at Morris, and dlv. point ry. shops.

SPECIAL OPPORTUNITIES.—Flour mill, creamery, waterworks, gents' furnishing, dentist, haker, heet sugar factory, flax mill, wago... maker, foundry, a second hrick yard, cheese factory, wholesale distributing warehouse for farm machinery, another hank. Write Sec. of Town of Morris.

NAPINKA, on C.P.R. Pemhina hranch and Estevan and Tilson hranch, 160 miles from Brahdon. Hotels, Leland, Russell \$1.50. 3 churches (Ang., Pres., Meth.), 1 public school, 4 elevators (122,000 hushels), telephone, newspaper, 1 lumber yard, 2 livery stables, 1 garage, laundry, about 12 stores, 1 bank, machine shop. Pop. 326.

SPECIAL OPPORTUNITIES.—Cereal mill, planing mill, flour and feed store, machine shop. Write Sec. Bd.

Trade.

TINEEPAWA, on White Mud River, on C.N.R. (div. pt.), and C.P.R., 61 miles n.w. of Portage in Prairie, 117 miles n.w. of Winnipeg. Dom. Ex., C.N.R. Ex. Tel. C.P.R. and C.N.R. Hotels, Hamilton, King Edward \$2. 4 churches, 2 public schools and collegiate, 4 hanks, 2 elevators, C.N.R. terminals and shops, oatmeal mill (300 bbls. capacity), 1 machine shop, hrick plant, sash and door factory, creamery, granite works, Laurentide Milk Co., 2 newspapers, 3 livery stables, 2 garages, match factory. Town owns electric light system and waterworks. Big game in Riding Mountains. Centre of a rich agricultural district. Summer fair of the N.W. Agric. and Art Association is held here. Alt. 1.209, Pop. 2,200.

SPECIAL OPPORTUNITIES.—Steam laundry, coid storage, mortgage ioans 6½ to 8%. Town gives free sites and special tax rates to industries. See Langford Municipality under "Rural Municipalities," and illus. Advt.

Write Sec. Bd. Trade.

NINGA, on C.P.R., 175 miles w. of Winnipeg. Dom. Ex. Tei. C.P.R. Hotel, Turtle Mountain \$2. 4 churches, high school, 5 elevators (127,000 hushels), 1 bank, telephone, newspaper, livery stable, C.P.R. Demonstration Farm. Pop. 300.

SPECIAL OPPORTUNITIES.—Photographer, lawyer, tailor, dressmaker, dentist, veterinary surgeon. Write Sec. Bd.

Trade.

ıt

e

0

n

CAK LAKE, on C.P.R. main line, 165 miles w. of Winnipeg, 32 miles w. of Brandon. Dom. Ex. Tel. C.P.R. Hotel, Leland \$2. 4 churches, high school, park and playground, agricultural grounds and buildings, bank, newspaper, skating and curiing rink, cement sidewalks, municipal telephone, 4 elevators (129,000 busheis), flour mill (750 hhls. daily), machine shop, 2 iumber yards. 2 livery stahles, 2 implement agents, 2 general stores, 2 hardware stores, drug store and several others, restaurant. A rich mixed farming district. Exceiient duck and goose shooting. Lawn tennis club (good shale courts), A.F.& A.M., I.O.O.F. and C.O.O.F. lodges. Exceptionally pure water supply at depths of from 2 to 10 feet. Alt. 1,415. Pop. 600.

SPECIAL OPPORTUNITIES.—Dentist, lawyer, creamery, horse-dealer, pork packing, photographer, dressmaker. See Sifton and Woodworth Municipalities under "hural Municipalities" and illus. Advt. Write Sec. Bd. Tage e.

TPILOT MOUND, on C.P.R., 126 miles w. of Winnipeg. Dom. Ex. Tel. C.P.R. Hotels, Queen's \$1.50, Shore

NEEPAWA, MAN. Manufacturers Investigate Before Locating



Mountain Avenue, Neepaws. The Industrial Centre of North-Western Manitoba

Free Sites to New Industries For further information write Seven Lines of Railways.

SECRETARY, BOARD OF TRADE, NEEPAWA, MANITOBA

House \$1.50. 4 grain devators (188,000 busbels), 5 churches, school, telephone, 2 mmber yards, Alt. 1,551. Pop. 500. Special Opportusities.—Flour mill, creamery, dressmaker, foundry. Trite Sec. Bd. Trade.

PLUMAS, on Jordan Creek, on C.N.R. main line, 107 miles w. of Winnipeg. 70 miles from Dauphin. C.N.R. Ex. and Tel. Hotel, Royal \$2. 3 boarding houses, 3 churches, park, bank, 2 elevators, 1 livery stable, 1 lumber yard, cement brick plant, 2 feed mills, 4 implement warehouses, 2 liveries, blacksmith, 10 stores, 1 newspaper. Pop. 400. Special Opportunities.—Lawyer, veterinary surgeon, jeweller, photographer, flour mill, creamery, starch factory, garage. Write Sec. Bd. Trade.

PLUM COULEE, on C.P.R. and G.N.R. Midland branch, 66 miles s.w. of Winnipeg. Dom. Ex. Tel. C.P.R. Hotels, Queen's, Commercial. 1 church, 1 school, 7 elevators, bank, telephone, lumber yard, 2 livery stables. Alt. 834. Pop. 460.

Special Opportunities.—Creamery, baker, flour mill. Write Sec. Bd. Trade.

PORTAGE LA PRAIRIE, 56 miles w. of Winnipeg, 15 miles s. of Lake Manitoba, with its fisheries, and in season, summer resort and bathing beach. On main lines of four transcontinental railway systems—the C.N.R., G.T.P. Ry. and the G.N.R. Dom. Ex., C.N.R. Ex., G.N.R. Ex. Tel. C.P.R., G.N.W. and C.N.R. Hotels, Portage \$2, Mercbants \$1.50, Leland \$1.50, Albion \$1.50, Empire \$1.50, Rossin \$1.50. County buildings, court bouse, General Hospital, Home for Incurables, Provincial Training School, Old Folks' Home, Indian school, armoury, drill hall, two country clubs. Industries: Grain elevators (5), flour mills (3), bricks (3), lumber yards (3), threshing machines and farm implements (2), structural castings, corrugated iron culverts, automobile garages (3), steel grain bins, oatmeal mills, pumps, sashes and doors. The neighborhood supplies sand and clay for brick and cement blocks and rough wood. City owns up-to-date waterworks, sewerage plant and electric plant. Power supplied at prices according to quantity used. A popular summer resort. The city owns extensive, ricbwooded park lands. Island Park is most attractive. Alt. 854. Pop. 6,500.

Note.—New Masonic Temple to be built in 1914.

SPECIAL OPPORTUNITIES.—Manufacture of strawboard and paper boxes, biscuits, starch, pickles, gasoline engines, automobiles, sboes, knitted goods, pianos, overalls, furni-

ture, canneries, wholesale leather goods. City offers free factory sites adjoining 4 great rys., tax exemption or fixed assessment for 20 years when 15 or more bands are employed. Several large firms have already moved from larger cities and put up substantial buildings here. Others propose doing so at an early date. Write Sec. Bd. Trade, Portage la Prairie, for maps, hooklets, etc.

¶RAPID CITY, on Little Saskatchewan River, on C.P.R. (div. pt.), C.N.R., 36 miles n. of Brandon. Dom. Ex. Tel. C.P.R., C N.R. Hotel. 5 churches, public school, bank, town owns electric light plant, 4 elevators and 1 warehouse (120,000 bushels), flour mill, 2 lumher yards, newspaper, 2 livery stables, 2 hrick yards, creamery. Three water powers, total estimated 40,000 h.p. Alt. 1,580. Pop. 750.

SPECIAL OPPORTUNITIES.—Oatmeal mill, sash and door

factory, laundry. Write Sec. Bd. Trade.

¶RESTON, on C.P.R., 200 miles from Winnipeg. Dom. Ex. Tel. C.P.R. Boarding house, 1 school, 4 courehes, telephone, 4 elevators (112,000 bushels), 2 livery stables. newspaper, laundry, 2 lumher yards, county court office. Pop. 600.

SPECIAL OPPORTUNITIES.—Flour mill, creamery. Write

Sec. Bd. Trade.

tRIVERS, on Little Saskatchewan River, on G.T.P. First div pt. w. of Winnipeg (142 miles). C.P.R. station at Wheatland (3 miles), on Brandon-Lenore hranch. Can. Ex. Tel. G.T.P. 5 churches (Ang., Meth., Pres., R.C., Greek-Luth.), consolidated school, town and fireball, agric. fair grounds, Govt. local and long dist. telephone, newspaper, moving picture theatre, hank, elevator, lumber yard, 2 auto. liveries, 2 general stores, 2 bardware, 14 others. Important coal supply station for G.T.P. main line. G.T.P. monthly payroll \$20,000. A rich grain-growing and mlxed-farming district. Deposits of sand and gravel. Foothall, hasehall, bockey, tennis and gun clubs. Pop. 1,000.

Note.—By-laws passed for \$20,000 general street improvements and \$8,000 additional fire protection.

SPECIAL OPPORTUNITIES.—Cement hlock plant, flour, oatmeal and grist mills, machine sbops and garage, bottling plant. Development of water power on Little Saskatchewan River, 1 mile from town. Dentist, veterinary surgeon. See Daly Rural Municipality under "Rural Municiplities," and illus. Advt. Write Sec. Bd. Trade.

ROLAND, on C.N.R. and G.N.R. (Midland), 55 miles s.w. of Winnipeg. C.N.R. Ex. Tel. C.N.R. Hotel, Commercial \$1.50. 4 churches, 2 hanks, 1 lumher yard, 5 grain elevators, 3 farm implement warehouses, restaurant, 48 stores. Alt. 855. Pop. 600.

ROSENFELD, on C.P.R., 57 miles from Winnipeg. Dom. Ex. Tel. C.P.R. Hotel, 5 elevators (93,000 hushels), telephone, lumher yard, livery stable, 1 bank, 1 Pres.

church.

-

or

m

ES.

le.

R.

ol.

ls.

y.

or

n.

S,

e.

te

st

at

1.

ii,

e,

e,

P.

ch of

ıd

et

r,

12

r-

al

TROSSBURN, 90 miles from Brandon, or Rosshurn hranch of C.N.R. C.N.R. Ex. and Tel. Hotels, Empire \$2, Queen's \$1. 1 school, 3 churches (Ang., Pres., Meth.), 1 elevator, 1 hank. Farm lands from \$10 to \$30. Pop. 400.

SPECIAL OPPORTUNITIES .- Flour mill, jeweller, tailor.

Write Sec. Bd. Trade.

TRUSSELL, on C.P.R. and C.N.R. Dom. Ex. and C.N.R. Ex. Tel. C.P.R. and C.N.R. 225 miles n.w. of Winnipeg. Hotels, Queen's, Grand Central. 4 churches, \$37,000 high school, 5 elevators, municipal electric light plant, 2 hanks, 1 pump factory, newspaper, 2 livery stables, cement block plant. Good farming land. Alt. 1,832. Pop. 700.

SPECIAL OPPORTUNITIES.—Oatmeal and flour mill,

steam laundry, dentist. Write Sec. Bd. Trade.

Tist. Boniface, on Red River opposite Winnlpeg, on C.P.R., G.T.P., G.N.R. and C.N.R. Dom. Ex., C.N.R. Ex., Can. Ex. Tel. C.P.R., G.N.W., G.T. and C.N. Electric Railway to Winnipeg. Hotels, St. George, Stockyards, \$1.50, Norwood, Couture, Quehec, St. Boniface, \$1.4 churches, Orphanage, Boys' Academy, convent. Seat of R.C. Archhishop of Manitoha. 3 public schools, I Normal, 2 collegiates, college, seminary, 2 hospitals, Old Folks' Home, 2 newspapers, 3 hanks, good water system, electric light and cheap power, 5 hrick factories, 5 lumher yards and planing mills, rolling mills, quarry, linseed oil mills, 4 elevators, flour mill, 6 sash and door factories, 2 paint factories, malting, tar paper works, ceiling and roofing plant, marhle and glass works, Artificial Ice Co., Stanley Mineral Springs and Brewing Co. locating here. Union Stock Markets Co. have expended \$1,000,000 on huildings and plant. Alt. 756. Pop. (Assessment Commissioner's return, 1913), 11,405.

Note.—The new Broadway hridge, costing \$600,000, to connect St. Boniface and Winnipeg, under construction. Electric Ry. extending double-track line to St. Vital,

where Manitoba Govt. are building new agrle, college

and university.

SPECIAL OPPORTUNITIES.—All industries connected with live stock trade. Ahattoirs, meat packing, tanneries, etc. Electric power at ½c. to 3c. per k.w. hr., with 10% to 40% discount. City is empowered to give fixed assessment on land for 20 years, and exemption from taxes. See illus. Advt. Write Sec. Bd. Trade.

ST. CLAUDE, on C.P.R., 62 miles from Winnipeg. Dom. Ex. Tel. C.P.R. Hotel, elevator (30,000 hushels), telephone, lumber yard, livery stable. Pop. 300.

SPECIAL OPPORTUNITIES.—Shoemaker, tlnsmith, doctor.

Write Agent C.P.R.

TISELKIRK, on Red River, head Lake Winnipeg navigation and seat of its fishing industry. Summer resort and industrial suhurb of Winnipeg. 22 miles n. of Winnipeg. on C.P.R. and Electric Railway. C.N. Railway to East Selkirk. Dom. and C.N.R. Ex. Tel. C.P.R. Hetels, Tel. C.P.R. Hetels, Merchants, Canada Pacific, Llsgar. 7 churches, 3 schools, 2 banks, newspaper, 2 liveries, saw and planing mill, hox factory, iron rolling mills and nut and bolt works, 1 wholesale merchandise, navigation companies, 3 cold storage plants, hydro-electric power at very low rate, splendid agricultural, horticultural and dairying district contiguous to city market. Concentrating trans-shipment point for Lake Winnipeg fishing industry, handling 7,000,000 lbs. per annum. Receiving point for ores and raw material from Lake. Point of shipment for Rice Lake Gold Fields on Lake Winnipeg. Pop. 3,200.

SPECIAL OPPORTUNITIES.—Brick or pottery factory, iron-working factories, motor boat factory, match factory, flour mill, market gardeners and dairying. Special inducements to manufacturers. See St. Andrew's and St. Clement's Municipalities under "Rural Municipalities" and illus. Advt. Write Bruce Campbell, Publicity Com-

missloner.

TSHOAL LAKE, on C.P.R. Dom, Ex. Tel. C.P.R. 181 miles w. of Winnipeg. Hotels, Lakeview, Alhion, Marshall. 4 churches, bank, 5 elevators, 1 block house (250,000 hushels), creamery, cement block plant, machine shop, telephone, lumher yard, newspaper, 3 livery stables, harness maker, 3 implement stores, 4 general stores, 10 others. Boating, fishing and shooting. A summer resort. Alt. 1,793. Pop. *591.

SPECIAL OPFORTUNITIES.—Oatmeal mill, deutlst, wood-

worker. Write Sec. Ed. Trade.

TSOMERSET, on C.N.R., at junction of Carman-Virden and Morris-Somerset hranches, 87 miles s.w. of Winnipeg. C.N.R. Ex. Tel. C.N.R. 2 hotels. 4 churches, public and nigh schools, 2 hanks, 3 elevators, 3 general stores, 4 inplement agents, 2 blacksmiths, druggist, newspaper. A mixed farming and dairying country. Alt. 1,565. Fop. 450.

SPECIAL OPPORTUNITIES .- Flour mill, veterinary sur-

grou. Write Sec. Bd. Trede.

TSOURIS, on Souris River and C.P.R., 31 miles s.w. of Brandon, div. pt. Dom. Ex. Tel. C.P.R. Hotels, King Edward, Crescent \$2, Glenwood \$1.25. 4 churches, 3 elevators, telephone, planing mill, public and high schools, flour mill, show case factory, foundry and machine shop, acetylene gas plant, which lights town, waterworks and sewerage system, a fine natural park with good fishing, boating and safe hathing, C.P.R. shops. Alt. 1,400. Pop. 2.000.

SPECIAL OPPORTUNITIES.—Hectric light, hrick plant, laundry, huilding houses to rent, plumbers and gashtters, vegetable cannery. 800 h.p. can he developed. Write

Sec. Bd. Trade.

ge

ed

es.

to

55-

See

m.

le-

DT.

a-

nd

eg,

LSt

ls.

ls.

OX

e-

ge

id

OF

B.

iil

ds

Ty,

ry.

n-

St.

S'

m-

R.

D.

lse

ne

es,

10

rt.

d-

**STONEWALL, on C.P.R. Arborg hr., 21 miles n.w. of Winnipeg. Dom. Ex. Tel. C.P.R. Hotels, Canada Pacific \$2.00, Hudson Bay \$1.25. 4 churches, public school, collegiate institute with agriculture branch, 2 hauks, elec. light and power plant, 2 elevators, pickle factory, small packing plant, 2 lumber yards, planing mill, brick yard, 2 stone quarries, 8 lime kilns, 2 newspapers, 3 livery stahles. Deposits of building stone, llme, gravel and sand. Alt. 826. Pop. 1,300.

NOTE.—Elec. Ry. to Winnipeg will be completed in 1914.

Special Opportunities.—Market gardening and milk for Winnipeg market. Mixed farming. Residential sub-

urb for Winnipeg. Write Pres. Bd. Trade.

¶‡SWAN RIVER, on Swan River, 275 miles n.w. of Winnipeg, div. pt., on C.N.R. Winnipeg-Prince Alhert line and terminus of C.N.R. Thunderhill hranch. C.N.R. Ex. C.N.R. Tel. Hotel, Commercial \$2. 5 churches, \$25,000 high school, public school, agric. falr grounds, firehall, hospital, theatre. Town owns sewerage system. 2 hanks, 2 elevators (40,000 bushels), flour mill. creamery, machine shop, 4 implement agents, 4 liveries, saw mill, stock yards, wholesale oll distributing plant. Newspaper, photographer, 4 general, 2 hardware and several other stores, 3 restaurants. Extensive timber limits in vicinity,

WINNIPEG AND

The Canadian Prairie Provinces, now attracting hundreds of thousands of settlers annually, offer the GREATEST GROW. ING MARKET IN THE WORLD TO-DAY for manufactured goods of nearly every description. WINNIPEG, railroadand business centre of the whole Canadian West, offers unparalleled OPPORTUNITIES TO MEN, MONEY AND ENTERPRISE.



In the Heart of the Busin

Manufacturers, Get Information Nov about

READ THE WONDERFUL STOAT

Population of Winnipeg 1902	Business Growth Winnipeg Bank Clearings 1902. \$188,370,033 1904. 294,601,437 1906. 504,585,914 1908. 614,111,801 1910. 953,415,281 1911.1,172,762,142 1912.1,537,817,524	Building Grewth Winnipeg Building Permits 1903-5 \$26,264500 1906-8 24,444300 1909 9,226,25 1910 15,116,50 1911 17,550,00 1912 20,563,70
------------------------------	---	---

Trade Turnover (annual), \$150,000,000

Read description of Winnipeg on page 44

Special Reports Furishal 1

CHARLES F. ROLAND, WINNIPEG INDUS

WESTERN CANADA

Locate your Canadiao Factory lo the Central City of Canada, where you can get cheap power, cheap sites, low taxatioo, plenti-ful supply of raw materials, best of labor conditions and unexcelled railway facilities.

Special Reports on Any Line of Industry



the Business Section, Winnipeg

v about this Rich and Ever Increasing Market

L STORY OF WINNIPEG IN FIGURES rewth

264500	19
144300	1
26,25	19
16,50 *	1
50.00	î
63,70	

uiling

eds of

ROW.

ctured busi-

lleled

RISE.

TACA	25,077,400
1902	28,615,810
1905	62,727,680
1906	80,511,727
1909	131,402,800
1911	172,677,250
1912.	214,360,440
TOTO THE	Rate-13 mills

Total Assessment

Winnipeg Realty

Growth
Increase in Winnipeg Factory Output
1900\$ 8,606,248
1905 18,983,248
1910 39,400,608 370 Factories.
18,000 hands employed. \$50,000,000 invested.

Industrial

Progress in Schools		
	No. of Tchrs.	Attend-
1871.	1	35
	49	2,831
	119	7,500
	192	11,675
	340	17,738
	375	21 210
1912.	450	23,000

Wheat Inspected, 1911, 104,000,000 bushels

Read description of Wannipeg District on page 79

Furnship Free on Application to

INDUSTRIAL BUREAU, WINNIPEG, CANADA

over 85 million feet-cut ln 1912. The distributing centre of rich stock-raising, grain-growing and market-gardening district—fall wheat a feature. Blg game shooting and fisbing. Tennis, hasehall, foothall, hockey and snowsboe clubs. Pop. 850.

Note.—Park to be completed in 1914. C.N.R. are planning large extensions to yards, roundbouse, etc.

SPECIAL OPPORTUNITIES.—Electric light and power plant, 800 b.p. awalting development. Pottery plant, brick yard, heet sugar industries, wholesale produce and cold storage warehouse, furniture factory, first-class gents' furnishing store, good confectionery store, good restaurant, blacksmith shop, machine shop, dentist and good husiness openings in almost any mercantile line. See Swan River Municipality under "Rural Municipalitles" and Illus. Advt. Write for free pamphlets to Sec. Bd. Trade.

THE PAS, at junction of Saskatchewan and Opasquia rivers, on C.N.R. Steamers to local points. Ex. and Tel. C.N.R. Hotel, Opasquia. 3 churches (Ang., Meth., R.C.), public and R.C. schools, hospital. 2 banks, lumber mill (monthly output 5,000,000 ft.) employing 500 men, has its own electric light plant and waterworks. 7 general stores, 13 others, 6 restaurants, newspaper, Dom. Lands Agency, Customs outport, Indian agency, Station of R.N.W.M.P., Indian Reserve (7,500 inbabitants). Neighborbood supplies practically unlimited lumber. Beautiful lake and river scenery, fishing, big and small game. Foothall, basehall and tennis clubs. Pop. 1,509.

Note.—Court bouse and gaol, municipal light, water

and sewerage systems will be completed in 1914.

SPECIAL OPPORTUNITIES.—Boat factory, sash and door factory, brick yard, soft drinks factory, building bouses to sell or rent; photographer, market gardening, dairying. Write Sec. Bd. Trade.

TRANSCONA, 6 miles e. of Winnipeg, on G.T.P., C.P.R., C.N.R. 150 mlles of yard trackage. Can. Ex. Hotels, Transcona, Queen's. 4 churches (Ang., Meth., Pres., R.C.), 3 public schools, municipal buildings, fireball, 3 parks, newspaper, telephone, 2 banks. Town owns water system. Electric light supplied by City of Winnipeg. Electric power, domestic rate 5c. per k.w.h.; industrial, 3c. Tax rate, 10 mills. Industries: Planing mill, tar and chemicals, cartridges, paving blocks, G.T.P. railway shops and roundhouse employ about 1,000 men and will employ 5,000 when completed. Good dairying country.

Football league (6 teams), baseball, bockey and gun clubs. Pop. 3,000.

Norr.-New \$130,000 school, and new botel under

construction.

re

g

d

e

r

đ

13 đ đ

đ

.

r

1

SPECIAL OFPORTUNITIES.—Great scarcity of workmen's louses. To manufacturers, cheap sites, good sblpping facilities, cheap power. Write Sec. Bd. Trade.

TREHERNE, on C.P.R. Souris hranch. Dom. Ex. 77 miles from Winnipeg. Hotels, Ontario, Tel. C.P.R. Central. 5 churches (Ang., R.C., Pres., Bap., Meth.), public and blgh schools, 4 elevators (144,000 bushels), 2 lumber yards, 2 hanks, flour mill, creamery, electric light, newspaper, 1 machine shop, 15 stores. Natural gas in small quantities. Alt. 1,211. Pop. 650.

SPECIAL OPPORTUNITIES .- Cement works (marl found In quantities one mile distant). Good fruit-growing soil.

Write Sec Bd. Trade.

TVIRDEN, on Gopher Creek, on C.P.R. main line and Pheasant Hills hranch, and C.N.R. terminus branch line, 48 mlles w. of Brandon. Dom. Ex., C.N.R. Ex. Tel. C.P.R. and C.N.R. Hotels, Balmoral, Central, Alexander. 4 churches, flour mill, 2 machine shops, 6 elevators (240, 000 bushels), 3 hanks, opera bouse, town acetylene gas works, cement block plant, brick plant, newspaper, 4 livery stables, 1 pump factory, creamery, 1 foundry. Alt. 1,444. Pop. 2,200.

SPECIAL OPPORTUNITIES.—Sash and door factory, cement works, waterworks, steam laundry, jeweller. Write Sec. Bd. Trade.

WASKADA, on C.P.R., 17 miles from Deloraine. Dom. Ex. Tel. C.P.R. 3 churches, school, firehall, hank, 4 elevators (110,000 hushels), telephone, cement hlock plant, newspaper, livery stable, garage, 2 lumber yards, skating and curling rink, 2 pool rooms. Pop. 400.

SPECIAL OPPORTUNITIES .- Grist mill, hotel, develop-

ment of natural gas. Write Pres. Bd. Trade.

TWAWANESA, on Souris River and C.N.R., 25 miles s.e. of Brandon. C.N.R. Ex. Tel. C.N.R. and C.P.R. 3 churches, school, opera house, 1 flour mill, 1 machine shop, 1 hank, intermediate and high schools, H.O. of Occidental Ins. Co., Wawanesa Mutual Ins. Co. and Occidental Trust Co. Alt. 1,198. Pop. *350. Write Sec. Bd. Trade.

WINKLER, on C.P.R. branch line, 74 miles s.w. of Wlnnlpeg. Dom. Ex. Tel. C.P.R. Hotel, Stanley. 2 churches

(Men. and Bergtbaler), \$12,000 school, 4 elevators, dour mill, telephone, livery stable, bank, 2 lumber cos., billiard ball, 2 drug stores, bardware, 2 general stores. Alt. 888. Pop. *458.

Special Opportunities.—Barber, laundry.

T:WINNIPEG, at confluence of Red River and Assiniboine River. Capital of Manitoba, 60 miles n. of U.S. hound-ar. Incorporated as a city 1874. Hotels, Royal Alexandra \$3 up, Queen's \$2.50 up, Empire \$3 up, Marlaggi, Winnipeg, Leland House \$2, St. Regis \$1.50 up, Seymour \$1.50, Clarendon \$2 up, Stratbcona \$1.50 up, and many others. On C.P.R., C.N.R., G.T.P., G.N.R. and N.P. Tel. C.P.R., G.N.W. and C.N.R. Dom. Ex., Can. Ex., C.N.R. Ex. Wes'ern beadquarters of C.P.R. Water transportation on Lake Winnipeg and Red River. largest grain market in the world. The neighborhood supplies wheat and coarse grains, wool, flax, hides, brick clays, glass sands, spruce timber, gypsum, peat, sait, mauganese. Civic power, electric, 60,000 h.p. developed, from 1/2c. per kilowatt. Winnipeg's wholesale turnover exceeds \$150,000,000 annually, and has an enormous mercantile territory under development. Clearing house returns, \$106,956,720 in 1901; \$1,537,817,524 in 1912. The C.P.R., C.N.R. and G.T.P. shops are located bere. Winnipeg has 370 factories, employing over 18,000 hands, including tents, boxes, cement, hutter, carriages, cigars, confectionery, wire, flour mills, harness, Iron works, jewellery, packing houses, soaps, clothing, wood fixtures, farm traction engines, steam hoilers, structural steel works, planing mills, breakfast foods, rolling mills, cabinets, caskets. Value of annual output of manufactured products \$43,000,000. Pop. 42,340 in 1901; 1912 civic census (approx.) 203,000.

SPECIAL OPPORTUNITIES.—Factories, clothing, foodstuffs, footwear, metal goods, bardware, woodenware, flax and jute goods, linen mills, agricultural implements and machinery, heet sugar works, chemical works, and all lines of industries; banking, loan companies, real estate. See Winnipeg District under "Announcements" on p. 79, and illus. Advt. Write for free information to Chas. P. Roland, Commissioner, Permanent Exposition of Industries, Wlonlpeg, as to manufacturing possibilities in

any line of industry.

Rural Municipalities

The statistics and particulars in these descriptions have been supplied by the officials of the rural municipality in each case. The descriptions of a few municipalities have not been included where no returns have been received by the Editors. For statistical purposes the province is divided by the Government into crop districts known as the Eastern, North Central, South Central, North Western, and South Western. This division has been followed here.

Eastern District

Area 108 miles e. and w. by 120 miles n. and s. approx. Comprises municipalities of Assiniboia, Bifrost, Brokenhead, Charleswood. De Salaberry, Fort Garry, Franklin, Gimli, Hanover. Kildonan, La Broquerie, Macdonald (east half), Ritchot, Rockwood, Rosser, St. Andrew's, St. Anne, St. Clement's, St. Paul's. St Vital. Sprague, Springfield, Stuartburn, Tache, Whitemouth. Average crops per ucre in 1912: Wheat, 25 bush.; oats, 48; barley, 38; flax, 13; roots, 225. Homestead lands available Average price per acre of raw lands, 84 to 820; improved farms. 815 to 850.

ASSINIBOIA. Area 27,600 acres, 2,000 acres cultivated. Extends 12 miles westerly from Winnipeg city limits and 4 miles north. Land is rolling: soil black loam, 8 in., with clay subsoil. Watered by Assiniboia River, at southern extremity. Served by Man. S.W. Ry., C.N.R. and G.T.P. Wells from 30 to 130 feet. Mixed farming. A large portion has been subdivided into huilding lots. Average price (not based on productive value) of improved farms \$200. Electric cars to Headingly village. Pop. about 9,000, including English, Canadians (English and French). Write Clerk of Municipality, Kirkfield Park P.O.

BIFROST. Area 571,775 acres, 7,542 acres cultivated. Situate on west side of Lake Winnipeg. Land is flat and marshy, about three-fifths covered with spruce, tamarack, hirch and poplar. Stony ridges running northwest and southeast. Soil, black loam 3 to 12 inches on hard, greyish subsoil, stony in parts. Watered by Icelandic River and Lake Winnipeg in east. Served by C.P.R. Teulon branch, C.P.R. Gimil branch, and C.N.R. Rose Isle branch under construction. Govt. 'phone to Winnipeg. Local markets at Arborg and Icelandic River.

Mixed farming. Wheat averages 20 bush.; oats, 45; bariey, 40; flax, 15. Pop. 3,500, including Icelanders, Ruthenians, Hungarians, and Canadians. About 1,000 homesteads available. Price of raw lands per acre, \$7 to \$20; improved, \$10 to \$30. Write Sec.-Treas. of Municipality, Huausa P.O.

BROKENHEAD. Area 180,480 acres, 30,000 acres cultivated. Land is rolling and good along rivers and near Beausejour, elsewhere sandy or blue clay. Watered by Brokenhead River. Wells 20 to 75 ft. Markets at Winnipeg and Kenora, Ont. Served by C.P.R. main line. Mixed farming and grain. Wheat crops of 35 bushels; oats, 80; barley, 45; flax, 18, are common. Pop. 5,000, including Poles and Germans. No bomesteads available. Price per acre of raw lands, \$15 to \$20; improved, \$35 to \$60. Write Sec. Treas. of Municipality, Beausejour.

DE SALABERRY. Afea comprises 158,444 acres, 43,374 acres cultivated. Land is flat and dry. Soil black loam, 2 feet deep, especially good land west of C.P.R. Watered by rivers. Wells 50 to 350 ft.; good water east of C.P.R., scarce westwards. Markets at Dufrost, Carey, Otterburna, St. Plerre and Winnipeg. Served by C.P.R. Mixed farming. Wheat averages 22 busbels; oats, 60; bariey, 35; flax, 18. Pop. 1,770, including French Canadians, Americans and English. Price per acre of raw lands, \$20; improved, \$35 to \$40. Write Sec.-Treas. of Municipality, St. Plerre P.O.

FRANKLIN. Area, about 225,000 acres. Land is mostly rolling, with some scrub and poplar. Soil, black loam, 8 to 12 in. deep, on clay subsoil. Watered by rivers and creeks. Wells 12 to 24 ft. A grain-growing district, well suited to mixed farming. Considerable amount of corn grown for fodder. Market at Winnipeg. Served by C.P.R. and C.N.R. Average crops per acre: Wheat, 12 to 20 bush.; oats, 30 to 60; barley, 20 to 40; flax, 10 to 15. Pop. about 3,000, including Canadians, Americans and Germans. No homesteads available. Average price per acre of raw lands, \$12 to \$20; improved farms, \$25 to \$45. Write Sec.-Treas, of Municipality, Franklin.

GIMLI. Land is rolling. Soil black loam, 6 to 10 ln. deep, on white clay subsoil. Wells, 20 to 100 ft. A mixed farming district. Cattle raising and dairying predominate. Grains and vegetables do well. Local market at Glmli. Winnipeg 50 miles distant. Served throughout by 2 lines of C.P.R. and steamers on Lake Winnipeg. Country is well wooded. Good scenery. Average crops

per acre: Wheat, 25 hush.; oats, 65; harley, 30. Pop. 2,377, including Icelanders, Germans, Poles and Ruthenlans. A few homesteads available. Average price per acre of raw lands, \$6 to \$10; improved farms, \$10 to \$40. Write Sec.-Treas. of Municipality, Gimli.

7

HANOVER. Area 183,316 acres, 32,041 acres cultivated. Land is flat; marshy at c. corner; elsewhere dry. Soil in s.e. of 3 tps. is sandy; of 2 tps. sandy loam; Tp. 7, R. 42, is good land. Wells from 10 to 150 ft. Served by C.P.R. Soo Line and C.N.R. Farming mixed, grain and dairying. Markets at Otterburne, Niverville and Giroux. Crops average: Wheat, 15 hush.; oats, 40; harley, 30; average price per acre, \$4 to \$15; improved farms, \$8 to \$50. Pop. 3,560. Write Sec. of Municipality, Chorlitz P.O.

LA BROQUERIE. Area 132,577 acres, 6,558 acres cultivated. Land is rolling and marshy between the hills. Soil sandy loam, about 12 in. subsoil, clay to the north, gravelly to south. Watered hy wells 15 to 150 ft. Markets, Winnipeg in summer, lumber camps in winter. Served hy C.N.R. Mixed farming. Wheat averages 15 hush.; oats, 45; barley, 40; flax, 8; roots, 150. Pop. 1,500, French and Germans. Hudson's Bay Co. and Western Trust Co. have lands for sale. Two townships available for homesteads. Price per acre of raw lands, \$5; improved, \$20. Write to Sec.-Treas. of Municipality, La Broquerie P.O.

RITCHOT. Land is flat. Soil, black loam, 2 to 3 ft. deep. Watered by Red River and numerous coulees. Wells average 60 ft. A mixed farming district. Within a few miles of the Winnipeg market. Served by C.P.R. and C.N.R. Pop. ahout 2,000, chiefly French Canadians. No homesteads available. Average price per acre of land in southern part, \$50; nearer the city, ahout \$100. Write Sec.-Treas. of Municipality, Ritchot.

ROCKWOOD. Area 344,940 acres, 43,272 acres cultivated. Land is slightly rolling and dry. Soil generally black and clay loam, 1 to 5 ft.; clay subsoil, but varies greatly. Wells 20 to 60 ft. Winnipeg, and local markets at Stonewall, Balmoral, Gunton, Teulon, Stony Mountain. Served by C.P.R. and C.N.R. Grain growing and dairying. Wheat averages 22 bush.; oats, 50; harley, 70; flax, 15; potatoes, 250. Pop. 4,610. Price per acre of raw lands, \$10 to \$40; Improved, \$20 to \$100. Some homesteads available. Write Sec.-Treas. of Municipality, Stonewall P.O.

OAK LAKE Where PROSPER WIII



Our Lake is Surrounded by a Rich, Mixed Parming Country

A Prosperous Town Surrounded by Prosperous Farmers

Read the description of Oak Lake on page 33, and of Sifton and Wallace Rural Municipalities on pages 73 and 75. Further information will be gladly given by the

OAK LAKE, MANITOBA SECRETARY, BOARD OF TRADE

ROSSER. Area 107,380 acres, 36,490 acres cultivated. Land is rolling. Soil black loam; clay subsoil. Watered by wells 45 to 90 ft. Market at Winnipeg. Served hy C.P.R. and C.N.R. Mixed farming. Wheat averages 20 hush.; oats, 40; harley, 35; flax, 18; roots, 250. Pop. 3,500, of various nationalities. Price per acre of raw lands, \$25; improved, from \$50 up. No homesteads available. Write Sec.-Treas. of Municipality, Rosser P.O.

ST. ANDREW'S. Area, 171,062 acres; 12,319 acres cultivated. Land is rolling, with scrub. Soil, black loam, 10 to 48 in.; clay subsoil. Watered by creeks and wells, 16 to 36 ft., and Red River and Lake Winnipeg on eastern boundary. Served by C.P.R. Markets, Winnipeg and local. Grain and mixed farming. Wheat averages 31 husb.; oats, 90; barley, 56; flax, 18. Pop. 2,077, including Canadians, Icelanders, English and Americans. No homesteads available. Average price per acre of raw lands, \$20; Improved, \$35. Write Bruce Campbell, Publicity Commissioner, Selkirk.

ST. ANNE. Area, 96,259 acres. Land is folling. Soil, sandy loam and dark hlack loam. Watered by River Seine. Wells, 30 to 200 ft. A mixed farming district. Oats average 60 bush. per acre; barley, 25; flax, 10; roots, 200. Pop. 1,200, including French, English and Germans. Ahout 200 bomesteads available. Average price per acre of raw lands, \$8 to \$25; improved farms, \$30 to \$40. Write the Reeve, St. Anne.

ST. CLEMENT'S. Area, 300,000 acres, of which 10,198 are cultivated. Land is rolling, with thickets of small timher. Some low lands in northern part near mouth of Red River, of which about 10,000 acres are cut annually for hay. Soil, deep black loam, 12 to 28 in. deep, on clay subsoil. Served by C.N.R. and C.P.R. Markets, Winnipeg, Selkirk and local. A mixed farming district. Wheat yields 30 to 40 bush.; oats, 75 to 100; barley, 50 to 70; flax, 15 to 20. Pop. 3,970. Mostly English speaking. Some Gallcians. No bomesteads available. Average price per acre of raw lands, \$15 to \$20; Improved farms, \$30 to \$60. Write Bruce Camphell, Publicity Commissioner, Selkirk.

ST. PAUL'S. Land is sloping and in some parts hilly. Well drained. Soil, black loam, 15 in. deep, on clay subsoil. Watered hy Red River, flowing through centre of municipality. Good water at 40 to 100 ft. A mixed farming and market gardening district, producing oats, harley, vegetables and bay. Closely adjoining City of

Winnipeg. Served hy C.P.R., C.N.R. and Electric Ry. Markets at Winnipeg and Transcona. Average crops per acre: Wheat, 25 hush.; oats, 60; barley, 40; roots, 200. Pop. ahout 800, English speaking. No homesteads available. Average price per acre of raw lands, \$100; Improved farms, according to location. \$200 to \$400. Write The Reeve, St. Paul's.

SPRAGUE. Area 552,960 acres, 1,712 acres cultivated in s.e. corner of province. Land about half dry and rolling; balance marshy, with fail for drainage. Soil, part sandy loam; part clay loam, 12 to 18 ln., with clay subsoil. Flowing wells from 65 to 100 ft. Served hy C.N.R. Mixed farming. Crops average: Wheat, 30 bush.; oats, 50; harley, 35; flax, 18; roots, 400. Pop. ahout 1,200, including English, Americans, French, Scandinavians and Austrians. Homestead land available. C.N.R. Land Co. and Hudson's Bay Co. have lands for sale. Local markets at Piney, Sprague, Vassar. Write Sec. of Municipality, Pine Valley P.O.

STUARTBURN. Land is flat or slightly rolling, and generally well drained. A few marshy places. Fertile dark sandy soil. Good water at 10 to 20 ft. A mixed farming and dairying district. Grains and vegetables thrive. Good local markets. Served hy G.N.R. through centre of municipality. Average crops per acre: Wheat, 18 hush.; oats, 35; barley, 29; potatoes, 400. Pop. 4,558, chlefly Ruthenians. Some homesteads available. Average price per acre of raw lands, \$10 to \$16; improved farms, \$12 to \$20. Write Sec.-Treas. of Municipality, Stuarthurn.

wated. Land is generally rolling, with some hills at the north. Soil, loamy clay 2 to 4 ft. deep, more sultable for grasses and hay; watered by Whitemouth and Winnipeg Rivers and several creeks. The former rising in Whitemouth Lake, twists for 80 miles through the district and abounds with fish. Good wells 20 to 60 ft. Served hy C.P.R. and G.T.P., running parallel 6 miles apart. Mixed farming is general. Leading crops: Wheat and hay. Oats, harley, peas, timothy and clover do well. Markets at Winnipeg, Kenora and Port Arthur. District is admirably adapted for dairying. Pea vine and red top timothy is the natural growth of the meadow lands. The Government takes samples of timothy, hay and clover from this district for exhibitions. Spruce timber can he bought at saw mills near the Winnipeg River at from \$13 to \$14

per M ft. Settlers can take out cordwood in the winter and get \$3.00 to \$3.25 for spruce and \$3.75 for tamarack at railway stations. If four miles of drain were put in between Winnipeg River and the C.P.R. a very fine tract of iand would be opened up close to developed water powers, supplying abundant electricity. Of bomesteads 100,000 acres are available. Price of improved farms from \$20 to \$30. Pop. about 2,000, including British, Germans. Swedes, many of whom came poor and are now well off. Write M. N. Tobin, Reeve, Whitemouth P.O.

North Central District

Area 96 miles n. and s. by 48 miles e. and w. Comprises municipalities of Langford, Lansdowne, McCreary, North Cypress, North Norfolk, Ochre River, Portoge la Prairie, Rosedale, St. Francois Xavier, St. Laurent, Ste. Rose, Westbourne, Woodlands. Average crops in 1912: Wheat, 28 bush.; oats, 53; barley, 41; flax, 11; roots, 275. Pop. mixed in north, with Ontario farmers in the south. Average price of raw lands per acre, 210 to 225; improved farms, 225 to 260. Some homesteads available.

LANGFORD. Area 114,690 acres, 73,435 acres cultivated. Land is rolling prairie, situate on slopes approaching Riding Mts. Soil is black loam i 6 to 30 in. deep. Exempt from frost. Wells 12 to 30 ft. Served by 7 lines of railway. Chiefly wheat growing. Dairying is being developed. Average crop 1912: Wheat, 22 bushels; oats, 40; bariey, 35; flax, 18. Wood can be obtained from adjacent Mts. Pop. 1,250, practically all Angio-Saxons. Few homesteads left. Average price per acre: Raw lands, \$18 to \$25; improved farms, \$25 to \$50. Write Sec. Board of Trade, Neepawa.

LANSDOWNE. Area, 253,440 acres, 60,000 acres cultivated, comprising 11 townships. Land is rolling with iower lands well drained. Soil varies from beavy clay to sandy loam. Watered by White Mud and Grassy Rivers and smaller streams. Wells 10 to 100 ft. Served by C.P.R. and C.N.R. Local markets at Arden, Keyes, Plumas, Glenelia, Neepawa. Mixed farming, grain and dairying. Wheat averages 20 bushels; oats, 40; barley, 25; flax, 13. Pop. 2,800, including Canadians and British. Very few bomesteads available. Price per acre of raw lands, \$5 to \$40; improved, about \$40. Write Sectors.

McCREARY. Area 230,400 acres, 57,600 acres cultivated. Land is level and well drained. Ranges 13 and 14 have

shallow soil with stony ridges. Ranges 15 and 16 beavy hisck loam, 12 to 18 ln. Clay subsoil, with much hrush. Good water obtained at 12 to 18 ft. Markets at Winnipeg, Brandon, Neepawa, Dauphin and local markets. McCreary is a dlv. point on C.N.R. Ahundant growth of feed makes mixed farming good. Wheat averages 22 bushels; outs, 55; barley, 43; flax, 18. Pop. 2,200, including English, Canadians, Americans and French Canadians. First prize for wheat (junior class) and gold medal at Brandon, 1911, won by McCreary district, and third for wheat (senior class). Timber plentiful in Riding Mts. Good scenery and sport. No bomesteads available. Hudson's Bay Co. and C.N.R. have lands for saie. Price per acre of raw lands, \$18; Improved, \$30 to \$60. Write Sec. Treas. of Municipality, McCreary P.O.

NORFOLK, NORTH, Area 257,946 acres, 102,462 acres cultivated. Land varies from hilly to flat. Soil, sandy ioam and clay ioam. Watered by wells 10 to 70 ft. Winnlpeg and local markets at Macgregor, Austin and Sidney. Served by C.P.R., C.N.R. and G.T.P., main and hranch lines. Mixed farming, grain, dairying and stock. Wheat averages 18 hush.; oats, 40; harley, 30; flax, 15. Pop. 5,000, including English, Scotch, Irish and Canadians. Price per acre of raw lands, \$10 to \$15; improved, \$30 and up. No homesteads available. Write Sec.-Treas. of Municipality, Macgregor P.O.

vated. Land is roiling or flat. Soil: S. of Lake Dauphin, biack ioam, 12 in.; clay subsoil. N. of Lake Dauphin soil is shallow and stony in places. Watered by Ochre and Turtle Rivers and streams fed by \$1. ings in Riding Mts. Wells, 20 ft. Markets at Winnipeg, Portage la Prairic, Dauphin and iocal points. Served by C.N.R. main iinc and Str. Rose branch, grain growing. Wheat averages 18 hush.; oats, 55; barley, 35; flax, 12. Pop. 1,500, including Canadians and English, some French and Galicians. Hudson's Bay Co. and C.N.R. bave lands for sale. Homesteads available in 8 townships. Price per acre of raw isnds, \$10 Municipality.

PORTAGE LA PRAIRIE. Area 432,497 acres, 190,742 acres cultivated. Land is icvci prairie. Sol', black loam on ciay subsoil. Watered by wells 16 to 135 ft. Served hy main lines and hranches C.P.R., C.N.R., G.T.P., G.N.R., giving easy access to markets at Winnipeg

and Fort William. Grain-growing district. Wheat averages 20 bush.; oats, 50; barley, 40; flax, 15; roots, 300. Pop. 3,665, including Canadlans, Americans, English, Scotch, Irish. No homesteads available. Average price per acre of raw lands, \$10 to \$25; improved, \$45. Write Sec. Bd. of Trade, Portage la Prairle.

s.

d

ROSEDALE. Area 207,360 acres, 60,991 acres cultivated. Land is rolling, traversed by Riding Mts. Soil, except s.e. corner, black ioam, 12 in. or more; clay subsoil. Watered by streams. Wells, 10 to 50 ft. Neepawa and other iocal markets. Served by 50 miles of railway in the municipality. Farming, all kinds, chiefly grain. Wheat averages 20 bushels; oats, 45. Abundant fuel and timber in neighborhood. Pop. 3,000. English speaking, and Slavs in n.w. Price per acre of raw lands, \$15; improved. \$30 to \$40. Few homesteads available. C.N.R. and Hudson's Bay Co. have lands for sale. Write Sec. Bd. of Trade, Neepawa.

ST. LAURENT. Area, 78,000 acres. Soil varies. Watered by Lake Manitoba, Shoal Lake and several small lakes. Wells from 8 to 60 ft. A mixed farming and dairying district. Served by C.N.R. Markets at local points and Winnlpeg. Pop. includes Canadians, Irish, English and French. No homesteads available. Average price per acre of raw lands, \$14; improved farms, up to \$24. Write The Reeve, St. Laurent.

WESTBOURNE. Area 737,000 acres, 43,980 acres cultivated. Land is ievel, sioping gentiy, and well drained. Soil varies from sandy loam to heavy clay. Watered by Lake Winnipeg and several rivers. Wells from 20 to 120 ft. deep. Markets well served by C.N.R. main line and two branches and C.P.R. 18 stations in municipality. Mixed farming and stock raising. Wheat averages 20 bushels; oats, 60; barley, 30; flax, 16; roots yield heavily. Pop. 7,500 (Increasing rapidly), including Canadians, British, Americans, Icelanders, Russlans, Germans and Galicians. Big Point, on Lake Manitoba, is a summer resort. C.N.R., C.P.R., Hudson's Bay Co. and Canada N.W. Land Co. have lands for sale. A few homesteads available and more will be opened shortly. Price per acre: Raw lands, \$8 to \$16; Improved, \$30. Write Sec.-Treas. of Municipality, Gladstone P.O.

WOODLANDS. Area 330,472 acres, 21,984 acres cultivated. Land is flat and dry. Soil varies; in parts it is shallow and stony. Watered by wells 15 to 100 ft. Markets at Winnipeg. Served by C.P.R. main line and

RIVERS A DIVISIONAL POINT ON MAIN LINE



Rivers is surrounded by a rich grain-growing and mixed-farming District, with good market at Brandon, 25 miles (and Winnipeg, 142 miles). Land is rapidly increasing in value. Prices range from \$20 per acre for virgin prairie to \$30 per acre for improved farms. Read description of town on page 36 and of Daly Rural Municipality on page 69 Write for further information to Secretary, Board of Trade, Rivers, Manitoba C.N.R., 2 hranches. All kinds of farming. Wheat averages 23 bush.; oats, 36; barley, 38; flax, 12. Pop. 1,850. No homesteads available. Price per acre of raw lands, \$15 to \$20; improved, \$30 to \$50. Write Sec.-Treas. of Municipality, Woodlands P.O.

South Central District

MIVETS, Manitoba

Area 96 miles e. and w. by 54 miles n. and s. Camprises municipalities of Argyle, Dufferin, Grey, Lorne, Louise, Macdonald (west half), Montcalm, Morris, Pembina, Rhineland, Roblin, Roland, South Cypress, South Norfolk, Stanley, Strathcona, Thampson, Victoria. Settlement is fairly thick. Average craps in 1912: Wheat, 23 bushels; aats, 53; barley, 40; flax, 15; roots, 250. Practically no hamesteads available. Average price per acre of raw lands, \$15 ta \$40; improved farms, \$25 ta \$50.

ARGYLE, Area 186,058 acres, 85,485 acres cultivated. Land is rolling. Soil, 13 lns. of hlack loam with clay sunsoil. Wells average 25 ft. Good railway transportation. Average crops per acre: Wheat, 20 hush.; oats, 60; harley, 35; flax, 12. Local markets at Baldur, Greenway, Glenora and Neelin. Pop. 3,300, including Canadlans, English and Icelanders. Land mostly taken up. Very few homesteads available. Price of raw lands, \$20; improved farms, \$25 to \$30. Write Sec.-Treas. of Municipality, Baldur P.O.

DUFFERIN. Area 218,880 acres, 116,150 acres cultivated. Land is flat. Soil: Township 7 is sandy, elsewhere is hlack and clay loam, averaging 2 ft, with clay subsoil. Watered hy Boyne River and Tobacco Creek. Wells 14 to 125 ft. Served hy C.P.R., C.N.R. and G.N.R.; 3 trains to Winnipeg dally. Leading crops: Wheat, oats, harley, flax. Pop. about 7,000, including Canadians, Scotch and Americans. District won first prize for wheat in competition with the province in 1910. Write Sec. Bd. of Trade, Carman.

LORNE. Area 206,640 acrcs, 73,035 acres cultivated. Land is mostly rolling. Soil, hlack and clay loam, 18 ins. Watered by wells, 20 ft. Well wooded and picturesque, with several lakes. Markets at Winnipeg, 84 miles, Brandon, 87 miles, via C.N.R., and Somerset, Cardinal, Altamont and Swan Lake. Served by C.N.R. Farming—grain, cattle, hogs, dairying. Wheat everages 22 hush.; oats, 50; harley, 30. Pop. 6,000, including Canadians (English and French), British and Belgians. Price per acre: Raw lands, \$20; improved, \$30. No home-

steads available. Provincial Govt. has lands for sale, also Hudson's Bay Co. and Canada N.W. Land Co., Winnipeg. Write Sec. Bd. Trade, Somerset.

LOUISE. Area 229,908 acres, 152,124 acres cultivated. Land is rolling. Soil, mostly black loam, 1½ to 2 ft. deep; clay subsoil; some light soil. Townships 1 and 2 have especially fine land and buildings. Watered by Pembina River and creeks. Wells 15 to 100 ft. Local markets at Pilot Mound, Crystal City and Clearwater. Mixed farming and grain; some stock raising. Wheat averages 20 bush.; oats, 45; barley, 35. Pop. 2,200, all British. Price per acre: Raw lands, \$23; improved, \$32. No homesteads available. Write Clerk of Municipality, Clearwater P.O.

wated. Land is level, or slightly rolling. Watered by La Salle and Scratching Rivers. Wells 20 to 30 ft. Soil Is good black loam. Local markets at Sanford, Winnipeg, La Salle and Starbuck. Served by C.N.R. and C.P.R. Farming—grain, cattle and dairying. Wheat averages 22 bush.; oats, 27; barley, 31; flax, 15. Pop. 3,000, including English, French, Germans, and a few Scandinavians. Price per acre of raw lands, \$25; improved, \$50. No homesteads available. Write Municipal Treasurer, Sanford P.O.


MORRIS. Area 246,049 acres, 103,525 acres cultivated. Land flat; soil, 18 inches of black loam on clay subsoil; very rich, but requires the right weather; no stone, rock or scrub. Watered by Morris and Red Rivers. Wells average 70 ft. Average crops: Wheat, 25 bush.; oats, 70; barley, 40; flax, 12; roots, 400. Stock raising and dairying. Served by C.P.R., G.N.R., C.N.R., N.P.R. Markets, local and at Winnlpeg, 40 miles. Less than half of the district is under cultivation, one-third of the land being held by non-residents. Pcp. about 4,000, including English, Germans and French. Av. price per acre: Rawlands, \$20 to \$25; Improved farms, \$25 to \$40, Write the Secretary-Treasurer. Town of Morris.

NORFOLK, SOUTH. Area 177,280 acres, 74,811 acres cultivated. Land is undulating. Soil varies, comprising sandy, black and clay loam. Excellent land near Treherne, well timbered, with good water. Watered by Assiniboine River and creeks. Wells about 14 ft. Served by C.P.R. and C.N.R. Local markets at Treherne, Rathwell, Notre Dame. Grain and mixed farming. Wheat averages 17 bush.; oats, 45; barley, 80; fiax, 18; pota-

toes, 800. Pop. about 3,000, including English, Scotch, Irish, Canadlans and a few French. Price per acre of raw lands (poor quality), \$5 to \$20; improved, \$20 to \$50. No homesteads available. C.P.R. Co., Hudson's Bay Co. and Canada N.W. Land Co., Winnipeg, have lands for sale. Write Sec.-Treas. of Municipality, Treherne P.O.

- PEMBINA. Area 100,000 acres. Land is gently rolling. Soil, black loam, 16 in., on clay subsoil. Watered hy Pemblua River. Good water obtainable in shale rock at 22 ft. A very rich mixed farming, dairying and graingrowing district. Served by C.P.R. Deloraine branch. Five elevators (200,000 hush. capacity) at Manitou. Average crops per acre: Wheat, 25 bush.; oats, 50; barley, 35. Oil and natural gas have been struck in large quantities and are being developed by an English syndicate. Pop. 2,000, including English, Irish, Scotch and French. No homesteads available. Price of improved farms, \$30 to \$45 per acre. Write Sec. Bd. Trade, Manitou.
- RHINELAND. Area 276,480 acres, 177,657 acres cultivated. Laud flat and well drained. Soll, western part sandy black loam; eastern, black loam with clay subsoil. Watered by wells (average depth 16 ft.) and ponds. Served by C.P.R. and Midland R.R. Farming. mostly grain. Wheat, in 1911 (a dry season), averaged 20 bush.; oats, 40; barley, 30; flax, 15. No dairy cattle. An excellent climate. Musk and water melons grow freely and are fed to pigs. Pop. about 8,000, including many Germans, Mennonites. Local markets at Gretna, Altona, Plum Coulee, Rosenfeld, Hasket, Winkler. Price per acre of raw lands, \$20; improved farms, \$30 to \$50. No homesteads available. Write Sec.-Treas. of Municipality, Altona P.O.
- STANLEY. Area 160,000 acres, 73,627 acres cultivated. Land partly wooded; about 10,000 acres prairie; some hilly, including Pembina Mts., which are interspersed with well-wooded valleys. Soil partly clay loam, partly sandy loam, mostly with clay snbsoil. Watered by several creeks lined with trees. Served by C.P.R. and G.N.R., with C.N.R. I mile from north boundary. Excellent roads, good markets. Wells average 18 ft. Mixed farming. Cattle and hogs are purchased by buyers on the farms; cream, etc., by creamery at Morden. Average crops in 1913: Wheat, 20 bush; oats, 50; barley, 35; flax, 14; roots, 200. Corn for feeding does well. No summer frosts. Pop. 7,000, including Canadians, Scotch,

ST. BONIFACE The Cathedral City of Manitobe



Separated from Winniper by 200 yards of Red River. which is spanned by six bridges Taxation, Cheap Water, very Cheap Electric will find here Exceptional Opportunities, Low Read description of St. Boniface on page 37. Write for further information to SECRETARY, BOARD OF TRADE, ST. BONIFACE, MANITOBA Western Canada Flour Mills, St. Boniface. The Largest, in the British Empi

Irisb, Englisb, Germans, Mennonites, Scandinavians, Ice-59 landers. Most farms are protected by a biuff. Lands have been beld by speculators and tenants. No raw lands available. Improved farm Write Pres. Bd. Trade, Morden. Improved farms average \$30 per acre.

STRATHCONA. Area 111,068 acres, 45,816 acres cultivated. Land is rolling and dry. Soil black loam, 8 ins.; 30 ft. Local markets at Beimont, Hilton and Ninette. Served by C.N.R. Mixed farming. Wheat averages 18 ing Canadians, English and Scotch. Price per acre: Raw iands, \$10 to \$20: improved, \$25 to \$40. No homesteads iands, \$10 to \$20; improved, \$25 to \$40. No homesteads available. Write Sec.-Treas. of Municipality, Belmont

THOMPSON. Area 126,720 acres, 7,200 acres cuitivated. Land is rolling. Soil is vegetable mould washed down in past ages from the Pembina Mts., 2 miles from Miami. Watered by creeks. Weils 18 to 30 ft. Farming, mixed. Served by C.N.R. Crops average 20 bush.; oats, 40; bariey, 35; flax, 18. Local markets at Miami and Roseraw lands, \$25; improved farms, \$40. Write Sec. of Municipality, Miami P.O. VICTORIA.

Land is rolling. Soil, black ioam, 12 ins. deep. Tps. 8 and 9, Rgs. 11 and 12, and most of Tp. 7, R. 12, are very sandy. The rest is very good iand. Clay subsoil. Watered by Assiniboine River, small streams and iakes. Wells average 18 ft. Served by C.P.R. Grain and mixed flax, 15. Markets at Winnipeg, Holland and Cypress River. Pop. about 5,000, including Engilsb, French and farms, \$30 to \$35. No homesteads available. Provincial Govt. has cheap lands for sale. Write Mgr. Union Bank, Area 116,480 acres, 60,000 acres cultivated. Govt. bas cheap lands for sale. Write Mgr. Union Bank,

...orth Western District

Area 78 miles e. and w. by 144 miles n. and s. Comprises municipalities of Archie, Birtle, Blanchard, Boulte n, Clanwilliam, Dauphin, Ellice, Gilbert Plains, Grandview, Hamiota, Harrison, Miniota, Minitonas, Minio, Mossey River, Odonah, Rossburn, Russell, Saskatchewan, Shell River, Challength, Sheel River, Standard Sheel River, Shellmouth. Shoal Lake, Silver Creek Strathclair. Swan River.

Average crops in 1919: Wheat, 80 bush.; oats, 56; barley, 43; flax, 14; roots, 178. Well settled at south with Ontario farmers; in northern part chiefly English. Some homesteads evallable. Average price per acre of raw lands, 88 to 818; improved farms, 818 to 845.

ARCHIE. Area 138,240 acres, 44,502 acres cultivated. Land is slightly rolling, with some hay aloughs. Soil in part of n.e. portion is sandy loam. All the remainder black loam 1 to 2½ ft. deep on clay subsoil, drained by coulees running into Assiniboine River. Wells 12 to 60 ft. C.P.R., Served by Kirkella branch C.P.R., main line C.P.R., Virden-McAuley branch C.P.R., and G.T.P. Leading crope: Wheat averages 20 to 38 bush.; oats, 40 dairying on the lacrease. Pop. 878, including Canadians. Scotch, English, Irish and Swedes. Damage by frost, hall and drought is almost unknown. Water power obtainable from Assiniboine River, Birdtail Creek, Beaver Creek, Sisson's Creek. Price per acre: Raw lands, \$15; Write Sec.-Treas. of Municipality, McAuley P.O.

BLANCHARD. Area 138,240 acres, 53,924 acres cultivated. Land is rolling. Soil, black loam on clay subsoil. Watered by Oak River and wells 12 to 40 ft. Served by Garming and grain. Wheat averages 25 bush; oats, 60; farming and grain. Wheat averages 25 bush; oats, 60; prosperous settlement. No homesteads available. Price Write the Reeve of Municipality, Bank of B.N.A., Oak

BIRTLE, Area, 203,920 acres; 54,575 acres cultivated. Soil, black loam; clay subsoil. Abundant wood and water. Good natural pasture. Watered by Bird Tail Creek flowing from Riding Mts. into Assiniboine River. Served by C.P.R., G.T.R., C.N.R. Average crops per trict for mixed farming, grain, dairying and stock raising. Pop. about 2,500, mostly Canadlans and British. No lands, \$15 up; Improved farms, \$20 up. Write Sec. Birtle District Bd. Trade, Birtle.

CLANWILLIAM. Area 70,761 acres, 5,604 acres cultivated, comprising 4 townships. Land is rolling. Soll, sandy loam and clay loam 9 to 18 ln. Clay subsoil.

Watered by streams and lakes. Wells 12 to 25 ft. Served by C.P.R. and C.N.R. Local markets at Erikson, Claswilliam and Minnedosa. Mixed farming, subject to frosts, mostly oats grown. Wheat averages 20 bush.; oats, 40 to 80; harley, 30. Pop. about 1,000, chiefly Scandinavians. Average price per acre: Raw lands, \$12; improved, \$15 to \$20. Several bomesteads available. Write Sec.-Treas. of Municipality, Minnedosa P.O.

d.

in

ek.

te

d

١.

DAUPHIN. Area 260,445 acres, 67,309 acres cultivated, in the northwest section between and round the Riding and Duck Mountains, skirting Lakes Winnipeg and Winnipegosis, and including Lake Dauphin. The whole district is more or less thickly timbered, varying from scattered clumps of willows bordering the Assiniboine in the s.w. to groves of poplar and coniferous forests on the mountains. The country is well drained by the Vermilion, the Ochre, the Turtle, the Valley and Wilson Rivers. Soil is rich alluvial loam. North of the Valley River and east of the C.N.R. it is apt to he shallow: along the rivers it is the very best. A fine and sure mixed farming district. Crops of wheat, hariey, oats, maize, alfalfa and ordinary farm produce are abundant. Settlers baving no timber on their lands may obtain permits to cut dry timber for fuel to the satent of 25 cords for 25c. in the forest reserves on Riding Mountains (1,535 sq. miles), and on Duck Mountains (1,450 sq. miles). In 1912 this district had over three million acres not under cuitivation. Pop. about 36,000, over 6,000 homesteads open for entry, and average grain per acre: Wheat, 20.1 bush.; oats, 43.4 hush.; roots, 245 bush.; 3½ million pounds of fish were shipped to market. Write Geo. King, Sec. Board of Trade, Dauphin.

Land is fiat, partly rolling and dry. Soil n. of Beaver Creek and w. of Assinihoine is sandy, all e. of Assiniboine is good wheat land, especially free from summer frosts; on e. hank sandy loam and clay loam, 2 to 3 ft., on clay subsoil. Watered hy Assiniboine and Qu'Appelle Rivers and small creeks. Wells average 12 ft. Local markets at St. Lazare, Foxwarren, Binscarth, Birtle, Welwyn. Served hy G.T.P., C.P.R. and C.N.R. Mixed farming. Wheat averages 25 hush.; oats, 65; harley, 45; ffax, 20. Pop. about 1,000, including English and French Canadians. Few homesteads available. Hudson's Bay Co., C.P.R. Co. and Canada N.W. Land Co. have lands for saie. Price per acre of raw lands, \$10; improved, \$25 to \$40. Write Sec. Bd. of Trade, Birtle.



Selkirk, the largest incorporated town in Manitoba, 20 miles north of Winnipeg, is the head of Lake Winnipeg Navigation, and affords many opportunities in the shipping trade, and development of up-lake resources. Besides, as Principal Professor W. J. Black of the Manitoba Agricultural College has said: "There is more dollars worth of soil fertility, to the square inch, in the Selkirk District, than in any other available part of the whole world." See description Selkirk, St. Andrew's and St. Clement's municipalities, pages 38 and 49. Commissioner CAMPBELL,

- GILBERT PLAINS. Area 215,040 acres, 64,873 acres cuitivated. Land is rolling, 90% good agricultural land. Soil varies. Sandy, black and clay loam; mostly ciay subsoil. Watered by rivers and numerous creeks. Wells at 10 to 50 ft. Served by C.N. Ry. Mixed farming and dairying, subject to frost. An oat country. Wheat averages 22 busb.; oats, 45; bariey, 35; flax, 15. Firewood obtainable at Riding Mts. to the south and Duck Mts. to the north. Water power on Valley River. Pop. ahout 4,000, including Canadians, English, Scotch, Irish, Americans and Galicians. Price per acre of raw lands, \$10 to \$20; improved farms, \$20 to \$50. Few bomesteads available. Write Sec.-Treas. of Municipality, Gilhert Plains P.O.
 - GRANDVIEW. Area 276,480 acres, 54,000 acres cultivated. Land slightly rolling, and well drained. Soil black loam, 12 ln.; clay subsoil. Watered hy Valley River, Silver Creek, Wilson Creek. Wells 20 ft. Served hy C.N.R. main line Local market at Grandvlew. Mixed farming, grain predominating. Wheat averages 22 husheis; oats, 60; barley, 40; flax, 15. Pop. 1,370, Canadians. Water power on Valley River. Few homesteads available. Price per acre of raw lands, \$15; improved, \$25. Write Sec. of Board of Trade, Grandvlew.
 - HAMIOTA. Area 137,600 acres, \$2,515 acres cuitivated. The soil is black loam, with heavy clay subsoll. All the land is taken up. There are no homesteads. Wheat averages 20 to 25 hush.; oats, 50 to 60 husb.; harley 35 to 45 husb. per acre. Served hy C.P.R., G.T.P. and C.N.R. Pop. 1,253. Price of unimproved land, \$20; improved land, \$25 to \$35 per acre. Write Mayor. Hamiota, Man.
- MINIOTA. Area 199,680 acres, 72,790 acres cuitivated. Land, rolling prairie. Soii, hlack loam and yellow clay subsoii. Watered by Assiniboine River and tributaries. Wells 20 to 50 ft. Stock farming and grain growing. Served by 4 railways. Average crops: Wheat, 25 husb.; oats, 50; harley, 40; flax. 20. Markets at Miniota, Crandell, Isabella, Beulab, and Arrow River. Few homesteads svailable. Price per acre: Improved farms, \$30 to \$40. Pop. 2,000, including English, Canadians, Scotch and Irisb. Write Sec.-Treas. of Municipality, Miniota P.O.
- MINITONAS. Area 291,840 acres, 17,412 acres cultivated. Land is roiling, with some patches of marsh. Soil chiefly deep hiack loam, with clay and gravelly subsoil. Some

gravelly ridges. Plenty of good water at 8. to 12 ft. Served by C.N.R. Local markets. Crops chiefly grain, but district is better suited for mixed farming. Spring wheat averages 20 bush.; fall wheat, up to 40; oats, 60; bariey, 40; roots and hay do well. Fuel is plentiful. Wild fruits abound. Pop. about 1,200, including Canadlans, English and Scotch. Many good homesteads available. Price per acre of raw lands, \$9 to \$20; Improved, \$12 to \$30. Write Sec.-Treas. of Mnnicipality, Minitonas P.O.

- MINTO. Area 92,160 acres, 16,985 acres cultivated. Land is rolling. Soil, black loam, 18 in. deep; clay snbsoil. Wood plentiful. Watered by river, streams and small aloughs.. Wells from 15 to 100 ft. Mixed farming. Wheat averages 23 bush.; oats, 60; barley, 28. Price per acre of raw lands, \$18; improved, \$25. Pop. 825. No homesteads available. Write Sec.-Treas. of Municipality, Minnedosa P.O.
- MOSSEY RIVER. Area 276,480 acres, 11,345 acres cultivated. Land is flat; in parts marshy. Soil, black ioam, 6 to 8 in., on clay subsoil. Some gravelly spots. Watered by Fishing, Fork and Mossey Rivers, Wells about 20 ft. Markets at Winnipeg and villages of Fork River and Winnipegosis. Served by C.N.R. Mixed farming and grain growing. Pop. about 2,000, English and Galicians. Few homesteads available; some may be opened later. Hudson's Bay Co. and C.N.R. have lands for sale. Average price per acre: Raw lands, \$12; Improved farms cheap. Write Sec.-Treas, of Municipality, or F. B. Lacey, Fork River.
- ODANAH. Area 92,160 acres, 31,611 acres cultivated. Land is rolling, broken in piaces by smail lakes. Soil, black ioam. Watered by streams. Wells 20 to 150 ft, Local markets at Minnedosa. Franklin, Moore Park, Cordova and Rapid City. Served by C.N.R. and C.P.R. Mixed farming. Wheat averages 25 bush.; oats, 55; bariey, 40; flax, 18; potatoes, 400. Pop. 1,300; including English, Scotch, Americans and Swedes. No bomesteads available. Price per acre of raw lands, \$15 to \$20; improved, \$25 to \$50. Write Sec.-Treas. of Municipality, Minnedosa P.O.
- ROSSBURN. Area 121,740 acres, 19,278 acres cultivated. Land is rolling. Soii, sandy loam, 10 in., on clay subsoil, in east, and black loam, heavy soil in west. Watered by small lakes and streams. Wells 10 to 100 ft. Local markets at Rossburn, Roach and Vista. Served by C.N.R. Grain growing and stock raising. Wheat averages 25

bush.; barley, 45; oats, 60; potatoes thrive; mostly oats grown. Pop. 2,500, including English, Irish, Scotch, Austrians and Galicians. C.N.R. and Hudson's Bay Co. bave lands for sale. Very few bomesteads available. Price per acre of raw lands, \$8 to \$25; improved, \$25 to \$40. Write Sec.-Treas. of Municipality, Rossburn P.O.

RUSSELL. Land is rolling prairle, with oak bluffs and park lands. Soil, black loam, 2 ft. deep. Wells 10 to 20 ft. A grain-growing and mixed farming district. Served by C.P.R. Yorkton branch and C.N.R. Rossburn branch. Market at Winnipeg. Average crops per acre. Wheat, 23 bush.; oats, 50; barley, 38; flax, 18. No bomesteads available. Average price per acre of raw lands, \$20; improved farms, \$30. Write The Reeve, Russell.

SASKATCHEWAN. Area 132,480 acres, 57,589 acres cultivated. Land is roiling. Soil, black loam, 1 to 2 ft.; clay subsoil. Watered by Little Saskatchewan River and ponds. Wells 20 to 100 ft. Local markets at Newdale, Basswood and Pettaplece, Rapid Clty and Mlunedosa. Served by C.P.R. and C.N.R. Mixed farming. Specially good district for oats. Wheat averages 25 bush.; oats, 75. Pop. 1,350. Price per acre of raw lands, \$15 to \$20; Improved, \$20 to \$30. No homesteads available. Write Sec.-Treas. of Municipality, Rapid City.

SHELLMOUTH. Area 138,240 acres, 22,696 acres cultivated. Land is rolling. Soil, principally clay, with a little gravel. Watered by Assiniboine and Shell Rivers. Wells 18 to 30 ft. Mlxed farming. Crops average: Wheat, 30 bush.; oats, 65; barley, 40; flax, 24; roots, 300. Pop. 350, includes Canadians, with some Galicians. Few bomesteads available. Water power at Shell River. Fine scenery on river banks. Write the Reeve of Muni-

cipality, Assessippi P.O.

SHELL RIVER. Area 190,720 acres. Land is flat or slightly rolling, lying in valley between Assiniboine and Shell Rivers. Watered by creeks, and wells 15 to 30 ft. Soil, black loam, 2 to 3 ft.; clay subsoil. Market at Winnipeg. Served by C.N.R. main line. Farming—grain, mixed, and dairying. Wheat averages 20 bush.; oats, 45; barley, 20; flax, 10. Pop. 4,000, including Canadians and Americans. About 300 quarter sections available for bomesteads. Average price per acre of raw lands, \$10 to \$15; improved, \$15 to \$20. Write F. J. Newton, or Sec.-Treas. of Municipality, Roblin P.O.

SHOAL LAKE. Area 147,746 acres, 49,125 acres cultivated. Land is rolling. Soil, sandy loam, 12 in.; clay

SWAN RIVER Bistellet in



Vegetables Grown at Swan River

For opportunities offering at Swan River read description on page 39, and description of Swan River District on page 67. Some better. Every farmer in this District has as good. This is not a prize collection.

Write for further information and free literature to

SWAN RIVER, MAN. FRANK SCRASE, Secretary, Board of Trade - subsoil; very good oat land. Watered by lakes and creeks. Wells 30 to 100 ft. Local markets at Sboal Lake. Oakburn and Kelloe. 5 grain elevators at Sboal Lake. Served by C.P.R. and C.N.R. Mixed farming. Wheat averages 28 busb.; oats, 65; barley, 50; roots, 200. Price per acre of raw lands, \$15; lmproved, \$30. Pop. 1,500. No homesteads available. Write Sec.-Treas. of Municipality, Shoal Lake P.O.

vated. Land is rolling, with bluffs and sloughs. Soil, black loam 8 to '24 ln. deep; clay subsoil. Watered by small streams and lakes. Wells 15 to 40 ft. Mixed farming and grain. Wheat averages 25 bush.; oats, 60; barley, 35. Subject to occasional frosts. Oats and early varieties of wheat thrive best. Good cattle country. Served by C.N.R. and C.P.R. Local markets at Angusville and Silverton. Pop. about 1,000, including Canadians, British and Galicians. Price per acre of rawlands, \$12 to \$20; improved, up to \$30. Hudson's Bay Co., Winnipeg, has lands for sale. No homesteads available. Write Sec.-Treas. of Municipality, Russell P.O.

vated. Land is rolling. Townsblps 17 to 21 may be termed sandy; balance is black loam mixed with clay, 6 in. deep. Served by C.P.R. and C.N.R. Good wells at from 15 to 20 ft. Some small lakes. Mixed farming is general. Leading crops: Oats, barley and potatoes. Markets at Stratbclair, Shoal Lake. Newdale and Winnlpeg. No bomesteads available. Price of raw lands, \$15 to \$20; improved farms, \$25 to \$40. Pop. about \$1,200, including Scotch, English, Irish, Galicians and Canadians. Write

Jno. Underhill, Reeve, Strathclair P.O.

SWAN RIVER. Area of district, 2,027,520 acres Land is generally rolling and fairly dry. Soil, black loan, 2 ft. deep, with clay subsoil. Well watered by rivers and streams. Wells average 20 ft., unlimited pure water, absolutely free from alkali. A mixed farming district, chefly grain growing with considerable market gardening and dairying. Fall wheat a feature, yields from 25 to 45 bush, per acre. Strawberries, raspberries and all small fruits, tomatoes, cucumbers, celery, marrows, corn and practically every kind of vegetable mature perfectly all through the valley. Strawberries yield from 60 to 75 crates per acre, average price \$4 per crate. Excellent openings for market gardening and fruit growing. In 1912 1,680,000 bushels of grain, 78 cars of bogs, 93 cars

of cattle, value \$156,000; 243 cars of hay, value \$30,000; and 60 million ft. of lumber were shipped from the valley. There were in the valley in 1912, 18,124 horses, 38,610 cattle, 12,044 hogs, and 1,290 sheep. Leading crops: Wheat, oats, harley, timothy, potatoes and small fruits and vegetables. Markets at Swan River, Minitonas, Benito, Kenville, Durhan and Bowsman. 2,643 homesteads available. Average price per acre of raw lands, \$10 to \$20; improved farms, \$20 to \$35. Served by C.N.R. main line and Thunderhill hranch. Average crops per acre: Wheat, 23 hush.; oats, 50; harley, 45; roots, 300. Pop. 15,000, chiefly Canadians, English, Americans and Scandinavians. Assessed value of valley in 1912, \$2,300,000. Anjexcellent water power site at Swan River, 1,000 h.p. available, on which Provincial Govt. has made extended tests. Write Sec. Bd. Trade, Swan River.

South Western District

Arca 84 miles e. and w. by 72 miles n. and s. Comprises municipalities of Albert, Arthur, Brenda, Cameron, Cornwallis, Daly, Edward, Elton, Glenwood, Morton, Ookland, Pipestone, Riverside, Sifton, Turtle Mountain, Wallace, Whitehead, Whitewater, Winchester, Woodworth. Average crops in 1912: Wheat, 25 bush.; oats, 52; barley, 40; flax, 14; roots, 500. Settled fairly thickly, chiefly by good class of settlers from Ontario. Proctically no homesteads available. Average price per acre of raw londs, \$12 to \$25; improved farms, \$20 to \$50.

ALBERT. Area 184,320 acres, 78,408 acres cultivated. Situated in the southwest corner of province. Land dark loam; clay subsoil; especially adapted for wheat, averaging 20 bushels per acre. Ahundant growth of grass. Good water plentiful. Pop. 850. Cultivated land from \$18 to \$25 per acre; uncultivated land from \$12 to \$18 per acre. Write Jas. McLaren, Reeve, Albert Crescent, Man.

ARTHUR. Area 184,320 acres, 117,502 acres cultivated. Land is flat, traversed by creeks, with steep hanks. Soil varies from sandy loam to clay loam, 6 to 24 ins. Watered by Souris River, creeks and wells (average 25 ft.). Markets at Brandon and Winnipeg. Served by C.P.R., 2 branches. Mixed farming and grain growing. In 1911 (a poor season), wheat averaged 18 hush... oats, 30; hariey, 20. Pop. ahout 1,200, Canadians. No homesteads available. Price per acre: Raw lands, \$12 to \$20; im-

proved, \$40. Write Sec.-Treas. of Municipality, Melita P.O.

BRENDA. Area 184,320 acres, 138,240 acres cultivated.

Land is rolling and oearly all dry. Soil, black loam, 12 in.; clay sobsoil. Tp. 4, R. 25, is saody. Watered by wells 25 to 40 ft. Natural gas has been struck lo Waskada and is used for lighting, etc. Local markets at Napinka, Medora, Deloraine, Goodlands and Waskada. Served by C.P.R., 2 branches. Farming, chlefly grale, some mixed; dairying and cattle. Wheat averaged 18 bush.; oats, 40; barley, 35 in 1911 (a poor season). Pop. 2,700, including Anglo-Saxons and Danes. No homesteads available. Price per acre of raw lands, \$28 to \$30; Improved, \$32 to \$40. Write the Reeve, or Sec.-Treas. of the Municipality, Waskada.

CAMERON. Area 184,320 acres, 110,664 acres cultivated. Land chiefly rolling; in parts hilly; occasional marshes. Soil, sandy oorth of Souris River; black loam at south. Wells 10 to 180 ft. Farming, chiefly grain, some dairying. Served by C.P.R. and C.N.R., which meet at Hartney. Local markets at Winnipeg, 160 miles; Brandon, 40 miles, and local stations. Average crops: Wheat, 20 bush.; oats, 35; barley, 30; flax, 15; roots, 200. Few homesteads available. Pop. 1,300. Average price per acre: Raw lands, \$30; Improved farms, \$45. Write Sec.-Treas. of Municipality, Hartney P.O.

CORNWALLIS. Area 118,970 acres, 62,716 acres cultivated. Six townships. Land is rolliog. Soli, mostly black loam oo ciay subsoil. Townsblps 9 aud 10, R. 17, are gravelly. Watered by Assioiboloe and Little Souria Rivers and Willow Creek. Wells 18 to 40 ft. The municipality includes the city of Brandoo (pop. 15,000), and 346 passenger and 478 freight trains weekly on C.P.R., C.N.R., G.N.R., and G.T.P., reach other markets. Mixed farmlog and grain. Wheat averages 20 hush.; oats, 60; harley, 40; flax, 15; potatoes, 300. Some of the hest cattle and horses in the West are hred bere. The champion steer of the 1912 International Live Stock Exposition at Chicago was reared to this district; see noder "Agriculture." Pop. of district, 1,000 outside Brandon. No homesteads or raw lands available. Pop. 700. Price per acre of improved farms, \$30 to \$60. Write Sec.-Treas. of Municipality, Brandon P.O.

DALY. Area 137,193 acres, 80,000 acres cultivated; an old settlement. Land is rolling. Soil varies from light sandy loam to heaviest clay, depth 2 ft. Subsoil chiefly



Live Stock on a Farm in the Assiniboine Valley near Birtle. See pages 20, 24, 60 and 61.

clay. Watered by Assiniholne, Oak and Little Saskatchewan Rivers, and numerous creeks and springs. Wells from 20 to 50 ft. Grain growing and mixed farming. Average crops: Wheat, 25 bush.: oats, 50; harley, 60. Very heavy root crops. The municipality is spending \$10,000 a year on roads. Local markets at Carnegie, Pendennis, Rivers, Wheatland and Bradwardine. Numerous prizes have been won at exhibitions. No homesteads available. Price per acre of raw lands, \$25; Improved, \$30. Pop. 1,010, including Canadians, Scotch, English, Irish and a few Galicians. Write Sec. Bd. Trade, Rivers.

EDWARD. Area 184,820 acres, 85,886 acres cultivated. Land is rolling, with level stretches. Soil varies; sandy loam, hlack loam and clay loam is found, with clay subsoil; a few gravel streaks. Watered by creeks and wells from 12 to 40 ft. Farming, chiefly grain, some dairying. Served hy three railways. Telephone system throughout. Local markets at Plerson, Lyleton, Elva and Tilston. Average crops: Wheat, 15 bush.; oats, 80; harley, 25; flax, 14; roots, 300. First prize for wheat at Chicago Exhibition. Pop. of 2,000, chiefly British or Canadlans; a few Germans and Swedish-Americans. No homesteads. Price per acre: Raw lands, \$10 to \$20; improved farms, \$20 to \$40. Write Sec. of Municipality, Pierson P.O.

ELTON, NORTH BRANDON DISTRICT. Area 138,240 acres, 99,000 acres cultivated. Land is slightly rolling, and well drained hy ravines. Soil, clay loam 12 in., clay subsoil. Watered by a few springs. Wells 10 to 100 ft. Markets at Brandon and Winnipeg. Served hy G.T.P., C.P.R. and C.N.R., main lines and branches. Good roads, churches and schools. Mixed farming, grain and stockraising. District is noted for pure-hred Clydesdale and Percheron horses, and Shorthorn, Angus and Jersey cattle. Wheat averages 20 bush.; oats, 50; harley, 35. Numerous prizes won at Brandon Exhibition for stock and grain. Pop. 1,700, including Canadians, English and Scotch. No homesteads available. A little raw land for sale at \$20 to \$25 per acre; improved farms, \$30 to \$60. Write Sectors.

MORTON. Area 276,480 acres, 121,007 acres cultivated; an old settlement. Land is rolling. Soil, black loam, 6 to 12 ins., on clay subsoil. Watered by 5 streams from Turtle Mt. Township 1 in Turtle Mt. is hilly. Wells 18 to 40 ft. Served by C.P.R., C.N.R. and G.N.R. Leading crops: Wheat averages 18 hush.; oats, 40; harley, 35; flax, 15. Pop. 2,000, including Canadians, Eng-



Wheat Field in Dauphin District. See page 61.

lish, Scotch and Irish. Among the lakes of Turtle Mt. is a summer resort, with good fishing. Average price per acre of improved farms, \$25 to \$50. No homesteads available. No raw lands for sale. Write Sec.-Treas. of Municipality, Boissevain, P.O.

- OAKLAND. Area 137,445 acres, 86,612 acres cultivated. Land is alightly rolling. Soil, sandy loam in n.e. corner. The rest, black loam, 1½ to 3 ft. Friable clay subsoil. Watered by Assiniboine and Souris Rivers and numerous creeks. Wells 15 to 70 ft. Local markets at Wawanesa and Rounthwaite on C.N.R., and Methven, Nesbitt and Carroll on C.P.R. Served also by G.N.R. Grain growing and horse raising. Wheat averages 20 hush.; oats, 40; barley, 28; flax, 21. Pop. 3,100, including Canadians, English, Scotch and Irish. No homesteads available. Price per acre: Raw lands, \$15 to \$30; improved, \$25 to \$40. Write Sec.-Treas. of Municipality, P.O. Box 26, Wawanesa.
- PIPESTONE. Area 276,480 acres, 171,442 acres cultivated. Land varies from flat to hilly. Soil, from sandy loam to clay loam, on sand-clay subsoil. Watered hy Pipestone Creek and others. Wells 8 to 100 ft. Served by C.P.R. and C.N.R. Local markets. Grain-growing district. Wheat averages 18 bush.; oats, 45; harley, 35; flax, 15. Pop. 2,619, including Canadians, Scotch, English. Hudson's Bay Co., Can. N.W. Lands Co. and C.P.R. bave lands for sale. No bomesteads available. Average price per acre: Raw lands, \$15 to \$20; improved, \$20 to \$35. Write Sec.-Treas. of Municipality, Reston.
- Land, generally, is rolling; In parts billy, with flats between the ridges. Soil is partly light loam with clay subsoil; in parts sandy. Served by C.P.R. main line and 2 branches, and C.N.R. 2 miles from Oak Lake. Watered hy Assinihoine River and Oak Lake. Well adapted to general farming. Much wheat is grown and coarse grains. Stock-raising is very profitable. Wheat averages 20 bush.; oats, 30; barley, 30. At Oak Lake there is a flour mill (daily capacity 750 bbls.). Poplar, elm, ash, and maple are found in the valley of the Assiniboine River. Pop. about 2,100, including Canadians, Scotch, English, French Canadians. Price Raw lands, \$10 to \$14; improved, \$15 to \$45. No homesteads available. Good duck shooting near Oak Lake. Write Sec. Bd. Trade, Cak Lake.



The Stock of a Prosperous Farmer.

TURTLE MOUNTAIN. Area 257,359 acres, 113,135 acres cultivated. Land is rolling. Soil, black loam, clay subsoil. Watered by streams. Wells from 16 to 40 ft. No land is further than 8 miles from a rallway station. Wheat is leading crop. Oats, oarley, fix and roots do well. Pop. about 4,000, chiefly Canadians. Average price of raw lands, \$10 to \$20, improved farms, \$30. There is a beautiful summer resort at Killarney Lake. Write the Pres. Bd. of Trade Ninga.

WALLACE. Area 276,180 acres, 100,000 acres cultivated. Land is rolling prairie, with poplar groves in some parts. Soil, black loam, 1 to 3 ft. deep, with clay subsoil. Watered hy Assiniboline and Pipestone Rivers and tributary creeks. Wells 10 to 50 ft. Served by C.P.R. main line from s.e. to n.w. corner. C.P.R. branches running north from Virden and Kirkella; C.N.R. from south to Virden and C.P.R. hranches. Mixed farming. There are 2 creameries. Local markets at Elkhorn, Virden, Hargrave and Kirkella. Weli served with rural schools. Municipal phone system, 2,000 subscribers. A very reliable wheat-producing district. Pure-hred stock is a specialty of the district. Wheat averages 20 hush.; oats, 40; harley, 30; flax, 15. Root crops are heavy. Canadians, English and Scotch are represented. District won champlonsblp for wheat at Provincial Seed Fair. No homesteads available. Average price of raw lands, \$15 to \$25; improved farms, \$20 to \$40. See below under "Announcements." Write Sec. Bd. of Trade, Elknorn.

WHITEWATER. Area 13,824 acres, 112,380 acres cultivated. Land Is rolling. Soil, black loam on heavy clay subsoil. Watered by Souris River. Wells 40 ft. Served by C.N.R. and G.N.R. Local markets at Minto, Elgin and Pairfax. Grain growing and some stock. Wheat averages 20 bush.; oats, 45; harley, 50; flax, 12. Pop. ahout 1,800, mostly Ontario Canadians. A very rich district with good hulldings. No homesteads available. Price per acre: Raw lands, \$25; improved, \$40. Write Clerk of the Municipality, Minto P.O.

WINCHESTER. Area 173,497 acres, 91,136 acres cultivated. Mostly rolling or flat land. Soll, clay loam, 12 to 18 ins.; clay subsoil. Watered by wells 15 to 200 ft. Markets at Deloraine, Hartney, Elgin and Whitewater. Served by C.P.R. and C.N.R. Farming, chlefly grain. Wheat averages 18 bish.; oats, 40; barley, 37; flax, 16. Prizes won for wheat at Winnipeg, Brandon and World's Competition, New York. Pop. 1,157; including Can-



Pumpkins Grown in East Kildonan.

adians, Britisb and Belgians. An area of lignite coal bas been temporarily abandoned owing to water. Price per acre: Scrub, \$10 to \$12; prairie, \$25 to \$30. No bomesteads available. Write Sec.-Treas. of Municipality, Deloraine P.O:

WOODWORTH. Area 197,870 acres, 155,245 acres cultivated. Lying north of Sifton municipality. Land is generally rolling, broken by ravines in places. Soil is heavy ciay loam; very good for wheat. Watered by Assiniboine River. Served by main line of C.P.R. and two other lines to the north. There is some timber in the River Valley in the south and north. Mixed farming prevails. Horses, cattle and hogs are raised. Pop. 1,750. Write Sec. Bd. Trade, Oak Lake.

ANNOUNCEMENTS

Announcements concerning lands will be accepted only from responsible firms of recognized standing, personally known to the Editors. The Editors reserve the right to edit matter received. For descriptions of districts referred to in the headings of these Announcements, see above.

NOTE.—The Government of Manitoba is not responsible for announcements under this heading.

CANADIAN BACIFIC RAILWAY LANDS. Mixed farming may be carried on under ideal conditions in Manitoba, which, in addition to grain-growing lands of the richest quality, has all the important factors necessary to the successful raising of live stock. The Canadian Pacific Railway Company has for sale at very reasonable prices several hundred thonsand acres of land in this province. Map and prices may be obtained on application to J. S. Dennis, Assistant to the President, C.P.R., Department of Natural Resources, Calgary, Alta.

RED RIVER VALLEY. This famous district, 40 miles broad by 65 miles long, comprises the municipalities of St. Vital, Macdonald, De Salaberry, Ritchot, Montcalm and Franklin. Write to Dept. Agriculture, Winnipeg, for pamphlets issued by the Southern Manitoba Red River Valley Association.


WALLACE MUNICIPALITY—ELEHOUN DISTRICT—R. DE W. WALLER. I have raw lands for sale in this district at moderate prices and on easy terms, within 3 to 7 miles of Elkhorn town, on main line of C.P.R. Also improved farms, served by creamery. Elkhorn District has won numerous prizes for wheat in competition with the Province. My experience of 30 years in the district is at the disposal of intending farmers or investors. Correspondence invited. R. de W. Waller, Elkhorn, Man.



Manitoba Geese are Good Eating. See Sport on page 13.

Winnipeg District. Free homestends of 160 acres each may be had within 125 miles of Winnipeg, with government and school lands at from \$3 to \$6 per acre. Excellent mixed farming country, being the bed of a trehistoric ocean; the land is very fertile and produces large craps without fertilizer of any sort. Aterage yield of bushels per acre in 1911: Wheat, 21; oats, 47; barley, 31. Excellent grass for hay grows wild and costs about \$1.25 per ton to put up in stack. Winnipeg's 203,000 people, with 20,000 added in suburbs, affords excellent market for all produce. See under Descriptions of Towns. Maps and full information furnished free by Chas. F. Roland, Commissioner, Winnipeg Development and Industrial Bureau, Permanent Exposition of Industries and Resources, Winnipeg, Man.

WINNIPEG DISTRICT—GOODWYN & COMPANY. We are Agents for the sale and purchase of land, and cun and control some of the choicest inside proterty in the City of Winnipeg. References, Union Bank of Canada, London, England, or Winnipeg, Canada. Goodwyn & Company, Nanton Bldg., Winnipeg, Canada.



MANITOU

Live Here and Succeed Centre of one of the finest wheat and stock raising districts in Southern Manitoba

See description of Pembina Rural Municipality on p. 57 and of Manitou on p. 31



Natural Gas Well at Manitou

Write for further information to

Secretary, Board of Trade - Manitou, Manitoba

111643

48

FOR ABSOLUTELY RELIABLE INFORMATION CONCERNING

HOMESTEADS IMPROVED FARMS CENTRAL FARMERS' MARKET

AND

MANITOBA

GENERALLY

WRITE

C. J. WHELLAMS, BUSINESS SECRETARY

The

Million for Manitoba League Winnipeg, Man.



Manitons conditions are ideal for live-stock of all kinds. The richness of Manitoba native grasses and the quality of Manitoba coarse grains combine with climatic advantages and a clamoring market to ensure Substantial Profits.



