

CIHM/ICMH Microfiche Series.

> CIHM/ICMH Collection de microfiches.



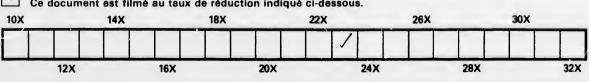
Institut canadien de microreproductions historiques



Technical and Bibliographic Notes/Notes techniques et bibliographiques

The Institute has attempted to obtain the best original copy available for filming. Features of this copy which may be bibliographically unique, which may alter any of the images in the reproduction, or which may significantly change the usual method of filming, are checked below. L'Institut a microfilmé 's meilleur exemplaire qu'il lui a été possible de se procurer. Les détails de cet exemplaire qui sont peut-être uniques du point de vue bibliographique, qui peuvent modifier une image reproduite, ou qui peuvent exiger une modification dans la méthode normale de filmage sont indiqués ci-dessous.

Coloured covers/	Coloured pages/ Pages de couleur
Covers damaged/	Pages damaged/
Couverture endommagée	Pages endommagées
Covers restored and/or !aminated/	Pages restored and/or laminated/
Couverture restaurée et/ou pelliculée	Pages restaurées et/ou pelliculées
Cover title missing/	Pages discoloured, stained or foxed/
Le titre de couverture manque	Pages décolorées, tachetées ou piquées
☐ Coloured maps∕	Pages detached/
☐ Cartes géographiques en couleur	Pages détachées
Coloured ink (i.e. other than blue or black)/	Showthrough/
Encre de couleur (i.e. autre que bleue ou noire)	Transparence
Coloured plates and/or illustrations/	Quality of print varies/
Planches et/ou illustrations en couleur	Qualité inégale de l'impression
Bound with other material/	Includes supplementary material/
Relié avec d'autres documents	Comprend du matériel supplémentaire
 Tight binding may cause shadows or distortion along interior margin/ La reliure serrée peut causer de l'ombre ou de la distortion le long de la marge intérieure Blank leaves added during restoration may appear within the text. Whenever possible, these have been omitted from filming/ Il se peut que certaines pages blanches ajoutées lors d'une restauration apparaissent dans le texte, mais, lorsque cela était possible, ces pages n'ont pas été filmées. 	 On¹/, edition available/ Seule édition disponible Pages who!ly or partially obscured by errata slips, tissues, etc., have been refilmed to ensure the best possible image/ Les pages totalement ou partiellement obscurcies par un feuillet d'errata, une pelure, etc., ont été filmées à nouveau de façon à obtenir la meilleure image possible.
Additional comments:/ Commentaires supplémentaires;	
This item is filmed at the reduction ratio checked by	elow/



T to

fi O b

> th si o' fi si

Ti si Ti w

M di er be rig re m

Т

р

0

e étails s du nodifier r une Image

es

errata

to

t e pelure, on à The copy filmed here has been reproduced thanks tr. the generosity of:

National Library of Canada

The images appearing here are the best quality possible considering the condition and legibility of the original copy and in keeping with the filming contract specifications.

Original copies in printed paper covers are filmed beginning with the front cover and ending on the last page with a printed or illustrated impression, or the back cover when appropriate. All other original copies are filmed beginning on the first page with e printed or illustrated impression, and ending on the last page with a printed or illustrated i. pression.

The last recorded frame on each microfiche shall contain the symbol \longrightarrow (meaning "CON-TINUED"), or the symbol ∇ (meaning "END"), whichever applies.

Maps, plates, charts, etc., mix be a fed at different reduction ratios. Those to 1/2 ge to be entirely included in one exposure are filmed beginning in the upper left hand corner, left to right and top to bottom, as many frames as required. The following diagrams illustrate the method:



L'exemplaire filmé fut reproduit grâce à la générosité de:

Bibliothèque nationale du Canada

Les images suivantes ont été reproduites avec le plus grand soin, compte tenu de la condition et de la netteté de l'exemplaire filmé, et en conformité avec les conditions du contrat de filmage.


Les exemplaires originaux dont la couverture en papier est imprimée sont filmés en commençant par le premier plat et en terminant soit par la dernière page qui comporte une empreinte d'impression ou d'illustration, soit par le second plat, selon le cas. Tous les autres exemplaires originaux sont filmés en commençant par la première page qui comporte une empreinte d'impression ou d'illustration et en terminant par la dernière page qui comporte une telle empreinte.

Un des symboles suivants apparaîtra sur la dernière image de chaque microfiche, selon le cas: le symbole → signifie "A SUIVRE", le symbole ▼ signifie "FIN".

Les cartes, planches, tableaux, etc., peuvent être filmés à des taux de réduction différents. Lorsque le document est trop grand pour être reproduit en ur seul cliché, il est filmé à partir de l'angle supérieur gauche, de gauche à droite, et de haut en bas, en prenant le nombre d'images nécessaire. Les diagrammes suivants illustrent la méthode.



1	2	3
4	5	6



GEOLOGICAL AND NATURAL HISTORY SURVEY OF CANADA. ALFRED R. C. SELWYN, C.M.G., LL.D., F.R.S., Director.

REPORT

ON

AN EXPLORATION OF PORTIONS OF THE

AT-TA-WA-PISH-KAT & ALBANY RIVERS,

LONELY LAKE TO JAMES' BAY.

BY R. BELL, B.A.Se., M.D., LL.D.

1886.



PUBLISHED BY AUTHORITY OF PARLIAMENT.

MONTREAL: DAWSON BROTHERS. 1887.

To A. R.

SIR,—I during the s December 1s Interior.

To A. R. C. SELWYN, Esq., C.M.G., LL.D., F.R.S.,

Director of the Geological and Natural History Survey of Canado.

Str.,—Herewith I beg to submit a report of my geological work during the season of 1386, a summary of which was handed you in December last, and published in the Report of the Minister of the Interior.

I have the honor to be,

Sir,

Your obedient servant,

ROBERT BELL.

AT-TA-

The work 1886 consist Island, in or which I had p laid down up to one inch; parts of the A and, if possib objects were a the results, an were accompl

In pursuane June, and afte in Toronto, I and arrived th above referred good progress tions were ace Sheguendah, I sible to comple more northern

REPORT

0 N

AN EXPLORATION OF PORTIONS OF THE

AT-TA-WA-PISH-KAT AND ALBANY RIVERS,

LONELY LAKE TO JAMES' BAY,

BY

ROBERT BELL, B.A.Sc., M.D., LL.D.

The work which I was instructed to carry on during the season of Instructions. 1886 consisted, first, of an examination of the Grand Manitoulin Island, in order to verify the boundaries of the various formations which I had previously traced in 1865 and 1866, and which will now be laid down upon a map about to be published on a scale of four miles to one inch; and secondly, to make an exploration and survey of parts of the At-ta-wa-pish-kat River on the western side of James' Bay, and, if possible, to complete the survey of the Albany River. These objects were successfully fulfilled, and I shall now proceed to describe the results, and at the same time refer to the methods by which they were accomplished.

In pursuance of the above instructions I left Ottawa on the 12th of June, and after spending two days in obtaining some necessary articles in Toronto, I proceeded to Manitowaning on Grand Manitoulin Island, Manitoulin and arrived there on the 16th. Eight days were devoted to the object above referred to, and as the roads and the weather were favorable, good progress was made, and the details of boundaries of the formations were accurately located over a large area in the townships of Sheguendah, Howland, and Bidwell. But as it was evidently impossible to complete the work before it became advisable to start for my more northern field, I left Manitowaning on the 24th of June, and

AT-TA-WA-PISH-KAT AND ALBANY RIVERS.

Men and Assistants. 6 G

arrived at Sault Ste. Marie on the 25th. Here I hired six reliable men as voyageurs, and purchased a bark canoe. Leaving the Sault on the 27th, I arrived at Port Arthur on the 28th. Mr. John MacMillan and Mr. Alfred P. Murray accompanied me as assistants. Within an hour after arriving at Port Arthur, the whole party was sent on by the Canadian Pacific railway to Wabigoon, which had been selected as the point from which a start could be made on the best route to the region to be explored.

After purchasing most of our provisions for the season at Port Arthur, I proceeded to Red Rock, where I succeeded in obtaining a cance from Mr. Newton Flannigan, of the Hudson's Bay Company. I might here remark that canoes large enough for our purposes have of late years become scarce and difficult to obtain. But I had arranged with Mr. Alex. Matheson, the H. B. Co.'s agent at Rat Portage, to have two ready for me, and these were now sent to Wabigoon. 0n the 1st of July, having forwarded my supplies and the other two canoes from Port Arthur, I proceeded to Wabigoon, arriving there on the 2nd. Our journey began with a portage about nine miles long, in a north-north-easterly direction, from Wabigoon to Big Sandy Lake. The four bark canoes were carried across this portage on our men's shoulders, while most of the supplies were taken by waggon over a "tote-road." While this work was in progress, I proceeded to Rat Portage to procure some necessary supplies from the Hudson's Bay Company, and returned on the 6th. The portaging having been completed on that day we crossed Big Sandy Lake, and camped at the south-western extremity of Minnietakie Lake.

ROUTES FOLLOWED.

Before entering into details of my exploration and its results, the description will be rendered clearer by the following short sketch of the routes followed throughout the season. From Wabigoon, a general north-easterly course was followed, via Lake Minnietakie and Lake St. Joseph, the Albany and Attawapishkat Rivers, to James' Bay. The water-shed between the rivers just named was crossed from the highest of the chain of lakes on the Eabamet Branch, by which we left the Albany at about 90 miles in a straight line below the outlet of Lake St. Joseph. On crossing the height of land we struck the headwaters of a branch of the Attawapishkat, having a north-easterly course. This we followed with much difficulty to its junction with the main river, a distance of about thirty miles.

Soon after passing the height of land, I decided to send back Messa MacMillan and Murray with two of the men from Sault Ste. Marie 10

As the geo Post, via Fre reported upon ground, I foll torns off at r Pelican Lake eastward into of Sturgeon L River, enters in 1872 that 1 Lake River, a does not flow in a straight li man's Head Cl of a slight rap culty. The e

Start from Wabigoon.

Sketch of routes. make a g

Cat Lake

They exp

St. Joseph

the bulk of

the others

camp after

a careful t

its mouth.

miles. W.

River. A

James' Bay

which poin

Kenogami

Lake Super

intersection

convey my

doing so wa

The differ

with more

the same tim

tion, the tim

October.

On arri

ett.]

le men on the an and hin an on by selected e to the

at Port uning a bany. I ses have arranged , to have On on. ther two ing there iles long, ig Sandy e on our r waggon proceeded Hudson's ving been ped at the

esults, the s sketch of abigoon, a ietakie and fames' Bay. I from the hich weleft e outlet d sk the headorth-easterly netion with

> back Messrs te. Marie 10

PELICAN RIVER AND LONELY LAKE.

make a geological exploration of the route from Lake St. Joseph to Cat Lake and thence by Goose River to the west end of Lonely Lake. They explored about two-thirds of Cat River and returned via Lake Cat River. St. Joseph and the route by which we had entered it.

On arriving at the Attawapishkat River with my four men, I left the bulk of our stores in charge of one of them, and proceeded with the others to explore the river towards its source. Returning to this camp after a few days, we next descended the river to the sea, making a careful track-survey of it, taking numerous latitudes all the way to its mouth, a distance by the general course of the river of about 300 miles. We then coasted in our canoes to the mouth of the Albany Albany River. River. A detailed track-survey of this large stream was made from James' Bay to "The Forks" or the junction of the Kenogami, above which point I had surveyed both branches instrumentally in 1871. The Kenogami was ascended to Long Lake, from which, passing over the Lake Superior height-of-land, we descended the Black River to its intersection with the Canadian Pacific railway. As I was obliged to convey my men home to Sault Ste. Marie, the most direct route for doing so was by way of Port Arthur, which we reached on the 13th of October.

The different parts of the route above indicated will now be described with more particular reference to their geological features, but at the same time the geographical peculiarities, the aspect of each section, the timber, soil, climate, etc., will also be noticed.

PELICAN RIVER AND LONELY LAKE.

As the geology of the route between Wabigoon and Lonely Lake Post, via Frenchman's Head or "Lost Lake," was examined and reported upon in 1872, on this occasion, in order to explore new ground, I followed the main Pelican River from the point at which it Pelican River. turns off at right angles from Frenchman's Head Channel between Pelican Lake and Frenchman's Head Lake, and flows north-northeastward into Lonely Lake. The Indians informed me that the outlet of Sturgeon Lake, which supplies a large part of the water of Pelican River, enters the north-east bay of Abram's Lake, and we ascertained in 1872 that the stream which we then descended, called Sturgeon Lake River, and which enters the eastern part of Minnietakie Lake, does not flow out of Sturgeon Lake at all. At a distance of six miles, in a straight line, from the above point of divergence from French man's Head Channel, we came to the level of Lonely Lake at the foot of a slight rapid, down which we ran our loaded canoes without difficulty. The eastern part of Lonely Lake spreads itself in straggling

AT-TA-WA-PISK-KAT AND ALBANY RIVERS.

Huronian rocks-

Uneiss of Lonely Lake channels and bays over a much wider area than has hitherto been represented on the sketch-maps of the region.

The Huronian rocks are everywhere met with from Wabigoon to the south side of Pelican Lake, where they give place to Laurentian gneiss. Near the junction with the latter, the Huronian schists run about west with a straight course, and the distinct banded structure which here characterizes them is nearly vertical. Both Abram's and Pelican Lakes are traversed by partially submerged ridges of boulders, having the same south-westerly course as the glacial strike.

Along the Pelican River, the rocks consist of groy, bunded gneiss. of which the strike is for the most part between east and north-east and the lamination is on edge. Gneiss, of common rod and grev varieties, continued all along our course through Lonely Lake to its eastern extremity, but a marked change was noticed in the strike in the narrow north-westward "jog," where its course was about north with a dip to the east of from 10° to 50°. About the middle of this section of the lake, the gneiss is much broken and mixed with granite. The shores of the eastern part of the lake are mostly marshy, but at the eastern extremity, massive gneiss is seen, and at a point on the north-west side, two miles from the extremity, the strike of a similar variety was observed to be north-west. It may be here incidentally remarked that gneiss with a little granite and a few trap dykes, are the only rocks which have been observed on any part of this sheet of water, which is nearly 100 miles in length.

Pelican River is the largest feeder of Lonely Lake, and as its waters are tolerably clear, they impart the same character to the lake west of its month, but to the eastward the water of the lake acquires the brownish color of Root River, which empties into its eastern extremity.

ROOT RIVER.

Root River.

The general upward course of Root River, which is followed in going from Lonely Lake to Lake St. Joseph, has a north-easterly bearing, but the stream is very crooked, and it curves considerably to the southeastward of a straight line. We followed this river to a point eighteen miles in a direct course from its mouth. Here the main stream bends off to the west, and we turned up a small branch from the north-northeast, which having no other name, we called Pond Lily Brook, and at the end of three and a-half miles, in a straight line, came to the height-of-land portage, half-a-mile long, leading over to the western extremity of Lake St. Joseph. The lower half of the eighteen miles of Root River which we followed, is a sluggish stream, expanding in several places into small blkes with wide marshy borders. On the above ro from the the top o Brook, he of-land po netite we feet above clayey gr

BELL.]

In 188; through I angles bei ing map, I from my c boat-log an being take

The mea days, on L sea. Its g the wester end, is fifty The breadt extreme wi would be at as a narrow area of its v sulas and th length down is the Grand west end, w

The count said to be le Ridges of gr mouth of Ca eastward of rounded hill west side of narrow secti course, but i west, a few l

8 a

LAKE ST. JOSEPH.

above route, massive gneiss is exposed in many places all the way from the east end of Lonely Lake to the west end of Lake St. Joseph. On the top of the nearly bare hills of gneiss, on the west side of Pond Lily Brook, half way between its junction with Root River and the heightof-land portage, some angular fragments of fine-grained siliceous mag-Magne": e. netite were found. The height-of-land portage, which rises only a few feet above the level of Lake St. Joseph, passes over bouldery and clavey ground, with a bog in the middle.

LAKE ST. JOSEPH.

In 1885, Mr. Thomas Fawcett, D.L.S., measured a zig-zag line through Lake St. Joseph by means of the Lugeol micrometer, the angles being taken with the transit. In constructing the accompanying map, his distances have been adopted, while the details are taken Map of Lake from my own sketching, based on a track-survey made by a floating boat-log and careful timing of the speed of my canoe, all bearings being taken by a good compass.

The mean of ten barometric observations, noted on as many different Level of Lake. days, on Lake St. Joseph, give its elevation as 1,172 feet above the sea. Its general course is east-north-east, true, and its length from the western extremity to the northern of its two outlets at its opposite end, is fifty-eight miles, and to the more southern outlet fifty-five miles. The breadth varies from a quarter of a mile to three miles, with an Dimensions. extreme width of eight, measuring across points, but the average would be about one mile and a-half. It may, therefore, be described as a narrow straggling sheet of water of the above dimensions, the area of its water-surface being much reduced by the points and peninsulas and the great number of islands of all sizes, from three miles in length downward, which it contains. The largest space of open water is the Grand Traverse, at about two-thirds of the distance from the west end, which is three miles wide and measures eleven miles from south-west to north-east.

The country around Lake St. Joseph may, in a general way, be Surrounding said to be level, although some low rocky hills are to be seen in places. Ridges of granite, nearly destitute of timber, occur around the western mouth of Cat River, not far from the west end of the lake. To the eastward of the first narrows, east of the eastern mouth of this river, rounded hills of gneiss may be seen on both sides; and again on the west side of a northern arm, fifty miles from the west end. In the narrow section towards the east end, which has a general south-east course, but in which all the points and bays run north-east and southwest, a few low ridges of gneiss run parallel with these, and some long

BELL.

oon to rentian sts run ructure n's and oulders.

o been

gneiss, orth-east ad grey e to its trike in at north of this granite. r, but at tt on the a similar identally ykes, are a sheet of

its waters lake west juires the extremity.

ed in going earing, but the southnt eighteen coam bends orth-northpook, and at me to the ne western nteen miles panding in . On the

AT-TA-WA-PISK-KAT AND ALBANY RIVERS.

rows of boulders or moraines, rising just out of the shallow water, have the same direction. It will be observed that while the general course of the lake is about east-north-east, the bays and points run more nearly north-east and south-west. A table of the directions of the glacial strike is given further on, from which their average bearing will be seen to be south-west, thus corresponding with the general trend of the depressions in the face of the country. At the "Fall Fishery Station," forty-four miles from the west end, the surface of the quartrose gneiss, which occurs there, is thoroughly planed off, and along with the strike, running S. 30° W., the bruised crescent-shaped marks, indicating great pressure, may be seen following each other in rows, their concavities looking south-westward, showing that the glacial movement was in that direction.

It would be difficult to estimate the proportion of cultivatable soil compared with the worthless area in the country adjacent to the shores of Lake St. Joseph, but the percentage does not appear to be great. In some places, both on the main shores and the larger islands, low banks of sand and of yellowish loam were seen, but, as a rule, the surface appears to be either too stony or too level and wet to give much promise as a farming region. The Indian name of Lake St. Joseph is "the lake of the swampy country."

• The climate in the immediate vicinity of the lake, at all events, appears to be sufficiently good to admit of the growth of a variety of crops. At Osnaburgh House, near the east end, where the soil is of a sandy nature, the principal erop cultivated at present is potatoes, but early Indian corn, peas, beans, and a variety of roots and other vegetables, to say nothing of a profusion of flowers, were in a flourishing condition in the end of July. In former years, when cattle were kept at the post, barley was said to have been a regular crop. Hay grows very luxuriantly. I was credibly informed that pumpkins and muskmelons had frequently ripened at this establishment.

The timber all around Lake St. Joseph has suffered greatly from torest fires at many different times, from about a century ago to the present year. Parts of the main shores and many of the islands, especially in the neighborhood of the Grand Traverse, have escaped the fires, and here full-sized timber may be seen. The second growth woods are of all ages, from seedlings of a year or two, up to trees nearly as large as those of the original forests. As elsewhere in these latitudes, where the old forests of spruce, tamarac, balsam, white birch, etc., have been burnt, they are succeeded by a growth of mixed aspens and white birch, with a sprinkling of spruce, or else by one consisting almost entirely of Banksian pine. In regard to relative abundance, the trees found around the lake may be mentioned in the follow-

6ELL.]

ing or Banksi cherry, spicatun and it w kinds of tant con shores o der. It l in the w found in twenty s House at inches in six large 121, 116, is suppos staff, whi in diamet

The nm great. T ter, but th spring and and bears grey trout suckers, b

The rock described, grey gneis tween two and a-half, rock has cl which cons small quan ern mouth explored an at six miles schist flank ten miles, y island at cj

Soil.

Glacial striæ.

Climate.

Timber.

10 g

BELL.]

have

urse

nore

' the

uring

neral

'Fall

of the

and

aapod

her in

t the

e soil

shores

great.

s, low

e sur-

much

seph is

events,

iety of

is of a

es, but

r vegerishing

re kept • grows

musk-

v from

to the

islands,

escaped

growth

s nearly

ase lati-

e · birch,

mixed

ne con-

e abund-

· follow-

ROCKS OF LAKE ST. JOSEPH.

ing order :- white and black spruce, tamarac, aspen, white birch, Banksian pine, rough-barked poplar, balsam, white cedar, pigeon cherry, rowan and black ash. The ground or mountain maple (Acer spicatum), which is interesting as an indicator of climate, is common, and it was traced for a long distance down the Albany. Of the above kinds of timber, the white spruce and the tamarac are the most important commercially. The cedar is confined chiefly to the immediate shores of the lake, where it often forms a continuous but narrow border. It has the same habit around the other lakes and along the rivers in the whole of this part of the Dominion. But it is also frequently found in large patches in the inland swamps of these regions. About twenty spruce logs, for sawing into boards, were lying at Osnaburgh Saw logs. House at the time of our visit. They would average eighteen or twenty inches in diameter at the butts, the largest being about two feet. The 121, 116, 107, and 120, or an average of 112, these rings indicating, it is supposed, a corresponding number of years. A new tamarae flagstaff, which was about to be erected, measured about eighteen inches in diameter at the butt and showed 244 rings of growth.

The number of Indians living around Lake St. Joseph is not very Indians. great. They live principally upon fish in summer and rubbits in winter, but these resources are supplemented by geose and ducks in the spring and antumn, and occasionally by larger game, such as carribou and bears at any season. The fishes of the luke comprise white-fish, grey tront, sturgeon, pike, pickerel, yellow-barred perch, grey and red suckers, besides some smaller species.

ROCKS OF LAKE ST. JOSEPH.

The rocks observed on the shores of Lake St. Joseph will now be described. Leaving the portage at the west end of the lake, massivegrey gneiss, striking about east and west, occurs on both sides at be-Gneiss. tween two and three miles, and again on the north side at four miles and a-half, where it strikes S. S0° W. About a mile further on the rock has changed to a light pinkish-grey granite of medium texture, Granite. which consists principally of felspar and quartz, the mica being in very small quantity. This rock extends up the channel which forms the western mouth of Cat River, for at least four miles, but the channel was not explored any further. Along the main channel of the take, beginning at six miles from the extremity, a soft, glistening, greeu, calcarcous Green schiste, schist flanks this granite on its south side. This schist continues for ten miles, with a strike varying from S. 60° W. to S. 70° W. A small island at eighteen miles, consists of coarse, massive grey siliceous schist,

AT-TA-WA-PISH-KAT AND ALBANY RIVERS.

striking west, Another small island, half-a-mile north of the last, is Dioritic schists, formed of massive dark greenish-grey dioritic schist. A similar schist, running N. 80° W. was found on another island two miles further on. or about three miles east of the eastern mouth of Cat River. Half a mile east of the last-named island, a grey rusty-surfaced mica schist on a small island was found to run N. 60° W. At the western entrance of the narrows, twenty miles from the west end of the lake, green schists strike N. 50° W. The long island in these narrows consists of Conglomerate. dioritic schist and conglomerate. An islet on the north side of the eastern entrance of these narrows, or about seven miles E. by S. of the eastern mouth of Cat River, consists of a massive coarse crystalline

Gneiss.

Strike.

About a mile east of the last mentioned islet, both shores of the lake were found to consist of gneiss, so that the dividing line between the Huronian and Laurentian, which occurs in this interval, will be about twenty-four miles, in a straight line from the western extremity of the lake. Time did not permit of a fuller examination of the Huronian rocks of the western part of Lake St. Joseph, but the foregoing examples will serve to give an idea of their characters which, it will be observed, are somewhat varied.

hornblende rock, becoming somewhat schistose on the south side. Its

The gneiss near its contact with the Huronian schists, and for some distance onward, strikes east and west, or parallel with the latter. At thirty-eight miles from the western extremity of the lake, a long bay runs off to the north-eastward. The gneiss in its vicinity is of a hornblendic character, and its strike is S. 45° W. On the northern shore of the lake, forty-four miles from the west end, is the fishing station, already mentioned, at which large quantities of white-fish are taken late in the autumn or just before the ice forms. At this place the rock consists of light grey gneiss. A northward arm of the lake runs for six miles beyond the fishery, and the massive light-colored gneiss extends all the way to its extremity.

The rocks of the eastern part of the lake correspond with some of those of the Huronian series. On the northern side, at four miles from the southern outlet, or three miles from the Hudson's Bay Company's post called Osnaburgh House, which is situated opposite to this outlet, Mioa schist and a groy mica schist dips S. 60° E. <60°, or strikes S. 30° W. It is ent by a wide vein of coarse light-colored granite, in which a considerable **Opposite** to proportion of mica is mixed with the felspar and quartz. Pedler's Path. this point is the mouth of a small river, called the Pedler's Path, which forms part of a route to Lake Nipigon. My assistant, Mr. Murray. ascended it for about six miles, in which distance he passed through three small lakes. He found the rock at the mouth to consist of rather

Huronian rocks.

BELL.

fine-gra northwa and Mad lake flow of horn! ing abou where a are trave having 1 as small only roc grey mi coarse gr

This c as far as It will be that Hur miles fro extremit River, an cutlet of

Leavin the Alban to Hugh's seent of t blende sel this rapid tends nor St. Joseph from the s Hugh's C ance on th outlet of a Lodge Lal miles furt its head at of angular low and co ite. The the northe

12 G

strike is east and west.

ALBANY RIVER-UPPER SECTION.

fine-grained hornblendic schist, striking west. The long bay running northward from Osnaburgh House, was examined by Messrs. Murray East end of and MacMillan to the extremity, from which the northern outlet of the lake flows. They found the rocks along the western shore to consist of hornblende and mica-schists with some fine-grained gneiss, all striking about east and west, except at the northern extremity of the bay, where a fine-grained gneiss had a north-v storly strike. The schists are traversed in several places by large veins of coarse granice, which having resisted denudation better than the surrounding rock, stand out as small points in the lake. On the east side of this bay, gneiss was the only rock observed north of the southern outlet, where, however, a grey mica-schist, striking north-west, occurs along with light-colored coarse granite.

This completes the description of the geology of Lake St. Joseph as far as I was able to investigate it in the limited time at my disposal. It will be observed that the prevailing rocks around it are gneisses, but that Huronian schists, etc., extend between seven and twenty-four neiles from the west end, and are again developed around the eastern extremity; also that granite prevails about the western mouth of Cat River, and this rock will be shown to extend from near the southern eutlet of the lake for a considerable distance down the Albany River.

ALBANY RIVER-UPPER SECTION.

Leaving Lake St. Joseph by the southern outlet, at two miles down the Albany River, which takes its rice in this body of water, we came to Hugh's Creek Portage, on the north side, 460 paces long, with a de-Hugh's Creek Portage. scent of ten feet in the river. The rock is here dark green, fissile, hernbleude schist, striking N. 65° W., nearly vertically. From the foot of this rapid an expansion of the river, called Deep-and-Shoal Lake, extends north-westward to the rapids at the northern outlet of Lake St. Joseph. A river without any recognized name enters the Albany from the south, six miles below the southern outlet. Two miles below Hugh's Creek Portage, a light pinkish grey granite makes its appear-Granites, ance on the points and continues for nine miles, or to the northern outlot of an expansion, three miles wide, called Atik-o-ki-wam or Deer Lodge Lake, which has two discharges that unite again only nine miles further down. The Albany, with its lake-like expansions, from its head at Lake St. Joseph to Deer Lodge Lake is shallow, and full of angular and rounded boulders of granite. The shores are mostly low and covered with brush and grass alternating with knobs of granite. The timber further back was burnt two or three years ago. At the northern outlet of Deer Lodge Lake, the rock is a somewhat

BELL.]

st, is chist, r on, Ialfa ist on rance green ists of of the talline e. Its

e lake en the vill be remity Huronregoing it will

r some er. At ng bay a hornn shore station, e taken the rock runs for eiss ex-

some of les from mpany's s outlet, it is cut siderable posite to h, which Murray, through of rather

AT-TA-WA-PISH-KAT AND ALBANY RIVERS.

Diorite.

Smooth Stoney Portage. 14 a

coarsely crystalline diorite, having a bright fracture, the crystals of black hornblende and white felspar together, giving it a general dark grey colour. It probably belongs to a large dyke cutting the granite.

From Deer Lodge Lake we followed the northern and larger channel, which is broken by numerons rapids. Portages are required at four of these, the first being the Smooth Stoney Portage on the north side.

of these, the first being the Smooth Stoney Portage on the north side, at four miles, 715 paces long, with a fall of thirty-six feet. The others are called the three Kagami Portages, and all occur in the last mile before arriving at the junction of the two channels.

Kagauil Portages.

Granite.

The 1st Kagami Portage, on the N. side, has a fall of five feet, and is 100 paces long.

The 2nd Kagami Portage, on the S. side, has a fall of 27 feet, and is 750 paces long.

The 3rd Kagami Portage, on the N. side, has a fall of eighteen feet, and is 570 paces long.

Between the diorite at the outlet of Deer Lodge Lake and Smooth Stoney Portage, granite occurs in several places. At one locality in this interval a granitoid rock showed traces of lamination, running north-easterly. At the portage just mentioned, a massive grey granite gneiss strikes N. 30° E. At the first and second Kagami Portages the rock consists of fine-grained reddish grey granite, in which quartz is the most and mica the least abundant constituent; while at the third of these portages it is a pinkish-grey gneiss striking N. 60° W., with vertical lamination. A great rapid or chute occurs in the southern channel from Deer Lodge Lake where it falls into the other branch opposite to this portage.

From the foot of the long island just described, the general course of

the river is north-eastward to the junction of the Etow-i-ma-mi River,

from the northward, a distance of thirty miles. It is considerably

broken by rapids, but we ran our loaded canoos down all except two

generally coarse, grey, and massive, was observed in several places in

the above thirty miles, and wherever the lamination was apparent, the

about eight miles above the Etow-i-ma-mi branch, the Mischkow River

of them, at which portages required to be made.

strike was to the northwestward.

falls in from the south.

Gneiss.

Etow-i-ma-mi River.

Huronian rocks.

Iron ore.

Below the Etow-i-ma-mi the Albany turns south-east for five miles. when it is joined by the Sha-bush-quai-a River from the southward. At two and a-half miles below the former branch, Huronian rocks make their appearance. They consist of light-greenish, rather tinely crystalline hornblende schist; black, with some light colored schist, together with fifteen or twenty feet of fine-grained banded magnetic iron ore with slaty partings. A specimen of this ore was analysed by Mr. Kearic of meta netite i per. determ

sided, a A dan the Sha of cales The J

St Josep River. is a nea the total a soft, g of coppe foot of t blende r The L

paces lor low the l age-plane structure The he

left side, the desce ing S. 75 structure a band or in which course or angle of direction of Mamin in two plu ding or c

Gneiss, which was

At a southward angle of the river,

The co Lake St. the Etow seen. The often shor locality to numerous

851L.]

stals of al dark granite. hannel, at four th side, e others ast mile BELL.

eet, and

t, and is

een feet,

Smooth ceality in running granitie tages the quartz is the third W., with southern ar branch

course of ni River, siderably cept two hich was places in arent, the the river, tow River

ve miles. ward. At sks make nely cryschist, tonetic iron ed by Mr.

ALBANY RIVER-UPPER SECTION.

Kenrick of the Geological Survey, and found to contain 42:09 per cent. of metallic iron, and to be free from titanic acid. Along with the magnetite is a band of iron pyrites, a few inches thick, with traces of copper. These rocks are so much disturbed that it is impossible to determine their strike. The joints in the hornblende schist are slickensided, and many of them are occupied by strings of calcspar.

A dark green hornblende schist occurs at two miles before coming to Mornblende the Sha-bush-quai-a River, and strikes N. 70° E.<90°. It holds patches ^{schist}. of calespar and quartz running with the cleavage.

The Eska-qua, or Green Bush Portage, being the 8th from Lake Green Bush St Joseph, is met with at a mile and a-half below the Shn-bush-quai-a River. It is on the right or south side, and is 505 paces long. There is a nearly perpendicular fall in the river of fifteen or twenty feet, and the total descent at the portage is about twenty-five feet. The rock is a soft, green schist, striking N. 85° W. with great regularity. Specks of copper pyrites were found in small quartz veins in the schist at the Copper pyrites. foot of the fall. A mile below this portage, similar schist and a hornblende rock, having a pitted weathered surface, strikes S. 80° W.

The Lower Eska-qua, or 9th Portage, on the right side, and 185 paces long, with a descent of twenty-five feet, occurs at two miles below the last. Soft green schist with calespar in the joints and cleavage-planes is found here. One band shows a concretionary lenticular structure. The strike is S. 65° W., with a south-eastward dip of 75°.

The head of the 10th, or Spike Portage (Kenaibik Inigum), on the Snake Portage. left side, is a mile and a-half below the last. It is 480 paces long, and the descent in the river is ten feet or more. Soft, green schist, striking S. 75° W. is here largely exposed. Much of it has the concretionary $\frac{Concretionary}{green schist}$. structure so often observed in the Huronian schists. It is traversed by a band or dyke of coarse, grey felsite, from nine to thirteen feet wide, in which grains of blue quartz are thickly disseminated. Its general coarse crosses the cleavage of the schist, but it bends suddenly at an angle of 55°. Large glacial furrows, running in a south-westerly direction, occur at Snake Portage. Between this portage and the inlet of Maminiska Lake, four miles further on, chloritic schists are exposed in two places, the strike ranging from S. 10° W. to S. 25° W., the bedding or cleavage being vertic.

The country on either side of the Albany River, all the way from Lake St. Joseph to where the Huronian rocks commence, below Character of the Etow-i-ma-mi branch, is generally level, few hills of any kind being seen. The shores of the river are rocky or bouldery, but the banks often show gravel, sand, loam, and elay. But from the last-mentioned locality to Maminiska Lake and to the south of this sheet of water, numerous earthy-looking hills are visible. Wherever a view can be

AT-TA-WA-PISH-KAT AND ALBANY LIVERS.

Elm and ash.

16 g

obtained over the country, long slopes or gentle undulations may be seen, the hill-sides being covered either with old timber or a second growth of aspen and white birch. Some small grey elm trees were observed at the inlet of Maminiska Lake, being the first noticed since leaving Minnietakie Lake, where a single small tree this species was seen. A grove of black ash occurs with the elms, but this tree is not uncommon along the Upper Albany.

Maminiska Lake. Maminiska Lake runs north of east, and is about sixteen miles long. It is divided by a very narrow place, about half-way down, into two equal parts, each three miles wide. The rock at the narrows consists of a hard close-grained diorite, of a somewhat concretionary character. An obscurely stratified appearance in it has a west-south-westerly bearing.

Cedar River enters the north side of the lower division of Maminiska Lake. An Indian, whose hunting grounds surround Cedar Lake, at the head of this river, described it as being about the size of the lower division of Maminiska Lake, and containing many islands. It would appear to lie about thirteen miles north of the latter. He said there were six portages on Cedar River between the two lakes.

The outlet of Maminiska Lake is on the south side of the eastern half, and, after a rapid descent southward of two miles, the river fulls into the head of Patawonga Lake.

The 11th Portage, 110 paces long, by which we got past a steep chute, with a fall of eighteen feet, is on the left side, and about midway between the two lakes. The rock at this chute is a coarse, grey stratified concretionary diorite, with spots of light-coloured felspar and a smaller proportion of spots and patches of green epidote scattered irregularly through it. It strikes west, dipping southward at an angle of 60° to 70°, and contains a good many irregular veins of quartz, holding epidote and hornblende, the veins for the most part running with the stratification. A number of these veins, from three to fourteen inches thick, were carefully examined for metallic ores, but none could be detected.

Patawonga Lake is about thirteen miles long, with a course bearing to the south of east, and varies from half-a-mile to two miles in width. It is surroanded by a level country. Two rivers flow into it from the south and one from the north. On the south side, near the outlet, schists, supposed to be Huronian, standing in a vertical attitude, strike east and west. An islet, about midway between the extremities, consists of a gneissoid rock, composed of quartz, hornblende, and a triclinic felspar, striking N. 75° W. Ordinary gneiss occurs on an island in the outlet.

Within the first two miles from the outlet of Patawonga Lake there is a strong rapid, with a descent of from twenty to thirty feet, requirBELL.]

ing a longth river f. and ha ridge c down t crosses descent places i a lake 1 from it. Eabame downwa corner. this lake the Alba angular which I of a canc the river the Kend this surv survey of twenty n stated, wi referred t character a distance Makokiba Lake, or f Mr. Ma

Albany fo kitchewan schists, stu lake, when Gneiss, w occurring (Report of blendie sel angles to t belt which and which of the Alba

Cedar River and Lake.

Dierite.

Quartz veins.

Patawonga Lake.

Huronian schiete. E.

ay be

second

were

since

es was

is not

es long.

to two

nsists of

ter. An

oearing.

miniska

Lake, at he lower

It would id there

eastern iver falls

t a steep

bout mid-

arse, grey elspar and

scattered

t an angle

of quartz,

t running e to four-

but none

se bearing

in width.

it from the

he optlet,

ude, strike

litics, con-

urs on an

Lake there

eet, requir-

BELL.

ALBANY RIVER-UPPER SECTION.

ing a portage (the 12th) of a few hundred yards, but it varies in 12th portage. length according to the height of the water; and at three miles the river falls into Ka-wi-tos-kam-igamog Lake. This is five miles long and has a north-easterly course. It is remarkable for having a straight ridge of drift which forms an island nearly two miles long, running down the middle of its lower part. The 13th Portage, 290 paces long, crosses part of an island at one mile below the last lake, and the descent in the river is about twenty feet. Gneiss was observed in two places in the next two miles. At the end of this distance we entered a lake measuring about two miles along its north-west side, and which from its shape might be called, for convenience, Triangular Lake. The Eabamet River enters the north-eastern angle of this lake, while the Eabamet River. downward continuation of the Albany flows out of its south-eastern corner. From the junction of the Etow-i-ma-mi, mentioned above, to this lake, a distance of upwards of forty miles, the general course of the Albany has been about east, but it now turns south-east. Triangular Lake is within twenty miles of Abazotikitchewan Lake, at which I struck the Albany in 1871 when making a micrometer survey of a canoe-route from Lake Nipigon. From this point, the survey of the river was then carried down-stream to The Forks, or junction of the Kenogami. In order to connect the upper part of the river with Connecting this survey, I sent Messrs. MacMillan and Murray to make a track-Albany River. survey of the intervening link. They found the distance to be about twenty miles and the general course of the river south-east, as just stated, with only one rapid requiring a portago, between the points referred to. In this stretch, the river has the same general lake-like Lake-like haracter of character which it has maintained from the head of Maminiska Lake, river. a distance of twenty-six miles, and which continues to the foot of Makokibatan Lake, about thirty-four miles below Abazotikitchewan Lake, or for eighty miles in all.

Mr. MacMillan found gneiss here and there on the shores of the Albany for about half the distance from Triangular Lake to Abazotikitchewan Lake, but in the second part of the distance, hornblende schists, striking east and west, continued to the north side of the latter Belt of lake, where I had found similar rocks with granite and trap in 1871. Schist. Gneiss, with a west and north-west strike, was then described as occurring all around the southern part of the last mentioned lake. (Report of Progress for 1371, page 109.) The breadth of the hornblendic schist belt is apprently between six and seven miles, at right angles to the strike, and it is perhaps connected with the Huronian belt which I found between Lake of the Narrows and Martin's Falls, and which appears to be folded and repeated to the north of the part of the Albany referred to. (Same report, page 110.)

AT-TA-WA-PISH-KAT AND ALBANY RIVERS. Leaving the Albany and following up the lowest section or link in

the Eabamet River, a small stream unbroken by rapids, we entered Eabanet Lake. Eabamet Lake at a distance of only about one mile. This sheet of water runs east-south-east and is about eleven miles long by one mile and a-half wide, and the stream by which we entered it flows out near the middle of the south-western side. In the vicinity of the outlet, micaceous gneiss dips S. 80° E. $< 45^{\circ}$. About a mile from the upper end of the lake on the same side, ordinary grey gneiss strikes north-westward. On the north-east side, four miles from the upper extremity, a very micaceous grey gneiss, passing into mica-schist. strikes N. 60° W. and dips north-eastward at an angle of 70°. It is cut nearly at right angles to the strike by irregular dykes of a coarse. light grey granite, with branches following the lamination, holding considerable numbers of grains and small crystals of a green mineral which Mr. Hoffmann finds to be apatite.

> From the head of Eabamet Lake, the river is rapid and has an upward north-westerly course of three miles, with Round Lake (one mile in diameter) half way, and we then enter Fishing Lake. The rocks between these lakes consist of dark grey compact felsite in very even lamine and green dioritic schists, interstratified with a grey gneissoid rock, containing a triclinic felspar. The strike is east and west, These rocks are classified with the Huronian.

> Fishing Lake runs north-north-east and is about eight miles long. No fixed rocks are seen on its shores. The rapid stream flowing into the head of Fishing Lake has an upward northerly course of four miles. and flows out of a lake about a mile wide and six miles long, running north-west. Coarse, grey gneiss occurs at the outlet of this lake. This point is thirteen miles north of the last gneiss seen near the head of Eabamet Lake, and as the strike of the Huronian rocks above the latter is east and west, the belt to which they belong has a possible width of the above amount, but it probably does not extend more than eight miles north of the head of Eabamet Lake, and it may be connect-

Huronian belt. ed with the Huronian belt to the south-west, extending along the Albany from near the Etow-i-ma-mi branch to the outlet of Patawonga Lake, a distance of about thirty miles. Continuing northward from the six-mile lake referred to, after ascending another short link of river, less than a mile long, we entered a lake which also measures six miles from south to north, but which has an extreme width of about five miles. The shores of this lake, almost all the way round, consist of boulders and shingle. Gneiss was found in situ at three places in the northern part. The surrounding country is level, with the exception of an isolated hill about two miles from the south-west side of the lake, which is conspicuous from the rarity of any inequalities in the

Micaceous gneiss.

Apalite.

Felsite and dioritic schists

Fishing Lake.

18 g

link in entered sheet of one mile pws out the outrom the strikes e upper a-schist, lt is cut , coarse, holding mineral

a

as an upone mile he rocks ery even gneissoid nd west,

iles long. wing into our miles, , running this lake. the head above the a possible more than e connectalong the atawonga vaid from rt link of asures six h of about nd, consist > places in the excepside of the ties in the



@ELL.]

surfa on ou

Fro pishka westw learnebay of in vain Hav, which into a t directic a portag the wal this vic

We do the Atta

be about and as th very bou Its gener east. It bouldery make por among th be great. could be a formation rapids in due to the that they degrees, f We manag this river ever it co out a port reloading. channels, required t

surface of the country in this region, no other hills having been seen on our route since leaving Maminiska Lake.

From the lake last described, we would have reached the Attawa-Route to pishkat River most easily by crossing the height-of-land to the north-River. westward and descending the Martin-drinking River. We afterwards learned that the first portage leading to this stream leaves the western hay of the lake, and not the north-western, where we searched for it in vain.

Having no guide, we followed the only route we could find—one which left the Lorth-eastern extremity of the lake by a short portage into a tributary lake, four miles long, running in a north-easterly direction. From the head of this lake we crossed the height-of-land by Height of land. a portage 880 paces long, and came to a lake one mile long, from which the water flowed north-eastward. The variation of the compass in this vicinity, from my observations, would appear to be less than 1° E.

BOULDER RIVER.

We descended the small river which has its source in this lake, to the Attawapishkat River, and found the distance, in a straight line, to be about twenty-five miles. The Indians do not navigate this stream, and as they have no name for it, we called it Boulder River, from the Boulder River. very bouldery character both of its bed and the country on either side. Its general course is pretty straight, and bears a little east of northeast. It consists of a series of short stretches of dead water, with bouldery rapids between them. At most of these, we were obliged to make portages on account of the small quantity of water flowing among the closely crowded boulders, although the descent might not be great. In some cases, however, a clear channel, down which canoes Natural could be run, was formed through the midst of beds of boulders. The among boulders. formation of these curious channels, which I have observed at bouldery rapids in many of the smaller rivers, north of the great lakes, may be due to the action of frazil or anchor ice in buoying up the boulders, so that they might be rolled or partially floated down the rapids by degrees, from year to year, until the existing channels were formed. We managed to float our canoes down some of the numerous rapids of this river by removing boulders. This process was resorted to whenever it could be done in less time than would be consumed in cutting out a portage-trail, unloading the canoes, carrying over everything and reloading. But in addition to clearing a considerable number of such channels, we made upwards of thirty complete portages, which 30 portages. required the trails to be cut through the woods in every instapte. All

SELL.

AT-TA-WA-PISH-KAT AND ALBANY RIVERS.

these operations ontailed a great amount of labor, occupying from the 5th to the 18th of August. Soon after crossing the height-of-land, I left most of my party to bring on our larger canoes and supplies, and pushed on in a light canoe to the junction of Boulder River with the Attawapishkat, in order to ascertain whether it was possible to reach the latter at all by this route.

Sturgcon Lake.

20 g

At seven miles before joining the Attawapishkat, Boulder River falls into a lake, three miles long, which the Indians call Sturgeon Lake, from the abundance of this fish to be found in it. While in the act of setting our gill-net, the evening we camped on its shores, a sturgeon, measuring upwards of five feet in length, was caught in it. Below Sturgeon Lake, the river is not so difficult as above; and after having advanced nearly to this lake with a sufficient supply of provisions for the remainder of the season, I sent back Messrs. MacMillan and Murray with two canoemen, as already stated, and continued the exploration with the aid of the remaining four voyageurs.

While the labor of cutting out portages and transporting our supplies was going on, numerous observations for latitude were taken, Country on either side of and I also explored the country for some distance. The surface Boulder River. Boulder River through a considerable part of its course. The surface larly disposed, but running generally in a north-easterly and southwesterly direction, with swampy spaces, covered with a deep hammocky growth of sphagnum moss between them. In some sections, the timber had been burnt off the ridges and dry parts, exposing the naked surface, which was then seen to consist of boulders of all sizes and of a variety of kinds, mixed with some gravel and sand, and presenting a sterile and forbidding appearance. On the dry ground, the timber consisted of black spruee, tamarac,

balsam, aspen and white birch, but on the wet level tracts, it was prin-

cipally black spruce. All the rapids in Boulder River were overhung

by thick groves of good-sized white cedar, and the same tree was met

with in groups in some of the swamps at a distance from the river.

The rough-barked poplar occurs near the stream, but was seldom seen

inland. Common varieties of gneiss were noted in a number of places

in the bed of Boulder River. There was no regularity in the general

Locally, the gneiss ran in various directions, from north-west

Timber.

Rocks.

Upward exploration of Attawapishkat

strike.

to south-west. Having reached the Attawapishkat Rivor, I left my supplies in charge of one man on an island, half a mile long, which I called Nolin's Island in his honor, and taking the other three men, proceeded to explore the upward course of the stream. Its general direction was

BELL.]

found to rapid, wi which, fo the stren No rock and shore indistinct grey felst surfaces a Long Ran Island. A I afterwar portage fr Attawapis which fall portage.

At the r the ascent angular m. of quartz, appearance

The finer a large pro hard, bluisl as good size able constit grey, finely stone or fri: a lighter co generally an the west and sandstones, peculiar ooli series, may this part of Ascending

passed a doz and at elever direct southpishkat Lake it by a short latter. The referred to, i

GELL.

n the nd, I a, and h the reach

River argeon in the a stur-Below having ous for furray oration

ar suptaken, side of surface irregusonthp humons, the e naked and of a nting a

amarac, as prinverhung vas met o riverom seen of places general rth-west

> plies in Nolin's eeded to ion was

> > 0

ROULDER RIVER.

found to be about W. by N. At three miles we came to a very steep rapid, with a rise of fifty to sixty feet in about a mile and a quarter, which, for convenience, I called the Long Rapid. Notwithstanding Long Rapid. the strength of the current my men poled our canoe all the way up. No rock in situ is seen, but nearly all the boulders which form the bed and shores of Long Rapid are more or less angular, and consist of an indistinctly and coarsely stratified grey syenitic gneiss, consisting of grey felspar, bluish-white quartz and black hornblende. The weathered surfaces are rough and pitted. My barometers showed the head of Long Rapid to be eighty feet above the level of the river at Nolin's Island. A mile further on, a lagoon occurs on either side of the river. I afterwards learned from the Indians of the country that there is a Portage to N. hannel. portage from the lagoon on the north side to another channel of the Attawapishkat, nearly as large as the one we were ascending, and which falls into it only thirteen miles, in a straight line, below this nortage.

At the next rapid, which is only a short distance above the lagoons, the ascent is fifteen feet. Here the river rushes over and among large angular masses of pinkish-grey granite, consisting of an even sixture Granite, of quartz, felspar and mica, with a medium or fine texture. The appearances indicate that this rock exists in place just beneath.

The finer materials of the drift along this section of the river contain composition of a large proportion of soft, yellowish limestone, but there is besides, a hard, bluish limestone, containing chert, which frequently occurs also as good sized boulders. In addition to these, among the more noticeable constituents of the drift of this region, may be mentioned the dark grey, finely quartziferous felsite or greywacké, resembling dark sandstone or friable quartzite in appearance, and holding rounded spots of a lighter color, weathering into pits of the same form, which is so generally and abundantly diffused in the drift all over the country, to the west and south-west of James' Bay. Hard reddish and brownish sandstones, impure jaspery iron ores and red jaspers, having the peculiar oolitic structure of those of the Manitounuck and Animikie series, may also be mentioned among the constituents of the drift along this part of the river.

Ascending the Attawapishkat from the last-mentioned rapid, we passed a dozen other rapids, alternating with small lake-like expanses, and at eleven miles, in a straight line from Nolin's Island, entered a direct south-westward continuation of the southwest arm of Attawa-Attawapishkat pishkat Lake, but three or four feet below its level and separated from Lake. it by a short rapid, flowing out of the middle of the south side of the latter. The northern channel of the Attawapishkat River, above referred to, is said to discharge from the eastern extremity of this lake,

AT-TA-WA-PISH-KAT AND ALBANY RIVERS,

but this portion was not completely explored. Attawapishkat Lake is, however, apparently about nine miles long. Its inlet is near the west end.

LAKE LANSDOWNE. Still following up the river, for three miles from the inlet of the last

Lake Lansdowne. 22 G

Features.

Timber.

Routes to Weenisk River.

mentioned lake, in which the rise amounts to only a few feet, we entered the largest sheet of water on the Attawapishkat, but strangely enough the Indians had no definite name for it. I, therefore, proposed to call it Lake Lansdowne, in honor of the Governor-General of the Dominion. As explained in my summary report, it was found to have a length of about thirteen miles, from south-east to north-west, and an extreme breadth of about ten miles. Lake Lansdowne is diversified by many beautiful islands, two of which measure about four miles each in length. The bays and points have all a north-east and south-west direction. A large, rounded, but not high hill, covered with second growth deciduous timber was seen in the western part of the lake. near the inlet or mouth of the upward continuation of the Attawapishkat River. The points and islands in the northern part of the lake are higher than elsewhere and have steep, wooded slopes, but they appear to be all composed of drift, and no rock in situ was seen anywhere around the lake. Long narrow morames or rows of bonkders extend south-westward off the extremities of some of the points and islands along the north-east side. Except where forest fires have run, large spruce and tamarac trees, and some cedars were observed on the islands and on the mainland near the lake, and also along the river between it and Nolin's Island. The mouth of the upper division of the Attawapishkat River, which the Indians described as a wide tranquil stream, is in the south-western bay of the lake. The Martin-drinking River, by which we should have travelled from the second highest of the Eabamet chain of lakes, enters a bay on the south side between the inlet and outlet. On the opposite side of the lake, a brook is reported by the local Indians to enter the first bay northward of the onflet; and by way of this stream, there is said to be a canoe-route to a lake on the Weenisk River, described as being as large as Lake Lansdowne, and called Wa-pi-quai-o Lake. Another canoe-route to the same lake was stated to begin in one of the northern bays of Lake Lansdowne, and a third route, which, however, strikes the Weenisk River above the lake referred to, was described as beginning in a bay a short distance southwest of the one last mentioned. Wa-pi-quai-o Lake would appear to correspond with "Weenisk" Lake of Arrowsmith's map, as the Indians stated that it receives a large stream from the west and discharges the Weenisk River to the north.

BELL.]

A tri. is forme of the m ern chan water, o grains. spicnous

Below pishkat four mile miles in most sou the Alba ing port, way, and the positi The dista as level a by five st

Albany. At the been follo

two branc directions S.S.W. TH tion is abo For this

is about of character, banks are brink to th thirty feet, as indeed where the of sprace, of the rive being open sprace tree

Three n hornblendie bedded and strongly ba At a stron

Lake ir the

BELL.

he last et, we angely oposed of the to have and an ersitied es each th-west second ie lake, wapishhe lake out they en anyboulders inte and ave run, d on the he river on of the tranquil Irinking est of the veen the rer orted let; and e on the vne, and ake was ie, and a the lake o southpear to . Indians scharges

LAKE LANSDOWNE.

A triangular island, measuring about a mile and v half on each side, is formed at the outlet of Lake Lansdowne by a small channel north of the main discharge, by which we entered. In the bed of the southern channel, at a mile below the outlet, there is an exposure, at low water, of a grey, friable, "pepper and salt" gneiss, with a few reddish aneise. grains. The strike is S. 75° W., but the stratification is not conspicuous.

Below Nolin's Island, at the junction of Boulder River, the Attawa- From Nolin's pishkat flows enstward and is interrupted by three rapids in the first downward. four miles. Its course then forms a semi-circle to the southward, four miles in diameter, and has marshy lagoons on either side. From the most south-easterly of these, a trail leads directly to Martin's Falls on the Albany. An intelligent Indian, who had just come from that trad-Trail to Martin's Falle. ing port, informed mo that the trail keeps the same bearing all the way, and on plotting it upon the map of my surveys of the two rivers, the position of the post is found to be directly in the line of this trail. The distance is about sixty miles, and the Indians report the country as level and covered with sphagnum. The trail is said to be crossed by five streams flowing into the Attawapishkat and only one into the Albany.

At the termination of the above semi-circle, the channel we have Channels join. been following joins the north branch from Attawapishkat Lake, the two branches here flowing towards each other from exactly opposite directions and meeting in the same line which bears about N.N.E. and S.S.W. The distance from the southern outlet of the lake to this junction is about twenty miles in a straight line.

For thirty miles below this junction, the general course of the river is about east, and in this distance, it maintains a pretty uniform character, being alternately swift and rapid with long bends. The Character of banks, banks are of boulder-clay, ice-swept and sloping gently down from the brink to the summer level of the water, the whole height being about thirty feet. The surface of the country on both sides is low and level, as indeed it has been all the way from Lake Lansdowne. Except where the timber has been destroyed by fire, there is a good growth Timber. of spruce, tamarac, balsam, poplars and white birch along the banks of the river, but it does not extend far back, the country generally being open sphagnum swamps with small scattered tamarae and black spruce trees,

Three miles below the junction of the two channels, dark grey uneiss. hornblendic gneiss is exposed on the south side. It is distinctly bedded and strikes N. 50° W. < 90°. Half a mile further down, grey, strongly banded or ribboned gueiss strikes with regularity, N. 60° W. At a strong rapid, thirteen miles below the junction, a considerable

23 g

AT-TA-WA-PISH GAT AND ALBANY RIVERS.

area of fine grained light reddish-grey contorted gneiss is exposed, the general strike of which is east and west. At nineteen miles below the junction, the river makes an "elbow" to the south-west and receives, at the angle, a large brook from that direction. On the south side, just below this brook, coarse grey gneiss is met with. striking from S. 40° to S. 60° W., but mostly in the latter direction. and dipping to the south-eastward at an angle of 40°. Two and a-half miles further down, similar gneiss has an average strike of S. 50° W., with a dip to the south-eastward. Knobs and hummoeks of this rock continue in the channel and on the right bank for more than a mile farther. In the last eight miles of the above thirty miles stretch. the river divides itself among numerous alluvial islands, one group of which (ten or twelve in number), is about two miles in breadth. Another Indian trail to Martin's Falls leaves the river at the termination of this stretch. The distance is about fifty miles and the country traversed is described as a sphagnum swamp similar to that crossed by the trail to the same post which has been mentioned as leaving the Attawapishkat higher up. The old timber is still standing along the banks in some parts of the above section of the river, but as a rule. the forest consists of a second growth of poplars, white birch, spruce, tamarae and a little balsam. Here, as elsewhere, along this river, much of the timber has been killed by fires within the last few years and only bushes and young trees have yet replaced it. Small black ash trees have been noticed here and there, all the way from Lake Lansdowne to beyond the termination of the present stretch, and white cedars have been of frequent occurrence, except where the ground is unfavourable for their growth.

Course of river chauges.

Mattawa.

Last exposure of Archiean becomes swift and rapid, as it was above these islands, and the banks resume their ice-swept bouldery and clayoy character. At eight miles below Mattawa we passed the last exposure of Archæan rock on the river. At low water it forms a conspicuous island in the middle of the stream und consists of a strongly banded mottled grey gneissoid rock, but is composed of light-coloured felspar and black hornblende. The strike is straight and regular, N. 5° E. and the dip is eastward at an angle of 45°. It is cut by a dyke of the

burying-place for their dead. From Mattawa, the stream again

At the termination of this thirty miles-stretch, the general course

of the Attawapishkat changes to N.N.E., for about sixty miles, or to latitude 53° 0' 0", where a brook falls in from the left or west side. In the first nine miles of this distance, the river divides into two main channels, with several smaller ones, all flowing sluggishly through a level country between low alluvial banks. The place where they come together again is called Mattawa by the Indians and is a favourite

Alluvial islands.

Trail to Martin's Falls

Timber.

24 G

d, the below t and n the with, ection, a-half 0° W., is rock a mile tretch, roup of readth. terminountry crossed ing the ong the s a rule, spruce, is river, v years II black m Lake ich, and nere the

l course es, or to est side. wo main hrough a ey come favourite m again he banks

osure of aspicuous - banded ed felspar N. 5° E. ke of the



DEVONIAN LIMESTONES IN BANKS OF ATTAWAPISHKAT RIVER,

ABOUT 200 MILES FROM ITS OUTLET.-NATIVES IN FOREGROUND.

·8611.]

same com running in towards w side. Sev locality, w Shebandov Three m

bouldery or appear to these earth which it resmooth sw occurrence twenty to clay with s At the fo

further on, tioned islan bank for th partly of c larger prop iron-stained large fucoid this locality the banks c often form c a mile or tw as a rule, th horizontal, e were observe

In the abc receives no t or three sma been already of branches f falls in at abc ance of the h river, from ti 41' 11". A p no name for after the Gov tion is from opposite the BELL.]

same composition, ten feet wide, bearing due north, with smaller dykes running in other directions. A dislocation was noted running S. 60° W., towards which the stratification bends in approaching it from either side. Several boulders of a reddish grey syenite were observed at this locality, which exactly resemble the syenite in the Huronian rocks of Shebandowan Lake.

Three miles below this rocky island, the river cuts through ridges of Ridges 200 feet bouldery clay, capped with gravel, about 200 feet high, which here ^{high.} appear to run about north and south. From where the river enters these earthy ridges, its course is eastward for about four miles, after which it resumes the general north-north-east trend and flows with a smooth swift current, unbroken by rapids, such as are of frequent occurrence in the upper reaches, for twelve miles, between banks from twenty to forty feet high, composed of sandy and pebbly yellowish clay with some boulders.

At the foot of an eastern "jog" in the river, about eleven miles further on, or sixteen miles in a straight line from the above mentioned island of gneissoid rock, unaltered limestone is seen in the right bank for the first time *in situ*. The strata are horizontal and consist First horizontal partly of compact yellowish drab, rather thin beds, together with a larger proportion of porous and rusty looking layers, associated with iron-stamed yellowish marl. The orly fossils observed consist of large fueoids which cover the surfaces of some of the beds. Below this locality, yellowish limestones are exposed almost continuously in the banks or bed of the river for the next thirty-four miles. They often form cliffs from fifteen to thirty feet high, which are sometimes Limestone a mile or two long. Thick layers were observed in a few places, but, ^{cliffs.} as a rule, the beds are thin. The strata appear to the eye to be quite horizontal, except in two localities where very local gentle undulations were observed. The river in this section is wide, shallow and swift.

In the above N.N.E. stretch of about sixty miles, the Attawapishkat receives no tributaries from the west that we could detect, except two or three small brooks, and the larger one at its termination, which has been already referred to. But it is joined by a considerable number of branches from the east in the same interval, the largest of which falls in at about forty miles down or eight miles below the first appearance of the horizontal limestone. The latitude of the mouth of this river, from the mean of two very closely agreeing observations is 52° 41'11". A party of Indians of the country whom we met here had no name for this stream, and I propose to call it Streatfield River, streatfield after the Governor General's secretary. The accompanying illustrativer. tion is from a photograph looking down-stream, which was taken opposite the mouth of this branch. It is a good representation of the

AT-TA-WA-PISH-KAT AND ALBANY RIVERS.

character of the Atttawapiskat where it flows over the horizontal. limestones.

Timber.

26 G

Along the upper part of this stretch (of sixty miles) the timber is. mostly green, and some of it is of fair size, but throughout the greater part of the distance the woods have been burnt at different periods. many years ago, and, whether original forest or second growth, the trees are generally of small size. In some parts, spruce and tamarae are mixed with the poplars and white birch, but in others the coniferous and deciduous trees occupy separate areas. The sections of old timber and second-growth alternate at intervals of varying length with others more or less recently burnt and not yet reforested. The white cedar is scarce, but an occasional tree is found in favorable Last black ash. situations much further down the river. The last black ash observed on the Attawapishkat was passed in this section. An Indian from the Wai-nusk River, who was ascending this stretch, and who had never before been so far south, informed us that he had here seen the cedar for the first time in his life. He had not yet noticed the black. ash, and had never even heard the Indian name of the tree.

The next stretch of the river from the junction of the above mentioned brook, in latitude 53° 0' 0", bears E.N.E., and is about thirty miles long, terminating where the stream is joined by a very large branch from the west, called the Muckitat-michigan or Black Fence River, which, as far as could be seen, has the same general course as the united waters for some distance below. The horizontal limestone is exposed on both sides nearly all along the upper six miles of the stretch under description, but in the remainder of it the banks and bed of the river consist of drift, which is largely made up of the limestone debris. The country on both sides is level throughout this portion of the river. A large brook falls in from the south at six miles above the termination of this section.

The timber along both banks in the upper twelve miles of this reach consists of old green spruce of fair size, but in the remaining eighteen miles the green and recently burnt timber alternate in short sections. In some parts the fire was actually burning as we passed by.

The general course of the Attawapishkat, from the junction of the Black Fence River to its mouth, is about S. 70° E., and the distance in a straight line about 135 miles. The river has now become much larger, and it flows for many miles with a swift current between rather low banks of drift, the country on both sides being level. This latter character continues all the way to the sea. From this large branch to the mouth, the Attawapishkat is characterized by great numbers of islands. In the upper half of this long reach, only half-adozen tributaries were observed, and scarcely any at all in the lower

Black Fence River

llorizontal limestone

Timber

Stretch of 135 miles.

Many islands.

BELL.

half, w country ing the

Ninet **Big** Lak the uppe the lowe time. Cardium give this zontal be above thi island, w From the four miles four islan and the de cliffs, abou stone. Th this river. which are

For the upwards of about a mi which we c Mr. Whitea Favosites two inches Strophom Euompha of the shell Straparol shell.

Fragmen Orthocera Mr. Whit Througho and smooth limestone i distance, ho miles, or to east) the ri almost innu

LAKE LANSDOWNE.

half, which may be due to the even nature of the surface of the country and its general and uniform slope to the eastward, thus causing the drainage to pass off in parallel lines direct to James' Bay.

Nineteen miles below the Black Fence River, the Missi sagnigan, Or Big Lake River, Big Lake River, a good-sized stream, falls in from the south, opposite the upper part of an island three miles long. In the sandy banks, about the lower end of this island, marine shells were observed for the first Marine shells. The species collected are Saxicava rugosa, Tellina Grænlandica, time. Cardium Islandicum and Mya truncata. The barometric readings would give this locality an elevation of about 500 feet above the sea. Horizontal beds of limestone occur in the bottom of the river, five miles above this point, and again at three miles below it, at the head of an island, which is over six miles long, and may be called Big Island. From the foot of Big Island, the river forms a semi-eircle to the south, four miles in diameter, and then it divides into channels, which form four islands, with a total length of six miles. The water is shallow and the descent rapid in these channels, each of which is flanked by Limestone cliffs, about twenty feet high, of yellowish, erumbling, earthy limestone. This rock, and indeed all the limestones met with so far on this river, resemble those of the Churchill and the Kenogami Rivers, which are of Silurian age. Silurian age.

For the next twenty-three miles, the river flows southeast, and has upwards of twenty islands in this part of its course. On one of these, about a mile in length, occurring about the middle of this stretch, and which we called Rainy Island, the following fossils, as determined by Mr. Whiteaves, were collected in thinly-bedded limestone:

Favosites.-Species undeterminable. One fragment. Corallites abont Kany Island fossils. two inches in diameter; tabulæ complete.

Strophomena .- Species undeterminable. One valve.

Euomphalus (or Pleurotomaria), nov. sp. Four casts of the interior of the shell.

Straparollus, allied to S. Nevadensis. One cast of the interior of the shell.

Fragments of two other species of gasteropoda.

Orthoceras, nov. sp. Four or five specimens of the siphuncle only.

Devonian age.

Mr. Whiteaves considers these fossils to be of Devonian age. Throughout the above twenty-three miles, the river is generally wide and smooth, with low banks, composed of drift, while flat-bedded limestone is occasionally seen in the bottom. At the end of this distance, however, a sudden change takes place, and for thirty-three miles, or to the head of Lowasky Island (the general course being east) the river flows with a rapid current, between cliffs, and among Limestone almost innumerable islands of yellowish limestones, all having an islands.

BELL.]

ber isreater eriods h, the marae e coniof old length . The vorable bserved n from ho had een the e black.

contal

ve ment thirty ry large k Fence ourse as mestone es of the inks and p of the nout this h at six

of this maining in short assed by. n of the distance me much between el. This his largeby great ly half-ahe lower

Structure of limestone.

Many islets.

average height of about forty feet. These limestones have a singular structure. They consist of great, spongey and cavernous masses, often occupying the full height of the cliffs, which may be described as gigantic concretions, alternating with thinly-bedded portions, the lamination of which appears bent at all angles, to accommodate itself to the spaces between the concretionary portions. Close to the latter. the lamination often follows the contours of their outlines, but further away it dips at more moderate angles. The islets, which are thickly scattered among the larger islands in this part of the river. often appear to consist of single masses of this kind. Their surfaces, generally present a massive and very uneven, or rugged, appearance, but they sometimes show numerous patches of more or less concentric lines, marking a subordinate or internal, indistinct concretionary arrangement, or the edges of the thin beds, which have remained in basin-like forms, in the depressions on their exteriors. Both the massive and laminated varieties have a yellow or yellowish-grey eclor on fresh fracture, but the old surfaces have weathered to a blue or ashgrey. The accompanying sketches represent the appearances of the cliffs and islets in this part of the river,

The porous or cavernous masses are largely made up of fossils, although the number of species does not appear to be great, while the thinly-bedded inter-spaces contain but few. Mr. Whiteaves has determined the following from the specimens brought home, and he considers them to indicate the Devonian system :--

Favosites, species undeterminable. One fragment. Corallites polygonal; their maximum diameter five mm.; tabulæ complete, arched and crowded.

Meristella (Whitefieldia), nov. sp. allied to Whitefieldia tumida, Dalman (sp.) and W. nasuta, Conrad.

Strophodonta, species uncertain, but allied to S. concava or S. ampla-Long cylindrical corals, like Amplexus or Zaphrentis, and a large trilobite, apparently allied to Bronteus, but resembling Proctus in the broad outer margin of the pygidium, were also observed, but owing to the friable nature of the rock, specimens for identification could not be obtained. The numerous caverns, often of funtastic shape, but soldom of very large size, in the cliffs and islets of this part of the river, give the scenery a very singular and picturesque character. The Indians from the Equan River (the next large stream north of the Attawapishkat) report similar light-coloured, cavernous rocks, along the lower portion of its course.


At forty-four miles before coming to its mouth, the Attawapishkat divides into two channels. We followed the southern or smaller of Lowasky River, them, which is called Lowasky River on Arrowsmith's map, and the


Devonian fossils.

Caverns.

Equan River.

28 g





LAKE LANSDOWNE.

29 0

island between it and the northern or larger channel, which has the above length (44 miles) may be called Lowasky Island. The limestones above described extend for a few miles down the southern branch, and there may be small channels in this neighborhood between the two branches, but in the rest of its course the Lowasky River presented little requiring description. The banks, which are generally low, consist of bouldery clay, with stratified gravel or loam occasionally at the top. Numerous shallow rapids occur. The tide extends to the Tide. foot of three such rapids, close together, about eleven miles from the mouth. A channel, which appeared to be a feeder, but which may be a discharge, occurs at four miles from James' Bay. In the marshes Marsheson either side of the mouth of the river, we observed great numbers of geese and ducks as we passed out to sea, on the 7th of September.

Throughout the long stretch from Black Fence River to the sea, the country on both sides maintains the same level and swampy char-Level and acter which has been described as prevailing higher up. The timber on the borders of the river, where still green, is smaller along this Timber. section than along the upper parts. Some portions, consisting principally of spruce and tamarac, appear to belong to the original forest, but much of it is no doubt second-growth, and these two species are then usually mixed with poplars and some small white birch. The growing timber, whether original or second-growth, is not often continuous for any great distance, being interrupted nearly the whole way by frequent sections of burnt ground.

From the barometric readings obtained on Lake Lansdowne, this Level of Lake sheet of water would appear to be about 960 feet above the sea, which Lansdowne. shows that the general fall in the surface of the country between it and James' Bay must be very gradual indeed. It is a remarkable fact that we did not require to make a single portage in the whole distance from this lake to the sea, and I could hear of no portages in No portages. the continuation of the river above the lake. The Indians describe the latter as a wide and tranquil stream, expanding into several lakes long its course.

Sturgeon are abundant in the lakes of the Attawapishkat, and they Fishes. ppeur to constitute the principal food of the few Indians who inhabit he country. Whitefish are also caught both in the lakes and along he river itself. Pike and suckers are abundant in all the waters. he Canada goose breeds in considerable numbers in the open swamps Birds. chind the wooded borders of the lower section of the river, and the oung birds, ready to fly, were congregating in flocks, all along the wer stretch, in the end of August and the beginning of September. he dusky and other species of ducks were also numerous, and the pillow-legged plover was very abundant. We saw a few cariboo and veral black bears while descending the lower part of the river.

BELL.

Indians.

30 g

The Indians of the Attawapishkat and Weenisk districts appear to have diminished greatly in numbers since the last sixty or seventy years. At that time several trading posts were maintained in this territory, where none now exist. We met with only a few families. but a good many Indian graves were noticed along the banks of the river. Those living far up the stream never go to the sea. One old man with whom we talked had never been at any trading post. Few of them had ever seen a white man before. One young man whom we fell in with on Attawapishkat Lake accompanied us up to Lake Lansdowne, and after a few days' acquaintance, I had no difficulty in engaging him to go with us to James' Bay, and thence up the Albany. from which he was to cross by one of the Martin's Falls trails to his own river again.

After leaving the southern mouth of the Attawapishkat, we reached

the Kapushkow River in our canoes in three hours and a half, the

Kapushkow River.

Fort Albany.

Low shore.

Bouldery reefs.

Akimiski Island.

distance being only about ten miles. Starting from this river early next morning (8th September), we ran the whole distance to Fort Albany the same day, by sailing and paddling, arriving there late in the evening. The shore of James' Bay between the two rivers is extremely low. The beach along high-water mark is sandy and marshy, but when the tide is out, reefs of boulders and stones, which look interminable, stretch out to sea as fur as the eye can reach. The tide had fallen some time before we approached the Albany River. and in order to get past these reefs in our cances we were obliged to go so far out to sea that the tops of the trees on the nearest part of the shore were barely visible at a few points. Even at high water, it

requires an experienced pilot to take a sail-boat over these extensive bouldery reefs. We were told that the water is so shallow that m large vessel could pass between the west shore of James' Bay and "Agoomska" Island. This large island lies nearer to the west show of the bay than is represented on the maps, and it is called by the Indians of the region Agimiski or Akimiski.

ALBANY RIVER.

Mouth of Albany River.

Where the Albany River flows into James' Bay, the coast is as low as possible, the water in front very shallow, and the country inland level and swampy. As the water of the bay is receding rapidly (in) geological sense), it becomes difficult to draw the line between the set and what may be considered land. Fort Albany, one of the oldestand largest trading posts of the Hudson's Bay Company, is built on the south side of an island of the same name, six miles long and two and Albany Island. a-half wide, lying just inside the present mouth of the river. The channels on either side are of about equal size. Below it are two island

MELL.]

of sand an Island is t and the ad distances i the Fort it line of the only about

As stated meter and from Abaze the Kenoga Long Lake been made Lake St. Jo river, exten to complete the time and on our retur and having a in numerous correct.

In size, th water it might to Martin's 250 miles, f course, from and the dista miles above and full of is above distan channels spr the Lower at Falls, occur group, is six leaves the m: falling into i For nearly in a single cl Forks, a cons Fishing Cree and Chee-pye Some river Forks, from

of sand and mud, covered with grass, sedges and bushes, but Albany Island is the first one which is timbered. As the mouth of the river and the adjacent shores are so difficult to define, all measurements of distances in the following description of the river will be taken from the Fort itself, which is situated about soven miles in, from the general line of the present mean high tide mark. Tide-water extends for Tide-water. only about three miles above the Fort.

31 G

As stated in a previous part of this report, in 1871 I made a micro-Micrometer meter and compass survey, with numerous latitudes, of the Albany survey. from Abazotikitchewan Lake downwards to The Forks, or junction of the Kenogami or Long Lake River, and thence up this river and via Long Lake and Pic River to Lake Superior. A track-survey having been made the present season of the upper part of the Albany, from Lake St. Joseph to Abazotikitchewan Lake, the lower section of the river, extending from the mouth to The Forks, was all that remained to complete the survey of the whole stream. It was only possible with the time and means at my disposal to make a track-survey of this part, Track-survey. on our return journey last autumn, but this was done with great caro, and having ascertained the latitude and the variation of the compass in numerous places, I think the resulting map will prove very nearly correct.

In size, the Albany is comparable with the Ottawa, and at high size of Albany water it might be navigated by powerful river steamers from the mouth to Martin's Falls, where the first portage occurs, a distance of about 250 miles, following the general trend of the river. Its upward course, from Fort Albany to The Forks, bears about S. 45° W. (true) and the distance, in a straight line, is about 131 miles. For sixteen miles above the Fort, the river is wide, between the main shores, and full of islands of various sizes, and although the descent in the Islands near above distance is rapid, this portion may be called its delta. The mouthchannels spread widely over the flat-lying Devonian limestones, and the Lower and Upper Big "Falls," the strongest rapids below Martin's Falls, occur in this part. Big Island, which is the largest of this group, is six miles long. At thirteen miles from the Fort, a channel leaves the main river on the north side, and flows directly to the sea, falling into it several miles northward of Albany Island.

For nearly twenty miles above the head of the delta, the river flows in a single channel free from islands, but from thence upward to The Porks, a considerable number are met with. The largest of them are Fishing Creck (five miles long), Black Bear (seven miles), Norran's and Chee-pye Islands.

Some rivers and numerous brooks fall into the Albany below The Branches. Forks, from the swampy country on either side. The larger tributaries

MELL.]

appear to or seventy ed in this or families, hks of the One old post. Few nan whom p to Lake ifficulty in he Albany, rails to his

wo reached a half, the river early nce to Fort here late in vo rivers is sandy and tones, which reach. The bany River, o obliged to arest part of igh water, it se oxtensive llow that no nes' Bay and e west shore alled by the

oast is as low puntry inland rapidly (in twoen the set the oldestand s built on the g and two and he river. The are two islands

are Lower Fishing Creek from the south, almost opposite Fort Albany, Upper Fishing Creek, from the uorth, at about one-third the distance to The Forks, and two other large brooks from the same side a few miles below it; Chemahogan River, from the south, at two-thirds of this distance, and the Chee-pye River, eight miles farther down. The latter is the largest branch below the Kenogami. The Henley River falls in from the north, ten miles below The Forks. Henley House, a former Hudson's Bay Company's post, was built on a gravelly island, which is now being swept away, at the north of this stream. Several lakes, abounding in fish, are said to occur on the course of this river.

PART

138ć.

RETARL,

IVONNE

From The Forks all the way down to the delta, the Albany flows in long sweeping curves, with a pretty uniform current, broken by occasional rapids. The elevation of The Forks, from barometric observations, is about 300 feet over the sea, which would give an average fall of about two feet in the mile, following the course of the stream. In two of the stretches, known as the "Long Openings," the river is so straight that, sitting in a canoe and looking from one end of them, the sky and water appear to meet on the horizon.

The country on either side is quite flat, and behind the strips of forest, which extend to a varying breadth from the banks of the river, it is covered with sphagnum, with only stunted tamaraces and black spraces at wide intervals. In some parts, it is so open as to be called "plains," and on these the eariboo are found occasionally in considerable numbers, especially during the winter.

Bluffs of stoney elay, fifty feet or more in height occur along some sections, but, as a rule, the banks are lower. Both sides are completely icc-swept throughout the entire length of this stretch. There is often a cut-bank a few feet high at the top, but from the foot of this, the wide shore slopes gradually down to the low-water level. The upper portion of this slope, comprising the greater part of its breadth, is paved with boulders and worn stones, all crowded closely together and forced down to an even surface by the repeated moving pressure of the river ice as it is carried rapidly along during the spring freshets. The rise and fall of the river between high and low-water marks would appear to average nearly thirty feet, but where temporaray icejams have occurred, it sometimes exceeds this. The Indians say that it rarely overflows any of the country beyond the banks.

Thin horizontal beds of light yellowish-grey limestone, of Devenian age, begin at the first rapid, about three miles from Fort Albany and are exposed almost continuously in the bed of the river for several miles above. The descent in the stream is so rapid that the thickness of the level strata over which it falls, must amount to, at least, twenty

Rate of fal!.

Henley River.

Flat country.

Plains.

Character of banks.

Devonian limestones. 32 g

Albany, distance de a few wo-thirds s farther mi. The he Forks. built on a rth of this ur on the

ANNUAL REPORT, 1886. PART D.

y flows in proken by oarometrie d give an arse of the nings," the om one end


e strips of of the river. and black to be called in consider-

along some e completely nere is often of this, the The upper breadth, is ogether and ossure of the eshets. The narks would aray ice-jams say that it

of Devenian t Albany and r for several the thickness least, twenty



ALBANY RIVER, FIVE MILES BELOW THE FORKS: SHOWING ICE-SWEPT SHORES: " PAVEMENTS."



or thirty feet in this part of the river. Flat beds of similar limestone were seen here and there, sometimes covering considerable areas in the bed of the river, but rarely in the banks, to within about fifteen . miles below The Forks. From this circumstance and owing to the level and undisturbed nature of the country, as well as from the abundance of angular fragments of Devonian limestone in the drift all along, there is no doubt that the Albany flows over flat-lying strata of this system, from the point above named to its month. The following is Mr. Whiteaves' list of the fossils collected in the above section of the Albany :

Syringopora Hisingeri, Billings. One small fragment.

List of fossils.

Heliorhyllum Canadense, Billings. One small but nearly perfect specimen and two fragments.

Favosites hemispherica, Yandell and Shumard. One fragment. Corallites one mm. in diameter: tabulæ complete.

Favosites, species indeterminable. Fragments. Epitheca thick and strongly developed : corallites two mm. broad : tabulæ complete.

Dictyonema, species indeterminable. One specimen.

Ptilodictya Gilberti, Meek, var. One specimen which resembles Meek's species in its microscopical characters, but in which the frond is apparently undivided.

Strophomena rhomboidalis, Wilckens. One well-preserved and nearly perfect specimen of each valve.

Strophodonta demissa, Conrad. Four ventral valves.

S. Patersoni? Hall. One fragment.

S. concava ? Hall. An exfoliated cast of a ventral valve.

Orthis, species indeterminable. One specimen.

Spirifera, two or three species. Fragments only.

Meristella, nov. sp., allied to M. unisulcata, Conrad.

Atrypa reticularis, L. Two specimens.

Centronella glans-fagea, Hall. One perfect specimen.

Conscardium trigonale, Conrad. Two specimens.

Proetus crassimarginatus, Hall. Ono pygidium.

Mr. Whiteaves remarks that the above fossils "are clearly of Devonian and probably of Lower Devonian age."

Beginning at about fifteen miles below The Forks and extending Supposed thence for some miles up-stream, yellowish limestones, some of the Silurian. beds being of a very spongy or finely vesicular character, are exposed at a few places along the north-west shore of the river. These limestones may belong to the Upper Silurian System, like those higher up the Albany and also on the Kenogami. (See Geol. Survey Report for 1871.)

3

Post Pliocene

Timber.

34 g

Marine shells of Post Pliocene age, washed from the river banks. were observed in many places all the way from the sea to The Forks. They were abundant in a modified grey clay in the north-west bank. from Cap Island, thirty miles below The Forks, for a number of miles upward. The following species were collected in this section : Tellina Granlandica, T. proxima, Saxicava rugosa (valves closed), Cardium Grænlandicum, Mya truncata (with the epidermis), Astarte Laurentiana.

Forest fires have destroyed much of the timber along the banks of the part of the Albany now under description. Old spruces and tamaracs of good size are still green in some sections, but second. growth timber, much of it well grown up, prevails for the greater part of its length. A good deal of both kinds have been only recently burnt. In addition to the spruce and tamarac, balsam, aspen, roughbarked poplar and white birch occur all along. Banksian pine and Cedar, elm and ground maple were observed in the upper part. White cedar was first seen about twenty miles below The Forks. Grey elm and black ash were noted on the Kenogami just after we left the Albany or some distance further north than they were observed when surveying this river in 1871. Groves of both these kinds of trees are found on

the alluvial flats at the mouths of all the branches of the Kenogami-

Cedar of good size is common all along the banks of this stream. It

may be remarked that the occurrence, or otherwise, of certain trees

along a river like the Albany may be due to the nature of the ground

K cnogami River and Long Lake .

as much as to latitude.

Black River.

The Kenogami River and Long Lake were surveyed and reported upon in 1870 and 1871, and nothing requiring special description in this place was observed on our homeward journey, with the exception of some facts as to the drift, which will be mentioned further on. The rocks along the Black River, by which we travelled from Long Lake to the Canadian Pacific Railway line, as stated in my summar report, were found to consist of crystalline schists and diorite, granite, syenite and gneiss, but further exploration will be required in this region before anything definite can be said as to their distribution.

Courses of glacial strim.

LIST. SHOWING THE COURSES OF THE GLACIAL STRLE IN THIRTY-FIVE LOCALITIES IN THE REGION EXPLORED IN 1886.

The glacial striæ were carefully looked for wherever the solid rock was exposed, and their course was recorded in all cases where it could be distinctly seen. Exceptional instances, such as those on nearly vertical walls of rock, or on very uneven surfaces, are omitted from the following list. The bearings refer to the magnetic meridian, but the differences between them and the true bearings are not great. the line of no variation passes through the central part of the region which they cover.

BELL. 7

- 1. Minnie 2.
- 3. Abram
- 4. Islands
- 5. Island
- 6. Point in 7. Point o
- Co.'s 8. Rapid a
- 9. Root Ri
- 10. Root Ri
- 11. N. side o 12. Western
- 13. Island ir
- 14. Islet in 1
- 15. Islet in I 16. Fall Fish
- 17. Extremit
- 18. Northern miles F
- 19. First Kag
- 20. Albany R
- 2l. Narrows a 22. Middle of
- 23. Outlet of 1
- 24. North shor
- 25. Inlet of St 26. Attawapish
 - from lak
- 27. Attawapish

28.

29.

- do. do.
- 30 do.
 - below Ma
- 31. Attawapish
- ern mout 32. Attawapish ern mout
- 33. Attawapishk about 44 34. Attawapishl 40 miles f

(At this locality 35. Kenogami R Pine Lake

.

35 G

	Minnietakie Lake, 8 miles from S. W. extremity S. 45° W.
	do. 3 miles S. of Abram's Chute, at the outlet S. 40° W.
	Abram's Chuto S. 10° W.
	4. Islands in the middle of Abram's Lake (below Chute)
	5. Island in Lonely Lake, 10 miles due east of H. B. Co.'s post S. 60° W.
	6. Point in Lonely Lake, 13 miles eastward of H. B. Co.'s post S. 25° W.
	7. Point on N. shore of Lonely Lake, 16 miles eastward of H. B.
	Co.'s post S. 55° W.
	8. Rapid at mouth of Root River, E. extremity of Lonel, Lake S. 45° W.
	9. Root River, 5 miles in a straight line from its mouth S. 50° W.
	0. Root River, 10 miles in a straight line from its mouth S. 45° W.
	1. N. side of L. St. Joseph, 41 miles from W. extremity S. 30° W.
	2. Western mouth of Cat River, 9 miles from W. extremity S. 45° W.
	13. Island in Lake St. Joseph, 18 miles from W. extremity S. 60° W.
	14. Islet in Lake St. Joseph, 4 miles E. of E. mouth of Cat River S. 15° W.
	15. Islet in Lake St. Joseph, 7 miles E. by S. of mouth of Cat River S. 45° W.
	16. Fall Fishery on N. shore of L. St. J., 44 miles from W. end S. 30° W.
	17. Extremity of N. arm of Lake St. J., 50 miles from W. end S. 30° W.
	18. Northern outlet of Deer Lodgo Lake, on the Albany River, 13
	miles below Lake St. Joseph S. 20° W.
	19. First Kagami Portage, Albany R., 22 miles below Lake St. J S. 40° W.
	20. Albany River, 21 miles below Etow-i-ma-mi Branch
	21. Narrows about middle of Maminiska Lake
	22. Middle of Patawonga Lake S. 75° W.
	23. Outlet of Eabamet Lake S. 80° W.
	24. North shore and also head of Eabamet Lake
	25. Inlet of Sturgeon Lake, Boulder River
. 8	3. Attawapishkat River, 3 miles below junction of the two channels
1	from lake of the same name S. 60° W.
	27. Attawapishkat River, 13 miles below the above junction S. 42° W.
	28. do. 22 miles below the above junction S. 22° W.
	30. do. Last exposure of Archæan rocks, or 8 miles
	below MattawaS. to S. 10° E. 31. Attawapishkat River (on limestone), about 75 miles from south-
	ern mouth of river
	32. Attawapishkat River (on limestone), about 66 miles from south-
	ern mouth of riverS. 8° to 12° W.
	(Old set.) S. 60° to 70° E.
	(New set.)
	33. Attawapishkat River (on limestone), at head of Lowasky Island,
	about 44 miles from southern mouth of river
	34. Attawapishkat River, southern channel or Lowasky River, about
	40 miles from southern mouth of river
	Older, all
	round to
	S. 80° W.,
	newer.
	(At this locality the striæ are newer in proportion as they become more westerly.)
1	35. Kenogami River, 8th Portage (in going up), about 20 miles below
	Pine Lake S. 40° W.

BELL.]

of miles Tellina Cardium rentiana. banks of ices and secondater part recently 1, roughpine and was first ind black Albany or surveying found on Kenogamitream. It rtain trees he ground

banks, Forks. st bank,

d reported cription in exception further on from Long summary te, granite, ired in this bution.

CHIRTY-FIVE

solid rock ere it could on nearly nitted from eridian, but ot great, as the region

General direction. **36** G

From the foregoing list it will be observed that the general direction of the glacial strike is to the south-westward, as it is elsewhere throughout the great Laurentian region between James' Bay, Lake Winnipeg and Lake Superior. In descending from the Laurentian plateau along the Attawapishkat River the course of the striation becomes more and more southerly, but on the horizontal limestones further down the stream it runs in various directions between west and south at the same localities.

Drift deposits.

The drift (principally boulder-clay) which overspreads the palwozac basin westward of James' Bay appears to be a continuous sheet varying probably between thirty and ninety feet as far as can be judged by the sections along the rivers. Over the generally level surface of the Laurentian rocks further west, the thickness is more variable, but it seldom appears to exceed 100 feet, and it becomes thinner and more irregular as we rise higher and get further inland, and in these regions the fundamental rocks protrude themselves more frequently through it. It is of a looser and less clayey nature on the higher grounds than elsewhere, and consists largely of washed gravel and shingle.

Along the Attawapishkat, Albany and Kenogami Rivers, as well as

Remarkable features.

Hæmatite in drift.

on the west coast of James' Bay, the most remarkable feature in the composition of the drift is the abundance of pebbles and boulders of dark grey granular siliceous felsite or greywacké. It constitutes the greater number of the boulders and pebbles of the extensive reefs which have been referred to, between Akimiski Island and the west shore, and is abundant among the boulders of the coast between Rupert's House and Moose Factory. Well-rounded fragments of this rock are also found along the Moose and Missinaibi Rivers, and as far west as Lonely Lake, and southward to Lake Superior. It is characterized by round spots, from the size of a pea to that of a cricket ball or larger, of a lighter colour than the rest of the rock, which weather out into pits d the same form. Microscopic sections show that it is composed prine pally of small angular grains of felspar with others, somewhat rounded, of quartz, the interspaces being filled in with a dark green amorphous mineral. This rock occurs in situ on Long Island, off Cape Jones, a the east main coast, where it strikes south-westward or with the greater length of the island. The same rock, no doubt, continues under the sea for some distance in the direction of its strike. The abundance also of rounded pieces of hard, banded, siliceous hæmatite in the drift of both the Attawapishkat and Albany Rivers is another striking feature which was alluded to in reference to the latter in 1871. (Geol. Survey Report for 1871, page 112.)

Composition of After careful observations as to the nature of the drift along the the drift. rivers mentioned, the following appears to be about the relative abur-

BELL.]

dance of in situ ir described crystallin jaspery h sisting of quartzite chloritic ture like with stree compact clay irons

From a palaozoic tain that between t contours o ferent hor indicate tl Bay, off th undisturbe appear pos this centre which has sive region this part of great part area of the Bay itself. rence of Ca their existe larger bay, examined. Judging

and James' the drift, as in the great country to from the be originally f over the fle On the F

dance of its boulders and pebbles: the unaltered limestones which occur in situ immediately beneath; the dark grey siliceous greywacké above described; compact hard blue limestone; gneiss syenite and granite; ervstalline dark, grey and mottled and porphyritic diorites; slaty and jaspery banded hæmatites, compact siliceous magnetites, sometimes consisting of pure ore and fine-grained quartitie in this alternate layers; quartzites of different shades; hard red sandstones and conglomerates; chloritic and hornblendic schists; dull red jaspers with oolitic strueture like those of the Manitounuek or the Animikie series, or mixed with streaks and smull disseminated spots of the peroxides of iron; compact amygdaloids; breceiated hard blue limestone; drab-coloured elay ironstone.

From our present knowledge of the distribution of the flat-lying Extent of palaeozoic rocks west and south-west of James' Bay, it is pretty cer-rocks. tain that they occupy an area as extensive as the whole region between the Ottawa River and Lakes Ontario, Erie and Hnron. The contours of the outer margins of this basin, as well as those of the different horizons within it, as far as they have yet been determined, indicate that its geological centre or highest point is under James' Bay, off the mouth of the Albany River. 'In such an extensive and undisturbed basin, the occurrence of Carboniferous rocks might appear possible, and if they existed at all it would probably be near this centre. But the total absence of any trace of them in the drift Absence of which has come from that direction, and spreud itself over the exten- Carboniferous rooks. sive region alluded to, leaves very little hope of finding such rocks in this part of the Dominion. The Devonian rocks no doubt underlie a great part of James' Bay, and they probably occupy a still greater area of the extraordinarily level bottom of the main body of Hudson's Bay itself, and here there would be a greater probability of the occurrence of Carboniferous rocks than in James' Bay. Yet no evidence of their existence has so far been afforded by the drift of the shores of the larger bay, or in any part of the surrounding country which has been examined,

Judging from the approximate distribution of the rocks in Hudson's Source of the and James' Bays, and the courses which were probably followed by drift. the drift, as indicated by the glacial striation all around these bays and in the great interior regions to the south-west of them, the drift of the country to the west and south-west of James' Bay would be derived from the bottom and east side of this bay, or it may have partly come originally from the site of Hudson's Bay, and thence been transported over the floor of James' Bay to the country referred to.

On the Kenogami, at six miles by the stream above the mouth of the large southern branch called the Bagutchewan, the river makes a

irection sewhere y, Lake urentian striation mestones een west BELL.]

paleozoic eet varyudged by ace of the ble, but it and more se regions y through unds than 0.

as well as n the comers of dark the greater which have ore, and is House and also found as Lonely d by round larger, of a into pits of osed princiat rounded, amorphous pe Jones, on the greater s under the e abundance e in the drift ier striking ter in 1871.

ft along the elative abun-

Pre-glacial excavations.

Lignite.

Marine shells.

Aeknowledgement.

sudden bend to the north, and about a mile further another similar bend. These unusually sharp curves, which are unlike any others in the course of the stream, appear to be caused by the river traversing pre-glacial excavations in the Silurian stratu, which here consist of dull-red, coarse, somewhat indurated arenaceous marl, with green blotches and layers. These excavations had become filled up with loose materials before the formation of the present river channel. At the lower bend, gravel fifty feet deep is exposed in the south bank. At the upper bend, the excavation of the Silurian marks is plainly Starting from the level of the river, the lower ten feet of the seen. filling of this hollow consists of boulder-clay. Upon this rests a bed. six to eight feet thick, of soft lignite, containing many flattened stems of small trees, which are partially carbonized, but are somewhat elastic when newly excavated and still wet. The lignite bed is overlain by thirty or forty feet of rudely stratified red and grey drift, holding rounded boulders and many pebbles. Marine shells were observed in the drift along the Kenogami almost up to this point. which, according to my barometric readings, would have an elevation of about 500 feet above the sea.

Before concluding this report, I wish to acknowledge our usual indebtedness to the officers of the Hudson's Bay Company for personal courtesies or assistance in promoting the objects of our survey. I would mention the following gentlemen who aided us during the past season:—Messrs. Chief Commissioner Wrigley, Newton Flannigan, Alexander Matheson, John Hourston, R. C. Wilson, William Mackay and Isaac Hunter. Lu

The f the count Lake, w were de tion of of Brool

- 1. Pier
- Argy
 Grap
- 4. Lime
- 5. Pam
- 6. Callin
- 7. Eupr
- 8. Apan
- 9. Helio
- 10. Charren 11. Metro
- 12. Sicya

38 a

APPENDIX I.

LIST OF LEPIDOPTERA COLLECTED IN THE SOUTHERN PART OF KEEWATIN DISTRICT.

BY DR. R. BELL.

The following Lepidoptera were collected in 1883 while exploring the country from Wabigoon Lake to Red Lake, by way of Lonely Lake, which adjoins on the west that explored in 1886. The species were determined by Major H. H. Lyman of Montreal, with the exception of the last two, which were named by the Rev. George D. Hulst of Brooklyn, at Major Lyman's request :--

- 1. Pieris napi, Esper., var. oleracea-æstiva, Harris.
- 2. Argynnis polaris, Boisd.
- 3. Grapta Progne, Cram.
- 4. Limenitis Arthemis, Drury.
- 5. Pamphila metacomet, Harris.
- 6. Callimorpha Lecontei, Boisd.
- 7. Euprepia Americana, Harris.
- 8. Apamea nictitans, Bkh.
- 9. Heliophila pallens, Linn.
- 10. Charodes transversata, Drury.
- 11. Metrocampa margaritata, Linn., var. perlata, Guen.
- 12. Sicya macularia, Harris.

similar thers in versing nsist of h green up with nel. At th bank. plainly st of the sts a bed, ed stems omewhat 1 is overrey drift, olls were nis point, elevation

our usual r personal survey. I g the past Flannigan, m Mackay

