
M1.25 M1.4 M1.8 12.20
M1.25 M1.4 M1.5

IMAGE EVALUATION TEST TARGET (MT-3)



Photographic Sciences Corporation

73 WZST MAIN STREE WEBSTER, N.Y. 14580 (716) 872-4503

STATE OF THE STATE

120 Rs 120

CIHM/ICMH Microfiche Series. CIHM/ICMH Collection de microfiches.



Canadian Institute for Historical Microreproductions / Institut canadian de microreproductions historiques



(C) 1984

## Technical and Bibliographic Notes/Notes techniques et bibliographiques

Th

The po

On beath side of side or

The sh

M di en be rig re m

<u> </u>	12X	16X	20X		24X		28X		32X
						-			
	ocument est film		atio checked below duction indiqué ci- 18X			26X		30X	
	Additional common Commontaires s		3:						
	have been omitte Il se peut que ce lors d'une restau	e text. Wheneved from filming traines pages leading to the control of the control	er possible, these		ensure the Les pages obscurcie etc., ont	ues, etc., le best pos s totaleme es par un f été filmée s meilleure	sible im nt ou pa euillet d' s è nouv	age/ rtialieme 'errata, ui eau de fa	nt ne pelur
	Tight binding ma along interior ma La re liure serrée distortion le long	orgin/ peut causer de	l'ombre ou de la		Seule édi	ion availal ition dispo nolly or pa	nible rtially ob		
	Bound with othe Relié avec d'autr	es documents			Compren	supplemei d du maté	riel supp		re
	Coloured plates a Planches et/ou il					f print var négale de l		ion	
	Coloured ink (i.e Encre de couleur			V	Showthre Transpare				
	Coloured maps/ Cartes géographi	iques en coule:	ur		Pages de Pages dé				
	Cover title missir Le titre de couve			~	Pages dis Pages dé	coloured, colorées, t	stained achetée	or foxed/ s ou piqu	ées
	Covers restored a					stored and staurées et			
	Covers damaged Couverture endo				Pages da Pages en	maged/ dommagé	99		
	Coloured covers/ Couverture de co				Coloured Pages de				
The Institute has attempted to obtain the best original copy available for filming. Features of this copy which may be bibliographically unique, which may alter any of the images in the reproduction, or which may significantly change the usual method of filming, are checked below.			qu'il de c poin une mod	L'institut à microfilme le meilleur exemplaire qu'il lui a été possible de se procurer. Les détails de cet exemplaire qui sont peut-être uniques du point de vue bibliographique, qui peuvent modifie une image reproduite, ou qui peuvent exiger une modification dans la méthode normale de filmage sont indiqués ci-dessous.					

The copy filmed here has been reproduced thanks to the generosity of:

Vancouver Public Library

The images appearing here are the best quality possible considering the condition and legibility of the original copy and in keeping with the filming contract specifications.

Original copies in printed paper covers are filmed beginning with the front cover and ending on a the lest page with a printed or illustrated impression, or the back cover when appropriate. All other original copies are filmed beginning on the first page with a printed or illustrated impression, and ending on the last page with a printed or illustrated impression.

The last recorded frame nn each microfiche shall contain the symbol → (meaning "CONTINUED"), or the symbol ▼ (meaning "END"), whichever applies.

Maps, plates, charts, etc., may be filmed at different reduction ratios. Those too large to be entirely included in one exposure are filmed beginning in the upper left hand corner, left to right and top to bottom, as many frames as required. The following diagrams illustrate the method:

L'exemplaire filmé fut reproduit grâce à la générosité de:

Vancouver Public Library

Les images suivantes ont été reproduites avec le plus grand soin, compte tenu de la condition et de la netteté de l'exemplaire filmé, et en conformité avec les conditions du contrat de filmage.

Les exemplaires originaux dont la couverture en papier est imprimée sont filmés en commençant par le premier plat et en terminant soit par la dernière page qui comporte une empreinte d'impression ou d'illustration, soit par la second plat, selon le cas. Tous les autres exemplaires originaux sont filmés en commençant par la première page qui comporte une empreinte d'impression ou d'illustration et en terminant par la dernière page qui comporte une telle empreinte.

Un des symboles suivants apparaîtra sur la dernière image de chaque microfiche, selon le cas: le symbole → signifie "A SUIVRE", le symbole ▼ signifie "FIN".

Les cartes, planches, tableaux, etc., peuvent être filmés à des taux de réduction différents.

Lorsque le document est trop grand pour être reproduit en un seul cliché, il est filmé à partir de l'angle supérieur gauche, de gauche à droite, et de haut en bas, en prenant le nombre d'images nécessaire. Les diagrammes suivants illustrent la méthode.

1	2	3

1	
2	
3	

1	2	3
4	5	6

ata

ils

ne

age

lifier

elure, à

32X

THE & & CITY OF NELSON

971.14 C81 Pam

au nelson, 73 C.

# The City of Nelson.



VIEW FROM NELSON, LOOKING DOWN KOOTENAY RIVER.

# CITY OF NELSON.

NELSON, the metropolis of the far-famed mineral district of Kootenay, is situated on the shore of the Western Arm (near its southwest extremity) of Kootenay Lake. The geographical position of Nelson is unique, in that it is in the centre of the richest Gold, Silver and Copper bearing region of Kootenay, Trade and commerce have made the most of its natural advantages, so much so that within ten years the city has expanded from a few log huts into the largest and busiest inland city in British Columbia.

The great railway companies have not been slow to recognize this fact, for no fewer than three branches of the Canadian Pacific Pailway Company, viz: the Slocan River, the Columbia & Kootenay, and the Crow's Nest Pass Railways have made Nelson their terminus. Nelson is also the British Columbia terminus for the Nelson and Fort Sheppard Railway (now the property of the Great Northern Railway Company), which line connects the City with the principal railroads of the United States.

Nelson is also the chief port for the extensive Kootenay Lake trade. There are several services of steamers plying daily from the City to various points on the lake.

A level plateau, well above high water mark, extending along the shore of the lake, has been partly monopolized by the business portion of the city. Beyond the plateau, the land undulates, then gradually slopes upwards until the base of the surrounding mountains is reached. On this higher ground is spread the residential portion of the city.

A site more admirably adapted for a commercial and residential city could hardly be found.

### How to Reach Nelson.

At the present moment, the most direct and most comfortable route to Nelson from Eastern or Western Canada, or from New York, is by the Canadian Pacific Railway. At Revelstoke, on the company's main line, a station about midway between the Eastern



LAUNCHING STEAMER MOVIE, AT NELSON, 1898.

slope of the Rockeys and the Pacific Coast, a branch line runs to Arrowhead, a small station at the head of the Arrow Lakes, from which place the journey is continued by means of palatial steamers as far as Robson, a small town at the southern end of the lakes. From Robson, the Columbia & Kootenay Branch of the Canadian Pacific runs to Nelson. The journey from Revelstoke to Nelson occupies less than twelve hours. As soon as the line is in thorough running order, the Crow's Nest Pass branch will be the more direct route from the East, as the time occupied by the journey from Winnipeg to Nelson will be reduced by nearly thirty-six hours.

The traveller from the Southern States can also reach Nelson via Spokane and the Nelson & Fort Sheppard Railway, the journey from Spokane to Nelson occupying eight hours.

Nelson is now connected with the Boundary District by means of the Robson-Penticton Railway. This line places Nelson in direct communication with the principal cities and towns of that part of the Province known as the Boundary Country.

#### Nelson the Commercial Centre of the Kootenays.

The remarkable growth of the City of Nelson is not of the mushroom order like many mining towns; on the contrary there is an aspect of solidity and permanency about the city which at once strikes the observant stranger's glance.

Massive brick blocks, which are every month being added to in number, serve for warehouses and offices for the large commercial firms

There are four banks in Nelson, viz: the Banks of British Columbia and Montreal, the Merchants Bank of Halifax, and the Imperial llank of Canada. No less than twenty-nine large wholesale houses have established warehouses in the city. The excellent facilities for transport by both rail and water to all parts of the Kootenays assist in maintaining a brisk and ever increasing trade for these firms. It is thus that Nelson has gradually become the distributing point for all kinds of merchandise throughout the Kootenays. Other cities in that district are dependent on some neighboring mine or mines for their very existance, but Nelson stands alone as the home of trade and commerce for the mining portion of the Province of British Columbia. The assured value of personal property in Nelson is greater than the combined assessment of the cities of Rossland, Kaslo and Sandon. In 1898 the value of exports (according to the Custom House returns) for the City of Nelson, amounted to \$3,695,624.00, and the value of the imports for the same year was \$588,753.00. These figures will speak for themselves.



NELSON SMELTER.

#### Nelson, the Centre of a Rich Mineral District.

Although Nelson is essentially a commercial city, yet the mines of the surrounding country play no unimportant part in increasing its wealth and magnitude. As we have before stated, Nelson is the central point of the Kootenay mineral district. This is easily proved by consulting the map, when it will be seen that the several mineral districts of Slocan, Ainsworth, East Kootenay (Fort Steele and Windermere), Ymir and Trail Creek form a complete auriferous circle round the city. The Slocan is reached from Nelson by two routes, namely: by the Slocan River Railway and by steamer by Kaslo. Rossland, the mining city of the Trail Creek District, is reached from Nelson also by two routes, viz: the one by the Columbia & Kootenay Railway via Robson, the other by the Nelson & Fort Sheppard Railway via Northport. By either route, Rossland can be reached within four and a half hours, though the Robson route is some fifteen minutes quicker. The town of Ymir is on the Nelson & Fort Sheppard line, about an hour's journey from Nelson.

East Kootenay is now tapped by the new Crow's Nest l'ass Railway, so that from Nelson any point in that district can now be easily reached. Nelson is also the starting point for the Bour lary Country. The Canadian Pacific Railway has just commenced to construct a new branch from Nelson, by steamer to the head of Kootenay Lake, thence through the Lardeau District to Arrowhead. There are many rich and valuable mineral properties in the Lardeau District, the development of which has been hitherto retarded owing to its inaccessibility. The new line will thus open up an entirely new mineral country.

Some of the largest and best known mining companies have their head offices for the Province at Nelson; as for instance, the Hall Mines Company, the London & British Columbia Goldfields Company, the Whitewater Mines Company, the Ymir Mining Company, the Fern Gold Mining Company, the Exchequer Gold Mining Company, the Athabasca Gold Mining Company, the Poorman Gold Mining Company, the Dominion Mining, Development & Agency Company and the Duncan Syndicate. The management of these large and influential companies have been wise in recognizing the fact that Nelson is at once the most central railway point; the best town for supplies and the most desirable place of residence for companies' officers in the Province.

#### The Principal Mines within the Immediate Vicinity of Nelson.

The largest and most important mine within a short distance of the city is the Silver King Mine, which is situated on Toad Mountain, some four and a half miles from Relson. It is the property of the Hall Mines, Ltd. Over two hundred men are regularly employed at the mine and some thousands of tons of ore monthly extracted from it.

The valuable products of the Silver King are copper and silver. The ore is taken from the mine to the company's smelter in Nelson by means of a tramway. This smelter is an important factor for the wellfare of the city; it employs over one hundred men and has a capacity for smelting not less than three hundred and seventy tons of ore per day. Ores from other mines, particularly copper ores, are purchased by the Hall Mines Company and treated by them at the smelter.

A new company is the Slocan Ore Purchasing Company, who recently established themselves in Nelson. They are crecting a custom sampling plant—now in course of completion—at a point on the shore of the lake where the Canadian Pacific and Nelson & Fort Sheppard lines join, so that ores can be transmitted to the sampler by rail or water. This undertaking will be of great advantage to the many mines in the locality, especially those which have only a small quantity of ore to dispose of. Other mines in the neighborhood which are ore producers and which have paid, and are paying dividends, are: The Athabasca, a free milling gold mine with a tenstamp mill; the Fern Mine, a free milling gold mine with a tenstamp mill; the Porto Rico Mine, a free milling gold mine with a tenstamp mill; the Dundee Mine, with a concentrator; the Yellowstone Mine, with a mill under construction.

To the above named mines a long list of promising properties, in various stages of development, can be added, all situated within a comparatively short distance of the city of Nelson, and with the necessary expenditure of capital, the number of dividend paying mines will be rapidly increased in the near future.



IST JULY SPORT, BAKER ST., NELSON, B.C., 1898.

#### Nelson, a Desirable Residential City.

A most important consideration for an intending settler is: What are the residential advantages of the city? Charming and picturesque dwellings, with well-kept gardens and grounds, form a pleasing addition to the perfect landscape offered by nature in this mountain city. The houses at once strike the stranger as being built by people who intend to make the city their home.

Various sources of amusement add to the natural attractions of the place. A well appointed opera house, two skating rinks, tennis, cricket, football and rowing clubs; a five-mile bicycle track; a musical society, which boasts of more than one member formerly well known in the musical profession, provide varied recreation for the hours of leisure.

Handsome churches of every denomination, a fine school, two hospitals and a public library appeal to the more serious requirements of the citizens.

The city has recently spent a considerable sum of money on new water-works and a thorough sewer system, upon the latest modern principles.

A powerful and complete electric light installation supplies light to both public and private buildings as well as to the streets.


Charters have recently been granted by the Municipality to an English Corporation for the institution of an electric street car system, and to a Toronto Grant Company for the erection of Gas and Coke Works.

Nelson is moreover the Assize town and Judicial Centre for Kootenay. There is a residing Local Judge of the Supreme Court there and a number of lawyers.

The Dominion Government are about to crect a substantial building for Postal, Customs and Inland Revenue Offices, the increase of business demanding larger and better quarters for these Departments of the Federal Service.

Nelson is also the Provincial Government Headquarters for the District.

The climate is very similar to that of England; the mortality of the city is infinitesimal; law and order are so strictly maintained that both person and property are safer by far in Nelson than in any city of the Old World.



NELSON OPERA HOUSE.

#### Nelson, the Home of the Sportsman.

A few words on the sporting attractions of Nelson may prove of interest to many who intend coming to the city. The trout fishing in Kootenay Lake and river is phenomenal; in fact there are times when even the sanguine angler may be glutted with the number of his victims.

During the Spring and Summer months, the fishing in the lake opposite to the city is first-rate. In the Autumn the river is at its best, and a two mile walk or row will bring the angler to one of the best fishing stations on the river. The Columbia and Kootenay Railway follows the Kootenay river to where the junction with the Columbia river is made, a distance of over 20 miles. At almost any point along the line where the trains stop, really magnificent fishing can be had. The trout of Kootenay belong to the species known as salmo purpuratus; they run very large fish—over 5 and 6 lbs. in weight. Fish of this size are frequently taken with the fly.

By trolling in deep water enormous trout and charr, as heavy as 30 lbs., can be taken.

If the angler has a little time to spare, a trip to Balfour will give him the opportunity of trying many excellent points for trout in the lake. There are plenty of Caribou, Mule, Black and White Tail Deer to get within reasonable distance of Nelson in the season. Any number of duck and grouse frequent the shores of the lake in the Autumn. An extended shooting trip to the distant surrounding mountains will bring the sportsman within reach of bear, goat, and Rocky Mountain sheep.

Finally, the sporting visitor to Nelson must remember that his sport here costs him nothing but his time; on the contrary, there are times during the year when a man can live on the proceeds of his rod and run. And in addition to the attractions of sport, the fact must be borne in mind that the game is pursued amidst some of the grandest and most impressive scenery in the world.

For the sportsman, who is also a lover of nature, Kootenay is a veritable Paradise.



UPPER FALLS, KOOTENAY RIVER.

#### L'Envoi.

It is hard to realize that, but ten years ago, the now prosperous city of Nelson, with a resident population of over 6000 inhabitants, was but a collection of a few huts.

There are those in the city who have seen the infant town reach the adult stage; and who, strong in their faith in the future of the city, have invested their capital in it, with the result that they are now independent.

The recent arrival can, week by week, see new buildings and houses creeping up. Everywhere is to be heard the sound of the carpenter's hammer and saw, the ring of the mason's chisel and the creaking wheels of great wagons loaded with building material. by day new streets are being opened up or graded and new sidewalks constructed.

The siren of the steamer and the whistle of the locomotive, though discordant, break on the natural beauty of the scene, are ever

and anon heard, betokening the advent of further trade and commerce.

Huge freight trains, laden with merchandise or with coal, from the rich and apparently inexhaustible coal fields of the Crow's Nest Pass or Lethbridge, are constantly to be seen discharging their cargoes at the various depots in the city, to be afterwards distributed throughout the Kootenays.


It will be interesting in the course of a few years to look back to the time when these lines were written and compare the then great city with the Nelson of to-day; for undoubtedly we have the makings of a great city here in the heart of the Kootenays. As trade

increases, manufactories will come, and Nelson will produce as well as purchase.

As a well-kown railway magnate said, on the occasion of a recent visit to Nelson, when asked why The Canadian Pacific Railway Company looked upon Nelson as the Mediaevalist looked upon Rome (for "all roads lead to Rome"), replied: "We have made Nelson our central point for the interior of this Province because we feel sure that this city is destined to become the Birmingham of British Columbia."



LOWER FALLS, KOOTENAY RIVER.





BULMAN BROS, & CO,
LITHOGRAPHERS, ETC.
WINNIPED, MANITOBA,

