


IMAGE EVALUATION TEST TARGET (MT-3)



Photographic Sciences Corporation

23 WEST MAIN STREET WEBSTER, N.Y. 14580 (716) 872-4503

STATE OF THE STATE

CIHM/ICMH Microfiche Series. CIHM/ICMH Collection de microfiches.



Canadian Institute for Historical Microreproductions / Institut canadian de microreproductions historiques



C) 1983

#### Technical and Bibliographic Notes/Notes techniques et bibliographiques

Ti pi of fil

O be the side of the side of

Ti sh Ti w Midi er be rig re m

| The institute has attempted to obtain the best original copy available for filming. Features of this copy which may be bibliographically unique, which may alter any of the images in the reproduction, or which may significantly change the usual method of filming, are checked below. |   |  |  | qu'il<br>de c<br>poin<br>une<br>mod | L'institut a microfilmé le meilleur exemplaire qu'il lui a été possible de se procurer. Les détails de cet exemplaire qui sont peut-être uniques du point de vue bibliographique, qui peuvent modifier une image reproduite, ou qui peuvent exiger une modification dans la méthode normale de filmage sont indiqués ci-dessous. |   |                                      |  |  |                          |
|---|---|--|--|-------------------------------------|--|---|--------------------------------------|--|--|--------------------------|
|   | Coloured covers.<br>Couverture de ce  |  |  |                                     |  | Coloured<br>Pages de  |                                      |  |  |                          |
|   | Covers damaged<br>Couverture endo   |  |  |                                     |  | Pages da<br>Pages en  | maged/<br>dommage                    | ies  |  |                          |
|   | Covers restored<br>Couverture resta   |  |  |                                     |  |   | stored and<br>staurées e             |  |  |                          |
|   | Cover title missic<br>Le titre de couve   |  |  |                                     |  |   | coloured<br>colorées,                |  |  |                          |
| <b>V</b>  | Coloured maps/<br>Cartes géograph   | iques en couleu  |  |                                     |  | Pages de<br>Pages dé  |                                      |  |  |                          |
|   | Coloured ink (i.e<br>Encre de couleur   |  |  |                                     | <b>V</b>   | Showthre  |                                      |  |  |                          |
| V   | Coloured plates :<br>Planches et/ou ii  |  |  |                                     |  |   | f print va<br>négale de              |  | ion  |                          |
|   | Bound with othe<br>Relié avec d'autr  |  |  |                                     |  |   | suppleme<br>d du mat                 |  |  | re                       |
| <b>V</b>  | Tight binding ma<br>along interior ma<br>La re liure serrée<br>distortion le long   | argin/<br>peut causer de   | l'ombre ou                                       |                                     |  | Seule édi   | ion availa<br>ition dispo            | onible   | necured by   | v arrata                 |
|   | Blank leaves add<br>appear within th<br>have been omitt<br>Il se peut que ce<br>lors d'une restau<br>mais, lorsque ce<br>pas été filmées. | e text. Whenever<br>ed from filming,<br>ortaines pages bl<br>cration apparaise | er possible,<br>/<br>lanches ajo<br>sent dans le | ut <b>ées</b><br>texte,             | ۷  | slips, tiss<br>ensure th<br>Les pages<br>obscurcie<br>etc., ont | ues, etc.,<br>e best po<br>s totalem | have been saible import ou part ou part of differ d'est a nouver le control de la cont | en refilme<br>age/<br>irtielleme<br>'errata, ui<br>eau de fa | d to<br>nt<br>ne pelure, |
| <u>/</u>  | Additional comm<br>Commentaires s   | nents:/<br>upplémentaires;   | V  | /arious pagi                        | ngs.   |   |                                      |  |  |                          |
|   |   |  |  |                                     |  |   |                                      |  |  |                          |
| Ce d  | item is filmed at occument est filme  | au taux de réd   | uction indi                                      |                                     |  |   |                                      |  |  |                          |
| 10X   | 14  | X I  | 18X  |                                     | 22X  |   | 26X                                  | T-T  | 30X  |                          |
|   | 12X   | 16X  | 1  | 20X                                 |  | 24X   |                                      | 28X  |  | 32X                      |

ire dátails

es du modifier er une filmage

errata d to

e pelure, on à

The copy filmed here has been reproduced thanks to the generosity of:

**National Library of Canada** 

The images appearing here are the best quality possible considering the condition and legibility of the original copy and in keeping with the filming contract specifications.

Original copies in printed paper covers are filmed beginning with the front cover and ending on the last page with a printed or illustrated impression, or the back cover when appropriate. All other original copies are filmed beginning on the first page with a printed or illustrated impression, and ending on the last page with a printed or illustrated impression.

The last recorded frame on each microfiche shall contain the symbol -- (meaning "CON-TINUED"), or the symbol ▼ (meaning "END"). whichever applies.

Maps, plates, charts, etc., may be filmed at different reduction ratios. Those too large to be entirely included in one exposure are filmed beginning in the upper left hand corner, left to right and top to bottom, as many frames as required. The following diagrams illustrate the method:

L'exemplaire filmé fut reproduit grâce à la générosité de:

Bibliothèque nationale du Canada

Les images suivantes ont été reproduites avec le plus grand soln, compte tenu de la condition et de la netteté de l'exemplaire filmé, et en conformité avec les conditions du contrat de flimage.

Les exemplaires originaux dont la couverture en papier est imprimée sont filmés en commencent par le premier plat et en terminant soit par la dernière page qui comporte une empreinte d'impression ou d'illustration, soit par le second plat, seion le cas. Tous les autres exemplaires originaux sont filmés en commencant par la première page qui comporte une empreinte d'impression ou d'illustration et en terminant par la dernière page qui comporte une telle empreinte.

Un des symboles suivants apparaîtra sur la dernière image de chaque microfiche, selon le cas: le symbole -- signifie "A SUIVRE", le symbole ▼ signifie "FIN".

Les cartes, planches, tableaux, etc., peuvent être filmés à des taux de réduction différents. Lorsque le document est trop grand pour être reproduit en un seul cliché, il est filmé à partir de l'angle supérieur gauche, de gauche à droite, et de haut en bas, en prenant le nombre d'images nécessaire. Les diagrammes suivants illustrent la méthode.

| 1 | 2 | 3 |
|---|---|---|
|   |   |   |

| 1 |  |
|---|--|
| 2 |  |
| 3 |  |

| 1 | 2 | 3 |
|---|---|---|
| 4 | 5 | 6 |



BAFF.

Н.

MISSIN

AND

В

LONG

## JOURNAL OF A VOYAGE

IN

# BAFFIN'S BAY AND BARROW STRAITS,

IN THE YEARS 1850-1851,

PERFORMED BY

H.M. SHIPS "LADY FRANKLIN" AND "SOPHIA,"

UNDER THE COMMAND OF MR. WILLIAM PENNY,

IN SEARCH OF THE

#### MISSING CREWS OF H.M. SHIPS EREBUS AND TERROR:

WITH A NARRATIVE OF SLEDGE EXCURSIONS ON THE ICE OF WELLINGTON CHANNEL:

AND OBSERVATIONS ON THE NATURAL HISTORY AND PHYSICAL FEATURES OF THE COUNTRIES AND FROZEN SEAS VISITEE.


BY PETER C. SUTHERLAND, M.D. M.R.C.S.E. SURGEON TO THE EXPEDITION.

IN TWO VOLUMES .- VOL. 1.

WITH MAPS, PLATES, AND WOOD-ENGRAVINGS.

#### LONDON:

LONGMAN, BROWN, GREEN, AND LONGMANS. 1852.



BAFFI

Н. М.

MISSING

WIT

AND OB

BY

LONGM

## JOURNAL OF A VOYAGE

10

## BAFFIN'S BAY AND BARROW STRAITS,

IN THE YEARS 1850-1851,

PERFORMED BY

H.M. SHIPS "LADY FRANKLIN" AND "SOPHIA,"

UNDER THE COMMAND OF MR. WILLIAM PENNY,

IN SEARCH OF THE

#### MISSING CREWS OF H.M. SHIPS EREBUS AND TERROR:

WITH A NARRATIVE OF SLEDGE EXCURSIONS ON THE ICE
OF WELLINGTON CHANNEL:

AND OBSERVATIONS ON THE NATURAL HISTORY AND PHYSICAL FEATURES OF THE COUNTRIES AND FROZEN SEAS
VISITED.

BY PETER C. SUTHERLAND, M.D. M.R.C.S.E. SURGEON TO THE EXPEDITION.

IN TWO VOLUMES .- VOL. I.

WITH MAPS, PLATES, AND WOOD-ENGRAVINGS.

LONDON:
LONGMAN, BROWN, GREEN, AND LONGMANS.
1852.

SUTHERLAND, P.C.

From the cording to the pr

"So Ri Pa Ar Ét

Th

to the properly a less ext

London: Sportiswoodes and Shaw, New-street-Square.

### INTRODUCTION.

"So Zemblas rocks (the beauteous work of Frost)
Rise white in air, and glitter o'er the coast;
Pale suns, unfelt, at distance roll away,
And on the impassive ice the light'nings play;
Eternal snows the growing mass supply,
Till the bright mountains prop the incumbent sky;
As Atlas fix'd, each hoary pile appears,
The gather'd winter of a thousand years."

Pope. The Temple of Fame, lines 53-60.

FROM the earliest period in which we find history recording the dawn of discovery in the far north, down to the present time, that portion of the northern hemisphere lying within the Arctic Circle has not failed to attract a due share of attention from the maritime nations of Europe. During the last two centuries and a half, the imperial government of Russia sent out upwards of fifty expeditions to explore the polar regions adjacent to that vast empire. Denmark, or, more properly speaking, Scandinavia, although perhaps on a less extensive scale than Russia, was the first, how-

ever, to enter the field of discovery, and to the enterprising voyages of the daring and probably piratical Northmen, as related in the invaluable Icelandic records, the other kingdoms of Europe owed the first knowledge that had been obtained of Iceland and East or Old Greenland. Great Britain could not then lag behind, although as yet the dawn of her future indomitable and enterprising career in exploring the then unknown regions of the earth had not arisen; for we find that ships leaving her ports upon discovery were arrested in their progress northward by "great heaps of ice swimming in the sea," in latitudes, where, during the month of July, there was almost constant daylight.

Passing over all the early voyages, in which stand proudly pre-eminent the names of the renowned navigators, Cabot, Sir Hugh Willoughby, Chancelor, Davis, Hudson, Baffin, Bylot, Phipps, Cook, Vancouver, and many others, who boldly heralded us into the icy seas, we arrive at a period of comparative repose to those regions of nearly half a century, owing probably to the wars in which we and all the kingdoms of Europe were so seriously involved. From the discoveries made previous to this time, and from the inducements held out by the government in the shape of premiums, large

fleets o Straits enterpr the ha vested field of pack ic Bay: t as far a their ki the wha tioned le until, in rediscov open wa Sound. received tained b of the A to impre research. the follo Straits,

Rear Ad

Lieutena

fleets of whalers annually left our ports for Davis Straits and the Greenland seas, and these highly enterprising voyages proved remunerative both to the hardy seamen and to the merchants who invested their capital in them. In Davis Straits the field of their operations was chiefly the edge of the pack ice from latitude 62° to 69°, and South-east Bay: the more daring of them, however, went up as far as North-east Bay and the Blackhook. their knowledge of Davis Straits extended, and as the whales became less numerous in the above mentioned localities, they pushed north-ward by degrees, until, in the year 1817, one of them, the "Larkins," rediscovered Baffin's Bay and a "boundless" space of open water off the entrance of Sir James Lancaster's Sound. On the report of this discovery being received by the Government, it was ably sustained by the late Sir John Barrow, the secretary of the Admiralty, who had been long endeavouring to impress upon the country a renewal of Arctic research. His endeavours were successful; for, in the following year, two ships were sent out to Davis Straits, under the command of Commander, now Rear Admiral, Sir John Ross, C. B., &c. &c., and Lieutenant, now Sir, E. W. Parry, and two ships were despatched to the Greenland seas, under the command of Captain Buchan, and Lieutenant, now Captain, Sir John Franklin, K. C. H., who, in command of Her Majesty's ships "Erebus" and "Terror," has been unheard of for nearly seven long years.

This renewal of Arctic discovery, undertaken so boldly, proved signally unsuccessful, and for a moment its strenuous advocates appeared to be reaping an undue share of scorn. Yet they held on their course; and, as if by an expiring struggle, one more attempt to effect a "northwest passage" was to be permitted. Parry's first voyage, successful beyond measure, and still unequalled by subsequent Arctic voyagers, added new vigour to the frail efforts of our geographers, and illuminated with fresh hopes the drooping countenances of those who had long expected that the western hemisphere would be circumnavigated beyond the 67th parallel of north latitude. dition followed expedition into the polar regions; by little and little (but at great expense, and no small danger) the maps of these countries had considerable additions made to them; and the physical features of Arctic America became well known through the medium of not a few well-read volumes. To Parry, Beechey, Ross, Lyon, and Sabine, by navigation, and to Franklin, Richardson, Back, Dease,

and chiefl half adorn of bo

and p As exped at one forgot in a m The s the tw surmou north, decisive of the vainly the tro doublin began under fitted o

provisio

with cr

and Simpson, by perilous journeys overland, we are chiefly indebted for what we know of the western half of the frigid zone, and their names will ever adorn the pages of Arctic history. But the return of both navigators and travellers still left the great and perplexing question unsolved.

As if Great Britain could not have sent out an expedition to each of the two poles of the earth at one and the same time, the north pole was again forgotten, while Sir James Clark Ross was engaged in a most interesting voyage in the Antarctic seas. The success of that voyage, and the safe return of the two ships the "Erebus" and "Terror" after surmounting dangers said to be unparalleled in the north, were hailed as the harbingers of equally decisive achievements, where the skill and intrepidity of the same navigator had to a certain extent been vainly exerted. Scarcely had the heat, received in the tropics, escaped from their huge timbers, thick doublings, and powerfully fortified bows, when they began to undergo all due preparation for service under the command of Sir John Franklin. Well fitted out in everything necessary for the voyage, provisioned for somewhat more than three years, and with crews, including men and officers, amounting

to one hundred and thirty-eight gallant and enterprizing fellows, they left our shores in May, 1845, and the last intelligence we had of them was dated in Baffin's Bay, two months after they had left the Thames.

As the third winter was passing by without any further intelligence of Sir John Franklin, anxiety began to be evinced at the Admiralty for his safety, and very soon thereafter the "Erebus" and "Terror" were first spoken of as "the missing ships," and "the missing expedition." In the following year (1848) three expeditions were set on foot, and despatched in three different directions,—Behring's Straits, the shores of Arctic America and Barrow Straits, the localities in which it appeared to be most probable they would be able to communicate with and assist, if necessary, the missing ships. These expeditions were commanded by persons of the most extensive experience, who had acquired almost the highest distinction as Arctic travellers, and, although in the course of their explorations much had been added to our knowledge of the regions they visited, the chief objects of their search were still absent from their anxious and, in some cases, mourning, relations, and no additional intelligence had been obtained. The return of the expe-

dition from I unexp especia Star," includi with o search, safety of pers ill heal did no commu season, miralty dition Frankl

> Afte siderati had pe to win resolved comman ships "

just re

fifth wi

dition under the command of Sir James Clark Ross, from Barrow Straits, in the autumn of 1849, was as unexpected as it was unwelcome; and this was more especially the case from the fact that the "North Star," with a crew of, I believe, sixty-five persons, including seamen and officers, had been sent out with orders for that expedition to continue the search, and with means to enable it to do so with safety: indeed with perfect safety in the estimation of persons at home, who were totally ignorant of the ill health that prevailed in it. This ship, however, did not meet the expedition she was sent out to communicate with, and as she did not return that season, according to her own instructions, the Admiralty felt extreme anxiety for her safety, in addition to their daily increasing fears for Sir John Franklin's expedition, which was now passing its fifth winter unheard of among the ice.

After giving the subject the most ample consideration, such was the hope that the missing ships had penetrated to the westward in their attempts to win the long-contested prize, that it was at once resolved to send out to Behring's Straits, under the command of Captains Collinson and McClure, the ships "Enterprise" and "Investigator," which had just returned from Barrow Straits. Accordingly,

these ships set out early in 1850, and probably they arrived at the scene of their future researches in sufficient time to enter the ice that season. settled the question with reference to the possibility that Franklin's ships might appear at Behring's Straits, the next thing that pressed upon the attention of their lordships was the necessity that Barrow Straits should not be neglected, seeing that Sir J. Franklin might be retracing his steps eastward in boats, or even in the ships themselves, having given up the hope of making a northwest passage. With this sole object in view, four ships were placed in commission, under the command of Captain H. T. Austin, C. B., an officer of high distinction, who had served under Sir E. W. Parry, in a voyage to Port Bowen, Prince Regent's Inlet; and their ample equipment for Arctic service was making rapid progress in the beginning of March. An element, new, with the exception of one poor trial, in the navigation of iceencumbered seas, was to be introduced: two of the above four vessels were to be screw steamers of sufficient power to advance in calm weather and smooth water at the rate of five or six miles an hour, with the two sailing vessels in tow. It was contemplated that this, the most extensive expedition that had

ever b
to sail
were t
quarte
Davis
seame
accord
expedi

Theperson ance, the se Scores the Gr graphi during ciated the re experie where unfreq siderab Straits should to the

had go

ever been engaged in similar service, should be ready to sail early in May. In the crew of each ship there were to be a few persons in the new capacity of icequarter-masters, who had gained some experience in Davis Straits while prosecuting the whale fishery as seamen. There were, however, to be no ice-masters, according to the custom followed in the former expeditions.

The Admiralty did not hesitate to consult such persons as might be able to afford advice or assistance, although they did not bear commissions under the seal of that honourable board. The Rev. Dr. Scoresby, at one time the commander of a whaler in the Greenland seas, and the author of standard and graphic descriptions of the regions visited by him during his career as a whaler, became early associated with the plans proposed for the discovery and the rescue of the missing ships; and, although his experience was chiefly applicable to the locality where it had been acquired, their lordships were not unfrequently indebted to him for suggestions of considerable practical utility, with reference to Davis Straits, and the most probable means by which they should succeed in carrying out their views in reply to the loud demands of humanity. Indeed, the time had gone by in which seeking for the lost was to

be confined to the Royal Navy of Great Britain. John Rae, Esq., surgeon in the Honourable Hudson Bay Company's service, who accompanied Sir John Richardson in his extensive explorations on the northern shores of America, and whose subsequent brilliant career as an Arctic traveller has been justly rewarded by the medal of the Royal Geographical Society, was in the service of the government on the outlook for any of the missing adventurers, in the event that even at this late period they should appear on the borders of the vast tracks already so familiar to Sir John Franklin in his perilous overland journeys.

The gallant Sir John Ross, C. B., &c., signally persistent in his endeavours to prevail upon the Admiralty to send him out in command of an expedition in search of his lost friend, having met with a deaf ear in that quarter, came before the public soliciting subscriptions. The result was so far successful, through the munificent liberality of the Honourable Hudson Bay Company, and, as the spring advanced, his small expedition assumed a state of active preparation for battling with the ice, and for a renewal of at least one or two of the scenes witnessed by its veteran commander during his

neverthe lit

Lad
Miss
Frank
good
and,
ertions
him
mainly
own
Prince
was su

Jane 1 York, and to the se seamer dictu! tempte

ketch a

Predevote the so

never-to-be-forgotten voyage to Boothia Felix in the little ship the "Victory."

Lady Franklin, and her most devoted companion, Miss Sophia Cracroft, the niece of Sir John Franklin, had laboured most incessantly in the good cause which lay so deep in their hearts; and, although indirectly, to their untiring exertions much that had been done in search of him whose long absence they still mourn was mainly owing. It was rumoured that at their own expense a vessel was to be fitted out for Prince Regent's Inlet, and ere long that rumour was substantiated by the purchase of the "Albert" ketch and her equipment for a voyage of discovery.

America received but one touching appeal, signed Jane Franklin, when Henry Grinnell, Esq., New York, stepped forward with unheard-of liberality, and two ships were fast preparing to follow up the search for her husband and our lost British seamen, and to engage in a service which (mirabile dictu!) the United States had never before attempted,—the discovery of a Northwest passage.

Previous to this time, however, these more than devoted ladies, faithfully representing, as they did, the sorrowing relatives of all in the missing ships,

directed their attention to another, and, I should say, not a less important, quarter. In the spring of 1849 they addressed themselves to the whalers, and explained to these adventurous and hardy voyagers, the different means through which, in the pursuit of their noble prey, they might assist in rendering signal service to the cause of Sir John Their ardent expectations received a Franklin. check on the return of the whalers in the autumn of that year, from the contradictory and, apparently, fallacious reports brought by some of them from the presumed scene of Franklin's labours. But they were not altogether disappointed; for attempts were made to communicate with Sir James Clark Ross's expedition; and although these were but attempts, still, such was the estimation in which they were held by the Admiralty, that the ships most prominently engaged in them received, as a reward, upwards of 400l. of the public money. "Advice" of Dundee, under the command of Mr. William Penny of Aberdeen, received, I believe, the largest share of that reward; nor did she perform the smallest share of the duty giving a title to it. interesting account of her voyage was published soon after her return, by her medical officer, R. A. Goodsir, Esq., who accompanied Captain Penny, with the

falling familian surgeon Expedi

The most v he migl that on Welling that it Jones's were ea pular na its own which i alreadyperhaps happily negociati stride be This und new attra

> with a vi From

> head-qua

expectation that he might have an opportunity of falling in with his missing brother Harry (as he familiarly calls him in the narrative), the assistant-surgeon of the "Erebus," and the naturalist of the Expedition.

The friends of Sir J. Franklin, contemplating a most vigorous search in every direction in which he might possibly appear, could not help observing that one, and not the least important, spot—the Wellington Channel — was still unprovided for; and, that it might stand high in public estimation, Jones's Sound, and probably also Smith's Sound, were early associated with it. Its deservedly popular name, however, soon rendered it popular upon its own merits; and the painfully intimate relation which it had to keep up, for a time, with the already-mentioned localities, across the bleak, and perhaps also cheerless, tracks of North Devon, was happily discontinued: it was still open for renewed negociations, in the event of a long and favourable stride being made by some stray but lucky whaler. This unoccupied field of research was daily exhibiting new attractions, and at length it was finally settled at head-quarters that an expedition should be equipped with a view to explore it.

From the fact that the "North Star" had not

e

appeared on the west side of Davis Straits, previous to the return of the whalers and of Sir James Clark Ross's Expedition, in the autumn of the preceding season, it was properly inferred that she had been caught among the ice on the opposite side, and detained there through the winter. And as a similar event had not befallen any of the whalers that had seen and been in company with that ship, the balance began to preponderate justly in favour of the skill and experience their commanders brought into daily use in navigating the ice-encumbered sea of Davis Straits and Baffin's Bay. Melville Bay, with its presiding genii, the Devil's Thumb and Cape York, all of a sudden assumed a most formidable character; and the opinion took deep root, that the whaler alone could convey the spell-bound ships across its tranquil waters.

There were competitors for the command of this new expedition; but the contest was at once decided in favour of Mr. Penny, the commander of the "Advice" of Dundee, whom I have already introduced. At the age of forty-one, having been engaged in the Arctic seas since entering his twelfth year, and in command of a whaling ship for sixteen years, vigorous and full of energy and zeal in the Franklin cause, no person seemed to be better adapted for the duty which he

a naviga a compe two whal position leading ship ente navigation Davis Str whatever vance the aver, that dence in l me than " his ship w advancing times too thought it in after th then comn parts besid and it m eommand company. miralty, A testimony

VOL. I.

had been

us

ırk

ng

en

ind

mi-

had

nce

and

use

aits

ling

of a

the

ould

quil

this

ed in

rice"

At

rctic

nand

full

erson

h he

VOL. I.

had been wisely appointed to fulfil. Of his skill as a navigator, I have no pretensions to be a correct or a competent judge. Having accompanied him in two whaling voyages round Baffin's Bay, I am in a position to state, that his was almost invariably the leading ship in the whaling squadron, that his ship entered into the most minute detail of ice navigation, and that his ship was the last to leave Davis Straits, or whaling ground, when any hope whatever remained that such a course would advance the objects of the voyage: and I can also aver, that his brother commanders had every confidence in his opinion, no words being more familiar to me than "What does Penny think of it?" that, when his ship was in the "nip," the other ships were not advancing; and although, like other men, he sometimes took a wrong "lead," that no commander thought it in the least degree derogatory to come in after the "St. Andrew" of Aberdeen, which he then commanded. He made several voyages to other parts besides those visited by the intrepid whaler; and it may be stated no ship while under his command ever made any claim upon an insurance company. The venerable Hydrographer of the Ad-

a

miralty, Admiral Sir Francis Beaufort, will bear

testimony to the fact, that he had done something

in his whaling career to extend our geographical knowledge of the regions which he might legitimately visit in quest of his game, the whale. At no small risk, and at considerable expense, he took the first step to establish the interests of Great Britain on the west coast of Davis Straits, when, by extreme kindness, he induced an Esquimaux to visit this country, that information might be obtained with respect to the resources of that unexplored coast. This was the first Esquimaux from the British possessions within the Arctic circle that trod on British soil, attacked with a serious illness soon after arriving in this country, but careful nursing and assiduous medical attention brought about his recovery; and his benefactor fulfilled the solemn promise he had made to the uncivilised but affectionate mother of this home-sick adventurer, for Encolooapike was restored to her, loaded with presents, after an absence of somewhat less than a year. An interesting account of the voyage in which this was performed, was written by Dr. M'Donald, the medical officer of the ship.

Captain Penny, however, failed in this and all his subsequent attempts to enlist the enterprising and the wealthy into his sound but not well-arranged ideas of establishing settlements on that coast, for character view. I complica pressed of ful induction for sophistical men who with figure who had thirty year intricate to a number company.

There is the Lords they were holding as to the cogovernment ficult and hearty and service, w

for these

al

ly

ıll

st

he

d-

y,

to

he

iin

788

in

ous

ınd

had

her

was

nce

ac-

ied,

icer

his

and

ged for the very reason that a predominating feature in his character came between him and the end he had in His detailed descriptions are sui generis. A complicated net-work of valuable facts, fearlessly expressed opinions, most sanguine expectations, faithful inductions, and mere hypothesis, is what one may look for at his hands. Without rhetoric, and unsophisticated, his arguments fell to the ground before men whose lives had ever been closely associated with figures. No one need wonder that the sailor who had been buffeting the waves and the whales for thirty years, and had never calculated anything more intricate than a lunar distance, should fail to persuade a number of money-making merchants into forming a company. I beg to apologise to him and to the public for these remarks, but they are due to both.

There is no doubt it was a trying circumstance to the Lords Commissioners of the Admiralty, when they were called upon to appoint a person not holding a commission under the seal of their office to the command of two ships, the property of the government; and it was rendered all the more difficult and trying from the fact that there were many hearty and enterprising fellows yearning for Arctic service, who had been long under the red pendant,

and had acquitted themselves well when their services were required. The fear that proper discipline could not be kept up without the navy regulations during a long voyage occupied the attention of their Lordships for some time; and, from the questions which they put, it was very clear that, without those regulations, there was, in their estimation, hardly any guarantee for subordination. Viewing the matter in this light, it appeared to be an experiment fraught with danger, whichever way it terminated: if it should prove successful beyond expectation, the results no doubt would prove inimical to the strict rules of the government services; if, on the other hand, anything in the shape of insubordination should occur, the strict disciplinarians of the old school, those who abide by the law to the letter, would gain a triumph. This is probably going too far, although at the time the question and its doubtful results were carried much farther. It is very improbable indeed, that a private expedition, fitted out by the government for the express purpose of aiding in the cause of humanity, would in any way affect the regulations of the British navy.

After receiving directions from the Admiralty, Captain Penny repaired to Aberdeen and Dundee, where he purchased two new clipper-built vessels,

tons, wh names h equipped towed re launched and the b Hood, Es bility of th of the " man of p the capaci voyages to the Exped been upwa seas, durin vessel, we The crew from amor few individ Arctic sea reader to the

the one

Provision and that if if if it is in the preserved under the

18

10

y

in

ht

ld

no

he

ng

he

ho

bh.

me

ed

nat

ent

of

ons

ty,

ee.

els,

the one of two hundred and the other of one hundred tons, which he named after the devoted ladies whose names have already appeared. Both ships were equipped at Aberdeen, the "Sophia" having been towed round from Dundee as soon as she was launched. Her builder was Thomas Adams, Esq., and the builder of the "Lady Franklin" was Walter Hood, Esq. Captain Penny had the sole responsibility of the Expedition. He appointed to the command of the "Sophia" Mr. Alexander Stewart, a young man of promising talents, who was then serving in the capacity of mate of a whaler, and had made five voyages to Davis Straits. As third in command of the Expedition he appointed Mr. Manson, who had been upwards of forty years engaged in the Arctic seas, during thirty-four of which he commanded one vessel, well known as the "Superior" of Peterhead. The crews of both ships were appointed chiefly from among the whalers; there were, however, a few individuals who had not previously visited the Arctic seas. For their names, I beg to refer the reader to the Appendix.

Provisions for three years were to be taken in; and that portion of them which did not include "preserved meats" or "preserved vegetables" was under the immediate directions of the commander,

in addition to a thousand other duties; and to the experience which he had gained in conducting the curing of meat in salt, during the time that he was in command of whalers, the Expedition was indebted for the use of superior "corned" beef, which continued most excellent throughout the whole voyage.

Before the Admiralty Instructions, which are given here, arrived, the Expedition was ready for sea, and the Government Inspector reported favourably on the apparent efficiency of the ships for the contemplated service. As will be seen by a perusal of these Instructions, like all others issued for the guidance of persons engaged in Arctic service, they afforded an amount of latitude commensurate with the varying character of the seasons, and the peculiar changes that might be produced by unforeseen circumstances.

"Instructions to Mr. W. Penny.

"By the Commissioners for executing the Office of Lord High Admiral of Great Britain and Ireland, &c. &c.

"1. Her Majesty's Government having determined that further endeavours shall be made to trace the progress of Her Majesty's ships 'Erebus' and 'Terror,' under the command of Sir John Franklin,

and to having the tv which hereby vessels with tl

**66 2.** we do minute pursue. has be navigat paid to it expe in all should 1 and dis energeti and 'T the safe charge, your or

"3. ] copies o

those sh

he

he

ras

ted

n-

e.

are

for

ur-

the

ısal

the

hey

with

ıliar

cir-

the

reat

eterrace

and

klin,

and to resume the search after that Expedition, and having resolved to employ you in the command of the two vessels, the 'Lady Franklin' and 'Sophia,' which have been equipped for that service, you are hereby required and directed, so soon as the said vessels shall be in all respects ready for sea, to proceed with them with all due despatch to Davis's Strait.

"2. In intrusting you with the above command, we do not deem it advisable to furnish you with minute instructions as to the course you are to pursue. In accepting your offer of service, regard has been had to your long experience in Arctic navigation, and to the attention you had evidently paid to the subject of the missing ships. We deem it expedient, rather, that you should be instructed in all the circumstances of the case, and that you should be left to the exercise of your own judgment and discretion in combining the most active and energetic search after Her Majesty's ships 'Erebus' and 'Terror' with a strict and careful regard to the safety of the ships and their crews under your charge, and with a fixed attention to that part of your orders which relate to your returning with those ships to this country.

"3. For this purpose you will be furnished with copies of the original instructions given to Sir John

Franklin, and which instructions will indicate the course he was directed to pursue, together with our orders and directions to Sir James Ross, when he was despatched on a search after Sir John Franklin, in the spring of 1848.

- "4. You will be aware that the case virtually stands now as it did then; Sir James Ross, from adverse circumstances, failed in discovering traces of the missing Expedition.
- "5. Our orders of the 9th May 1848 to Sir James Ross will still serve as the indication of our views of the general course you will have to pursue; but it being our desire that a certain strait known as Alderman Jones's Sound, and which would not appear to have been as yet examined, should be searched, you are hereby required and directed to proceed in the first instance to that sound, closely examining the shores for any traces of Sir John Franklin's course, and proceeding, should it offer the means of your doing so, in the direction of Wellington Strait and on to the Parry Islands and Melville Island.
- "6. On your proceeding in the above direction, too much vigilance cannot be observed in your search along the various shores for traces of the missing Expedition. At the same time you will bear in

on throexamine till he it may le navigati Franklinget that

mind th

Jones's will be ment mu

"8. T

the latit

partially and Barr without ships has an extren caster So the direc

"9. Wattention but should

Baffin's B

e

ır

e

n,

ly

m

es

Sir

ur

e;

vn

ıot

be

to

ely

hn

fer

of

ind

on,

 $\operatorname{rch}$ 

ing

in

mind that Sir John Franklin's orders were 'to push on through Lancaster Sound, without stopping to examine any openings north or south of that sound, till he had reached Cape Walker;' and although it may be possible that the obstructions incident to navigation in those seas may have forced Sir John Franklin north or south of his prescribed course, yet that his principal object would be the gaining the latitude and longitude of Cape Walker.

- "7. To that point, therefore, failing your discovering traces of the Expedition in your course by Jones's Sound and the Parry Islands, your efforts will be directed, and beyond this your own judgment must be your principal guide.
- "8. The circumstance of Sir James Ross having partially searched the shores of Lancaster Sound and Barrow's Strait as far west as Cape Rennell without discovering traces of Sir John Franklin's ships has led in some quarters to the supposition of an extreme case; viz., that failing to get into Lancaster Sound, Sir John Franklin had proceeded in the direction of Smith's Sound, at the head of Baffin's Bay.
- "9. We do not deem it expedient to direct your attention specially to this sound (or supposed sound); but should your passage by Jones's Sound, to which

you are specially directed, be early and absolutely impeded, and there should appear to you to be the time (without hazarding the only remaining chance of proceeding to Wellington Strait, the Parry Islands, and Cape Walker by Lancaster Sound,) for examining Smith's Sound, you are at liberty to do so; but this is a contingency scarcely to be contemplated, as, in the event of your being frustrated in the attempt to get to the westward and towards Wellington Strait by Jones's Sound, the late period of the year when Smith's Sound is said to be open would render it difficult, if not impossible, to combine a search in that quarter with the securing a passage into Lancaster Sound before the season closed.

"10. Much of the painful anxiety that now exists respecting the missing ships might possibly have been avoided if greater care had been taken to leave traces of their progress. You will consider it rigidly your duty, and a matter of the utmost importance, that every means should be adopted for marking your own track.

"For this purpose you will provide yourself with an ample supply of red and white lead for making paint; and, in addition to the usual pole or staff, or cairn of stones, usually looked for on a cape or headland, you will, wherever the colouring of the cliff or paint a depositi angles v bottle o your pr account

shore a

"11.
your ref

health o

for three liberal at the one people, and haza

"You

Expedition discover impediment with any you to put our most end lives of to

in this su

shore admits of a mark being made in strong relief, paint a red or white cross, as the case may be, depositing as near to its base as possible, and at right angles with the perpendicular part of such cross, a bottle or other vessel containing a short summary of your proceedings up to the date of the deposit, an account of the state of your supplies and resources, the health of your party, and your further intended course.

"11. There remains but to caution you as to your return with your ships to this country.

"These ships have been provisioned and stored for three years; but you will bear in mind that this liberal supply is to meet contingencies separate on the one hand from the victualling of your own people, and, on the other, from a needless, reckless, and hazardous continuance in the Arctic regions.

"You have been victualled to supply the missing Expedition, or any part of it you may providentially discover; here is the one contingency; unforeseen impediments, or a certain prospect of coming up with any part of the missing Expedition, compelling you to pass a second winter in the ice, is the other; but our directions to you are, 1st, to use your utmost endeavours (consistent with the safety of the lives of those intrusted to your command) to succour in this summer the party under Sir John Franklin,

y ie ce

ry

to n-

ds od

ed

en mg a

ed. ists

ave ave dly

ice,

ith ing

eadf or taking care to secure your winter quarters in good time; and, 2d, that the same active endeavours will be used by you in the ensuing summer of 1851 to secure the return of your own ships to this country.

"12. We refer you to the instructions contained in par. 21. of Sir John Franklin's orders, for your guidance in the event of one of your ships being disabled, or in case of any accident to yourself; and in par. 22. of the same orders are full instructions as to transmitting reports of your progress to our Secretary for our information; to both of which you will strictly attend.

"13. In conclusion, we have only to repeat the expressions of our confidence in your skill and in your known ardour in a generous cause; and we commend you and those with you to a good Providence, with our earnest wishes for your success.

"Given under our hands, this 11th April 1850.

"(Signed) F. T. BARING.

"J. H. D. DUNDAS.

"By Command of their Lordships,

"W. A. B. HAMILTON.

"Mr. William Penny,

"Ship 'Lady Franklin,'

in charge of an Expedition to the Arctic Seas, at Aberdeen."

After the autu Lancaste returned route of Commiss selves of voyage, command travelling at the de with resp cause, tha expedition was take character, agreeable attended for the los of hope w gallant ba

An exp steamers C. B., was

to rest so through V

After an absence of searcely eighteen months, in the autumn of last year, the expeditions engaged in Lancaster Sound and the adjacent straits and inlets returned to this country with at least a clue to the route of the missing ships; and although the Lords Commissioners of the Admiralty could avail themselves of the log-books and journals kept during the voyage, and also of the reports drawn up by the commanders of the expeditions and the officers of the travelling parties, such was the difficulty in arriving at the detail that was necessary for their guidance with respect to their future operations in the same cause, that a committee to examine the officers of the expeditions was appointed, and the evidence as it was taken, assuming occasionally a controversial character, was laid before the public in not the most agreeable form, that of a blue book. However it was attended with good results in one sense, the search for the lost was not to be given up, and a faint ray of hope was rekindled, that Franklin or some of his gallant band might yet be seen. This hope seems to rest solely upon the supposition that he went through Wellington Channel.

r

u

e

n

re

An expedition of five ships, including two screw steamers under the command of Sir E. Belcher, C. B., was equipped and despatched for the regions which the other expeditions had left occupied only by the "Albert," the small vessel purchased and fitted out at the expense of Lady Franklin. That most powerful expedition is now there engaged, and it is the earnest prayer of millions, that the reward due to the zealous labours of those that preceded it may not any longer be withheld.

Of the Expedition still engaged in Behring's Straits, little can be said here. It has been unheard of for some time, and there is room for anxiety respecting its safety; and if accounts of it are not received before that time, one may safely predict that an expedition will be sent out, early in December, with the view of rendering it some assistance, about this time next year.

Of boat expeditions conducted along the northern shores of North America much might be written that would prove highly interesting. In them Dr. Rae, Commander Pullen R. N., and Lieut. Hooper R. N. figure, with the greatest credit, as travellers, although, with respect to the chief object of their explorations, they have been altogether unsuccessful. It is difficult to account for the portions of dressed wood supposed to be part of the stanchion of a ship, and the fragments of rope containing the "middle yarn," being found, in lat. 68° 52′ and long. 103° 20′,

by Dr. rapidity conveye water, sources The "] 1825, d but port drifting by a sou westwar on the Coronati pressed Society, is a na Barrow amined suming t question, for exam Ross's ex Sir J. F.

Parry at

John Ro

Regent's

₽ď ed n. nat ıat g's  $\mathbf{rd}$ ety not lict Deice, ern ten Dr. per ers, heir ful.  $\mathbf{sed}$ hip, ldle

20′,

by Dr. Rae in his last journey. Considering the rapidity with which ice drifts about and may be conveyed to great distances where there is open water, it may be safe to refer these relics to other sources than the supposed wrecks of the missing ships. The "Fury," wrecked in Prince Regent's Inlet in 1825, disappeared in a few years, and who can tell but portions of her may not have been caught among drifting ice and carried northward out of the Inlet by a southerly gale into Barrow Straits, and thence westward, until ultimately they might be landed on the hitherto unexplored coasts northward of Coronation Gulf? Dr. Rae's opinion, clearly expressed at a meeting of the Royal Geographical Society, implied the extreme probability that there is a navigable channel leading northward into Barrow Straits from the strait discovered and examined by him in his last boat expedition. Presuming this to be the case, the pieces of wood, &c., in question, might have come from one of many sources, for example, the winter quarters of Sir J. Clark Ross's expedition at Leopold Island in 1848-9, of Sir J. Franklin at Beechey Island, of Sir Edward Parry at Melville Island in 1819-20, and of Sir John Ross from the years 1829 to 1833 in Prince Regent's Inlet.

Since the discoveries of Captain Penny in Wellington Channel and the regions beyond it were made public, much has been said, and not a little written, with respect to the resources of persons engaged in those regions independent of the stores they may have brought along with them. are more abundant on the north side of Cornwallis Island adjacent to South or Maury Channel, than on the south side adjacent to Barrow Straits, no person need doubt; for Captain Penny and Mr. Goodsir's travelling reports contain frequent allusions to the numbers of these animals that were seen there, while not one, so far as I know, was ever seen during the whole year in any of the frequent excursions made from the ships in Assistance Bay. The inference to be drawn from this is, that the circumstances essential to their existence there are more favourable than where they are less numerous or nearly altogether Temperature, speaking generally, is the absent. beginning and end of these circumstances, especially if the geological formation be the same. And temperature in high latitudes as well as elsewhere depends much upon the presence or absence of extensive basins of water uninterrupted by land, where the ice will be free to drift about during winter. On this most important subject Sir John Richardson says,

at page work on the severe open wat pering th November ice in tho and at pag theannual lat. 76° 3 It is clear that not c hot and th the annual of greater In the met at the end the mean miles farth Wolstenho of Assistan bour, 280 n winter quar

1-

re

le

ns

es:

er llis

on

ir's

the

iile

the

ade

to

en-

nan

her

 $\mathbf{the}$ 

ally

em-

 $\mathbf{nds}$ 

sive

ice

this .ys,

at page 232. of Volume II. of his recent extensive work on Prince Rupert Land, "An examination of the several columns\* will show clearly the effect of open water in Hudson and James's Bays, in tempering the atmosphere in the months of October, November, and December, and of the presence of ice in those seas, keeping down the summer heat:" and at page 257. of the same work is given + 4.54° as the annual mean temperature at Wolstenholme Sound, lat. 76° 34', where H.M.S. North Star wintered. It is clear from these and the following observations, that not only does the sea render the summer less hot and the winter less cold, but that it also renders the annual mean temperature higher when occurring of greater extent, although in a much higher latitude. In the meteorological abstracts given in the Appendix at the end of the second volume it will be seen that the mean temperature at Fort Hope, although 600 miles farther south, is 1.2° colder than that at Wolstenholme Sound. Fort Hope, 488 miles south of Assistance Bay, is but 0.8° warmer; Sheriff Harbour, 280 miles south of the latter, is 0.1° colder; and winter quarters, Melville Island, in nearly the same

b

<sup>\*</sup> Referring to Meteorological Tables.

latitude, is 1.1° colder. The ranges of temperature, however, are more extensive at the more southerly stations and at Melville Island than at Assistance Seeing that open water was found in Queen's Channel so early in the season as the 14th of May, it may be safely inferred that it was there throughout the whole winter; which will at once explain the reason why deer are abundant there, while they are altogether absent from other and less favoured lo-It will be rather peculiar if we find that calities. these animals take towards the north side of Cornwallis Island as the winter approaches, that they may share the modifying effect which the open water in Queen's Channel must have upon the atmosphere in its vicinity; and it will appear at variance with the generally received opinion that these animals migrate southward on the approach of winter.

The observations made in the Wellington Channel and farther northward, indicative of greater cold there than at the ships in Assistance Bay, do not afford a proper or a just criterion, for the reason that they were made after the land had been exposed to the influence of the sun for three months and a half; and as land conducts heat much more rapidly than ice or water, the thermometer indicates the change considerably earlier. When Captain Penny

about the north-we sure indicated and normal and appears by our the land the mide of runni siderably that the the ice-en and the wailed in the sure of the sure of

entered

In the the westwan imporsuitable for access into winds are Were it puthat, like a up during

re,

rly

100

n's

, it

out

the

are

lo-

that

orn-

may

ater

here

with

mals

nnel

cold

not that

d to

nd a

pidly

the

enny

entered the water in the south channel with the boat about the middle of June, the winds began to prevail north-west; and this may be taken as a tolerably sure indication of the continuation of water westward and northward of the distant strait which bears his name, and by the continuation of which he at present appears to stand. In the highest latitudes visited by our travelling parties, snow began to melt on the land about the 7th or 8th of June; and before the middle of that month there was abundance of running water, and the temperature was considerably above the freezing point. The result was, that the land became warmer on its surface than the ice-encumbered sea of Victoria Channel, &c., and the wind, following the well-known law, prevailed in the direction of the heated surface.

In the event of Penny's Strait extending far to the westward, which appears highly probable, it is an important question, Which time is the most suitable for navigating it? Ships are not permitted access into it till the end of the season, and then the winds are generally violent and the weather stormy. Were it possible to get into it, there can be no doubt that, like all other parts where the ice does not close up during winter, the best time for navigation is

early in the season. In addition to what is said on this subject in the narrative, it may be proper to allude here to the experience of Captain, now the Rev. Dr. Scoresby, on the coast of East Greenland. That distinguished observer says; "The currents upon the eastern coast of Greenland require a few remarks. The main current here, as in the Greenland and Spitzbergen seas, sets to the South-westward; but there is a peculiarity along the coast of great importance to the navigator. This is a periodical offset and inset; the latter apparently occasioned by the action of the great inlets that intersect the coast in such various positions. It would appear that there is an offset from the coast in the months of June and July, produced probably by the quantity of water poured into the sea on the melting of the snow on the land: this offset, aided perhaps by north-west winds, which, in opposition to the general indraught of the sounds and inlets; clears the bays and coast, so as to afford access to the navigator in the height of summer. But as soon as the discharge of water from the mountains ceases, this offset appears also to cease, and an inset then takes place, which chokes up the bays and sounds with ice, and packs the whole of the body floating to the eastward in close contact upon the shore. The indraught which takes place at the close

of the has been a suspen by the point the water for the ice. renders at this sealways of Petersen Leively, they look

In view Esq. F.1 ships, on tical basi plan,—na the ice is winds beg in the "cl

season in

Besides

<sup>\*</sup> Journal W. Scoresby

to
ev.
hat
pon
eks.
and
but
ortand
tion
such
an
uly,
ared

on

ind:
iich,
inds
ford
mer.
the

and bays body the

close

of the summer, as far as regards the present season, has been sufficiently proved; and the offset, or at least a suspension of the inset, is rendered equally certain, by the progressive separation observed to take place in the ice, and more especially by the vein of clear water found in many places between the coast and the ice. The inset that occurs in the end of summer renders the west land fishing not a little dangerous at this season: of this tendency the fisher should be always on his guard."\* This reminds me of what Mr. Petersen mentioned to me on one occasion, that at Leively, and all along the coast of West Greenland, they look for the approach of the "west ice" every season in the month of October or November.

In viewing the route proposed by A. Petermann, Esq. F.R.G.S., for sending relief to the missing ships, one cannot help being struck with the practical basis on which, in part, at least, he founds his plan,—namely, to set out early in the season before the ice is reduced to a state of pack and southerly winds begin to prevail, when ships can be navigated in the "clear vein" of water alluded to above.

Besides the mere presence of extensive seas within

<sup>\*</sup> Journal of a Voyage made in the Summer of 1822 by W. Scoresby. jun. Edinburgh, 1823.

the Arctic circle tending to modify the climate, and to render it less unsuitable to the existence of terrestrial animals, the northerly currents from warmer latitudes, which are essential in maintaining the mean salinity of the ocean every where, produce a very remarkable change, so that it is by no means unfrequent to find the temperature higher instead of lower in high northern positions. The observations of Sir Edward Parry at and beyond Spitzbergen, and of Captain Beechey in Behring's Straits, of which a short abstract will be found in the Appendix, and our own observations in crossing the Atlantic, all point this out very clearly. But a paper "On the Causes of Change in the Earth's Superficial Temperature," recently read before the Geological Society by the President, William Hopkins, Esq., and subsequently published in Part I., February, 1852, of the Quarterly Journal of that Society, shows in the clearest manner the powerful influence which the Gulf stream has in raising the temperature of the north of Europe.

The subject of climate (or I should rather say meteorology)—equally interesting to the physical geographer, the geologist, and the naturalist, in whose domain it works marvellous changes; as it is important to the merchant, whose goods are con-

veyed a the pl counter fluence treated general arrive however Sir Ed Admira and the M. F. servator Royal ( Mr. Pet the pati into the observin entering pendix, criticism of the s

> less impo In lay

> those wh

nd

er-

aer

ean

ery

un-

of

ons

en,

iich

and

all

the

em-

iety

sub-

, of

the

the

the

say

sical

. in

it is

veyed across the vast oceans of our planet; and to the physician, who can neither understand nor counteract its subtle and frequently pernicious influence upon the human race — has hitherto been treated with too much indifference by travellers generally to enable those deeply interested in it to arrive at correct inductions. It is to be hoped, however, that the example of Sir John Richardson, Sir Edward Parry, Sir James Clark Ross, Rear-Admiral Sir John Ross, Captain Beechey, and others, and the zeal of Professor Dove of Berlin, Lieut. M. F. Maan of the United States National Observatory, James Glaisher, Esq., F.R.S. &c., of the Royal Observatory, Greenwich, Lieut.-Col. Sabine, Mr. Petermann, F.R.G.S., and Mr. Hopkins, under the patriarchal guidance of Humboldt, will enlist into the study of this department of science the observing abroad and the learned at home. entering into such meteorological detail in the Appendix, it is probable that I have exposed myself to criticism, and perhaps also to censure: the importance of the subject is the only apology I have to offer to those who are taken up with other, and perhaps not less important, pursuits.

In laying before the public an account of the

voyage in which I was engaged, I have to express deep regret that it should have swelled out to such After the return of the Expedihuge dimensions. tion, the deep and growing interest taken by the public in the search for the missing ships, the readiness and avidity with which every thing "Arctic" was printed and read, and the large share of attention devoted by that learned body the Royal Geographical Society to the thorough exploration of the Frigid Zone, as well as to the cause of humanity, appeared to be a sufficient guarantee that there was really need for such a work as should convey a detail of the proceedings of the ships during the whole voyage. It was not without numerous requests, and considerable reluctance, that I felt constrained to put my rough notes into some sort of arrangement for publication; nor was it without first endeavouring to prevail upon my friend Mr. Goodsir to undertake a duty which he owed to the public, and was entitled to himself, from the fact that he had been already favourably received as an author. It was fully his intention at one time to have done so; but duties connected with his profession pressed so much upon his time, that he relinquished the idea that he should be able to accomplish it. Thus it devolved upon me; and, however clear my anticipations may have been

of seve a rehear observa have ha that it and to likely to omitted, see just volumes turn of e if it thr which p conveys to navig rience is

Before my expressions of the Expedeeply in thanks; a persons of some of v

that they

ss

li-

he

li-

3"

on cal

gid

 $\cdot$ ed

lly

 $\mathbf{of}$ 

ge.

on-

put

for

ng

ake

led idy

his

ties

oon

uld

ne;

een

of severe criticisms, I dared not shrink from as correct a rehearsal as possible of all that came under my own observation, and the observations of others who might have had better opportunities; and I hope the fact that it was due to the promoters of the Expedition, and to all engaged in it, that nothing appearing likely to interest in the slightest degree ought to be omitted, will to some extent disarm those who may see just cause for censure. If the perusal of these volumes legitimately rekindles new hopes of the return of even a few of those whom we sought in vain; if it throws any new light upon the great actions which pervade the vast kingdoms of nature; or if it conveys the conviction to the impartial reader that, to navigate ice-encumbered seas with safety, experience is absolutely necessary, I will not consider that they have been written altogether in vain.

Before concluding these remarks, I beg to repeat my expressions of gratitude to Captains Penny and Stewart, and my brother officers, for their cordial and steady friendship; to Mr. Petersen, to whom the Expedition and the British Government are deeply indebted, I beg to return my most sincere thanks; and for the assistance I have received from persons of eminence in various departments of science, some of whom have kindly contributed to the Appendix, I owe a debt which I can never repay. In conclusion, I beg to acknowledge the services of the artists employed upon the illustrations; and I doubt not the public will appreciate the arrangement and skill of the lady who has, from the died specimens, presented them with a plate, exhibiting the most abundant species of the thinly-scattered flora of Cornwallis Island.

London, July, 1852.

through proper Departs Fulmar Gulf St Habits, Watche Percept well. I Church Crew.

Expedition

Severe Ga of Wate from Ic

seen

# CONTENTS

In he ibt

ns,

ost of OF

## THE FIRST VOLUME.

## CHAPTER I.

## PASSAGE ACROSS THE ATLANTIC.

Expedition leaves Aberdeen. In Sinclair's Bay. Passage through the Pentland Frith. Lose sight of land. Course proper for a speedy Passage. Rockall seen. Final Departure from Rockall. Rapid Progress westward. Fulmar Petrels, and their Food. Loons and Little Auks. Gulf Stream and Arctic Currents. The Rorqual Whale, its Habits, Baleen, and Oil. Division of the Crew into Watches. Sea Sickness. Sailing Capabilities of the Ships. Perceptible Drift southward. Sea-Fowl off Cape Farewell. First Icebergs seen. Great Dangers to be encountered. Church Services on Sundays, and their Benefit to the Crew. Land Birds seen, and alighting on Board. Land seen

## CHAP. II.

#### PASSAGE FROM REEFKOLL TO NORTH-EAST BAY.

Severe Gale on the Arctic Circle. Icebergs numerous. Depth of Water on Reefkoll Bank. Supposed to be a Deposition from Icebergs. Cod-fishing. The Food of the Cod and

Halibut. Food of the White Whale. Approach the Pack Ice. Extensive open Water, and its Causes. Reasons for attempting a Passage to the northward early in the Season Arrival at Leively. Landing with Letters. Disco Island. Its volcanic Origin. Hare Island. Fauna and Flora of Disco. Deer abundant. In North-east Bay. The Difficulties experienced in navigating it. Marine Animals. Scals. Among the Whalers. First Saturday Night beset in the Ice

## CHAP. III.

## PASSAGE FROM NORTH-EAST BAY TO UPPERNAVIK.

Young Ice. Intense Frost. Parhelia. Closely beset. Seals at their Holes; Attempts to shoot them. Ill Success of the Whalers. Esquimaux on board. Their happy Condition at the Settlements. Fearful Disasters among the uncivilized Esquimaux. State of the Ice. Slackening. Swell perceived. Ships get clear. Forms of Icebergs, and their Size. Access to the Northward. Southerly Wind. Taking the Pack. Violent Pressure. Ships in danger. Stones found on Icebergs. The Arctic Fox at Sea. Ice opening. Long-tailed and Eider-Ducks; their Food. Entomostraca of large Size. Moored to an Iceberg. Loss of Rudder. Favourable Wind. Open Water. Birds flying north. Sea Storm. Met by the Ice. Passage close in Shore. Volcanic Ptarmigan. Arrival at Proven. Capture of a White Whale. Putrefaction early in the amphibious Mam-Teeth of Beluga prehensile. Esquimaux adrift. Cruelty to Esquimaux Dogs. Infusoria found under peculiar Circumstances. Colour of the Sea. "Sophia" falling behind. Proven. Brown Slime. Character of the Coast. Home-Sick Esquimaux. Intense Heat. Sanderson's Hope. Loons, and their Eggs. Abundance of open Water. Uppernavik 47

Engage 1
Resourd
Visits to Effects addicted Settlers
Settlers
Deep Findisapped Leave Thomas.
Extrane

Blindnes

Dangero

Very little
Ice. Of
Berry Is
Enemies.
dogaster.
Odour of
Small Is
east Gale
brackish
Graves.
Austin's
tion. Ac
Austin's
Weather.
Whalers.

Squadron Passage.

## CHAP. IV.

3k

or n

d.

ю.

x-

ls.

he

23

als

he

at

ed er-

eir ing

nes

ng.

aea

ler.

Sea

nic

a

m-

ift.

cu-

ing

ast.

pe.

ter.

47

#### FROM UPPERNAVIK TO KINGATORSOAK.

Engage Mr. Petersen as an Interpreter. Uppernavik. The Resources of the Settlements. Loss of two Danish Ships. Visits to the Settlements. The Intelligence of the Natives. Effects of Civilisation. Diseases incident to the Natives. Not addicted to bad Habits. Insanity. Habits. Success of the Settlers. Lutheran Missionaries. Disease incident to the Settlers. Antiscorbuties. Character of Rocks. Plumbago. Deep Fiords. Rapid Tides. Dangerous Sledging. Land-Iee disappearing. Bad Prospects. Season too far advanced. Leave Uppernavik. Kingatorsoak. Mr. Petersen and Thomas. Ptarmigan shot. Conveying Power of Ice. Extraneous Bodies on Glaciers and Ieebergs. Snow-Blindness. Small Islands the Breeding-Places of Eider Ducks. Dangerous Navigation - Page 103

#### CHAP. V.

#### FROM BERRY ISLAND TO MELVILLE BAY.

Very little Progress. Berry Island. Severe Labour. Light Ice. Open Water off Cape Shakleton. Conformation of Berry Island. Safety of Ships at Icebergs. Ducks and their Enemies. Dredging. Merlangus and other Fishes. Lepadogaster. Voracity of the Gammarina. The persistent Odour of the "Smelling Seal." Entozoa. Food of the Seal. Small Islands. Running Water. Eggs abundant. Southeast Gale. Moored to a rocky Point. Pure Water and brackish Water on the Land. Land subsiding. Esquimaux Tussoosak. Danish travelling Party. Austin's Sqaudron. General Features of the Coast. Vegetation. Action of the Sea upon Icebergs. Visit to Captain Austin's Squadron. Opinions of the Whalers. Pleasant Weather. A Man dying on Board a Whaler. Leaving the Signalizing Captain Austin's Whalers. Great Heat. Squadron. Cape Shakleton. Fine Weather. Narrow Passage. The Steamers. Glacier. Abundance of Eggs.

Vegetation. Opinions respecting the Ice. Baffin Islands. Small Fishes on the Ice. Melville Bay - Page 132

## CHAP. VI.

#### PROGRESS IN MELVILLE BAY.

Land-Ice. Prospects of a speedy Passage. Brought to a Stand. Cutting a Dock. Improved Saws. Little Auks. Intense Refraction. Brown Slime in the Water. Entomostraca of large Size. Ice opening out. Joined by the Whalers. Intercourse with naval Officers. Ships drawn into Docks. Young Ice. Saline Ingredients of Sca-Water Ice. Land-Ice broken up. Bear Hunt. Dangerous Navigation. Tracking. Collisions between Ships. South Wind. Docking the Ships. Closely beset. Steamers in Melville Bay. Whalers retreating. Large open Water. Barometer very low. Safety of Ships in Docks. Violent Gale. Great Pressure upon one of the Steamers. Gale subsiding. Dredging in two hundred Fathoms. Sea Urchins. Lost the Land-Ice. Among the drifting Floes. Open Water. Dense Fog. Detained among the Floes. Action of the Sun upon the Ice. Breaking up of an Iceberg. Pointed Eminences on Icebergs. Refrigerating Influence of Icebergs. Rejoining Captain Austin's Squadron. Thick Weather 172

## CHAP. VII.

#### PASSAGE THROUGH MELVILLE BAY TO CAPE YORK.

Great Detention. Position of the Ships. Agreeable Associates. Plans for carrying on the Search. The Use of Kites. Gymnastics on the Ice. Halkett's Boat. Blasting the Ice with Gunpowder. Ships drifting southward. Young Ice. Little Auks. The Narwhal, its Food, Structure, Habits, Measurements. Food for the Dogs. Leave Captain Austin's Squadron. Fog and Difficulties of Navigation. Violent Pressure. "Sophia" detained. Intense Heat of the Sun's Rays. "Sophia" getting clear. The Land Ice. Myriads of little Auks. Lost sight of the other Ships. Mean Salinity, Density, and Temperature of Sea-water. Peculiar Agitation

of the among Ice. Ice. Ice. Vegetate gerous I

York.
Land.
the Miss
York O
York.
Calm ar
Sharks.

Baffin's

Opinions i

PASSAG

Arrival at

seen. Jo Gale. I Admirale "North" Saunders Mr. Sau Parting v pochondr Leopold from Sno of the Water. Land Ice attained. Bay Ice. Boring among young Ice. Bushnan Island. Decayed State of the Ice. Icebergs numerous. Character of Bushnan Island. Vegetation. The Glacier Range of West Greenland. Dangerous Position of the Ships. Threatening southerly Wind. Close Approach to the North Water - Page 211

### CHAP. VIII.

#### PASSAGE FROM CAPE YORK TO THE WEST SIDE.

Opinions respecting Melville Bay. Arctic Highlanders. Favourable Wind. An Attempt to push Westward. Off Cape York. Glaciers at Cape York. Genial Appearance of the Land. Red Snow. An Esquimaux Report with respect to the Missing Ships. An Investigation. H. M. S. North Star. York Ommanney. Wretched State of the Natives at Cape York. Parting of the Expeditions. The Beverly Cliffs. Calm and Foggy Weather. Centipeding. Narwhals and Sharks. Little Auks and their Food. Crossing the Top of Baffin's Bay. Middle Ice. Currents in the Polar Scas 247

## CHAP. IX.

#### PASSAGE FROM BAFFIN'S BAY TO WELLINGTON CHANFEL.

Arrival at the West Side. Jones Sound. Unfavourable Weather. State of the Ice. Thick Weather. American Ships seen. Jones Sound full of Ice. Narrow Escape. Violent Gale. Heavy Sea in Lancaster Sound. Ships hove to. Admiralty Inlet. The "North Star." Proceedings of the "North Star." State of the Ice in Barrow Straits from Mr. Saunders' Report. Admiralty Orders to Mr. Saunders. Mr. Saunders' Intentions. Crew of the "North Star." Parting with the "North Star." Plying Westward. A Hypochondriac. Appearance of the Coast. Barrow Straits. Leopold Island. Appearance of the Ice seen. Land free from Snow. Three Ships scen -

nity, tion

ds.

32

ks.

osers.

ks.

Ice

ng.

ips.

eat-

y of

one

red

the

ong

ring Retin's 172

ates.

ym-

with

ittle

Iea-

tin's

lent

un's

ls of

### CHAP. X.

## DISCOVERY OF WINTER QUARTERS.

Beechey Island. Wellington Channel. Traces of Sir J.
Franklin. Abundance of Animals. Land supposed to be seen across the Channel. Barrier of Ice. Young Ice.
Water upon the Ice. Freshness of Water upon the Ice.
Interest felt in the Search. Party on Shore exploring.
Traces found. Opinions. Line of Search and Route of the Missing Ships indicated. Arrival in Union Bay. Winter Quarters discovered. Finger Post found. Tin Canisters.
Absence of Documents. Boat sent to Cape Ricketts. Record left by H. M. S. "Assistance" at Cape Riley. Report to Captain Austin. Explore Gascoyne Inlet. Leave Union Bay. Communication with H. M. S. "Assistance." A great many Bears seen. Soil at the Cairn dug up. Suggestion to open the Graves. Causes of Death - Page 291

## CHAP. XI.

#### PASSAGE FROM BEECHEY ISLAND TO ASSISTANCE BAY.

Prospects of getting clear. Fossils. Character of the Land. Red Snow. Character of the Bottom in Union Bay. Dredging. Ships leave Union Bay. Party at Cape Spencer. Open Water to the Northward. Bird, and other Animals. Whales. Rapid Tides at Cape Spencer. Direction of the Tide. Young Ice. Fixed Ice in the Channel. Sailing Vessels in Bay Ice. Capturing Seals. Seals fattest in Winter. State of the Ice in the Channel. Plying Northward. Prospects. H. M. Ships beset. Plying Westward. Arrested by the Ice. Griffith's Island. Arrangements for future Proceedings. Attempts to reach Cape Walker. Meet the "Felix." A School of Walruses. Habits of the Walrus. Difficult Navigation. A dark Night. Danger of getting beset. Getting out of a Lee Pack. Dropped Anchor

Violent G
Walrus
Eustwa
Austin
tation.
Difficul
Winter.
Captain
Pressur
Open W
Inland.
Ships he

Gauge .

Foot-print Griffith's Surface. Tempera Party fro tion gone Party. Bites. ] Frost-Bi Balloons. Cause of Preserve Vietualli to Griffi Weather the "Fe

taken to :

## CHAP. XII.

#### ENTERING UPON THE ARCTIC WINTER.

Violent Gale. Preparations for a Continuation of the Search. Walruses and Seals upon the Ice. Two Ships seen sailing Eastward. Young Ice. View from Prospect Hill. Kate Austin Lake. Frozen Soil. Animals upon the Land. Vegetation. Assistance Bay. Dredging. Winter Quarters. Difficulties of Inte Navigation. Anticipations respecting Winter. Health of the Crew. Hard Water. Excursions. Captain Austin's Squadron. Intense Thirst; eating Snow. Pressure among young Ice. Sea Salt in Ice. Excursion. Open Water off the Harbour. Ducks still seen. Excursion Inland. Deep Ravines and River Bed. Bridges of Snow. Ships housed in. Store Houses. Esquimaux Dogs. Tide Gauge - Page 354

#### CHAP. XIII.

#### COMMENCEMENT OF THE ARCTIC WINTER.

Foot-prints of a Bear. Short Excursion. Squadron at Griffith's Island. Hummocky Ice. Boulders raised to the Surface. Direction of the Tide. Clothing served out. Temperature below Zero. Attempts to reach Griffith's Island. Party from Captain Austin's Squadron. American Expedition gone Home. Wintering in the Pack. Object of the Party. Parties to Cape Martyr and Cape Hotham. Frost-Bites. Fatigue and intense Thirst. A Party absent. Severe Violent Weather. Pigeons sent off with Frost-Bite. Balloons. Return of the Party to Griffith's Island. The Cause of the intense Thirst. Rockets. Storehouse finished. Preserved Pickles, &c. Banking up the Ships. Scale of Victualling. Hunting Parties. Fox with a Collar. Party to Griffith's Island. Return of the Party. More settled Weather. Fishing on Kate Austin Lake. Scurvy on board the "Felix." Preserved Potatoes. Carrots. Measures taken to remove Scurvy. Thickness of the Ice -- 386

VOL. I.

J.

be be

Ice.

Ice.

ing.

the

nter

ters.

cord

t to

nion

great

stion 291

and.

edg-

Open

mals.

f the

iling

t in

orth-

vard.

s for

Meet

ılrus.

tting

318

#### CHAP. XIV.

#### DURING THE ABSENCE OF THE SUN.

Temperature of the Cabins. Vapour in the Berths. Bad effects of damp Beds. Temperature of different Regions, and the Presence of Moisture. The Esquimaux lost. Scurvy Theatricals. School. Libraries. Meteoric Phenomenon. Violent Gale. Soft and hard Snow. Paraselenæ. Lucubrations in the open Air. Mud from the Bottom. Infusoria. The Weather in November. Luminosity of the Sea. A minute Acaleph. Temperature and Density of the Sea-Water. Experiments. The shortest Day. Christmas. Balls and Masquerades. Supposed Route of the Missing Ships. Open Water in Barrow Straits. Refrac-Aurora Borealis. Temperature. Mercury frozen. Preparations for Travelling. Temperature of the Ships. Bedding. Washing. Condensed Vapour in the Funnels. Barrow Straits still open. Chloride of Silver not blackened by free Exposure. Water-Cresses. Porter and Ale frozen. Raw Potatoes. Soot in our Cabins. Return of the Sun. Effects of Winter - Page 421

#### CHAP. XV.

#### SHORT EXCURSIONS AND EXPERIMENTS.

Open Water reported in Barrow Straits. Person lost his way. Snow-balling. Great Anxiety. Party from Griffith's Island. An Arctic Winter only a Pastime. Kate Austin Lake Salmon. Party to Griffith's Island. Minimum Temperature for the Season. Theatricals. Freezing of Sea Water. Saline Efflorescence on the Ice. Ice formed on Sea Water at low Temperatures. Sea Salt in Snow. Density of Snow. Experiments on the Congelation of fresh and salt Water. Moulding Character of Ice and Snow. Burrows. Snow a Non-Conductor of Sound. Respirators. "Vital Capacity." Evaporation from Ice. Parhelic Circles. Travelling with Dogs. Open Water. Cloudy Weather and low Temperatures. Return of our Party. Scurvy still on board the "Felix." Seals seen. Dogs walking into the Water. Preservation of the Eyes. Two Seals shot. Exposed Thermometer about Zero 466

Plate I. W

II. Ar III. Th

IV. A

V. and

A Map exhi sphere Latitud

A Map of th

No. 1. Portical

T

2. Cape den

# LIST OF ILLUSTRATIONS.

Bad ind rvy liar

ow. the miand

ay. of rac-

zen.
nips.
nels.
ened
ozen.
Sun.
421

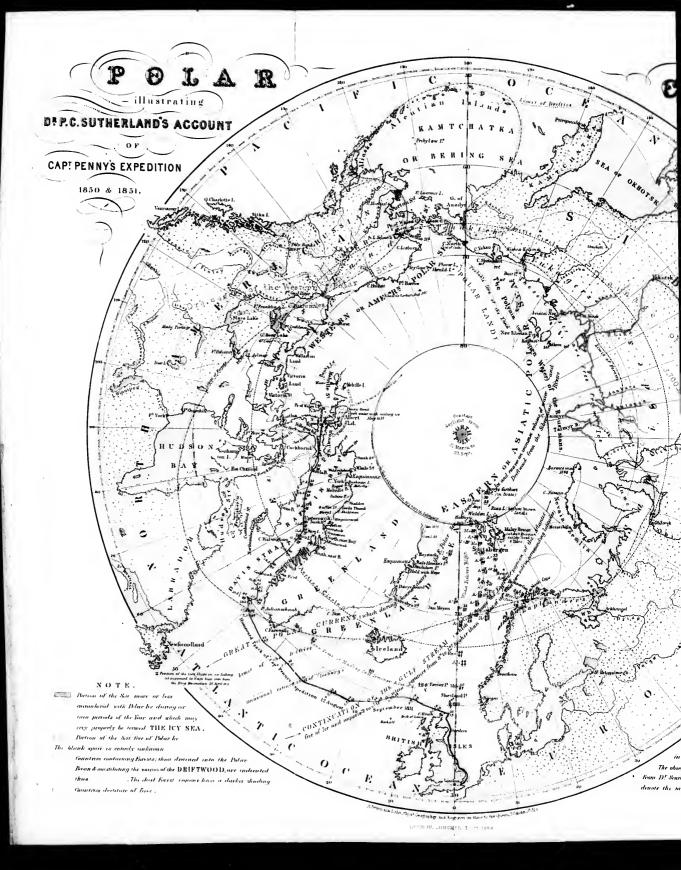
way. land. Lake atter. Vater now. ater. ow a sity." with aperland the Pre-

## LITHOGRAPHS.

| LITHOGRAPHS.   |
|--|
| Plate I. Winter Quarters, Assistance  Bay Vol. I. Frontispiece.  II. Arctic Travelling Vol. II. ditto  III. The Meeting in Wellington  Channel to face Chap. XVIII.  IV. A Group of Thirteen of the  Flowers most commonly |
| found around Assistance Bay to face page 237. Vol. II. V. and VI. Silurian Fossils from North Devon and the North Georgian Islands end of Vol. II.   |
| MAPS.  |
| A Map exhibiting the Northern Hemisphere beyond the 50th parallel of Latitude to face page 1. Vol. I. A Map of the Recent Discoveries, &c. to face page 1. Vol. II.  |
| TOPOGRAPHICAL SKETCHES.  |
| No. 1. Portion of the Coast of West Green-<br>land Vol. I. page 173  2. Cape Bowden, Cape Grinnell, President Bay  |

27

| 3. Cape Grinnell to Cape Osborne         | · Vol | . II. | pag | e 75 |
|--|-------|-------|-----|------|
| 4. Cape Osborne, Point Eden, Baring      |       |       |     |      |
| Bay                                      | ,,    | II.   | "   | 75   |
| 5. Point Davidson, Seal Island -         | "     | II.   | "   | 81   |
| 6. Prince Albert Land                    | ,,    | II.   | "   | 85   |
| 7. Distant View of Albert Land across    |       |       |     |      |
| Prince Alfred Bay                        | ,,    | II.   | "   | 87   |
| 8. Cornwallis Island, Eastern Shore -    | ,,    | II.   | "   | 89   |
| 9. South-west Bluff, Assistance Bay -    | "     | II.   | "   | 309  |
| 10. Glaciers near Cape Hay, on the south |       |       |     |      |
| shore of Lancaster Sound -               | "     | II.   | ,,  | 321  |





Expedition
the Pentl
speedy P
— Rapid
Loons an
Rorqual
Crew inte
Ships. —
well. — Fi

Church S Birds seen

THE "L

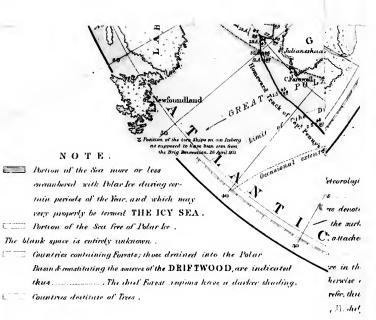
out of Ab

crowds of

of the 13t

ments rel

VOL. I.



# VOYAGE IN SEARCH

OF

#### JOHN FRANKLIN. SIR

## CHAPTER I.

PASSAGE ACROSS THE ATLANTIC.

Expedition leaves Aberdeen.—In Sinclair's Bay.—Passage through the Pentland Frith. - Lose sight of Land. - Course proper for a speedy Passage. — Rockall seen. — Final Departure from Rockall. -Rapid Progress westward. -Fulmar Petrels, and their Food. -Loons and Little Auks. — Gulf Stream and Arctic Currents. — The Rorqual Whale, its Habits, Baleen, and Oil. - Division of the Crew into Watches .- Sea-Sickness .- Sailing Capabilities of the Ships. — Perceptible Drift southward. — Sea-Fowl off Cape Farewell. - First Icebergs seen. - Great Dangers to be encountered. -Church Services on Sundays, and their Benefit to the Crew. - Land Birds seen, and alighting on Board. - Land seen.

THE "Lady Franklin" and "Sophia" were towed out of Aberdeen Harbour, in the presence of immense crowds of well-wishing spectators, on the afternoon of the 13th of April, 1850; and after all the arrangements relating to the Expedition had been made, VOL. I.

surl. ache

> thu del.

1850.

which occupied the greatest part of the evening, we shaped our course to the northward along the land, and soon began to observe Buchanness Light, which could be distinguished easily by its intermissions of five seconds. The wind continued to favour us during the night; and on the following day, Sunday, April 14th, there was a smart breeze, which long before mid-day took us out of sight of Aberdeenshire, and before night-fall we were close in with Noss Head on the Caithness coast; but, although the wind was still most favourable, we were under the necessity of waiting, until the then easterly-going tide should change to the westward, and afford us an easy, speedy, and safe passage through the Pentland We here parted company with Mr. Hogarth, Frith. who had kindly accompanied us, being on one of his numerous visits, in his yacht, to his extensive fisheries on the north and western coasts of Scotland.\* The night was very dark, for the sky was completely overcast with dense blue and drifting clouds, the wind was hourly increasing in violence from S.E.; and as the sea began to be very "cross," which made the ships toss about, to the constant annoyance of not a few ill-

the sh into it had be

Apr

to favo

hour (of Hogastern. where is pedition ture was lat. 58°

us had

During violently deal of and veer also cease out; an Atlantic deep blue more characteristics.

and the r

blue sky

<sup>\*</sup> I beg to take this opportunity to acknowledge the extreme kindness and invaluable assistance which we experienced at this gentleman's hands, while the Expedition was fitting out at Aberdeen.

, we land, which ns of ir us

nday,

AP. I.

long
shire,
Noss
h the
er the
going
us an
ntland

garth,

of his

sheries
The
pletely
e wind
and as
he ships
few ill-

extreme enced at ting out secured articles in our cabins, we were very glad of the shelter which Sinclair's Bay afforded, as we ran into it by the assistance of a beautiful light, which had been but recently erected on Noss Head.

April 15th.—At a very early hour the tide began to favour us, and long before our usual breakfast hour (eight o'clock in the morning) the "Old Man of Hoy," and Dunnet Head, were dropping fast astern. In the evening, we were off Cape Wrath, where it was thought proper to telegraph "the Expedition;" and at eight o'clock at night, the departure was taken from the Butt of Lewis, which is in lat. 58° 32′ N., and long. 6° 22′ W.; and each of us had to say farewell to his native shores for a time.

During the early part of the day, the wind blew violently from about east, accompanied by a good deal of rain, but towards noon it moderated a little, and veered a point or two to the southward; the rain also ceased, and the beautiful blue sky began to open out; and as our first night on the bosom of the Atlantic approached and closed in around us on the deep blue sea, our prospects were rendered all the more cheering, by the opening clouds settling to the horizon, with stars peeping pleasantly from the blue sky beyond, the keen bracing atmosphere, and the most abundant signs of favourable weather.

The course, pursued by whalers and other ships,

on their passage to Davis Strait, is generally about due west; but it varies according to the season of the year, it being generally necessary to keep well to the northward in spring, to take advantage of the strong northerly gales experienced when Cape Farewell is approached; again, about the end of summer, it is very advisable to keep well to the southward, for fear of being driven too far to the northward by the south-westerly winds, which then begin to prevail over the North Atlantic Ocean. The varying rapidity of the gulf stream and Arctic current, with the period of the year, also requires a due share of attention from the Arctic navigator; and allowances must be made, so as to avoid making the passage longer than it really is. Independent of all these important circumstances, which ought never to be lost sight of, he will discover the wisdom of not keeping his ship in the teeth of a foul wind; for it has been proved again and again, that the readiest and safest mode of getting out of a foul wind, is to keep the sails "clean full," which it is obvious will carry the ship across and out of its track; it being understood that this can be had recourse to only in abundance of "sea-room," and where there may be no danger of getting too near the land.

April 17th. — While taking the meridian altitude, Rockall, in lat. 57° 36′ N., and long. 13° 39′ W.,

1850.

At the not be of position, bank, we feathered safety and vest to pito visit in A second continued

tention.

April 2 extremely time the v

lost sight

were hast

out
of
vell
of
ape

. I.

the the then sean.

ator;
aking
nt of
never
f not
it has

and keep carry un-

itude, W.,

ay be

was observed bearing about south at a distance of twelve miles; and from its resemblance at that distance and bearing to a ship under sail, an idea obtained that it was not what it subsequently proved to be. It is not seen very frequently, considering the number of ships whose track to Davis Strait lies so near it: one of our officers, who had crossed the Atlantic to Davis Strait at least sixty times, said he never saw it but once; acknowledging, at the same time, that it was very probable it might have been seen more frequently, but had not attracted attention, in consequence of being taken for a ship.

At the distance we were from it, sea-fowl could not be distinguished; however, from its favourable position, in the neighbourhood of a fertile fishing bank, we had no doubt of its being well peopled with feathered inhabitants, which could pass their time in safety and prosperity, and would afford a rich harvest to persons who might possess the intrepidity to visit it every season to collect feathers and down. A second departure was obtained, and, as the wind continued to favour us very much, Rockall was soon lost sight of far behind, and our snug little vessels were hastening on to the land of ice and snow.

April 21st, Sunday.—I could not but remark the extremely rapid progress we had made. Up to this time the wind had prevailed from the eastward, and

proved most favourable to us: degrees of longitude were ran down at the rate of three or four in a day; and although the sea was sometimes very rough and stormy, and its foaming waves raged and roared angrily around us, and appeared disposed to threaten our safety, like true "blue jackets" we feared nothing, and cared not, so long as the wind continued fair, and we could hold canvass to it. During the four preceding days the sky was generally overcast and cloudy, if not also hazy, so that observations could not be obtained. The latitude and longitude, however, by "dead" reckoning, were 58° 16' N., and 25° 38' W.

Fulmar petrels (Procellaria glacialis) were our unwearying attendants; three or four, and sometimes even a dozen or more could be seen skimming over the crests of the angry and foaming waves in our wake and around us; they appeared to dip their strong bills in the water, as if in the act of picking up something, but they very rarely alighted, especially in stormy weather. I frequently endeavoured to ascertain, what they could possibly find to repay such indefatigable assiduity, in what to me appeared to be such ill-requited toil, and to enable them to remain so long and at so great a distance from land; but I could never detect anything between their strong mandibles, nor did frequent examinations of the sea-

water

1850.

could p the sea these a from la this w assumes vessel i that th boundle easy pro a ship's during a bill, as v fulmar p entirely I have "krang' predilect

Loons
were fre
although
was not

of that

still I th

vanced, s

and ared aten ning, fair, four and could how-

P. I.

their
ng up
cially
ed to
such
to be
emain
but I
strong

e sea-

g over

n our

water with the naked eye enable me to discover what could possibly be their food. There can be no doubt the sea-water must contain animal forms upon which these and other birds, so often seen at a great distance from land in the Atlantic, feed; indeed, I consider this well proved by the luminous appearance it assumes when agitated, as in a storm, or even in a vessel in the dark; and I think it highly probable that the Fulmar scans the surface of the wide and boundless ocean for its food, which is rendered an easy prey in the miniature whirlpools and eddies in a ship's wake, and in the hollows of the rolling waves during a storm. The great strength and form of the bill, as well as what is known of the habits of the fulmar petrel, lead to the idea that its food consists entirely of animal tissues of the highest development. I have seen the Fulmar in thousands attacking the "krang" or carcase of the Greenland whale, and its predilection for the oily tissue and stinking flesh of that huge animal is quite familiar to me; but still I think the above opinion may be safely advanced, since it is based upon the oft-repeated observations of many individuals.

Loons (Uria Troile), and little auks (Alca Alle) were frequently passed in considerable numbers, although our distance from Iceland, the nearest land, was not less than three hundred miles, while we

were upwards of six hundred from our own shores, and eleven hundred from Cape Farewell and Green-They must have allowed themselves to be drifted to the southward by the prevailing northerly winds during the winter and spring months into a more genial climate, and, now that summer was approaching, they were again migrating to their old It occurred to me that their instinct would lead them into the track of the great gulf stream, which would enable them to get within the Arctic Circle without the aid of flight; for on account of the shortness of their wings and their great proportional weight, they are ill adapted to accomplish great distances. This idea requires to be confirmed by subsequent observations, although my experience, little as it may be, fully Early in the season in Davis bears me out in it. Strait, the little auk and the loon may be seen in myriads in the track of the current which sweeps from Cape Farewell to the northward along the eastern shore of the Strait; but, as it advances, and their young are fit for removal into the water, they betake themselves to the middle of the Strait, when, doubtless, the southerly-going current assists to carry them in that direction. If this happens every season in Davis Strait, there seems to me no reason why exactly the same should not occur in the North

1850.

Atlanti and so having between south-ea point of moves s and Eas unvisited mix wit stream o depositio Now, it tion east into one north or amount o would be position d

A larg seen follo ing the bo for a time, at interval with as n

that their

which ins

ores, eeno be orthinto was cold tinct gulf on the or on

apted
quires
s, alfully
Davis
een in

their

weeps
g the
s, and
they

when,
carry
season
n why

North

Atlantic Ocean, for it too possesses its northerly and southerly-going currents. The gulf stream, having traversed it obliquely, sweeps to the N.E., between Iceland and Norway, until it reaches the south-eastern point of Spitzbergen; at the western point of which the great Arctic current begins, and moves steadily to the southward between Iceland and East Greenland, and along the uninhabited and unvisited shores of the latter, until its chilly waters mix with or pass underneath the edge of the gulf stream off the island of Newfoundland, where the deposition of the well-known banks is the result. Now, it is obvious that birds, by shifting their position east or west even one hundred miles, will get into one of these currents, and be carried irresistibly north or south as the case may be, without that amount of exertion which, under other circumstances, would be necessary before such a decided change of position could be effected. It is very probable also that their food depends entirely upon these changes, which instinct will enable them easily to accomplish.

A large rorqual whale (Rorqualis borealis) was seen following the ship, now shooting a-head, crossing the bow, now dropping astern, and lost sight of for a time, and again coming up, with the fin exposed, at intervals of ten to twenty minutes, and passing us with as much apparent ease as if the ship had been

actually standing still; whereas, she was making good at least eight miles an hour. The whalers hardly ever succeed in capturing this huge animal: hence they rarely attack it. From its acuteness and velocity in the water, it baffles all their stratagems and dexterity. Its food consists chiefly of fish, of not very large size, I should suppose, from the closeness of the lamellæ of whalebone, which, by being hairy on the inner side, serve no other purpose than simply to strain its food when received into its capacious mouth.

The baleen of the rorqual varies in length from four to twenty-two inches, and very rarely attains two feet, the average length being about fourteen inches in an ordinary sized individual. Each plate is of a triangular form, and as the structure appears to consist chiefly of parallel fibres resembling coarse hair, cemented closely together, of which those of the outer edge are the longest, it is obvious that those of the inner edge vary in length from the extremity or point to the base or attached part, and expose their ruffled extremities, in the form of coarse black hair, to whatever is brought into contact with them.

From the extreme rapidity of this giant of the deep, one would be apt to expect to meet it in all parts of the North Atlantic, without at the same

time ass numbers to Amer British c most of t time, and whale see now engu coasts, an fisherman carry dev the entran along the upon the and comm banks ther for it requ on the old with all th stomach, i great abui habits of t the habits have never circumstance

ground.

whale has

I

king alers mal : and

.P. I.

gems
h, of
the
h, by
rpose

to its

from ttains irteen

late is ars to coarse ose of

s that m the t, and

t with

coarse

of the in all time associating with this fact the idea of great numbers; and so it is, for it is to be seen on passages to America, Davis Strait, Greenland, and on the British coasts; but it never occurs in "schools" like most of the cetacea. I never saw above two at one time, and generally only one. The empire of this whale seems to be the wide sea from shore to shore; now engulphing thousands of herrings on our own coasts, and proving highly destructive to the poor fisherman's nets; while, at other times, it is said to carry devastation into whole shoals of salmon, in the entrance of some of the rivers and harbours, and along the coast of Iceland; now deigning to touch upon the Greenland coast, it enters Davis Strait, and commits fearful havoc upon the fertile cod-fishing banks there. Its caprice seems to know no bounds, for it requires new ground, long before its resources on the old can possibly be exhausted, - surely, even with all the voracity of its huge mouth and capacious stomach, in a few days, and in the midst of such great abundance, it cannot be starved out. habits of the rorqual are so much at variance with the habits of the proper baleen whale, that they have never been known to associate, except when circumstances compel them to appear on the same ground. Like the rest of the cetacea, the rorqual whale has the cellular tissue, immediately beneath

the well-known epidermis, well filled with oily matter, which varies in thickness from four to eight or ten inches, and yields an oil which becomes solid at ordinary temperatures in the winter This is owing to a large premonths in Britain. ponderance of the solid constituents of animal oils, such as margarine and stearine, which ought to attract the attention of the soap manufacturer, and bring a fair price in the market. From the shortness and lightness of its baleen, and from not yielding above sixteen tons of oil, even in a large individual, this whale will never vie with the real baleen whale; but if its capture can be rendered as easy and safe as that of the other, I have no doubt a fair profit will arise to all parties who may engage in this noble sport.

April 22nd. — The weather still continued stormy, and there was much rain, but the wind was from about S. E., which suited us very well. The crew of each ship was divided into two "watches," the number of men being too small to allow of three, as is generally done in the whalers. When the weather happened to be stormy, no work could be conducted, except such as might be absolutely necessary for the sailing and safety of the ship; and those who had to be exposed to it, especially if there were rains, had strict orders to protect themselves, by using their

oil-cloth peared to been long then happ and gener perhaps eving there for remarkably of constitute removes the often observallayed the every thing remain five bable that

1850.

capabilities sail at leas "Sophia," wan hour, if generally is must acknow waited for "the "Sophiand her good

violence of t

which the f

By this

oily
eight
omes
inter
pre-

ht to the to the tand rtness elding ridual, baleen sy and

profit

noble

tormy,
s from
rew of
number
genereather
ducted,
for the
had to

ns, had

g their

oil-cloth jackets and trousers, of which they appeared to possess a good supply. Sea-sickness had been long over with all of us; but if any person then happened to be affected, it was very slight, and generally disappeared after a day or two, or perhaps even by going into the open air and remaining there for a short time. Sea-sickness is sometimes remarkably obstinate; or there is such a peculiarity of constitution that neither time nor violence of storms removes the aptness there is for this disease. often observed that dried fish, especially smoke-dried, allayed the violent retchings, when even brandy and every thing that could be taken were not allowed to remain five minutes in the stomach. It is very probable that this depends upon the creasotic principle which the fish receives in the process of drying.

By this time we were able to judge of the sailing capabilities of our ships. The "Lady Franklin" could sail at least one mile in the hour faster than the "Sophia," when going at the rate of nine or ten miles an hour, if the sea happened to be rough, which it generally is in the Atlantic, with strong winds. I must acknowledge that the idea "that we had to be waited for" was by no means comfortable to us in the "Sophia," when we were really doing our best, and her good spars were bending like reeds before the violence of the gale. The "Lady Franklin" always

appeared to roll and pitch very heavily, and to take a good deal more sea on board than the "Sophia;" this was owing to her having to go under easier sail, waiting for us coming up under a perfect press of sail, indeed as much as could be carried with safety. In her hull, in the symmetry of her rigging, and ropes, in the exact proportion of her masts and their rake, and in the beauty of her white widely-spread but neatly-cut and well-set sails, the "Lady Franklin" was certainly an object of great beauty and attraction, and, if possible, worthy of the mission on which she was sent. Hurrying on as if borne along on angels' wings, she deigns to wait for the "Sophia," as if the latter were actually requiring encouragement, to follow up in her work of humanity and love.

The monotony of our passage across the Atlantic was very much broken by keeping company; and when the weather permitted it, the ships approached so closely, that interrupted conversations could be carried on from time to time without the use of speaking-trumpets. Observations were obtained at noon and in the evening, and the latitude and longitude were found to be 57° 48′ N. and 30° 21′ W.

April 26th. — It must be acknowledged that our passage hitherto was remarkably quick, this being but our thirteenth day from Aberdeen, while we

were cros latitude days it w miles of which co sition tha current. winds a marked up expect to: care was o passes wer day the r variably te reckoning. Puffinus), arctica), k parrot" and addition to kittiwakes birds afford Davis Strai

Those of Arctic seas the distant really wond they had s

ake
ia;"
sail,
sail,
her
the
the
and
y an
sible,

urry-

leigns

tually

tlantic; and sap-

ithout
were
d the
48' N.

at our being ile we were crossing the fiftieth degree of west longitude in latitude 59° 45' N. During the three preceding days it was found that the ship was making twelve miles of southerly drift every twenty-four hours, which could be accounted for only by the supposition that we were in the track of the Arctic current. For example, with favourable easterly winds a course was shaped at noon for a point marked upon the chart, which we might reasonably expect to reach on the following day. The utmost care was observed in steering the ship, and the compasses were changed and corrected; but day after day the results were the same, and we were invariably ten or twelve miles to the southward of our Flocks of "cape hens" (Procellaria Puffinus), and occasionally the little puffin (Alca arctica), known to seamen by the names "sea parrot" and "tammy nory," were seen every day, in addition to abundance of loons, fulmar petrels, and kittiwakes (Larus Rissa). The presence of so many birds afforded a good proof that we were approaching Davis Strait, if not already in its entrance.

Those of the crew who had not before visited the Arctic seas could not keep their straining eyes from the distant horizon. They expected to see something really wonderful in an iceberg from the descriptions they had seen and heard; but, instead of floating

worlds, as their vivid fancies had so often pictured, I could imagine their disappointment on having pointed out to them as icebergs (which they really were) two masses which did not appear to be more than forty feet above the surface of the water. These icebergs were first seen in the afternoon about four o'clock; and, as night approached, and the wind carried us up the Strait, the orders "to keep a good look-out ahead" for fear of running foul of any that might lie in our track, were reiterated. The common seamen on board the whalers are all deeply impressed with the importance of the duty they have to discharge in dark and stormy nights in the entrance into Davis Strait, when they pass their anxious "watches" peering through the driving snow, groping about the slippery decks, or perched upon the lower or topsail yard of the foremast.

The narrow escapes, the encounters, and serious disasters of ships with icebergs are so well known, and so fully described, that even an inexperienced person can readily conceive the appalling dangers which one may expect to meet in the early part of the season in these seas. With all our careful surveys, correct bearings, well-projected charts, and beautiful lighthouses which illuminate the promontories, and mark out the positions of dangerous rocks and shoals on the British coasts, shipwreck

1850. DA

day occu Island, e miles to it meets month of "pack ice This space abide by in thousands ever chan violence, a chart, light but his own place is ind an adventu whaler of the homewa and whaleb was a dark, sea was ru that only do which the s and at the few iceberg and passed,

none had be

. I.

ed,

ng

illy

ore

ter.

out

ind

good

that

mon

im-

have

the

their

iving

rched

rious

own,

enced

ngers

part

areful

s, and

omen-

rerous

wreck

attended with considerable loss of life is of every-From Cape Farewell to Disco day occurrence. Island, extending to a distance of thirty to forty miles to the westward of West Greenland, where it meets the drifting "pack," there is, in the month of April, a space of water, generally free from "pack ice," equal in extent to 15,000 square miles. This space the intrepid navigator must enter, and abide by in pursuit of his noble prey, defying equally thousands of floating ice-islands, whose positions are ever changing, dark nights, and storms of terrific violence, and with impunity too, without survey or ehart, light or bearing, - in short without everything but his own dear-bought experience, which in such a place is indispensable. Captain Penny related to me an adventure which occurred on board the "Neptune" whaler of Aberdeen under his command, while on the homeward passage, with a valuable cargo of oil and whalebone, about this part of Davis Strait. was a dark, snowy, and stormy night in October, the sea was running high, and there was so much wind that only double-reefed sails could be shown, under which the ship was going about two "points" free, and at the rate of perhaps four miles an hour.

VOL. I.

few icebergs were seen in the fore part of the day

and passed, but as evening and night approached, and

none had been seen for a few hours, the idea obtained

that they had got through the "thick" of them. After passing a great part of the night on deek looking out, the captain went down into his cabin for a few minutes, when faithful Peter Murray, chief officer of the "watch" as well as mate of the ship, hailed him in a stentorian but mournful bawl, "We are on the face of an iceberg, sir;" meaning that they were so near, as to render escape impossible. As may be supposed, he sprung to the deck with the quickness of thought, and was at the post of danger in an instant. yards were braced up, and the ship sailed close to the wind, with some of the sails shaking and flapping uselessly, while the sea spray, from the towering cliffs of the iceberg, was falling in showers upon the deck, and every sound of human voice was completely drowned in the deafening roar of the waves dashing mercilessly against its hard and rugged sides. The "Neptune" was by no means a fast-sailing ship; consequently, hauling close to the wind stopped her way very much, and, from the great dimensions of the iceberg, it was very doubtful for some time whether she was to go clear of it; awful suspense! length the furthest extremity of it was observed, and the ship's bow was opposite to and soon past it: but now was the critical moment, for the eddy-wind and waves assisted no longer to keep them apart; it was evident even in the extreme darkness of the

4

night, ar were abo the ship far from yards sq and firm remptoril to be ins the stern boom, wh struck, an almost mi though all been lost out of its mind of th man had t

Had any the weathe stroke would callous as his earliest mild and a vidual in the ascend to that perilou

about to ha

em. okfew r of m in face near, osed, ight, The se to pping ering n the letely dashsides. ship;

ı. I.

s of the hether! At ed, and it: but ly-wind apart;

of the

ed her

night, and enveloped in the seething foam, that they were about to close. At length the main chains of the ship were opposite the corner of the berg, but not far from it; the main-braces were hauled in, and the yards squared, and the helm was put "hard up" and firmly secured; while the helmsman was peremptorily ordered to quit it, and the quarter-deck to be instantly forsaken: a few seconds more, and the stern was clear, but so near that the mizenboom, which projected eight or ten feet beyond it, struck, and sustained some damage. The escape was almost miraculous; but it must be allowed, that although all the rest had escaped, one life might have been lost by the boom breaking, or being knocked out of its place, had it not been for the presence of mind of the commander, by whose order the helmsman had to quit his post when the catastrophe was about to happen.

Had any part of the ship's hull or yards struck the weather side of the iceberg but once, the second stroke would have been the finishing one. Wild and callous as the hardy sailor inured to dangers from his earliest boyhood, may appear in the eyes of the mild and amiable on shore, there was not an individual in that ship whose grateful feelings did not ascend to Him by whom they had been saved in that perilous hour.

which was
cements
their com
in keepin
a wholeso
while it
would fin
who part
convinced
devote th
earnest, to
which is o
scamen we

1850.

As the was obtain the evenin vented obs reckoning is begun to a castward, c in violence quarter.

exchanged

April 29
were seen a
ward, but
us exceedin

April 28th, Sunday. - During the two preceding days, the weather was very stormy, but now it began to moderate, and the wind shifted from S.W. to S. E.; the sea, before rough and boisterous, was now assuming a more tranquil aspect, and the deep and heavy "ground swell," peculiar to the Atlantic, was arrested by small streams of ice to the southward, which we occasionally had to pass close to, on our passage up the Strait. In consequence of not having come to some arrangement about the Church Services, the two Sundays, since we had left Aberdeen, were allowed to pass, without attending to that most important duty. As it was fully understood before sailing, that the Book of Common Prayer should be in use in our Expedition, fifty copies were obtained and distributed among the crews of the two ships. At eleven o'clock all hands assembled on the quarterdeck; each had on his best clothes, and the strictest attention had been paid to cleanliness. The beautiful morning service of the Church of England was commenced and gone through, while there was not one present, whose conduct deviated from the devotional feeling that seemed to pervade the whole; each seemed to go away, when it was over, with a feeling of satisfaction in himself which no other duty, however faithfully discharged, could possibly produce. Much good might be anticipated from the practice

ì, Ì,

ing

gan

to

now

and

was

ard,

our

ving

ices,

were

t im-

efore Id be

ained

ships.

arter-

rictest Lutiful

was as not

devo-

vhole;

with a

duty,

oduce.

ractice

which was about to be commenced;—a practice which cements men and officers to one another, and all to their commander; and cannot fail to assist effectively in keeping up subordination on board ship, proving a wholesome check upon tyranny and disobedience, while it cultivates a brotherly feeling, such as one would find among persons involved in deep distress, who participate in each other's sufferings. I am convinced that, if commanders of ships would but devote themselves and their spare energies, in real earnest, to the best interests of their crews, the odium which is occasionally associated with the character of seamen would be removed, and their relaxed habits exchanged for better modes of living.

As the sky cleared up at noon, a meridian altitude was obtained which gave the latitude 62° 43′, but in the evening it again became overcast, which prevented observation for longitude; however, by dead reckoning it was 53° 57′. The barometer, which had begun to ascend, when the wind first veered to the castward, continued to do so, while the latter increased in violence, and appeared disposed to cling to that quarter.

April 29th.—Great numbers of towering icebergs were seen and passed as we proceeded to the northward, but very little drifting ice. The wind favoured us exceedingly, although at times it was very squally,

## 22 SNOW-BUNTINGS ALIGHTING ON BOARD. CHAP. I.

and accompanied by dense showers of flaky snow. In one of the squalls several snow-buntings (*Emberiza nivalis*) were seen; some of them succeeded in alighting on the ship, while the others were blown to leeward, and lost sight of among the driving snow. One of them was found dead upon the deck: the poor thing had likely died from fatigue and hunger—most probably the latter, for its gizzard contained nothing but a few particles of grit, which would yield but little nourishment to its weary limbs in the face of the pitiless storm. The sun appeared at times, and enabled us to ascertain the latitude, which was 64° 48′, about the parallel of Fiske Fiorde, and the longitude being about 54°; in the evening we saw the bold and rugged land of West Greenland.

PASS

Severe Gai

Water of Icebergs, Food of the open Water of the northwaith Letter Faunce Bay. — 7

Animals. -

beset in the

April 30th
we experi
to "heave
icebergs tl
The weat
even near
thick and
to rise af
cleared up

resumed, aspect. I and overha P. I.

ow. nbeded own

w.

the nger

ined

ould

ı the

imes,

was

d the

saw

## CHAP. II.

## PASSAGE FROM REEFKOLL TO NORTH-EAST BAY.

Severe Gale on the Arctic Circle.—Icebergs numerous.—Depth of Water on Reefkoll Bank.—Supposed to be a Deposition from Icebergs.—Cod-fishing.—The Food of the Cod and Halibut.—Food of the White Whale.—Approach the Pack Ice.—Extensive open Water, and its Causes.—Reasons for attempting a Passage to the northward early in the Season.—Arrival at Leively.—Landing with Letters.—Disco Island.—Its volcanic Origin.—Hare Island.—Faunc and Flora of Disco.—Deer abundant.—In North-east Bay.—The Difficulties experienced in navigating it.—Marine Animals.—Seals.—Among the Whalers.—First Saturday Night beset in the Ice.

April 30th. — As we were crossing the Arctic Circle, we experienced a very severe gale, which forced us to "heave to," owing to the immense numbers of icebergs that lay in the direction we had to follow. The weather happened to be very thick, and objects even near at hand were very ill discerned through the thick and drifting snow. The barometer continued to rise after the gale began to moderate, the sky cleared up, and, when our course up the Strait was resumed, everything around us put on a cheerful aspect. Hundreds of icebergs, with pinnacled tops and overhanging cliffs, streams of ice much broken-

up, and the impenetrable pack in the middle of the Strait, could be seen all moving imperceptibly into a warmer climate; while large flocks of loons and eider-ducks were led by instinct to set their faces upon high northern latitudes, into which they were attracted by the "swelling curve" of the returning sun.

It would be impossible to estimate the numbers of these birds that were seen and passed, as we crossed a well-known bank off Reefkoll (or Riscoll, in the Danish language), where, doubtless, they can find abundance of food to fatten them, before "pairing off" to the cliffs and islands, at the commencement of the breeding season. The depth of water on the bank varies from fifteen to fifty or sixty fathoms, appearing to deepen gradually from the shallowest part, which runs parallel to the adjacent coast; and, as one can readily suppose, icebergs and drifting ice are detained on and around it, although the former are not equal in height to those seen in deep water, in other parts of the Strait. Its situation is probably the point of junction of the eastern-northerly, and western-southerly currents. The effect of such a meeting would be the deposition of substances borne along by the water. Icebergs and coast-ice, seeking southward, would be arrested or delayed in the eddy, and their precious loads of mud

and angi pebbles, result of extent a to a leve and follow the proce this bank of deposit thousands in its ger adjacent s would now on either s reaching th have his wh in the irreg the western presents lit irregularitie direction o but its exa of May, an carried on advantage. haul up up

four hours.

the ato and aces were ing

II.

s of ssed the find off" the bank pearpart,

r are r, in pably , and such ances

d, as

e are

st-ice, layed mud

and angular fragments of rock as well as rounded pebbles, would be precipitated to the bottom, the result of which would be, a bank increasing in extent and height, until its surface would rise to a level a little below the surface of the water, and following the direction of the eddy, in which the process of deposition commenced. Supposing this bank not to be the result of this sure process of deposition, which may have been going on for thousands of years, but an elevation resembling in its general features the land on either of the adjacent shores of Davis Strait, the sounding line would now stop at fifteen fathoms; and half a mile on either side it might run out two hundred, before reaching the bottom; and the intrepid whaler would have his whale-lines cut or broken, by being entangled in the irregularities of its surface, just as happens on the western shore of the Strait, where the bottom presents little else than a solid rock, with all the irregularities of the immediately adjoining coast. The direction of this bank is from north to south; but its exact extent is very ill-defined. In the end of May, and in June and July, cod-fishing can be carried on in this part of the Strait with great advantage. I have known four lines, double-hooked, haul up upwards of six hundred fish in the course of four hours. The lines were many times not per-

1850.

thorough happened

tried; bu

out, it is

appreciate

the superi

on Reefko

naturalist

the voraci

their food

lections of

chiefly of

also, of M

which the

greatest pa

other fish,

of their stor

weltered in

struggles.

There i

It is ge every season southerly 1s even in the cutting a he line. This

mitted to reach the bottom until they had hooked the fish, and required to be hauled in. (Hippoglossus vulgaris) is also very abundant. cod-fishing vessels, which visit Davis Strait every season, use the halibut to bait their hooks; but the half of what is caught cannot be required for that purpose; so that this fish often comes in for the fishermen's food, while fresh, or it is thrown over-We have great reason to regret, that it is not in our power to establish curing and drying stations along the coast; for, were this practicable, the excellent fish, with which those seas abound, could be brought into our markets at a higher remuneration, than fish similarly cured on the coast of Newfoundland. Some of the numerous islands along the coast are particularly well adapted for this purpose; the sanction of the Danish government would be easily obtained, as it would not at all interfere with the settlements along the west coast of Green-It often occurred to me that the ships, after killing and salting forty thousand, or as many codfish as could well be taken, might "seek across" the Strait to its western shore; this might be reached in a day, or two, according to the state of the ice, and in this case they could engage in drying the fish and preparing it for the market, before ed out The ery the

II.

that
the
verit is
ying
able,
ound,

r reust of
along
purwould
erfere

after
y codcross"
ht be
tate of

n drybefore thorough saturation with salt could possibly have happened. I do not think this plan has ever been tried; but until some such system be fully carried out, it is very improbable we shall be able fully to appreciate the importance due to Davis Strait, and the superiority of the fish frequenting its banks.

There is little doubt that a dredge, used carefully on Reefkoll bank, would amply repay the toil of the naturalist; for where great shoals of fish, especially the voracious cod, are met with, there also must their food be in great abundance. From my recollections of a voyage in 1846, I think this food consists chiefly of Crustaceans and Annelides, and perhaps, also, of Mollusca belonging to several genera, of which the Doris, Syllis, and Crangon constitute the greatest part. They may, and doubtless do, devour other fish, but I could never see any in the contents of their stomachs which were discharged, when they weltered in scores upon the deck, in their dying struggles.

It is generally believed that this fish migrates every season, into this part of the Strait from a more southerly latitude; but some are of opinion that even in the depth of winter they can be obtained by cutting a hole in the ice, and putting down a baited line. This opinion, however, was not borne out by

our experience this season; for our lines, although very carefully attended to, proved quite unsuccessful: and this we accounted for by the supposition, that the season for their return had not then arrived. As the beluga, or white whale (*Delphinus albicans*), was very numerous at this time, so also, it may be said, was their food, which is essentially fish, and, as some say, the cod.

The teeth of the white whale are ill adapted for mastication, as they are entirely prehensile; hence, a large fish like the common cod, even although below the ordinary size, would be an unmanageable morsel in its narrow gullet. Morcover, when the cod-fishing banks are teeming with myriads of the finest fish, the white whale is not to be seen near them; for, long before that time, it has proceeded far to the northward, where the genus Morrhua is never seen, but where its place is occupied by another and a closely allied genus, the Merlangus, which, I believe, constitutes the principal food of several species of seal as well as of the white whale.

It was very pleasant to see "schools" of white whales passing close to the ships, and appearing not to feel the least alarm from a very close approach. Their pastime seemed to engage all their attention. I often thought they would strike the ship's

head and and, in a surface so old and darker co in the watheir enjoywere then if the habstant enjoygroups of ear of the

above twen from time veloped in a before the e ward was malso be seen Penny's insto keep with fast ice along sometimes s

as with the

May 1st.

igh ul: hat red.

11.

ns),
y be
and,

for ence, ough eable the

f the near eeded

tua is
d by
ingus,
od of

hale. white g not roach

ention. ship's side or stern; but the slightest deflection of the head and body carried them underneath the bottom, and, in a few minutes, they again appeared at the surface several hundred yards before us, where the old and young, the latter distinguished by their darker colour, moved on as if their rapid progress in the water and their sudden evolutions increased their enjoyment. There can be no doubt they were then in quest of food, as they always are; but if the habits of any creature yield a life of constant enjoyment, surely it is so with the frolicsome groups of these animals, with which the eye and ear of the Arctic voyager become as familiar almost, as with the sea around him.

May 1st. — At noon the latitude was found to be 67° 30′, and our distance from the land was not above twenty miles. It could be seen very plainly from time to time, although occasionally it was enveloped in dense clouds, which were drifting rapidly before the easterly wind. Our course to the northward was midway between the "pack," which could also be seen, and the land. According to Captain Penny's instructions, it was necessary to endeavour to keep within sight of the pack ice to scaward, and the fast ice along the land. The extent of open water was sometimes so great, that, to avoid losing our view of

the middle or pack ice, our distance from the land had to be considerably increased. Many were our conjectures as to the cause of so much open water, the general opinion being that the season was unusually early, although of this no person could be certain, for the ice in this part of Davis Strait shifts so rapidly with a gale, that an inexperienced person would be apt to think it had sunk, and not drifted out of sight. It often happens that one or two south-westerly gales, followed by northerly and easterly winds, leave a great extent of open water in the Strait from the Arctic Circle, up as far as the 70th degree of latitude, beyond which there will scarcely be anything but an impenetrable barrier of ice both in the form of "pack" and fast ice; the latter varying in extent according to the conformation of the adjoining coast and the period of the spring, whether late or early. A south-west wind eases the pressure of the ice at Cape Walsingham, where it is generally very close in spring, and causes a complete blockade at the north end of Disco Island, while the sea, from this point down to Holsteinberg, becomes more or less encumbered with loose drifting ice, which the first easterly or northeasterly breeze will drive out of the narrow part of the Strait, and considerably to the southward, with1850. RE

out effect ice off th With thi extent of the whale off South May, for whales w chances of diminished ing the "n has dissolve the west si advantage Bay. It w ties will be

north at a r

ice" breaks

sons differ

the ice on t

differences,

other natur

phenomena,

at the sam

rivers swell

is it, that

1850. REASONS FOR AN EARLY NORTH PASSAGE. 31

II.

ind

our

the

ally

ain,

S0

rson

ifted

two

and

er in

s the

will

ier of

; the

orma-

f the

wind

gham,

causes

Disco

o Hol-

with

north-

part of

, with-

out effecting the slightest possible change upon the ice off the north end of Disco and Hare Island. With this in view, it is easy to account for a large extent of open water here. As a general rule, the whalers do not like a great extent of open water off South-east Bay and Disco in the first week in May, for the reason, that their attempts to capture whales will generally be unsuccessful, and their chances of an early "north passage" will be greatly They may, however, succeed in rounding the "middle ice" after the ice among the islands has dissolved where it formed; but their arrival on the west side of the Strait will be too late, to take advantage of the early visits of the whales to Pond's It will be seen afterwards, that these difficul-Bay. ties will be greatly obviated by beginning to "seek" north at a much earlier period, and before the "land ice" breaks up close in with the rocks. sons differ in Greenland as well as in Britain, and the ice on the seas there will be influenced by these differences, in the same way as our rivers, and many other natural objects depending upon meteorological phenomena, do not always present the same features at the same time every year. As certain as our rivers swell every season and again subside, so certain is it, that the ice in Davis Strait assumes such positions and undergoes such changes as will enable ships to make a passage to the northward, between the loose ice in the middle of the Strait and that which is fast to the land along its eastern shore, if they but lay themselves out exclusively for that special object, and be on the spot in time to embrace the earliest opportunity. For an early passage I do not think there are many opportunities, but still they are as certain in the month of June as in the month of August, if not much more so, while in July it is a hap-hazard sort of business which cannot be depended upon. It will be seen, by consulting Dr. Scoresby's table of the times of passing the middle ice by the whalers, that in sixteen out of twenty-nine years the ships crossed in July, in eight years in June, while in only four years did they cross in August; and it will be a proper inference to draw from such a table, that in July there are the best chances of getting through Melville Bay and round the "middle ice." But in coming to such conclusions, it will be proper to bear in mind, that the whalers remain on the outlook for whales between the 65th and 71st degrees of latitude until the 20th of May, and even later, thereby missing in all probability the most favourable opportunity which is afforded throughout the whole season

1850. RE

for mak

desired sume the to Sir ! very litt very irre tides, and which ru of the or During numerous become fr of ice, the the outsid the eastern the driftin return of begins to about; and as 73° 30' over it, ar Now, it wi conducted is reduced firmly fixed position in

VOL. I.

for making a quick and safe passage in the so much desired direction. From latitude 67°, where I presume the land ice begins to jut out into the Strait, up to Sir Thomas Smith's Sound, of which we know very little, the west coast of Greenland presents a very irregular edge to the advancing and receding tides, and in some parts there are deep bays and fiords, which run fifty miles at least to the eastward of some of the outlying islands and prominent headland During the long Arctic winter these bays and numerous indentations, with one or two exceptions, become frozen over, and present one continuous sheet of ice, the free edge of which, being on a line with the outside of all the islands and headlands, becomes the eastern boundary of open water between it and the drifting ice in the middle of the Strait. On the return of spring and summer, the ice in the bays begins to melt away, break up, and drift loosely about; and before the middle of June, as far north as 73° 30', it becomes so weak, that men, walking over it, are in constant danger of falling through. Now, it will be very clear that navigation cannot be conducted with the same facility, when the land ice is reduced to a rotten "pack," as when it was a firmly fixed floe, which could not fail to maintain its position in spite of the strongest north-easterly gales, VOL. I.

n. II.

nable ween that

ore, if that

brace

e I do

as in while which

en, by

hat in

r years per in-


n July sh Mel-

But in to bear

look for latitude

thereby oppor-

e season



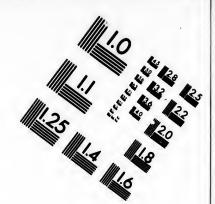



IMAGE EVALUATION TEST TARGET (MT-3)



Photographic Sciences Corporation

23 WEST MAIN STREET WEBSTER, N.Y. 14580 (716) 872-4503 STATE OF THE PROPERTY OF THE PARTY OF THE PA



34 REASONS FOR AN EARLY NORTH PASSAGE. CH. II.

which, in their turn, would remove the "middle ice" ten or fifteen miles from it.

In the month of August the top of Baffin's Bay may probably be reached without touching or even seeing a bit of floe ice, but there are also equal chances of being then beset in an extensive field of ice, in which a ship may drift helplessly about, and be frozen in for the winter. Far be it from me to advise the intrepid whaler what course to pursue, for Davis Strait and the Greenland seas are his domain, and no one knows them better than he does; but still I cannot help thinking, and for good reasons too, that the great chances of making a quick "north passage," and getting early into Pond's Bay, are well worthy of the risk of losing a few chances of a whale or two in the "east water."

May 2nd.—During the early part of the day we stood pretty far off, and had gained a tolerable northing, for the wind was easterly; when the ice was reached, a few tacks were made along its edge, and then we stood in towards the land, which I suppose was not less than twenty miles distant. Loons and eider-ducks (Somateria mollissima) were very abundant on the water, and all seemed to have set their faces to the north. There were not many icebergs in this part of the Strait,—perhaps one could count twenty or thirty from the deck,—but a great

many mele vation

Towar
Leively,
Disco, an
Although
seemed to
appeared
could con
They care
give them
purses, fo

they had r

Captain
to leave le
weather an
Strait, but
"North Strait
John Fran
settlement;
Sub-Gover
to be the un
not fail to ex
prevails am
Farewell to
an ample re
at the settlement

i. II. ice"

Bay even equal field bout, m me

does;
easons
north
re well
whale

is do-

day we blerable the ice is edge, which I distant.

a) were to have of many ne could

a great

many more were seen, from the Crow's Nest, at an elevation of about ninety feet.

Towards midnight we were within two miles of Leively, a Danish scttlement on the south end of Disco, and a number of Esquimaux came off to us. Although their dresses were very filthy, and there seemed to be little regard paid to cleanliness, they appeared to be a lot of hearty-looking fellows, who could conduct themselves very respectably indeed. They cared very little for anything that we could give them, and with the exception of a few tobacco purses, for which they took cotton handkerchiefs, they had nothing to barter.

Captain Penny and several others went on shore, to leave letters and make inquiries respecting the weather and the probable condition of the ice in the Strait, but more especially respecting H. M. S. "North Star" and the missing Expedition under Sir John Franklin. The Governor was absent from the settlement; but we were kindly received by the Sub-Governor and his lady, who, although it happened to be the untimely hour of one in the morning, did not fail to exhibit that high sense of hospitality which prevails among the Danish settlers from near Cape Farewell to Uppernavik. We were entertained with an ample repast, consisting of coffee, bread (baked at the settlement), excellent Danish butter, fish,

quite fresh (halibut), and venison equalling the best that ever came from Braemar, Aberdeenshire.

The Danes were very glad to learn that there had been a cessation of hostilities, even for a time, between their much beloved country and the Prussians and Germans, in the war about the disputed territory of Schleswig. We were informed by the Sub-Governor that the winter had been rather severe, and that the wind prevailed lately from about east, which he said had been the cause of the Strait being so clear of ice at its lower part. Captain Penny made inquiries whether he could get one or two Esquimaux, at Leively, to accompany the Expedition; but the inducements he held out were insufficient to prevail upon the Innuit to leave their fond homes. could have got some dogs; but, at present, he declined taking any, in consequence of not having food for them, trusting that as many as might be necessary could be obtained at some of the most northern settlements.

After remaining about an hour and a half on shore, we came off to the ships, and in a few minutes our widely spread sails hurried us along before a smart southerly wind, which began to "come away" about midnight.

Disco Island is situated on the 70th parallel of north latitude; its greatest length, from N. W.

1850.

to S. E., its bread is separal called the Bunke I to twelve about eignification and the by boats, south end portion of been esta

miles to the composed, pick up gratrudes through In the fior water, and has gone I north side denly, to a and, to the

which its i

This po

best

. II.

had veen and ry of ernor

the

said
of ice
uiries
ax, at
t the

pre-

He ne deg food necesrthern

shore, tes our smart about

parallel N. W. to S. E., is about eighty-five or ninety miles, and its breadth not much more than fifty miles. It is separated from the Greenland coast by a strait called the Waigat, which runs between it and the Bunke Land, and varies in breadth from eight There is a second strait, to twelve or fifteen miles. about eight miles in breadth, called the Malegat, which runs east and west between its northern extremity and an island, called Hazen or Hare Island. A small fiord, which in many parts is only navigable by boats, runs tortuously to the eastward through the south end of the island, and nearly isolates a small portion of it; on this the settlement of Leively has been established, on account of the conveniences which its insulated position affords.

This portion of the island is very low, appearing to resemble the Whale-fish Islands, which are but a few miles to the southward, and the rocks, of which it is composed, are of the hypogene formation: one can pick up granite and gneiss, wherever the rock protrudes through the snow, all round the settlement. In the fiord, too, the same rocks appear above the water, and often detain the drifting ice after the tide has gone back. Immediately on the opposite or north side of the fiord, the island rises, almost suddenly, to an elevation of about one thousand feet; and, to the north-east of the settlement, it is in many

parts altogether inaccessible. The rocks never overhang, but they frequently ascend perpendicularly, and present a succession of steps, which at once conveys an idea of their volcanic origin. Viewing the island from a distance of ten miles to the westward, it appears to be made up of a number of truncated cones planted so closely together, that the bases of all meet, some at the level of the sea, bounding long and winding valleys, and others at every intermediate point, until the top itself is reached. waters around it vary in depth very much, as can be easily supposed from the nature of the rocks on which the island rests. In Disco or South-east Bay, icebergs two to three hundred feet in height may be seen drifting into Davis Strait, on either side of the Whale-fish Islands. In the Malegat and Waigat, I have seen whole clusters of these floating islands, drawing from one hundred to two hundred and fifty fathoms, moving to and fro with every return and recession of the tides. I looked very earnestly for grooves and scratches left by icebergs and glaciers in the rocks, but always failed to discover any. If there have been any, the disintegrating action, which goes

In the afternoon we were within a few miles of Hazen or Hare Island. This island is rather flat on

on so rapidly in the Arctic Regions, must have defaced

them long since.

1850.

Malegat, the wate gradually north end

at the nor

I believe in seams settlers as great extended extended even by the seams of the sea

The hig

Islands r limited. I throughout months rei appear freq the valleys of the latter Land durin credible. I a number of deep fiords several hun

er-

1850.

nce ing estrun-

ding ater-The an be which

drifte-fish
seen
from
homs,
ession

bergs

n the there n goes efaced

les of Aat on the top, although on three of its sides—to the Waigat, Malegat, and Davis Strait—it descends abruptly to the water's edge; but on the north side it slopes down gradually, and makes the ascent very easy. The north end of Disco slopes in a similar manner at its north-western point, but exactly the opposite obtains at the north-eastern.

I believe coarse coal, or anthracite, has been found in seams in those two islands, both by the Danish settlers and the whalers, but probably not to any great extent; for were it so, the Danish directorship would not have whole ship-loads of coals exported every season to the Greenland settlements.

The high northern latitude of Disco and Hare Islands renders their Flora and Fauna very limited. Ptarmigan and hares are very abundant throughout the whole year; and during the winter months reindeer cross the Waigat on the ice, and appear frequently upon the remote heights, and in the valleys of Disco, in great numbers. The numbers of the latter, which the Esquimaux kill, on the Bunke Land during the summer months, are altogether incredible. I have heard on the best authority, that a number of natives, having gone up some of the deep fiords to some highly favourable locality, shot several hundreds for the sake of their tongues alone,

after they had filled their luggage boats with the skins and flesh of those animals; and this is by no means an unfrequent occurrence. They kill fewer during winter, and would then be glad of the carcases they had left to bleach in the weather, on the rugged slopes of the hills sixty to seventy miles inland. The creeping willow and black crowberry (Empetrum nigrum) are the largest plants met with, and, although growing most luxuriantly on the southerly exposed slopes, they appear in very humble contrast with the noble and lofty white fir trees (Pinus Abies) of Norway and Siberia, although the latitudes of the latter are much higher than that of Disco.

As night approached, the wind ceased to blow so keenly, but still there was enough to give the ships steering way. North-east Bay, an extensive inlet, had to be crossed before we could advance to the north-ward. The ice in it was found to be in the form of a loose pack, with the exception of from ten to fifteen miles at the very top, where it was still continuous with the land. We had great reasons to regret that we were not here earlier, when the ice was permanently fixed from side to side: even two or three days might have made a great difference to us. It was very plain to Captain Penny, that the land ice must be followed right round it, making a circuitous passage of a hundred miles instead of not more than fifty miles, the distance

from Ha which cou the ice w

North-

miles in Svartehul N. W. very deep hundred hundred fa changing fields of ice was at one a good and of late yea It is very cannot be s undergone sary for the captains to they have b year, until one of their

In endea this, when i are encount one of its si the no wer

. II.

The n niough posed h the Norlatter

ow so

ships
inlet,
northn of a
fifteen
s with
nat we
nently
might
plain
llowed
andred

stance

from Hare Island to Svartehuk (Black Hook), and which could have been very easily accomplished, when the ice was still unbroken.

North-east Bay is at least one hundred and twenty miles in depth, if the top of Omenak Fiord and Syartehuk be considered its boundaries to S. E. and The tide in it is very rapid, and the water is very deep; hundreds of icebergs, upwards of two hundred feet high, and requiring at least three hundred fathoms water to float them, may be seen changing their positions, and ploughing up whole fields of ice, under the influence of the tide alone. It was at one time a famous resort for whales, and many a good and large whale has been captured in it, but of late years it has been almost entirely deserted. It is very difficult to account for this fact. cannot be supposed that the food of the whales has undergone such a change as would render it necessary for them to shift their ground. All the whaling captains to whom I have spoken on the subject, think they have been hunted off the ground from year to year, until now they are in a manner alienated from one of their most favourite haunts in the whole Strait.

In endeavouring to circumnavigate such a bay as this, when it is full of drifting ice, great difficulties are encountered, for the wind, which might suit on one of its sides, is exactly the opposite on the other two sides. For example, a south wind will open the ice along its southern shore, but it only does so by pressing it harder at the other two sides. However, when ships succeed in reaching the north side it is considered that the battle is fairly won, for then the first northerly wind sets them clear if they can avoid being carried away in the loose drifting ice.

Three or four whalers were seen late in the evening, and they seemed to be all seeking their way north among the ice, as the narrow lanes and "leads" would permit them. They did not appear to be in chase of whales, although certainly among such favourable "streams" of ice they would have been very glad to see them, and get fast to them.

The sea was very smooth, and there was not the least perceptible swell. It teemed with Acalephæ; the genera Medusa, Cydippe, and Cyanea were seen in the greatest abundance; and nothing could exceed the beauty of the prismatic colours and rapid ciliary motions of Cydippe pileus and Cydippe cucumis, or the graceful motions of Dionæa glacialis. The common seal (Phoca vitulina), and occasionally the bearded or great seal (Phoca barbata), and saddlebacked seal, which is exactly the same species as the Phoca Greenlandica (there being no difference between them, except that the fur of the one is

of a ligh frequentl and com the ship taining or seen raisii eyes upon and shorte shot, it we awkward walruses i one or ty the Strait. numerous single spec rous in the Strait, but

Towards wind veered all the apperent of a reg of the bay, ice if no lar the direction

an infinitesi

May 4th.

o by ever, it is n the

P. II.

north leads"
be in such been

tot the lephæ;
were
could rapid
coucucacialis.
ionally
saddle-

species differe one is

of a lighter colour than that of the other), were frequently passed, reposing with the utmost safety and comfort on their frozen bed. If at any time the ship happened to be very near a small floe containing one of these seals, the wary creature might be seen raising its head, and directing its large watchful eyes upon us as the distance from it became shorter and shorter; and generally, before we were within rifleshot, it went plump into the water, after a few very awkward hobbles on the ice. I did not see any walruses in North-cast Bay at this time, although one or two had been seen since we came into They are not one hundredth part so the Strait. numerous as the seals, - I may almost say as any single species of seal. They are much more numerous in the seas around Spitzbergen than in Davis Strait, but even there the proportion to the seals is an infinitesimal fraction.

Towards midnight the sky became overcast, the wind veered a few points westerly, and there were all the appearances of an approaching fall of snow, if not of a regular storm. We stood in for the bottom of the bay, with the expectation of reaching the fast ice if no lanes or "leads" would afford a passage in the direction of Cape Cranstown or Svartehuk.

May 4th. - About six o'clock in the morning we

came up with several whaling ships which, like ourselves, were anxiously waiting to get into a large open water off the Black Hook, where they expected to capture a few whales; but the westerly wind had brought the loose drifting ice into the bay, and into the closest contact with the "land" or fast ice on its north-eastern side; so that to advance a mile further was utterly impossible. As our sole object was to get north as speedily as possible, Captain Penny thought the best thing that could be done, under the circumstances, was to get to the eastward, as far as the drifting ice would allow, and there remain beset at the land ice or in open water, as the case might be, until a shift of wind or the tide in calm weather would open the ice, and allow us to advance in a northern direction. whalers, however, did not accompany us in this step, expecting, and properly enough too, to fall in with whales in the entrance of the bay, or to the westward of Hare or Disco Island, where they could sail about between the ice in the offing and the land. Before noon our two little ships were for the first time closely beset at the land ice about fifteen miles off Niakornak, a small Danish settlement which is subject to the governorship of Omenak or Four Island The rudder was unshipped, lest the pressure Point. among the ice might injure it, and it was slung across

the ship's side. Th about five less time, pressure is

FI

The win and there flaky snow towards no siderably, and the snow could be a except a sn large floes, filled up, ar flocks of loo

This was

ice, and, as
they are, or
remembered
thus far up
weeks. To
was very s
flections; bu
of the seasor
and other d
pose that or

the ship's stern, or removed to the level floe alongside. This is an operation which generally occupies about five to seven minutes; but frequently much less time, according to the rapidity with which the pressure is coming on.

The wind blew keenly from west or north-west, and there was a constant falling of dense, soft, and flaky snow during the greater part of the day; towards night, however, the wind moderated considerably, but the sky always continued overcast, and the snow was falling thick around us. Nothing could be seen but ice and snow in all directions, except a small triangular space of water which two large floes, meeting at an angle, prevented being filled up, and where we had some sport with several flocks of loons which frequently visited it.

This was our first Saturday evening among the ice, and, as is customary among seamen wherever they are, our friends at home were then fondly remembered. The passage across the Atlantic and thus far up the Strait had occupied but three weeks. To have advanced so far in so short a time was very satisfactory, and produced pleasant reflections; but owing to the apparently advanced state of the season, from the condition of the ice in this and other deep bays, we had every reason to suppose that our arrival had been at least one week

ourlarge ected wind

P. II.

, and
st ice
mile
object
aptain
done,

e eastv, and
water,
or the
e, and

to fall to the y could he land. he first n miles

r Island pressure g across 46 FIRST SATURDAY NIGHT IN THE ICE. CHAP. II.

too late; and even the most sanguine among us could not indulge for a moment in fond expectations that our passage north and round the "middle ice," after crossing Melville Bay, the king of bays, would be early or easy.

PASSA

Young Ice .. their Holes Esquimau: -Fearful the Ice. of Icebergs Wind. \_ 7 - Stones f - Long-ta large Size. able Wind. Met by the Ptarmigan. Putrefaction prekensile. -Infusoria fe -" Sophia

May 5th, a of yesterda mid-day w settled dow into view.

of the Coast son's Hope. — Upperna could
that
after

AP. II.

## CHAP. III.

## PASSAGE FROM NORTH-EAST BAY TO UPPERNAVIK.

Young Ice. - Intense Frost. - Parhelia. - Closely beset. - Seals at their Holes; Attempts to shoot them. - Ill Success of the Whalers. -Esquimaux on Board. — Their happy Condition at the Settlements. -Fearful Disasters among the uncivilized Esquimaux. - State of the Ice. - Slackening. - Swell perceived. - Ships get clear. - Forms of Icebergs, and their Size. - Access to the Northward. - Southerly Wind. — Taking the Pack. — Violent Pressure. — Ships in Danger. - Stones found on Icebergs. - The Arctic Fox at Sea. - Ice opening. -Long-tailed and Eider-Ducks; their Food. - Entomostraca of large Size. - Moored to an Iceberg. - Loss of Rudder. - Favourable Wind. - Open Water. - Birds flying north. - Sea Storm. -Met by the Ice. - Passage close in Shore. - Volcanic Rocks. -Ptarmigan. - Arrival at Proven. - Capture of a White Whale. -Putrefaction early in the amphibious Mammalia. — Teeth of Beluga prehensile. - Esquimaux adrift. - Cruelty to Esquimaux Dogs. -Infusoria found under peculiar Circumstances. — Colour of the Sea. - "Sophia" falling behind. - Proven. - Brown Slime - Character of the Coast. - Home-Sick Esquimaux. - Intense Heat. - Saunderson's Hope. - Loons, and their Eggs. - Abundance of open Water - Uppernavik.

May 5th, Sunday. — The stormy weather and snow of yesterday gave way to better weather, and before mid-day we could see the sun, as the dense clouds settled down, and the clear blue sky beyond came into view. The land all around could also be seen,

except where it happened to be enveloped in a whitish mist, which sometimes covered like a blanket the tops and sides of the snow or ice-clad hills. temperature of the air fell considerably below the freezing point of water, and there was a young formation of ice on the surface of every drop of water that could be seen around us, which cemented the loose ice closely together, and made walking among or over it very safe. The thickness of the floe which had not yet shifted its position, was about four feet; but it varied, being much thicker in some parts, owing to overlapping when in a young state, and subsequent congelation. The thickness of the pack or drifting ice varied still more; for in some parts one would meet with it ten to fifteen feet thick, and in other parts, perhaps, not more than two or This was undoubtedly owing to very three inches. recent pressure. Pressure among ice facilitates the thawing process, when it happens during the summer or autumn months: the breaking up and reducing to fragments expose a much larger extent of surface to the action of the sea, and to the rays of the sun, than could have been exposed in the originally solid and continuous floe.

In the evening a hard frost set in, which we feared would continue for some time, for the weather had a very settled appearance. Towards midnight, when

the sun w possessing thin film obscured while the clouds or in every d curred to certaining the surface head; the shade, indi ference, wh reverse of, count for, from the de ness from t over the ma by supposin still the pov its weight v in a stratur sea-fowl flyi cause; but tation to as ture in the s

VOL. I.

n a
nket
The
the
forvater
I the
mong

III.

floe about er in young less of a some thick, wo or by very es the lucing

feared had a when

urface

e sun,

v solid

the sun was getting very low, two beautiful parhelia, possessing all the prismatic tints, were seen, as a thin film of frozen vapour pervaded the horizon, and obscured our view of the land at the base of the hills, while their summit, which was rarely free from clouds or mist during the day, could now be traced in every direction with the utmost precision. It occurred to us that there might be some interest in ascertaining the difference of temperature of the air at the surface of the ice, and at the top-gallant masthead; the thermometer at the "Crow's Nest," in the shade, indicated  $+8^{\circ}$ , and on deck  $+2^{\circ}$ . This difference, which was much greater than, and exactly the reverse of, what we expected, we endeavoured to account for, by the entire absence of the sun's rays from the deck, while they beamed with great brightness from the rugged land to the northward, exactly over the mast-heads. It might also be accounted for, by supposing that the frozen surface of the earth had still the power of imparting cold to the air, by which its weight would be increased, and it would remain in a stratum along the horizon. I had often seen sea-fowl flying high and low, without any apparent cause; but now I would be disposed without hesitation to assign the reason to difference of temperature in the strata at different elevations.

VOL. I.

1

May 6th.—The weather was remarkably clear and pleasant. With the exception of a few white clouds on the horizon, the sun performed his daily round upon a cloudless sky. There appeared no signs whatever that our release would be early; for ordinary weather could hardly open the ice, which had been set together so closely. The wind would require to blow with considerable force from east or north-east, before we could look forward to getting clear of the incumbrance which surrounded us on every side. A good opportunity was afforded by this delay for preparing the ships for the navigation of ice, which might be too close for sailing. Ice-anchors, warps, and tow-lines were got ready; and as we might expect calms, in the absence of steam, our boats were put into an efficient state for towing.

pect calms, in the absence of steam, our boats were put into an efficient state for towing.

A few seals were seen on the ice between us and the land, each taking his repose on the brink of the hole, which he had kept open with great pains during winter and spring. The small seal (Phoca vitulina) is the only one that comes up through holes in the ice, which it makes and keeps open for itself; all the other species of seal come up over the edge of the ice, through openings caused by the winds and tides, and they never appear except where such openings occur. The attempts of our sportsmen to shoot them at their holes were always unsuc-

1850.

cessful;

to reach proach w fours," or behind a hand, wh we were with all o unsuccessf should go deer, as w settlers; bu entertained return from four or five of Hare I among the miles to the able time fo that was be the way of thing. Per and it was v into the ice; he had lost without real the step that

and and upon tever ather et to-blow oefore

he ine. A
or prewhich
warps,
ht exs were

een us
rink of
t pains
(Phoca
hrough
pen for
ip over
by the
t where
ortsmen

unsuc-

cessful; the sound of footsteps on the ice never failed to reach their acute ears, long before we could approach within rifle-shot of them. Crawling on "allfours," or, I should rather say, on knees and elbows, behind a white calico screen, which occupied the left hand, while the right held the rifle on full cock, we were enabled to approach much nearer; but, with all our care, our stratagems were completely unsuccessful. It was suggested that some of our party should go as far as the land for the sake of shooting deer, as well as to communicate with the Danish settlers; but this was overruled by the expectations we entertained of the ice opening, before the party could return from such a great distance. We could see four or five whalers in open water, off the north end of Hare Island, and one whaler was beset either among the loose ice, or at the land ice, about seven miles to the north-east. This was a very unfavourable time for them, and more especially for the one that was beset; for his chances of doing anything in the way of whaling were absolutely reduced to nothing. Perhaps he might expect to get first north, and it was with this view that he ventured so boldly into the ice; but as matters had turned out with him, he had lost the chances of the others in the offing, without realising even a promise of any benefit from the step that he had taken.

May 7th. — The weather still continued clear and fine; indeed, in all respects pleasant: but it had small gratification for us, who were not permitted to advance a single foot. The ice, about eight miles to seaward, opened out and drifted loosely before a gentle north-easterly wind for a short time; but it soon returned, and again went off with the tides. Icebergs, too, but not of very large size, were carried to and fro by the tides, and it signified little whether they or the drifting ice were in motion; for the latter always suffered by being in close connection with the other. Observations were obtained, and the latitude and longitude were found to be 71° 5′ N. and 54° 16′ W.

In the afternoon a sledge was observed coming towards the ships from the land; and, after a journey of at least twenty miles, in which the poor dog's feet had suffered a great deal, as was evident from the blood-stained track, two natives, real "Innuit," the father and son, came on board. Like the Esquimaux at Leively, they were very respectful in their manners, and answered questions put to them without being in the least excited. They had never heard of the Expeditions we were in search of, and they expressed great sympathy for the poor men, who had been so long unheard of by their families and friends. The youngest was a boy of

1850.

about fou be traced His black nose, flat indicated a gravene countenan could not and, more ful teacher which he into the ca sidered bet covering hi strains of th barrel orga in humility believe was many respe really happ world, and blessings of all the fre without ex to their war their miseri owe a debt

and amall ades to ore a out it tides.

were little ; for e concained, to be

fter a
e poor
nt from
nnuit,"
ke the
pectful
put to
They
vere in

for the

y their

boy of

about fourteen years of age, in whose features could be traced every mark of the Mongolian character. His black, long, and straight hair, black eyes, broad nose, flat and broad cheeks, and sallow skin, at once indicated this variety of the human race. There was a graveness and softness in the expression of his countenance, and a modesty in his look, which could not fail to attract every one who saw him; and, moreover, he was not ignorant; for his careful teacher had bestowed great pains upon him, of which he appeared to be worthy. When he came into the cabin, his respect, for those whom he considered better than himself, was exhibited by uncovering his head; and when he heard the solemn strains of the Old Hundredth Psalm issuing from our barrel organ, he hung his head, and appeared wrapt in humility, before what he had been taught to believe was the language of another world. many respects he was to be envied, -- for he was really happy. He knew none of the evils of the world, and, at the same time, possessed all the blessings of the Christian religion. He enjoyed all the freedom of his unenlightened ancestors, without exposure to any of the dangers peculiar to their wandering life, or without suffering any of their miseries. The Esquimaux of West Greenland owe a debt of gratitude to the Danish government

and the settlers which cannot be paid. Through the unwearied exertions of the missionaries during the last hundred and thirty years, the condition of the natives has improved very much; and one never hears now of the appalling disasters which were once so common among them, and are still very usual on the opposite side of the Strait among the wild Esqui-A whaler, I believe the "Joseph Green," of Peterhead, fishing on the west coast, observed something on a piece of ice which was drifting rapidly and directly away from the land before a smart breeze that was blowing at the time, and, on approaching sufficiently near, it was discovered to be a group of human beings, whom some mishap or carelessness had detached from their home, and delivered over to the mercy of the wind and sea, without a ray of hope that a single soul should ever be permitted to rejoin those they had left behind. The captain of the whaler rejoiced that he fell in with those poor creatures, who were thus providentially saved from inevitable destruction. are not always ships at hand, however, to pick up every Esquimaux, or whole families of Esquimaux, who, without any doubt, are often similarly situated. If to this be added the horrible ravages of famine among the Esquimaux of Arctic America, which in part, at least, is British territory, surely there will be

1850.

induceme Britain, zealous e these poo

Throug opportuni settlement Danish sh however, 1 one anoth I believe liked to he was our fa into tempt settlers ver ardent spiri only three on Easter a of the Kin saries. in our color victims of in

May 11th observed cor was beset se to be the "

experience o

Thi

ough
uring
f the
hears
ce so

ce so
n the
squireen,"
erved
fore a
, and,
red to
hap or
and de, withever be
behind.

ne fell provi-There ick up imaux, ituated. famine

hich in will be inducement enough for the philanthropic in Great Britain, to follow the example of Denmark in its zealous endeavours, to ameliorate the condition of these poor and inoffensive creatures.

Through the kindness of the Esquimaux, we had opportunities of sending letters and despatches to the settlements, to be forwarded to Denmark by the Danish ships, and thence to England. There were, however, more than two Esquimaux, who vied with one another in the respect which they paid to us. I believe there was one person who would have liked to have got a second glass of spirits. was our fault; for we ought not to have led him into temptation, when we knew that the Danish settlers very rarely indeed give the Esquimaux ardent spirits. At the settlements they generally get only three glasses of spirits during the whole year, on Easter and Christmas Days, and on the birthday of the King, to commemorate these joyous anniver-This contrasts favourably with what is usual saries. in our colonies, where we find the poor natives the victims of intemperate habits, even after a few years' experience of civilisation.

May 11th. — A party of two or three men were observed coming towards our ships from the ship that was beset seven or eight miles further on. It proved to be the "Abram," of Hull, and the object of the

wished.

party was to get some medicine for the commander. who was suffering from a severe attack of pleuritic inflammation. The medicine that was demanded was supplied from the stores of the "Lady Franklin." It was reported by the party, that had they been but two or three hours earlier on Friday evening, the 3rd of May, they would have succeeded in getting into a very extensive space of open water off the Black Hook, which they saw very distinctly on their first arrival, but could not see next day, from the ice having drifted into it during the south-westerly wind. Every one of the whaling masters had the same story to relate. They all seemed to agree that the season was very early, and that, to have been in time for an early north passage, they ought to have been off North-east Bay in the beginning of the last week in April at the farthest. After about an hour's refreshment, the party left us, and, in less than three hours afterwards, they were observed arriving safely on board their own ship. The loose ice in the offing was departing by little and little from the main body, which still remained firmly fixed to the land ice, at which our ships were lying. o'clock in the evening, a small party took a "stroll" over the recently cemented pack in the direction of the edge of it, where open water was making very fast, although not quite so fast as we could have

water in floes durin inches in pools had even on t greatest s When we perceived parted to t was rathe expect it two ices, an result coul same time, breaking u in which about, for a As u changing th the ice are soon appea

A boat w whaler, und the ice-mas

creasing inf

ider, iritic l was " It

but e 3rd

g into Black r first

ie ice wind.

story season

for an en off eek in

r's re-

three safely

offing

e main

e land er six

stroll" tion of

g very

d have

The young ice, which had formed on the water in the small openings between the angular floes during the hard frost, was not above five or six inches in thickness; and in some parts, where the pools had been large, not more than three; but even on the weakest of it one could walk with the greatest safety, although it yielded at every step. When we reached the edge, a very slight swell was perceived in the water, and it appeared to be imparted to the ice on which we were standing. was rather a good sign; for we could naturally expect it to break up the connection between the two ices, and permit us to go free. But this happy result could not well be anticipated without, at the same time, associating with it the chances of the ice breaking up which lay between us and the land; in which case, we ran the risk of being carried about, for a short time at least, in the loose drifting As usual, icebergs of small size could be seen ice. changing their positions with the tides, and reducing the ice around them into fragments, which would soon appear in the form of water under the increasing influence of the sun's powerful rays.

A boat was observed coming from the "Advice" whaler, under the command of Mr. Reid, brother of the ice-master of the "Erebus." Having left our native shores fourteen days later than the "Advice,"

we had letters for her crew and commander, who had the kindness to give us one or two old blubberknives, and other instruments, which in our bare state would be very useful, if good fortune should send a small whale or a unicorn in our way.

The weather was very mild and pleasant during the greatest part of the week. The temperature had been rising gradually, and it was up to +34° and +36°, with good prospects of a continuation of the favourable weather, and of an early release from the ice, as our second Saturday night approached and passed away. A meteorological register, with entries made every three hours, was begun on board the "Sophia;" and our hopes that the regularity which such an important duty demanded would, I trusted, not prove to have been ill-founded. temperature of the sea-water varied a few degrees occasionally; but it was generally found to be about +29° or +30°. It was frequently observed, that if there had been a diminution of the atmospheric pressure, as ascertained by a fall of the mercurial column, or by the indications of the aneroid barometer, during a northerly, easterly, or south-easterly wind, we might look for a regularly set in storm from some point to the westward of south or north.

May 1 "Joseph ( Expedition and Mr. S on board. after midn around the of water w of the "Al Every prep and now th little, the r sanguineex east Bay w detained so the ice bety followed cra in extent, w proved very It v them. and winch w water, which bably withir hours' sever

got into ope

whaling ship

bare bare

. III.

e had and of the n the l and ontries d the clarity uld, I

The egrees to be erved, atmosf the ely, or gularly ard of

May 13th, Monday. - Yesterday morning the "Joseph Green," of Peterhead, hoisted colours to the Expedition, and before mid-day Captain Penny, and Mr. Stewart, commander of the "Sophia," went on board. They returned in a few hours. after midnight, the swell was perceived in the pack ice around the ships, and in less than half an hour a lane of water was observed, opening out in the direction of the "Abram," which still continued closely beset. Every preparation was made for getting under weigh; and now that the ships were free to move about a little, the rudders were shipped. We had the most sanguine expectations that our progress around Northeast Bay would now be uninterrupted, after being detained so long already; but, to our utter dismay, the ice between us and the land gave way, and crack followed crack, until a continuous sheet of ice, five miles in extent, was reduced to a number of floes, which proved very troublesome to us before we got clear of It will be enough to state, that both capstan and winch were necessary before we got into the clear water, which by that time was much nearer, probably within one mile and a half. After four or five hours' severe toil, in which every person engaged, we got into open water where there were eight or nine whaling ships. Fifty or sixty bags of coals were

transferred from the "Joseph Green" to the "Sophia" in a few hours in the forenoon. Some of the whalers thought their best chances for whales would be in the offing; others, again, thought it would be preferable to await the chances of getting into the Black Hook water, where they felt sure whales would be found in great abundance. At present, they could go neither in the one way nor the other; for there was no wind, and no effectual separation had taken place between the loose ice in the bay and the land ice. A great many icebergs were seen, as the ships lay motionless in the water; and as they appeared to run together on the far distant horizon, an idea arose that they were so close that no ships could pass between them. Some of them were in the form of large square cubes, with flat and horizontal tops; others, again, presented every variety of form, now resembling cities and villages, now ruins; and, again, you might imagine one to be a solitary country church, in the modest Gothic style, rising beautifully above the level plain, on the distant horizon, and adding a sacred charm to everything around it: some appeared to be loaded with huge boulders and mud, shortly to be precipitated into the sea which bore them along; while others were yielding themselves submissively to the

wasting in of the sun

There noticed, b others, of fro with th in height pendicular less than t was horizon had been conical emi ing in heigh The water also horizon other opinio centre of gr had become birth. ing world ar upwards of of water, w twenty thre weight near

The

It is impossil

in a dense re

the o

ne of hales the it gety felt lance.

fectual osc ice by ice-

in the on the y were

them. e cubes, esented

nnd viline one

Gothic ain, on

arm to loaded be pre-

; while

y to the

wasting influence of the sea, and the powerful rays of the sun.

There was one iceberg which was particularly noticed, because it never shifted its position, when others, of rather larger size, were drifting to and fro with the tides. It was about two hundred feet in height above the surface of the sea, and its perpendicular sides, which were nearly equal, were not less than two miles in length. The upper surface was horizontal, but very irregular, appearing as if it had been planted over with rough and irregularly conical eminences, packed closely together, and varying in height from twelve to twenty or thirty feet. The water lines at the level of the ice around it were also horizontal. There seemed to be no reason for any other opinion than this, that it had never changed its centre of gravity since it descended into the sea, and had become detached from the glacier which gave it The cubic contents and weight of such a floating world are truly astonishing. This berg displaced upwards of eighteen thousand millions of cubic feet of water, while its contents must have been nearly twenty three thousand millions of cubic feet, and its weight nearly five hundred and forty millions of tons. It is impossible that such enormous masses of matter, in a dense resisting medium like water, can be readily put into motion by the winds: hence we find icebergs of very large size motionless, or nearly so, when smaller ones and the surface ice are carried past them with great velocity. The great depth to which they pass, places them in a great measure beyond the influence of ordinary tides. I believe it has always been observed, that when a number of icebergs are in motion under the influence of the tide, the largest moved least, while the smallest and the surface ice moved most of all. I have often seen a number of small icebergs carried backwards and forwards by the tides along and around a large one, which happened also to be in motion, as if a share of homage was due to it from them, although it might be far inferior to them in point of age.

Towards evening the "Abram," of Hull, which had been beset in the ice, got clear and joined the fleet of whalers, after being detained ten days, in which she could not move one way or another.

May 16th. — During the three preceding days, several attempts were made to advance to the northward in the direction of the Black Hook among the loose ice, but all of them proved unsuccessful. The whaling ships would now go to the offing, and remain at the edge of the loose ice there; and again they would take a look into North-east Bay, where they

rarely sa Their wo perhaps dovekies numerous our sport (Monodon attempts : as we app opening w the opposi after runn direction v and were the land ic position. which obso ice was no forced to from what

1850. OI

change in the May 17th

whole crew

hours; and

they were

three men,

which nd the always gs are largest ace ice

н. III.

find

ly so,

d past

by the ppened vas due inferior

iber of

ich had fleet of ich she

g days, e northong the l. The

l remain ain they

ere they

rarely saw anything to encourage them to return. Their work appeared to be very discouraging; indeed, perhaps even more so than our own. Loons and dovekies (Uria grylle) were very numerous, and numerous were the shots that were fired at them by our sportsmen without material benefit. Unicorns (Monodon monoceros) were also very abundant, but no attempts were made to capture any. In the evening, as we approached the land ice, off Niakoranak, an opening was observed to be making between us and the opposite side of the bay; and thinking it might, after running so far to the eastward, lead in the direction we wished to take, we pursued that course, and were very soon again beset among the ice, at the land ice about ten miles E. N. E. of our former position. A dense fog came on about midnight, which obscured our view so much that, although the ice was not quite tight around the ships, we were forced to let them lie still, for fear of going away from what was so easily missed in clear weather. whole crews had been up towing and tracking for ten hours; and now that the ships had to come to a halt, they were ordered to bed, except a watch of two or three men, who were ordered to report the slightest change in the ice, or clear weather.

May 17th.—At an early hour the dense mist

cleared away, and a smart breeze came off from the land which really promised to effect a change in the ice which would be very favourable to us.

The ships were again cast loose and plied to the eastward until noon, when we were again brought to a stand by the ice which had not opened out. By this time we were approaching the north side of the bay, and, as the wind seemed to cling to the southward, it became very unfavourable for us, by keeping the loose ice pent up ahead of the ships. In the early part of the evening the sky became densely overcast, and the wind, which had nearly died away, veered from east to south, and thence a point or two westerly, and increased before night to a perfect gale.

Captain Penny came to the conclusion, that it would be necessary to get into the open water again, lest we should get beset, and be in danger of drifting out of the bay, when the wind shifted; and "the two brigs," as the whalers designated our ships, were under a press of sail, and plying out into the open water. We frequently passed to leeward of huge icebergs, around which the wind swept in terrific gusts which often threatened to lay our little vessels on their beam ends. The lead, in which we had to ply to windward, was every moment becoming narrower; and at length, when we were within only half a mile of

the water met and sonly altern "pack." the highest ceived it p with the sa and others damage to the direction main braces her position the ice aster in which sl

May 18th
the ice bega
short time of
completely fi
as if endowed
emitted deep
persons happ
deep grazing
sides, which
however inte
peal had bur

VOL. I.

safety.

the n the

. III.

to the ght to

of the south-eeping In the lensely

oint or perfect

away,

t would
lest we
gout of
brigs,"
inder a
water
cebergs,
s which

on their
o ply to
ver; and
mile of

the water, a large floe came drifting in, two points met and shut us in, and, after beating a retreat, the only alternative that remained for us was, to take the "pack." In taking the pack, the "Sophia" excited the highest admiration; I could have hardly conceived it possible to manage a ship to such advantage with the sails and rudder. On one occasion, when I, and others much more experienced, expected some damage to the rudder by a violent spring astern in the direction of a heavy floe, the slightest pull of the main braces, and hauling the jib sheet close in, changed her position so much, that she not only went clear of the ice astern, but also got into a pool of water ahead, in which she lay for three hours in comparative safety.

May 18th.—About three o'clock in the morning the ice began to set very closely together, and in a short time every open space of water was almost completely filled up. The ice all round us seemed as if endowed with life and the power of moving; it emitted deep hollow groans; and, if two or three persons happened to be sitting below in the cabin, a deep grazing sound could be heard against the ship's sides, which invariably interrupted the conversation, however interesting, as effectually as if a thunder peal had burst right over-head. Each looked his

VOL. I.

neighbour in the face, and those looks never failed to be peak the dangers of the situation.

Floe presses against floe; corners are broken off and overlapped; hummocks and ridges are raised in all directions; blocks of ice of all shapes, sizes, dimensions, and weights, from one to twenty, and even sixty, tons are raised up as it were by an "unseen power." Huge icebergs, of perhaps five hundred millions tons weight, plough up floes for miles and miles without being checked in their destructive course. Nothing is to be seen but ice, "living ice," in slow but sure and steady motion, and the surface, which an hour previously presented a level plain of pure white, with pools and meandering lanes of the blue sea, is now one complete wreck; the colour is changed to a mixture of a dirty white and blue, the evenness of the surface is destroyed by masses twenty feet above its former level, and a square foot of open water cannot be seen for many miles around. A scene is beheld by the Arctic navigator, which he finds it utterly impossible to admire, - a picture to him of wretchedness, misery, and desolation. When such changes take place among the ice, what can the ill-fated ship expect but her share of damage! to escape without it may appear impossible, but it often happens.

As soon as the "Sophia" was fairly in the pack

1850.

the rudd began, sh floe, and least balf interrupti its usual the thick appeared every mon or passing rising so h the bulwar

The pre

which time several hum left astern no damage been much than in any to the prese hundred yas us until it about two of a mile in thing was "dry docks, had not sus

e. III.

ed to

e**n** off

raised

sizes,

, and

by an

s five

es for

their

ut ice,

motion,

esented

eander-

omplete

a dirty

e is de-

former

nnot be

held by

erly im-

retched-

changes

ted ship

ithout it

the rudder was unshipped; and, when the pressure began, she was taken on the stern-post with a heavy floe, and carried along, before it, at the rate of at least half a mile an hour (but with occasional short interruptions); her bow was raised three feet above its usual water line, and, by means of its obliquity, the thick floes were literally walked over with what appeared to be the utmost ease, while they were every moment breaking up and sinking underneath or passing alongside. I observed some of the pieces rising so high, that danger to the boats slung above the bulwarks was apprehended.

The pressure continued till six o'clock, during which time the ships were carried through floes several hundred yards broad, and the wake they left astern was ill calculated to lead to the idea that no damage had befallen them. It seemed to have been much more severe where the ships then were, than in any other part around us. This was owing to the presence of a large iceberg about four or five hundred yards astern, which continued to approach us until it seemed to take the ground. It was about two hundred feet high, and three quarters of a mile in circumference. In half an hour everything was as still as possible, the ships were in "dry docks," and, as far as we were able to judge, had not sustained the slightest damage. The crew

the pack

turned out one by one, and there were some preparations making, which proved to me, at least, that they thought the ship was in great danger. it proper to state also that even the commanders of the Expedition, who had seen the floes walking over ships, did not feel quite satisfied that we occupied a position of safety, when the pressure was every moment becoming more violent. They had every confidence in the model of the ships, and it was very gratifying to find that their build and structure seemed to fulfil their most ardent expectations.

May 21st. — The disagreeable south-westerly winds and, snow of the 19th and 20th passed away, and as there seemed few chances of our getting clear soon, some of us ascended the iceberg, and ascertained its height by means of the aneroid barometer. half way to the top several pieces of gneiss and granite were found, some of which were deeply imbedded in solid ice, without any communication with the external air, and these, as well as the exposed pieces, were surrounded by what may be termed an atmosphere of water. The latter afford a convincing proof, of the power which ice possesses of transmitting the solar rays, without absorbing them. violet rays are rendered visible, hence the colour of ice; and the red rays, which contain most heat, are transmitted.

1850.

There sence of iceberg. had chan by pieces The fragi upon a pa coast ice, of shingle of position elevation a higher. the fact the blue ice, w

1

observed or from their his nocturn last night's on the ice a I recollect tached strea from side quite alive never atten

they had b

The foot

think

r. III.

occuee was
ey had
and it

y winds
and as
r soon,
ined its

itions.

About eiss and eply imon with exposed emed an evincing ransmit-

n. The colour of neat, are

There are many ways of accounting for the presence of these pieces of rock at this elevation on the iceberg. It had all the appearance of a berg that had changed its centre of gravity many times, both by pieces breaking off, as well as by dissolution. The fragments of rock might have been dropped upon a part of it, while under water, from drifting coast ice, which often contains large accumulations of shingle and mud; and, by subsequent change of position, these fragments would be raised to the elevation at which they were found, or even much higher. There is an objection to this, however, in the fact that they were imbedded deeply in the solid blue ice, which could hardly have happened, unless they had been dropped upon it while in the glacier.

The foot prints of a fox (Vulpes lagopus) were observed on the sloping declivities of the berg, and, from their apparent freshness, he must have taken his nocturnal tour in search of feathered prey since last night's snow. The Arctic fox is often seen on the ice at a considerable distance from the land. I recollect seeing a poor creature adrift on a detached stream of ice in latitude 68°. He was running from side to side of the stream, appearing to be quite alive to the dangers of his situation, but he never attempted to take the water. The ship, in

which I was at the time, was moored to a grounded iceberg, and as the stream came down against it, and was divided by it, I had an opportunity of throwing pieces of whale's krang on the ice, as it passed close by the ship's stern, and I saw the fox devouring a hearty meal, as soon as he had discovered them. It was very gratifying to me to think, that my curiosity had led to some mitigation of the sufferings even of a poor fox.

May 23d.—The ice began to slacken, and every now and then huge blocks were seen slipping into the water, while others, equally huge, came bumping from beneath the long projecting tongues, which extended in some cases to a depth of from twenty to thirty feet. Several lanes of water were seen extending in various directions, and long-tailed ducks (Anas glacialis), and eider-ducks, as well as glaucous and other gulls, began to afford us some sport. The longtailed duck has a peculiar and unmistakable cry. Its trachea is ossified towards the base, where it appears to be inflated into a sort of bony labyrinth. ducks are more easily approached than the eider-duck, and their flesh is considered a greater delicacy than that of any other sea-fowl found in the Arctic Regions. I examined the gizzard of one, with the view of ascertaining what its food consisted of; but, to my disappointment, it contained nothing but a few

particles to believe descend fathoms, of the was space of the face. It is known has which cat without do in the story which never the auks of Arcticus, and the story of the suks of the s

The sea Cydippe couple be seen. It darted in nothing couple when, with were throw the body, he met at the rapid move assumed the slow progre

surface.

unded
ist it,
ity of
, as it
he fox

AP. III.

d disme to igation

l every ng into umping nich exenty to

es (Anas
ous and
he longery. Its
appears

extend-

These er-duck, cy than ctic Re-

but, to ut a few particles of quartz and schorl. It is difficult for me to believe that the long-tailed and eider-ducks descend to the bottom, at a depth of two hundred fathoms, where they can resist the increasing density of the water, and gobble up their food in the short space of time which they can be absent from the surface. It is also equally difficult to associate the well-known habits of the Anatidæ with those of the auks which catch their prey swimming free in the water, without descending to the bottom. I always found in the stomachs of the ducks the remains of animals which never leave the bottom, while the stomachs of the auks contained little else than the Gammarus Arcticus, which swims in great abundance in the surface.

The sea abounded in animal life, although the Cydippe cucumis was the largest creature that could be seen. Entomostraca of very large size (Cetochilus) darted in the water with the swiftness of arrows; nothing could exceed the gracefulness of their motions, when, with every jerk, the two long oar-like antenna were thrown elliptically in the form of curves along the body, but not touching any part of it, until they met at the last segment. It was only during the rapid movements of the Cetochilus, that the antenna assumed this position, for it could be seen making slow progress in the water, with the antenna at right

angles to the body.

The antennæ are surmounted by a tuft of bristle-like spines pointing backwards. The last segment of the body terminates also in a number of spines or setæ, which, in many individuals, are of a beautiful reddish and pearly colour, and by means of which a person is enabled to detect them in the water. They are always on the alert to escape from their pursuer; when the water is but slightly agitated they dive from the surface, and in a few minutes, when it becomes still, they may be seen ascending slowly, but rarely using the antenna, I could only obtain specimens by including them in a large quantity of water taken up suddenly, from which they could be separated subsequently by straining through a calico bag. A bucketful (two gallons) of water often produced twenty to thirty individuals, and sometimes twice that number. They never survived a single night, even though kept in their native element in a vessel. From their constant darting from side to side of the vessel, perhaps it is a safe inference, that the fear of danger in their new situation may be one of the chief causes of the

early extinction of life. May 24th. -- The ice, which had been turned up during the recent pressure, was observed to have a number of small cavities, from two to six inches deep, on its under surface. Each cavity contained a greenish

slimy-loo days' exp did not pr naked eye little doul covered its malcules, probability haps, ulso, such masse of the ice, the surrour the small not confour perforations surface of e in rotten ic

1850. MI

Towards decidedly th mocks could in the water rested by lar ship's botton the Strait ar there were fo the ships wer

action of the

1850. MINUTE ANIMAL AND VEGETABLE FORMS. 73

e. III.

anted

ards. in a

ndivi-

olour,

detect

alert ter is

e, and

ray be

tennæ.

nem in from

tly by

l (two

thirty

They

n kept

ir con-

erhaps n their

of the

ned up

have a

s deep,

reenish

slimy-looking substance, which, after two or three days' exposure to the air, gave out a fetid smell. did not present any definite form of structure to the naked eye, or even to a pocket lens; but there is little doubt that a good microscope would have discovered its composition to be a mass of infusory animalcules, and miscroscopic vegetable forms; in all probability, Polygastrica and Diatomacea, and perhaps, also, Confervæ. The vital action going on in such masses, in close contact with the under surface of the ice, would maintain a temperature a little above the surrounding medium, which would easily produce the small cavities that attracted our notice. I do not confound these depressions with the innumerable perforations in honeycombed or rotten ice. surface of each of these was quite smooth, whereas in rotten ice, or ice pitted on the surface from the action of the water alone, it is peculiarly rough.

Towards evening, the ice began to slacken more decidedly than it had done yesterday. Large hummocks could be seen descending to their usual level in the water, and our attention was frequently arrested by large masses coming up from beneath the ship's bottom. The whole "pack" was setting down the Strait and out of the Bay; and for a short time there were fears we should drift along with it. As the ships were carried in the direction of the iceberg

which followed so hard after them, and had almost destroyed them but a few days before, a whale line was run out to it, by means of which they were drawn in towards it, amongst the slackest of the drifting ice. Extensive floes out of the land ice began to come down, drifting before a strong northeasterly wind, which came on about nine o'clock, and, as some of them had to pass close by the iceberg, our difficulties in securing the ships to it were very much increased. Four or five warps were often necessary; and it was a very common thing to see two or three of the ice-anchors losing their hold at the same time.

May 25th.—The large floes, that drifted past the ice, were beginning to have narrow lanes of water between them; and as we had succeeded in elinging to it, hopes were entertained that it would soon bring us into open water. At one o'clock in the morning, there appeared to be sufficient room, amongst the ice, to enable us to ply the ships to the northward; and, accordingly, they were east loose from the berg, and as much sail set as they could well bear with a strong breeze. Some of the lanes, between the floes, were rather narrow; consequently, a little difficulty was experienced in putting the ships about. On one occasion, while the "Lady Franklin" was thus engaged ahead of the "Sophia" in a very narrow

lane, she into the rudder.
"head sa land ice wantil a ne blew keer although, consort, w

1850.

In the evered roucouraging soon to N barometer.

doing muc

rection wh

The four engaged do work was fittings, the o'clock in so far, that the floe alfinished wir

on, both sh

contrary to

as the wind

almost e line were of the

r. III.

northek, and, ceberg, ere very e often g to see

hold at

past the
of water
clinging
on bring
he mornamongst
he northose from

between
y, a little
ps about
klin" was
ry narrow

lane, she made what seamen call a "stern-board' into the ice, and carried away a great part of the rudder. The portion that remained, acting with the "head sails," was sufficient to steer with until the land ice was reached, where we were forced to remain until a new rudder should be got ready. The wind blew keenly from N. E. during the whole day; and although, in consequence of the disaster of our fair consort, we could not take advantage of it, it was doing much good by opening out the ice in the direction which we would soon follow.

In the evening the wind moderated, and ultimately veered round to about S. W. This was rather discouraging; but we expected it would return very soon to N. or N. E., from the indications of the barometer.

The four carpenters and the blacksmith were busily engaged during the whole day; and, although their work was rather tedious from so many bolts and fittings, they were making great progress. At nine o'clock in the evening the carpenters had advanced so far, that they were able to remove their work from the floe alongside to the deck, where it could be finished with every facility. While this was going on, both ships were cast loose, and the "Sophia," contrary to the usual custom, took the "lead;" and, as the wind happened to be pretty well aft, with a

by observ

The sky

overcast

white clo

The ships

to the nor

and the cl

so far off

seen from

about, clo

lin" had t

which, "p

"short cro

water had

ing across

glacier bey

showers of

upon and

the poor sa

water and

of the hun

The deck w

that to wall

impossible;

gale, her ma

mon to see

check-rope to the "Lady Franklin" to prevent her from rounding to, we got on very well.

Towards midnight the sky became overcast, and there was a slight fall of soft snow. The wind died away for a short time, but before three o'clock the following morning it freshened up from N.E., and gave promises of a fresh breeze, which would hurry us along very rapidly.

May 26th, Sunday.—The new rudder was ready at one o'clock in the morning; and, after some trouble, it was found to answer rather better than the one that had been destroyed. The "Lady Franklin" then resumed her advanced position as leader, for which, on account of her many good qualities, she was so well adapted.

As we kept close along the land ice, which was not above a few miles in breadth, off Cape Cranstoun, we observed that icebergs, of not very large size, were very numerous. They appeared to be planted together as closely as possible all along the face of the land leading south from Cape Cranstoun. This was not owing to anything peculiar to one season more than another, for the whalers have designated the locality Berg Bay, from the numbers of icebergs which are always present in it.

At noon the latitude and longitude were obtained

он. III. nt her

st, and

ock the E., and

hurry

s ready trouble, one that n" then

r which, was so

was not toun, we ze, were ed togee of the

This was on more ated the icebergs

obtained

by observation and found to be 71° 35' and 55° 45'. The sky opened out to our view, for it was densely overcast in the early part of the day, and large white clouds were drifting rapidly before the wind. The ships staggered under a press of sail, as we plied to the northward, in open water between the land ice and the close "pack," which by this time had drifted so far off at the Black Hook, that it could hardly be seen from the crow's nest, when the ship was put about, close in with the land. The "Lady Franklin" had to shorten sail to wait for the "Sophia," which, "poor wee thing," was doing her best in a "short cross" sea, that had got up since the open water had become so extensive. The wind sweeping across the rugged land, and from the bleak glacier beyond it, made us feel very cold: while showers of sea spray were continually falling upon and around us. The jackets and clothes of the poor sailors were completely soaked with seawater and frozen, so that they retained the shape of the human body after they had been put off. The deck was so encrusted with ice (from sea-water) that to walk or stand upon it with safety was quite impossible; and when the ship leaned over before the gale, her masts bending like reeds, it was very common to see half a dozen poor fellows sprawling in

the lee scuppers, and collecting their scattered arms and legs the best way they could.

Endless flocks of loons were seen in rapid flight to the northward, keeping close along the ice and the water, and appearing to prefer the piercing wind which was right against them. It is generally believed that the loon prefers flying against the wind to flying with it, and it is a well-known fact that if they are chased in the water by a boat before the wind, they never endeavour to escape by flight, but always dive, for the reason that they cannot rise from the water when there is much wind, unless they go against it. In the meantime we looked upon it as a favourable sign, to observe such vast numbers pioneering us into the far north; for it is an indisputable fact, that these and other sea-fowl never fly but where open water is to be found.

Towards six o'clock in the evening the sea became so rough, that the "Sophia" would not stay; consequently, she had to be worn round: which was to be regretted very much, for in so doing a considerable space was lost each time, and the boats had to be hoisted up as high as possible, and secured with great care. It was a very common thing to see her lee waist boat touching the water, and her bulwark nearly wholly immersed in the waves, as she dashed gallantly along heedless of herself, and many times

1850.

sending to

and chain fringes of

May 27
us, and,
morning, a
sea, howev

time found towards the much, and

at times o

In the decidedly, a indicated it hausted itse dually duri height, at now it beginner easter

over all the

as could be no reason

by the ice, closer than arms

P. III.

flight nd the which ed that

chased never ive, for er when it. In

ole sign, into the nese and er is to

became
y; conh was to
considers had to
red with

see her
bulwark
e dashed
ny times

sending the spray over the foreyard, while her bow was completely encased in ice, and every rope and chain about it was ornamented with elaborate fringes of Nature's own workmanship.

May 27th.—The wind still continued to favour us, and, although it moderated a little towards morning, about noon it was as violent as ever. The sea, however, was not so rough, for we had by this time found the close pack in the offing, leading in towards the land, which narrowed the water very much, and ultimately closed it up altogether, so that at times our ships had to wait patiently until this floe and that patch drifted out of their way.

In the evening the wind began to moderate decidedly, and the sky assumed appearances which indicated that the northerly wind had nearly exhausted itself for a time. The barometer rose gradually during the gale, reaching the maximum height, at the time of its greatest violence; but now it began to fall, while the wind became more easterly, and large white clouds were spread over all the sky. Dark Head, in latitude 72° 15′, was seen very plainly to the eastward; and as far as could be judged from the crow's nest, we had no reason to expect that we should be stopped by the ice, although now and then it was perhaps closer than we could have desired. After one long

detention in North-east Bay, and the gale of yesterday and to-day, when circumstances were putting on a more agreeable aspect, we had reasons to be cheerful, and we were grateful.

May 28th. — At two or three o'clock in the even. ing we came to a decided and impenetrable barrier of ice, to the westward of a long and flat island about twelve miles north of Dark Head. barrier was impenetrable, and gave no hopes of being removed by the ordinary influence of the tides, for it was composed of loose drifting ice, which would all move in a body before wind or tide, and a ship beset in it would require to move passively and helplessly along with it. It was very plain that a passage could not be made very easily on the outside of the island, and it was equally plain that it might be no easier between it and the adjacent land or island: however, as the wind threatened to come from about S.W., or some such disagreeable and unfavourable quarter, it was thought advisable by Captain Penny to take the inside, as it was probable that a weather side would be afforded, whichever way the The only objection to this course is the wind came. probability that the ships may encounter the rapid tides among the islands, and the consequent danger there is of being carried upon shoals or against icebergs in calm weather. There is another objection,

1850.

though it the passag "detour,"

We had southern bearing, at had a toler ships to a a few mir loose and I small iceber what appear but it, too,

an hour it v

fluence of th

After con which we we pedition con the island we stances, shound advanced per condition of danger of me island to island in mile of a collection.

VOL. I.

esterng on cheer-

P. III.

evenparrier island The

pes of tides, would a ship and that a outside t might land or

nfavour-Captain le that a way the se is the ne rapid

ne from

danger inst icebjection,

YOL.

though it can hardly be put down as such,—viz. that the passage is made so much longer by taking this "detour," instead of going in nearly a straight line.

We had to retrace our steps so far, until the southern extremity of the island had a northerly bearing, after which we went east, and, when it had a tolerable westerly bearing, we made fast the ships to a small iceberg which was aground. In a few minutes it floated, and forced us to cast loose and look for more secure shelter. A second small iceberg, but larger than the last, was chosen, in what appeared to be a more favourable situation,—but it, too, proved unfaithful, and in less than half an hour it was chasing its neighbour, under the influence of the rapid tide.

After considering all the circumstances under which we were placed, the commanders of the Expedition concurred that the idea of going outside the island with safety, under almost any circumstances, should be given up, from the apparently advanced period of the season with respect to the condition of the ice. There seemed to be little danger of meeting with a solid floe, extending from island to island. In the course of a few hours both ships were made fast to land ice, within a quarter of a mile of a continuation of the coast north of Dark Head. The ice here was so much wasted that it was vol. I.

highly dangerous to walk over it, and our ice-anchors required to be supported, by means of pieces of board laid crossways, lest they should pass through into the water.

May 29th. — Early in the morning the wind began to blow from S. or S.W.; the sky was overcast with a dense misty haze, which at times opened out so much as to resemble clouds. The position we had chosen was found to suit our purpose very well, but that we might be nearer the "nip," which kept us from advancing, we cast loose, and followed the margin of ice, we had just left, two or three miles farther along, until we were within half a mile of the "nip." Here the ships were made fast to the land ice again, and a large boat party was made up to go to the land, and also to ascertain what prospects we had of getting through.

Between the long flat island and the adjacent land, there was a great quantity of loose drifting ice, which, had there been no wind, the tide would have carried about in all directions. At the free edge of this ice, there were two smaller icebergs aground; and, stretching across from them to the land, in a lane of water about 300 yards broad, there were two or three small floes, jammed so tightly together, that even a boat could not get through between them. This was the nip, and, although not very mighty

looking, progress.
Penny an thing coushort time

smaller pic setting the Several

tion on the

and the wa rock is deci we found co to be compo which divide four inches the characte is very well craters are discarded, th neighbourho submerged were seen think that through the coast seemed might be sai

nchors ces of hrough

AP. III.

e wind

ky was

t times

s. The

our purarer the ast loose, left, two e within ips were

urge boat
also to asarough.
cent land,
fting ice,
ould have

ould have ee edge of aground; land, in a

; were two ether, that een them.

ry mighty

looking, it was more than sufficient to retard our progress. A few of the party accompanied Captain Penny and Mr. Stewart to the floes, to see if anything could be done to set them adrift; and in a short time, they were seen quarrying among the smaller pieces, with handspikes and boat-hooks, and setting them free.

Several of the party ascended to an elevated position on the land, and had a very good view of the ice and the water to the northward. The nature of the rock is decidedly volcanic, for some of the specimens we found contained small empty cells; and it appears to be composed of upright but very irregular masses, which divide and decompose into pieces from three or four inches to a foot in diameter. In some parts, the characteristic appearance of a flight of steps is very well brought out; and, although cones and craters are altogether absent, the idea must not be discarded, that they were in active operation in that neighbourhood, at some time, when Greenland was submerged in the ocean. Large granite boulders were seen at various elevations; but I do not think that any person saw that rock protruding through the igneous rock, of which this part of the coast seemed to be entirely composed; hence, it might be safely averred, that they had been transported by ice, at the time when the land had been under water.

Vegetation, as yet, had hardly made any advance. although snow-buntings and ptarmigan (Tetrao saliceti, and Tetrao rupestris) could be seen occasionally. The ptarmigan feeds upon the willow tops, and the snow-bunting upon the berries of the Empetrum nigrum, which are very abundant. I landed six years ago on the rugged coast, south of the Black River, in the bottom of South-east Bay, and found these berries so numerous in the month of May, that whole baskets-ful could have been collected; and, although they had been covered with snow during the whole winter and spring, and were so far liable to change of temperature, they did not seem to have suffered much from it, for they retained their sweet taste, and other properties peculiar to them in a fresh condition. It is very probable that the temperature had rarely been above the freezing point; otherwise, decomposition of their juices would soon have rendered them quite tasteless.

I examined the crop of a ptarmigan which Captain Stewart shot, and found it crammed full of willow tops alone, for the leaves had not yet appeared. It is remarkable how the crop of the ptarmigan, which is not by any means highly vascular, can prepare such dry and apparently indigestible materials as in1850.

sipid willow
in the gize
ments of g
it, was act
of the food
lings and s
maritima)
beach close
(Anas specta
brent geese

(Colymbus

glaucus) we

land, in very

The quantification party commission happy result several large that there we willing mind through. In cast loose, and to the "nip.' had to be partially and to check into one of

we had the r

bergs, either

1850.

l been

lvanee, ao saliionally.

und the petrum ed six

d found ay, that d; and,

r liable
seem to
ed their
them in

the temg point; uld soon

Captain
of willow
ared. It
n, which

a prepare als as insipid willow tops, for the higher processes of digestion in the gizzard. The gizzard contained a few fragments of grit, and the horny membrane, which lines it, was actually tanned by the astringent principle of the food which it received. One or two sanderlings and sandpipers (Calidris arenaria, and Tringa maritima) were also seen on the land, and at the beach close to the water. Eider-ducks, king-ducks (Anas spectabilis), long-tailed ducks, loons, dovekies, brent geese (Anser Bernicla), red-throated divers (Colymbus septentrionalis), and burgomasters (Larus glaucus) were seen flying up and down along the land, in very great abundance.

The quarrying which Captain Penny and his party commenced among the ice, was attended by happy results, for they succeeded in setting free several large floes, which so much relieved the others, that there was no doubt, with good "purchases" and willing minds, we might be able to heave the ships through. Immediately after dinner, the ships were cast loose, and allowed to drop down before the wind to the "nip." An intricate turn or winding, which had to be passed, required the use of a line from the land to check the ship's bow, lest she should run into one of the icebergs. On the one hand, then, we had the rocks to avoid, and on the other the icebergs, either of which might do serious damage,

if we were brought into close contact with them, by a "coup de vent," which was very common. At length, we "heaved" the ships through, and sailed along the land, high and bold on the starboard, and with the ice on the larboard side, until we came abreast of a large opening running to the eastward, where we found the ice leading a little more to seaward, along the northern end of the flat island. After following the direction of the water, occasionally passing through streams and patches of very slack ice, which in many parts was in the last stage of decay, we came to a complete barrier of large floes, which the south wind had brought down against the land ice, to the westward of the Danish settlement at Proven: and as nothing better could be done, the ships were at once thrust in among them, with the expectation, that by dint of perseverance, with the capstans and windlasses, warping and heaving, we should ultimately reach the land ice, which could be seen very plainly about three miles due north.

May 30th.—Our most strenuous efforts to reach the fixed ice failed, for, when we were within three quarters of a mile of it, the loose ice became so close, that it was found impossible to advance a single foot; the weary crews were ordered to go to rest, with the exception of one or two persons, to report any motion among the ice.

A numb ment, brir they were kerchiefs a were busil Beluga, wh a well direc all mutilate the ordinary the skeleto appeared t genus very The aorta v sigmoid val The quanti clastic tube great, in pr animal. It fluids to so greater that animals; an this is the ca and going or other animal land, if it si to the surfac

gases in the

them, on. At d sailed rd, and

HAP. III.

e came estward, e to sea-

. After asionally lack ice, f decay,

hich the land ice,
Proven;

ips were ectation, tans and

tans and uld ultiseen very

to reach hin three so close, agle foot;

with the

A number of Esquimaux came off from the settlement, bringing with them a few sealskins, which they were willing to give in barter for cotton handkerchiefs and articles of clothing. Some of them were busily engaged capturing and cutting up a Beluga, which had become an easy prey to them, by a well directed shot from one of their rifles. It was all mutilated before I saw it. It appeared to be of the ordinary size; and its capacious stomach contained the skeletons of fishes in a very perfect state, which appeared to belong to the genus Merlangus, a genus very widely distributed over the Polar Seas. The aorta was thirty-three lines in diameter, and the sigmoid valves measured four inches at the free edge. The quantity of blood, which such a capacious and clastic tube is capable of transmitting, must be very great, in proportion to the size and weight of the animal. It is very probable, that the proportion of fluids to solids in the aquatic mammalia, is much greater than in any other red and warm-blooded animals; and I think we may infer with safety that this is the cause of putrefaction commencing so early, and going on so rapidly in them, as compared with all other animals. The ordinary black whale of Greenland, if it sink in the dying "flurry," will be buoyed to the surface in a few hours, by the rapid generation of gases in the intestines, and in every tissue throughoutits whole bulk, except the purely tendinous tissues; and before the expiration of two days, fully more than one-half of its enormous carcase will be above water. The ordinary small seal (Phoca vitulina) requires to be cut up immediately after it is killed, if it is to be used as food, otherwise it speedily becomes disagreeably tainted and unwholesome. I have no doubt the obstacle, which a thick layer of fat presents to rapid cooling, assists in stimulating the process of decomposition. But this will not assist materially; for were it so, land animals also, well protected by a thick layer of fat, ought to follow a similarly rapid process of decomposition after death. The teeth of the Beluga, eighteen in each jaw, are from half an inch to three quarters of an inch apart, half an inch in length (above the soft gum), smooth on the crown or point, and rounded off at the sides. There are no distinctive marks for molar, canine, and incisor teeth, except that the latter, two in number, are only three lines in length, in the lower jaw, while they are entirely absent in the upper, or placed so far apart, as to correspond with the opposite canine: the posterior molars are also a little shorter than the The axis of the teeth in the upper jaw is directed backwards, into the mouth, and that of the lower forwards; so that when both are approximated closely, an interlocking is observed, which, coupled

1850.

ES

with the stomach, teeth are

About t wind cam loose ice, move slow Esquimaux a mile, to ice was op sledges, in for there w three hund companions stantial ice loose ice on transferred skin of the and pushed sledges, it v have no fear been saved, feet. By t towed them

the opposite

and joined

them with

issues; e than

AP. III.

water. ires to

t is to
es disive no
resents

cess of erially; ed by a y rapid

teeth of an inch inch in

e are no or teeth, ly three

crown

hey are ir apart, ie: the

han the r jaw is t of the

ximated coupled with the entire skeletons of fishes, found in the stomach, conveys the idea very forcibly, that the teeth are used only as instruments of prehension.

About three or four o'clock in the morning the wind came away from N. or N. 20° E., and the loose ice, in which our ships were beset, began to move slowly southward. The alarm was given by the Esquimaux on the fixed ice, at a distance of at least a mile, to their friends who were with us, that the ice was opening out: away they set, with dogs and sledges, in the utmost haste, - but it was too late, for there was a lane of water, at least two hundred or three hundred feet wide, between them and their companions on the other side. A large piece of substantial ice was singled out, on the very edge of the loose ice on which they were standing, and to it they transferred their dogs and sledges, with the flesh and skin of the white whale; after which they embarked and pushed off. What with men, boys, dogs, and sledges, it was a motley group; but they seemed to have no fear, although I believe not a soul could have been saved, had the ice given way underneath their feet. By the assistance of two small kyaks, which towed them heartily against the wind, they reached the opposite side in safety, disembarked with care, and joined their companions, who had waited for them with great patience. This occupied two

While this was going on in one part, a different scene could be witnessed at no great distance in another. One of the Esquimaux, who had been to the ships with his sledge, and had secured a large share of the skin and flesh of the whale, returned with it to the fixed ice, where he left it under the care of his dogs and one of his companions, and came again to the ships. As soon as the first alarm was given of the ice shifting, he set off, and, being more active, and having less to burden him, than his neighbours, he succeeded in gaining the fixed ice, just in time to prevent one of his dogs breaking into the sledge. This he did by inflicting a blow which completely disabled the poor brute, and, knowing that it would not be able to assist the sledge to the land, he took off its harness, thinking it would run away home. From the violence of the injury which the poor thing had received, it was only able to go a short distance from the sledge, when it lay down upon the snow, yelping and howling most piti-The Esquimaux was joined by one of his companions, and both commenced exercising their skill and steadiness of aim, with their sharp-pointed They paced their distances again and again, each time sending their spears into the least vital parts of the body of this dumb brute, which could not escape from them. I was glad

1850. MI

to see it breast, so service of treatment owner, in maux, an "that the had obser Christians the settler intercours cept in the that the vears, the t lest they see the settler in the that the vears, the t

dirty browning in loose water. The whatever; croscope we fifty diamet and minute Now would with the percould only

indignation

Wherev

into the b brute,

vas glad

1850. MINUTE ANIMAL AND VEGETABLE FORMS. 91

to see it tumble over with a spear sticking in its breast, so that it would feel no more pain in the service of such inhuman masters. I alluded to the treatment which the poor dog had received from its owner, in the presence of a great number of Esquimaux, and the explanation which they gave was, "that the two Esquimaux, whose recent conduct we had observed and deprecated so much, were not Christians, but were still uncivilised, living apart from the settlement at Proven, and not permitted to hold intercourse with them or the other Esquimaux, except in the most distant manner." Having discovered that the whole a Sair had come to Captain Penny's ears, the two della wonts withdrew from the ships, lest they should teel his threatened vengeance and indignation.

Wherever the ice had been very much decayed, a dirty brownish, slimy substance was observed, floating in loose flocculi amongst it, in the surface of the water. The naked eye could detect in it no structure whatever; but on viewing a drop of it through a microscope which magnified about two hundred and fifty diameters, it was found teeming with animal life, and minute vegetable forms of very great beauty. Now would have been the time to perpetuate them with the pencil and the chalk; but unfortunately I could only consign them to the bottle, with the ex-

which is v

by that m

pectation that their delicate siliceous shells would retain their forms until our arrival in England. one can conceive the vast numbers of these infusorial animalcules in the Polar Seas. Varying in size from  $\frac{1}{500}$  to  $\frac{1}{1000}$  of an inch, a single cubic inch will contain perhaps four or five hundred millions of individuals, each furnished with perfect instruments of progression. In some of them I could see the cilia in rapid motion, while, to use the words of Professor Jones, "they were swimming about with great activity, avoiding each other as they passed in their rapid dance, and evidently directing their motions with wonderful precision and accuracy."\* In others, no cilia could be detected: but as they, too, were seen in motion, although not so often as the others, there is no doubt that they also possess similar delicatelyconstituted organs. A beautiful sieve-like Diatoma was very abundant; but the shells which are siliceous were broken very readily. They resemble the Coscinodiscus minor of Kutzing. †

I do not think that these infusoria can be included in the forms of animal life, described by Captain Scoresby, under the comprehensive genus *Medusa*,

there appe them, exc says that grass-gree: still bays abundant. generally, is not con sential to t Strait, the dant where inches, at r the ice dis substance i pling of the timately sin tinged the it gave the well known phæ, and P and of vari diameter ur

change the called, to ma

<sup>\*</sup> A General Outline of the Animal Kingdom, by T.R. Jones, F.Z.S., 1841.

<sup>†</sup> Kutzing on the Diatomaceæ, p. 131., Table I., figs. x. xi. and xii.

p. III.

ld re-No

sorial

from will

of in-

ents of

e eilia

ofessor

at acti-

r rapid

is with

ers, no

re seen

icately-

Diatoma

are sili-

able the

ncluded

Captain

Medusa,

by T. R.

figs. x. xi.

which is very abundant in the Greenland Seas visited by that most distinguished Arctic voyager; nor does there appear to be the slightest resemblance between them, except that both are of very minute size. says that the sea is sometimes of an olive-green or grass-green colour. This is not at all peculiar to the still bays in Davis Strait, where the infusoria are so This phenomenon applies to the sea generally, for many leagues, or even degrees, and is not confined to the surface only; neither is it essential to that condition that there be ice. In Davis Strait, the infusoria are generally found most abundant where there is ice, never extending above a few inches, at most a foot, beneath the water; and when the ice disappears for the season, the brown slimy substance is rolled into rounded pellicles, by the rippling of the water, retires from the surface, and ultimately sinks completely out of view, having never tinged the water in the slightest degree, except when it gave the decaying ice a dirty appearance. It is a well known fact, however, that Entomostraca, Acalephæ, and Pteropodous mollusca, in great abundance and of various sizes, from  $\frac{1}{30}$  or  $\frac{1}{40}$  of an inch in diameter up to half a foot or more, cannot fail to change the colour of the sea in a remarkable manner.

At eight o'clock in the morning all the crew was called, to make an attempt to extricate the ship from

the drifting ice. A similar attempt on board the "Lady Franklin" proved quite successful, for she got clear of the pack about noon, but the Sophia, " poor thing," being a little astern, was carried away to leeward, until the pack was brought to a stand on the north end of the long flat island. I can bear testimony to the exertions made by her crew, under the able guidance of her commander, Mr. Stewart, and that of her mate, Mr. Manson, to free her from the ice. About midnight, after sixteen hours of almost uninterrupted heaving, warping, and towing, we got clear, and having plied up to the weather ice, for the wind was still northerly, we made fast within a few yards of the other ship, which could not advance to the northward, owing to the closeness of the pack to the land between the settlement of Proven and Saunderson's Hope.

We learned that Captain Penny and some of the officers of the "Lady Franklin" had been at the settlement, which I believe was eight or ten miles distance to the eastward. Captain Penny had seen the sub-governor (Proven being but a branch settlement), and had made enquiries about the missing ships, including the "North Star," which last we were looking for in the pack in the middle of the Strait. All his enquiries were answered in the negative; some of the Esquimaux indeed had never

heard of the bours at I for the lot Esquimau much easi owing to a ment to the nothing but obtained i strike a ha

made for u

May 318

1850.

beautifully
and althoughthe ice, we to make a pied a position and of gette it did not omid-day and there was a continued from the day, the and on the the air range.

water, +2

P. III.

d the

or she

ophia,

l away

and on

n bear

under

tewart,

r from

almost

we got

for the

n a few

ance to

pack to

en and

e of the

at the

en miles

had seen

h settle-

missing

last we

le of the

in the

ad never

heard of the missing expedition: but, like their neighbours at Niakoranak, they expressed great sympathy for the lost men of whom we were in search. The Esquimaux came off to us a second time, it being much easier to do so now than it was the first time, owing to a continuation of land ice from the settlement to the ships. The poor creatures deserved nothing but kindness at our hands, and I hope they obtained it; although at times we endeavoured to strike a hard bargain for boots or mits, which they made for us by the sanction of the governor.

May 31st. - Early in the morning the sky was beautifully clear, and the wind was from about north, and although it was not very pithy in its effects upon the ice, we had no doubt it would not fail in the end to make a passage for us along the land. We occupied a position in which we were sure of being safe, and of getting away with the first shift of wind, if it did not come from W. S. W. or N. W. Towards mid-day and evening the sky became overcast, and there was a light shower of flaky snow; but it only continued for a short time, when it cleared almost entirely from the sky. During the greatest part of the day, there were long streaky clouds settled above and on the northern horizon. The temperature of the air ranged from +23° to +33°, and that of the water, +29° to +30°. The appearance of the sky

and the high state of the barometer afforded pleasing indications of favourable weather.

While we waited here, I had an opportunity of ex. amining with the microscope a brown slimy substance. which was seen coming from underneath the fixed ice with the receding tide. As the free edge of the ice was very irregular from pressure and decay. any substance floating in the surface of the water would necessarily be entangled and detained, if its cohesion were sufficient to resist the force of the This could be seen very plainly with every water. tide, and the shreds and wavy ribands of the brown slime were frequently mistaken for seaweed (Laminaria saccharina), many feet in length, which under those circumstances it so much resembled. dition to minute siliceous animal forms, and also vegetable organisms which could only be discovered by a high magnifying power, this contained a beautiful moniliform siliceous alga, about  $\frac{1}{500}$  of an inch in diameter, of which the articulations are one and a quarter times as long as broad, containing green granular matter, which imparts to the whole plant its colour, when examined microscopically.

From Swartehuk to Proven the coast presents the same appearance as the Island of Disco; here and there abruptly terminating conical eminences with what, at the distance we were, appeared very much

1850. DIF

Saunderso the coast i and metar may be se

overlying, Captain of two Esq inducement prevail upo: their "fires his services. should be o unlikely to I forward to v think would be so cowar could have b man, who w They avoided beguile them that, by acce dition would upon them, tl come unintell

hand, and lov

the chief agen

97

to resemble a flight of steps. From Proven to Saunderson's Hope, and thence much farther north, the coast is almost altogether composed of plutonic and metamorphic rocks; volcanic rocks, however, may be seen occasionally protruding through, and overlying, the granite and gneiss.

Captain Penny endeavoured to secure the services of two Esquimaux for our Expedition; but all the inducements, he could hold out, completely failed to prevail upon any of those home-sick people, to leave their "firesides." An active young lad volunteered his services, upon condition that his mother's consent should be obtained. As this was a condition very unlikely to be granted, I think the lad merely came forward to wipe off the odium, which he began to think would attach to his people for appearing to be so cowardly. There were many at Proven who could have been spared much better than this young man, who was the only support of his mother. They avoided all kinds of conversation, that might beguile them in an unguarded moment into the idea, that, by accompanying our Expedition, their condition would be ameliorated; and if it were intruded upon them, the conversation was always sure to become unintelligible and unpleasant. Fear on the one and, and love of home on the other, seemed to be he chief agents which stood between us and them,

VOL. I.

AP. III.

casing

of ex-

stance,

e fixed

dge of

decay,

water

, if its

of the

a every

brown

(Lami-

h under

In ad-

nd also

scovered

a beau-

an inch

one and

ng green

ole plant

sents the

nere and

ces with

ry much

10

of the land-ice.

which it fell imparted to it.

easily, both from the b and radiati found that : us and a la the "crow's four hours brought to always tern not out of si there was a a gentle bre ward of nor very short

1850. HA

selves to

out their

weather a

day the he

position w

almost per

least four

sun during

fact accoun which was

The ice at

June 20

June 1st. — The weather became very mild, and the northerly wind died away; the ice began to slacken by the influence of the tide, and to open out, leaving space for us to proceed to the northward in the direction of Saunderson's Hope, along the edge The ships were cast loose, and tracked along; and, as about two dozen Esquimaux could be seen at the rope, along with our respective crews, we went on rapidly. They did not continue long with us, and in the course of the afternoon we were again alone, closely beset at the land-ice. wards midnight the weather became quite thick, and there was a slight fall of soft snow; and, what was very remarkable, each flake, as it fell on any part of the ship, was dissolved by the heat, which that on The ice began to slacken, and, after heaving and working for two or three hours, the ships were again in open water leading north; but, as the weather happened to be thick, and fearing that we might enter the loose pack, they were made fast to a small extension of land-ice in the vicinity of a small rocky island Loons were very abundant, and they were observed to be much more easily approached now than they were three weeks ago. This is always the case with these birds; and, I believe, it is owing to their peculiar habits immediately before they betake them seen gladly hap. III,

ld, and

egan to

pen out,

iward in

he cdge

ose, and

quimaux

espective

continue

rnoon we

ice. To-

hick, and

what was

y part of

n that on

began to

or two or

ben water

ned to be

the loos ttension of

ky island e observed

than they

e case with g to their

take them

selves to the perpendicular cliffs, where they bring out their young.

June 2d. - As morning passed away, the thick weather and the snow disappeared, and about midday the heat was most intense. We found that our position was in the immediate neighbourhood of an almost perpendicular cliff, rising to a height of at least four hundred feet, and fully exposed to the sun during nine hours of his greatest altitude. fact accounts for the high maximum temperature, which was registered at three o'clock in the evening. The ice at the foot of such cliffs must dissolve very easily, both by the heat which it receives directly from the brilliant sun, and indirectly by reflection and radiation from the cliffs. In the evening we found that a small barrier of ice intervened between us and a large "water," which could be seen from the "crow's nest," and, after towing and tracking for four hours with both crews, the ships were again brought to a stand. Towards night — for night we always termed it when the sun was low, although not out of sight—the sky again became overcast, and there was a little snow; but it was dry, and not flaky; a gentle breeze sprung up from a little to the eastward of north, which opened out the ice, and in a very short time our sails, widely spread, could be seen gladly inviting the kindly wind which carried us in a few hours clear of the ice, and in the direction of Saunderson's Hope. It made no difference to the commanders, whether all hands were out or not, for if the ships were under sail, and there happened to be the slightest chance of coming in among ice, night or day, fatigued or refreshed, it behoved them to be at their post, and they were at it. The amount of fatigue, which habit will enable a person to endure, is remarkable. A very ordinary "spell" for the whaler is two or three successive days and nights without any rest, and sometimes even a longer period.

June 3d.—At ten o'clock, when we were within a few miles of Saunderson's Hope, an Esquimaux came alongside in his kyak, and, after a little trouble, he succeeded in getting on board. He came from the settlement at Uppernavik, having heard that two ships were coming up from the southward, which were "not whaling ships." He informed us that no ships had passed the settlement to the northward this season, and that none had been seen since the whalers and the Danish ships had left it last season; and, in reply to our questions respecting water, he said there had been a large space of open water of the settlement, and to the northward of it, for a considerable time, at least for two or three weeks. It was really to be regretted, as we came along, that the

hand ice we thereby in progress makes not exp

About n

as the eve

1850.

necessary to proved very nine hours settlement. or twelve m flying in the them, and a "Lady Fra couple of he dead in the most part im they were lo their dying s not yet arriv have afforded and the Dan the loons in a rope from t large fragmer

three men.

moved in this

land ice was in a manner disappearing before us, thereby increasing our labours and retarding our progress more than any person can conceive who has not experienced it.

About noon we passed between two islands, and as the evening advanced it fell calm, and it was necessary to go a head with the boats to tow: this proved very irksome work, for it occupied eight or nine hours to tow from Saunderson's Hope to the settlement, although the distance is not above ten or twelve miles. Thousands of loons could be seen flying in the face of the cliffs, as we passed close to them, and a boat, which had been sent from the "Lady Franklin," shot four or five dozen in a couple of hours. It was very easy to shoot them dead in the shelves of the cliffs; but it was for the most part impossible to get them by climbing, so that they were lost, unless they fell into the water in their dying struggles. The season for the eggs had not yet arrived, otherwise Saunderson's Hope could have afforded an abundant supply. The Esquimaux and the Danish settlers, and also the whalers, rob the loons in their secure retreats, by descending on arope from the top, where it is either fastened to a large fragment of rock, or is held securely by two or three men. Several boats' cargoes of eggs are removed in this manner every season, without appear-

or a con-lar eeks. It thr

AP. III.

he di-

erence

out or

e hap-

ing in

hed, it

vere at

**enable** 

y ordi-

ccessive

netimes

within a

ux came

uble, he

rom the

hat two

1, which

us that

orthward

since the

t season;

vater, he

water of

, that the

102 ARRIVE AT SAUNDERSON'S HOPE. CHAP. III.

ing in the slightest degree to diminish the number of birds which lay them.

In the evening we arrived at the settlement about eight o'clock, and moored the ships to a small iceberg, which happened to be aground within half a mile of the land.

Engage Mr.
sources of the Settlen
Civilisation
to bad Ha.
Lutheran M.
scorbutics. Rapid Tide
Bad Prosp.
- Kingator.
Conveying
Iccbergs. Eider Duck

June 5th.—
tlement, Ca
arrangemen
respect to
to employ.
very useful
which they
and sledges.

umber

about all icehalf a

## CHAP. IV.

## FROM UPPERNAVIK TO KINGATORSOAK.

Engage Mr. Petersen as an Interpreter. — Uppernavik. — The Resources of the Settlements. — Loss of two Danish Ships. — Visits to the Settlements. — The Intelligence of the Natives. — Effects of Civilisation. — Diseases incident to the Natives. — Not addicted to bad Habits. — Insanity. — Habits. — Success of the Settlers. — Lutherun Missionaries. — Disease incident to the Settlers. — Antiscorbutics. — Character of Rocks. — Plumbago. — Deep Fiords. — Rapid Tides. — Dangerous Sledging. — Land-Ice disappearing. — Bad Prospects. — Season too far advanced. — Leave Uppernavit. — Kingatorsoak. — Mr. Petersen and Thomas. — Ptarmigan shot. — Conveying Power of Ice. — Extraneous Bodies on Glaciers and Icebergs. — Snow-Blindness. — Smull Islands the breeding-Plares of Eider Ducks. — Dangerous Navigation.

June 5th. — Immediately on our arrival at the settlement, Captain Penny went on shore, to enter into arrangements with Mr. Flasheur, the governor, with respect to interpreters, whom he was very anxious to employ. Two Esquimaux and a Dane would prove very useful to our Expedition, from the experience which they have in travelling over ice with dogs and sledges. They would also be useful in assisting

and teaching our men to capture seals on the ice: a process which, in consequence of the extreme wariness of these animals, requires very great care; so much so, indeed, that it is a very rare thing for the whalers to shoot them dead at their holes on the ice,

All the Esquimaux at the settlement soon learned that the services of two of their number were required, and that high inducements were held out to them, to come forward and volunteer in the search for lost "white men." High wages \*, a comfortable home on board ship, new acquaintances, the chances of finding wild Esquimaux, and of seeing new lands, and covered with ice too, so genial to his feelings, to say nothing of the high claims of humanity, -all these the home-sick Esquimaux of Greenland would not receive, in exchange for his enjoyments on his native soil. With his wife and children all huddled around him in his oily and dirty hut, his church and priest, governor and faithful foreman, he is happy and he is free. All, that we could say, completely failed to persuade any of them, to accept our invitations to cast their lot in with ours for even twelve

months, said, wha of our sl stand vio and on us." saying " ments, su would be a and what proofs tha charms of

 $\mathbf{A}_{1}$ 

One of t capacity of had a prop accompany sideration although al person, and he would h hours.  $\mathbf{I}t$ wife and tv dence in his

Mr. Mosser

considerably

in our way

<sup>\*</sup> Thirty shillings per month would be high wages for an Esquimaux, whose living costs so little, and who is content to live from day to day without making any provision for casualties, which may throw him entirely upon the charity of his friends.

e ice; xtreme ure; so

AP. IV.

for the he ice.

ere rel out to search fortable

chances
w lands,
feelings,
ty,—all

d would s on his huddled

s **c**hurch is happy mpletely

r invitan twelve

ges for an content to casualties, s friends.

months, which would soon pass away. One of them said, what he knew to be true, "that the strength of our ships, which we trusted to, would no more stand violent pressure among the ice than his kyak, and on that account he declined accompanying us." Another exposed his fear equally well, by saying "that after going far away from the settlements, surrounded on all sides by ice, where there would be no seals, our provisions would be exhausted, and what then should we do?" We had abundant proofs that fear of danger, as much as the endearing charms of their native soil, was a decided obstacle in our way.

One of the Danes (Mr. Petersen), who acted in the capacity of assistant governor under Mr. Flasheur, had a proposal made to him by Captain Penny to accompany us. This he accepted, after due consideration and consultation with his wife, who, although almost a pure Esquimaux, is a very sensible person, and very useful in the settlement. He said he would be ready to sail with us in twenty-four hours. It was rather trying for him to leave his wife and two children; but as he had every confidence in his kind friends the Governor and the Rev. Mr. Mossen, the priest, his anxiety for them was considerably diminished. He left thirty shillings,

or twelve dollars, per month for their use, with power to obtain a larger sum, if they should require it. His wages in the Expedition were settled at six pounds per lunar month, or seventy-eight pounds for the year; and a promise was made to him, that the interest of the Admiralty and of the Government of Great Britain, with the Directors of the Company whose service he was about to leave, should be solicited, in his behalf, before and after our return to England. It was understood that he was to bring a few dogs and his sledges with him, and this he seemed very willing to do. Indeed, it may be said of him, that the search for Sir J. Franklin appeared to interest him very deeply; and when circumstances opposed what, we thought, tended to throw any light upon his fate, Mr. Petersen felt the disappointment fully as poignantly as any person in the Expedition.

The settlement at Uppernavik is among the best in Greenland, although it is the farthest north. The income of the Governor, which is almost entirely dependent upon the annual produce of oil and furs, amounts to from three to four or five hundred pounds sterling. The natives and the settlers bring to him the seals and white whales they capture at a fixed price, which is generally paid in goods, such as coffee, sugar, biscuit, rye-bread, and other necessaries, which can only be obtained through him. The produce of

the settle in the Da of everyt dent shou the loss of sufficiency produce. with prov lost in on crews wer making for was saved ments, wh of their su be reduced maux then visions ove can be ma quate to s great dema around the been six y content hir bread, durin

It does not

with its con

disasters; b

power t. His oounds

AP. IV.

e year; nterest Great whose

ited, in ngland. w dogs ed very im, that

interest opposed ht upon fully as

the best th. The entirely and furs,

d pounds ng to him a fixed

as coffee, es, which

produce of

the settlements is removed every year to Denmark, in the Danish ships which bring out regular supplies of everything the settlers may require; but if accident should befal any of the ships, there is generally the loss of one year's produce, as there is not a sufficiency of casks provided to receive two years' Two of the outward bound ships, laden produce. with provisions, coals, and other necessaries, were lost in one season by running into icebergs. crews were saved by getting into their boats, and making for the settlements; but nothing of the cargo was saved, and, as might be expected, the settlements, which depended upon them, were deprived of their supplies. The Danes, in such cases, would be reduced to a state little better than the Esquimaux themselves, were it not for a quantity of provisions over and above one year's allowance, which can be made available, but which is quite inadequate to supply their wants without making very great demands upon the resources of the country around them. I have heard a clergyman who had been six years in Greenland, say that he had to content himself with less than half allowance of bread, during the greater part of winter and spring.

It does not necessarily follow that there is famine

with its concomitant diseases, in consequence of these

disasters; but it invariably happens that privations,

otherwise unknown, have to be endured; and the unfortunate settlement or settlements are reduced by such events so much, that their ill effects are felt for two or three years afterwards.

I frequently visited the settlement, and saw a little of the Esquimaux on several occasions. Some of the chubby little boys would follow two or three of us, to the top of a hill over the settlement. gratifying to hear their readiness in naming, when asked, any rock, stone, plant, or animal, that could There is hardly a natural object which comes under their notice but they know its history. Sun, moon, stars and sky, earth, land, water, and the animals which inhabit them, afford the civilised Esquimaux of Greenland useful and pleasing studies. Doubtless, much of what they say must be purely legendary; but they are not the less interesting on that account. Their practical knowledge of the weather, and their associations of good and bad weather with corresponding meteorological appearances, of the currents of the sea in various seasons of the year, of the formation of ice and the descent of glaciers, of the habits and resorts of animals on which they depend for their subsistence, and, above all, the ingenuity which they display in accomplishing, by exceedingly simple means, many things which to us appear very complicated, are more than enough to 1850.

convince
tellectual
navik and
ments, put
features
the Dani
of some,
expect.
character

has no co

grandmot.
There

among th

will not read and put he at once porter of From the which is ne over nearly meet with for more to church, with weathering period. Y burying-pla and baptise

nd the ced by felt for

AP. IV.

a little
e of the
e of us,
It was
y, when

t could t which history.

civilised
studies.
e purely
esting on

of the and bad appearseasons of

on which ve all, the

shing, by ich to us enough to convince us that they possess a large share of intellectual endowments. The inhabitants of Uppernavik and of Greenland, generally at all the settlements, present the unexceptionable and characteristic features of their aboriginals. Intermarriages with the Danish settlers have changed the appearances of some, but not nearly so much as one might expect. It is very common to see the Mongolian character predominating largely in a person, who has no connexion with that race except through his grandmother.

There is a very striking contrast to be observed among them; although physically the Esquimaux will not receive the stamp of race peculiar to the Dane, and put on his white skin and silken hair, yet he at once embraces his faith, and becomes a supporter of his creed, and a worshipper of his God. From the 60th parallel of latitude up to the 73d, which is nearly the latitude of Uppernavik, extending over nearly eight hundred miles of coast, you will meet with settlements, which have been established for more than a century, and where the neat little church, with a cross over its western door, has been weathering the Boreal blast during a much longer period. You will see inscriptions and dates in the burying-places, of individuals who had been born and baptised, who had lived to a good old age on

Some of could obtaintercour but chie out of a taken, kin partake o

1850.

A youn would pre much disa suicide.

difficult to

A whole short time who profes very soon enormity of escaping in they would and sledge drove away or twelve y cared not, of consequence covered from

treatment

had lost, w

their native soil, and who had died fifty years ago, full of hope in Him, whom the Lutheran missionaries from Denmark had taught them to believe, and led them to worship. There is not one, out of twenty, who does not conform in every particular to the teaching of the priests. It is not easy to make them change their dirty and indolent habits, for they like to wallow in filth and oil, and not to be over anxious about the future. It appears, as if this were a significant habit, which perpetuates the memory of the noble stock of "Innuit," to which they are proud to belong.

The natives are not subject to many diseases; inflammatory affections of the eyes are the most common, especially among old people, and, next to these, affections of the mucous passages, especially of the lungs, which generally occur twice every year, spring and autumn, and not unfrequently prove fatal to children and old people.

They seem to be addicted to very few bad habits. Smoking and chewing tobacco are commonly practised by the Danes, but the Esquimaux do not appear to have become slaves to either. Some of them, however, are great snuff takers. One female was so passionately fond of snuff, that she would sit a whole day with a small mortar and pestle, triturating the dried leaves, for the sake of her favourite luxury.

go, full
es from
them to
no does
thing of
change

AP. IV.

like to anxious were a emory of re proud

diseases; the most , next to especially very year, rove fatal

d habits.

practised appear to cm, howele was so it a whole rating the ce luxury.

Some of them would be fond of ardent spirits if they could obtain it. I fear they owe this taste to their intercourse with shipping, both English and Danish, but chiefly to the former, who give them spirits out of a feeling of extreme, but certainly very mistaken, kindness, as it proves so hurtful to those who partake of them. Insanity is not uncommon, but it is difficult to ascertain in what proportion.

A young man, who had flattered himself, that he would prevail upon his cousin to marry him, was so much disappointed by her refusal, that he committed suicide.

A whole family, who had been led away for a short time from the Lutheran Church, by a person, who professed belief in the sorcery of the wild Innuit, very soon became so startled and horrified at the enormity of their crime, that they resolved upon escaping instantly to some of the settlements, where they would be safe with the priests. Their dogs and sledges were immediately prepared, and they drove away so hurriedly, that when a fine lad of ten or twelve years of age fell off the sledge, they either cared not, or were afraid to wait, to pick him up; in consequence of which he perished. They soon recovered from their partial insanity under the kindly treatment of the Danes. The boy, whom they had lost, was eagerly sought for by the Danes; but

it was in vain. His body, however, was found the following spring, but much mutilated by ravens, which could be seen hovering over it before it was found.

They treat the insane very badly: one or two they have buried alive; others they neglect altogether, if they are not outrageous; and frequently One poor woman lost a hand coercion is used. from the tightness of the cords. It is not many years since a young man, in a state of insanity, was removed to a distance from one of the settlements and buried alive. The Danes made inquiries for this person, whom they had often seen; but their most earnest entreaties to know where he had been put, accompanied by promises of reward, met with a deaf car from the obstinate Esquimaux, until they were sure that the victim of their superstitious notions could not be alive. They believe in the power of keeping up intercourse with invisible agents, by which they possess the means of attacking persons whom they wish to injure. A violent attack of inflammation of the eyes, ending in total blindness, was attributed by the afflicted son, to the intercourse which he believed his father, a poor old man, had with evil spirits; and he wished his sight restored for one particular reason, -that he might kill his aged parent for doing such a bad thing. His only reason for supposing
loss of sig
profound
something
in a pool of
mancy is construinat
doing hard
injured per
popular cla
his doom is
without the

The proportion of the proportion of daughands, and mear them. when, for the conscious in creature of merry-makin less, the dest cussed and pleaves his modes, he tres

VOL. I.

from the se

nd the ravens, it was

AP. IV.

et altoquently a hand t many nsanity, e settle-

nquiries
out their
ocen put,
a deaf ear
vere sure
as could

ich they
com they
mation of

which he
with evil

ed parent eason for supposing that his father had been the cause of his loss of sight was a report conveyed to him, as a profound secret, that he had been observed doing something to the eyes of a dead dog that was lying in a pool of stagnant water. This species of necromancy is called "Illeceetooke," and those who are so unfortunate as to possess it, and to be discovered doing harm by its means, are murdered by the injured persons or their relations. As soon as the popular clamour is raised against one of their tribe, his doom is sealed, and he has to bow to his fate, without the chances of mercy which he might expect from the severest despotism.

The propensity, which they have to kill every creature which comes within their reach, is very remarkable. The fond mother sits with her little son or daughter on her knees, controlling the little hands, and snapping every intruding fly that comes near them. There is always a day of feasting when, for the first time, the passive hands of the unconscious infant have deprived some unfortunate creature of life; and there is much talking and merry-making among a whole tribe, while, doubtless, the destinies of the helpless child are fully discussed and prophetically explained. When the boy leaves his mother's side, and appears among the dogs, he treats them all without favour, and their vol. I.

1850.

poor ribs soon discover his increasing strength. It hurls stones, with insatiable cruelty, at the little "snow-bunting," the "lark" (Alauda alpestris?), and the "redpole" (Fringilla minor?); and if he happen to return to the hut, from one of his frequent excursions, with a ptarmigan, a hare, or, better still, with a seal, there is again a day of universal rejoicing. The whole neighbourhood is assembled, to partake of the feast which the good fortune of the young and promising sportsman has afforded; and ten to one but a "match" is bespoken for him, before the party breaks up.

Each of the settlements has generally four wooden houses, in which the priest, the governor, and subgovernor, and their servants reside. They are well furnished; and when one is ushered into the neat little parlour, after being in the huts of the natives,—when he looks out at the neat little window, with its clean curtain and painted sash, upon the ice and the icebergs, upon the sea and the rugged land, and upon the Esquimaux pursuing his daily avocation with his spear, gun, and kyak, a contrast is discovered, which makes him feel, that the European is from home. Let him look a little longer, and in other directions, and he will discover the church, with its neat paling and open door, telling him, that they are not from home, who live in its neighbourhood.

The pr ment of I of the Cor appointme established land, altho hutians (b settled in labours, w busily, earr upwards of present they fare, to or f they permit Arctic Circ in a few y settle in an Farewell to

It would I produced on winters, spe Esquimaux, hold such int is sure to ere the sun.

directors or

They are

e?), and
ppen to
excurer still,
ersal reabled, to
e of the
led; and
for him,

INT. IV.

L He

e little

the neat
natives,—
the neat
natives,—
the and the
and upon
n with his

r wooden

and sub-

red, which
com home,
directions,
leat paling
mot from

The priests are sent out to them by the government of Denmark, and the governors by the directors of the Company, through whom only promotions and appointments can take place. The form of religion, established in Denmark, is also established in Greenland, although of late years two or more Herrnhutians (better known as Moravian missionaries) settled in South Greenland, and commenced their labours, where the followers of Egede had been busily, earnestly, and most successfully engaged for upwards of one hundred and thirty years. present they are not encouraged, having to pay passage fare, to or from the settlements, in the ships; nor are they permitted to settle to the northward of the Arctic Circle. It is very probable, however, that in a few years they will be permitted to visit or settle in any part of West Greenland, from Cape Farewell to Cape York, without opposition from directors or government.

It would be very interesting to ascertain the effects produced on the minds of the Danes, by repeated winters, spent in the Arctic Regions among the Esquimaux, when they have so few with whom to hold such intercourse as may destroy the *ennui*, which is sure to creep in among them during the absence of the sun.

They are not subject to many diseases, at least to

epidemics; but, like the natives, in spring and autumn, the seasons for changeable weather, they become affected with rather severe colds and bron. chitis, which, however, hardly ever prove fatal to grown-up persons. Scurvy is sometimes, but rarely, met with; in which case it is generally removed by a return to fresh food, as winter passes away. skin of the white whale or of the narwhal is highly prized as an antiscorbutic; but unfortunately it cannot be obtained, when its use is most necessary: hence, recourse must be had to preserving it in a boiled state in vinegar. A plant (Pyrola media?) known by the name "bukoblather" among the Danes. which is very abundant, is also very highly prized as an antiscorbutic; and when they have any fears of the approach of scurvy, it is collected in basketsful, and a decoction or infusion made from it comes into general use.

There were a great many dogs to be seen prowling about the huts; but none of them ever threatened to attack us, when we attempted to enter the habitations of their owners. It was not unusual to be followed by three or four dogs, as well as boys, as if they, too, were anxious to know what we were doing on the soil, which was sacred to them alone.

Vegetation was beginning to spring beautifully. The Saxifrages, with the S. oppositifolia at their of Saundersd

head, wer them the among the caule) and might be in which is con In its im purity is 1 were the fir to Britain. the market, to persons v not the dir out orders

Immediate is a deep fi ward until it hundreds of passage to t says the rapi part, that t winter, even season has be feature obtai

the tide runs

prohibit all

ng and er, they d bron

HAP. IV.

fatal to at rarely, wed by a by. The

is highly hately it eccessary; g it in a media?),

he Danes,
prized as
y fears of
pasketsful,

omes into

n prowling
threatened
the habita-

sual to be boys, as if we were

n alone. eautifully.

at their

head, were in the most advanced state; next to them the Cerastium and the Willow, and, perhaps, among the latest of all, the Poppy (Papaver nudicaule) and the Scurvy-grass (Cochlearia officinalis) might be included. The settlement is upon an island which is composed of plutonic and metamorphic rocks. In its immediate vicinity, plumbago of tolerable purity is rather abundant. I believe the whalers were the first to discover it, and to bring some of it to Britain. It was found of considerable value in the market, and might have been a source of profit to persons who sent out ships for cargoes of it, had not the directors and the Danish government sent out orders to their representatives in Greenland, to prohibit all British ships taking any of it away.

Immediately to the eastward of Uppernavik, there is a deep fiord, which runs tortuously to the eastward until it reaches the glacier, whence it receives hundreds of huge icekergs every season, and affords a passage to them into Davis Strait. Mr. Petersen says the rapidity of the tides in it is so great at one part, that there is open water during the whole winter, even after the lowest temperature for the season has been registered. He says that the same feature obtains, in other parts of the Strait, where the tide runs very rapidly. In the neighbourhood of Saunderson's Hope, where the water is deep

1850.

from what

and the tide runs fast, the ice is weak in February and sometimes it hardly closes up altogether; so that sledging becomes dangerous. On one occasion he had to cross ice which was so weak, that, had the dogs come to a stand, they must have all sunk through it. At another time, one of the runners of the sledge sunk through it, and the dogs came to a dead stand, on a piece of ice a little stronger than where the sledge was. He had to crawl along, not on "all fours," but as widely spread upon the ice as he could well be; while every moment he was in imminent danger of passing through into the rapid tide, which would instantly have swept him below the ice never to be seen, Fortunately, however, he succeeded in getting his sledge out and righted, and ere long his dogs were carrying him over the rotten ice at a galloping rate.

During the whole of yesterday the weather was clear, so that we could command a fine view of the strait, both to the offing and the northward, on the outside of a great number of islands. The ice appeared to be much dissolved, and it was reduced to a state of "pack" close in with the islands; but it still covered the water, in such a manner as to retard navigation, as much as if it had been one continuous sheet. This will appear rather strange; I must therefore endeavour to make it clear

of course, vations m their days which I h navik on floes seven planted alo extending Hope; and settlement miles of fix on the wat war, from the "pack but the b fixed from subject to A smart br mained at I sail to the ing Melvill strait on th for the mo which exter the islands

favourable



HAP, IV.

bruary, her; so occasion nat, had nave all of the and the of ice a He had s widely ile every passing instantly be seen. etting his logs were ing rate. ather was e view of orthward, nds. The d it was with the in such a s if it had bear rather

ke it clear

from what has come under my own observation, which, of course, is but limited compared with the observations made by those persons who have been "half their days among the ice." In 1845, the whaler in which I happened to be engaged, arrived at Uppernavik on the 1st of June, having passed between floes several miles in superficial extent, which were planted along the edge of a great breadth of land ice, extending from the Black Hook to Saunderson's Hope; and, after endeavouring to get as near the settlement as possible, we found that nearly two miles of fixed ice still remained, where it had formed on the water. On viewing the strait to the northwar, from the top of the hill over the settlement, the "pack" could be seen in the offing as usual, but the bays and fiords either contained the ice fixed from side to side or large floes, which were not subject to be moved several miles with every tide. A smart breeze came off the land, and, having remained at Uppernavik but twenty-four hours, we set sail to the northward on the 3rd, and, after crossing Melville Bay, we arrived on the west side of the strait on the twenty-fifth. The ice along the land, for the most part, presented one continuous sheet, which extended in nearly all cases to the outside of the islands most distant from the coast, and when a favourable wind came, no matter how light it might

them as desirable is too m

1850.

The or change in which we cumbered desirable of its bein selves with perseveran

There we the clear very from the in reason to early Mr. Peters kind friend who soon and then no their boat,

Mr. Peter board, from were all he which he up, at a sul

course to th

be, it always proved favourable for the drifting ice. removed by its influence from that which was fixed to the land. In the following year the same ship arrived at Uppernavik about the same time, having had considerable difficulty among very much broken. up ice along the land, and found not two miles of land ice elose to the settlement, but the open water rippling on the beach; from the top of the hill nothing could be seen but loose ice among the islands, between which and the pack, in the offing, there was no separation. After hard toil Melville Bay was reached, and it was, if possible, in a worse state for navigation than any other part of the strait from the decayed condition of the ice in it, Every effort was made to make a "north passage," but without avail. Had we been but ten days later in 1845, perhaps we should have been too late for an early north passage. This seems to be well proved by the slow progress which Sir J. Franklin's ships made, through Melville Bay, in company with the "Enterprise" of Peterhead, during the same year, but later in the season. Again, had we been earlier in 1846 there is no doubt a passage would have been made before the end of June; and I firmly believe there is as little doubt it would have been made had the ships persisted until August, at which time it would have been useless to

ing ice, s fixed ac ship

HAP. IV.

having prokenniles of n water

the hill ong the offing, Melville

a worse of the

passage," en days peen too

ns to be Sir J.

Bay, in eterhead,

Again,
doubt a
e end of
doubt it

sted until

them as whalers. If an early north passage is desirable it must be attempted early, before the ice is too much broken up, otherwise it will be a failure.

The only thing that could effect a favourable change in the ice would be a strong easterly wind, which would clear out the "scum," that encumbered the sea among the islands: but however desirable this might be, there seemed no chances of its being obtained, and we had to content ourselves with the idea of advancing slowly by dint of perseverance.

There was a light breeze from north or northeast; the clear weather of yesterday still continued, and, from the indications of the barometer, we had every reason to expect it would favour us for a few days. Mr. Petersen came on board, accompanied by his kind friends the Rev. Mr. Mossen and Mr. Flasheur, who soon had to bid him an affectionate farewell, and then make their way back to the settlement in their boat, while we, having set all sail, shaped our course to the northward.

Mr. Petersen brought four fine looking dogs on board, from the settlement at Uppernavik, which were all he had there; but there were three others which he expected we should be able to pick up, at a sub-settlement, in the neighbourhood of a

group of islands known to the Esquimaux by the name Kingatorsoak. In the evening a dense mist came on and the wind died away, notwithstanding which, we arrived at the edge of a decayed floe on the south side of the islands. The Esquimaux observed the ships and came off to us, although the ice was so bad in many parts, that they were in danger of falling through. There was a Dane among them whom Mr. Petersen knew, and to whom he had lent some of his dogs. Thomas-for that is his name - lives among the pure natives, kills seals and other animals as they do, and is married to one of them. He makes the best of his time for himself and his family, receiving oil and skins from the Esquimaux, and giving them in return such things as they may require, of which coffee and sugar are At the end of June he removes his the principal. year's produce to the chief settlement, and hands it over to Mr. Flasheur, who pays him for it in money or in goods. He sometimes deals with the natives for the Governor, especially if they have bear-skins to dispose of. He generally visits Uppernavik once or twice a quarter, but his home, in every sense of the word, is somewhere in the neighbourhood of where we saw him. There he lives, appearing to be as happy as a king among the Esquimaux, shut out

1850. PA

brother
half Dan
on and i
without
but his w
endeavou
to be hi
were wan
have eigh
half-a-cro
Mr. Peter
his wife an
pressions

their first

circumstar

found his

we cast of

north, was

with a boa

islands and
June 6th
hours in th

us to a statistical

the mist a

1850. PARTING OF MR. PETERSEN AND THOMAS. 123

in a manner from the world and the society of his brother settlers, carrying on his wild sport, dressed half Danish, half Esquimaux, among ice and icebergs, on and in the sea, islands, rugged land, and glaciers, without perhaps anything in the world to eare for, but his wife and children, whom, there is no doubt, he endeavours to make happy, -as happy as he appears to be himself. He soon found out the dogs that were wanted, and, as Mr. Petersen was anxious to have eight, four for each ship, he sold him one for half-a-crown. He was not deficient in sympathy for Mr. Petersen, who was a little depressed, on leaving his wife and little boy and girl. They parted with expressions of mutual affection and ardent wishes, that their first meeting would be under no less favourable circumstances than their parting. Thomas soon found his way to the land with the Esquimaux, and we cast off from the ice, and endeavoured to proceed north, wading in the fog and snow, groping our way with a boat ahead, towing among "sunk rocks," small islands and icebergs.

June 6th.—A light breeze came away for a few hours in the morning from southwest, which brought us to a stand, by setting the ice close in with the islands. Towards noon it was clear and calm, for the mist and snow disappeared, and the wind died

IAP. IV.

oy the e mist anding ed floe

aimaux

igh the

vere in

Dane

and to as—for res, kills

time for ins from

ugar are loves his hands it

n money natives ear-skins

wik once sense of rhood of

ing to be

The highest temperature in the entirely away. shade which we registered, was 50° at three P.M. but that of the sea water was never above 31°. The ships were made fast to a small iceberg which was aground on the north side of a small island. A party went to the top of an island which was close at hand, and had a splendid view of the Strait. Penny discerned seven or eight ships coming up the Strait, off the settlement of Proven: yet the distance between him and them must have been upwards of seventy miles. He could also discern abundance of open water to the northward of Berry or Buchan island; but there were no hopes entertained of getting into it soon, on account of the loose condition of the ice between us and that island. Large flocks of eiderducks were seen, but they were so shy and wary, that we could never get within shot of them. recent dung of ptarmigan was seen in great abundance, and two of these birds were shot: the plumage of the male was unchanged, but that of the female had almost entirely changed from white to grey, and in this respect it harmonized with the rocks around. They were discovered first by their peculiarly low wild call, sitting on a prominent rock, and, as they were approached, they first dropped from the eminence, and then could be seen wheeling in noiseless flight to the opposite side of a rugged ravine,

1850.

which d

They w "call," a get with

seen trui

of grani

character

west, hug

cliffs, and

fancy a g

work, wit

among than elevat

paratively

we obser

flaw, meas

breadth, a

the hard

ferent stru

time, were

ence to t

beneath th

occupied,

carrying ea

seattering

hundred m

n the

AP. IV.

e 31°. which

id. A close at

Captain up the listance

ards of lance of Buchan

f getting on of the of eider-

d wary, n. The

t abundplumage e female

rey, and around.

arly low

, as they the emi-

n noise-

l ravine,

which divided the island into two nearly equal parts. They were followed, and again discovered by their "call," and, after a little stratagem had been used to get within shot, they were both killed, and could be seen trundling down the hill.

This island and others close to it are composed of granite, gneiss, and other rocks of a primitive character. In the ravine, which runs from east to west, huge masses are set free in the overhanging cliffs, and precipitated to the bottom. One might fancy a gang of quarrymen to have been busily at work, with gunpowder and other destructive agents, among the rocks but a few weeks previously. At an elevation of from thirty to forty feet, on a comparatively level part of the west side of the island, we observed a block of granite without a single flaw, measuring sixteen feet in length, fourteen in breadth, and twelve feet in height, and resting on the hard rock beneath, which presented quite a different structure. How it came there, and at what time, were questions, which could be solved by reference to the period in which the island was still beneath the waters of the ocean, which was then occupied, as it is now, by thousands of icebergs, carrying each, perhaps, thousands of tons of rock, and scattering it over the bottom of the sea, for many hundred miles distance from the spot whence it had

been received. The specific gravity of granite being 2.5, this block would weigh at least one hundred and eighty-six tons; it would require a cube of ice, with a side of forty feet, to give it buoyancy in the water, and seven fathoms water to float it along, From this it may be easily conceived what an enor. mous mass of extraneous material icebergs several miles in length and breadth, and drawing two to three hundred fathoms water, are capable of transporting from one place to another, without appearing to be in the least encumbered by it. Mr. Petersen told me that he once laid his nets for white whales in the month of October along the land, where there were only a few fathoms water, and, having left them quite clear, he returned in a few hours to examine them. and, as may be supposed, was pleased to find that some of the buoyant parts had disappeared under water; a sure sign, he thought, that the animals for which they were intended had been entangled in their meshes, and had died, and sunk to the bottom. He proceeded at once to haul them in, but, to his astonishment, they did not contain a white whale, but an enormous boulder, which he found it impossible to move on the bottom, or to disentangle; and the only way by which he recovered part of his net, was to cut away the portion of it in which the boulder lay. berg had been observed in the neighbourhood, which,

1850.

in pass

Ther

neous 1 conveye glacier overhan quantiti its surfa subseque from the boulders This is t to be no tween G account iceberg considera ledges u the accur and some have con after its melting, received v two hund

Icebergs,

1850.


appearing

water; a

A small bod, which,

in passing, took the opportunity of dropping one of its jewels into the nets.

There are three different modes by which extraneous matter can find its way to icebergs, to be conveyed by them to distant parts. When the glacier is moving downwards through a valley, the overhanging cliffs, if there be such, precipitate large quantities of rock in all stages of disintegration to its surface, which may or may not be imbedded in subsequent accumulation of ice, and violent débâcles, from the smaller valleys on both sides, bring and win boulders rolled smooth and rough sand and mud. This is the most important mode; and there seems to be no essential difference with respect to it between Greenland and the Alps, according to the account given by Professor J. Forbes. After an iceberg has been drifting down the Strait for a considerable time, it often presents a great many ledges under water, which cannot fail to receive the accumulations of rounded pebbles, mud, sand, and sometimes large boulders, which coast-ice may have conveyed from the adjacent shores; and, after its centre of gravity changes by subsequent melting, whatever its submerged parts may have received while in that state, may occupy a position two hundred feet above the surface of the water. Icebergs, with perpendicular or overhanging sides,



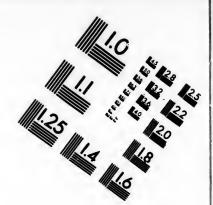



IMAGE EVALUATION TEST TARGET (MT-3)



Photographic Sciences Corporation

23 WEST MAIN STREET WEBSTER, N.Y. 14580 (716) 872-4503 OTHER PRINTERS OF THE PRINTERS



are frequently carried into the face of cliffs also perpendicular, where the depth of water is generally very great, and not unfrequently they come into the closest contact with the disintegrating rocks, which can, under such favourable circumstances, be easily removed in considerable quantities.

While we remained on the island the effect upon our eyes of the powerful rays of the sun, reflected with increased intensity from the white snow, was often relieved, by having to walk over some parts where the black land or rock had been left bare by the melting snows; but when we had to cross a small ledge of ice which extended right round the island, it was so painful, that each could be seen contracting and screwing up his features to admit as little light as possible into his eyes, already deeply congested.

The Esquimaux use goggles made of wood, with only a narrow chink for the admission of light. The Danish settlers use glass preservers of various tints, but generally green is preferred. From what I have seen I think the plan of the Esquimaux is the best; and it accords with the relation there is between the eye and light. If the rays of the sun for which the eye is adapted be transmitted to it through a medium which alters its colour, it must also alter its character, and, instead of proving salutary, the remedial agent must become hurtful. Every function is performed

1850. E

under th stimulus which it cease alto the actio gestion i light of t and expos with imp when reno face, and violet ray result, and tion must light that can be do the Esquir with sidecolour inst

coated witl

corrosion,

VOL. I.

<sup>\*</sup> Since wingsurgeon R. voyagers, spe is substituted black horse-I wire gauze; I that being a g

ffs also enerally into the s, which e easily ect upon reflected 10w, was me parts t bare by ss a small ne island, ntracting ittle light gested. ood, with tht. The ious tints, nat I have the best; tween the which the a medium

character,

dial agent

performed

under the influence of some stimulus; and when that stimulus is withdrawn, the action of the organ to which it is peculiar becomes languid, if it does not cease altogether. Also, when it is applied in excess, the action is increased in due proportion, and congestion is the invariable result. The wholesome light of the sun is the proper stimulus of the eye, and exposure to it, as Nature intended, will be borne with impunity; but if the eye be exposed to light, when rendered intense by reflection from a white surface, and probably also altered in its character by the violet rays being absorbed, congestion will be the result, and, if the cause be not withdrawn, inflammation must follow. It is not then the character of the light that has to be altered, but its quantity. can be done by goggles, according to the custom of the Esquimaux; but I believe far better by spectacles with side-shades, using fine wire gauze of a black colour instead of glass. The wire ought to be first coated with fine silk or cotton thread, both to prevent corrosion, and also to maintain a black colour.\*

<sup>\*</sup> Since writing the above I have seen R. M'Cormick, Esq., Surgeon R. N., who has suggested, for the use of Arctic voyagers, spectacles in which horse-hair gauze of a black colour is substituted for glass of every description. The effect of the black horse-hair gauze is exactly the same as that of black wire gauze; but it is much better, because corrosion is avoided, that being a great objection to the other.

over wother is grass, we the sum ducks refrom for

1850.

remove

The d

that between the ast the stee to a good when the passages.

the south side of the island vegetation was beginning to assume a vigorous appearance, while on the opposite, or north side, everything was still frozen up as if it had been winter. The larvæ of Lepidoptera could be seen crawling actively over the lichens and mosses, and gnawing the newly-budded leaves of some of the plants. Coming off to the ships in our boat, a small bird was observed on a rock, over which the little waves of the returning tide were rippling gently, and frequently wetting the feet of the bird while it was picking at something in the cracks in the rock. It was found to be a sandpiper (Tringa maritima), which is very common on the shores of Davis Strait.

The island is planted on and among whole clusters of small rocks and small islands surrounded by very deep water. Now one can see the drifting floe ice aground upon some of the rocks, and, perhaps a quarter of a mile on either side, icebergs one hundred and fifty to two hundred feet high, drawing upwards of two hundred fathoms water, are carried backwards and forwards by the wind or tides without touching the bottom. The low islands are clothed with short grass between protruding masses of granite, where the disintegrated rock has been accumulating. In this grass the eider-duck hollows out a depression in which she lays her eggs and covers them carefully

eginning
on the
rozen up
oidoptera
hens and
leaves of

ps in our ock, over tide were he feet of ng in the sandpiper

on on the

ole clusters
ed by very
ng floe ice
perhaps a
ne hundred
ng upwards
backwards
it touching

l with short nite, where clating. In epression in

m carefully

over with grass and down. There are, however, other islands much higher than those, and without grass, which the eider-duck makes her resort during the summer months. The breeding localities for the ducks require to be insulated for the sake of safety from foxes, and sloping so as to enable them to remove their young to the sea as soon as they are hatched.

The danger of navigating a sea so full of rocks as that between us and Berry or Buchan Island may easily be conceived. The lead and line are of no use; for the ship's bow may be against the rock when the line will run out twenty or thirty fathoms at the stern. It is rendered safe to a certain extent by ice grounding on some of the rocks which are at the surface of the water: but nothing is equivalent to a good "look out," which must always be kept when the ship is steering through such intricate passages.

the ice

## CHAP. V.

## FROM BERRY ISLAND TO MELVILLE BAY.

Very little Progress. — Berry Island. — Severe Labour. — Light Iee. — Open Water off Cape Shakleton. - Conformation of Berry Island, - Safety of Ships at Icebergs. - Ducks and their Enemies. -Dredging. — Merlangus and other Fishes. — Lepadogaster. — Vo. racity of the Gammarina. - The persistent Odour of the "Smelling Seal." - Entozca. - Food of the Seal. - Small Islands. - Running Water. - Eggs abundant. - South-east Gale. - Moored to a rocky Point. - Pure Water and brackish Water on the Land. - Land subsiding. — Esquimaux Graves. — Tussoosak. — Danish Travelling Party. - Captain Austin's Squadron. - General Features of the Coast. — Vegetation. — Action of the Sea upon Icebergs. — Visit to Captain Austin's Squadron. — Opinions of the Whalers. — Pleasant Weather. — A Man dying on Board a Whaler. — Leaving the Whalers. - Great Heat. - Signalizing Captain Austin's Squadron. - Cape Shakleton. - Fine Weather. - Narrow Passage. - The Steamers.—Glacier.—Abundance of Eggs.—Vegetation.—Opinions respecting the Ice. - Baffin Islands. - Small Fishes on the Ice. -Melville Bay.

June 12th. — The evening of the 6th was as calm as possible, and the sky was clear, although at first there was a thin mist. We could see objects very distinctly at a great distance, without the assistance of refraction, which at times is great in the Arctic Regions. The tide shifted the position of

althoughthe boa At mids was of brought against us. This

were aga

which wa

After

ice, we a

Berry Isi one side, other. The aground east of Burde 57° this island quite so not and cost have often twenty-for have been four for resident.

fatiguing

the ice on the north side of the island, and opened out a passage for us, which was readily occupied, although we had no means of advancing except by the boats towing, which is but sorry work at best. At midnight a north-easterly breeze came on, which was of great assistance to us at first, but it soon brought a great quantity of loose and decayed ice against the cluster of islands to the westward of us. This so much retarded our progress, that we were again brought to a dead halt at a small iceberg, which was fast aground.

After hard work for six days among the loose ice, we at length got into a space of water which Berry Island makes, by bringing the ice up on the one side, while it can drift away by the tide on the other. The ships were moored to a small iceberg aground on the edge of an island, about four miles east of Berry Island, in latitude 73° 20', and longitude 57° 20'. The distance from Kingatorsoak to this island is not more than thirty miles, if it be quite so much; yet it occupied six days of our time, and cost the poor sailors a great deal of sweat. I have often observed "all hands" called four times in twenty-four hours, and not at all unfrequently they have been working twenty hours out of the twentyfour for many days in succession. When so much fatiguing exercise had to be endured, the allowance

and. — Land ish Travelling eatures of the gs. — Visit to rs. — Pleasant — Leaving the in's Squadron. assage. — The on. — Opinions on the Ice.—

Light Ice. -

Berry Island.

Enemies .-

aster. — Vohe " Smelling

s. - Running

ed to a rocky

Ithough at see objects out the asis great in a position of of provisions and spirits was increased, sometimes one-third, but more frequently one-fourth. It was exceedingly disheartening work; for many times all that had been gained in a whole day would be lost, in half an hour, by a change of tide or an air of wind. The ice was so light and so much decayed, that it flew like froth upon the water before the wind or with the tide; and there was no getting away from it by taking shelter behind an iceberg or small island, for it poured in upon the water in the eddy all round us, appearing to be seeking shelter as well as ourselves. From Berry Island to the eastward, until you reach the glacier, the distance varies very much according to the disposition of the land. generally about twenty miles; but not unfrequently a space between two islands can be observed, where it is upwards of thirty. In whatever direction we looked, east, west, north, or south, nothing could be seen but ice reduced to a state of "pack," in which the ships could do nothing. Had we been in the middle of the Strait, I do not think the ice could have been in a more unfavourable condition for There were, however, two or three navigation. large floes between us and some islands to the eastward, through which we expected to be able to make a passage in that direction, and thence towards Cape

Shakleton, where every day, from the top of the

island, which which wover the more to Penny them, cobserve chance of

1850.

Eider numerou few dov petrels), (Larus and burg

several h

we so m

The g to west. the easte running parts as there are favourable water se

large hu the ground bergs tak 1850.

mctimes

It was times all be lost, in

of wind.

l, that it wind or

ng away or sınall

the eddy er as well

eastward,

aries very

nd. It is frequently

ed, where ection we

could be

" in which

een in the ice could

dition for

or three

the east-

le to make

vards Cape

op of the

island, we could see most clearly a large open water, which was lost to our vision beneath a "water sky" over the Baffin or Duck Islands. Nothing could be more tantalising than this; and certainly Captain Penny and Captain Stewart had little to console them, on their numerous visits to the island, to observe if there were any favourable changes, or any chance of our being able to advance in the direction we so much desired.

Eider ducks and long-tailed ducks were very numerous, especially the former; there were also a few dovekies, loons, terns, molleymokes (fulmar petrels), and gulls, the latter including kittiwakes (Larus rissa), herring-gulls (Larus argentatus), and burgomasters (Larus glaucus), of most of which several had been shot.

The greatest length of Berry Island is from east to west. It is almost inaccessible on all sides except the eastern, where there is a reef about a mile long running due east, and so raised in two or three parts as to resemble several islands, between which there are accumulations of sand in consequence of a favourable eddy. Along its north and west sides the water seems to be deep; for huge icebergs and large hummocks approach near before they take the ground. On the south and east sides, the icebergs take the ground at a much greater distance,

CHAP, V.

perhaps a quarter or half a mile, and afford shelter to ships to leeward of them when there is a southerly wind, and the ice is drifting with great violence from the southward. No pressure of drifting ice can drive an iceberg, of even very small dimensions, into shallower water than it would occupy altogether independently of the pressure of the ice. Hence, ships between it and the land, which has a sloping descent, are in no danger whatever of being driven ashore. The dangers of the whalers would be materially increased, were it not for the safety such a place affords to them during southerly winds.

June 18th. — During our visits to Berry Island, the ducks, which frequent it, were found to have commenced laying, and we were thus afforded fresh eggs every day. Some of the nests had occasionally as many as three eggs in them, -of course they had not been visited for as many days; while other nests had an egg removed from each every successive day for eight or nine days. I do not think removing the eggs, before hatching is commenced, is attended with any bad results to the ducks, except, perhaps, making them a little later in the season. If hatching be commenced, however, it is very unlikely the bird will again begin to lay. The Esquimaux always remove the eggs before the birds begin to sit upon them, until they have collected

enough hatch c offering greater the bear swims fi without one islar The fox landed or live well short; fo sessor, an master gr the eggs, duck has idea amo smear the disgusts t although and that th this proces thing but

except the

the egg it

and if it b

one can ne

helter to outherly nce from ice can

ons, into

Hence,
a sloping
ag driven
be mate-

ty such a ls.

ry Island,
I to have
afforded
nests had

them,—of any days; from each

ys. I do atching is alts to the

le later in however,

in to lay. before the

e collected

enough, after which they allow them to lay and hatch during the remainder of the season, without offering to molest them in any way. They have greater enemies than the considerate Esquimaux, in the bear, the fox, and the burgomaster. The bear swims from island to island, and plunders their nests without mercy; but he does not remain long on one island; and they soon resume their old habits. The fox is often carried along upon drifting ice, and landed on one of the duck-visited islands. live well for a short time, but it will necessarily be short; for the birds all leave him sole lord and possessor, and do not return that season. The burgomaster gull is always at hand ready to seize upon the eggs, wherever an unwary and perhaps careless duck has left them uncovered. It is a common idea among the whalers that eider-ducks coat or smear their eggs with some feetid secretion, which disgusts the burgomaster at them so much, that, although pressed for food, he will not attack them; and that those only are open to his attacks, in which this process has been neglected. I think this anything but plausible; for there are no secretions except the evacuations, and that which accompanies the egg itself in its passage through the oviduct, and if it be said to be by either of these, then the one can never be absent, while the other has never

been observed in the nests. The only protection they have for their eggs from the keen-sighted burgo-master is a covering either of down, which they pluck from their breasts and the lower part of their bodies, or of grass, both of which are sometimes found in the same nest. The down is generally intimately mixed with small fragments of rock or sand, which prevents it being blown away without interfering with its usefulness in preserving warmth and seclusion.

June 21st. — Several whalers were observed coming up from Kingatorsoak, which we had but left on the 6th; but their progress, like our own, was very slow, owing to the loose drifting ice, which by this time had become so decayed, that a smart breeze might drift it all away, without any fear of it's being brought to a stand by coming against grounded icebergs or the islands. They were observed following a route leading close in shore, where there was open water among a number of small islands. water off Cape Shakleton still tantalised us: sometimes it would be within ten or fifteen miles of us, and again it could hardly be distinguished from the top of the island with our best telescopes. The commanders kept a constant out-look upon the ice, both to the northward and to the eastward; and in the latter direction it was gratifying to observe that only

1850.

one "ni shore. believed

enstward and ever when, all

and we wat the ice

While
Island dr.
Goodsir,
sions I a
which en
would hav
perience.
before us,
wonderful.
Annelidan
bling out
again inclid
downwards
fifteen fat

and percur

are studded

white spott

time, that regular and CHAP, V.

otection 1 burgo-

ch they

of their

obscryed

there was

nds. The

of us, and

the top of

metimes

enerally

rock or

without

warmth

had but

our own,

ce, which

t a smart

fear of it's

grounded

ed follow-

sometimes

The com-

e ice, both

and in the

e that only

one "nip" intervened between us and the water in On one occasion, when Captain Penny believed that an opening had been made to the northcastward, the ships were cast loose, all sail was set,

and every one looked forward to a speedy release, when, all of a sudden, a thick fog closed in around us,

and we were glad to get back to our old moorings

at the iceberg.

While we lay in the neighbourhood of Berry Island dredging was frequently attended to, by Mr. Goodsir, to whose extreme kindness on many occasions I am deeply indebted for valuable lessons, which enabled me to attend to a duty which I would have otherwise neglected from want of ex-The display of animal and vegetable life before us, when the dredge was emptied, was really wonderful. Whole heaps of Mollusca, Crustaceans, Annelidans, and Echinodermata could be seen tumbling out from among masses of sea-weed, which again included great varieties, from the Laminaria downwards to the simple brittleworts. In ten to fifteen fathoms Laminaria with a perforated frond and percurrent midrib are very abundant; and they are studded over with minute corals, which impart a white spotted appearance. It occurred to me, at one time, that these animals might have produced the regular and sieve-like perforations all over the leaf;

1850.

but, having observed the perforations when the plant was in a very early stage, I had every reason to believe that they are peculiar to it in its natural state, At the same depth, the sea-urchin, and great varieties of worms (Annelides), are very abundant. Shallowing the water a few fathoms, Crustacea became very abundant, but none were of very large size. (Crangon and other allied genera) are the largest. but not the most abundant. Nudibranchiate Mollusca are very abundant at this depth, and several specimens of the Doris and Tritoniæ were obtained. It is however, in from one to six fathoms that the greatest variety of form of both animal and vegetable life is to be found. The frond of the Laminaria, taken from that depth, presents a living surface of minute Entomostraca (Cyclops), which can be seen running about and struggling, after the plant is removed from the water, and not unfrequently rupturing the slender peduncle of their external pouches of fecundated ova, which are often left in detached masses behind and The bottom is covered with a thick around them. coating of brown slime, which is composed of conferva and other minute algæ of great beauty, when examined microscopically, and is the habitat of myriads of creatures belonging to the genera Caprella, Cyclops, Gammarus, &c. Several small fish were obtained. The "River Bull Head" and the "Father-lasher"

were rep and the carbonar obtained are distri the adjoi to the su place am the floes, the ivory localities have ofter turned-up may not often exam visited the ever faile

One or to were obtain in length, body for so wieldy hear danger of to hide itse which can

eyes are

borated.

he plant n to beal state. varieties allowing ry abun-

CHAP. V.

shrimps alargest, Mollusca ral speci-

ed. It is, e greatest ble life is

ria, taken of minute n running

oved from he slender dated ova,

behind and ith a thick of conferva

when exaof myriads la, Cyclops,

e obtained.

her-lasher"

were represented by Cottus quadricornis and polaris. and the whiting of the British coasts, by Merlangus carbonarius and M. polaris, of which specimens were obtained. These two species of the genus Merlangus are distributed very extensively over Davis Strait, and the adjoining Polar Seas. They generally swim close to the surface of the ice, and when disturbances take place among it, they are not unfrequently left dry on the floes, ready to become an easy prey to such birds as the ivory gull (Larus eburneus), which always frequents localities where the ice is suffering from pressure. have often seen those birds picking among the newly turned-up ice, as well as at the edge of the ice that may not have shifted its position; and I have often examined the contents of their stomachs, and visited the localities frequented by them, and hardly ever failed to find the above remark fully corroborated.

One or two specimens of Sucking-fish (Lepadogaster) were obtained. It is not above ten lines or an inch in length, and the head is out of all proportion to the body for size. The creature seemed to carry its unwieldy head with great difficulty, and to be in constant danger of being attacked, for it always endeavoured to hide itself, or to seek seclusion among the confervæ which came up along with it in the dredge. eyes are very large and prominent. This seems

1850.

to be a provision of Nature to conceal the creature from detection; for, if once it is detected. I do not think it can escape from its enemies. The first individual I caught was at once removed from the dredge into a glass vessel, containing sea. water and a great variety of Crustaceans, and among others the Gammarus Arcticus. In a few (perhaps not two) minutes, the new-comer was discovered and seized by one of the Gammarinæ: in an instant three or four more rushed into the "melée;" and before I could render any assistance, or interfere with the depredations committed on my little prize, no part of poor Lepadogaster remained but his head. The Gam. marus Arcticus is so abundant in the Strait, and it attacks animal matter with such rapacity, that dead seals cannot be left in the water one night, without sustaining serious damage; and in less than two days, in some localities, an entire seal of large size, with the skin unbroken, except where the wounds by which it died had been inflicted, will be found reduced to a perfect skeleton. I observed a dead seal in the water, which an Esquimaux had been towing for three hours. A great number of these active little creatures were in the water around it, and they could be seen going in the direction of one of the wounds in the skin, by which they entered a large chamber which they had hollowed out beneath

in the fl Mr. Pet of the s only suc be in sl is a vari which M hispida Danish the male in his sn animal v great ma other skin in the ste female wi disagreeal It is rema repelling her flesh

I looke men were tacea and known spe of Merlan

flesh of t

unless the

he creaected, I enemies. removed ning seaid among (perhaps vered and tant three l before I with the no part of The Gamait, and it that dead ght, withless than al of large where the ed, will be observed a

iter around direction of ney entered but beneath

imaux had

number of

in the flesh and blubber, of which they are very fond. Mr. Petersen shot several seals; but, in consequence of the sinking tendency they have at this season, we only succeeded in getting one, which happened to be in shallow water. It was the rock seal, which is a variety of the common seal (Phoca vitulina), and which Mr. Petersen says is the "smelling seal" (Phoca hispida of some authors). It is believed by the Danish settlers that the disagreeable odour which the male seal possesses, at certain seasons, resides in his snout. It is very persistent. The skin of the animal will not only retain the smell itself after a great many dressings, but it will also import it to other skins that may be brought into contact with it in the storehouse. A few minutes contact with the female will so infect her flesh, that it becomes equally disagreeable when used as food as that of the other. It is remarkable, however, that she has the power of repelling it while alive, for it can only be imparted to her flesh after death. The natives do not use the flesh of the male as food when it is in this state, unless they are short of provisions.

I looked into the stomach of the seal while the men were flensing it, and found the remains of Crustacea and fishes; the latter included the two well-known species of *Cottus*, and perhaps, also, two species of *Merlangus*. These genera could be easily dis-

tinguished, because the skeletons seemed to have suffered but little from mastication, for which the teeth of the seal are but ill adapted. There appeared to be bones of other fishes, but digestion had advanced too far with them to enable any one to make out to what fish they belonged. The lining membrane of the stomach was exceedingly vascular, and in several parts it was perforated by depressions or sinuses, out of which bundles of Entozoa (very probably Echinorhynchi) could be seen rising like the expanded tentacula of the sea-anemone (Actinia). Although I did not examine carefully for the retractile proboscis with its recurved hooks, which would have enabled me to distinguish the characters of these creatures, I think the position they occupied, with one of their extremities inserted deeply in the tissues of the stomach, may lead to the idea that they belong to this genus of the Acanthocephala.

June 22d.—The ships were cast loose and directed in shore among the loose drifting ice, which was beginning to favour us by partial separation. In the course of the forenoon we succeeded in getting through the ice, and arrived at the islands surrounded by open water, where we met no fewer than a dozen whalers, which were all waiting a passage to the northward. The state of the ice was very unfavourable both for us and them, its decayed

1850.

state pe land tha The mos miles to from tho of this, t cient firm moored, a south sid side of tl hundred f the almos shine in c felt uncor was disap were begi icebergs, t fell from t appeared t and very f announcing iceberg. reason to c pensity upo nent point,

whalers had

birds as th

CHAP. V.

to have nich the

ppeared

 $\mathbf{d}$ vanced ake out

embrane

, and in

sions or

very pro-

like the

(Actinia).

he retrac-

ich would

rs of these

pied, with

the tissues

hey belong

d directed

which was

ation. In

in getting

lands sur-

no fewer

waiting a

the ice was

its decayed

state permitted us to approach much nearer the land than was necessary for making a north passage. The most preferable route would have been thirty miles to the westward, at the edge of ice extending from those islands in one continuous sheet. Instead of this, there was ice which scarcely possessed sufficient firmness to support a fox. The ships were moored, as usual, to a small grounded iceberg, on the south side of one of the islands. On the opposite side of the same island one iceberg, at least two hundred feet high, was within thirty or forty feet of the almost perpendicular cliffs. During clear sunshine in calm weather, so close in with the land, we felt uncommonly warm. The snow upon the land was disappearing very rapidly, and small streams were beginning to establish their seaward channels:

icebergs, too, yielded copious rills, and noisy cascades fell from their sloping and overhanging sides. There appeared to be a great change going on around us, and very frequently a slight swell would reach us, announcing the convulsive struggles of some huge iceberg. Those who were fond of sport had no

reason to complain, for they could gratify their propensity upon the eider-ducks, from behind a promi-

nent point, where they could lie concealed from the birds as they flew close past them. Many of the

whalers had sent away their boats in quest of eggs VOL. I. L

among some of the smaller islands. And some of them were returning with thousands of dozens of ducks' and loons' eggs, almost all quite fresh. What a luxury to the seamen! as many eggs, and often far more than, they could use, over and above their usual allowances of provisions. When the whalers are successful in the "egg way," as they call it, it is almost a sure sign that they are to be unsuccessful in the whaling, in consequence of being too late for the Ponds Bay fishing, which is generally very good during the last week in June, and the first three weeks in July.

June 23d. — The wind blew keenly from the southward during the greatest part of the morning, consequently there must have been a good deal of sea off the island of Kingatorsoak. Our ships lay very comfortably moored to an iceberg, that was aground on the southern part of an island, at such a distance from it as to leave ten times enough room for them to swing about. There was no fear of being driven ashore, for the iceberg had been brought from the southward, and any additional impulse would fail to drive it into shallower water. In such a position the Arctic navigator can weather out a gale without the slightest fear of danger, except there be such a sea as make ships seek shelter in secure harbours. Immediately after Morning Ser-

vice, Ca ing islan ward, he we were get roun then run is about advanced and all ou After ply north end to a small close to t minutes, a cumstance were again farther to

1850.

June 25; with snow previously,

side the "

of a rocky Our warps

in the ice, winter or s

average, an

1850.

some of ozens of

What often far

ove their whalers

Il it, it is successful

o late for very good

irst three

the south-

leal of sea os lay very

as aground a distance

room for ar of being

en brought nal impulse r. In such

ather out a

k shelter in orning Ser vice, Captain Penny went to the top of the neighbouring island, and, having seen a "lead" to the northward, he returned very hastily, and in a few minutes we were under sail, at first making a tack or two to get round the southernmost point of the island, and then running between it and a small island which is about east of its northern extremity. We only advanced six miles when we found the "lead" shut, and all our efforts to force through it were unavailable. After plying up for three hours, we arrived at the north end of one of the islands, and moored the ships to a small iceberg which appeared to be fast aground close to the land. The iceberg floated in a few minutes, and, as might be expected under all the circumstances, it began to drift to leeward. The ships were again under sail, and, after working a little farther to windward, they were safely moored alongside the "Princess Charlotte" whaler, in the shelter of a rocky point, where there was very deep water. Our warps were fastened to anchors placed securely in the ice, that had been squeezed up on the point in winter or spring during a violent northerly gale.

June 25th.—We weathered a very violent gale, with snow and sleet, from about S.W. Three days previously, the barometer was considerably below its average, and always seemed inclined to fall, which it continued to do, until the gale was at its highest, after

which it began to rise gradually as the weather mo. derated and the wind became easterly. The tempera. ture of the air ranged from 37° to 32°, and that of the water 32° to 31°, always varying according to the rapidity of the tide and the quantity of ice or icebergs on it. If the tide is very rapid and the ice in a manner fixed and not permitted to move along with it, the temperature of the water will be considerably lower than it would have been, had the ice been at liberty to drift about. When the weather was at all favourable, a boat was kept bringing off water from a small stream on the island. It was found to be quite pure and wholesome; and the opportunity was made available to fill up our casks. It is not necessary in Davis Strait to take in water in this way, for ice can be obtained almost always from the icebergs, which yield water of the purest quality. The whalers, however, prefer taking in water itself, because it saves the fuel which would be expended in melting the ice. They frequently obtain it from the surface of the sea-water ice, which is generally pretty free from salt, although it sometimes gives such indications of saline matter as to be quite unfit for culinary purposes. Sometimes the water on the land is brackish and unwholesome. This is owing to the quantity of saline matter which is set free by the process of

1850.

disinteg
pools, in
it could
side of t
Esquima
phate of
considera
rocks, afi
Some
over the

and precon their some of ruins, in the Esquiwere discoults were said he watthey had

had their danger of humble humble frecord of

may be un beside the O. CH. V.

ther mo-

tempera-

1 that of

149

ording to ice or icethe ice in long with nsiderably ce been at was at all vater from und to be pportunity It is not ter in this ys from the st quality. vater itself, expended in it from the rally pretty

s such indi-

for culinary

nd is brack-

he quantity

process of

disintegration. I have often found the water in small pools, in depressions in the granite rocks, so salt that it could not be drunk with safety; and on the west side of the Strait I have seen in the possession of the Esquimaux small quantities of Glauber's salts (sulphate of soda), which they said was to be found in considerable quantities in the bottom of pools in the rocks, after the water had escaped by evaporation.

Some of the crew were making short excursions over the island in search of ducks' eggs; while others were scrambling on knees and hands in the cliffs and precipiees, attacking the affectionate dovekies on their nests, which they often robbed. some of our rambles very old burying-places and ruins, in all respects resembling those seen among the Esquimaux on the west side of Davis Strait, were discovered. The remains of one or two of the huts were so near the tide-mark, that Mr. Petersen said he was sure the land must have subsided since they had been built, for the natives would not have had their huts so near the sea as to be in constant danger of being overwhelmed. Here, then, the humble hut of the Esquimaux becomes a valuable record of the changes which the crust of the earth may be undergoing; and it deserves to have its place beside the Temple of Serapis and other noble relics

of antiquity.\* Captain Graah and Dr. Pingel have adduced proofs that the coast of West Greenland has been subsiding for a space of more than six hundred miles from south to north. Their observations extended from the vicinity of Cape Farewell to Disco Bay, latitude 69°; but this is at least two hundred and seventy miles further north than the extreme limits of their observations.†

The Esquimaux graves are oblong piles of stones, which had been raised to preserve the bodies from the attacks of foxes, wolves, dogs, and other animals. but not to prevent the action of the weather, which, by alternations of heat and cold during the summer months on a southern exposure, facilitates decomposition and renders the bones more friable than they would have been had they been completely buried in the soil, or left entirely exposed to wind and weather on the surface. At a short distance from one of the graves I observed a human thigh bone lying among It had been fractured during life. Perthe rocks. fect union had taken place; and, although there was a little deviation from what would please the eye of a critical surgeon, I have no doubt the poor Esquimaux was very glad to have its use restored to him again

as it was have bee were all pieces o By the r nothing o possible i on the or of civiliz are no sig settlers b race but t where we Esquimau soosak, ar which is v the North natives; al

1850.

see that it

Danes kno

<sup>\*</sup> Sir Charles Lyell's Principles of Geology, 1847, p. 489. † Ibid, p. 506.

<sup>\*</sup> In spite thrown upon and the ext "Cosmos," the and Graah are by subsequen

1850.

gel have land has

hundred

tions exto Disco

hundred extreme

of stones, dies from

r animals,

er, which, ie summer

lecomposithan they

buried in

nd weather

one of the ing among

life. Per-

there was a

ne eye of a Esquimaux him again

17, p. 489.

as it was. The huts in the neighbourhood appeared to have been in complete ruins for many years; for they were all overgrown with rank grass, which covered pieces of the bones of whales, walruses, and bears. By the most careful examination that I could make, nothing could be detected that differed in the slightest possible manner from the remains of the Esquimaux on the opposite side of Davis Strait, where the dawn of civilization has never appeared, and where there are no signs to indicate that it has been visited by settlers belonging to any other variety of the human race but the aboriginal Esquimaux. A few miles from where we were lying, there is a place known to the Esquimaux and the Danish settlers by the name Tussoosak, and to the whalers by "Old Uppernavik," which is very probably the limits of the discoveries of the Northmen.\* It is almost entirely deserted by the natives; although, from the number of ruins, one can see that it was at one time a favourite resort. Danes know nothing of Greenland to the northward of

<sup>\*</sup> In spite of the perspicuity which seems to have been thrown upon the settlements of the Northmen in Greenland and the extent of their discoveries, by Humboldt, in his "Cosmos," the opinions and observations of Rafn, Brynjulfsen, and Graah are still waiting to be corroborated and confirmed by subsequent observers.

731° or 74°. A reward was offered a few years ago by the Danish Government to the settlers, if they would make a journey to the northward for the discovery of the iron mountains, which the Esquimaux are said to have reported to Sir J. Ross at Cape York, in latitude 76°, in the year 1818. A party, of which Mr. Peter. sen was one, started with dogs and sledges, I think in March: but, in consequence of under-estimating the distance to Cape York, they failed in their undertaking, and had to turn after they had got north as far as Sugar Loaf Hill, in latitude 74°. Beyond this they possess very little information; for their ships rarely if ever pass to the northward of latitude 72° 50', where Uppernavik, their northernmost settlement, is situated.

Captain Penny and Captain Stewart, accompanied by a small party, ascended to the top of an island about three miles to the eastward of where the ships were lying, and had an extensive view of the Strait. The ice had become quite close to the northward and northwestward: to the westward it had slackened a little, and to the southward, in the direction of Kingatorsoak, there was nothing but open water.

The water off Cape Shakleton could not be discerned any longer, for the southerly gale had drifted the whole body of ice to the northward; but still it was very probable there would be open 1850.

water Islands where moored Several among 1 Greenla steamer C.B., in They ar was ver penetrab about to we ascer feet in present a which it and perr drifting i aspect.

very muc twisted a granite a except at

seems to rocks. It

an accider

1850.

covery of re said to

n latitude

Ar. Peter-

I think in nating the

dertaking,

as far as

I this they

hips rarely le 72° 50′,

tlement, is

companied

f an island re the ships

the Strait.

northward

d slackened direction of

water.

ld not be

y gale had

northward;

ld be open

water on the north side of the Baffin or Duck There was very little ice among the islands where the whaling ships lay scattered before us, moored to icebergs and sheltering points of the land. Several ships were observed off Kingatorsoak, and, among them, one or two whalers that had come from Greenland, and the squadron of two ships and two steamers under the command of Captain H. T. Austin, C.B., in search of Sir J. Franklin, were observed. They appeared to be coming up the Strait; but it was very unlikely they could get far, for the impenetrable pack extended to the westward on a line about ten miles south of Berry Island. The island we ascended is about nine hundred to one thousand feet in height. An outline of its surface would present a thousand irregularities, besides the slope which it has to the S.W., S., and S.E., and the bold and perpendicular front which it exposes to the drifting ice and towering icebergs in a north-western aspect. It is chiefly composed of metamorphic rocks very much contorted. Strata of gneiss can be seen, twisted and contorted violently by protrusions of granite and quartz in almost all parts of the island, except at its southern extremity, where the granite seems to pass in one entire mass beneath the stratified rocks. It is very probable, however, that this is only an accidental, although, at the same time, an extensive protrusion of the granite, because, only a few miles to the southward, another island rises out of the water, which presents exactly the same features,—bold and almost perpendicular in a north-western aspect, where the contortions are very well seen; rough and rugged throughout its whole extent, and disposed to slope gradually to the water's edge at its south and south-eastern extremity, where the granite can again be seen passing underneath the other rocks.

Some of the plants on the island were in full bloom, especially those with a southern exposure. One or two very early plants—the purple saxifrage, and the Dryas integrifolia - were beginning to fade; while not a few poppies and other late plants had their flowers still unexpanded. A small fern (Woodsia ----) was picked up in a warm sunny spot, which was both dry and well sheltered from the northerly winds; conditions which, I suppose, are essential in such a high latitude - 73° 20', and at an elevation of at least three hundred feet-to the development of such a plant. On our passage back to the ships, in the boat, we had to pass close to an enormous iceberg, which appeared to have been a ground for a very long time. It appeared not to have moved for at least six months, by the remarkably deep groove which had been worn in it right round at the surface of the sea. There were no

means that h would it, oth be con masses such a rapidly constant at the weather

proport:

the surf

June
large isla
Expedit
out to B
where tl
direction
the islan
been bro
extremit
eastward
could be

fine view

of the is

as usual

nly a few
ses out of
e features,
ch-western
well seen;
xtent, and
edge at its
the granite
other rocks,
ere in full
a exposure,
e saxifrage,

ng to fade;
late plants
small fern
sunny spot,
d from the
suppose, are
b', and at an
eet—to the
assage back
close to an
ave been a-

the remarkn in it right ere were no means of ascertaining the exact depth of this part that had been hollowed out; but I think twenty feet would be a safe estimate. There were no fissures in it, otherwise this undermining by the water would be continually attended by the precipitation of large masses of it into the sea. It is very probable, that in such a position between two islands the tide runs rapidly, and subjects icebergs coming into it to a constant change of water, which, becoming heated at the surface by the action of the sun in clear weather, will have a tendency to remove a larger proportion, by solution at the line of junction with the surface, than at greater depths.

June 26th.—After a view from the top of the large island, visited yesterday, the commanders of our Expedition came to the conclusion that we should go out to Berry Island, and attempt to effect a passage where the ice appeared disposed to slacken, in the direction of Cape Shakleton. We soon arrived at the island, and moored the ships to a floe that had been brought to a stand on the reef at its eastern extremity and on a large iceberg, half a mile to the eastward of the reef; this was the only large floe that could be seen within many miles all round. We had a fine view of the strait, north and south, from the top of the island, but no open water could be detected as usual off the Duck Islands, nor were there any

156 VISIT TO CAPTAIN AUSTIN'S SQUADRON. CH. V.

lanes among the "pack" which would enable us to force a passage to the northward. As no good could be accomplished by remaining so far from the land, the ships were again east loose, and in a few hours we found ourselves among the high islands, which we had left but twelve or fourteen hours previously, where the ships were moored to an iceberg, to wait the first chances of any possible opening that would be advantageous to the object of our Expedition.

June 28th.—Mr. Stewart received orders from Captain Penny, to proceed in the "Sophia" to the squadron under the command of Captain Austin. At ten o'clock in the morning, we parted company with the "Lady Franklin;" and, by the assistance of a light northerly breeze, which sprung up in the evening, our little ship came in among the other ships at five or six o'clock. They were moored to icebergs that were aground on sunk rocks, to which I have already alluded, about ten miles to the southward of Berry Island. The "Sophia" looked very small indeed, when compared with those ships of war, whose aggregate tonnage, roughly estimated from their appearance, was not less than eighteen hundred or two thousand tons. The tonnage of the "Sophia" and of the "Lady Franklin" amounted to something below three hundred and twenty.

Mr. Stewart went on board H. M. S. "Re-

1850.

solute,"

receiving sent out the "Souther single sent to

sailed. June came up and abou still wait one of th never wi look, for drifted so one thou could not some of th strong an a week pr the Strait tides, that up the ice, and would tendency

and bette

ble us to

od could

the land,

ew hours

which we

reviously,

g, to wait

nat would

lition.

lers from

ia" to the

n Austin.

company

assistance

up in the

the other

moored to

, to which

the south-

oked very

e ships of

estimated

n eighteen

nage of the

amounted

enty.

S. "Re-

solute," and, after meeting Captain Austin and receiving letters, despatches, &c., which had been sent out by him for our Expedition, he returned to the "Sophia" at ten o'clock, bringing from H. M. S. "Pioneer" several boxes of "balloon" material, and other similar articles which had been neglected to be sent to Aberdeen, from H. M. dockyard, before we sailed.

June 29th.—At six o'clock in the morning we came up to where we had left the "Lady Franklin" and about half a dozen whaling ships. They were still waiting an opening in the ice; and the top of one of the highest islands in the neighbourhood was never without two or three commanders on the outlook, for a favourable change. The loose ice had drifted so far north, that, from an elevation of nearly one thousand feet, the water at the Duck Islands could not be seen clearly. An idea prevailed among some of the most experienced of the whalers, that the strong and long continued southerly gales we had for a week previously would cause an influx of water into the Strait, and that this again would cause such high tides, that whole ranges of icebergs, which before pent up the ice, by being fast aground, would be floated off, and would permit the drifting ice to resume its natural tendency to move to the southward, in calm weather, and better still in northerly winds. One of the whaling masters had come to the conclusion, that it was worse than useless to persevere north at so late a period as the first of July. He had an idea that nothing but loose "pack" would be met with on the "east side," which would hamper the ships, and prevent their getting through "the bay," until the last bit of land ice in Pond's Bay should disappear. The majority of the whalers, however, thought that some good might be done by getting across, even although July were more than half through. It would depend entirely upon the condition of the ice in Pond's Bay; there being generally abundance of whales when there is fixed ice.

On board one of the whalers I saw a man in a dying His disease was some affection of the lungs, very probably of long duration. He was a native of Shetland, and had shipped into the whaler along with a number of his countrymen, who, although rough and harsh in many respects, endeavoured to mitigate his pain by every kind of attention. He died in the evening, and was to be buried on the following day. There is hardly an island on which one lands, from the Arctic Circle to the top of Baffin's Bay, but it will be found in a manner consecrated by the remains of some British seaman, over which the Burial Service has been read, and a green mound has been raised, and marked by a monument, of which St. George's

1850.

Cross is the inse when la "Sac

died on 1837, ag

"Erethe 'Ra 1825, ag

With

whalers, our friend gotten be unvisited her nest mingle w Esquiman Christian

June 30 as a favou

tercourse

are the w

top, the s which the shaped to , that it
it so late
dea that

with on hips, and until the lisappear.

ught that coss, even ough. It

of the ice indance of

in a dying
the lungs,
a native of
along with
ugh rough

to mitigate died in the owing day.

ls, from the but it will

rial Service peen raised,

remains of

St. George's

Cross is the most common form. The following are the inscriptions on two graves, which I often saw when landing on Berry Island:—

"Sacred to the memory of Andrew Turnbull, who died on board the 'Dordon' of Hull, April 29th, 1837, aged 11 years.

"R. Nesbett."

"Erected in memory of James Craig, surgeon of the 'Rambler' of Kircaldy, who died June 19th, 1825, aged 19 years."

With the exception of an occasional visit from the whalers, or the Danish settlers, and the Esquimaux, our friends buried within the Arctic Circle lie forgotten by all, except perhaps their relations, and unvisited, save by the eider-duck, which makes her nest among and on their graves. Their remains mingle with those of the uncivilised and untutored Esquimaux. The savage of bygone ages and the Christian of the present generation hold peaceful intercourse in the language of the dead. How true are the words, "the small and great are there; and the servant is free from his master!"

June 30th.—Immediately after Morning Service, as a favourable report had reached us from the hill-top, the ships were cast loose from the icebergs to which they had been moored, and our course was shaped to the northward. The whalers cheered us

as we left them, but none of them were disposed to accompany us at present.

The surface of the water between the islands was as smooth as oil in many parts; but occasionally a light breeze, which passed gently over it, ruffled it a little. There was very little ice in the passage we had to take, and what happened to be near us at any time was opening out, under the influence of the tide, much more rapidly than we could advance in the calm, although "all hands" were towing to the utmost of their strength. The ice was much decayed, and it contained amongst it in great abundance the brown slime to which allusion has been made so frequently since we entered the Strait.

About midnight the wind, which at times assisted us along, died away; the passages leading to the northward closed; and our ships became motionless in the water, which appeared as smooth as a mirror, and reflected a very perfect representation of them and the few fleecy clouds that were scattered thinly over the sky.

July 1st.—At eight o'clock in the morning, a passage was discovered leading through among the ice in the direction we were desirous of taking. The crew of the "Sophia" manned three boats, and the crew of the "Lady Franklin" four, which went ahead of their respective ships to tow, as there was not

as much three he tempers and reconstitute to the tempers and frequency a

influence

1850.

The poars in perspirate was very harm. It which asset tween a reto baffle we got coward, at and, as the Captain straight linsignals wiflags or nu

shewn. I

think the

posed to

CHAP. V.

ands was

ionally a

affled it a

ssage we

us at any f the tide,

ce in the

to the ut-

ı decayed,

idance the

ade so fre-

es assisted

ing to the

ne motion-

nooth as a

entation of e scattered

morning, a

nong the ice king. The

ts, and the

ch went a-

ere was not

as much wind as would keep steering way upon them. The day was remarkably hot, especially during the three hours on either side of noon. The maximum temperature in the shade was + 54°, but, freely exposed and receiving the rays vertically or at right angles with the bulb, the thermometer indicated + 108°. The temperature of the water was not above + 33°, and frequently it was + 32°. I often thought it was impossible to protect the shade thermometer from the influence of local or solar radiation.

The poor sailors, who had to pull away at their oars in the scorching sun, were bathed in profuse perspiration, and the quantity of water they drank was very great; however, it did none of them any harm. In the evening a light breeze sprung up, which assisted us on a little; but a narrow passage between a much decayed floe and an island threatened to baffle us for a time. By dint of perseverance, we got clear, and commenced plying to the northward, at first with two, then with one boat a-head, and, as the breeze sharpened up, without any at all. Captain Austin's squadron came steaming up in a straight line from Berry Island; Mr. Penny exchanged signals with H.M.S. "Resolute;" and presently the flags or numbers expressing "rocks close a-head" were shewn. But it was too late, for one of the ships (I think the "Pioneer" steam-ship) struck upon it. VOL. I.

However no damage was sustained, and the shock that had been felt proved the necessity there was for other precautions than the lead and line, which afforded no assistance whatever in keeping clear of rocks. On the contrary, the sounding line is positively hurtful on such ground, if it gives rise to the idea of safety, when two or three hundred fathoms may run out, and in five minutes the ship may come bump upon a rock: and when there may be forty fathoms within a ship's length of a rock, on which the ebb tide does not leave four feet of water. The squadron soon went out of sight a-head, and this afforded the best proofs we could wish, that Great Britain was determined that nothing should be left untried which might assist in the discovery of her lost sons. The power of the Royal Navy and the experience of the whaler are both brought into the field. Surely then, with such a combination of knowledge and power, the results we look forward to are not such as savour of extravagance or impossibility.

July 2nd.—Before one o'clock in the morning we came up with and passed the Arctic Searching Squadron, under the command of Captain Austin, moored to the south side of an island in the neighbourhood of Cape Shakleton. I think there was a ledge of ice, along the edge of the island, to which the moorings were fastened.

1850.

The in the betwee ships t helples was re Cape S except a scattere remarka Icebergs noisy ca ice on t yielding without after the side of t were abu another all direct were see but they

At five hours prev half an h

islands, w

ships.

hock that for other forded no cks. On ly hurtful of safety, in out, and on a rock; ain a ship's e does not soon went best proofs determined n might ashe power of e whaler are h, with such ne results we of extrava-

CHAP. V.

morning we Searching tain Austin, n the neighthere was a to which the

The wind died away, as usual, at four or five o'clock in the morning, when we were in a narrow channel between two islands, where the tide was carrying the ships to and fro, without the slightest respect for the helpless strokes of the oars in the boats a-head. It was really as fine a morning as ever dawned upon Cape Shakleton. The sky was without a cloud, except a few thin fleecy and feathery shreds that were scattered loosely over it, and distant objects were remarkably visible, without distortion by refraction. Icebergs could be seen and heard discharging their noisy cascades, and purling rills into the sea, and the ice on the surface of the sea, in many parts, was vielding itself up to its fate, where it had formed, without having been carried about by wind or tide, after the example of the floes immediately on the outside of the Cape. Loons were the only birds that were abundant, and they seemed to vie with one another in cheerfulness as they swam and dived in all directions around us. Flocks of eider ducks were seen in rapid flight to the northeastward, but they very rarely alighted in the water or on the islands, which we approached so closely with the ships.

At five o'clock, the Squadron we had passed five hours previously came steaming up, and in less than half an hour from the time of coming round the

point it was within hail of us. A voice was heard inquiring for Captain Penny, and saying, with Captain Austin's compliments, that, had he seen his way clearly a-head, he should have offered us a tow. This was an act of kindness, which deserved to be appreciated at the time; for the tide was carrying us out between the islands at a rapid rate, where there were grounded icebergs and sunken rocks in abundance. We had, however, to regret the circumstances which stood between us and a tow, which was offered with so much kindness, and would have been very timely indeed. In two hours we lost sight of them, as immense volumes of black smoke issued from the funnels of the steamers, and marked upon the sky the direction they had taken. It was rather a novelty in those icy regions to see clouds of black smoke settling to the horizon. Sugar Loaf Hill (an extinct volcano) would be reminded of the days in which it, too, darkened the air with the products of subterrancan fire.

As the morning advanced, a sharp breeze sprung up, which enabled our ships to move along, and before noon Cape Shakleton, generally known to the whalers by the name of Horse Head, was seen dropping astern to the south-west, and a splendid bay (Hingston's Bay), once a great place for whales, was opening out. We could see abundance of open water in the direction

1850.

of Sug away, a the sco much de bay, we abounde alluded the slim myriads rapid mo motionle and then beauty: the silice like shred the field

In the about non none were We plied of loons occasional abundant, bold, and water in itiebergs t

"rookerie

ed to be rrying us here there in abundamstances

as offered been very of them, from the he sky the novelty in

smoke setan extinct n which it, of subter-

and before the whalers ping astern ston's Bay),

g out. We

of Sugar Loaf Hill, but unfortunately the wind died away, and "all hands" were again at the mercy of the scorching sun on their oars. Some patches of much decayed ice, which had never drifted out of the bay, were passed through. The ice was dirty, and abounded in the brown slime, which has been alluded to so frequently already. A single drop of the slime examined with the microscope presented myriads of infusoria, whose cilia could be detected in rapid motion. There were others almost perfectly motionless, some of which were elliptical (Naviculi); and there were also vegetable forms of exquisite beauty: I could see the round sieve-like diatoma, and the siliceous beautifully beaded Meloseira, arranged like shreds of lace work, were scattered loosely over the field of the microscope.

In the evening a smart breeze came away from about north, for which we were very thankful, and none were more so than those who had been towing. We plied up at a very rapid rate, passing flocks of loons in thousands and tens of thousands, and occasionally other sea fowl, but they were much less abundant. The land around Hingston's Bay is very bold, and in some parts it is overhanging. The water in it is very deep, if one can judge from a few icebergs that were in it. There are several extensive "rookeries" for the loons all round it. The whalers

call them loon heads, because they are prominent headlands frequented by these birds. To estimate the number of loons at one of those favourite breeding localities is utterly impossible. If one is close in at the foot of the cliffs, the air is darkened by them flying to and from their eggs which can be seen in rows on the shelves of the rock. The rock is almost entirely primary and metamorphic, with one or two exceptions, of which Sugar Loaf Hill is one. This is a truncated cone, which ascends to a height of upwards of 1000 feet, and always presents the same conical appearance from whatever direction it may happen to be viewed.

The bottom of the bay is at least thirty to forty miles to the eastward of a line drawn along the outside of the islands, which, properly speaking, form the coast line. A very extensive glacier was seen entering it, and it could be traced far beyond the little black protrusions of the land on which it rested, and over which it had to seek its way into the sea. This region of ice appears to extend north and south as far as the eye can reach, and its elevation above the sea is always increasing until it is lost on the far distant and northern horizon, where the foot of man, or beast, wild, civilized or domestic, never trod. Its surface is generally smooth, but occasionally one can detect extensive portions which have

a roug semble our pa island i surroun were gr ducks, pectatio Peterse the eggs nests, es times se some wa boat wa believed tained le turned t of their been ren the twe That all

1850.

The d for thous a consid happened and Sout

expected

estimate ite breedite is close kened by an be seen cock is alith one or ill is one, o a height esents the

irection it

y to forty
ng the outking, form
r was seen
eyond the
h it rested,
to the sea.
h and south
tion above
lost on the
e the foot
estic, never

t occasion-

which have

a rough appearance at a distance, and greatly resemble some of the icebergs already alluded to, on our passage up the Strait. There is a small conical island in the south-eastern side of the bay. It was surrounded by open water on all sides, and, as there were great chances of its being frequented by eider ducks, Captain Penny sent a boat to it with the expectation of finding some eggs. Mr. Goodsir and Mr. Petersen described it as being literally covered with the eggs of those birds. To have walked among the nests, each of which contained four or five, and sometimes seven or eight eggs, without trampling upon some was impossible. In the course of two hours the boat was loaded with the fresh ones, which they believed were to be found in the nests which contained less than the usual number. When they returned to the ship an account was taken of the result of their labours, and 5000 eggs were found to have been removed, which number they believed was about the twentieth or thirtieth part of the remainder. That all of them should be sound was not to be expected.

The droppings of so many large birds accumulating for thousands of years would soon raise an island to a considerable height above its original level. This happened on several islands on the coasts of Africa and South America; but I do not believe it has ever

been found extending to any great distance into the temperate zones, especially the zones of constant precipitation of rain, although sea fowl are sufficiently abundant in those parts to produce it in very large There is little doubt this is owing to its quantities. being washed away by rains or melting snow, or it may be owing to vegetation, by which it becomes dissipated into the atmosphere, or converted into a thin coating of brown mould on the rock, in which grasses and other plants take root and flourish luxuriantly, affording shelter to myriads of flies and their enemies, the spiders, even on and beyond the 74th degree of At the distance we were from the north latitude. island with the ships the luxuriant vegetation could be clearly discerned, and in that respect it was in the most striking contrast with the rugged and bleak looking land on both sides of the bay.

About midnight we came up to an island extending from east to west, about four or five miles in length, and a little more than the half of that in breadth, which forms part of the northern boundary of Hingston's Bay. Between this island and the land to the eastward, there was an opening in the ice leading in the direction of Sugar Loaf Hill, which is at a distance of ten to fifteen miles farther north. Into this opening we observed that the Expedition under the command of Captain Austin had gone, and having

1850.

it appear mander t were all

Mr. P

found th

ing would as the ice large floe position I northerly of the Dato to the sou water in water in water in water in water in during las pected wouth westwater to try this in the westwater in water in water

ice down u

ciding whe

Expedition

the objection

should hap

tion should

into the int preficiently

ry large ng to its

w, or it omes disto a thin

uriantly, enemies,

legree of

h grasses

from the ion could it was in

gged and

extending in length, i breadth,

of Hingand to the leading in

leading in at a dis-

Into this under the nd having found the ice close, after advancing two or three miles it appeared to have been the resolution of the commander to remain until it should open, for the ships were all moored either to the ice or to icebergs.

Mr. Penny thought it most probable that an opening would first happen on the outside of the island, as the ice on its north side appeared to be in very large floes, which would be likely to retain their position between it and Wilcox Point during the northerly wind, until water forming on the south side of the Duck or Baffin Islands should extend so far to the southward, that we might get into it from the water in which we then were. Accordingly, the ships were made fast to a small ledge of ice on the south side of the island.

July 3rd.—There was a smart northerly wind during last night and this morning, which we expected would effect a favourable change in the ice to the westward of the island. In making up his mind to try this route, Mr. Penny had great difficulty in deciding whether he ought not to telegraph to the other Expedition, also to try it; and this difficulty arose from the objection there might be to the route if the wind should happen to shift to the eastward, and drift the ice down upon him, from between the island and Wilcox Point. He appeared to think, that if his Expedition should be caught, the other would be clear; but

if he should succeed, then the other, by watching his motions even at a considerable distance, would take the hint to follow. At eight o'clock in the morning the ships were cast loose, and all sail was set, and in an hour and a half a lane of water was entered, which appeared evidently to lead us in the direction of an extensive space of open water, which could be seen very plainly on the south side of the Duck or Baffin Islands and on the south side of a barrier of ice. As we plied up this lane of water it was hourly becoming narrower, but at the same time it was advancing rapidly towards the other water, and before one o'clock in the evening there was but a single "nip" between them. We would have been able to heave the ships through, had it not been for the strong wind; but luckily it began to open; the "Lady Franklin," always leading, thrust into it and got clear, after a little heaving with warps and ice-anchors; the "Sophia" immediately followed, and also got clear, and then both ships commenced plying to the northward.

A number of small fishes (Merlangus polaris) were raised out of the water on the surface of a piece of ice, which had come against the bow of the ship when she was passing through the nip. They struggled on the cold ice as the water was leaving them; and there was no doubt they should prove a

1850.

hearty gull), t

Alm

water, and not by as we play was very water, wo of the icone of the gratifying another,

still mor

hours wo

ching his

d take the orning the

and in an

which ap-

of an ex-

seen very

hearty meal for some keen-sighted snow bird (ivory gull), that would soon discover them on the ice.

Almost immediately after getting into the open water, the weather became very thick, so that it was not by any means an easy matter to keep company as we plied in the direction of the islands. The wind was very favourable, and raised a "short sea" in the water, which assisted us very much in keeping clear of the ice in the thick fog. At seven o'clock we saw one of the islands, a circumstance which was very gratifying indeed, and at eleven o'clock we saw another, the northernmost we believed, which was still more gratifying, for we expected that a few hours would bring us into Melville Bay.

Baffin Isf ice. As
becoming
advancing
before one
agle "nip"
ble to heave
the strong
the "Lady
it and got
and ice-aned, and also
ed plying to

oolaris) were
of a piece
of the ship

mip. They
was leaving
ould prove a

1850.

## CHAP. VI.

## PROGRESS IN MELVILLE BAY.

Land-Ice. - Prospects of a speedy Passage. - Brought to a Stand. -Cutting a Dock. - Improved Saws. - Little Auks. - Intense Refraction. - Brown Slime in the Water. - Entomostraca of large Size. — Ice opening out, — Joined by the Whalers. — Intercourse with naval Officers. - Ships drawn into Docks. - Young Ice. -Saline Ingredients of Sea-Water Ice. - Land-Ice broken up, -Bear Hunt. — Dangerous Navigation. — Tracking. — Collisions between Ships. - South Wind. - Docking the Ships. - Closely beset. - Steamers in Melville Bay. - Whalers retreating. - Large open Water. - Barometer very low. - Safety of Ships in Docks. -Violent Gale. — Great Pressure upon one of the Steamers — Gale subsiding. — Dredging in two hundred Fathoms. — Sea Urchins. -Lost the Land-Ice. - Among the drifting Floes. - Open Water -Dense Fog. - Detained among the Floes. - Action of the Sun upon the Ice. - Breaking up of an Iceberg. - Pointed Eminences on Icebergs. — Refrigerating Influence of Icebergs. — Rejoining Captain Austin's Squadron. - Thick Weather.

July 4th. — After passing the Duck or Baffin Islands, we came to what we supposed to be the land-ice, to the north-westward of Wilcox Point, and continued to work up along it, until our southerly wind failed, and this was at an early hour in the morning. The fog cleared away, and enabled us to see several miles all round. There was abundance of open water, and





The Devil's Thum , bearing S. E. per compass.

— Intense Restraca of large
. — Intercourse
. Young Ice. —
e broken up. —
— Collisions be— Closely beset.
. — Large open
as in Docks. —
teamers — Gale
Sea Urchins. —
Open Water. —
tion of the Sun

inted Eminences ys. — Rejoining

to a Stand. -

affin Islands,
land-ice, to
ad continued
wind failed,
rning. The
several miles
n water, and

the land-ice was but a short distance from us to the Towards noon, a light breeze sprung up eastward. from S. E., which wafted us along with studding sails on both sides. The land from Cape Shakleton, north. ward, round by Hingston's Bay, Sugar-loaf Hill, and Wilcox Point, diversified and rugged enough, dis. turbed by refraction, or intercepted from our view by huge icebergs, was dropping astern very fast; and as the grand land-mark of Melville Bay, "The Devil's Thumb," bearing S. E. per compass, began to open out, we indulged in the fond hopes that the prospect of a speedy passage across that formidable place would be realised; since it had been fairly denied us to get through it early in the season, Melville Bay is not more than one hundred miles in extent, from the position we now occupied, to Cape York, a distance which an ordinary whaler would run in twenty-four hours, with even a tolerable wind. This has been done sometimes; but such good fortune is not the lot of one ship out of two hundred. As a general rule, the earlier in the season it is attempted, the greater the chances are of passing expeditiously through it. The land-ice is then fixed, and the pack moves off in one entire body from it, under the influence of the tide, if the wind is not from the southward; a circumstance which is not by any means common, during the spring months, com1850.

pared
the win
betwee
during
a mom
The "
of Cap
beginni
seeing
13th of
But wh

Before dead sta land-ice, with whi also favor were mo feet thick of cuttin haul the ice, which

of which

very thre

supplied

through

among t

us to the

sprung up dding sails ton, northf Hill, and ough, disour view very fast; Bay, "The pass, began es that the formidable been fairly the season. red miles in ied, to Cape haler would a tolerable ; but such out of two n the season arc of pass-1-ice is then re body from wind is not ich is not by

nonths, com-

pared with July, August, and September. And if the wind is northerly, an extensive open space occurs between the two ices, through which a ship may run, during a south-easterly breeze, with out being delayed a moment by the usual obstacle, the drifting ice. The "St. Andrew," of Aberdeen, under the command of Captain Dring, got clear of Melville Bay in the beginning of June, having ran through it without seeing a bit of ice for many miles; and on the 13th of that month, she arrived on the west side. But whalers that attempted it at a later period had very great difficulties; and some of them never got through it at all, for they were crushed to atoms among the ice.

Before six o'clock in the evening, we came to a dead stand at the junction of the pack with the land-ice, in latitude 74° 30′. The southerly wind, with which we had been running down so favourably, also favoured the closing of our passage. The ships were moored to the land-ice, which was about five feet thick; and the saws were got out for the purpose of cutting docks, in case it should be necessary to haul the ships into them, from pressure among the ice, which might be the result of a southerly wind, of which the appearance of the sky seemed to afford very threatening indications. The saws had been supplied to our Expedition from H. M. dockyard at

Woolwich, and they were said to be on an improved Perhaps they were; but however plausible the idea of the "pitman" (a heavy ball at the lower end) might be to the inventor, and also the other part of the improvement, we found that they would not work at all, until the form of the teeth was altered, and the "pitman" was removed altogether: after which they were found to answer very well. having been reduced, to answer the description of saws used by the whalers in Davis Strait for at least thirty years. It will be obvious to any one that an unsteady "pitman" at a saw is worse than none at all, and more especially in sawing ice, when it is stated that, without such an appendage, the saw-draft is not above half an inch in breadth, while In the one case, with it it is about four inches. only half an inch of the ice requires to be removed, in the other eight times as much. The cause of this objection to its use is the lateral motion which it imparts to the saw, in spite of the best efforts that can be used to keep it in a perpendicular position. While we lay here, large flocks of the little auk (Alca Alle) flew past to the northward, without even attempting to alight in the cracks and openings, along the edge of the fixed ice. Those birds, like the loons, fly from one open water to another, over cracks and openings, in which they can alight from time to

1850.

time, to they n ships, v a short they we any ind the crov

to conso

them to

were ill
had one of for. The horiz
was distortion and to the here

seen to th

an indicat

inferences

(alca alle)
Twelve
and only
tween the

These wor ships to ac

VOL. I.

1850.

improved plausible

the lower

chey would

teeth was

altogether;

very well, scription of

rait for at

to any one

worse than

g ice, when

endage, the

eadth, while

ne one case,

be removed,

ause of this

on which it

efforts that

lar position.

e little auk

0 311111

vithout even

nings, along

ds, like the

over cracks

rom time to

time, to feed and rest. From the circumstance that they never alighted in the neighbourhood of the ships, we inferred, that there was open water at a short distance to the northward, in the direction they were flying, although we could not see it, or any indications of it, with our best telescopes, from the crow's nest. There was little in those inferences to console us, since it was not in our power to put them to the test, by advancing in the same direction.

July 5th.—Our anticipations of a southerly wind were ill founded, for the weather cleared up, and we had one of the most pleasant days that could be wished for. The refractive power of the atmosphere along the horizon was very great; every object around us was distorted in a remarkable manner; icebergs assumed a hundred fantastic forms in the course of an hour, and the ice appeared to be raised in some parts to the height of an insurmountable wall. This was seen to the northward, and it was considered to be an indication of open water, which corroborated the inferences that were made, from seeing the rotges (alca alle) flying in its direction.

Twelve ships were discerned coming up the Strait, and only one or two barriers of ice intervened between them and the space of water we occupied. These would open by change of tide and allow the ships to advance towards us. But we expected the

barriers would clear away a-head, as well as open astern of us, and enable us to advance as fast This was by no means as the others could follow. unreasonable on our part, for the ice to the north. ward seemed to have opened out, and shut at least twenty or thirty times since the middle of May, during any of which openings, whole fleets of ships might have passed through. The sea around us abounded in a brownish slime, which, when taken out of the water. possessed a consistence resembling thin mucilage, and did not mix very rapidly with it, even by slight agi. tation. By the assistance of the microscope, it was found to be composed chiefly of filamentous alga (Meloseira) and animalcules, which differed from any that I had hitherto observed. Their motions were very slow compared with the active motions of the ciliated infusoria, and their structure seemed to be a gelatinous mass without cilia, which became inflected as they crawled slowly among the fronds of the alga, I could not distinguish organs of locomotion. At one time it appeared as if the creatures adhered by one extremity, while the other was drawn up by a contractile process. Had I been able to discover the same thing in several subsequent observations, it would have proved the creatures to be some sort of The slime also contained polygastric infusoria, which were seen moving in the water, with

1850.

of the as in I came from to

from t motions they as agreeab

tiful ere

upon the
July
spread o
wisps an
the sout
gradually
south-we

posed to flocks of were cont ing in the

markably

away a-he Penny an

commenci close, the the water,

ucilage, and

y slight agi-

cope, it was

entous alga

red from any

notions were

tions of the

emed to be a

ame inflected

of the alga.

At one ion.

nered by one

ip by a con-

discover the

servations, it

some sort of

astric infuso-

water, with

JOINED BY CAPT. AUSTIN'S SQUADRON.

179

their cilia in rapid and regular motion. In no part of the Strait did we observe such large entomostraca as in Melville Bay. Some of the individuals which came into my hands measured fully half an inch from the tip of the beak to the extremity of the terminal setæ or spines, and not less than an inch from tip to tip of the antennæ. Their darting motions, and the graceful forms and attitudes which they assumed after each sudden exertion, afforded agreeable pastime to those who could see such beautiful creatures and bestow a few minutes' attention upon them.

July 6th. — Towards morning the sky became spread over with white clouds resembling streaks, wisps and fibres, and it assumed a blue colour over the southern horizon. The barometer was falling gradually, but not to the extent that would indicate a south-westerly gale. Every distant object was remarkably visible, and at noon it was painful to be exposed to the dazzling brightness of the sun. Small flocks of loons and very large flocks of the little auk were continually flying north, and occasionally alighting in the water around the ships. The ice slackened away a-head for half a mile or a mile, and as Captain Penny and every person on board thought it was commencing to open in good carnest after being so long close, the ships were east loose, and all hands were

180 INTERCOURSE WITH NAVAL OFFICERS. CH. VI.

called to track them along the edge of the fixed ice. After advancing about a mile, the ice ceased to open away, and in a short time it began to return, which forced us to retrace our steps as speedily as possible to our old quarters, where attempts at cutting a dock had been made. The wind came away from southwest, and in a few hours we were joined by a whole fleet of whalers, and ultimately by Captain Austin's squadron.

The presence of so many ships in regular order at the edge of the ice was really a splendid sight, conbellished as it was by the glory of England, the British flag waving in the breeze.

We made the acquaintance of not a few of the officers in the other ships, and, in all our intercourse with them, the principal theme of conversation was the most probable route pursued by the missing ships, and what our chances were of finding them or traces of them. Each had his opinion, for which he could advance reasons that were plausible to himself, and which he endeavoured to make plausible to others. Some appeared to have been reading much about the Arctic Regions, especially that part of it which related to the Franklin Expeditions: others there were who appeared to interest themselves in nothing but the movements of the ice around us, and the chances we had of soon getting clear; and

1850.

there in car

mande Mr. and, I board : afterno paid u our shi satisfac connect an obje and sle arisen f between commod ships, n northern together July the earl

although
was high
tions of
by the s
and arou

in with s

e fixed ice.
sed to open
arn, which
possible to

RS. CH. VI.

ting a dock from southby a whole in Austin's

lar order at I sight, em-Ingland, the

r intercourse versation was the missing ding them or n, for which plausible to make plaubeen reading ally that part

Expeditions: est themselves ice around us, ng clear; and there were others whose whole attention was occupied in earrying out the orders of their respective commanders.

Mr. Penny went on board H. M. S. "Resolute," and, having seen Captain Austin, he returned on board the "Lady Franklin." In the course of the afternoon, Captain Austin and Captain Ommaney paid us a visit; and, having taken a passing look of our ships and their equipment, they expressed the satisfaction they had in the efficiency of everything connected with our Expedition. I believe they had an objection to the limited room we had in our cabins and sleeping apartments. Perhaps it might have arisen from the contrast in that respect which existed between the two Expeditions. We did not look for commodious state rooms and cabins in such small ships, nor were they at all necessary in such high northern latitudes, where it is an object to be close together, for the sake of saving fuel.

July 7th.—The wind was rather variable during the early part of the day; but towards noon it set in with some energy from about south or south-west, although the sky was very clear, and the barometer was high; there were therefore no serious anticipations of a gale from that quarter. The ice, impelled by the southerly wind, came in around the ships, and aroused the Arctic navigators into activity

Hundreds of men could be seen planted along the edge of the fixed ice, with their saws and triangles busily employed cutting docks for the safety of their ships, in case the pressure should become violent. Their work was very laborious indeed; but it was enlivened by hearty songs, in which one often recognized

"Britannia, Britannia, Britannia rules the waves,"

issuing from one hundred voices, in good time and with better effect. The whalers got into their docks in about four hours; but some of the ships in the fleet were caught in the ice, and did not succeed in getting in at all. Our dock was ready in less than four hours, although it required seven hundred and forty one feet of ice, four and a half feet thick, to be sawed before it was accomplished. Considerable inconvenience arose from the constant liability there was of the saw-draft becoming obliterated by freezing, andit could only be prevented by removing the pieces as soon as the sawing was completed. The temperature of the water was 32°, and at this it could be seen freezing over in the calm pools and lanes, when the sun was low and the weather was clear. weather seemed essential to the formation of young ice on the water, when the temperature of the air in the shade was about +35°, and that of the water It appears strange that salt-water should itself 32°.

1850.

freeze 1 less tru The on a refrig of the ice. If contain water o of the v subside a frigeration water p until it estimatio ing less Accordin condition effecting strument ness of t will be ne

We obs several la dozen fee

fresh ice I

becomes d

g the edge les busily heir ships, it. Their t was en-

aves,"

recognized

l time and their docks in the fleet l in getting than four ed and forty to be sawed le inconvehere was of ezing, andit ne pieces as temperature

on of young of the air in f the water vater should

uld be seen

s, when the

ear.

Clear

freeze under these circumstances; but it is nevertheless true, for it has been observed on many occasions. The only way of accounting for it is, by attributing a refrigerating effect to evaporation from the surface of the water sufficiently powerful to form a film of ice. If this film be examined, it will be found to contain very little saline matter in proportion to the water on which it is produced. The quiescent state of the water affording the saline particles time to subside after their density has been increased by refrigeration, and the property of expansion which water possesses after being cooled down to 40°, until it becomes solid by congelation, are, in my estimation, the real causes of salt-water ice containing less of the saline ingredients than the water. According to this law, cold, although the opposite condition of heat, the chief agent in Nature in effecting wonderful changes, becomes a powerful instrument in destroying the equilibrium of the salineness of the sea, and currents and counter-currents will be necessary to restore it, after the comparatively fresh ice has drifted from where it formed and then becomes dissolved.

We observed in the land ice to the north-eastward several large cracks of various widths, from half a dozen feet to as many yards or fathoms. This was anything but a favourable discovery, for the first northerly wind, which was essential before we could possibly get clear, might send us adrift among all the large floes, and it might cost us weeks of hard toil in the pack to extricate ourselves from its merciless influence. And it afforded another proof that the season was too far advanced for an early, or an easy, or a safe passage through the bay. Here I will repeat, that in the first week in June 1845, when a whaler to which I was attached entered Melville Bay, ice attached to the land presented one continuous sheet, without a single crack in it from end to end. What a facility for an early and a quick passage!

A bear was seen on the floe, and his motions were watched, as he drew towards the ships. About a dozen officers from the Expedition set out in full chase, and succeeded in wounding him, but only slightly; on which he took to the water, and would have speedily escaped, had not one of the boats of the whalers, which had been observing the motions of the party, intercepted him, and despatched him in the water. The prize belonged to the whaling master whose boat had taken it.

Bears can be attacked with most advantage in the water. They endeavour to escape by swimming to the ice, and if it is in the form of loose and detached small floes, they dive underneath some of them, and

purso direc place have

1850.

 $J_{u}$ ward, vaded The s appea barom below other us. I betwe fleet w we ha least o miles i or the by eno three h be, wh

by sucl

hundre

municate whole s

or the first ce we could among all eks of hard om its mer-

early, or an
Here I will
845, when a
Ielville Bay,
continuous
end to end,

passage!
notions were
s. About a

out in full
m, but only
e, and would
e boats of the
e motions of
ed him in the

antage in the swimming to and detached of them, and

aling master

appear at the opposite side; or, to elude their pursuers in the boats, they change their apparent direction after diving, and appear in a different place; and before the boat can be got round, they have their breath, dive again, and are off.

July 9th. - The wind veered round to the northward, and cleared away the mist and fog that pervaded the atmosphere during the whole of yesterday. The sky cleared up, and distinct clouds began to appear; and were it not that the indications of the barometer looked a little suspicious, being considerably below its average, we thought that the weather, and other circumstances connected with it, were to favour us. The ice began to open out along the fixed ice between us and See land; consequently, the whole fleet was in motion at a very early hour. The route we had to follow among icebergs was, to say the least of it, very dangerous. In many parts, for many miles in extent, the half of the surface of the water, or the fixed ice, as the case might be, was occupied by enormous icebergs, which extended to a depth of three hundred fathoms. How chilly the water must be, when it is occupied throughout its whole depth by such refrigerators. In groups of eighty or one hundred, planted closely together, and joined in communication by one or two out of the groups, the whole surface seemed to the eye of fancy as if it were

covered over and occupied by towns, linked together by delightful villas, beautiful suburban cottages, and noble and ancient looking castles, and venerable We made the best of the land. churches in ruins. floe that we could, by means of the track-rope; but it was very annoying to be interrupted by iccbergs, which often stood out in bold relief in its edge; in which case, the men had to get into the boats, and having towed past it, they had to land upon the ice again, and resume the tracking as before. Eight men on a good floe tracked the "Sophia" along as fast as they could walk: I believe faster than one person could walk, because so many being together scems to afford a kind of support, which is wanting when one may be walking alone. They never went faster than three miles an hour; and if there happened to be wind right in our face, suppose it were but a three knot breeze, twice the number of men could not move along at above half that rapidity. Three boats, with six well manned oars in each, towing the "Sophia" in a calm, could not make above a mile and a half an hour; and even with this, the boat's crews were perspiring very profusely. Among so many icebergs, the tracking was frequently interrupted, before we came to the extreme limits of the water, where we came to a halt, until the ice should open. The other ships soon came up with us, and made fast, some

1850.

here,

and exten appear shrug wind. adding sky. tide, a sion t was p a-head

A n ships was the bulwar

been g

took 1

foot or

Afte was bro around crews w their sai of reach 1850.

I together tages, and venerable the landrope; but y iccbergs, s edge; in boats, and pon the ice Eight men ong as fast one person ther seems nting when went faster pened to be but a three ld not move boats, with " Sophia" nd a half an s were pery icebergs,

before we , where we

The other fast, some

here, some there, as they could find room and safety, among the towering icebergs and drifting floes.

Towards evening, the northerly breeze died away, and the sky became overcast throughout its whole extent. On the southern horizon, there was a blue appearance, which made the experienced whaler shrug his shoulders, in the anticipation of a south wind. The barometer, too, had been falling, by this adding its testimony to the indications of the southern sky. The ice opened out under the influence of the tide, and permitted us to move along. On one occasion the "Lady Franklin" stuck in the lead, as she was pressing through it, about one hundred yards a-head of the "Sophia;" and as no intimation had been given of the fact to the "Sophia," a collision took place, in which the "Lady Franklin" lost a foot or two of her taffrail.

A more serious collision happened between H. M. ships "Intrepid" and "Assistance," in which there was the loss of a part of the steamer's bridges and bulwarks, and of the ship's jib-boom.

After advancing half a dozen miles the whole fleet was brought to a stand, and as the ice was pouring in around the ships before a strong south wind, their crews were as busy as possible, preparing docks for their safety. In a few hours our two ships were out of reach of the drifting ice, which by that time had

surrounded all the ships and closed up all the water, except small pools between the angular flocs. There was a very large iceberg about two hundred yards to windward of our ships, which we feared would move down upon us, and threaten our safety even in our docks. I dare say our fears were uncalled for, because the iceberg seemed to have a firm hold of the fast ice.

July 10th.—The weather continued very disagreeable during the greater part of the day, the sky was always overcast with a dense misty haze, which often resembled a constant falling of fine snow, and, from the force of the wind, and the length of time it had prevailed from the same unfortunate quarter, we had little hopes any open water could remain to the northwards along the fixed ice. Our companions the rotges (little Auks) deserted us entirely, and, with the exception of a few ivory gulls, which were seen perching on the newly squeezed up hammocks, there was nothing within sight to engage the attention of those whose great delight was in sport.

Towards noon and evening, the azure sky opened out, and the clouds could be discerned on it, but the horizon was completely enveloped in a thick fog, which hardly extended to an elevation of two hundred feet. A hard frost set in, which soon sealed up all the water in the pools, and made the snow on the ice

1850.

quite walki sidera

comin

July (8 A. I themselacke

which added we, M before

Cap

take h just as had pa over the pletely not be yards.

five or complete

means

of steam

1850.

ould move

en in our

called for, hold of the

y disagree-

ie sky was

which often

, and, from

ime it had

. ,

**ter,** we had

the north-

panions the

, and, with

n were seen

nocks, there

attention of

sky opened

it, but the

thick fog,

wo hundred

ealed up all

turou up ..

v on the ice

quite hard and crisp. If two or three persons were walking on it their steps might be heard at a considerable distance, long before they could be seen coming out of the fog.

July 11th.—Soon after our usual breakfast hour (8 A.M.), all the ships were moving, and extricating themselves from the ice, which was beginning to slacken off as the wind came away from the land. The steamers, sending up dense volumes of smoke, which rolled away to the southward before the wind, added a feature to Arctic navigation which neither we, Melville Bay, nor the Devil's Thumb, had ever before witnessed.

Captain Austin very kindly offered Mr. Penny to take his two little vessels in tow, but unfortunately, just as we were all clear for starting, the fog, which had partially disappeared early in the morning, spread over the whole horizon, and obscured vision so completely around us, that objects such as icebergs could not be distinguished at a distance of two hundred yards. However, we endeavoured to move on by means of boats going in advance, and hailing, every five or ten minutes, "all clear," until we came to a complete barrier, having advanced about four miles.

This was but a short trial that we had of the value of steam among the ice; notwithstanding, it proved, to the entire satisfaction of all in our little Expedition, that it saved the sweat of those who could take advantage of it in calm weather; and, moreover, they could steam away through bay ice in calm weather, when our utmost efforts to advance a foot were quite useless.

Some of the whalers had by this time turned their backs upon Melville Bay and gone southward; others still persisted in accompanying us, expecting to get clear of the ice very soon, when they would proceed to the westward. Six or seven were moored to the same floe, waiting an opening in the ice which was hourly expected from the favourable wind that was blowing keenly down the Strait, and a little off the land.

About one o'clock in the evening the fog cleared away, the azure sky appeared, and distant objects became plainly discernible at the most remote part of the horizon. An extensive open water was discovered to the northward; but there was a barrier of ice close a-head of the ships, which no influence, except that of the wind or tide, could remove: I must say, with such a good wind, it was rather tantalizing to have to gaze upon an extensive sheet of water, the small waves of which were seen breaking white for miles to the north-westward, along the edge of the fixed ice. At eight o'clock in the evening, the water was advancing rapidly towards us, and in another

hour
quart
quart
under
than
by th
such
tow-li
would
Penny
ward,
with t

1850.

about sight or their so

the wi

July wind, wind, wind had loose ic time ha was do to be over

horizon were in 1850.

take adover, they

weather,

verc quite

irned their ard; others

ting to get

ld proceed

ored to the

which was

d that was a little off

fog cleared

tant objects

note part of

r was dis-

a barrier of

ence, except

I must say,

ntalizing to

water, the

g white for

edge of the

g, the water

in another

hour the steamers got up their smoke, and in a quarter of an hour more we were in the open water, under a press of sail plying northward. It was more than Captain Penny could have expected, to be towed by the already too much encumbered steamers against such a strong wind; therefore, after having been towed from the edge of the ice, he requested the tow-lines to be cast off. Perhaps Captain Austin would be a little puzzled to understand, what Mr. Penny's reasons were for preferring to work to windward, to being towed along in a straight line, and with twice the rapidity. For a few hours, as long as the wind lasted, the steamers with the large ships in tow, seemed to gain very little upon our ships; but about midnight the wind fell, and they were lost sight of far a-head, steaming at full speed, and leaving their smoky wake upon the clear and azure sky.

July 12th. - At three o'clock in the morning the wind, which had been blowing with great keenness from north 22° east during the preceding fifteen hours, and had done so much good by clearing away the loose ice, died entirely away. The barometer in that time had fallen upwards of half an inch, and now it was down at 28.95. The sky, before clear, began to be overcast; and the appearances on the southern horizon were horribly threatening and ominous. We were in the worst part of the bay; but there was no

help for it. If we should be caught among the ice. and our ships crushed to atoms in its powerful grasp. it was a consolation to us that the other Expedition had got on so far before; for their chances of escape we expected would thereby be considerably increased. It will be very clear from this, that Mr. Penny's reasons for not wishing to be towed by the steamers. to their hinderance, under circumstances of which no doubt his experience forewarned him, were not without a solid foundation. Nothing can be worse than keeping the ships close together in Melville Bay, especially when an object is to be attained, in which all are conjointly concerned. If violent pressure should happen among the ice, by the ships being spread over a considerable space, their chances of escape from danger are much greater than if they are within two or three hundred feet of one another. The fearful losses of 1830 are, in great measure, attributable to If a dock be any safety from pressure this cause. among the ice, that safety is reduced by having more than one ship in the same dock. The fixed ice in which the docks are cut is weakened very much by large portions being removed to admit the ships in groups of two or three within spaces of three or four hundred feet. It is also weakened by making single docks close to each other. The ships ought invariably to keep close together when they are moving along,

1850. for fe

be dra least parties

would

The gradua it rage middle which breeze before i point of them to in two closed in which, for the presecapable of the state of of the sta

In the attained is angry elo rapidity, their cont

with imp

of sailors docks.

VOL. I.

g the ice, ful grasp, Expedition of escape increased. [r. Penny's steamers. f which no e not withworse than lville Bay, in which all sure should spread over escape from within two The fearful ributable to om pressure

having more fixed ice in ry much by the ships in three or four aking single at invariably oving along, for fear of parting company; but when they are to be drawn into places of safety, there ought to be at least a quarter of a mile between each, if some particular spot should not offer such advantages as would attract them to rush pell mell into it.

The wind began to blow from south-west, and gradually increased in violence till evening, when it raged vehemently, and brought the ice in the middle of the Strait into the closest contact with that which was fixed along the land. As soon as the breeze began, our studding sails were spread out before it, and our little ships hurried on until the point of meeting of the loose and fixed ice brought them to a stand. They were moored to the latter, and in two or three hours before the ice had completely closed in around them, they were drawn into docks, which, from their depth and the direction in which the pressure was likely to assail them, appeared capable of enduring an ordinary amount of pressure with impunity.

In the evening, about three o'clock, the gale had attained its point of intensity. The large, blue, and angry clouds drifted from south to north with great rapidity, and often mercilessly discharged part of their contents, sleet and rain, upon the merry groups of sailors who were busily employed sawing out their docks. The ice set very closely together, and some

VOL. I.

of the ships, which had not got into docks, were beginning to feel it pressing hard against their sides. They were protected by a group of icebergs which lay between them and the drifting ice, and permitted only the smaller floes to pass between them. There was considerable danger, however, of the bergs themselves being driven down upon us; and, in the event of such an occurrence, our anticipations were not very agreeable.

The squadron under the command of Captain Austin could be seen about twelve miles to the north. ward, among the ice; for there was hardly a foot of open water in any direction. Some of the ships-Captain Penny says, one of the steamers—appeared to have great pressure upon her from the angle of the masts, which were the only parts that could be clearly discerned above the horizon at such a distance. From the direction in which they lay, and the direction of the line of the fixed ice, we entertained great fears that they had lost the valuable guidance of the fixed ice which every whaler follows, by even the longest detours, knowing that, if he loses hold of it, his chances of advancing are very much diminished, especially if he is in Melville Bay. The ice, too, in which we had taken shelter, in company with seven whalers, was discovered to be detached from the land; but, as it was in floes of very large size, some of them

at lea reason

1850.

the flo first fi

The mence steadilbegun noon w during high to southerl brecze, space of wind nu diminuti the gale, was caus in the for with grea was 32° a

July 1 several d

around th

until the

brightly 1

, were beheir sides.

ergs which
permitted
m. There

ergs them the event

s were not

of Captain
to the northdly a foot of
the ships—
s—appeared

the angle of hat could be ch a distance nd the direc-

rtained great

, by even the es hold of it, h diminished,

he ice, too, in

y with seven rom the land;

some of them

at least ten or twelve miles in circumference, we had reasons for expecting an opening to appear between the floc and the much broken-up ice outside with the first favourable northerly wind.

The barometer commenced to rise with the commencement of the gale, and continued to do so steadily after it had reached its acme, and had begun to subside. The temperature of the air at noon was +40°; and three hours later, with and during the violence of the gale, it fell to  $+34^{\circ}$ . The high temperature during the early part of the southerly wind, and when there was but a gentle breeze, was, without any doubt, owing to a large space of open water, which the previous northerly wind must have freed from drifting ice; and the diminution of temperature, during the violence of the gale, and when the sky was loaded with clouds, was caused by the immense extent of icy surface, in the form of pack, over which the wind had to pass with great velocity. The temperature of the water was 32° at first; but, as the ice came close together around the ships, it fell to 31°, at which it remained until the ice opened out, and the sun began to shine brightly upon it.

July 16th. — After remaining quite close for several days, the ice began to open out a little,

under the influence of the tides and light northerly and easterly winds. The icebergs began moving about, and by this means they kept up a constant source of alarm among the wary whalers, who from time to time deepened their docks, to secure the safety of their ships, in the event of a collision between them and the icebergs.

A dredge was lowered to the bottom, at a depth of upwards of two hundred fathoms, and it was dragged along for a short distance, as the opening in the ice permitted. When it was taken up, it contained nothing but a little mud, and fragments of a seaurchin, which had been smashed at the bottom. From an examination of the different parts of this creature, there appeared to be no deviation from the ordinary form and structure of the sea hedge-hog of the British coasts.

Although we could not observe any difference between creatures from such great depths, and other creatures of the same genus from shallow water, it does not necessarily follow that there is none. It is impossible that the creature, adapted to live where the superincumbent water is only five fathoms, can also live in localities where it is upwards of two or three hundred fathoms, without some provision, which, unper circumstances so different, ought to be clearly discernible to ordinary observation. This was at a

1850.

distar Cape

A opened of war land. we be have a As we might carried

always

closely

first cau

July
Captain
out for
during t
ships we
bold atte
once con
one by o
their way
of the ice
them cou

of killing

a late pe

1850.

northerly in moving a constant

who from the safety ween them

a depth of vas dragged g in the ice t contained ts of a seathe bottom parts of this

ion from the

nedge-hog of

y difference
as, and other
ow water, it
none. It is
ive where the
ms, can also
two or three
ision, which,

to be clearly

This was at a

distance of nearly thirty miles to the westward of Cape Seddon, in latitude 75° 14'.

A smart breeze sprung up from N. E., which opened out the ice around us, and made large lanes of water among the large floes between us and the land. This was very discouraging indeed; for, had we been able to stick by the fixed ice, we should have advanced very favourably with such a wind. As we were now situated, it was probable the ice might not open out sufficiently, until we had been carried among it far to the southward. We could always see the ships of Captain Austin's squadron closely beset among the ice where they had been first caught.

July 17th.—At an early hour in the morning, Captain Penny and Mr. Stewart were on the lookout for a lead, as the ice had been moving a little during the night. Immediately before breakfast, the ships were cast loose, all hands were called, and a bold attempt to push through every difficulty was at once commenced. The whalers became disheartened one by one, and had made up their minds to retrace their way to the southward, as speedily as the state of the ice would allow. The most sanguine among them could expect to accomplish nothing in the way of killing whales, by getting into Pond's Bay at such a late period of the season. As we were about to

part with them, we felt that the extreme kindness we had experienced at their hands entitled them to our warmest gratitude; and we could not but express feelings of sympathy with them in their want of success, both in whaling early in the season, and in their attempts to make a north passage.

The dexterity displayed by the whalers in working their dull ships among the ice, and the sudden evolutions which they perform with them in the most intricate passages, together with the alertness of their crews on every occasion, afforded subject for admiration to the officers of the Royal Navy who had been in company with them, and more especially to Captain Austin, who paid them a very high compliment, by saying, that, had he a son intended for the Royal Navy, he would send him to serve a short apprenticeship in a whaler, where he might learn to manage and work his ship with life and activity.

The wind continued from about N. E. during the greatest part of the day; the sky was clear, and there were pleasing indications of favourable weather for one or two days at least, although the barometer was not up to its average height.

The ice slackened along the chain of floes which stretched to the northward between us and the land, and afforded the only passage that could be taken. From seven o'clock in the morning till nine at night

1850.

all ha ing," of wa this po open : be seen and in in a f rate of expedit were se of our s ice, bu volume pleasing ourselve the fixe they wo At halfthe last Our goo however we gror eight or

of about

mainder with the

CHAF. VI. kindness d them to out express r want of son, and in

in working lden evoluthe most ness of their ect for ady who had especially to nigh complided for the erve a short

activity. . during the s clear, and able weather e barometer

ght learn to

floes which and the land, ld be taken. ine at night

all hands had a busy time of it, "tracking," "towing," "warping," "heaving," and sailing, up one lane of water, down another, and across a third, round this point, and through that "nip," until we got into open water, of which the northern limits could not The wind veered round to the southward, and invited our studding sails to be spread out, and, in a few minutes, we were scudding along at the rate of two or three miles an hour. The ships of the expedition under the command of Captain Austin were seen, at this time, quite plainly from the decks of our ships. They did not appear to be clear of the ice, but the black smoke was rolling in immense volumes before the wind, and this we took for a pleasing sign that they would soon be as free as ourselves. We had no doubt they had lost hold of the fixed ice, a circumstance which, by this time, they would have reason to lament rather seriously. At half-past nine o'clock, a dense fog came on, after the last puffs of the southerly wind had died away. Our good fortune was not intended to last long; however, as there was abundance of open water we groped our passage among the large flocs, with eight or ten men, tracking each ship at the rate of about two and a-half miles an hour. mainder of the crews were ordered to their beds, with the expectation we could carry on for an

indefinite time, by making one-half the crews relieve the other.

At eleven o'clock we came in between two very large floes, which appeared to be coming together with great rapidity. The "Lady Franklin," was headmost, and had just passed through: it was a critical moment for the "Sophia;" for, most probably, the rapidly advancing floes would have met in her hold, had the men not exerted themselves with an unusual amount of energy on the track-rope. As she cleared the extreme point of one floe, and before she was quite her own short length beyond the point of danger, the collision took place, and a rising ridge of hummocks marked the spot we had occupied but two minutes previously.

At midnight, we came to a decided halt, owing partly to the dense fog, which prevented us choosing the proper "leads," but principally to the closeness of the floes among which we had to seek a passage. Captain Penny remarked, on several occasions, that there must have been open water for a considerable time where we then were. He appeared to lay great stress upon the appearance of the ice at the edge of the floes and "sconces." It was quite level with the water, as if it had bent down from a plane with the surface after the upper part of the portion under water had been dissolved. It is very probable, there

1850.

had had had since of the no pr

would it is e

sun, is

it floaterrup

hand, j

the wa of two

day.

at liber to mov

If the case of carried drifting

is solutivided that which

July breeze CHAP. VI.

1850.

ws relieve

two very g together klin," was was a crimost pro-

have met selves with -rope. As and before

d the point rising ridge cupied but

halt, owing
us choosing
he closeness
k a passage
asions, that

considerable to lay great the edge of

level with plane with

ortion under bable, there had been open water around those floes for some time, since they had become detached from the main body of the land ice: and it is certain that there had been no pressure among them; for, in that case, the edges would have been turned up. But, at the same time, it is equally probable that three or four days of a hot sun, in which the exposed thermometer rose to 104° at noon, would effect a great change upon the ice by the direct rays, and also by heating the water in which it floated. A few hours' action of the sun's uninterrupted rays upon the water, if ice is not close at hand, produces a change which the thermometer never The register of the temperature of fails to indicate. the water for yesterday and this day shows an increase of two or three degrees during the hottest time of the day. The water is always colder when the ice is not at liberty to move along with it, than when it is free to move under the influence of both wind and tide. If the water be carried past the ice, as happens in the case of fixed surface ice and icebergs, or if the ice be carried past the water, as happens in the case of ice drifting rapidly before the wind, the invariable result is solution of the ice and cooling of the water, provided that the temperature of the water be above that at which the ice had formed.

July 18th. — At two o'clock in the morning a light breeze sprung up from about south, which partially

cleared away the fog, although still a whitish mist pervaded the atmosphere in every direction. We saw our passage very clearly into open water, leading along a compact body of ice between us and the land. Studding-sails were set on both sides, and as the ships glided onwards, passing the motionless floes on the unruffled water, we indulged in hopes that the breeze would soon carry us into the North Water. name given by the whalers to a space of water, which occupies the top of Baffin's Bay, and often extends considerably to the southward of Cape York. From the late period of the season we had good grounds for expecting this water to have made favourable advances to the southward; but the recollection, that winds had prevailed to a great extent which would go far to prevent such an occurrence awakened fears which were realised before mid-day, when the ice was again observed trending from the offing in the direction of the land. At nine o'clock the wind completely failed us; consequently, our weary crews had to turn out to their oars or the track-rope, as the case might be From four o'clock in the morning till ten-for six hours - our attention was continually attracted by the thundering noise and convulsive motions of an iceberg, which happened to be crumbling to pieces in the act of changing its position in the water. It was of immense size, not less than two hundred and fifty feet

above and b the si upper a roug irregu twent plante perper appear betwee downw There throug ment o whiten difficult

1850.

in prop the acti sence t which t

in the

aiguille très-iné Forbes

surface

1850.

itish mist

We saw

r, leading

I the land.

s the ships

es on the

the breeze

This is a

ter, which

en extends

rk. From

od grounds

ourable ad-

ection, that

hich would

kened fears

the ice was

he direction

letely failed

turn out to

might be.

en — for six

acted by the

f an iceberg,

s in the act

t was of im-

nd fifty feet

above the surface of the water, and half a mile in length and breadth. It could be compared to a cube, each of the sides of which would measure half a mile. upper surface was perfectly horizontal, but presenting a rough pinnacled appearance, as if a number of rough irregularly pointed conical eminences, varying from twenty to thirty feet in height, had been closely planted side by side on it. The sides were perfectly perpendicular, and almost quite straight, but they appeared to be a little fissured, as if the depressions between the pinnacles had been continued a little downwards, in the form of cracks or narrow crevices. There appeared to be no foreign substance on it throughout its whole extent, -not even a single fragment of rock, to distract the eye from the universal whiteness or the azure tint which pervaded it. It is difficult to account for the pinnacles or "aiguilles," in the entire absence of all such substances as might, in proportion to their quantity, retard or facilitate the action of the sun. Agassiz attributes their presence to the inequalities of the rocky bottom over which the glacier has to move :- "La présence des aiguilles dans un glacier indique toujours un fond très-inégal sur une pente escarpée." \* Professor Forbes also says, heavings and contortions of the surface of the glacier are owing probably to the

<sup>\*</sup> See Agassiz, Etudes, chap. vii.

inequalities of its bed.\* However, it does not seem probable that the comparatively small and numerous conical eminences on the top of this iceberg could have been owing to corresponding inequalities of the bed over which it had to pass while in the glacier; because the necessary relation between the top and the bottom, apart as they were, not less than two thousand feet, implies a degree of plasticity which would permit the ice at the surface to assume a perfectly level appearance.

On looking at the immense glacier range extending to the remotest part of the eastern horizon, and stretching from south to north over a space of nine or ten hundred miles, one can discern in little plots, twenty to thirty miles from the sea, in the valleys, and where the icebergs escape into the sea, exactly the same rough appearance as the top of this ice-There seems to be one invariable condition peculiar, if not also essential, to each plot; namely, a sloping descent, which exposes its surface less obliquely to the rays of the sun than the surrounding surface, where it is comparatively smooth. was remarkably well seen on the glacier in the bottom of Hingston's Bay, where the ice from side to side of the top of the bay had a decided slope, until it entered the sea. From this, one can easily

1850.

infer, therel the cl

of su served been

summ well.

more analog

a runn theory

Wh

strikin origina more o presence tides in limits

those 1s of the the ice

with a ice, occ fifty fee

Whe pieces a

<sup>\*</sup> Travels through the Alps, 2nd edit. p. 75.

1850.

s than two city which ume a per-

ige extendorizon, and ace of nine little plots, the valleys, sea, exactly of this icee condition ot; namely, surface less ooth. This

e surroundcier in the e from side cided slope, can easily

. 75.

infer, that the action of the sun thawing the ice, and thereby establishing small streams on its surface, is the chief, if not the only, cause of these irregularities The indentations which may be observed on the southern side of icebergs which have been stationary throughout the greatest part of summer, will bear out such an inference tolerably well. But, in spite of these facts, which bear with more or less importance on the subject, the close analogy there is between the advancing glacier and a running stream, affords a substantial basis to the theory of Agassiz and Professor Forbes.

When the top of an iceberg presents such a striking appearance, one can have no doubt that the original surface of the glacier is still uppermost, and more especially when with this can be coupled the presence of water-lines showing the rise and fall of the tides in regular and horizontal lines, marking the exact limits of both the streams and neaps. Sometimes those lines may be seen dipping beneath the surface of the water, owing to a slight change of position of the iceberg; and they may frequently be observed with a considerable accumulation of pressed-up floe ice, occupying a height of perhaps one hundred and fifty feet above their original level.

When an immense iceberg begins to tumble to pieces and change its position in the water, the sight is really grand, - perhaps one that can vie with an earthquake. Masses inconceivably great, four times the size of St. Paul's Cathedral or Westminster Abbey, are submerged in the still blue water to appear again at the surface, rolling and heaving gigantically in the swelling waves. Volumes of spray rise like clouds of white vapour into the air all round, and shut out the beholder from a scene too sacred for eyes not immortal. The sound that is emitted is not second to terrific peals of thunder. or the discharge of whole parks of artillery. The sea, smooth and tranquil, is aroused, and oscillations travel ten or twelve miles in every direction; and if ice should cover its surface in one entire sheet, it becomes broken up into detached pieces, in the same manner as if the swell of an extensive sea or ocean had reached it. And, before a quiescent state is assumed, probably two or three large icebergs occupy its place, the tops of some of which may be at an elevation of upwards of two hundred feet, having, in the course of the revolution, turned up the blue mud from the bottom at a depth of two to three hundred fathoms.

When we lost sight of this iceberg, or, I should rather say, of its ruins, a state of perfect rest had not been acquired. One-half of it had but turned over upon its side; so that the pinnacled top had

bec the red

185

visi

smo

abo
won
very
it w
iceb
float

in the it into it from Tl

berg

day,
partises the loose the de

were morni which

in the

become the one side, while the bottom had become the other: and the other half appeared to have been reduced to three or four smaller masses, on the smooth parts of which muddy spots were distinctly visible.

207

When such immense quantities of ice are floating about in and on the sea in Baffin's Bay, one need not wonder at the low temperature of the water. We very rarely had it above 32°; and at that degree it would hardly effect a perceptible change upon the icebergs, although certainly it might dissolve the fleating ice of the sea-water. The towering icebergs, over which the water exercises so little control in this latitude, are the store-houses of cold, carrying it into the depths of the ocean, and there concealing it from the searching rays of the sun.

The weather continued very misty and thick all day, and there was hardly any wind except very partial puffs occasionally from S. W. We could see the fixed ice between us and the land, and the loose ice on the opposite side, at the same time from the decks of the ships. Both the crews (not screws) were towing, tracking, warping, and heaving from morning till night (although it was difficult to say which was the one or the other), and if a nip came in the way, which was not an unfrequent occurrence, the saws were set to work; and, by assiduity in their

S. CHAP. VI.

vie with an t, four times Westminster ue water to and heaving

Volumes of into the air from a scene e sound that s of thunder, tillery. The d oscillations rection; and entire sheet,

e a quiescent ree large iceome of which two hundred ution, turned

pieces, in the

extensive sea

depth of two

t rest had not
d but turned
acled top had

use, our progress to the northward was accelerated not a little. Captain Penny seemed to know by a sort of instinct when the saws were to be of any use in assisting to relieve a nip. On one occasion, after the ships had been moored securely to the ice, and the crews had turned in, expecting to have at least six or seven hours' rest, he went first to the crow's nest, and had a look around him, and thence to the In a few minutes all hands were called, the saws were taken out, and in an hour and a quarter. after sawing one hundred and fifty feet of ice, the ships were hauled through and tracked northward, just as severe pressure was commencing where they had been moored but ten minutes previously. I asked him how he could have known, and by what rules he seemed to ascertain the exact changes the ice was to assume. His reply was, that he could not convey to another, in a few words, that which had cost him many years to acquire by experience alone.

July 19th.—After getting into a space of water which was tolerably free from ice, the watch was set, because the crews were completely exhausted. Indeed, I believe the best plan would have been, to have sent every man on board to rest for a few hours. And it is very probable that this would have been done as usual, but there seemed to be chances that we should be able to advance by means

of tra

the fo

1850.

and fo was so The w evening

us a g

means
floes w
subject
advancin

Sever

the ships thick, an mile dow the well latter, an foiled all former. dite ice the small hooked s

peating t loosening minded of

backing a

VOI T

VOL. I.

celevated now by a f any use sion, after a ice, and re at least the crow's ence to the called, the a quarter, of ice, the northward,

northward, where they viously. I nd by what changes the re could not which had ence alone. ce of water watch was exhausted. have been, rest for a t this would emed to be ce by means of tracking, which, in calm weather and on good ice, half the crew did as well as the whole. Early in the forenoon we joined Captain Austin's squadron, and found it necessary to moor the ships, as the ice was so close that we could not advance any further. The weather continued very thick and foggy until evening, when it cleared up for a few minutes, giving us a glance of our true position, which was by no means encouraging. We discovered that the large floes were quite detached from the land ice, and subject to be drifted about by the winds and the advancing and receding tides.

Several attempts were made to get through, both by the ships and the steamers; but ice four to five feet thick, and of all superficial dimensions, from a square mile downwards, presented formidable resistance to the well fortified bows and powerful engines of the latter, and the thick and impenetrable fog completely foiled all the fearless attempts and stratagems of the former. It was found that the steamers could expedite ice navigation considerably by coming against the small floes in a nip with great force, and, having hooked some of the pieces with the ice-anchors, backing astern, dropping their load, and again repeating the shock, to back astern with some of the loosening fragments as before. By this I was reminded of what I had often witnessed in a whaler VOL. I.

210 REJOINING CAPT. AUSTIN'S SQUADRON. CH. VI.

under the command of Mr. Penny, which he often used as a huge battering-ram against the barriers of ice, when they appeared disposed to open. It was gratifying to know, that the engines of the steamers received no injury from what appeared to be such rough usage; more especially as the suggestion had proceeded entirely from Mr. Penny, who was at the bow of the "Intrepid" when the ice-anchors were fastened, and the ice was towed out for the first time, by reversing the power of the engines.

PASS

Great De
Plans J
on the
— Ship
Narwho
the Dog
culties o
Intense J
Land Ic
— Mean
liar Agit
Boring a

July 20th cessful:

During t

the Ice. – Vegetatio gerous Po Approach

prevailed fog, and s

CH. VI.

he often carriers of It was e steamers be such

estion had was at the chors were

or the first

## CHAP. VII.

PASSAGE THROUGH MELVILLE BAY TO CAPE YORK.

Great Detention. - Position of the Ships. - Agreeable Associates. -Plans for carrying on the Search.—The Use of Kites.—Gymnastics on the Ice. - Halkett's Boat. - Blasting the Ice with Gunpowder. - Ships drifting southward. - Young Ice. - Little Auks. - The Narwhal, its Food, Structure, Habits, Measurements. - Food for the Dogs. - Leave Captain Austin's Squadron. - Fog and Difficulties of Navigation. - Violent Pressure. - "Sophia" detained. -Intense Heat of the Sun's Rays. - "Sophia" getting clear. - The Land Ice. - Myriads of little Auks. - Lost sight of the other Ships. -Mean Salinity, Density, and Temperature of Sea-Water. - Peculiar Agitation of the Water. - Land Ice attained. - Bay Ice. -Boring among young Ice. — Bushnan Island. — Decayed State of the Ice. - Icebergs numerous. - Character of Bushnan Island. -Vegetation. - The Glacier Range of West Greenland. - Dangerous Position of the Ships .- Threatening Southerly Wind .- Close Approach to the North Water.

July 20th. — Our attempts to get clear proved unsuccessful: we had therefore to content ourselves among the ice, at the mercy of the winds and the tide. During the greatest part of the day a light breeze prevailed from the southward, accompanied by thick fog, and sometimes a sort of drizzling rain. The sky

was entirely overcast; and the clouds in the "wind's eye" had a very threatening appearance; but the barometer had been above its average during the preced. ing day, and it was rising; hence the appearance of clouds did not alarm us so much as it would have done without the valuable assistance of the barometer. The "Pioneer" steamer had to sustain rather severe pressure; and it was supposed at the time that some damage had been received: but of this there were no proofs. The other ships of the fleet were lying comparatively safe in angular openings among the floes. It was necessary at times, however, to shift their position out of places where the ice might be setting together into places of greater safety. The "Lady Franklin" was hauled into a dock that was cut out of a large floe; but it was not found necessary to dock the "Sophia," as she lay very comfortably on the sheltered side of a prominent point of a large floe, immediately to the northward of the "Lady Franklin."

July 25th. — The close state of the ice rendered it impossible to advance. At times it would slacken a little, and set us all in motion; but all our attempts were unsuccessful. Our prospects were very bad, almost as bad as they could be. The prevalence of southerly winds would, to a certain extent, prevent drifting down the Strait; but this was of little im-

1850.

portar the oth

Captai ness w from the might was on manity devoted proceed

spell-bou seemed to The co

heart.

condition advanced certed so than in t far beyo south win many mo

common
Davis St
morrow v

but appl

ne "wind's out the ba-

the precedpearance of I have done

barometer, ther severe that some

ere were no lying com-

ng the floes. shift their

t be setting
The "Lady

was cut out necessary to nfortably on

t of a large the "Lady

ould slacken
our attempts
re very bad,
prevalence of
tent, prevent
of little im-

portance, when we could not get clear of the ice on the other hand.

We associated occasionally with the officers of Captain Austin's squadron; and the reciprocal kindness which seemed to run through the whole fleet, from the commanders downwards, was such as one might expect to produce lasting impressions. It was only what one could look forward to: for humanity lays no yoke upon any person; and in her devoted train there are none whose services do not proceed from the entire and unsolicited assent of the heart. In all our intercourse we appeared to be spell-bound by a universal fellow-feeling, which seemed to increase with our increasing intimacy.

The commanders of the two expeditions often met and arranged their plans of search, making them all conditional on the state of the ice as the season advanced. In no part of the world are the preconcerted schemes of men more likely to be thwarted than in the Arctic Regions, especially if they extend far beyond the Arctic Circle. Two hours of a south wind may undo the laborious exertions of as many months; and that is not a casualty, but a common occurrence. Any one that has been in Davis Strait has learned not to lay plans for tomorrow while there. Such a general rule could not but apply to the plans of Captain Austin and

Mr. Penny; they were therefore reduced to mere or faintly probable outlines, which the first northerly or southerly wind might confirm or scatter.

Captain Austin said "(D. V.) If we get through Melville Bay in season for it, I intend to go down as far as Pond's Bay with the 'Resolute' and her tender, the 'Pioneer,' and there to commence my search to the northward and westward on the south shore of Lancaster Sound, until I reach Prince Regent's Inlet and Leopold Island, where I expect to fall in with the 'Assistance' and her tender, the 'Intropid,' after they have explored the north side of the Sound as far as the entrance of the Wellington Channel; and, having met, we will compare notes. If we shall not have discovered any traces of the missing ships, we will, if the season and the state of the ice prove favourable, endeavour to penetrate to Melville Island, there to winter. But of course, in this plan, as in all others, we must be guided entirely by circumstances which at present no man can And if it should happen to be impossible to accomplish this route in its several departments, our actions must be according to the best of our judgments, taking care to be in winter quarters by the 11th of September at the farthest." Mr. Penny said it was his intention to explore Jones Sound, and, if practicable, to penetrate

1850. throug

would ing in possibi ment,

route Captain board a some o

stances

shore o Captair the Es trusted tunity o

might t coast of Searle. (Toonic

worthy, Julyopportu ging bo four-kn line, wo

rate of

ice, alth

d to mere t northerly

et through go down as e' and her mence my n the south ach Prince re I expect tender, the north side Wellington apare notes. races of the the state of penetrate to of course, in ided entirely no man can to be imveral depart-

to the best

e in winter

the farthest."

to explore

to penetrate

through it into the Wellington Channel, where he would expect to meet H. M. S. "Assistance." Failing in this plan, from accumulations of ice and other possibilities, he would require to use his judgment, and endeavour to be guided by such circumstances as would tend to throw most light upon the route of the missing ships. He recommended to Captain Austin to take one or two Esquimaux on board at Pond's Bay, to assist an exploring party in some of the intricate channels or inlets on the south shore of Lancaster Sound. He also recommended to Captain Austin to put despatches into the hands of the Esquimaux at Pond's Bay, who might be intrusted with them until they should find an opportunity of sending them on board the whalers, which might take a run up in that direction along the west coast of Davis Strait, after making the land about Cape Searle. He mentioned the name of an Esquimaux (Toonic) whom he had always found highly trustworthy, having known him for a number of years.

July 31st.—During the time that we lay here, an opportunity was afforded for a trial of kites in dragging boats and sledges. In smooth water, with a four-knot breeze, a larger-sized kite, with plenty of line, would drag a whale-boat before the wind, at the rate of about two miles an hour. And on smooth ice, although covered with snow, a single kite dragged

Mr. Petersen's dog-sledge, with one man on it, during a smart breeze, at the rate of two miles an hour; but. like the boat, it was dead before the wind. In using kites for dragging sledges along, there will be no dif. ficulty in getting them up, for one can run upon the ice with them until they are fairly on the wings of There is, however, for using them in boats. the wind. a serious objection in the difficulty of getting them affoat; hence I do not believe that they can ever be used for that purpose. For sledging I think they may suit, although, perhaps, not to the extent that one at first sight would be led to suppose.

Many times after the duties of each day were over, the officers of botis expeditions engaged in gymnastics on the ice, and frequent were the tumbles they got among the snow It was a sure sign of good health and high spirits, although, I must say, the spirits of some were beginning to feel the effects of disappointed hopes. Our expedition was much indebted to the kindness of Lieutenant Sherard Osborne, commander of H. M. S. "Pioneer," for supplying us with one of Halkett's india rubber boats, which belonged to himself. We did not stand in need of it at that time; but, in the event of having to travel over ice after the season was pretty far through, I had no doubt it would be of invaluable service.

Blasting the ice around the ships of Captain

1850.

Aust but n togetl

charg shock

and er

out of relievi

ing b

them :

howev

to have

season,

far less

were s

make t

Augu

kept tl

impossi

but ne

forts to

to have

tween 1

fixed.

two mil

southwa

respect

1850.

it, during

hour; but,

In using

l be no dif-

n upon the

e wings of

em in boats,

tting them

y can ever

think they

extent that

a day were

engaged in

were the

was a sure

ugh, I must

to feel the

edition was

tenant She-

Pioncer," for

ubber boats,

tand in need

ing to travel

far through,

service.

of Captain

Austin's squadron was sometimes had recourse to, but not with great advantage if the ice was pressing If, on the contrary, it was opening out, a charge of two or three pounds frequently imparted a shock to it which facilitated the slackening process, and enabled the ships coming against it to force it out of the way. It was believed to be very useful in relieving the pressure which a ship might be sustaining between two entire sheets of ice, by reducing them alongside the ship to a state of pack. however, requires to be confirmed, for there happened to have been but little pressure in Melville Bay this season, to affect a single-bottomed ship; and, of course, far less so, those of Captain Austin's squadron, which were said to be as strong as wood and iron could make them.

August 1st. — The prevalence of southerly winds kept the ice very close, so that we always found it impossible to advance. The ice opened occasionally, but never sufficiently to encourage our anxious efforts to extricate ourselves. It was really tantalizing to have to behold extensive lanes of open water between us and the land, where the ice appeared to be fixed. The latitude was 75° 25', but it varied about two miles every day, which we lost by drifting to the The longitude was 61° 40', but with southward. respect to it there was no variation for nearly a fortnight; we could almost always see the land to the eastward and northward. Sabine Islands were but a few miles to the eastward; but no one ever attempted to pay them a visit, although the journey might have been accomplished in two days. There was an objection to it in the lanes of water which intervened. It was surmountable, however; for active persons can make their way remarkably well over ice in which there is a good deal of open water. By a system of leaping from hummock to hummock across the narrow lanes and by ferrying across the wide ones, one gets on very fast, but a boat-hook or boarding-pike is necessary. It is very hard work, but excellent exercise. We had too much time for exercise of this kind, in the absence of such work as towing and tracking.

Young ice formed every night in the lanes of water around us, although the temperature was rarely below + 32°. The temperature of the water was sometimes so low as 30°, and very rarely above 31°, except when a quantity was taken up from the surface of one of the lanes during bright sunshine. Of course, the temperature noted would not be the mean temperature of the water at the time. We had every reason to believe that the temperature of the water was as low as it could be in proportion to its saline constituents. As Captain Penny and Mr. Stewart were walking over an extensive floe, about five feet thick, they came

1850.

It app

to a l

ice wa

water,

floc.

and on

the sar

tween

tween

beneatl

cause o

lation.

...

water

surface

the day

which,

salinity

quantit

of it be

rature

salinity

portion

is sure

a small

40 7

to a la

s an objective vened. It ersons can

e in which system of

the narrow one gets on

ce is neces-

nt exercise.

racking.

es of water

s sometimes

except when

of one of the

, the tempe-

perature of cason to be-

ras as low as

constituents.

walking over

they came

to a hole in it about two or three feet in diameter. It appeared to have been a hole which a seal had kept open during winter. On looking into it a portion of ice was observed extending from side to side, and closing it up about three feet below the surface of the water, and one foot above the under-surface of the It was removed with their boat-hook or pole; and on their return, three hours afterwards, a second accumulation of newly formed ice occupied exactly the same place, and cut off all communication between the water in the hole above it and the sea They had various conjectures as to the cause of this unusual feature in the process of congelation. I believe it arose from the comparatively fresh water passing by a process of percolation from the surface of the ice, where the high temperature during the day had set it free, into the sea-water beneath; which, owing to its low temperature and degree of salinity, was not capable of maintaining even a small quantity of fresh-water in a fluid state without a part of it becoming congealed. For example, the temperature of sea-water may be 29°, and its degree of salinity such as to maintain it in a fluid state; if a portion of the saline matter be removed, congelation is sure to follow. Precisely the same thing occurs by a small quantity of fresh-water at 32° being added

to a large quantity of sea-water at 29°; a part of

the water at 32° becomes congealed, because that degree of salinity is not attained by the admixture which will enable the whole to maintain its fluidity. It appears rather strange, that the ice dissolving upon the upper-surface by the action of the sun should be congealing on the under-surface.

Immense flocks of rotges were continually seen, flying north or south according to the direction of the wind. They generally fly against the wind, where they are sure to find open water. Their flight is invariably high over a tract of ice presenting no lanes or pools of water to receive them. In consequence of the closeness of the ice around the ships, our sport among them was not very extensive. Captain Stewart on one occasion travelled a few miles to a large angular opening, where they were very abundant, and succeeded in shooting a great number. He brought down twenty to thirty at every shot. The rotge is excellent eating, and is highly prized by every taste. I have heard the eider-duck, and the long-tailed duck, and even the loon, denounced by persons whose tastes were really fastidious, but I never heard a word against the little auk. Its flesh, and that of sea-fowl generally in the Arctic Regions, improves very much by keeping for a few weeks after being shot; indeed, it is not uncommon to use them after they have been three

montl quarte

1850.

Nan
dant is
their s
hour o
to cap

the spe he ther such m

One

surgeo

female.
whale-I
beautifu
out of
plunged
the pur
in whic
seventy
renheit.
made in
dark, b
it assun

was inst

the sea

quarter.

CHAP, VII,

ause that

admixture ts fluidity.

dissolving

the sun

ially seen, irection of

the wind,

er. Their

presenting

. In con-

I the ships,

extensive.

lled a few

they were

ng a great

rty at every

d is highly

eider-duck,

e loon, de-

5 100m, u

really fas-

st the little

rally in the

keeping for


t is not un-

been three

months hanging to the booms around the ships'

Narwhals (Monodon monoceros) were very abundant in the angular openings close to the ships, and their short-breathing blasts could be heard at every hour of the day and night. We often endeavoured to capture them, but in this respect we were very unsuccessful, although one was obtained. Mr. Ward, surgeon of H. M. S. "Intrepid," shot one dead upon the spot, with an ordinary rifle. It did not sink he therefore succeeded in securing his prize, won by such mere chance.

One of our men fired a gun-harpoon into a large female. She took out about thirty fathoms of the whale-line, and then died. Immediately after this beautifully spotted mammal of the deep was dragged out of the water upon the ice, a thermometer was plunged into its thorax through an opening made for the purpose. It rose to  $+97^{\circ}$ , although the medium in which the creature had been living was nearly seventy degrees colder by the thermometer of Fahrenheit. The blood, as it issued from the wound made in the chest for the thermometer, was very dark, but the moment it became exposed to the air it assumed a bright florid colour. This appearance was instantaneous when a quantity was poured into the sea before coagulation had taken place. There is



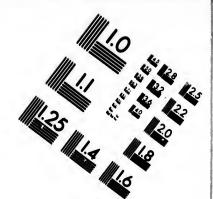



IMAGE EVALUATION TEST TARGET (MT-3)






Photographic Sciences Corporation

23 WEST MAIN STREET WEBSTER, N.Y. 14580 (716) 872-4503

STATE OF THE STATE



on its back, at a point opposite the spine, a hardening of the skin and subjacent tissues, which resembles the The stomach was found to rudiments of a dorsal fin. contain about half a bucketful of half-digested matter. I could easily recognise fishes of two kinds (very probably the Merlangus polaris, and either the young of Hippoglossus vulgaris, or a small variety of the same species), abundance of crustaceans, and hundreds of the horny beaks of the cuttle fish. The lining membrane of the stomach was exceedingly vascular; and if one were to measure its prodigious extent, it would be found spread over a very wide space. It is remarkable how perfect the digestive apparatus was, even to ordinary observation; commencing with the stomach and following the whole digestive tube to its termination, where the diameter is less than half an inch, one has a decided proof, that almost all the food of the animal is intended to be received into the system as elements of nutrition. It does not necessarily follow that, because an animal is of very great size, its food must be in the same proportion to its bulk as that of much smaller animals. contrary, the proportion of food diminishes according to the increase in size of the animal. A perfect state of the assimilative organs, accompanied by great inaction of all the processes of excretion, accounts most satisfactorily for the immense bulk of the cetacea.

this it is the ten arratho liev to r fluid story of the this

fat v Aga woul

proper where fat, of important

The rally
It is

which ever, 1850.

a hardening esembles the was found to ested matter. ds (very prothe young of of the same hundreds of lining memscular; and if nt, it would ce. It is reoparatus was, cing with the ive tube to its s than half an st all the food ived into the oes not necesof very great portion to its On the als. shes according

perfect state

l by great in-

accounts most

he cetacea.

The skin of the narwhal is about half an inch thick; and, like that of all the cetacea or whale tribe, it is highly prized by the Esquimaux as food, and by the Danes as an invaluable antiscorbutic. The extensive and beautiful net-work of capacious veins, arranged in front of the spinal column, within the thorax, shows very clearly the reservoir which relieves the lungs and the brain when the animal has to remain under water. The quantity of circulating fluid is so great, that perhaps two-thirds of it can be stored up in this way, charged as it is with the waste of the tissues. There can be no doubt whatever, that this slow condition of the function of the lungs is essential to the development of the accumulation of fat which is found immediately beneath the skin. Again, the rapid motions of the animal in the water would yield an enormous amount of heat to the surrounding medium, were it not for the non-conducting property of the fat, which is wisely laid up in store where it is most required. The skin, as well as the fat, conducts heat very slowly, and becomes equally important in preserving the warmth of the animal. The functions of the tooth or "horn," as it is generally called, of the male narwhal are very doubtful. It is very probably one of the numerous marks which distinguish the sexes. The Esquimaux, however, believe it is of essential importance in stirring

up the food of the animal at the bottom. Were this true, we asked, how are the females, which are destitute of such weapons, to obtain their food? By feeding upon what the others have sedulously stirred up for them, was the reply. It would be well for the wives of the Esquimaux, and perhaps also for wives in more civilized communities, that the example of the fond narwhal were followed.\*

One can easily conceive what a hearty meal the narwhal proved to our hungry dogs. The

\* Measurements of a female Monodon killed in Melville Bay, July 31st, 1850:—

| Length along the back, from the t   | ip of  | the upper | jaw  | to the             |
|-------------------------------------|--------|-----------|------|--------------------|
| fork of the tail                    | •      | •         | •    | 13 ft.             |
| Girth immediately behind the fins   | -      | -         | -    | 7 ft.              |
| From the eye to the angle of the mo | outh   | -         | -    | 8 in.              |
| From the angle of the mouth to the  | tip of | the under | lip  | $7\frac{1}{2}$ in. |
| From the eye to the ear -           | -      | -         | •    | 5 in.              |
| From the eye to the base of the fin | -      | -         | -    | 18 in.             |
| Fin from the body to the tip -      | -      | -         | -    | 17 in.             |
| Tail from tip to tip                | -      | -         | -    | 37 in.             |
| Fork of the tail to the anus -      | -      | -         | -    | 5 ft.              |
| Mammæ posterior to anus -           | -      | -         | -    | 2 in.              |
| From the umbilicus to the fore part | of th  | ie vulva  | -    | 25 in.             |
| From the lower lip to the umbilicus | -      | -         | -    | 6 ft.              |
| From the eye to the spiracle -      | •      | -         | -    | 15 in.             |
| From the tip of the upper lip to    | the    | fore part | of t | he spi-            |
| racle                               | -      | •         | -    | 20 in.             |
| Spiracle in length                  | -      | -         | -    | 3 in.              |
| Thickness of blubber                | -      | -         | -    | 3 in.              |
| Thickness of skin                   | -      | -         | -    | $\frac{1}{2}$ in.  |
|                                     |        |           |      |                    |

1850

poor for siste

to be

requ the f

the fl

that i

and a

It wa

joyful sessio

A s

carcas portur

at all highly

fish, ar

ice, see

moving partial

VOL.

1850.

om. Were
s, which are
food? By
pusly stirred
be well for

aps also for hat the exl.\*
hearty meal

dogs. The

per jaw to the - 13 ft.

- 7 ft.

- 8 in. nder lip 7½ in.

> - 5 in. - 18 in.

- 17 in.

37 in.

- 5 ft.

- 2 in. - 25 in.

> - 6 ft. - 15 in.

part of the spi-

- 20 in.

- 3 in.

- 3 in.

 $\frac{1}{2}$  in.

poor brutes were faring very ill on board ship, for their principal food since we got them consisted of vegetable matter. However, they appeared to be in good condition, and gave promise of usefulness in the sledge when their service might be required. They ravenously devoured whole masses of the flesh and the skin, and lapped up the blood from Some of them afforded most evident proofs that it suited their tastes, for they ate the same twice or three times in succession. After it was flensed, and a great part of the flesh had been removed, they were permitted to exercise their teeth upon the bones. It was not unusual to see one or two of them, all besmeared with blood and oily filth, sticking joyfully among its ribs, determined to keep possession as long as there was anything worth having.

A snow-bird was observed occasionally among the hummocks, but it never ventured to approach the carcass of the narwhal, although it had frequent opportunities to do so with perfect safety. It is not at all probable that the ivory-gull feeds upon such highly developed animal tissues as that of the cetacea; fish, and perhaps also crustacea, picked up among the ice, seem solely to constitute its food.

The close state of the ice prevented the ships moving with anything like freedom, even when partial openings took place among it. We soon disvol. I.

covered that the large ships of Captain Austin's squadron were anything but a match for us among the ice, even with the invaluable assistance of steam. It was not without the greatest reluctance that we increased the distance between the two Expeditions. as both ships and steamers stuck fast among the ice. It was a source of pleasure to us, to see their smoke getting up, as we expected them to join us in a But our hopes were invariably disap. few hours. pointed; for the ice always closed in around them, and brought them to a stand, in spite of all that steam and gunpowder could do to set them free, The wind occasionally came from the land, and opened out the ice so much, that we could make use of our sails, which was exceedingly agreeable. At such times, our progress was very much retarded by fogs, which lay close along the horizon, and obscured vision so much, that objects could not be discerned at a distance of two hundred yards. By ascending to the crow's nest one could get out of it, and command an extensive view of a sea of fog, in which icebergs appeared to rise as if out of the water, and the ships could be distinguished only by that portion of their masts which rose above it. This condition of the atmosphere was a serious obstacle at all times. Had we been at the fixed ice, it would hardly have been any obstacle; for the free border of the ice 1850 wou

wear D gatie

mids ice o evap

of t

vaile the d

vailed eastw decid const

to su some

Penn shall,

one o ward make

rate

our c

in Austin's or us among one of steam, nee that we Expeditions.

Expeditions, nong the ice.
their smoke join us in a criably disaparound them, e of all that et them free.

he land, and buld make use greeable. At the retarded by and obscured the discerned

By ascending of it, and comfog, in which the water, and y that portion This condition cle at all times.

ıld hardly have der of the ice would have led us, to a certainty, as safely as if the weather had been clear.

Davis Strait rarely presents this difficulty to navigation early in the season. It only comes on after midsummer, when there is open water and drifting ice over all the Strait, and the consequently abundant evaporation becomes condensed towards midnight by the cold, which is the result of the increasing obliquity of the sun's rays. It was always observed, and noted in the meteorological registers, that fogs prevailed much more frequently during the night than the day.

August 3rd. — The wind for two or three days prevailed in gentle breezes, from the northward and eastward; and, under its influence, the ice opened out decidedly, and enabled us to advance, although the constant presence of thick fogs was a serious obstacle to sure and rapid progress. I venture to say that some large floes had been circumnavigated. Captains Penny and Stewart, with Messrs. Manson and Marshall, and every person in our Expedition, had but one opinion, that the sooner the land ice to the eastward was reached, the sooner would we begin to make our progress through Mclville Bay at such a rate as to complete it this season. Consequently, our course was eastward, every time the ice favoured

our movements. The usual routine of warping, heaving, sawing off points, tracking, towing, and making sail three or four times every day, was followed out very closely. A minute detail of every thing done on board for a week, would shew how exceedingly little variety there was in the duties of every day. It was not unfrequent to have every person on board busily employed for four-fifths of the time. These are long hours, especially when the work engaged in is such as to induce profuse perspiration.

At an early hour this morning, the "Lady Franklin," always leading, got into a lead which closed upon her, and caught the "Sophia" a few yards astern. The pressure continued, but it changed its character a little, for it was opening ahead of the one ship, while it was pressing closely together astern of the other. With some little difficulty, our rudders were unshipped, and preparations were made to receive the pressure, however severe it became. In a few hours, the "Lady Franklin" got clear, but the "Sophia," instead of getting clear also, was raised nearly three feet above her usual water-lines out of the water; and, to show that there must have been a little twisting of her quarter, the door of my little cabin would neither open nor shut to the fullest extent, without a violent effort. Towards night, the pressure eased off a little, and excited hopes that very

1850 soor

Fra:

reali ice h

so the earlies it did motion

which is it remain a sligh

mark hours,

A s

Frankl
facilitate
should
tempt.
happen

and cou

who gr

rping, heavand making
Collowed out
thing done
exceedingly
f every day.
son on board

ime. These

k engaged in

the "Lady lead which ophia" a few out it changed ahead of the gether astern 7, our rudders made to re-

made to reeeame. In a
clear, but the
o, was raised
r-lines out of
e must have
the door of my
to the fullest
rds night, the
opes that very

soon we would be permitted to follow the "Lady Franklin," which appeared to be waiting patiently, but anxiously, for our release. Our hopes were not realised; for, during the remainder of the night, the ice hardly moved one way or another.

August 4th.—The barrier was carefully watched, so that we might be in readiness to embrace the earliest opportunity of getting through it. Although it did not fall to my lot to have to observe its motions, I could not help participating in the interest which all seemed to take in it. How tantalising is it to find a barrier opening a few feet, then remaining quiet for two or three hours, after which a slight motion is discovered, but too slight to reveal whether it is favourable or unfavourable; a mark is applied, and, after one is absent for six hours, it may shew that only as many inches have been gained.

A small ice-saw was obtained from the "Lady Franklin," and with it some points were sawed off to facilitate our progress through the barrier, after it should open sufficiently to encourage a daring attempt. The crew were not called out to the saw, as it happened to be what the whalers call a "whip saw," and could be used with great advantage by three or four men. It was gratifying to know that the men, who greatly required it, were getting a good spell

230 GREAT HEAT OF THE SUN'S RAYS. CHAP. VII.

below, which would prepare and arm them for a renewed and desperate struggle with the ice.

The thermometer, freely exposed to the rays of the sun, and placed at right angles with them, rose to +90° at noon, and +96° at three P.M., on the 2nd: to +78° at six P. M., and +60° at nine P. M., on the 3rd; and to +94° at noon, +94° at three P. M., and+ 74° at six P. M., on this day. The temperature in the shade, at the same hours, gave a mean of 50° colder: the minimum difference being 32°, and the maximum Supposing the weather to have been perfectly clear during a whole day, the indications of a thermometer, exposed freely to and at right angles with the rays, registered every hour, would afford materials by which a curve could be projected, whose two culminating points would correspond with noon, and But it is impossible to have the zero with midnight. weather so clear as to afford such results; consequently, one will often find the exposed instrument much higher at other hours than at noon: in this respect, its indications are brought into a degree of relation with those of the one altogether in the shade. I mention these facts to shew, that, although the men had to engage in their work among ice, still it was not such cold work as the chief feature in its character might lead one to suppose, and that the quantity of perspiration which flowed from their

1850 skin

the expe

to g
powediate
although the w
as pound i
room
tering
The i
the id

tongu again fast ir

At le

lying

a litt

preser

the co

direct

m for a re-

erays of the em, rose to on the 2nd; P. M., on the P. M., and + crature in the

he maximum cen perfectly ns of a thert angles with ford materials hose two cul-

th noon, and le to have the consequently, rument much this respect, ee of relation the shade. I

ough the men ce, still it was

and that the

skin might be made a measure of the clearness of the weather, or of the sun's altitude, as well as the exposed thermometer or the actinometer.

August 5th.—At nine A. M. the barrier of ice began to give hopes we should soon be released from its powerful influence. All hands were called immediately, and our work was commenced forthwith, although as yet there was not enough room for the ship to press through. The portions of ice that had been sawn off, and other loose pieces, were drifted into the widest parts of the nip, to make as much room as possible. At ten A.M. the "Sophia" was started and moved onwards: in many parts there was hardly room for her breadth; however, by angling and entering fair, she advanced about a quarter of a mile. The nip began to close astern, and in ten minutes the ice was squeezing together where we had been lying half an hour previously. It came together a little ahead too, as well as astern, and, from the presence of a small piece with a long projecting tongue, we apprehended the "Sophia" would be again caught. The saw was applied, but it stuck fast in the fissure it had made, and was nearly lost. At length, by the untiring efforts of the crew under the command of Captain Stewart and Mr. Manson, she got clear, and was towed with three boats in the direction the "Lady Franklin" had taken; and at

seven P. M., after nearly six hours of incessant towing, we came up with her, and made fast to a large floe, which, with others of equally large dimensions, lay chained along the west side of a large space of open water, which extended right round Melville Bay at the edge of the fixed ice. But one nip, or barrier, the point of junction of any two floes, lay between us and this water; however, it was very extensive, as each floe was from two to ten miles in circumference, and perhaps even much more.

Captain Austin's ships were about eight miles to the S. W. of us. There appeared to have been no change in their relative positions since we left them, except that the "Intrepid" had separated to a greater distance from the others. Mr. Penny had been signalising, to Captain Austin, the good prospects there were, if the land ice could be attained. Two small schooner-like vessels were seen about fifteen or twenty miles to the southward, and it was supposed they were the "Felix," under the command of Sir J. Ross, and another small vessel, which we heard was fitting out for Prince Regent's Inlet, when Captain Austin's Expedition left England.

August 6th.—It was deemed advisable to change our position for a better one about ten miles further north, where a barrier, only a quarter of a mile in breadth, lay between us and "the water." The

1950.

and as sn

the breez

TI

62° distant that the nests.

one o

eveni soon they

leavin I have

fixed

a sma suppor strong

impeti heavy

water.

few ho

2111

1850.

ant towing, large floe, ensions, lay ace of open ille Bay at or barrier, ay between

in circum-

ght miles to
we been no
re left them,
to a greater
y had been
od prospects
ined. Two
ut fifteen or
ras supposed
mand of Sir
ch we heard
Inlet, when

d.
le to change
niles further
of a mile in
rater." The

weather was remarkably favourable; the sky clear and serene, with scarcely a cloud upon it, the water as smooth as possible, and covered with myriads of the little auk, but occasionally ruffled by a gentle breeze from E. or S. E.

The latitude at noon was 75° 48', and the longitude 62° 14'. Our last shift of position increased the distance between us and the other ships so much, that they could hardly be discovered from the crow's nests. While we awaited the opening of the ice, one or two boats were sent to shoot rotges. It was evening; and, as young ice formed on the water as soon as the sun's rays began to fall too obliquely, they could be seen flying north or south, wherever the tide might happen to be passing away from the fixed ice, carrying along with it the young ice, and leaving water free from any impediments to them. I have often seen a poor little rotge, struggling in a small hole in young ice, which was too weak to support the creature altogether, but sufficiently strong to hem it in on all sides, and prevent the impetus in the water which such a comparatively heavy little bird requires before it can rise from the water. Although they were deserting the ground in this manner, several hundreds were obtained in a few hours.

August 7th. - Every return of this day ought to

111

in

its

an

it

80

th

awaken grateful feelings in our minds, in connection with Melville Bay. A gentle breeze sprung up from E. N. E. at an early hour, which shifted the position of the large floes so much, that before eleven o'clock the barriers opened out, and our ships were once more in open water along the land ice. There was a good deal of bay ice close to the drifting floes, but it became weak, and consequently less troublesome, as we approached the fixed ice. It was a source of deep regret to us, that the other ships were not here also; had they been so, how well the steamers would have done, in such calm and easy weather, in this extensive and apparently boundless sheet of water! Great numbers of the harp-seal (Phoca Grænlandica) could be seen on the floes. They were remarkably wary, never permitting a boat to approach within rifle-shot. But there was no difficulty in distinguishing them, from every other species of large seal, by the variegated colour of their backs.

By towing with the boats, and by sailing when there was wind, we reached the land ice, and commenced tracking to the northward with only half the crew of each ship. The edge of the ice was generally very smooth, about four and a half or five feet thick, and it led away in the direction of Cape York. It was observed that the ships steered very badly, when their progress was slow. The water around

235

in connection rung up from the position eleven o'clock ere once more re was a good flocs, but it oublesome, as source of deep not here also; rs would have in this extenwater! Great landica) could arkably wary, thin rifle-shot. cuishing them, , by the variesailing when ice, and comh only half the ice was genealf or five feet of Cape York. ed very badly, water around them seemed to be in a state of agitation, appearing as if an atmosphere of it would move along with them, in the form of miniature whirlpools and eddies. This seems to depend upon the density of the water, which must vary according to its temperature, and its degree of salinity. The process of congelation during winter furnishes the surface of the water with a layer of ice, comparatively free from saline matter; which, on being thawed, will yield a layer of fresh-water, varying in depth according to the thickness of the ice, and will probably remain on the surface until agitation mixes it with the water underneath. And when the surface of the water is in some parts freely exposed, and in others protected by ice, it must be heated unequally by the action of the sun, which also causes such a difference in the density, as requires commotion to restore it to its equilibrium. The tides in the sea must prevent. and obviate these differences of density, by keeping it constantly in motion; and I have no doubt they do so to a certain extent, but not sufficiently to conceal them entirely from observation. Let a person stand upon the edge of the fixed ice, after it has begun to show that the action of the sun has already raised the temperature of the water, and he will observe a constant stream issuing from beneath the ice, which at first he will confound with the receding tide; but

if there be a fragment of loose ice, drawing even a few feet of water, within half-a-dozen yards of him, he will be astonished that the distance between it and the fixed ice is never increasing under the influence of what appears to be a very rapid tide; and he will have a convincing and unequivocal proof, that the commotion in the water is for no other purpose than to restore the mean density, which had been disturbed.

August 10th. — We experienced great annoyance and hindrance from the bay ice, which formed every night, and acquired great strength by overlapping, as it always did during the advancing tide, when the water on which it had formed became diminished in extent. The water was, to say the least of it, covered with little auks, which were so tame, that a boat could go dashing in among them, and kill scores with boat-hooks and oars. In shooting them, there is a good deal of tact displayed by the sportsman, in keeping at the greatest distance at which they can be killed, for then the charge of shot is well scattered among them; it is also proper to stoop as low as possible, so as to send the charge raking among them. I have no doubt, in this way, one shot might kill fifty or sixty.

At times, we had favourable winds from the eastward, which enabled us to advance in spite of the your ing' and

that

1850

Fran

ease,

This ence being

Fran

of ice midal appro Many source served

the flathe was a trian I with

(not c

of ab

a floe, up its

sight,

CHAP. VII.

ing even a

rds of him,

between it

under the

rapid tide;

unequivocal

for no other

, which had

annoyance

rmed every

overlapping,

le, when the

iminished in

f it, covered

that a boat

I scores with

h, there is a

ortsman, in

they can be

ell scattered

o as low as

mong them.

ght kill fifty

om the east-

spite of the

young ice. We found that our ships suited for "boring" among it particularly well; the great obliquity and sharpness of their bows seemed to be perfect in that respect. Although the inertia of the "Lady Franklin" was nearly twice as great as that of the "Sophia," the latter appeared to "bore" with greater ease, and to advance more rapidly, than the former. This must have been owing to some peculiar difference in the form of the bows; that of the "Sophia" being a little oval as well as sharp, while the "Lady Franklin's" was almost wedge-shaped.

Yesterday, in latitude 76° 5′, we passed whole cities of icebergs, clustered together in the form of formidable fortifications, which the ships dared not approach, with the view of passing between them. Many of them appeared to be afloat, which was the source of the dangers we apprehended. One was observed of great dimensions, with one of its sides rising (not quite vertically) out of the water, to a height of about one hundred and fifty feet, from which the flat top sloped gradually, until it dipped beneath the water; the other two sides presented the form of a triangle. But the most singular phenomenon that I witnessed in Davis Strait, was the distance to which a floe, about four or five feet thick, had been pressed up its sloping top. It would have been a grand sight, to have beheld the ice descending perpendicularly in the form of a cascade into the water, from a height of thirty to forty feet on one of the sides.

At six o'clock in the morning, we came to a barrier between the loose floes and the land ice, about seven miles south of Bushnan Island, in latitude 76° 10' and longitude 65°, where we had to remain some time. A party, of which I happened to be one, went ashore to the island. The ice over which we had to pass was full of holes, which communicated with the water underneath. seemed to have been much more decayed than the ice in the middle of the Strait, or the ice we had been tracking upon for nearly a week before. The ice in the middle of the Strait generally moves with the tide, which saves it very much from the dissolving action of the water. The ice in the bottom of Melville Bay, where we had been tracking during the last five or six days, from the disposition of the surrounding land, receives the tide underneath it in an entire wave, which fills up the bay without establishing rapid currents in any part; and thereby it is saved, in a great measure, from the action of the water, which is so remarkable in dissolving it where the tide is rapid. The tide appears to sweep to the eastward into Melville Bay, along the land of which Cape York is the western point, and around Bush1850.

nan acco

How the s tion radia

the w

It ca threarugge

in it, hook, over t

the is believ

which whale hundr

island. sents

appear from 1

almost be det

very

above

1850.

the water, one of the

came to a
e land ice,
Island, in
we had to
I happened

holes, which neath. It

ed than the ice we had before. The

moves with com the disn the bottom

cking during osition of the lerneath it in

without estal thereby it is

action of the ving it where

sweep to the land of which

around Bush-

nan Island. The decayed ice in this part may be accounted for by the probable rapidity of the tides. However, it is also very probable, that the action of

the sun's rays, rendered intense by powerful reflection from crowds of icebergs, and coupled with radiation of heat from the land, is the chief cause of

the wasted state of the ice. The ice had shifted its original position, and a wide crack was the result.

It came exactly between us and the island, and threatened to disappoint our hopes of ascending its rugged sides. A piece of loose ice was discovered

in it, on which we ferried across with our boathook, and, in another half-hour, we were clambering

over the rocks. We ascended to the highest part of the island, where there is a large cairn, which I

believe was first built by Sir J. Ross, in 1818, since which time it has been frequently visited by the whalers. Its height above the sea is about eight

hundred feet, on the south-western part of the island. From nearly W. to S. S. E. the island presents a bold and almost perpendicular front, which

appears to be surrounded by deep water. And, from nearly the same point, it slopes gradually, but

very irregularly, to the eastward. The rocks are almost entirely metamorphic, although granite can

be detected, at the south-eastern extremity, a little above the level of the sea. Here disintegration goes

on very rapidly from the melting snow, running water, intense frost alternating with heat, and the action of the ice at the water's edge. Vegetation was very far advanced. In some parts, especially the southern slopes, it was rather luxuriant. The Andromeda tetragona was beginning to fade; a specimen or two in bloom was obtained in a shaded spot. There was a whole array of Arctic plants. The well-known yellow Arctic poppy (Papaver nudicaule), one or two varieties of creeping willows, several grasses ten or twelve inches in length, the Alopecurus Alpinus, and hosts of Cryptogamic forms could be recognised.

We commanded a splendid view in all directions. On the one hand, there was abundance of open water, stretching away to the west and north-westward, Cape York, and Baffin's Bay, with its impenetrable covering of ice drifting imperceptibly to the southward. On the other, were Prince Regent's Bay, Cape Melville, Melville Bay, and an extensive glacier range, lost on the most remote part of the horizon, over one-half the compass, stretching to the southward for upwards of nine hundred miles, pouring forth magnificent ice-bergs, through the deep valleys between the islands, which in many parts could be seen, at elevations of perhaps a thousand feet, cropping out in this adamantine but withal moving sea. At Cape Farewell,

1850 Mr.

the

reach solve deep

beyo side prom

to C gradu

it alm ing gl not, 1

fertile waste to ma

tinents
the oc
applica

"De connais

et la c less so Forbes

> \* Tra † Aga

‡ Tra

v, running at, and the Vegetation pecially the

CHAP. VII.

The Ana specimen
haded spot.
The welllicaule), one
veral grasses
Alopecurus
has could be

Il directions.
copen water,
stward, Cape
able covering
hward. On
ape Melville,
ange, lost on
ver one-half
for upwards
gnificent icea the islands,
elevations of
this adaman-

be Farewell,

Mr. Petersen says, the glacier is very far inland, and the icebergs to which it gives birth rarely or never reach the clear and open sea, for they become dissolved or broken up in the deep flords, which so deeply indent that part of West Greenland. At and beyond Cape York, the glacier ventures to the outside of an imaginary coast-line, drawn from one prominent point to another. From Cape Farewell to Cape York, we find the land free from ice gradually diminishing in breadth, until, at the latter, it almost entirely disappears beneath the overwhelming glacier. Although the glaciers in Greenland do not, like those in the Alps, intrude themselves into fertile valleys, and overthrow trees and houses, lay waste the meadow and garden\*, nor afford an origin† to magnificent rivers, which have to traverse continents and flourishing empires, before they reach the ocean, the words of Agassiz are not the less applicable to them than to the others, when he says, "De tous les phénomènes de la nature, je n'en connais aucun qui soit plus digne de fixer l'attention et la curiosité du naturaliste que les glaciers; " nor less so are those of the poet quoted by Professor Forbes t: -

VOL. I.

<sup>\*</sup> Travels in the Alps, by Professor Forbes, pp. 33, 34,

<sup>†</sup> Agassiz, Etudes sur les Glaciers, Preface.

<sup>†</sup> Travels, &c., p. 17.

"Where so wide,
In old or later time, its marble floor,
Did ever temple boast as this, which here
Spreads its bright level many a league around."

Dyer's Fleece.

and although there are circumstances connected with their descent which cannot be present in the Alps. there is no doubt but that equally extensive travels and researches in them would prove the analogy of the laws by which both systems are governed. After the season has advanced far beyond midsummer, the march of the glaciers increases in its progress, and thousands of huge icebergs are set free in the months of August, September, October, and November, owing, perhaps, to there being open water generally at that time along the coast which they have to traverse. The Esquimaux around Disco Bay visit, during winter, the foot of an advancing glacier of very great height, in the neighbourhood of Cloushavn, where they find abundance of very fine halibut, which they draw from a depth of three hundred They often observe, during these visits, fathoms. that the advance of the glacier during the last months of spring is considerably slower than during the last month of autumn and the first months of winter. It seems very probable, that when the icebergs are set free their detachment does not happen by a process of gravitation, which precipitates them into the

1850 wat

resu of s

Bay, ford

the imme

which

more made

of son crevas

proved great

overco On and ex

Mr. G

expect which them.

When

few da

re around." yer's Fleece.

nected with in the Alps, nsive travels e analogy of e governed. ond midsumreases in its s are set free October, and ng open water t which they ind Disco Bay ancing glacier nood of Clousy fine halibut, three hundred

he last months
luring the last
of winter. It
ebergs are set
n by a process
them into the

g these visits,

water, but by a process of flotation, which is the result of stream tides. From the continued prevalence of south winds, after a large body of water has opened out along the coast, and in the top of Baffin's Bay, there will be an influx of water into all the fiordes to the foot of the glaciers, which will facilitate the removal of the icebergs in the autumn. immense glacier range in Greenland has not received that share of attention from geographers and travellers which such an important subject deserves. Neither the Esquimaux nor the Danish settlers ever do much more than visit the foot of them. Attempts have been made by both to explore those situated at the tops of some of the most accessible fiordes, but the gaping crevasses, which came so frequently in their way, proved an obstacle which their spare means, at so great a distance from the settlement, could never overcome.

On looking to the southward into Melville Bay, and examining it most minutely with a telescope, Mr. Goodsir could see nothing of the ships we had lost sight of on the 6th in the drifting pack. We expected, however, that the winds and easy weather which had favoured us so much, would also favour them, and enable them to follow at "full speed." When the ice first began to open out on the first few days of August, enabling us to advance faster

than they did, it was frequently discussed whether we ought not to continue in company with them until they too should get clear. Their course was plain; they had but to work in towards the land ice, and as Mr. Penny knew that Captain Austin had experience enough during the previous month in Melville Bay to impress him with the extreme importance of regaining the fixed ice, and remaining by it until he should get into the north water, he felt that he could not be of any assistance to them, and that the search for the missing ships might be suffering from his neglecting to embrace every opportunity to advance.

The prospects of getting to the west side of Baffin's Bay very soon were as good as they could be if the wind would but favour us. Only one or two, or, at the most, three, barriers lay between us and the water in the top of the Strait, and the first change of tide might lay them all open.

We descended from the top of the island and made the best of our way to the ships. The crack in the ice presented the same obstacle as before, but our boat of ice had not run away; by its assistance we ferried over as before, and soon reached the ships. We found that Mr. Penny, Mr. Stewart, and Mr. Petersen had also landed upon the island.

The first nip or barrier occurred where two huge icebergs lay between the fixed and the loose ice

The from enough

1850

were part coul

of e

kind was In t than

throu a los than

the to

misty nary sky,

a blu curso was

deepe

hence

slight

sed whether

with them course was the land ice,
Austin had as month in extreme immaining by it, he felt that tem, and that the suffering opportunity

ide of Baffin's could be if the or two, or, at n us and the first change of

land and made e crack in the efore, but our assistance we hed the ships wart, and Mr.

here two huge the loose ice. They were close together, a few feet under water, from which point they ascended on both sides like an enormously deep arch, inverted, with its sides parallel and sometimes overhanging. The slightest motion of either might leave the ship high and dry. were chances, too, that we might get aground on a part of it if the tide was receding. The depth of water could not be ascertained correctly, for it presented a kind of nodular or angular surface under water. There was some loose ice in it which was soon cleared away. In this instance the "Sophia," drawing less water than the "Lady Franklin," went foremost, and got through safely in a quarter of an hour; but it was a long period in such a frightful place. In less than half an hour both ships were moving along by the track-rope, as the weather was quite calm.

August 11th.—Last night, and early this morning, the sky became deeply overcast with a dense and misty haze, which, in some parts, resembled the ordinary nimbus cloud. On the southern horizon and sky, which the whaler always watches with the deepest interest, and often great suspicion, there was a blue appearance which threatened to be the precursor of a gale from that quarter. The barometer was scarcely one-twentieth of an inch below 30°; hence our fears of an approaching gale were but slight, in spite of the threatening appearances of

the atmosphere. The temperature of the air was rarely above +34°, and that of the water never above 32°, it being generally about 31°.

A gentle breeze from about south, which sprung up about six in the morning, soon brought us to the second barrier, which was very soon cleared; and, after advancing a few miles further, the third and last barrier brought us to a complete stand, for it was nearly a mile in length, and guarded at its further extremity by an enormous iceberg which jutted out of the fixed ice. Towards noon the weather was very thick, and there was some flaky snow falling densely around us; the pack, impelled by the south wind, began to squeeze a little, but we endeavoured to keep the ships clear. At night it was nearly calm, but still very thick. The fog seemed to extend to a much greater height than usual, for it was much darker than any we had experienced for a long time. The little auk was very abundant in an opening that formed by the tide between the fixed and the loose ice. The chirping little things would not be frightened, although a boat was continually pulling among them on its way to and from the opening barrier which was by this time beginning to be confined to the iceberg Being Sunday, no shooting was allowed, otherwise the rotges would not have enjoyed such uninterrupted pastime in all directions around us.

I'A
Opinions

Wind.
Glacie
Snow.
— An
Wretc.
Exped
Centip
Food.

in the .

August
barrier
was no
The ic
much d
the cast
got rou
merging
gracefu
other si

a suffic

CHAP. VII.

e air was ter never

ch sprung us to the red; and,

third and for it was ts further jutted out

eather was ow falling the south

ideavoured carly calm, extend to a

was much long time. ening that

ie loose ice. frightened,

mong them which was the iceberg

is allowed, joyed such

und us.

## CHAP. VIII.

PASSAGE FROM CAPE YORK TO THE WEST SIDE.

Opinions respecting Melville Bay.—Arctic Highlanders. — Favourable Wind. — An Attempt to push Westward. — Off Cape York. — Glaciers at Cape York. — Genial Appearance of the Land. — Red Snow. — An Esquimaux Report with respect to the Missing Ships. — An Investigation. — H. M. S. North Star. — York Ommanney. — Wretched State of the Natives at Cape York. — Parting of the Expeditions. — The Beverly Cliffs. — Calm and Foggy Weather. — Centipeding. — Narwhals and Sharks. — Little Auks and their Food.—Crossing the Top of Baffin's Bay.—Middle Ice.—Currents in the Polar Seas.

August 12th.—At two o'clock in the morning, the barrier removed, all hands were called, and as there was no wind, the ships had to be taken in tow. The ice, leading in the direction of Cape Ycrk, was much decayed; and moreover, it tended too much to the castward to serve the purpose of tracking. As we got round the west side of the iceberg, the ships, just merging into the "north-water," bowed and nodded gracefully to the swell, which, in the absence of every other sign, even in the thickest fog, would have been a sufficient proof that a large extent of open water



was close at hand. Let a person but look at the chart or map, and he will see that the circuit we have made of Melville Bay is at least half as long again as a straight line, drawn from the usual position of the edge of the fixed ice, opposite the southern limit of it and Cape York. But in addition to being so much longer, which is to be attributed to no other cause than the broken-up condition of the ice, it is in an infinitely greater proportion more difficult, and so protracted, that, instead of coming through it in a few days, as we might have done early in the season, we were five weeks in it. Surely it must be plain, that to make a quick passage through Melville Bay and before the end of August, it must be attempted before the ice has begun to yield along the land to the increasing power of the sun's rays and the action of the water. It was nearly calm all day, and the sky was clear. The temperature of the air was generally about +34°, and that of the water 33°, having increased a degree or two since we entered this water, which was comparatively free from ice. One boat was towing ahead, until a light breeze enabled us to advance without its assistance.

The "Lady Franklin" was about a mile in the advance of the "Sophia," when a boat was observed lowering into the water, and pulling off in the direction of Cape York, or of a sheet of ice in a small

1850

bay,

pare the

Hig to t

Hig cept some

inter a gr

Pete with ecsta

versa ships

Mr. S

Cape of use

bandl then

canis

tainly ever who at the chart it we have long again position of othern limit to being so

o no other

ifficult, and irough it in

early in the ely it must brough Mel-

, it must be ald along the rays and the

all day, and the air was water 33°,

we entered ce from ice.

light breeze

mile in the was observed in the direc-

e in a small

bay, to the eastward of it. It soon returned, bringing off three Esquimaux, poor wretched creatures, whose parents, I suppose, Sir John Ross had designated the Arctic Highlanders, probably, because with a true Highland spirit, he thought them as much superior to their relations in a more southern latitude, as the Highlanders are to the Lowlanders everywhere except in Scotland. They made a fearful attack upon some narwhal's skin, which we had boiled with the intention of having it pickled. It appears to be a great luxury as well as a rarity to them. Mr. Petersen conversed with them in their native tongue with the greatest ease; but the excitement and cestasy they were in prevented a satisfactory con-

they had often seen English ships and white men. Mr. Stewart recognised one, whom he had seen and spoken to on board the "Joseph Green" whaler, off

versation. All his interrogations about the missing

ships appeared to them to be quite meaningless, as

of useful articles, such as needles, knives, empty meat canisters, pieces of useless wood, such as old broom

Cape York, during the previous season. Presents

handles, and iron hoops, were made to them, and then they were sent ashore in the boat. They certainly were the most wretched creatures that I had

ever seen, worse, infinitely so, than the Hottentot, who inhabits the sterile coast of Africa, from the

Orange River northward, where hardly anything but arid sand is to be seen; and who subsists almost entirely upon the shell fish which he finds among the rocks. Mr. Petersen expressed great sympathy for them; and when he told a female, whom he saw on the first visit the boat made to the ice, that his wife was partly of her kindred, her delight seemed to know no bounds. She often pointed to her child, which was on her back, in the hood of her greasy and dirty coat, and told him that it was a girl.

The evening was nearly calm, and the sky was remarkably clear; objects could be distinguished very distinctly at great distances. The ships generally had steering way, and with the assistance of sometimes one, and sometimes all the boats towing a-head, we creeped away to the N. W., with grateful emotions that we had got clear of Melville Bay.

August 13th.— One boat was towing all night and morning; the wind was northerly, and it was hourly increasing, although, at first, there was but a very gentle breeze. The boat was hoisted up, and "tack" after "tack" from the pack to the land, soon brought us to the west and north of Cape York.

At six o'clock in the morning Captain Austin's squadron was observed coming up the Strait, and the two small schooner-like ships appeared to be in tow astern of the large ships. The pack was close

in w
Digg
work
Strai

1850.

Penn to the attem

and c

latitu

The fi

the wl

ordina

Afte the ice clusion tance i proceed drifting

necessa Aug

hemmd

close in Dudley over th 1950.

nything but sists almost inds among at sympathy whom he saw ice, that his ight seemed

the sky was guished very ips generally nce of some-

to her child.

er greasy and

owing a-head, grateful emo-

Bay.

all night and
it was hourly
as but a very
p, and "tack"
soon brought

ptain Austin's ne Strait, and peared to be in ack was close in with the land at Conical Island, off Cape Dudley Diggs, and the wind, although highly favourable for working among the ice, was too much down the Strait to clear it off from the land. A large space of water extended to the westward, on a parallel of latitude a few miles north of Cape York. Penny, thinking it might suit his purpose in pushing to the westward, stood off in that direction; but the attempt was unsuccessful. The ice became closer and closer, until it was found to be one solid pack. The fragments of which it consisted had small interspaces of water, which were covered over with a formation of young ice, of sufficient strength to cement the whole together, and prevent separation under the ordinary influence of the tide.

After we had proceeded as far to the westward as the ice would permit, we at once came to the conclusion, that no good could be done at so great a distance from the land. But when we turned round to proceed to the eastward, it was discovered that the drifting streams had come down before the wind, and hemmed us in, so that capstan and winch were both necessary before we got clear of it.

August 14th.—Early in the morning we were close in with the land between Cape York and Cape Dudley Diggs. There was ice in straggling patches over the surface of the water at a distance of five or six

miles from the land; but close to the land there was very little ice, except further north, where it seemed to approach, if not close in with it altogether. There were a great many icebergs, but none of them were very large, and they had flat tops, as if the glaciers which produced them had been but small. Many of them, of very limited dimensions, presented all the features of icebergs that had altered very little since they had come from the glaciers. There was no ice attached to the land; the little rippling waves seemed to play cheerfully upon the beach, and little auks could be seen swimming in graceful little bands in all directions. Several glaciers enter the sea between Cape York and Cape Dudley Diggs, but they are The valleys which they fill vary in very small. breadth from about a quarter to half a mile. The free edge of the glacier did not appear to be above thirty to forty feet above the surface of the watera height which corresponds with that of many of the icebergs already noticed in the neighbourhood of this coast. They did not appear to ascend very far inland; indeed, my impression was that each valley had its own distinct glacier. I received these impressions from the altered character of the land. Instead of a wretchedly bleak and desolate-like coast, with only an occasional escarpment of the black land, which

appea

1850.

Bay, the o

a con

The but to owing land, of the latthe didirty the gill has efully the promise from the fa

depth

nativ

pears

that i

can c

the w

d there was re it seemed ther. There f them were the glaciers nall. Many ented all the y little since

e was no ice
vaves seemed
d little auks
ttle bands in
e sea between
but they are
fill vary in
a mile. The

the water—
many of the
arhood of this
ry far inland;
valley had its
e impressions

Instead of a st, with only land, which

appears as a sort of exception to the universal whiteness of the whole surface, as it really is in Melville Bay, here these small glaciers seemed to be almost the only exception to the highly genial although black appearance, which the whole coast presented to a considerable distance inland.

The surface of the glaciers was of a dirty colour, but there were no moraines. It appeared to be owing to fine dust and sand blown from the adjacent land, or carried by small rills of water from the sides of the valley. Where there were patches of snow on the land, a close examination would discover more than the dirty colour, which was also present, -a tinge of dirty red, which, in suitable localities, applied also to This is owing to a minute plant which has excited great interest, and has been most carefully described by many distinguished botanists, under the popular name of red snow (Protococcus nivalis). From what Mr. Petersen told me, after he had visited the famous localities where it is said to extend to a depth of twelve feet, and also from the replies of the natives to questions upon the same subject, there appears to be no reason for any other opinion than this, that it is a foreign body among snow or ice, which it can only find access to by being carried, either by the water of the pools in which it grows after they

be

bı

fir

de

foi

be

ab

of

of

all

Tl

an

of

bу

begin to overflow by influx of water from snow melting at higher elevations, or by the wind after the water has left it dry upon the rock. There does not appear to be any objection to the idea that this plant may grow upon stones and sand on the surface of a glacier, provided that there be water covering them;nor to the supposition that a part of an increasing glacier may become impregnated with it, by being carried from some neighbouring locality by the wind Although the red snow appears as red as blood when viewed with a high magnifying power, among the snow, along with probably abundance of other adventitious substances, it fails to exhibit its real colour. and rarely does more than impart a dirty appearance. It would prove highly interesting to examine whether the circumstances under which it is developed in the Alps and in the Arctic Regions are the same.\*

The weather was very mild during the whole day, as the ships lay motionless on the mirror-like surface of the water, and boats pulled about in all directions. The sky was very clear, and there was hardly a breath of wind. The temperature of the water was generally  $34^{\circ}$ , and that of the air from  $+37^{\circ}$  to  $+30^{\circ}$ . We could distinguish objects at the remotest distances all round. Everything was

<sup>\*</sup> Agassiz, Etudes, chap. v. Travels in the Alps, by Professor Forbes, chap. ii.

wind after the There does not that this plant he surface of a vering them;—
'an increasing

n it, by being y by the wind, as blood when er, among the ee of other adits real colour, rty appearance.

rty appearance.

kamine whether
eveloped in the
he same.\*

the whole day,

ror-like surface
n all directions.
was hardly a
of the water
air from +37°
objects at the
verything was

the Alps, by Pro-

present which nature could get up, in such a high latitude, to make the day pleasant to us.

An investigation was going on with respect to a report, that took its origin in some conversation which happened between an Esquimaux on board the "Felix," whom Sir J. Ross had taken from Holsteinberg, and some of the natives we had on board but two days previously. The report conveyed this meaning; "that two ships had been destroyed by fire in Wolstenholme Sound, and their crews massacred by the Esquimaux." It seemed to have taken a deep hold of not a few of the officers in three of the four expeditions which had come together, it must be acknowledged, by mere chance. It was a favourable omen, that chance had collected the whole force of the searching squadron, to deliberate over an Esquimaux report which threatened to seal the fate of Sir J. Franklin and his companions, and send us all back to England without advancing any further. The Esquimaux (if I mistake not, five altogether) were examined on the land and on board ship, alone, and together, at the huts and elsewhere, but nothing could be elicited that might lead to a corroboration of the above report; and the inventor of it was stigmatised with the odious appellation of "liar" by the natives of Cape York. Sir J. Ross, Captains Austin and Ommanney, Commanders Forsyth and

Phillips, Lieut. Cator, Mr. Penny, and Mr. Peter. sen, were all engaged in the investigation. It was discovered, that a ship had wintered in Wolston. holme Sound, and that some of the crew had died: and it was also discovered, that there had been a great mortality among the natives from famine. It was conjectured at once that the ship alluded to was the "North Star," for no whalers had been detained among the ice in the previous autumn. Under. standing the language of the Esquimaux, and being conversant with their manners and customs from fifteen years' constant experience, Mr. Petersen was qualified, above all others, for the valuable service which he so ably rendered to the whole searching Having accompanied Captain Ommansquadron. ney and Mr. Penny in the "Intrepid" steamer, he described the landing of a boat party at Cape There were but five poor wretches, with York. no other weapons than stones, whom they had to meet, yet they were under cover of a file of marines! How the destruction of two ships by fire, and the massacre of their crews, - one hundred and thirty-eight well-armed men, - could have been attributed to a handful of wretched creatures, who possess literally nothing but their half-naked bodies, is so preposterous and so repulsive to common sense, that one cannot help smiling, in spite of the painful

feel atro

1850

the com relucit w

thing he has the stary

were

Erasi desig Th

says, tion some

upon along frequ

succe upon

out o

they this

VO

CHAP. VIII. 1850.

Mr. Peteron. It was in Wolstenw had died: had been a famine. It luded to was

een detained nn. Underix, and being ustoms from Petersen was uable service

ole searching tain Ommanoid" steamer, arty at Cape retches, with m they had of a file of two ships by one hundred uld have been

reatures, who naked bodies, ommon sense,

of the painful

feeling which is aroused by allusion to such an atrocious deed.

Captain Ommanney took an Esquimaux on board the "Assistance," whom he found willing to accompany the Expedition. Considering the general reluctance of the Esquimaux to abandon their homes, it was difficult to conceive what his inducements were to leave his youthful associations, and everything that could be dear to an Esquimaux, except he had been influenced by the fear of partaking of the horrible fate of many of his tribe, -death by starvation. His name under the red pendant was Erasmus York, by which, I believe, Captain Austin designated him when he first saw him.

The natives at Cape York, and along the coast to the northward, are very wretched. Mr. Petersen says, that they have no better means of transportation over the water, when the ice fails them, than some peculiar arrangement of inflated seal-skins, upon which one or two of them can sit and paddle along. They are often reduced to great straits, and frequently have to attack deer with stones thrown In this way they sometimes out of their hands. succeed in wounding one; after which they rush upon it and overpower it by their numbers. But they are most successful in destroying life in this rude way among the rotges, which are very VOL. I.

abundant in their neighbourhood during two or three months of summer. They sometimes have recourse to the "sling," which they find useful in attacking In the use of this instrument. animals on the land. the Esquimaux of the present day may be associated with the inhabitants of a warmer climate three thousand years ago. Mr. Petersen advised them to migrate to the southward, where they would be much more comfortable; but they expressed great doubts that they would not be able to accomplish so great a distance as two hundred miles along the coast of Melville Bay, which he described to them as being wretchedly barren, and affording hardly any resources whatever to persons making a journey over it. I fear the Esquimaux will have to relinquish the possession he holds of the Arctic Highlands, and betake himself to a more genial climate in the south. Perhaps he may be reluctant to do so, from the attach. ment which he naturally has for the north, whence he is taught to believe his ancestors, the true Innuit, have all sprung.\*

After being engaged in the investigation since

1850

Peto in the

maux

was :

falsit

from been

Th

smoot

on the steame smoke

head f the ali Beverl

blot or had be of '18.

The and pic the " H ing che

we wer

<sup>\*</sup> The word Innuit appears to be used among the Esquimaux to express the purest variety of the human race; those who do not belong to it being considered mere deteriorations; and in this respect it seems to convey the same idea as Beni Ismail does among the Arabs.

o or three e recourse attacking nstrument, associated nate three ed them to ild be much reat doubts ish so great the coast of em as being ny resources over it. I aish the pos-, and betake south. Pern the aitachorth, whence true Innuit,

gation since

the Esquimaux; those who do rations; and in as Beni Ismail

an early hour in the morning, Mr. Penny and Mr. Petersen returned on board the "Lady Franklin" in the evening, doubtless well pleased with themselves for being the chief agents in proving the falsity of the report of Sir John Ross's Esquimaux. Captain Austin's arrangement was a little altered; that alteration being, that the "Assistance" was first to proceed to Wolstenholme Sound, and from thence she was to resume the course that had been fully settled before we left Melville Bay.

The evening was quite calm, and the sea was as smooth as oil. On the one hand was the loose pack, on the other the land, as we lay motionless when the steamers began to get ready. The clouds of black smoke which issued from their funnels hovered overhead for a short time, and then began to settle on the already dirty enough (not crimson) snow of the Beverly cliffs, as if there seemed to be a desire to blot out the last traces of their beautiful colour, that had been fading ever since the memorable voyage of '18.

The two large ships fell in astern of the steamers and picked up their tow-lines, and after them again the "Felix" and the "Albert;" and in the deafening cheers which passed between us and them, for we were not taken in tow, could be distinguished, as they were re-echoed from the neighbouring rocks and

icebergs, our hearty wishes of "God speed" in your noble work of philanthropy. In a few hours we lost sight of them in spite of the smoky train with which they variegated the clear and almost perfectly cloudless sky, in the direction they had taken. All hands were called and the boats were sent ahead to tow, until the ships should gain a safe offing, for we were too near the land, or until a wind should arise with which we could make some progress.

August 17th. - Three days of calm and foggy weather, in which we made hardly any progress, passed by very lazily indeed. All hands were frequently towing, but to endure this for days together was too much for human flesh and sinew: hence the watches had to be set, and, instead of sending a boat ahead to tow, two boats, one on each side, were lowered in the tackles from the davits, until their keels were within a few inches of the water, where they were secured, so as not to swing about, and in each of them four oars were plied to such advantage that we could advance about a mile in the hour. This is called "centipeding" by the whalers, from the resemblance the appearance of the ship, with ten oars on each side, has to a centipede. But as we could not count quite so many oars as the whalers used, our ships more resembled spiders than centipedes; and I hope they were

four pers

your

land, was the

and I and I amon

Narw

along

quent of the anima portio

fibre. been hacke

used i

the a causes rifles.

sharks Rotge 1850.

ed" in your ours we lost with which cetly cloud-

All hands nead to tow, for we were d arise with

and foggy
ny progress,
hands were
is for days
and sinew;
d, instead of
oats, one on
les from the
a few inches

I, so as not to ur oars were buld advance centipeding" he appearance side, has to a quite so many

ore resembled pe they were found following their example for diligence and perseverance.

We were frequently annoyed and hindered by young ice, which always met us when the pack of loose ice was approached. The temperature of the water was +30° or +31° at the ice; but nearer the land, where it seemed to be much more shallow, it was considerably higher. We had another proof of the fact, that where the ice is permitted to move along with the water, there it maintains its thickness, and prevents the access of the sun's rays to the water; and hence the presence of the young ice around and among the fragments of the loose and drifting pack. Narwhals were very numerous, and their blasts frequently arrested our attention during the monotony of the calm. A piece of the flesh of one of those animals was picked up out of the water. There were portions of the skin, oily tissue, and flesh or muscular fibre. At first it was very doubtful what could have been the cause of this, for it seemed to have been hacked a little, as if a coarse instrument had been used in cutting it. But Mr. Petersen concluded that the animal must have died, either from natural causes, or from being wounded by ball from our rifles, and had subsequently become the prey of sharks, which are very numerous in those seas. Rotges were also very abundant, and something

was observed, peculiar to them, at this time, which, so far as I know, has been hitherto unknown. The head and upper part of the gullet, or floor of the mouth, appeared to be very much enlarged: indeed, quite out of proportion for so small a bird. As the breeding season advances, the skin and thin muscular layer beneath and on both sides of the tongue are distended into something in the form of a pouch, which will be found crammed full of their ordinary food (Gammarus Arcticus, and other allied crustacea, in which the sea abounds), which they bear off to their young. I have chased them with a boat, frightened and shot them, without succeeding in making them disgorge the precious contents of these wonderfully capacious pouches. Has this any resemblance to the enlargement in a similar part of the mouth of the pelican?

Pteropod molluses, the Clio Borealis, and Clio helicina could be seen swimming gracefully in the water. The motions of their little appendages were plainly distinguishable out of the boat alongside. They were very easily caught, compared with the beautiful and active little "Cetochilus," which darted with the swiftness of an arrow out of reach of its pursuers.

When there was fog, it sometimes cleared up at noon or in the evening; and then the distortion of distant objects by refraction was very great. The

div We

185

alw I

gav the thic

it n near war

but acro abou

fog out;

and,

gloo spot quis

V

1850.

263

ime, which, unknown, et, or floor th enlarged;

ch enlarged; mall a bird. in and thin sides of the the form of full of their other allied which they them with a t succeeding

contents of

Has this any

and Clio heliin the water.
were plainly
agside. They
the beautiful
darted with
of its pursuers.
cleared up at

e distortion of y great. The division of Captain Austin's squadron which entered Wolstenholme Sound, was seen coming out of it, and proceeding to the westward by the assistance of steam alone. The small ship appeared to be always in tow.

In the evening a light breeze sprung up, which gave the ships steering way. It was from a little to the eastward of north, and was accompanied by a thick fog towards midnight. Our course lay through ice, which would have been very easily managed, had it not been for the young ice, which had increased to nearly a thickness of one inch. The capstans and warps wrought by "all hands" were necessary; but we got through, and stood to the westward, across the top of Baffin's Bay, with the wind from about E.S.E.

August 18th.—At four o'clock in the morning the fog cleared away, and the beautiful clear sky opened out; the wind also veered a little to the southward, and increased considerably: our studding-sails were set, and, as our neat little ships scudded before the increasing breeze, there was nothing to cast the slightest gloom upon our bright prospects of being soon in the spot where our services would be called into requisition.

Wolstenholme Island, and the black land from Cape York northwards, was sinking rapidly astern,

while the Cary Islands were opening out on the starboard beam, and the loom of the land on the west side of the Strait was beginning to be distinguished ahead.

The "Sophia" was found to overhaul the "Lady Franklin," and even pass by her. This was believed to be owing to the latter being out of trim; but if it was, all the trimming that could be made about the deck, by changing the position of guns and other weights, completely failed to make any improvement; consequently, the "Sophia" had, for once during the voyage, to shorten sail, to wait for the "Lady Franklin."

Our course lay along the northern extremity of the "middle ice," which appeared to extend to latitude 76° 24′. It was composed of very large masses, some of which were drawing twenty to thirty feet of water, and had long projecting tongues, extending fifteen to twenty feet all round that part which appeared above water. Immediately at the water-line, the ice was decayed to a depth of six or seven feet into the side of each floating mass, which gave it the appearance of a rough resemblance to an hour-glass, with the exception of the disproportion of height and breadth, and also of the parts above and beneath the water, at the surface of which the line of contraction always occurred. The deficiency of the ice here was un-

doi bei bel

185

the abo

of the seas thic except to b

it, a is club that and

with

local easte same

at th

been curre duris

W

seas
the s
of, s

on the staron the west listinguished

I the "Lady was believed rim; but if it de about the as and other

ny improvead, for once wait for the

tremity of the

d to latitude

masses, some feet of water, ling fifteen to ppeared above e, the ice was into the side

he appearance lass, with the t and breadth, the water, at action always here was undoubtedly owing to the dissolving action of the water being greater at the surface than at any other part below it, and also greater than that of the air or of the direct rays of the sun upon that part which was above water.

The enormous thickness of the ice, in the middle of the Strait, like that of the ice in the Greenland seas, although in a less degree, compared with the thickness of the ice attached to the land, which rarely exceeds six or eight feet below latitude 76°, appears to be owing to the facility with which it moves along with the water, without the water being carried past it, as always happens in the case of the land ice. It is clear that there is a southerly-going current, and that it is on the surface, where it includes the ice and extends to various depths, according to the locality, and the season of the year. eastern side of the Greenland Sea, and also on the same side of Davis Straits, it cannot be perceptible at the surface, where the northerly-going current has been observed; except, perhaps, when the latter current is diminished in extent by the intense cold during winter.

Were the southerly-going currents in the Polar seas to be extended from shore to shore, and from the surface to the bottom of the ocean, in the course of, speaking comparatively, a few, perhaps even one

thousand, years, the water would be reduced to a mere trace of salinity, owing to the influx being supplied entirely from the atmosphere in the form of snow and rain, and also in the form of icebergs, which have a purely atmospheric origin. The only process by which the mean salinity can be kept up, under such circumstances, is a counter current, which in some cases, will be at a considerable depth beneath the surface of the water, and in other cases, at one of the sides of the straits or seas; both of which, there is no doubt, are at work in the Arctic Circle.

The first particle of "middle ice" is the minute film of young ice which forms on the surface of the water, at some of the fixed points in the top of Baffin's Bay, whence it begins to move imperceptibly southward along with the surface water, on which it feeds: exposed during the greatest part of the year to a mean temperature below that at which sea-water begins to congeal, it hourly increases in dimensions, until some of it is twenty feet thick, and perhaps much more; it stores up the drifting snow during the endless nights of winter, and the flaky snow during summer, spring, and autumn, also affording reservoirs for accidental showers; and it protects its parent, the sea, on which it is irresistibly borne along, equally from the powerful influence of the sun and the all-subduing frost, until it merges into a warmer climate, and 1850.

ultin Iceb "mi

> be c the g

they with

top of to the of the very attack. During land, forms entire south behing the time to the total control of the tota

peara whicl

of sn

and b

1850.

duced to a iflux being a the form of icebergs,

The only be kept up, rrent, which pth beneath es, at one of which, there

the minute

the top of mperceptibly, on which it tof the year ich sea-water dimensions, and perhaps by during the

snow during ing reservoirs ts parent, the long, equally

nd the all-suber climate, and ultimately yields itself into the bosom of the Atlantic. Icebergs frequently take up their position in the "middle ice," and drift along with it, often causing great commotions among the largest floes which may be carried against their rugged sides. But by far the greatest number of icebergs are to be seen along the eastern border of it, although generally speaking they tumble and roll about in all parts of the Strait, without any regard whatever to the surface ice.

The space of open water which always occurs in the top of Baffin's Bay, as the result of this constant drift to the southward, must vary in extent with the period of the year. During winter it becomes diminished very considerably, owing to the extension of the ice attached to the land, so far as it is known, all round. During summer, again, this ice extending from the land, breaks up to a greater or less extent, and the formation of young ice is interrupted for a time: the entire mass of the "middle ice" continues to move southward, leaving an extensive basin of open water behind it, which, in its turn, affects very materially the temperature; and thus, by facilitating the thaw of snow upon the land, the majer assumes a black appearance all round it: it also provokes southerly winds, which begin to prevail towards the middle of June, and before the end of July they drift large quantities of loose ice into it, from the "middle ice" and also from

Melville Bay, by way of retaliation. During winter. northerly winds prevail, and the ice when loose is carried southward: during summer, southerly winds prevail more or less, and the ice is carried hither and thither with great velocity, to the great annoyance of the adventurous voyager; and the influx of water into those ice-bound regions, from more southern latitudes, is also greatly increased. It is truly wonderful how the balance is kept up within the Polar Circle,-how the sea does not become fresh-water, and the land does not become overgrown with the glacier accumulation. By alternating heat and cold, every natural process seems to be guided; remove this, and everything in nature stands still; when vitality is concerned, light, the light of the sun, is superadded: let both be removed, and Chaos will resume its gloomy reign. The density of sea-water diminishes on the application of cold, after it has been cooled to +39°; consequently, it rises to the surface by exposure to still lower degrees of cold; and its supernatant properties, which commenced a little below +39°, are rendered powerful in a tenfold degree by perfect congelation at  $+30^{\circ}$ , or  $+32^{\circ}$ , and a great proportion of its saline ingredients are precipitated. The air, on the contrary, soaring aloft, and bearing vapour from another climate, becomes increased in density by the application of cold, and lowers gradually to the surface of the earth, where it

1850.

have then

which temp

 $Tl_1$ 

and t

facilit agitat "mid

by the water, the di

sound

a still in min of the from a

rapid less ca In

west c voyage

must 1 or un:

thankf

CHAP. VIII.

ring winter,
nen loose is
therly winds
I hither and
annoyance of
of water into
ern latitudes,
onderful how

the land does ccumulation. tural process everything in cerned, light, h be removed, The density

Circle,—how

of cold, after tly, it rises to grees of cold; commenced a il in a tenfold or +32°, and ents are pre-

soaring aloft,
, becomes inof cold, and

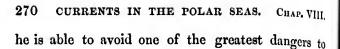
arth, where it

contributes to the increasing glacier, what it may have borne from the sunny regions of the South, and then joins in a happy union with the surface water and the ice, in seeking southward tharged with cold, which makes it and them welcome visitors in the

temperate and torrid zones.

The increase in the temperature of the water, which caused the decay of a part of the thick ice, was facilitated in its action upon it, by the constant agitation which was kept up at the edge of the "middle ice" in such a large sheet of water. The sound of the dashing waves, when they were opposed by the excavated margin of that part which was above water, was heard at great distances. It resembled the distant roaring of the sea during a storm; and a still closer approach reminded us forcibly, although in miniature, of the deafening sounds of the waves of the German Ocean, — when they could be seen from a neighbouring cliff, following one another in rapid succession into the deep and almost bottom-less caves and excavations in a rocky coast.

In dark nights, in the month of October, off the west coast of Davis Strait, in latitude 65°, after his voyage in the Arctic seas is almost completed, and he must proceed to his native shores, whether successful or unsuccessful, the intrepid whaler is often very thankful for this sound; because, by its assistance,



which his arduous and adventurous duty exposes him. By the time, however, that the ice has reached beyond 62° to 65°, it does not generally present such long tongues as one often sees in the northern part of the Strait.

PASS

Arriv Ste

So in "N

Ba Mr

Sta Hy

Leo Suo

Auguthe (

horiz side

cours

pract lingt

in th dant

rotge advar

eveni

CHAP. VIII.

exposes him. ached beyond ent such long a part of the

## CHAP. IX.

PASSAGE FROM BAFFIN'S BAY TO WELLINGTON CHANNEL.

Arrival at the West Side.—Jones Sound.—Unfavourable Weather.—
State of the Ice.—Thick Weather.—American Ships seen.—Jones
Sound full of Ice.—Narrow Escape.—Violent Gale.—Heavy Sea
in Lancaster Sound.—Ships hove to.—Admiralty Inlet.—The
"North Star."—Proceedings of the "North Star."—State of the Ice in
Barrow Straits from Mr. Saunders' Report.—Admiralty Orders to
Mr. Saunders.—Mr. Saunders' Intentions.—Crew of the "North
Star."—Parting with the "North Star."—Plying westward.—A
Hypochondriac.—Appearance of the Coast.—Barrow Straits.—
Leopold Island.—Appearance of the Ice seen.—Land free from
Snow.—Three Ships seen.

August 18th.—At four o'clock in the evening, as the Cary Islands were sinking rapidly in the eastern horizon, the west side of Baffin's Bay on the north side of Jones Sound was seen, and for this part our course was shaped, with the view of exploring it, if practicable, and of passing through it into the Wellington Channel. There were loons and little auks in the water, although they were not quite so abundant as we had often observed them previously; the rotges, especially, were getting much thinner as we advanced to the westward, and, in the course of the evening, they were lost sight of altogether. They

had their young in the water, and could be seen feeding them out of their capacious pouches, uttering a peculiar cry, which I had never heard before, and which seemed to express an affectionate feeling.

The distance between the Cary Islands and the north boundary of Jones Sound, Clarence Head, is not more, if it is quite so much as seventy miles, Since noon, when we were in the longitude of these islands, and about eight or ten miles south of them. we advanced in the direction of Cape Clarence, at At nine o'clock, we the rate of at least six knots. must have been within about sixteen miles of the land opposite the entrance into Jones Sound. An extensive body of ice filled it from the side, and extended both north and south along the coast, especially the former, where it seemed to terminate in a clear ice-blink, which gave no hope of effecting an entrance into the Sound by that route. The studding-sails were taken in, and the ships were hauled nearly close to the wind, so as to lay clear of the pack as they proceeded along its edge, expecting an opening to lead westward into the Sound. It was close throughout its entire extent, as far as could be judged from the crow's nest, and it also appeared to be very heavy, and to contain icebergs in abundance. The wind was hourly freshening up, or at least seemed to be doing so, from the threatening appearance of the

a m ai

The its obli

tur

tha son

and with certa high from

misir veeri threa to a

befor which trend

close came

more

at ev Vo ald be seen

nes, uttering

before, and

nds and the

nce Head, is

eventy miles.

tude of these

outh of them.

Clarence, at

ae o'clock, we

miles of the

ound. An ex-

, and extended

ast, especially

nate in a clear

ng an entrance

studding-sails

hauled nearly

of the pack as

ng an opening

It was close

r as could be

so appeared to

s in abundance.

at least seemed

pearance of the

feeling.

atmosphere in a S. and S. E. direction. The barometer had been rising steadily for two or three days, and now it was 30·16, far above its mean height. The temperature of the air was +33°, a little below its usual indication, owing to the wind blowing obliquely across a large tract of ice. The temperature of the water was 35°, which led to an idea that there had been a great space of open water for some time.

The indications of the atmosphere were by no means encouraging; indeed, they were as surly and ominous as we had witnessed since we came within the Arctic Circle. We might feel almost certain it would not be a westerly storm, from the high state of the baronieter, but still it might come from some point to the eastward of S.; it was promising fair to land in that quarter, as it had been veering round since the morning, and the angry and threatening clouds were piling up from the horizon to an altitude of forty or fifty degrees. A little before midnight, we came to a point of the pack which was the commencement of a slight western trend, and this enabled us to keep the ships a little more before the wind, for they had to be hauled rather close before rounding the lee pack. The weather became so thick, that objects could not be discerned at even a short distance; however, we managed to

VOL. I.

keep within sight of the lee ice, but the ships made very little progress, as there was a slight swell, or short sea, which checked them when they had not the wind free.

August 19th.—The weather still continued foggy; but, as the morning advanced, it began to be a little cloudy, and this we preferred, because we could distinguish distant objects. At three o'clock in the morning two small ships were observed, and in a few hours the American flag was recognised. They proved to be the schooners "Advance" and "Rescue," under the command of Commander De Haven, which had been sent out from New York in search of Sir John Franklin.

Towards noon we saw the land on the south side of Jones Sound. The pack we came to last night was again observed entering into the Sound, and an extensive range of icebergs was seen along the pack ice closing in with the land, and following it southward from Cape Calcdonia. We approached still closer, and saw the pack studded with small icebergs, filling up the entire entrance of the Sound from Cape Clarence to Cape Leopold. The wind began to increase very rapidly at noon, and it was still blowing right into Jones Sound. The sky was overcast with dense blue and portentous clouds. The temperature of the air was  $+37^{\circ}$  at noon, and of the water  $35^{\circ}$ . The

inc

18

ba

tha pro Acc

wit

tran geth

Sou

the s

be lo is be clear

tide, the s

one i

powe The of ge

with 1836 instar 1850.

inued foggy; to be a little e could disclock in the

nised. They
nd "Reseue,"
Haven, which
search of Sir

the south side
to last night
Sound, and an
ng the packice

it southward still closer, and ergs, filling up

Cape Clarence increase very ving right into vith dense blue

ture of the air ter 35°. The barometer had risen to 30.23, which, with the other indications, left little doubt in our minds that we were to have an easterly storm.

The close state of the ice in Jones Sound, coupled with the advanced period of the season, was more than a sufficient reason for abandoning the idea of proceeding through it into the Wellington Channel. Accordingly, a course was shaped for Lancaster Sound. Perhaps we might have got into the entrance of Jones Sound by boring and heaving together; but this was very problematical, and it could only have been at the risk of continuing beset for some time. If a ship is beset early in the season, and a thick coating of young ice cements the whole pack into one entire sheet, release may be looked for as the season advances; but, if she is beset late in the season, her chances of getting clear will depend upon distant casualties, and ten to one if she does not drift about, at the mercy of wind, tide, and current, until she is within the influence of the southerly drift, which mercilessly holds her in its powerful grasp until she is set free in the Atlantic. The whalers have too often experienced the ill effects of getting beset late in the season, not to avoid it with the utmost care. The "Dee" of Aberdeen, in 1836, and the "Swan" of Hull, 1837, afford painful instances of this: and so also do the difficulties which

sp

ap

th

Ca

app

on

unc

wei

gloo

land

our

two

pres

and

und

seve

thin

of th

very

cam

a large portion of the whaling fleet experienced among the drifting ice, in some subsequent year, when some of their ships were partially abandoned, from the fear that they should not get clear of the pack that season: a favourable change, however, invited them to return. and ultimately they got clear, without being detained for the winter. If I mistake not, one of those ships was the "Monarch," of Dundee or Kirkaldy. Bc. sides the inevitable risks of getting closely beset among such a large body of ice, we also had great doubts about the distance to which the Sound might proceed to the westward. From the fact that it was completely blocked up with ice in its entrance, after the wind had been blowing twenty-four hours from the eastward, we could safely infer that it had a bottom, and that the ice had accumulated in it in consequence of not having a free drift before the wind.

As we proceeded southward, we were within about ten miles of the land, our distance varying occasionally from the irregularity of the coast. Cape Leopold, Princess Charlotte Monument, Coburg Bay, and Cape Horsburgh were successively passed. There was rather a heavy sea, and it was increasing as the entrance of Lancaster Sound was approached.

In the evening the "Lady Franklin" carried away one of her royal masts. She was but a short distance ahead of the "Sophia" at the time of the accident; and, as she had to haul her wind a little to

enced among

, when some from the fear

that season;

em to return, eing detained

of those ships rkaldy. Be-

closely beset

Iso had great Sound might

act that it was

entrance, after

ur hours from that it had a

ed in it in con-

ore the wind.

e within about varying occa-

coast. Cape

t, Coburg Bay,

passed. There

creasing as the

nklin" carried

was but a short

the time of the

wind a little to

roached.

clear the entangled ropes and royal rigging, the latter approached rather near her, and found it necessary to pass close by a small iceberg, on which the sea was breaking furiously, and sending small showers of spray into the air with a surging noise. appeared to be at a great distance from the land, there being at least forty miles of water eastward of Cape Horsburgh. The land here had a less genial appearance than the land northward of Cape York, on the opposite side of the Bay; but it was seen under less favourable circumstances: for, when we were at Cape York, the weather was generally clear; but since we sighted this side it was overeast and gloomy, and this not only threw a shade upon the land, but also upon the buoyant temperaments in our Expedition.

At nine o'clock in the evening we lost sight of the two American ships astern. They were carrying a press of sail, but the increasing gale forced both them and us to shorten sail, and before midnight we were under close reefed topsails, running at the rate of seven or eight knots.

The sea was beginning to run high and cross: everything on board soon found its level from the tossing of the ships; upon the whole, however, they behaved very well, although frequently a good deal of water came on board whenever the course had to be altered 278 HEAVY SEA IN LANCASTER SOUND. CHAP, IV

for an iceberg which perchance lay in our way. The rudder of the "Sophia," which formerly made a great deal of noise and agitation at the stern-post in a sea-way, was found to have undergone a great improvement in the hands of the carpenter, who, early in the season, had got orders to increase its size by clamping and bolting pieces of wood on it, after a manner described by the commander.

August 20th.—I was called out at five o'clock in the morning, to see a man who had fallen on something, and was reported to have contused his thigh. He thought it was broken, and so did his messmates: but there was scarcely any injury; so little indeed, that he was at his duty almost as soon as if nothing had happened. I mention this because it is the first time that anything in the shape of an accident occurred.

The sea was running high at this time, and the sky was densely overcast with a thick misty haze; there was heavy rain occasionally, and the wind was blowing with terrific violence right up Lancaster Sound. The ice was seen on the south shore to the westward of Cape Hay, where the water was of a white tinge, which made it appear in very striking contrast with that of the middle of the Sound, or of Baffin's Bay. It is probably owing to two causes,—shallowing, and some difference in the character of the bottom: I should suppose chiefly the latter. The

n

an of

no tov rai

rap inte

give clos

win eve Wa

Bu

ing had whi

to 2

in our way.

ormerly made

he stern-post

orgone a great

rpenter, who,

D. CHAP. IX.

crease its size od on it, after

five o'clock in allen on someused his thigh. his messmates: tle indeed, that if nothing had

is the first time

ent occurred.

time, and the
ck misty haze;
d the wind was
up Lancaster
ath shore to the

in very striking
the Sound, or of
to two causes,—
the character of

the latter. The

watch was busily employed taking in the boats, by no means an easy duty in such a storm; however, it was accomplished without the loss of so much as an oar.

In the afternoon it was necessary to heave to off Admiralty Inlet. The sea was running very high and cross, and the sky was overcast with dense clouds of a threatening appearance. A temporary lull at noon gave way to a gale of almost terrific violence towards night, accompanied by a good deal of rain. The land on both sides of Admiralty Inlet is high and bold, and the water seems to deepen rapidly at the foot of it. The wind drew a little into it; so that we found it impossible to get clear of its western headlar i, from the leeway the ships made, when as much sail was set as was necessary to give them forward motion, when they were hauled close to the wind. It is a feature peculiar to all'inlets in Davis Straits and the adjoining seas, that the wind blows parallel with their sides, and hardly ever across. This is many times exemplified in the Waygat Strait between Disco Island and the Bunke Land, and in Lancaster Sound.

August 21st. — The wind moderated towards morning, and the gale appeared to have spent itself. It had lasted during the greater part of three days, in which time the barometer had descended from 30.23 to 29.70, upwards of half an inch. The barometer

began to ascend soon after six o'clock, the wind having moderated at least three hours previously, and at noon it was up one-twentieth of an inch. It did exactly the same thing yesterday, but fell with the increase of the wind soon after mid-day. We could hardly trust to its indications in the present instance. The sky, however, appeared to promise better weather, although it was still overcast.

Having made sail we stood across the Sound, and at noon we observed a ship right ahead, which in a few hours was discovered to be H. M. S. "North Star," commanded by Mr. Saunders. She had wintered in Wolstenholme Sound, having entered it on the 26th September, after drifting in the pack in Melville Bay, and also in Baffin's Bay, for nearly two months. The report of the Esquimaux at Cape York, that had been brought to light in the investigation about the massacred crews of two ships, was fully verified by the information which Mr. Saunders gave us, particularly with respect to the loss of several of his crew; but to him and to his officers, the destruction of two ships by fire, and the massacre of their crews, appeared altogether fabulous, as they had heard nothing of it, nor seen anything, in their long intercourse with the natives, that would lead to such opinions.

We learned from Mr. Saunders, and the officers of the "North Star," that, having got beset on the 30 Ba

18

dir go

lon

got

Car

till

Bay Jan

the

reac was

wer seas

Leo

unfa ever

N Stra

Clar he f

seas

Cha

disc

the wind

heir crews, ap-

heard nothing

ng intercourse ch opinions.

1 the officers of

beset on the

30th of July, in latitude 74½° or 75°, in Melville

Bay, they drifted about for two months in every previously, direction, but chiefly northward, after which they an inch. It out fell with got into their winter quarters in latitude 76° 33' and longitude 68° 56', on the 30th of September, where d-day. We the present they remained until the 3rd of August, when they got clear, and proceeded westward. Having met to promise with ice in the top of Baffin's Bay, southward of the rcast. e Sound, and Cary Islands, they did not reach the western shore till the 8th, when a boat was sent into Possession vhich in a few North Star," Bay, where nothing but "orders" relative to Sir had wintered James Ross's Expedition had been found. Thence red it on the they proceeded up Sir James Lancaster's Sound, and ck in Melville reached Whaler Point on the 12th. Port Leopold two months. was examined, and the stores left by Sir James Ross York, that had were found to be as he had left them the previous ion about the season. They attempted to land provisions at Port fully verified Leopold, Port Bowen, and Port Neill, but the ders gave us, unfavourable state of the ice presented an obstacle everywhere which they could not overcome. f several of his destruction of

Mr. Saunders informed us that the ice in Barrow's Strait presented one continuous sheet from Cape Clarence to Cape Fellfoot, or Maxwell Bay, which he feared would prevent the ships advancing, this season, as far as the entrance of the Wellington Channel. He expressed great astonishment when he discovered that ten ships were engaged in the search

for Sir J. Franklin in Baffin's Bay and Lancaster Sound, besides the "North Star," and also besides extensive expeditions in Behring's Straits. On receiving his Admiralty papers, he was no less astonished to find that their Lordships' orders to him were to land his provisions on Disco Island. Mr. Penny suggested to him to land them at Navy Board Inlet, or Admiralty Inlet, where he said they would be quite safe, and in an advanced position for the use of any of the ten ships that were to winter. They might not require them the first or second winter; but, in the event of having to remain a third winter, they would be called into requisition: and, moreover, the knowledge that such a quantity of provisions was stored up in such a convenient locality would carry the advancing expeditions on in a fearless manner, knowing that their return would be safe, even suppose the ships themselves were crushed among the ice, if they could but save their boats. Mr. Saunders seemed to dread disobeying his orders, which were so distinct; and on this head he examined Mr. Petersen, our interpreter, who had spent several years at the settlement on Disco, with respect to store-houses and places of safety from the Esquimaux. Mr. Petersen informed him that he might rest assured he would not find any accommodation on the coast of Greenland in

th vi

18

an im

the to wh

fou con

> rest the

who

wou had Mr.

and

Aus it w land

all orde

with Pen d Lancaster also besides Straits. On no less asrders to him Island. Mr. m at Navy nere he said advanced pon ships that ire them the ent of having e called into edge that such in such a conng expeditions t their return ps themselves ould but save lread disobey-; and on this r interpreter, settlement on and places of

ersen informed

vould not find

Greenland in

the way of store-room; and, if he landed his provisions on the land itself without the convenience of a store-house, they would not be safe from the natives, and the Governor would be under the necessity of immediately destroying spirituous liquors, to prevent intoxication among them, if his remonstrances against the landing should not be heard. Mr. Penny also, to dissuade him from that course, said, that the orders which he had just received were intended only on the supposition that the "North Star" would be found on the Greenland side of the Strait; and, to convince him, that it was his opinion that no bad results, or their Lordships' displeasure, could follow the plan which he proposed, he offered to take the whole responsibility upon himself. Mr. Saunders would not acknowledge Mr. Penny's responsibility; had the latter, however, belonged to the Royal Navy, Mr. Saunders must have attended to his directions and advice, at least I suppose so, whether he was his equal or junior. In the absence of Captain Austin, he knew not how to act. He said, that it would be better to take the provisions to England than to land them on Disco Island: but, for all that, if he acted according to the tenor of his orders, it was impossible he could do wrong; and, with these impressions, he parted company with Mr. Penny. Although it would have been of signal service to our expedition to have known the steps Mr. Saunders would take, that was denied to us even in the remotest shades; we expected, however, if he should deem proper to call at either of the two places already mentioned, Admiralty or Navy Bo...d Inlet, and to act after Mr. Penny's suggestion, that, as Captain Austin had undertaken to examine the south shore of the Sound, he would fall in with the "North Star," and order the provisions to be landed in the place which might appear best in his judgment, as the senior officer engaged in those seas.

August 22nd.—At one or two o'clock in the morning, a breeze sprung up, which gave the ships steering way. The "North Star" appeared to be shaping a course for Cape Hay or Possession Bay, on the south side of Lancaster Sound. We were within a few miles of the land on the north shore, in the evening; and, as there was a light breeze from the N. W., we plied up close along it; and on every alternate tack the ships were put about so near the land, that any arrangement of even a few stones on the beach, which might deviate from what nature had established universally, could be detected.

The crew of the "North Star" looked rather pale, and some of them appeared to be emaciated. The Arctic winter had taken effect upon them, and had told its tale upon their constitutions. They were

1850. one

The on t

degr to h Engl

and frailt sayin

accon

surve any n

satisfi had h

have a

there

which The 27'.

was 3 creatu

was r person

the "

they l

s Mr. Sauna in the ref he should aces already t, and to act otain Austin shore of the a Star," and place which s the senior

CHAP. IX.

the morning, steering way. g a course for south side of w miles of the ing; and, as W., we plied nate tack the that any ar-

d rather pale, aciated. The hem, and had They were

the beach,

ure had es-

one hundred and sixteen days without the sun. The minimum temperature was - 63½°; it occurred on the 24th of February, and is one of the lowest degrees of natural cold ever observed. They seemed to have no objections to their orders to return to England. One of the crew of the "Lady Franklin," and among the best men on board, gave way to the frailties of his nature, and came forward to his surgeon, saying that, as he was not in a proper state of health to accompany the Expedition, he begged a passage home should be obtained for him in the "North Star." A survey was held, and he was pronounced as sound as any man in our Expedition, upon which he appeared satisfied; probably he would have been more pleased had he been pronounced unfit, for he appeared to have a cast of the hypochondriac about him, which at first sight was not detected. With proper care, there was no reason why he should not continue one of the best men in the crew of the ship to which he belonged.

The latitude was 74° 27′, and the longitude 86° 27′. The temperature of the water at the surface was 34°, and that of the air +36°. Few or no living creatures of any kind were seen; at one time a whale was reported to be close astern, but only one or two persons saw it, and, when they were asked if it was the "proper" whale, they said it was only the eddy they had seen.

August 23rd.—During the early part of the day there was a dense fog, which began to disappear at three A.M., and at noon cleared entirely away before a smart westerly breeze, with which we plied up the Strait. We kept close along the north shore, and every time the ships were put about at the land they were again so near that a stone could almost be thrown out of the hand to it. This is an exaggeration, but it is used merely to show that we were within a short distance.

The coast here presents a feature which, if once seen, will not readily be forgotten. It is generally bold, although some very long spites, or low jutting. out points, occur, of which Cape Fellfoot is a good Here a whole line of even coast rises out of the water, with a talus or heap of disintegrated rock, to a height of two hundred feet, and is surmounted by perhaps as many as half-a-dozen endless and perfectly horizontal rows of buttresses, which, for regularity of form and distance apart, will vie with the most uniform arrangement of large dormar-windows in the finest streets of our metropolitan cities; there a splendid deep bay occurs, on one of the sides of which rise, in a compact mass, impregnable fortifications, which are marked by parallel horizontal lines, and are arranged with the same precision as if the level, the square, and the plumb-line had been used when they were reared. Strong and bold as this coast may appear to be, and

bic its onl

an i

due

mat into than

of example of solid the blue which

disint each its ba

a poir buttr a min solvin

to the trickl of rul

The s top o holder CHAP. IX.

disappear at way before a plied up the ore, and every and they were thrown out of but it is used hort distance. Thich, if once t is generally

r low juttingfoot is a good
ast rises out of
ategrated rock,
urmounted by
and perfectly

or regularity of e most uniform s in the finest nere a splendid f which rise, in

nd are arranged the square, and ney were reared.

ions, which are

pear to be, and

bidding defiance to assault in all directions, time, with its invisible agent, heat alternating with cold, assisted only by water, saps its foundations, and runs mines into its lofty citadels; and the result of this action is an increasing heap of rubbish, upon which the same agents are still exerting their irresistible power, reducing to splinters and small fragments, and ultimately to a fine powder liable to be washed or blown into the sea, what had been set free in masses of more than a ton weight. The face of one of these bluffs, if examined closely, will be found composed of the solid rock in horizontally stratified layers, except at the base, where there is generally a heap of rubbish, which has been accumulating as the result of the disintegrating process at a higher elevation. each buttress is planted closely by its neighbour: its base is broad, while the apex or top is brought to a point; the retiring sides meet those of the adjoining buttresses, and the point of junction is the bed of a miniature mountain torrent, the produce of the dissolving snow in the cliffs above, which makes its way to the bottom, cutting for itself a path in which it trickles unmolested, until it escapes beneath the heap of rubbish which begins at the base of the buttresses. The same form is repeated in endless rows, until the top of a flat table land is reached, where the beholder will find his elevation to be from six hundred to eight hundred feet, on the border of a slightly undulating and unbounded plain, which is nearly as barren as the sandy deserts of Africa.

The latitude was 74° 31', and the longitude at four P.M. was 88° 20'. Our progress to the westward was but slow, from the fact that the wind was right down Barrow Strait. We stood off to the S. W. for four hours, to examine the state of the ice in the vicinity of Leopold Island. After getting within fifteen miles of the island, a small stream of ice came in our way, for which the ships were put upon the other tack. At such a distance from the north shore, we could see Cornwallis Island and Cape Hotham very distinctly. The sky was very clear, and highly favourable for viewing distant The sun set, and the moon rose about a quarter past nine o'clock. This was a very agreeable interchange, and one that we had become unaccustomed to since we entered the Polar seas. It reminded one of what is inseparable from his home, and, were it not for a few "molleys" (Fulmar petrels), a whale, and two sword-fishes that were seen, he might easily fancy he was sailing on the seas around the British coast.

August 24th.—As we plied to the westward along the north shore of Barrow Strait, the water was very smooth, and there were occasional streams of ice,

wh one qua idea

185

hav coas can

of ic forat had their

blanc comb seen

it was to rel waves

had a

tende: water influe!

a med in the

in fac throug

The

1850.

f a slightly
h is nearly

ongitude at
to the westhe wind was
d off to the
ate of the ice
After getting
nall stream of
nips were put

nce from the s Island and sky was very ewing distant rose about a a very agree-

had become he Polar seas. able from his lleys" (Fulmar

that were seen, g on the seas

westward along
water was very
streams of ice,

which was very much decayed. It rarely exceeded one or two feet in thickness, and often had large quantities of shingle on it, which gave rise to the idea that it was coast ice, and that open water must have been here for some considerable time. coast ice, bearing away mud and stones from the shore, can only come out when the ice in the adjacent sea has drifted away, or become dissolved. The fragments of ice containing foreign matter seemed to be perforated all over, as if some of the pieces of rock had passed through its entire thickness, and made their escape to the bottom. There was no resemblance whatever between this ice and the "honeycombed," or "rotten" ice, which had been so often seen on the eastern shore of Davis Straits. The one had a degree of hardness and cohesiveness, although it was perfectly riddled with holes, which enabled it to resist the separating influence of the rippling waves; the other was so soft, and had such a natural tendency to separate, that the least motion in the water destroyed it very much. In the one the influence of the sun's rays was conveyed through a medium possessing powerful conducting properties; in the other through no such medium, through none, in fact, except the water which would diffuse it throughout the entire mass.

There was a smart breeze during the day, which vol. I.

enabled us to make some progress to the westward; Cape Hurd and Radstock Bay were passed, and Caswall's Tower, Cape Ricketts, and Gascoyne Inlet could be seen very plainly. The land was not covered with snow to any extent, except in valleys, which protected large quantities from the action of the sun.

The weather was a little thick and foggy; but this continued only for a short time, after which it became gloomy and squally, and ultimately there was a drizzling rain. Towards midnight the wind increased considerably, and often swept round the bold bluffs with a degree of violence that threatened to carry away our spars, or to upset the ships, as they leaned over in the water.

Three ships were observed off Cape Hurd and Cape Ricketts on the afternoon of yesterday, and the same ships were seen several times this day. One of them appeared to be one of H. M. steamers, and it was very probable that one of the remaining two was the Assistance; but it was impossible to make out the third, which appeared to be a vessel of nearly the same tonnage as the "Sophia."

Bec F P

P
Si
U
Ti
Ri
Un

gre

Aug there sail;

temp the towin

and mode CHAP. IX.

e westward;
passed, and
ascoyne Inlet
and was not
pt in valleys,
the action of

ggy; but this
nich it became
ere was a drizvind increased
he bold bluffs
eened to carry
as they leaned

yesterday, and imes this day.

H. M. steamers, the remaining s impossible to to be a vessel Sophia."

ape Hurd and

## CHAP. X.

## DISCOVERY OF WINTER QUARTERS.

Beechey Island. — Wellington Channel. — Traces of Sir. J. Franklin. — Abundance of Animals. — Land supposed to be seen across the Channel. — Barrier of Ice. — Young Ice. — Water upon the Ice. — Freshness of Water upon the Ice. — Interest felt in the Search. — Party on Shore exploring. — Traces found. — Opinions. — Line of Search and Route of the Missing Ships indicated. — Arrival in Union Bay. — Winter Quarters discovered. — Finger Post found. — Tin Canisters. — Absence of Documents. — Boat sent to Cape Ricketts. — Record left by H. M. S. "Assistance" at Cape Riley. — Report to Captain Austin. — Explore Gascoyne Inlet. — Leave Union Bay. — Communication with H. M. S. "Assistance." — A great many Bears seen. — Soil at the Cairn dug up. — Suggestion to open the Graves. — Causes of Death.

August 25th.— During the early part of the day there was a smart breeze, which forced us to shorten sail; the sky was overcast with dense cumulus clouds, which drifted rapidly before the wind. In consequence of our close approach to the ice, the temperature of the water came down to +32°, and the temperature of the air was also below its average, owing to the wind blowing over a large tract of ice and land. About five o'clock the wind began to moderate a little, but it was still squally, and a little

Ιt

ch

Th

an

ab

wi

no

per

caution was requisite in passing some of the bold bluffs, such as Cape Riley and Beechey Island presented. The Wellington Channel was opening out to our view, and we could see the three ships already alluded to endeavouring to get to the westward; but the pack in Barrow Straits left too little room between itself and the fixed ice in the channel, for the ice there had not yet started.

The small ship we had seen on the morning of the 19th, belonged to the American expedition. She had parted company with her consort during the gale of the 20th, and had picked up a boat belonging to H. M. S. "Intrepid," which that ship had lost in The "Lady Franklin" was Lancaster Sound. visited by a boat from her, to make inquiry whether we had seen her consort coming up the sound, and to report that traces of the missing ships had been found at Cape Riley by the "Assistance" and the "Intrepid;" but they were of a very doubtful nature: and it was impossible to arrive at any conclusions with regard to them, except that they proved, that the ships of the missing expedition, or parties from them, had been at Cape Riley, and also at Beechey Island.

The "Lady Franklin" showed signals to the "Assistance," conveying some information respecting the "North Star;" but they were not taken notice of,

1850.

e bold bluffs,

d presented. out to our

ready alluded

but the pack

etween itself

ice there had

e morning of pedition. She

rt during the

boat belonging

ip had lost in

ranklin" was nquiry whether

the sound, and

ships had been

tance" and the

loubtful nature;

any conclusions

ey proved, that

or parties from also at Beechey

signals to the

nation respecting

t taken notice of,

owing, I suppose, to the attention which all on that ship were paying to the motions of the "Intrepid," which had been despatched in the direction of Cape Hotham. A little to the eastward of mid-channel, the "Assistance" was caught among the ice about noon; and in less than an hour, the "Lady Franklin" was at the same ice, within a mile and a half of her. It was nearly calm, and there was a slight fall of soft snow, which overcast the sky, but did not obscure the sun. sea was as smooth as oil; and thousands of seals, in which one could distinguish three species - the ocean . or Greenland seal, the bearded seal, and the common seal, - were seen taking their pastime in the water. It is amusing to behold numerous groups of seals chasing one another on the surface of the water. They do not appear to be at all ferocious to one another, which makes the scene all the more agreeable. White whales were also seen in great abundance, and their peculiar mewing sound beneath water was often heard by persons sitting in the cabins. If it had been any other day but Sunday, I am not sure that we should have been honoured with so many playful companions. The temptation was not sufficiently powerful, and our wants did not demand interference with them; so they were permitted to pass the day unmolested, with a

294 RETURN TO EXPLORE THE CHANNEL. CHAP, X.

promise that to-morrow, time and circumstances permitting, we should have some sport among them.

At two o'clock in the evening, Mr. Penny went on board H. M. S. "Assistance," which by that time was closely beset; her tender being beset six or eight miles farther on towards Barlow Inlet. On his return to the "Lady Franklin," we all learned that the "Assistance" had found traces of the missing ships at Cape Riley and Beechey Island, but of such a nature as not to leave the slightest impression on the mind at what time or under what circumstances the expedition had been there. tain Ommanney was disposed to push to the westward as soon as the ice opened out to set him free, Mr. Penny thought it would be proper to examine the eastern shore of the Wellington Channel, which still presented a continuous sheet of ice, from a point about seven miles north of Cape Spencer to Barlow Inlet; and, with this object in view, he left Captain Ommanney. The ice in the channel was in some parts very much wasted; in other parts, again, it appeared to be fifteen to twenty feet thick; but of course such a thickness could only be owing to pressure.

fo

loc

cha

ver

ove

and

occ

no

in

You

the

cold

fixe

Sin

and

air

arou

The officers of the "Assistance" and of the "Intrepid" were divided in their opinions, with respect to a continuation of land across the top of the

circumstances among them.

Penny went by that time beset six or w Inlet. On we all learned

VEL. CHAP. X.

traces of the
ey Island, but
slightest imor under what
there. Capo the westward
set him free.
er to examine
Channel, which
e, from a point
neer to Barlow
he left Captain
el was in some
parts, again, it
thick; but of

" and of the opinions, with ss the top of the

be owing to

channel. Some of them asserted that they had seen it, while others maintained with equal positiveness that what had been seen was not land, but open water. Each had his abettors in our Expedition,—Mr. Manson with the former, and Mr. Stewart with the latter. However, no one, so far as I knew at the time, could say, with any degree of certainty, that there was either the one or the other, and bring forward convincing proofs of the truth of his assertion.

At nine o'clock in the evening, our ships were east loose, and steered towards the eastern side of the channel, along the edge of the fixed ice, which was very hummocky from recent pressure. The sky was overcast throughout, and there was a gloomy appearance pervading the whole atmosphere. There were occasionally very slight showers of dry snow; but at no time were they so close as to obscure vision within six or seven miles close along the horizon. Young ice formed on the water, at the edge of the fixed ice, where it was still, and probably also colder than elsewhere, from its proximity with the fixed ice. The temperature of the water was 30°. Since we came in between the ice in Barrow Strait, and the ice in the channel, the temperature of the air was +34° to +30°. Before night closed in around us, we observed the "Assistance" moving

th

th

it

ste

for

up

0W

it

of

enl

He

Af

at

tlıa

ove

eve

atte

mat

to the westward in the direction of Cape IIotham and of the south shore of Cornwallis Island. These places, Captain Ommanney intended to have carefully examined, and there it was determined he should rendezvous for Captain Austin's detachment of the searching squadron.

August 26th.—At one o'clock A.M., the ships were made fast to the floe, to take some water from it, and to wait until the weather should clear up.

The water which accumulates on the surface of ice formed on the surface of sea-water is generally fresh enough for culinary purposes. If it is in the least brackish it does not suit for tea or coffee. and is exceedingly disagreeable with spirits. whalers frequently test its purity by taking half a tumbler of it with a little spirits. In this way the palate will detect the least brackishness. It is only after the sun has been beating upon a floe for a considerable time, and after it has relieved itself from the first water formed upon its surface, that the water found on it will be fresh. I recollect seeing the whole of the fixed ice in Ponds Bay on the 26th of June present one continuous sheet of water, which could not be used in preparing our food. It was the first water that had appeared that season on the surface of the ice, and in some parts it was a foot deep. In the course of a week it drained through

the substance of the ice, increasing its porosity, and

1850.

ape Hotham land. These nave carefully ed he should homent of the

w., the ships ne water from I clear up. he surface of

r is generally

If it is in the
tea or coffee,
spirits. The
by taking half

In this way

pon a floe for a eved itself from rface, that the recollect seeing ay on the 26th of water, which od. It was the

season on the s it was a foot trained through removing from it more than three fourths of the salt which it contained. There was, however, at the side of the same land ice a small pool, which had no communication with the principal surface water, and in it the water was found sufficiently fresh for our use. The water which is found on the "middle ice" is as fresh and wholesome as any spring water: it is owing to the same process of percolation, which the first water that forms on a new floe has to pass through before it can escape. While we were detained with the steamers in Melville Bay, a marine had been sent for water to the floe. He found that the pool dried up before he had enough, and, thinking that it was owing to the water being taken away faster than it could seek its way through the ice in the bottom of the pool, he sent his ice chisel through it, and enlarged what he considered to be the communication. He had an abundant supply of water, but it was salt. After he had watered the ship, as far as was necessary at that time, he learned, by dear-bought experience,

Since we had heard of the traces of Sir J. Franklin everything that deviated from nature attracted attention, if it were only a few particles of earthy matter on the ice, or even the dung of any animal, such as the fox or the bear.

that it would suit ill to dig a well in Melville Bay

over a depth of two hundred fathoms of sea water.

After casting loose from the ice, and proceeding to the eastward with the ships, Mr. Penny and Mr. Stewart, together with a boat's crew, accompanied by Mr. Goodsir and Mr. Petersen, went ashore, to explore the coast northward from Cape Spencer. We watched the progress of the party along the coast until they reached Cape Spencer, where, in the evening, they were observed embarking and pulling to the ships.

During the clay, the weather was almost perfectly calm, the sky was overcast with a dense misty haze, and towards evening there was a great deal of soft The temperature of the air was as low as +27°, and that of the water 29°, but the latter was nearly stationary at 30°. The ships were, for the most part, within a few hundred yards of the ice in the channel, which, as has been already observed, had pools upon it. There was a covering of ice on the surface of the water which they contained, varying from one to two inches in thick-This was a distinct indication that winter was fast approaching, and that the time was not far distant when we would be forced to betake ourselves to winter quarters, whether the search for the missing expedition had, or had not, assumed such features as should enable us to do so with satisfaction. was most painful and annoying to reflect that the

bes

awa effo

app look

now this

time

for t

Islan A

off u

longi N. of

disco



ny and Mr. accompanied at ashore, to pe Spencer. y along the r, where, in barking and

Сплр. Х.

1.

t deal of soft as as low as at the latter ips were, for yards of the a already obwas a coverer which they ches in thick-n that winter me was not far take ourselves for the missing

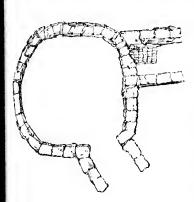
nch features as

eflect that the

tisfaction.

best part of the season for exploration had passed away long before this time, in spite of our utmost efforts to penetrate through the ice to the scene of action — the Wellington Channel. From the appearance of the ice in the channel, we could hardly look forward to a speedy disruption amongst it even now, although Captain Parry, in 1819 on the 23rd of this month, saw no impediment in it. At that time, however, there might have been ice in it beyond the limits of vision from the crow's nests of his ships, for they crossed its entrance in a line from Beechey Island to Cape Hotham.

At six in the evening our party returned, bringing off unexceptionable traces of extensive parties belonging to the missing expedition. About six miles N. of Cape Spencer, the site of an encampment was discovered, where there was a hut made of stones,



of which the accompanying figure is a representation of the base; for this I am indebted to the kindness of Mr. Goodsir. The floor was neatly paved with thin and smooth stones. The wall

300 TRACES OF THE MISSING EXPEDITION. CHAP. X.

was generally about four feet in height, and it enclosed a space twelve feet in diameter. Immediately in connection with the wall outside, there were two projecting walls, about four feet apart, which enclosed a space that appeared to have been a fire-place, from the ashes and other relics of cookery which it con-A great many articles were brought off by These included soup eanisters, some of the party. which had been used as cooking vessels, while others had the labels entire. "Goldener's Patent" was a very common form; and there was one bearing the name "Mr. M'Donald" written in a business style. Some of them were a good deal corroded, especially where the paint had been removed in the opening, which in most cases appeared to have been very roughly The painting outside and the tinning performed. inside, when entire, prevented corrosion. There were pieces of oak, such as staves of small casks; the end portions of a small eask with the words "mixed pickles" scratched on them; also larger pieces of oak, such as might have been procured by splitting up the knees or the doubling of a ship, and they were charred at the ends as if they had been in the fire; the bones of birds also a little burned; but there were no beef bones; part of the leaves of a book (MS.) with some markings on them, and part of a newspaper bearing date September 1844; portions of rope, very much chafed, but

ei tl bl

> rer bei Mi

thin of opin

Arc in the

disco were The

to h

the have

parti entii infer

such

of op

nt, and it en-**I**mmediately ere were two which enclosed re-place, from which it conorought off by sters, some of s, while others ent" was a very uring the name s style. Some specially where opening, which n very roughly nd the tinning There were n. easks; the end "mixed pickles" of oak, such as g up the knees or e charred at the ne bones of birds beef bones; part me markings on aring date Sepmuch chafed, but easily distinguished as belonging to the Royal Navy by the middle yarn; also torn mittens, cotton rags, and blank paper, all of which the wind had driven beneath the stones. The wall of the tent or hut had been rendered impervious to the wind, by the interstices being packed up with moss and bits of paper. Mr. Petersen said it was about four years since the but had been built, from the appearance which everything connected with it had assumed by the action of the weather. In this respect, Mr. Petersen's opinion would be of great value, as it could be relied upon, from his extensive experience within the Arctic Circle. There were a few handfuls of coals in the fireplace, together with birds' wings, tails, heads, feathers, and bones, some of which appeared evidently to have been in the fire. The track of a sledge was discovered, and the marks of the runners, which were very distinct, were found to be two feet apart. The bones of whales were observed on the land, at the same place as the tent; but they appeared to have been there for ages.

From such an accumulation of materials, relics of parties belonging to the missing ships, and in the entire absence of documents left by them, various inferences were drawn, and questions resulting from such inferences were put, which ended in a number of opinions of a purely speculative character. It was

not doubted by any one, that parties belonging to the "Erebus" and "Terror" had been here for a considerable time; and there were few or none to dissent from the general opinion, that it had been at a period four years previously. A line of encampments was discovered parallel with the eastern shore of the channel, which gave rise to the opinion, that the party which had left them had been retreating from a position to the northward, at no great distance. where, probably, the ships had been lost. that beef bones were found at Cape Riley, while none were found at this encampment, was almost sufficient to refute that opinion. Although the route pursued by the missing ships was still too doubtful. to have taken the least possible advantage of the three stations, where parties from them appeared to have touched, it cannot be denied that a line drawn from the one to the other continued onwards would lead directly up the Wellington Channel, and afford an amount of encouragement to search for them in that quarter, which neither Melville Island nor Cape Walker could hold out to persons searching in the direction of those places. Mr. Penny resolved to have the coast thoroughly examined, north and south of Cape Spencer; and, with this object in view, he gave orders to keep in its neighbourhood during the night.

0'0

bli

alr

us.

to

floe

sec

The

mod

cou

the

it a

ped

orde

Tra

ship

WOO

Ca. V. longing to the ere for a conone to dissent en at a period ampments was shore of the that the party eating from a reat distance.

HIPS.

lost. The fact e Riley, while it, was almost ough the route too doubtful, vantage of the em appeared to at a line drawn onwards would nel, and afford ch for them in Island nor Cape earching in the

ny resolved to

north and south

ect in view, he

ood during the

27th. - After a heavy fall of soft snow, last night and this morning, we had rather a strong breeze from S. W., which resolved into squalls as the snow cleared away, and the sky began to appear between the drifting clouds. The sky only appeared for a few hours between eight and eleven o'clock, after which it became overcast with dense blue clouds, casting their gloomy shades upon the already too gloomy appearance of everything around

After plying for three hours, in the direction of and to the southward of Cape Spencer, we got hold of a floe fixed in a bay between it and Beechey Island, and secured the ships to it at eight o'clock in the morning. The "Felix," under the command of Sir John Ross, and the Expedition from the United States, were moored to the same ice. Mr. Penny detailed an account of yesterday's proceedings to the commanders of those vessels, and sent a party, immediately that the ships were moored, to Beechey Island, to examine it as carefully as possible.

The party was composed of all the officers of our expedition, except the chief mates, and it was under the orders of Mr. Stewart, commander of the "Sophia." Traces were found, to a great extent, of the missing ships; tin canisters in hundreds; pieces of cloth, rope; wood in large fragments and in chips; iron in numerous fragments where the anvil had stood, and the block which supported it; paper, both "written" and "printed," with the dates "1844" and "1845:" sledge marks in abundance; depressions in the gravel resembling wells, which they had been digging; and the graves of three men who had died on board the missing ships in January and April 1846. On the epposite page will be seen a rude representation of the monuments, with their respective epitaphs.

One of the party was despatched with the intelligence of all this to Mr. Penny, who immediately came ashore, accompanied by Sir John Ross, Commander Phillips, Commander De Haven, Lieut. Griffiths, and the remaining officers of the several expeditions.

These were unequivocal proofs that the missing ships had spent their first winter in the immediate vicinity of Beechey Island. A finger-post was picked up, which we at once supposed had been made use of to direct parties to the ships during winter, if they should happen to have lost their way in a snow storm. Captain Parry adopted the same precautions around his winter quarters at Melville Island, and it is not improbable some of the posts may be found after a lapse of thirty years. Our ideas were that the ships had wintered in a deep bay between Beechey Island and Cape Riley, which we called "Erebus and Terror" Bay. Immediately adjacent to the supposed position

1850.


ood, and the written" and .845:" sledge ie gravel redigging; and on board the 346. On the resentation of

pitaphs. th the intellinediately came s, Commander ieut. Griffiths, ral expeditions. ne missing ships nediate vicinity vas picked up,

made use of to winter, if they n a snow storm. autions around I, and it is not e found after a

e that the ships Beechey Island bus and Terror"

apposed position



th

br

the

sec

ren

on

tati

but

hav

lige

Was

tha

reco

not

of the ships, we found the site of a large store-house and work-shop, and smaller sites which were supposed to have been observatories and other temporary A great number of coal-bags containing erections. patent fuel in small quantities were found scattered in the vicinity of the sites of these erections, and several pieces of canvas, such as is often used about the deck of a man-of-war; one of the pieces had the letters The meat-tins were piled T-e-r-r-o-r written on it. up in heaps in the same regular manner as shot is piled up; each had been filled with loose shingle, and when the tiers of a single layer were completed the interstices were also filled up with shingle. In this way several mounds were raised to a height of nearly two feet, and they varied in breadth from three to four Six or seven hundred tins were counted, and vards. many more besides these were dug up and emptied out in search of documents.

A cairn was found on the south-west side of the island, which contained a paper left by Captain Ommanney; but there were no papers found anywhere that had been left by the missing ships. Every precaution was taken to secure a faithful search of the whole island, but the result was the same in all.

The same mystery still shrouded the fate of Sir J. Franklin and his companions. The beach, which c store-house ch were supher temporary gs containing nd scattered in ns, and several about the deck had the letters tins were piled nner as shot is ose shingle, and completed the ingle. In this height of nearly om three to four ere counted, and

vest side of the
eft by Captain
pers found anymissing ships.
ecure a faithful
e result was the

up and emptied

the fate of Sir

abounds in organic remains, such as coral, in highly disintegrated fragments, received impressions of the feet of, I presume, all in his expedition, which it still retains as memorials of many a visit from the lost and the loved. How interesting it would be, to have thence a stereotype of the conversation between boon companions on many a cheerful and quiet walk, and no less interesting would it be to have the plans which the Commanders of the Expedition were wont to con under the clear blue sky, the twinkling stars, the flashing and evanescent Aurora Borealis, and the bright shining moon, of the Polar Regions, during their long, but I hope not dreary, winter. Could secondary limestone but speak, with its abundant remains of animals, which had their existence in epochs of our earth when man was not known, - could the beautiful yellow poppy (Papaver nudicaule), which, on the return of summer caught and pleased many an eye in the missing Expedition, as its representatives in other climates please the mind, could it be but gifted with the power of utterance, - we should have had hosts of witnesses to convey that intelligence to us, which, in the absence of documents, was denied. To us it appeared truly remarkable, that winter quarters had been left without leaving records to shew that British ships had been there, if not also to give an idea of the route they intended to

Po

Sq

sin

La

ing

pro

sear

Ex

very

pursue. Perhaps it was considered that the graves would be evidence enough that they had wintered there; and of their route, after getting clear of winter quarters, they would know so little themselves, depending entirely upon the state of the ice in Barrow Strait and the Wellington Channel, that it would be altogether impossible to leave documents which they could be certain would not mislead parties coming after them. Mr. Penny no longer thought that they had been retreating; and he gave it as his opinion that they used the encampment north of Cape Spencer as a "look out" station for the channel.

A boat party, of which I happened to be one, under the command of Mr. Stewart, was sent down to examine Cape Ricketts, Gascoyne Inlet, and the intermediate line of coast, with discretionary power to continue the search beyond Cape Ricketts, if any traces should be found there to encourage us farther to the eastward.

At three o'clock in the evening we left the ships, and proceeded eastward until we reached Cape Riley, where we landed, and found traces of the missing Expedition, as well as papers that had been left there by H. M. ships "Assistance" and "Intrepid," the "Albert," and the two American ships, the "Advance" and "Rescue." The following is a copy of the paper left by Captain Ommanney of H. M. S. 'Assistance."

D.

Снар. Х.

t the graves

had wintered

lear of winter

themselves,

f the ice in

nannel, that it

ve documents

nislead parties

onger thought

he gave it as

ment north of

or the channel.

ed to be one,

was sent down

Inlet, and the

etionary power

Ricketts, if any

rage us farther

e left the ships,

ned Cape Riley,

s of the missing

l been left there

"Intrepid," the

owing is a copy

ney of H. M. S.

"H.M. Arctic Searching Expedition.

"This is to certify, that Captain Ommanney, with the officers of H. M. ships 'Assistance' and 'Intrepid,' landed at Cape Riley on the 23rd of August, 1850, where were found traces of an encampment; and collected the remains of materials, which evidently prove that some party belonging to H. M. ships have been detained on this spot. Beechey Island was also examined, where traces were found of the same party. This is also to give notice that a supply of provisions and fuel is deposited at Whaler Point, Port Leopold. H. M. ships 'Assistance' and 'Intrepid' were detached from Captain Austin's Squadron off Wolstenholme Island on the 15th inst., since when they have examined the north shores of Lancaster Sound and Barrow Straits without meeting with any other traces. Captain Ommanney proceeds to Cape Hotham and Cape Walker, in search for further traces of Sir John Franklin's Expedition.

"ERASMUS OMMANNEY,

"Captain.

"Dated on board H.M.S. 'Assistance,' off Cape Riley, this 23d August, 1850."

After examining the papers left by the ships, we continued our route eastward along the coast, landing very frequently. Immediately eastward of Cape

Riley three white hares (Lepus glacialis) were seen. and one of them was shot. The antlers of the rein. deer were found, but none of those animals, or their recent dung, could be seen. On arriving at the ships next day, the hare was put into the scales, and found to weigh eleven pounds, which was rather remarkable, when compared with the scanty vegetation upon which these animals have to subsist. I suppose they have to seek it over a wide extent; which, since they are not very numerous, is a compensation for its The small proportion of the juices of Arctic plants renders them much more nutritious. when taken into the stomachs of animals, than they would prove to be in a warmer and a more humid climate.

When we were off Gascoyne Inlet, we observed H. M. ships "Resolute" and "Pioneer" coming steaming up Barrow Straits, within a few miles of the land; and as it would take us but little out of our way to go on board, the boat was directed so as to cut them off. As we approached the ships every eye was intent upon us; the boat might readily have been recognised as one of the boats of the "Lady Franklin;" but then, how could this be, since we had been lost sight of off Cape York in a calm, far behind the advancing ships. If there were conjectures with respect to the boat, there were still

A STATE OF

an wa end de

fir

23

rej

tha

ha Str sho wh

> In me on cor

ful

s) were seen, of the reinmals, or their g at the ships les, and found er remarkable, etation upon I suppose ; which, since ensation for its the juices of ore nutritious, als, than they a more humid t, we observed neer" coming a few miles of out little out of s directed so as the ships every tht readily have of the "Lady is be, since we k in a calm, far here were con-

there were still

more with respect to her crew; and I am certain it occurred to some of the officers, that there were among us persons belonging to the missing ships. In a short time we got on board, and reported to Captain Austin our proceedings since we had parted company off Cape York, not excepting the discovery of the "winter quarters" of the "Erebus" and "Terror" at Beechey Island, and their encampments northward of Cape Spencer. The discovery of the first traces of the missing ships at Cape Riley, on the 23rd of August, by Captain Ommanney, was also reported, and a copy of the paper deposited by him at that place was read. The position of the "Assistance" and the "Intrepid," to the eastward of Cape Hotham, was given as correctly as we knew; and to the enquiries which Captain Austin made respecting the depth of water close along the land, lest he should have to approach it in keeping clear of the ice in the Straits, we replied that he must not venture near the shore where the land is very bold, any more than where it is low and jutting out into the water, for the water shallows at nearly the same distance from both. In proof of this, we mentioned (or could have mentioned) that one of the American ships had been on the ground two or three days previously. After conveying this intelligence, which must have been full of interest to them, we left the "Resolute," and

re

ice

it.

too

the

vie

qui

the

spit

enti

qua

beer

mid

in I

nor

The

to s

landed at Cape Ricketts, which was closely examined down into Gascoyne Inlet, without finding a single trace of the missing ships; whereupon, Mr. Stewart resolved upon returning to the ships.

August 28th. - At one o'clock in the morning we embarked at Cape Ricketts, and after struggling with the ice and the wind for four hours, we arrived at the ships in Union Bay, where we found H. M. S. "Pioneer" aground, about a quarter of a mile from the north bluff of Beechey Island. This name was given to the bay, between Beechey Island and Cape Spencer, to perpetuate the day on which so many of the ships met in the vicinity of the "winter quarters" of Sir John Franklin's Expedition. There was a smart breeze from the northward, which cleared a good deal of the loose ice out of the Wellington Channel; but as it had veered round from west to north, it brought a large quantity of ice into Union Bay, which beset the ships, until the next change of tide took it clear of the fixed ice in the bay, and then the wind drifted it south of the north bluff of Beechey Island.

From the edge of the ice in the middle of the Wellington Channel to Union Bay there was open water, and as the wind swept round Cape Spencer it brought a short sea into the bay, which was breaking up the edge of the fixed ice in it, where the

sely examined anding a single Mr. Stewart


e morning we ser struggling ars, we arrived bound H. M. S. of a mile from this name was land and Cape

rhich so many the "winter edition. There, which cleared he Wellington

from west to ice into Union next change of e bay, and then luff of Beechey

middle of the there was open Cape Spencer nich was breaktit, where the ships were moored. Mr. Penny thought a favourable change would be wrought upon the ice in the Channel by what appeared to be such a suitable wind; and with the view of being present if it should open, he ordered the ships to be cast loose and sail to be made. It was remarkable with what ease and readiness the "Lady Franklin" left the edge of the ice, although the wind was almost at right angles with it. The "Sophia" had much less freedom in this respect than the "Lady Franklin;" however, she too succeeded in getting under weigh with very little trouble, and, I have no doubt, much to the astonishment of the whole searching squadron, for probably there was not a ship among the whole fleet that could vie with the two little vessels in our expedition in quickness of sailing and dexterity of evolutions among These remarks are ostentatious; but in the ice. spite of any such impeachment, the builders are entitled to all that has been said with respect to the qualifications of the vessels on which their skill had been so successfully bestowed.

After proceeding to the westward as far as the middle of the Wellington Channel, we found the ice in Barrow Straits still in contact with the ice in it, nor were there any chances it would open out soon. The ice in the channel itself continued fixed from side to side, and with the exception of a few fragments



314 COMMUNICATE WITH THE ASSISTANCE.  $C_{II, X}$  that drifted out of it, the previous week seemed to have altered it very little.

August 29th.—At eight o'clock in the morning, a boat was sent to H. M. S. "Assistance," which was seen beset to the westward. The object of this was to communicate to Captain Ommanney the results of our explorations northward and southward of, and on Beechey Island. Mr. J. Stuart of the "Lady Franklin" was one of the party. After going with the boat as far as the open water permitted, the party were seen hauling it out of the water, and then having left it on the ice, they proceeded, on foot, towards the ship.

Before noon, the wind vecred to the westward, and threatened to bring the ice in Barrow Straits around the ships, a circumstance which was not, by any means, to be desired. To avoid as long as possible getting beset, we stood to the eastward, and at four o'clock in the evening we again entered Union Bay, where we found the other ships almost as we had left them.

There was a good deal of snow falling, and the wind blew rather keenly from about W.; the sky was overcast with the snow, and with very gloomy and surly-looking clouds. There was a little anxiety respecting the boat party, but no dangers were apprehended so long as the wind kept following them on their return. They could launch the boat from

dii

of

th

an

out

1850.

ek seemed to

he morning, a
e," which was
t of this was to

e results of our of, and on Bec-

ady Franklin"
with the boat

party were seen having left it

owards the ship.

the westward,

Barrow Straits

as long as pos-

eastward, and at entered Union

ips almost as we

falling, and the ut W.; the sky ith very gloomy as a little anxiety dangers were ap-


t following them

one lane to another over the ice, and in such cold weather, the exercise would keep them warm.

August 30th. — The boat party returned from II.M.S. "Assistance," and reported that her tender, the "Intrepid steamer," had sustained some serious damage about the stern post. There had been very severe pressure among the ice off Barlow Inlet, where the ships were lying. Mr. Stuart says they saw a great many bears in the channel, some of which they could have shot very easily, but the circumstance under which they were placed, were such as rendered sport impossible, it being quite enough for them to accomplish their journey in such exceedingly bad weather. Before coming so far as Union Bay, they went on board one of the U.S. ships, which was lying northward of Cape Spencer, where they received refreshments, and were very kindly treated.

Mr. Stewart, Commander of the "Sophia," and Mr. Goodsir accompanied by a party from H. M. ships "Resolute" and "Pioneer" went on a journey in the direction of Caswall's Tower, but the extreme violence of the weather,—constant snow and sleet,—was more than reason enough for returning after they had gone half way. Traces were found by them of sledges, and of excursion parties from the missing Expedition.

Beechey Island was examined again and again without making any new discoveries. A party went to



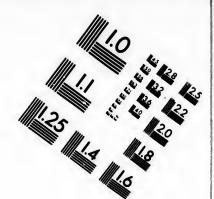
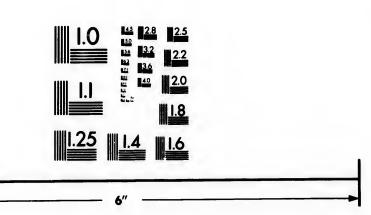


IMAGE EVALUATION TEST TARGET (MT-3)



Photographic Sciences Corporation

23 WEST MAIN STREET WEBSTER, N.Y. 14580 (716) 872-4503

STATE OF THE STATE



the cairn on the S. W. bluff with picks and shovels. and with them they dug up the soil as far as it was practicable, thinking that cylinders containing papers might be found buried therein; but still the results were exactly the same. It was suggested to have the graves opened, but as there seemed to be a feeling against this really very proper and most important step, the suggestion was not reiterated. It would have been very interesting to have examined into the cause of death; it is very probable there would be no difficulty in doing this, for the bodies would be found frozen as hard as possible, and in a high state of preservation in their icy casings. The graves, as will be seen from the inscriptions, were opened and shut when the frost must have been intense; hence the bodies would then become quite hard, and if the snow about the graves should sink into them after thawing had commenced, the greater coldness of the soil underneath the surface would congeal the percolating water, and form a perfect icy casing, which, at a depth of even a single foot, would defy the action of the sun throughout the whole summer. It is very improbable they died of scurvy; indeed, it is almost impossible that this disease could have appeared in the Expedition at a period so early as to prove fatal to those first attacked, - on the first days of January. Suppose the disease was scurvy, I think the least

UP. Снар. Х. and shovels, far as it was taining papers till the results ed to have the o be a feeling nost important ted. It would mined into the here would be odies would be in a high state The graves, as ere opened and intense; hence te hard, and if into them after coldness of the ongeal the pery casing, which, d defy the action mer. It is very eed, it is almost

nave appeared in as to prove fatal days of January. I think the least

space of time in which it could have destroyed life, where such measures would be adopted to retard its progress, could not be less than three months, and in that case it must have appeared in the Expedition so early as the end of September, - two months after the whalers had brought despatches from Sir John Franklin, and only five months after they had left England. The cause of Braine's death, which happened in April, might have been scurvy supervening upon some other disease. The first two deaths had probably been caused by accidents, such as frost bite or exposure to intense cold in a state of stupor, or to diseases of the chest, where there might have been some latent mischief before leaving England, which the changeable weather in September and October rekindled, and the intense cold of November and December stimulated to a fatal termination.

## CHAP. XI.

sle

80

sta

exc

gre

Cy

ver

Ril

lane

dan

occi

com

floa

intr

mul

of t

fect

The of

occu

of f

PASSAGE FROM BEECHEY ISLAND TO ASSISTANCE BAY.

Prospects of getting clear. — Fossils. — Character of the Land. — Red Snow. — Character of the Bottom in Union Bay. — Dredging. — Ships leave Union Bay. — Party at Cape Spencer. — Open Water to the Northward. — Birds and other Animals. — Whales. — Rapid Tides at Cape Spencer. — Direction of the Tide. — Young Ice. — Fixed Ice in the Channel. — Sailing Vessels in Bay Ice. — Capturing Seals. — Seals futtest in Winter. — State of the Ice in the Channel. — Plying Northward. — Prospects. — H. M. Ships beset. — Plying Westward. — Arrestea by the Ice. — Griffiths Island. — Arrangements for future Proceedings. — Attempts to reach Cape Walker. — Meet the "Felix."—A School of Walruses. — Habits of the Walrus. — Difficult Navigation. — A dark Night. — Danger of getting beset. — Getting out of a Lee Pach. — Dropped Anchor.

September 4th.—The weather was very stormy during the four previous days; the wind prevailed up Barrow Straits, and set the pack in it closely together, westward of a line direct from Cape Ricketts to Whaler Point. Union Bay was full of ice, and, for fear of pressure, we cut a dock, and hauled the ships into it. It was quite impossible to get out of the harbour, and to proceed to the westward was still more so. It appeared to be very doubtful when the ice would clear away from the land, and upon these doubts our hopes and fears rested continually. The temperature

of the water never rose above 30°, and that of the air was rarely above  $+32^{\circ}$ , but it was often down to  $+27^{\circ}$ . On several occasions the snow, soft and sleety when it fell, became frozen over, and connected the pack ice firmly together on the surface, so that one could walk over it with tolerable safety.

Beechey Island was often visited, although the state of the weather rarely permitted of longer excursions. Geological specimens were obtained in great abundance. Favosites, Encrinites, Catenipora, Cyathophyllum, Porites, and Fucoid impressions were very common forms of organic remains. At Cape Riley, and also on Beechey Island, Favosites gothlandica was found almost everywhere in great abundance, but especially at the latter place, where it occurs in situ. It has a beautiful sort of honeycombed structure, and some of it is so light that it floats in water for a minute or two after being newly introduced.

Among the loose shingle, where there were accumulations of finely divided calcareous rock in the form of tertiary deposits, bivalve shells in a free and perfectly detached state, could be picked up in baskets-ful. They were on the surface, and also in the substance of the deposits, and the elevation at which they occurred varied from the level of the sea to a height of five or six hundred feet. They appeared on the

ISTANCE BAY.

f the Land.—Red
-Dredying.—Ships
Open Water to the
tles.—Rapid Tides
Young Ice.—Fixed
of Ice.—Cupturing
Ice in the Channel,
thips beset.—Plying
Island.—Arrangech Cape Walker.—
Itabits of the Walrus,
nger of getting beset,
hor.

together, westketts to Whaler and, for fear of the ships into it. of the harbour, is still more so. in the ice would

these doubts our

The temperature

v stormy during

re

fle

by

litt

In

ha

urc

the aft

WO

lat

ma Mg

surface of the mounds, for the reason, that part of the finely divided earthy matter had been removed. cither by rain or melting snow, or by the wind, when in a dry state. The surface of the land, except on the sites of those deposits, was everywhere exceedingly rough, and it proved most destructive to boots This rough. or shoes when one had to walk much. ness arises from the action of snow or rain-water containing carbonic acid, which attacks the softest parts of the rock, and removes it. The water thus charged with lime in solution escapes to the under surface of the fragments of the shingle, whence a portion of it evaporates and leaves a rough coating of earthy matter resembling miniature stalactites. The hollows along the beach, where there had been accumulations of fresh water at an earlier period of the season, although now quite dry, had a thick coating of green filamentous algae. In some of the hollows, especially those that were shallowest and did not contain mud at the bottom, the red snow-plant was found by Mr. Goodsir, encrusting the small stones. there was water in the pools, the bottom had a crimson tinge, which was never imparted to the water; on the dry stones the deep red had faded, but it was again restored on the re-application of water.

The bottom in Union Bay is composed of unpolished shingle, and in this respect it resembles the land. The

321

that part of en removed, e wind, when except on the e exceedingly tive to boots This roughor rain-water ks the softest he water thus the under surhence a portion ating of earthy s. The hollows accumulations of the season. coating of green lows, especially not contain mud was found by stones. When bottom had a mparted to the d had faded, but eation of water. sed of unpolished es the land. The depth varies from the beach outwards; about half a mile from the land, where our ships lay, it was fifteen The dredge brought up sea-urchins and brittle stars (Ophiuridæ) in myriads; sea anemonies, of not very large size, adhering to the fronds of Laminaria; crustaceans of various orders, among which could be recognised the Idotea baffini, Gammarus loricatus, and Entomostraca belonging to the genus Cyclops adhered in thousands to the palmated portion of sea-weed. Fragments of rock, that came from a depth of twelve to fifteen fathoms, were variegated by calcareous incrustations (a Nullipora), of a red and greenish colour, containing perforations which extended into the substance of the rock, and contained fleshy-looking creatures, that could only be detected by breaking up their habitations, and seemed to possess little more of the signs of life than mere irritability. In some of the perforations bivalve molluscs seemed to have taken up their abode, and in one I observed a seaurchin of not more than two lines in diameter. How these creatures were to leave their temporary abodes, after they had become too large for the apertures by which they had entered, was a question which they would find difficult to solve, when it might be too late, and they should be already in their unyielding mausoleum. The mollusc, which resembled the genus Mytilus, might possess a lithodomous character; but it VOL. I. Y

CHAP. XI.

asi

slac

clea

into

whi

oper

not

clear

ther

mas.

two

were

Unio

some appe

west

to p

is certain that the sea-urchin, with its brittle spines, would be quite incapable of working its way through the hard rock. These variegated incrustations were in their turn incrusted by beautiful zoophytes, which have a great resemblance to the genus Eschara, and are spread out in little patches of network of the utmost regularity. There were also Serpulæ in great abundance. Minute algæ, as well as some of the large laminated species, were frequently brought up in the dredge. The former included a beautiful reticulated, three equal-sided, siliceous Diatoma, the frustules of which are about  $\frac{1}{200}$  of an inch in breadth, and cohere by two of the angles, the other angle being free.

There was also another diatoma which resembles in outline the genus Biddulphia, figured by Ralfs in the second volume of the Transactions of the Botanical Society of Edinburgh. It is very minute, but sufficiently large to distinguish the reticulations with a magnifying power of two hundred and eighty diameters. Perhaps the triangular Diatoma is a new and undescribed species.\* The weather appeared a little more settled in the course of the day than it had

<sup>\*</sup> Since writing the above, I have been informed by Dr. Dickie, Queen's Coll., Belfast, that this is the *Triceratium striolatum*, figured by Kutzing in his "Bacillarien oder Diat." taf. 18. fig. x. The other is very probably the *Odontella obtusa*, also figured by the same author.

1850.

brittle spines, way through ustations were

phytes, which

nus Eschara. of network of

so Scrpulæ in vell as some of

nently brought ded a beautiful

Diatoma, the

inch in breadth, her angle being

which resembles

red by Ralfs in

ns of the Botaery minute, but

ticulations with

red and eighty

Diatoma is a new ther appeared a

e day than it had

ormed by Dr. Dickie,

iceratium striolatum,

Diat." taf. 18. fig. x.

obtusa, also figured

been for some time. The sky, which had been densely overcast, cleared up, and beautiful fleeey clouds were spread over it. The wind was variable, but chiefly westerly, and it varied in force from a mere calm up to a three or four knot breeze. As night approached, and the clear and starry sky was open to our view, young ice formed very rapidly on the water around the ships, but fortunately it went off with the tide as fast as it appeared on the surface. The loose pack was also slackening off and leaving room for the ships to get clear. This was owing probably to an influx of water into Barrow Straits during the south-easterly winds, which was now beginning to recede, and although no opening occurred among the ice in the offing, it could not fail close in with the land.

September 5th. - The morning was beautifully clear, and distant objects were remarkably visible; there were hardly any clouds upon the sky, and it was nearly a perfect calm. At an early hour our two ships, and H.M. ships Resolute and Pioneer, were beginning to move, and prepare to leave Union Bay. The American Expedition had left it some time previously. Sir John Ross did not appear disposed to move in the mean time, because he did not think the opening in the ice to the westward sufficiently large to permit the "Felix" In the course of a few hours, to pass through.

however, she was seen coming out of the harbour with all her sails set. At noon the ice closed in with Cape Spencer before the ships got through to the westward. The "Pioneer," with the "Resolute" at her stern, was at the edge of the ice, waiting patiently until a change of tide should open it out. We were immediately to the southward of Cape Spencer, in a space of open water which was generally free from ice, except when the wind brought in large quantities from the westward.

Captains Penny and Stewart, and a party from the "Lady Franklin," went ashore to Cape Spencer, to have a view of the ice in the channel, and in Barrow Straits. They ascended to the top of it, which is about seven hundred feet above the sea level. Open water could be seen northward of Cornwallis Island, and of an impenetrable barrier of ice in the channel. Drifting ice was clearly discerned in the water, and also an island completely surrounded by water. The refraction was very powerful at the time, otherwise objects at such a distance would be invisible beneath the horizon. The barrier of ice in the Wellington Channel would make the atmosphere over it highly refractive of rays coming from open water beyond it, where the atmosphere would be of less density than over the The island appeared to be to the westward of the northern limit of the western boundary of the of the harbour ice closed in got through th the "Resoge of the ice, de should open the southward n water which when the wind westward. d a party from Cape Spencer, channel, and in the top of it, above the sea n northward of netrable barrier was clearly dissland completely ction was very ojects at such a th the horizon. n Channel would hly refractive of nd it, where the ty than over the the westward of

boundary of the

the channel. The water extended beyond it on both sides, and, as far as persons could ascertain at such a great distance, there appeared to be no ice attached to it in any part. This discovery of the existence of open water beyond the ice in the Wellington Channel, enabled us to account for the flocks of ducks that had been seen flying down the channel during the preceding week. They might truly be said to have been on a passage, for I do not believe that any of them ever attempted to alight on the water near Beechey Island, and it is very probable that they came from the water we had now seen. We had already observed white whales and narwhals making the best of their way south, close along the land. On the evening of the 27th of August especially, while we were on an excursion to Cape Ricketts, white whales were observed keeping close along the land, and moving rapidly to the eastward. Previous to that time we had seen them, moving now one way, and now another; but since then, every one, without exception, that has been seen, was observed moving down the Strait in the direction of Lancaster Sound. connection with white whales, Mr. Petersen has informed me, that they pass to the southward, in the month of October, so close along the coast of West Greenland, that they are taken in nets attached to the land, which the settlers and the natives lay out

for them, and in such numbers, that two or three hundred are generally caught every season at each of the settlements. He says, that one continued stream of these beautiful creatures are seen pouring southward for whole weeks towards the close The reason he assigns for their apof the season. proaching so much nearer the land in the decline of the season than early, is, that they may clude the vigilance of their enemies the swordfish, which one sees very frequently in Baffin's Bay and Davis Strait after the ice clears away, but scarcely ever when I believe the reason is a correct there is icc. one, although it may appear strange that so many creatures should, year after year, be forced to make such "détours" to avoid the capricious gambols of an allied genus. When we observed them close to the land on the evening of the 27th of August, the ice in Barrow Straits was but a few miles from us, and no grampuses were seen since we entered Lancaster Sound, except two on the 22nd of August. Perhaps there may be some better reason for the habits of this creature, and the routes which it follows. They may depend upon greater facilities being thus afforded to them in finding their food; for it is well known that the young of several kinds of fish seek shallow water at certain periods of their growth. At the same time, it is remarkable what dread even

O an ele

> sa: th

wh sea alo

the the for

we

wh the san

wh

o'cl As

Ho dec

in

1850.

two or three eason at each ne continued re seen pourrds the close for their apn the decline may clude the sh, which one d Davis Strait ly ever when is a correct that so many

orced to make us gambols of them close to f August, the miles from us, entered Lannd of August.

reason for the which it follows. ties being thus

; for it is well ds of fish seek ir growth. At

hat dread even

the common Greenland whale has of the swordfish or grampus. I recollect, one beautiful morning in October, when hundreds of huge whales, both young and old, were enjoying themselves in their native element, and were often seen leaping out of it like salmon, and falling with a thundering noise as if they had nothing to fear, a "school" of swordfish were observed in the offing, and in less than half an hour the whales were on their flight, and far out of our sight. The course northward, which the white whale follows, is along the ice early in the season, while in October it takes southward, close along the land. It is very doubtful whether those we saw in the channel had been in the water on the other side of the barrier, whence we believed the birds had been migrating into warmer regions At all events; both birds and for the winter. whales are apprised of the return of winter about the same time, and receive their summons from the same unerring hand, to depart from the ground which they occupy only for two or three months.

The party returned from Cape Spencer about four o'clock, and reported that they had seen H. M. ships Assistance and Intrepid, beset in the ice off Cape Hotham; the two U.S. ships were seen from the decks of our ships, seeking their way among the ice in the same direction as the "Assistance" and her

the

ası

the

pec

wh

wat

Thi

onc

the

the

ren

rem

that

it l

twe

did

reas

of

five

Car

8am

tender. The "Resolute" and the "Pioneer" got clear of the ice as it opened out at five o'clock, and then they steamed away to the westward after the "Assistance."

The evening was calm, consequently we could not advance in any direction without using our boats, and with them we were able to do very little. we were abreast of and close to Cape Spencer. tide was sweeping round it, and carrying a quantity of heavy ice, in the form of floes and hummocks, along with it. Among this ice the ships were caught, and hurried along, at the risk of being brought with crashing vengeance into the face of a perpendicular wall of ice, thirty to forty feet high, which recent pressure had raised upon the level beach. They were often observed whirling round, shooting ahead and astern, now just about to run bow foremost into the enormous pile on the beach, now going after the broadside, in the direction of grounding hummocks, which were sufficiently high above water to destroy bulwarks, stern frame, and boats' davits, or even to carry away the bowsprit. To say the least of this, I do not think that ships could have been extricated from the position which ours passively occupied for two The counter of the "Lady Franklin" was carried within a hair's breadth of a mass of ice that was taking the ground, although there were seven fathoms water, and in less than five minutes she

1850.

we could not our boats, and a. At 7 P. M.

ing a quantity

pencer. The

re caught, and brought with perpendicular

, which recent

ch. They were ting ahead and

remost into the going after the ing hummocks,

ater to destroy

east of this, Ido
extricated from

ccupied for two
Franklin" was

mass of ice that here were seven

here were seven ive minutes she whirled round with the rapidly moving ice, until her bow was almost in contact with the ice on the beach. Her bowsprit, and all that appertained to it, would have gone to pieces in a moment in the face of these white icy cliffs. I am sure some of us, even those who had often witnessed the icebergs rifting asunder, were contemplating how to escape, when the crashing began that was every moment expected. At length we got hold of a large floe, which dragged us along until the space of open water north of us widened, and we got clear. This happy event occurred at 9 P.M., after which sail was immediately made, and in a few minutes we were once more clear of the ice.

As a question may probably be raised, from the direction in which the ships were carried, with the view of ascertaining the direction of the current, we need have no hesitation in making a few remarks in connexion with it. It will be observed, that Barrow Strait was full of ice, and that at noon it had come to the eastward, until the space between it and Cape Spencer became filled up. It did not fill up Union Bay at the same time, for the reason that there must have been a rush of water out of it, as it has no outlet to the eastward. At five o'clock in the evening, the ice eased off from Cape Spencer, and moved to the westward, and at the same time the current swept rather rapidly along this

most prominent part into the Wellington Channel. where it became comparatively slow. Presuming the flood tide to come up Lancaster Sound, and up the Wellington Channel, from Barrow Straits, the ice pressing upon Cape Spencer would be shifted westward by the advancing tide, and after a part of the water sweeping round Cape Riley had filled Erebus and Terror Bay, and then Union Bay, it would advance northward along Cape Spencer into the channel, carrying a quantity of ice from the edge of the pack, and inclining to draw the whole pack opposite the entrance of the channel into it. The ice pressing upon Cape Spencer and Cape Riley will shift westward, and the ice in the entrance of the channel northward, by the flood tide, and of course the opposite will obtain with the ebb. In seeking a passage to the westward from Beechey Island, if there is no wind, the tide to set a ship at liberty at Cape Spencer, will fix her in the middle of the channel.

After getting into the channel, our first object was to reach the fixed ice, and as there was a gentle northerly breeze, there was little difficulty in accomplishing this so far; but to get hold of it was impossible, for a large quantity of young ice had been carried against it, through which all our efforts to take the ships completely failed, and at midnight we were

w di in

> ha be the

ship

never water

appe and or tl

of the whice Area

two

bein desc stan

the

on Channel, resuming the and up the raits, the ice shifted west-a part of the filled Erebus ay, it would cer into the

into it. The I Cape Riley he entrance of tide, and of the cbb. In from Beechey

to set a ship at

n the middle of

m the edge of

e whole pack

first object was
e was a gentle
lifficulty in achold of it was
ang ice had been
ur efforts to take
idnight we were

closely beset among an accumulation of young ice, which the advancing pack had squeezed up. Our distance from the fixed ice was every moment becoming less, and ultimately we ran out a warp to it, and secured the ships. It was not necessary to have warps out then, but it was believed they would be required when the tide changed. As danger to the ships was apprehended from pressure between the pack and the fixed ice, the rudders were unshipped and slung across the stern.

When young ice is forming on an extensive sheet of water, bounded on the one side by the land or by fixed ice, and on the other by loose ice, it is never permitted to cover the whole extent of the water, when the distance between the two ices is increasing; because new openings are continually appearing among it, throughout its whole surface, and principally on the side that is next the fixed ice or the land. Again, when the distance between the two ices is diminishing, the young ice on the surface of the water begins to overlap, and to emit a sound which resembles that of distant cascades, and to the Arctic voyager it becomes exceedingly disagreeable, being a species of monotony of the most tiresome The ship is generally brought to a description. stand by it, and should it continue for six long hours, the whole period of an ordinary tide, the sound is

in

po

fol

and

tw

bel

get

afte

will

able

in a

ner

crev

not

as audibly impressed upon one's ears at the end of such a long spell, as it was at the commencement.

September 6th.—Towards morning the wind shifted to the S. E., and began to increase gradually, for it had nearly died away at midnight. The sky was still very clear, and objects at a distance could be seen very distinctly. The ships which went to the westward in the direction of Cape Hotham yesterday. were beset a few miles beyond the middle of the channel, so that the ice must have closed in about them a little sooner than with us. This is what one might look for in the middle of the channel, where only a slight motion of the whole pack in Barrow Straits would be required; and it would happen soon after the tide began to flow westward, in which case, the ships there would have been beset between seven and eight o'clock.

At half-past three or at four o'clock in the morning the ice eased off, and before another four hours had expired, we had at least three miles of open water along the edge of the fixed ice. This moving to and fro of the pack proved very useful in destroying the young ice. We were often glad to see the pack advancing upon it, and throwing it into heaps, after it had proved such a serious encumbrance to us. Among young ice the efforts of the crews to extricate their ships very rarely succeed, especially in calm

weather, for boats cannot tow among it and nothing

1850.

it the end of

encement.

wind shifted

adually, for it

e sky was still

could be seen

t to the west-

am yesterday,

middle of the

losed in about

his is what one

channel, where

ack in Barrow

ald happen soon

, in which case, between seven

in the morning

four hours had

s of open water

s moving to and

h destroying the

to see the pack

into heaps, after

imbrance to us.

rews to extricate

pecially in calm

can be done by means of lines, there being nothing to lay hold of. It is under such circumstances that steamers, whose propelling power in calm weather is independent of everything extrinsic, except the water at the screw, and a supply of water to the engines, have such a decided advantage over sailing They can advance, independent of wind and tide, so long as the power of the engines can overcome the resistance offered by the young ice, whereas sailing vessels must move passively with it; and if the season is pretty far advanced, it may increase in thickness so much in one night that, supposing a most favourable breeze to spring up on the following morning, they are carried dead to leeward; and after their poor crews have been toiling hard for twenty-four hours, exposed to a temperature far below the freezing point of water, they may be getting clear when the wind is dying away, and then, after a few feeble strokes of the oars, they are caught as before, and carried helplessly among ice, which

will not so much as afford the pleasure of a comfortable walk over it. When a whaler becomes frozen

in among young ice late in the season, the efforts of

her crew to free her are equivalent to those of the

crew of a sinking ship, although many times they are

not so effectual; and if the young ice formation be

sho

wh

sun

bee

seas

sum

than

come

face

possi

the

entai

tions.

of ass

that

such

reserv

rial;

diatel

are p

compared with the leak, it is not consoling to know that it is hourly becoming worse. Every day shews a marked diminution of temperature, and thereby the tendency to form young ice is increasing. With the fear of being caught among the young ice and held in its teazing grasp, it need not be wondered that we kept hold of the fixed ice, by the asistance of which we defied its utmost efforts to receive us within its influence.

At noon the wind increased to a strong breeze, and the sky became overcast with a misty haze, which obscured the land on both sides of the channel. It was that disagreeable lurid haze through which the sun can be discerned with difficulty in a large bright spot, which dazzles the eyes of the beholder. The temperature of the water was  $29\frac{1}{2}^{\circ}$ , and that of the air  $+36^{\circ}$  to  $+32^{\circ}$  during the southerly wind; but it had been so low as  $+27^{\circ}$  some days previously.

The ice closed up the open water by the return of the tide, but large angular openings were still found among the floes, at the junction of the loose with the fixed ice. In these openings there were some large seals, one or two narwhals, and the same number of white whales, which had not yet taken their departure to the southward. Large flocks of ducks and brent geese were seen flying southward in the morning, when it was clear. A boat from the

1850.

ling to know ry day shews and thereby asing. With

CHAP. XI.

oung ice and be wondered he asistance of seive us within

strong breeze,
a misty haze,
of the channel.
ough which the
a large bright
beholder. The
and that of the
y wind; but it
previously.
y the return of

y the return of were still found the loose with here were some and the same I not yet taken Large flocks of

ng southward in

A boat from the

"Lady Franklin" seemed to be very eager in attempting to capture some of the seals, several of which Mr. Petersen and others had shot, but unfortunately, they sank before the boat could get up to them. One or two, however, were obtained by means of great expertness in rushing in after the shot had been fired. Mr. Petersen says this tendency which seals, shot during summer and autumn, have to sink, is owing to the diminution of their fat as summer advances. Seals shot in spring do not sink, because they are much fatter then than at any other season of the year. It seems, then, that winter is the summer season of the seals. This is nothing more than one might expect, for during winter they never come up on the ice, and to avoid the cold at the surface of the water, they remain underneath as long as possible; the result of this is a languid condition of the respiratory functions, which, to a certain extent, entails the same condition in the other excretory functions. Their food is not less abundant, and the process of assimilation is equally active, and the only thing that seems to be wanting to complete the harmony of such a perfect combination of circumstances, is a reservoir for the surplus of highly carbonized material; and this, too, we find in the fat deposited immediately beneath the skin. The same circumstances are peculiar to all the amphibious mammalia in the

The wind continued during the whole Arctic Seas. afternoon, and as midnight approached, its fury had There was snow and rain, and dense not abated. blue and angry clouds drifting rapidly before the Everything to constitute a complete storm was present, except the roaring waves, and they were kept more tranquil than we could have wished, for the sea was almost everywhere covered with ice.

September 7th.—As morning advanced the S.E. wind died away, and before noon it was a perfect calm. The weather was very thick, and occasionally there was rain, which changed the appearance of the ice around Our prospects of getting northward were very doubtful, for the ice in the channel was still holding on; and although in some parts it was considerably decayed, still we had fears it would weather out this season in its present position.

The loose ice moved off from the fixed ice, and returned to it again under the influence of the tide. It was wonderful to see a heavy floe moving northward against a smart breeze that came down the channel in the evening; however, this only continued for a short time, when the tide changed, and the whole pack was drifted to the southward by the combined agency of both wind and tide. It was fortunate that we managed to keep the ships at the fast ice, for had they once become fairly en116

ha an

do and

and tim abo

acro

of drif out.

cros of t poss

this wise

of a

then we .

ng the whole , its fury had n, and dense ly before the mplete storm and they were e wished, for with iee. d the S.E. wind ect calm. The ally there was the ice around ward were very as still holding as considerably veather out this fixed ice, and nce of the tide. moving northcame down the this only conde changed, and southward by l and tide. It keep the ships

come fairly en-

Снар. ХІ.

tangled among the loose pack which was cemented firmly together by bay ice, I do not believe all our force could extricate them; and, as a matter of necessity, we would drift with it, not only out of the channel, but Barrow Straits and Lancaster There were spaces in the fixed ice where the action of the sun, through accumulations of water, had made distinct openings into the sea beneath, and some of them were sufficiently large to form docks for the ships. When a number of these spaces occurred in a line they frequently communicated, and in this way large sheets of ice became detached, and went away drifting before the wind. At one time, an extensive fissure was observed running about a quarter of a mile into the floe stretching across the channel, and, as we were on the lee side of this detached fragment, it was clear we must drift with it to leeward. Lines were instantly run out, and, by means of a small plank, the fissure was crossed, and our anchors were secured in the free edge of the ice which still remained fixed. It was hardly possible, however, to hold on with a floe a quarter of a mile in breadth across the ships' bows, and on this account the lines had to be slackened out, otherwise the increasing strain would soon have snapped them in two. This was a critical moment, and, as we were just expecting to have to slip, the drifting VOL. I.



floe split across at right angles with the fissure which at first detached it, and an opening occurred within a few yards of the ships, which permitted them to pass through, and haul up to their ice-anchors.

Towards evening, the wind down the channel increased, and began to drift large floes from the edge of the fixed ice into Barrow Straits. was very encouraging, although it was hardly general from side to side of the channel. It commenced on the east side, and wrought a most effectual change in the course of a few hours. About six miles eastward, the free edge of the ice came to a point, whence it led away N. several miles, and then inclined westwardly, where a widening fissure was all that could be seen from the crow's nest. This was a sufficient indication that an extensive sheet was just about to be detached, and it was looked upon as one of the most favourable circumstances that could happen. The rudders, which had been in the slings across the ships' sterns for nearly two days, were shipped, and the ships were cast loose and all sail set. It was as much as they could do to carry the top-gallant sails. Our course was eastward until we reached the point of ice, after which we commenced plying northward, between a fringe of ice which still held on to the land on the east side of

in

th

tn

its

for

WC

the

we

app mis

obs

n the fissure ning occurred ich permitted to their ice-

the channel

EL. CHAP. XI.

loes from the Straits. This s hardly gene-It commenced ffectual change six miles eastne to a point, iles, and then ng fissure was y's nest. This extensive sheet it was looked circumstances ich had been in early two days, st loose and all uld do to carry was eastward after which we een a fringe of the east side of the channel, and the ice which appeared to have left its original position in the middle of the channel but an hour or two previously. Cape Bowden could be seen quite plainly; and it was evident, to all in our Expedition, that a few hours of such a favourable wind as we then had would enable us to ply up abreast of it. The detached floe was soon weathered, and then the edge of the fixed ice was attained. The knowledge that there was open water beyond this barrier, and at no great distance, assisted the eyes of the commanders, who said that they saw it from the crow's nests. Captain Stewart told me that he saw it as plainly as ever he had seen water From this we had reason to believe in his life. that the barrier had been reduced to a breadth of twelve or fifteen miles, taking into account the assistance of refraction.

After reaching the fixed ice, we stood across along its edge to the westward, thinking an opening might be found in it leading northward. The breeze still continued to encourage our expectations that a disruption would happen, which might favour us in seeking up the channel. The sky was very clear, although there were a few clouds upon it, and the horizon all round appeared to dip beneath it without impediment from mist, or any condition of vapour to render vision obscure, or prognosticate anything but good weather.

ch

Pe

CO

an

the

cai

Inl

"H

of

Ca

ope

of i

be

Car

reti

The barometer was 30.38, having risen almost steadily for four or five days previously, and the temperature of the air was down to  $+23^{\circ}$ , and that of the water  $29\frac{1}{4}^{\circ}$ .

September 8th. - After arriving at the west side of the channel, having examined the edge of the ice from side to side without finding any opening, and expecting that a second large floe would come out as the first did, we stood back again to the opposite side, which we reached in the morning, but found no opening, nor sign of one that might encourage hopes of getting through. The wind was beginning to fall, and clouds were spread over all the sky; the temperature of the air was +24°, and of the water In spite of the strength of the wind and the 290. agitation of the water, which from the force of the wind was considerable, young ice formed on the surface of the water to a great extent, and assumed the well-known form of "pancake" ice, which the wind was continually drifting to leeward. The ship's bows were encrusted with ice, and the rigging of the bowsprit was fantastically fringed with pendant icicles, which appeared like so many rows of frightful teeth moving furiously over the surface of the water, and ready to seize any unfortunate thing that might come within reach of their horrid grasp.

As far as the shores of the Wellington Channel

1850.

isen almost ly, and the 3°, and that

west side of the ice from , and expectne out as the opposite side, ut found no ourage hopes beginning to the sky; the l of the water wind and the e force of the ed on the surd assumed the which the wind The ship's rigging of the with pendant ows of frightful e of the water,

ington Channel

ing that might

had been examined by our Expedition, no creeks or inlets were discovered in them, into which ships could be drawn for shelter from the influence of the drifting ice. We knew of Barlow Inlet, but we had never seen it; however, an eye was kept to it, in case we should be forced to take shelter from the violent action of the drifting ice.

About noon we were again at the edge of the ice where it came in contact with the west side of the channel; and, in the course of the evening, Captain Penny went ashore, and examined a portion of the coast. He erected a cairn, placing a pole in its centre, and deposited a cylinder containing papers relative to the position of the ships, and their mission. The cairn is about twelve to fifteen miles north of Barlow Inlet.

The ice was close at Cape Hotham, where we could see, among the drifting pack, H. M. ships "Resolute" and "Pioneer." The American ships "Advance" and "Rescue" were lying in the entrance of Barlow Inlet, waiting an opening in the ice at Cape Hotham. There was no appearance of an early opening there, as Barrow Straits appeared to be full of ice; and a shift of the whole mass to S. E. would be necessary before a space would be left free at Cape Hotham. In the evening, after Mr. Penny returned from the land, the ships were allowed to fall

to leeward with the main-yards aback; but at times a short tack was made to recover the leeway. Their rudders became so encrusted with ice, that it was almost constant employment for one man with a boat-hook to break it away, to allow of that freedom of motion which is necessary in such an important The temperature of the air then was  $+22^{\circ}$ . part. and of the water 28°. The barrier of ice in the channel did not appear the least disposed to shift its position, from the view Mr. Penny had of it from the hill-top where he erected the cairn. It was really difficult to know what course to pursue. The Wellington Channel seemed to persist in refusing entrance into the sea beyond it. The advanced period of the season rendered the position of sailing ships rather precarious, that of the steamers, however, much less so, for reasons which need not be repeated. It was becoming too clear that we would be forced to relinquish all our ideas of getting north; therefore, an attempt might be made to push westward. To have remained in the channel would be standing still, and it would also be exposing us to the inevitable risk of getting beset, which, for too obvious reasons, we could not be too sedulous in avoiding, if we did not wish to drift helplessly down the country.

an ge

sh

he

Н

the

the

80t

wa

September 9th.—The open water, on the north side of the barrier, in the channel was seen quite clearly,

II. CHAP. XI.

but at times a neway. Their e, that it was a man with a f that freedom an important then was +22°,

osed to shift its had of it from cairn. It was o pursue. The

of ice in the

The advanced osition of sailing amers, however, not be repeated.

would be forced north; therefore, westward. To

be standing still, to the inevitable obvious reasons,

oiding, if we did e country.

on the north side een quite clearly, although there was a misty haze, or a mixture of this with clouds, over all the sky during the whole of this day. We could entertain no hopes of getting into it, in consequence of the rapid formation of young ice, which took place when the wind failed towards midnight. The ice at Cape Hotham eased off to the eastward, and left a passage between it and that The "Resolute" and "Pioneer" were still beset, and they were evidently drifting down Barrow Straits. Their position was unenviable in the highest degree; indeed, it is very doubtful whether we could have got clear with our sailing vessels, had we been similarly situated. The young ice among the pack must have acquired great firmness, and it seemed to offer great resistance to the steamer as she came At length they began to move westward, against it. and this was a pleasing and a sure sign that they were getting clear. From the movements of the "Pioneer" she appeared to be doing all the work, while the "Resolute" submitted to be towed passively behind her.

The ice was hourly becoming slacker at Cape Hotham, and in a few hours after breakfast we had the gratification of seeing that rugged promontory to the eastward of us, as we plied westward along the south shore of Cornwallis Island. There was open water to the extent of five miles along the coast, but

it was covered with young ice, which varied in thickness from the merest film up to an inch. The "Advance" and the "Rescue" were at first ahead of us, but they soon fell astern from their slowness of sailing. The "Resolute" and the "Pioneer" were steaming away ahead; but with the favourable breeze we had, and by choosing those parts of the water where the ice was weakest, we got on so well, that they never increased their distance in the advance of us, and sometimes I thought we were gaining upon them. To the westward of Cape Hotham, we observed a flag pole, and a "depôt," left by H. M. S. "Assistance" a day or two previously. In the afternoon the Americans were out of sight astern. The wind continued to blow from the westward, but about nine o'clock it moderated a little, so that we did not make such rapid progress among the young Had it fallen calm, we should have stuck fast, and then we should have been in the same predicament as the two ships ahead of us were in in the morning - worse, indeed, because we did not possess the same means of helping ourselves.

September 10th.—About nine o'clock in the morning our progress westward was stopped by ice stretching across Barrow Straits from Griffith's Island. A few miles southward of this island, we found H. M. ships "Assistance" and "Intrepid" made

hich varied in an inch. The at first ahead of heir slowness of Pioneer" were avourable breeze ts of the water on so well, that in the advance e were gaining ape Hotham, we left by H. M. S. y. In the afterght astern. The e westward, but little, so that we among the young have stuck fast, n the same preof us were in in cause we did not

ourselves. ock in the morning d by ice stretch-Griffith's Island. island, we found "Intrepid" made fast to the ice, and the "Resolute" and "Pioneer" were just running out their warps or moorings. the evening the "Advance" and "Rescue" overtook us, and also moored to the same floe.

There was a heavy fall of snow during the day, and the sky was overcast with dense gloomy-looking clouds; there was, however, a smart breeze from the westward, and the temperature of the air ranged from +28° to +30°, that of the water being 28° or 29°.

In the evening the horizon cleared up, and, as our ships were moored two miles south of the other ships to the same floe, we could see Lowther Island, and occasionally the land on the south shore of Barrow Straits. There were lanes of water among the ice in all directions, except when the floes were of such great dimensions that we could not see their extreme Some of them (especially the one to which the ships were moored) were very thick and heavy, and they contained pools of fresh water, over which there was a coating of ice two or three inches thick. These floes must have drifted into the position in which we found them. Their relations with one another, and with the ice generally, in other parts of Barrow Straits, seemed to convey no other idea than that they had never grown where they then were. The question then was, whence did they come, and how long since? It is very probable that they had shifted from the far west, where, according to the description given by Captain Parry, the ice is generally very heavy. Immediately westward of these heavy floes, we could discern a very distinct water sky in the direction of Lowther Island, but it seemed very unlikely we should reach it this season.

Captain Austin and Mr. Penny endeavoured to arrange how the different Expeditions were to engage in the search, now that we had all "landed at the same spot." This was by no means an easy matter, for the state of the ice had to be taken into account, and they had often found how obnoxious it generally proved to all their best-laid schemes.

isl

for

go

ou

wi

mo

W

not

ass

son

September 11th.— The wind came away very keenly from about S. E. at an early hour in the morning. The sky was still densely overcast, but the horizon was discernible to a considerable distance in a S.W. direction for a few hours after four o'clock in the morning. This gave way, however, for a heavy fall of soft snow, which continued during the whole day and night. At that hour the ships were cast loose; and, with all sail set, and a seven knot breeze, we stood off about S. E. for three hours, with the hope we should reach the south shore of the Strait in the vicinity of Cape Walker. Our hopes, however, were not realised, for the ice became quite close, and forced

1850.

that they had ording to the y, the ice is westward of a very distinct r Island, but it it this season. endeavoured to were to engage "landed at the an easy matter, en into account,

ious it generally way very keenly in the morning. but the horizon stance in a S.W. r o'clock in the , for a heavy fall g the whole day were cast loose; knot breeze, we rs, with the hope the Strait in the es, however, were close, and forced

us to retrace our course with all possible haste, lest the loose pack to S. E. should shut us in. At halfpast ten or eleven o'clock we saw the Expeditions, through the thick snow, lying exactly where we had left them; and, still holding on for Cornwallis Island, we met the "Felix" between the latter and Griffiths' Island. The "Felix" willingly joined company, as we kept our course for the land, where we expected to find shelter from the violence of the storm, and from the ice, which would be drifted rapidly to the westward before such a strong breeze.

A "school" of walruses was seen 'twixt the two islands about the time we met the "Felix." seemed to be a little curious to know what the ships were, and what such unusual objects could be seeking, for they followed us a little way; however, as we were going rather fast for their curiosity, we soon lost sight There must have been at least a dozen of them together. It was amusing to see them raise their huge heads and fierce-looking tusks partially out of the water; and when they went out of sight, with a splash of their hind flippers, it seemed to be more from their sportive manner than from fear. When walruses are met in a drove like this, they do not take fright; and certainly they are formidable assailants, if their curiosity should lead them after some unfortunate Esquimaux in his kyak.

Petersen told me that a number of Esquimaux. making a passage in a large luggage boat between two islands, with a number of smaller islands intervening, were detained for several days by an immense herd of these animals. The Esquimaux landed on one of the islands, in the immediate neighbourhood of which there was another small island, on which a large number of walruses were always seen bask-As soon as the Esquimaux ating in the sun. tempted to embark, the walruses took to the water and made towards them. It would be difficult to ascertain their motives; but it is most probable that mere curiosity was the chief cause, for there could be nothing in the boat that would benefit them in any way whatever. They might upset it in their gambols, and have the company of its terrified crew in their pastime; but that would be all; and it would hardly compensate such assiduous attention to the embarkation every time that it was attempted.

Mr. Petersen says that seals are sometimes attacked by the walrus, and that they not unfrequently fall victims to the caprice which it displays. A single hug between the fore flippers and the tusks will kill an ordinary seal; and a kyak has been known to be attacked and destroyed in a similar manner. The Esquimaux have observed this animal receive a piece of wood floating on the surface of the

17

bu ha shi

ma

the the sno

not before accu

and ing gen

exce one

"S

f Esquimaux,
boat between
islands interby an immense

aux landed on neighbourhood dand, on which

vays seen bask-Esquimaux atok to the water

be difficult to ost probable that

or there could be fit them in any in their gambols, ed crew in their

l it would hardly

n to the embark-

e sometimes atnot unfrequently it displays. A rs and the tusks

k has been known
similar manner.

is animal receive

water upon its fore flippers, where it was retained until it was broken by successive blows from the head and tusks.

Although seals, Esquimaux, canoes, and pieces of wood are indiscriminately attacked by the walrus, it is not probable that its food consists of any such materials. I never examined the stomach of one; but the whalers to whom I have spoken, and who have often seen them examined, say that fishes and shrimps composed the entire mass of the ingesta; and they deny ever having seen any traces of vegetable matter, such as sea-weed, among them.

After reaching the south shore of Cornwallis Island, we made several short tacks along it, with the hope of falling in with some place of shelter until the weather should clear up. There was constant snow; and, as it fell on the surface of the water, it did not melt, but remained on the surface, and drifted before the wind. We often had to pass through accumulations of this kind, in many parts a foot thick, which proved a great hindrance to the ships, and resembled a layer of soft lard. Towards evening the wind fell considerably, but still there was a gentle breeze, which gave the ships steering way, except where the snow on the water was so thick that one might almost stand upon it. At one time the "Sophia" stuck fast, while putting about close to

A boat was lowered with the intention of running a line to the ledge of the hummocky ice that fringed the coast, but the utmost efforts of the boat's crew could not propel her through the water. The oars were used with assiduity, and they took a firm hold of the snow on the water, but they hardly ever started the boat; and, had it not been that we had the line at the ship, I believe it would have remained beset among the snow, after the ship had drifted to leeward before the wind. After drifting a quarter of a mile along the edge of the coast ice, we came to a point of it which projected a little beyond theedge proper, and, as the ship was carried close along it, one of the men dropped down and fixed the ice anchors; another followed with a warp or two, and, in a few minutes, the "Sophia's" bow was dividing this thick and viscid layer, as it passed westward with the advancing tide and the wind. In a short time a lane opened out in it, which enabled us to get to the offing, where we fell in with the "Lady Franklin" and the "Felix."

During the night there was very little wind, and no one knew its direction, for the compasses had long since ceased to be of any service; the sky was completely overcast, and the stars were shut out from our view. We were pretty sure of our distance from the land, and, if the loose pack should carry us close to it, there could be no danger, for the fringe

,

su be

an tha

oth

wor pera

defy S were

crui pack

were

mor: N.W

rizor perv We

wou.

e intention of mocky ice that ts of the boat's e water. The took a firm hold lly ever started had the line at ed beset among leeward before of a mile along to a point of it e proper, and, as one of the men nchors; another n a few minutes, this thick and th the advancing lane opened out offing, where we nd the "Felix." little wind, and e compasses had vice; the sky was ere shut out from of our distance k should carry us er, for the fringe

of ice along the coast extended at least two or three hundred yards from the beach; and, from soundings we had taken in the evening, we knew that there was water at it to a depth of fifteen fathoms. only thing we had to fear in that quarter was pressure; and with respect to it our little vessels had been pretty well proved; and their obliquity, fore and aft, together with their buoyancy, had shown that, in the most violent pressure among ordinary surface ice, they would be quite safe. On the other hand, we had to fear getting beset, and in this respect we were already beginning to realise our worst anticipations, for a few hours of a low temperature would cement the snow on the water around us into an impenetrable floe, from which it would defy all our skill and energy to extricate the ships.

September 12th.—The first few hours of this day were passed with the ships' yards aback, as they were cruising about among the soft snow and fragments of pack ice. The snow fell very thick, and the decks were covered with it to a depth of several inches. As morning advanced the wind came away from about N.W., and dense white clouds began to rise on the horizon in that quarter, while the mist and gloom which pervaded the atmosphere elsewhere began to disappear. We had little idea of anything but that the ships would be carried before the wind among the drifting

ice and snow. An attempt was made, however, to get clear of it, and the "Sophia," as usual, showed her superior prowess in battling with the ice; but she was only second to the "Lady Franklin." Few. except those who have been eye-witnesses, can imagine the difficulty there is in getting out of a lee pack. It is necessary to carry hard, to convey sufficient impetus to overcome the resistance offered by the ice. When that resistance has to be over. come by a ship dead before the wind, the entire force of the latter is brought to bear upon it; but, when it has to be overcome at less than a right angle with the moving power, it will be plain enough that the power must be increased in proportion to the resistance and the direction. The consequence is, that a ship which has to "bore" through ice upon a wind must carry very hard, and be often in great danger of being upset. The "Sophia" leaned over so much, that the boats' keels, which were on a line with the middle of the bulwarks, were often dragging over the surface of the ice. Under such circumstances, it was almost impossible to stand upon the slippery decks; and many a hearty tumble did the sailors get upon the snow which covered them. After getting clear of the pack we shortened sail, for the gale was increasing violently, and we then plied up to Cornwallis Island, in the side of which a small bay was found,

t

be an

on her was

Thi app a li

hari pass droi

1850.

however, to asual, showed the ice; but aklin." Few, itnesses, can g out of a lee

ζ.

rd, to convey istance offered as to be overthe entire force t; but, when it

ght angle with nough that the on to the resistquence is, that a ice upon a wind in great danger ed over so much, a line with the h dragging over circumstances, it

on the slippery id the sailors get

After getting r the gale was inup to Cornwallis
bay was found,

which we entered about noon; and, after one or two short tacks, anchor was dropped for the first time since we left Aberdeen. There is a muddy bottom in the bay, and the depth varies from seven to eight fathoms where the ships lay, it being about fifteen in the middle of the entrance, whence it gradually lessens to the beach. We observed a small cairn in the east side of the bay, and from this we had no doubt it had been previously explored by H. M. ships "Assistance" and "Intrepid," or by parties from them.

The "Felix" behaved well in working clear of the pack in the morning, but the "Lady Franklin" had on several occasions to leave a leewardly wake for her to follow; and after getting clear of the ice, it was painful to see that she missed stays several times. This was owing to the position of the foremast, which appeared to rise out of the bow, instead of being a little behind it. She succeeded in gaining the harbour at four o'clock in the evening; and, after passing between the "Lady Franklin" and the land, dropped anchor in four or five fathoms water.

## CHAP. XII.

## ENTERING UPON THE ARCTIC WINTER.

Violent Gale. — Preparations for a Continuation of the Search. —
Walruses and Seals upon the Ice. — Two Ships seen sailing East.
ward. — Young Ice. — View from Prospect Hill. — Kute Austin
Lake. — Frozen Soil. — Animals upon the Land. — Vegetation. —
Assistance Bay. — Drealging. — Winter Quarters. — Difficulties of late
Navigation. — Anticipations respecting Winter. — Health of the
Crew. — Hard Water. — Excursions. — Captain Austin's Squadron.
— Intense Thirst; cating Snow. — Pressure among young Ice. —
Sea Salt in Ice. — Excursion. — Open Water off the Harbour. —
Ducks still seen. — Excursion Inland. — Deep Ravines and River
Bed. — Bridges of Snow. — Ships housed in. — Store Houses. —
Esquimaux Dogs. — Tide Gauge.

br

sid

a 1

lai

lyi

god

and

sta

hor

tha

disd

day

viol

sky

THE wind continued to blow with increasing violence during the whole day and night, and hopes were entertained that we should be able to advance to the westward. This could only happen by the present wind opening out a passage on the south side of Griffith's Island, and in the direction of Lowther Island.

As soon as the crews had become a little refreshed the watch was set, for we had all hands out in the early part of the day, and the ships were cleared of an immense accumulation of snow about the decks, and ice upon their sides down to the water lines; and preparations were made aloft for working them in violent gales. A boat was landed from the "Sophia," and another from the "Lady Franklin," at a low point on the west side of the bay, with the hope they might prove useful on our return from the westward, if we should succeed in advancing. The "Sophia," especially, was well rid of such an encumbrance as a large whale boat across her stern.

It was intended to make a "depôt" of provisions where the boats were landed; but, having already contributed to one at Beechy Island, this was considered unnecessary, it being hardly proper to make a depôt within such a short distance of the one laid down by the "Assistance" at Cape Hotham.

An anchor watch was set at night, as the ship was lying very securely, and the anchor seemed to be in good holding ground. The night was rather stormy and had a wintry aspect, while the blue sky and the stars could be seen towards the zenith, and the horizon was so much obscured by drifting clouds, that objects at a distance of three miles could not be discerned.

September 13th.—During the early part of the day the wind continued to blow with unabated violence, and the horizon was very obscure, but the sky was clear towards the zenith. In the entrance

NTER.

of the Search.—
seen sailing EastIill.—Kate Austin
ad.—Vegetation.—
—Difficultics of late
er.—Health of the
Austin's Squadron.
among young Ice.—
off the Harbour.—
p Ravines and River
.—Store Houses.—

creasing violence
and hopes were
o advance to the
by the present
he south side of
tion of Lowther

a little refreshed hands out in the s were cleared of about the decks,

of the harbour herds of walruses were seen moving about in the water, and occasionally one of them would go upon the ice; but the weather was too cold for them in that exposed state, so that they soon re-entered the water. The temperature of the air varied from +14 to +9, consequently it need not be wondered that, with their wet hides, they could not endure exposure for any length of time. Seals were seen occasionally in the bay, but they never ventured upon the ice. These animals are sometimes. though rarely, found frozen at their holes by the Esquimaux. Disease is probably the cause by which they are impelled to leave the water in the depth of winter. Mr. Petersen gave us little hope that walruses would be found in those seas during winter, for he says they all go south before winter fairly sets in. He believed small seals would remain over winter, as they keep breathing holes open in the ice. eider ducks with their young frequented the entrance of the bay, and they were often seen sitting upon the ice at the eastern and western extremities of it.

The crews were very busy taking down the royalmasts and putting up short top-gallant masts, and examining other parts of the running rigging, so that they might be in readiness to be used at a moment's warning. In the evening the wind moderated a little, but the sky became overcast with a blue misty e seen moving one of them er was too cold that they soon ture of the air tly it need not des, they could of time. Seals but they never

E ICE. CH. XII.

but they never s are sometimes, ir holes by the cause by which in the depth of ope that walruses ag winter, for he er fairly sets in nain over winter, the ice. A few nted the entrance

mities of it.

If down the royalallant masts, and
all rigging, so that
sed at a moment's
rind moderated a
with a blue misty

sitting upon the

haze, which obscured the horizon so much that at a distance of a mile and a half objects could not be clearly discerned. There was some doubt whether we ought not to go out of the bay and try to push westward, but it was removed by exercising that caution which was necessary in such unsettled weather, accompanied by very low temperatures.

At six o'clock in the evening, two ships were seen running to the eastward, about a mile and a half, or at most two miles, from our ships. They could not be distinguished very clearly through the mist, consequently there was a difference of opinion with respect to what they were. Some supposed them to be H. M. ships "Assistance" and "Intrepid," proceeding to Beechy Island; while others, those who had first seen them, said they were schooner rigged vessels. It was certain they must have been the American Expedition or a detachment of Captain Austin's squadron. It was impossible to communicate with them by means of boats, without running risks of having to spend two or three days and nights in the pack with a boat, which would be by no means agreeable in such cold weather. We did not telegraph, because the weather was so thick that although we could see them, they could not see us in the face of the land, which in many parts was white with snow. In less than a

quarter of an hour from first seeing them we lost sight of them off the east point of the bay.

14th.—During the night and morning young ice formed extensively around the ships and in the offing, until it reached the loose pack, which was at a distance of five miles from the land. The "Felix" was completely frozen in, and men could be seen walking on the ice around her. The "Lady Franklin" and the "Sophia" were still in open water; but frequently there was a large accumulation of young ice around them. There was some difficulty in keeping up communication between our two ships on account of the young ice, for the boat many times stuck in it in spite of all that six oars could do to relieve her.

Captain Penny, Mr. Stewart, and others, went ashore, and ascended a hill which was called Prospect Hill. It is about four hundred feet high, and commands a tolerable view of Barrow Straits. The ice to the westward and southward of Griffith's Island was exactly as we had left it on the 11th, four days previously. From that island, southward to Capes Rennell and Walker, and eastward filling up Barrow Straits, except five miles along the south shore of Cornwallis Island, nothing could be seen but an impenetrable barrier of ice, in which there were some floes several miles in extent. I have already

m we lost sight

ning young ice
ps and in the
x, which was at
The "Felix"
could be seen

ET.

"Lady Frankin open water;
accumulation of
s some difficulty
en our two ships
the boat many
six oars could do

nd others, went
s called Prospect
feet high, and
w Straits. The
ard of Griffith's
it on the 11th,
sland, southward
eastward filling
s along the south
could be seen but

which there were
I have already

remarked that there was open water along the south shore of Cornwallis Island. It commenced at the south point of Griffith's Island and extended eastward, until the south-eastern side of the bay took it out of sight. It was not open, however, in any part, for it was covered almost throughout its whole extent with young ice, which appeared to increase in thickness from the land to the pack. At the land there were a few narrow lanes among it; at the pack ice it presented one entire sheet. In such a formation of young ice our ships would do very little, unless with a leading wind. The prospects from Prospect Hill were exceedingly bad: to proceed westward was impossible; eastward into the Wellington Channel we might attempt, but with every chance of getting beset. With steamers we should have been less dependent upon the winds, and could have remained longer out of places of shelter; and at that moment, when we dared not venture out of the bay with our ships, a steamer was observed moving to the northward, close to the east side of Griffith's Island.

At the foot of Prospect Hill, on its north-eastern side, a lake was discovered, and named Kate Austin Lake, out of compliment to the gallant commander of the Expedition at that time in search of Sir John Franklin. It is about a mile in length, and a little more than a quarter of a mile

th

im

of

ex Tl

the

per

Wi

me fre

in breadth; its direction is about E. S. E. and W. N. W., and it is surrounded by hills rising gradually to a height of four or five hundred feet, except at its eastern extremity, where a small stream escapes from it into a river which enters the bay. The water in it deepens gradually from the edge to the centre, where it is about two fathoms. On the south side of the lake, and immediately at the foot of Prospect Hill, there is an elevation of rough rocks jutting out into it, causing a contraction in the middle, which adds very much to its beauties. is called Rocky Point, and, upon a close visit, the abundance of orange red lichens which variegate the rough rocks on which they grow gives it a picturesque appearance. After descending to the lake, we found it covered with ice to a thickness of six or eight inches; and through this ice, which was quite transparent, we could see small fishes darting about, apparently frightened by the noise of our feet upon the ice above them.

Our return to the ships in the bay was along the bed of a river; and from the size and other features which the stones in it presented, we had every reason to believe, that there must have been very large runs of water in it at some time previously, although it was quite dry at present. The soil was frozen hard everywhere, although from the fact that there

E. S. E. and lls rising gradred fect, exsmall stream aters the bay. rom the edge fathoms. On ediately at the ation of rough traction in the peauties. This close visit, the h variegate the ves it a pictug to the lake, hickness of six ice, which was I fishes darting oise of our feet

was along the lother features and every reason very large runs sly, although it soil was frozen fact that there

was so little ice on the lake we had just left, we might infer that it had not penetrated to a great depth. It is difficult to ascertain the exact depth to which it becomes thawed during the summer months; there is no doubt it must vary according to the exposure and the declivity. In southerly exposed parts there may be a depth of several feet of the thawed soil; whereas, when the exposure is northerly, it may not be as many inches. Where the mean temperature throughout the year is so far below the freezing point of water, the soil must also be cooled down to a depth far below the surface, before the heat from the interior of the earth can overcome the cold which is conducted from the atmosphere. depth beneath the surface at which the temperature is kept at the freezing point of water by the heat of the earth, will never vary; for it is beyond the immediate influence of heat and cold, during summer and winter. It will be uninfluenced by conditions of the seasons and by all external circumstances, except elevation above the sea level and latitude. There is a point, however, where it will vary, when the action of the sun is sufficiently intense to penetrate the thin crust of ice that forms during winter; and it will probably be found where the mean temperature throughout the year is about the freezing point of water.

On some parts of the land there were accumulations of snow, which had recently fallen. We frequently opserved patches of it thickly marked by tracks of lemmings and snow-buntings; and also, although rarely, by tracks of hares and foxes. Some of the lemmings and the srow-buntings were seen; the former escaped by getting into their burrows in the The snow in some parts appeared to have been scratched up, as if they had been removing it for the sake of the vegetation that might be found underneath. It was rather strange to observe the smooth surface thus broken over a tuft of the purple saxifrage, where there had been at least half an inch of snow above the plant. What instinct could have led the creature to single out the exact spot on which to bestow its toil? Was it by the sense of smell, or merely by detecting some arrangement of the surface, which marked the presence of its food underneath? I think it very probable that it was the latter; for in some parts the scratching appeared to have been in vain. There is no doubt that all herbivorous animals that may have to pass their winters in high latitudes, follow this practice of pawing the snow from the almost bare surface, in search of their food, which it conceals. The musk-ox, the deer, the hare, and the lemming, are the only animals belonging to this great order which inhabit the North Georgian Islands;

pr at 1850.

accumulations Ve frequently by tracks of also, although Some of the ere seen; the burrows in the peared to have en removing it might be found to observe the ft of the purple ast half an inch inct could have ct spot on which ense of smell, or at of the surface, od underneath? he latter; for in to have been in bivorous animals in high latitudes, snow from the eir food, which it the hare, and the ging to this great

reorgian Islands;

and although it is doubtful whether they all pass their winters in these high latitudes, it cannot be denied that there is provision for the largest of them as well as for the smallest. In proof of the burrowing propensity of animals not herbivorous, Sir John Ross relates that he shot a hare in autumn, during a violent snow storm, which buried it out of sight, and prevented him finding it. In the following spring two ravens (being the first birds to migrate northward in spring) were observed digging incessantly among the snow; and recollecting the circumstance of having lost some game thereabouts in autumn, he repaired to the spot, and arrived just in time to pick up his hare, for which the ravens had excavated through a depth of twelve feet of firm snow! It was frozen quite hard, and, of course, proved to be as fresh and wholesome as if it had been shot but two hours previously.

Vegetation appeared to be rather scanty, and every plant was quite dry and withered-like with the frost. From the circumstance of the frost setting in suddenly, the juices and nutritious products of plants must be arrested, in the changes they undergo in the process of ripening (a state which they hardly ever attain), and in this state they remain until the thaw of the following summer calls them into active circulation. In the early part of this narrative, it has been

observed that the crowberry (Empetrum nigrum), 80 abundant in West Greenland, although unknown on Cornwallis Island, has been found in immense numbers in the middle of May, possessing all their nutritious elements, and their juices sweet and un. changed. Although probably seven or eight months had elapsed since they had come to that stage of development, having remained the whole of the time frozen beneath the snow, their nutritions elements seemed not to have suffered in the slightest degree by being frozen. After being thawed, however, they soon lose all taste, and having collapsed, the skin ruptures and the seeds escape into the soil, to spring up, if they are not devoured by the little snowbunting or the redpole. In this way Nature lays up stores for the winter use of those creatures which have to pass their whole lives in the inclement regions of the far North; and in doing so, she vies with the busy farmer, who cuts his grass while it is still green, and makes his hay under the bright sunshine of summer.

At an elevation of from twenty to thirty feet above the level of the sea, and at a distance of a quarter to half a mile from the high water mark, right round the bay, there were a great number of small lakes, varying in depth from one to four or five feet, and on which there was ice to a thickness of seven or eight m nigrum), so h unknown on in immense ssing all their sweet and unr eight months that stage of whole of the heir nutritious in the slightest thawed, howaving collapsed, into the soil, to the little snoway Nature lays creatures which nelement regions he vies with the e it is still green, ght sunshine of

thirty feet above ce of a quarter to s, right round the small lakes, varyfive feet, and on of seven or eight

On the S. E. side of the bay, a little above inches. the beach, we found the cairn which had been built by some of the officers of H. M. ships "Assistance" or "Intrepid," which ships had passed westward to Griffith's Island a few days before us. In consequence of her priority of discovery, we considered that she was entitled to have her name perpetuated. Accordingly, it was called Assistance Bay. It is entered by three streams, the largest of which descends from a chain of small lakes, on the other side of the hills, rising at the western extremity of Kate Austin Lake. The smallest escapes from a number of small lakes on the east side of the bay; and its whole length is not above two miles. Between these two streams, which are, when they enter the bay, about a mile apart, there is a third, to which allusion has been made already. It descends from the interior of the island, taking its source about ten miles inland; and after passing within three hundred yards of the eastern extremity of Kate Austin Lake, it winds past the foot of Prospect Hill, and then enters the bay. Assistance Bay is an estuary, through which the melting snow on a great portion of Cornwallis Island makes its exit into the sea; and hence the muddy bottom which was disovered when the anchors were dropped. going on board, the dredge was put down; in spite of the young ice, there were small openings caused by the tide, which enabled the boat to tow the dredge backwards and forwards. The depth varied from seven to ten fathoms; and the bottom was everywhere muddy, without any stones.

It was very cold indeed, to work with the bare hands among mud and slime, when the temperature of the air was +15° to +19°; but it was more than amply repaid by the varieties of animals, and the beauties of plants, that came up from their muddy habitats. The Whiting, Gurnard, Bull-head, and the Sucking-fish of the British coasts, had their representatives. But the greatest abundance of animal life was among the Mollusca; next to them the Radiata; and last, although also very abundant. Crustacea. Although most of these may have been known previously, it was not unimportant to be able to extend their geographical range. There were also Algæ, both palmated and filamentous; and among the mud, with a magnifying power of 250 or 280 diameters, one could detect thousands of infusoria, which moved by cilia, and siliceous diatomaccous forms, probably naviculi. I believe a whole volume might be written on a single haul of the dredge. Next to the brittle star fishes among the radiata, the Holothuria, or sea slug, was the most abundant. Among the bivalve molluscs, one could see the living

penings caused tow the dredge th varied from om was every-

the temperature was more than nimals, and the om their muddy Bull-head, and

with the bare

t abundance of a; next to them to very abundant, see may have been portant to be able

There were also
s; and among the
of 250 or 280
ands of infusoria,
ous diatomaceous
ve a whole volume
ul of the dredge.

e most abundant. could see the living

ng the radiata, the

animal of shells found in tertiary deposits over the whole extent of the island, and at every elevation, from the beach up to four or five hundred feet. From side to side of the bay, and along the coast east and west of it, there are flights of raised beaches, which impress the idea that the whole coast has been rising from beneath the ocean. Besides beaches, there were mounds, such as heavy masses of grounding ice would have produced in loose shingle at the bottom, a little below the water mark.

16th.—The ice in Assistance Bay was daily increasing in strength, and the "Lady Franklin" was in great measure frozen in, but the "Sophia" was still free to a certain extent, and could be extricated from the ice in a very short time. The "Lady Franklin," too, would soon be set free, if we saw any chances of advancing to the westward. The weather was generally very stormy, and there was hardly an hour during a whole day which would afford a passing glance at the ice in the Straits.

The water between the pack and the south shore of Cornwallis, leading in the direction of Griffith's Island, was considerably less than it had been since we came to the westward of Cape Hotham. This was owing to a strong S. W. wind, which prevailed for a day or two, and drifted the loose pack to the north shore of the Strait. Wherever open water

th

wo

on no

to

to

pa

pli

Wi

mo bil

could be seen, there was on its surface a firm coating of young ice, which would offer powerful resistance to the ships. It seemed to be so strong that a four knot breeze would not carry our vessels through it. it would do the same to the steamers, although not nearly to the same extent as to the sailing vessels. It was very uncertain where the other expeditions were, although on the 14th a steamer was supposed to have been seen proceeding northward along the east side of Griffith's Island. We were almost convinced of one thing, that they had not been able to get to the westward of that island, by going round its southern extremity; and to have passed up between it and Cornwallis Island would be found equally impossible. On the 11th, when we came in from the middle of Barrow Straits, we found one floe extending from side to side of the space between those two islands.

The question of going out of harbour (for Assistance Bay we feared would be our winter quarters), was receiving great attention, but the weather was always becoming more and more discouraging. In calm weather we dared not venture out, and when there was wind it was accompanied by drifting snow, which completely obscured the horizon, although the clear blue sky could be seen quite distinctly from the zenith to an altitude of 30° above the horizon. From the surface of open water, evaporation was continu-

a firm coating

al resistance to

at a four knot ough it. , although not sailing vessels. er expeditions was supposed to along the east most convinced ble to get to the nd its southern between it and nally impossible. m the middle of extending from se two islands. bour (for Assistvinter quarters), the weather was iscouraging. In

e out, and when

by drifting snow,

zon, although the

istinctly from the

e horizon. From

tion was continu-

ally going on, and the exhalation became condensed a little above the surface, from the low temperature of the air. A film of young ice might for a time come over the surface of the water, and so far prevent evaporation; but the tide or the wind was continually shifting the loose pack from place to place, and this invariably resulted in the destruction of the young ice.

It was much to be regretted that all these circumstances should oppose our operations, at a period when Arctic navigation could only be conducted. Late in the season, when young ice and violent weather force the most intrepid to seek shelter, the passages open out, and the ice in them leaves the shore, to which it had held fast during the whole summer, when work would have been an amusement, and it drifts about until it becomes again fixed at a distance of perhaps one hundred miles from where it had started. It was not without reluctance that submission was yielded to the ice, that was beginning to defy our exertions to continue the search for the missing ships. painful to reflect upon how little had been accomplished by the best endeavours of so many ships and willing crews; and that reflection was rendered still more painful when one associated with it the possibility that some of the survivors of that unfortunate expedition might at that moment be looking ВВ

VOL. I.



370 LOOKING FORWARD TO THE WINTER. CH. XII.

and waiting anxiously for the help that would have been gladly hailed two years before. With what different feelings did we and they look forward to the winter! Surrounded with comforts we had nothing It could not be so with them, however, for one thing after another would have failed, and their slender stores of almost every article essential to comfort would be so exhausted, that, even surrounded by ample resources, they could hardly look forward to an agreeable winter. It was consoling to know that men soon become accommodated to circumstances, and that their dispositions, as well as their bodies, assume. within due limits, the shape of the mould in which they are placed. The length of time that had elapsed was more than enough to inure the survivors to the climate and to the circumstances which they had so long endured; and knowing also the never-failing resources of British seamen, and the readiness and ingenuity with which one thing is made to supply the place of another, we had hopes that even the sixth winter might pass over with safety, and that our efforts to find them, by means of travelling parties in the spring, would be crowned with success.

September 17th.—With the exception of one of the crew of the "Sophia" who had to be exempted for a few days from duty while suffering from furunculus, there had not been a single instance of disease or ill-

hat would have
With what difforward to the
we had nothing
m, however, for
failed, and their
essential to comn surrounded by
look forward to
ing to know that

ircumstances, and

ir bodies, assume, mould in which had elapsed a survivors to the which they had so the never-failing the readiness and made to supply the hat even the sixth ety, and that our ravelling parties in success.

eption of one of the be exempted for a g from furunculus, ce of disease or ill-

health in our expedition. It was discovered by mere accident that of one the crew, also of the "Sophia," had a small portion of the first bone of his middle finger in a diseased state. It never proved in the least annoying to him, nor did it in any way interfere with his duties, and it never required surgical interference except to remove minute spicula of bone as they came detached by exfoliation. So long as it remained quiet, and did not interfere with the man's duties, nor affect his general health, it might be safely let alone, and it would be sufficient to take active measures for its removal when the motions of a joint became affected by it. I thought it very probable, also, that a spontaneous cure might take place after exfoliation, and that it would heal up with little or no loss of substance.

Looking forward to the Arctic winter, and having before us the experience of others, we could not have any doubt as to the proper course to pursue to maintain health and harmony among the crews. The exaction of a certain amount of duty to be discharged daily by each person was indispensable, but it was resolved it should be done in such a manner as would make one and all feel quite at home in their winter quarters. Exercise in the open air, always so essential to health of body and mind, would require to be taken when the weather might be suitable, and in

CC

lit

hq

ne

sa:

violent weather, when we should find it impossible to be exposed with impunity, a diminished bill of fare would be a compensation.

The lakes a few hundred yards beyond the beach, about half a mile from the ships, were likely to furnish us with water for some time, and after they became frozen to the bottom, the ice in them could be taken to the ships, as being preferable to snow for furnishing a supply of water. The labour of taking off the ice would prove a source of exercise which could not be dispensed with, and it would continue throughout the whole year, until water should again appear in the lakes. The water was found to be very hard, and very ill adapted for washing. This was what one might expect in a district where limestone prevails. By mere chance, however, it was discovered that it was only the water which had been brought fluid from the lakes that possessed this property of hardness, while that obtained by dissolving the ice which formed on its surface was quite soft, readily yielding a lather with soap, and suited in every respect for domestic purposes. This afforded a proof, which no one could doubt, of the fact, that the process of congelation precipitates the earthy or saline matter which water contains.

A party was sent out in the direction of Cape Martyr, which we believed to be twelve or fourteen ed bill of fare ond the beach, were likely to and after they in them could erable to snow The labour of urce of exercise nd it would contil water should er was found to r washing. This a district where , however, it was r which had been t possessed this obtained by dissurface was quite oap, and suited in This afforded s.

CHAP. XII.

it impossible to

direction of Cape welve or fourteen

of the fact, that

ates the earthy or

miles westward. The object of the party was to ascertain, if possible, the position of the expeditions we had left in that quarter on the 11th. After they had proceeded about six miles from the ships, they all returned except two persons, and arrived at the ships at four o'clock in the evening, without having seen anything of the other ships. The two who did not return with the main body of the party, went on four miles farther, until they reached a hill on the east side of a bay, on the opposite side of which Cape Martyr could be seen very plainly, and answering the description given of it by Captain Parry, when he discovered it in 1819. From the top of the hill they saw four slows lying within one to two miles of Griffith's cored to a floe which extended from that Islanc' island across to Cornwallis Island, which it joined a little to the eastward of Cape Martyr. The western and northern limits of the floe could not be seen, but it was considered probable it extended westward to the extreme limits of Griffith's Island. The ships were clearly discerned to be no other than Captain Austin's entire squadron. There was a little doubt, however, with respect to two of the ships which were next to Griffith's Island; one of the party was quite satisfied that he had seen the two steamers and the two ships, while the other person was less certain. It was eight o'clock in the evening before they returned, and then they were very much fatigued, having suffered a great deal from thirst, which they endeavoured to quench by eating snow. They were in a state of torpor, which resembled intoxication in a slight degree, and in that respect what had been observed under similar circumstances at Melville Island by Captain Parry, was acted over to the very letter.

The use of snow when persons are thirsty, does not by any means allay their insatiable desire for water; on the contrary, it appears to be increased in proportion to the quantity used, and the frequency with which it is put into the mouth. For example, a person walking along feels intensely thirsty, and he looks to his feet with coveting eyes, but his good sense and firm resolutions are not to be overcome so easily, and he withdraws the open hand that was to grasp the delicious morsel, and convey it into his parching mouth; he has several miles of a journey to accomplish, and his thirst is every moment increasing; he is perspiring profusely, and feels quite hot and oppressed; at length his good resolutions stagger, and he partakes of the smallest particle, which produces a most exhilarating effect; in less than ten minutes he tastes again and again, always increasing the quantity, and in half an hour he has a gum-stick of condensed snow, which he masticates

in

no

Ba

T

**y**0

1850.

gued, having nich they en-They were intoxication in what had been as at Melville wer to the very

re thirsty, does able desire for to be increased and the freme mouth. For feels intensely the coveting eyes, and rend to be the open hand and convey it everal miles of a is every moment y, and feels quite good resolutions mallest particle,

g effect; in less

ind again, always f an hour he has

ich he masticates

with avidity, and replaces with assiduity the moment that it has melted away: but his thirst is not allayed in the slightest degree; he is as hot as ever, and still perspires; his mouth is in flames, and he is driven to the necessity of quenching them with snow, which adds fuel to the fire; the melting snow ceases to please the palate, and it feels like red-hot coals, which, like a fire-eater, he shifts about with his tongue, and swallows without the addition of saliva; he is in despair, but habit has taken the place of his reasoning faculties, and he moves on with languid steps, lamenting the severe fate which forces him to persist in a practice which in an unguarded moment he allowed to begin.

September 18th. — Captain Penny went out in the direction of Cape Martyr, to observe more correctly the position of the squadron at Griffith's Island. The sky was always overcast with clouds or a misty haze, which greatly obscured vision, and it was rare indeed to get a correct view of the horizon. At noon it was much clearer than usual, and this enabled Captain Penny and his party to get a better view of Barrow Straits than we had for a few days previously. The whole of it appeared to be full of loose pack ice, which had small spaces of open water, covered with young ice, among it.

There was a space along Cornwallis Island, and

extending to the westward as far as the south point of Griffith's Island, in which there was very little ice except a young formation, and it seemed to be entirely deficient in no part; but it varied much in thickness, in some parts only a mere film, in others two or three inches without overlapping, and where this was present, it might be six or seven feet. The ships were just where yesterday's party had described; they were beset very closely among young ice at the edge of the old ice, which still retained its position between the two islands. In the afternoon the sky again became overcast, and a fall of snow commenced.

When young ice is brought together by pressure, and raised into heaps, which are sometimes one or two feet above the surface of the water, and twelve or fourteen feet underneath it, it does not maintain this enormous thickness throughout the winter, but is diminished from the under surface until it is of the same thickness with the ice against which it has been pressed up. This can be easily understood, from the circumstance that it is formed at a lower temperature on the surface of the water than that to which it becomes exposed after being thrust twelve or fourteen feet beneath. And there can be no danger of confounding it with the different condition of icebergs, which form at a temperature of  $+32^{\circ}$ , and

seemed to be varied much mere film, in verlapping, and k or seven feet.

ay's party had closely among ice, which still

wo islands. In overcast, and a

metimes one or ater, and twelve bes not maintain the winter, but until it is of the which it has been erstood, from the ower temperature that to which it t twelve or fourbe no danger of condition of ice-

re of  $+32^{\circ}$ , and

remain solid until the temperature of the medium in which they move, or are seen, is raised above  $+32^{\circ}$ . If one piece of sea-water ice, formed at a time when the temperature of the air was  $+20^{\circ}$ , and another piece of the same size, also sea-water, but formed at a temperature of  $+30^{\circ}$ , be submerged in the sea at a temperature of  $+30^{\circ}$ , nothing can be plainer than that  $+20^{\circ}$  will dissolve, and  $+30^{\circ}$  will remain solid; and the same thing would obtain, suppose there were but a difference of  $1^{\circ}$  instead of  $10^{\circ}$ , although it would be less marked. It is owing to the different proportions of salt which each contains.

September 19th. — The weather still continued very unsettled, and we frequently had drifting snow and violent squalls sweeping down the rugged ravines around Assistance Bay. The snow fell so thick, that many times intended excursions into the interior of the island were put off. Although it was not safe to leave the ships to any distance, there were frequent shooting excursions, which occasionally yielded a hare or a few ptarmigan, and no person ever lost his way. The situation of the bay, the point of meeting, as it were, of three rivers, made travelling on the land, even in snowy weather, comparatively safe. On losing his way, one had nothing to do but cross the land until he found a ravine,

which he could follow downwards to its termination, and then he would find the coast, or the bed of a river, which would lead him to the ships.

Captain Stewart and another person went to observe the positior of the squadron at Griffith's They travelled out ten miles, and then they Island. were at the hill opposite Cape Martyr. The ships appeared to have shifted their position a little, for the ice in Barrow Straits had drifted southward before anortherly wind, and left them in open water. One of them appeared to have some of the loose pack still about her; but it was hardly discernible at the distance from which they were observed. to which they were moored was still holding on; but open water could be seen at the N. W. side of it, extending across from the one island to the other, From this it was doubtful whether it would continue to hold out against the strong northerly winds, and that made it appear probable that the Expedition would shift its position as soon as possible.

September 23rd.—Assistance Bay was now covered with one continuous sheet of ice from the east to the west point, but beyond them there was open water, except when a southerly wind brought the ice in Barrow Straits against the land. In still weather young ice would form on this water, but it was never permitted to shut it completely in; the loose

its termination, or the bed of a nips.

erson went to con at Griffith's s, and then they etyr. The ships ation a little, for fifted southward m in open water. of the loose pack discernible at the served. The floe l holding on; but N. W. side of it, and to the other. it would continue

possible.
y was now covered
rom the east to the
re was open water,
rought the ice in

rtherly winds, and

t the Expedition

In still weather water, but it was etely in; the loose

ice invariably moved about sufficiently with the tide to destroy the young ice, and prevent a continuous There were still a few ducks in the water, surface. and sometimes we had some sport shooting them. They would have taken their departure for the south long before now, had their young been able to accomplish the journey. None of those birds had been observed for a week or ten days, except where there were young ones which could hardly The ducks, unlike the seals, came upon the ice, and not unfrequently alighted on it at a distance from the edge next the water, for the purpose of attracting their young out of the water, to teach them the use of their wings. Some of the poor young things were caught by chasing them on the ice, while their affectionate mothers hovered over the heads of those who so mercilessly attacked their helpless offspring. The walruses, which had been so numerous when we entered the harbour, had all disappeared, and we had little expectations of seeing them again until the return of summer. Some, however, might still have been in the open water, although they never came upon the ice.

The crews were busily employed fitting the roofing clothes, which had been made before leaving England, but did not fit very well, owing to some mistake in the cutting, about the two ends, fore and aft. By a

little alteration they were found to suit much better, and in a few days we hoped they would be ready to cover our decks in like awnings, which would keep out every particle of snow, and enable us to take exercise beneath them during violent storms.

Assistance Bay was beginning to show signs of life and activity. On this point a party of strollers; on that level plain two boon companions with their guns; wending his way in a rugged ravine, charmed with its iron cascades, and wretchedly dreary, wild, and barren aspect, a solitary individual; and, chasing one another playfully along the beach, the dogs, were the objects that now began to meet and please the eye.

Mr. Stewart and I took a walk with our guns directly inland. Our course lay along the borders of the middle stream which enters the harbour, and we followed it seven miles. The interest of our journey lay in the deep cut which the water of the stream had made in the solid rocks. For the first four miles the bed of the river is composed of fragments of rock which have been made smooth by attrition; but there are also fragments with sharp corners and rough faces, and they vary in size and weight, from half an ounce up to half a ton; the nearer the harbour, generally, the smaller and smoother they are. Beyond the third or fourth mile, it frequently presents

CHAP. XII.

t much better,
Id be ready to
the would keep
tole us to take
torms.

show signs of rty of strollers; itons with their ravine, charmed by dreary, wild, al; and, chasing each, the dogs, meet and please

with our guns
ng the borders of
harbour, and we
st of our journey
er of the stream
ne first four miles
fragments of rock
by attrition; but
corners and rough
ight, from half an
arer the harbour,
er they are. Berequently presents

the horizontal strata of secondary limestone, of which the island is chiefly, if not entirely, composed; and from this the two sides rise rapidly, and sometimes perpendicularly, to a height of one hundred and fifty or two hundred feet, and form a horrid chasm. In some parts there are distinct echoes, which one can hardly enjoy, for fear of bringing about his ears some of the loose rocks from the overhanging cliffs. In other parts again, and very frequently, bridges of firm snow extend along the chasm for two or three hundred yards, and present a depth of forty feet over the arches, which rarely exceed twice the height of a man, and vary in breadth, sometimes occupying the whole bed of the river. Those bridges proved effectual in damming up the water for a time, and in some instances only allowed it to escape gradually, but in others with tremendous velocity, carrying huge masses of rock before it, and demolishing all the bridges between it and the sea.

At one part there was a ledge of rock stretching across the bed of the river, which had been undermined to a depth of five or six feet beneath its inferior edge, and over this the roaring cataract had to hurl, with its burden of ice and snow, two months previously; but now it was quite dry, and a cascade of ice, the result of the last drainings of the stream,

marked the character and power of the genus loci.

September 30th.—We began to feel by this time that winter was truly setting in, and that it was necessary to keep pace with it by endeavouring to advance with our preparations. The awnings were fairly secured in their places, but they were still subject to be traced up at the sides in fine weather. A store-house for our provisions was building on the shore, with as much expedition as the weather and the accumulations of snow permitted. Strong gales with drifting snow were very common, and although the weather at times appeared to be misty, it was frequently observed that the mist was chiefly confined to a very low stratum, while the clear blue sky could be discerned towards the zenith.

The snow, which accumulated into wreaths during northerly winds, became consolidated in a short time, and could be made into ashlar work of great nicety and beauty. The walls and roof of our store-houses were built of square blocks and slabs cut out of the wreaths which accumulated during the northerly gales. Those with southerly gales were not nearly so firm, and they never were permanent, for the first strong northerly wind removed them. The temperature was decreasing rapidly, and many times, during clear weather and a keen wind from the north, those

of u

1850

never of s seen built one of

collar

the s

the jate of the second of the

were aroun of and of the

we ha

had of had t female

The with this, h

the genus

is time that
s necessary
lyance with
arly secured
to be traced
re-house for
are, with as
e accumulavith drifting

the weather

equently ob-

ed to a very

reaths during
a short time,
great nicety
r store-houses
it out of the
he northerly

t, for the first
The temper times, during
e north, those

re not nearly

of us who had the greatest pretensions to hardiness acknowledged that the cold was intense; frost-bites of hands and faces were very common, but friction of the warm hand soon restored the circulation, and there never were any bad results, except the loss of a patch of skin, which a few days replaced. Foxes were seen frequently, and the traps which Mr. Petersen built on the land were fortunate enough to imprison one occasionally. Some of them were let loose with collars bearing inscriptions relative to the position of the ships and Expeditions, &c., and others fell into the jaws of the voracious dogs.

The dogs had increased very much in number since we got them, on the 5th of June, at Uppernavik. There were four females among them, and each had a litter of from five to eight; including young and old, we had about fifteen in each ship. The young ones were a month old, and as they ran about upon the ice around the ships, those of one female mixed with those of another; this always resulted in the death of some of them, and the seamen who had the charge of them, had often to lament that some promising little cur had been destroyed by some of the old males or females.

The old male Esquimaux dog, when hard pressed with hunger, will devour the young of its species; this, however, was not the cause of the deaths which

had happened with us among the latter. The young dogs themselves frequently fought with great spirit, and their sharp teeth left deep marks in their bleeding ears. The mothers separated them very affectionately if they all belonged to her; but if not, the intruders were severely bitten and often killed by her, from the fear she had for her own.

A tide gauge was prepared and set a-going on board the "Sophia," under the superintendence of Mr. Manson, chief mate, and orders were received it should be registered at least every hour. It would have been very desirable to register it every half hour, but, with our small crew, that was more than could be accomplished without increasing their labours during winter more than would be safe for their The arrangement was a line securely anhealth. chored at the bottom, ascending perpendicularly, through a hole which had to be kept open in the floe, up to the projecting end of the trisail boom, which, from being the ridge of the awning, was eight feet from the quarter-deck, and thence forward and down to the deck by means of two easy-going pulleys. To this descending part a weight lighter than that at the bottom was attached, and as the ship rose and fell with the ice which surrounded her, thus responding freely to the advancing or receding tide, so did the weight against a graduated scale, which could be read

th great spirit, in their bleeding very affectiont if not, the inin killed by her,

CHAP. XII.

set a-going on perintendence of were received it hour. It would it every half hour, more than could ng their labours be safe for their line securely anperpendicularly, pt open in the floe, isail boom, which, ng, was eight feet forward and down going pulleys. To er than that at the ship rose and fell r, thus responding g tide, so did the vhich could be read off to half an inch. The meteorological register, which had been kept almost since we left England, was continued to be kept three-hourly. It would have been desirable also to have had the temperature of the air entered every hour; but, for the reasons already mentioned, this, too, was found to be more than our ship's company could accomplish with safety. The tideguage was beneath the awning; this was a great comfort with coarse weather, since it could be read off, in the depth of winter, by the assistance of the decklight. It was necessary, however, to go into the open air, to clear the hole in the floe through which the line passed; and this was all the more urgent in very cold weather, because then the coating of ice in it was so thick as to derange the indications of the weight against the scale. This opening was called the "fire-hole," from the circumstance that water from it would be useful in the event of fire breaking out on board the ship.

## CHAP. XIII.

## COMMENCEMENT OF THE ARCTIC WINTER.

Foot-prints of a Bear. - Short Excursion. - Squadron at Griffith's Island. - Hummocky Ice. - Boulders raised to the Surface. -Direction of the Tide. - Clothing served out. - Temperature below Zero. - Attempts to reach Griffith's Island. - Party from Captain Austin's Squadron .- American Expedition gone Home .- Wintering in the Pack. - Object of the Party. - Parties to Cape Martyr and Cape Hotham. - Frost-Bites. - Fatigue and intense Thirst. - A Party absent. - Severe Frost-Bite. - Violent Weather. - Pigeous sent off with Balloons. - Return of the Party to Griffith's Island .\_ The Cause of the intense Thirst. - Rockets. - Storehouse finished. - Preserved Pickles, &c. - Banking up the Ships. - Scale of Victualling. - Hunting Parties. - Fox with a Collar. - Party to Griffith's Island. — Return of the Party. — More settled Weather. -Fishing on Kate Austin Lake. - Scurvy on board the "Felix." - Preserved Potatoes. - Carrots. - Measures taken to remove Scurvy. - Thickness of the Ice.

October 2nd. — Mr. Goodsir and I were sent in the direction of Cape Martyr, to observe the position of Captain Austin's squadron. As we proceeded over the soft snow that had fallen but very recently, during a south-westerly wind, we observed recent foot-prints of a huge bear, leading to the westward close along the land. They sometimes appeared to lead out to seaward, and again inland to

WINTER.

Squadron at Griffith's
d to the Surface.—
— Temperature below
— Party from Captain
one Home.— Wintering
es to Cape Martyr and
nd intense Thirst.— A
ent Weather.— Pigeons
y to Griffith's Island.—
is.— Storehouse finished.
the Ships.— Scale of
ith a Collar.— Party to
— More settled Weather.
y on board the "Felix."
asures taken to remove

I were sent in the position As we proceeded allen but very rewind, we observed ar, leading to the

They sometimes and again inland to

the top of an eminence whence a short view could be obtained. In descending those eminences, the foot-marks were altogether absent, but in their room we found one continuous broad mark, which bruin left when he sluggishly threw himself upon his side, and slipped down the declivity upon the snow. It is very likely we should have had a visit from the bear at the ships, had it not been for the dogs, for which its species has no particular attachment. The slightest bark or howl among them would prove quite sufficient to warn him of the danger attending a nocturnal round in Assistance Bay. This was much to be regretted on account of the want of animal food for the use of the young dogs, which we fully expected would be fit for spring and summer travelling. After going westward about seven miles we returned, having seen the squadron at Griffith's Island, and satisfied ourselves that the ships had not shifted their positions relative to one another or to the land. They appeared to be still more closely beset than when they were last seen by Captain Stewart and another person, who accompanied him on the 19th of September.

The ice along the beach was exceedingly rough, and every day seemed to be increasing this condition in a remarkable manner. This was altogether owing to the bottom, which is rendered very irregular by

the action of grounding ice. Towards the close of the season the fringe of ice, which, till then, may have remained close along the land, drifts away and leaves the beach all along the coast exposed to the action of drifting ice, which often comes in with great force and takes the ground. The pressure continues, and whole piles of ice are raised up to a considerable height. This, however, will depend upon the "fetch" which the moving pack may have. The bottom. composed of loose shingle or mud, is raised into a number of irregularities, which are not confined to the high or low water marks, but extend to a considerable distance farther out than the latter. is owing to the heavy ice taking the ground in deep water, while the light ice is carried to the high water mark, where it, too, marks the beach, although feebly, compared with the other. These moraines, as they may be called, remain after the ice which raised them drifts away, and they may vary in height from less than one up to three or four feet. When the whole surface of the water close along the coast becomes covered over with young ice, which rises and falls with the advancing and receding tides, the effect of so many elevations at the bottom will be to throw the ice into a very confused state; each heap at low water presents a circular arrangement of upright fragments of ice, and, when the tide returns,

ds the close of then, may have way and leaves to the action of with great force continues, and o a considerable upon the "fetch" . The bottom, is raised into a not confined to extend to a conthe latter. This e ground in deep ried to the high ne beach, although These moraines, as he ice which raised ary in height from feet. When the e along the coast ng ice, which rises receding tides, the e bottom will be to


d state; each heap

arrangement of up-

n the tide returns,

they are hardly ever lowered to the level of the otherwise smooth floe; in their upright position they rest upon the edge of the heap, and resemble a crater, in the centre of which, but far below its surface, the gravel can be seen; and, by the continued rise and fall of the tide, a hinge-like action is kept up, which invariably raises accumulations of gravel, sand, animal remains, plants (seaweed), and living animals, and also huge masses of rock in the form of boulders or angular fragments, which all become imbedded in the substance of the ice, where they remain until they are set free the following season by the dissolution These accumulations are met with in the of the ice. ice throughout its whole thickness, until it begins to lose the hinge action on the bottom, after which there is little more than the blue ice itself. which the tide leaves dry in this manner becomes exposed to the air; consequently, its temperature is lowered to that of the air, and, when the water returns, congelation goes on very rapidly; the water also escapes to the surface at the junction of the upright fragments with the ice around them, and adds to the thickness considerably, by undergoing early congela-Drifting snow is invariably detained in enormous quantities where the ice is disturbed in this manner; and, before the end of winter, the craters will be all obliterated, and a series of rounded

BOULDERS RAISED TO THE SURFACE.



390 GOVERNMENT CLOTHING SERVED OUT. CH. XIII.

elevations and wreaths of snow, some of which may be twelve to twenty feet deep, will mark the coast for many miles, where the bottom is not quite level. Some of the most regularly shaped of those craterlike eminences presented a magnified resemblance of the blisters which appear in mortar upon a wall, when the lime has not been sufficiently slacked before using. When we approached close to them, the rushing of the water attracted attention, and, on closer observation, we discovered that its direction was westward; on our return to the ships, Mr. Manson was able to satisfy us that the tide was rising, when we observed its westward current; and from this we could safely infer that the flood tide goes in that direction.

A whole suit of clothes was served out to the crews of the two ships, from the sealskin cap and mittens down to the stockings, boot-hose, and sea-boots. The provision that had been made for our Expedition in this respect was most ample; and the Admiralty, by whose orders the articles had been munificently supplied, as well as their respective makers, were equally entitled to our fondest remembrance and warmest gratitude. In this we had an unexceptionable proof of the care which the government of Great Britain has for all who may have the good fortune to be engaged in its services, and a feeling

1850.

of which may mark the coast not quite level. If those craterresemblance of upon a wall, slacked before them, the rushand, on closer

ps, Mr. Manson was rising, when and from this we ide goes in that

out to the crews

direction was

cap and mittens, and sea-boots.
or our Expedition and the Admihad been munificative makers, lest remembrance had an unexcephe government of

ay have the good

ices, and a feeling

was aroused, in the breast of every one, that we should not be deficient in the faithful discharge of the duties which so fond a parent had sent us to perform. On the part of the men, there seemed to be a desire to render implicit obedience to the orders of their officers, and the latter endeavoured to be as merciful as possible in their exactions, and to behave with the utmost courtesy towards those who were under them.

During the fore-part of the day the sky was overcast, and there was a slight fall of soft snow; the wind was from S. E., and the temperature ranged about  $+12^{\circ}$ . In the evening the sky cleared up, and the stars looked out, the wind freshened up from the N. E., and at ten P. M. the temperature was down to  $-\frac{1}{2}^{\circ}$ , but before midnight it was up to  $+7^{\circ}$ , owing to the sky becoming again overcast, which prevented radiation of heat from the earth's surface. The temperature frequently varied in this manner; and we often found that, even at a late hour in the evening, when the sun was below the horizon, the indications of the thermometer were higher if the atmosphere were thick with clouds, than at noon, if the sky were clear and cloudless.

October 3rd.—The weather was clear along the horizon, and objects were plainly visible at the most distant parts of it, although the sky was a little overcast, and heavy clouds were dispersed over the whole

atmosphere. There was a light breeze from about N., and the temperature ranged from  $+10^{\circ}$  to  $-2^{\circ}$  during the whole day.

Mr. Penny and Mr. Petersen had on several occasions made attempts to drive over with the dogsledge to Captain Austin's squadron; but, owing to the roughness of the ice along the land, which afforded the only passage in that direction, and the loaded and thick state of the atmosphere, they never succeeded in accomplishing their object. They started again at ten A.M., and were out of sight in a short time, off the west point of the harbour. In four hours they returned, accompanied by a party from H. M. S. "Assistance," of three men and two officers, the latter being Lieut. Mecham, and Mr. Ede, assistant surgeon, who were on their way to Barlow Inlet, to see if our ships, or the American ships, had found shelter in it. We now learned for the first time that the American Expedition had left this quarter, to return to America without delay; and, as may be readily supposed, we consulted our three-hourly registers of the winds and weather, since the 13th of September, the day on which they were seen passing Assistance Bay at six P.M. The result of this examination of the winds and weather was a difference of opinion, whether they had got clear of the ice, and into the entrance of Sir James Lancaster's Sound.

ze from about
1 + 10° to -2°
ad on several
r with the dogbut, owing to
, which afforded
I the loaded and
never succeeded
by started again
a short time, off
four hours they
from H. M. S.
wo officers, the
Ir. Ede, assistant
to Barlow Inlet,
ships, had found

four hours they from H. M. S. wo officers, the Ir. Ede, assistant to Barlow Inlet, ships, had found he first time that is quarter, to reas may be readily ourly registers of 8th of September, assing Assistance xamination of the ence of opinion, ice, and into the Sound.

There were among us persons who were quite sanguine of their safety, and who believed that they had got clear; there were others, however, who were not sanguine, but low-spirited, and doubted very much the probability that they were safe or We regretted very much that clear of the ice. so much danger as we thought should involve the expedition which the philanthropy of America had sent out to the aid of Sir J. Franklin. peared strange to us that they could have made up their minds so suddenly to take such an important step, as we always understood, by report, that they were provisioned for three years. When they passed Assistance Bay, there was a six knot breeze, which, at nine P.M., three hours later, was down to four. It was from W. N. W., and would carry them to Cape Hotham. At midnight there was but very little wind, and it was from N.; the number one would represent its force, and the temperature of the air was about +15°. On the following day the wind was variable, and never of more force than the number two would represent; the temperature of the air was from  $+19^{\circ}$  to  $+15^{\circ}$ . The next day, Sunday, the 15th, the wind began to blow from W. S. W. at an early hour, and increased in violence till midnight, when it abated a little, and began to veer to the southward; it continued the whole of

Monday and Tuesday, with a force of three or four. and then veered to the E. N. E., and fell to one or The temperature during Monday and Tuesday two. ranged about +20°, having risen from +15°, which it was at, at the commencement of the south. westerly wind on the morning of the 15th. Suppose they got eastward of Cape Hotham, before the wind failed them the evening we saw them, they would have to accomplish thirty miles more before they could be in a position to take advantage of the next southwesterly winds, which to a certainty would close the ice in upon Cape Riley. With even a light breeze they might have got over those thirty miles; and, although we had not such a breeze where we were, the ease might have been different with them at a distance from the land, and probably where there would be more open water, which itself would cause a local difference in the wind, both with respect to force and direction. It was difficult to come to a decided opinion, but it seemed to lean to the side that they would be entangled in the pack, somewhere, but beyond our power of rendering them any assistance. We had heard some of their officers or commanders say, that wintering in the pack was preferable to being in a place of shelter, upon the grounds that the ships would move to and fro with the drifting ice, and be set clear early in the season. There could not have

hree or four,

fell to one or and Tuesday +15°, which f the southth. Suppose fore the wind ey would have they could be e next southyould close the ght breeze they and, although were, the case a at a distance there would be use a local differto force and didecided opinion, t they would be but beyond our tance. We had handers say, that le to being in a s that the ships ifting ice, and be re could not have been a more fallacious idea with respect to the Arctic Regions; and, although it had come from high authority, we never believed that they had the remotest intention of attempting it. I do not know that ever a ship wintered in the pack within the Arctic Circle, without drifting southward. There may, however, be an exception to this in the unparalleled voyage of the "Terror" in 1836.

The Commander of the U.S. Expedition offered to let Captain Austin have any supplies, such as coals or provisions, that the vessels under his command could well spare on the eve of their return to America; but I do not believe that any transfer of stores was made, owing very probably to the circumstances under which both Expeditions had been placed when the "Advance" and "Rescue" bore up on the morning of the 13th. The most remarkable circumstance, however, was that no letters had been sent on board the ships that were to return. One would be inclined to think, that, however short a letter might be, it would be gladly received at home, coming as it were from winter quarters, and conveying intelligence of the winter quarters of Sir John Franklin's ships.

Captain Austin had sent out travelling parties with depôts, in the direction of Lowther Island, for the Cape Walker journey in spring, and also in the

direction of Melville Island. In ... Expedition was reposed no confidence whatever in autumn travelling, especially if any part of the journey had to be performed over ice on the sea, which, even in the month of October, would not be exempted from the danger of drifting about. The greatest objection, however, lay in the extreme changeableness of the weather at this season of the year, and the obscure This can be proved, to the condition of the horizon. entire satisfaction of those who are most anxious to encourage travelling at this season of the year, by referring to a three-hourly register of the weather for the three weeks preceding the first week in October, during which time there will not be found an average of one hour out of the twenty-four in which the weather has been sufficiently clear to enable a person to discern objects distinct on the distant There is nothing in this opposed to what horizon. is known of the science of meteorology, and the laws which govern meteoric vicissitudes. When the sea in the Polar regions becomes almost entirely covered with one continuous sheet of ice, and the land becomes cooled down on the surface, far below the freezing point of water, nothing can be more rational than to expect a steady northerly wind, and a clear and keen atmosphere, and cold always increasing in intensity as the latitude is increased,

r Expedition autumn traourney had to h, even in the npted from the test objection, bleness of the and the obscure proved, to the most anxious to of the year, by of the weather first week in ill not be found twenty-four in ly clear to enable t on the distant opposed to what gy, and the laws

t entirely covered
e, and the land
ce, far below the
g can be more
northerly wind,
and cold always
itude is increased,

provided one continue always on ice or land, as the case may be. On the other hand, if the sea and the land be unequally heated, as must happen to a great extent in autumn, when the ice is drifting rapidly about, and large sheets of water are exposed to the air, to which it imparts a much greater amount of heat than an equal extent of land, and the land again imparts its heat or cold much more suddenly than the water or the ice. this manner, when the face of nature presents the greatest diversity with respect to ice, water, and land, the conditions of the atmosphere, depending entirely upon the conditions of the earth's surface, upon the heat and light of the sun, and probably also upon the phases of the moon, will also vary in obedience to the varying circumstances of which they are the mere results.

The officers of the party shot a bear in the vicinity of Cape Martyr, very probably the one which Mr. Goodsir and I were tracking on the preceding day, which they willingly and kindly permitted us to have for the use of our dogs, upon condition that it should be properly skinned. The spot where they had left it was carefully described, and directions were given how to find it, by bearings from the land and by the position of the ships at Griffith's Island.

By falling in with our Expedition, the intention

the party had of going as far as Barlow Inlet was a little modified, as far as the plan of accomplishing it was concerned. It was determined now that a party should set out for Cape Hotham and Barlow Inlet, with an intention of returning the same night, and on no account run the risk of being caught in a storm; rather than run this risk, it would be better to wait until more settled weather should set in.

October 4th. - At seven A. M. Lieut. Mecham, Mr. Ede, Captain Stewart, and Mr. Goodsir commenced their journey to Cape Hotham and Barlow Inlet; and at the same time a party of nine men, with two sledges and the dogs, went to Cape Martyr to bring on board the careass of the bear. Those of the crews that remained on board were busily engaged building our snow store-house. The morning was very clear and starry, and in this respect it was an exception to the twenty that had preceded it: there was a keen northerly breeze, and the thermometer was so low as  $-5^{\circ}$ , until clouds began to rise from the horizon, and to drift before the increasing wind; then the temperature rose to +3°, but in the evening it again fell to zero, and at midnight to  $-5^{\circ}$ . The barometer was about 29.90, and inclined to rise. As the day advanced the weather became stormy, and before evening there was a strong breeze with violently drifting snow. Some of the men who had been engaged at their

low Inlet was a accomplishing it now that a party d Barlow Inlet, same night, and ing caught in a would be better hould set in.

ut. Mecham, Mr. odsir commenced nd Barlow Inlet; ne men, with two e Martyr to bring Those of the crews engaged building

ing was very clear was an exception : there was a keen neter was so low as m the horizon, and then the tempera-

hing it again fell to The barometer was

As the day advanced pefore evening there ntly drifting snow.

n engaged at their

mason-work came off in consequence of the frequency of frost-bites of the cheeks and ears; none of the sufferers, however, ever lost more than a mere film of the skin, as they had learned by this time to attend to one another's faces and ears.

At five P. M. the Cape Hotham party returned very much fatigued, having travelled as far as one of the bluffs over Dungeness Point, and seen nothing of the "Advance" and "Rescue," to discover which, if possible, was the sole object of their journey. suffered intensely from thirst, and one of them had his fingers slightly frost-bitten while holding the lid of a metallic pocket flask over a flame which had been raised with cotton rags and bits of fat, the refuse of their dinner, for the purpose of melting snow to quench their thirst. The sensation felt in his bare fingers, while he held the metal cup full of snow over the flickering flame, was of a burning character; and, at the time, he thought it was caused by the flame, which very rarely reached so high up on the sides of the vessel.

Eight P.M. arrived, but there were no signs of the return of the party at Cape Martyr; and, as the wind howled and the snow drifted with violence, and obscured the stars, which only peeped out at times, we began to entertain fears for their safety. Reid and I were sent out, with a party of three men and refreshments, to meet them. Our orders were to proceed six miles from the ships, following the beach very carefully all the way, and, if we should not meet them in that time, we were to return to the ships without delay. Occasional glimpses of the stars in the intervals between the showers enabled us to keep in the proper direction when we had a difficulty in making out the beach. The hummocks were a great annoyance, and many a tumble did we get among them; but tumbles were not so bad as going over the knees in the water, which oozed up all round some of them where the ice was not permitted to rise freely with the tide. After proceeding about two miles we were fortunate enough to meet them, and it was so dark that we mixed with them before they recognised us. They were coming on very cheerfully, and like ourselves they often tumbled heels over head among the wreaths of snow and the hummocks. Some of them were very much fatigued, although they had very little to drag, for the dogs dragged one sledge, and the other was left seven miles from the ships when night came on and they could not see to take it along. One of them had the fingers of both hands rather severely frost-bitten. It was not the depth or extent of the frost-bite that I did not like, but the reaction and vesication that had commenced, as the result of partial attempts to restore

r orders were following the I, if we should e to return to glimpses of the howers enabled when we had a The hummocks tumble did we not so bad as hich oozed up all as not permitted proceeding about gh to meet them, with them before coming on very ey often tumbled s of snow and the ery much fatigued, rag, for the dogs vas left seven miles and they could not had the fingers of itten. It was not bite that I did not

on that had com-

attempts to restore

the circulation. That no time might be lost in getting to the ships, each of the party got a little spirits, which quickened their pace considerably, and at ten o'clock we arrived. Each person was minutely examined lest any parts, fingers or toes, might be frost-bitten unknown to the sufferer, but no other person had been the least touched except the person to whom allusion has been made, and, as he belonged to the "Lady Franklin," he fell under the care of Mr. Goodsir after the assiduous use of the remedial agents water and snow, in which his hands were kept for five hours, although during the latter part of that time they were so painful that he almost required restraint to continue them in it. At the end of that time reaction seemed to be commencing, and a system of treatment was adopted which had a tendency to keep it within bounds, lest there should be loss of substance by sloughing. Sensation had not returned to the points of the fingers, and this was taken for a sign that there would be a little loss of substance in those parts. On the back part of some of them, sensation was also deficient; from this we might fear that stiffness in the motions of the fingers might be the result, especially if the true skin should happen to be implicated.

October 7th. - There was a violent storm from N.E., which lasted two whole days and nights. During

YOL. I.

the first twenty-four hours the temperature was about  $-5^{\circ}$ , but latterly, as the wind veered to N. 22° W., and the sky became overcast (for it was only the horizon that was overcast before), it rose to  $+7^{\circ}$ . The snow-drift was sometimes so thick that a person on the ice could not be discerned at a distance of two hundred yards.

No persons went into the open air, and any exercise we had was beneath our awnings, which were securely fastened down. We had great fears for the safety of the travelling parties that had been sent out by Captain Austin a few days previously. If any of them should happen to be exposed to the storm, and find it necessary to accomplish their prescribed distance, it would try their constitutions, if not injure them, and it would prove to them, as has been already hinted at, "that autumn is not the time for sledge travelling in the Arctic Regions."

The weather was beginning to improve, although still it was very squally, and the snow drifted along in great volumes. Lieut. Mecham resolved upon returning with his party to Griffith's Island. During their short stay in Assistance Bay, they were gratified by a display of one of the plans proposed to find out Sir J. Franklin, and hold communication with him in his distant and unknown abode. In the present case, however, it was not with the view of

veered to N.
for it was only
it rose to  $+7^{\circ}$ .
that a person

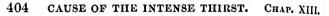
distance of two

, and any exerngs, which were
reat fears for the
ad been sent out
ously. If any of
to the storm, and
r prescribed disons, if not injure
has been already
to time for sledge

improve, although mow drifted along am resolved upon s Island. During Bay, they were plans proposed to old communication wn abode. In the t with the view of

corresponding with Sir J. Franklin's ships, but with home, that Sir John Ross sent off two balloons, with a carrier pigeon attached to each in a small basket. The attachment was effected with great ingenuity by means of a piece of slow match, which would liberate them after twenty-four hours. Sir John said that he expected in that time the wind, which was lair, would carry them into the latitude and longitude of the track of the whalers, and alighting on board those ships they would take a passage to England! The bottom of the baskets was the part by which they would escape, for it was fastened in by means of cord communicating with the slow match. contained a little split peas, to serve as a last meal for them before leaving their temporary abodes on their aërial passage. It was to be regretted that a well-filled balloon made its escape without its load, from the carelessness of one of the officers of the "Felix;" however, another was soon filled, and it was some consolation to know that the one that had escaped would act as a pilot balloon for the others, which, with their cars and enviable as well as immortal pigeons, we soon lost sight of, on their long journey to our native and happy land. There was no person so home-sick as to request earnestly a seat along with them.

Mr. Stewart, and one or two more persons belonging



to our Expedition, accompanied Lieut. Mecham's party to their sledge, which they reached a little after noon. and found in a state of perfect safety; but the sledge which our men had left on the 4th had been discovered by foxes, and the bear's flesh doubtless proved luxurious morsels to them on several occasions during the violence of the recent gale. After saying farewell to Mr. Mecham and his party, Mr. Stewart returned to the ships in Assistance Bay, where he arrived in the evening a little fatigued, having suffered as usual from exeruciating thirst. I believe the true cause of such intense thirst is the extreme dryness of the air when the temperature is low. In this state it abstracts a large amount of moisture from the human body. The soft and extensive surface which the lungs expose, twenty five times or oftener every minute, to nearly two hundred cubic inches of dry air, must yield a quantity of vapour which one can hardly spare with impunity. The human skin throughout its whole extent, even where it is brought to the hardness of horn, as well as the softest and most delicate parts, is continually exhaling vapour, and this exhalation creates in due proportion a demand for water. Let a person but examine the inside of his boots, after a walk in the open air at a low temperature, and the accumulation of condensed vapour which he finds there will convince him of the active state of the skin. I often found my stockings

Iecham's party
ttle after noon,
but the sledge
and been discooubtless proved
occasions during
fer saying fare-

Mr. Stewart rewhere he arrived ving suffered as believe the true streme dryness of v. In this state oisture from the

sive surface which
or oftener every
bic inches of dry
ur which one can
The human skin
where it is brought
as the softest and
y exhaling vapour,

ne proportion a deut examine the inthe open air at a lation of condensed

convince him of the found my stockings

adhering to the soles of my Kilby's boots after a walk of a few hours. The hoar frost and snow which they contained could not have been there by any other means except exhalation from the skin.

October 8th.—Mr. Petersen and several men started with the dogs and their sledge to the westward, along the coast; and in a few hours they were seen returning, with the remainder of the bear's flesh and the sledge on which it had been left laid across the dog-sledge, which the dogs were dragging along so fast that the men could only keep up with them by running. The dogs go very fast, when they are on their return, if they know the way; and then they do not make their track as crooked as when they require to be guided on by the whip.

The weather was very clear during the whole day, and the horizon was remarkably visible in every direction. There was also slight refraction to the westward. Mr. Petersen reported a large space of open water, extending westward to the south point of Griffith's Island, along the south shore of Cornwallis Island, and at the border of the ice which fringed it to a breadth of nearly a quarter of a mile. He said that nothing but water was seen to the westward as far as Griffith's Island, but he did not see the ships there, owing to a low stratum of misty vapour, which obscured vision in their direction.

The temperature of the air was much higher than we could have expected it with such clear weather. It ranged from  $+2^{\circ}$  to  $+9^{\circ}$ ; perhaps, and it is not unlikely, the open water which has been reported, and the gentle easterly wind, may have been the cause of it. Whether we began to be more attentive to our faces and ears with our own hands, I do not know, but frost-bites of those parts were not nearly so common as they had been at first. It is not improbable, however, that the circulation in the skin might have undergone some peculiar initiation, which rendered it less subject to the cold; a slight hardening of the skin, to retard evaporation a little, might be quite sufficient to effect this change.

In case travelling parties from Captain Austin's squadron might have lost their way, or be in the neighbourhood of Assistance Bay, rockets were sent off generally at eight P.M. I do not know whether any of them were ever seen from the other squadron; but some of those which they sent off were seen from Assistance Bay.

October 9th.—As soon as the store-house was finished and the weather proved favourable, we commenced to remove such stores from the ships as we knew would not be injured by exposure to lower temperatures than we would have on board ship. Preserved meat and carrots, bread, flour, sugar, and

clear weather.
os, and it is not
en reported, and
een the cause of
attentive to our
I do not know,
ot nearly so comnot improbable,
the skin might
ation, which renslight hardening
little, might be

Captain Austin's ray, or be in the rockets were sent know whether any other squadron; ent off were seen

le, we commenced ships as we knew to lower temperaboard ship. Preflour, sugar, and other articles of provisions in substantial packages, were removed without hesitation, and so also were the ropes and fittings belonging to the rigging and the sails. It was carefully observed that nothing to attract foxes, or the dogs, was sent out of the ships, and all the provisions were in such packages as should be proof against the teeth of those invaders if they should succeed in forcing a passage, by removing some of the blocks of snow from the entrance, or by burrowing through or underneath the wall.

After clearing out the between-decks, we found abundance of room for spare articles, which had been very much in our way in the cabins, and in our berths, since the commencement of the voyage. In making these changes an opportunity was afforded for examining all the stores, and especially bottles and jars of pickled preserves. Some of them were found burst, and others only with the corks thrown out. solid parts of their contents, and also most of the fluid parts, were not lost; but that part of the latter which contained the preservative principle and resisted congelation was invariably lost. If a bottle of porter became frozen, and consequently broken, a mass of ice was found, which, when thawed, did not yield porter, but a tasteless fluid of a slightly brownish colour, the solid and alcoholic constituents having all escaped. Our ink, too, in small earthern bottles was frozen, and some of the bottles were broken, but none of the ink was lost; for the frozen mass, together with a little fluid which was found in the bottom part of the broken bottles, made as good ink when thawed as if it had never been frozen.

October 14th. - Our crews were busily employed preparing to bank up the ships with snow. Accumulations among the hummoeks and at the beach in various directions were cut up into blocks, and sledged to the ships. This labour was divided among them, some were cutting it up with shovels and long knives, others loaded the sledges, while a third party dragged them to the ships. Nothing but happiness and merriment seemed to prevail throughout, and, after the day's work was over, almost all on board adjourned to the play ground, where various games The red and happy countenances, were followed. glowing with cheerfulness, which one met in the merry groups on the ice almost every evening, were ample indications of health, which were fully confirmed by the shouting, the gambols, and the tumbles in the snow, in which all participated.

Since coming into winter quarters, and establishing regularity in the amount of labour exacted from the crews, the scale of victualling had undergone a modification, which resulted in a great saving

small earthern ne bottles were ; for the frozen ch was found in es, made as good been frozen. busily employed

CHAP, XIII.

S.


busily employed snow. Accumuat the beach in into blocks, and ras divided among shovels and long while a third partying but happiness throughout, and, most all on board ere various games ppy countenances, a one met in the ery evening, were

ted.
ters, and establishof labour exacted
tualling had undered in a great saving

ch were fully con-

ls, and the tumbles

of provisions, without reducing the daily allowance below what would be necessary in such a cold climate. It was always observed that in stormy weather, when the men could not engage in work or gymnastics, the amount of food consumed was considerably less; and since coming into winter quarters, although the temperature of the air had been forty or fifty degrees colder, there was less demand for food than during summer, when the labour which each had to endure was almost in-In serving out provisi , our main tolerable. object was to have the wants of the men supplied as adequately as possible; and as these depended entirely upon the amount of exercise taken, which varied very much at times, and upon the temperature, which also varied, the absurdity of establishing a scale of victualling for the whole year will be plain. In such a voyage as ours, where the object was to keep up health among the crews, without undue waste of the provisions, which could not be replaced, the plan which had been adopted was based upon the most correct principle, and any inefficiency that might attend its operation would depend entirely upon carelessness in keeping correct accounts of the stores as they might be expended. It is well known that, when seamen know that they are on strict allowance, they will continue to receive it, although



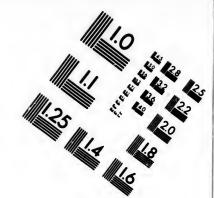
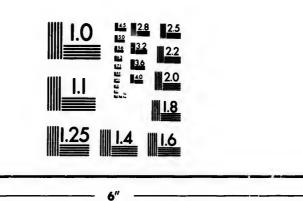



IMAGE EVALUATION TEST TARGET (MT-3)



Photographic Sciences Corporation

23 WEST MAIN STREET WEBSTER, N.Y. 14580 (716) 872-4503

STATE OF THE STATE



it may be much more than they can use; but if they have an idea that their commander is desirous that they should have enough without waste, the person who serves out the stores to the cook receives intimation that their allowance is more than can be used. Perhaps, such a system may appear to throw the ship's stores at the mercy of the crew, and without any doubt it does so; but it is on the safe side, and those in the merchant navy who have tried it can testify that there is a saving in it, of which they could have formed no idea. In the article of bread, in our Expedition, the weekly allowance was six pounds, and, at that rate, we had enough for three years. It was served out every evening, but not weighed, and the result of the not weighing system was generally a saving of nearly a pound per man per week. Of course, such a system is opposed to the beautiful regulations of the navy, and one who consults order and regularity would never wish to see anything superadded that might lead to anarchy; but, notwithstanding, it would be well to adopt some "sliding scale," which might have a safety-valve, both for the health of the crew, and the undue consumption of the provisions.

October 17th.—Our preparations for winter went on very rapidly, in spite of the stormy weather, which was not by any means unfrequent. The temperature

use; but if they is desirous that waste, the person e cook receives ore than can be y appear to throw of the crew, and t it is on the safe navy who have s a saving in it, d no idea. In the lition, the weekly t that rate, we had served out every he result of the not a saving of nearly Of course, such a tiful regulations of order and regularity ng superadded that thstanding, it would cale," which might health of the crew, ne provisions.

ons for winter went ormy weather, which t. The temperature during the three preceding days had been but once below zero, although the sky was generally pretty clear; and the wind was for the most part northerly, or northerly and easterly. The change from thick to clear weather was hailed with great joy, although we should have liked to see the drifting snow also give way for a clear horizon. We had to desist banking snow against the sides of the ships, owing to the floe alongside sinking by the superincumbent weight placed upon it. Its thickness was only twenty inches, and the water from beneath oozed through it and became frozen; but it never became quite hard, and, when a person walked over it, his feet were in danger of being soaked through the cork-soled "Kilby's."\*

Our hunting parties had been very little encouraged by success of late, so that they began to be ill got up and little cared for. The tracks of hares and foxes were frequently seen, but the creatures themselves were so shy, and the colour of their fur so much resembled that of the snow, that none of them were hardly ever seen, except when Mr. Petersen's traps imprisoned some of the latter. Great excitement was caused, in Assistance Bay, by a fox being observed with a collar round its neck. It found its way into

<sup>\*</sup> Named after their celebrated maker at Woolwich.

our store-house, and hid itself among the casks. Twenty or thirty persons congregated at the door by which the poor thing had entered, while some went in to ferret it out; and when it was dragged out, the collar, instead of bearing the names of the "Erebus" and "Terror," as some of us were foolish enough to anticipate, bore the name of H. M. S. "Assistance," written but a few days before.

On several occasions, Mr. Penny and Mr. Petersen, with a dog-sledge, attempted to go as far as Griffith's Island; but bad weather or open water close to the rugged ice at the land always forced them to return. An attempt which they made on this day was successful; and at eight P. M. Mr. Abernethy, master of the "Felix," returned from a journey he had made towards Cape Martyr, and reported that he had seen them strike out from that point in the direction of the ships at Griffith's Island. We felt quite satisfied of their safety; and our disappointment from not seeing the rockets, which were to be sent off as the signal of their safe arrival, was removed.

October 18th. — Mr. Stewart and I went out in the direction of Cape Martyr, with the expectation of meeting Captain Penny, who said, when he left Assistance Bay, that he would return on the following day. The day and the excursion were remarkably pleasant; and although we did not meet our Com-

CHAP. XIII. ND.

nong the casks.

ted at the door

ered, while some

it was dragged

he names of the

of us were foolish

me of H. M. S.

ys before.

y and Mr. Peter-

to go as far as r open water close

forced them to re-

de on this day was

Abernethy, master

urney he had made

d that he had seen

in the direction of

felt quite satisfied

tment from not see-

be sent off as the

moved.

d I went out in the the expectation of said, when he left

turn on the follow-

on were remarkably

not meet our Com-

modore, for he did not return on that day, we did not consider the walk over the crisp snow and unyielding ice altogether unprofitable. The insatiable thirst we experienced had not become one whit more accommodating than it had been on our journeys six weeks before; in my estimation it was much less so, and the enormous draughts of water which we swallowed on our return to the ships would go far to prove that some mysterious outlet had been opened since we left them. The weather was very clear, and the temperature varied about  $+5^{\circ}$ , but it was down to  $+1^{\circ}$ and up to +9°; there was very little wind in the morning, but at night it freshened up to a strong breeze from N. or N. 22° W.

October 19th.—In the morning the weather was very unpromising, and we had no expectations that Captain Penny would be able to return; at noon the wind had fallen considerably, the sky was remarkably clear throughout its whole extent, and the thermometer was at +4°, but falling very fast. In the evening, Captain Penny and Mr. Petersen arrived, from whom we were glad to learn that all in the other squadron were in good health and spirits, and that no disaster had befallen any of the travelling parties that had been out in the first week of this month, although some of them were detained in their tents for two days in succession. Slight frostbites had occurred, but none of them were of a serious nature. Little or no good had been accomplished by these parties, except that some experience, both by men and officers, had been obtained; and in that respect much good might be the result, although it perhaps hardly compensated the great risk that was incurred.

October 30th. — The temperature of the air had fallen much in the preceding fortnight; the lowest we had observed was—14°, and it happened at a time when the sky towards the zenith was very clear and cloudless, although there was over the land and the horizon in some parts a thin misty film, which obscured vision a little. The weather was every day becoming more settled and the air sensibly drier, for there was scarcely a half-day in which the blue sky could not be seen, nor a night in which the stars were not twinkling like sparkling diamonds on the deep blue expanse which enveloped the bleak and dreary world around us.

The fishes that had been observed beneath the ice in Kate Austin Lake on the 14th of September were discovered to be a species of salmon, and on several occasions some of our men succeeded in hooking a few, through holes which they opened for the purpose in the ice on the lake. They did not appear to be very numerous, nor were they very keen in taking

ER.

them were of a nad been accomsome experience, obtained; and in e result, although the result is that was

e of the air had night; the lowest appened at a time was very clear and the land and the y film, which obser was every day air sensibly drier, in which the blue in which the stars diamonds on the ed the bleak and

ed beneath the ice of September were non, and on several eded in hooking a pened for the pury did not appear to very keen in taking

the bait, which was generally a portion of the skin from the breasts of those that had been caught. The first one or two that were caught took a piece of pork or some animal substance of that kind; various schemes were tried, but none suited so well as the hooks, and I believe some of them failed altogether. From thirty to forty pounds were brought to our two ships, and perhaps half that quantity to the "Felix."

On Trafalgar day, which every naval officer commemorates with veneration, when our friends, the gallant Sir John Ross, Commander Phillips, and Dr. Porteus of the "Felix," met us at dinner on board the "Lady Franklin," we had a hearty dish of fresh salmon. Sir John said that he would endeavour to get a large one, which he himself should carry to Captain Austin, at Griffith's Island, although the distance was at least twenty miles. He was quite elated by the discovery that had been made; for it recalled with great force to his recollection how much indebted they were, in the "Victory" voyage at Boothia Gulf, to the supplies of salmon they obtained from lakes in the neighbourhood of their encampments. The ice on the lake was two feet thick, and the water at the bottom was at a temperature of 33° to 34°. It was rather a novelty to see one here and there, over the whole surface of the lake, squatted flat upon the ice, at a hole, watching his hook and line, and continually removing from the surface of the water films of ice, which the low temperature of  $-10^{\circ}$  to  $-14^{\circ}$  as speedily produced.

Symptoms of scurvy broke out on board the "Felix," and threw the crew of that ship into a panic, which could hardly be removed without leaving impressions upon our crews that they too might be affected in a similar manner. It was impossible to make light of it, for every sailor has a good idea that scurvy is present when there are such symptoms as languor and indisposition, spongy gums, ædematous legs, and stiffness of the joints, especially the knees. accompanied by livid spots, not unlike the result of contusions. The appearance of scurvy, so early as four months and a half after leaving home, certainly implied that the provisions which had been in use were exceedingly faulty. We learned that the scale of victualling was very generous on board the "Felix," and that a very large proportion of preserved potatoes Now it comes to be a most imwas in daily use. portant question: Did scurvy really appear among persons using preserved potatoes? If it did, then that tuber loses its valuable anti-scorbutic properties in the process by which it is preserved. I believe the crew of the "Felix" used them ad libitum for upwards of two months previous to the appearance

ıx." k and line, and e of the water ature of -10° on board the hat ship into a d without leaving

ey too might be as impossible to s a good idea that uch symptoms as gums, ædematous pecially the knees, nlike the result of curvy, so early as ng home, certainly d been in use were

nat the scale of vic-

rd the "Felix," and

preserved potatoes

to be a most im-

eally appear among ? If it did, then corbutic properties eserved. I believe them ad libitum for s to the appearance 1850. MEASURES TAKEN TO REMOVE SCURVY. 417

There was but one course to be of that disease. pursued with respect to the "Felix," and that was, to send supplies of antiscorbutics, as we might be able to spare them; for it was very clear that the provisions she had on board were not equal to the removal of that disease, since it had come on under their use. Accordingly, the preserved carrots, with which our expedition was so munificently supplied by Mr. Hogarth, were highly prized by the crew of the "Felix," and a larger allowance of them was granted every week. Fresh potatoes, too, were devoured in a raw state by some of them, and this evidently proved the great demand there was for succulent vegetable matter. We let them have potatoes to be used in this way as long as they could be spared. The man who was affected sensibly with the disease was allowed some porter, which was sent over once or twice a week for his special use from the "Lady Franklin." It may appear strange that a disease in another ship, which was quite independent of our expedition, should call for aid upon its first appearance. We wished to prevent it taking a deep hold of those who were likely to be affected by it; and it was with this view that such active measures were adopted, knowing that, if once it fairly established itself in their minds as well as in their bodies, far greater supplies would be required; nor would they be equally useful then in VOL. I. EE

curing the disease as they might be now in preventing it. It must be acknowledged, however, that although they were very reluctantly received, owing to the etiquette which was necessary to be observed with respect to stores belonging to the Government, they were consumed without any such feeling, in obedience to the wants and longings which their absence had excited in every person on board the "Felix." If we had permitted the disease to have gone on without heeding it, except by merely inquiring for those affected by it, in another month it would have been probably established to such an extent that five times the quantity of supplies that would check it now would then hardly keep it in abeyance.

The ships were by this time almost completely banked up with snow, and a gangway of the same material, with two parapet walls sloped gradually from the door in the awning to the surface of the ice. The dogs were now located on the ice in a little snow-house at the ship's bow; with a quantity of straw between them and the cold and soft ice beneath. The ice in the harbour was upwards of two feet thick. Since the 26th of September, when it was ten or eleven inches, it increased at the rate of half an inch per day. The ice on Kate Austin Lake presented the same thickness with that in the harbour, although it was seven or eight inches

w in preventing
r, that although
l, owing to the
e observed with
overnment, they
ing, in obedience
r absence had ex"Felix." If we
gone on without
g for those affected
twe been probably
at five times the

almost completely
gway of the same
sloped gradually
to the surface of
ocated on the ice
hip's bow; with a
and the cold and
harbour was up26th of September,
it increased at the

eck it now would

The ice on Kate thickness with that even or eight inches thick when the harbour was one continuous sheet This may appear rather strange, seeing that fresh water freezes at a higher temperature than sea-water; but it may be proper to observe that seawater ice, from the saline matter which it contains, will probably conduct the heat faster from the water underneath than fresh-water ice, and also that the saline matter, reduced to a low temperature at the surface, sinks while the water is congealing, and cools the stratum into which it descends. a little beyond the beach - to which allusion has been made already - were frozen to the bottom, although the depth of some of them was more than two feet. This is probably owing to the proximity of the ice on the surface with the bottom which must conduct the heat away from the water, laterally, in addition to the action of the air at the surface. It is not improbable that in the centre of Kate Austin Lake the bottom does not present ice even after winter has devoted itself to the extension of the ice from the sides towards the centre. Here, then, we would find a perforation in the frozen crust, which envelopes the earth's surface in this high latitude. Were it not so, it is highly improbable that the salmon could exist between two ices.

November 3rd.—During the whole of the month of October the sun was very frequently attended by

most beautiful and brilliant parhelia and parhelic circles, which were, for the most part, prismatic at first, but were always becoming less so as the meridian altitude decreased. At noon this was remarkably well seen, for the mock suns were so bright, and of the same yellow colour as the sun, that it was very difficult to make any distinction between them. Where the sun itself was, there appeared to be two suns, placed the one above the other, not vertically, but at an angle of 45°, and a little more than one diameter apart. The temperature of the air always varied according to the state of the weather, with respect to cloudy or clear, and the direction and force of the winds. The minimum for the season was -18° during a north-easterly breeze and clear weather, and the maximum for October was + 18° during a south-east wind and thick weather. During the nights, which now were beginning to be rather long, the sky was generally very clear, and nothing could be more pleasant than a midnight walk on the floe about the period of full moon. We looked forward to the winter with great confidence that it would be short and happy, as our circumstances had to be accommodated to the absence of the sun for a short time.

CHAP. XIII.

a and parhelie t, prismatic at so as the meriwas remarkably so bright, and un, that it was between them. appeared to be the other, not nd a little more nperature of the the state of the or clear, and the The minimum for th-easterly breeze mum for October and thick weather. re beginning to be ly very clear, and an a midnight walk full moon. We h great confidence py, as our circum-

to the absence of

## CHAP. XIV.

## DURING THE ABSENCE OF THE SUN.

Temperature of the Cabins.—Vapour in the Berths.—Bad Effects of damp Beds .- Temperature of different Regions, and the Presence of Moisture.—The Esquimaux lost.—Scurvy extending.—Theatricals. -School. - Libraries. - Peculiar Meteoric Phenomenon. - Violent Gule. - Soft and hard Snow. - Paraselenæ. - Lucubrations in the open Air. - Mull from the Bottom. - Infusoria. - The Weather in November. - Luminosity of the Sea. - A minute Acaleph. - Temperature and Density of the Sea-Water. - Experiments. - The shortest Day. - Christmas. - Balls und Masquerades. - Supposed Route of the Missing Ships. - Open Water in Barrow Straits. -Refraction. — Aurora Borealis. — Temperature. — Mercury frozen. - Preparations for Travelling. - Temperature of the Ships. -Bedding .- Washing .- Condensed Vapour in the Funnels .- Barrow Straits still open. - Chloride of Silver not blackened by free Exposure. - Water-Cresses. - Porter and Ale frozen. - Raw Potatoes. - Soot in our Cubins. - Return of the Sun. - Effects of Winter.

Nov. 14th. — Soon after coming into Assistance Bay, the temperature of the secluded parts of the ships fell so much that the vapour in those parts became condensed, and appeared on bolt ends and the ceiling in the form of large drops, which sometimes ran down in streams, much to our annoyance, especially when it occurred in our sleeping-berths. Some of the crew—and I among the number—complained of rheumatic

pains of the joints, which were always removed for the time by walking and exercise, and were undoubtedly the result of the dampness of our beds. After the temperature of the atmosphere fell, as the season advanced, these apartments became cooled below the freezing-point of water, the result of which was the congelation of the condensed vapour into ice, which accumulated enormously in our beds, so that it was by no means unusual to find our blankets adhering to the boards close to the ship's side, and occasionally one's night-cap would become fixed in a similar manner. For six weeks the temperature of my little cabin was not above the freezingpoint of water, and it was generally about  $+22^{\circ}$ . Of this I had an excellent proof in the fact, that a tumbler containing a large mass of ice in its bottom lay upon its side for the whole time without the latter being dis-But our rheumatic indisposition disappeared entirely; and every person was satisfied of the truth of Captain (now Sir Edward) Parry's observation, that no inconvenience arose from the condensed vapour while it remained in the form of ice, no matter in what quantity it accumulated. banking up had been brought to a close, and our decks were covered with a layer of snow over halfinch boards, with felt underneath, the ice in our beds again melted, and water dropped into our blankets

removed for and were uns of our beds. ere fell, as the became cooled the result of indensed vapour sly in our beds, and to find our see to the ship's would become weeks the tem-

ove the freezing-

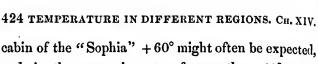
about +22°. Of

ct, that a tumbler

bottom lay upon
e latter being dissition disappeared
isfied of the truth
rry's observation,
n the condensed
form of ice, no
lated. After the
a close, and our
of snow over halfthe ice in our beds
into our blankets

until they were sensibly wet. The re-application of the cause excited our rheumatic affection; and we could have wished the embankments and the snow on the deck had been a little less extravagantly applied until the diminution of the temperature of the external air again reproduced the ice, after which everything went on comfortably. It would never have suited to keep up a heat on board ship to prevent the condensation of insensible vapour into water; for the difference between the two temperatures to which we should be exposed on board ship and in the open air would be so great as to injure our health. The safest temperature for men to live in on board ship during winter is about +40° or +50°; but a range of from +30° to +55° may suit very well; and with it, in the main cabins, hoarfrost in the beds will never thaw if they are arranged along the ship's sides, where the beds are generally placed. It may appear exaggerated to state that the difference between the two temperatures to which we might be exposed alternately many times in the day throughout the winter, would, even with the above moderate, and in the eyes of some very low range, be greater than the change which a person would experience by being transferred from the severest winter in Great Britain to the hottest part of the intertropical regions. For example, in the

1850. TEMPERATURE IN DIFFERENT REGIONS. 423



and, in the open air, not unfrequently -40° would doubtless be felt before the end of winter. Between these two extremes there are 100 degrees, - fully three times as much as the difference between the mean temperature of Great Britain and that of the tropics. But if the cabin should be heated up to  $+72^{\circ}$  or more, and the air cooled down to  $-50^{\circ}$ . which also may be expected, the two extremes would be found 122 degrees apart. Let 122° be added to +38°, about the mean temperature of our winter months, and the result will be +160°, - something unheard of, so far as I know, in the hottest tropical climate. This will explain the difference of temperature to which we were alternately exposed; and it will show that two distant extremes of heat and cold can be endured with impunity when there is little or no moisture present, and when those extremes are not owing to undue heating, but to low degrees of cold. It will also be clear, that nothing can hardly be more absurd than to increase the distance between these two extremes by the extravagant use of fuel, which ought to be used moderately, and is one of the most indispensable articles in an Expedition in the Arctic Regions.

The Esquimaux on board the "Felix" disappeared, and no one knew whither he had gone. It was conjectured that he had left his ship with the inten-

en be expected, ly -40° would nter. Between degrees, — fully ce between the and that of the e heated up to down to  $-50^{\circ}$ , extremes would 22° be added to e of our winter

60°, - something hottest tropical rence of temperaexposed; and it mes of heat and ty when there is when those exheating, but to so be clear, that d than to increase extremes by the ought to be used

rctic Regions. Felix " disappeared, gone. It was conip with the inten-

most indispensable

tion of going to Griffith's Island, but the weather proved so exceedingly stormy for two days after he had been missed, that few expected he should have found his way, or have been able to plod on over the hummocks and the deep wreaths of snow. he accomplished the journey he had undertaken; but, "starless exposed," he had to pass one night in the open air, at the mercy of the howling winds, and drifting as well as driving snow, while the temperature of the air varied from  $-10^{\circ}$  to  $-3^{\circ}$ . Should a bear, in one of his midnight rounds, have haply crossed the track of poor Adam Beck and followed it up, I leave the reader to conceive the appalling result. After remaining a few days on board the ships at Griffith's Island, he was dismissed by Captain Austin, who readily conceived the anxiety that prevailed concerning him on board the "Felix," and in Assistance Bay generally; and he arrived at his own ship, which he fully expected he had left for the winter, on the same day that he left the other squadron.

The crew of the "Felix" were still affected with scurvy, and new cases were occurring, without the old being removed from the sick list. Dr. Porteus found it an arduous duty to keep up the spirits of the sufferers; and it was not without its difficulties, for the treatment he could adopt without altering the bill of fare, which was impossible by their own resources. would prove of very little value in the removal of the disease. The raw potatoes were still eaten with avidity. and the allowances of carrots, &c. were increased to meet the increasing demand. One poor man, over whose grey head many a coarse and stormy night had passed on the ocean, had a knee affected to such an extent that he could not get out of bed. It had suffered from some violent injury many years previously, but appeared to have quite, or nearly quite, recovered its perfect use and freedom of motion, until, more than two months ago, symptoms of weakness and swelling came on, and gradually became worse, until he was fairly laid up by it. In his case we had an early and an unequivocal indication of the presence of scurvy on board the "Felix" before it had been generally understood or allowed that there was present any disease whatever. The eagerness with which our preserved and fresh vegetables were sought after, was a proof that they excelled in nutritious properties the preserved potatoes, so abundantly in use on board the "Felix." been made to this already; but even here the question must not be permitted to drop, until it shall be proved that they really did or did not prevent the appearance of that disease.

On the fourth of this month, when our universi-

1850

own resources, removal of the en with avidity, re increased to poor man, over d stormy night affected to such of bed. It had nany years preor nearly quite, dom of motion, mptoms of weakradually became y it. In his case cal indication of e "Felix" before or allowed that The eagerver. l fresh vegetables t they excelled in potatoes, so abunx." Allusion has ven here the ques-, until it shall be not prevent the ap-

when our universi-

ties in Scotland were receiving thousands from all parts of that happy country within their venerable walls, to commence the labours of the session, and when the long evenings for balls, theatres, and operas, were setting in, and fashionable life was beginning to leave its pleasant rustic seats, to pass the winter in many a flourishing city, the Arctic Academy was opened under the favourable auspices of our commander; and the boards of the Royal Cornwallis Theatre were graced by a company of actors, who seemed determined that their audience should not want the amusement to be derived from their able performances. Mr. Goodsir and Mr. Stuart, the medical officers of the "Lady Franklin," were the directors of the performances, and Walter Craig, one of the seamen of the same ship, was the stagemanager, while the performers were selected from time to time out of the respective crews of the three ships in Assistance Bay. The music was generally tolerable, and certainly the songs were such as to disarm, if not to charm, the severest critic. diversity of character, even among forty individuals, presented almost every shade from the sturdy Highlander to the Cockney. Those who were most desirous to please their audience generally made the greatest number of failures; but, if possible, the amusement of a "break down" was better than the completion of the piece; although those through whom it occurred were always disappointed. theatre was on board the "Lady Franklin," and there was comfortable accommodation for upwards of fifty Sir John Ross and Commander Phillips persons. were generally present; and nothing was more common than to see the Arctic admiral keeping time to the music with both feet and hands, and at the conclusion of a piece uttering a few words of approbation, which were as heartily merited as they were bestowed. All went to the theatre to laugh and be laughed at: and those who "broke down" afforded as much amusement as those who went smoothly and "charmingly "through their performances. Saturday night was generally chosen for these festivities, until the good sense of the commanders thought that the Sunday duties were interfered with, and then some other night or nights of the week were appointed. The preparations which generally preceded the performances for one evening, and the subsequent small talk concerning merit and demerit, occupied the attention of the seamen, and enabled them to pass over hours that might have otherwise been taken up in despondency, which doubtless could not be conducive to health.

The printing press which had been provided for us before leaving home by the kindness of some friends 1850.

those through pointed. The klin," and there pwards of fifty nander Phillips was more comceeping time to and at the cons of approbation, y were bestowed. d be laughed at; forded as much chly and "charm-

Saturday night tivities, until the hought that the h, and then some k were appointed. preceded the persubsequent small, occupied the atled them to pass ise been taken up could not be con-

een provided for us ess of some friends was very useful in printing the bills, announcing in detail each of the performances, and giving fictitious names by which the characters were to be sustained. One of the most amusing of the songs was that of "Shon McNab;" and it pleased so well, that scarcely a "theatre night" was permitted to pass without it; so well indeed, that "special requests" for it became very common, and the person who represented the original "Shon," although not a Highlander, became a general favourite with men and masters, but with none more than with Sir John The dresses for some of these occasions could Ross. not be got up very sumptuously; however, some calico (both black and white) which had been supplied to the Expedition by the extreme kindness of Mr. Smith, for the purpose of making kites, became very useful in this way, without interfering with its usefulness and application to the purposes which its generous donor had originally intended.

The school was conducted four nights in the week, and three hours each night, in the half decks, by the medical officers of both ships; and, generally speaking, the men appeared to be very desirous to improve in the various branches of a common school education. Reading, writing, and arithmetic, were attended to, and, occasionally, geography was introduced. Some of them were really very ignorant; and those were

the persons who were least desirous to learn anything that cost them an effort. It was heartless work for the man of thirty-five, who had been married for fifteen years, to sit for hours together poring over the simplest arithmetical calculations. There were about a dozen in the "Sophia" who gave fair promises that before winter was over they should be able to work a lunar distance, or navigate a ship to any part of the world. They all appeared to be interested in geography; and although we were. very deficient in geographical books and maps, having only one very old map of the world, and a single copy of that excellent work, "Johnston's Physical Atlas," which did not belong to the ship, it was astonishing with what facility a very correct idea of the form of the earth, the distribution of land and water, the sources, directions, and terminations of the rivers, the mountain chains, with their heights, the extent and boundaries of kingdoms, the distribution of heat and cold, of animals, and of the varieties of the human race, was obtained by persons who could hardly sign their names, when practical illustrations of the various subjects were made. From the experience of seamen in their voyages round the world, now crossing it from east to west, and again running due south or north, while a third time they traverse it from

learn anything heartless work peen married for her poring over There were 18. who gave fair r they should be avigate a ship to appeared to be though we were. ooks and maps, f the world, and ork, "Johnston's long to the ship, ility a very corrth, the distribuources, directions, s, the mountain ent and boundaries heat and cold, of e human race, was hardly sign their ons of the various kperience of seamen d, now crossing it nning due south or y traverse it from Quebec to Australia, thence to the Cape of Good Hope down to New Zealand, and up the Mozambique, eastward through the Straits of Malacca, saluting the Celestial Empire, thence round by Cape Horn, stealing guano from the Chilotans and the Patagonians, after they have paid their respects to the Emperor of the Brazils, and been taken before the Consul at Rio de Janeiro, for attempting to run away for the "diggings" at California, their understandings are easily reached, when geography is made practical by continual reference to the map, and to the fact that the world is round. It was found that much good was to be done by bringing geography before them; for generally, after they were left by their teachers, discussions were commenced whether Cape Horn is an island, or the Chinese are all Romanists like the Mexicans, and whether the crocodiles of the Nile and the alligators of the Mississippi are the same species of animals; and it was often necessary to reply to their interrogations, and to settle disputes, upon which had been exhausted all the experience they could accumulate in the forecastle, where there were persons who had been in all parts of the world.

We had slates and pencils which had been supplied at Aberdeen, and also some paper, a little of which could be spared to the seamen. This

proved very useful to all who had a taste for writing and arithmetic. About eighty volumes were sent on board the "Sophia," and upwards of twice that number of books on board the "Lady Franklin," by the government, for the use of their crews during winter. These we found very useful; and it was fortunate we were permitted to change them from the one ship to the other, as soon as they were read. Through the extreme kindness of Lady Franklin, some very useful works on the Arctic Regions were sent out to us in one of the ships under the command of Captain Austin, which we received about the end of June, when we first had communication with that Expedition. One of the seamen who had been in search of Sir John Franklin a great many years ago on the coast of Van Diemen's Land, received a book with his name inscribed in it by that lady, on which account he prized it very highly. We also had a small collection of religious books from the library of the Mariners' Chapel, Aberdeen, for which we were indebted to the kindness of Mr. Longmuir, the minister of that chapel, whose zeal for the general welfare of seamen entitles him to their thanks and support. These books, together with tolerably large collections belonging to the officers of both ships, were put into the men's hands from time to time, and exchanged as often as

aste for writing umes were sent ls of twice that Lady Franklin," of their crews very useful; and to change them as soon as they kindness of Lady on the Arctic one of the ships ustin, which we when we first had ion. One of the Sir John Franklin t of Van Diemen's name inscribed in he prized it very lection of religious Mariners' Chapel, lebted to the kindter of that chapel, of seamen entitles These books, ort. llections belonging e put into the men's changed as often as was necessary; and of course the result was, that a taste for reading was acquired by them, which increased with their increasing knowledge. For our use in the cabins our own collections afforded much more varied reading than our time would allow to follow up; and from the collection that belonged to the ship we could get a reading of the Admiralty Manual of Scientific Enquiry, "Darwin's Naturalist's Voyage," "Humboldt's Cosmos," &c. &c.; books which are inseparable from the libraries of travellers and seamen. Some of us had no small reason for regretting that the Admiralty Manual had not come into our hands before leaving England, where alone provision could have been made to enable us to follow up the valuable investigations which are therein succinctly treated.

On the 9th, 10th, and 11th we had a violent snowstorm, which came on very suddenly from south-east: the barometer had been falling with a light northerly breeze, with clear weather and almost a cloudless sky, for twenty-four hours previously, the temperature ranging from - 17° to -10°. On the previous night, between the hours seven p.m. and midnight, there was an appearance on the southern horizon which a little resembled aurora borealis, and illuminated the snow beneath it. It commenced about south-east and

VOL. I.



434 PECULIAR METEORIC PHENOMENON. CHAP, XIV.

moved imperceptibly to south-west, where it disappeared about or soon after midnight. The oscillatory motions of the aurora were altogether absent, nor was there the usual arch-like appearance. only respect in which it had any resemblance to that beautiful meteoric phenomenon, was in the light yellow colour with which the snow beneath was enlightened. Immediately before the gale came on, the wind was from north, and the temperature was -17°. In less than ten minutes there was an eight-knot breeze, and the temperature was up ten degrees. The change was so sudden, that the funnels through which the smoke had to escape had not time to accommodate themselves to the new and opposite direction which the wind assumed: the result was, that our cabins instantly filled with smoke, and the alarm of fire was given; but this alarm was soon put down, and the smoke escaped by its proper passage as soon as the wind skews of the funnels were shifted to the weather side. In the same time the barometer fell nearly 10th of an inch; and after thirty hours of an incessant gale, which the number 11 might represent with regard to force, accompanied by snow, when the first sign of amendment took place, it had risen but  $\frac{1}{200}$ th of an inch, having fallen ·505 from 29.75 to 29.345; and the temperature increased gradually from  $-17^{\circ}$  to  $+8^{\circ}$ . It con, where it disap-The oscillatory ether absent, nor appearance. The

ENON. CHAP. XIV.

appearance. The sy resemblance to enon, was in the the snow beneath afore the gale came and the temperature minutes there was emperature was up so sudden, that the se had to escape had lives to the new and

wind assumed: the
nstantly filled with
re was given; but
vn, and the smoke
re as soon as the
vere shifted to the

he the barometer fell

number 11 might ce, accompanied by hendment took place, inch, having fallen and the temperature

7° to +8°. It con-

tinued fifteen hours longer. In this time the thermometer rose to  $+13^{\circ}$ , and the barometer to

29.45; after which, having abated to a force represented by three, it veered round to north-west, and blew violently for upwards of twenty-four hours longer. In this time the temperature fell

to -17°, and the barometer rose to 29.90, and clear weather was established as the wind fell. The snow which had fallen and accumulated into

wreaths during the south-east part of the gale, was removed almost entirely; and if persons happened to have been walking over them in any part,

the foot-marks, which had been left by sinking deep in the soft snow, remained raised distinctly above the surface of the original snow on which the

recent wreaths had formed. This was owing to the compression caused by the weight of those passing over it, and it prevented the snow beneath the mark of the sole being driven away. We had

a clear proof in this that the wreaths which accumulated during south winds were not permanent, while no wind whatever could affect those that had accu-

mulated during northerly winds.

November 23rd. — That beautiful meteoric phenomenon which is described by Sir Edward Parry, and in all respects resembles a parhelic circle (paraselenæ), was observed in the evening. The sky was

almost perfectly cloudless at the time, the only exception to this being a thin mist or cloudy film. which was drifting on the horizon and the northwestern sky, before a gentle northerly breeze. It is pleasant in these regions to walk by moonlight. The stars blinking as if they were about to go out. the bright moonshine, the pure blue sky, and the snow of spotless whiteness, all excite the profoundest admiration of the works of the Most High. The deathlike stillness which reigns throughout nature carries us away into the world of spirits, and we are thrown passively into the wide arms of Omnipotence, until the cracking sounds of the rending ice around the harbour when the tide is receding, or the noise of the young ice at the offing, which resembles the mingling sounds of distant waterfalls when it is advancing, remind us that we still belong to the cold and dreary world.

A portion of the fine mud, and a little sea-water from the bottom of Assistance Bay, seven fathoms water, which contained abundance of decomposing vegetable and animal matter, and living polygastrica, was allowed to stand for a few weeks in my cabin, where the temperature was frequently below +24°, and never above +32°. The mud settled to the bottom of the vessel, and left about an inch in depth of supernatant fluid, which I examined very frequently. It soon teemed with infusoria exactly the same as those



1850.

ONS.

time, the only exst or cloudy film, on and the northrtherly breeze. It walk by moonlight. ere about to go out, ie sky, and the snow the profoundest ad-The death-High. hout nature earries , and we are thrown Omnipotence, until ding ice around the g, or the noise of the sembles the mingling hen it is advancing, b the cold and dreary

nd a little sea-water Bay, seven fathoms ance of decomposing d living polygastrica, weeks in my cabin, quently below  $+24^{\circ}$ , d settled to the bottom nch in depth of supervery frequently. It ctly the same as those that had been in it on the first examination to which it was subjected, immediately after coming into my possession; and I could follow them on the field of the microscope, as they enjoyed their merry pastime in thousands among the shreds and meshes of organisable matter in which the fluid abounded. individuals were frequently observed, full of ova, which they could be seen permitting to escape into the fluid, in which they were to take up their future abode. A little of this fluid was added to about twenty times its volume of sea-water in a wine-glass, and allowed to remain quiet and undisturbed for ten days, exposed to the air, except under such a cover as might prevent the access of dust, and to a temperature of +27° to +34°. In a day or two a film of creamylooking organisable matter appeared on the surface, which prevented evaporation, and thus assisted its countless inhabitants to maintain a higher temperature than that of the air around them. The first examination proved that reproduction was going on by the discharge of ova, which appeared like a pavement of sparkling ocelli in the cambium on the surface; while the water itself presented a living mass of creatures of great beauty and fertility. Subsequent examinations, after the cambium had disappeared from the surface and evaporation had commenced, showed very clearly that reproduction was going on, not by

the discharge of ova now, but by transverse fissure. I could see twos very abundant, some attached by what appeared to be a very slender hold, which often gave way before my eyes, while others were attached from side to side, and between those two extremes there were The cilia of both seemed to all stages of separation. act simultaneously from a state of perfect rest to active motion, - now standing, now moving forwards, now backwards, slower, quicker, to this side and to that: now appearing to be listening attentively, and again running, as if from an enemy: each two acted with the utmost harmony, and, slender as the bond of union might be when a magnifying power of 280 diameters could not detect it, they appeared to be under the in-It was very pleasant to fluence of the same will. watch them between two plates of glass, with a microscope; and not without reluctance did I wipe them into a towel, and out of existence. also very large naviculi in the fluid, which at one time I thought were reproduced by longitudinal division: this was very doubtful, for they did not appear to multiply in nearly the same proportion as the ciliated species, nor was I certain that they were in a living state or endowed with the power of locomotion.

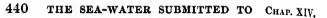
November 30th.—During a northerly wind and a clear sky, on the first day of this month, the temperature fell to  $-17^{\circ}$ . The maximum  $+13^{\circ}$  was on the 11th, during a strong S.E. gale, accompanied by

ansverse fissure. I e attached by what d, which often gave were attached from extremes there were a of both seemed to perfect rest to active oving forwards, now ais side and to that; tentively, and again each two acted with r as the bond of union wer of 280 diameters ed to be under the inwas very pleasant to of glass, with a miuctance did I wipe kistence. There were uid, which at one time longitudinal division: ey did not appear to portion as the ciliated they were in a living er of locomotion.

northerly wind and a this month, the temaximum +13° was on gale, accompanied by thick snow. The minimum -24° was on this day, during a northerly wind and clear weather. The lowest temperatures always occurred during northerly winds and clear weather. The winds were now prevailing from about N. or N. 22° W., although occasionally there were smart breezes from the southward, accompanied by dense falls of snow.

The floe in the harbour was upwards of three feet thick, but even at this thickness it yielded to the weight of snow which had been banked up around the ships; and the "Sophia" was in consequence surrounded by a trench of water, which was deepest close to the embankment, and shallowed away gradually until, about six or seven feet from it, there was no water nor deflection of the ice. The water thus coming to the surface did not all freeze, although the temperature was much lower than would be necessary to freeze the surface of sea-water. A part of it, however, became frozen, and the remainder, charged to saturation with the saline ingredients, sought its way through the ice to the water underneath.

We had frequent displays of Aurora Borealis; but in consequence of not possessing the necessary instruments, the magnetic perturbations of which that beautiful meteoric phenomenon is the result, passed by unheeded. The atmosphere was every day becoming sensibly clearer and freer from vapour,



During the absence of the moon, the nights exhibited that dark appearance of the sky towards the zenith, which is so common in the Arctic Regions; and which is owing to the absence of vapour, and a rarefied condition of the atmosphere.

The crew of the "Felix" were beginning to cheer up. Eight cases of scurvy had occurred by this time, all of which were inclined to improve under the use of the carrots, which continued to be supplied from the "Lady Franklin." The other stores of the "Felix," such as lime-juice and sugar, were beginning to be very short. The deficiency was made up from our Expedition, as far as was consistent with our own safety and the demands of the invalids.

December 3rd.—The sea-water in the fire-hole astern of the ship was frequently observed to be luminous, especially when agitated by the tide-line that passed through it to the bottom. I endeavoured on several occasions to ascertain the cause of this, by examination with a compound microscope, and also with a simple lens; but there was considerable difficulty in doing so, from the large quantity of water that had to be submitted to the microscope, and the rapidity with which congelation took place after it was removed from the sea, and before it could be taken on board. But a little ingenuity obviated these difficulties. A minute acaleph was discovered, which

he nights exhibited owards the zenith, Regions; and which and a rarefied con-

beginning to cheer
l occurred by this
l to improve under
continued to be
anklin." The other
ime-juice and sugar,
The deficiency was

ater in the fire-hole ently observed to be ated by the tide-line e bottom. I endea-ascertain the cause of pound microscope, and nere was considerable the large quantity of ed to the microscope, congelation took place a, and before it could be

genuity obviated these

was discovered, which

seemed to possess cilia, but as their motions were very indistinct, it was very doubtful whether they were present. The motions of the entire creature, however, were very distinct, appearing to be effected by alternating contraction and relaxation. Without a micrometer, it was impossible to ascertain its exact size; however, by comparison with other objects of known size, it appeared to be about  $\frac{1}{700}$ th of an inch in diameter. The shape was perfectly globular, except when in a state of motion, and then it was rudely pyramidal. Each contraction followed by immediate relaxation, performed with instantaneous quickness, was followed by a state of quiescence, in which there was always a return to the globular form; and it was during this period of repose that the presence of cilia was detected, although very indistinctly. Its colour and consistence were that of a transparent, almost colour-There is no doubt the creature was an less jelly. acaleph, probably in a rudimentary stage of development. In one of the contractile efforts it appeared to burst, and it then disappeared like a soap bubble, for which I might look in vain. This circumstance gave rise to the idea, that the motions which had been observed were performed convulsively, and were not peculiar to the creature in its natural condition. If this be a correct idea, it will give rise to another, that cilia were really present, and that they

constituted the chief, if not the only means the creature possessed, of changing its position in the water.

The temperature of the sea-water could not be ascertained with anything like precision, owing to the defective state of our thermometers, which ought to have been such as would indicate within half or a quarter of a degree of Fahrenheit's scale. Some of them were ascertained, by means of the freezing point of water with the barometer at 30 inches, to have errors of two or three degrees; and none could be read to a lower division than half a degree. Ever since the harbour became frozen over, we found the temperature to be about 29.5° or 30°. Before this took place, we found it so low as 28°; but that was generally when it was in a state of agitation by the winds, the temperature of which was considerably below  $+28^{\circ}$ . This is easily accounted for by the saline portion being kept in a state of intimate admixture with the water by agitation, after the former began to be precipitated by refrige-When a quantity was taken out of the fire-hole, it invariably contained ice at 29.5°, and also after its temperature rose considerably above 30°, but not to 32°, the last particles of ice had not entirely dissolved. A portion of sea-water, at a temperature of 33°, of specific gravity 1.0264, was exposed

1850.

only means the

SEA.

its position in the

er could not be as-

sion, owing to the

ers, which ought to

te within half or a

heit's scale. Some eans of the freezing

ter at 30 inches, to

ees; and none could

half a degree. Ever

n over, we found the

or 30°. Before this

as 28°; but that was

e of agitation by the

ich was considerably

y accounted for by

t in a state of inti-

er by agitation, after

cipitated by refrige-

as taken out of the

ed ice at 29.5°, and

se considerably above

articles of ice had not

of sea-water, at a tem-

ty 1.0264, was exposed

to a temperature of +18° for several hours, after

which the vessel, with the mass of ice which it con-

tained, was inverted, and allowed to remain several

hours more in the same temperature. A fluid escaped

from it in drops, which was collected in a vessel

placed beneath it; and its specific gravity was found

to be 1:1004. This was one of a number of experi-

ments, all of which gave similar results, and proved

very clearly that a portion of sea-water will main-

tain a fluid state, by the proportion of its saline

ingredients being increased, according to the di-

minished temperature to which it is exposed. The

ice which formed at +18° was dissolved, and its

specific gravity was found to be 1.015. This led

me to ascertain the density of the water obtained,

by dissolving a portion of the ice in the harbour,

which had formed at a temperature of +18° to

+20°, and had increased in thickness from beneath

at much lower temperatures; and although the

results in each experiment were not exactly the same,

they proved that sea-water ice hardly contains one-

fourth part of the salt of sea-water. The exact pro-

portion will depend upon the temperature, it being

very probable that the lower the temperature is, the

more salt the ice will contain. When the ice in the

harbour was three feet thick, a square cube was

removed from it by being cut out with ice-chisels.

Nearly two feet from its upper surface downwards it presented a very hard structure, and very much resembled sal-ammoniac; the lower portion, which occupied the remaining foot, was soft, pitting before the pressure of one's finger, and of a very spongy structure. The upper part transmitted light very badly, it being as much as a person could do to ascertain that there was a light placed on the opposite side; the lower portion, however, transmitted it much better. This difference in the property of transmitting light between the upper and lower portions was owing to the former being more perfectly frozen than the latter, in consequence of which it would contain more air: this was clearly seen from the comparative dryness of the upper part, while the lower was discharging water, and producing a fringe of icicles all round it.

December 22nd. — The shortest day at length arrived. In the morning it was very close, but we expected it to clear up; at noon, however, there seemed to be very little chance of that taking place. The sky was overcast with mist and clouds; and the horizon was obscured with flaky snow, which was falling in all directions around us. The weather was exceedingly mild, for there was very little wind, and the temperature had risen from  $-25^{\circ}$  to  $-4^{\circ}$ . Those who had been attempting to read the brevier

IN ICE. CHAP. XIV.

surface downwards are, and very much ower portion, which a soft, pitting before ad of a very spongy ansmitted light very

person could do to

vever, transmitted it

he upper and lower

rmer being more per-

consequence of which

this was clearly seen ss of the upper part,

g water, and producing

rtest day at length arvas very close, but we

t noon, however, there

ce of that taking place.

ist and clouds; and the

flaky snow, which was

und us. The weather

ere was very little wind, sen from  $-25^{\circ}$  to  $-4^{\circ}$ .

ting to read the brevier

type found it too small, but there were some in the Expedition who could make it out. We always found that, at noon, the thermometer in the open air could be read off quite correctly with the light which the southern horizon afforded. The health of our crews, up to this time, was remarkably good, and the comforts of the various apartments of the ships could hardly be excelled. The presence of water in the beds, or anywhere else, was no longer a source of annoyance, for ice had taken its place, and accumulated in very great quantities. The slight rheumatic complaints, which some of the crew spoke of when their beds were a little wet, disappeared; and all of us looked forward to a speedy termination to the winter, as our Christmas festivities were fast approaching.

December 30th.—The Christmas festivities passed away cheerfully, and were remarkable for nothing, except that the crews of the three ships dined on Christmas Day on board the "Lady Franklin." The between-decks of that ship was cleared up, where the theatrical performances were conducted, and sufficient accommodation was made for fifty persons to sit down to dinner. The dinner cost the Expedition little more than the usual allowances of provisions; and, at such a trifling expense, the seamen were all afforded the materials for diversified conversation for a considerable time. During the dinner they conducted

themselves in a most orderly manner; and after it, their loyalty to their sovereign, their respect for their commanders, their fond remembrance of their fellow seamen at Griffith's Island, and their sympathy with the friends of the missing, were not forgotten; and but for one or two persons who became a source of rather unpleasant amusement to their more quiet companions by being a little quarrelsome, the utmost harmony prevailed throughout the whole evening.

The winter was passing on very rapidly, and was leaving no such gloomy impressions as we had looked forward to, from the descriptions we had frequently read of Arctic winters. The duty we had to discharge, combining, as it did, humanity with discovery, tended to dispel everything of a gloomy description from our minds. But in addition to this, we had our schools and plays, our pic-nics and fashionable dinners; in nautical phraseology, we had "yarns," which mean anecdotes or stories, from all parts of the world: each amused his companions, whether it was in the quiet game of chess, or in whist, in which much cheating was sometimes practised; and, above all, we had keen discussions with respect to the most probable route the missing expedition had pursued. The merits of the various routes to be followed by travelling parties in spring and summer were fully discussed, and each route had

spect for their comnee of their fellow their sympathy with not forgotten; and became a source of to their more quiet rrelsome, the utmost the whole evening.

n very rapidly, and npressions as we had descriptions we had nters. The duty we it did, humanity with erything of a gloomy

But in addition to lays, our pic-nics and all phraseology, we had otes or stories, from mused his companions, he of chess, or in whist, sometimes practised; liscussions with respect the missing expedition of the various routes parties in spring and, and each route had

some one to say something in its behalf. were in our Expedition some who never had any other idea than that the missing ships had gone up the Wellington Channel: there were others, however, who said that they had taken the route to Cape Walker; and there was a third party who would not take upon themselves to say that they had gone the one way or the other. Those who were for the Channel route were at first in the minority; but by giving good reasons for their opinions, and by establishing the proposition brought forward by Col. Sabine, in the Preface to his translation of "Baron Wrangell's Travels on the Northern Shores of Russia," their numbers increased, and in a very short time a single voice was not to be heard but in favour of the Wellington Channel. This was very proper, because the understanding to which Captain Austin and Mr. Penny had come, left the channel for our Expedition; while the Expedition at Griffith's Island was to accomplish the various routes, to Cape Walker, Bank's Land, Melville Island, and the south shore of the Parry group or North Georgian Islands. missing ships might have taken either of these routes; but it suited our purpose best, to establish the idea among the seamen, that they had taken the one which we now intended to follow.

The weather was very favourable, on most occa-



48 OPEN WATER IN BARROW STRAITS. CH. XIV.

sions, for recreation in the open air, and for excursions to the land around the bay, and to the offing, where even yet a large lane of open water was seen along the land ice on which we were walking, except when the pack ice came in with the tide, or with a southerly wind, in which case it was transferred to the opposite side of Barrow Straits. We could see vapour ascending like columns of smoke from all parts of Barrow Straits; this could only take place from the exposed surface of sea-water, and there is no doubt the exposure which might be necessary was effected by the whole pack shifting about, under the influence of wind and tide, during the whole winter. It was often reiterated in our hearing, that the water which we so often observed was on the surface of the ice! Than this, I know nothing more unlikely, for it was invariably observed in Barrow Straits, where the ice would be at greater freedom to float on the water than close to the land. Even in Assistance Bay, the ice rose and fell with the tides; and in the fire holes, the water-line on the ice never varied a quarter of an inch. If the ice be supposed to be overflowed by the water, the thickness which it may acquire in a single season will be very different, indeed, from what we have been accustomed to; and the heat of half-adozen summers may be required to dissolve the formation of a single winter. The result of sea-water

and for excursions the offing, where was seen along the z, except when the with a southerly rred to the opposite see vapour ascendall parts of Barrow ce from the exposed no doubt the expowas effected by the der the influence of winter. It was often ne water which we so ce of the ice! Than ikely, for it was intraits, where the ice loat on the water than ssistance Bay, the ice d in the fire-holes, the d a quarter of an inch. rflowed by the water, acquire in a single ndeed, from what we d the heat of half-anired to dissolve the The result of sca-water being exposed to the air at such low temperatures as -20° to -30°, was invariably the ascent of heated air and vapour, which distorted in a remarkable manner the land on the S. shore of Barrow Straits, and Griffith's Island to the westward. fantustic shapes appeared and disappeared with great rapidity, and afforded great amusement to the beholders. They could see flag-poles, with their streaming banners, castles in the air, and fairy halls, obelisks, pyramids, and rugged mountain heights, all in rapid succession: at one time the resemblance of a man of the most perfect form and development, in a few minutes dwindling into a mere pigmy, and again swelling out into huge giants, who, like their predecessors of whom we had often fondly read, in their turn assumed the form of all sorts of beasts, from the elephant downwards.

The Aurora Borealis was frequently observed, but the extent and brilliancy of this beautiful meteoric phenomenon never equalled what had been seen in September and October, while crossing the Atlantic in the latitude of Cape Farewell. The black appearance of the sky towards the zenith, at midnight, was every day becoming more apparent, and the stars sparkled like diamonds upon it; but hitherto it did not approach the limits of the blackness, under similar circumstances, described by Sir John Ross in his

GG

VOL. I.

voyage in the "Victory." The lowest temperature entered in the register was -37°, and it happened on the 1st and the 3rd; the maximum was  $-4^{\circ}$ , at noon of the 22nd, being the shortest day. With the minimum temperatures, the wind was northerly and the sky clear; and with the maximum it was southerly, and the sky densely overcast. The wind frequently varied much in force when it was northerly, but the variations never assumed the character of squalls; for from a force represented by 2, puffs of piercing coldness swept across in a minute, with a velocity three or four times faster than that which had been before or after it; and if one happened to be in its track, the hands had to be instantly applied to the face to prevent frost-bite. The weather was very rarely, indeed, so violent as to preclude exercise in the open air; when it was so, the crews of both ships were marched round the deck of the "Lady Franklin," with the drum and fife at their head, which, with the assistance of a song occasionally, enabled us to spend two hours very agreeably. The drum was frequently used in the open air, when the men marched in a body; but the fife could not be used without danger of exposing the person who played it to frost-bite; and on this account it never enlivened the out-of-door marches.

January 13th. — The weather was every day be-

est temperature d it happened on vas -4°, at noon day. With the vas northerly and naximum it was ercast. The wind e when it was ever assumed the rce represented by swept across in a r four times faster e or after it; and if the hands had to be prevent frost-bite. leed, so violent as to when it was so, the ed round the deck of rum and fife at their f a song occasionally, ery agreeably. The e open air, when the fife could not be used person who played it nt it never enlivened

r was every day be-

coming more pleasant, and the beautiful azure sky was generally without a cloud, except along the horizon over Barrow Straits, which yielded a constant supply of vapour to the thirsty atmosphere. Up to this time the temperature had not been sufficiently low to freeze mercury, but now it was down to -39° by Pastorelli's spirit of winc thermometer, and the mercury was as solid as a leaden bullet. If a portion thus frozen was taken into the bare hand, it suddenly became fluid, and the part thus exposed to its powerful conducting property became frozen. We never felt the slightest inconvenience from the cold, and frost-bites were unheard of. This might have been owing to greater caution on the part of persons when exposed to low degrees of cold, than had been adopted early in the season, when the weather was much warmer, but at the same time sufficiently cold to produce frost-bite. The snow on the floe, and on the land, and everywhere, was very hard and resisting, so that a person might walk over extensive patches of it, without leaving a single impression of his shoes in it.

Preparations for travelling were commenced with vigour, and Captain Penny endeavoured to allot to each in the Expedition a due share of the work. With respect to cooking apparatus, our deficiency was insurmountable; for nothing relating to cooking

for travelling parties had been supplied to our Ex-The ingenuity of our mechanics was pedition. taxed very severely; but it was gratifying to discover that the conjoint schemes of the blacksmith of the "Lady Franklin" and of the carpenter of the "Sophia" promised fair to make up the deficiency a little, although not to the extent that would make our Neither tents nor sledges travelling comfortable. were supplied; but the carpenters had already made two or three of the latter, which were in constant use taking ice from the land, and the former were cut and put into the hands of the sailmakers. We often had the quantity of ice weighed, which seven men dragged to the ships at one time on any one of the sledges, and it was generally found to exceed fifteen hundred pounds, exclusive of the weight of the sledge itself. The ice over which they had to pass with the laden sledges was smooth; and it appeared to offer little resistance, whatever weight had to be dragged along, provided that the proper form of runner was used. We often saw the broad runner shod with gutta percha in daily use, and certainly it was a great way behind the solid wooden runner shod with iron, and not more than an inch and a half in breadth.

It was found necessary to be particular with some of the crew who were not of active habits, for 1851.

deficiency a little,
would make our
tents nor sledges
had already made
were in constant use
he former were cut
makers. We often
h, which seven men
ime on any one of

lly found to exceed

ve of the weight of which they had to smooth; and it apce, whatever weight ided that the proper often saw the broad a in daily use, and hind the solid wooden of more than an inch

particular with some of active habits, for

indigestion was sometimes the result of indulgence in their usual allowance of food, accompanied by want of exercise during violent storms. The system of parading the crews of both vessels for two hours on the capacious deck of the "Lady Franklin," and marching them round and round, keeping step with the music of fife and drum, was found of essential service in preventing this evil. There was an exception to this, however, on Sundays. Lethargy during the day was exceedingly common; and it was not without a decided struggle, or engaging in some exciting duty at the time it came on, that one could successfully keep it off. It is very probable that it arose from too full living, and the absence of the light of the sun, one of the most essential stimuli of organic and animal life.

The temperature of the ships varied a little from time to time, according to the force and direction of the wind and its temperature. In the apartment occupied by the crew, fifteen in number, on board the "Sophia," where there was a fire generally burning, it was about +50°; but frequently it was below +30°. The beds there, and the chinks of the partition between it and the main deck, often produced large quantities of ice; but this never did any harm, for it always continued in that state. I often observed the temperature of the air which

rushed in at the lower part of the entrance of that place so low as  $-3^{\circ}$ ; while that at the ton was +50°, rushing in an opposite direction; and about midway between the top and the bottom. within a space of four feet, that being the height of the entrance, there was a neutral point, in which the candle flame went neither out nor in, the lower part of it appearing to incline inward, while the upper inclined outward. In this there was a simple illustration of the phenomena of winds and typhoons, which rage across and devastate tropical countries. In the cabins of the "Sophia," and in the recesses, such as bed places, and lockers around them, the temperature frequently came down to +20° or +18°. This, however, was only in the parts "around" the cabins, where great quantities of ice accumulated; but in the two cabins it varied considerably. At the top it was often up to  $+70^{\circ}$  or +80°, while at our feet +24° was common. Sitting on the sofa in the small cabin, where there was a fire generally, although not constantly, a thermometer at the height of a person's head was at +50°; at his feet it was +16°. From observing such differences, and knowing that there were still greater differences when the external air at -39° came into operation, we were very indifferent and careless about ventilation; for so long as the

the entrance of le that at the top ite direction; and and the bottom, t being the height tral point, in which out nor in, the cline inward, while n this there was a mena of winds and d devastate tropical ie "Sophia," and in and lockers around ntly came down to er, was only in the ere great quantities two cabins it varied often up to +70° or was common. Sitl cabin, where there h not constantly, a a person's head was -16°. From observwing that there were the external air at were very indifferent ; for so long as the

fires were kept up, and the funnels carried away the smoke and the heated air, the air within the ship would undergo renewal with sufficient activity. The bedding was generally aired before the fires once a fortnight, but no part of it was permitted to be taken on deck or into the open air, because, on being reintroduced into the bed places, a deposition of vapour took place, which made it sensibly wet. Personal cleanliness was made stringent, and any deviation from it was never allowed to pass by unheeded. were sometimes washed in the galley, which, being in the fore part of the ship, did not send any vapour into other parts farther aft, being drawn off by means of a funnel which led up through the awning into the open air. Had the galley been in the middle of the ship, it would have been far less easy to prevent the spread of the vapour. The clothes which were washed there were never very clean, because they had to be dried in the fire-places, where there was generally a good deal of smoke or soot from the use of oil or candle for fifteen or eighteen hours out of the twenty-four.

The schools were always attended, and the "performances" continued to receive the support which the zeal of the actors really merited. A masquerade and a ball on the last night of December excited great attention, and afforded an unusual amount of

456 CONDENSED VAPOUR IN THE FUNNELS. CR. XIV.

amusement to the crews of the three ships, among whom nothing but the most praiseworthy harmony always prevailed.

January 31st.—We were under the necessity of attending very closely to the funnels since the temperature became so low. The vapour resulting from the constant combustion of coal in the fire-places became frequently condensed at the top of the funnels; and, mixed with a quantity of sooty matter, it narrowed the passage through which the upward current had to pass, in consequence of which ventilation was rendered less active, and the temperature of the different apartments of the ship was raised in some instances twenty degrees above what we had been accustomed to.

Considerable difficulty was experienced with the tide line; interruptions in the register had taken place but seldom since the 1st of October, and we were quite sanguine that it would not be impossible to keep it going all winter. The saw was frequently got out, and the opening was enlarged considerably by removing a square portion of the solid ice all round it. The temperature of the water was always the same; or, if there was any difference, our ordinary instruments were not sufficiently nice in their graduation to detect it.

On the 25th and 26th there was a violent gale from N. and N. E., accompanied by a good deal of

three ships, among seworthy [harmony

FUNNELS. Cn. XIV.

nels since the tempour resulting from
in the fire-places bee top of the funnels;
sooty matter, it narh the upward current
which ventilation was
temperature of the
p was raised in some
e what we had been

experienced with the
e register had taken
1st of October, and
it would not be imll winter. The saw
the opening was enng a square portion of
The temperature of the
or, if there was any
uments were not suffin to detect it.

ere was a violent gale ied by a good deal of snow, which drifted along the horizon with great The barometer began to rise with a northerly wind twenty-four hours before the gale came on, and during the violence of the gale it rose from 29.80 to 30.07. At first the temperature was about -30°; in about eighteen hours it rose to -15°; and at the termination of the gale it fell to -23°, the wind being N. 22° W., N. 22° E. and N. respectively. On the 27th the gale abated; and as the floe was free from drift, there were inducements to make excursions over it to the land at the S.E. and S.W. points of the harbour, and also to the offing. On the return of the parties who had been thus distributed, open water to the extent of two or three miles in breadth was reported, stretching from E. to W. along the south shore of Cornwallis Island, and also in the direction of Griffith's Island. whole pack in Barrow Straits had shifted over to the opposite side of the Straits, and hence such a large space of open water on this side. It was really beautiful to behold an extensive sheet of blue water on the 31st day of the cold month of January, in those dreary and icy regions, where we were led to believe that in the depths of winter everything would be firmly clasped under the powerful influence of intense cold.

The sky, during the hours of daylight, which

by this time were lengthening out very plainly, was frequently spread over with fleecy clouds; and at night the Aurora, of a beautiful golden colour, danced from E. to W. in vivid coruscations, and enlivened our midnight scenes, although, as has been remarked already, they were much less vivid than in more southern latitudes. The temperature varied with us much less than it did with Sir W. Edward Parry at Melville Island in 1820. The maximum was  $-10^{\circ}$  on the 10th, and during a southerly wind and an overcast sky, the minimum was  $-41^{\circ}$  on the 21st, during long continued northerly winds and very clear weather.

During the month of December, recently precipitated chloride of silver was exposed to the southern horizon, with the idea that its white colour might be changed to black, as there was always a little day-light present. It was also exposed to the moonlight at the same time. Frequent examinations were made for fourteen days before and after the 22nd; but there did not appear to be the slightest change from the original white colour. Towards the 1st of January it began to assume a very slight leaden tinge; and before this time, the 31st, it was considerably darker, although the change even now was not what half a minute's free exposure to the sun's rays would produce.

Water-cresses and mustard were reared with great

out very plainly, fleecy clouds; and siful golden colour, oruscations, and enhough, as has been ch less vivid than in temperature varied with Sir W. Edward 20. The maximum ing a southerly wind um was -41° on the cherly winds and very

ember, recently preexposed to the southts white colour might
ras always a little dayosed to the moonlight
raminations were made
er the 22nd; but there
htest change from the
ds the 1st of January
ght leaden tinge; and
ras considerably darker,
w was not what half a
in's rays would produce
were reared with great

care, and they were very highly prized. stems were examined, and found to be four to five inches in length. The proportion of water which the young plants contained was so great, that one could hardly expect to derive great benefit from a few ounces of them every week. A portion was exposed to a temperature of +90° to +100°, until it ceased to lose weight by further exposure; the remainder, containing all the antiscorbutic and nutritious properties of the plant, amounted to 6.5 per cent., which was not nearly one half the weight of the seed that had been used: the 93.5 which escaped, unfortunately happened to be water. I tried the same experiment several times with both mustard and cress, so that I might, if possible, receive favorable impressions with respect to the gardening; but the results were invariably the same, for the water which escaped by evaporation often exceeded 93 per cent. I could hardly credit that a plant grown in the dark, and destitute of every trace of green, containing such a large proportion of water, and almost insipid with the exception of the acrid principles of the seed and its essential oil, could possess virtues worthy of the slightest confidence. The young plants were less acrid than the seed, and the essential oil had almost all disappeared; their weight, too, was about half the weight of the seeds which produced them.

Notwithstanding, its cultivation was encouraged and continued zealously, and the amusement and recreation it afforded proved of great value to those who devoted their attention to that department of horticulture.

Frost-bites were now a little more frequent, but never severe; and they always occurred as the result of carelessness. If a part became frost-bitten once, it ever after became more sensible of the cold and more liable to be frozen. We required to have candles burning on deck during the hours of daylight as well as at night; for the light from without was too faint to penetrate through the thick woollen awning which we always kept laced as closely as possible to the bulwarks.

During violent storms, when the drift was very thick, the snow sought its way through the numerous crevices about the lacing of the awning and the bulwarks. Large wreaths frequently accumulated on the deck, and required a good deal of toil to get rid of them as soon as there was an improvement in the weather. The condensation of vapour on the inside of the awning, and large accumulations of snow on its outside, had to be removed very frequently; indeed, these were standing duties which came every morning.

Our lime-juice, vinegar, porter, and ale became

was encouraged and amusement and regreat value to those that department of

more frequent, but beccurred as the result me frost-bitten once, sible of the cold and We required to have ag the hours of dayfor the light from enetrate through the we always kept laced alwarks.

ten the drift was very
tes way through the
lacing of the awning
reaths frequently accuuired a good deal of toil
there was an improvecondensation of vapour
and large accumulations
o be removed very frestanding duties which

porter, and ale became

frozen in the casks. The effect of this in each, was a separation between the essential and the watery parts; the former escaping into the centre of the cask, and the latter becoming frozen all round it. Portions of the lime-juice from the centre and the sides, dissolved separately, were found to be of specific gravity 1.0582 and 1.0114. It was evident that, to restore the mean specific gravity, we had but to mix the two in due proportions. The porter and ale had to be exposed to the temperature of the cabins for a considerable time, before any could be taken out of the casks, some of which were found to have rejected a portion of the essential part which remained fluid through the bung-hole, which the expansion in the process of congelation had forced open. Our carrots were found to be a little spongy, owing to the pressure to which they had been subjected, by being frozen in the tins. This, however, did not interfere, in the slightest degree, with their good qualities or agreeable taste. Our potatoes were beginning to be rather scarce; consequently, we could not afford the luxury of using them boiled, but we enjoyed the still greater luxury of a salad of them in a raw state.

February 7th. — The temperature of the betweendecks, close by the mainmast, was  $-10^{\circ}$ . This happened to be very near the chest where the medicines were kept. With few exceptions, everything fluid in it was frozen quite hard; castor oil became as hard as horn, and contracted about one-twelfth of its volume; all the syrups and the various preparations were one mass of ice, and in some cases the bottles were found broken: the only loss that was sustained by this was that of the glass.

The weather was very changeable, and a good deal of snow was falling from time to time. Daylight was increasing perceptibly every day, and new attractions were always urging us into the open vir. The amount of sooty carbonaceous matter, the result of the constant use of candles and oil, which was deposited on the ceiling of the cabins, bed-cabins, books, clothes, and everything that came in its way, was so great, that one could trace the direction of the currents of heated air, by the marks which it left while making its exit through the chinks of doors and various other outlets.

Some of the crew complained of bringing up very dark coloured mucus from their lungs with efforts of coughing. Their alarm at this was soon quieted, when they were told it was the soot they inhaled with every inspiration. This had been observed several times since the commencement of winter, but of late, as the weather had become much colder, and there were fewer and shorter excursions made in the open

exceptions, everyte hard; castor oil atracted about oneups and the various e, and in some cases he only loss that was glass.

INS.

to time. Daylight
y day, and new at
us into the open wir.
ous matter, the result
and oil, which was
that came in its way,
ce the direction of the
marks which it left

the chinks of doors

ed of bringing up very
r lungs with efforts of
his was soon quieted,
soot they inhaled with
been observed several
of winter, but of late,
huch colder, and there
sions made in the open

air; and also, as most of the erew were devoting their spare hours to reading and repairing their clothes, it increased very much, and really did alarm some, until they made application on account of it. funnels of the cabin fires were still found almost entirely closed up with condensed vapour and sooty matter at the top; and nothing was more common every morning than dirty stalactites of ice and soot, some of which were two feet long, pendent from the rim at the lower part of the chinks, where the smoke There was no doubt it arose from made its escape. condensation of vapour, the result of combustion; for it appeared in the greatest quantity during clear and the coldest weather, when the air must have been in a very dry state, and when there was no drifting snow.

Winter was now over; and although it may have been designated gloomy, I am sure there was none in our Expedition who could say that it had left impressions of gloom, or of anything disagreeable or repugnant to the feelings, that would tend to encourage any dislike to a repetition of it. But still, each, beholding the glorious sun bursting forth into view, and illuminating the southern sky, after an absence of ninety-five days, could not deny gratitude to Providence, by whose "Almighty and most gracious protection" he and his companions had been guided and preserved during winter, which, although neither

dreary nor long, yet did not merit to be placed in comparison with the enlivening beauties of advancing spring.

Although there were no cases of disease, nor ostensible signs which could possibly give rise to the idea that the health of a single individual in our Expedition had at all suffered, there were reasons for coming to the conclusion that there was a slight depression or want of tone, which would come in as the result of an Arctic winter. The ghastly paleness of features, which we had so often heard attributed to the absence of light, and which we were also told only came to be detected by the searching beams of the welcome sun, was scarcely discernible among us; with respect to this, however, each thought that his neighbour was a little affected, but it never occurred to him that the same might be doubly applicable to himself.

The man, whose middle finger had been found to be diseased, was in excellent health; but the affected part of his hand, which had assumed a healing aspect in November, became indolent in its action before midwinter; and by this time, although the appearance was nothing untoward, yet it was evidently not healing up, but rather disposed to stand still. It is hardly proper, however, to come to the conclusion that the health of the crews of both ships had suffered

t to be placed in uties of advancing

of disease, nor osly give rise to the individual in our there were reasons t there was a slight h would come in as

The ghastly pales so often heard atand which we were sed by the searching scarcely discernible this, however, each a little affected, but the same might be

alth; but the affected med a healing aspect in its action before although the appeart it was evidently not to stand still. It is ome to the conclusion

both ships had suffered

er had been found to

from the effects of winter, because one person, with a trifling ulcer of the hand, did not continue to improve in health, as indicated by a healing process, until the return of spring.

There was a dense mist over Barrow Straits which obscured a full view of the sun; and had it not been for the constant evaporation which lodged on the southern horizon, and obscured it five days out of seven, we should have seen him a few days sooner.

## CHAP. XV.

## SHORT EXCURSIONS AND EXPERIMENTS.

Open Water reported in Barrow Straits.—Person lost his Way.—
Snow-balling. — Great Anxiety. — Party from Griffith's Island. —
An Arctic Winter only a Pastime. — Kate Austin Lake Salmon. —
Party to Griffith's Island. — Minimum Temperature for the Season.
— Theatricals. — Freezing of Sea Water. — Saline Effloreseence
on the Ice. — Ice formed on Sea Water at low Temperatures. —
Sea Salt in Snow. — Density of Snow. — Experiments on the Congelation of fresh and salt Water. — Moulding Character of Ice and
Snow.—Burrows.—Snow a Non-Conductor of Sound.—Respirators.
— "Vital Capacity." — Evaporation from Ice. — Parhelic Circles.
— Travelling with Dogs.—Open Water.—Cloudy Weather and
low Temperatures. — Return of our Party. — Scurvy still on board
the "Felix." — Seals seen. — Dogs walking into the Water.—
Preservation of the Eyes. — Two Seals shot. — Exposed Thermometer about Zero.

February 13th.—The weather for a few days, from the 8th to the 10th, was rather stormy, the wind prevailed chiefly from N. 22° W., and there was snowdrift occasionally, which annoyed us very much in our excursions on the ice and on the land. Several parties went to the S. E. point of the bay, and a few miles further to the eastward in the direction of Dungenness Point and Cape Hotham. On the return to the ships of almost every party of strollers, open water was reported in Barrow Straits, varying in

Person lost his Way.—
from Griffith's Island.—
e Austin Lake Salmon.—
emperature for the Seuson.
er. — Saline Efflorescence
or at low Temperatures.—
— Experiments on the Conlding Character of Ice and
tor of Sound.—Respirators.
om Ice.—Parhelic Circles.
om Ice.—Parhelic Circles.
er.—Cloudy Weather and
ety.—Scurvy still on board
palking into the Water.—
shot.—Exposed Thermo-

for a few days, from her stormy, the wind W., and there was annoyed us very much d on the land. Several of the bay, and a few n the direction of Dunam. On the return to arty of strollers, open w Straits, varying in

breadth from one hundred yards to two or three miles, and extending from E. to W. as far as the eye could reach in both directions, with hardly any interruptions. At Griffith's Island it was about two miles S. of the S. point of the island. It was impossible we could know that it reached so far as Griffith's Island, it being enough for us that it was lost sight of leading in that direction. Captains Penny and Stewart reported not less than five miles of open water, which they had seen on one of their frequent excursions. The temperature of the water was always the same, and the ice in the harbour was still increasing in thickness at a steady rate. Large wow were often raised up during violent gales; and it was always observed that the accumulations of southerly, easterly, and westerly winds were invariably less dense and resisting than those of the northerly winds.

February 18th.—On the 15th, about the time of full and change, a violent gale came on from S.E., with the atmospheric pressure decreasing, and a high state of the thermometer. The sky was overcast, and the snow drifted constantly and with great violence; so that many times it was extremely dangerous to go into the open air to clear away the ice from the tideline at the ship's stern, or to read off the thermometer. On the following day, at noon, the sun

looked out for a short time, and we thought there was to be a return to better weather. veered a few points to the eastward, and continued to blow fiercely till the next morning. At an early hour, groups could be seen on the floe in all directions around the ships, no doubt congratulating each other on having got over such a violent storm. was one person, however, on whom congratulations were heaped by every person in Assistance Bay. He happened to lose his way on Saturday evening, at the commencement of the storm, and having groped about for five or six hours, alighted on one of the ships, which turned out to be the one he had Exposure for six hours to a temperature not exceeding -17°, during a strong wind, told its tale in the appearance of his cheeks and nose, which had been severely frost-bitten, and had lost a great portion of the skin. Had he lain down on the floe, of course he must have perished, in which case the Felix would have lost one of her crew.

A great deal of levelling was necessary before the paths between the three ships were rendered passable. The men, when they turned out with their shovels, resembled a number of labourers turning out after a storm to clear away the snow from the roads. There was a little difference, however, between our blue jackets and road-men; for their work was often inter-

e thought there The wind her. d, and continued g. At an early oe in all directions lating each other it storm. There n congratulations Assistance Bay. Saturday evening, orm, and having s, alighted on one be the one he had a temperature not wind, told its tale nd nose, which had had lost a great

, in which case the crew.
eccessary before the erendered passable.
with their shovels, turning out after a

n down on the floe,

m the roads. There , between our blue vork was often interrupted by snow-balling, in which they seemed to take great delight. To behold so many strong, healthy, and hearty men thus enjoying themselves, was a source of inexpressible gratification to all who took an interest in their health.

For a day or two after the storm, the weather was very pleasant, the sky was generally very clear, and fleecy and stratified clouds were spread over it. There were halos around the moon during the night, and beautiful parhelic circles, rich in the four prismatic colours, around the sun during the day, which added a charm to every thing we beheld. Our mechanics were as busy as possible, preparing sledges and cooking vessels for travelling. Several conjurors - for that was the name by which a cooking apparatus was known -were made, and found to suit tolerably, although there would necessarily be a good deal of waste of fuel, owing to the freedom with which the heat escaped as it was generated in the "burner" within the conjuror, at the bottom of the vessel intended for the reception of snow to be melted into water, or of food requiring to be cooked.

Early in the afternoon a person, in a state of breathlessness and great anxiety, arrived on board the "Lady Franklin." He had been detached from a party belonging to the ships under Captain Austin's command, which was on its way to Assistance Bay.

The party consisted of several men and two officers: and the reason for the sudden appearance of one of the latter was, that one of his friends had been seized with cramps in his stomach, the result of the free use of snow to quench his thirst, which ended in something described as a "fit." The assistance, which seemed to be so much required from Assistance Bay, was speedily and efficiently granted. The dogs were soon harnessed to their sledge, and Mr. Petersen set out with them at full gallop. The sun was on the S. W. horizon at the time; and as his bright beams fell upon the ice and the white snow, forming an illuminated path, which the dogs had to keep for a part of their journey, the vapour as it escaped from their lungs by rapid and panting expirations became condensed, and, mixing with the fine snow raised by their feet and by the sledge as it was dragged along, they resembled griffins making their way through the clouds with their chariot, and vomiting liquid fire. Half the crews of both ships set out to meet the party; such was their desire to render help if it should be required. At 4 P.M. the whole party arrived in perfect safety, the man having recovered his spasms soon after the messenger to our ships had departed. Mr. Bradford, surgeon of H.M.S. "Resolute," and Mr. Hamilton, mate of H. M. S. "Assistance," were the officers of the party.

1851.

and two officers; arance of one of s had been seized t of the free use of ded in something ce, which seemed istance Bay, was The dogs were Mr. Petersen set e sun was on the his bright beams snow, forming an had to keep for a as it escaped from ng expirations beith the fine snow sledge as it was iffins making their their chariot, and rews of both ships was their desire to nired. At 4 P.M. ct safety, the man after the messenger Bradford, surgeon of Hamilton, mate of

officers of the party.

It was very gratifying to us to learn that our friends at Griffith's Island had come through the winter in good health and spirits. The feelings which appeared to have taken possession of every one I met were certainly very amusing. Nothing could be heard but expressions of astonishment at the shortness and cheerfulness of the winter; and our kind and most welcome visitors seemed to vie with us in making it appear as a mere pastime, and the opposite of what each had anticipated in an Arctic winter. These expressions were a sufficient proof that the winter had not failed to leave its impressions on our minds, or to do its work on our constitutions, and that it had been felt, too, although we had a desire to conceal our true feelings from others as well as from ourselves, lest we should lose confidence in ourselves, or betray a cowardly feeling in speaking of the winter with chilling recollections, or in dressing it up in its real winter garb. Let those have the credit who deserve it, for our good health and happiness during winter; and, with these blessings, let us ever associate the victuallers of our Expeditions, Hogarth, Cooper, Edwards; and the clothiers and boot-makers, Brown, Kilby, and others whose names I do not know; and also our respective commanders, who deeply interested themselves in everything that would conduce to the good of all under their charge.

February 19th. - Before and after noon there was a beautiful parhelic circle, rich in the prismatic tints. The weather was very clear, and, around the sun. with the exception of the vapour in Barrow Straits. which was never absent, here was hardly a cloud upon the sky. Several of us went on an excursion to Kate Austin Lake. The ice on it was six or seven feet thick; and its upper surface was rendered irregular, and contained numerous fissures, which extended to a depth of one or two feet. The irregularities on it varied from one to three inches. It appeared very strange how the surface, which had been left level and as smooth as glass in September, should now be thrown from its level, and, in some parts a little roughened, when there was no disturbing cause, so far as we knew. The ice was perforated in one or two places, and lines were put down to take some salmon. Several scores were seen, but only two small creatures were obtained. Their movements in the water were very slowly performed, and, from looking at them at a depth of two fathoms, an idea was obtained that they were in rather a torpid state. I examined the viscera of the two that came into our hands. The maw was quite empty, and the whole of the viscera was infested with Nematodean entozoa, which nestled in coils beneath the serous investing membrane. Each nidus contained a quantity of thick

noon there was a prismatic tints, very clear, and, Barrow Straits, s hardly a cloud on an excursion to s six or seven feet endered irregular, which extended to irregularities on it It appeared very ad been left level ber, should now be some parts a little isturbing cause, so perforated in one or down to take some een, but only two Their movements in rformed, and, from wo fathoms, an idea rather a torpid state. o that came into our pty, and the whole of Nematodean entozoa, the serous investing

ed a quantity of thick

viscid fluid, which, before it was laid open, gave it the appearance of a yellow vesicle sunk in the tissue which supported it.

February 24th.—The weather was remarkably fine, there was little or no wind, and the temperature was -41°. The mercury, which we always kept exposed in a broken tumbler, had been frozen for nearly three successive days. Freely exposed to the sun's rays, the thermometer generally rose 10° above the shade, if the weather was clear. This day, at 3 P.M., it was  $-29^{\circ}$ , while the other was  $-39^{\circ}$ . The party belonging to the squadron at Griffith's Island, accompanied by Captain Stewart, Mr. Goodsir, Mr. Stuart, and seven seamen, left Assistance Bay to proceed to Griffith's Island. Mr. Petersen also went with them with the dog-sledge, to make sure of their safe arrival at their destination, and to drive over some bears' flesh, which had been kindly preserved, by the command of Captain Austin, for the use of our dogs. Several bears had been seen and shot at Griffith's Island during winter, but not one in or near Assistance Bay. It is very probable that the dogs which prowled about and so frequently raised fearful howlings were the cause why bears did not pay their visits to us, as well as to the other ships. The weather continued very fine throughout the day; and, although the temperature was always about

-41°, we expected our friends would be able to accomplish their journey in safety. The distance was about twenty miles; rather long, I fear, to be safely performed, when the thermometer indicates 77° below the freezing point of water, it being at -45° before midnight.

February 26th. - Scarcely a day passed but we had the sky adorned with mock suns and halos; it was always very clear and cloudless, except over Barrow Straits, in which open water could still be found, at a distance of two or three miles from the ships in the harbour. In the evening Mr. Petersen returned from Griffith's Island, bringing in the "mails," as his package of letters was generally called. Our party arrived safely at the ships, but they were very much exhausted, having suffered severely from thirst, frost-bites, and fatigue; the frost-bites did not extend deeper than the skin, the thirst and fatigue were soon recovered from, but the impression which the combined effects of the three had made would not soon be effaced; and a conviction arose from it, or seemed to arise from it, that there was great danger in travelling during such low temperatures as they had experienced.

February 27th.—A party of ten persons, under the command of Commander Phillips, left the "Felix" for Griffith's Island, chiefly for the sake of 1851.

The distance was
I fear, to be safely
indicates 77° below
ng at -45° before

URE.

lay passed but we suns and halos; it idless, except over vater could still be ree miles from the ening Mr. Petersen , bringing in the tters was generally at the ships, but they ng suffered severely gue; the frost-bites skin, the thirst and , but the impression the three had made d a conviction arose m it, that there was ring such low temd.

ten persons, under Phillips, left the hiefly for the sake of the exercise their limbs should have in accomplishing such a long journey, and partly that they might be present at a grand fête, the last performances for the season, which, if the splendidly embellished printed play-bills, that were flying about in all directions, be true, ought really to vie with the Italian Opera, Drury Lane, or the Lyceum. The whole dramatic and singing force of the squadron was to be thrown into one exquisitely grand entertainment, which was to come off on the 28th, to commemorate the commissioning of the Expedition, after which, work in right good earnest was to take the place of amusement, and nothing was to be permitted but duty, the one and all absorbing duty of preparing for travelling. It will astonish our hard-working friends at home, who have no confidence in sudden evolutions of character, who insist upon the fact that long continued training is necessary, and indeed, essential, before the human will can assume a relatively new phase, to learn that Captain Austin's squadron underwent its metamorphosis in one night; that it closed its eyes and went to sleep with the deafening roars of noisy festivity dinning in its ears; and awoke next morning to follow the beckonings of humanity, to devote itself wholly and solely to most important duties, in spite of the frowns of Zero. Was this owing to the limits which had been set to

pleasant and amusing recreations, before they were begun, or was it merely the result of reaction? If it was the former, great wisdom was displayed in putting pleasure, "fickle jade," under arrest, before she began to lose her charms, - in allowing her to retire clothed in her chaste and queenly attire, throwing a bright effulgence on the pale faces of her votaries, who were just merging into the dazzling brilliancy of "Spring," from the gloomy depths of Polar night. If it was the latter, great passiveness and want of elasticity of mind, as well as want of firmness of purpose, marked in a peculiar manner those who heedlessly threw themselves into such a dangerous stream, - a stream which they ought to have known would soon carry them beyond their depth, a stream every day becoming more brackish, and poisoning the air with a noxious cffluvium, the result of a true analysis of its elementary ingredients.

The weather was very favourable for the excursion, but great fears were entertained by Sir John Ross that the temperature should come down suddenly at night, before his men could arrive at their destination.

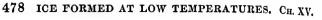
During this month the winds prevailed generally from the north; Aurora Borealis was very common, but not vivid; storms were of short duration, and the weather was for the most part very clear. The maximum temperature for the month was  $-10^{\circ}$ , after

before they were t of reaction? If was displayed in nder arrest, before in allowing her to eenly attire, throwpale faces of her g into the dazzling ne gloomy depths of er, great passiveness as well as want of a peculiar manner hemselves into such which they ought to them beyond their ming more brackish, oxious effluvium, the ementary ingredients. able for the excursion, ed by Sir John Ross ome down suddenly at ve at their destination. ls prevailed generally lis was very common, of short duration, and part very clear. The

month was -10°, after

a south-easterly wind had prevailed for two or three days; and the minimum was  $-45^{\circ}$  during clear and almost perfectly calm weather.

One of the fire-holes about four feet square, which had been opened between the "Lady Franklin" and the "Sophia," was permitted to freeze over for fortyfive hours, during which time the temperature of the air was rarely above  $-40^{\circ}$ , and not below  $-45^{\circ}$ . The ice which formed in that time was ten inches thick; and its upper surface was very rough, and covered with a fine white powder, in the form of tufts resembling miniature molehills, planted so closely together, that, at the base, each came in contact with its neighbours on every side. A portion of this efflorescence, as it may be called, was collected very carefully, and permitted to dissolve, which it did very readily in the temperature of our cabin; and at +37° its specific gravity was 1.088, which showed that it contained four or six times as much salt as sea water. mpidity with which congelation of the surface water had taken place, prevented the descent of the particles of saline matter, rendered dense by refrigeration; and as the watery particles necessarily became frozen, and expanded, the saline particles were thrown to the surface, by the pressure which the process of expansion caused, and appeared in the form already noticed. The ice formed under those circumstances is invariably



rough, and it very soon thaws as the temperature increases. Travelling over it is not accomplished without great labour even on foot; and it is much worse with sledges, for the friction is increased very much; and if dogs are driven over it, they are seized with spasms, which often prove fatal to any young ones that may be among them. Mr. Petersen says, that, on the eastern shores of Davis Straits, they avoid driving over floes formed at low temperatures, for the reason that it destroys their sledges and their dogs, more especially young dogs. He thinks the cramps are owing to the dampness to which the dogs' feet are exposed at low temperatures, the warmth of their feet dissolving the particles of saline matter on the surface.

Up to this time we were very much at a loss to understand a fact, frequently observed by Baron Wrangell, "crystals of sea salt deposited on the surface of the ice. To attribute what that distinguished traveller had observed to evaporation even in the slightest degree, appears strange, when it has been proposed to have barriers of ice removed by sprinkling sea salt over its surface. As he observes that the sledges became rough, and the dogs suffered, when ice with salt on it had to be crossed, there seems to be little doubt but it was exactly the same thing that we had observed, and had proved to be

ERATURES. CH. XV.

the temperature incomplished without
is much worse with
sed very much; and
e seized with spasms,
oung ones that may
a says, that, on the
ey avoid driving over
s, for the reason that
their dogs, more esnks the cramps are
ch the dogs' feet are
the warmth of their
of saline matter on

ery much at a loss to y observed by Baron salt deposited on the ute what that distint to evaporation even strange, when it has rs of ice removed by face. As he observes and the dogs suffered, I to be crossed, there was exactly the same and had proved to be

owing, not to evaporation of sea water from the surface of the ice leaving the saline matter, but to rapid congelation of the surface of the sea itself.\*

A portion of the solid ice, formed at a temperature not above -40° nor below -45°, yielded water of density 1.0113. Another portion of the same ice, exposed to a temperature of +36° to +44° for twenty-four hours, so placed that the water containing its saline ingredients could percolate through it and away from it as soon as it melted, produced a residuum of ice which yielded, when it was dissolved, water of specific gravity 1.00052, which might be used for cooking purposes with perfect inipunity. There could not be a better proof of the power which temperature from +30° downwards exercises over the saline ingredients of water. presence of this highly saline efflorescence on the surface of ice formed on the surface of open water during low temperatures, which would include the greatest part of winter and spring, accounted for the invariable and abundant indications of chlorides and sulphates found in water obtained by dissolving snow from wreaths on the floe, and also on the land, even at a distance of several miles from the sea-coast.

<sup>\*</sup> Wrangell's Siberia and Polar Sea; by Lieut.-Col. Edward Sabine, R. A., F. R. S., 2d edit. p. 134.

took a cube of snow, which contained eighteen cubic inches, from one of the wreaths that had been raised during a strong south-east wind on the 15th and 16th, when the temperature varied from -30° to -10°, and found that the water which was produced by melting it amounted to 6.0197 cubic inches at By a simple calculation, the density of  $+62^{\circ}$ . the snow was found to be 3344, or a little more than one-third the density of ice. On applying the tests for chlorides and sulphates, the chief saline ingredients of sea-water, it was evident that they were present, and in great abundance, considering that the water had been obtained by melting snow, which is generally understood to resemble rain water with respect to softness and freedom from saline matter. Another cube of the January deposition, from wreaths upwards of half a mile inland, containing forty-five cubic inches of snow, produced 11.5 fluid ounces, 19.895 cubic inches of water. By the same method as before, the density proved to be .44. Thus, water being 1000,

 $\frac{19.895 \times 1000}{45} = .44.$ 

Tests for chlorides and sulphates proved the presence of both these bases as abundantly as before. The snow of density 33 was very soft and unresisting; and it is very probable a strong north wind

1851.

ow.

ed eighteen cubic at had been raised on the 15th and ied from -30° to hich was produced 7 cubic inches at on, the density of 4, or a little more On applying the the chief saline inident that they were ce, considering that melting snow, which nble rain water with from saline matter. position, from wreaths containing forty-five d 11.5 fluid ounces, By the same method

-·44.

be ·44.

hates proved the prebundantly as before. ery soft and unresista strong north wind

Thus, water

would remove it, unless a very low temperature occurred soon after it rell. That of density 44 was very hard and resisting; walking over it left no impressions of the shoes, and a heavily laden sledge moved along it with great facility, and did not sink one-eighth of an inch. There can be no doubt that the source of the abundant indications of sea-salt in the snow-water, is the salt particles which the freezing process at low temperatures presses to the surface, whence it is liable to be drifted away by the wind. On one occasion we had to use snow instead of ice for cooking purposes, owing to bad weather, and our stock of ice from the lakes having run out unexpectedly. The water prepared from the snow did not admit of the most distant comparison with that prepared from ice, and a great deal more fuel was necessary to dissolve the former. This was owing to the greater amount of air which the snow contained.

EXPERIMENTS ON FREEZING PROCESS.

A strong iron bottle of a capacity to contain 2337 minims of water at +40°, was exposed full of water to a temperature of  $-17^{\circ}$ . In a few minutes a little of the water began to escape at the orifice of the bottle, which was about half an inch in diameter; but after congelation commenced, which was in a few minutes, the escape of water ceased, and a column of ice could be seen ascending slowly through the VOL. I.

**I** I

orifice, moulded exactly to its shape, and emitting a crepitating sound, which was interrupted by a loud explosive report, accompanied by the sudden rejection of the ascending column, as if it had been fired out of a pistol; the height which it had attained was eighteen lines, and it was found that expansion had taken place by congelation in a ratio of  $\cdot 1028$ , making the entire volume now 1102 instead of 1000, which it was in a fluid state. After thawing the ice in the bottle, it was found deficient 213 minims, which reduced the original quantity from 2337 to 2124. If 1000 be taken as the specific gravity of water, then  $\frac{2124 \times 1000}{2337} = \cdot 9088$  the specific gravity

vity of ice. This gives ice below '92, which has been generally looked upon as its specific gravity; the difference '012, however, is but trifling, and it may be accounted for by the contractile property of the metal of which the bottle is made.

After removing the bottle from the low temperature, and having placed it in a vessel containing water a few degrees above the freezing point, I observed that the ice in the orifice ascended at least one-twelfth of the height of the former column, which had been removed, and it did not begin to recede until a crust of ice, which had formed on the outside of the bottle, had fallen off, and the ice

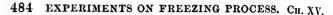
ape, and emitting a cerrupted by a loud by the sudden rejectif it had been fired it had attained was that expansion had a ratio of '1028, 102 instead of 1000, after thawing the ice efficient 213 minims, nantity from 2337 to he specific gravity of 188 the specific gravity of

below '92, which has s its specific gravity; is but trifling, and it contractile property of is made.

from the low temperana vessel containing the freezing point, I rifice ascended at least the former column, I it did not begin to ich had formed on the fallen off, and the ice

within had evidently begun to dissolve. In this experiment there was a tolerable proof that ice follows the same laws of contraction and expansion by cold and heat as other substances, and as correctly as I could estimate it, it appeared to be in a ratio of 00016 for every degree of the thermometer.

The temperature of the air being  $-43^{\circ}$ , barometer 30.03, and the weather calm, the iron bottle full of water was exposed, and in half an hour a portion of ice began to escape at the orifice, with crepitation and explosive reports, which ceased after two hours. The ice that escaped had the exact shape of the orifice, but it was friable and presented a few transverse fissures or cracks, which rendered it very easily separable into sections or fragments. After introducing it into a temperature of +33° or +34°, a column of ice three-fourths of a line in height was pressed through the orifice, and when the whole was reduced to water there was found to be a deficiency of 216 minims, very nearly in the same ratio as before. The expansion, however, which followed the increase of temperature from -43° to +32° was at variance with the results of the former experiment, for, three-fourths of a line instead of one and a half, and seventy-five degrees of the thermometer instead of fifty, gave a ratio of .00005



for every degree of the thermometer, instead of .00016. This discrepancy does not alter the main feature, that there is a decided contraction produced by still lower degrees of cold upon ice. The same bottle was exposed full of water to +18°, and the amount of water which the freezing process displaced was found to be 240 minims. which gave a ratio of .114, or an increase in volume to 1114 instead of 1000. The column of ice protruded through the orifice was very firm and free from cracks, requiring an effort before it could be broken off, and in its growth or ascent the crepitation was so faint that it could hardly be detected by placing the ear close to it. Sea water of density 1.0244 at  $+44^{\circ}$ , exposed to a temperature of  $-14^{\circ}$ , in the iron bottle, began to freeze after two hours' exposure, and a column of very porous ice rose to a height of five lines; thirty-two hours' further exposure increased its height but one line, and after transferring it to  $-29^{\circ}$ , a briny fluid oozed through the ice in the orifice, and ran down the sides of the bottle. At a temperature of +49° the deficiency amounted to 204 minims, and its density was reduced to 1.0114. The density of the ice was estimated by calculation to be .912, and its ratio of expansion .0965.

These experiments were interesting at the time, because they filled up hours which might have hung meter, instead of ot alter the main contraction proof cold upon ice. full of water to which the freezing be 240 minims, i increase in volume column of ice proy firm and free from e it could be broken the crepitation was detected by placing of density 1.0244 at are of -14°, in the two hours' exposure, e rose to a height of further exposure inand after transferring through the ice in the s of the bottle. At a

ansion ·0965. eresting at the time, hich might have hung

iciency amounted to

as reduced to 1.0114.

imated by calculation

listlessly on our hands, and moreover they tended to bear upon the important and interesting subject of the descent of glaciers, which the untiring labours of Professor Forbes have placed upon a sure basis. their assistance we could easily understand the cause of the fissures in the surface of the ice on Kate Austin Lake, and the irregularities of its once smooth and glassy surface. We also had very clear proofs of, to use the words of Sir Charles Lyell, the moulding and self-adapting power of ice under pressure, as if it were a pasty substance, even at very low temperatures; but we could not agree with respect to friability, for it was invariably observed that this property increased as the temperature decreased.\* The crepitating sound itself conveys the idea of friability at low temperatures; and with respect to the same condition, the sudden rejection of a portion, with an explosive report, is most satisfactory. pets of our gangway, which were built up of square blocks of very dense snow, began to yield soon after they were finished, early in November, and notwithstanding the low temperature throughout the winter, they continued to yield, without falling, until the upper part became overhanging, and was at right angles with the portion on which it rested.

<sup>\*</sup> Sir Charles Lyell's Principles of Geology, 7th edit., p. 226.

same yielding property of snow was still better seen in the curves which the transverse arms of a cross assumed. They continued to be deflected, until the extremities of the horizontal portion had each performed a curve of 90°, without presenting the slightest trace of a fissure.

Captain Penny suggested the idea of ascertaining what amount of warmth and comfort could be attained in a close burrow in the snow. In November a single individual raised the temperature of one from  $-4^{\circ}$ , that of the air at the time, to  $+20^{\circ}$ in about twenty minutes; but the heat of the snow and the ice must have been much greater then than it was at this time. Two burrows, each six and a half feet long and two and a half feet wide, were excavated about six inches above the level of the blue ice, in a wreath which had accumulated during an There was a thickness of at least easterly gale. four feet above each, from the surface of the snow downwards; and the entrances into both were made so as to shut very closely. A thermometer enclosed in one of them for four hours rose to  $-2^{\circ}$ , the temperature of the external air at the time being Two persons, the capacities of whose lungs were represented by 240 and 210, were enclosed in them for an hour and a quarter; at the end of which time the temperature had risen from  $-28^{\circ}$ , that of

s still better seen arms of a cross effected, until the on had each perpresenting the

idea of ascertaincomfort could be In Noe snow. the temperature of the time, to  $+20^{\circ}$ heat of the snow h greater then than ws, each six and a If feet wide, were the level of the blue mulated during an ickness of at least surface of the snow nto both were made ermometer enclosed rose to  $-2^{\circ}$ , the at the time being ties of whose lungs O, were enclosed in at the end of which from -28°, that of the air, to  $+3^{\circ}$  and  $-3^{\circ}$  respectively; the person with the most capacious lungs raising it seven degrees higher than the other. To say the most of the burrows, they were not warm; and closed up in them as the two persons were, an idea of being buried alive was continually uppermost in their minds. However, there is no doubt, had our circumstances demanded it, but we should have overcome this idea, and have appreciated the comforts of burrowing in preference to sleeping in the open air.

While enclosed in the burrows, the two persons kept up, a conversation through the partition of dense snow that intervened between them. They had to bawl loudly to one another, although the thickness of the partition did not exceed a foot. And when they were spoken to through the doorway, which was securely closed also with firm snow, one had to call out in quite a stentorian voice before a reply could be obtained. The thickness of the slab of snow which closed the doorway was not above nine inches. This is at once a proof of the bad conductor of sound we have in snow. It is very probable that the property of conducting sound diminishes with the density from ice down to the softest snow.

Respirators were used on several occasions, and they afforded great relief from a constriction which was often felt across the chest when one rushed into

the open air at  $-43^{\circ}$  out of the cabins at  $+60^{\circ}$ . They soon, however, became unpopular, owing to the immense accumulation of ice that always appeared on everything with which the expired air came in The lips and nose, too, became liable to contact. frostbites after the use of this instrument, especially if it were taken off in the open air. There was a decided objection to the use of it when exercise had to be taken in the open air; the difficulty of breathing became actually oppressive, and perspiration flowed so profusely, owing to the over-heated state of the individual, that every inducement to persist in its use was laid aside. During sleep, however, in a very cold atmosphere, it might prove useful, and, to persons with very weak lungs its use could hardly be dispensed with.

Various attempts were made with a spirometer to ascertain the exact influence which sudden exposures to extremes of heat and cold might have upon the lungs. By the ingenuity of the carpenter of the "Sophia" a spirometer was prepared, which indicated the differences from one hundred and eighty to three hundred and twenty cubic inches with the utmost precision, although it went considerably beyond these extremes. It was always observed, that violent exercise in the open air at low temperatures, reduced the quantity of respired air very considerably. A

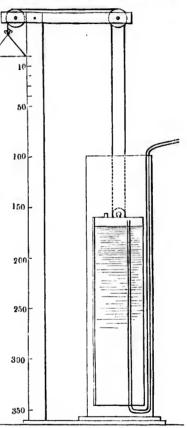
cabins at  $+60^{\circ}$ . lar, owing to the always appeared pired air came in became liable to rument, especially There was a ir. when exercise had iculty of breathing perspiration flowed reated state of the t to persist in its ep, however, in a rove useful, and, to

vith a spirometer to h sudden exposures ght have upon the e carpenter of the red, which indicated and eighty to three es with the utmost lerably beyond these ed, that violent exmperatures, reduced ry considerably. A

s use could hardly

very common degree of diminution was one-seven-

teenth; but it was often much below Two healthy this. persons, whose capacities two hundred and sixty and two hundred and fifty-five cubic inches will represent, were engaged in gymnastics on the floe, in which they had to run and vociferate until perspiration began to The temappear. perature was - 30°, and there was very little wind. After two hours' exposure the one was reduced forty-five, and the



to two hundred and Spirometer used on board H. M. S. "Sophia," made from a description given in the "Lancet," vol. i. 1850.

other to two hundred and forty. A person who expired two hundred and five cubic inches with great ease, was exposed to air at +98° in the discharge of a duty which involved the voice to a considerable extent. Immediately after the duty was over, a powerful expiration amounted only to one hundred and ninety.

When a quiet walk was taken over the ice at any temperature, there was very little reduction, and there was still less by the use of a respirator, if the exercise was not such as to induce perspira-On one occasion an alarm was given that a bear was to be seen at the offing, and a great many persons went in pursuit of it as fast as they The alarm proved to be false; but, could run. before the mistake was discovered, some of them had brought on violent anhelation and severe pains and constriction across their chests, accompanied by a short tickling cough and expectoration of a thin The amount of air received into their watery fluid. lungs, under those circumstances, must have been considerably reduced: its quantity was not ascertained, however, from a precaution which I adopted for fear of any mischief occurring by causing any effort to fill the lungs when they were already suffering from over-exertion. The rapid abstraction of moisture and heat from the soft and extensive mucous lining of the lungs could not fail to bring on very great congestion, of which the symptoms complained of were the results.

1851.

voice to a conr the duty was ed only to one

over the ice at little reduction, of a respirator, induce perspirawas given that a ng, and a great it as fast as they to be false; but, ed, some of them and severe pains s, accompanied by toration of a thin received into their , must have been ity was not asceron which I adopted ng by causing any were already sufferapid abstraction of nd extensive mucous il to bring on very mptoms complained

While the temperature in the shade was generally about -40°, the entrances into the two burrows were closed up for a few days, at the end of which time a spirit of wine thermometer was introduced and allowed to remain inside, with the entrance closed up as After four hours the instrument indicated -2°; so that the idea was laid aside which had been entertained previously, that it was the heat of the persons who had remained shut in for upwards of an hour, which had caused the increase of temperature we had noticed in the close burrows. The roof of each appeared to be planted over with little rounded masses of snow which followed the arch from side to side, but did not descend the sides any distance. There is no doubt this was owing to evaporation. Several casks had been allowed to stand on the floe during a great part of winter. Some of them wanted ends and were inverted, while others had both ends in, but the lower end invariably never touched the snow except at the rim, which projected two or three inches beyond the end or bottom. The interiors of the casks were beautifully adorned with magnificent crystals, which sparkled like diamonds and gems, when we first saw them, as the casks were turned over and exposed to the sun.

The following are the most common forms that

were observed; in each the minute features are nearly analogous.



It may appear strange that evaporation should go on from the surface of ice or snow cooled so far below the temperature at which liquefaction takes place. The extreme dryness of the air, however, reconciled us at once to the fact. Two pieces of wood, oak and fir, each measuring two cubic inches, were carefully dressed and squared by the carpenter, and after being dried at a temperature of +90° or 100°, their weights were ascertained, and carefully noted. They were then put into a vessel with water at a temperature of +40°, until perfect saturation took place, and having again weighed them, they were immediately exposed to a temperature far below the freezing point, sometimes to the extent of 60° to 70°, where they were allowed to remain for two or three months, after which they were weighed; the deficiency which was found showed clearly that even from a frozen surface a supply of vapour is not denied to the dry and thirsty atmosphere above and around it. The experiment was repeated several times with different

ute features are





poration should go cooled so far below action takes place. however, reconciled pieces of wood, oak c inches, were carecarpenter, and after +90° or 100°, their refully noted. They water at a temperaation took place, and ey were immediately below the freezing of 60° to 70°, where two or three months, the deficiency which t even from a frozen ot denied to the dry and around it. The l times with different pieces of wood, but the results in all were nearly exactly the same.

February 28th.—At an early hour this morning the sky became overcast, and the wind, which was northerly, veered to the eastward a few points. perature, which the previous night had been down to  $-43^{\circ}$ , rose at first to  $-37^{\circ}$ ; but at this temperature the mercury in the tumbler did not thaw, owing probably to the thickness of the glass, and its nonconducting property. Very soon after 3 A.M. the temperature rose above  $-37^{\circ}$ , and then the inercury thawed, having begun to soften first on the upper surface. Yesterday, in the evening, there were most beautiful parhelic circles, of the richest prismatic tints, on the western sky. They were present during the greater part of the day, but, as evening approached, nothing that I had ever seen of the same kind equalled them. Their radii were 22° 47' and 45°, and they were disposed vertically and horizontally to the sun. The exposed thermometer, at right angles with the rays, rose to  $-3^{\circ}$ , while in the shade it was  $-34^{\circ}$ . At noon to-day the wind had increased to a strong gale from E.N.E., and there was a constant whirling about of immense volumes of drifting snow. Towards evening the snow, still thickening in the wind, became a little squally, the squalls resembling those already alluded to, both with respect to coldness and

Captain Penny made a promise to Sir John Ross to let him have the dogs and sledge, accompanied by Mr. Petersen, to drive him over to Griffith's Island, that he might be present at a general meeting of the officers of the squadron under the command of Captain Austin, in which they were to consider fully the preparations for travelling, and the time for starting. Sir John wished to impress them with the importance of not leaving their ships before the second week in May, for before that time they might expect lower temperatures than -25°, at which he says human blood freezes. He was exceedingly reluctant to give up all expectations of accomplishing the journey, even after the snow had become so thick that we could hardly see the one ship from the other, at a distance of one hundred yards.

Mr. Petersen had no doubt our young dogs would be able to perform a great amount of work along with the old, if we could but get meat for them on the ice as we went along. Travelling with dogs on the eastern shores of Davis Straits is rendered easy by the shortness of their stages, from the proximity of the settlements. If, however, a journey has to be performed beyond the settlements, the ice presents as much food as their dogs can use, in the way of bears and seals,

1851.

ES.

a promise to Sir dogs and sledge, to drive him over ht be present at a the squadron under in which they were s for travelling, and n wished to impress t leaving their ships for before that time ratures than  $-25^{\circ}$ , at reezes. He was exp all expectations of en after the snow had d hardly see the one ance of one hundred

ır young dogs would be of work along with the for them on the ice as th dogs on the eastern ered easy by the shortproximity of the settley has to be performed presents as much food way of bears and seals, which they shoot as they go along. If Barrow Straits should present the same facilities, Mr. Petersen often said that he could make the northwest passage with them with the greatest ease. The dogs, young and old, seemed to have a great attachment to us. Every morning, the moment they discovered that one of us had gone into the open air, they all came out of their kennel and crowded round us, looking for nothing but caresses, which were often lavishly bestowed. If more attention was paid to one than to another, the individual thus favoured was generally attacked by some of the others, and its enjoyment was very generally short-lived among its jealous neighbours. Owing to this some of the young ones had so learned by habit to avoid our attention, that they would run away the moment we attempted to caress them. They were divided into two packs, and each pack had its master, who attended to their training, under the superintendence of Mr. Petersen. While undergoing their training one could often see a small dog-sledge flying over the ice with a waft streaming from a short pole bearing some motto, which had been rudely inscribed by the driver with the burned end of a stick. If a party of the seamen happened to meet one of their own number thus exercising the dogs, they generally hailed him in the words "What ship is that, and whither bound?" to which they hardly had time to receive the reply—"the packet for Melville Island and Behring Straits with the mails"—when he shot past and was out of hearing.

March 4th.—The weather was very stormy for a few days: there was much snow, and the wind prevailed chiefly from north-west. The thermometer kept rather high, having been up to  $-9^{\circ}$  on the 2nd, the highest temperature noted in the shade this season.

We could hardly expect our parties to have returned from Griffith's Island previous to this time, owing to the bad weather; but now, as it was beginning to improve, they might be looked for daily. Our preparations for travelling were making rapid progress in the hands of the mechanics; but they found that a host of articles inconceivably numerous and small would be required. Daily exercise in the open air beeame imperative, and each seemed to vie with his neighbour who could endure the cold best, and be distinguished as a good and enduring traveller. After the work of the day was got over, a party of strollers went in the direction of the southeast point of the harbour in the evening before sunset, and, on their return on board, they reported that they had seen open water extending east and west along Cornwallis Island, which varied in breadth

eive the reply—
l Behring Straits
t and was out of

very stormy for w, and the wind The thermometer  $0-9^{\circ}$  on the 2nd, n the shade this

arties to have revious to this time, now, as it was bee looked for daily. were making rapid chanics; but they nceivably numerous aily exercise in the d each seemed to d endure the cold good and enduring e day was got over, ection of the southevening before sun-, they reported that ding east and west varied in breadth from one to two or three miles. They said it contained a quantity of bay-ice, which was every moment breaking up and overlapping, as the tide was bringing in the loose pack at the offing. One of them was confident he had seen a seal in it; but his neighbours were equally positive it was only a piece of ice turning over that had deceived him.

March 6th. — The bad weather of yesterday precluded the idea that our parties would be able to They might have pushed on on the previous day, and I suppose would have done so had the morning promised good weather. There was no doubt of their safety so long as they remained on board the other ships; but on their way to Assistance Bay some of them might break down, and be in great danger of suffering themselves, and of knocking up the whole party. Owing to those fears we kept a close watch on the southwest point of the Bay, where the first appearances of their return should be discovered. At noon, the sun's rays received on the ball of the thermometer were only  $-23^{\circ}$ , while the shade was  $-28^{\circ}$ . This was owing to the presence of a considerable amount of clouds or vapour, which prevented the admission of the rays to the earth's surface. It was frequently observed that now cloudy weather was no objection to a low state of the thermometer; on the contrary, it seemed to be favourable to it, for the

earth's surface, including snow, ice land, &c., had been cooled down to such a degree, that, in cloudy weather, there was no heat to radiate from it, and the sun's rays being excluded, a stratum of air lay along the surface, and partook of the intense cold which could be so easily spared. Ice and snow conduct heat very slowly. If a piece of fresh-water ice be plunged into water after it has been exposed to a temperature of  $-20^{\circ}$  to  $-30^{\circ}$ , it flies to pieces, in the same way as red hot glass does when plunged into water; and, if water be poured upon ice, the same thing happens, and the crepitating sound is almost loud enough to resemble small explosions.

At 3 P.M. our party from Griffith's Island was espied on its return on the south-west point, and in a short time all our companions were safe on board. One or two, however, had suffered from frost-bite; but it was chiefly confined to the skin, and would soon heal up. They were all very much fatigued, and thought the journey quite long enough under such circumstances. Very favourable reports were brought from the squadron at Griffith's Island, both verbally and by letters: the latter were chiefly confined to the commanders, although even some of our seamen had correspondents in the other squadron. Preparations for travelling were said to have commenced in good earnest, and great stir seemed to take

ry.

that, in cloudy ate from it, and ratum of air lay

the intense cold ce and snow con-

of fresh-water ice

oeen exposed to a

es to pieces, in the

hen plunged into

pon ice, the same

sound is almost

osions.

iffith's Island was vest point, and in

ere safe on board.

d from frost-bite;

e skin, and would

ry much fatigued,

ong enough under

rable reports were

ffith's Island, both

r were chiefly con-

n even some of our

e other squadron.

said to have com-

stir seemed to take

1851. SCURVY STILL ON BOARD THE "FELIX." 499

up the attention of all in that quarter. It was finally arranged that the Wellington Channel should be searched by our expedition, while Captain Austin's was to do all the rest; and the "Felix" was left in the background, because it was not believed that she possessed the means to accomplish anything with safety or satisfaction. It was exceedingly gratifying to see her crew all able to attend to their duties There was one person, however, of whom scurvy had taken a severe hold: all that could be done for him proved of little value, since the supplies of preserved vegetables and other antiscorbutics, which had been granted by Captain Penny, were discontinued by the request of Sir John Ross, who said that, now as his crew was quite well, he desired not to continue a burden to our expedition. He was still forced to receive supplies of sugar, for that is an article which persons possessing a slight scorbutic taint will not want for a very short time without the disease shewing itself vigorously, unless vegetable diet be substituted for salt-beef, a measure which could not be adopted on board the "Felix" in Assistance Bay.

March 7th. - Mr. Petersen went out with his rifle to the edge of the open water beyond the southeast point of the bay. The loose ice in Barrow Straits sometimes narrowed the water very much; but this drifting about had a good effect in clearing

away the young ice which formed rapidly on the To most of us it appeared to be the chief cause or means by which a space of water should have been kept open for so long a period, and at such low temperatures. A seal was seen in the water, but at too great a distance for Mr. Petersen's rifle. When this was reported on board, we expected that seals would be found upon the ice towards the end of spring or the commencement of summer, which might enable us to support our dogs on travelling parties for an indefinite length of time. of the young dogs accompanied one or two of the men to the water; and having never seen water before that time, one of them walked into it with the utmost coolness and indifference, and was almost The same thing happened to several of drowned. them; but by little and little, experience taught them that a distinction was necessary to be made between ice and water.

March 8th.—The sky was very clear, and perfectly cloudless, and there was very little wind: it increased, however, from the northward towards evening. The rays raised the thermometer to  $-2^{\circ}$  from  $-35^{\circ}$ , at which it happened to be in the shade. The intense light, reflected into the eyes from the white snow, produced great congestion, owing to which one would have to grope about for a quarter

1851.

rapidly on the 1 to be the chief of water should a period, and at was seen in the or Mr. Petersen's ard, we expected e ice towards the nent of summer, ur dogs on travelh of time. Some one or two of the never seen water ed into it with the , and was almost ened to several of experience taught essary to be made

ery clear, and perery little wind: it northward towards hermometer to  $-2^{\circ}$ to be in the shade. the eyes from the ngestion, owing to about for a quarter of an hour after coming below into the dark cabins. It was ludicrous to see a person come into the cabin, and, after staring at everything before him, take his seat without observing any person, although three or four might be present. It not unfrequently happened that a person in this state came stumbling upon his invisible companions, who generally endeavoured to retain their laughter, until some such accident was the signal for a general outbreak.


There was much said and schemed about and for the preservation of the eyes. Various glasses were in great requisition among some; others used green veils, which the foresight of the government had supplied; and a third party used goggles, made of wood or gutta percha. Each person had his idea, and he considered himself entitled to maintain it, because his experience bore him out in doing so. Perhaps all in their several opinions were more or less correct; but it was certain that the human eye protected, as it might or might not be, by veils, green or black, single or double, neutral tint or no tint, was sure to suffer, when the individual had to attend closely to duties in the open air, exposed to the white snow during intensely bright sunshine, for an undue length of time; and it was equally certain that the cause of that most painful disease - snow-blindness -would require to be removed before one could

recover from it. There were generally two conditions of the atmosphere which tended to produce this disease: - when the sky was cloudless, and the pure rays were reflected into the eyes from the snow, and when it was overcast with a misty haze, which obscured the azure tint altogether, and sometimes might be quite lurid and of a bluish white appearance; while at other times it did not obscure the sun altogether, but seemed rather to render the light from it doubly intense. The first of these was the least hurtful, and a black screen proved a very useful protection from it: the other, however, seemed to defy everything: but the most useful we found was black crape in the form of veils, which could be made single or double, according to the amount of protection which one desired. Neutral tint preserves suited very well, but only second to the black crape: this is what one might expect; for it is not the quality of the light so much as its quantity that has to be altered; and it leads me to observations already made on snow-blindness, in which the Esquimaux mode of preserving the eyes is recommended, substituting wire gauze, which is nearly the same as crape for goggles, and putting it into the form of spectacles with side shades. When the sky is overcast, the light transmitted to the eye through an accumulation of watery particles, in a state of ice, must undergo

y two conditions

o produce this s, and the pure m the snow, and ty haze, which and sometimes hite appearance; obscure the sun render the light of these was the oved a very useful wever, seemed to eful we found was which could be to the amount of tral tint preserves o the black crape: it is not the quality ity that has to be tions already made Esquimaux mode ended, substituting same as crape for form of spectacles ky is overcast, the gh an accumulation ice, must undergo some change besides mere refraction—perhaps partial polarization, which exerts a most pernicious influence over the eyes. When parhelia and parhelic circles are present, which are caused by a process of double refraction or polarization, there is no danger of snow-blindness occurring. It is when the atmosphere appears to be pervaded with congealed vapour, in a state of "confusion," that the greatest caution must be used to prevent it, and then the use of coloured glasses may be had recourse to, but only sond to the wire gauze.

Mr. Petersen and one or two of the men went out to the water to shoot seals, if by good chance they should happen to come sufficiently near. They had not been long on the out-look, until two appeared and were shot, the one after the other; and, fortunately enough, they did not sink. This is different from what we were familiar with in Davis Straits and the Wellington Channel last summer and autumn; and it proves what Mr. Petersen had often told us, that seals fattened during winter. Halkett's boat was taken to the water, and inflated and launched into it; the temperature of the air at the time was  $-30^{\circ}$ , the mean for that day being  $-33^{\circ}$ ,  $65^{\circ}$  below the freezing point of water. Mr. Leiper one of the mates of the "Lady Franklin," got into the boat and picked up one of the seals, but, unfortunately



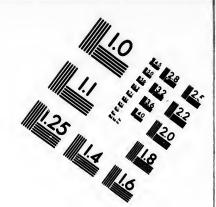



IMAGE EVALUATION TEST TARGET (MT-3)



Photographic Sciences Corporation

23 WEST MAIN STREET WEBSTER, N.Y. 14580 (716) 872-4503

STILL STATE OF THE STATE OF THE



the other was drawn underneath the ice by the tide. which had begun to return before they were shot. The dogs soon drove the seal to the ships; but by that time it was frozen as hard as animal tissues could be with such intense cold. It belonged to the species of common seal (Phoca vitulina), which winters in Davis Straits and the adjoining seas, breathing through holes in the ice, which it keeps open during winter, after it has become one continuous sheet from shore to shore. It is very probable that this seal has holes in the ice, independent of open water, for we often saw it lying upon floes, along the east shore of Davis Straits at holes which it must have kept open during winter and spring, where the ice was in a loose state all the season. Its stomach was examined, and found to contain the remains of fish in great abundance; and from the entire state of the skeletons, there was no difficulty in recognising the genus to which the Whiting belongs (Merlangus), which is so widely diffused in the Polar Seas. stomach presented deep perforations into the mucous and cellular coats, in which whole bundles of Nematoid entozoa could be seen sticking, like what has been already compared to the tentacles of the sea anemone. The dogs were very glad of such delicious morsels as the entire seal-skin and bones afforded, for they had been a considerable time without rich animal food.

1851.

ne ice by the tide, they were shot. the ships; but by imal tissues could nged to the species which winters in s seas, breathing keeps open during e continuous sheet probable that this lent of open water, loes, along the east which it must have oring, where the ice n. Its stomach was the remains of fish in entire state of the y in recognising the pelongs (Merlangus), he Polar Seas. The tions into the mucous e bundles of *Nematoid* like what has been es of the sea anemone. h delicious morsels as afforded, for they had out rich animal food.

March 9th. - The weather was every day becoming clear and more pleasant, although the cold was generally intense. Last night the mercury became frozen, and continued in that state for nearly twelve hours. The lowest temperature that was observed was -36°; probably the circumstance that the same quantity of mercury having been frozen frequently on previous occasions may account for the readiness with which it now assumed the solid form. It was to be regretted that we had not a self-registering thermometer; for it is not unlikely that the temperature was two or three degrees lower than had been read off: in this case, the mercury would have become solid at once, by the escape of heat, and the thickness of the glass-tumbler would for a considerable time retain the cold. At noon the shade was  $-30^{\circ}$ , and the exposed instrument was  $-2^{\circ}$ ; at 1 P.M. the shade was  $-31^{\circ}$ , and the exposed  $+2^{\circ}$ . This was the greatest difference that had hitherto been observed between the shaded and exposed instruments; and it was also the first time that the thermometer had been above zero this season, even in the sun's rays. On the surface of the floe, where there were gentle slopes to the southward, the surface of the snow had become a little glazed, from a very thin film of the snow melting, and again freezing almost instantly. It did not appear to have 506 EXPOSED THERMOMETER ABOVE ZERO. CH.XV.

begun to thaw on the land, or even against the black paint of the ship's side: from this fact we could hardly question the correctness of the indications of the exposed thermometer, although at the same time it was extremely difficult to account for the glazed appearance of the snow already noticed, an appearance which at once conveyed an idea that the temperature had been above the freezing point of water.

END OF THE FIRST VOLUME.

London:
Spottiswoodes and Shaw,
New-Street-Square.

VE ZERO. CH.XV.

against the black is fact we could of the indications ough at the same o account for the lready noticed, an ed an idea that the freezing point of

VOLUME.

SHAW,

THIS WELL-CHOSEN SERIES PLACES AN EXCELLENT ORDER OF LIGHT LITERATURE AT THE COMMAND OF ALL WITH WHOM READING IS A TRAVELLING NECESSITY. EXAMINER, June 12, 1852.

THE

## TRA'VELLER'S LIBRARY,

PUBLISHING MONTHLY AND SOLD AT

## One Shilling each Part,

Is intended to comprise books of valuable information and acknowledged merit, in a form adapted for reading while Travelling, and at the same time of a character that will render them worthy of preservation; but the PRICE of which has hitherto confined them within a comparatively narrow circle of readers.

## ~~~~~~~~~~~ Already Published.

- WARREN HASTINGS. By THOMAS BABINGTON MACAULAY. Reprinted from Mr. Macaulay's Critical and Historical Essays. Price ONE SHILLING. The collection could not have begun better than with Mr. Macaulay's brilliant historical and biographical paper on Warren Hastings.
- \* LORD CLIVE. By Thomas Babington Macaulay. Reprinted from Mr. Macaulay's Critical and Historical Essays. Price ONE SHILLING.

Macaulay's Critical and Historical Essays. And Contributions to the Edinburgh Review, the scarcely less interesting biographical essay on the career of Lord Clive.

Scotsman.

- LONDON in 1850-1. By J. R. M'CULLOCH, Esq. Reprinted from Mr. M'Culloch's Geographical Dictionary, Price ONE SHILLING.
  - In the account of London enlarged and the errors that are caused by the passing of time amended, from Mr. M'Culloch's Geographical Dictionary, we have a specimen of works of another kind and class, which will not less fitly find a place in the series.
- SIR ROGER DE COVERLEY. From the Spectator. With Notes and Illustrations by W. H. WILLS. Price ONE SHILLING.
  - Sir Roger is an old favourite of all the admirers of English literature. Indeed we plty the man who can read it without delight. It is one of the most charming productions of the English intellect, and will continue to please and instruct so long as our language endures.

    ELECTR REVIEW eur language endures.
- WILLIAM PITT, EARL of CHATHAM. By Thomas Babington Macaulay. From Mr. Macaulay's Essays. Price ONE SHILLING.
  - It is difficult to say which is most fascinating, the brilliancy of its style, or the intimate knowledge of Anecdote and History which it displays.

    ELLECTIC REVIEW.
- \*Mr. S. LAING'S JOURNAL of a RESIDENCE in NORWAY during the Years 1834, 1835, and 1836. Two Parts, price ONE SHILLING each. Laing's work has not been superseded by any of its successors. As a repository of interesting incidents and important facts, it will always be valuable.
- \*"RANKE'S HISTORY of the POPES." And, "GLADSTONE on CHURCH and STATE." By Thomas Babington Macaulay. Price ONE SHILLING. The Eighth Number forms part of the justly popular Macaulay reprints, and is every way entitled to rank with its predecessors.
- \*IDA PFEIFFER'S LADY'S VOYAGE ROUND the WORLD. A condensed Translation by Mrs. Percy Sinnett. Two Parts, price ONE SHILLING
  - Madame Pfeiffer's narrative is deeply interesting, and unites personal anecdote with geographical and other information in a more than usually attractive form.

    ELECTIC REVIEW.

## THE TRAVELLER'S LIBRARY - continued.

 EOTHEN; or, Traces of Travel brought Home from the East. Two Parts, price ONE SHILLING each.

Well known as a work of Eastern travel abounding in natural descriptions and written with a raciness which demanded general acceptance.

BATH GAZETTE.

\* "The LIFE and WRITINGS of ADDISON," And, HORACE WALPOLE, By THOMAS BABINGTON MACAULAY, Price ONE SHILLING.

The Traveller's Library is continued with unabated vigour on its original plan, and offers this month to railway readers and others a reprint of Mr. Macaulay's brilliant cassays on the Life and Writings of Addison and Horace Walpole. Exansact

\* HUC'S TRAVELS in TARTARY, THIBET, and CHINA. A condensed Translation by Mrs. Peacy SINNETT. Two Parts, price ONE SHILLING each.

Mrs. Percy Sinnett's translation is exceedingly well done, spirited and accurate, and the condensation very judiciously carried out.

\* THOMAS HOLCROFT'S MEMOIRS, written by Himself, and continued from his Diary and Papers. Reprinted (1852). Two Parts, price ONE SHIL-LING each.

The story of a life so chequered, of a struggle for existence and eminence so hard and manly, will always merit a place in the biographical library.

Scotsman.

LORD CARLISLE'S LECTURES and ADDRESSES. Including a Lecture on the Poetry of Pope, and on Lord Carlisic's Travels in America. ONE SHILLING.

These Lectures and Addresses contain much excellent matter, and will long stand as a pleasing monument of how true and carnest have been the noble Lecturer's efforts in the cause of popular education.

\* FERDINAND WERNE'S AFRICAN WANDERINGS. Translated for the Traveller's Library by J. R. JOHNSTON. Two Parts, price ONE SHILLING each.

Will be read with an interest as great as was felt on the first appearance of the travels of Bruce and of Mungo Park.

LITEBARY GAZETTE.

\* Mrs JAMESON'S SKETCHES in CANADA, and RAMBLES among the RED MEN. Two Parts, price ONE SHILLING each.

Lively descriptions of strange scenes and characters in parts of Canada little visited by Europeans.

LITERARY GAZETTE.

BRITTANY and the BIBLE: With Remarks on the French People and their Affairs. By I. Hope. Price ONE SHILLING.

The impressions left by this little book upon the mind will far outlast the railway trip during which it may be perused.

Norse and Questies.

The NATURAL HISTORY of CREATION. By T. LINDLEY KEMP, M.D. Author of Agricultural Physiology. Price ONE SHILLING.

Contains important matter conveyed with much liveliness of style.

\* LORD BACON. By Thomas Babington Macaulay. Price ONE SHILLING.

ELECTRICITY and the ELECTRIC TELEGRAPH. To which is added THE CHEMISTRY of the STARS. By Dr. George Wilson. Price ONE SHILLING.

\* The TWENTY PARTS to which this (\*) asterisk is prejized may also be had in TEN VOLUMES, bound in cloth, price HALF-A-CROWN each.

## To be followed by—

PICTURES from ST. PETERSBURGH. By EDWARD JERRMAN. Translated from the German by F. HARDMAN, Esq. [On September 1.]

The BATTLE of LEIPSIC. By the Rev. G. R. Gleig, M.A. Being a Companion to his Story of the Battle of Waterloo. [On October 1.

SIR EDWARD SEAWARD'S NARRATIVE ABRIDGED.

[On November 1.

London: LONGMAN, BROWN, GREEN, and LONGMANS.

## Y - continued.

om the East. Two Parts,

g in natural descriptions and BATH GAZETTE. d, HORACE WALPOLE. SHILLING.

vigour on its original plan, and nt of Mr. Macaulay's brilliant e Walpole. Examiner.

and CHINA. A condensed

done, spirited and accurate, and LITERARY GAZETTE.

Himself, and continued from o Parts, price ONE SHIL-

Istence and eminence so hard and library. Scotsman. SSES. Including a Lecture s Travels in America. ONE

llent matter, and will long stand have been the noble Lecturer's GLASCOW HERALD.

ERINGS. Translated for the Parts, price ONE SHILLING elt on the first appearance of the

nd RAMBLES among the RED each. ters in parts of Canada little visited LITERARY GAZETTE.

n the French People and their

e mind will far outlast the railway Notes and Queries. By T. LINDLEY KEMP, M.D. NE SHILLING.

h liveliness of style.
Literary Gazetts.
ULAY. Price ONE SHILLING. EGRAPH. To which is added TDr. GEORGE WILSON, Price

isk is prejized may also be had in HALF-A-CROWN each.

## by— EDWARD JERRMAN. Translated [On September 1. R. GLEIG, M.A. Being a Com-[On October 1.

ABRIDGED. On November 1.

EEN, and LONGMANS.

## AN ALPHABETICAL CATALOGUE

## NEW WORKS

IN GENERAL AND MISCELLANEOUS LITERATURE,

PUBLISHED BY

MESSRS. LONGMAN, BROWN, GREEN, AND LONGMANS, PATERNOSTER ROW, LONDON.

### CLASSIFIED INDEX.

## Agriculture and Rural Affairs.

|                                     |      | rng  | е:  |
|-------------------------------------|------|------|-----|
|                                     | •    | •    | (   |
| Caird's Letter on Agriculture -     | -    | •    | 7   |
| Cecil's Stud Farm                   | -    | •    |     |
| Loudon's Encycinpiedia of Agriculti | are  |      | 3   |
| Seif-Instruction for Farme          | 28,0 | tc.  | 1   |
| (Mrs.) Lady's Country Com           | pan  | 1011 | -   |
| Low's Elements of Agriculture       | •    | •    | i   |
| , On Landed Property -              | •    | •    | • ( |

## Arts, Manufactures, and Architecture.

| Addison's Knights 'Fempiars                                       | 6        |
|---|----------|
| Bouma's Catechism of the Steam Engine                             | 6        |
| Beauda's Dictionary of Science, etc.                              | 6        |
| Creav's Encycl. of Civil Engineering -                            | 8        |
| Protection on Oil Paintitty                                       | .9       |
| C-tiele Engerionmedia of Architecture .                           | 11       |
| Tamagon's Sacred and Legendary. Art 10                            |          |
| London's Rural Architecture                                       | 17<br>21 |
| Moseley's Engineering and Architecture                            | 5        |
| Steam Engine (Thc), by the Artisan Club                           | 28       |
| Tate on Strength of Materials -<br>Ure's Dictionary of Arts, etc. | 31       |
| Ore's Dictionary of Airs, etc.                                    |          |

| Blography.                         |   |    |
|------------------------------------|---|----|
| Baines's Life of Baines            | • | 6  |
| Bunsen's Hippolytus                | ٠ | 7  |
| Fass's Judges of England -         | • | 10 |
| Holeroit's Memoirs                 | • | 29 |
| Holland's (Lard) Memoirs -         | • | 12 |
| Lardner's Cabinet Cyclopædia -     | • | 15 |
| Maunder's Biographical Treasury -  | - | 20 |
| Southey's Life of Wesley           | • | 27 |
| . Life and Correspondence          | - | 27 |
| Stephen's Ecclesisstical Biography | • | 28 |
| Taylor's Loyola                    | ٠ | 30 |
| . Wesley -                         | • | 30 |
| Townsend's Twelve eminent Judges   |   | 31 |
| Watertant, Antahlassanhuand Faceys | _ | 31 |

| Townsend's Twelve eminent Judges<br>Waterton's Autobiography and Essays | :  | 31  |
|---|----|-----|
| Books of General Utili  | tz | 7.  |
| Acton's (Eliza) Cookery Book -  |    |     |
| Bisck's Treatise on Brewing   | •  | - ( |
| Cabinet Lawyer (The) Hints on Etiquette                                 | •  | - 2 |
| Hints on Etiquette  | •  | 1:  |
| Hudson's Executor's Guide   | ٠  | 13  |
| . On Making Wills   | •  | 1;  |
| Lardner's Cabinet Cyclopiedia -   | •  | 1.  |
| Loudon's Self Instruction   | -  | 10  |
| ,, (Mrs.) Amateur Gardener  | •  | 10  |

|        |  |  |   |  |   | Pag   | ze e   |
|--------|--|--|---|--|---|---|--|
| 'a Tre | RADE   | rof  | Knov  | riedu  | re •  | - '   | 20   |
| Sel    | ntifi  | cand   | Lite  | rary   | Presi   | mrv   | 15   |
|        |  |  |   |  |   |   | 19   |
| Die    | agur,  | 11   | 10  | • 7  |   | -   | 20   |
|        |  |  |   | sury   | •   | -   |  |
|        |  |  | ory   | -  | •   | -   | 19   |
|        |  |  | -   | -  | -   | •   | 11   |
| Cour   | ne of  | Eng  | lian l  | Read   | ing   | •   | 22   |
| Medic  | al Gu  | iide   | -   |  | -   |   | 23   |
| omna   | nion   | to th  | e Lat   | in D   | ictio   | narv  | 51 51  |
| Latin  | Diet   | iones  | ion o   | nd I.  | evice   |   | 2  |
| nd k   | anud   | 7- 1-  | tio I   | awi  | CAICO   | ··· _   | 2  |
| 37     | cunu   | Cart   | tim L   | CAICE  | ,,,   | -   | 0  |
| vege   | CHOIS  | Cui  | Urace   | γr   | •   | •   | ~  |
| engin  | di Tb  | esau   | rus   | -  | •   | -   | 2  |
|        | ater   | •  | -   | -  | -   | -   | 9  |
|        |  |  |   | •  | •   | •   | 20   |
| e) for | Prac   | tien   | Pur   | nose   | g   | -   | 1  |
| 'a lat | eres   | Tak  | ies   |  |   | _   | 30   |
|        |  |  |   | Ξ  | -   | -   | 2  |
|        |  |  |   | tic E  |   |   |  |
|        | Scle Tre Bio Nat | Scientific Treasury Biograp Natural not the Stumon of Medical Grompanion Latin Dict not Freund Vegetable English The Debater hist Color Practifal Inc. of Practific Processis Color Practific Teressis Color Practific Teressis Color Practific Teressis Color Practific Color | Scientificand Tresaury of I Biographical Natural Hais Ind the Stud t Course of Eng Medical Guide ompanion to th Latin Dictions Ind Freund's La Vegetable Cui English Thesau s Debater hist inst 's Interest Tab | Scientificand Lite Tresaury of History Discreption of the Stud Course of English Medical Guide Ompanion to the Lat Latin Dictionaries a nd Freund's Latin L Vegetable Cultivate English Thesaurus Debater hist | Scientificand Literary' Tresaury of History Blographical'Tresaury Natural History nd the Stud Course of English Read Medical Guide ompanion to the Latin D Latin Dictionaries and L nd Freund's Latin Lexic Vegetable Cultivator English Thesaurus bebater hist les for Practical Purpose 'a' Interest Tables | Tressury of History Blographics Tressury Natural History On the Stud Course of English Reading Medical Guide ompanion to the Latin Diction Latin Dictionaries and Lexico of Freund's Latin Lexicon Vegetable Cultivator English Theaurus I Debater hist Ley for Practical Purposes 'a Interest Tables | "a Treasury of Knowledge Sclentife and Literary Treasury Treasury of History Blographical Treasury Natural History of the Stud Course of English Reading Model Guide Outled Guide Outled Guide Outled Guide Latin Dictionaries and Lexicon of Freud's Latin Lexicon Vegetable Cultivator English Theaurus S Debater hist Lef for Practical Purposes 'a Interest Tables |

### Botany and Gardening.

| Conversati | ons on Botany    |      |       |      |     | 8  |
|------------|------------------|------|-------|------|-----|----|
| Hooker's   | British Flora    |      |       | -    | •   | 12 |
|            | Suide to Kew (   | iard | ens   | -    | -   | 12 |
|            | Introduction t   |      |       | -    |     | 16 |
|            | Hortus Britano   |      |       |      |     | 17 |
|            | Snevelopædiao    |      |       | Shr  | ubs | 17 |
| "          | 11               |      | rdeni |      |     | 17 |
| ;; I       | Incyclopiedia o  | f Pi | ants  | -    | •   | 17 |
| ",         | Seif-Instruction | n f  | or Ga | rden | era | 16 |
| ***        | Mrs.) Amateu     | r G  | arden | er   |     | 16 |
|            | ose Amsteur's    |      |       |      |     | 24 |
| Rogers's   | Vegetable Cult   | ivat | 10    | •    | •   | 24 |
|            |                  |      |       |      |     |    |
|            | Chrono           | 10   | rv.   |      |     |    |

| Blair's Chronological Tables .  |   |   | 6  |
|---------------------------------|---|---|----|
| Bunsen's Aucient Egypt -        | - | - | 7  |
| Havdu's Book of Dignities -     | - | - | 11 |
| Nicolas's Chronulogy of History | - | • | 15 |
|                                 |   |   |    |

## Commerce and Mercantile Affairs.

| Francis's Bank of England     |     |       | - | 10 |
|-------------------------------|-----|-------|---|----|
| " English Raliway             | •   | -     | • | 10 |
|                               |     | •     | - | 10 |
| Lindsay's Navigation Laws     | -   | -     |   | 16 |
| Lorimer's Letters to a Master | Ma  | riner | - | 16 |
| M'Culioch's Dictimary of Co   | mm  | erce  |   | 18 |
| Steel's Shipmaster's Assistan | t   |       | - | 28 |
| Symons' Merchant Scamen's     | Law |       |   | 28 |
| Thomson's Tables of Interest  | •   | •     | - | 30 |
|                               |     |       |   |    |

London: Printed by M. Mason, Ivy Lane, Paternoster Row.

|  |   | Hardin's Books Country Book   |
|--|---|---|
|  | Criticism, History, and   | Children's Year   |
|  | Pagen   | Mrs. Marcot's Conversations 19  |
|  | Addison's Knights Templars - 5<br>Balfour's Sketches of Literature - 6  | Margaret Percival - 25<br>Marcyat's Masterman Rendy - 19  |
|  | Il Ristr's Chron and Historical Laures "  | Privateer's-Man - 19 , Settlers in Canada - 19  |
| in a s. E. Man Market  | Banacu's Ancient Egypt Hippolytus Conybeare and Howaon's St. Paul Dennistour's Dukes of Urbino  | Pycroft's Course of English Reading - 23  |
|  | Dennistone's Dukes of Urbino - 9 Kastiske's History of Oil Painting - 9   |   |
|  | Fastiske's History of Oil Painting 9 Fose's Judges of England - 10 Francis's liank of England - 10 p, English Railway - 10  | Medicine.   |
|  | Stock Exchange 10   | Bull's Hints to Mothers 7   |
|  | Gurney's Historical Sketches - 11   | Commutage Verintian of Manking  |
|  | Holland's (Lord) Foreign Reminis-   | Copland's Dictionary of Medicine - 8 Holland's Medical Physiology - 12  |
|  | Jeffrey's (Lord) Contributions - 14 Kemble's Angle-Saxons in England - 14   | Copland's Dictionary of Medicine - 8 Holland's Medical Physicology - 12 Latham On Diseases of the Heart - 16 Moore On Health, Disease, and Itemedy 20 Pereira On Food and Dict - 23   |
|  | Lardner's Cabinet Cyclopadia - 15   | Percira On Food and Dict 23 Recec's Medical Guide 23  |
|  | Centers Whig Party 12  Jeffrey's (Lord) Contributions 14  Kemble's Anglo-Sazons in Kayland 14  Larduer's Cabinet Cyclopadla 15  Macaulay's Essays 18  History of England 17  Mackintonia Miscellanegas Works 18 |   |
|  | Il Machinette Distinuery, Historicale (inne   | Miscellaneous   |
|  | graphical, and Statistical - 18 Maunder's Treasury of History - 19 Merivaie's History of Home - 20 Mosheim's Ecclesiastical History - 21  | and General Literature.   |
|  |   | Balley's Discourses 5   |
|  | Righ's Commanion to the Latin Dictionary 23   | Theory of Reasoning - 5 Carpenter's Varieties of Maukind - 7 Graham's English - 10 Haydu's Beaton's Index - 11  |
|  | Riddie's Latin Dictionaries - 24<br>,, and Freund's Latin Lexicon - 24<br>Rogers's Essays from the Edinburgh itev. 24   | Graham's English 10<br>Haydu's Beatson's Index 11   |
| And the second s | Schmitz's History of Greece 30  | Holiand's Medical Physiology - 12 Hooker's Kew Guide - 12   |
|  | Schomberg's Theorestic Philosophy - 25<br>Shepherd's Church of Rome 26  | Howitt's Rural Life of England - 13 ,, Visits to Remarkable Places - 13 Jeffrey's (Lord) Contributions - 14   |
|  | Smith's (S.) Lectures on moral randsophy 20   | Lardner's Cabinet Cyclopadia - 15   |
|  | is Stenhen's Essays in Eculesiastical Bio-  | Macaulay's Critical and Historical Essays is  |
|  | Lectures on the History of  | Jeffrey's (Loca) Contributions 14 Lardner's Cabinet Cyclopadia Loudon's (Mea.) Lady's Country Companio Macaulay's Critical and Historical Exasys 18 Mackintosh's (Sir J.) Miscellaneous Works 18 Matikand's Church in the Catacombs 18 Pascai's Works, by Pearce 22 Pytroft's Course of English Reading 23 Rich's Companion to the Latin Dictionary 23 Riddle's Latin Dictionaries and Lexicus 24 |
|  | Sydney Smith's Works 26   | Pycroft's Course of English Reading - 28 Rich's Companion to the Latin Dictionary 23  |
|  | Western a - 30  |   |
|  | Thirlwall's History of Greece - 30 Tooke's Histories of Prices - 31 Townsend's State Trisis - 31  | Rowton's Debater 25   |
|  | Turner's Angio-Saxons - 31 Sacred History of the World - 31   | Scaward Parrative of his Shipwreek 25<br>Sir Roger De Coverley 26<br>Southey's Common Place Books 27<br>The Dortor etc. 27  |
|  | Zumpt's Latin Grammar 32  | The Doctor ett. 27 Stow's Training System - 23 Sydney Smith's Works - 26 Townsend's State Trials - 31 Willoughby's (Lddy) Diary - 32  |
|  | George by and Atlanca   | Stow's Training System - 28 Sydney Smith's Works - 26 Townsend's State Trials - 31 Willoughby's (Lady) Diary 32   |
|  | Geography and Atlases.  | Zincke's School of the Future 32  |
|  | Butler's Ancient and Modern Geography 7   | Zumpt's Latin Grammar 32  |
|  | Carpenter's Varieties of Mankind - 7<br>Erman's Travels through Siberia - 10  | Natural History in  |
|  | Hall's Large Library Atlas 11 Johnston's General Gazetteer 14 M'Culioch's Geographical Dictionary - 18  | General.  |
|  | Murray's Encyclopedia of Geography - 21<br>Sharay's British Gazetteer - 20  | Catlow's Popular Conchology 7 Enhuncia and Young on the Salmon - 10   |
|  | Suarp's Dritish Gazetteer 20  | Gosac's Natural History of Jamaica . 10   |
|  | Juvenile Books.   | Kirby and Spence's Entonology - 14 Lee's Elements of Natural History - 16   |
|  | Amy Herbert 25  | Manuder's Treasury of Natural History 19 Turton's Shells of the British Islands - 31  |
|  | Corner's Children's Sunday Book - 8 Esri's Daughter (The) 25  | Waterton's Essays on Natural History 32 Yountt's The Dog 32   |
|  | Gertrude 25   | , The Horse 32  |
|  | M   |   |
| THE REPORT OF THE PARTY OF THE  |   |   |

The

1

Mil

3

| Pages<br>untry Book 12<br>'s Year 25<br>re 25<br>eversations 19<br>man Ready 19  | и   |
|--|---|
| non-Book - 12  | н   |
| untry Book - 12  | м   |
| year 25  | и   |
| nversations 25   | н   |
| 11VETURE 101111  |   |
| man Ready 19 or's Man 10 in Canada 19 io or, Scenes in Africa 19 of English Reading 23   |   |
| man tready   | п   |
| in Canada 19   | и   |
| or, Scenes in Africa 19  |   |
| of English liending - 23   | и   |
| OI MARKET  |   |
| 1  |   |
| l'   | -1  |
| ledicine.  | п   |
|  | и   |
|  |   |
| Mothers  |   |
| ent of Chilaren  |   |
| letica of Manking  | - 1   |
| onary of Medicine  | - 1   |
| cal Physiology   |   |
| the and Remedy 20 1  |   |
| tn, Dineske, and   |   |
| i Culde  |   |
| Mothers 7 ent of Gilldren 7 letica of Mankind 7 unary of Medicine 8 eal Physiology 12 ease of the Heart 16 th, Disease, and Remedy 20 d and Dict 2   |   |
|  |   |
| Į.   |   |
| scellaneous  |   |
| neral Literature.  |   |
| neral Literature.  |   |
| ti.  |   |
| ry of Rossoning 5<br>ry of Rossoning 5<br>arieties of Mankind 10   |   |
| or Reserving 5   |   |
| testes of Manking - 7  |   |
| White and the state of the stat |   |
| ron's Index - 11   |   |
| ilish 110 111 111 111 111 111 111 111 111 11   |   |
| dicite any and a second  | 1   |
| al Life of England - 13  | 1   |
|  | 11  |
| ten to Gemarkable Places " 10  |   |
| te to Remarkable Places 14   |   |
| te to Remarkable Places  rd) Contributions  bluet Cyclopædia   |   |
| ite to Remarkable Places  (d) Contributions  14  bluet Cyclopædia  15  15  16  17  18  18  19  19  19  10  10  10  10  10  10  10  |   |
| to to Remarkable Places 14 ri) Contributions 15 binet Cyclopædia   |   |
| ite to Remarkable Places  1) Contributions 15 binet Cyclopædia 1-1, Lady's Country Companion 16 1-1, Lady's Country Companion 16 1-1, Lady's Country Companion 18 1-1, Miscellineous Worka 18 1-1, Miscellineous Worka 18  |   |
| ite to Remarkable Places 14 il) Contributions 14 binet Cyclopedia 15 i.) Cautry Companion 16 i.) Lady's Country Companion 16 i.) Country Companion 18 i.) Miacelinicous Works 18 a (Sit J.) Miacelinicous Works 18 hurch in the Catacomba 18   | -   |
| ite to Remarkable Places - 34 rid) Contributions - 14 binet Cyclopædia ra.) Lady's Country Compaulou le ra.) Lady's Country Compaulou le ra.) Lady's Country Compaulou le ra.) Miscelhuneous Works le hurch lu the Catacomba - 18 rks, by Pearce - 22 rks, by Pearce - 22  |   |
| its to Remarkable Places  (i) Contributions  (ii) Contributions  (ia) Lady's Country Companion 16  (ic) Lady Lady Lady Lady Lady Lady Lady Lady  |   |
| its to Remarkable Fraces id Contributions bluet Cyclopædia A. Lady's Country Companion id Fritical and Historical Easys a (Sir J.) Miscelinucous Works hurch in the Catacomba Ra, by Paeric purse of English Reading and the Catacomba and the Catacom |   |
| is to Remarkable Places  il Gontributions bluet Cyclopsedia  ra, Lady's Country Companion is  ritical and Historical Essays  is (Sir J.) Miscelluneous Works hurch in the Catacomba  is a Sir J. Miscelluneous Works  burch in the Catacomba  is a Sir J. Miscelluneous works  in the Catacomba  is a Sir J. Miscelluneous works  is a Sir J. Miscelluneous  is a Sir J. Miscelluneo |   |
| its to Remarkable Fraces "id Contributions 16 in A. Lady's Country Companion 16 in Lady Education 16 in Lady Education 16 in Research 16 in R |   |
| is to Remarkable Fraces 14 il Contributions bluet Cyclopsedia Lady's Country Companion 16 zitical and Historical Essays 17 zitical and 16 zitical Essays 17 zitical Essays     |   |
| nd) Contributions bluet Cyclopedia ra, Lady's Country Companion 18 ra, by Pearce urse of English Reading 28 and to the Latin Dictionary 28 and to the Latin Dictionary 29 and 19 radion to the Latin Center 24   |   |
| is to Remarkable Fraces id Contributions bluet Cyclopsedia 7. Lady's Country Companion is 7. Lady Country Companion is 7. Lady Country Country 7. Lady Country Country 7. Lady Co |   |
| is to Remarkable Fraces of Country Computations 16 17 id Contributions 16 18 is a Lady's Country Companion 16 18 is a Lady's Country Companion 16 18 is a Lady's Country Companion 16 18 is a Lady Country Companion 18 18 is a Lady Country Country 18 18 is a Lady Country 1 |   |
| is to Remarkable Praces id Contributions bluet Cyclopsedia 7. Lady's Country Companion is 7. Lady  |   |
| its to Remarkable Fraces of Country Companion 16 18 18 18 18 19 18 19 18 18 18 18 18 18 18 18 18 18 18 18 18   |   |
| is to Remarkable Piace a 14 (1) Contributions bluet Cyclopsedia 7 (2) Country Companion is 7 (2) Country Coun |   |
| its to Remarkable Piace at 10 Contributions 16 Fail Contributions 16 Fail Contributions 16 Fail Country Companion 16 Fail Lady's Country Companion 16 Fail Country Companion 16 Fail Country Companion 16 Fail Country |   |
| its to Remarkable Fraces  id) Contributions bluet Cyclopsedia 5.1 Lady's Country Companion is 5.7 Lady's Country Companion is 5.7 Lady's Country Companion is 5.7 Lady's Country Companion is 6.18 Lady Macchimeous Works harch in the Catacomba is 6.18 Lady Macchimeous Works harch in the Catacomba is 6.18 Lady Macchimeous Works harch in the Catacomba is 6.18 Lady Macchimeous  |   |
| its to Remarkable Piaces will Contributions 16 16 An J. Lady's Country Companion 16 17 Its and Lady's Country Companion 16 17 Its and Historical Essays 18 18 Alsay's Essays 18 18 Alsays Harding 18 18 18 18 Alsays Harding 18 18 18 18 18 18 18 18 18 18 18 18 18 1  |   |
| is to Remarkable Fraces  (i) Contributions  bluet Cyclopædia  5.1 Lady's Country Companion is  6.1 Lady Lady Lady Lady Lady  6.1 Lady Lady Lady Lady Lady Lady  6.2 Lady Lady Lady Lady Lady Lady  6.2 Lady Lady Lady Lady Lady Lady  6.3 Lady Lady Lady Lady Lady Lady  6.4 Lady Lady Lady Lady Lady Lady Lady  7.1 Lady Lady Lady Lady Lady Lady Lady  7.2 Lady Lady Lady Lady Lady Lady Lady  7.3 Lady Lady Lady Lady Lady Lady Lady  7.4 Lady Lady Lady Lady Lady Lady Lady  7.5 Lady Lady Lady Lady Lady Lady Lady Lady   |   |
| Coverley   |   |
| Coverley   |   |
| oc Coverley 20  common Place Books 27  cho Doctor ett. 23  ining System - 33  ith's Works - 33  s State Trials - 33  ya (Lady) Diary - 33  atin Gemmar  attural History in   |   |
| Coverley   |   |
| oc Coverley 20 common Place Books 27 common Place Books 27 cho Doctor ett. 23 ching System 25 chirk Works 25 c State Trials 23 cy (Lady) Diary 23 chool of the Future 24 chool of the F |   |
| oc Coverley 20 common Place Books 27 common Place Books 27 cho Doctor ett. 23 ching System 25 chirk Works 25 c State Trials 23 cy (Lady) Diary 23 chool of the Future 24 chool of the F |   |
| oc Coverley 20 common Place Books 27 common Place Books 27 cho Doctor ett. 23 ching System 25 chirk Works 25 c State Trials 23 cy (Lady) Diary 23 chool of the Future 24 chool of the F | 7   |
| oc Coverley 20 common Place Books 27 common Place Books 27 cho Doctor ett. 23 ching System 25 chirk Works 25 c State Trials 23 cy (Lady) Diary 23 chool of the Future 24 chool of the F | 7 10 10                                     |
| oc Coverley 20 common Place Books 27 common Place Books 27 cho Doctor ett. 23 ching System 25 chirk Works 25 c State Trials 23 cy (Lady) Diary 23 chool of the Future 24 chool of the F | 7 10 10                                     |
| oc Coverley 20 common Place Books 27 common Place Books 27 cho Doctor ett. 23 ching System 25 chirk Works 25 c State Trials 23 cy (Lady) Diary 23 chool of the Future 24 chool of the F | 7<br>10<br>14<br>16                         |
| oc Coverley 20 common Place Books 27 common Place Books 27 cho Doctor ett. 23 ching System 25 chirk Works 25 c State Trials 23 cy (Lady) Diary 23 chool of the Future 24 chool of the F | 7<br>10<br>14<br>16<br>19                   |
| oc Coverley 20 common Place Books 27 common Place Books 27 cho Doctor ett. 23 ching System 25 chirk Works 25 c State Trials 23 cy (Lady) Diary 23 chool of the Future 24 chool of the F | 7<br>10<br>14<br>16<br>19                   |
| oc Coverley 20 common Place Books 27 common Place Books 27 cho Doctor ett. 23 ching System 25 chirk Works 25 c State Trials 23 cy (Lady) Diary 23 chool of the Future 24 chool of the F | 7<br>10<br>10<br>14<br>16<br>19<br>31<br>32 |
| oc Coverley 20 common Place Books 27 common Place Books 27 cho Doctor ett. 23 ching System 25 chirk Works 25 c State Trials 23 cy (Lady) Diary 23 chool of the Future 24 chool of the F | 7<br>10<br>10<br>14<br>16<br>19<br>31<br>32 |
| ocoverley common-tlace Books Tho Doctor etc. Tho Doctor etc. Thing System Thing Sys | 7<br>10<br>14<br>16<br>19                   |

| Words and Works of  | Pages   |
|---|---|
| Novels and Works of   | M'Culloch's Dictionary of Commerce - 18   |
| Fiction.  | Landon - 29<br>On Taxation and Funding - 18   |
| Pagea   |   |
| ady Willoughby's Diary 32   | Marcet's Conversations on Polit. Economy 19   |
| Inedonald's Villa Varocchio 18  | Pastilev on l'auperism  |
| larrynt's Wasterman iteaciy 19  | Tooke's History of Prices 31  |
| ,, Privateer's-Mau 19   |   |
| , Settlers in Canada 19<br>Mission; or, Scenes in Africa - 19   |   |
| ir Hoger De Coverley 26   | Religious and Moral   |
| outhey's The Doctor etc 27  |   |
|   | Works, etc.   |
| One Vol. Encyclopædias  | Amy Herbert 25  |
|   | Mloomfeld's Greek Testament 6   |
| and Dictionaries.   | Aunotations on ditto 6 College and School ditto 6   |
| laine's, of Rural Sports 6  | Clissold on the Augentypes 8  |
| france's, of Science, Literature, and Art U   | Clissold on the Apocalypae 8 Conybears and Howson's St. Paul - 8  |
| Copland's, of Medicine 8  | Corner's Sunday Book 8  |
| wite a. Ol Architecture 11  | Cox's Protestantiam and Romanism - 8  |
| ohuston's Geographical Dictionary - 19  | Dale's Domestic Liturgy 9   |
| oudon's, of Trees and Shrabs - 17   | Earl's Daughter (The) 25  |
| ,, of Gardening 17  | Englishman's Hebrew Concordance - 19  |
| oudon's, of Trees and Shrabs - 17, of Gardening - 17, of Agriculture - 17, of Planta - 17, of Planta - 17, of Utrai Architecture - 17           | Greek Concordance - 19  |
| of Hural Architecture - 17  | Gertrude 26   |
| d'Culloch's Geographical Dictionary - 18  |   |
| Dictionary of Commerce - 18   | Horne's introduction to the Scriptures - 12   |
| durray's Kneyelopædia of Geography - 21   | Jameson's Sacred and Legendary Art - 13   |
| sharp's British Gazetteer 26  | l standard and lu   |
| Jre's Arts, Manufactures, and Mines - 31 Webstee's Domestle Economy 32  | 1. Legends of the Madouna - 14  |
| reserver a Domicacio Economy 32   | Jeremy Taylor's Works - 14 Laueton Parsonson - 25   |
|   | Laueton Parsonage 25<br>Letters to my Unknown Friends - 16  |
| Dootse and the Security   | on Happiness 16   |
| Poetry and the Drama.   | Maitland's Church in the Catacombs - 18   |
| Albitute days Amelal Ame  | Margaret Percival 26  |
| Alkin's (Dr.) British Poets 5   | Moore on the Power of the Soul 20   |
| Baillie's (Joanna) Poetical Works - 5<br>Dante, by Cayley 8   | on the Use of the Body 20   |
| Flowers and their Kindred Thoughts - 22   | Mosheim's Ecclesinatical History 21   |
| Fruits from the Garden and Field 22   | Neale's Closing Seens   |
| Goldsmith's Poems, illustrated 10   | Moshelm's Ecclesiastical History - 21 Neale's Closing Scene - 22 , Reating Places of the Just - 21 , Riches that bring no Sorrow - 21   |
| L. E. L.'s Poetlesi Works 14  | ,, Riches that bring no Sorrow - 21<br>Newman's (J. H.) Discourses 22   |
|   | : Newman's (J. H.) Discontaca = • 22  |
| Macaulay's Lays of Ancient Itome - 18 Mackay's Poetry of the English Lakes - 18 Montgomery's Poetlen Works - 20 Montgomery's Poetlen Works - 20 | Pasent's Works, by t'enree - 22<br>iteadings for Lent 14  |
| Montgomery's Poetles I Works - 20   | Hobinson's Lexicon of the Greek Testa-  |
| broote a trian prerogrea 21   |   |
| , Lalla Rookh 21  | ment 24 Schomberg's Theocratic Philosophy 25 Shepherd's Church of Home 25 Sluclair's Journey of Life 26 Sluclair's Journey of Life 26 Smith's (J.) St. Pr. d's Shipwreck 27 (S.) heet are a Moral Philosophy 27 |
| Poetical Works 20   | Shepherd's Church of Itomo 25   |
|   | Sinciair a Journey of Life 26   |
| 's Sentiments and Similes - 13  | Smith's (L.) St. Prid's Shipsead - 97   |
| Southey's Poetical Works 27   | (S.) Lect are an Moral Philosophy wil   |
| British Poets   |   |
| Swain's English Melodica - 28 Tasso, by Smith - 27 Thomson's Scasons, Illustrated - 30  | Stephen's (Sir J.) East win Ecclesiastical  |
| Tasso, by Smith - 27 Thomson's Seasons, Illustrated - 30  | Blography 28  |
| Watta's Lyrics of the Heart 32  | Tayler's (Nev. C. B.) Margaret - 30<br>Lady Mary - 50   |
| Watta's Lyrics of the Heart 32<br>Winged Thoughts 22  | Taylor's (J.) Thumb lible 30  |
|   | (lane) Loyola 30  |
|   | Wesley 30   |
| Political Economy and   | Tomline's introduction to the Bible - 31 Turner's Sacred History 31   |
| Statistics.   | Willoughby's (Lady) Diary 32  |
|   |   |
| Caird's English Agriculture 7 Fraccis's Bank of England 10  |   |
| 79  | Rural Sports:   |
| ., Stock Exchange 10  |   |
| Laing's Denmark and the Duchics 14  | Blaine's Dictionary of Sports 6   |
| Notes of a Travellar 14   | Bisine's Dictionary of Sports - 6 Cecil's Stud Farm 8 The Cricket Field 9   |
| Lindany's Navigation Laws - 16 M'Culloch's Geographical, Statistical, and Historical Distinguish  | The Cricket Field 9   |
| M'Culloch's Geographical, Statistical, and<br>Historical Dictionary 18  | Ephemera on Angung  |
| 18  | , K DOOK Of the Salmon  |

| 4 CLASSI  | FIED INDEX. |
|---|-------------|
| Innuion's Lady's Country Companion Procket and the Stud Practical Horsemanahlp Pulman's Fly-Flahing Ronald's Fly-Flaher Stable Talk and Table Talk The Stud, for Practical Micu Wheatley's Rod and Line  The Sciences in General and Mathematics.  Bourne's Catechism of the Steam Engine' Brand's Dictionary of Science, etc. DelaBscheon theGeology of Cornwall, etc , 's Geological Observer De la Rive's Klectrichy Herschel's Outlines of Astronomy Humbuldt's Aspects of Nature ("Compos Holland's Medical Physiology Lardner's Cobinet Cyclopedia "Great Exhibition Maccet's Courcesations Moseley's Practical Mechanics "Engineering and Architecture Owen's Comparative Anatomy Peachel's Physics Phillips's Paice Condonderry Nece & Klectro-Metallurgy Steam Engine (Ure), by the Artisah Cluh Steam Engine (Ure), by the Artisah Cluh |             |

## 11 d he Stud i anahip 'able Talk tical Purposes

ry Medicine.

s and Travels. stes and Tigris

through Siberia . acy adolph's Norway Thibet, and Chius pects of Nature da

f a Traveller

OP

AN ALPHABETICAL CATALOGUE

## NEW WORKS AND NEW EDITIONS

PUBLISHED BY

MESSRS. LONGMAN, BROWN, GREEN, AND LONGMANS.

## MISS ACTON, MODERN COOKERY-BOOK.

Modern Cookery in all its Branches, reduced to a System of Easy Practice. For the use of Private Families. In a Series of Practical Herelpts, all of which have been strictly tested, and are given with the most minute exactness. By Eliza Acton. New Edition; with Hirections for Carring, and other Additions. Foolsons Svo. with Plates and Woodcats, 7s. 6d. cloth.

ADDISON.—THE HISTORY OF THE KNIGHTS TEMPLARS, By C. G. Addison, of the Inner Temple, East., Barrister-at-Law. Third Edition, corrected and improved with Four Lithographic and Three Woodcut Hiustrations. Square crown 8rc. 10s. 6d, cloth.

AIKIN.—SELECT WORKS OF THE BRITISH POETS:
From Beo Jonson to Coleridge. With Biographical and Critical Prefaces by Dr. Alkin.
A New Edition with additional Selections, from more recent Poets, by Lucy Alkin. Medium
8vo. 18s., cloth.

THE ARTISAN CLUB. — A TREATISE ON THE STEAM-ENGINE, in its Application to Mines, Mills, Steam Navigation, and Railways. By the Artisan Club. Edited by John Bourne, C.E. New Edition. With 30 Steel Plates, and about 350 Wood Engravings. 4to. 27s. cloth.

BAILEY.—DISCOURSES ON VARIOUS SUBJECTS,
Read before Literary and Philosophical Institutions. By Samuel Bailey, Author of
"Essays on the Pursuit of Truth," etc. 8vo. 8s. 6d. cloth.

## BAILEY.—THE THEORY OF REASONING.

By Samuel Balley, Author of "Essays on the Pursuit of Truth," etc. Second Edition. 8vo. 7s. 6d. cluth.

JOANNA BAILLIE'S DRAMATIC AND POETICAL WORKS.

Now first collected t complete in One Volume; and comprising the Plays of the Passions, Miscellaneous Dramas, Metrical Legends, Fuglitive Pieces (including several now first published), and Ahalya Bace. Uniform with New Edition of Janes Montgomery's Poetical Works; with Portrait engraved in line by H. Robinson, and Vignette. Square crown 8vo. 21s. eloth; or 22s. handsomely bound in moroceo by Hayday.

BAINES.—THE LIFE OF EDWARD BAINES, late M.P., for the Borough of Leeds. By his Son, Edward Baines, Author of "The History of the Cotton Manufacture," With a Portrait, engraved in line by Greatbach. Svo. 98, cioth.

## BALFOUR.—SKETCHES OF ENGLISH LITERATURE.

from the Fourteenth to the Present Century. By Clara Lacas Balfour, Author of "Wamen of Scripture," "Moral Heroism," etc. Poolseap 8vo. 7s. eleth.

## BAYLDON'S ART OF VALUING RENTS AND TILLAGES,

and Tennit's Right of Entering and Quitting Farms, explained by averant Specimens of Valuations; with Remarks on the Cultivation pursued on Solls in different Situations, Adapted to the Use of Landlords, Land-Agents, Appraisers, Farmers, and Tenants. New Edition, corrected and revised by John Donaldson, 8vo. 10s. 6d. cioth.

## BLACK.—A PRACTICAL TREATISE ON BREWING,

Based on Chemical and Kronomical Principles; with Formula for Public Brewers, and Instructions for Private Families. By William Black, Practical Brewer. New Edition, with considerable Additions, Svo. 10s. 6d. cloth.

## BLAINE'S ENCYCLOPÆDIA OF RURAL SPORTS:

Or, a complete Account, Historical, Practical, and Descriptive, of Hunting, Shooting, Fishing, Racing, and other Field Sports and Athletic Anneaements of the present day. A New and thoroughly revised Edition (1862), corrected to the Present Time; with copious Additions and Improvements, and numerous additions illustrations. The Hunting, Racing, and all relative to Horses and Horsemanship, revised by Harry Hieoner; Shooting and Fishing by Epheners; and Coursing by Mr. A. Graham. With upwards of 600 Woodcuts. 8vo.30s. half-bounds.

### BLAIR'S CHRONOLOGICAL AND HISTORICAL TABLES.

From the Greation to the present Time: with Additions and Corrections from the most authentic Wilters; including the Computation of St. Paul, as connecting the Period from the Exode to the Temple Under the revision of Sir Henry Ellis, K. H., Principal Librarian the British Museum. New Edition, with Corrections. Imperial Svo. 31s. 66, half-bound

## BLOOMFIELD .- THE GREEK TESTAMENT:

With coplous English Notes, Critical, Philological, and Explanatory. Formed for the use of advanced Students of Divinity and Candidates for Holy Orders. By the Rev. S. T. Bloomsfeld, D.D. F.S.A. New Editions. 2 vols. 87.0. with a Map of Palestine, 40s. cloth.

THE RRY, DR. BLOOMFIFLD'S ADDITIONAL ANNOTATIONS ON THE NEW TESTAMENT's being a Supplement to his Kultion of the Greek Testament with English Notes, in 2 vols. 8vo. So arranged as to be divisible into Two Parts, each of which may be bound up with the Volume of the Greek Testament to which it refers. 8vo. 16s. cloth.

## BLOOMFIELD.—THE GREEK TESTAMENT FOR COLLEGES

AND SCHOOLS; with shorter English Notes, Critical, Philological, and Explanatory, By the Rev. S. T. Bloomfield, D.D. New Edition, enlarged, with a New Map and an Index. Foolscap 8vo. 10s. 6d. cloth.

## BOURNE.-A CATECHISM OF THE STEAM-ENGINE,

Illustrative of the Scientific Principlea upon which its Operation depends, and the Practical Details of its Structure, in its Applications to Mines, Mills, Steam Navigation, and Railways; with various Suggestions of Improvement. By John Bourne, C.E. Editor of "The Arlivays Club's Tearlise on the Steam-Engine." Third Edition, revised and corrected. Foolscap

## BRANDE.-A DICTIONARY OF SCIENCE, LITERATURE,

AND ART: Comprising the History, Description, and Scientific Principles of every and Setuntian Principles of every Brauch of Human Knowledge; with the Derivation and Definition of all the Terms in general use. Kdited by W.T. Brande, F.R.S.L. and E.; assisted by Dr. J. Cawin. A new and thoroughly revised Edition, corrected to the Present Time. 8ro. with Woodcuts. [In April.]

: 3

S, Author of "The History ne by Greatbach. 8vo. 9s.

TERATURE, online, Author of " Women

AND TILLAGES,

ed by several Specimens of coils in different Situations, farmers, and Tenants. New d. cioth.

BREWING,

the for Public Brewers, and the Brewer. New Edition,

SPORTS:

Of Uniting, Shooting, Fishing, the present day. A New and Time: with conjour Additions The Hunting, Racing, and silver; Shooting and Fishing by dis of 600 Woodcuts. Svo. 60s.

RICAL TABLES,

prections from the most authen-onecting the Period from the 18, K.H., Principal Librarian of uperial 8vo. 31s. 6d, half-bound

ENT:

aplanatory. Formed for the use y Orders. By the Rev. S. T. Map of Paleatine, 40s. cloth.

TIONS ON THE NEW TES-treatament with English Notes, tre, each of which may be bound rs. 8vo. 15s. cloth.

ENT FOR COLLEGES, Philological, and Explanatory, rged, with a New Map and an

EAM-ENGINE, ation depends, and the Practical Steam Navigation, and Railways: e, C. E. Editor of "The Arthan revised and corrected. Foolscap

NCE, LITERATURE, d Scientific Principles of every d Definition of all the Terms in assisted by Dr. J. Cauvin. A new int Time. Svo. with Woodcuts. [In April.

BULL.—HINTS TO MOTHERS.

For the Management of their Health during the Period of Pregnancy and in the Lying-in Room; with an Kaposare of Popular Errors in connexion with those subjects, etc.; and Hints upon Nursing. By Thomas Boll, M.D. New Edition, carefully revised and enlarged. Foolscap bro. 5x. ciuth.

JLL.—THE MATERNAL MANAGEMENT OF CHILDREN.
In HEALTH and DISEASE. By Thomas Bull, M.D. late Physician Accoucheur to the
Musbury Midwifery Institution. New Edition, revised and enlarged. Fcap. 870. 54. cloth.

BUNSEN.—HIPPOLYTUS AND HIS AGE;
Or. Doctrine and Practice of the Church of Bone under Commodus and Alexander Severus. With an Appendix, containing J. Bernavil Bonnensie Epistols Critica ad Bussenium. Buc.c. J. Bansen, D.C., L. Svols. post 870.

BUNSEN.—EGYPT'S PLACE IN UNIVERSAL HISTORY.
An illutorical investigation, in Five Books. By C. C. J. Bunsen, D. Ph. and D. C. L. Translated from the German, by C. H. Cottrell, Eug. M. A. Vol. I. containing the First Book, or Sources and Primers Facts of Repythan Illustory with an Expetial Grammar and Dictionary, and a complete List of Hieroglybiteal Signs; an Appendix of Authorities, embracing the complete Text of Manetho and Kratoshienes, Egyptiacs firm Pliny, Strabo, etc., and Pintes representing the Egyptian Divinities. With many Hillustrations, Sec. 28s. cloth.

BISHOP BUTLER'S SKETCH OF MODERN AND ANCIENT GEOGRAPHY, for the use of Schools. An entirely new Edition, carefully revised throughout, with such Alterations introduced as continually progressive Discoveries and the latest information have rendered necessary. Edited by the Author's Son, the Rev. T. Butler, Rector of Langar. 8vo. 9s. cioth.

BISHOP BUTLER'S GENERAL ATLAS OF MODERN AND ANCIENT GEOGRAPHY. Comprising Fifty-one full-coloured Mapa; with complete Indexes. New Edition, incurry all re-engraved, enlarged, and greatly improved; with Corrections from the most authentic Sources in both the Ancient and Modern Mass, many of which are entirely new. Edited by the Author's Sou, the Rev. T. Butler. Royal 4to, 24s. half-bound.

Separately The Modern Atlas, 28 full-coloured Maps. Royal 8vo. 12s. half-bound, The Aucient Atlas, 23 full-coloured Maps. Royal 8vo. 12s. half-bound.

THE CABINET LAWYER,

A Popular Digest of the Laws of England, Civil and Criminal; with a Dictionary of Law Terms, Maximas, Statutes, and Judicial Antiquities; Correct Tables of Assessed Taxes, Stamp Duties, Excise Licences, and Post-Horse Duties; Post-Office Regulations, and Prison Discipline. Fifteenth Edition, with Supplements; enlarged, and corrected throughout: With the Statutes of the Inst Session and Legal Decisions to Michaelmas Term, 14 and 15 Victoria, Fcap. 8vo. 10z. 0d. cioth.

CAIRD .- ENGLISH AGRICULTURE IN 1850 AND 1851:

Ita Condition and Prospects. With Descriptions in detail of the best modes of Husbandry practised in nearly every County in England. By James Caird, of Buldon, Agricultural Commissioner of The Times; Author of "High Farming under Liberal Covenants." Sec.

CARPENTER.—VARIETIES OF MANKIND:

ALLE LAY I.P.IL.—YAILLELIES OF BLANNIND:

Or, an Account of the Distinctive Characters of the principal Ruces of Men. By W. B. Carpenter, M.D., F.R.S., F.G.S., Kraniner in Physiology in the University of London. With numerous Engravings on Wood. Being Dr. Carpenter's Article on the Varieties of Mankind, reprinted, with Alterations and Additions, from "Todd's Cyclopedia of Anatomy and Physiology." Post 8vo.

CATLOW.—POPULAR CONCHOLOGY;

Or, the Shell Cabinet arranged: heling an introduction to the modern System of Conchology; with a sketch of the Natural History of the Animala, an Account of the Formation of the Shells, and a complete Descriptive List of the Families and Genera. By Agnes Catiow. With 312 Woodcuts. Foolacap Svo. 10s. 6d. cloth.

- CAYLEY.—DANTE'S DIVINE COMEDY.—THE VISION OF HELL. Translated in the Original Ternery Rhyme. By C. B. Cayley, B.A. Foolscap 8vo. 6s. cloth
- CECIL. THE STUD FARM; OR, HINTS ON BREEDING HORSES FOR THE TURF, THE CHASE, AND THE ROAD. Addressed to Breeders of Bace Horses and Hunters, Lauded Proprietors, and especially to Tenant Farmers. By Cecil. With Frontispiece; uniform with Harry Hieover's Practical Horsemanship. Feap. 8vo. 5s. half-bound.
- CHESNEY.—THE EXPEDITION FOR THE SURVEY OF TIPE IVERS EUPHRATES AND TIGRIS, carried on by order of the British Government, in the Years 1835, 1836, and 1837. By Lieut. Col. Cheaney, R.A. F R.S., Commander of the Expedition. Vols. I. and if. in royal 8vo., with a coloured Index Map, and numerous Plates and Woodcuts, 63s. cloth.

Also, an Atlas of Thirteen Charts of the Expedition, price 11.11s. 6d. in case.

- \*, \* The entire work will consist of Four Volumes, royal 8no. embellished with Ninety-senen Plates, besides numerous Woodcut Illustrations, from Drawings chiefy made by Officers employed in the Survey.
- CLISSOLD.—THE SPIRITUAL EXPOSITION OF THE APO-CALYPEE, as derived from the Writings of the Hon. Emanuel Swedenborg; illustrated and confirmed by Ancient and Modern Authorities. By the Rev. Augustus Clissold, M.A., formerly of Exeter College, Oxford. 4 vols. Two Guiness, cloth.
- CONVERSATIONS ON BOTANY.

New Edition, improved. Fooiscap Svo. with 22 Plates, 7s. 6d. cloth; with coloured Plates, 12s.

- CONYBEARE AND HOWSON.—THE LIFE AND EPISTLES OF ST. PAUL; Comprising a complete Biography of the Apostle, and a Paraphrastic Translation of his Epistics inserted in Chronological order. Edited by the Rev. W. J. Composer, M.A. late Principal of Trinity College, Cambridge; and the Rev. J. S. Howson, M.A. late Principal of the Collegiate Institution, Liverpool. With Engravings on Steel and Wood of the Principal Places visited by the Apostle, from Original Drawings made on the spot by W. H. Bartlett; and numerous Maps, Charts, Woodcuts of Colns, etc. The First Volume: with Eighteen Steel Plates, Nine Maps and Plans, and numerous Woodcuts. 4to. 28s. cioth.
- . To form Two Volumes, in course of publication in about Twenty Parts, price 2s. each; of which Seventeen are now ready.
- COPLAND.—A DICTIONARY OF PRACTICAL MEDICINE.
  Comprising General Pathology, the Nature and Treatment of Diseases, Morbid Structures, and the Disorders expecially incidental to Climates, to Sex, and to the different Epochs of Life, with numerous approved Formulæ of the Medicines recommended. By James Copland, M.D., etc. etc. Volts. 1, and II; Swo. 31. clotth; and Parts X. to XV. 4x. 66. each.
- CORNER.—THE CHILDREN'S OWN SUNDAY-BOOK,

  By Misa Julia Corner, Author of "Questions on the History of Europe," etc., With Two
  Illustrations engraved on Steel. Square feap. Svo. or. cloth.
- COX.—PROTESTANTISM AND ROMANISM CONTRASTED BY THE ACKNOWLEDGED AND AUTHENTIC TEACHING OF EACH RELIGION. Edited by the Rev. John Edmund Cox, M.A., F.S.A., of All Souls' College, Oxford; Vicar of St. Helen's, Bishopsgate, London. 2 vols. 8vo. 28r. cloth.
- CRESY.—AN ENCYCLOPÆDIA OF CIVIL ENGINEERING, HISTORICAL, THEORETICAL, and PRACTICAL. By Edward Cresy, F.S.A. C.E. In One very large Volume, Illustrated by upwards of Three Thousand Engravings on Wood, explanatory of the Principles, Machinery, and Constructions which come under the Direction of the Civil Engineer. Svo. 31. 13s. 6d. cioth.

THE VISION OF yley, B.A. Foolscap 8vo.

ON BREEDING

ON BREEDING

ON BREEDING

ON Breeders

ON Br

HE SURVEY OF r of the British Government, FR.S., Commander of the Map, and numerous Pistes

11.11s. 6d. in case.

bellished with Ninety-seven a chiefly made by Officera

N OF THE APOnel Swedenborg; illustrated v. Augustus Clissoid, M.A., h.

th; with coloured Plates, 12s.

E AND EPISTLES AND EFIGILES
Apostic, and a Paraphrastic.
Edited by the Rev.W.J.
Ami the Rev.J. S. Howson,
With Engravings on Steel
Original Drawings made on
odecuts of Colns, etc. The
ns, and numerous Woodcuts.

wenty Parts, price 2s. each;

CAL MEDICINE.

Disenses, Morbid Structures, and to the different Epochs of mended. By James Copland, to XV, 4s. 6d. each.

DAY-BOOK.
of Europe," etc. With Two

SM CONTRASTED ING OF EACH RELIGION.

L ENGINEERING, Edward Cresy, F.S.A. C.E. ousand Engravings on Wood, ich come under the Direction THE CRICKET-FIELD;

Or, the Science and History of the Game. Illustrated with Diagrams, and enlivened with Anecdotes. By the Author of "Principles of Scientific Batting," etc. With Two Engravings on Steel; uniform with Harry Histore's Husting Field. Feep, 80. 5c. hall-bounds.

DALE.—THE DOMESTIC LITURGY AND FAMILY CHAP-LAIN: in Two Parts: the First Part being Church Services adapted for Domestic Use, with Payers for every Day of the Week, selected exclusively from the Book of Common Prayer. Part II. comprising an appropriate Sermon for every Sounday in the Year. By the Rev. Thomas Dale, M.A., Canoni-festilentlary of St. Paul's Cathedral. 2d Edition. Post 4to, 21z. cloth; or, hound by Hayday, 31z. 6d. call fettered; 50s. moroeco.

Separately THE FAMILY CHAPLAIN, price 12s. cloth.

DAVIS .- CHINA DURING THE WAR AND SINCE THE PEACE. By Sir J. F. Davis, Bart., late Her Majeaty's Plenipotentiary in China; Governor and Commander-in-Chief of the Colony of Hong-Kong. 2 vols. post Svo. with Maps and Wood Engravings. Wood Engravings.

DELABECHE.—THE GEOLOGICAL OBSERVER. By Sie Henry T. Delaheche, F.R S. Director-General of the Geological Survey of the United Kingdom, In Ouc large Volume, with many Wood Engravings. 8vo. 18s. cloth.

DELABECHE.—REPORT ON THE GEOLOGY OF CORN-WALL, DEVON AND WEST SOMERSET. By Sir Henry T. De in Beche. F.R.S. etr., Director-General of the Geological Survey of the United Kingdom. Published by Order of the Lorda Commissioners of H. M. Treasury. Svo. with Maps, Woodcuts, and 12 large Plates, 14s. cloth.

DE LA RIVE'S WORK ON ELECTRICITY.—A TREATISE ON ELECTRICITY, ITS THEORY AND PRACTICAL APPLICATION. By A. De in Rive, of the Academy of Geneva. Illustrated with numerous Wood Engrayings. 2 vols. 8vo. [In the press.]

DENNISTOUN .- MEMOIRS OF THE DUKES OF URBINO;

Illustrating the Arms, Arts, and Literature of Italy, from MCCCCXL to MICXXX. By James Dennistoon, of Dennistoon. With numerous Protraits, Plates, Fac-similes, and Engrarings on Wood. 3 vols. square crown 8vo. 2. 8c. cloth.

DISCIPLINE.

By the Author of "Letters to my Unknown Friends," "Twelve Years Ago," "Some Passages from Modern History," and "Letters on Happiness." Second Edition, enlarged. 18mo. 2s. 6s. cloth.

EASTLAKE. — MATERIALS FOR A HISTORY OF OIL PAINTING. By Charles Lock Eastlake, Esq. P.R.A. F.R.S. F.S.A. Secretary to the Royal Commission for Promoting the Flue Arts in connexion with the rebuilding of the Houses of Parliament, etc. 8vo. 16. cloth.

. Fol. II. On the Italian Practice of Oil Painting, is preparing for publication.

THE ENGLISHMAN'S GREEK CONCORDANCE OF THE NEW TESTAMENT; being an attempt at a Verbal Connexion between the Greek and the English Texts; including a Concordance to the Proper Names, with indexes, Greek-English and English-Greek. Second Edition, carefully revised; with a new Index, Greek and English. Royal 8vo. 42s.

THE ENGLISHMAN'S HEBREW AND CHALDEE CON-CORDANCE OF THE OLD TESTAMENT; being an attempt at a Verbal Connexion between the Original and the English Translations; with Indexes, a List of the Proper Names and their Gentreuces, etc. etc. 2001a. royal 800. 31.13s. 6d. coloth; large paper, 41.11s.

## EPHEMERA.—THE BOOK OF THE SALMON.

THE MERICA.—THE BOOK OF THE SALMON.

In Two Parta. Part I. The Theory, Principles, and Practice of Fly-Flahing for Salmon; with Lists of good Salmon Files for every good River in the Empire.—Part II. the Natural History of the Salmon, all its known Habits described, and the heat way of artificially Breeding it explained. Unefully illustrated with numerous coloured engravings of Salmon Files and Salmon Fry. By Ephemera, Author of "A Hand-Book of Angling;" assisted by Andrew Young, of Inversible, Manager of the Duke of Sutherland'a Salmon Fisheries. Foolscap Svo. with coloured Plates, Hz. cloth.

## EPHEMERA.—A HAND-BOOK OF ANGLING:

Teaching Fly Fishing, Trolling, Bottom Flahing, and Salmon Flahing. With the Natural History of River Flah, and the best Modea of Catching them. By Ephemera. New Edition, enlarged and improved. Foolscap 8vo. with Wood Engravings, 9s. cloth.

## ERMAN.—TRAVELS IN SIBERIA:

Including Excursions Northwards, down the Obl, to the Polar Circle, and Southwards, to the Chinese Fontier. By Adolph Erman. Translated by W. D. Cooley, Eq. author of "The History of Maritime and Inland Discovery." 2 vols. You, with Map, 31s. 6d. cluth.

## FORBES.—DAHOMEY AND THE DAHOMANS:

Being the Journals of Two Missions to the King of Dahomey, and Residence at his Capital in the Years 1849 and 1850. By Frederick E. Forbea, Commander, R.N., F.R. 185; Author of "Five Years in China," and "Six Months in the African Blockade," With 10 Plates printed in colours, and Wood Engravings. 2 vols. post 8vo. 21s. cloth.

## FORESTER AND BIDDULPH.—NORWAY IN 1848 & 1849:

Containing Rambics among the Fields and Fjords of the Cental and Western Districts; and including Remarks on its Political, Military, Ecclesiastical, and Social Organisation, By Thomas Forester, Esq. With Kartsets from the Journals of Licutenaut M.S. Bildulin, Royal Artillery. With a coloured Map, Wood Engravings, and 10 coloured Plates from Drawings made on the Spot. 870.18x. cloth.

## FOSS.—THE JUDGES OF ENGLAND:

With Sketches of their Lives, and Miscellaneous Notices connected with the Courts at Westminster from the time of the Conquest. By Edward Foss, F.S.A., of the Inner Temple. Vols. I. II. III. and IV. 870. 56s. cloth

## FRANCIS.—THE HISTORY OF THE BANK OF ENGLAND; Its Times and Traditions. By John Francis. Third Edition. 2 vols. 8vo., 21s. cioth.

- FRANCIS.-A HISTORY OF THE ENGLISH RAILWAY; Its Social Relations and Revelations. By John Francis. 2 vols. 8vo. 24s. cloth.
- FRANCIS. CHRONICLES AND CHARACTERS OF THE STOCK EXCHANGE By John Francis. Second Edition. 8vo. 12s. cloth.

## THE POETICAL WORKS OF OLIVER GOLDSMITH.

Illustrated by Wood Engravings, from Designs by Members of the Etching Club. Edited by Bolton Corney, Kaq. Uniform with Thomson's Sections illustrated by the Etching Club, Square crown 800, 21s. cloth; or 30s. bound in morocco, by Hayday.

GOSSE.—A NATURALIST'S SOJOURN IN JAMAICA.

By P. H. Gosse, Esq. Author of "The Birds of Jamaica," "Popular British Orolthology,"
etc. With coloured Plates. Post 8vo. 14s. cloth.

GRAHAM.—ENGLISH; OR, THE ART OF COMPOSITION.

Explained in a Series of Instructions and Examples. By G. F. Graham. New Edition, revised and improved. Foolscap 8vo. 6s. cloth.

N. N. Fly-Fishing for Salmen; free.—Part II. the Natural the heat way of artificially ired engravings of Salmon of Angling; assisted by cland'a Salmon Fisherics.

G: ishing. With the Natural m. By Ephemera. New ravings, 9s. cloth.

r Circle, and Southwards,
D. Cooley, Esq. suther of
with Map, 31s. 6d. cioth.

ANS: and Residence at his Capital der, R.N., F.R.D.S; Author Blockade." With 10 Plates cioth.

IN 1848 & 1849: htral and Western Districts; ical, and Social Organisation. of Lieutenaut M. S. Biddulph, and 10 coloured Plates from

ected with the Courts at West-

NK OF ENGLAND; 2 vols. 8vo. 21s. cioth.

GLISH RAILWAY; pla. Svo. 24s. cloth.

ACTERS OF THE 8vo. 12s. cloth.

OLDSMITH. of the Etching Club. Edited Instraced by the Etching Club.

N JAMAICA. Popular British Ornithology,"

F COMPOSITION. F. Graham. New Edition, reGURNEY .- HISTORICAL SKETCHES;

liustrating some Memorable Eventa and Epochs, from A.D. 1400 to A.D. 1546. By the Rev. John Hampden Gurney, M.A., Rector of St. Mary's, Mary-le-bone. Fenn. 8vo. 7s. 6s. cioth.

GWILT.—AN ENCYCLOPÆDIA OF ARCHITECTURE:

Historical, Theoretical, and Practical. By Joseph Gwilt. Historical with more than One Thousand Engravings on Wood, from Designs by J. S. Gwilt. Second Edition, with Supplemental View of the Symmetry and Stability of Gothic Architecture: Comprising upwards of Eighty additional Woodcuts. Svo. 52., 66. cloth.

SUPPLEMENT. Comprising a View of the Symmetry and Stability of Gothic Architecture;
Addenda to the Glossary; and an Index to the entire Work. With upwards of Eighty
Woodcuts. 870.6s.cloth.

HALL'S (SIDNEY) GENERAL LARGE LIBRARY ATLAS OF FIFTY-THEE MAPS (size 20 in, by 75 in.), with the Divisions and Boundaries carefully coloured; and an Alphabetical index of all the Namea contained in the Naps, with their Latitude and Longitude. An entirely New Edition, corrected throughout from the hest and most recent Authorities; with all the Railways indid down, and many of the Maps redraws and re-engraved. Colombier 4to. 51.5s. half-bound in russis.

HARRISON.—ON THE RISE, PROGRESS, AND PRESENT STRUCTURE OF THE ENGLISH LANGUAGE. By the Rev. M. Harrison, M.A., late Fellow of Queen's College, Oxford. Post Svo. 85. 6d. cloth.

HARRY HIEOVER.—THE HUNTING-FIELD.

By Harry Hienver, Author of "Stable Talk and Table Talk; or, Spectacles for Young Sportamen." With Two Plates, one representing "The Right Sort;" the other, "The Wrong Sort." Feap, 800. 55. half-bound.

HARRY HIEOVER.—PRACTICAL HORSEMANSHIP.

By Harry Hienver, Author of "Stable Talk and Table Talk; or, Spectacles for Young Sportsmen." With 2 Plates, one representing "Going like Workmen;" the other, "Going like Mufs." Foolsees Bov. 5s. half-bound.

HARRY HIEOVER.—THE STUD, FOR PRACTICAL PURPOSES AND PRACTICAL, MEN: heing a Guide to the Choice of a Horse for use more than for show. By Harry Hieover, Author of "Stable Talk and Table Talk." With 2 Plates, one representing "A pretty good sort for most purposes;" the other, "Rayther's had sort for any purpose." Foolscap Svo. 5s. half-bound.

HARRY HIEOVER.—THE POCKET AND THE STUD;
Or, Practical Hints on the Management of the Stable. By Harry Hieover, Anthor of "Stable Talk and Table Talk; or, Spectacles for Young Sportsmen." With a Portrait of the Author on his favourite Horse "Harlequin." 2d Edition, Foolscap Sec. 5s. hall-bound.

HARRY HIEOVER.—STABLE TALK AND TABLE TALK;
Or, SPECTACLES for YOUNG SPORTSMEN. By Harry Hieover. New Edition. 2 vols.
Sto. with Portrait, 24s. cioth.

HAWKER.—INSTRUCTIONS TO YOUNG SPORTSMEN
In all that relates to Gans and Shooting. By Lieut. Cal. P. Hawker. 9th edition, corrected, enlarged, and improved with Eighty-five Plates and Woodenta, by Adlard and Branston, from Drawings by C. Varley, Dickes, etc. Svo. 21s. cloth.

HAYDN'S BOOK OF DIGNITIES:

A I DN 5 DOUR OF DIGNALIES:
Containing Rulis of the Official Personages of the British Empire, Civil, Ecclesiastleal, Judicial, Military, Naval, and Municipal, from the Earliest Periods to the Present Times compiled chiefly from the Records of the Public Offices. Together with the Sovereigns of Europe, from the Foundation of their respective States; the Peerage of England and of Great Britain; and numerous other Lists. Being a New Kditton, improved and continued, of BEATSON'S POLITICAL INDEX. By Joseph Haydu, Compiler of "The Dictionary of Dates," and other Works. 8vo. 25s. half-bound.

- SIR JOHN HERSCHEL.—OUTLINES OF ASTRONOMY.

  By Sir John F. W. Herschel, Bart.etc. New Edition; with Plates and Engravings on Wood.

  8vo. 18v. cluth.
- HINTS ON ETIQUETTE AND THE USAGES OF SOCIETY:
  With a Giance at Bad Habits. By Αγωγός. "Manners make the Man." NewEdition,
  revised (with Additions) by a Lady of Rank. Foolscap 8vo.2s.6d.cloth.
- HOLLAND,—MEMOIRS OF THE WHIG PARTY DURING MY TIME. By Henry Richard Lord Holland. Edited by his Sou, Henry Edward Lord Holland. Vol. I. post Sov. 94.66. cloth.
- LORD HOLLAND'S FOREIGN REMINISCENCES.—FOREIGN REMINISCENCES. By Henry Richard Lord Holland. Comprising Aneedotes, and an Account of such Persons and Political Intrigues in Foreign Countries as have failen within his Lordship's Observation. Kelted by his Son, Henry Edward Lord Holland. With Fac-aimlie. Second Keltion. Post 8vo, 10s. 6d.
- HOLLAND.—CHAPTERS ON MENTAL PHYSIOLOGY.

  By Henry Holland, M.D., F.R.S., etc., Fellow of the Royal College of Physicians; Physician Extraordinary to the Queen; and Physician in Ordinary to His Royal Highuess Prince
- HOOK (DR. W. F.)—THE LAST DAYS OF OUR LORD'S MINISTRY; A Course of Lectures on the principal Events of Passion Week. By Walter Farquilar Hook, D.D., Viter of Leeds, Prehendary of Lincoln, and Chapialu in Ordinary to the Queen. New Edition. Foolscap by c. 6s. eloth.
- HOOKER.—KEW GARDENS:

  Or a Papular Guide to the Royal Botsnic Gardens of Kew. By Sir William Jackson Haoker, K.H. D.C.L. F.R.A. & L.S. etc. etc. Director. New Edition; with numerous Wood-Engravings. 16mo, price 6d. acwed.
- HOOKER AND ARNOTT...-THE BRITISH FLORA;
  Comprising the Phenogamous or Flowering Plants, and the Ferns. The Sixth Edition with Additions and Corrections, and numerous Figures, illustrative of the Umbelliferous Plants, the Composite Plants, the Grasses, and the Ferns. By Sir W. J. Hooker, F.R.A. and L.S. etc., and G. A. Walker Arnott, LLD, F.L.S. and R.S. Ed., Regins Professor of Botany in the University of Glasgow. 12mo, with 12 Plates, 14s. cloth; or with the Pistes coloured, price 21s.
- HORNE (THE REV. T. H.)—AN INTRODUCTION TO THE CRITICAL STUDY AND KNOWLEGGE OF THE HOLY SCRIPTURES. By the Rev. Thomas Hartwell Horne, B.D. of St. John's College, Cambridge. New Edition, revised and corrected; with Maps and Fac-similes. 5 vols. 8vo. 3t. 3t. cloth; or 5t. bound in calf.
- HORNE (THE REV. T. H.)—A COMPENDIOUS INTRODUC-TION TO THE STUDY OF THE BIBLE. By the Rev. Thomas Hartwell Horne, B D. of St. John's College, Cambridge. Being an Analysia of his "Introduction to the Critical Study and Knowledge of the Holy Scriptures." New Edition. 12mo, with Maps and Engravings, 9s. boards.
- HOWITT.—THE CHILDREN'S YEAR.

  By Mary Howitt. With Four Illustrations, engraved by John Absolon, from Original Designaby Anna Mary Howitt. Square 16mo.5s. cioth.
- HOWITT.—THE BOY'S COUNTRY BOOK;

  Being the real Life of a Country Boy, written by Himself: Exhibiting all the Amusements, Pleasures, and Poranits of Children in the Country. Edited by William Howitt, author of "The Rural Life of England," etc. New Edition. Feap. Sto. with 40 Woodcuts, 6s. civili.

TRONOMY. and Engravings on Wood.

S OF SOCIETY:

the Man." New Edition, . cloth.

RTY DURING MY enry Edward Lord Holland.

NCES.—FOREIGN prising Anecdotes, and an Countries as have failen ary Edward Lord Holland.

YSIOLOGY. oliege of Physicians; Physi-His Royal Highness Prince

OF OUR LORD'S f Passion Week. By Walter and Chaplain in Ordinary to

Sir William Jackson Hooker, tion; with numerous Wood

FLORA;

he Ferna. The Sixth Ediffen atrative of the Umbelliferous By Sir W. J. Hooker, F.R.A. R.S. Ed.; Regina Professor, 14s. cioth; or with the Plates

JUCTION TO THE LY SCRIPTURES. By the bridge. New Edition, revised s. cloth ; or 5f. bound in calf.

DIOUS INTRODUComan Hartwell Horne, B D. of roduction to the Critical Study no, with Maps and Engravings,

ohn Absolon, from Original

whibiting all the Amosements.
I by William Howitt, author of b. with 40 Woodcuts, 6s. cioth.

HOWITT.—VISITS TO REMARKABLE PLACES;
Old Halls, Battle-Fields, and Secues illustrative of Striking Passages in English History and
Poetry. By William Howitt. New Edition; with 40 Woodcuts. Medium 8vo. 21s. cloth.

SECOND SERIES, chiefly in the Counties of DURHAM and NORTHUMBERLAND, with a Stroil along the BORDER. With opwards of 40 highly-fulshed Woodcuts, from Drawings made on the spot. Medium 80c, 21s. cloth.

HOWITT .- THE RURAL LIFE OF ENGLAND.

By William Howitt. New Edition, corrected and revised. With Engravings on Wood by Bewick and Williams; uniform with Visits to Remarkable Places. Medium 8vo.21s.cioth.

HUDSON.—THE EXECUTOR'S GUIDE.

By J. C. Hudson, Esq., late of the Legacy Duty Office, London 1 author of '\* Piniu Directions for Making Wills," and "The Parcut's Hand-Book," New Edition. Foolagap 8vo. 5s. cloth.

HUDSON.—PLAIN DIRECTIONS FOR MAKING WILLS

in conformity with the Law, and particularly with reference to the Act 7 Wm. IV. and I Viet. c. 28. To which is added, a clear Exposition of the Law relating to the Distribution of Personal Estate in the case of Intestacy; with two Forms of Wills, and much useful information, etc. By J. C. Hudson, Esq. New Edition, corrected. Fcap. 8vo. 2r. 6d. cloth.

. The above Two Works may be had in One Volume, price 7s. cloth.

HUMBOLDT.—ASPECTS OF NATURE,
In Different Lands and Different Climates, with Scientific Elucidations. By Alexander Von Humboldt. Translated, with the Author's sanction and co-operation, and at his express desire, by Mrs. Sabine. 16mo. 6s. cloth) or in 2 vols. 3s. 6d. each cloth; 2s. 6d. each

BARON HUMBOLDT'S COSMOS;
Or, a Sketch of a Physical Description of the Universe. Translated, with the Author's annetton and co-operation, under the superintendence of Lieutenaut-Colonel Edward Sabine, F.R.S. For, Sec. R.S. New Edition. Vols. 1, and 11, 16mo. 3s. 6d. each civit 2s. 6d. each as wed or in post Sro. price 12s. each. Vol. 11i. Fart 1, post Svo. 6e, cloth: or in 16mo. 2s. 6d. sewed; 3s. 6d. cloth. Part 11. Svo. post 7s. cloth; and in 16mo. 3s. sewed, or

SENTIMENTS AND SIMILES OF SHAKSPEARE.

ATTIMENTS AND SIMILES OF SHARSTEARS.

A Classified Selection of Similes, Definitions, Descriptions, and other remarkable Passages in Shakspeare's Plays and Poems. With an eiaborately illuminated Border in the characteristic Style of the Elizabethan Period, and other Embellishments; bound in very massive carved and pierced covers, containing in deep relief a medallion Head and Cypner. The liluminations and Ornaments designed and executed by Henry Noel Humphreys. Square post 8vo, price One Guines.

MRS. JAMESON'S LEGENDS OF THE MONASTIC ORDERS

ASSECTION S LEGENDS OF THE MONASTIC ORDERS As represented in the Fine Arts. Containing St. Benedict and the carly Benedictines in Ragiand and in Germany; the Reformed Benedictines; early Royal Saints connected with the Benedictine Order; the Augustines; Orders derived from the Augustines Rule; the Mendicant Orders; the Jesus, and the Order of the Visitation of St. Mary. Forming the Second Series of Sacred and Legendary Art. With Eleven Etchings by the Author, and St Woodcuts. Square crown 80.28s. cioth.

MRS. JAMESON'S SACRED AND LEGENDARY ART;

Or, Legends of the Saints and Martyrs. First Series. Containing, Legends of the Angels and Archangels; the Evangelists and Apostics; the Greek and Latin Fathers; the Magdalene; the Patron Saints; the Virgin Patronesses; the Martyrs; the Bishops; the Hermita; and the Warrior-Saints of Christendom. Second Edition, printed in One Volume for the convenience of Students and Travelliers; with numerous Woodcuts, and Sixteen Etchings by the Author. Square crown 870, 28s. cloth.

## MRS. JAMESON'S LEGENDS OF THE MADONNA,

RS. JAMESUN'S LEUFENDS UP ARE MEMORIANG. As represented in the Fine Arts. Forming the Third and concluding Series of Sacred and Legendary Art. By Mrs. Jamuson, Author of "Characteristics at Women," etc. With Etchings by the Author, and Engravings on Wood. Square crown Syn. [In the press.

JEFFREY (LORD).—CONTRIBUTIONS TO THE EDINBURGH REVIEW. By Francis Jeffrey, late One of the Judges In the Court of Session in Scotland. Second Edition, 3 vols, 8vo. 42s. cloth.

## BISHOP JEREMY TAYLOR'S ENTIRE WORKS:

With the Life by Bishop Heber. Revised and corrected by the Rev. Charles Page Eden, Fellow of Oriel College, Oxford. In Ten Volumen. Vols. II. to IX. Sro. price Half-adunce acok.

\*, The First l'alume (but the last in order of publication), will contain Bishap lleber's Life of Jeremy Toylor, extended by the Editor. [Vol. X. is in the press.

## READINGS FOR EVERY DAY IN LENT.

Compiled from the Writings of Bishop Jeremy Taylor. By the Author of "Amy Herbert," "The Child's First History of Rome," etc. Feng. 8vo. 5s. cloth.

## JOHNSTON.—A NEW DICTIONARY OF GEOGRAPHY.

Descriptive, Physical, Statistical, and Historical; Forming a camplete General Gazetteer of the World. By Alexander Kelth Johnston, F.R.S.K. F.R.G.S. F.G.S.; Geographer at Edinburgh in Ordinary to Her Majestry; Aution of "The Physical Athas of Natural Phenomena." In One Volume of 1,440 pages, comprising nearly Hity Thousand Names of Places. No. 30s. cloth.; or strongly half-bound in russla, with facilite back, price 417.

## KEMBLE.—THE SAXONS IN ENGLAND:

A History of the English Commonwealth till the period of the Norman Couquest. By John Mitchell Kemble, M.A., F.C.P.S., etc. 2 vols. 8vo. 28s. cloth.

## KIRBY AND SPENCE.—AN INTRODUCTION TO ENTOMOLOGY; or, Elements of the Natural History of Insecta: comprising an account of noxions and useful Insecta, of their Metamorphoaca, Food, Stratagema, Habitations, Societics, Motions, Noisea, Hybernation, Institute, set. By W. Kirby, M.A. F.R.S. & L.S. Rector of Barham; and W. Spence, Esq., F.R.S. & L.S. New Edition, enlarged. 2 vols. Seo. 31s. 6d. cloth. 8vo. 31. 6d. cloth.

- L. E. L.—THE POETICAL WORKS OF LETITIA ELIZABETH LANDON: Comprising the IMPROVISATRICE, the VENETIAN BRACELET, the GOLLEN VIOLET, the TROUBADOUR, and other Poetical Remains. New Edition, uniform with Moore's Songs, Bullade, and Sacred Songs; with 2 Vignettes by Richard Doyle. 2 vols. 16mo. 10s. cloth; morocco, 21s.
- LAING.—NOTES ON THE POLITICAL AND SOCIAL STATE OF DENMARK AND THE DUCHIES OF HOLSTEIN AND SLESWICK. By Samuel Laing, Esq., Author of "Journal of a Resideace in Norway," "A Tour in the Sweden," "Notes of a Traveller," etc.
- LAING.—OBSERVATIONS ON THE SOCIAL AND POLI-TICAL STATE OF THE RUROPEAN PEOPLE IN 1848 AND 1849; being the Second Series of "Notes of a Traveller." By Samuel Lalng, Esq., author of "A Journal of a Hesi-dence in Norway," the Translation of "The Helmskringlay," and of "Notes of a Traveller on the Social and Political State of France, Prussia," etc. 8vo. 14s. cloth.
- LARDNER.—THE GREAT EXHIBITION AND LONDON IN 1851. Reviewed by Dr. Lardner, Michel Chevaller, John Lemoinne, and Heeter Berlloz. 8vo. [Nearly ready.

NNA, iding Sentes of Sacred latics of Women," etc. rown 800. [In the press.

IE EDINBURGH of Session in Scotland.

KS: Rev. Charles Page Eden, to IX. 8vo. price Hali-a-

ll centain Bishop Heber's [Vol. X. Is in the press.

uthor of "Amy Herbert,"

EOGRAPHY, omplete General Gazetteer .S. F.G.S.; Geographer at sical Atlas of Natural Phe-Fifty Thousand Names of th fexible back, price 4is.

Norman Conquest. By John

TION TO ENTOcomprising an account of f. Stratagems, Habitations, . Kirby, M.A. F.R.S. & L.S. Edition, enlarged. 2 vois.

ITIA ELIZABETH

OFFIAN BRACELET, the
off Remains. New Edition,
with 2 Viguettes by Richard

D SOCIAL STATE D SLESWICK. By Samuel y," "A Tour in Sweden," [In the press.

CIAL AND POLI-ND 1849: being the Second ther of "A Journal of a Itesi-nud of " Notes of a Traveller o. 14s. cloth.

AND LONDON IN molune, and Hector Berlioz. [Nearly ready.

LARDNER'S CABINET CYCLOPÆDIA.

The Cabinet Cyclopsulia of History, Biggraphy, Literature, the Arts and Sciences, Natural History, and Manufactures. Comprising a Series of Original Works by Sir John Herachel, Sie James Mickintosh, Robert southey, Sir David Grewater, Thomas Keightley, John Forster, Sie Walter Scott, Thomas Moore, Bishop Thirlwall, the Rev. G. R. Gielg, J. C. L. Simondi, John Phillips, F.M.S., G.S., rad other entirest Writers, 132 vols. fenp, Scow with Vignette Thiles, price Ninerrean Genrada, chult.—The works separately, in Sets or Series, price Tinges Suiverson genetal Volume.

| The complete Series comprises the following Works:-                       |   |
|---|---|
| 1. Bell's History of Hussia . 3 vols. 10s. 6d.                            | 33. Lardner's Geometry , 1 vol. 3s. 6d.                                   |
| 2. Bell's Lives of British Poets, 2 vois. 74.                             | 34. Lardner on Heat   1 vol. 3s. 6d.                                      |
| 3. Brewster's Optics 1 vol. 3s. 6d.                                       | 35. Lardner's flydcostatics and<br>Preconatics 1 vol. 3s. 6d:             |
| 4. Cooley's Maritime and In-<br>land Discovery 3 vols. 10s. 6d.           | 36, Lardner and Walker's Electricity and Magnetiam, 2 vols, 7s.           |
| 5. Crowe's Illstory of France, 3 vols. 10s. 6d.                           | 37. Mackintosh, Forster, and  |
| 6. De Morgan on Probabilities, i vol. 3s. 6d. 7. De Sismondi's History of | Courtenay's Lives of Bri-   |
| the Italian Republics . 1 vol. 3s.6d.                                     | tish Statesmen 7 vols. 24s. 6d. 3S. Mackintosh, Wallace, and              |
| 8. De Slamondi's Fall of the<br>Itoman Empire 2 vols. 7s.                 | Beil's History of Eng-<br>land . 10 vols. 35s.                            |
| 9. Donovan's Chemistry . 1 vol. 3s.6d.                                    | 39. Montgomery and Shelley's  |
| 10. Donovan's Domestic Eco-<br>nomy 2 vols. 7s.                           | Eminent Italian, Spanish,<br>and Portuguese Authors, 3 vols. 10s. 6d.     |
| 11. Dunham's Spain and Por-   | 49. Maore's History of Ireland, 4 vois. 10s. 6d.                          |
| tugal 5 vois. 17s. ud.  12. Dunham's History of Deu-                      | 41. Nicolas's Chronology of History 1 vol. 3s. 6d.                        |
| mark, Sweden, and Nor-<br>way 3 vols. 10s. 6d.                            | 42. Philips' Treatise on Geology 2 vols. 3s. 6d.                          |
| 13. Dunham's History of Po-<br>land 1 vol. 3s. 6d.                        | 43. Powell's History of Natural Philosophy 1 vol. 3s. 6d.                 |
| 14. Duninm's Germanic Empire . 3 vols. 10s. 6d.                           | 44. Porter's Treatise on the Manufacture of Silk , 1 vel. 3s. 6d.         |
| 15. Dunham's Europe during<br>the Middle Ages 4 vols. 14s.                | 45. Porter's Manufacture of Porcelain and Glass . 1 vol. 3s. 6d.          |
| 16. Dunham's British Drama-<br>tists 2 vols. 7s.                          | 46. Rescoe's British Lawyers, 1 voi. 3s. 6d. 47. Scott's History of Scot- |
| 17. Dunham's Lives of Early Writers of Great Britain, 1 vol. 3s. 6d.      | land 2 vols. 7s.  |
| 18. Fergus's History of the United States 2 vols. 7s.                     | 48. Shelley's Lives of Eminent French Authors 2 vols. 7s.                 |
| 19. Fosbroke's Greek and Ro-<br>man Antiquities . 2 vols. 7s.             | 49. Shuckard and Swalnson's Insects 1 vol. 3s. 6d.                        |
| 20. Forster's Lives of the<br>Statesmen of the Com-                       | 50. Southey's Lives of British Admirals 5 vols. 17s. 6d.                  |
| mouweaith 5 vols. 17s. 6d.  | 51. Stebbing's Church History, 2vols. 7s.                                 |
| 21. Gleg's Lives of Military<br>Commanders . 3 vols, 10s. 6d.             | Reformation 2 vois. 7s.   |
| 22. Grattan's History of the Netherlands i vol. 3s.6d.                    | 53. Swainson's Discourse on<br>Natural History 1 vol. 3s.6d.              |
| 23. Henslow's Botany 1 vol. 3s. 6d.                                       | 54. Sweinson's Natural His-<br>tory and Classification of                 |
| 24. Herschel's Astronomy . 1 vol. 3.6d.                                   | Animais 1 vol. 3s.6d.   |
| 25. Herschel's Discourse on<br>Natural Philosophy . 1 vol. 31.6d.         | 55. Swainson's Habits and Instincts of Animals , 1 voi. 3, 6d.            |
| 26. History of Rome 2 vols. 7s.   | 56. Swainson's Birds 2 vois. 7s.  |
| 27. History of Switzerland . 1 vol. 3s.6d.                                | 57. Swainson's Fish, Reptiles,  |
| 13. Holland's Treatise on the Manufactures in Metal, 3 vols. 10s. 6d.     | etc   |
| 29. James's Lives of Foreign<br>Statesmen 5 vois. 17s. 6d.                | 59. Swainson's Shells and Shell-fish i vol. 3s. 6d.                       |
| 30. Kater and Lardner's Me-<br>chanles 1 voi. 3s. 6d.                     | 60. Swainson's Animals in Mc-<br>nageries 1 vol. 3s. 6d.                  |
| 31. Kelghtley's Outlines of History 1 vol. 3s.6d.                         | 61. Swaiuson's Taxidermy and Bibliography 1 vol. 3s. 6d.                  |
| 32. Lardner's Arithmetic . 1 vol. 3s. 6d,                                 | 62. Thirlwail's History of Greece S vols. 28s.                            |

## LATHAM, ON DISEASES OF THE HEART.

Lectures on Subjects connected with Clinical Medicine; comprising Diseases of the Heart. By P. M. Latham, M.D. Physician Extraordinary to the Queen; and late Physician to St. Bartholomew's Hospital. New Edition. 2 vols. 12mo. 15g. cloth,

# LEE.—ELEMENTS OF NATURAL HISTORY; OR, FIRST PRINCIPLES OF 2001.0GY, For the Use of Schools and Young Persons; comprising the Principles of Classification, interspersed with annualny and instructive Accounts of the most remarkable Annuals. By Mrs. R. Lee. New Edition, revised and enlarged; with numerous additional Woodcuts. Foolscap Svo. 7s. 6d. cloth.

## LETTERS ON HAPPINESS, ADDRESSED TO A FRIEND. By the Authoress of "Letters to My Unknown Friends," "Twelve Years Ago, a Tale," "Some Passages from Modern History," and "Discipline." Foolscap Svo. 64, cioth.

## LETTERS TO MY UNKNOWN FRIENDS. By a Lady, Third Edition. Foolscap Svo. 6s, cloth.

## LINDLEY.—AN INTRODUCTION TO BOTANY.

By Prof. J. Lindley, Ph.D., F.R.S. L.S. etc. New Edition, with Corrections and numerous Additions. 2 vols. 8vo. with Six Plates and numerous Woodcuts, 24s. cluth.

## LINDSAY.—OUR NAVIGATION AND MERCANTILE MARINE LAWS considered with a View to their general Revision and Consolidation; also, an Inquiry into the principal Maritime Institutions. By W. S. Lindsay. Svo. 7s. 6d. cloth.

## LINWOOD (W.)—ANTHOLOGIA OXONIENSIS; Sive, Florilegium e iuslina poeticla diversorum Oxoulensium Greecis et Intinis decerptum. Curante Gailleino Liuwood, M.A. Ædis Christi Alammo. Svo.14s. cioth.

# LITTON.—THE CHURCH OF CHRIST, In its Idea, Attributes, and Ministry: with a particular reference to the Controversy on the Subject between Romanists and Protestants. By the Rev. Edward Arthur Litton, M.A., Perpetual Curate of Stockton Heath; and Vice-Principal of St. Edmund Hall, Oxford. 8vo. 16s. cloth.

## LORIMER.—LETTERS TO A YOUNG MASTER MARINER On some Subjects connected with his Calling. By the late Charles Lorimer. A New Edition. Foolscap Svo. 5s. 6s. cott.

## LOUDON.—'THE AMATEUR GARDENER'S CALENDAR:

Being a Monthly Guide, as to what should he avoided as well as what should be done in a Garden in each Month; with plain Rules how to do what is requisite; Directions for laying out and planting Kitchen and Flower Gardens, Pleasure Grounds, and Shrubberles; and a short account, in each Month, of the Quadrapeds, Birds, and Insects, then most injurious to Gardens. By Mrs. Loudon. 16mo. with numerous Wood Engravings, 7s. 6d. cloth.

LOUDON.—THE LADY'S COUNTRY COMPANION;
Or, How to Enjoy a Country Life Rationally. By Mrs. Loudon, author of "Gardening for Ladies," etc. New Edition. Foolscap Svo., with Plate and Woodcuts, 7s. 6d. cloth.

## LOUDON'S SELF-INSTRUCTION FOR YOUNG GARDENERS,

Foresters, Balliffs, Land Stowards, and Farmers; in Arithmetic, Book-keping, Geometry, Mensuration, Practical Trigonometry, Mechanics, Land-Surveying, Levelling, Planning and Mapping, Architectural Drawing, and isometrical Projection and Perspective; with Examples shewing their applications to Horticultural and Agricultural Porposes, With a Portrait of Mr. Loudon, and a Memuir by Mrs. Loudon. Svo. with Wood Engravings,

ing Diseases of the Heart. and late Physician to St.

28

RY; OR, FIRST oung Persons; comprising instructive Accounts of the evised and enlarged; with

TO A FRIEND. 'welve Years Ago, a Tale," oulscap 8vo. 6s. cluth.

ANY. th Corrections and numerous ats, 24s, cloth.

CANTILE MARINE and Consulidation; also, an indany. Svo. 7s. 6d. cloth.

NSIS; Greeis et Latinis decerptum. 70.14s. cloth.

crence to the Controversy on v. Edward Arthur Litton, M.A., of St. Edmund Hall, Oxford.

ASTER MARINER
Charles Lurimer. A New Edla

'S CALENDAR: Il as what should be done in a equisite t Directions for laying unds, and Shrubberles; and a lusects, then most injurious to Engravings, 7s. 6d, cloth.

IPANION; ion, author of "Gardening for i Woodcuts, 7s. 6d. cloth.

UNG GARDENERS, ithmetic, Book-keeping, Geo-Land-Surveying, Levelling, cal Projection and Perspective; al and Agricultural Purposes. n. 8vo.with Wood Engravings,

LOUDON'S ENCYCLOPÆDIA OF TREES AND SHRUBS:
Being the Arboretum et Fruitectum Britannieum abridged: containing the Hardy Trees and Shrubs of Great Britain, Native and Foreign, scientifically and popularly described; with their Propagation, Culture, and Uses in the Arts. With about 2,000 Engravings on Wood. Sec. 21, 10s. cluth.

LOUDON'S ENCYCLOPÆDIA OF GARDENING:

Comprising the Theory and Practice of Huttleduture, Floriculture, Arboriculture, and Landscape itardening; including all the latest improvements; a General History of Gardening in all Countries; and a Statistical View of its Present State; with Suggestions for its Future Progress in the British Isles. By J. C. London, F.L.S. H.S., etc. limitrated with many hundred Engravings on Wood by Branston. Naw Edition, corrected and improved by Mrs. Loudon. 8va. 8bs. cloth.

LOUDON'S ENCYCLOPÆDIA OF AGRICULTURE:

Comprising the Theory and Practice of the Valuation, Transfer, Laying-out, Improvement, and Management of Landed Property, and of the cultivation and economy of the Animal and Vegetable Productions of Agriculture, including all the latest improvements. Fifth Edition; with upwards of 1,100 Engravings on Wood by Branston. Svo. 27.10s. cloth.

LOUDON'S ENCYCLOPÆDIA OF PLANTS:

Including all the Pinnts which are now found in, or have been introduced into, Great Britain giving their Natural History, accompanied by such Descriptions, Engraved Figurea, and Elementary Details, as may enable a beginner, who las mere English reader, to discover the name of every Pinnt which he may find in fluer; and acquire all the information respecting it which is useful and interesting. By J. C. Loudon, F. L. S., etc. The Specific Characters by an Emineut Botanist the Drawings by J. D. C. Sowerby, New Edition, corrected throughout and brought down to the year 1852, by Mrs. Loudon.

[In the press.]

LOUDON'S ENCYCLOPÆDIA OF COTTAGE, FARM, AND VILLA ARCHITECTURE and FURNITURE. Containing Designs for Cottages, Villas, Farm Houses, Farmerica, Country Inns, Public Houses, Parochial Schools, etc.; with the requisite Vittings-up, Fixtures, and Information Chiefact Gardens, and Garden Scenery; each Design accompanied by Analytical and Critical Remarks, By J. C. Loudun, F. L.S. etc. New Kiltion, Edited by Mrs, Loudon. With more than 2,000 Engravings on Wood. 8vo. 63r. cloth.

LOUDON'S HORTUS BRITANNICUS;

Or, Catalogue of all the Plants indigenous to, cultivated in, or introduced into Britain. An entirely New Edition corrected throughout; with a Supplement, including all the New Plants down to March, 1850; and a New General Index to the whole Work. Edited by Mrs. Loudon; assisted by W. H. Batter and David Wooster. Sto. 21; 54; cloth.

SUPPLEMENT.

Including all the Plants introduced into Britain, all the newly discovered British Species, and all the kinds originated in British Gardens, up to March 1850. With a new General Index to the whole work. By W. H. Baxter and D. Wouster, under the direction of Mrs. London. Svo. 14s. cloth.

LOW.—ON LANDED PROPERTY, AND THE ECONOMY OF ESTATES: Comprehending the Relations between Landlord and Tenant, and the Principles and Forms of Leases: of Farm Buildings, Enclosures, Drains, Enthankments, Ruads, and other Rural Works, Minerals, and Woods. By David Low, Eas, F.R.E. etc., author of "Elements of Practical Agriculture," etc. 8vo. with numerous Wood Engravings, 21s, clutch.

LOW.—ELEMENTS OF PRACTICAL AGRICULTURE:

Comprehending the Cultivation of Planta, the Husbandry of the Domestic Animala, and the Recommy of the Farm. By David Low, Eq. [4, 28, ...] Professor of Agriculture in the University of Edinburgh. New Edition; with an entirely new set of above 200 Woodcuts. 8vo. 21s. [cloth.]

MACAULAY.—THE HISTORY OF ENGLAND,
From the Acression of James 11. By Thomas Babington Macaulay. New Edition. Vols. 1.
and 11. Svo. 32z. cloth.

- MACAULAY.—CRITICAL AND HISTORICAL ESSAYS CONTRIBUTED TO THE EDINBURGH REVIEW. By Thomas Bahington Maraulay. New Edition, complete in One Volume; with Portrait by E. U. Eddia, engraved in line by G. W. Greatbach, and Vignette. Square crown 8vo. 21s. cloth; 30s, calf eatra, by Hayday.—Or (Skith Edition) in 8 vols. 8vo. 36s. cloth;
- MACAULAY.—LAYS OF ANCIENT ROME:
  With lyny and The Armada. By Thomas Babington Macaulay. New Edition. 16mo.
  4e. 6d. cloth; morocco, 10s. 6d. (bound by Hayday).
- MR. MACAULAY'S LAYS OF ANCIENT ROME.
  With numerous illustrations, Original and from the Antique, drawn on Wood by George Scharf, jun. and engraved by Samuel Williams. New Edition. Feap. 4to. 21s. bounds; morocco, 42s. (bound by Hayday).
- MACDONALD.—VILLA VEROCCHIO; OR, THE YOUTH OF LEONARDO DA VINCIa a Talo. By the late Diana Louisa Macdonaid. Fcap. Svu. 6s. cloth.
- MACKAY. THE SCENERY AND POETRY OF THE ENGLISH LAKES: A Summer Ramble. By Charles Mackay, Esn. LL.D., Author of "The Salamadrine," etc. With beautiful Wood Engravings from Original Sectebes. A New and cheaper Edition, with additional Illustrations. Post Svs. 7s. 6d. cioth.
- MACKINTOSH'S (SIR JAMES) MISCELLANEOUS WORKS: Including his Contributions to The EDINBURGH REVIEW. A New Edition, complete in One Volume; with Portrait engraved in line by W. Greatbach, and Vignette. Square crown 800. 21s. cloth; or 30s. calf-extra by Hayday.
- M'CULLOCH.—A DICTIONARY, GEOGRAPHICAL, STATIS-TICAL, AND HISTORICAL of the various Countries, Places, and Principal Natural Objects in the World. By J. R. M'Culloch, Eag. Illustrated with Six large Maps. New Edition, corrected and in part re-written; with a Supplement. 2 thick vois, 80s. 63s. cloth.
- M'CULLOCH.—A DICTIONARY, PRACTICAL, THEORETI-CAL, AND HISTORICAL, OF COMMERCE, AND COMMERCIAL NAVIGATION. Illustrated with Maps and Plans. By J. R. M'Culloch, Eq. A New Edition (1852), corrected, enlarged, and improved: Including a New Supplement, 8vo. 80s. cloth; or 55s. strongly half-bound in russie.
  - .. THE NEW SUPPLEMENT may be had separately, price 4s. 6d. sewed.
- M'CULLOCH.—AN ACCOUNT, DESCRIPTIVE, AND STATIS-TICAL, of the BRITISH EMPIRE; exhibiting its Extent, Physical Capacities, Population, Industry, and Civil and Religious Institutions. By J. R. M'Culloch, Esq. 3d Edition, corrected, enlarged, and greatly improved. 2 thick vols. 8vo. 42s. clut.
- M'CULLOCH.—A TREATISE ON THE PRINCIPLES AND PRACTICAL INFLUENCE OF TAXATION AND THE FUNDING SYSTEM. By J. R. M'Culloch, Esq. Second Edition (1852), corrected, chlarged, and improved. 8vo. 16t. cloth.
- M'CULLOCH.—A TREATISE ON THE CIRCUMSTANCES WHICH DETERMINE THE RATE OF WAGES AND THE CONDITION OF THE LABOURING CLASSES. By J. R. M'Culloch, Esq. Fcap. Svo. 3s. 6d. cloth.
- MAITLAND.—THE CHURCH IN THE CATACOMBS:

  A Description of the Primitive Church of Rome, illustrated by its Seputchral Remains,
  By Charles Maitland. New Edition, revised; with numerous Woodcuts, Svo. 144. cloth.

NS

L ESSAYS CON-Sabington Macaulay. New , engraved in line by G. W. Os. calf extra, by Hayday.

ulay. New Edition. 16mo.

OME.

drawn on Wood by George n. Fcap. 4to. 21s. boards;

THE YOUTH OF las Macdonald. Fcap. 8vo.

ETRY OF THE cay, Esq. LL.D., Author of a from Original Sketches. A 8vo. 7s. 6d. cloth.

NEOUS WORKS: V. A New Edition, complete thach, and Viguette. Square

APHICAL, STATIS-Places, and Principal Natural ed with Six large Maps. New J. 2 thick vols. 8vo. 63s. cloth.

ICAL, THEORETI-MMERCIAL NAVIGATION. A New Edition (1852), cor-lent, 8vo. 50s. cloth; or 55s.

y, price 4s. 6d. sewed.

IVE, AND STATIS-tysical Capacitics, Population, McCulloch, Esq. 3d Edition, 42s. cloth.

PRINCIPLES AND UNDING SYSTEM. By J. R. ed, and improved. 8vo. 16s.

CIRCUMSTANCES THE CONDITION OF THE Byo. 3s. 6d. cloth.

TACOMBS: by its Sepulchral Remains. MARCET.—CONVERSATIONS ON CHEMISTRY:

In which the Elements of that Science are familiarly Explained and illustrated by Experi-ments. By Jane Marcet. New Edition, corrected. 2 vols. foolscap 8vo.14s. cloth.

MARCET.—CONVERSATIONS ON POLITICAL ECONOMY:
In which the Elements of that Science are familiarly explained. By Jane Marcet. New
Edition, revised and enlarged. Fuolscap Svo. 7s. 6d. cioth.

MARCET.—CONVERSATIONS ON NATURAL PHILOSOPHY. In which the Elements of that Science are familiarly explained, and adapted to the comprehension of Young Persons. By Jane Marcet. New Edition, enlarged and corrected. Feap. 8vo. with 23 Plates, 10z. 5d. cloth.

MARCET.-CONVERSATIONS ON VEGETABLE PHYSIO-LOGY; comprehending the Elements of Botany, with their application to Agriculture. By Jano Marcet. New Edition. Foolscap Svo. with Four Plates, Us. cloth.

MARCET.—CONVERSATIONS ON LAND AND WATER. By Jane Marcet. New Edition revised and corrected. Foolscap 8vo, with coloured Map showing the comparative Altitude of Mountains, 5s.6d, cloth.

MARRYAT (CAPT.)—MASTERMAN READY;
Or, the Wreck of the Pacific. Written for Young People. By Captain Marryat, C.B. author of "Peter Simple," etc. A New Keltion, complete in Two Volumes; with numerous Wood Engravings. 2 vols. Icap. 8vo. 12s. cloth.

MARRYAT. — THE PRIVATEER'S-MAN ONE HUNDRED YEARS AGO. By Captain F. Marryat, C.B., author of "Peter Simple," "Masterman Ready," etc. 2 vois. fcap. 8vo. 12s. cloth.

MARRYAT .- THE MISSION;
Or, Scenes in Africa. Written for Young People. By Captain Marryat, C.B., author of Peter Simple," "Masterman Ready," etc. 2 vols. fcap. 8vo. 12s. cloth.

MARRYAT.—THE SETTLERS IN CANADA.
Written for Young People. By Captain Marryat, C.B., author of "Peter Simple,"
Masterman Ready," etc. New Edition. Fcap. 8vo. with two Illustrations, 7s. 6d. cloth.

MAUNDER.-THE SCIENTIFIC AND LITERARY TREA-AUNDER.—I HE SOLENTITIC AND LITERARY I REA-SURY: A New and Popular Encyclopedia of Science and the Belies Lettres; including all Branches of Science, and every Subject connected with Literature and Art. The whole written in a familiar style, adapted to the comprehension of all persons desirous of acquir-ing information on the subjects comprised in the work, and also adapted for a Manual of convenient Reference to the more instructed. By Samuel Maunder. New Edition. Fcap. 8vo.10s. cloth; bound in rosn, 12s.

MAUNDER'S TREASURY OF HISTORY:

COMPISING A REASONI OF THE LOKE!

Comprising a General Introductory Outline of Universal History, Ancient and Modern, and a Series of separate Histories of every principal Nation that exists; developing their Rise, Progress, and Present Condition, the Moral and Social Character of their respective Inhabitants, their Religion, Manners, and Customs, etc. etc. New Edition, Foolscap Svo. 10s. cloth; bound in roan, 12s.

MAUNDER'S TREASURY OF NATURAL HISTORY;
Or, a Popular Dictionary of Animated Nature: in which the Zoological Characteristics that distinguish the different Classes, Genera, and Species are combined with a variety of interesting Information illustrative of the Habits, Institutes, and General Economy of the Animal Kingdom. To which are added, a Syllahus of Practical Taxidermy, and a Glossarial Appendix, Embellished with 900 Engravings on Wood, from Drawinga made expressly for this Work. New Edition. Fcap. 8vo. 10s. cloth; bound in roan, 12s.

MAUNDER'S TREASURY OF KNOWLEDGE,
And LIBRARY of REFERENCE; Comprising an English Grammer; Tables of English
Verbal Distinctions; Proveries Terms, and Phrases, in Latin, Spanish, French, and Italiun,
translated; new and enlarged English Dictionary; Directions for Pronunciation; new
Universal Gazetteer; Tables of Population and Statistics; List of Cilles, Bonoughs, and
Market Towns in the United Kingdom in Englations of the General Post-Office; List of
Foreign Animal, Vegetable, and Mineral Productions; compendious Classical Dirtionary;
Scripture Proper Names accentred, and Christian Names of Men and Women; with Latin
Maxims translated; List of Abbreviations; Chronology and History; compendious Law
Dictionary; Abstract of Tax Acts; Interest and other Tables; Forms of Epistolary Audress;
Tables of Precedency; Swopsis of the British Perenge; and Tables of Number, Money,
Weights and Measures. New Edition, revised throughout and greatly enlarged. Foolscap
870, 10s. cloth; bound in roan, 12s.

## MAUNDER'S BIOGRAPHICAL TREASURY:

AUNDER 3 DRUGHAPHIUAL IREASURY: Consisting of Memoirs, Sketches, and brief Notices of shovel: 1,000 Eminent Persons of all Ages and Nations, from the Earliest Period of Illatory forming a new and complete Dictionary of Universal Bingraphy. A New and carefully revised Edition; corrected throughout, and extended by the Introduction of numerous additional Lives. Foolscap 8vo. 10s. cloth 1 hound in roan, 12s.

## MERIVALE.-A HISTORY OF THE ROMANS UNDER THE

EMPIRE. By the Rev. Charles Merivale, late Fellow and Tutor of St. John's College, Cambridge, Vols. I, and II, 8vo. 28s. cloth. Also, VI. III. completing the History to the Establishment of the Monarchy by Acquistus, 8vo. 14s. cloth.

## JAMES MONTGOMERY'S POETICAL WORKS.

With some additional Poems, and the Author's Autholographical Prefaces. A New Edition, complete in One Volumer with Portrait and Vigneste. Square crown 8vn, 10s, 6d, cloth; morocco, 21s.—Or in 4 vols. Golscap 8vu. with Portrait, and Seven other Plates, 20s. cloth; bound is morocco, 11, 16s.

MOORE.—HEALTH, DISEASE, AND REMEDY,
Familiarly and Practically considered in a few of their Relations to the Blood. By George
Moore, M.D., Member of the Royal College of Physicians, etc., author of "The Power of
the Soul over the Budy," etc. Fost Syc. 7s. 6d. cloth.

## MOORE.—THE POWER OF THE SOUL OVER THE BODY. Considered in relation to Health and Morals. By George Moore, M.D. Member of the Royal College of Physicians, etc. New Edition. Post 8vo. 7s. 6d. cloth.

MOORE.—THE USE OF THE BODY IN RELATION TO THE MIND. By Genric Moore, M.D. Member of the Royal College of Physicians, etc. New Edition. Post Sov. 9s. cloth.

MOORE.-MAN AND HIS MOTIVES.

By George Moore, M.D. Member of the Royal College of Physicians, etc. New Edition.
Funt Sto. Sc. cioth.

## MOORE'S POETICAL WORKS:

Containing the Author's recent introduction and Notes. Complete in One Volume, uniform with Lord Byron's and Southey's Poems. With Portrait by George Richmond, engraved line, and View of Sloperton Cottage. Medium Svo. 11, 1s. ciolin 1st 42s. bound in morocco, by Hayday.—Or in 10 vols. foolecap Svo. with Portrait, and 19 Plates, 21, 10s. cloth; morocco, 4, 10s.

THOMAS MOORE'S SONGS, BALLADS, AND SACRED SONGS. First collected Edition, uniform with the smaller Edition of Mr. Macaulay's Laux of Ameiret Romer, with Vignette by Richard Doyle. 15mo. 5s. cloth; or 12s. 6d. bound in smooth morucco, by Hayday.

17

ammar; Tables of English sanish, French, and Italian, a for Fronunciation; across the following sanish sani

:,000 Eminent Persons of all i, our Eminent Persons of sit-ing a new and complete Die-Editiont corrected through-Lives. Foolscap Svo. 10s.

ANS UNDER THE 'utor of St. John's Gollege, ompleting the History to the

RKS. ni Prefaces. A New Edition, for erown 8vo, 10s. 6d, cloth; and Seven other Plates, 20s.

EDY, ous to the Blond. By George

OVER THE BODY. Moore, M.D. Member of the

ELATION TO THE lege of Physicians, etc. New

ysicians, etc. New Edition.

splete in One Volume, uniform Scorge Richmond, engraved in h ; or 42s, bound in morocco, nd 19 Piates, 21, 10s, cloth;

D SACRED SONGS. of Mr. Macsulny's Lave of s. cloth; or 12s. 6d. bound in MOORE'S IRISH MELODIES.

New Edition, uniform in size with the samiler Edition of Mr. Macaulay's "Lays of Ancient Rome." With the Autobiographical Preface from the Collective Kaltion of Mr. Moner's Poetical Works, and a Vignette by D. Magelles, R.A. 18mo. St. cloth 12s. 6d. hound in amonth morocco, by Harday, -te in foolscap 8vo, with Vignette by Corbould, 10s. closh t bound in morocco, 18s. 6d.

MOORE'S IRISH MELODIES.

Hilbarrated by D. Maelise, R.A. New and cheaper Edition, with 161 Designs, and the whole of the Letter-press engraved on Steel, by F. P. Betker. Super royal 8vo. 31s. 6s. cloth; bound in morocco, by Hayday, 2l. 12s. 6s.

\*. \* The Original Edition, in imperial Suo. 63s. Saards; morocco, by Hayday, 41. 14s. 6d.; Proofs, 61. 6s. Suards,—may stell be had.

MOORE'S LALLA ROOKH: AN ORIENTAL ROMANCE.

New Edition, uniform in size with the smaller Edition of Mr. Bleezahay's Lugs of Ancient
Rume. With the Autoblographical Preface from the Collective Edition of Mr. Bloore's
Portical Works, and a Vignette by It. Maclise, R.A. Dimo, As, cloth; 12s. 6d. bound in
smooth morocce, by Hayday.—Or in foolacap Swo, with 4 Plates by Westell, 10s. 6d.
cloth; no 14s. bound in morocce.

MOORE'S LALLA ROOKH: AN ORIENTAL ROMANCE.

With 13 highly failshed Steel Plates, from Designs by Corbonid, Neadows, and Stephanoff, engraved under the superintendence of the late Charles Heath. New Kalitlon, uniform in size with Thomeson's Sections and Goldemith's Poems, illustrated by the Ktching Clab. Square crown 8vo. 15s. cloth; morocco, 28s.

. A few copies of the Original Edition, in royal 800. price One Guinea,-still remain.

MOSELEY.—ILLUSTRATIONS OF PRACTICAL MECHANICS.

By the Rev. II. Maseley, M.A., Professor of Natural Philosophy and Astronomy in King's College, London; Author of "The Mechanical Principles of Englusering and Architecture," New Edition, Feap. 8vo. with Woodcuts, 8s. cloth.

MOSELEY. — THE MECHANICAL PRINCIPLES OF EN-GINERRING AND ARCHITECTURE. By the Rev. II. Moseley, M.A. F.R.S., Professor of Natural Philosophy and Astronomy in King's College, London; and author of "Illus-trations of Fractical Mechanics. 8vo, with Woodcuts and Diagrams, 11.4s. cibth.

MOSHEIM'S ECCLESIASTICAL HISTORY,
Ancient and Modero. Translated, with copious Notes, by James Murdock, D.D. New
Edition, revised, and continued, by the Rev. Henry Soames, M.A. 4 vols. 8vo. 48s. cloth.

MURE.—A CRITICAL HISTORY OF THE LANGUAGE AND LITERATURE OF ANCIENT GREECE. By William Mure, M.P., of Caldwell. 3 vols. 810. 36s. cloth.

MURRAY.—AN ENCYCLOPÆDIA OF GEOGRAPHY:

Comprising a complete Description of the Earth exhibiting its Relation to the Heavenly Rodies, its Physical Structure, the Natural History of each Country, and the Industry, Commerce, Political Institutions, and Civil and Social State of all Nations. By Hogh Marray, F.U.S.E. Second Edition; with 82 Maps, and upwards of 1,000 other Wood Engravings. 8vo. 3J. cloth.

NEALE.—THE RICHES THAT BRING NO SORROW.

By the Rev. Erskine Neale, M.A., Rector of Kirton, Suffolk; Anthor of "The Closing Scene," Foolscap Svo, 6s. cloth.

THE EARTHLY RESTING-PLACES OF THE JUST.

By the Rev. Erskine Neale, M.A., Rector of Kirton, Suffolk; author of "The Closing Scene," With Wood Engravings. Feap. 8vo. 7s. cloth.

NEALE. - THE CLOSING SCENE;
Or, Christianity and infidelity contrasted in the Last Hours of Remarkable Persons. By the
Rev. Erskina Nesie, M.A., Rector of Kirron, Suffolk. New Editions of the First and
Second Series. 2 vois. fcsp. 8vo. 12s. cloth; or separately Gr, each.

- NEWMAN.—DISCOURSES ADDRESSED TO MIXED CON-GREGATIONS. By John Henry Newman, Priest of the Oratory of St. Philip Nerl. Second Edition. 8vo. 12s. cloth.
- LIEUTENANT OSBORN'S ARCTIC JOURNAL.

EULENANT USBURNS ARULIU JUURNAL.
STRAY LEAVES FROM AN ARCTIC JOURNAL. By Lleut. Sherard Osborn, R.N.,
Commanding H.M.S.V. Pioneer, in the late Expedition, 1850-51, under Capt. Austiu, to
rescue Sir John Franklin. With Map and Four coloured Plates. Post 8vo.
[Nearly ready.

OWEN JONES .- WINGED THOUGHTS.

A Series of Poems. By Mary Anne Bacon, With lituatrations of Birds, designed by E. L. Bateman, and executed in lituulnated printing by Owen Jones. Uniform with Flowers and their Kindred Thoughts, and Fruits from the Garden and the Field. Imperial 8vo. 31s. 6d. elegantly bound in caif.

- OWEN JONES.-FLOWERS AND THEIR KINDRED THOUGHTS: A Serien of Suazaa, By Mary Anne Bacon, Author of "Winged Thoughts," With beautiful illustrations of Flowers, designed and printed in Colours by Owen Jones, Imperial Svo. 31s. 6d. eigently bound in calf.
- OWEN JONES .-- FRUITS FROM THE GARDEN AND THE FIELD. A Series of Stanzas. By Mary Aune Bacon, Aushor of "Winged Thoughts." With beautiful libartations of Fruit, designed and printed in Colours by Owen Jones. Impe-rial 8vo. 3ls. 6d. eleganity bound in calif.
- OWEN.—LECTURES ON THE COMPARATIVE ANATOMY AND PHYSIOLOGY OF THE INVERTEBRATE ANIMALS, delivered at the Royal College of Surgeons in 1843. By Richard Owen, F.R.S. Hunterian Professor to the College, From Notes taken by William White Cooper, M.R.C.S. and revised by Professor Owen. With Glossary and Index. New Edition, corrected. Svo. with Woodcuts.

  [Nearly ready.
- OWEN.—LECTURES ON THE COMPARATIVE ANATOMY AND PHYSIOLOGY of the VERTEBRATE ANIMALS, delivered at the Royal College of Surgeons in 1844 and 1846. By Richard Owen, F.R.S. Hunterian Professor to the College. In 2 vols. The First Volume; with numerous Woodcuts, 8vo, 41s. cloth.
- PASCAL'S ENTIRE WORKS, TRANSLATED BY PEARCE. THE COUPLETE WORKS OF BLAISE PASCAL: WITH M. Villemain's Essay on Pascal considered as a Writer and Moralist, prefixed to the Provincial Letters; and the Miscellaneous Writings, Thought on Religion, and Evidences of Christianity, rearranged, with large Additions, from the French Kültion of Mona, P. Faughre. Newly translated from the French, with Memoir, Introductions to the various Works, Editorial Notes, and Appendices, by George Pearce, Esq. 3 vols. post 8vo. with Portrait, 25s. 6d. cioth.
  - \*.\* The Three Volumes may be had separately, as follows :-
  - Vol. I .- PASCAL'S PROVINCIAL LETTERS: with M. Villemsin's Essay on Pascal prefixed, and a new Memoir. Post Svo. Portrait, 8s. 6d. cloth.
  - Vol. II.—PASCAL'S THOUGHTS ON RELIGION, AND EVIDENCES OF CHRISTI-ANITY, with Additions from original MSS.: from M, Faugère's Edition. Post 8vo. 8s. 6d. eloth.
  - ol. III.—PASCAL'S MISCELLANEOUS WRITINGS, CORRESPONDENCE, DE-TACHED THOUGHTS, etc. from M. Faugère's Edition. Post 8vo. 8s. 6d. cloth.

-15

kable Persons. By the tions of the First and

MIXED CON-t. Philip Nerl. Second

Sherard Osbarn, R.N., under Capt. Austin, to ost 8vn. [Nearly ready.

of Birds, designed by Jones. Uniform with and the Field. Impe-

IR' KINDRED of "Winged Thoughts." Colours by Owen Jones.

DEN AND THE inged Thoughts." With by Owan Jones. Impe-

IVE ANATOMY delivered at the Royal in Professor to the College. viace by Professor Owen. Voodents. [Nearly ready.

IVE ANATOMY red at the Royal College ian Professor to the Cul-8vo. 14s. cloth.

BY PEARCE. M. Villemain's Essay on vincial Letters; and the ces of Christianity, re-dons. P. Faugère. Newly various Works, Editorial ivo. with Portrait, 25s. 6d.

fallows :emain's Essay on Pascal

IDENCES OF CHRISTIgere's Edition. Post Svo.

RRESPONDENCE, DE-

PASHLEY.—PAUPERISM AND POOR LAWS.

By Robert Pashley, M.A., F.C.P.S., One of Her Majesty's Counsel, and late Fellow of Trinity College, Cambridge; Author of "Travels in Crete." 870. Half-a-Guinca, cloth.

### PEREIRA.—A TREATISE ON FOOD AND DIET:

With Observations on the Dieteiteal Regimen suited for Disordered States of the Digostive Organs; and an Account of the Dietaries of some of the principal Metropo, tan and other Establishments for Pampera, Lunatics, Criminala, Children, the Sick, etc. By Jon. Pereirs, M.D. F.R.S., author of "Elements of Materia Medica." Svo. 16s. cloth.

PESCHEL (C. F.)—ELEMENTS OF PHYSICS.

By C. F. Peschel, Principal of the Royal Military College, Dreaden, etc. etc. Translated from the German, with Notes, by E. West. With Diagrams and Woodcuts. 3 vols. fcap. Svo. 21s. cloth.

Separately Part I. The Physics of Ponderable Bodies. Fcap.8vo.7s.6d.cloth.
Part II. Imponderable Bodies (Light, Heat, Magnetian, Electricity,
and Electro-Dynamics). 2 vols.fcap.8vo.13s.6d.cloth

PHILLIPS.—FIGURES AND DESCRIPTIONS OF THE PALE-OZOIC FOSSILS OF CORNWALL, DEVON, and WEST SOMERSET, observed in the course of the Ordnance ticological Survey of that District. By John Phillips, F.R.S. F.G.S. etc. Published by Order of the Lords Commissioners of H.M. Treasury. 8vo. with 60 Plates, comprising very numerous Figures, 9s. cloth.

PORTLOCK.—REPORT ON THE GEOLOGY OF THE COUNTY OF LONDONDERRY, and of Parts of Tyrone and Fermanagh, examined and described under the Authority of the Master-General and Board of Ordnance. By J. E. Portlock, F.R. S., etc., 8vo. with 48 Plates, 24s. clother.

POWER.--SKETCHES IN NEW ZEALAND,
with Pen and Penell. By W. Tyrone Power, D.A.C.G. From a Journal kept in that Country, from July 1846 to June 1848. With 8 Plates and 2 Woodcuts, from Drawings made on the spot. Post 8vo. 12s. cloth.

## THE VADE-MECUM OF FLY-FISHING FOR TROUT:

Being a complete Practical Treatise on that Branch of the Art of Angling; with plain and copious Instructions for the Manufacture of Artificial Flies. By G.P.R. Pulman, author of "The Book of the Aze." Third Edition, re-written and greatly enlarged; with several Woodcuts. Fcap. Svo. 6s. cloth.

PYCROFT.—A COURSE OF ENGLISH READING;
Adapted to every Taste and Capacity. With literary Aneedotes. By the Rev. James
Pycroft, B.A., author of "The Collegian's Guide," etc. New Edition. Fcap. 8vo. 5s. eloth.

## DR. REECE'S MEDICAL GUIDE:

For the use of the Clery, Heads of Families, Schools, and Junior Medical Practitioners. Comprising a complete Modern Dispensatory, and a Practical Treatise on the distinguishing Symptoms, Causex, Prev. tion, Cure, and Palliation of the Diseases incident to the Human France. With the latest Discoveries in the different Departments of the Henling Art, Materia Medica, etc. Seventeenth Edition, with considerable Additions; revised and corrected by the Author's Son, Dr. Henry Reece, M.R.C.S. etc. 8vo. 12s. cloth.

RICH.—THE ILLUSTRATED COMPANION TO THE LATIN DICTIONARY AND GREEK LEXICON: forming a Glossary of all the Words respecting Visible Objects connected with the Arts, Manufactures, and Every-day Life of the Ancients. With Representations of nearly Two Thomsand Objects from the Antique. By Anthony Rich, jun. B.A., late of Caius College, Cambridge. Post 8vo. with about 2,000 Wondents, 21s closed.

- ARCTIC SEARCHING EXPEDITION.—A JOURNAL OF A BOAT VOYAGE THROUGH RUPERT'S LAND and the Central Arcite See, in Search of the Discovery Ships under command of Sil John Franklin. With an Appendix on the Physical Geography of North America. By Sir John Richardson, C.B., F.R.S., etc., Inspector of Naval Hoopitals and Flects. Published by Authority of the Admiralty. With a coloured Map, several Plates printed in coloured, and Woodents. 2 vols. 8vo. 31s. 6d. cloth.
- RIDDLE.—A COPIOUS AND CRITICAL LATIN-ENGLISH LEXICON, founded on the German-Latin Dictionaries of Dr. William Freund. By the Rev. J. E. Riddle, M.A., of St. Edmund Hall, Oxford. Post 4to. 60s. cloth.
- RIDDLE.—A COMPLETE LATIN-ENGLISH AND ENGLISH-LATIN DICTIONARY, for the use of Colleges and Schools. By the Rev. J. E. Riddle, M.A., of St. Edmund Hall, Oxford. New Edition, revised and corrected. 8vo. 31s. 6d. cloth.
  - . Separately The Enolish-Latin Dictionary, 10s. 6d.
    The Latin-Enolish Dictionary, 21s.
- RIDDLE.—A DIAMOND LATIN-ENGLISH DICTIONARY.

  A Guide to the Meaning, Quality, and right Accountation of Latin Classical Words. By the Rev. J. E. Riddle, M.A., of St. Edmund Hail, Oxford. New Edition. Royal 32mo. 4s. bound.
- RIDDLE AND FREUND'S NEW LATIN DICTIONARY.
  A COPIOUS LATIN-ENGLISH DICTIONARY; founded on Andrew's Translation of Freund's larger Latin-German Dictionary; with Improvements and Additions. By the Rev. J. E. Riddle, M.A., and Dr. W. Freund.
- \*. The American Latin-English Dictionary by Dr. Andrews is a translation of the Latin Dictionary of Dr. Freund, who is now resident in London, and is occupied, in conjunction with Mr. Riddle, in making a thorough revision of his valuable work, with important additions, in order fully to meet the wants of our colleges and schools, and to give to our more mature scholars those add which they are entitled to recrive in the present advanced stage of philological research. Eighteen years have elapsed since Dr. Freund published a large portion of the Dictionary which Dr. Andrews has translated. During a great part of that interval, Dr. Freund has been actively engaged in preparing a second edition of his cloborate work, which will shortly be published in Germany; and in the course of this undertaing, he has employed materials of which, to say the least, no use has been made by Dr. Andrews. The present work will therefore present to the English student extensive results of modern criticism, which have not hith: to been collected in any single volume.
- RIVERS .- THE ROSE AMATEUR'S GUIDE:

Containing ample Descriptions of all the fine leading varieties of Roses, regularly classed luthelr respective Families; their History and Mode of Culture. By T. Rivers, Jun. Fourth Edition, courtered and improved. Foolises 8vo. 5s. cloth.

ROBINSON'S LEXICON TO THE GREEK TESTAMENT.

A Greek and English Lexicon of the New Pestament. By Edward Robinson. D.D. Li.D. Professor of Biblical Literature in the Union Theological Seminary, New York; Author of "Biblical Researches in Palestine," etc. New Edition, revised and in great part re-written. Svo. 183. cloth.

- ° a° This is the Author's new edition, in great part rewritten, and containing many additions and improvements not found in any other edition.
- ROGERS'S VEGETABLE CULTIVATOR;

Containing a plain and accurate Description of every species and variety of Culinary Vegetables: With the most approved Modes of Cultivating and Cooking them. New and cheaper Edition. Yen, 870.5s. cloth.

ROGERS. — ESSAYS SELECTED FROM CONTRIBUTIONS TO THE EDINBURGH REVIEW. By Henry Rogers. 2 vols. 870. 24s. cloth.

RNAL OF A retic Sea, in Search an Appendix on the C.B., F.R.S., etc., he Admiralty. With is, 8vo, 3ls, 6d, cloth.

CIN-ENGLISH iam Freund. By the

ND ENGLISHhe Rev. J. E. Riddle, ected. Svo. 31s. 6d.

TIONARY. Classical Words. By Edition. Royal 32mo.

IONARY. drews's Translation of Additions. By the Rev. [In preparation.

ransiation of the Latin stupied, in conjunction to with insportant uddinate of the confunction of this undertaking he will be confused to the confunction of this undertaking he will be confused to the confunction of the confused to the confus

nes, regularly classed in T. Rivers, Jun. Fourth

ESTAMENT. d Robinson, D.D. L.L.D. ary, New York; Author vised and in great part

d containing many addi-

variety of Culinary Vege-ooking them. New and

ONTRIBUTIONS vo. 24s. cloth.

ROGET .- THESAURUS OF ENGLISH WORDS AND PHRASES, Classified and arranged, so as to facilitate the Expression of Ideas, and assist in Literary Composition. By P. M. Roget, M.D., F.R.S., F.G.S., F.R.A.S., F.S.A., etc.; Author of the \*\* Bridgewater Treatise on Animal and Vegetable Physiology, \*\* etc. 870. (Nearly ready.

RONALDS.—THE FLY-FISHER'S ENTOMOLOGY. Illustrated by coloured Representations of the Natural and Artificial Insect; and accompanied by a few Observations and Instructions relative to Trout and Grayling Fishing. By Alfred Roualds. Fourth Edition, corrected; with 20 Copperplates. So. 14s. cloth.

ROVINGS IN THE PACIFIC, From 1837 to 1849; with a GLANCE AT CALIFORNIA. By A Merchant long resident at Tablit. With 4 illustrations printed in colours, 2 vols. post 8vo. 21s. cloth.

ROWTON (F.)—THE DEBATER:
Being a Scrice of complete Debates, Outlines of Debates, and Questions for Discussion.
With ample references to the best sources of information upon each particular topic. By
Frederic Rowton, Lecturer on General Literature. Second Edition. Foolscap 870.6s. cloth.

SCHOMBERG.—THE THEOCRATIC PHILOSOPHY OF ENGLISH HISTORY. Being an Attempt to Impress upon History its True Genius and Real Character; and to represent it, not as a Disjointed Series of Facts, but as one Grand Whole. By the Rev. J. D. Schomberg, B.A., of Corpus Christi College, Cambridge. 2 vols. 8vo. 21s. cloth.

SEAWARD.-SIR EDWARD SEAWARD'S NARRA'TIVE OF HIS SHIPWARD, and consequent Discovery of certain Islands in the Caribbean Sea: with a Detail of many extraordinary and highly interesting Events in his Life, from 1733 to 1749, as written in his own Diary. Edited by Miss Jane Porter. New Edition, 2 vols. post8vo.21s.cloth.

SEWELL.—AMY HERBERT.

By a Lady. Edited by the Rev. William Sewell, B.D., Fellow and Tutor of Exeter College, Oxford. New Edition. 2 vols. foolscap 8vo. 9s. cloth.

SEWELL.-THE EARL'S DAUGHTER. By the Author of "Amy Herbert," "Gertrude," "Laneton Parsonage," "Margaret Per-cival," and "The Child's History of Rome." Edited by the liev. William Sewell, B.D., Fellow and Tutor of Execte College, Oxford. 2 vols, (cap. 8vo. 9s. cloth.

SEWELL.—GERTRUDE.

A Tale. By the Author of "Amy Herbert." Edited by the Rev. William Sewell, B.D., Fellow and Tutor of Exeter College, Oxford. New Edition. 2 vols. foolscap Svo. 91. cloth.

SEWELL.—LANETON PARSONAGE:

A Tale for Children, on the practical Use of a Portion of the Church Catechism. By the author of "Amy Herbert," Edited by the Rev. W. Sewell, B.D., fellow and Tutor of Exteter College, Oxford. New Edition. 3 vols. feap. Svo. 16s, cloth.

SEWELL.—MARGARET PERCIVAL.
By the Author of "Amy Herbert." Edited by the Rev. W. Sewell, B.D., Fellow and Tutor of Exerce College, Oxford. New Edition. 2 vols. foolscap Svo. 12s. cioth.

SHAKSPEARE, BY BOWDLER.
THE FAMILY SHAKSPEARE, in which nothing is added to the Original Text; but those Words and Expressions are omitted which rannot with propriety he read aboud. By T. Bowdler, Eaq. F.H.S. New Edition; with 36 illustrations after Smirke, etc. Svo. 21s. cloth; or, without lineartations, 8 vols. 8vo. 41.4s, 6d. boards.

### SHARP'S NEW BRITISH GAZETTEER.

IARP'S NEW BRITISH GAZETTEER.

A NEW GAZETTEER, OR TOPOGRAPHICAL DICTIONARY OF THE BRITISH ISLANDS AND NARROW SEAS. Comprising concise Descriptions of about Sixty Thousand Places, Seats, Natural Features, and Objects of Note, founded on the best Authorities, full Particulars of the Boundaries, Registered Electors, etc. of the Parliamentary Boroughis; with a Reference under every Name to the Sheet of the Ordnance Survey, as far as complicted; and an Appendix, containing a General View if the Resources of the United Kingdom, a short Chromology, and an Abstract of certain Results of the Census of 1851. By James A, Sharp, Eq. Uniform with Johnston's New General Gazetteer of the World. 2 vols. Svo. 21. 16s. cloth.

\*.\* Sharp's British Gazetteer is also in course of publication in Twenty-two Monthly Parts, price Half-a-Crown cuch.

## SHEPHERD.—THE HISTORY OF THE CHURCH OF ROME,

To the End of the Episcopate of Damascus, A.D. 384. By Edward John Shepherd, A.M., Rector of Luddesdown. Svo. 14s. cloth.

## SHORT WHIST:

Its Risc, Progress, and Laws; with the recent Decisions of the Clubs, and Observations to make any one a Whist Player. Containing also the Laws of Plauet, Cassino, Kearte, Cribbage, Backgammon. By Major A \* \* \* \* New Edition. Towhich are added, Precepts for Tyros By Mrs. B \* \* \* \* \* Foolscap Svo. Ss. cloth, gilt edges.

SINCLAIR.—THE JOURNEY OF LIFE.

By Catherine Shielair, author of "Popish Legends or Bible Truths," "The Business of Life," etc. New Edition, corrected and enlarged. Fcsp. 8vo. 5s. cloth.

## SINCLAIR -POPISH LEGENDS OR BIBLE TRUTHS.

By Catherine Sinclair, Author of "The Journey of Life," "The Business of Life," etc. Dedicated to her Nieces. Fcap. 8vo. 6s. cloth.

## SIR ROGER DE COVERLEY.

From The Spectator. With Notes and illustrations by W. Henry Wills; and Twelve fine Wood Engravings by John Thompson from Designs by Frederick Taylor. Crown Svo. 15s. boards; or Zg. bound in morocco by Hayday.

. Also a Cheap Edition, without Eugravings, in 16mo. price One Shilling.

## SMEE.—ELEMENTS OF ELECTRO-METALLURGY.

By Alfred Smee, F.R.S., Surgeon to the Bank of England. Third Edition, revised, corrected, and considerably cularged; with Electrotypes and numerous Woodcuts. Post Sto. rected, and co 10s. 6d. cloth.

## THE WORKS OF THE REV. SYDNEY SMITH.

Comprising the Author's Miscellancous Writings, and Contributions to the Edinburgh Review. New Edition, complete in One Volume; with Portrait by E. U. Eddis, engraved in Line by W. Greatbach, and View of Combe Florey Rectory, Somerset. Square crown Svo. 21s. cloth; 30s. caif extra, by Haydny.—Or in 3 vols. Svo. with Portrait, 36s. cloth.

## SMITH.—ELEMENTARY SKETCHES OF MORAL PHILO-

SOPHY, delivered at the Royal Institution in the Yeara 1804, 1805, and 1806. By the late Rev. Sydney Smith, M.A. With an introductory Letter to Mrs. Sydney Smith, by the late Lord Jeffrey. Second Edition. 800.122.cloth.

Original Text; but those he read sloud. By T. Smirke, etc. Svo. 21s.

3

ty OF THE BRITISH riptions of about Sixty te, founded on the best ctors, etc. of the Parliage Sheet of the Ordnance ral View of the Resources of certain Results of the on's New General Gaset-

wenty-two Monthly Parts,

URCH OF ROME, vard John Shepherd, A.M.,

s Clubs, and Observations to t, Cassinn, Ecarte, Cribbage, re added, Precepts for Tyros

Traths," "The Business of

E TRUTHS.
The Business of Life," etc.

enry Wills; and Twelve fine lck Tayler. Crown 8vo. 15s.

price One Shilling.

LLURGY. Third Edition, revised, cornerous Woodcuts. Post 870.

MITH. cributions to the Edinburgh ralt by E. U. Eddis, engraved Somerset. Square crown Svo. Portrait, 36s. cloth.

MORAL PHILO-4, 1805, and 1806. By the late lrs. Sydney Smith, by the late SMITH.—THE VOYAGE AND SHIPWRECK OF ST. PAUL: with Dissertations on the Sources of the Writings of St. Luke, and the Ships and Navigation of the Ancients. By James Smith, Esq. of Jordanhill, F.R.S. etc. With Illustrative Views, Charts, and Woodcuts. 870. 14s. cloth.

SMITH .- TASSO'S JERUSALEM DELIVERED. Translated, in the Metre of the Original, by the Rev. Charles Lesingham Smith, M.A., late Fellow and Mathematical Lecturer of Christ's College, Cambridge, 2 vola, fcap, 8vo. 12s.

SNOW.—VOYAGE OF THE PRINCE ALBERT IN SEARCH
OF SIR JOHN FRANKLIN. A Narrative of Every-day Life in the Arctle Seas. By W.
Parker Suow. With a Chart, and 4 Illustrations printed in colours. Post 8vo. 12s. cluth.

THE LIFE AND CORRESPONDENCE OF THE LATE ROBERT SOUTHEY. Edited by his Son, the Rev. Charles Cuthbert Southey, M.A. Vicar of Ardleigh. With numerous Portraits; and Six Landscape Illustrations from Designs by W. Westall, A.R.A. 6 vols. post 8vo. 63s. cloth.

. \* Each of the Six Volumes may be had separately, price Half-a-Guinea.

"A work which, even in this oge of literary plenty, will long stand unrivalled for the deeply interesting character of its contents; whether we have regard to the sana whose history it relates, and whose innermost thoughts are laid open to us, or to the various important subjects upon which his capacious mind was constantly exercised." John Buli.

SOUTHEY'S COMMON-PLACE BOOKS.

THE COMMON-PLACE BOOKS of the late Robert Sonthey. Comprising—1. Choice Passages: With Collections for the History of Manners and Literature in England; 2. Special Collections on various Historical and Theological Subjects; 3. Analytical Readings in various branches of Literature; and 4. Original Memoranda, Literary and Miscellaneous. Edited by Mr. Southey's Son-in-Law, the Rev. John Wood Warter, B.D. 4 vols. square grown 8vo. 3l. Ba. cloth. crown Svo. 37, 18s, cloth

•a• Each Series of Southey's Common-Place Books forms a distinct Volume, complete in Itaelf, and may be had separately as follows !—

FIRST SERIES-CHOICE PASSAGES, etc. Second Edition; with medallion Portrait.

SECOND SERIES-SPECIAL COLLECTIONS. Price 184.

THIRD SERIES-ANALYTICAL READINGS. One Guinea.

FOURTH SERIES-ORIGINAL MEMORANDA, etc. One Guinca.

SOUTHEY.—THE DOCTOR ETC.

By the late Robert Southey. Complete in One Volume. Edited by the Author's Son-in-Law, the Rev. John Wood Warter. With Portrait, Vignette Title-page, Bust of the Author, and Coloured Plate. New Edition. Square crown Syo. 21s. cloth.

SOUTHEY.—THE LIFE OF WESLEY,

And Rise and Progress and Methodism. By Robert Southey, Esq. LL.D. New Edition, with Notes by the late Samuel Taylor Colorlage, Esq., and Remarks on the Life and Character of John Wesley, by the late Alexander Knoz, Esq. Edited by the Rev. Charles Cuthbert Southey, M.A. 2 vols.8vo. with two Portraits, 11.8s. cloth.

ROBERT SOUTHEY'S COMPLETE POETICAL WORKS: Containing all the Author's last Introductions and Notes. Complete in One Volume, with Portrait and View of the Poet's Residence at Keawlek; uniform with Lord Byron's and Moore's Poetical Works. Medium 8vo.21s. cloth; 42s. bound in moroeco, in Hayday.—Or in 10 vols. foolscap 8vo; with Portrait and 19 Plates, 21.10s.; moroeco, 4t, 10s.

- SOUTHEY—SELECT WORKS OF THE BRITISH POETS,
  From Chauser to Lovelace inclusive. With Biographical Sketches by the late Robert
  Southey. Medium 870.307.cloth.
- SQUIER.—NICARAGUA; ITS PEOPLE, SCENERY, MONU-MENTS, AND THE PROPOSED INTEROCRANIC CANAL. By K. G. Squier, late Chargé d'Affaires of the United States to the Republics of Central Americs. With Nine Original Maps, Twenty-five Pistes printed in colours, and numerous Woodcut Illustrations. 2 vols. royal 870. 31s. 6d. cloth.
- STEEL'S SHIPMASTER'S ASSISTANT.

  Compiled for the use of Merchants, Owners and Masters of Shlos, Officers of Customs, and all Persons counceted with Shipping or Commerce; containing the Law and Local Regulations affecting the Ownership, Charge, and Management of Ships and their Cargoes; together with Notices of other Masters, and all necessary Information for Mariners. New Edition, rewritten throughout. Edited by Graham Willimore, Eaq. M.A. Barrister-at-Law; George Clements, of the Customs, London; and William Tate, anthor of "The Moderu Cambist." Sro. 25s. cloth; or 29s. bound.
- STEPHEN.—LECTURES ON THE HISTORY OF FRANCE.
  By the Right Honoursbie Sir James Stephen, K.C.B., LL.D., Professor of Modern History
  in the University of Cambridge. 2 vols. 8vo. 24s. cloth.
- STEPHEN -- ESSAYS IN ECCLESIASTICAL BIOGRAPHY.
  From The Edinburgh Review. By the Right Honourable Sir James Stephen, K.B., I.L.D.,
  Professor of Modern History In the University of Cambridge. Second Edition. 2 vols.
  870. 24s. cloth.
- STOW.—THE TRAINING SYSTEM, THE MORAL TRAINING SCHOOL, AND THE NORMAL SEMINARY. By David Stow, Eag., Honorary Secretary to the Glasgow Normal Free Seminary; author of "Aloral Training," etc. Eighth Edition, enlarged; with Peters and Woodcutz. Post 8vo. 6s. cloth.
- SWAIN.-ENGLISH MELODIES.

  By Charles Swain, author of "The Mind, and other Poems." Fcap. Svo. 6s. cloth; or bound in morocco, 12s.
- SYMONS.—THE MERCANTILE MARINE LAW.

  By Edward William Symons, Chief Clerk of the Thames Police Court. Fifth Edition, including the Act passed in 1851 to smend the Mercantile Marine Act of 1850, and the provisions of the New Act relating to the Merchant Semmen's Fand. 12mo. 5s. cioth.
- TATE. EXERCISES ON MECHANICS AND NATURAL PHILOSOPHY; or, an Easy introduction to Engineering. Containing various Applications of the Principle of Work: the Theory of the Steam-engine, with simple Mechanics; Theorems and Problems on accumulated Work, etc. New Edition. 12mu: 2x-cloth.
- KEY TO TATE'S EXERCISES ON MECHANICS AND NATURAL PHILOSOPHY. Containing full Solutions of all the unworked Examples and Problems. 12mo, with Diagrams, 3s. 6d. cloth.
- TATE.—ON THE STRENGTH OF MATERIALS:
  Containing various original and usefu? ?ori...!ze, specially applied to Tubular Bridges,
  Wrought from and Cast from Beams, Co. By Phonaus Tate, of Kneller Training Goliege,
  Twickenham; late Mathematical Professor and Lecturer on Chemistry in the National
  Society's Training College, Battersea; author of "Exercises on Mechanics and Natural
  Philosophy." Svo. 5s. 6d. cloth.

SH POETS, es by the late Robert

NERY, MONU-By E. G. Sunier, Inte al America. With Nine group Woodcut Illustra-

Officers of Costoms, and te Law and Local Regula-hips and their Cargoes; action for Mariners. New q. M.A. Barrister-at-Law; author of \*\* The Modern

Y OF FRANCE. ofessor of Modern History

BIOGRAPHY. mes Stephen, K.B., LL.D., Second Edition. 2 vols.

IORAL TRAINING e, Eaq., Honorary Secretary ling," etc. Eighth Edition,

cap. Svo. 6s, cloth; or bound

LAW. te Court. Fifth Edition. in-stine Act of 1850, and the fund. 12mo. 5s. cloth.

AND NATURAL ntaining various Applications th simple Mechanics; Theo-12mo. 2s. cloth.

ANICS AND NAhe unworked Examples and

RIALS: pplied to Tubular Bridges, if Kneller Training College, Chemistry in the National on Mechanics and Natural

THE TRAVELLER'S LIBRARY,
Published Monthly, and sold at One Shilling each Pert, is intended to comprise hooks of
valuable information and acknowledged ment, in a form adapted for reading while Traveling, and at the same time of a character that will render than worthy of preservation; but
the price of which has hitherto confined them within a comparatively narrow circle of
readers.

### The Arst Eighteen Parts comprises

- WARREN HASTINGS. By Thomas Bahington Macaulay. Reprinted from Mr. Macaulay's "Critical and Historical Essays." Price One Shilling.
- LORD CLIVE. By Thomas Babington Mseaulay. Reprinted from Mr. Macaulay's "Critical and Historical Essays." Price One Shilling.
- • Mr. Macaulay's Two Essays on Warren Hastings and Lord Clive may be had in One Volume, 16mo, price Half-a-Crown, cluth.
- LONDON IN 1850-51. By J. R. M'Culloch, Esq. Reprinted from Mr. M'Culloch's "Geographical Dictionary." Prico Oue Shilling.
- 4. SIR ROGER DE COVERLEY. From the "Spectator." With Notes and Illustrations by W. H. Wills. Price One Shilling.
- 5. WILLIAM PITT, EARL OF CHATHAM. By Thomas Babington Macaulay. Price One
- 6 and 7. Mr. S. LAING'S JOURNAL OF A RESIDENCE IN NORWAY during the Years 1834, 1835, and 1836. Two Parts, price One Shilling each; or in One Volume, 16mo, price Half-a-Crown, cloth.
- 8. "BANKE'S HISTORY OF THE POPES." And "GLADSTONE ON CHURCH AND STATE." By Thomas Bablugton Macaulay, Price One Shilling.
- \*.\* Mr. Macaulay's Four Essays on "William Pitt, Earl of Chatham." "Ranke's History of the Popes," and "Gladstone on Church and State," may be had in One Volume, 16mo, price Half-a-Crown, cloth.
- 9 and 10. A LADY'S VOYAGE ROUND THE WORLD. A condensed Translation from the German of Ida Pfeiffer, by Mrs. Percy Sinnett. In Two Parts, price One Shilling cach; or in One Volume, 16mo, price Half-ac-Grown, cloth.
- 11 and 12. EOTHEN; or, Traces of Travel brought Home from the East. A New Edition, in Two Parts, price Oue Shilling each; or in One Volume, 16mo, price Half-a-Crown, cloth.
- 13. "THE LIFE AND WRITINGS OF ADDISON." And HORACE WALPOLE. By Thomas Bahington Macaulay. Price One Shilling.
- 14 and 15. HUC'S TRAVELS IN TARTARY, THIBET, AND CHINA. A condensed Translation, by Mrs. Percy Sinnett, Two Parts, price One Shilling each; in One Volume, 16a10, price Hult-a-Crown, cloth.
- 16 and 17. HOLCROFT'S MEMOIRS, written by Illmself, and continued to his Death from his Diary, Notes, and other Papers. Two Parts, price One Shilling each; or in One Volume, 16mo, price Half-a-Crown, cloth.
- 18. LECTURES AND ADDRESSES. By the Earl of Carlisle. Price One Shilling.

## To be followed by-

- AFRICAN WANDERINGS; Or, an Expedition from Sennaar to Taka, Basa, and Benl-Amer: With a particular Giance at the Races of Bellad Sudan. By Ferdinand Werne, Author of "Expedition in Search of Sources of the White Nile." Translated from the German by J. R. Johnston. Forming Two Parts of the Traveller's Library. 16mo.
- SKETCHES IN CANADA, AND RAMBLES AMONG THE RED MEN. By Mrs. Jameson. Forming Two Parts of the Traveller's Library. 16mo.

TAYLER (REV. CHARLES B.)—MARGARET;
Or, the Pearl. By the Rev. Charles B. Tayler, M.A., author of "Lady Mary; or, Not of
the World;" etc. New Edition. Foolscap 8vo. 6s. cloth.

TAYLER (REV. CHARLES B.)—LADY MARY; OR, NOT OF THE WORLD. By the Rev. Charles B. Tayler, author of "Margaret, or the Pearl," etc. New Edition. Foolscap 8vo. with Frontispiece, 6s. 6d. cloth.

TAYLOR.—WESLEY AND METHODISM.

By Isasc Taylor, Author of "Natural History of Enthusiasm," etc. With a Portralt of Wesley, engraved by W. Grenthach. Post swo. Half-a-duinea, cloth.

"All the characteristics of early Methodism are analysed in the present volume with a discrimination, and described with a cirarness, such as we might expect from the philosophical and eloquent anthor of the Natural History of Enthusiann. . . . . . Of the Methodism of the eighteenth century, the corporeal part remains in the Writeyan Connexian, the soul of it, while partly animating that budy, was transfased into all Christian Churches. How that great movement became a starting-point in our modern history, and how it was the source of what is most characteristic of the present time, as contrasted with the corresponding period of last century, not in religion only, but in the general tone of national fedling, and manners, and literature, Mr. Toylor ably shows."

## TAYLOR.-LOYOLA: AND JESUITISM

In its Rudiments. By Isaac Taylor, author of "Natural Illstory of Enthusiasm." With medallion Portrait. Post 8vo. 10s. 6d. cloth.

## THIRLWALL.—THE HISTORY OF GREECE.

By the Right Rev. the Lord Bishop of St. David's, (the Rev. Connep Thirlwall). An improved Library Edition; with Maps. 8 vols. 41, 14c cloth.

. \* Also, an Edition in 8 vols. feup. 8vo. with Vignette Titles, 11.8s. cloth.

THIRLWALL'S GREECE, ABRIDGED BY DR. L. SCHMITZ.

A History of Gerece, from the Earliest Time to the Taking of Corinth by the Romana, B.C.

146, mainly based upon Bishop Thiriwall's History of Greece. By Dr. Leonhard Schmitz,

Fals.E., Rector of the High School of Edinburgh. Second Edition. 12mo. 7s. 6d. cloth.

## THOMSON'S SEASONS.

Edited by Bolton Corney, Esq. Hlustrated with Seventy-seven Designs drawn on Wood by the Members of the Etching Club. Engraved by Thompson and other eminent Engravers. Square crown Svo. uniform with Goldsmith's Poems illustrated by the Etching Club, 21s. cloth; bound in morocco, by Hayday, 56s.

THOMSON (JOHN).—TABLES OF INTEREST,

At Three, Four, Four-and-a-half, and Five per Cent., from One Pound to Ten Thousand,
and from One to Three Hundred and Sixty-five Days, in a regular progression of Single
Days; with interest at all the above lates, from One to Twelve Months, and from One to
Ten Years. Also, Tables shewing the Exchange on Bills, etc.etc. etc. By John Thomson,
Accountant. New Edition. 12no. 52. bound.

## THOMSON—SCHOOL CHEMISTRY;

Or Practical Ruddments of the Science, By Robert Dundas Thomson, M.D. Master in Sorgery in the University of Glasgow; Lecturer on Chemistry in the same University; and formerly in the Medical Service of the Honourable East India Company. Foolsesp 8vo. with Woodcuts, 7s. cloth.

## THE THUMB BIBLE;

Or, Verbum Semplternum. By J. Taylor. Being an Epitome of the Old and New Testaments in English Verse. New Kultion, printed from the Edition of 1693, by C. Whittingham, Chiewick. 64mo. 1s. 64, bound and clasped.

RY; OR, NOT OF largaret, or the Pearl, "etc.

etc. With a Portrait of

e present volume with a dis-pect from the philosophical Of the Methodism viegan Counceston; the soal Il Christian Churches. How history, and how it was the usted with the corresponding one of national feeling, and Literary Gazette.

tory of Enthusiasm." With

ECE. . Connop Thirlwall). An imte Titles, 11.8s. cloth.

DR. L. SCHMITZ.
I Corinth by the Romans, B.C.
By Dr. Leonhard Schmitz,
Edition. 12mo. 7s. 6d, cloth.

on Designs drawn on Wood by and other eminent Engravers. trated by the Etching Club,

REST, Due Pound to Ten Thousend, regular progression of Single rive Months, and from One to .ctc.etc. By John Thomson,

s Thomson, M.D. Master in in the same University; and its Company. Foolscap Sec.

of the Old and New Testa-tion of 1693, by C. Whitting.

TOMLINE (BISHOP).—AN INTRODUCTION TO THE STUDY OF THE BIBLE, Being the First Volume of the Riements of Christian Theology; containing Proofs of the Authenticity and Inspiration of the Holy Scriptures; a Summary of the History of the Jews, an Account of the Jewshi Sects 1 and a brief Statement of the Contents of the several Books of the Old Testament. By the late George Tomline, D.D.F.R.S. New Edition. Foolscap 800, 52, 64, e1oth.

TOOKE .- THE HISTORY OF PRICES;

With reference to the Causes of their principal Variations, from the year 1792 to the year 1847, inclusive. With a Sketch of the History of the Corn Trade in the last Two Genturies; a General Review of the Corrence Question; and Hemarks on the Operation of the Acts 7 & 8 Victoria, c. 32. By Thomas Tonke, Esq. F.R.S. 4vols. Svo. 34.6s, cloth.

TOWNSEND,-MODERN STATE TRIALS.

Revised and illustrated with Essays and Notes, by William Charles Townsend, Esq. M.A. Q.C., late Recorder of Macelesfield, 2 vols, 8vo. 30s. cloth.

"Mr. Townsend has done an acceptable service both to the legal profession and the public in forming this collection of some of the most important and interesting findicult proceedings which have ever been witheasted in English courts of furties... We need say to more to recommend the volumes of Mr. Townsend, which, whether as a record of precedents or a repertory of some of the most remarkable specimens of furensic cloquence, are equally useful."

Murning Chronicle.

TOWNSEND.—THE LIVES OF TWELVE EMINENT JUDGES OF THE LAST AND OF THE PRESENT CENTURY. By W. Charles Townsend, Esq., M.A.Q.C., late Recorder of Macelesfield. 2 vols. 8vo. 28s. cloth.

TURNER.—THE SACRED HISTORY OF THE WORLD,

Attempted to be Philosophically considered, in a Series of Letters to a Son. By Sharon Turner, F.S.A. and R.A.S.L. Eighth Edition, edited by the Rev. Sydney Turner. 3 vols. post Svo. 31a, 6d. cloth.

TURNER-THE HISTORY OF THE ANGLO-SAXONS,

From the Earliest Period to the Norman Conquest. By Sharon Turner, F.R.S. and R.A.S.L. The Seventh Edition (1852). 3 vols. 8vo. 36a. cloth.

\*. The test and notes of this edition have been carefully revised, and as many of the Author's later corrections and additions as appeared to have been intended and prepared by him for publication, have been introduced.

TURTON'S (DR.) MANUAL OF THE LAND AND FRESH WATER SHELLS OF THE BRITISH ISLANDS. A new Edition, thoroughly revised with Additions. By John Edward Gray. Post 8vo, with Woodents, and 12 coloured Plates 15th editions.

URE. — DICTIONARY OF ARTS, MANUFACTURES, AND MINES: Containing a clear Exposition of their Principles and Practice. By Andrew Ure, M.D. F.R.S. M.G.S. M.A.S. Lond., M. Acad. N.S. Philad., S. Ph. Soc. N. term. Hanov.; Buill, atc. etc. 3d Edition, corrected. Sov. with 1,241 Woodcuts. 501. cloth.

By the same Author,

SUPPLEMENT OF RECENT IMPROVEMENTS. 2d Edition. Svo. 14s. cloth.

WATERTON.—ESSAYS ON NATURAL HISTORY,

Chiefly Ornithology. By Charles Waterton, Esq., author of "Wanderlags In South America," With an Autobiography of the Actior, and Views of Walton Hall. New Editions, 2 vols, foolscap 8vo. 14s. 6d. cluth.

\*\* Separately-Vol. 1. (First Series), 8s.; Vol. II. (Second Series), 6s. 6d.

## ALARIC WATTS'S POETRY AND PAINTING.—LYRICS OF THE HEART; with other Poems. By Alaric A. Watts. With Forty-one highly snished Line Engravings, executed expressly for this work by the most eminent Painters and

In one Volume, square crown Svo. price 31s, 6d. boards, or 45s. bound in morocco by Hayday; Proof impressions, 83s. boards, --Pisin Proofs 41. Plates, demy 4to. (only 100 copies printed) 2f. 2s. in portfolio; india Proofs before letters, colombier 4to. (only 80 copies printed), 8t. 5s. in portfolio.

## WEBSTER.-AN ENCYCLOPÆDIA OF DOMESTIC ECONOMY:

Comprising such subjects as are most immediately connected with Housekeeping; as, the Construction of Domesile Edifices, with the Modes of Warming, Ventilating, and Lighting them—A Description of the ratious Artheles of Furniture, with the Nature of their Materials—Duties of Servants, etc. etc. By Thomas Webster, F.6.8., etc. etc.; assisted by the late Mire Parks. New Edition. 8yo. with nearly 1,000 Woodcuts, 50s. cloth.

### WHEATLEY.—THE ROD AND LINE:

Or, Practical Hints and Daluty Devices for the sure taking of Trout, Grayling, etc. By Hewett Wheatley, Esq., Senlor Angler. Fooiscap 8vo. with Nine coloured Plates, 10s. 6d.

## LADY WILLOUGHBY'S DIARY.

No much of the Diary of Ludy Will highly as relates to her Domestic History, and to the Eventful Reign of King Charles the First, the Protectorate, and the Hestoration (1633 to 1663). Printed, ornamented, and board in the style of the period to which The Diary refers. New Keltion; in Two Parts. Square toolscap Svo. Sr. each, boards; or 18r. each, bound in morocco by Hoyday.

## YOUATT .- THE HORSE.

By William Youatt. With a Treatise of Draught. A New Edition; with numerous Wood Engravings from Designs by William Harvey. 8vo. 10s. cloth.

\*.\* Mesers, Longman and Co.'s Edition should be ordered.

## YOUATT.—THE DOG.

By William Youatt. A New Edition; with numerous Wood Engravings from Designs by William Harvey. 8vo. 6s. cloth.

\*\* The above works, which were prepared under the superintendence of the Society for the Diffusion of Useful Knowledge, are now published by Mestra. Longman and Co., by assignment from Mr. Charles Knight, It is to be observed, that the edition of Mr. Yountt's book on the Horse which Mestrs, Longman and Co. have purchased from Mr. Knight, is that which must theroughly revised by the author, and thereby rendered in many respects a new work. The engraphings also were greatly improved. Buth works are the most complete treatities in the language on the Ristory, Structure, Diseases, and Management of the Animals of which they treat

ZINCKE.—SOME THOUGHTS ABOUT THE SCHOOL OF THE FUTURE; or, a Sketch of the Solution which Time appears to be preparing for the different Educational Questions of the Day. By the Rev. Foster Barham Zincke, Vicar of Wherstead, near lyawich. Post 8vo. 7s. cloth

"We have no space to devote to the nature of the alteration which the author proposes to make in the subjects of instruction and in the manner of teaching. On this point and on various others, such as the effects which would be likely to be produced by the establishment of a system of this nature, we must refer to the treatise. We would only add, in conclusion, that it contains a masterly analysts of the errors, the short-comings, and the mischely of our present state with regard to education, and the admirable suggestions as to the practicability of the establishment in the place of a system which may be productive of invalculable briefit to the coming generation."

Daily News.

### ZUMPT.—A GRAMMAR OF THE LATIN LANGUAGE.

By C. G. Zumpt, Ph. D. Professor in the University, and Memher of the Royal Academy of Berlin. Translated from the 9th Edition of the original, and adapted to the use of English Students, by Leonhard Schmitz, Ph. D., Rector of the High School of Ediphurgh; with numerous Additions and Corrections by the Author. New Edition. 8vo.14s.eloth.

Murch 31, 1852.

MAN AND Co.

PAINTING.—LYRICS OF atts. With Forty-one highly finished by the most eminent Painters and

or 45s. bound in morocco by Haydaya , demy 4to. (unly 100 copies printed) s 4to. (only 50 cupies printed), 5f. 5s.

DOMESTIC ECONOMY: connected with Housekeeping; as, odes of Warming, Ventilating, and of Furniture, with the Nature of their Wehater, F.G.S., ctc.; assisted arly 1,000 Woodcuts, 50s. cioth.

C; taking of Tront, Grayling, etc. By with Nine coloured Plates, 10s. od.

o her Domestle History, and to the torate, and the Restoration (1635 to the period to which The Diary refers, each, hourds; or 18s. each, bound

New Edition; with numerous Wood coloth.

should be ordered.

Wood Engravings from Designs by perintendence of the Society for the esset. Longman and Co., by assign-the edition of Mr. Yount's book on frow Mr. Kright, is that which west in sonny respects a new work. The e the most complete treatises in the ement of the Animals of which they

T THE SCHOOL OF

lime appears to be preparing for the ev. Foster Barham Zlucke, Vicar of ration which the author proposes to fleuching. On this point and on be produced by the establishment of We would only add, in conclusion, t-comings, and the mischiefs of our suggestions as to the practicolity productive of incularishie benefit Daily News.

IN LANGUAGE.

d Member of the Boyal Academy of I, and adapted to the use of English 2 High School of Edinburgh; with few Edition. 8vo.14s.cloth.

March 31, 1852.

, Paternoster Row.

