THE

CANADAS:

COMPREHENDING

Topographical Information

CONCERNING THE QUALITY OF THE LAND, IN DIFFERENT DISTRICTS; AND THE FULLEST GENERAL INFORMATION:

FOR THE USE OF

EMIGRANTS AND CAPITALISTS.

COMPILED

FROM ORIGINAL DOCUMENTS FURNISHED

BY JOHN GALT, Esq.,

Late of the Canada Company, and of the British American Land Association.


SECOND EDITION.

LONDON:

PUBLISHED BY EFFINGHAM WILSON,

ROYAL EXCHANGE.

1836.



JOHN GALT, Esq. F.R.S.

&c. &c. &c.

DEAR SIR,

ł

INDEPENDENT of any consideration of the assistance you have afforded me in the present compilation, and of the feelings of private friendship, it is proper that a work of this kind should be inscribed to you, from the services you are known to have rendered to Canadian Colonization. Of the extent and value of those services—services which will hereafter connect your name with the history of this interesting colony, —it is to be hoped, for your own sake, that the public at home may yet become as fully aware, as the settlers are in those parts of the province where the effects of them are more particularly felt.

Colonization, as a means of relief to an overpopulated mother country, has of late assumed an importance which every year seems to augment. To have formed associate bodies for the efficient pro-

TO

DEDICATION.

motion of such an object; and to have laid down and brought into operation principles of management, for the settlement of large tracts of wilderness country, the soundness and liberality of which, as connected with prosperity, have been amply proved by experience,—are public services deserving a praise, that well may be put in honourable competition with an extended literary fame.

That your known talents for business and public undertakings, may yet be attended with some measure of reward to yourself, is the earnest wish of

Dear Sir,

Yours most sincerely,

ANDREW PICKEN.

Regent's Park, East, 16th May, 1832. THIS boo confidence for himsel work, in document country. offer some tion, but the reade has been Indeed, h stances, o the gover the inform fortunate a been withi

iv

ADVERTISEMENT.

id >r v,

t

THIS book is presented to the public with great confidence by the compiler. He claims no merit for himself, but it will be difficult to find a recent work, in which so many official and authentic documents are brought together respecting any The size of the work may seem to country. offer something like a contradiction to this assertion, but a very cursory inspection will convince the reader, that the materials from which it has been compiled are of no ordinary stamp. Indeed, had it not been owing to the circumstances, of two great public bodies, as well as the government, being interested in collecting the information, which the compiler has been so fortunate as to obtain access to, it could not have been within the means of an individual to accu-

ADVERTISEMENT.

mulate such a variety of important and, to emigrants, necessary knowledge.

In addition to the valuable papers and reports to which reference has been made, and the numerous publications quoted in the course of the compilation, the compiler has great pleasure in acknowledging his obligations to private sources, and, besides Mr. Galt, particularly to Nathaniel Gould, Esq., Deputy Governor of the British American Land Company, for the use of his very shrewd and interesting remarks in the notes which he made in his travels in the two Canadas.

The Huron Tract, in the Upper Province, having lately been strongly recommended as an advantageous spot for settlement, the compiler applied to the Canada Company for access to a Report of an Inspection of great part of it made by their order, as he is informed, and transmitted to them; but for some unassigned reason the Directors declined allowing a sight of any documents which they had not themselves printed. INTRODUCT Topograph PART PART Travelling PART PART PART General Co Commission

Appendix

vi

CONTENTS.

INTRODUCTION	F	Page
Topographical Sketches: -		
PART ILower Canada		. 39
PART IIUpper Canada		. 109
Travelling to the Canadas :		
PART IThe St. Lawrence .		. 203
PART II.—By New York, Albany, &c.		. 225
PART III.—Expenses, Distances, &c.		. 250
General Considerations for Colonists, &c.	•	. 287
Commissioner's Report	•	. 296
Appendix	•	. i

3

ni-

'ts

r-

le

n

s, 2

h

7 1

,

The subje and all the circumstar of increase The emplo ment of la overpeople struggling manufactui turn; all a that grow c fore to be easily satisf in times lik nesses and of individu: As the

classes by merely as a and extends begin to en pects of the for industry tling there

THE subject of emigration, or rather colonization. and all the enquiries connected with it, is, from the circumstances of the country at home, becoming daily of increased interest to all classes of the community. The employment of capital, not less than the employment of labour; the relief of distressed trades, of overpeopled districts, of individuals and their families struggling vainly without hope, and of overflowing manufactures seeking a market and a beneficial return : all are connected with it, and with the effects that grow out of it in a new country. It is not therefore to be wondered at, that the public should not be easily satisfied in their enquiries upon a subject, which, in times like the present, comes so home to the businesses and bosoms of a large and enterprising class of individuals.

As the interest of the subject rises above those classes by whom it has hitherto been looked upon merely as an ultimate relief from pressing distress, and extends to persons in better circumstances, who begin to enquire carefully into the state and prospects of those new countries, which open such a field for industry or adventure,—either with ideas of settling there themselves, or with a view to the profit-

В

able investment of capital in connexion with colonial companies formed at home,-a species of information comes to be required, more particular and authentic than the hasty opinions of publishing travellers, or the brief reports of settlers in the woods. In order as much as possible to meet this object, and yet to confine the information given to a price that shall be within the reach of the ordinary emigrant, the present has been undertaken; upon the plan of selecting, compiling, and condensing, from every source deemed authentic, all the practical information and accredited opinion, which has been given upon the whole subject, both in evidence before the Committees of the House of Commons, and in every other shape in which that information seems to be worthy of entire reliance. In this point of view, a large portion of the present compilation has been devoted to condensed topographical sketches of as much of Lower and Upper Canada, as seemed to commend themselves to the enquiries of proposed settlers, or purchasers of land, either at home or in the colonies, -a species of information, which appeared to the editor to be of the first importance, both for general and particular guidance. In compiling this part of the present publication, the compiler has, in reference to Lower Canada, made free use of the valuable topographical dictionary contained in the large work of Colonel Bouchette, the able and indefatigable Surveyor-general; and upon the upper province, particularly that where the lands belonging to the Canada

Company is indebt other do some of them. Г comprehe as prospe the arran document opinions, municativ accuracy and powe eulogium ment or c from auth sary, or 1 themselve densed a tended to that shou proceedin observatio Confini from the nions in th seriously t matter of (however, v rule, whic

mial

tion

ntic

, or ·der

; to

nall

the

se-

rce

nd

he

ner

1V

ze

ed

h

d

r

5,

e

Company are situated, and the contiguous parts, he is indebted to original reports of inspections, and other documents, kindly furnished him by Mr. Galt, some of which he has given verbatim as he received them. The intelligent reader who is disposed to look comprehensively at a subject of such present as well as prospective importance, may also observe, that in the arrangement of his facts and the selection of his documents, as well as the correction of many vague opinions, he has been largely indebted to the communicative industry of the latter gentleman, whose accuracy of knowledge of Canadian colonization, and power of observation upon all its details, need no eulogium in this place. Upon all matters of statement or calculation, the editor has uniformly spoken from authority where compression was deemed necessary, or rather has preferred giving the documents themselves wherever they seemed sufficiently condensed and general for a popular publication, intended to comprehend as much matter as possible, that should be merely useful. Before, however, proceeding to the usual particulars, a few general observations will naturally be expected.

Confining, for the present, the field of emigration from the United Kingdom to his Majesty's dominions in the two Canadas, what sort of persons should seriously think of so important a step, has often been matter of considerable discussion. Upon this subject, however, we are furnished by nature with one general rule, which, unhappily for this country, is becoming

в 2

daily and imperatively more extensively applicable; namely, the great rule of necessity, which to minds of any decision, placed in circumstances but too common, soon precludes all controversy. It is the feeling of the necessity of the case, arising from a fair view of a man's situation and prospects in the old country,-that is, in general, that impelling principle of self-preservation, which is too powerful to admit of long deliberation, or a plain question between subsistence and want,-which is not only the speediest decider between a balance of evils, but which, in its operations in new circumstances, is the best stimulant to exertion, and the surest safeguard of success. This great law of the natural sense, is now fast beginning to apply, not only to the peasant and the artizan, who in too many cases see nought before them in this densely-populated country, but the melancholy consummation of the parish work-house, and the pauper's grave, but, to a vast number who have been otherwise situated, on whom the crowded mart of overdriven industry of all sorts, has shut every door of decent employment at home, and left them no choice between personal labour, of an unwonted species, in another land, with a view to an ultimate independence, and the last state of degradation and misery where they are; with the bitter aggravation, in such an alternative, of being perfectly unable to help themselves. This rule of necessity, naturally divides itself among three classes, all of whom feel it equally urgent, but not with the same degree of hope in reference to emigration.

The fir who, as 1 of the sca to any sp by physic as far as i be the firs sons is ret destitution their nun objects of The opera ought to orders, by labour be families fi a new cou conveyanc labour ma Upon tl Commons. their Third tinction, w well upon himself to cenary age interested i tinction is The former

đ

ble;

s of

omeel-

fair

old

ple

of

ist-

est

its

IU-

35.

nti-

m

ly

16

e

t

y

1

The first and most numerous is composed of those, who, as mere labourers, and standing at the bottom of the scale of society at home, would be happy to go to any spot, where they could procure a subsistence by physical exertion. Though there is no doubt that, as far as individuals are concerned, this class ought to be the first to emigrate, yet the situation of such persons is rendered so completely helpless, by their entire destitution, and so formidable even to a colony from their numbers, that they become more the proper objects of the care of others than of themelves *. The operation of the feeling of necessity itself, then, ought to be checked, in reference to the helpless orders, by such regulations, even in the supply of labour beyond the Atlantic, as may prevent destitute families from throwing themselves in shoals upon a new country, without even the means of their own conveyance to those inland settlements where their labour may procure them present subsistence.

Upon this subject, the Committee of the House of Commons, in the course of their enquiries, make in their Third Report a very important and obvious distinction, which ought to be impressed at home, as well upon the poor man himself, before he suffers himself to be decoyed on board ship by low and mercenary agents, as upon bodies of individuals who are interested in the removal of the helpless. This distinction is, between Emigration and Colonization. The former in its simple sense, is mere change of

* See paper A, in the Appendix.

place, whereas colonization in all its consequences ought to be the real and only object of the removal from the old country; for, as the Report expresses it, were the Government at home, or parishes for their own relief, to transfer men to the Canadas who have not the means of becoming industrious colonists, such would only have the effect of a bridge thrown across the Atlantic, for thousands to hasten to the other side to glut the market for labour, extensive as it is-to embarrass the frontier towns, as has already been done, with the starving poor of the old country; while the victims of ignorance themselves, unable to proceed to where their labour was available, were left to die in the wilderness. It is therefore a general rule, applying most of all to that class which is strongest goaded by necessity, that no man ought to leave the old country, without the means, not only of paying his passage to the Canadian shores, but of subsisting until he reaches the settlements up the country, where he may be enabled to commence actual colonization, in its simplest form, by the disposal and exertion of his own labour *.

To the second, and a better class of persons, at least in reference to intelligence and handicraft acquirement, namely, men reared to manufactures of all sorts, who cannot procure employment at home, there is no rule will apply so generally as the great rule of *necessity* in favour of emigration; if such persons

* For further opinion upon the emigration of this class, see paper B, in the Appendix.

can only s they reach labour. S as to the to sedenta where the this occas spite of the step, this

> If the e sedentary generally satisfactio mittee of 1 referred to distress. caused the themselve of associa which the Governme were exan the anxiet were enha from those settled the formerly some time substance questions

es?

ral

it,

eir

ve

h

SS

le

0

n

0

t

3

can only save or procure the means of support until they reach the place where they can be paid for their labour. Some controversy having been maintained as to the rationality of advising persons, accustomed to sedentary and in-door employments at home, to go where they shall be set to chop trees in the woods, and this occasioning many to waver in their resolves, in spite of the strongest feelings of the *necessity* of the step, this subject may require a few further remarks.

If the experience of persons who have followed the sedentary employment of weaving may be taken as generally applicable on this point, we have the fullest satisfaction in the evidence given before the Committee of the House of Commons, in the Report just referred to. In the year 1827, during a time of great distress, the urgency of their circumstances had caused the weavers of the West of Scotland to form themselves into numerous societies, for the promotion of associated plans of emigration, in connexion with which they earnestly applied for the assistance of Government. On this occasion, delegates from them were examined before the Committee, and stated, that the anxieties of the weavers to emigrate to Canada were enhanced by the favourable reports daily received from those of their own class who had already been settled there. Various letters from persons who had formerly been weavers, but who had emigrated for some time, were laid before the Committee; but the substance of them will best appear in the following questions and their answers.-(Vide Examination of

8

John Tait.—Third Report, Minutes of Evidence, p. 106.)

' Are the weavers aware of the nature of the labour of a new settler ??'

'They are perfectly aware of the great hardships they must encounter in the first two or three years.'

' Do you think they will make good fellers of heavy wood, and that they will be able to stump up roots and clear land ?'

'A good many of them have been accustomed to out-door labour; and during last summer a good number were employed in breaking stones—a species of labour harder than that of felling trees; and if they can exert themselves in one way, they will do it in another.'

The editor of a Glasgow newspaper examined.—(*Ib.* p. 90.)

' Have you any knowledge as to the state of those parties now in Canada?'

' I have; I know that many who went over to Canada, in a state of utter destitution, in 1820, are now in a state of comparative happiness; many of them have written to their friends desirous of coming over, telling them that they certainly encountered great hardships for eighteen or twenty months, but that after that time they found that their situation got progressively better, and that they would gladly endure five times the amount of hardship, in order to be placed in the situation in which they now are.' As the perior cla who shou and is mo habits, as piness, w resulting many min

> * And e sure of the : gener rule suff ant to of ' e count r igistrate (given to the a time of th who had li were reduce common la drudgery s arises very 1 which tends of all man adds,-' I a and will pre as well as the present ence drawn teresting, ai that when a parents and we appear a work-hou of the Con class of pa

ce.

ur

)8

of

p

in the second second second second

As the subject is raised to apply to a third, and superior class at home, the answer to the question of *who should emigrate*? becomes more complicated, and is more involved in considerations of acquired habits, associations, and mental wants affecting happiness, which only the strong feeling of *necessity*, resulting from an appalling balance of evils, can in many minds overcome *.

* And et the feeling of necessity itself, arising from the pressure of the severest distress, though affording, perhaps, the best gener rule for the expediency of emigration, has not always been sufficient to overcome the prejudices entertained in some parts of ' e country against the step. It appears by the evidence of a r gistrate of the county of Nottingham, (the Rev. Mr. Beechey,) given to the Committee before mentioned, that in 1819, during a time of the severest distress, ' many artificers in those days, who had lived in absolute luxury and comparative affluence, were reduced to such an abject situation that they worked as common labourers for tenpence a-day, and submitted to this drudgery sooner than accept colonization." This prejudice arises very much, however, from the operation of the poor-laws, which tends gradually to degrade the poor, and deprive them of all manly spirit and self-dependence. The same witness adds,---- ' am also of opinion that the same feeling still exists, and will probably prevail in other places where the poor know as well as they do in Nottinghamshire that they are, under the present laws, entitled to parochial support." The inference drawn by this intelligent philanthropist is still more interesting, and illustrative of human nature. 'I think,' he adds, that when a family becomes actually pauperised, both in the parents and in their progeny, which is constantly the case, we appear in our legislation to want some provision beyond a work-house, or a prison; and I leave it to the judgment of the Committee to consider whether there may not be a class of paupers to whom colonization might be proposed,

To the mere agriculturist, who is accustomed to farming employment at home, and has some means left to prosecute his fortune, colonization in Canada is more a matter of choice and speculation ; and, when adopted, will well repay the industrious and enterprising emigrant. The man, however, whose habits are to be broke up, and whose pursuits are to suffer a total change by such a step, yet who is goaded on by the strong hand of necessity, will find, from the reports of all men who have tried it, that the first hardships of making a settlement, in a country which presents such an inexhaustible field of exertion and enterprise as Canada, is as nothing compared to the appalling prospects, particularly for large families, that await the declining and the friendless in an overpopulated country.

Upon a subject of this kind, however, which applies to men of broken fortunes or narrow means at home, and refers to habits of mind and disposition as various as the features of the face, opinion will of course be as various and it will be difficult to point out any general rule upon the subject; unless the

accompanied with a condition, that, if rejected, these paupers should not become in future entitled to parochial relief.'----(Vide Minutes of Evidence, &c., Third Report, p. 401.) It should be added, however, that the colonization, against which the Nottingham artificers entertained such prejudices, was that to the Cape of Good Hope,--Canada not being then so well known and appreciated as a field for emigration. A few, however, did consent to go; and, after being supplied with every necessary, were shipped to Algoa bay. The result is well known. feeling of is sufficien undertaki vering ind operation, pendence, have been ment at he gration, a is one of therefore, its own co minds, the prospectiv itself an e ject of m these latte and hara following preliminar by the sc celebrated whose ex well entitl ject. · It is a

says he, labour, to ground in protected

to

ns is

en

r-

ts

r

e

t

feeling of necessity itself, in a mind of some decision, is sufficiently strong to overcome all obstacles to the undertaking, and a resolute self-denial and persevering industry in the execution, comes into active operation, to ensure ultimate comfort and independence, as it no doubt will do. As to persons who have been accustomed to city comforts and city excitement at home, the question of the expediency of emigration, as far as their own feelings are concerned, is one of the mind, still more than even the habits; therefore, the mind itself is the most competent, from its own consciousness, to give the answer. To some minds, the mere feeling of conscious prosperity and prospective independence, is sufficient to make labour itself an enjoyment, and petty inconveniences a subject of mirth rather than spleen; while to others, these latter things are subjects of constant murmur and harassment. Upon this point we have the following opinion, in reference even to the greatest preliminary hardships of the worst provided settlers, by the son of the well-known Colonel Talbot, the celebrated colonizer on lake Erie, Upper Canada, whose experience and opportunities of observation well entitle him to be heard on any part of this snbject.

'It is a grievance of no inconsiderable magnitude,' says he, 'to be compelled, after a day of severe labour, to stretch one's weary limbs on the bare ground in the cold month of November, and to be protected from the "fierce North-wind, with his

airy forces," and from the chilling frost, only by a miserable hut, with a fire sufficiently near it to counteract, in some degree, their benumbing effects. But the hope of independence is sufficient to sustain the mind under privations still greater than these; and he, who can bring himself to think, when lying down to rest on the bare earth, that the day is not far distant when he may happily repose on a more inviting couch, without one anxious thought respecting the future prospects of himself and his family, regards these transient sufferings with a kind of feeling nearly allied to actual pleasure. He sees the time fast approaching, when the wilderness to him shall be "a fruitful field, and the desert shall blossom as the rose;"-when the productive soil shall gratefully yield an ample reward to his toils;-and when the hardships of his situation shall, by the blessing of heaven on his exertions, gradually disappear, and leave him in possession of health, plenty, and independence. While indulging in such pleasing visions, the wooden pillow of a new and industrious settler becomes softer than bolsters of down, and his solitary blanket feels more comfortable that sheets of Holland *.'

These considerations will apply well to the feelings a still better class of persons, whom the vicissitudes of life in this commercial country are daily reducing to circumstances and prospects, which they and their families well may look upon with dismay.

* Talbot's Five Years' Residence in the Canadas, vol. i. p. 118.

To such i their own avoided 1 short, the respect to ficial life, proud min in its mos deep dete gent oper hide their mit to co rounds th further g galling, a promise, mined m to begin which ca triumph (of person gart desi and abus misfortur unbroker the best : It is f possessir prise and cannot n

by

to

ts.

in ;

g

t

e

To such individuals, the prospect of losing caste in their own country, of descending beneath and being avoided by their former equals; of incurring, in short, the common consequences of misfortune, in respect to social intercourse and estimation in artificial life,—presents often an evil more terrible to a proud mind than the want of bread itself; and rouses, in its most imperative form, the high resolves and deep determination which grow out of the most urgent operation of the great principle of necessity. To hide their heads in the wilderness, therefore, and submit to contend with the evils with which Nature surrounds the first intruder upon her domain, rather than further grapple with ills that seem more intensely galling, and are certainly mixed with less ultimate promise, has been the resolve of not a few determined minds, and, where there are any means left to begin the world on the other side, is a disposition which can hardly miss the reward of activity, and the triumph of its own perseverance. These are the sort of persons whom the late clever engineer Mactaggart designates as those who have been 'badgered and abused' at home, but who, in spite of all their misfortunes, having a little cash left, if their minds are unbroken and their frames healthy, make, after all, the best settlers in Canada.

It is for persons of this sort, as well as all who, possessing intelligence and minds disposed to enterprise and activity, with some little substance that they cannot make a safe or hopeful use of at home, that

we more particularly design the information and opinion collected or condensed in the following pages. These we give as far as convenient in different shapes, that individuals may be better enabled to form a judgment, both as to the difficulties to be encountered, and the nature and extent of the promised advantages. Particulars as to these, however, will be more fully given in the latter part of the volume, and in the shape of statement or quotation in the Appendix. As the evils of home to the better classes of whom we have been speaking, are chiefly those of the mind and habits, including the incessant cares, fears, despondency, and harassment, which are incident to a life of narrow circumstances, or commercial vicissitude; the evils to be endured in such a place as the Canadas, after the first difficulties are surmounted, seem chiefly to assume the shapes of mental and social privation, with unwonted field employment, and in general a certain rudeness and rusticity, as well as loneliness of life, to which some minds take with tolerable facility, while others never can thoroughly bend into it. To these last, therefore, the occupations, as well as the rewards of colonization, only gives them a new modification of that constitutional discontent, which to many is the common burden and curse of existence. But this disposition, however common, is very different from the clearheaded, à priori perception, manly resolution, and heroic perseverance of stronger minds, which, in cases such as that of Mr. Philemon Wright, the American,

(see Apper Highland hundred ot the foundat To perse a great de time of life most impo craft class putting for of a new to themse a gamblei young and fate amor around hi prize that than beta nature of almost pre classes of from disa rational en last that it The ne: portance i growing f is not a n has to sol Unless, th

and

ing lif-

led

be

0-

er,

he

in

er

y

t

e

(see Appendix,) Colonel Talbot, on lake Erie, the Highland Chieftain M'Nab, on the Ottawa, and a hundred others now prospering in Canada, have been the foundation of such marked colonizing success.

To persons to whom colonization in Canada is, to a great degree, matter of choice, the consideration of time of life is, by all writers, allowed to be one of the most important. Were young men of the handicraft class more generally to train themselves for putting forth their exertions in the extensive field of a new country, much misery would be saved to themselves and their descendants. But man is a gambler in his own fortune; and, while life is young and hope is fresh, he would rather take his fate among the vast array of blanks that appear around him, for the barest chance of the solitary prize that occasionally turns up to his competitors, than betake himself to a country where the very nature of things makes the advantages sure, and almost present. So it is with persons in the better classes of life,-buoyed up by hope, they struggle on from disappointment to disappointment, until the rational emigrant who has gone before, tells him at last that it is now too late.

The next common consideration of the highest importance is, with reference to making provisions for growing families. At home, every one knows, there is not a more difficult problem that an anxious parent has to solve, than, what he is to dowith his children?-Unless, then, he possesses some peculiar advantages

for placing them eligibly in the world, few contemplations can be more melancholy than their probable career, left to struggle with the overwhelming competitions of overpeopled society. It is these considerations that often make the elderly parent seek an asylum for himself, and a field for the independence of his family, among the echoing forests of the Canadian wilderness.

To all these classes, however, and particularly to a restless scheming sort of men who have dabbled in many of the artificial employments of the old country, it is important to observe, that while in England there is an endless variety of profession and occupation, in Canada there is, properly speaking, only one; or at least, that, excepting for a few of the simplest artisan employments, farming, and farming only, should be looked to as the staple profession of all who mean to emigrate. The plans and enterprises that are connected with farming, and the raising of a new settlement, will always commend themselves to an active mind, but they bear no proportion to the staple concerns of the clearing of land and the raising of produce, to which a steady and rational mind ought to give its first attention. Though the various shades of folly, as to emigration, that grow out of the vices and discontents of an old country, ought to be discouraged, both as to their wild plans and extravagant hopes, yet it seems, after all, to be a general rule, in respect to this interesting field of human exertion, that any, or 'every individual,' as Howison

expresses it, ance and ind

' Mechani fail to do we ployed in cle a little^{*} mone they likewise improve their ing utensils a

The sort o by the Canac in which the to be more where there : of almost al carpenters, coopers, mil wages, and adds the Co fidence to ar may save en land themsel With resp merely cleve

> * Howison's description of Andrew Gimle vol. iii. p. 31 an interesting a and his associate expense of the

expresses it, ' who to youth and health joins perseverance and industry, will eventually prosper.'

'Mechanics,' adds the same observer, 'cannot fail to do well in Upper Canada; for, when not employed in clearing lands, they will find it easy to gain a little money by working at their professions; and they likewise have the advantage of being able to improve their dwelling-houses, and repair their farming utensils at no expense *.'

The sort of mechanics recommended for emigration by the Canada Company,—even to Upper Canada, in which the wants of the population may be supposed to be more limited than in the Lower Province, where there are several cities—are 'working artisans of almost all descriptions, particularly blacksmiths, carpenters, bricklayers, and plasterers; masons, coopers, millwrights, and wheelwrights, get high wages, and are much wanted.' 'Industrious men,' adds the Company, ' may look forward with confidence to an improvement in their situation, as they may save enough out of one season's work, to buy land themselves, in settled townships.'

With respect, however, to another shade of the merely clever classes, the opinion of Mr. Talbot,

* Howison's Upper Canada, p. 239. See also an excellent description of the proceedings of a new settlement, and of Andrew Gimlet, a carpenter, in Mr. Galt's 'Bogle Corbet,' vol. iii. p. 31—142, &c. See in this book, Appendix Paper C, an interesting account of the early proceedings of Mr. Wright and his associates, in the township of Hull, published at the expense of the Legislative Assembly of Lower Canada.

С

able omnsic an ence Car to l in try, ind cualy the ng of ses a to he

ıg

ld

18

 \mathbf{f}

0

1-

ıl

n

n

em-

formerly quoted, is much to the point. He says, ' with respect to the emigration of young men of talent and enterprise, but of no particular profession, I think it my duty, most decidedly to urge upon their choice the preference that is due to the kingdoms of Europe, and especially to that of Great Britain. For they who imagine that any other part of Canada, than the cities of Montreal and Quebec, is favourable to their views of literary, scientific, or commercial advancement, are of all men the most dreadfully deluded. I have heard of many such persons, who have recently arrived in the province, and I feel sorry to say, that I am not able to mention a single exception in which they have not been compelled to resort to the use of the axe, or to some other office which they consider equally degrading*.'

Mr. Talbot's book, however, was published in 1824. since which the reader may allow for some slight degree of change.

Further, as a matter of choice and speculation, there is no class to whom colonization in the Canadas presents more manifest advantages than persons of small capital,—small, independent incomes, with large families, whom they are naturally anxious to see settled in life; particularly if such persons and their children are at all willing to engage heartily themselves in active employments, for the sake of freedom from despondency, and future comfort. Undoubtedly, to persons accustomed to 'artificial

* Five Year's Residence, vol. ii. p. 247.

circumstanc men, farmit many sacrif after all, fie are the ori man, and e life cannot the healthy period. In form testim the new cou who, with h settled in speaks as s met with. and under the step he person had trious turn, will soon be ' while in E went for foo British man respectabilit the necessar enabling me we can keep inconvenien and enjoy c pair of good

19

circumstances, and possessed of the feelings of gentlemen, farming occupations, in a new country, imply many sacrifices; yet, it ought to be recollected that, after all, field-labour, and the tilling of the ground, are the original and most natural employments of man, and even age and the fixed habits of artificial life cannot altogether destroy the relish with which the healthy mind returns to these, almost at any period. In confirmation of this, we have the uniform testimony of most travellers and residents in the new country, and the letter of a half-pay officer. who, with his family, had emigrated from Wales, and settled in Upper Canada, to Captain Basil Hall. speaks as strongly to the point, as any that we have met with. ' Even a person not brought up to labour. and under many disadvantages,' he recommends to the step he had himself taken; particularly, if the person had 'a good heart,' and was ' of an industrious turn, and will turn his hand to anything, he will soon better his situation. For example,' he adds. ' while in England, on half-pay, nearly all my income went for food ; here it nearly all goes for clothing of British manufacture. My family is supported with respectability and comfort, having abundance of all the necessaries of life within my farm, and my pay enabling me to supply all other requisites. Here we can keep the door of hospitality open without inconvenience, and find leisure to visit our friends. and enjoy ourselves in a pleasant way, keeping a pair of good horses, sleighs, &c. &c.

says, men ofeslpon ingireat part bec, :, or nost such nce, ieneen me g*.' 24.ght on, the lan es,)US nd ily ke rt.

ial

c 2

' Persons with families, as they have the most urgent reasons to migrate, so they will always make the best settlers. Their children can assist materially in the mode of farming pursued on wild land, and may do so without its being looked upon as a degradation. If they are well educated, there is little doubt of their advancement in the professions; and if not, they will be always sure of a provision by farming, as their parents may, with a moderate outlay, acquire property for them. As British goods of almost every description are now brought down to a moderate price, gentlemen coming out will do well not to stock themselves with more than they want for their own use, as they will find their money more useful than superfluous articles of any description; and such, with an income of from fifty to two hundred pounds a year, with prudence, may live in the most comfortable and respectable way here, being able, by means of a farm, to supply the table with abundance, and to enjoy themselves at their leisure, in as good society as can be found in most country towns in England. Indeed, were it not for the differences of fences, occasional dissight of old stumps, or dead standing trees, and now and then "I guess," a person in this neighbourhood can hardly fancy himself in a foreign country.

' It is a great error, and to be lamented, that most gentlemen from the old country, as the United Kingdom is called, bring too much of theirnative prejudices with them here; by which means, they often expe get into wholly fa such that originate. coming to customs o reserving established It should they settle near anothe as, by this be set in 1 much impo at hand a As land m price-seve in,-it will person with ments, or o many difficu in Hall's N · A settle

to the same have an inc getting on the full deter and purpose and houseke

often expend much money uselessly, and frequently get into difficulties; and I have known some wholly fail from such imprudence. It is from such that unfavourable accounts of this country originate. I think it should be a rule for persons coming to a new country, always first to follow the customs of that country as closely as possible, reserving their improvements till they get firmly established, and see good reason to apply them. It should generally be an object for gentlemen, if they settle in new townships, to endeavour to get near another, or others, of character, already settled; as, by this means they will have a good chance to be set in the right way, and thereby saved from much imposition, besides the pleasure of having at hand a friend, and society suited to their taste. As land may be bought at very easy rates and price-seven, and even ten years, allowed to pay it in,—it will be preferable for a gentleman, or any person with small means, to purchase near settlements, or on main roads, as they will thereby avoid many difficulties I had to contend with.'-Letter, &c. in Hall's North America, vol. i. pp. 333 to 335.

'A settler in this country,' says another, writing to the same intelligent traveller, 'though he may have an income, must do all he can to assist in getting on the work; and he must come here with the full determination to become a farmer to all intents and purposes. The lady must be a good economist and housekeeper; and if she is willing, contented,

most make nateland. as a re is ons; ision erate itish ught out han heir any fifty nay vav the at in not of ind od ost ed

ve

ey

and reasonable, she will have it in her power to save her husband many an hour of anxiety and pain.

'Try to surmount all difficulties; and as there is always constant employment for both head and hands, never for a moment let your mind dwell on your apparent unpleasant situation; look forward with hope, and all will go on well, no danger.'-*Ib.* p. 320.

'Half-pay officers under field rank,' Mr. Talbot also says, 'who have large families and are chiefly dependent on their pay for their support, will find this county a very advantageous place of retreat. They are exempted from personal labour in the field, because they are enabled by the receipt of their money to have their estates cultivated by hired men; and thus they continue in the same sphere of life, with regard to their non-professional employments, in which they had been accustomed to move, though they cannot mix with the same agreeable society.'— *Five Years' Residence*, vol. ii. p. 246.

Upon deciding in favour of colonization, the next question for the individual is, as to the quarter or spot to which he shall emigrate. In this important inquiry, we take it for granted that the intending emigrant decides in favour of either of the Canadas; as the general question with reference to the various parts of the world to which the attention of the superabundant population of the United Kingdom has been directed of late years, is too wide a subject to be considered here. But the comparative nearness of the C salubrity general b little from the first subjects. ations, th soil, which years; the throughou its noble nearness ciations. viduals fro lar pursui Upper Ca prising/co anxious, a experienc • The c paper pub for Emigr tage proc and New from the namely, Nova Scot do not co ployment emigrants, formation,

of the Canadas to the mother-country; the known salubrity of the climate, and their being peopled in general by persons of European habits, who differ but little from those of the emigrant; must ever make this the first country looked to for the choice of British subjects. In addition to these important considerations, the known richness and productiveness of the soil, which has been abundantly proved of late years; the facilities afforded of water communication, throughout the whole tract of country, by means of its noble rivers and extensive lakes; the comparative nearness of all parts of it to markets and home associations, and its rapid progress of settlement by individuals from the same country, and prosecuting similar pursuits;—all these considerations give Lower and Upper Canada a preference in the mind of the enterprising/colonist with capital, as well as in that of the anxious, and industrious poor man, which every day's experience seems to increase.

'The colonies in North America,' says the official paper published by authority of the Commissioners for Emigration, 'to which emigrants can with advantage proceed, are Lower Canada, Upper Canada, and New Brunswick. From the reports received from the other British colonies in North America, namely, Prince Edward's Island, Newfoundland, Nova Scotia, and Cape Breton, it appears that they do not contain the means either of affording employment or wages, to a considerable number of emigrants, or of settling them upon land.'---Information, p. 8.

to save n. here is d and vell on orward ger.'-

Falbot hiefly l find treat. field. their nen; life. ents. ough y.'-next r or tant ling las; ous perhas t to ess

 $\mathbf{23}$

With regard to the preparations for emigrating, when the mind is made up, all that need be said upon this part of our subject, comes within small compass, and is soon disposed of. The great and general preparation, applying to the poorest class upwards, is the gathering together of as much money as can possibly be mustered; for this, of course, commands the greatest number of advantages. Mattresses and bedding will be required for the voyage, and these will, of course, be a most valuable species of luggage to carry afterwards to places of settlement; but clothing, and most other goods necessary in the interior, can be purchased in Montreal, &c., much about as cheaply as in England, and suitable qualities are better understood. Gentlemen, however, to whom luxuries for the table, &c., are of some importance, such as sauces, pickles, &c., had better furnish themselves before their embarkation, as the carriage of these on the other side will be quite the same as from the frontier towns.

To every class, however, who intend to work, and this must include nearly the whole, there is one species of preparation, which, when it can be made, will be found of the utmost benefit to the industrious settler. That is, some little acquaintance with one or more of the useful trades, a hint that is well illustrated by Mr. Galt, in his ' Bogle Corbet,' where he makes a smart lad, who had gone to the woods without any handicraft knowledge, and had only been accustomed to the duties of a domestic servant, attend for a time ' a blacksmith, a carpenter, and a tailor alternate even afte ' I do plan, ' th nies sho were en instead (and then would h: instructic I had b of the wo —vol. iii With

> ought to the one Kingdon found ge as Liverr there will in ballast are fitted to propos have frier and who graphy of of the u namely, mean to € Canada C ports, or (

alternately, twice in each week during the winter,' even after his arrival in Canada.

ating,

upon

ipass,

eneral

vards.

3 can

lands

3 and

these

gage

but

in-

bout

are

hom

nce.

em-

e of

as

and

pe-

vill

JUS

me

us-

he

h-

en

ıd

or

' I do not mean,' adds Mr. Galt, speaking of this plan, ' that all young persons who come to the colonies should be fully instructed in any trade; but, were emigration conducted on proper principles, instead of encouraging the helpless to come abroad, and then leaving them to shift for themselves, I would have them prospectively prepared by some instruction in handicrafts. It is the want of it, as I had by this time seen, that makes the privations of the woods greater than they would otherwise be.' --vol. iii. p. 136.

With respect to the port whence the emigrant ought to proceed, there is no other rule but to take the one nearest to where he resides in the United Kingdom, as this being the most convenient, will be found generally the cheapest. From all ports, such as Liverpool, London, Hull, Greenock, Cork, &c., there will be found, every spring, vessels going out in ballast to the Canadas for timber, whose interiors are fitted up for emigrant passengers. In reference to proposed emigrants of the poorer sort, who may have friends in America whom they wish to get near, and who may have little acquaintance with the geography of that part of the world, there is one point of the utmost importance for them to attend to, namely, when they arrive in any port where they mean to embark, to seek out the Agent either for the Canada Company already appointed at all the principal ports, or of the Agents of the British American Land

Association, hereafter to be established; and when they have found these gentlemen, to enquire particularly for the place where their friends live, mentioning as near as they can the district, county, or township, as, for want of such enquiries, persons ignorant of the vast extent of British America, have often taken passages for a totally different quarter, and never reached their friends for months or years after their landing. The Agents already established by the Canada Company are—

Bristol-Messrs. Acraman.

Dublin-John Astle, Esq.

Greenock—Messrs. Robert Ewing and Co. Omagh, Londonderry—George Buchanan, Esq. Glasgow—Messrs. Gilkison and Brown. New Ross, Ireland—Messrs. Watson and Graves. Great Yarmouth—Mr. Anthony Morgan.

Norwich-Mr. Isaac Lenny.

The different ship-owners and brokers in the Canada trade, at the several out-ports, will generally be ready to give proposed emigrants every information in their power; and poor persons, having the good sense to make their enquiries in a respectful, intelligent manner, and never in any case to apply to other than respectable gentlemen, will always meet with proper attention, and be saved from imposition.

All other preliminary information, particularly calculated for settlers of the poorer class, may be found, in official form, in the following paper, published from authority, by the Commissioners for Emigration, and calculated for this present season. INFOR missic Colon

· THE informat desire e grate, to · In t nature o ment by pecuniar grants t their arr of tools. things ha speculate profit by willing founded disappoir furnish th the circu which th · No a described

INFORMATION, published by his Majesty's Commissioners for Emigration, respecting the British Colonies in North America.

> COLONIAL OFFICE, 9th February, 1832.

'THE object of the present notice is to afford such information as is likely to be useful to persons who desire either to emigrate, or to assist others to emigrate, to the British Possessions in North America.

' In the first place, it seems desirable to define the nature of the assistance to be expected from Government by persons proceeding to these colonies. No pecuniary aid will be allowed by government to emigrants to the North American colonies; nor, after their arrival, will they receive grants of land, or gifts of tools, or a supply of provisions. Hopes of all these things have been sometimes held out to emigrants by speculators in this country, desirous of making a profit by their conveyance to North America, and willing for that purpose to delude them with unfounded expectations, regardless of their subsequent disappointment. But the wish of government is to furnish those who emigrate with a real knowledge of the circumstances they will find in the countries to which they are going.

' No assistance of the extraordinary extent above described is allowed, because in colonies where those

27

when parmen-

y, or

sons

have irter,

lears

shed

q.

ves.

the

illy

na-

the

ful,

to eet

)n.

al-

Id,

ed

a-

who desire to work cannot fail to do well for themselves, none such is needed. Land, indeed, used formerly to be granted gratuitously; but when it was taken by poor people, they found that they had not the means of living during the interval necessary to raise their crops, and further, that they knew not enough of the manner of farming in the colonies to make any progress. After all, therefore, they were obliged to work for wages, until they could make a few savings, and could learn a little of the way of But now, land is not disposed farming in Canada. of except by sale. The produce of the sales, although the price is very moderate, is likely to become a considerable fund, which can be turned to the benefit of the colonies, and therefore of the emigrants; while yet no hardship is inflicted on the poor emigrant, who will work for wages just as he did before, and may, after a while, acquire land, if land be his object, by the savings which the high wages in these colonies enable him speedily to make.

'These are the reasons why government does not think it necessary to give away land in a country, where, by the lowness of its price, the plentifulness of work, and the high rate of wages, an industrious man can earn enough in a few seasons to become a freeholder by means of his own acquisitions *.

'The land which is for sale will be open to public competition, and of course, therefore, its price must depend upon the offers that may be made; but

* See a series of papers D, in the Appendix.

it will ge 5s. per a made, o the com and 15s upon the to meet ferent pu · Alth the publi Agents nial por reward f against quaint th districts, and to f upon the grating. immediat on some nies. P consult t as much ports, w positions taverns ti pended.the fraud ing an in

it will generally not be sold for less than from 4s. to 5s. per acre; and in situations where roads have been made, or the ground has been partially cleared, the common prices lately have been 7s. 6d., 10s., and 15s. Further particulars will be best learned upon the spot, where every endeavour will be made to meet the different circumstances and views of different purchasers.

" Although government will not make any gifts at the public expense to emigrants to North America, Agents will be maintained at the principal colonial ports, whose duty it will be, without fee or reward from private individuals, to protect emigrants against imposition upon their first landing, to acquaint them with the demand for labour in different districts, to point out the most advantageous routes, and to furnish them generally with all useful advice upon the objects which they have had in view in emigrating. And when a private engagement cannot be immediately obtained, employment will be afforded on some of the public works in progress in the colonies. Persons newly arrived should not omit to consult the Government Agent for Emigrants, and as much as possible should avoid detention in the ports, where they are exposed to all kinds of impositions and of pretexts for keeping them at taverns till any money they may possess has been expended.—For the same purpose of guarding against the frauds practised on new comers, and of preventing an improvident expenditure at the first moment

hemused was l not ry to not es to vere ke a v of osed ugh ont of hile ant, and ect. nies lot ry, 288 US : a lic st ut

of arrival, it seems very desirable that individuals who may wish to furnish emigrants with money for their use in the colony, should have the means of making the money payable there, instead of giving it into the hands of the emigrants in this country. The Commissioners for Emigration are engaged in effecting general arrangements for this purpose, and due notice will be given to the public when they shall Agents for emigration have been be completed. appointed at St. John's, St. Andrew's, and Miramichi in New Brunswick; and at Quebec and York in The Agent at Quebec is A. C. Buchanan, Canada. Esq.; at St. John's, A. Wedderburn, Esq.; at St. Andrews, G. N. Smith, Esq.; at Miramichi, J. Cunard, Esq.; the name of the Agent at York has not yet been reported to the Colonial Department. On this whole subject of the manner of proceeding upon landing, it may be observed, in conclusion, that no effort will be spared to exempt emigrants from any necessity for delay at the place of disembarkation, and from uncertainty as to the opportunities of at once turning their labour to account.

'After this explanation of the extent of the aid to be expected from government, the following statements are subjoined of the ordinary charges for passage to the North American Colonies, as well as of the usual rates of wages and usual prices in them, in order that every individual may have the means of judging for himself of the inducements to emigrate to these parts of the British dominions.' · Passag be engag of provisi nothing bedding. charged (third of tl months c conditions places on rally bee From Liv Ireland, a is somew from $\pounds 21$ to £5 inc March an Dublin for grow high ing from ε custom for but this pr and some mistakes v ignorance, who will Those who

|uals|

is of ving

itry.

l in

and

hall

een

ichi

in

an,

St.

J.

nas nt.

ng

m

a-

of

be

ts

to

al

er

g

e

PASSAGE.

* Passages to Quebec or New Brunswick may either be engaged inclusive of provisions; or exclusive of provisions, in which case the ship-owner finds nothing but water, fuel, and bed-places, without bedding. Children under fourteen years of age are charged one half, and under seven years of age one third of the full price; and for children under twelve months of age no charge is made. Upon these conditions the price of passage from London, or from places on the east coast of Great Britain, has generally been $\pounds 6$ with provisions, or $\pounds 3$ without. From Liverpool, Greenock, and the principal ports of Ireland, as the chances of delay are fewer, the charge is somewhat lower; this year it will probably be from $\pounds 2$ to $\pounds 2$ 10s. without provisions, or from $\pounds 4$ to £5 including provisions. It is possible that, in March and April, passages may be obtained from Dublin for 35s., or even 30s.; but the prices always grow higher as the season advances. In ships sailing from Scotland or Ireland, it has mostly been the custom for passengers to find their own provisions: but this practice has not been so general in London; and some ship-owners, sensible of the dangerous mistakes which may be made in this matter through ignorance, are very averse to receive passengers who will not agree to be victualled by the ship. Those who do resolve to supply their own provisions,

should at least be careful not to lay in an insufficient stock; fifty days is the shortest period for which it is safe to provide, and from London the passage is sometimes prolonged to seventy-five days.

' The best months for leaving England are certainly March and April; the later emigrants do not find employment so adundant, and have less time in the colony before the commencement of winter. The names of vessels proceeding to the North American colonies, and the addresses of their brokers, may be learnt at all ports of the United Kingdom, including the port of London, by personal application at the Custom-House of each port. The officers of customs, however, will not be able to answer written inquiries on the subject; and persons residing inland, who may require information of this nature, must depute the inquiry to some one at the port where they wish to embark. Many ships are advertised in the public newspapers.

'Various frauds are attempted upon emigrants, which can only be effectually defeated by the good sense of the parties against whom they are contrived. Sometimes agents take payment from the emigrant for his passage, and then recommend him to some tavern, where he is detained from day to day, under false pretences for delay, until, before the departure of the ship, the whole of his money is extracted from him. This of course cannot happen with agents connected with respectable houses; but the best security is to name in the bargain for passage a particular day, the passeng tualled by t cannot be i barkation to money at] time of sail at the port, the ship bec ' The con

sessions in 1 Parliament ing are th allowed to (they be of t decks, and sengers for (there must water, and f bread stuff, carries the fi no part of t may be carri than the con be stowed be ing three cul the highest passengers, 1 different from ject to a pe

 $\mathbf{32}$

ient

h it

e is

nly

ind

the

The

can

be

ng

the

us-

;en nd,

ust ere

m

ts.

bC

d.

nt

10

er

re

n

ts

st

·__

ticular day, after which, whether or not the ship sails, the passenger is to be received on board and victualled by the owners. In this manner the emigrant cannot be intentionally brought to the place of embarkation too soon, and be compelled to spend his money at public-houses, by false accounts of the time of sailing; for from the very day of his arrival at the port, being the day previously agreed upon, the ship becomes his home.

' The conveyance of passengers to the British possessions in North America is regulated by an Act of Parliament (9 Geo. IV. c. 21), of which the following are the principal provisions: ships are not allowed to carry passengers to these colonies unless they be of the height of five feet and a half between decks, and they must not carry more than three passengers for every four tons of the registered burthen; there must be on board at least fifty gallons of pure water, and fifty pounds of bread, biscuit, oatmeal, or bread stuff, for each passenger. When the ship carries the full number of passengers allowed by law. no part of the cargo, and no stores or provisions, may be carried between decks; but if there be less than the complete number of passengers, goods may be stowed between decks in a proportion not exceeding three cubical feet for each passenger wanting of the highest number. Masters of vessels who land passengers, unless with their own consent, at a place different from that originally agreed upon, are subject to a penalty of $\pounds 20$, ecoverable by summary

33

D

process before two Justices of the Peace in any of the North American colonies.

' The enforcement of this law rests chiefly with the officers of his Majesty's Customs; and persons having complaints to make of its infraction, should addréss themselves to the nearest custom-house.

' Besides the sea voyage from England, persons proceeding to Canada should be provided with the means of paying for the journey which they may have to make after their arrival at Quebec. The cost of this journey must, of course, depend upon the situation of the place where the individual may find employment, or where he may have previously formed a wish to settle; but to all it will probably be useful to possess the following report of the prices of conveyance, during the last season, on the route from Quebec to York, the capital of Upper Canada. From Quebec to Montreal (180 miles), by steam-boat, the charge for an adult was 6s. 6d.; from Montreal to Prescot (120 miles), by boats or barges, 7s.; from Prescot to York (250 miles), by steam-boat, 7s. The journey, performed in this manner, usually occupies ten or twelve days; adding, therefore, 11s. for provisions, the total cost from Quebec to York (a distance of 550 miles) may be stated, according to the charges of last year, at £1. 11s. 6d. Persons who are possessed of sufficient means prefer to travel by land that part of the route where the river St. Lawrence is not navigable by steam-boats, and the journey is then usually performed in six days, at a

cost of £6 conveyance foregoing accurate fc leaving it supply emi ing to the may arrive

These re and comin Street, refle gence of ge that the which this other parts prices of la are ever m they are ne much as the below which and in like ever to be chiefly in vi in the publi special appi stand scarc must be of a The only suggested or

any of

vith the ersons should ns promeans ive to of this ion of ment. ish to)ssess ance, ec to lebec large escot escot The **ipies** prodisthe who lby St. the it a

cost of $\pounds 6$. It must be observed that the prices of conveyance are necessarily fluctuating, and that the foregoing account is only presented as sufficiently accurate for purposes of information in this country; leaving it to the government agent at Quebec to supply emigrants with more exact particulars, according to the circumstances of the time at which they may arrive.'

These remarks are admitted to be very judicious, and coming from the Colonial Office in Downing Street, reflect credit on the information and intelligence of government. It is, however, to be observed, that the pamphlet, published by authority, from which this extract has been made, cannot, in its other parts, be entitled to so much praise, as the prices of labour, as well as of agricultural produce, are ever more or less variable. But with caution, they are nevertheless worthy of consideration, inasmuch as they may be said to supply medium points, below which prices may be found sometimes to fall, and in like manner to rise above them. It is, however to be noticed, that the Emigration Board has chiefly in view the offer of advice to poor emigrants, in the publication alluded to, and in so far it merits special approbation, but emigrants of a better class stand scarcely less in need of counselling, though it must be of another sort.

The only thing to be added to what has been suggested on the subject of preparation for emigration,

d 2

in reference to disengaged young men of the labouring class, is thus simply expressed by Mr. Pickering, an intelligent, practical farmer from the West of England, who emigrated in 1824, and has spent several years in Upper Canada.

' I would recommend,' he says, ' those that intend to marry, to bring out wives with them, if they can get good ones. Women are wanted; and, although there is no very great scarcity, there are more males than females, which is the reverse of England: therefore it would be a pity to increase the number of the latter, already unavoidably doomed to remain single; and besides, generally speaking, a man will find a woman of his own country more congenial to his habits and taste, as a wife, than any other. This is not a bad country for single females to come to as house servants; they will get from 20s. to 30s. a month; and, if steady, industrious, and deserving, may probably soon (if they choose) become the mistress of a house of their own. Strong, handy boys will get the same wages per month, and board.

• The inducements held out by Canada to men of capital, combined with skill, are great, and equal to any country. Money can be invested in almost every kind of property to advantage, if done with judgment:—in purchasing land, particularly near towns and villages that must increase; in building houses, mills, &c.; in establishing breweries on a moderate scale; in distilleries, furnaces, and forges, and all ma gration, Ap In respec taking care dation in the consideratio the common emigrant, he the necessit ing the disc Poor passen imposition, however, th intelligent s Canada, woi concomitant shores, hav perhaps the supposed.-

> ' In some ' you may fi food for the fit for hogs. find provisic sengers wou articles alon gooseberrybutter, tea, should also whenever th

bourering, st of spent

atend / can ough nales and; nber reg, a nore any ales rom ous. ose) wn. per of ual lost vith ear ing 1 a es,

and all manufactures.'—Emigration or no Emigration, Appendix, p. 126.

In respect of comforts for the voyage, besides taking care that he lias due and healthful accommodation in the ship in which he takes his passage, such considerations will naturally suggest themselves to the common sense of the intelligent and provident emigrant, however poor, according to his means, and the necessities of his previous habits, in encountering the discomforts of a voyage across the Atlantic. Poor passengers are now pretty well protected from imposition, if they go in respectable vessels: we, however, think the following suggestions of a late intelligent settler in the township of Perth, Upper Canada, worthy of quotation,-sea-sickness, and its concomitant sufferings, on first leaving their native shores, having more effect upon the spirits, and perhaps the success, of emigrants, than is generally supposed.—

'In some ships,' says this reverend colonizer, 'you may find abundance of good and wholesome food for the passengers, but in others, it is scarcely fit for hogs. Even when the captain engages to find provisions, as sickness may be expected, passengers would do well to carry a few necessary articles along with them, such as currant-jelly, gooseberry-jam, raisins, gingerbread, eggs, cheese, butter, tea, sugar, &c. A few simple medicines should also be at hand, and all should take physic whenever they come ashore, even though they m

should not be sick. For want of this precaution, many are laid up with a flux, for months after they arrive, and most of the children that die, are carried off by that disorder.' Bell's Hints to Emigrants, p. 165 *.

On arrival at Quebec, the emigrant will receive every necessary information from Mr. Buchanan, the Government Agent, and the only general advice he requires is not to suffer himself to be persuaded by any one to linger in that city or Montreal, but to proceed at once, either into the interior, or to the Upper Province. In the mean time, the study of the following geographical and statistical account of the two provinces, with particulars of the advantages or disadvantages of the several localities and townships, will the better enable him to form a choice, both as to the rout he shall take, and to his future settlement, in a country whose superfices is so extended, and whose several points and situations for industry form so many temptations to the enterprizing mind.

* See also paper E, Appendix.

GEOG]

THE propos the importa with the m a clear ide shape of the the princip: comparative localities ar. for the sta upon his ki part of our namely, top sions of this sible, those repetitions rassing at further to a his choice, two Canada few compre general idea

GEOGRAPHICAL AND TOPOGRA-PHICAL SKETCHES.

PART I.

LOWER CANADA.

The proposed settler in any of the Canadas will find the importance and benefit of making himself familiar with the map of both provinces, that he may have a clear idea in his mind, not only of the general shape of the country, but of the relative situations of the principal places, in order fully to understand the comparative advantages and disadvantages of those localities among which he may have to make a choice for the stage of his future exertions. Presuming upon his knowledge in this respect, we shall, in that part of our subject so important to proposed settlers, namely, topographical sketches of the different divisions of this extensive country, avoid, as much as possible, those minute descriptions of situation and those repetitions of unfamiliar names, which are so embarrassing at first to the English enquirer. In order further to assist the emigrant of substance in forming his choice, before descending to the particulars of the two Canadas respectively, we shall commence, by a few comprehensive observations, to give him some general idea of the natural and present state of the

tion, they rried *ants*,

ceive , the e he d by it to the y of t of iges wnice, ure exfor

whole country from the mouth of the St. Lawrence to the great Lake Huron, beyond which there is scarcely any settlement in Upper Canada.

The lower part of the St. Lawrence, near the Gulf, as the stranger enters this great river, consists, both north and south, of a wild country but little settled, except by fishers and lumberers. To the north, that vast and wild mountainous country, which extends from the Saguenay River considerably up the St. Lawrence eastward, round the coast and the gulf. until it joins the great tract of Labrador, is generally styled the Domaine; and, excepting the solitary and picturesque settlement of Portneuf, a small trading port, situated about 40 miles below the Saguenay River, for the convenience of the fur-traders of the interior and those connected with the fisheries on the coast. hardly a human habitation is to be seen to relieve the gloom of dark pine-woods and bold mountains. On the south side of the river, at its mouth, is the inferior district of Gaspé; above that, the superior district of Quebec embraces both sides of the St. Lawrence, and possesses, besides, the advantage of the important river Chaudiere and its branches intersecting the country from a great distance to the south; and above this, the district of Three Rivers,—so called from the same number of considerable streams flowing also into the chief recipient of the Candian waters,-includes an extensive tract of territory, which, particularly towards the south, and meeting the inferior district of St. Francis, will be found most eligibly situated for the purposes of settlement. The district

of Montreal both sides al traordinary communicati inspection of most inland States territ Huntingdon river Richelie -joins the r Baudet, on map by a do northward to the island a with the Isle pies that lake is formed by just alluded t

> The reade: ance with this from the ima latitude, whic tory of the U westward an Lake Ontario of the Niagan the western s the States; ward along and the Lake that side by t

41

ice to

Gulf. both ttled. that ends : St. gulf. ally and ling nay iteast. the On ior of nd nt he ve 10 10 1-1r y t

of Montreal lies next, higher up the St. Lawrence, on both sides also of that river, distinguished by its extraordinary facilities of water-carriage and internal communication, as may be seen from the slightest inspection of the map. This extensive district, the most inland of Lower Canada, meets the United States territory to the south, by the counties of Huntingdon and Bedford, lying on both sides the river Richelieu, at its confluence with Lake Champlain, -joins the province of Upper Canada at Point-au-Baudet, on the St. Lawrence, as may be seen on the map by a double dotted line running from thence northward to the Great Ottawa River, and includes the island and county of Montreal, which, together with the Isle of Jesus, lying to the north of it, occupies that lake-shaped space of land and water which is formed by the confluence of the two great rivers just alluded to.

The reader who is seeking some general acquaintance with this extensive country, will here observe, that from the imaginary line on the 45th degree of north latitude, which divides Lower Canada from the territory of the United States, all the rest of the country westward and south, along the St. Lawrence, the Lake Ontario, as well as at the east side of the waters of the Niagara, the south of Lake Erie, and round to the western side of the great Lake Huron, belongs to the States; and that Upper Canada stretches westward along the northern side of the St. Lawrence, and the Lakes Ontario and Erie, and is inclosed on that side by the eastern limb of Lake Huron; by the

French River, which unites the latter portion of the great lake with the smaller Nipissing Lake, far to the north, and in a country hardly known as yet; and by the Grand Ottawa River, which, flowing from the latter lake, bisects this extensive country northward, until it enters Lower Canada and joins the St. Lawrence at the island of Montreal. Here, it may also be mentioned, that all along the banks of the St. Lawrence in Lower Canada, particularly to the south, where the land is good,—from the seaward county of Gaspé westward to the inner boundary of the province, and along the same river in Upper Canada to the north, as well as the borders of the Lakes Ontario and Erie,—the frontage is settled, more or less thickly, and partly cleared, to a distance inwards from these frontier waters of several miles; and that the lands in all parts are of course enhanced in value as well by these natural advantages and the thickness of population and local improvements in their neighbourhood, as by the more common quality of the natural productiveness of the soil.

When the proposed settler or purchaser of land in the Canadas has made himself acquainted with the general geographical form of this part of the country, he is thus better prepared for studying or referring to those topographical and statistical particulars, the knowledge of which is so necessary and useful to the intelligent emigrant.

To return to Lower Canada: the first thing, upon inspecting the map, that will strike the enquirer who is anxious to decide where he shall set himself down,

and at the sa pense of trave geographical that importan for the produc per to remark of a shipping a thing that of with the emig cantile stores stores, proper his customer. settler is not w to the great en to find a pur store-keeper, of being himse cost of agency

> This observed distinction bet and that for the ciently consider the advantages adverts to the the produce h country, but should frequen

It is but of in the interior become gener

and at the same time save himself the toil and expense of travelling, is the manifest advantages of its geographical position, with reference particularly to that important advantage, the contiguity of markets for the produce of the land. But here it may be proper to remark, that however important the proximity of a shipping market may be to the merchant, it is a thing that ought to be but a secondary consideration with the emigrant. In all parts of the country, mercantile stores are to be met with, and it is at these stores, properly speaking, that the settler is to seek his customer. The fact is, that the little crop of the settler is not worthy of being sent, on his own account, to the great emporiums, and it should suffice with him to find a purchaser for his produce in the nearest store-keeper, rather than incur the risk and expense of being himself the shipper to the sea-ports, with the cost of agency there.

This observation deserves the more attention, as the distinction between the market suitable for the settler and that for the purchaser of his produce is not sufficiently considered. When the merchant speaks of the advantages of the proximity of markets, he merely adverts to the places most eligible for disposing of the produce he has purchased up and down in the country, but not of that market which the settler should frequent.

It is but of late, no doubt, that the store-keepers in the interior of the country may be said to have become generally speculators in produce for the dis-

of the to the id by 1 the ward, Lawalso e St. the ward fthe ada Onless rom the as s of ourural in the ry, ng rs,

to

on

ho

'n,

43

B

tant sea-port markets: but those rude and simple times are fast wearing away when the trade of the country was a kind of barter—money is daily becoming more plentiful, and the country store-keepers, in most places, are now ready to give cash for the grain which, in former days, they received in payment of debts, or in exchange for other commodities.

It is, therefore, most earnestly entreated that the emigrant will not allow himself to be swayed so much with considerations respecting the export markets as near or far off, as an individual, a respectable storekeeper, in the neighbourhood where he may settle, is of far more importance than a general market; for he will find in the store-keeper a satisfactory purchaser, who will take upon himself all the risk and chance of sending the produce to the remotest emporia, or to places where it becomes an object of competition for export.

The comparative advantages offered by the Upper and Lower Provinces however, as they apply to different classes of emigrants, will be more fully noticed in a later portion of this book. Meanwhile we shall proceed to describe briefly the several districts, counties, and townships in both; and for the sake of clearness, as well as the avoiding of technicalities, shall commence our general notices at the very mouth of the St. Lawrence, and proceeding gradually along its course into the interior, pursue the same plan of progressing westward, when we come to speak of the great divisions of the upper province.

To begin being the se between the Chaleurs an surrounded gulf of the sa or western s possessing resorted to greatest bre miles. Bes this district into the gul leurs, as al which, toge great variety

> The face rally speaki mountainous gular and br ravines; bu perfectly ads of some of t diminutive g wooded, the pine, larch, there is a sca in size and

> > * As in ou ferent townshi

45

simple of the ecomers, in grain ent of

t the much ets as toreile, is or he aser, ce of or to a for

pper dificed hall cts, e of ies, ery ully me eak

To begin with the exterior small district of Gaspé. being the seaward peninsula of the province lying between the St. Lawrence to the north, and the Bay of Chaleurs and New Brunswick to the south, and nearly surrounded by the waters of the former river and the gulf of the same name. This tract is bounded at its inner or western side by the greater district of Quebec, and, possessing so much coast seaward, has been chiefly resorted to from its great facilities for fishing; its greatest breadth, from north to south, is about 90 Besides its extensive coast, the interior of miles. this district is intersected by numerous rivers falling into the gulf of St. Lawrence and the bay of Chaleurs, as also with small lakes almost innumerable, which, together with the rivers, abound in fish in great variety.

The face of the country, says Bouchette, is, generally speaking, uneven; in some parts it is decidedly mountainous, and the valleys, which are often irregular and broken, are occasionally intersected by deep ravines; but the mass of the lands is, nevertheless, perfectly adapted to agriculture. With the exception of some of the higher hills that are thinly clad with a diminutive growth of timber, the country is very well wooded, the forests chiefly consisting of maple, beech, pine, larch, white cedar, spruce, and hemlock; but there is a scarcity of oak, and what there is, is inferior in size and quality^{*}. The timber trade of this district

* As in our notices of the qualities of the land in the different townships, we shall have frequent occasion to specify the

has only commenced since 1815, and yet we are informed, by the same author, in 1825 and 1826 about 60 sail of vessels were engaged in the trade from hence, and the vast quantities of pine timber growing in certain parts of the district render this branch of trade susceptible of great augmentation.

The timber trade of Gaspé, however, is surpassed by that of its fisheries all along the coast, the chief of

kinds of timber found growing on them, as understood to indicate the nature of the soil, we give from Mr. Stuart's little book, published in 1820, the following general rules upon the subject :--

'The oak and chestnut generally grow on dry ground; the latter more especially on ridges.

'The black oak and chestnut grow on a sandy and poor soil, as do the various species of the pine, including the hemlock.

" 'White and red oak, blended with other woods, bespeak a strong and lasting soil.

' Beech and white oak lands seem most favourable for wheat.

'The maples and black walnut, particularly the latter, where it grows in large clusters, point out the richest soils; generally low and somewhat damp in a state of nature, but only requiring clearance to become abundantly dry.

'Amongst the underwood, the prickly ash and spice-wood promise the best.

'In a general view, the largest, tallest, and thickest woods denote the most fertile soils.'-Stuart's Emigrant's Guide, p. 60, &c.

An opinion begins to prevail that the species of wood found on the land indicates also *the condition* of the soil, several instances having occurred of timber of a different kind rising, *after* that which had been previously removed; as if nature herself gave the example of a succession even in her most permanent crops. which is the salmon fist square-riggesummer end branches of this distric agriculture it. The di Gaspé bay, dence befor Lower Can Gaspé upwe best limesto Chaleurs, s ceptible of

'Indubit: Bouchette, Gaspé bay, of Chaleurs cornelian, a_l polish, and 1 the same d Percé, in cen of variegate petrifactions

The distri ties, Gaspé divided into seigniories a the whole is

are in-3 about le from rowing inch of

passed hief of o rdis hittle n the l; the r soil, ck. eak a 'heat. vhere erally iring vood

> und inng, ure

which is the cod; which, with the whale, herring, and salmon fisheries, employ about 2000 persons, and 20 square-rigged vessels, besides 50 smaller ones in the summer exportation. The productiveness of these branches of industry has caused the population of this district, about 8000 souls, very much to neglect agriculture, although there is much good land in it. The district also abounds with lime, particularly at Gaspé bay, the north shore of which, as given in evidence before the Committee on the Crown Lands of Lower Canada, 'is, from its entrance, including cape Gaspé upwards, a series of capes and precipices of the best limestone.' This bay, and particularly the bay of Chaleurs, says the Commissioners' Report, 'are susceptible of the most improved agriculture.'

'Indubitable indications of coal mines,' says Col. Bouchette, 'have been traced in the vicinity of Gaspé bay, on the shores of which, and in the bay of Chaleurs are found a variety of pebbles, such as cornelian, agate, and jasper, susceptible of the highest polish, and rivalling in beauty the precious stones of the same description from India.' At and near Percé, in certain spots, the capes appear to be partly of variegated marble, and are composed of marine petrifactions.

The district of Gaspé is divided into two counties, Gaspé and Bonaventura, and nominally subdivided into ten townships internally, and seven seigniories along the coast. But a small portion of the whole is settled; no part of the district has yet

47

ø

been erected into parishes; the few roads in the interior are bad and only of the bridle sort, that is, such as may be travelled on horseback; and there is. indeed, but little internal communication through a district consisting of 7289 square miles of superficies. Though the soil is in many parts considered well adapted to the culture of hemp, as well as corn and roots, agriculture of all sorts has as yet been so much neglected, for the coasting and timber employment, that the country is almost destitute of mills and every convenience for such pursuits. The advantages of situation will no doubt render this district of immense importance hereafter, in the several respects of its fisheries, its timber trade, and its cultivation. As to climate, though situated upwards of a degree north of Quebec, it is not said to be much, if at all, more rigorous than the more southern parts of Lower Canada. 'The thermometer,' we are told, 'ranges from $\frac{0}{\sqrt{20}}$ in winter, to 80 in summer, in the shade, the severity of the cold being generally tempered by the waters of the expansive bay, and the heat of summer moderated by a regular lake and sea breeze in the morning, and land wind at night.'

DISTRICT OF QUEBEC, &c.

The next division of country higher up on the same side of the St. Lawrence, and making part of the district of Quebec, including the city, is that tract which between it The fronti runs alons to an exte Chaudiere of Gaspé d try meets : of highlan to form the and the U which is Lawrence. of country square mile Like its ne numerous 1 with a var country, t and flats, i the bold n the St. Lav Like the divided firs into seigni that the rea ing of sev a few gene Lower (colony, its

49

in the hat is. ere is. ugh a superidered corn been imber titute suits. r this ı the , and l upid to more eter,' 0 in eing sive ular d at

the oart hat

tract which lies eastward of the Chaudiere river, and between it and the district of Gaspe' just spoken of. The frontier part of this section of Lower Canada runs along the southern bank of the St. Lawrence, to an extent of 257 miles, from the point where the Chaudiere joins the former river, to the line boundary of Gaspé district lower down. This section of country meets also, at its southern extremity, the range of highland, called Mars-hill, which is understood to form the line of separation between Lower Canada and the United States territory, the nearest point of which is about 62 miles inland from the St. Lawrence. The superficial extent of this large tract of country is, according to Bouchette, about 18,800 square miles, and its population about 65,500 souls. Like its neighbouring district, it is well watered by numerous rivers and small lakes, which also abound with a variety of excellent fish. The face of the country, though abounding with extensive valleys and flats, is generally rather hilly, yet less so than the bold mountainous tract on the opposite side of the St. Lawrence.

Like the rest of the lower province, this district is divided first into counties, which are next sub-divided into seigniories or townships. In order, however, that the reader may understand the nature and meaning of several arbitrary divisions of this country, a few general observations will here be necessary.

Lower Canada, having originally been a French colony, its first inhabitants were French, and their

descendants are its present chief occupants, under the general name of Canadians. Speaking a provincialism of the French language, and professing the Roman Catholic religion, the Canadians still manifest an attachment to the laws and customs, the institutes of which were originally brought from the mother country; and since the province fell by conquest into the hands of the English, by the liberal policy of the British government their laws have been but little disturbed.

One of the most remarkable of these laws affecting property in this province, is the tenure by which the lands were originally granted to the first settlers, and by which they are still held by the present possessors. That tenure is founded on the usages of the feudal law, or rather is strictly feudal itself, the lands granted being held by the seigneurs, or lords of the soil in feu, or en fiefe, that is, in vassalage to the crown. under a condition of homage or service; and again the portions conceded by the seigneurs to their tenants or vassals, called tenanciers, or censitaires. are held by the latter under the seigneurs, en roture, that is, not as freeholds, but subject also to some particular conditions of service to him, as well as to a small annual rent in money or in produce, which forms the income of this feudal chief, who is considered somewhat like the ancient Lord of the Manor in England.

The original grantees or seigneurs of the land naturally settled themselves on the frontier spots along the several of t parts are al while it is (accession of has been lai As emigran disposed to under their might often capital, as h topographic pass entire describe as about which posed to be

Some of a granted in sever have per at the time of by the Legis from the mo in each dist townships*,

* A townshi tending ten mi exclusive of an every hundred into eleven rang each lot 200 lots of land, of

the

in-

the

est

tes

ner

ito

he

tle

ng

he

nd

rs.

al

ed

in

n,

in

ir

8,

е,

·_

a h

r

i

3

along the banks of the St. Lawrence, as well as on several of the larger interior rivers; hence all these parts are already granted and occupied in seigniories, while it is only the interior country which, since the accession of the British, and the settlement of the law. has been laid out in townships for English colonists. As emigrants from the United Kingdom are seldom disposed to settle among the Canadian French and under their laws, however advantageous this step might often be for educated persons possessing capital, as hereafter to be noticed, we shall, in our topographical notices of this improving province, pass entirely over these frontier settlements, and describe as we are enabled only the internal townships about which emigrants from England may be supposed to be interested.

Some of the counties of this province are entirely granted in seigniories and fiefs. Most of them however have portions inland, which remaining ungranted at the time of the conquest, have since been laid out by the Legislative Assembly as townships for settlers from the mother country. The counties as they occur in each district which have any part surveyed as townships*, we notice for the sake of reference in

* A township inland is usually a square tract of land, extending ten miles every way, and containing about 61,000 acres, exclusive of an allowance made in the surveys of five acres in every hundred for highways. These townships are subdivided into eleven ranges of land, each range containing 28 lots, and each lot 200 acres. Thus the inland townships contain 308 lots of land, of 200 acres each, exclusive of an allowance for

alphabetical order; with the townships also in the several counties, we in general pursue the same plan.

highways. Of these lots 220 are granted or sold to settlers, and the remaining 88 reserved in every township for the Crown, and the support of the protestant clergy, under the name of Crown and Clergy Reserves, a term that will be frequently repeated in the course of our notice of townships. The lands thus reserved, remaining in general in a wilderness state, have been found, in most cases, a great hindrance to improvement; but in Upper Canada the Crown reserves have been sold by the government to the Canada Company.

Townships, however, having been surveyed and laid out upon mathematical principles, and in straight lines, without reference, excepting on the banks of large rivers, to natural boundaries, these imaginary or mere measurement boundaries of all kinds, have been a fruitful source of dispute and litigation, and are a frequent subject of complaint with the settlers. 'All classes of people in Canada,' says Mactaggart, ' but the Lawyers, lament the manner in which the townships have been laid out and surveyed. The surveyors are become perfectly ashamed of themselves. Let a law be passed as soon as possible,' adds this spirited observer, ' that the townships be laid out according to their natural boundaries; let all concession lines be run according to the order of nature; and give all settlers deeds of their lands, that their progeny may know them a thousand years hence.' 'The fanciful blazed lines of straightness formed by the surveyors,' he adds, ' are only made to bewilder, proving often roads of ruin in the wilderness.'-Vide Three Years in Canada, vol. ii. p. 96.

A township fronting a river or lake, is generally surveyed so as to be, as near as possible, nine miles broad in front by twelve miles deep inland from the lake or river. Thus it will contain about 67,200 acres, exclusive of the allowance for highways; which, formed into twelve ranges of 28 lots, will make 336 lots of land, each lot, as usual, containing 200 acres. Of these lots 240 are grantable to settlers, and the remaining 96 are reserved or the Crown and Clergy. The situat the reader and proce this distri The Co miles in 1 It contair tainous du Loup, by nume Kinnebec shortest c the Unite to the Ca niories, c lowing is CRANB by the r Etchemir good qua branch of name, w There are located, a is 50s. pe Ditch Megantic ing to the township yet no at

the

lan.

and

wn, ie of

re-

thus

een

but the

pon

nce,

ries.

ids, re a

s of

lent

and

dds

ing

ac-

3 of

ind ned

ing

1 278

so lve

ain

78 ;

ots

ot**s** re**d** The situation of these several counties and townships the reader will be at little loss to find on the map; and proceeding thus, the first county to be noticed in this district is called Beauce.

The County of BEAUCE on the Chaudiere, is 68 miles in length, and its average breadth is 21 miles. It contains 1987 square miles, is uneven and mountainous—well watered, principally by the Chaudiere, du Loup, and la Famine rivers. It is also intersected by numerous roads, the chief of which is the new Kinnebec road, which forms the most direct and shortest communication from Quebec to Boston in the United States. This County sends two members to the Canadian assembly, and, besides seven Seigniories, contains nine townships, of which the following is the brief description, viz.

CRANBOURNE, 45 miles from Quebec, well watered by the rivers Des Fleurs and Guillaume, and lakes Etchemin and Petit Lac. The land is in general of good quality, particularly the part between the main branch of the river Etchemin and the lake of that name, which consists of an excellent upland soil. There are 40,000 acres of land in this township unlocated, and the price offered lately for clearing land is 50s. per acre.

DITCHFIELD, bordering on the east side of Lake Megantic, and lying between the townships of Spalding to the north-east, and Woburn to the south. This township seems only to be projected, and we have as yet no authentic account of its soil or capabilities.

FRAMPTON, situated at the rear of the Seigniory of St. Joseph and Ste. Marie, on the Chaudiere, and lying between the townships of Cranbourne to the southeast, and Buckland to the south-west. This township is situated at the commencement of the mountainous tract, separating the waters of the St. Lawrence from those of the St. John, and presents very different appearances on its near and farther sides. A part of it to the south-east is intersected by a chain of mountainous uplands in many places impracticable for roads. The uplands are well wooded, principally with maple and birch, and are susceptible of cultivation to a higher degree than the valleys which, though in general possessing a moderately good soil, are in their natural state rather swampy. The upland soil is a strong white or yellow clay, producing excellent crops of wheat and other grain. The grass, in the valleys which are cultivated, is very fine, causing the butter made in this township to have a superior reputation at Quebec. The surface of the land is generally much encumbered with loose stones, which adds to the cost of cultivation, and in the valleys are found considerable quantities of potter's earth. The whole is well watered, and on the branches of the Etchemin, as also the streams communicating with the Chaudiere, are numerous excellent mill seats, and two small lakes on one side abound with trout. This township is well settled by several exceedingly respectable proprietors, and there are consequently numerous roads through it. There is also one cornmill, one t a good pe lation at This town situation t bourne, ar though it unsold or accuracy, JERSEY. iected as a diere and Marlow. is vet tran to 33,000 MARLO to RISBOR

we have a its neighbo SFALDIN reaching t The nex running in east bound the St. Lav and its dep to the asset 15,000.] tainous, pa

y of

ing

uth-

ship

ous

om

ip-

; to

n-

ds.

ple

a

in

in

18

nt

10

16

e-

) **--**

h

e

e

B

1

l

ş

mill, one tavern, one pearl-ashery and two pot-asheries, a good portion of breeding live stock, and the population at the last survey amounted to 263 souls. This township is spoken of as superior in soil and situation to the neighbouring ones of Buckland, Cranbourne, and Standon, yet there is no village as yet, though it contains about 60 houses. The quantity of unsold or granted land we are not able, with any accuracy, to state.

JERSEY, a triangular-shaped tract, but only projected as a township, lying between the rivers Chaudiere and du Loup and bounded on the south by Marlow. Of this township no particular description is yet transmitted, and the ungranted lands amount to 33,000 acres.

MARLOW, lying to the south of the above and near to

RISBOROUGH, another projected township, of which we have also no particular description, more than of its neighbouring township of

SPALDING, lying to the east of the Chaudiere, and reaching to the province boundary line westward.

The next county in this district is BELLECHASSE, running inland from the St. Lawrence to the southeast boundary of the province. Its front breadth on the St. Lawrence is 19 miles, its average breadth 17, and its depth about 35 miles. It sends two members to the assembly, and contains a population of nearly 15,000. Its surface is uneven, and rather mountainous, particularly as it recedes inwards towards the

States. The soil nevertheless produces abundance of good timber, and is of course susceptible of cultivation, being pretty well watered. The inhabitants are nearly all French Canadians; and passing over a chain of flourishing Seigniories fronting the St. Lawrence, we come to the following four townships, viz.

ARMAGH, traversed to the south-west by the river Du Sud. Soil not very good, but meadow-land between the hills. No part settled.

BUCKLAND. The surface of this township is much varied: in many places rising into swelling uplands, with the intervals rather swampy. Yet the soil is, we are told, in general, excellent, and even the wet lands are by no means of a bad quality. The rear and south-east centre of Buckland, however, is mountainous and barren, entirely unfit for agricultural purposes. Still the other parts are well timbered and watered, with many good situations for mills, and much meadow-land along the borders of the streams. Only one fourth of this township has been surveyed, which is now the property of William Holmes, Esq. of Quebec. Population about 30 persons, and lands ungranted, 20,000 acres.

STANDON, lying to the south-east of the former. A rough hilly country and very indifferent land. The good parts of the land at the rear of Frampton are already granted, but there is a part between the river Etchemin and the lake, near the south angle of the township, which is said to be excellent upland, and well calculated for settling. Of the no southward al entirely occu into Seignio give any pa one townshij Seigniory, w Ashford, good, though bearing pine versed by roo The next o

others, by pr rence, &c., a dations. The only to three is called

> BUNGAY,-Ixworth, to the sout 32,000 acres than 1200 ac the whole of and has been of it is in a f mainder of t pine timber, river Ouelle Quebec.

of

n,

re

a

V-

١.

er

ıd

h

s,

'e

S

d

1-

ıl

d

ł

.

,

3

Of the next county, namely, L'ISLET, running southward also from the St. Lawrence, being almost entirely occupied with French Canadians, and divided into Seigniories, we do not think it necessary to give any particular description. It contains only one township, situated as usual in the rear of the Seigniory, which is called

ASHFORD, and the soil is not spoken of as very good, though susceptible of cultivation, and at present bearing pine, beech, maple and spruce. It is traversed by rocky cliffs, and watered by small streams.

The next county is KAMOURASKA, fronted, like the others, by prosperous Seigniories, along the St. Lawrence, &c., and possessing many inland recommendations. The lands left for free soccage amount only to three projected townships, the first of which is called

BUNGAY,—of which we have no account.

IXWORTH, situated at the rear of the Seigniory and to the south of the river Ouelle. Here there are 32,000 acres ungranted and unlocated; but no more than 1200 acres of this township have been surveyed, the whole of which is said to be most excellent land, and has been granted to Mathew O'Meara, and part of it is in a forward state of cultivation. On the remainder of this township is a large quantity of good pine timber, much of which is transported by the river Ouelle to the St. Lawrence, and thence to Quebec.

WOODBRIDGE, lying between the two former, but as yet unsurveyed.

Another county in this district is LOTBINIERE, meeting also the St. Lawrence, the land of which is described to be in general of excellent quality, although it is less abundantly watered than most others. As this county is entirely distributed into Seigniories, and occupied by French people, we do not think it necessary to give any further particulars regarding it.

The county of MEGANTIC, in this district, and lying north of the lake of the same name, skirts the boundary line of the United States to the south, and runs along the Chaudiere to the west. This inland county is entirely free of Seigniorial grants, and divided into townships. The population that has as yet spread over it consists of English, Irish, Scotch, and Americans, without any native Canadians; it there-³ fore may require a more particular description. Its extreme length is 65 miles, its breadth 28; it is divided into sixteen townships, and contains 1465 square miles. The surface of this county, says the official surveyor, is mountainous and broken, presenting, however, large swells of excellent land and meadows; and, notwithstanding the irregularity of its surface, it possesses considerable advantages in its soil and timber. It is well and conveniently watered by streams and lakes; and towards the lake, which gives name to the county, the scenery is described as Craig's road ments, as w particularizin alphabetical

ADSTOCK, vet surveyed. BROUGHTC contains, we at present m elm, and oth of an inferic the hollows, vated. would ship is mode been made at act of the p ceived a gran has made son cultivating so mills. The p 75, and there

COLERAINE lying to the s Tring, and we smaller lakes

Dorset, or and encompas still unsurvey township is al

59

scribed as beautiful. It is traversed in chief by Craig's road, along which are the principal settlements, as we shall have occasion to notice when particularizing the townships, the first of which, in alphabetical order, is

ADSTOCK, adjoining Tring and Thetford, and not yet surveyed. Then

BROUGHTON, which, though rather mountainous, contains, we are told, much land of a good quality, at present much stocked with beech, maple, birch, elm, and other useful timber, besides abundance more of an inferior quality. There is good grass land in whe hollows, and many of the inferior swells, if cultivated, would produce good grain crops. The township is moderately watered, and some roads have been made at the expense of the government by an act of the provisional parliament. A Mr. Hull received a grant of 22,000 acres in this township, who has made some progress in forming a settlement, and cultivating some part of it, besides erecting some mills. The population, however, in 1829, was only 75, and there was still unlocated 12,400 acres.

COLERAINE, as yet only a projected township, lying to the south of Thetford, and to the west of Tring, and watered by lake St. Francis, besides some smaller lakes and streams.

DORSET, on the west side of the river Chaudiere, and encompassed on the other sides by various lands still unsurveyed. The most inferior part of this large township is along the rocky bank of the river Chau-

r, but

IERE, ich is ality, most into 'e do ulars

and ; the and and ided yet and ere-Its 18 65 the rend of in ly e, e-

diere, and the rest is said to consist chiefly of fine rises of good land, very fit for tillage, and every where favourable for the culture of hemp and flax, which are well known to require the best soils, though no settlements are as yet made on it. The usual valuable timbers at present grow upon this township, which is admirably watered throughout by lakes and rivers, and on the banks of the streams are some fine breadths of the best meadow land. The whole belongs to the heirs of Simon M'Tavish, Esq., who, no doubt, has an agent for it at Quebec.

GAYHURST, on the Chaudiere—projected. Watered by the Eugenie, &c.

HALIFAX. Soil generally very good. Low to the north-east, and a few swamps here, but rises and is uneven towards the south. The south-east half has been granted, but none of it is cultivated. Ungranted, 7200 acres. Intersected, in part, by Craig's road. Population, 15.

INVERNESS,—next the former. The land to the south is of a superior quality, and the rest above mediocrity, except an extent of swamp of about 8000 acres to the northward, which is covered with hemlock, spruce fir, and cedar; excellent timber on the dry lands. Watered by lake William, and several small rivulets. Ungranted in 1828, 15,500 acres. Population, 117. Saw mills, 7.

IRELAND,—betwixt Halifax and the former. Land to the north-west is of a good quality; the southeast, a series of rugged hills, with small lakes and swamps in 1 has been sur bited by a fev and Craig's 1 acres yet ung 1; saw ditto, LEEDS. T

the north-eas Well wooded. Becancour, an siderably sett 173. Saw-mi

NELSON, ly mentation to tolerably god south-east en perior to the beech, birch, spruce, hemle No part of 1 vation.

> OULNEY,-SHENLEY. an irregular 1 and Tring. ' though in son Wooded, but under cultivat SOMERSET,

61

swamps in the intervals. The north-west quarter has been surveyed and granted, and is partly inhabited by a few settlers. The whole is well watered, and Craig's road passes through it. Above 14,000 acres yet ungranted. Population, 181. Corn mills, 1; saw ditto, 1; taverns, 1.

LEEDS. The land generally very good, except in the north-east quarter, where it is poor and stony. Well wooded, and watered by several branches of the Becancour, and intersected by Craig's road. Considerably settled and cultivated of late. Population 173. Saw-mills, 2. Ungranted lands, 5,225 acres.

NELSON, lying between the former and the augmentation to Lotbeniere. The land is low, but tolerably good, and well watered. Towards the south-east end are some rising grounds, much superior to the opposite side. The timber is maple, beech, birch, and pine, besides basswood, cedar, spruce, hemlock, &c., on the low and moist ground. No part of this township was lately under cultivation.

OULNEY,-projected only, as yet.

SHENLEY. This, like some of the above, is rather an irregular tract than a township, between Dorset and Tring. The surface is irregular in some places, though in some parts the soil is moderately good. Wooded, but not well watered. No part of the tract under cultivation.

Somerser, to the north-west of Halifax and In-

f fine every flax, soils, The this it by eams and. vish, bec. ered

the d is has ted, ad.

the ne-000 mthe ral es.

nd

h-

nd

verness; lying low, but in general of a tolerably good quality. Well timbered and watered.

THETFORD, between Broughton and Ireland.— Though generally mountainous, this township has a few intervals of good land; but that to the southeast is very indifferent, lying upon a bed of stone. Well watered, and but little wood.

TRING, between Broughton and Shenley. A good deal of land fit for tillage in this tract, and some excellent timber. Very well watered. Population, 10 persons.

WINSLOW, between Gayhurst and Stratford; not surveyed.

In the county of Quebec, which is mostly granted in seigniories and fiefs, the only townships are STONEHAM and TEWKESBURY, lying contiguous to each other in the interior, and subdivided many years ago, yet still but indifferently settled. Great part of the surface of both is mountainous, rocky, and unfit for cultivation; yet there are some scanty patches of tolerable land in the vallies, and the part extending towards the river Jacques Cardiere is chiefly arables. Population, 70 persons.

DISTRICT OF THREE RIVERS.

The district of THREE RIVERS, lying next higher up the St. Lawrence, and including in its original enumeration tl inferior but fert south, is still a field of extensi the former, to which, and its ries; but in its is surveyed intc and rivers: an mildness of the of great interes surface of the (level near that 1 in the neighbou broad swells, an Near the St. La is light and san infinitely better the townships, noticed in speak

On the St. I Becancour, inclu St. Nicolet and Drummond in th townships to the of this county is tains 1,674 squa provisional parlibetical order is t

Acton, betw

ibly

s a

th-

ne.

od

X-

10

ot

эd

'e

0

'8

of

t

f

Ş

63

enumeration the greater part of the townships in the inferior but fertile district of St. Francis, towards the south, is still more important to the enquirer as a field of extensive future settlement. It extends, like the former, to both sides of the St. Lawrence, along which, and its principal rivers, it is settled in seigniories; but in its interior portion, towards the south, it is surveyed into townships, well intersected by roads and rivers; and from the quality of the land, the mildness of the climate, and the local advantages, is of great interest to land purchasers and settlers. The surface of the country, south of the St. Lawrence, is level near that river, until it approaches the townships in the neighbourhood of Ascot, where it rises into broad swells, and in some parts becomes mountainous. Near the St. Lawrence and the frontier rivers the soil is light and sandy, but receding inwards it becomes infinitely better. There are also several villages in the townships, and the streams and lakes will be noticed in speaking of the counties and townships.

On the St. Lawrence, south and west of the river Becancour, including also the main branches of the St. Nicolet and the St. Francis, is the county of Drummond in this district, which is entirely laid out in townships to the number of 19. The extreme length of this county is 66 miles, its breadth 47, and it contains 1,674 square miles; sends one member to the provisional parliament. The first township in alphabetical order is the inland one of

Acton, between Roxton on the Yamuska and

Grantham. The land is level, and lying rather low, with wooded swamps. About one half has been granted, but no part settled.

ARTHABASKA, on the Nicolet, south of Bulstrode, not settled. Many parts of the land good where it is high, but the lower lands swampy.

ASTON, and its augmentation on the Becancour, and to the rear of the seigniory of that name. On the abovenamed river, and the river Blanche, the banks are picturesque, the lands are rather high, but inward they descend into a low flat. The soil is in general good, and promises to be very productive by cultivation. Oak, elm, pine, beech, birch, maple, &c., grow near the rivers, with which it is well watered. A few settlers in the front ranges. A road leads into the southern townships. Above 26,000 acres as yet ungranted.

BULSTRODE, inland, and south-east of the Becancour. In general level and low, with numerous swamps and *brulés*, particularly towards the centre, but some few places higher land. The swamps and low lands are in some places of a sandy soil, and in others a black mould. There is only one settlement which is on the Becancour, and contains 40 souls.

CHESTER, to the rear of Arthabaska. The soil very fit for the purposes of agriculture, and the advantages, in point of locality, considerable. Well wooded and tolerably well watered. Craig's road traverses it diagonally. Ungranted, 4,975 acres. Population, 10 persons.

DURHAM, on the inland part of the St. Francis, and

between A good, prese tracts. Wc merous sma bridges, one a ravine forn ville road r several settl many excelle pulation, 36' GRANTHA

which river tl Quantities o of the stream pulously sett tural grass, ripe, is little ble proprieto hold lands h portions of i Richardson. road, between this township ville ferry to which also p bridges, a vill tholic church saw-mills, fo asheries, two and the popul

between Acton and Ely. The land is in general good, presenting several extensive and improvable tracts. Wooded like the others, and watered by numerous small rivulets. This township contains two bridges, one over the Black River, and the other over a ravine formed by the St. Francis. The Drummondville road runs also through it, on which there are several settlements. There are two saw-mills, and many excellent mill seats on the Black river. Population, 367.

GRANTHAM, on the west side of the St. Francis, on which river the ground is high, but broken into ravines. Quantities of iron ore is found in the neighbourhood of the stream. Large extents of the land in this populously settled township produce fine luxuriant natural grass, which, drying upon the ground when ripe, is little inferior to good hay. Several respectable proprietors living in Montreal and Drummondville hold lands here, and to about 30 Canadian families portions of it have been sold, on credit, by a Mr. Richardson, at 5s. per acre. There is both a post road, between Quebec and Boston, running through this township, and another road from Drummondville ferry to Wickham higher up the St. Francis. which also passes through it. There are also two bridges, a village, (Drummondville,) two Roman Catholic churches, two schools, two corn-mills, three saw-mills, four tanneries, four pot and four pearl asheries, two taverns, a carding and a fulling mill, and the population is about 400. Though there is

low, been

ode, re it

our. the nks rard eral ivarow setern . anous tre. ind lin ent ioil adell ad es. nd

F

much good land in this township, that through which the chief road passes is flat, sandy, and but little suited for cultivation.

HAM, between Weedon and Tingwick, possesses land that might be brought into cultivation with much advantage. The surface is diversified by swells rather than hills, which are covered with wood, and in several places the low grounds are swampy.

HORTON, to the west of Bulstrode, is a small irregular tract, with the Nicolet running through it, and contains only one settler.

KINGSEY, on the east bank of the St. Francis, and between Shipton and Warwick. The front on the river, where also a road runs, and the side next to Shipton, are of the best quality of land, and are already settled to a population of above 300 persons. The parts adjoining Warwick and Simpson are low and swampy, covered with cedar and other woods. Several branches of the Nicolet also water this township advantageously, and from the fertility of the soil and other circumstances, it is likely to thrive and become populous. The family of Donald Maclean hold a part of this township. Ungranted, 12,100 acres.

SIMPSON, north of the former, is low and level, with very few swamps, and is of a good quality for the cultivation of grain of all sorts. Lying also on the St. Francis, a few settlers, amounting to a population of 35, have planted themselves on this side next the road; and several branches of the Nicolet, by which it is also watered, present some good mill seats. STANFOLD and Bulstrod little land fit TINGWICK surveyed.

UPTON is to the northis in genera covered with road through amount of 27 the St. Franc spots of toler

WARWICK poor, and exc sterile tract, lock.

WENDOVER Francis is bes short distance where the soi

WICKHAM, and Durham. interior and r of cultivation. two beforeme elevated and c soon be made high road betw this township

ich

ttle

ses ith

ells

ind

re-

ind

ind

the

to

are

ns.

OW

ds.

vn-

soil

be-

old

3.

ith

the

the

on

the

ich

STANFOLD, on the Becancour, between Somerset and Bulstrode, is low and extremely swampy, with but little land fit for cultivation.

TINGWICK, between Chester and Kingsey, not surveyed.

UPTON is of an irregular figure, on the St. Francis, to the north-west of Acton and Grantham. The land is in general flat and low, with extensive swamps covered with tamarack, alder, and cedar. There is a road through it, which is settled however to the amount of 277 persons; and here, and by the side of the St. Francis and other streams, there are a few spots of tolerable land.

WARWICK, on the Nicolet, north of Tingwick, a poor, and excepting the first three ranges, a perfectly sterile tract, thickly covered with spruce and hemlock.

WENDOVER, near Simpson. The land near the St. Francis is best and will admit of cultivation, but a short distance thence it sinks into low deep swamps, where the soil is chiefly sand and gravel.

WICKHAM, on the St. Francis, between Grantham and Durham. The land is generally level, but the interior and rear are swampy and but little capable of cultivation. Near the river, and also towards the two beforementioned townships, the land is more elevated and considerably better in quality, and might soon be made to produce most sorts of grain. The high road between Quebec and Boston leads through this township, and the mail passes once a week.

Hence there are settlers to the amount of 256 of a population, with one corn and one saw mill.

WOLFSTOWN, on the upper branches of the Nicolet,
and between Ham and Ireland. The north-west half of this township is moderately good, but the southeast is a mere chain of rocky heights of no use.

WOTTON, to the west of the above,-unsurveyed.

The county of NICOLET, on the St. Lawrence, consists chiefly of seigniories and fiefs on that river and the Nicolet. It contains only two townships in the rear of these, viz.

BLANDFORD, to the west of the Becancour. The land is generally level, with many good savannas, and the soil for the most part good. This township is well watered by several small streams and lakes besides the above, but having been but lately granted in free soccage, there is no road through it, but a winter one 15 miles in length. About 600 acres, however, have been cleared along the Becancour, and a saw-mill erected.

MADDINGTON, lower down the same river, which separates it from the townships of Bulstrode and Aston. The land is low in the interior and towards the south, but more elevated towards the west and south-west. There are many savannas, and the soil in general is tolerably good. In some places it is of a superior quality, in others rocky and bad. In the urveyed parts contiguous to the river, the land is as good as that of Aston. Only one settlement, however, of 12 persons, is made near the Becancour. A winter road r good situation

The next co RICE, lying o along the rive of Three Rive Maurice. Th iron mines an founderies; i potash-kettles work used in 300 persons, English and dians. There banks of the ! granted to th ceded to settle ries and fiefs are only three

CAXTON, ly forges of the other townshi Etienne, &c., This township provincial go opened throug direct commu by water, nan land is great very few sett]

winter road runs through it, and there are several good situations for mills.

a

et,

alf

h-

d.

n-

nd

he

he

18.

ip

es

ed

a

28,

ır,

ch

nd

rds

nd

oil

of

he

as

w-

A

The next county in this district is that of St. MAU-RICE, lying on the north of the St. Lawrence, and along the river of the same name, including the town of Three Rivers, and the well known falls of the St. This county is chiefly remarkable for its Maurice. iron mines and its numerous and extensive forges and founderies; in which are manufactured the stoves, potash-kettles, and every kind of large cast-iron work used in the provinces. These employ nearly 300 persons, the overseers and model-makers are English and Scotch, and the workmen chiefly Cana-There is much good land along the lofty dians. banks of the St. Maurice, but it having been originally granted to the lessee of the forges is not yet conceded to settlers. The rest is chiefly held in seigniories and fiefs, as usual in Lower Canada, and there are only three townships laid out in the interior, viz.

CAXTON, lying between the lands belonging to the forges of the St. Maurice to the south-east, and the other township of Hunterstown; the seigniory of St. Etienne, &c., being in front towards the St. Lawrence. This township having attracted the attention of the provincial government, two good roads have been opened through it and many bridges built, whereby a direct communication is opened to the St. Lawrence by water, namely the river du Loup; the value of the land is greatly enhanced, although as yet there are very few settlers. In general the land is low, with a

few thickly wooded hills, and in most places through which the roads have been cut, it is described to be of the best quality, with maple, birch, beech, and ash some savannas, and cedar spruce, &c., on the lower parts.

HUNTERSTOWN, joining the former, is described by the surveyor as a tract of very little value, being a continued stratum of rock lying very near the surface; and towards the rear it rises into broken and almost mountainous ridges, but generally well wooded.

New GLASGOW, not surveyed.

The important county of SHERBROOKE, divided ventirely into townships, and occupying great part of the interior district of St. Francis, remains next to be It has the county of Megantic in Quebec noticed. district to the east, Drummond in its own district to the north, and the province line dividing it from the United States to the south. Its extreme length is 68 miles, its breadth 57, and it contains 2786 square miles. It contains three villages, the chief of which, Sherbrooke, may be called the county town, and is the seat of the district court of St. Francis. This county sends two members to the provincial parliament, is well watered by the St. Francis and numerous other streams and lakes, and already contains a population of between 5 and 6000 souls. The face of the country in the vicinity of Eaton and eastward, is generally level to the ridge of highlands towards the head of Connecticut; to the west, in the vicinity of Orford, the la high ridges. generally of § respect posse locality, and it, which are ing new settle Lawrence to village of She

From the in hereafter to b present it is la in alphabetica

Ascor, adv of the St. Fra In every poin is a desirable quality, and s poses of the contains con water, as wel some of which Settlements c here, and sev attained a d shows their i no part of the 1803. The in most par native Ameri

f

۲

1

)

1

ł

f

3

C

)

B

3

3

1

3

8

5

f

3

) f 71

Orford, the land is uneven and broken, and presents high ridges. The soil and timber are described as generally of good quality, and the country in every respect possesses considerable advantages from its locality, and the numerous roads which run through it, which are skirted, for the most part, by flourishing new settlements. The chief route from the St. Lawrence to the United States passes through the village of Sherbrooke.

From the importance of this large tract, it is likely hereafter to be subdivided into several counties. At present it is laid out into twenty-nine townships, which in alphabetical order are as follows :---

Ascor, advantageously situated on the upper parts of the St. Francis and between Compton and Eaton. In every point of view, says the surveyor-general, this is a desirable tract. The land is of exceedingly good quality, and so well varied as to answer all the purposes of the farmer. It is both well watered and contains considerable facility of inland carriage by water, as well as presenting numerous sites for mills, some of which have already been taken advantage of. Settlements on a very large scale have been made here, and several farms by the sides of rivers have attained a degree of flourishing superiority, which shows their improvement to have been very rapid, as no part of the land was granted prior to the year 1803. The majority of the settlers here, as well as in most part of the neighbouring townships, are native Americans, who have taken the oath of alle-

72

giance to the British Government, and who, adapting their operations to the nature and quality of the materials they have to work upon, make much better farmers than the Canadians.

This township contains two villages. Sherbrooke, occupying an elevated situation on both banks of the Magog, at the forks of the St. Francis, contains 75 houses, a population of 350, two churches, and is considered the emporium of the township trade, on its transit to the St. Lawrence, which consists chiefly of pot and pearl ashes, horses, horned cattle, and some sheep. Lennoxville is the other village, situated about three miles south of the former, and contains one church, 20 houses, and a population of 120. A rich mine of iron ore much impregnated with sulphur has been discovered on a farm near Sherbrooke, and a mineral spring near the centre of the township. The cultivation of hemp has been found productive, and the distillation of whiskey from potatoes is a source of much profit. Whole population of the township about 1000-2 corn-mills, 3 saw-mills, 2 each pot and pearl asheries, 5 stores, and 3 taverns.

AUCKLAND, lying at the southern extremity of the county, between Emberton and Clifton, near the boundary line, is uneven and rugged, in some places mountainous, and in others sinks into swamps. The level and dry tracts have a soil moderately good, and some portions are rich enough for the cultivation of hemp. Well watered, and a sort of footpath runs through it, by which the Indians make their way to the Chaudiere but no part of

BROMPTON, and Ely, is to able, but in th is of a fair qua It is watered the St. Franci ments have be pulation, 255.

BURY, lyir Of this townsl but the land is soil and very is butternut, r is watered by Vermont, and marked and b CHESHAM,

CLIFTON.

surface is mor generally goc Watered by t falling into th pidly improvin and the settle and on the Sa in different facility, and There are 2 J a saw-mill, a

the Chaudiere. The north half has been granted, but no part of the whole is as yet settled.

BROMPTON, west of the St. Francis, between Orford and Ely, is to the south, uneven, rocky and untractable, but in the north part and by the river, the land is of a fair quality, and fit for good crops of grain. It is watered by a lake and several streams besides the St. Francis, and on the latter river several settlements have been formed which are doing well. Population, 255.

BURY, lying between Dudswell and Hampden. Of this township only one quarter has been surveyed, but the land is reported to be of a moderately good soil and very susceptible of cultivation. The timber is butternut, maple, basswood, beech, ash, &c., and it is watered by small streams. An intended road into Vermont, and joining Craig's road, has already been marked and blazed.

Снезнам, projected only.

3

CLIFTON, between Auckland and Eaton. The surface is mountainous and broken, yet is the soil generally good, as indicated by the best sort of trees. Watered by two or three rivers and many streams falling into the St. Francis. Some roads, but not rapidly improving, and one bridge. A population of 88; and the settlements are chiefly on the road to Eaton, and on the Salmon river. There are some swamps in different directions which might be drained with facility, and there is much unexceptionable soil. There are 2 pot-asheries, a pearl-ashery, a corn-mill, a saw-mill, and a school.

CLINTON, a very small township, is most agreeably situated at the south extremity of the lake Megantic. The soil, in general, is of the very first quality, exhibiting many large patches of luxuriant pastures. Although this small tract abounds with good situations, where the land is fit for any species of agriculture, and is well watered by the Arnold, and other streams falling into the lake, no part has yet been settled.

COMPTON, joins Ascot and Clifton, and the land is in no respect inferior to that of the former township. In various parts, it has many wide spreading but gentle rises of most excellent land, thickly covered with the best woods; is completely watered, and through the most cultivated parts roads have been opened, and bridges thrown over the river, which are kept in good repair; so that an eligible communication is formed with the main road to Quebec, and the state of Vermont. Numerous flourishing settlements skirt the banks of the rivers, which, with the thriving industry of a population already exceeding 1200, are fast introducing commerce, and confer a comparative importance upon this increasing township. There are not less than 7 saw mills, 2 corn do., 1 carding do., 1 fulling do., a pot-ashery, a pearl do., 2 stores, 2 taverns, and a school.

CROYDON, on the province line-not surveyed.

DITTON, between Marsden, Hampden, and Emberton, is irregular in its surface, some places rising into large eminences; but, in general, the soil is moderately g sected by sever and the south granted, but acres.

DRAYTON, 1 Emberton, is branch of the has neither b quality of the above 20 fan already taken occupied by th dispute betwee of the States. also Back lal bridges, and t 100 acres clea Population, 60

DUDSWELL, places uneven a considerable into Wotton, t wholly free fro called the Ball timber in this it is applicabl Francis, with irrigation, but laid out, and s

is moderately good, and timbered well. It is intersected by several streams that fall into the St. Francis, and the south-west quarter has been surveyed and granted, but no part settled. Ungranted, 33,000 acres.

e

t

h h

8

d

t

e

r

-

y

l,

e

h

.

.,

g

h

-

r

-

n

a

1

DRAYTON, lying in the rear of Auckland and Emberton, is bounded, on the south, by the main branch of the river Connecticut. This township has neither been surveyed nor granted, but the quality of the land may be inferred from the fact, of above 20 families from the United States, having already taken up a settlement on it. The lands occupied by these persons form one of the points of dispute between his Majesty's government and that of the States. It is watered by several streams, as also Back lake: there are some roads, and two bridges, and the principal settler, a Dr. Taylor, has 100 acres cleared, a good house, and a distillery. Population, 60.

DUDSWELL, between Weedon and Bury, in many places uneven in surface, and in one place rises to a considerable mountain, that stretches westward into Wotton, the top of which, being flat table-land, wholly free from trees or underwood, causes it to be called the Bald Mountain. A great variety of good timber in this township, and where the land is level, it is applicable to the culture of grain. The St. Francis, with other streams, provide a complete irrigation, but only one quarter of this tract has been laid out, and some farms have obtained considerable

prosperity. A line of road, pursuant to an act of the Assembly, is now in progress through this township, which will much benefit it.

EATON, between Newport and Ascot, east and west, is of a uniform and favourable quality generally, although the north-west part is rather low and swampy, and the other parts may be called hilly, being a series of bold swells, whose bases may be traced by the sources of numerous small brooks with which this tract is sufficiently watered : much of the soil is stony, and occasionally sandy. 'Towards the north-west,' says the surveyor, ' at an angle with the horizon of between 60 and 70 degrees, masses of granite are occasionally met with on the surface, as well as large masses of alluvial rocks, some having the appearance of vitrifaction. Slate of good quality is also abundant, and some blacklead ore has been found. Α great part of the west half has been settled : there are some middling roads; about 9000 acres are already cleared, and the population is above 800. The township is already divided into 2 parishes, in each of which there is a Protestant church. There are not less than 6 saw-mills, 3 corn do., a carding and a fulling do., 2 taverns, a tannery, a pot-ashery, a pearl do., and a distillery. Ungranted, about 3100 acres.

EMBERTON, between Ditton, Auckland, and Drayton, and watered by the Margalloway, as yet only projected.

GARTHBY, north-east of Weedon, and nearly divided by the lake St. Francis, only projected.

HAMPDEN, Ditton, Ling township.

HEREFORD east and we Clifton. Th the Connect greater part general, app well watered necticut, on about 26 fam grazing, and neat cattle, ford mountai 2 King's hig the timber is 2 schools, t corn do., and luxuriantly, land ungrant

LINGWICK townships of of Bury and the land, to watered by Francis; the but none of i MARSTON, and between

e

э,

d

1,

d

g

y

is

7,

,,

of

e

e

e

-

4

е

y

lof

)t

a

-

y

y

HAMPDEN, an irregular tract between Marston, Ditton, Lingwick, and Greyhurst,—projected as a township.

HEREFORD, between Drayton and Auckland, east and west, and on the boundary line south of The surface is uneven, and, approaching Clifton. the Connecticut river, rather mountainous, yet the greater part of the land is tolerably good, and, in general, applicable to agricultural purposes. It is well watered by the subsidiary streams of the Connecticut, on which, to the south of the township, about 26 families are settled. It is well adapted for grazing, and some settlers on it keep 30 head of neat cattle, besides horses and sheep. The Hereford mountain is in the north-west part; there are 2 King's highways through the township, 4 bridges, the timber is various, and in general good; there are 2 schools, to a population of 160, 2 saw-mills, a corn do., and a pearl-ashery. Flax and hemp grow luxuriantly, and there are above 16,000 acres of land ungranted, and unlocated.

LINGWICK, to the north-east of the unsurveyed townships of Stratford and Hampden, and south-west of Bury and Weedon, is similar, in the quality of the land, to the level district of Dudswell. It is watered by several streams that run into the St. Francis; the west half has been surveyed and granted, but none of it as yet settled.

MARSTON, on the west side of the lake Megantic, and between Clinton and Hampden, is watered by

several streams and small lakes, besides the principal one in its front, near which are some good meadows. The land, though irregular in surface, hilly, and in many places very stony, is mostly of a moderately good soil. One quarter of this township has been granted, but no part as yet settled. The scenery near the lake, from which the land rises gradually, clothed with rich verdure, and groups of stately trees, is described as enchantingly romantic. The water abounds with fish, and the country is the resort of almost every species of game. Ungranted, about 44,000 acres.

MELBOURNE, on the St. Francis, and between Durham and Brompton, is well timbered and watered and already contains several large settlements; there are some good roads in progress, and 7 bridges have been laid over the several streams. The land is described as of quite a superior quality; a large extent of it is the property of the Honourable John Caldwell, which, though very valuable, is yet in a state of wilderness. Roads are projected through the part along the St. Francis; there are already several saw-mills at work in other parts, with pot and pearl asheries, and the population at survey was 526.

NEWPORT, between Eaton, Ditton, and Bury. 'The land is in many parts uneven in surface, but the general tendency of the soil is good, and even the swampy land is described as fit for culture. The North river runs nearly through the middle of this township, from the banks of which the land rises in a series of Besides that 1 running into traverses the site angle are and the roads a bad state. good sort; a cleared; the j a saw mill, a acres still un this township has also been

ORFORD, or and Brompto is rough and containing so for tillage. I roads, although thoroughfare. runs through it has a popu and feed a lar

SHIPTON, b say. The lan form and supe all within the by a large bra rivulets flowin Here the Nic

al

S.

n

ly

n

y

y, ly

le

rt

ıt

n d

,

18

d

n a

e l

ł

e

e

e

e

3

1

a series of gentle swells to the north and south. Besides that river, there are numerous small streams running into it, and also into the Newport, which traverses the south-west angle. This and its opposite angle are hilly; none of the rivers are navigable, and the roads that are as yet made through it; are in a bad state. The timber on this township is of a good sort; about 1000 acres of the land are already cleared; the population is about 100, with a corn and a saw mill, a pot and a pearl ashery, and 15,000 acres still ungranted. Slate has been obtained in this township in great abundance, and blacklead ore has also been found.

ORFORD, on the Magog, between Ascot, Hatley, and Brompton, and near the village of Sherbrooke, is rough and mountainous in surface, and, though containing some good timber, is almost entirely unfit for tillage. It is well watered, but has no regular roads, although one is projected, which must be a thoroughfare. There is a high chain of mountains runs through this township. Still, from its situation, it has a population of 242, who raise some grain, and feed a large quantity of cattle.

SHIPTON, between Melbourne, Windsor, and Kingsay. The land of this township is of a pretty uniform and superior quality, being decidedly the best of all within the district. It is exceedingly well watered by a large branch of the Nicolet, as also by several rivulets flowing from the uplands into the St. Francis. Here the Nicolet is navigable for boats and scows

hence to the St. Lawrence, and, with the St. Francis, now forms an excellent water-conveyance. The roads in this important township are not yet complete; yet there are 2 villages, Richmond, and Interior, 1 Protestant church, 4 corn-mills, 2 carding, a fulling, 2 cloth, and 7 saw-mills, besides 3 tanneries, a hat manufactory, and more other indications of increasing industry and importance, than there is here space to enumerate. The population, last survey, was 917, while there were 1800 acres ungranted.

STOKE, on the east bank of the St. Francis, between Windsor and Dudswell, is well watered by the streams meeting that river; the wood good; and though a few swamps, or wet lands occur, in some places the soil is of first-rate quality. There are several large extents of most luxuriant meadows on this as yet neglected township, on which there are no roads, and 7000 acres remain still ungranted.

STRATFORD, between Winslaw, Garthby, and Lingwick, projected.

WEEDON between Ham and Lingwick, only projected.

WESTBURY, a small, triangular-shaped township, containing little more than 12,000 acres, lies between Stoke, Eaton, Dudswell, and Bury. The east side is rough, swampy, and inferior land, but to the west it is much better, and capable of tolerable production. Well watered, the population 56, with a corn and a saw mill.

WHITTON, between Adstock, Stratford, and Gayhurst, projected only. WINDSOR, or rear, is a fine varied, so as to kind of produc upon an undula spersed by a few watered. But li yet been settled population is sta

DIST

The next gro higher up the ! Montreal, emb County of that 1 distance on bo ing the upper p between it and extent on its general charac settled parts. mountains in th the province lin it assumes a bo. mountainous, p and the vicinit Lawrence, there Ottawa at the

s,

ls

;;

r,

g,

at

ıg

to 7,

e-1e

ıd

10

re

n

re

g-

0-

р,

e-

ne

to

le

th

y-

81

WINDSOR, on the St. Francis, with Wotton in its rear, is a fine tract of land, the soil excellent and varied, so as to be fit for the cultivation of almost any kind of produce. The best sorts of timber grow upon an undulating surface of land, which is interspersed by a few swamps, and the whole is sufficiently watered. But little of this excellent land, however, has yet been settled, no mention is made of any road; the population is stated at 151, and there is 1 corn-mill.

DISTRICT OF MONTREAL.

The next great division of Lower Canada, lying higher up the St. Lawrence, is the large district of Montreal, embracing the Island, Seigniory, and County of that name, and extending to a considerable distance on both sides of that river; also bordering the upper province on the Ottawa, in the angle between it and the former, as well as to an immense extent on its northern side. This district in its general character is low and level, especially the settled parts. There are, however, a few isolated mountains in the southern section of it; and towards the province line which forms its southern boundary. it assumes a bolder outline, and is in some parts even mountainous, particularly in Hemmingford, Bolton. and the vicinity. On the northern side of the St. Lawrence, there is a ridge of mountains crossing the Ottawa at the Grand Calumet, and north of this

G

ridge the country is more or less hilly and uneven, until it meets the Hudson's Bay territory. An excellent soil, in general; a salubrious and temperate climate; most favourable locality for the purposes of commerce, and numerous public roads traversing it in every direction, make this extensive tract of country most interesting as well to the settler as to the land speculator and commercial man.

Like the other districts of Lower Canada which were at first settled by the French, its frontier parts next the chief rivers have been granted in seigniories, excepting along the Ottawa, on which a great number of townships has been laid out for English settlers, which, as well as those in the rear of the seigniories, it shall be our business to describe as far as they have been surveyed. It need scarcely be added, that these townships are daily becoming more important from their local situation, as the country around becomes settled. The district is divided into 9 counties, which contain 70 seigniories, 6 fiefs, and 59 townships. The counties stand in alphabetical order thus :—

Acadie.La Prairie.Beauharnois.L'Assomption.Berthier.Missisqui.Chamblay.Montreal.Lachenaye.Ottawa.

Acadie county, in the ancient county of Huntingdon, lying between the river Richelieu and the St. Lawrence, and bounded on the south by the province line seigniories, a is. It is or the populati one-half Can Americans, chief busines

SHERRING between He river La To streams, it is timber much exceptionable which it is in east there as thickly grow To the sout into eminence river is not na down to the and about th thriving settl number of C principal land doc, has com erected a hem

Beauharnois the St. Lawr river Chateaug section, whose

٦,

n

e

of

it

of

10

:h

ts

8,

1-

sh

10

ar

)e

Ig

10

18

1-

id

t-

10

10

83

province line, contains only one township, with two seigniories, and two islands in the river on which it is. It is only 22 miles long, and 20 broad; and the population, which is nearly 10,000, is about one-half Canadian, and the other half consists of Americans, English, Irish, and Scotch. But our chief business is with the township of

SHERRINGTON, which is an irregular-shaped tract between Hemmingford and Chateauguay, on the river La Tortue, with which, and several smaller streams, it is conveniently watered; the soil and timber much diversified, but almost the whole unexceptionable as to quality, with the latter of which it is in general well covered. To the northeast there are many swamps, some of which are thickly grown with black ash, others with cedar. To the south-west, the land rises in many places into eminences, and the soil is various. The chief river is not navigable for boats, but rafts are brought down to the La Tortue mills. There are two roads, and about the 8th and 9th ranges is a small and thriving settlement of English families, besides a number of Canadians who are settled on it. A principal land-owner in this township, Mr. Languedoc, has commenced the cultivation of hemp, and erected a hemp-mill. Population, 3125.

Beauharnois county, west of the former, and on the St. Lawrence at the boundary-line, with the river Chateauguay running through it, is a triangular section, whose extensive frontage to the St. Law-

G 2

rence, as well as its agreeable climate and large population, give it great advantages. Besides its seigniory of the same name, extending 6 miles on St. Lawrence, and a tract of Indian lands, and an Indian village to the west, it contains several parishes and improving villages, the principal of which are Beauharnois, St. Regis, and Dundee, and others in townships immediately to be noticed. It sends two members to the Provincial Assembly, which are elected at a village called St. Clement; its length is 55 miles, and its breadth 22; the population is above 14,000, one-third of which is composed of native Canadians, and the remainder is Scotch, Irish, Americans, and Indians. Its first township is

GODMANCHESTER, on the lake St. Francis, or part of the St. Lawrence, and the boundary-line: it is bounded in the rear by the river Chateauguay, which separates it from the neighbouring township of Hinchinbrook. This is in point of soil, timber, climate, situation and local advantages, a most valuable tract; and is $14\frac{1}{2}$ miles in front, by an average depth of 7 miles.

The lands on the borders of the lake, and the river, in the rear of this township, are low, and in many parts contain excellent meadows, but ascend as usual towards the interior into large swells of hard timbered land. Many Scotch settlers are mixed among the Canadians in front along the lake, while the Irish emigrants are settled towards the centre. The village of Godmanchester, on one of the forks of

the riv land, c promis increasi to the improve mill, wi HEM former. number farms : this toy ridges, are seve tracts o timbered and sina than goo of whon 11 from 3 from by a me Covey's the St. with corr HINCE beside the but the s generally tracts.

the river à la Guerre, and built on government land, contains a population of 82. Though this promises to be an important township, and is rapidly increasing, but little attention has as yet been paid to the roads. Population in 1828, 1413—lands improved, about 2500 acres—5 saw-mills, a cornmill, with pot-asheries, &c. &c.

HEMMINGFORD, on the boundary-line beside the former, has been laid out for close settlements, a number of which have been located, and some of the The surface of farms are in a thriving state. this township is very uneven, having several high ridges, and on the north-east and north-west sides are several large cedar swamps, yet there are many tracts of superior land. The high lands are well timbered, and the whole is watered by the Montreal and small streams. The roads are more numerous than good,-the population consists of 150 families, of whom 70 are from Ireland, 19 from England, 11 from Scotland, 24 from the United States, and 3 from Germany. This township is distinguished by a mountain, called Hemmenyard mountain or Covey's hill, which rises 1100 feet above the level of the St. Lawrence. Population, 980;-5 saw-mills, with corn-mills, &c. &c.

HINCHINBROOK, also on the boundary-line, and beside the former. The surface is somewhat uneven, but the soil though rather light, and often stony, is generally good, with the exception of a few swampy tracts. Here there is a village bearing the name of

large es its es on id an everal oal of ndee, ticed. mbly, t; its lation ed of Irish,

part

it is vhich Hinnate, ract; th of viver, nany d as hard ixed vhile ntre. ks of

the township, as also another called Huntingdon, lying partly in this, and partly in the neighbouring township of Godmanchester, which last is chiefly occupied by Irish families to the number of 125 persons. Of the whole population, besides 78 Irish families, 79 are from Scotland, 15 from England, and the rest from the United States and Germany; the whole amounting to 1214 persons. The roads are but indifferent, though often covered with waggons; the settlers are chiefly along the river Chateauguay, where there are gentle slopes, and fine meadows. Vast quantities of fine timber have of late been cut from this township, and rafted down the Chateauguay; there are 7 saw-mills, 2 corn-mills, &c.

Berthier county lies *north* of the St. Lawrence, which fronts it, in the old county of Warwick, and it contains several islands in its chief river. It consists of 8 seigniories, 5 fiefs, and only 2 townships in the interior, bordering the waste lands of the crown, one of which is

BRANDON, on which there are hardly any settlers, though the lands up to the 9th range, to the amount of 40,000 acres, are described as of excellent quality; the rest towards the north-west, are uneven and mountainous. A good road is much wanted here, and is partly made. The timber is generally good, and in many places the pine is fit for masting. Population on the lake Maskinongé, 20 persons.

KILDARE, to the westward of the former, and also bounded on the north by the waste lands, is

well eligil the 9 this pass impr 5th a happ simil acres whic Tł St. I river laid (Tł Law town K Irish dowr even parti it. W TI Law side orie T

86

A

87

well watered by L'Assomption, and other rivers, is eligibly situated, and contains, at least as far as the 9th range, a quantity of excellent land. Beyond this the surface is mountainous. Some good roads pass through this township, with bridges and other improvements; and some Canadian settlers, on the 5th and 6th ranges, are described as flourishing and happy. The lands here are conceded on terms similar to those of the seigniories. Ungranted, 874 acres. There is in this township a remarkable cavern which has been discovered by the Canadians.

The county of Chamblay on the south side of the St. Lawrence, and bounded on the south-east by the river Richlieu, formerly called Chamblay, is entirely laid out in seigniories and fiefs.

The county Lachenaye, on the north side of St. Lawrence, which bounds it in front, contains two townships in the rear of as many seigniories, viz.—

KILKENNY, a small township, in which a few Irish emigrants have promiscuously set themselves down; is well watered, and though in most parts uneven and mountainous, contains much good land, particularly along the North river, which flows through it. No roads as yet.

WEXFORD, beside the former, not yet surveyed.

The small county of La Prairie, between the St. Lawrence and the river Richlieu on the south-east side of the former, is entirely laid out into seigniories, &c.

The county of L'Assomption, on the north side of

ingdon, ouring chiefly of 125 8 Irish ngland, many; e roads 1 with e river nd fine ave of wn the lls, &c. vrence, , and it lt conships in crown,

ettlers, imount uality; mounand is and in ulation

r, and 1ds, is

the St. Lawrence, contains, behind the seigniory of St. Sulpice, 2 townships, viz.—

CHERTSEY, not yet surveyed, but beyond a chain of mountains running through it are 3 leagues of rich meadow land, and the rest covered with good hard timber. On the mountains are several small lakes abounding with fish.

RAWDON, between Kildare and Kilkenny. Though the face of the country is uneven and in some parts mountainous, the soil is described as generally fit for the cultivation of grain. It is more than usually well watered, there are several good roads through it, and numerous bridges laid across the streams by the settlers, who are chiefly emigrants from Ireland. There is a strong chalybeate spring on the fourth range near the river Blanche; and another medicinal spring on the next river. Population, 850. Potasheries, S, saw-mills, 4, and corn-mills, 3. Ungranted, &c., 10,400 acres.

The county of Missisqui, in the old county of Bedford, on the south province line, is a small county on the north end of the lake Champlain, 30 miles in its longest part and 14 in breadth. Besides the seigniory of St. Armand, it contains 3 townships, viz.—

DURHAM, exactly in the rear of the seigniory so named, is from its situation and the quality of the land a valuable tract. The upper lands are rather hilly and well timbered, but on the more level parts the soil is in general a rich black mould.__But little swampy land, well watered, several good roads, and nearly

wholly a churc this toy corn, c STAN A grea rather 1 compos little sa branche Is inter north-ea 9 saw-n SUTT vince li and but roads, t &c. &c. and the The seignior Rouville We the: Stanstea this dist both laid gether a BARF a full to describe

wholly settled. A village, called Frost village, having a church and methodist chapel, with 25 houses, is in this township. The population, 2,121, 2 saw-mills, corn, carding, and fulling ditto, &c. &c.

STANDBRIDGE, between the above and St. Armand. A great variety of surface and timber; the west part rather low and marshy, but to the east higher, and composed of a rich black and yellow loam with a little sand. Well watered by the Pyke river and its branches, which work several saw and corn mills. Is intersected by several roads,—well settled on the north-east side, population 1800, 1 village, a school, 9 saw-mills, 4 corn ditto, &c. &c.

SUTTON, between Brome on the north to the province line on the south. The land in general good and but few marshes. Sufficiently watered and some roads, the population 825, with grist and saw mills &c. &c. Bog and mountain iron-ores are found here, and there is 1 forge.

The county and island of Montreal is granted in seigniories, as is also the counties of Richlieu, Rouville, St. Hayacinth, Vaudreuil, and Vercheres. We therefore pass on to the counties of Shefford and Stanstead, joining each other in the south part of this district and near the boundary line; which are both laid out in townships, and which we take together alphabetically as follows.

BARFORD, between Hereford and Barnston, is not a full township, nor is it settled, although the land is described as excellent, the timber good, and the

ry of

chain es of good small ough parts t for *i* well , and *t* the land. ourth cinal Pot-Uny of unty es in ıgnıy so the hilly soil mpy arly (

whole tract being well watered promises to become valuable.

BARNSTON is next to it and on the province line. The land a succession of hill and dale, with some swamps, but the chief part of it good for the growth of grain, &c. It is well watered and roaded, and the population, settled chiefly on the western side, is above 1600. There is ungranted, &c., 5387 acres, and there is on the township several schools, 4 saw and 2 corn mills, &c. &c.

BOLTON, to the west side of the lake Memphramagog, is uneven and mountainous in surface, being crossed diagonally by a chain of heights from which flow streams that water it well. Being early laid out as a township it has a population of above 1000, with 4 schools, 5 saw-mills, 1 corn ditto, two taverns, several pot and pearl-asheries, &c. &c. The lands on the low parts are tolerably good, but those to the east are the best, presenting some fine settlements.

BROME, between the above and Durham, and on lake Brome, in which part the land is partly settled and is good; but great part of the whole is so mountainous as to be unfit for culture. On the northwest side the surface is rugged and high, but here grows some good timber, and there is found bog and mountain iron-ore in great quantities. Still that part which is susceptible of culture is well settled, for the population amounts to 1314; there are 5 schools, 7 saw-mills, and other public erections corresponding.

EI the so The 1 fertili good black FA Brom of the althou are la land is are so veral school mills. distille show i 1272 : GRA is gene of a bl a layer the be townsh HAT Ascot magog the sur soil, he

become

nce line. th some growth and the is above res, and w and 2 emphrae, being n which laid out e 1000, to, two

The

it those

settle-

and on

settled

) moun-

e north-

ut here

og and

hat part

for the

ools, 7

nding.

C.

ELY, between Acton to the north and Stukeley to the south, is well watered, and few settlers are in it. The land is of a fair quality, and if cultivated promises fertility; and the low parts, though rather wet, is of a good soil, producing some of the best kinds of hard black woods. Ungranted, 2800 acres.

FARNHAM, between Standbridge, Durham, and Brome, is watered throughout by the inferior branches of the Yamaska. The land is of good quality generally, although there are several indifferent tracts, and there are large swamps to the north-west. Nearly all the land is granted; and along the banks of the streams are some good patches of settlement. There are several roads;—the population 835, 2 churches, 6 schools, 1 village, 4 corn, 3 carding, and 3 fulling mills, 13 saw-mills, 9 pearl-asheries, 4 pot ditto, with distilleries, a brewery and other public factories, show its prosperity. Ungranted and unlocated lands, 1272 acres.

GRANBY, to the north-east of the former. The land is generally of a useful quality, principally composed of a blackish loam, over which there is in some places a layer of fine vegetable mould. The timber is also of the best sorts, and it is watered much as the former township, but hardly yet known for settlement.

HATLEY is in the county of Stanstead, between Ascot and Compton, and east of the lake Memphramagog. The quality of the land is very variable, for the surface is irregular, and in many places hilly. The soil, however, to the east and north-east is good, to

the west, it is superior; but in the middle it is indifferent, the surface being rugged and swampy. There are some extensive settlements towards Ascot and Compton, as well as on the borders of the lake. The whole is well watered, there are many roads made through it; it contains the village of Charleston to the north-east, which has a Protestant church, a school, a brewery, and a distillery, with 115 inhabitants in the village. The population of the whole is above 1500; there are 8 schools, 11 saw-mills, 7 corn do., 6 pot-asheries, and other public conveniences corresponding. Ungranted, &c. 12,641 acres.

MILTON in the county of Shefford, between Granby and Upton. The surface lies low, and in many places runs into swamps, so that it is inferior to Granby, though there is abundance of good grass land.

Porron in Stanstead, on the province line until it meets Lake Memphramagog, is mostly hilly and uneven in surface, yet contains several good patches. There are several thriving settlements on the river Missisqui, which, with its tributaries, waters it well; as also on the banks of the lake, where the land is particularly good. The roads are but indifferent; though the population amounts to 804, with 3 cardingmills, 4 saw-mills, and other erections to correspond. Bog and mountain iron ores are found here.

Roxron in Shefford, bounded in front by that township, and in the rear by Acton, is watered by branches of the Yamaska, and contains but few settlers. The southern half only has been surveyed; the land is rather wet, yet producing some of the best

species and n acres. SHE above. mounta are too scribed timber branch and int the neighbor are in t display against than an which & of other tains 25 the who saw-mil STANS east of province is superi advanta quality (land, sor with the # parts are

0

3

t is in-. There cot and ce. The s made ston to urch, a nhabit-/hole is 7 corn ces cor-Granby

places

ranby,

0

3

until it nd unatches. ; river well; and is erent; rdingspond.

r that
ed by
v setl; the
best

species of hard black wood, seems of a good quality, and not unfit for tillage. Ungranted, &c. 12,000 acres.

SHEFFORD, in the same county, and south of the above, is uneven in surface, and, towards the west, mountainous. Though the uplands and high ridges are too stony to be of much value, the soil is described as in most places exceedingly rich, and the timber of the best species. Watered by several branches of the Yamaska, as well as other streams, and intersected by many roads communicating with the neighbouring townships. Some fine settlements are in the south-east part, and the banks of the rivers display many good breadths of grazing land. It is against this township, that it has one-seventh more than any other laid out in crown and clergy reserves, which stand greatly in the way of the improvement of other parts. The village called Frost Village contains 25 houses, and 120 souls. The population of the whole is 951, with 2 churches, 8 schools, 4 saw-mills, and proportionate public erections.

STANSTEAD, in the county of the same name, to the east of the lake Memphramagog, and between the province line on the south, and Hatley on the north, is superior to any of the adjacent townships in the advantages of its locality, excellence of soil, and quality of timber. It contains many large swells of land, some of them of considerable elevation, clothed with the best sorts of hard woods, while the lower parts are covered with abundance of common timber.

The south and easterly parts are well settled, and those along the lake are delightfully situated, and in a promising state of improvement, being surrounded by well-stocked gardens and orchards. There are 2 villages, Georgeville at Copp's Ferry on the lake, and Stanstead near the province line, the last of which contains a population of 200. The stage road from Quebec passes through this township, and there are others which are inferior. Population, 3371, Protestant church, 1, schools, 15, saw-mills, 18, carding do. 7, corn do. 9, foundery 1, &c. &c.

STUKELEY, in the county of Shefford, between Bolton and Ely. The land in some parts is rather above the medium quality, although the general surface is broken and uneven. Watered by streams flowing from the hills that stretch across it, as well as by some small lakes. Population, 275.

Again crossing the St. Lawrence, we have to notice specifically the three remaining counties of this district, all lying on the northern side of the river, viz. Terrabonne, Two Mountains, and Ottawa, great part of which, particularly the two last, is laid out in townships. The first of these, namely,

The county of Terrabone, with its seigniories stretching back from the St. Lawrence, or rather the Rivière des Prairies and the Isle Jesus, beside Montreal, to the northern boundary of the province, contains

ABERCROMBIE, in the rear of the augmentation of Mille Isles, and adjoining the township of Kilkenny

former travers parts st tracts (general How The and the six tow ARUI veved. Снат course in breac range 1 level. w maple ri affordin cedar s duce he Beyond face bec several 1 which, 1 rich soil ticularly timber, already f North R concessi

ed, and and in ounded e are 2 e lake, which l from ere are , Proarding

Bolton ive the ace is owing as by

to noof this river, great id out

niories er the Monvince,

ion of kenny formerly noticed. The lands generally uneven and traversed by rocky ridges, the soil light, and in many parts stony and sandy, yet there are throughout some tracts of good land and meadows. Well watered generally.

HOWARD, beside the above, not surveyed.

The county of Two Mountains, between the above and the more westerly county of Ottawa, contains six townships; viz.

ARUNDELL, in the rear of Harrington, not surveyed.

CHATHAM, fronted by the Ottawa river, and of course in a highly favourable situation, is nine miles in breadth and twelve in depth. Up to the seventh range behind its frontage, the lands are generally level, with a few gentle acclivities, usually named maple ridges, intermixed with extensive natural meads, affording excellent pasturage, and occasional small cedar swamps. All this land is calculated to produce hemp and flax, and the best sorts of grain. Beyond the seventh range, towards the rear, the surface becomes broken and uneven, being traversed in several parts by mountainous rising grounds, among which, however, there are mixed many intervals of rich soil. The hills are in several parts barren, particularly on the west side, bordering Grenville, yet the timber, of which considerable quantities have been already felled, is of a superior description. Besides the North River,—which enters the township at the fifth concession, and down which the timber cut from it is

floated to the Ottawa,—it is watered by eight or nine small lakes, near its rear, as also by the West River, which is navigable for six miles through it; as well as by numerous small streams. On the first range, in particular, the settlements along the public road are numerous and flourishing, as well as partly on the second range. Beyond the fourth, and up to the eighth range, (in which are situated several blocks of crown and clergy reserves,) it remains almost a total wilderness, thus precluding the few settlers in the rear from all communication directly with the great river in front. Besides the public road along the front, near the Ottawa, which is the main route from Montreal to the upper townships, two other roads bend some distance towards the rear, and one reaches as far as the twelfth range, which ends at Chute Mills. The inhabitants of this tract are English, Scotch, Irish. Americans, and a few Canadians, amounting in all to a population of 1073, who have two public schools, well attended. There is one village of twenty-one dwelling-houses, called Davisville; and linen cloth is made in the township to some extent. There are 3 saw-mills, 2 stores in the village, 4 taverns, &c.

In the rear of the neighbouring seigniory of Argenteuil, which separates it from the Ottawa, is a smaller tract, called CHATHAM GORE, the front portion of which only, to the extent of four ranges, has been surveyed. This tract is distinguished by several beautiful lakes, which make the country round picturesque and romantic. These abound in fish, particularly

lake E and aff 'in gen Joam, a is not tainous of rock chiefly are thre front. a along th church (400, ha pot and 1 erection GREN Ottawa, to the w waste la is chiefly formed a dangerou Rapids, a form one The surfa the lower small val In many but it var fox-land.

97

or nine ; River, well as in parire nusecond range, vn and erness, om all 1 front. ar the to the ie disas the "he in-Irish. in all chools, v-one loth is re are C. of Ar-, is a ortion been beauesque ularly

lake Bouchette, whose waters are remarkably clear, and afford plenty of fine salmon-trout. The land is, in general, fit for cultivation, being a clayey, sandy loam, and for the growth of wheat and Indian corn is not to be surpassed, notwithstanding the mountainous character of the surface and the intermixture of rock with the soil in some parts. The timber is chiefly maple and beech, with other varieties; there are three middling roads leading into the seigniory in front, and the settlers, who have some good farms along the sides of the lakes, are all Irish, and of the church of England. The whole population is about 400, having one church, a well attended school, with pot and pearl ash factories, tanneries, and other public erections.

GRENVILLE, with its augmentation, also on the Ottawa, and next higher up than Chatham, namely, to the west of it, and bounded in the rear by the waste lands of the crown, and La Petite Nation, is chiefly remarkable for its canal, which has been formed at great expense along the river to avoid the dangerous rapids of the Long Sault, the Carillon Rapids, and another, which, in front of this township, form one of the many interruptions to its navigation. The surface is in general mountainous, yet some of the lower hills afford good land for tillage, with many small valleys between, where the soil is excellent. In many parts the soil would produce hemp and flax, but it varies from the richest clay loam to the poorest fox-land. An extensive valley runs through the east

H

part of the augmentation, along the Beaver Meadow Creek and Rouge River, from which several other valleys diverge, which offer the best situations for settlers. Besides these rivers, with which, including the Kingham and the Calumet, the township is well watered, there are many lakes which are well stored with trout. On the Calumet is abundance of superior limestone, as also a black-lead mine, which has partly been worked. The timber in these valleys is elm, maple, birch, tamarisk, with some cedar, ash, pine, and hemlock, and the soil is chiefly argillaceous, and mixed occasionally with a siliceous rock. The roads are in various directions up to about the seventh range, and of as various goodness. The best settlements are on the eastern section, and the whole township seems peculiarly adapted for the breeding of cattle from the manner those already introduced have thriven. There are 970 acres under cultivation, and 100 of pasture. There is a military establishment on the canal, which chiefly consists of the staff corps, and there is a village with 50 inhabitants, and a school with 40 scholars on the second range. The whole population, including the augmentation, is 1875, who have 3 saw-mills, 3 pot-asheries, 1 cornmill, 1 pottery, &c. &c.

HARRINGTON, lying in the rear of the above, only projected.

HOWARD, in the rear of Wentworth, and only projected.

WENTWORTH, just in the rear of Chatham, is ge-

neral purpe range as ve produ great veyan other watere The Ottawa the no the sei to the f then be rear. river, w of Upp nication the rap Town (veyed h to notice bank of The first BUCK gniory a surveyed river Au Ottawa j

Meadow d other ons for cluding is well stored uperior ch has valleys ar, ash, aceous, The seventh settletowning of d have m, and hment corps, and a The on, is corn-, only

only

is ge-

nerally mountainous, and esteemed unfit for arable purposes, particularly in the rear of the three first ranges, where the land is of a tolerable quality, but as yet entirely unsettled. This township, however, produces excellent timber for naval purposes and in great abundance, and has the advantage of easy conveyance for it by the North River, with which, with other streams and several small lakes, the whole is watered.

The last county in the Lower Province is that of Ottawa, stretching westward, and northward along the north bank of the grand river of that name, from the seigniory of La Petite Nation east, which joins it to the former county, up to the Temiscaming lake, and then bounded by the Hudson's Bay territory in the rear. Many townships are laid out along the grand river, which separates this county from the territory of Upper Canada, with which an imperfect communication is formed by a line of bridges thrown across the rapids, between Hull on the one side, and By Town on the other; but none of these being surveyed higher up than Clarendon, we shall proceed to notice them as they stand in their order along the bank of the river from La Petite Nation northward. The first of these is—

BUCKINGHAM, between the before-mentioned seigniory and Templeton above it; is well watered in the surveyed parts, namely, up to the fifth range, by the river Au Lièvre, and its streams running into the Ottawa in front. The major part of the first range

н2

on this and the other townships on the grand river is overflowed in the spring and fall by that great stream spreading considerably beyond its ordinary banks, which prevents buildings being erected near it, yet, by its copious irrigation of the soil at these seasons, leaves, when the waters recede, most wholesome and rich pasturage. From the river backwards to the fourth range, the surface of the land is low, and generally level, with several gentle slopes of fertile land, covered with large and well grown timber. Beyond this, north, the surface rises, and is often steep and abrupt. There are several very eligible sites for villages in this township, particularly in two places near a basin, into which the river Au Lièvre discharges its waters. But some lands granted by letters patent to the late Captain Robinson, as well as the crown reserves on the second range, being still unsettled, and left in a state of nature, considerably retard the general improvement of the township. As far back, however, as 1827, Mr. Beglow, a large proprietor, living on the spot, had cleared about 400 acres, and erected a saw-mill on the river. The roads are as yet bad; the whole population is 266; there are 2 saw and 1 corn mill, with a pottery, a pot-ashery, and a tavern.

TEMPLETON, next to the above, and bounded in the rear by the partly surveyed township of Portland. Approaching the Ottawa the land is low, but the soil is tolerably good, and in many parts backwards, which rise from the front in fertile swells, it is of an

excee pine cedar chief settler quarte comm are as road i exceed narrov a pear Por the riv ported Hu owing celebra extend acres. obtaine which. vation family, ment, t neighbo as muc are im townshi any of

LOWER CANADA.

d river t great ordinary ed near at these wholekwards is low, opes of timber. s often eligible in two Lièvre nted by as well , being , consie town-Seglow, cleared e river. ation is with a

> d in the ortland. but the cwards, s of an

exceedingly good quality. Norway white and yellow pine are abundant in the fore parts, besides spruce, cedar, bass wood, and balsam, and in the rear it is chiefly timbered by elm, birch, beech, maple, &c. The settlements made here are chiefly in the south-west quarter, along a road which has been opened by the commissioners in front of the township; but these are as yet few, the population being only 60, and the road is by no means in good order. It is, however, exceedingly well watered by several streams and long narrow ponds or lakes. There is one pot-ashery and a pearl do.

PORTLAND, in the rear of the above, is watered by the river Blanche, and, imperfectly surveyed, is reported to be mountainous and rocky.

HULL, next on the Ottawa above Templeton, and owing its present prosperity to the exertions of the celebrated Philemon Wright and his associates, extends 16 ranges in depth, and contains 82,429 acres. Of this large tract Mr. Wright, in 1806, obtained a grant by letters-patent of 12,000 acres, of which, between 5000 and 6000 are now under cultivation; and to this enterprising American and his family, in reward for his great industry and management, there have also been granted 5000 acres in the neighbouring township of Templeton, besides nearly as much in Lochaber, so that his property and power are immense in this part of the country. As this township has been more particularly inspected than any of the others on the Ottawa, and as its charac-

teristics are more or less that of those above and below it, a more particular description, at least of what remains to be granted and located of it, is deemed of importance.

The front of this township, savs Bouchette, is, generally, a plain, undulated by gradual swells as far back as the highlands in the sixth range, which traverse it in a curvilinear direction almost parallel with the Ottawa. Beyond these, the surface rises into more frequent and abrupt slopes, though by no means unfit for tillage, and becomes a rich grazing country. The general features of Hull are mountainous, and about its centre there runs a range of hills from east to west, the highest of which rises to 900 feet above the level of the river. The excellence of the timber growing upon this hilly land, and the slopes descending behind the range as well as towards the front, shows, however, the richness of the soil, and the swamps are said to be but few and of small extent. The oak growing here, of which there are 4 species, is fit for naval purposes, and of the pine, of which there are not less than 10 species, much is of large dimensions. Of the birch, there are 5 sorts; the maple, 6; the beech, 2; the ash, 2; the elm, 2; the cherry, 3; and the willow, 6; making in all, even as far as has been yet observed, 42 species of forest trees and shrubs. An iron bed, of great richness, has also been discovered here, but has not yet been opened. There is also a lead mine on the Gatineau River, from which the Indians have brought down quantities of ore, but

owing of disc licly the O marble upon beside rocks briefly also in known above in the which trout. Mr. opened for the the riv from w the vill couth-e

* For prising in

handson

comfort

The pop

original

amount

LOWER CANADA.

e and ast of it, is

te, is, as far verse h the re frefit for The about west. level owing ehind hows are e oak fit for 'e are menle, 6; y, 3; s has and been There vhich , but

owing to the reluctance of these aborigines to speak of discoveries of this nature, its site has not been publicly ascertained. In this township, as well as along the Ottawa above it, there is abundance of the finest marble, which is chiefly on the Gatineau river; and upon it, there is also the best sort of limestone, besides granite, that is found among the ranges of rocks in the interior. These particulars are given briefly, in order to indicate what is likely to be found also in the neighbouring townships, when as well known as this is. The whole is well watered by the above river and by numerous lakes, which are found in the chain of highlands in the interior, some of which lakes are extremely beautiful, and abound with trout.

Mr. Wright * has, at great expense and labour, opened several roads both towards the interior and for the facility of communication along the shores of the river through the lower townships to Montreal, from which Hull is distant 120 miles. There is also the village of Wright, pleasantly situated on the south-east angle of the township, which contains a handsome church, with a steeple 120 feet high, a comfortable hotel, and several other public edifices. The population, which is rapidly increasing, consisted, originally, almost entirely of Americans, and in 1828 amounted to 1066. There are 3 schools, 2 tanneries,

* For a further account of the proceedings of this enterprising individual, see Appendix.

12 lime-kilns, 2 brick-kilns, 4 saw-mills, 2 distilleries, and other manufactories to correspond; and the lands still ungranted and unlocated amount to 21,250 acres.

EARDLY, next higher up the Ottawa, or rather on the lake Chaudiere, formed by it in this place, is indented, in its frontage, by two large bays of the lake, into which two small rivers discharge their streams, with others of inferior size, plentifully watering the front ranges of the township. It contains also some small lakes in the interior, but no considerable rivers, and being but thinly settled, even in front, has no regular roads. Hilly ground commences along the sixth range, from which, to the margin of the lake, the country is, in general, level, or rises into rich and gradual swells of excellent land. Large tracts of fine land are yet ungranted in this township, which, says Bouchette, 'if placed under the superintendence of an active agent, may, in time, become a settlement of interest and consequence.' By the last report of the population, it only amounts to 156 persons, which are chiefly from the neighbouring prosperous township of Hull. There is 1 school, and 19,590 acres of land still ungranted.

ONSLOW, higher up the Ottawa, or, rather, the lake Chaudiere, which is an expansion of that river, is remarkably rocky and uneven in surface, with little land that is likely to tempt the settler. It is well watered, but there are no roads, and only 31 persons settled on it, with 1 saw-mill.

BRISTOL, next above the former, is but little settled,

and latio Cr treal. partly mill, very ' ing th Iti that : most these of the some before half a of the the up boats becom ral mi distanc immen and ab mantic Mr. service remark genera and ma

LOWER CANADA.

and hardly known, nor has it any roads. Population, 33.

CLARENDON is the next, and 150 miles from Montreal. It is the last township up the Ottawa that is partly settled, having 98 souls upon it, with a cornmill, a saw-mill, and a pot-ashery. It is described as very well watered, but little more is known concerning this remote township.

It would not be doing justice to a district of country that seems destined, at no distant period, to become most important, were we to close this brief account of these partially known townships without some notice of the interesting river Gatineau, which, rising in some large lakes far in the interior, traverses Hull as before-mentioned, and falls into the Ottawa about half a mile farther down, namely, in the western front of the township of Templeton. This wide, and, in the upper parts, rapid river, is navigable for steamboats nearly 5 miles from its mouth, and above that, becoming rapid for about 15 miles, and turning several mills, thence is navigable for canoes, &c., to a distance, it is said, of 300 miles, traversing an immense and interesting vale, full of natural riches, and abounding in views of the wildest and most romantic scenery.

Mr. M'Taggart, civil engineer in the British service, having explored a considerable portion of this remarkable vale, speaks in the highest terms of its general capabilities; and in his zeal to see it cleared and made use of, makes a curious suggestion, viz., that

lleries. e lands acres. her on ice, is of the their waterntains o conven in comto the level. ellent ted in placed , may, conset only n the There anted. e lake is relittle s well rsons

ettled,

our Government should, for a time, transport the convicts thither for that purpose, observing, that here they would be quite apart from the rest of the inhabitants of the colony, and, if placed high enough on the river, it would, on account of the intervening woods, be perfectly impossible for them to escape. 'It embraces,' says he, 'an area of 25,000 square miles, perfectly distinct from all lands of location, ranging between the 46° and 48° of north latitude, and may average about 300 feet above the level of the ocean. It is covered with a dense wilderness of trees, generally of the hard wood kind, oak, beech, maple, butter-nut, &c., which are of the very best quality. The snow falls in the beginning of December, and generally vanishes with the month of March. It is subject to two floods in the spring, like the Ottawa.' Speaking of his convicts, he adds, 'As the local situation also is excellent with regard to Upper and Lower Canada and the interior, it might become a place of great importance and utility to the mother country *;' and Bouchette speaks of it as a most promising quarter for the cultivation of that important article of British commerce-hemp and flax. 'Our ignorance of this river,' adds the latter author, 'is partly explained by the common report of its course; because, for upwards of 100 miles before it joins the Ottawa, it flows parallel with, and but at a short distance from it, so that no Indian traders have found it worth their while to make establishments on it. This river has

* M'Taggart's Three Years in Canada, vol. ii. p. 262.

been accou at on suppo finest passin miner rende As belon goodn may b resort thence of fine Canad

* Bo graphic

LOWER CANADA.


107

e cone they ints of ver, it e perraces,' rfectly tween verage It is ally of er-nut, snow nerally ect to aking n also anada at im-;' and uarter British of this ied by or upwa, it : from 1 their er has 1

been wholly unfrequented by the lumber-dealer, on account of the great rapids and falls near its mouth, at one spot said to be 100 feet perpendicular. It is supposed that the Gatineau will present one of the finest pieces of river navigation in Canada after passing the heights near its mouth. The variety of minerals known to lie on the banks of this river renders it an object of still higher interest *.'

As for the upper northern banks of the Ottawa, belonging to this province, but not yet surveyed, the goodness of the land and their prospective importance may be inferred from the fact of their being the chief resort of the winter lumberers, who cut down from thence and float down the rivers those enormous piles of fine timber which make so great a branch of Canadian commerce with the mother country.

* Bouchette's British Dominions in North America-Topographical Dictionary, article Gatineau.



GEOGRAPHICAL AND TOPOGRAPHICAL SKETCHES.

PART II.

UPPER CANADA.

The reasons why we have been so minute in our topographical notices of Lower Canada, are, first, because it being far a thicker peopled country than the Upper Province, and its consequent increasing importance causing it to be better surveyed, we are more amply furnished with the means; second, because the closer a productive country is settled, the more valuable in general becomes its land, the more interesting of course is all information concerning it, and the more numerous its advantages to the local improver; and third, because, by the proposed formation of a public association in England, namely, the British American Land Company, the best lands of its numerous townships are likely soon to be taken up, for the purpose of their disposal under favourable terms to individuals for the encouragement of well-regulated emigration, and the facilitating of local improvement in that quarter.

The Upper Province, however, though a younger colony, more remote from the coast, less settled as yet, and far less improved generally,—possessing, however, a rich soil and a fine climate, and many

ready advantages particularly to the poor industrious man,—besides being at present the favourite spot for common emigrants—we shall give some general sketch of its geographical position, as well as such particulars of its soil and local advantages as the documents we are in possession of enable us to do, so far as these would seem to be of interest to the intelligent inquirer.

In running the finger along the map, the first thing that strikes the inspector, in reference to Upper Canada, is its great extent of water frontier; first, at its commencement along the northern side of the St. Lawrence, and betwixt it and the Ottawa; second, along the same side of lake Ontario, namely, for 230 miles; third, along lake Erie for 350 miles more; and, fourth, northerly along lake Huron, &c., and then easterly in the rear, for a distance that cannot be easily named. The reader knows that the grand river Ottawa, with the Nipissing lake, the French river, and a great limb of the lake Huron, bounds it to the north; and that internal to these there are various other smaller but important lakes, as lake Simcoe, Balsam lake, Trout lake, Rice lake, Rideau lake, and a number of others already known and named; besides, no doubt, many others lying in that yast unexplored tract, which stretches north from lake Simcoe, and the chain of lakes east of it, to the banks of the Ottawa, and the Nepissing lake far to the north.

Upper Canada is generally a level country, with

a re mer sion none mou desci line and and of O last to at the rence great tance after 1 lost Sever wester and t arrivir where than u and h face of The beginn Quinte Ontari

strious pot for general s such do, so to the

e first ice to ontier: side of ttawa; amely, miles 1, &c., e that hat the e, the luron, these lakes, alake, nown ing in north it, to ce far with

a remarkably rich soil, and well watered by numerous rivers, yet is not entirely without occasional ridges or ranges of elevated or table-land, none of which, however, at all deserve the name of mountains. The first of these is a ridge of this description, which, commencing about the boundary line that separates this from the Lower Province. and running westerly between the St. Lawrence and the Ottawa, traverses the townships in the rear of Osnabruck, Williamsbury, and Matilda, in which last township the river Petite Nation takes its source, at the distance of 5 miles only from the St. Lawrence; thence dividing the source of one of the great branches of the Rideau at about ten miles distance from the former river, it becomes at length, after traversing the townships of Bustard and Crosby. lost in level at no great distance farther inland. Several other low ridges traverse the country, mostly westerly, as if they were a continuation of the above, and become the head of numerous streams, until arriving at the northern borders of the Balsam lake, where the chief of them assumes a higher elevation than usual, they again stretch towards lake Simcoe, and help to diversify the general monotony of the face of the country.

There is another ridge of elevated land, which beginning at that arm of the sea called the bay of Quinte, extends westerly along the shores of lake Ontario, approaching that lake in some places, as

in the township of Hamilton, at a distance of not more than nine miles. This ridge, stretching a little northerly, passes the rear of York at a distance of 24 miles from that capital, thence bending again, south and easterly, round the head of the lake, it joins the Burlington and Queenstown heights, until still running easterly, now along the south shore of the lake, it enters the United States territory beyond the Niagara.

Inspecting carefully any good map, the inquirer will perceive, in running his eye along the north shores of the St. Lawrence and the Ontario, that the majority of the rivers on this side of these ridges, which join that river or the lake, are short and small, excepting those that join the lakes inland; while a number of streams, which run north until they join the Ottawa, are long, and flow through a considerable extent of country. As the short front rivers have no great fall towards the St. Lawrence or the Ontario, no more than the land has from the moderate heights before-mentioned,—as in fact, the descent on both sides of the frontier heights is only about four feet to a mile; and as on the lake side of the ridge the distance is greatly shorter than on the north towards the Ottawa, the question immediately arises how this can be. The difficulty is, however, at once solved by the remarkable fact, 'Ascertained and established,' says Bouchette, 'by the engineer employed on the Rideau canal,-namely, that the

level that from and i Th Uppe is Ki the S Ontai it is a dépôt is wel dock-' Its 1 that a close has n Mont lakes from t and w the nu the to right-a tlemen houses quarrie town, a surrou least d

of not a little nce of again, ike, it , until shore ritory quirer north , that these short iland: 1 until ugh a front ice or m the

t, the

only

ide of

n the

iately

rever,

ained

rineer

t the

level of lake Ontario is about 130 feet higher than that of the Ottawa river; therefore is the descent from the table-land, before-mentioned, so gradual and imperceptible on both sides.'

The largest and most populous of the towns in Upper Canada, and called the key to the province, is Kingston, advantageously situated at the head of the St. Lawrence, and entrance of the great lake Ontario. Its population is now about 5,500 souls; it is a military post of importance, as well as a naval dépôt, and from its local position and advantages, is well susceptible of fortification. It contains noble dock-yards and conveniences for ship building. 'Its bay affords,' says Howison, 'so fine a harbour, that a vessel of an hundred and twenty guns can lie close to the quay,' and the mercantile importance it has now attained, as a commercial entrepôt between Montreal below, and the western settlements on the lakes above, may be inferred, among other things, from the wharfs on the river and the many spacious and well-fitted warehouses behind them, as well as the numerous stores, and mercantile employés within the town. The streets are regularly formed upon that right-angular plan, which is the favourite in new settlements, but they are not paved; and though the houses are mostly built of limestone, inexhaustible quarries of which lie in the immediate vicinity of the town, and are of the greatest importance to it and the surrounding neighbourhood, there is nothing in the least degree remarkable or interesting in the appear-

113

I

ance of either the streets or buildings. The opening of the Rideau Canal here, which with the intermediate lakes forms a junction between the Ontario and other lakes above, the St. Lawrence below, and the Ottawa opposite to Hull in its rear, with all the intervening districts and townships, will immensely increase the importance of this place; and its convenient hotels already afford comfortable accommodation to the host of travellers, that are continually passing between the upper and lower provinces, as well as to and from the states on the opposite side of the river.

Appended to this important place, and at successive points on the St. Lawrence, as the traveller proceeds from the Lower Province, are the several towns of Cornwall, Johnstown, Prescot, Elizabeth Town, and Brockville, besides a continuance of small villages on the same thorough fare road along the river. Of these towns, Cornwall and Johnstown, standing close to the river, contains each nearly 100 houses, built of wood, with a church, court-house, &c. Prescot, now called Fort Wellington, is important as being the chief stage between this port and Montreal, from which it is distant 130 miles, and between which coaches run every day, except Sundays. From the position of this place, however, as at the head of the Montreal boat-navigation, and at the foot of the sloop and steam navigation from the lakes, it must soon increase in extent, as it will rise in importance.

The next place of expected importance in this near end of the province, is the inland town of Perth,

pleasan townshi Rideau, **nearly** c and the 1815, ł many o excellen reap the Near th court-ho erected. contains some of manner, **400** souls the surro neighbou municatin the Ottay Lawrence the midst of its futu By-To ern bank diere falls Hull in Lo surroundir both banks in the usua

pleasantly situated in the district of Bathurst, and

township of Drummond, on a small branch of the

Rideau, called the Tay river, and occupying a position

nearly central between the St. Lawrence to the south.

and the Ottawa behind. This village was founded in

1815, by British emigrants, chiefly from Scotland.

many of whom are now we are told at the head of

excellent farms, possess comfortable habitations, and

ening ediate other ttawa ening ie the otels : host n the n the ssive ceeds us of . and es on these se to ilt of now chief ch it s run n of treal and

reap the fruits of their perseverance and industry. Near the centre of the town is a hill, on which a court-house, a jail, and two churches, have been erected. The streets are sixty-six feet wide; the town contains between one and two hundred buildings, some of them finished in an elegant and commodious manner, and the whole population may be about 400 souls. The relative situation of this place with the surrounding country, and the Rideau canal in its neighbourhood, with its other advantages, as communicating by tolerably good roads, with By-Town on the Ottawa to the north, and Kingston on the St. Lawrence to the south, besides its being placed in the midst of a fertile country, all give good promise of its future prosperity and importance. By-Town before-mentioned, situated on the southern bank of the Ottawa, a little below the Chaudiere falls, and opposite to the flourishing village of Hull in Lower Canada, stands upon a bold eminence, surrounding a bay of the grand river, and occupies both banks of the canal, which here meets it. Laid out

in the usual manner with wide streets crossing at right

ne**ar** erth,

i in-

angles, the number of houses are already about 150, most of which are of wood, and many built with much taste. Three stone barracks, and a large and commodious hospital, built also of stone, stand conspicuous on the elevated banks of the bay; and the elegant residence of Colonel By, the commanding royal engineer on that station, delightfully situated on the same elevation, commands a prospect over the river, and its falls, and rapids, that is scarcely to be equalled among the variety of the Canadas.

EASTERN SECTION.

The first, or eastern section of the Upper Province, in which all these towns are situated, consists of the whole of that tract, or tongue of land lying between / the St. Lawrence and the Ottawa, and bounded above, that is on the west, by the next higher district called Newcastle, includes five districts,—viz. the Eastern, the Ottawa, the Johnstown, the Bathurst, and the Midland.

The whole of this section presents almost unexceptionably a table level, of moderate elevation, with a very gentle depression as it approaches the different streams with which it is bounded and intersected. The soil is in general rich and fertile, though with a considerable mixture of moist and marshy spots, and consists chiefly of a brown clay and yellow loam. In the upper part, along the shores of the Ontario, and about the bay of Quinté, it is still more clayey, and rests upon a times r The tir chiefly maple, buttern elm, an and up rear, th populor Au Bai particul several tages of mates n governr assembl deservin they are most int exhibit : have so no long

The fi mencing east, and Lawrenc

out 150, ith much commospicuous elegant oyal enon the ne river, equalled

> rovince, of the between) l above, t called tern, the fidland. nexceph a very streams e soil is nsiderconsists In the d about nd rests

upon a substratum of bluish limestone, which sometimes penetrates through the soil above the surface. The timber in the forests is large and lofty, the trees chiefly consisting of white pine, white and red oak, maple, beech, birch, hickory, basswood, ironwood, butternut, and poplar, with a lesser quantity of ash, elm, and cedar. Along the banks of the St. Lawrence and upwards, as well as on the Ottawa in the rear, the land is well, if not thickly settled, the most populous being of course along the former from point Au Baudet to the head of the bay of Quinté. The particulars of the nature and quality of soil in the several townships, with the advantages or disadvantages of situation, we are enabled to give from estimates made according to directions of the provincial government, at the quarter sessions, by the magistrates assembled. Perhaps few national documents are more deserving of attention, for although it may be said that they are founded on opinion, it is the opinion of the most intelligent body of men in the country. They exhibit also an estimate of value, but circumstances have so changed in the province since, that it would no longer be of any use to quote the prices.

EASTERN DISTRICT.

The first of these is the EASTERN DISTRICT, commencing at the boundary line of the province at the east, and running along the north bank of the St. Lawrence, until it meets the next district of Johns-

town, above the township of Matilda. It is divided into twelve townships in two ranges, whose advantages and disadvantages are described as follows, beginning with—

LANCASTER, being the first next the boundary line, and fronting the St. Lawrence. Soil.—Clay and loam : generally low land, but productive. Advantages.—Saw and grist mills. Dundas Street passes through it.

LOCHIEL, in the rear of the former. Soil.—Rear part of this township rich; front part, low land and stony. *Advantages.*—Watered by the river de Lisle, and river de Grass. Grist and saw mills.

CHARLOTTENBURGH, next higher up than Lancaster, and also fronting the St. Lawrence. Soil.—Much the same as Cornwall. Advantages.—Well watered; several grist and saw mills. Dundas Street passes through it.

KENVON, in the rear of the former. Soil.—Loam and clay; fine soil. Advantages.—Well watered, but few mill-sites, not valuable.

CORNWALL, next higher up the St. Lawrence than Charlottenburg. Soil.—Red loam, clay, and stony. Advantages.—Dixon's, Chisholm's, Cline's, Fraser's, and Link's mills, different branches of the river Aux Raisins. Dundas Street runs through the centre of this township.

ROXBOROUGH, in the rear of the above. Soil.— Generally black loam and clay; some part to the west is stony. Advantages.—Watered by the north branch of the river Aux Raisins, and several creeks.

Os Soil.loam the St has C FIN the fro tages. throug WI St. La stony. creeks WI -Loa Nation throug MA rence. rally p Lawre Nation on the Mo loam a Natior

> To kindne

divided advanows, be-

ay and Advanpasses

-Rear and and e Lisle,

Lancas--Much vatered; passes

-Loam

ce than l stony. 'raser's, er Aux entre of

Soil. he west branch OSNABRUCK, the next higher on the St. Lawrence. Soil.—Front part sandy; in the rear a good soil of loam and clay. *Advantages.*—Watered in front by the St. Lawrence, river Aux Raisins; Hoople's creek has Crysler's mill, and Louck's mill.

FINCH, at the rear of Osnabruck. Soil.—Good; the front part black loam; the rear sandy. Advantages.—A branch of the Petite Nation river runs through it. Several mill-sites.

WILLIAMSBURGH, next above Osnabruck on the St. Lawrence. Soil.—Much the same; some parts stony. Advantages.—Watered in the interior by creeks. Grist and saw-mills.

WINCHESTER, at the rear of Williamsburgh. Soil. —Loam mixed with sand. Advantages.—Petite Nation river, and branch of the Castor river runs through it. One mill-site.

MATILDA, above Williamsburgh on the St. Lawrence. Soil.—Black loam, clay, and sand; generally productive. Advantages.—Watered by the St. Lawrence in front; one branch of the river Petite Nation runs through the rear of it. Two grist-mills on the St. Lawrence.

MOUNTAIN, in the rear of Matilda. Soil.—Mixed loam and clay. Advantages.—Branches of the Petite Nation river runs through it. One saw-mill.

To these particulars we are enabled also by the kindness of Mr. Galt, to add the following original

REPORT on the TOWNSHIPS of the EASTERN DIS-TRICT, by DUNCAN M'DOWELL, Esq., Deputy-Surveyor of the Province.

SIR, Glengarry, 11th September, 1827.

In the eastern Ottawa, Johnstown, and Bathurst districts, lands have frequently been sold for from 15s. to 20s. per acre, and some particular lots from 22s. to 25s. per acre; sales at that price were more common from the year 1814 to 1820; those were times that cash was in greater circulation; the price of land greatly depended on the state of settlement, mills, roads, &c., in the townships in which the lands were situated. Since that period money became scarce and the sale of land not so frequent, and the average price since, is generally from 12s. 6d. to 15s. per acre: individuals who were in distress had to sell their lands for what they could get, and the price of that class of people was from 5s. to 7s. 6d. per acre, and it is by that description of persons that the greater quantity of lands were sold, as they did not sell their lands for what they were worth, but for what they could get. I shall mention in this report the situation and state of the Canada Company's lots in the eastern districts, with such other information as I think may be interesting to you for the information of the Company, and shall, without delay, send you a similar one of the Ottawa, Johnstown, and Bathurst districts, in case that they may prove more satisfactory than those I formerly sent you.

Nº M

Tow lands (pany, 1 rather and sai conven townsh datte. smaller passes am of would more fi land : 1 excepti 6: Ma on No. occupie taken c that pu have ta are but during and we acre. ' Dunda townsh Tow nerally mostly

n Diseputy-

327.

thurst r from from more e were e price ement, lands scarce /erage acre: ' lands ass of y that ity of ls for l get. state tricts, intepany, ne of 1 case ose I

Township of Lancaster is well settled, and the lands generally good; the lots belonging to the Company, Nos. 2, 3, 4, 5 and 6 in the 9th concession, are rather of an indifferent quality; the soil is very light and sandy; they are in the vicinity of a settlement convenient to mills and a road leading to them. This township fronts the river St. Lawrence, the river Bodatte, and river Delisle, and a number of other smaller streams run through it; the river Delisle passes within a mile of the Company's lands. I am of opinion that from 9s. to 10s. per acre would be a fair price for lands in that tract, and that more from its local situation than the quality of the land: those lots are occupied by squatters, with the exception of No. 5; Samuel M'Dowell occupies No. 6; Malcolm M'Niel occupied and made improvements on No. 4, but left it lately; Alexander M'Dowell occupies Nos. 2 and 3: no timber fit for market was taken off those lots, and I believe that no timber fit for that purpose grew on them. Few sales, of late years, have taken place of uncleared land in Lancaster; there are but very few lots in it without a settler on it; but during the period above stated such lots as were sold, and were good, sold generally from 15s. to 20s. per acre. The principal road through the province, called Dundas Street, goes through the interior of this township.

Township of Lochiel is well settled, the lands generally good : the lots belonging to the Company are mostly such as were rejected by the discharged soldiers

and emigrants who settled on the Crown reserves under the superintendence of the Quarter-Master-General; but some of those lots are good land for Canadians, who, by their mode of clearing, make the swampy lands the best for tillage; the river La Grass, and several small streams which empty into it, runs through it, and the river Deliste crosses the south-west corner. On those rivers there are grist and saw mills; the road leading from Cornwall to the Ottowa in Hawkesbury passes through it, and several roads are cut across and lengthways through this township which are convenient to the Company's lots. A number of the lots marked as belonging to the Company have been granted to emigrants and discharged soldiers by the Quarter-Master-General's depaytment; the following are the lots granted :---

2d concession, north half, No. 6, granted to Duncan M'Tavish. whole of No. 11, granted to Lt. Angus M'Dowell. south half No. 13, granted to Allan M'Dowell. ditto, north do. No. 11, granted to John M'Dowell, pri-3rd vate, G. Regt. 4th ditto, south do. No. 7, granted to John M'Caig, No. 17, S. J. 9th ditto, do. do. No. 2, granted to Donald Lothian. do. ditto, do. do. No. 4, granted to _____ M'Tavish. whole of No. 8, granted to Duncan M'Pherson, and widow M'Intyre. No. 10, granted to Peter M'Dougall. No. 14, granted to M'Intosh and Cameron. No. 16, squatted upon by James Dayly,

who sold his improvements to Thomas M'Donald for

£15, grant acres book for la Fortu intere lands has b lands To towns to Ne sions isag Aux called it is t the C Corn Plant its lo the s Natic Com ment pact the s streal isaı

reserves Masterland for g, make iver La oty into sees the re grist ll to the several gh this y's lots. to the nd disal's de-

vish. Dowell. well. vell, pri-

ig, No.

iian. avish. herson,

ıgall. nd Ca-

Dayly, ld for £15, who is now in the possession of it. No. 38, granted to M'Gillivray: this lot only contains 100 acres, although reckoned 140 acres in the Company's book; from 15s. to 20s. has often been given per acre for lands in this township. Mr. M'Dowell, of Point Fortune, sold 2000 acres at 20s. per acre, bearing interest until paid, besides several others who sold lands at the above stated price. I believe no timber has been taken by lumber-men from the Company's lands in Lochiel since sold to the Company.

Township of Roxborough. A great portion of this township are clergy reserves, and some of it granted to New England loyalists. Part of the front concessions are very partially settled. In this settlement there is a grist and saw mill. The north branch of the river Aux Raisins, and a branch of the river Petite Nation, called the Pean, rises in Roxborough; a great part of it is swampy. The 9th concession, which belongs to the Canada Company, is generally good; the road from Cornwall to the settlement on the Petite Nation in Plantagenet passes by the east side of that concession; its local situation is favourable, as the intercourse of the settlers that may be there will be by the Petite Nation down the Ottawa to Montreal. So much of the Company's lands being in a block will be an inducement to people to purchase, as in such a tract a compact settlement may be formed. With the exception of the streams already mentioned, there are but very few streams in this township; it is poorly watered; and it is a matter of course, where there are so few settlers,

that little has been done to roads. I think that about 10s. per acre is a fair price for lands in this concession. I have heard of no sales of any consequence in this township. Some elms were taken off the Crown reserves before they were sold to the Company.

Township of Finch, generally, is excellent land, thinly settled; a great part of it was granted to the sons and daughters of New England loyalists, which fell into the hands of speculators, a circumstance that operates much against the settlement of this township. The river Petite Nation runs through it crossways, and a branch of it lengthways called the Pean river; little has been done to roads, and the settlers suffer much inconveniency in that respect. Mr. Crysler built an excellent mill, with a number of saws in it, on the Nation, near the rear and centre of the township, and is also to build a grist-mill in the same place, which will be a great benefit to this part of the country, and encourage settlement in this as well as in the neighbouring townships. No lands of any consequence have been sold in Finch, except what Mr. Crysler bought from the descendants of New England loyalists, which he bought for a mere trifle; he values those lands from 15s. to 25s. per acre. The greater part of the oak as well as the pine, upon the Crown reserves, fit for market, has been taken off the Crown reserves, before they were sold to the Company, by lumber-men: the soil on which white oak grows is generally deep black soil, with a clayey bottom, which is reckoned the best of land, and the

latter 1 in this times. lot 23 longin M'Phe Toy some such] were 1 descer genera is very labour are a saw-n Mr. N mill o Natio grist-r benefi value towns ofag and as there ' rapids and th when it will

about ession. n this Crown land, to the which e that nship. ways, iver; suffer rysler it, on ship, lace, ' the ll as any what New ifle : cre. pon ken the hite yey the

latter timber grows on light sandy soil. Good lands in this township, in my opinion, even in these hard times, are worth from 10s. to 12s. per acre. North half, lot 23, in the 3rd concession, which is marked as belonging to the Company, has been granted to Hugh M'Phee by the Quarter-Master-General's department.

Township of Winchester is generally good land; some parts of it swampy, but good Canadian land, or such land as Canadians reckon good : large grants were made to individuals, and the remainder to the descendants of New England loyalists, which they generally sold for a trifle to speculators. Winchester is very thinly settled, only 11 or 12 settlers in it, who labour under great difficulties for want of roads, and are a great distance from a grist-mill. Telaboch's saw-mill is in the south-east corner of this township; Mr. Mackel is building, or is about building, a gristmill on lot No. 18, in the 3rd concession, on the Nation, which, when in operation, and Mr. Crysler's grist-mill on the Nation in Finch, will very greatly benefit the settlement of Winchester, and increase the value of property in this as well as in the adjoining townships. The Nation in winter answers the purpose of a good road, as well as a navigation in summer; and as the time very probably is not far distant when there will be a canal between the head of the Galloup rapids in Edwardsburgh, seven miles below Prescott. and the south branch of the Petite Nation in Mountain, when that important communication takes place, it will benefit the townships along the Nation in that

direction, in many instances at present not thought of. Notwithstanding the inconveniences that the settlers have at present to encounter, still from the good quality of the land generally in Winchester, and its local situation, and the great advantages to be derived from such a river as the Petite Nation running through it, I am of opinion, even now, good lands in it are worth from 10s. to 12s. per acre. Almost all the oak and pine timber fit for market has been taken off the Crown reserves, long before they were sold to the Canada Company, by lumber-men, who destroyed all the corner posts of lots for fear of being detected in plundering, by which means a great many of the Company's lots cannot be ascertained. Few sales of lands have taken place in this township : the heirs of the late Richard Duncan, Esq., and the heirs of the late Hon. Thomas Fraser, own a great part of it; the heirs of the former sold several lots for 10s. per acre, and the latter value theirs at 20s. per acre. Fousaint Saint and Robert Gray, squatters, occupy lot No. 11 in the 3rd concession.

Township of Mountain generally is excellent land: great tracts were granted to individuals, and the remainder to the descendants of the New England loyalists. In the front of this township, along the Nation river, is a fine thriving settlement; tolerably good roads for so new a country. On lot No. 18, in the 3rd concession, there is a good saw-mill on a stream which empties into the Nation. A number of the Company's lots are in the vicinity of this mill. There is : Edwardst since bee the late of lands per acre, lands in 1 independ sell their and the future be Nation r proveme commun Nation i this town acre eve squatter, Town Lawrenc during t Along t. very few 6th, 7th the land block, o is good Winche concess into th

hought of. e settlers the good , and its e derived through in it are t all the taken off ld to the oved all ected in of the sales of heirs of of the it; the er acre. ousaint No. 11

t land: the reigland g the erably 18, in on a per of mill. There is a grist-mill convenient to this settlement in Edwardsburgh; the oak timber fit for market has long since been taken away by lumber-men. The heirs of the late Colonel Thomas Fraser own a great deal of lands in Mountain, who sold a few lots for 20s. per acre, and value the rest at the same price: as the lands in this township are owned by persons who are independent, and others who are needy, the former sell their lands for what they think they are worth, and the latter for what they can get. From the future benefit to be expected from such a river as the Nation running through it by the contemplated improvement of its navigation, and by having a water communication between the St. Lawrence and the Nation in Mountain, I am of opinion that lands in this township are well worth from 10s. to 12s. 6d. per acre even in these hard times. David Frelie, a squatter, occupies lot No. 21 in the 1st concession.

Township of Williamsburgh, fronting the river St. Lawrence, is well settled by such loyalists who served during the first American war with the United States. Along the river the 2nd, 3rd, and 4th concessions, very few settlers; 5th concession is well settled; the 6th, 7th, and 8th concessions, are partially settled; the lands in this township are generally good; the block, owned by the Company, in the latter concession, is good, and within $2\frac{1}{2}$ miles of the Petite Nation in Winchester, and near Telaboch's saw-mill, in the 2nd concession, which is on a small stream which enters into the Nation, on lot No. 18; and when Mackel's

grist-mill is built on lot No. 18, in the 3rd concession of Winchester, on the Nation, and Mr. Crysler's grist-mill is built on the Nation in Finch, whoever settles in that block will not suffer much inconeveniency in that respect. And a great inducement to purchasers to buy lands from the Company, where the Company have several lots together, is, that a compact settlement can be immediately formed, and the settlers assist each other, and will, by that means. sooner have the advantage of better roads. The local situation of this block is good, it being so very convenient, and so near to the Petite Nation, and also within 9 miles of the St. Lawrence. I am of opinion that 12s. per acre would be reasonable for lands in this block. I have the honour to be, Sir.

> Your obedient Servant, DUNCAN M'DOWELL, Greenfield.

OTTAWA DISTRICT.

The OTTAWA DISTRICT is exactly in the rear of the former, and having its north front on the Ottawa, is laid out into eleven townships, which are described to the Quarter Sessions as follows, beginning with

HAWKESBURY EAST, and GORE; the first west from the boundary line, and fronting the Ottawa. Soil—rough, stony, and gravelly. Advantages.— Fronts on the Ottawa.

HAWKESBURY WEST, next to the above, and on

the Ot Well : CAI quarte rest is ALF alterna the Ot PLA Soil.-Fronts the riv CLA Soil.-Ottawa Сам Soil.watered Сим Soil and ha Rus sandy. mill-sit GLOI Cumbe river, a clayey; gravelly fronts,

CALEDONIA, in the rear of the above. Soil.—One quarter of this township consists of good land; the rest is low and marshy. Disadvantageously situated.

ALFRED, next higher up the Ottawa. Soil.—Poor; alternate sand and clay. Advantages.—Fronts on the Ottawa.

PLANTAGENET, still higher up, fronting the river. Soil.—Sandy, with some clayey land. Advantages.— Fronts on the Ottawa, and is well situated, having the river Petite Nation running through it.

CLARENCE, next westward, on the Ottawa.— Soil.—Light, sandy. Advantages.—Fronts on the Ottawa river, and has 2 small mill-sites.

CAMBRIDGE, a rear township behind Clarence. Soil.—Very light, sandy. Advantages.—Very well watered.

CUMBERLAND, above Clarence, on the river. Soil.—Light or sandy. Advantages.—Well watered, and has 2 saw-mills.

RUSSEL, in the rear of the above. Soil.—Light, sandy. Advantages.—Well watered, and has good mill-sites.

GLOUCESTER, on the Ottawa, and next above Cumberland. Soil.—On the front of the Ottawa river, and in the rear of the township, the land is clayey; on the front of the Rideau, the soil is gravelly. Advantages. This township has two fronts, one on the Ottawa, and one on the Rideau.

concesrysler's hoever inconnent to where that a id, and neans, e local y cond also pinion nds in

, e**ld.**

ear of tawa, cribed ith west tawa. es.—

d on

ĸ

OSGOODE, in the rear of the above. Soil.—Rich, black, and gravelly. Advantages.—It fronts on the east side of the Rideau river.

To the above we can append from the same source another.

REPORT on the Townships in the **Ottawa Dis-TRICT**, by DUNCAN M'DOWELL, Esq., Deputy-Surveyor to the Canada Company.

Glengarry, 21st September, 1827.

SIR,

The price of lands in the Ottawa district have been from 15s. to 20s. per acre, in townships tolerably well settled, and some lots have even been sold from 22s. 6d., to 25s. per acre, but these were choice lots, and in particular situations, possessing local advantages. Cash has always been in greater circulation in this district; the people, generally, are industrious and enterprising-they are a mixed population, composed of Americans, Scotch, Irish. and Canadians: the former shew the others a good example in clearing their lands; the latter description of people, who, by their industry and perseverance, get on as well as the Americans, are much more economical in their way of living, and lay up what the others would lay out in luxuries. The farmers in this district had always the advantage of a good market at their doors for every article of produce, by the lumber-men, and those at work at the Gren-

ville site show of t sold it, ş Alth coun trict. carri upon provi To ing th north Long goods Ottaw side o will s Grenv the riv runs th are or conces 3rd con of the Lochie Hawke Canada

-Rich, on the

source

A Disy-Sur-

327.

listrict nships ı been these ssessreater erally, mixed Irish, good iption ance, more what ers in good duce. Frenville Canal, on the other side of the Ottawa, opposite to Hawkesbury; and the farmers here, generally, showed their prudence more than in some other parts of the country, by avoiding the lumber, and only sold their produce to those who were at work at it, generally double the Montreal price, at least. Although the lumber-trade ruined other parts of the country, it benefited the farmers of the Ottawa district, as it was generally people from other parts that carried on that business there, and had to depend upon inhabitants of this district for their supplies of provision and forage.

Township of Hawkesbury, eastern division fronting the Ottawa, is thinly settled along the front; the north-east corner of it commences at the foot of the Long Sault rapids, which are 12 miles long. All the goods and stores brought to the settlements up the Ottawa, above the Long Sault, are carted up on each side of the river to the head of the rapids; but this will soon be at an end by the completion of the Grenville Canal. There is a tolerable good road along the river, in front of this township; the river Lagrass runs through the interior, back from the Ottawa : there are only three settlers, two of which are in the 3rd concession, and one in the 7th concession; in the 3rd concession, there is a saw-mill; with the exception of the front road, and a road which leads from Lochiel, through the south-east corner of East Hawkesbury, along the river Lagrass, to Lower Canada, there is no other. The lands are generally

good, as well as low and level; a great portion of East Hawkesbury is owned by absentees; the late Colonel Clause's family own 5000 acres, besides large grants to others: this is a circumstance which operates much against its settlement; hardly any lands have been sold back from the Ottawa, excepting one lot, sold by Colonel Clause at 15s. per acre, who valued all the rest at 20s. per acre, and a lot sold by a man of the name of Falker, for 10s. per acre. The local situation of Hawkesbury is favourable, but from the great tracts of it owned by absentees, some of whom value their lands high, and will not contribute towards making of roads; this circumstance will greatly discourage many individuals from settling in it, as they would for a long time have to labour under great difficulties, regarding roads, mills, &c. The oak and pine timber has almost entirely been taken away by lumber-men, before the Crown reserves were sold to the Company, some of the concession lines in East Hawkesbury have not been seen, and several of those now are hardly visible, and many of the cornerposts decayed, and destroyed by lumber-men, by which means a number of the Company's lots cannot be ascertained. This circumstance alone prevents sale of lands; a number of people went there in order to examine some of the Company's lots, but were obliged to return without being able to effect their purpose. Under all these circumstances, I think 10s. per acre a fair price for lands in East Hawkesbury, in the concessions back from the river.

Т celle peor seen from This wall sout once acro ship tiller there ing enter serve Scot Mast those whic ever. certa have and insta sever persc 22s.The sold

ion of e late large erates 3 have e lot, valued 1 man local from me of ribute e will ing in under The taken were nes in ral of prnern, by canpreere in , but effect es. I East iver.

Township of Hawkesbury, western division :--excellent land, well settled, by an industrious class of people, Americans, Scotch, Irish, and Canadians: all seem to be trying to excel in industry, and learning from each other something before to them unknown. This township fronts the Ottawa; the road from Cornwall to Hawkesbury runs through from north to south, while the mail from Cornwall to it is brought once a week. There are several cross roads, cut across in different directions through it. This township is remarkably well with respect to mills, distilleries, shops, &c.; besides the Ottawa, however, there is no stream of any consequence in it, except-627. ing the one on which Mr. Mears's mill is, which enters the Ottawa on lot No. 12. The Crown reserves have mostly been granted to emigrants from Scotland, under the superintendence of the Quarter-Master-General, and it is only the lots rejected by those people that now belong to the Company, which lots are generally swampy; such lands, however, the Canadians are fond of clearing, and make certain kinds of swamps the best for tillage. Lands have often been sold for from 15s. to 20s. per acre; and some from 22s. 6d., to 25s. per acre, paid by Mr. Wilkinson, of Cornwall, sold instalments. several lots of 200 acres in this township to different persons, none less than 20s. per acre, and some from 22s. 6d. to 25s. per acre, bearing interest until paid. The heirs of the late Colonel Archibald. M'Dowell sold several lots for 20s. per acre. The late Mr.

Chisholm of Montreal, and several others, sold lands there, from 15s. to 20s. per acre. I am of opinion, that good lands in West Hawkesbury are worth generally from 17s. 6d. to 20s. per acre.

Township of Caledonia, some of it good, a great portion of it swampy, thinly settled, badly off with respect to roads; there is a road which crosses it, leading from Hawkesbury to the Petite Nation in Plantagenet ; there are no mills in it, and no streams of any consequence. Mr. Tradewell's seignory is in front of it; between it and the Ottawa, the extensive swamps in it is much against its settlement. The swamps in Caledonia are generally such lands as Canadians are partial to, and good for cultivation, when cleared in their way of clearing, and completely drained. This township has not been completed in survey, by which means a number of the Company's lots cannot be ascertained. I am of opinion, that from 9s. to 10s. per acre is a fair price for lands in it; almost all the oak and pine have been taken away by the lumber-men, before the Crown reserves were sold to the Company.

Township of Alfred, fronting the Ottawa: the lands generally swampy, but good lands for Canadians, or such as they make good by their mode of clearing. There is a beech ridge in the centre of a light, sandy soil; the first concession, fronting the Ottawa, has long since been granted to the New England loyalists, principally owned by absentees. A few squatters are settled along the Ottawa in front; the only road in

this abou seig Nati wint this for i cons empi Deze nort have the reasc were to th a squ cessi To tolera is lig good this mills. and t which road. but th winte lent ;

this township is the Chester road, which crosses it about the centre, and leads from Mr. Tradewell's seignory to Plantagenet, and Chesee's mills on the Nation, which road is only passable for cattle in winter, but a great deal is intended to be done to it this summer, as there is money and labour subscribed for its improvement. There are no streams of any consequence in Alfred excepting Horn Creek, which empties into the Nation, and the creek called river Dezemacane, which enters the Ottawa above the north-east angle of Alfred. I believe no sales of land have taken place in Alfred; and excepting lots along the Ottawa, I think from 9s. to 10s. per acre a reasonable price; the oak and pine fit for market were taken away, before the Crown reserves were sold to the Company, by the lumber-men. Adam Curly, a squatter, occupies lots No. 1 and 2, in the 2nd concession fronting the Ottawa.

Township of Plantagenet, fronting the Ottawa, tolerably well settled: a good deal of this township is light, sandy soil, and part of it swampy, but some good lands in it. There are several roads leading to this settlement; the road from Cornwall to Cluny mills, and road leading from the rear of Hawkesbury, and the road leading from Mr. Tradewell's seignory, which passes through Alfred, and called the Chesee road, and several other roads between the inhabitants; but these roads are, without exception, bad, except in winter. On the Nation, Mr. Chesee has built excellent grist and saw mills, which benefit this greatly.

lands inion, worth

great with ses it. on in reams is in nsive The ds as ition, letely ed in any's , that ds in away were lands is, or ring. andy has lists. s are

id in

The local situation of Plantagenet is very favourable, the Ottawa in front, the Petite Nation running through it lengthways and crossways, besides Bear brook, Horn creek, and Scotch river. Bear brook runs through the interior of Cumberland and Clarence, and enters the Nation at the south-west corner of Plantagenet. Horn creek, which runs through Alfred, and enters the Nation at the eastern boundary, and Scotch river, which runs through Plantagenet rear, and enters the Nation at the south-east angle of Plantagenet. On those streams timber is rafted down to the Nation in high-water. The Nation, with little interruption, is navigable for boats during the summer, and answers the purpose of a good road in winter: the two front concessions were granted at the formation of the settlement of this county; the principal part of them are owned by absentees; there are not any settlers along the Ottawa, excepting a few squatters # lands have been sold in this township from 10s. to 20s. per acre; Mr. Gesop sold a block of 400 acres, for 11s. 3d. per acre, cash down. Alexander Fraser, Esq., sold, two years ago, a block of lands (500 acres) for 12s. 6d. per acre, payable by instalments, bearing interest; and a year ago, a block of 500 acres for 12s. 6d. cash down; also sold another tract of 500 acres for 12s. 6d. per acre, payable by instalments, bearing interest; and this year sold a block of 400 acres for 20s. per acre; and several others sold lands from 10s. to 15s. per acre. Lands are generally valued in Plantagenet, in convenient situations, from

128. almo been reser that wort Pl great lands road throu ship, acres built which timbe No sa vet; marke I am price 1 Toy the gr few s Ottaw been : format as yet roads of the

12s. 6d. to 20s. per acre (that is to say good lands); almost all the oak and pine timber, fit for market, has been taken away by the lumber-men, before the Crown reserves were sold to the Company. I am of opinion that good lands in it, according to its situation, are worth from 10s. to 12s. per acre.

Plantagenet rear :—the lands generally indifferent, great deal of spruce swamps, and rough, uneven (pine) lands, light, sandy soil, only one settler in it; the road from Cornwall to Plantagenet front passes through it; no lands have been granted in this township, except the surveyor's per centage, and 5000 acres to the late Honourable William M'Gillivray, who built a saw-mill on his property on the Scotch river, which is the only stream of importance in it, on which timber is rafted, in high water, down to the Nation. No sale of lands has taken place in this township as yet; almost all the oak and pine timber in it, fit for market, has been taken away by the lumber-men. I am of opinion, that from 7s. to Ss. per acre is a fair price for lands in Plantagenet rear.

Township of Clarence, fronting the Ottawa: the greater part of tolerably good land; there are a few settlers along the front on the banks of the Ottawa; the concession fronting the Ottawa has been granted to the New England loyalists at the formation of this settlement: very few settlers have as yet settled back from the river. There are no roads in Clarence; the inhabitants find the benefit of the navigation of the Ottawa, as a steam-boat

trable. rough brook, runs e, and lantad, and scotch enters genet. Vation ion, is swers front ettlem are along have 3. per r 11s. Esq., s) for aring es for 500 lents. 400 lands erally from

1. 53

passes and repasses their doors twice a week, and when the winter sets in, the river then serves as a good road. The transport up the river on the ice is In Clarence there are no mills; a fine immense. stream called Bear brook runs across it towards the rear; on this stream there are a number of millsites, and timber is rafted down Bear brook in high water; and also serves as a good road in winter, for the lumber-men to bring them their supplies of provisions and forage. A great deal of the front of Clarence, the concession fronting the Ottawa, belongs to Mr. M'Kindly, who purchased from the New England loyalists; he values his lands at 20s. per acre; he has sold several lots for from 15s. to 20s. per acre. From the circumstance of there being little or no settlement back from the Ottawa, and the greater part of the lands having fallen into the hands of such people as will take no pains in the settlement or improvement of the country in which their lands lie, and others who located their lands on condition of performing settlement duty, who, rather than comply with the conditions, sell their lands generally for a trifle to speculators, this will impede the settlement of Clarence, and will of course operate against the sale of lands for what they are really worth. The local situation of this township is very favourable: I am of opinion that lands are worth from 9s. to 10s. per acre. Almost all the oak and pine timber fit for market has been taken off the Crown reserves before they were sold to the Company.

Toy the gr sive si the b Cumb some : roads feel th tion a repass Ottaw mill o Ottawa runnin which down to the A grea Mr. M acre, a proprie 20s. pe Ottawa are occ back f person towards in whic their l duty, ra

k, and s as a ice is a fine rds the f milln high er, for of proof Clangs to igland 'e; he r acre. settlepart of people provee, and f peromply for a ement st the local I am 108. fit for before

Township of Pumberland, fronting the Ottawa: the greater part of the lands in it good; some extensive swamps, but such swamps as Canadians reckon the best of land. There are but few settlers in Cumberland, and those principally along the river; some are settled back in the interior. There are no roads in it, but the settlers who are near the river feel the less inconvenience, having so good a navigation at their doors, and a steam-boat passing and repassing twice a week; and when winter sets in, the Ottawa serves as a good road. There is a good sawmill on lot No. 5, in the concession fronting the Ottawa: besides this river, there is a fine stream running through the interior, called Bear brook, on which there are several mill sites: timber is rafted down Bear brook in the spring, in high water, down to the Nation; it also makes a good road in winter. A great portion of the front concession belongs to Mr. M'Kindly, who sold several lots for 20s. per acre, and values the rest at the same price; and the proprietors sold lands in this concession from 15s. to 20s. per acre. Lots No. 1, 2, and 3, fronting the Ottawa, are good lots, and near the saw-mill, they are occupied by squatters. A great part of the lands, back from the Ottawa, have been granted to such persons as will not take any pains to contribute towards the improvement of that part of the country in which they live, and a number of those who located their lands on condition of performing settlement duty, rather than perform it, have sold their lands to

speculators for a trifle. The local situation of Cumberland is extremely favourable; the lands belonging to the Company in it, fronting the Ottawa, in my opinion are worth 20s. per acre, and good lands back, from 9s. to 11s. per acre; the oak and f ine timber fit for market, the greater part of it has been taken away before. The Crown reserves were sold to the Canada Company.

Township of Gloucester, fronting the Ottawa, also fronting the Rideau :-- great deal of good land in it, and some extensive swamps, but such as Canadians are partial to, and make good lands of for cultivation; there are a number of settlers in the 1st concession fronting the Rideau, and two or three along the Ottawa. Besides the Ottawa and Rideau, there are several streams running through Gloucester -Green's creek runs through it from the interior, and enters the Ottawa; and Bear brook, which runs across the south-east corner of it, enters the Nation in Plantagenet; and Belling's creek, which enters the Rideau; on the latter creek there is a saw-mill. From Gloucester timber is rafted down in high water across Cumberland, and Clarence, and part of Plantagenet into the Nation. From Gloucester on the Rideau, there is a communication by land to the east of Johnstown and Bathurst districts, but the route to the former is a circuitous one. The local situation of Gloucester is very favourable, and possesses many advantages, having so good a navigation in front, on which a steam-boat plies twice a week. The

river to sou out o being villag navig where lation such will n In the C saw-n New Com situat at a be a (and t will a of a : lated Islan 24 m The sever heirs the r lands back

Cumbelong-Ottawa, l good ak and it has es were

'a, also d in it, iadians or culhe 1st three Rideau. ucester or, and across 1 Planrs the From across agenet Rideau, east of oute to tion of many front, The

river Rideau being the western boundary, from north to south, on which there is so much money to be laid out on the improvements of its navigation; and it being in the immediate vicinity of the very promising village of By-Town, at the head of the steam-boat navigation through which the canal will pass, and where there will be a military depôt—the great circulation of money that will circulate by carrying on such public works in its immediate neighbourhood, will make this a very promising township.

In this township, the three concessions, fronting the Ottawa and Rideau,—on the latter of which 2 saw-mills are erected—have been granted to the New England loyalists and their descendants. The Company's lots along the Rideau are good and well situated,-Nos. 7, 13, 19, and 27: the former is at a place called the Black rapids, where there will be a dam across the Rideau, and locks for the canal, and the latter opposite to Long Island, where there will also be locks, and is in the immediate vicinity of a saw-mill. This is a place in my opinion calculated for a village, being nearly at the head of Long Island rapids; there is still deep water for nearly 24 miles up the Rideau from the head of the rapids. The late Honourable Colonel Thomas Fraser sold several lots in Gloucester for 20s. per acre, and his heirs sold lands there for the same price, but value the remainder higher. I am of opinion that good lands on the Rideau are worth 25s. per acre, and, back from the Rideau, are worth from 10s. to 12s.

6d. per acre; that is to say, good lands. Almost all the oak and pine timber fit for market has been taken off the Crown reserves before they were sold to the Company.

: Township of Cambridge :--generally light, sandy soil; some large swamps, and some good lands in the south-east and south-western parts of it: there is not a settler in it, and of course no roads. The local situation of this township is good: the Petite Nation runs through the greater part of it crossways, and a branch of it called the Castere river; both those rivers, at the time of the year that the navigation closes, answer the purpose of good roads. Mr. Crysler's mills on the Nation in Finch, and Mr. Loucks's saw-mill in Russell, on the Castere, will afford great advantages to settlers that may settle in Cambridge. This township was granted to New England loyalists ; large grants were made in it to individuals. A family of the name of Ranken, who are now in the United States, own 5,000 acres, and the Kuylu family as much at least. Only every second concession line has been surveyed in Cambridge, and even those very difficult to trace, and a number of the corner-posts destroyed by lumber-men, who almost stripped it of all oak and pine on it fit for market, before the Crown reserves were sold to the Canada Company. I know of no sale of lands having taken place in Cambridge; and I am of opinion that from 7s. 6d. to 10s. per acre is a fair price for lands in this township.

Township of Russell: the lands generally indiffer-

ent. there built it: it sever locat who State the o I do and] is a f To the la move Ridea ists : mills. some throu get b recon to ass the so and in should well 1 from to the litate

Almost s been e sold

sandy in the is not l situa-Nation and a rivers. closes. vsler's ucks's great ridge. alists ; family United ily as ne has : very -posts it of rown know idge; s. per

liffer-

ent, large swamps in it with white sandy bottom; there is only one settler in it, a Mr. Loucks, who built a mill on the Castere river: there are no roads in it; it is well watered by the Castere, which forms into several branches. This township has lately been located by emigrants from Scotland, and militia-men who served during the last war with the United States. Russell has almost been entirely stripped of all the oak and pine fit for market, by the lumber-men. I do not know of any sale of lands in this township, and I am of opinion that from 6s. to 7s. 6d. per acre is a fair price for lands in it.

Township of Osgoode, fronting the river Rideau: the lands are generally good; three or four families moved into it last winter; the three concessions next Rideau have been granted to the New England lovalists: the few settlers in it suffer much for want of roads, mills, &c. but Loucks' saw-mill will in winter be of some relief to them; when the Castere which runs through Osgoode freezes, the settlers will be able to get boards from there. In this township I would recommend to the Company to lay out a sum of money to assist in cutting a road across it from south Gower to the south-west corner of Gloucester on the Rideau; and in my opinion the sum the Company would give should not be less than forty pounds. If that sum was well laid out, it would open a communication by land from the settlement of Gloucester through Osgoode to the eastern and Johnstown districts, greatly facilitate the settlement of Osgoode, and bring the

143

Company's lands into immediate demand. Having the Rideau and canal in front, and a road through the interior, are circumstances which will greatly increase the value of lands in this township; the local situation is very favourable; the Castere river forms several branches in Osgoode, and runs through a great part of it. A great deal of oak and pine timber has been taken off the Crown reserves, before they were sold to the Canada Company; and I am of opinion that some oak has been taken off the Company's lands there last winter. I do not know of any sale of lands in Osgoode, excepting good lands along the Rideau. I am of opinion that from 10s. to 13s. per acre is a reasonable price for lands in it. I enclose you herewith an offer from Matthew Taylor for 8s. per acre for lot No. 4 in the 1st concession of March.

I have the honour to be, Sir, Your obedient Servant,

DUNCAN M'DOWELL, Greenfield.

JOHNSTOWN DISTRICT.

The JOHNSTOWN DISTRICT, next above the Eastern, on the St. Lawrence, is laid out into eighteen townships, and the Inspectors describe them as follows :---

LEEDS.—Soil, indifferent; advantage of a stream of water.

LANSDOWN.-Soil, indifferent; indifferently situated.

ł F situ A E tuat N dling Se dling 0 M tuate W Μ tuate EI tuated KI ferent BA Bu ferent No ferent Sou ferent

145

YONGES.—Soil, good; advantageously situated.

ELIZABETH TOWN.—Soil, good; advantageously situated.

AUGUSTA.—Soil, good; advantageously situated. EDWARDSBURGH.—Soil, good; advantageously situated.

NORTH GOWER.—Soil, good; Advantages, middling.

SOUTH GOWER.—Soil, good; Advantages, middling.

Oxford.—Soil, good; advantageously situated.

MARLBOROUGH.—Soil, good; advantageously situated.

WOLFORD.—Soil, good; advantageously situated.

MONTAGUE.—Soil, middling; advantageously situated.

ELMSLEY.—Soil, indifferent; advantageously situated.

KITLEY.—Soil, indifferent; Advantages, indifferent.

BASTARD. - Soil, good; advantageously situated.

BURGESS.—Soil, indifferent; Advantages, indifferent.

NORTH CROSBY.—Soil, good; Advantages, indifferent.

SOUTH CROSBY.—Soil, good; Advantages, indifferent.

ng the crease lation everal t part been old to some ce last n.Os-I am asonith an or lot

field.

stern, townvs :---tream

situ-

MIDLAND DISTRICT.

The MIDLAND DISTRICT, next higher up the north side of the Ontario, and lying between the former and Newcastle, is more or less settled to a considerable distance back, and there are laid out in it 28 townships; the first of which, above Johnstown district, and on the lake, is

PITTSBURGH, being the easternmost frontier township in this district.—Soil, some very good land, but the greater part indifferent. Advantages, well situated on the waters of the St. Lawrence, with the Rideau canal passing through it.

KINGSTON is the next higher up on the St. Lawrence.—Soil, generally good, but some parts rocky. Advantages, well situated on the waters of the St. Lawrence.

Continuing to take, first, the frontier townships, the next higher up is

EARNEST TOWN, near the former on the frontier.— Soil, generally good. Advantages, well situated on the waters of the bay of Quinté.

FREDERICKSBURGH, also in front.—Soil, generally good. Advantages, well situated on the waters of the bay of Quinté.

ADOLPHUS TOWN, higher up.—Soil, generally good. Advantages, well situated on the waters of the bay of Quinté.

R **200**(Nap M land 80me wate H front tages So havir with well H Soil. swam lake (AN most rally : **vant**a Quint Lo Pittsb of tow Por Soil, r range

RICHMOND.—Soil, front five concessions generally good, the rear bad. Advantages, well situated on the Nappanee river.

MARYSBURGH, next higher up, being peninsular land.—Soil, generally good, with the exception of some swamps. Advantages, well situated on the waters of the bay of Quinté, and lake Ontario.

HALLOWELL, next west of Maryburgh, on the frontier of the lake.—Soil, generally good. Advantages, well situated on the bay of Quinté, partly.

SOPHIASBURGH, next westerly from Hallowell, and having the Ontario in front.—Soil, generally good, with the exception of some swamps. Advantages, well situated on the waters of the bay of Quinté.

HILLIER, higher up the lake than the former.— Soil, generally good, with the exception of some swamps. Advantages, well situated on the waters of lake Ontario.

AMELIASBURGH, above Hillier, and the westernmost frontier township of this district.—Soil, generally good, with the exception of some swamps. Advantages, well situated on the waters of the bay of Quinté.

LOUGHBOROUGH, the first easterly township behind Pittsburgh.—Soil, better than Portland; second range of townships.

PORTLAND, next higher, in the rear of Kingston.— Soil, middling, containing swamps and lakes; second range of townships.

г 2

north ormer siderit 28 1 dis-

d, but uated ideau

Lawocky. ne St.

ships,

ie**r.** ed on

erally of the

erally of the

CAMDEN EAST, in the rear of Kingston and Richmond.—Soil, generally good. Advantages, second range of townships, situated on the Nappanee river.

tow

TYENDINAGA, west from the above, and fronting the bay of Quinté.—Soil, generally poor. Disadvantages, not well situated.

THURLOW, next higher, west, and also fronting the bay.—Soil, generally good. Advantages, well situated on the waters of the bay of Quinté.

SIDNEY, the most westerly in the district on this range.—Soil, generally good. Advantages, well situated on the waters of the bay of Quinté.

BEDFORD, the most easterly of its range, and behind Loughborough.—Soil, not very good; third range of townships.

HINCHINBROOK, next proceeding westward, and behind Portland.—Soil, not very good; third range of townships.

SHEFFIELD, next to the west, and behind Camden. -Soil, not very good; third range of townships.

HUNGERFORD, west of Sheffield, and behind Richmond.—Soil, generally reputed bad; second range of townships.

RAWDON, behind Sidney. — Soil, front six concessions generally good, rear part bad. Advantages, Marmora road runs through the township; second range o townships.

MARMORA.—Soil, not very good; third range of townships.

149

LAKE.—Soil, and value unknown.

MADOX.—Soil, generally good; third range of townships.

ELZEVIR.—Soil, bad; third range of townships. KALADAR.—Soil, bad; third range of townships. KENEBEC.—Soil, bad; third range of townships. PALMERSTON.—Soil, and situation unknown.

d Richsecond river. ronting Disad-

ting the situated

on this well si-

l behind 1 range

rd, and d range

lamden. lips. d Richl range

ix conintages, second

ange of

瓜

CENTRAL SECTION.

g

p

b

Sť

j¢

0

ìs

di

W

va

or

va

or

OI

T

of

th

ra

150

The central part of the upper province is divided at present into two large districts, and embraces that extensive tract of country lying west of the Midland district, to an extent of 120 miles of frontage along the Ontario, and reaching back northwards all the way to the Ottawa, the French river, and lake Huron on the northern boundary of this province. This section is distinguished as containing the metropolitan town of Upper Canada, namely York, which we shall have occasion to notice when we come to speak of the Home District, as also for its numerous and extensive lakes in the interior, as may be observed by inspecting the map. To speak first of

THE NEWCASTLE DISTRICT.

Lying west of the midland district before noticed, and well watered by the Rice, Balsam, Trout, and other lakes in the interior, as well as by the Otanabee river, part of the Trent, &c. It was on certain townships in this district, that the celebrated colonizing experiments in 1823 and 1825, under the conduct of Mr. Peter Robinson, were made, as referred to in the second document here given.

Twenty-eight townships have already been sur-

.

veyed along the frontier for several ranges, and we give in the first place the report of them, made to the provincial Magistrates in Quarter Sessions: viz.—

DARLINGTON.—Soil, generally good; taken up by absentees, lying on lake Ontario.

CLARKE.—Soil, generally good. taken up by absentees, lying on lake Ontario.

HOPE.—Soil, generally good. Advantages, well watered, contains a village with good mills. The adjoining townships are well settled. It lies on lake Ontario.

HAMILTON.—Soil, nearly one half of this township is bad land, the rest good. Advantages, centre of the district, a country-town, a village, good mills, well watered, and lies on lake Ontario.

HALDIMAND.—Soil, more than half bad land. Advantages, well watered, but no good flour-mills; lies on lake Ontario.

CRAMAHE.—Soil, more than half bad land. Advantages, well watered, but no good flour-mills; lies on lake Ontario.

MURRAY.—Soil, generally good. Advantages, lies on lake Ontario, and head of bay of Quinté. River Trent in the rear; few mill advantages.

SEYMOUR.—Soil, good. Advantages, second range of townships from lake Ontario, the river Trent runs through it, with great mill advantages, not settled.

PERCY.—Soil, good; few mill advantages; second range of townships; partly settled

ivided es that idland along all the lake vince. netrowhich me to ierous iy be irst of

ticed, , and Otanertain olonicon-.s re-

sur-

152

ALNWICK.—Soil, bad; rear township on Rice lake; not settled.

we

but

bac

wit

wel

1

1

7

foll

min

MI

т

p

On

not the

ice

dan

the

Gov

half

for 1

port tolls

MONAGHAN.—Soil, generally good. Advantages, thinly settled; navigable waters on the east side.

ASPHODEL.—Soil, generally good. Advantages, north of Rice lake and river Trent; well watered; tolerably well settled.

OTANABEE.—Soil, generally good. Advantages, north of Rice lake; well watered; tolerably well settled.

CAVAN.—Soil, good. Advantages, well settled; well watered, with mill advantages.

MANVERS.—Soil, very bad. Disadvantages, not settled; large grants; not well watered.

CARTWRIGHT.—Soil, better; not settled in large grants; better watered.

MARIPODA.—Soil, generally good. Advantages, not settled, but well watered.

SMITH.—Soil, generally good. Advantages, great water.

FENELON.—Soil, little known. Disadvantages, very remote; not settled.

Ops.—Soil, good. Advantages, not settled, but well watered.

EMILY.—Soil, generally good. Advantages, well settled; well watered.

VERULAM.—Soil, not very good. Advantages, well watered, but not settled; remote.

HARVEY.—Soil, not good. Disadvantages, not well watered; not settled; remote.

e lake :

tages, le. tages, ered;

tages, well

tled;

not

arge

iges,

reat

ges,

but vell

res,

10t

BURLEIGH.—Soil, not good. Disqdvantages, not well watered, not settled, remote.

DOURO.—Soil, good. Advantages, well watered, but thinly settled.

DUMMER.—Soil, not very good. Disadvantages, badly watered; not settled; remote.

METHVEN.—Soil, bad. Disadvantages, cut up with lakes and rivers; rocky; remote.

BELMONT.—Soil, not very good. Advantages, well watered, near the iron works, not settled.

To this brief report, we are enabled to add the following interesting detail, also from the original minutes taken in December 1827.

MINUTES. Inspection of the NewCASTLE DIS-TRICT made by MR. JOHN SMITH, JUNR., Deputy pro Surveyor, at the request of MR. GALT.

On entering the Newcastle district the traveller cannot but be surprised, that the only mode of crossing the river Trent is by a scow in summer, and on the ice in winter, which, at certain seasons, is not without danger. A regular ferry is kept here, which pays the nominal rent of 10*l*. currency to the Provincial Government; the tolls are at the rate of threepencehalfpenny for every foot passenger, and eightpence for man and horse. Notwithstanding the great proportion of passage is taken by the steam-boats, the tolls at the ferry, for the season, amount to upwards

of 150%. currency. As the travelling in the four winter, at least equals that of the eight summer, months, were a bridge erected and a moderate toll imposed, the proceeds would not only meet the interest, but soon repay the principal; after which they might be applied to the improvement of the road (Dundas Street), which for ten miles to the westward is in a bad state. The only objection I have heard urged against a bridge is, that the ice floating down with the spring floods would endanger it. I am assured, however, by old residents, that the ice banks before it reaches the mouth of the river, and that it does not drift off into the bay of Quinté, but honeycombs and sinks. A tolerable road, on the line of which the land is generally inferior, skirts the bay of Quinté from the Trent to the Carrying Place, about five miles distant; at this point it branches to the westward until it join Dundas Street, and eastward into the county of Prince Edward. At the Carrying Place the steam-boats are met by the York stage.

At the first settlement of the country, the only mode of communication to the settlements above, was by boats which crossed from the head of the bay of Quinté, by this portage (about 1 mile) to the lake Ontario, and thence coasted its shores; hence the name of the Carrying Place. The portage is laid out on either side in building lots. On the lake side, flat rock is met with, while on the side next the bay of Quinté is a high sand-bank which extends

80 tĥ lo O mi 801 Th an res bo unl ins 1 bor 1 It s on 1 181 of 4 char an e estin is ir ente tage resp comi Rice to be now

some distance to the westward. On either hand the land differs materially, and to the west is very low and swampy. At one point the waters of lake Ontario and the bay are separated only by two miles of low wet land. It would appear that, at some period, there has been an open communication. There is a small village at the Carrying Place, with an Episcopal church, at which, for some years, a resident missionary has officiated. In this neighbourhood the Canada Company holds no lands, unless at Presqu'ile bay, which have been already inspected.

Proceeded direct to Cobourg, and thence to Peterborough, by the route of the Rice lake.

The situation of Cobourg is healthy and pleasant. It stands immediately on the shore of lake Ontario, on lots 16 and 17 in concession B of Hamilton. In 1812 it had only one house; it now contains upwards of 40 houses, an Episcopal church, a Methodist chapel, 2 good inns, 4 stores, several distilleries, an extensive grist-mill, and the population may be estimated at about 350 souls. The trade of Cobourg is increasing rapidly, more through the spirit and enterprise of its merchants, than its natural advantages. In alluding to its deficiency in the latter respect, the want of a harbour, and the break in its communication with the back country, caused by the Rice lake, are particularly meant. It is, however, to be observed, that the formation of a harbour is now proposed, as will be seen by the accompanying

he four immer. ate toll eet the which of the to the etion L he ice langer , that of the bay of erable erally ent to it this undas rince is are only

only bove, f the b the ence ge is lake t the

ends

minutes, and that the Rice lake, by means of the extensive streams which pour into it, along which settlements are forming, promises to become the channel of a great addition to its inland trade.

The following has been mentioned to me as the present state of the trade of Cobourg, viz.:--

EXPORTS.		
5000	barrels of	Flour.
500	do. °	Pork.
150	do.	Potash.
200	do.	Sundries, such
	as Lard,	Beef, Butter
	Whiskey	, &c.

IMPORTS.

200 tons of Merchandize.
600 barrels of Salt.
250 do. bulk of Foreign Goods, &c.

The adjoining townships are of a fertile soil. An excellent road leads from Cobourg through the centre of the township of Hamilton to the Rice lake. Α large sum (I believe 600*l*. currency), borrowed from the bank of Upper Canada, on the responsibility of the magistrate of the division, has been judiciously expended on this road, in the course of the summer. It is expected that the amount of taxes in absentee lands, which is to be levied next year, will meet the expenditure. On both sides of the road the Canada Company hold lands, in general of a good soil; those nearest to Cobourg being the most eligible for immediate sale. It is now proposed to open a branch road from this to meet the Cavan road near the head of the Rice lake. The line selected will serve those lots belonging to the Company which lie in the 6th and 7th concessions of Hamilton, from the 20th lot westward.

O Ve fro La cla tio ver tio WO the hel sett exc the T viz. F For No. acre with the road T are (shor an e has ł to be

of the y which me the e. as the

indize.

Foreign

il An : centre ke. A d from ility of ciously immer. sentee et the Canada those or imbranch ar the serve lie in m the

The soil of Hamilton is generally a sandy loam. On the western part of the township it is clayey. Very extensive ridges border the Rice lake, which from their being bare of timber, are called the Rice Lake Plains. The soil is a mixture of sand and clay, in various proportions, according to the elevation: on the high-lands sand prevails, and vice The whole is, in general, capable of cultivaversa. tion; but, from a want of wood and water, it is said, would answer best for sheep-walks. In most parts the plough could at once be used. The large grants, held by absentees in Hamilton, have prevented the settlements extending beyond the fourth concession, excepting on the western boundary, and a few on the Rice lake.

The following sale has come to my knowledge, viz.:-

Edward Ellis and Co., of London, by their Agents Forsyth and Richardson, of Montreal, to David Sidey. No. 16 in 5 con. Hamilton, 200 acres at 15s. per acre; 25l. down, and the rest in 5 annual instalments, with interest. The sale was made in the course of the summer; the lot is good, and on the Cobourg road.

The township of Monaghan and Otanabee, which are divided by the Otanabee river, form the northern shores of the Rice lake. Otanabee, though it has an excellent soil in general (loam upon clay), has been but very partially settled. This is mainly to be attributed to its distance from, and difficulty of

access to market. These objections are now removed: the roads on all sides being improved, and grist and saw mills built in the township (lot 13 on 6th concession), as also at Peterborough. From the Cobourg road a ferry is established across the Rice lake, whence a road runs from Banister's Landing. northerly, until it branches on 13th lot between 10th and 11th concessions; eastward, through a settlement to the mills, and thence to Asphodel; and, northerly, with scattering settlements on the line to Peterboro'. There are numerous swamps in the township, and sandy plains skirt the Rice lake shore. The settlers in Otanabee are chiefly from the lowlands; the rest are highlanders and a few English. The road through Otanabee to Peterborough is improving.

The town-plot of Peterborough is in the northeast angle of the township of Monaghan. It is laid out in half acres, the streets nearly at right angles with the river; park lots of nine acres each are reserved near the town. The patent fee on each is 8*l*. provincial currency, and office fees and agency will increase it 15s. or 20s. more.

The settlement commenced in 1825, at which time it formed the depôt of the emigration under the Hon. **P.** Robinson. The situation is most favourable, being on an elevated sandy plain, watered by a fine creek, which discharges into the river below the town. The country round is fertile, and there is great waterpower on the town-plot, on which mills are now being built by the government. These mills are on an ex-

ten floi per acr nov clue and pra cop the Т the mor sepa nort com Cum ment Otan miles emig in th free when Th thoug to de Th given

tensive scale, being calculated to pack 40 barrels of flour; and the saw-mill to cut 3000 feet of boards per diem.

A very substantial frame bridge has been thrown across the Otanabee river at this place. There are now upwards of twenty buildings in Peterborough, including one store, which does an extensive business, and another now being built. There is a medical practitioner, and two clergymen resident here (Episcopalian and Roman Catholic), and a school, to which the government allows a liberal aid.

The township of Smith is a peninsula formed by the Mud or shallow lakes which divide it from Ennismore and Harvey, and the Otanabee river, which separates it from Douro. The soil is a loam; in the north-east angle it is rocky. The settlement was commenced, about nine years ago, by a small body of Cumberland miners, who were located by government on either side of the Indian portage, from the Otanabee river to Mud lake. This is about seven miles over, and the road is tolerably good. To these emigrants, on depositing a sum of money, I believe, in the proportion of 10*l*. to each head of a family, a free passage was afforded; the money was returned when their settlement had been completed.

These settlers are now independent farmers, although at first several had their own exertions alone to depend upon.

The principle of a deposit, in all cases where aid is given to emigrants, is well worthy consideration. It

emoved; rist and 6th conthe Cohe Rice anding. en 10th ttlement ortherly, erboro'. ip, and settlers the rest e road ng. northt is laid angles are rech is 81. ncy will ch time e Hon.

, being

creek,

town.

water-

7 being

an ex-

is a guarantee for their good intentions, a guard against a fickle disposition, and a reserved fund in the time of need for the emigrant. Since the period spoken of, many emigrants from the north of Ireland, and more lately from the south, have settled in Smith. It is in general well settled to the 7th concession, and on Mud lake to the 11th concession. Canada Company lands, within this range, are the most eligible for immediate sale. Several families, under the superintendence of Mr. Robinson, have been located as far back as the 12th and 13th concessions. The lakes and other waters, bordering on Smith, abound with the maskinonjee and bass, and Clear lake, (between Douro and Smith,) with salmon trout to the weight of 30lb. and 40lb. The canal, which has been spoken of between the bay of Quinté and lake Simcoe, it is supposed will cross the peninsula near the base. Several of the miners informed me, that being in search of a salt-spring, they had discovered on the 27th, in 10th concession, Smith, C. C., a spring, which in smell and taste, resembled that of Gollsland.

The townships of Douro, Emily, and Ennismore, or the Gore of Emily, have for the most part been settled by the emigrants of 1825.

The soil of Douro is calcareous; there are large swamps scattered through the township; the best lands are *at a distance from the waters*, and particularly on the eastern boundary; and the most eligible lots for sale, are those approximating to Peterborough. Mr.

Rol of t men settl reve prov tlers T ward gene ment for in creek small large by a 1 seven rocks down a pass to bec throwi 4th co might gaw; dam or in 6th This with in

a guard fund in e period Ireland, n Smith. cession, Canada ost eligiider the located essions. Smith. d Clear salmon canal, Quinté peninformed ley had Smith, embled ore, or settled e large t lands

rly on

ots for

Mr.

Robinson's emigrants are located on the front third of the township; the rest has been located by militiamen chiefly, scarce one of whom has performed the settlement duties required. The lands will, of course, revert to the crown, and as the localities are daily improving, will no doubt be speedily settled. The settlers are exerting themselves in opening roads.

The township of Dummer, which lies to the eastward of Douro, resembles it in soil. The front is generally good, the rear rocky. There is no settlement in this township as yet; the most eligible lots for immediate sale are those on the front. A large creek called the Squaw-kone-gaw, takes its rise in a small lake within fifty or sixty rods of a bay of the large lake on the Otanabee river. They are separated by a rocky ridge, at the highest not more than six or seven feet above the level of either lake, and as the rocks rise abruptly on either side, a ravine is formed. down which part of the waters of the Otanabee find a passage in the spring flood. Were it at any time to become an object (for the sake of mills, &c.), by throwing a dam across the Otanabee river, at 25th in 4th concession of Douro, a certain supply of water might be at all times diverted down the Squaw-konegaw; and this again might be regulated by a sluicedam on the ravine, which it is believed is on 30th lot in 6th concession, Dummer, C. C.

This very extraordinary connexion of waters, is met with in other parts of the province. I would instance

ird

161

М

the Salmon rivers and the Moira, which leave the same lake in Sheffield; and the Gananoqui and Cataraqui creeks, which flow from the same lakes on the line of the Rideau canal.

The township of Ennismore, or Gore of Emily, is generally of an excellent soil, loam upon clay. A large proportion is taken up by reserves and surveyor's land, the remainder by emigrants of 1825, chiefly from Kerry, and who are doing well. The nearest mills are at Peterborough.

Emily is settled, through a few of the first concessions, by emigrants from the north of Ireland, thence to the rear by those of 1825. The roads are yet new but improving; in the latest settlements but partially opened. The soil is generally good, sandy loams in the hills, on the flats and in the valleys clayey loam; the township is for the most part level, and has numerous swamps, especially towards the rear, and on the line of Pigeon creek, which traverses the township. Beaver meadows are frequent in this, and are also met with in the other townships in this range: they are very serviceable to the new settler. There are two good saw-mill sites in this township; one reserved by government on south half 18th and 19th in 8th concession; a second on 6th in 10th concession. A small grist-mill is being built on 19th in 4th concession. It is probable, however, that excepting for the home use of settlers, the produce will be generally taken to Peterborough, from the excellent mills there and other

cor and 301 By may mile rout pro Т mun of t terb favo Ops coun level tensi strea by m with calle in the desce an e the S comn the to teen o on la

163

leave the and Cataes on the

Emily, is clay. A urveyor's efly from rest mills

t concesd. thence ; yet new partially loams in ev loam; as numend on the ownship. are also re: they here are reserved 8th con-A small ssion. It iome use aken to nd other conveniences. To that place a road has been opened, and the magistrates of Hamilton having lately granted **30***l*. to aid the inhabitants, it will soon be improved. By the line of Pigeon creek, the settlers in Emily may pass by water to Mud lake, within seven or eight miles (by a good road) of Peterborough, and by this route many of Mr. Robinson's emigrants, and their provisions, were conveyed.

There is such an advantageous line of water communication in that direction, that the whole produce of the back country may be expected to pass by Peterborough; hence all lands in the situation relatively favourable may be considered the most valuable. Ops is one of the finest townships in this part of the country; the soil is loam upon clay; it is, in general. level: the north-east angle of the township has extensive swamps. The Scugog river, a very fine stream, navigable for boats, traverses the township, by means of which settlers may proceed to Mud lake, with only one portage of one quarter mile, at what is called the Pau-boo-kaije-wenum rapid. At one place in the township the river is very rapid, and having a descent of from twelve to fourteen feet, would afford an excellent mill site. In a southern direction, by the Scugog lake, from which the river issues, water communication may be had in spring and fall through the townships of Cartwright and Reach, within seventeen or eighteen miles of the Big Bay, in Whitby. on lake Ontario. The township was actually sur-

м 2

veyed in 1825, and thrown open for location on the principle of actual settlement. Many locations were made, but it is to be feared that from the want of roads and mills, the conditions of settlement will, in very few instances, be performed. There has been much said against the system of demanding fees on grants of land in this province, which would have never found utterance had a proportion been expended in opening roads, building mills, &c. Such improvements would ensure a more speedy and satisfactory settlement than any penal conditions annexed to grants of land.

A waggon road has been opened for about nine years from Port Hope, following the boundary line between Hope and Hamilton, Cavan and Monaghan, to Emily and Smith. The line of road is broken by ridges and swamps, at which places much labour will be required to make it good. It is at all times passable.

Cavan was first settled in 1817. At this time scarce a lot remains unlocated (except reserves); the soil is generally good, sandy loam upon the west; on the east inclined to clay; in the front rather light. Those lots next Monaghan are the most eligible for immediate sale. The township is well watered, and possesses numerous sites for saw-mills. There is already built, and at work, 1 grist and sawmill on E. $\frac{1}{2}$ 12th in 4th con.; 1 grist mill on 10th in 4th con.; and another on 14th in 9th con. There are 5 stores and 2 distilleries in the township. The mills.

are whe maj nor the Pre abse Т a m men tere forty g00 ling M chie The cepti the sites. adjoi rema inhal Ther tions with Tł in 1grain

on the ons were want of will, in as been fees on ld have een ex-Such id satisinnexed

ut nine ary line naghan, oken by our will assable. is time erves); on the : rather e most is well v-mills. nd saw-10th in ere are e mills are used for the home consumption only, the surplus wheat being sent to market at Port Hope. The majority of the inhabitants of Cavan are from the north of Ireland, the remainder English, and from the south of Ireland. The first, it is believed, are Presbyterians, but attend the Episcopal service in the absence of a clergyman of their own.

The Episcopal church stands on 12th in 10th con.; a missionary has been resident from the first settlement of the township. There are six schools scattered through the township, with from twenty-five to forty scholars each. The clearings are large and in good order; frame barns are numerous, but the dwellings are yet of logs.

Monaghan was settled at the same time as Cavan, chiefly by English. The soil is loam upon clay. The township is generally well settled, with the exception of some large grants on the 13th con., and on the Rice lake. It is well watered, but without mill sites, except at Peterborough. In this, as in all the adjoining townships, the timber for the most part remains uninjured; the roads are yet new, but the inhabitants are making exertions to improve them. There are two families in this township whose exertions and success deserve mention. Both came out with limited means about eight years since.

The Rutherfords, from Jedburgh in Scotland, had, in 1826, about fifty head of horned cattle, besides grain and meadow land.

------ Smithson, from Yorkshire, raises, upon the average, sixty acres of wheat every year.

JOHN SMITH, JUN.

Dep. Pro. Surveyor.

Совоика, 14th Dec. 1827.

THE HOME DISTRICT,

Like the last, to which it lies westward, and stretches up along the southern banks of the eastern limb of lake Huron, is chiefly known on its frontier near the Ontario, and round lake Simcoe, which, with the streams that flow into it, well waters it in the interior. Much of this tract is settled by the Dutch, who are exceedingly industrious, and congregate chiefly about the township of Markham, which, says Mr. Talbot, was when he wrote the most improved part of the district. The new townships of the home district, says the same writer, are almost wholly peopled by English, Scotch and Irish; and the old ones, which are those along the shores of the 'Ontario, by Americans.

The rivers in this district abound with fish, more than most others, particularly salmon, which are spawned in the river Credit, and transmitted to every part of the western country. The lands on the shores of the Ontario, are said by Mr. Talbot to be of bad

a

 \mathbf{n}

qı Si

a

la

oi re g

e

n

p

as

he

b

8(

В

fo

w

la

th

w

p

tł

0

c

upon the

[, Jun. veyor.

stretches limb of near the with the interior. who are efly about . Talbot, rt of the district, opled by s, which by Ame-

h, more nich are to every le shores of bad quality, but improve inwards, particularly round the Simcoe lake, and the climate in winter was, when that author wrote, considered unusually severe near the latter lake. This district contains, however, the seat of the provincial government, which, as a town, will require, for the sake of the emigrant traveller, some general description.

York is well situated on the north side of an excellent harbour on the lake, in latitude 43° 33' north, and longitude 79° 20' west. It contains the public buildings of the province, viz.:--the house of assembly where the provincial parliament generally holds its sittings, the government house, the provincial bank, a college, a court-house, a hall for the lawsociety, a gaol, an episcopal church, a Scots kirk, a Baptist chapel, a garrison near the town with barracks for the troops usually stationed here, and a battery which protects the entrance of the harbour. Regularly laid out under survey as usual, the streets of this town are spacious, the houses mostly built of wood, but many of them of brick and stone, and the population amounts now to between four and five ' Being the residence of the chief officers thousand. of government both civil and military,' says Bouchette, ' many of the conveniences and comforts of polished life are to be met with. Several newspapers are there printed weekly."

'The lands of the adjacent townships for several miles round,' continues the surveyor-general, ' are in

a high state of cultivation, so that the market of the town is always well supplied. Immediately in the rear of the town is a very good road, called Yongestreet, that leads to Gwilliamburg, a small village 32 miles to the northward, and thence 5 miles more to Cook's bay, from which by lake Simcoe there is a communication to lake Huron. This being a route of much importance was greatly improved by the North-west Company, for the double purpose of shorta sening the distance to the upper lakes, and avoiding any contact with the American frontiers. The land on each side of it for a considerable depth is very fertile, and many settlements are already formed. where some of the farms are in a good state of cultivation.' There are also several other roads diverging from this metropolitan town, particularly one along the borders of the Ontario on the frontier, running through villages called Bellville, and Coburg to Port Hope, a small town in Newcastle district, and thence passing on to Kingston at the lower end of the lake. The front of all the townships between these towns, that is, all along the lake, are, with few exceptions, well settled; and the whole of this central section. including the neighbouring district of Newcastle, contained, of inhabitants, in 1828, 36,264 souls, being 10,363 more than it had in 1824, and making an increase in the course of four years of 40 per cent. upon its population.

In the reports of townships obtained at the desire of

the (been to giv the m REMA and the ALL t from 1 the we visited found compe Frencl who p proven Clair, rally a have to particu our go but tra They a who rea living 1 merely on the Alla

the corporations, the home district seems to have been omitted, but we are further enabled by Mr. Galt to give the following, which apply as well to this as the more western districts, viz.—

REMARKS on the quality, probable value, situation, and advantages attending the lands generally to the westward of York, by Mr. Patrick Strange.

ALL the respective townships commencing at Detroit, from thence running in front on lake Erie through the western, London, and Niagara districts, I have visited as far as fort Erie, or at least Black Rock. Ι found the inhabitants in the western section to be composed of Americans generally; there are many French Canadians settled in the vicinity of Detroit, who possess excellent farms. There are great improvements on the front townships on the river St. Clair, opposite the American shore; the settlers generally are composed of a mass of all sorts, and many have taken possession of lands without any authority, particularly those who cannot be countenanced by our government as being not even aliens in this colony, but traitors to both the United States and this country. They are composed of Scotch and Irish emigrants who resided in the States during the late war, and are living from hand to mouth in small huts, enjoying merely what they can raise from their toil and labour on the land they possess.

All along through Talbot's settlement, so called,

of the n the ongege 32 re to is a route v the hortiding land very med. cultiging long ling Port ence ake. vns, ons. on, tle. uls. ing nt.

of

there are settled various descriptions of persons, through whose active industry, and the colonel's strict attention and ambition to settle the lands under his control, they have worked wonders in way of settlement; but still their circumstances are contracted other than that of their lands, and indeed in consequence of the want of markets to vend their produce, and the extraordinary charges imposed on them for such merchandise as they require in barter for their produce; they, in consequence, are selling off their well-settled farms for a trifle, and purchasing in other parts of the colony more convenient to markets. There are no reserves, either crown or clergy, on the concession north and south of Talbot-street, from the commencement to the ending thereof; there are some leases made for reserves in the front townships alluded to, but very few in any of the rear townships.

The townships of Burford, Oxford, Dorchester, Westminster, Delewarr, Lobo, Caradoc, London, Nissouri, Zora, and all other townships in the second and third range in the district of London, are increasing in value and population. The township of Norwich is also situated in the second range, generally inhabited by *Quakers* and other industrious settlers, many of whom have come in from the United States since the late war, and are lessees on crown and clergy reserves. The townships of Lobo, London, Nissouri and Zora, in my opinion, border on the unsurveyed lands which I understand are purchased by

the Ca are of tion, t in Up and th Inc find th blocks and Ni guaya andfou and th settlers selling purcha The Esques visited crown comma is wond and Tr and we &c. &c. classed are chi consequ Compa The

the Canada Company; and if the lands so purchased are of equal quality with the surveyed lands in question, they are not inferior to any description of land in Upper Canada, being well watered, well wooded, and the soil of the most luxuriant quality.

In coming to a review of the district of Gore, I find that the chief of the reserved land is laid out in blocks adjoining east and west Flamboro', Eramossa, and Nichol. I have crossed the township of Nassiguaya and Eramossa to the crown block in question, and found the country in rapid progression throughout, and the price of land enhancing daily, as the old settlers in the district of Niagara and other places are selling off their old improved farms, and are now purchasing in these once remote townships.

The townships of Erin, Garafraxa, Mono, Adjala, Esquesing and the new survey of Trafalgar. I have visited all these townships, have the reservations of crown and clergy lands regularly classed out, and will command sale in a short time, as the population therein is wonderfully augmenting. The old survey of Nelson and Trafalgar and other old townships, such as east and west Flamboro', Beverly Glanford, Binbrook, &c. &c. &c., should be subject to the reservation regularly classed also; but I have reason to believe that they are chiefly disposed of by lease or promise, and consequently do not come under the disposal of the Company.

The townships of Ettibocoke-Toronto-the Gore

sons, strict r his ettleacted)nseduce. n for their their other kets. 1 the n the some s alps. ster, don, cond inp of rally lers, tates and don, un-1 by

of Toronto, Chinguicoucy, Caledon, Albion, Tecumseth, Gwilliamburg West, King, Vaughan, and West-York-are all subject to the usual reservation of Crown-land; but the chief of such lands therein, as are worth any considerable value, are leased, or otherwise disposed of: though, in my humble opinion, there is not one out of ten occupying these lands, or who pays either rents or taxes thereon, but have got their names merely inserted on the plans and books of office for a trifle, merely for the purpose of destroying and taking away to the Quebec market the stave-timber growing thereon, without any interruption of Government whatsoever. The district of Niagara, being the first settlement in the colony allotted to military claimants, New England loyalists, and other persons, having adhered to the unity of the empire during the old revolution, and being so granted to that description of people, by Land Board certificates, prior to the establishment of a regular councilin the colony, the usual reservation of Crown and Clergy lands was, in consequence, unknown; and, until this day, I am solely at a loss to be acquainted with the lands, if any, set apart for such reservations in that district, but am confident that a number of blocks of land have been reserved as glebe lands, all of which have been disposed of by Government, by licenses of occupation, and are valuable. The land in this district is in great estimation by many, as being well settled and contiguous

to ma lands keepi years that (as, in settle more follow mater intend pany. The lake S surve the w conse therei in suc **2**00 a towns for 1s. Sho of the course thereo the m require land in

'ecum-Westion of ein, as otherbinion, ids, or ve got books ose of narket interict of colony alists. of the ig so Land of a ration ence, i loss apart ident erved of by are estiuous

to markets; but should I possess all the uncultivated lands in the district of Gore, and have a means of keeping them back from being disposed of for ten years, I would be sorry to barter acre for acre with that of the Niagara land now in a state of cultivation, as, in my estimation, the land is more durable, the settlement more progressive, the waters for machinery more prevalent, and the natural resources likely to follow from enterprise and industry, are such as materially augments its value, very particularly the intended establishment of the Canada Land Company.

The more remote class of townships, surrounding lake St. Clair, the Bear Creek, and those generally surveyed by contractors, on certain per centage, in the western country, are lessened much in value, in consequence of the remarkably low price which land therein has been offered for sale by those concerned in such contracts. In fact, I have known lots of 200 acres, sold by such characters, in the remote townships, for a barrel of pork each, and frequently for 1s. to 1s. 3d. per acre, in way of trade.

Should I be furnished with a scale, from your office, of the land returned to the Company, I could, of course, give my opinion to you of the probable value thereof, particularly if I can be made acquainted with the mode or regulation of payment which may be required, and the description of persons to whom the land in question is most likely to be sold. I do,

174

therefore, take the liberty of leaving the subjoined blanks for an opportunity for you to insert such townships, or specific lots therein, as you may deem proper, leaving the probable value to my estimation. which you may rest assured I shall willingly and cheerfully render you my unfeigned concurrence in every respect, as far as lies in my power. I shall, if you think proper, draught a rough sketch of the eastern division of the colony, as far as I have a knowledge, as soon as possible,—it is for the home district reserves, which are chiefly situate in the townships of north and east Gwilliamburg, Georgiana, Brock-Reach, Scott, Uxbridge, Pickering, Whitby, Darlington, with a few in Scarborough, Markham, Whitchurch, and Vaughan; the value thereof is to be proportioned to the respective places wherein the land may be situated. The townships of King, and the old survey of West Gwilliamburg, are valuable and worthy of notice. The remote townships in the county of Simcoe are still unsettled, and, consequently, no price can be properly apportioned to their value at present. I believe there are no Crown reserves in the township of York returned to the Company; and I am at a loss to know if the Company has purchased such Crown reserved lands as are laid aside in the rear of Westminster, the township of Howard, the township of Blanford, Seymore, and other school reservations throughout the province, the Gore of Toronto, and the Mohawk woods' reser-

vation for sa reserv my c Comj done.

vation in the Bay of Quintey, which has been offered for sale, some time since, for public purposes : all the reservations in these townships are valuable, and, in my opinion, should be returned to the Canadian Company in the general schedule, if not already done.

I remain, with great respect, sir,

Your obedient humble servant,

PATRICK STRANGE.

oined such deem ation, 7 and ce in all, if f the we a home ownjiana, nitby, ham, is to n the , and e and the)nsed to own the om-3 are ship and nce. eser-

(R)

THE WESTERN SECTION,

Or division, of the upper province, embraces, in general, all that tract of country lying between the head of the lake Ontario to the east, and the eastern side of lake Huron to the west, part of the Home district and the Indian territory to the north, and lake Erie to the south, situated between the parallels of 42° and 45° 30' north latitude. The extreme length of this tract, north and south, namely, along the whole eastern shores of lakes Huron and St. Clair, with the rivers that connect them with lake Erie, is 216 miles, and its breadth east and west, at its widest part, is about 195 miles. It is chiefly settled about the head of the Ontario, and along the north shore of lake Erie; and its population, in 1828, is given at 64,157.

The salubrity and comparative mildness of the climate, with the general fertility of the soil of this large tract, are well known. Its surface is uniformly nearly level, excepting a few solitary eminences, and a sort of ridge of land which rounds the head of the Ontario a little inland, and traverses the Niagara district, as before mentioned. This ridge, however, if it deserves the name, does not in general exceed an altitude of 100 feet, although at some points it rises to above 300; and the whole tract presents, in general, to the eye vast forests of a great variety of

lofty • In borde sudde beaut sever reliev oak, : vistas Be of the quote • The binati survey might whole consis loam : nature stratur tenaci appear constit loam, freque district district absenc

lofty trees, upon level, and sometimes swampy land. • In the heart of these dense woods, and on the borders of rivers,' says Bouchette, ' extensive plains suddenly present themselves, that lay open to view a beautiful area of natural meadow, often expanding several thousand acres in extent, and delightfully relieved by occasional clumps of lofty pine, white oak, and poplar, agreeably clustered in the various vistas of the plain.'

Before we descend to the particulars of the soils of the townships with which we are furnished, we quote a few general remarks from the same authority. ' The variety of soils, and the diversity of their combinations, observable in these four districts,' adds the surveyor-general, 'are by no means so great as might be expected in so extended a region. The whole tract is alluvial in its formation, and chiefly consists of a stratum of black, and sometimes yellow loam; above which is deposited, when in a state of nature, a deep and rich vegetable mould, the substratum, beneath the bed of loam, being generally a tenacious gray or blue clay, which in some parts appears at the surface, and, intermixed with sand, constitutes the super-soil. This species, and a sandy loam, highly fertile in its properties, are of more frequent occurrence in proceeding from the western district eastward, and appear to predominate in the districts of Gore and Niagara. The almost total absence of stones or gravel within the greatest arable

es, in en the astern ie dis-1 lake els of length whole th the miles. art, is it the)re of en at f the of this ormly , and of the gara ever,

ceed

its it

s, in

y of

depth, is a peculiar feature of the generality of lands in the upper province, which has been felt as a serious inconvenience by the inhabitants in the progress of their rural improvements, whatever may be its probable advantage as facilitating some of the operations of husbandry. There are, however, numerous and extensive quarries of limestone to be found in most of the townships of these districts, that supply the farmers with excellent materials for building; the price of the quarried limestone fluctuating from 5s. to 15s. the toise. Freestone is also found, but in small quantities, and generally along the shores of the lakes^{*}.'

This section of the province is divided into four districts, namely, the Gore, the Niagara, the London, and the Western. The whole is well-watered by five considerable rivers and their numerous branches, namely, the Thames, the Ouse, the Welland or Chippewa, the Big Bear, and the Maitland. To begin with the first of these districts, namely,

THE GORE DISTRICT,

Lying at the southern head of the Ontario, and between the York and Niagara districts; the London district, and the Indian territory, lying on its rear towards the west. Much of this tract belongs to

* Vol. i. p. 92.

the Can centre t the Spe River. which is was fou George' 100 and market-l printing. are also ball-roor tilleries : church o osity, ho the appr 150 feet side -A the dark 1 In the ing to the founded Canada (miles froi the gentle larged vie degree by to the pro late succe yet but in

S

a

)-

e

e

1-

e

it

-

g

۱,

S

Ir

ł,

e

5,

n

d

n

r

0

the Canada Company, who have built nearly in its centre the town of Guelph, upon a small river called the Speed, a remote branch of the Ouse/ or Grand This important and rapidly rising town, River. which is likely to become the capital of the district, was founded by Mr. Galt, for the Company, on St. George's day, 1827, and already contains between 100 and 200 houses, several shops, a handsome market-house near the centre, a school-house, a printing-office, and 700 or 800 inhabitants. There are also several taverns and a very neat hotel with a ball-room; a large grist-mill and saw-mill; 2 distilleries; 3 places of worship :- the Roman Catholic church of St. Patrick has a steeple. The great curiosity, however, of this place was, for it is now fading. the approach, an avenue of 7 miles in length, about 150 feet wide, with a wall of stupendous trees on each side.—An American lad on first turning into it from the dark forest, exclaimed, 'What an almighty place!'

In the neighbouring township of Dumfries, belonging to the Honourable Mr. Dixon, is the town of Galt, founded by that gentleman, some years before the Canada Company was thought of. It is about 18 miles from Guelph; it was named in compliment to the gentleman of that name; who since, by his enlarged views and enlightened plans, still followed in a degree by his successors, has so materially contributed to the prosperity of these new settlements, and to the late success of the Company. Though this town is as yet but in its infancy, and will always probably be

N 2

secondary to Guelph, 'its situation,' says Mr. Bouchette, 'is peculiarly eligible, and cannot fail to attract many settlers of respectability and capital.'

Several other villages are already raised on this district, particularly along its chief road, or mail rout, from York near the lake, to the Niagara district; such as Ancaster, Grimsby, St. Catharine's and Dun-The last of these is well situated for a frontier das. town, lying at the bottom of Burlington bay, and the utmost head of the lake Ontario, but, as well as the others, is yet small. Ancaster in the township of that name, and situated also as well as numerous good settlements on this mail rout, which is well known by the name of Dundas Street,-contains nearly 400 inhabitants, a church, &c., and its situation is described as being very eligible, and the country round most picturesque and agreeable. The whole of this district is subdivided into fifteen townships, whose respective advantages, or disadvantages, are briefly described by the Corporation inspectors as follows :----

TRAFALGAR.—Soil, clay and loam. Advantages, this township fronts lake Ontario, mill-streams, and highways, &c.

EQUESING.—Soil, principally sand, clay in some parts. Disadvantages, lying in rear of Trafalgar, and want of highways, mills, &c.

ERIN.—Soil, principally black sand. Disadvantages, lying in rear of Equesing; want of roads, mills, &c.

GARE similar ERAN ilar to (NASS similar NELS ing on t FLAM vantage. bay. FLAM vantage dise; mi BEVE want of ANCA Advanta BARTO fronting GLANI **Disadva**: roads. & BINBR rear of S SALTE fronting

1-

0

18

t,

t;

J-

er

d

IS

of

18

11

15

1-

le

e.

n

-

n

s,

d

e

r,

5,

GARRAFRAXA.—Soil, black sand. Disadvantages, similar to Erin.

ERAMOSA.—Soil, black sand. Disadvantages, similar to Garafraxa.

NASSAGIWEYA.—Soil, black sand. Disadvantages, similar to Eramosa.

NELSON.—Soil, clay and sand. Advantages, fronting on the lake similar to Trafalgar.

FLAMBORO' EAST.—Soil, clay and sand. Advantages, fronting on lake Ontario and Burlington bay.

FLAMBORO' WEST.—Soil, clay and sand. Advantages, fronts on Dundas Street and Coote's Paradise; mills, highways, &c.

BEVERLEY.—Soil, clay and sand. Disadvantages, want of mills, roads, &c.

ANCASTER.—Soil, principally sand, clay in places. Advantages, highways, mills, &c.

BARTON.—Soil, clay and sand. Advantages, fronting Burlington bay; roads, mills, &c.

GLANFORD.—Soil, principally clay, sand in places. Disadvantages, lying in rear of Barton; want of roads, &c.

BINBROOK.—Soil, clay. Disadvantages, lying in rear of Saltfleet; want of roads, mills, &c.

SALTFLEET.—Soil, clay and sand. Advantages, fronting lake Ontario, highways, mills, &c.

THE NIAGARA DISTRICT

Is situated next to the above, and for an inland tract enjoys one of the most favourable geographical positions that can well be conceived. Forming in shape nearly an oblong square, it lies between the ends of the two great navigable lakes, with the Niagara junction river and its celebrated falls on its eastern frontier; the Ouse, or Grand river, traversing great part of it, and a splendid canal passing through it, forming a commercial junction between the lakes. Lying also on the American frontier by the Niagara, and opposite to the head of the great Erie canal, which here begins an uninterrupted water communication with New York itself, the commercial importance of this tract must in progress of time, and with the gradual settlement of the upper province, greatly and rapidly increase. Besides the towns and villages already built on this fertile district, it has immediately opposite to it, on the east side of the Niagara, the thriving villages of Buffalo and Black Rock, with Lewestown and Yongstown farther down near the Ontario.

Fort George, or Niagara, on the shore of the lake, and at the mouth of the river of the same name, having an excellent harbour, and being the seaport, as it may be called, for this side of the country, exhibits,

in gene arrivals other ve from and rence, as the fron hostility 1813, w America burnt to however. tains ab fort, gar whose p ness of several papers, week, fo farmers. prosperit Seven the roma become a battle of Quee and opp The mo general of these numerou

in general, the bustle and galety of the frequent arrivals and departures of steam-boats, sloops, and other vessels. These vessels are constantly passing from and to every part of the lake and the St. Lawrence, as low down as Prescott. Being directly on the frontier, this town is liable to depredation or hostility in the event of war, and, accordingly, in 1813, when in a flourishing condition, was by the American troops under General M'Clure, barbarously burnt to the ground. Notwithstanding this disaster, however, it has gradually been rebuilt, and now contains about 1500 inhabitants. It is protected by a fort, garrisoned by a strong detachment of military, whose presence contributes greatly to the cheerfulness of the place. Neat houses, numerous shops, several respectable taverns, and two weekly newspapers, published here, with a market held once a week, for the accommodation of the neighbouring farmers, sufficiently attest its present importance and prosperity.

d

1

n e

e

n

3

y

t

r

1

ł

, 5

t

5

ζ

1

,

t

9

Seven miles south of the above, and at the foot of the romantic heights of the same name, which have become famous in Canadian history, as the scene of a battle wherein General Brock fell, is the village of Queenstown, pleasantly situated on the Niagara, and opposite to the American village of Lewiston. The monument built to the memory of the gallant general and his companions, on the loftiest part of these heights, forms a prominent object to the numerous voyageurs, who are constantly arriving at

this portage, in elegantly fitted up steam-boats, from York and Kingston, to view the neighbouring falls of the Niagara. The village contains a church, a courthouse, large government stores, and a population of between 400 and 500 inhabitants,

Four miles west of Queenstown, is the village of St. David, on a small stream called Four-mile creek, and on both sides of the Welland river at its mouth, and ten miles from Queenstown, is Chippewa, containing barracks, a small fort, and about 200 inhabitants. At the head of the Niagara river, on the same main road, and 16 miles distant from Chippewa, is Fort Erie, a small village with its fort situated on a rising ground, opposite the American villages of Black Rock and Buffalo. Other villages and hamlets occupy this district with various degrees of promise, particularly the brook at the head of the Welland canal. But we pass on to the inspection descriptions of the townships, of which there are 15 as follows.

GRIMSBY.—Soil, clay and yellow loam. Advantages, fronts on lake Ontario, and the front all settled; a small village at the Forty Mile Creek, with two grist-mills, and three saw-mills. The southern part has the Twenty Mile Creek running through a small part of it, where there are mills and a small village. Disadvantages, most of the unsettled lands wet, and a great deal of swamp.

CAISTOR.—Soil, principally hard clay. The Chippewa Creek, or Welland, runs through it. Disadvan-

tages, ba wet. and CLINT Advanta; mills, an watered : GAINSE tages, fro Creek rur five saw r the Chip wet and s LOUTH. fronts on through i valuable and five s tity of pin water in d PELHAN vantages, with sprin grist-mills Disadvant short hills. GRANTI Advantag and Twelv grist-mills. carding-m

tages, badly watered; a great deal of bad land; flat, wet, and swampy; thinly settled, and far back.

CLINTON. — Soil, clay, yellow and black loam. Advantages, fronts on lake Ontario, has several sawmills, and one grist-mill. Disadvantages, badly watered; deficient in mill-streams.

GAINSBOROUGH.—Soil, principally clay. Advantages, fronts on Chippewa Creek; Twenty Mile Creek runs through a part of it: has two grist and five saw mills. Disadvantages, badly watered between the Chippewa and Twenty Mile Creeks; the land wet and swampy, with some marsh.

LOUTH.—Soil, clay and yellow loam. Advantages, fronts on lake Ontario, Twenty Mile Creek runs through it; falls of the Twenty Mile Creek afford valuable situations for mills; has two grist-mills and five saw-mills, and contains a considerable quantity of pine timber. Disadvantages, a deficiency of water in dry seasons.

PELHAM.—Soil, sand, yellow loam and clay. Advantages, fronts on the Chippewa; is well watered with springs, has one durable mill-stream, with two grist-mills, one fulling-mill, and three saw-mills. Disadvantages, a part of the land much broken with short hills, and some of it light and sandy.

GRANTHAM.—Soil, clay, black and yellow loam. Advantages, fronts on lake Ontario, Welland Canal and Twelve Mile Creek pass through it; has three grist-mills, four saw-mills, one fulling-mill, one carding-machine, salt works and a flourishing village,

Q

St. Catherine's. *Disadvantages*, a great deficiency of water in dry seasons, except what is afforded by the Twelve Mile Creek.

THOROLD. — Soil, strong clay. Advantages, fronts on the Chippewa; is well settled, and the Welland Canal winds through it. Disadvantages, under none in particular.

NIAGARA.—Soil, sand, clay, and yellow and black loam. Advantages, fronts on lake Ontario and the Niagara river; navigable for ships to the extremity of the township. The county town Queenston and St. David's, head quarters of the military, has one steammill, one wind-mill, four grist water-mills, and two saw-mills. Disadvantages, want of water for hydraulic purposes.

STAMFORD.—Soil, clay, sand, and yellow loam. Advantages, bounded by the Niagara river and Chippewa Creek. The falls of Niagara afford valuable sites for mills, and are a great resort for strangers during the summer months. Disadvantages, under none in particular.

WILLOUGHBY.—Soil, hard clay in general. Advantages, none but being situated on the Niagara river and Chippewa Creek, and contiguous to a good market. Disadvantages, low, flat, and cold soil; in general badly watered; the water of a bad quality, and pure water cannot be got by digging.

CROWLAND.—Soil, hard clay generally. Being situated on the Chippewa, and Lyon's Creek running through it; the latter affording one mill-site, on which

a grist-m ciency of pure wat upper pai Berti **Advanta** Erie. 1 townships for marke draulic pu HUMB vantages, the town part of t marsh; t the towns WAINF vantages, the Wella advantag want of n

THAT larg of which y and south until it me and merg

a grist-milf is erected. Disadvantages, a great deficiency of water except what the Chippewa affords, pure water not to be got by digging, except in the upper part of the township.

BERTIE.—Soil, clay, black loam and limestone. Advantages, fronts on the Niagara river and lake Erie. The roads generally good throughout the townships; is well settled and advantageously situated for market. Disadvantages, want of water for hydraulic purposes.

HUMBERSTONE.—Soil, clay and black mould. Advantages, bounded on lake Erie, and the dry parts of the township well settled. Disadvantages, a great part of the township is Tamerack and Cranberry marsh; the land generally low and flat, the front of the township thinly settled, and no mill-streams.

WAINFLEET.—Soil, clay, and yellow loam. Advantages, bounded by lake Erie and Chippewa Creek; the Welland Canal laid out to pass through it. Disadvantages, a great part Cranberry marsh, and a want of mill-streams.

LONDON DISTRICT.

THAT large tract of country westward of the districts of which we have just spoken, and stretching north and south from the north shore of lake Erie, inland until it meets the Huron lake at its southern end, and merging in that extensive tract along its shores,

marked in the map as the Indian territory, joins the Home district at its western side, and is known by the name of the London district.

It takes this name from a town having been founded at an eligible point within its southern quarter, called London, upon the meeting branches of a considerable river called also the Thames; which, taking its rise pretty far inland and running through a part of the district, falls ultimately into the small lake St. Clair, in the Western district. Besides possessing so much water frontier, this district has the advantage of several other important rivers passing through it, as part of the Ouse or grand river on lake Erie, the rivers Aux Sables and Maitland on the Huron.

It is in this district, namely, on the shore of lake Erie, that the celebrated settlement of Colonel Talbot is situated, and exactly about the centre of the lake Since 1802, when the eccentric east and west. Colonel commenced his operations, the progress that he has made in settling the frontier near him, and in making roads and clearing land, is truly astonishing, when it is considered that he and those he brought with him found this interesting portion of the upper province a perfect wilderness. Roads are now made from Port Talbot on every side, not only joining the great road called Dundas Street to the east, and running westward along the shore of the lake to the Detroit river, but penetrating northward considerably through the internal forest.

On or village of house; te ther villa are establ from the common Besides t there is a tuated on with a s whose kr here, as v of the sett meanour the villag superinter

The tw this distri farther in Canada (but incon of a fertil portance more sett a consider of a vast nication v and well rapidity v

On or near the Erie frontier, are first the small village of Dover in front of the township of Woodhouse; ten miles farther westward, on the lake, is another village, called Charlotteville, in which ironworks are established, which are plentifully supplied with ore from the neighbourhood, and five miles north, on the common post road, is another village called Vittoria. Besides these and the large towns about to be noticed. there is an Indian village called the Delaware, situated on the Thames, about 35 miles from its mouth. with a settlement of Moravians near or beside it. whose known industry and good conduct is evinced here, as well by the thriving corn-fields in the vicinity of the settlement, as by the number and proper demeanour of the Indian converts they have made, in the village over which they exercise a missionary superintendence.

The two projected towns of most consideration in this district, however, are London, on the Thames, farther inland, and Goderich, recently founded by the Canada Company on lake Huron. London is yet but inconsiderable, but from its position in the heart of a fertile country, is likely to become of some importance hereafter when these extensive wilds become more settled. But Goderich, situated at the mouth of a considerable river, the Maitland, and on the borders of a vast inland sea, which has a remote communication with the Atlantic itself, and having a deep and well protected harbour, is quite likely, from the rapidity with which settlements are making around it,

to become shortly a place of no small commercial importance.

The town is most judiciously planned upon the elevated shores of the lake, with which and the transparent waters of the Maitland it is surrounded on three sides. Its streets near the centre diverge like radii from an octagon-shaped market-place; and above the lake is a lighthouse, and from each end of the planned town, already containing upwards of 300 inhabitants, roads are in progress to the inner towns and settlements of this rising colony. But the most recent description of the whole neighbourhood, and the advantages it seems to possess for settlement, is given by the Canada Company, as follows:—

' A considerable number of enterprising colonists, and among them many possessed of capital, have sold their old cultivated farms and settled near Goderich. where there is a grist-mill, saw-mill, brick-kiln, tavern, &c.; a considerable quantity of land has recently been taken up by them, at from 7s. 6d. to 10s. per acre: with this party are several old American settlers, who have been fifteen and twenty years in the province, and well qualified to judge of the advantages of the situation. The harbour, the only one on the Canadian side of the lake, is capable of containing vessels of the burthen of 200 tons; and it has been established as a port of entry, which will insure to the inhabitants a great share of the trade with the upper countries, and their opposite neighbours in the new settlements in the United States.

The see scribed a America. potters' cl The est by the Co couragem disposed lands.

Roads map, one it joins th tract with to Wilmo and the provisions routes. or between (ments of { For the ment of churches. works, fo public, the of £48,0 improvem the local With r only nece " the quali

The scenery on the river Maitland has been described as more like English than any other in America. There is abundance of brick-earth and potters' clay in every direction round the town.

The establishments at Goderich have been formed by the Company, principally to afford facilities, encouragement, and protection to settlers, who may be disposed to purchase and improve the adjoining lands.

Roads are now completed, as marked out in the map, one from Goderich to the town of London, where it joins the Talbot road, and connects the Huron tract with Port Talbot, and another from Goderich to Wilmot, connecting these settlements with York and the various towns on lake Erie. Cattle and provisions can be obtained in abundance by these routes, or the still more easy water communication between Goderich and the old well-cultivated settlements of Sandwich, Amherstburgh, and Detroit.

For the making of roads and towards the improvement of water-communications, the building of churches, school-houses, bridges, wharfs, and other works, for the benefit and accommodation of the public, the Company have engaged to expend a sum of $\pounds 48,000$ in the Huron tract; all such works and improvements to be approved of and sanctioned by the local authorities.

With respect to the soil in the Huron tract, it is only necessary to quote the words of the Surveyor:— ' the quality of the soil through the whole, is such,

192

that I have not seen its equal in the province; the soil is generally composed of a deep, rich, black loam, and thinly timbered.'

In addition to the above general notice of this tract, the following is the description given of its surveyed townships by the Corporation Inspectors.

RAINHAM.—Soil, generally clay, rich and fertile; well timbered. Advantages, bounding on the front lake Erie, and affords advantages of navigation. Stoney Creek runs through it, with some mill sites.

WALPOLE.—Soil, the rear part generally clay, the front rich and fertile. Advantages, bounding on the front lake Erie, and affords advantages of navigation. St. Gus and Nautikoke Creeks run through it, with some mill sites; well timbered—some pine.

WOODHOUSE.—Soil, the west part sandy loam; the east rich loam, inclining to clay. Advantages, bounded on the front by lake Erie, and affords advantages of navigation; well watered and good timber, with several mill sites; Patterson and Black Creeks running through it. Good roads in the settlement.

CHARLOTTEVILLE.—Soil, the front generally sandy loam, and some light clay; the rear light sandy soil. Advantages, bounding on the front, lake Erie affords advantages of navigation; well watered with creeks and springs, abounding with bog ore of the best quality; much plains, and not well timbered; big creek running through part of it.

WALS hungry Lake Er timbered poor pin of it. TOWN watered. oak, and Nautiko WIND advanta some pa but bette MIDD swamps, Big Cre OAKL not well oak, of BURE west ric watered not well BLEN watered pine. BLAN well tim ZORE

193

WALSINGHAM.—Soil, the front rich loam, the rear hungry sand. Advantages, bounding on the front Lake Erie, affords advantages of navigation, and well timbered, with mill-sites; the rear, most generally, poor pine. Big Creek runs through the west part of it.

TOWNSEND.—Soil, sandy loam. Advantages, well watered, and well timbered; the west part generally oak, and the east mostly good pine; some mill-sites. Nautikoke runs through part of it.

WINDHAM.—Soil, sandy; some parts loamy. Disadvantages, several swamps; not well timbered in some part; principally pine, not good for building; but better timbered in the west part of it.

MIDDLETON.—Soil, sandy. Advantages, several swamps, but affords good pine, and good iron ore. Big Creek runs through it.

OAKLAND.—Soil, sandy loam. Disadvantages, not well watered, or well timbered; principally white oak, of small growth. Advantage, good roads.

BURFORD.—Soil, the east part sandy loam; the west rich loam. Advantages, the west part well watered, with good timber; the east well watered, not well timbered. Some poor pine.

BLENHEIM. — Soil, loamy. Advantages, well watered, and generally well timbered with oak and pine.

BLANDFORD.—Soil, loam and clay. Advantages, well timbered. Inland.

ZORRA.—Soil, loamy. Advantages, well watered

and well timbered; good maple, beech, and oak. Inland.

NISSOURI.—Soil, rich loam. Advantages, well watered, and well timbered. Inland.

LONDON. — Soil, rich loam. Advantages, well watered and well timbered; bounding on front the Thames. Inland.

WESTMINSTER.—Soil, rich and loamy; well timbered; much good maple, beech, and oak. Some part bounded on the river Thames. Inland.

DORCHESTER, North.—Soil, loam. Advantages, well watered, and well timbered with pine. Inland.

DORCHESTER, South.—Soil, sandy. Advantages, swampy, and timbered in the front with scrubby pine. Inland.

DEREHAM.—Soil, loam and clay. Advantages, well timbered; Otter Creek running through it, with mill-sites. Inland.

NORWICH.—Soil, rich loam. Advantages, well timbered; Big Creek running through it; some millsites. Inland.

OXFORD, East.—Soil, loam and clay. Advantages, well timbered. Inland.

OxFORD, West.—Soil, loam and clay. Advantages, well watered and timbered. Inland.

OXFORD, North.—Soil, loam and clay. Advantages, well timbered. Inland.

HOUGHTON.—Soil, sandy loam. Advantages, bounding on the front Lake Erie, affords advantages of navigation; well timbered and well watered.

BAYHA Advanta affords a run throu MALA bounded tages of YARM Advanta affords a well tim SOUTH on the fr vigation through DELA Advanta side : so LOBO. tages, th timbered well wat CARAL Thames EKFR Thames with ma Mosa River T bered w

195

BAYHAM.—Soil, loam, and some clay in part of it. Advantages, bounded on the front by Lake Erie, affords advantages of navigation; the Otter Creeks run through it; well timbered with good pine.

MALAHIDE.—Soil, loam and clay. Advantages, bounded on the front by Lake Erie; affords advantages of navigation; well watered and well timbered.

YARMOUTH.—Soil, sandy loam, rich and fertile. Advantages, bounded on the front by Lake Erie, affords advantages of navigation; is well watered and well timbered; good oak.

SOUTHWOLD.—Soil, loamy. Advantages, bounded on the front by Lake Erie, affords advantages of navigation; well timbered; Kettle Creek running through part of it.

DELAWARE.—Soil, loam and clay; rich flats. Advantages, the River Thames bordering on the west side; some part well timbered with oak.

LOBO.—Soil, loam and clay in the front. Advantages, the River Thames borders the east side; well timbered in the front concessions, oak and maple; well watered with small streams.

CARADOC.—Soil, loamy. Advantages, the River Thames on the east side; well timbered with oak.

EKFRID.—Soil, loamy. Advantages, the River Thames borders on the east side; is well timbered with maple and oak.

Mos.—Soil, loam and clay. Advantages, the River Thames borders on the east side; is well timbered with maple and oak.

oak.

well

well t the

tim-Some

ages, ind. iges, pine.

iges, with

well nill-

ges,

an-

an-

ges, ges

ALDBOROUGH.—Soil, loam and clay. Advantages, bounded on the south by Lake Erie, and north by the River Thames; affords many advantages of navigation, and is well timbered.

DUNWICH.—Soil, loam and clay. Advantages, bounded on the front by Lake Erie; affords advantages of navigation, and is well timbered.

THE WESTERN DISTRICT

Is that peninsular tongue of land, that commencing on an imaginary line stretching from the lower limb of the Huron inland, to Lake Erie, a little eastward of Point aux Pins, includes all the land westward along the remaining coast of the latter lake—along the eastern shores of the Detroit, the small lake St Clair, the river St. Clair, and a part of the southern shore of Lake Huron.

Besides these frontier waters, the principal rivers in this tract are the lower part of the Thames, and the Big Bear rivers; both of which rise in the neighbouring district of London, and winding through several townships, fall into the Lake St. Clair, at no great distance from each other. The former of these, and the larger of the two, is navigable for vessels of some size, as far up as the small town of Chatham, fifteen miles from its mouth, and for common boats inwards to London, in the next district. A bar of sand cr lake, wi until me The c the east its conf tuated a founded had pos frontier inhabita society place w safe an scribed fruit-bea a churc and a p Four the Am town ca also a c the villa tioned. ferent p having Detroit gated s norial (ners of

sand crossing the entrance to this river from the lake, will be some obstacle to its navigation, at least until means shall be found to evade or surmount it.

The chief town in this district is Amherstburgh, on the east bank of the Detroit, about three miles above its confluence with Lake Erie. This beautifully situated and somewhat wealthy town, having been founded a considerable time back, when the French had possession of this part of America, and being **a** frontier post and a military depôt during the war, its inhabitants discover more of the refinements of good society than is in general to be found in any other place west of the Lower Province. The town has **a** safe and convenient harbour; its situation is described as being highly picturesque, amidst **a fine** fruit-bearing country; it contains nearly 200 houses, **a** church, court-house, and gaol, many good shops, and **a** population exceeding 1200 souls.

Fourteen miles higher up the Detroit, and facing the American village of the same name, is another town called Sandwich, containing about 150 houses; also a church, court-house, and gaol. Besides, also, the village of Chatham on the Thames before mentioned, there are some others partly formed in different parts of the district; and the early settlements having been made by the French, the lands along the Detroit, &c., are generally laid out in narrow elongated slips, very much in the manner of the seignorial concessions of Lower Canada, while the manners of the people partake much of the character

of the better sort of Canadians of the Lower Province.

Of the particular townships laid out in this district we have no report of the Corporation Inspectors, as of most others; but this is, in a great measure, supplied by the following

AGRICULTURAL REPORT of the WESTERN DISTRICT, procured by Mr. Galt from Mr. William Elliott, and addressed by the latter to Bishop M'Donald, of Upper Canada.

' My Lord,

' Sandwich, 17 July, 1827.

' Your Lordship having expressed a wish to obtain information as to the soil, climate, and advantages that emigrants would meet with in this district, I have, from a desire to interest your lordship in the welfare of this part of the Province, one half at least of whose population are of your Lordship's Church, taken the liberty of troubling you with some observations on the subject. As hemp and tobacco must, at some future day, be the staple commodities raised here, they are first for consideration : the soil is generally a rich black loam on a clay bottom, well adapted for the cultivation of either. I cannot at present, with correctness, state the quantity of hemp that an acre will produce, although, until 1812, it was raised in large quantities on the river Thames, and in the Lake settlement, and sold for $\pounds 62$. 10s. per ton. Since the war, the want of a home market and the expense of preparing it for a foreign one, have sin machine would w well, but the famil sent in about 70 inquanti weighin last year equal to One har or ten o full crop simple : average settleme corn fro hestowe peas do and at t of all ki the dise unknow apples, • The Land (as the 4 of Sanc the riv

have since prevented its being cultivated: had we machinery to save this expense, the cultivation of it would well repay the farmer. Flax grows equally well, but has never been raised to an extent beyond the family demand. Six years past tobacco was first sent in bulk to the Montreal market,-the quantity about 700lbs.; since that time it has greatly increased in quantity, and this season 500 hhds. have been shipped weighing from 1000 to 1100 each: the average sale last year was $4\frac{1}{2}d$. per pound currency, and in quality equal to the second quality of James River tobacco. One hand is adequate to attend four acres, and eight or ten of Indian corn : these do not interfere with the full crops. The process of cultivation and curing is simple and soon learned. Wheat does well: the average crop per acre, on the Thames and in the new settlement, is from 20 to 25 bushels per acre; Indian corn from 25 to 50 bushels, according to the labour bestowed in the cultivation of it. Oats, barley, and peas do well. The natural meadows on the Thames, and at this place, afford great facilities in raising stock of all kinds: sheep thrive well, and are not subject to the diseases that injure them in England; the rot is unknown. Fruit of all kinds thrives well, particularly apples, the varieties of which are endless.

'The Crown reserves, now the property of the Land Company, are generally of as good a quality as the other lands in the district. In the township of Sandwich they are in a block, five miles from the river Detroit, and are generally of the first

200

quality, well adapted to the cultivation of hemp or tobacco. A road has lately been laid out to the Talbot road, adjoining to them; and, had the Company an agent in this district, the whole of these lands would in a short period be purchased. Would they take flour, hemp, tobacco, and work on the highways, in payment, I think 6s. 3d. per acre would, on these terms, be obtained for them. No deed need be given until the conditions of purchase were performed.

'From the nearness of these lands to the Catholic Church, they would all be taken either by Canadian or Irish emigrants of the same persuasion. That the not being able to procure lands in the vicinity of the Church has driven thirty or forty young Canadians from the country, within the three last years, is within my own knowledge: they have gone to the Michegan territory, on the river Raison.

'Your Lordship will, in casting your eye to the map of the Province, see the advantage that would be derived to this district in particular, could a canal be made from the first fork of the river Thames to Lake Erie, near to the Romney township-line. From the information I have obtained, and my own observations, I am of opinion that this is practicable, at an expense trifling in comparison with the quantity of fine land that would be reclaimed by it, being at least a million of acres. This fork runs to within two miles of the Lake, and in the spring of the year, when the waters are high, has no current. The banks of the Lake Erie are compose with the Could th would of and ther reduce it sufficient canal co tageous much of Rocheste and muc being do fine plain Thames. all Cathe now und this cana · Shou at some 1 I may be of regard

> Such either pr formatio as occas

Erie are at this place at least seventy feet high : being composed of gravel and quick-sand in layers to a level with the water, present great facilities in the execution. Could the water be once made to take this course, it would of itself soon wear it to a level with Lake Erie, and thereby lower the waters in Lake St. Clair, if not reduce it to a river. One hundred dollars would be sufficient to level and ascertain at what expense the canal could be made: to know this must be advantageous both to the Government and the Company, much of whose lands in Harwick, Raleigh, Tilbury, Rochester and Maidstone would be drained by it, and much land that, without something of this sort being done, must remain a marsh, particularly the fine plains at the mouths of the rivers St. Clair and Thames. The lower township on the Thames is nearly all Catholic, more than the half of whose farms are now under water, and would be much benefited could this canal be made.


'Should it be agreeable to your Lordship, I shall at some future day send you what further information I may be able to collect. With the highest sentiments of regard,

' I have the honour to be

' Your Lordship's

' Most obedient Servant, ' WILLIAM ELLIOTT.'

Such further notices of particular localities in either province, as we think may be useful for the information of intended colonists, shall be introduced as occasion offers in the subsequent chapters.



TRAVELLING.

PART I.-BY THE ST. LAWRENCE, &c.

WHEN the emigrant has crossed the Atlantic, the first sight he obtains of the American continent on drawing near to the rugged shores that surround the gulf of St. Lawrence, will not fail to strike him, from its bold outline and dark masses of forest, realizing, with a somewhat repulsive effect at first, all that he has ever heard or read of a savage yet romantic wilderness. Broken, however, into rocky ravines, and diversified by receding vallies, which are occasionally seen between the lofty mountains, its wildness sometimes assumes a chastened if not picturesque appearance, which is heightened by the streams that gush into the sea from the gorges of the hills, and by not a few considerable cataracts, that, at different points inland, are seen tumbling and foaming from amidst the pine-covered rocks.

As he proceeds up the St. Lawrence, which varies in breadth from twenty to two miles, and is so deep, that for a considerable distance towards the interior no soundings are to be had in its centre, the voyager will pass several islands of various size and appearance, as well as, perhaps, some large and dangerous ice-floats, or islands, near its mouth, or found fre-

TRAVELLING.

quently drifting down it even till towards the end of May. The scenery now, on both sides of the river, is described as not only lofty and impressive, particularly along its northern shore, but as, in many places, unfolding beauties not often to be met with on this western continent. The whole, however, in this outer verge of the Canadian country, presents, by its comparatively mountainous and picturesque character, a perfect contrast not only to the level fields and blooming orchards of the rich seigniory of Montreal, higher up the river, but to the still more luxuriant and well laid-out flats which border Lake Erie, &c., in the Upper Province. Every aspect of nature, indeed, in this exterior quarter, from the mountain wilds and sweeping vallies,---only cultivated in scanty patches on the frontier, and stretching inwards for many miles of diversified wilderness,-to the broad St. Lawrence itself and its noble tributants-the Saguenay, in particular. which appears bursting from an enormous chasm in the northern shore-seems to be upon that great scale so well known as a characteristic of American scenery.

Still proceeding up the St. Lawrence, the voyager will find the rugged features of the country soften, particularly towards the south, and its cultivation rapidly increase, with many pretty and picturesque settlements along its margin, until passing the island of Orleans, which divides the river into two narrow channels, he comes suddenly upon a lofty rock on its northern banks, upon the summit of which he will perceive the flag and fortifications of the highseated cit: land, well enters tha in sailing 1 stranger is striking sc ship soon he is at le we have n This p mean-lool ings, for houses, 8 here are 1 as irregul Edinburg spects, as the house sloping re the ramp heights (neighbou Upon the citadel is the St. L dence, a ment late rival Mo from po as well a

QUEBEC.

seated citadel of Quebec. Below this noble headland, well known by the name of Cape Diamond, he enters that fine expanse called the Quebec Basin, in sailing up which, through crowds of shipping, the stranger is treated with one of the finest and most striking scenes on the whole western continent,—his ship soon casts anchor in the river St. Charles, and he is at length landed at the foot of the promontory we have mentioned, in the lower town of Quebec.

This part of the Canadian capital he will find mean-looking, and excessively crowded with buildings, for the convenience of the shipping: the warehouses, &c., are built on the wharfs. The streets here are narrow, and the ascent to the upper town as irregular and as dirty, as any in the old town of Edinburgh. The city improves however in all respects, as the stranger ascends to the upper town : the houses are mostly built of grey stone, with tall, sloping roofs of tin or sheet iron; and the view from the ramparts of the citadel, or from the celebrated heights of Abram beyond, and other parts in the neighbourhood, is described as hardly to be equalled. Upon the riverward edge of the rock, on which the citadel is constructed, at the height of 350 feet above the St. Lawrence, stands the Governor-General's residence, and other public buildings, as also a monument lately erected to the memory of Wolfe, and his rival Montcalm; all of which have an imposing effect from point Levi, and a populous country opposite, as well as from the river below.

TRAVELLING.

On entering the town the stranger will be struck with the mixture of dress, manners, and language, which distinguish the motley groups of the people in the streets, from those of the ordinary cities of Europe, and exhibit in the eyes of an Englishman a most outlandish variety. The population of the city, estimated at from 30,000 to 35,000 persons, being composed of a mixture of French-Canadians, English, Irish, Scots, and Americans; besides Indians, and strangers from different quarters, discover all the variety of costume and language which from such circumstances may be expected. The French-Canadians predominate to the amount, perhaps, of twothirds of the whole; and this being the metropolitan city, such of the French gentry as inhabit the town assume a high bearing, and contribute, with the officers of the government and the gentlemen of the learned profession, with the addition of a few of the higher class of merchants, to form the aristocracy of the place.

Besides the Chateau de St. Louis, where the Governor-General resides, and the old Bishop's Palace, in the different buildings of which the Provincial Parliament now hold their sittings and transact the legislative business,—there is in this city an extensive collegiate building, called the Seminary of Quebec; a large modern structure as a Court House; a gaol of corresponding size; the Metropolitan Catholic Cathedral, which is a huge edifice, with a heavy dome and spire, exhibiting considerable in-

ternal a rest town; Ursuli Ursula very re ployed useful the spa into a comple Bank. taining the Cu all the The ordina and its front c the C: is the princip Here : popula every here, loaded herbs, country of hors

QUEBEC.

ternal magnificence; the Protestant Cathedral, like a respectable church in a populous manufacturing town; the Scots Church, also, a decent affair; the Ursuline Convent, containing the Church of St. Ursula, and a Convent, wherein forty-five nuns live very recluse and austere, and yet are constantly employed in the instruction of female pupils in the most useful branches of knowledge, besides embroidery, &c.; the spacious Monastery of the Jesuits, now converted into a barrack; an Armoury, which has arms for the complete equipment of 20,000 men; the Quebec Bank, in the lower town; the Quebec Library, containing a valuable collection of literature of all sorts; the Custom House; the Exchange; and, in short, all the public erections usual in a metropolitan city.

The chief mart of pleasure and business for the ordinary classes of the people is the market-place, and its neighbourhood, which is an elongated area in front of the Jesuits College, now a Barracks, and the Catholic Cathedral; in the centre of which is the Market-house. From this area several of the principal thoroughfare streets of the city diverge. Here all the varied characteristics of the mixed population of Lower Canada are to be witnessed every morning, for the market is held daily; and here, particularly in summer and autumn, carts loaded with poultry, fish, butchers' meat, vegetables, herbs, flowers, heaps of wild pigeons; throngs of country vehicles, with hay, wood, &c., and multitudes of horses for sale; the *habitants*, or peasantry, of the

TRAVELLING.

province, with their wives and daughters, mingled with Indian Squaws in small carts from *Lorette*; the *canaille* from the suburbs of St. Roch, with the rude carters of the city, all vociferating a Babel of bad French and broken English; in the midst of which the officers of the civil government and the garrison, and gentlemen of the learned professions, the proud French seigneures as well as the no less proud English merchants, and new-made squires of this new country, may be seen in contrast, the whole presenting a scene, which, to the British stranger, is not a little grotesque and interesting*.

The upper town is more quiet and pretending than the lower; and though the streets are narrow,—the roofs and window-shutters of the houses being of tin, and the *tout ensemble* of their forms presenting several peculiarities truly Canadian,—the whole has the air of a European city. Between St. Louis and St. John's Gate is a fine esplanade, which is the usual place of parade and review for the troops of the garrison; and in front of the old baronial building called the Chateau of St. Louis, and surrounded by the most distinguished edifices of the capital, is another area called the Place d'Armes, or Grand Parade, which affords an agreeable promenade for the gentry, and is considered the fashionable quarter of the town.

Quebec is well called the Gibraltar of British Ame-

* Bouchette, vol. i., p. 253. M'Gregor's British America, vol. ii., p. 480. Talbot, &c.

rica ; positio below, this ap glacis main 1 belong proceed to give Lower miles h The ceed ei the nu during up and first w hamlet which, French church all of arrives miles f Situ the St. the ce river, t rather and M

QUEBEC.

rica; the strength of its citadel, and its remarkable position for a full command of the St. Lawrence below, and the country around it, fully entitling it to this appellation. A particular description of its walls, glacis and outworks, defending its approach by the main roads, as well as towards the plains of Abram, belongs not properly to our subject. We therefore proceed, for the information of the emigrant stranger, to give a similar brief sketch of the other towns in Lower Canada, particularly Montreal, lying 180 miles higher up the river than Quebec.

The traveller between these two cities may proceed either by coach along either shore, or by one of the numerous elegantly-fitted-up steam-boats, which, during the whole open season have constantly plyed up and down on the river ever since 1812, when the first was launched. Passing several villages and hamlets that skirt the margin of the river,—the chief of which, twenty-one miles from Quebec, is called by the French Point aux Trembles, and contains a collegiate church, a convent of nuns, and above 500 inhabitants, all of whom are French-Canadians,—the traveller arrives at the important town of Three Rivers, ninety miles from Quebec.

Situated on a point of land on the north bank of the St. Lawrence, where the St. Maurice, on which the celebrated forges are erected, meets the former river, the town of Trois Rivières occupies a position rather important to the navigation between Quebec and Montreal. It contains a Catholic and a Protes-

; the ı the oel of st of d the rofess the -made itrast, British g*. g than ,-the of tin, several the air nd St. usual of the uilding ded by tal, is Grand ade for

ngled

n Ame-America,

quarter

tant church, a convent of Ursulins, which may more properly be called an hospital and seminary for female education; the court-house of the district, a gaol, a small barrack, and about 3000 inhabitants. This town is one of the oldest in Canada, and is next in importance to Montreal; its houses are chiefly built of wood; it is very agreeably situated; and though its trade, which consists chiefly of the import and distribution of British-manufactured goods, has been much transferred to the larger cities, it is most conveniently established for the extensive forges of St. Maurice, which lie about seven miles up on the right bank of that important and almost unknown river.

Of the villages on the banks of the St. Lawrence, next higher up, the chief is Berthier, midway between Three Rivers and Montreal, and lying a little off on the north side of the Chanail-du-Nord, beyond some small islands, situated also in the direct route of the stage-coaches plying constantly between Montreal aud Quebec, and being a principal intermediate postoffice station. This town is a place of some importance, containing many stores for general merchandise, and British-manufactured goods, as well as granaries for produce, a handsome church, inns, shops, &c., and nearly 900 inhabitants.

Passing Berthier, and other small villages, the next town at which the steam-boats stop on their voyage to take in fuel, &c., is situated at the confluence of that southern feeder of the St. Lawrence, which we have generally denominated the River Richlieu,—although it is also (namely, 45 above Que Sorell, but ingly situat at the head appearance still it is ret and has wi and hospit churches, ł brious and the summe of the prov Mr. Talbo then conta of English while Sur published number.

> soon arriv Montreal, tain from looking the of the pro undoubted local adva the royal

Passing

small islar

MONTREAL.

it is also called the Sorell-with the latter river. namely, 45 miles above Three Rivers, and 135 above Quebec. This little town, called formerly Sorell, but now Fort William Henry, is charmingly situated on the east bank of the Richlieu, and at the head of Lake St. Peter, on the St. Lawrence. Its appearance, however, from the latter, is but mean: still it is regularly laid out, with a square in the centre; and has within it a small garrison, a block-house, and hospital, with well-built Protestant and Catholic churches, both constructed of stone. From its salubrious and pleasant situation, this town is generally the summer residence of his excellency the Governor of the province. Its population is variously stated. Mr. Talbot describes it, above eight years ago, as then containing 1500 inhabitants, mostly consisting of English and Scots, and gradually increasing; while Surveyor-General Bouchette, in his recentlypublished work, gives it at no more than the same number.

Passing on, numerous luxuriant and well-cultivated small islands appearing on every side, the traveller soon arrives at the beautiful island and seigniory of Montreal, on which the magnificent wooded mountain from which it takes its name appears, overlooking the steeples of the city. The second city of the province in point of importance, Montreal is undoubtedly the first, says Bouchette, with respect to local advantages and superiority of climate. Betwixt the royal mountain just mentioned, and the river,—on

р2

a ridge of gentle elevation stands the town. 'Including the suburbs, it is much more extensive and somewhat more populous than Quebec. Both cities differ very greatly in appearance; the low banks of the St. Lawrence, at Montreal, want the tremendous precipices frowning over them, and all the grand sublimity which characterize Quebec. There are no wharfs at Montreal, and the ships and steamers lie quietly in pretty deep water close to the clayey and, generally, filthy bank in front of the city. The whole of the lower town is covered with gloomy-looking houses, having dark iron window-shutters, and although, perhaps, rather cleaner than Quebec, yet it is still very dirty. The streets are not only narrow, but the foot-paths are interrupted by slanting cellardoors and other projections^{*}.'

This peculiarity of the lower town of Montreal was also strongly noticed by Mr. Talbot in 1824. To add to the inconvenience of the narrowness of the streets, he says, 'the side-paths or causeways are rendered almost impassable, by a barbarous practice which prevails in every part of the city, of erecting outside the doors wooden steps which project from three to four feet into the streets. If only two persons meet opposite one of those cumbersome piles, they will inevitably be obliged either to retrace their steps, or, out of hasty complaisance, to descend into the channel, a sad accident in winter. It is almost impossible,' adds this Hibernian exaggerator, ' even

* M'Gregor's British America, vol. ii., p. 504.

rating genera but th war a sequei being massi so hig found count quent • And to wal holida ceivin city a imagi that e groan The tains ones: there by so mark monu on a of the espla

for tw

MONTREAL.

for two persons to walk arm in arm without separating every ten or twelve yards. The houses are generally built of a durable kind of limestone; but those which were erected previous to the late war assume the most forbidding appearance, in consequence of the outer doors and window-shutters being made of strong sheet iron. The use of these massive securities is now so general, and their value so highly appreciated, that scarcely a house can be found without them. They have been adopted to counteract the effects of fire, which in this city frequently rages to the destruction of immense property.' 'And,' adds the same gentleman, 'it is impossible to walk the streets of Montreal on a Sunday or other holiday when the shops are all closed, without receiving the most gloomy impressions. The whole city appears one vast prison;' and, pursuing this imagination, he says, 'the stranger is apt to fancy that every noise he hears is that of the chains or groans of the incarcerated malefactor*."

The new or upper part of Montreal, however, contains some good streets, crossed in general by narrow ones: many of the houses are even handsome, and there are villas in the neighbourhood that are styled by some travellers elegant residences. There are two market-places here, in the chief of which stands a monument to Lord Nelson, which is a Doric column on a square pedestal, surmounted by a colossal statue of the naval hero. The Champ de Mars, an agreeable esplanade planted round with Lombardy poplars, and

* Talbot's Five Years' Residence, vol. i., p. 65, &c.

faced to the west by a row of handsome buildings, is spacious, and a place of some resort. The back of the court-house and gaol line the eastern side of this area; upon which the troops of the garrison are reviewed, and here the military bands usually play to the company who resort thither during the evenings of summer and autumn.

This city is remarkable for its splendid conventual buildings, partaking the character as well of hospitals, and seminaries of education, as of refuges for religious females. The most extensive of these are the buildings of La Congrégation of Notre Dame, occupying a front of 234 feet, by a depth of 433, in the street of the same name. This splendid establishment is usually called by the French⁴the Convent of the Sœurs Noires, or black nuns, it being conducted by a Mère Supérieure, and sixty nuns, who dress only in black stuff, and devote themselves to the instruction of young females, sending out occasionally female missionaries, or teachers, to other parts of the district. Another, a general hospital for invalid poor, situate in one of the other principal streets, which is styled the Convent des Sœurs Grises, or grey nuns, is conducted by twenty-four sisters wearing dresses corresponding to their general appellation, and is described as a most useful and truly benevolent charity,—embracing the cases not only of the aged destitute, but that of the helpless orphan, the maimed and distressed of both sexes; and even the insane and the demented are ministered unto, and their afflictions alleviated, by these sympathetic nuns.

Beside Street depth, miserv nuns. assiste parlia perty compa it fron In public more conde over 1 of the the P this n autun and e in hei with . each, Betw mena belov princ behin widtł and i relig

MONTREAL.

Besides these, there is the Hôtel Dieu, in St. Paul Street, which occupies a front of 324 feet by 468 in depth, and is also devoted to the alleviation of human misery, under the conduct of a superior and thirty-six nuns. These charitable establishments are not only assisted by occasional grants from the provincial parliament, but are partly endowed with landed property in the neighbourhood, the smallness of which, compared to the calls upon it, has hitherto preserved it from mal-appropriation.

In giving a sketch of the city of Montreal, the public buildings of which are in several instances more imposing than those of Quebec, no aim at condensation would excuse us for passing hastily over the new Catholic cathedral, unquestionably one of the most splendid temples in America. Fronting the Place d'Armes, a central square area of the city, this noble edifice, which was opened as late as the autumn of 1829, is 255 feet in length by 234 in breadth, and exclusive of the lofty tin roof, its walls are 112 feet in height. It has six massive quadrangular towers, with octangular buttresses placed at the angles of each, and terminating at the top in conical pinnacles. Between these towers, along the roof, there is a promenade 25 feet wide"; and surrounding the building below, is a spacious terrace, occupying a space in the principal front of 41 feet. The eastern window behind the altar is in height 70 feet, by 33 feet in width; is separated by shafts into five compartments, and is intended hereafter to be chiefly occupied with religious paintings on stained glass.

The effect of this magnificent window in the interior, from the great western entrance,—of the high altar beneath it,-of the double range of grouped columns that support the vaults of the ceiling, and the double tier of galleries on each side of the great nave,--of the screen of the choir,--of the seven chapels with as many altars, into which the interior is divided, and which can all be seen from the same point, --- is described as exceedingly magnificent and imposing. Seven spacious aisles leading in the same direction, and two crossing these at right angles, are occupied by above 500 pews on the ground floor, besides 740 in the galleries above; and the whole is calculated to seat 10,000 persons, who, by means of five principal entrances, with geometrical stairs leading from the galleries through the towers, may all assemble or disperse with ease in a few minutes. The floor from the front entrance to the chancel is an inclined plane of 3 feet, rising towards the high altar; and between the lower row of windows on each side, which are 36 feet high by 10 feet in width, are recesses in the piers, in which are placed the confessionals. This noble cathedral and its towers has an exceedingly fine effect when seen overlooking the other buildings, from a distance.

Several other Catholic churches adorn this city, and there are besides some English churches and chapels, the principal of which, in Nôtre Dame Street, is a handsome edifice with a beautiful spire. There is also a Scot's kirk, plain as usual, but most respectably attended. Montreal, with its holidays, and its priests

and nu • the 1 ' are et harmor annoya Mon its sem French back as occupy cathedr learnin and ma founded 200 an with pr endowe Of la have s wants reproac maintai educati plied, i lence o bequeat years 10,000 should ingly f

MONTREAL.

and nuns, has very much the air of a Catholic city: ' the bells of the Catholic churches,' we are told, ' are eternally ringing, and outraging all pretence to harmony; and are, consequently, a most disagreeable annoyance, particularly to strangers*.'

Montreal is also remarkable in a new country for its seminaries of education, particularly those for the French youth. The oldest of these, founded as far back as 1657, is called the Seminary of St. Sulpice, occupying three sides of a square, adjoining the cathedral, and wherein is taught all the branches of learning, up to the higher departments of philosophy and mathematics. The next is the French College, founded in 1719, at which are usually taught between 200 and 300 students; and which is well appointed with professors of all the branches of learning, and endowed with some of the best lands in the island.

Of late years, however, several English seminaries have sprung up, in addition to these, to meet the wants of Canada as a British colony; and the reproach is now completely done away, which used to maintain that this country was without the means of education. The desideratum then felt was well supplied, in the first instance, by the munificent benevolence of an opulent English merchant, who, in 1814, bequeathed in trust, to an institution formed several years previous for the promotion of this object, 10,000*l*., for the endowment of a college which should bear his name. M'Gill College was accordingly founded and established by royal charter, in

* M'Gregor, vol. ii. p. 507.

1821. The Governor, Lieutenant-Governor, and other public functionaries of the provinces, take the chief charge of this important establishment; and the course of education taught in it is under the direction of a principal, and professors of divinity, moral philosophy, the learned languages, mathematics, natural philosophy, history, and civil Several other minor English schools are superlaw. added to this valuable seminary : there is the Montreal Medical Institution, which is proposed to be incorporated into M'Gill College, the latter establishment having already acquired considerable repute from its respectability and learning. Besides this, there is the Natural History Society of Montreal, a most interesting institution, considering the country where it has been formed; and a Mechanics' Institution, which was established under the patronage of the late Governor, Sir James Kempt, and is under the direction of several of its own officers, including a secretary, a corresponding secretary, a librarian and keeper of the museum. Of the minor seminaries for the English population, the chief is the Classical Academical Institution, and the Royal Grammar School; which, with the Montreal Library, amply furnished with ancient and British literature, and excellent maps hung round the reading-room attached; a Garrison Library; an Advocates' Library; various societies for promoting religious knowledge; five newspapers, published in this city, with several monthly publications, besides a Canadian Quarterly Review; -all attest that this new country, and Montreal in

partic with r for m Bel buildi there intere most the N which forme name for th a long destit miser of 12 of su kitche perso This house sick. Mon scrib the ? thus by a risin Tł

A.C.

MONTREAL.

particular, is in an exceedingly forward state, both with respect to useful education, and to the provision for mental entertainment and improvement.

Before passing from the subject of the public buildings and seminaries of education of Montreal, there is one not yet mentioned, which must be an interesting establishment to poor emigrants,—as it is most creditable to the city where it exists :---this is the Montreal General Hospital, the institution of which first originated with the ladies of the city, who formed themselves into an association, under the name of the Ladies' Benevolent Society, 'expressly for the relief of indigent emigrants, who, invalided by a long sea voyage, and often in a state of absolute destitution, landed in a strange country, the most miserable objects of public charity. In 1818, a fund of 1200*l*, was raised to relieve the wants of this class of sufferers, and the poor of the city; and a soupkitchen was opened, where those philanthropic ladies personally superintended the distribution of alms. This plan was followed up by the establishment of a house of recovery for the reception of the indigent sick, and ultimately ended in the foundation of the Montreal General Hospital, the members and subscribers to which were incorporated by charter on the 30th of January, 1823*.' The useful building, thus originating, is 76 feet in front; and, surmounted by a cupola, forms one of the ornaments of this rising city,

ľ

ł

S

у

n

The position of Montreal, to quote M'Gregor's * Bouchette, vol. i., p. 225.

words, 'at the head of the ship navigation, and near the confluence of the St. Lawrence with the Ottawa, and its subsequent communication with Upper Canada, the Genessee country, and other parts of the United States, will always constitute it one of the greatest commercial emporiums in America, which must increase in magnitude and importance along with the rapid improvement and increasing population of the upper and surrounding countries.'

'In winter,' adds the same graphic writer, 'the inland trade of Montreal is much like that of Quebec. Thousands of sleighs may be seen coming in from all directions with agricultural produce and frozen carcasses of beef and pork, firewood and other articles. Keen, calculating Jonathan, who finds out whatever will enable him to obtain a dollar, also directs his way with a horse and sleigh, carrying the fish he caught in Massachusetts Bay, over snow and ice, to supply the tables of the fresh-fish epicureans of Montreal.' Again: 'In summer, vast rafts of timber come down and pass the town for Quebec, and scows, batteaux, or Durham boats, bring down the produce of the upper country. The batteaux will carry about six tons; they are forty feet long, six feet broad, flat-bottomed, and draw about twenty inches water, and constructed to shoot or pass through the rapids. The dangers to which the voyageurs, or boatmen, are exposed are almost incredible. When rowing, they keep time by singing their celebrated airs, the effect of which, in fine weather, on the rivers and lakes, is truly delightful.

Moor ful ac oblon somet the s merel to be Queb All beside Mont whose large ment. every are de of the of the pomm to any The but it Quebe the rei Ameri not a and a Quebe streets lookin

MONTREAL.

Moore's charming "Canadian boat-song" is in beautiful accordance with local truth. The scows are rude, oblong, rectangular, flat-bottomed vessels, that will sometimes carry down 4 to 500 barrels floating with the stream. They are built in the upper countries merely for carrying down one cargo, and then sold, to be broken up, for a few dollars, at Montreal or Quebec^{*}.'

All the usual public buildings of a large city, besides those we have noticed, are to be found at Montreal. Of the hotels there is one near the river, whose appearance is described as more resembling a large public edifice than a mere house of entertainment. Here the traveller, or tourist, may enjoy every luxury known in Europe: the ices in summer are described as choice; and, in addition to abundance of the usual fruits, the Montreal apples, two species of them in particular called the *pomme grise*, and the *pomme niege*, are considered delicious, and superior to any apples on this side the Atlantic.

The population of this city is variously stated; but it perhaps amounts to but little more than that of Quebec. More than three-fourths of it is French; the remainder consists of English, Scots, Irish and Americans. With these there are mixed occasionally not a few Iroquois Indians, who, in tawdry costume, and as degraded as the Hurons of Lorette near Quebec, may be seen lounging in groups about the streets; not unfrequently relieved by the nationallooking Highlanders, from the Canadian Glen-

* Vol. ii., pp. 513, 514, &c.

gary. Besides the numerous Catholic churches and the constant ringing of bells in this city, as before noticed, which give it a more ecclesiastical character than that of Quebec, the greater number of priests in their sable costume, and of students in their academicals, with the nuns, black and grey, ' with their trumpery,' belonging to the convents, constantly walking the streets, add greatly to this effect, and cannot fail to strike a stranger.

Of the peculiar amusements here, as connected with the manners of the Canadians, we may hereafter have occasion to give a few particulars. In Montreal, near the Mansion-house inn, there is a theatre, neatly fitted up to hold about 700 persons, for which, however, there is no regular company of performers^{*}. A circus has also been annually opened by a company of American equestrians, and concerts of music are sometimes given in the ball-rooms.

For the environs of Montreal, the view of them from the Royal Mountain above it already mentioned, --whose altitude is 800 feet above the level of the river,--though less grand than that from Cape Diamond at Quebec, is considered, for soft luxuriant beauty, not to be surpassed anywhere in America. The ride round this picturesque mountain is the

* 'I believe,' says a tourist, after seeing our Miss Kelly perform at this theatre, 'no speculation turns out more profitable to English actors in general, than to cross the Atlantic; and, after making a tour of the principal towns of the United States and Canada, to return to England from Quebec.'--Personal Narrative of Travels, &c., by the Hon. F. F. De Roos, R. N. p. 144. favourite 1 recommend Lachine al Lawrence. striking ai boiling ray of the Saul on the opp bosom of t altogether fail to cha Indeed. the variou ample des other way the travel by makin necessaril morency Quebec, 1 province, from Que visit : th des Casc interestir of the O of the t objects observin make th Europe

MONTREAL.

favourite for the citizens of Montreal, and that recommended to strangers; but that from the city to Lachine above, along the upland banks of the St. Lawrence, where a full view is obtained of that most striking and interesting portion of the river, the boiling rapids, or as they may be called the Cascade of the Sault St. Louis, with a romantic Indian village on the opposite shore, and the beautiful and busy bosom of the river expanded into a lake above, form altogether an assemblage of objects, which cannot fail to charm the contemplative traveller.

Indeed, to notice with any measure of particularity the various objects of this interesting route, with which ample descriptions have been furnished us, in any other way than to point them out to the attention of the traveller, would far exceed the limits to which by making room for matter merely useful we are necessarily confined. From the Falls of the Montmorency opposite where the traveller first lands at Quebec, to the great Falls of Niagara in the upper province,—including the Falls of the Chaudiere not far from Quebec, which the stranger should by all means visit; the beautiful rapids of the cedars near the Isle des Cascades on the St. Lawrence, with the not less interesting scenery around; to the more splended rapids of the Ottawa at the Chats, and the remarkable lake of the thousand islands-there seems no scarcity of objects to interest the senses or the intellect of the observing traveller, whether his intentions be to make this new colony his home, or to return to Europe with the result of his observations.

3

1

11

e

y

1d,

25

al

V.

In speaking, however, of what is useful as well as orhamental in this quarter, and retrospectively of Quebec; in enumerating the public institutions of that city, where, in addition to the old French College, there has of late been set up several English Seminaries, particularly a Royal Grammar School and a Classical Academy, we ought not to omit making mention of the Royal Institution established some time ago, for the advancement of learning, under the patronage of the chief authorities of the colony. Still less Would it be excusable should we omit to make honourable mention of the Literary and Historical Society of Quebec, also patronized by the chiefs of the civil government, which has already collected an excellent library, and whose printed Transactions now before us, give good promise of what it may yet do for science, by the observations of its members on the natural productions of this colony.

Of these valuable papers, we may hereafter have occasion to make such use, as the popular nature of our subject will admit of. Meantime, as the other route from Europe to the Canadas, namely, by New York and the Erie Canal, &c., will become more frequented as the provinces rise in population and consequence, besides being one of particular interest to tourist travellers, as well as to emigrants who may wish to obtain some passing acquaintance with the United States; we shall follow the traveller also by this route, condensing our original documents on that part of the subject, in a new chapter.

PART TOUR Britis curios best 1 Liver Philad observ the Ca city an thence up the into th name, anythin Provin Niagar Quebec To t are not what th ever, w one of short a

s F

F

PART II.-BY NEW YORK AND ALBANY, &c.

TOURISTS, whose object in visiting the States and the British colonies is chiefly the gratification of their curiosity and for amusement, generally find it the best mode to take their passage from London or Liverpool in one of the packet-ships to New York[®]or Philadelphia. Having seen what they think worthy of observation in the States, the usual mode of reaching the Canadas is by taking the steam-boat at the former city and proceeding up the Hudson river to Albany, thence to 'get along' by the Erie canal westward, up the country to the river Niagara, which brings them into the British territory in the district of the same name, Upper Canada. Having visited the Falls, and anything else esteemed interesting in the Upper Province, they again take a steam-boat, either at Niagara or York, to Kingston, so that Montreal and Quebec are the last places they visit.

To this class of persons, the expenses of travelling are not an object of much importance, compared to what they are to the ordinary emigrant. To all, however, who can afford it, the passage to New York by one of the elegantly fitted up packet ships, is both short and agreeable; the accommodations are excel-

lent, and the cost, including the best of ordinary wines, is 30*l*. to each adult. These fine ships sometimes make the passage *out* in little more than three weeks, and four is in general now the maximum period. For genteel families, also, meaning to settle in the more western parts of Upper Canada, the passage, by New York, though more expensive, is in general most pleasant, combining also the advantage and enjoyment of a previous visit to the United States.

The sail from New York to Albany on the Hudson, on the way to the British provinces, is described as exceedingly pleasant, the stream itself being noble, and the scenery highly interesting, and differing from anything that the traveller may have seen in England. Lofty and romantic hills surround the traveller on his progress upwards, among which the celebrated Katskill mountains are the most conspicuous, and often present, with the clouds sailing under their tops, appearances at once beautiful and striking.

The banks of the river are famous for being the scene of several of the American battles with the English, particularly along its upper shore; and all along the line of lake Champlain, from which it takes its course, and into Canada, abounding in warlike recollections, is, for this reason, exceedingly interesting to the Ameri ans. On these banks, also, are here and there to be seen the remains of small forts; and the traveller w.l pass West Point, or Tarry Town, fifty miles from New York, where the unfortunate Major André was executed during the revolutionary war.

Here is States, c of this r as healtl even ma whole of be neces more pa On lea pendicula to the l forms its foot of channel. picturesq purple su in which down whi Farther 1 stream a beautiful, rising in a the wate Honoural character and crage desolation fertility w foliage ex highlands

THE HUDSON.

Here is now a military college, the best in the United States, costing annually about 2500*l*. The situation of this place is described as most interesting as well as healthful, and the scenery around it as romantic and even magnificent. As indeed the scenery, on the whole of this river, is of no common character, it may be necessary for the sake of tourists to be a little more particular.

On leaving New York, the traveller observes a perpendicular ridge, called the Pallisades, which, rising to the height of 150 to 500 feet above the river, forms its left bank for about thirty miles, along the foot of which the Hudson runs in a deep straight channel, the right banks of which are more low and picturesque. These Pallisades exhibit a beautiful faint purple surface, their summits are covered with forests, in which are occasional openings, showing streams down which timber is floated from the interior woods. Farther up, the scenery and the windings of the stream are described by all tourists as extremely beautiful, the mountains bold and diversified, and rising in some places to the height of 1500 feet from the water. 'The American mountains,' says the Honourable Fitzgerald De Roos, 'differ widely in character from the European. They have no bare and craggy tops, presenting images of sterility and desolation. Gracefully rounded, the summit vies in fertility with the base, and is equally clothed with foliage exhibiting every shade of green. In the highlands of the Hudson, however, a rude rock will

Q 2

lary menree um ettle pasin age tes. son, as ble, :om ind. on ted and)ps, the the all kes reng ind the fty jor ar.

occasionally burst its way through entangled branches of the creepers and the vines, and bare its bosom to the noble river *.'

Along the edges of the stream, and at the very foot of those hills, are numerous houses, and after proceeding about forty miles, the traveller emerges from the highlands to a more tame country, while the river widens into an expansive bay, called the Tartan sea. Near this the traveller will see one of the American places of punishment, namely, a prison for solitary confinement. Passing the beautiful neighbourhood of West Point, formerly mentioned, as also Newburgh, Kingston, Katskill, Hudson, and other villages, the scenery, through the remainder of the journey up to Albany, is more varied, with flat, forest and mountain; yet still is of a character exceedingly likely to interest the traveller from Europe.

The steam-boats plying on this river are much larger than any usually seen in England, being six and seven hundred tons burden, and so splendidly fitted up, that like those on the St. Lawrence, sailing above Quebec, they are often named by travellers floating palaces, and are spoken of as more fitted for voluptuaries, than for cool, calculating republicans. The captains have regular counting-houses in these splendid hotels; there are dressing-rooms, where a barber is kept in attendance for the comfort of the passengers; liquors are kept of all sorts, and in

* Personal Narrative, p. 93.

genera is repo vessels throug more t The modera more f occasic convey which night a their ca store-k ture, oc besides Americ justices outlet 1 to rusti fashiona as it is tourists. Colonie quented on it, a excellen studying ' Alba in this q

ALBANY.

general, an abundance of pure ice; and the cooking is reported by Englishmen to be excellent. These vessels carry from 100 to 300 passengers daily throughout the season, and some sail at the rate of more than twelve miles an hour.

S

0

ot

1-

ie er

a.

ry od

V-

il-

he

st

ly

ch

IX

ly

ng

rs

or

18.

ese

ere he

in

The fare by these fine vessels is remarkably moderate, and still more so by the others that are more fitted for poorer travellers, as we shall have occasion hereafter particularly to state. These last conveyances are commercial vessels, called tow-boats, which are dragged by relays of horses, and travel night and day; and the company to be met with in their cabins, consists of farmers and their wives, store-keepers, and other traders, with a slight mixture, occasionally, of American captains and colonels, besides numerous ' squires,' the usual name given in America to men who have been constituted local justices of the peace. As the Hudson is the great outlet for American citizens, travelling in summer to rusticate at the Katskill mountains, or to be fashionable at the Saratoga springs, beyond Albanyas it is also the proper route from the States, for tourists, and emigrants travelling to the British Colonies, this river is not only one of the most frequented in the States, but by the company to be found on it, affords to the observing and the inquisitive excellent opportunities for obtaining information, and studying character.

'Albany,' says an intelligent Englishman, lately in this quarter, whose original descriptions we are per-

mitted the use of, 'is the seat of government of the State of New York, and is a well-situate and well-built town, and one of the oldest in the country. In the neighbourhood are many Dutch families, descendants of very old settlers; even in the town are some remains of Dutch buildings-the gable built to the street. The principal street is very wide, and too steep to be comfortable, but its elevation makes the upper part very pleasant; at the top of it, in the centre, is the Capitol, where meet the Assembly, the Senate, the Supreme Council, and the County Court. From the rotunda at the top, is a fine view of a beautiful country on the other side of the river. The building itself has not much to boast of; the State Library in it almost provokes a laugh, but perhaps what I saw was only a small portion of it. There are about 20,000 inhabitants. We are now losing sight of the black population; they form a very insignificant portion of the inhabitants here.

'There was rather a want of labourers. Wages at this time (the middle of summer), a dollar per day. The population is active and stirring, and the place is the focus of a great trade; it is the grand restingplace, in transitu, between New York and the Western States, by reason of the two canals, the Champlain and the Erie. The trade of this city has varied much; it is the place of an immense transit, but some of the merchants say, that the western traders find it so easy to proceed to New York by the steam-vessels, when they have reached Albany,

that tl own p April a inward · No the mu many (falo, 2 three d The and are down to of the and the places i tourist i river fro object o eagle's 1 Katskill elevation river bel tain Hor same mo town, and of those 1 Irving's (From t to Upper Gould, E

KATSKILL.

that their business is much interfered with. For my own part I should doubt this. Between the 20th of April and 1st of September 6000 canal-boats entered inwards, and as many proceeded outwards.

t

٦

8

n

1

g

n

N

t

e

it

it

1.

18

e

10

y

n

Y

Y,

'No building here struck me as worthy of remark; the museum was trumpery in the extreme. A great many coaches start from hence. By one line, Buffalo, 296 miles distant, may be reached in less than three days.'

The hotels in this city are of the first description, and are in summer crowded with company going down to Saratoga springs, or on their way to either of the Canadas. Besides these celebrated springs. and the town of Balston near, there are several other places in the vicinity of Albany which the curious tourist is recommended to visit. As he sails up the river from New York, there is, first, the romantic object of Pine Orchard House, which stands like an eagle's nest perched on the summit of a rock in the Katskill Mountains near the village of Katskill, at an elevation of about 2600 feet above the level of the river below. In particular, however, there is Mountain House, a fine hotel, built on a lofty spot on the same mountains, about thirteen miles from Katskill town, and thirty from Albany, for the accommodation of those who wish to visit the scene of Washington Irving's celebrated story of "Rip Van Winkle."

From the Notes of a gentleman who lately travelled to Upper Canada by this route—namely, Nathaniel Gould, Esq., of London,—with which we have been

kindly favoured on the present occasion, and which we shall have occasion to quote more than once, from the fresh and important information that they afford, we extract the following interesting description of his visit to these mountains, as giving a graphic idea of American roads and scenery :—

' I got a carriage and excellent pair of horses to proceed to the Mountain House, called thirteen miles, for one dollar and a quarter, being the regular stage fare; I was the only passenger in the boat that stopped here, and the preceding boat had filled two coaches with parties proceeding to the hotel. For four or six miles the country undulates—much as in Sussex, which it partly resembles, from the young growth of timber, where left uncleared, being like hop-pole plantations. At seven miles we come to the half-way house, and here begins a most severe ascent. We had overtaken the other coaches, and most of us got out to walk. For myself, I walked all the remaining distance. The road, though extremely bad, must have been an expensive undertaking to the owner of the house. It is through a pine forest, the land not worth a gift. Here, for the first time, I saw what has since been common enough with me—a sample of corduroy road. It is made of trunks of trees laid closely together across the road: it is the common mode of making roads through swamps or wet forests in America, Canada, and Russia, in fact, in all new and wooded countries. The darkness had gathered upon us, and I was so

exhaust The we " Whij appears hawk, where We arri selves c As: among to bed ; was stir obscured of cloud: by ballo fine and the valle small pa the day 1 had looke lightning This hous visitors : it had las one time : of wood, a must hav more that house an situation 1

MOUNTAIN HOUSE.

exhausted with fatigue that I found myself alone. The wood-robin, with a tone like a blackbird, and the "Whip poor_{*}Will" were very numerous: the latter appears to me be a species of goat-sucker, nighthawk, or fern-owl. We passed two small lakes, where the bull-frogs broke the stillness of night. We arrived long before the carriages, and made ourselves comfortable for tea.

· As a view of the sun rising from this eminence is among the principal objects of curiosity here, we got to bed as soon as possible. The whole household was stirring before three o'clock; but a dense fog obscured everything. We looked down upon a sea of clouds, having precisely the appearance described by balloon travellers, and although it was perfectly fine and dry during the day with us, we did not see the valley or the river till six in the evening, when a small patch was visible; we afterwards found that the day had been clear below us, although the clouds had looked lowering. I was surprised here at seeing lightning proceeding out of a light fleecy cloud. This house has been built by a Company to attract visitors; it is very large, and built with great show; it had last season between 400 and 500 visitors at one time; the expense of building, (although it is all of wood, and cut on the spot), and the road to it, must have been great; the landlord tells me not more than 30,000 dollars, or under 7,000*l*. Both house and country are well worth visiting - the situation romantic-placed on the edge of a table

3

)

rock, 2580 feet above the river, surrounded with mountains covered with pine forests, and intersected by tremendous ravines; it is kept by Mr. Webb, an Englishman, of pleasing manners, and attentive to It is said that Round-top, the most his guests. elevated situation in the neighbourhood, is 3700 feet above the level of the sea, but I should much doubt the correctness of this. Waggons were hired for the ladies, and the gentlemen walked through the wood to the Falls or Cascades; the scenery is/very picturesque, in style more like the Falls of Fyers in Scotland than any others I have seen; the first fall is 176 feet, the second 80, after which is a continuation of falls and rapids for a considerable dis-Immense masses of shelving rock overhang tance. the abyss; I threw myself on one of them, as Collins's description of danger occurred to me-

" Or throws him on the shelving steep Of some huge hanging rock to sleep."

'The superstratum is of a much harder nature than the under, which is continually mouldering away, leaving the surface rock overhanging to a great distance; this is the case at most of the great falls in America and Canada, so that the shute of water may be passed behind. The quantity of water here would be insignificant, were it not that a man who has erected a small house, with refreshments for visitors, confines it by a dam, which he opens, and lets down water in sufficient quantity when he is paid. We

went to Van W we after the cold curious. duced at ' The tion was sionally the highe The gun but with cost 16 d hundred Carabine. 'The w worth cle find root the forest compositio the foot, o is a great flowering and wolves forest; the getting sh old fox-hou one, and w are cat-fish

MOUNTAIN HOUSE.

went to the bottom, and stood on what is called "Rip Van Winkle's Stone," whilst the dam was opened; we afterwards went behind the water.—The effect of the cold air rushing against the face and breast is curious, and is the same, in a less degree, as that produced at the Falls of Niagara.

'The guide fired a gun repeatedly; the reverberation was grand. Cooper, in his novels, has occasionally described it; the sound was sent back from the highest part of the mountains, about 16 miles off. The gun was four feet three in the barrel, smooth, but with a rifle sight; the bore 36 balls to the pound; cost 16 dollars. He says he is sure of a buck at a hundred yards: it put me at once in mind of "Long Carabine," in Cooper's novel.

'The whole of this district is original forest, not worth clearing; indeed it is a wonder how the trees find root in it; many of the largest are seen in all the forests, either lying down in various states of decomposition, or standing dead; scorched with fire at the foot, or blasted with lightning at the top. There is a great variety of trees here, and some magnificent flowering shrubs. Eagles are seen floating above, and wolves, bears, and deer, are in the neighbouring forest; the latter frequented the two lakes, but are getting shy as visitors become more abundant. An old fox-hound, kept at the hotel, got on the trail of one, and was absent above two hours. In the lakes are cat-fish, but no eels above the falls. I copied the

235

ſ

English names from the guide's book, and to my surprise there were only nine in the twelvemonth.

' On the sides of the two small lakes the trees are dead or dying; some had fallen, and others had been cut down, leaving the ground in a state very similar to our timber mosses in Scotland and Ireland, when the bog is removed; and as more trees fall, the water seems to encroach, and the bog earth to cover the decayed trees, till in process of time it becomes peat moss. That Scotland, Ireland, and the north of England, now so destitute of trees, were once covered like this country, cannot be doubted; but there is in this country in some degree the appearance of newness— I mean that the country does not appear old enough in its formation of superstratum, to exhibit such confirmed mosses as the Old World. The strong antiseptic quality of moss-water does not exist, though the colour is nearly the same. I well remember, a few miles from Killin, in Perthshire in Scotland, the commencement of a moss in a similar manner. When at Dunkeld, the head forester of the Duke of Athol mentioned to me a tradition that the Romans had burned the forests when they could advance no farther; the appearance of fire is certainly not unfrequent in the trees dug out of the bogs.'

As the springs of Saratoga, about sixteen miles above Albany, are not exactly in the route of the traveller to Upper Canada, and are pretty well known by report to tourists, we shall only mention, that

they w rather one of called, rican c Upper (nated w with oth of them most fa and sold spring. orifice in and is t now fash proper t time for such as i though a the same country*

* The for tenham, we Notes form 'The tow tion of im three storie house, with gallery 21 f menade she about 200 round with

SARATOGA.

they were originally discovered by the Indians, or rather by the animals who resorted to them, as one of the salt fountains, or 'licks,' as they are called, which are found in several parts of the American continent, and are particularly abundant in Upper Canada. These springs are strongly impregnated with salts and iron in different proportions, and with other combinations : and of the waters of one of them, called 'the Congress,' and at present the most fashionable, an astonishing quantity is bottled, and sold all over the states. The original natural spring, called the Round Rock Spring, rises from an orifice in the top of a conical rock, five feet high, and is the greatest curiosity of the whole; though now fashion, even of Yankee formation, has thought proper to desert it. The English tourist, who has time for observation, will probably find the fashion, such as it is that reigns here, a greater curiosity still, though as much to be respected in its way, perhaps, as the same equivocal power is in our own aristocratic country*.

* The following amusing particulars of this American Cheltenham, we cannot avoid giving also from Mr. Gould's clever Notes formerly quoted.

'The town,' he says, 'is of recent erection, and is a collection of immensely large wooden hotels and boarding-houses, three stories high; the Congress Hall is a large good-looking house, with a row of seventeen columns rising from a terrace or gallery 21 feet wide to the eaves, and forming an excellent promenade sheltered from the rain or sun; the length of its front is about 200 feet, with wings of 70 feet; the columns twined round with some large-leaved creepers give an excellent effect.

Balston, eight miles from the above, has also a number of springs, rather more chalybeate than saline in quality, and has of late years set up as the rival of Saratoga. Next this town is Shenectady, sixteen miles from Albany*; a respectable town on the Mohawk river, with a seminary of education called Union College, and containing not less than 7000 inhabitants. At the confluence of the Mohawk

This description will do for many others of the hotels. This house sometimes "manages" to accommodate from 400 to 500 visitors. I afterwards found that a large hotel, with a large room, is one of the first requisites in the "location" of a town that is intended to be large. The charges of living at these hotels are from eight to ten dollars per week. It is true that the bed-chambers are, compared to the size of a man, about as large as a lion's cage in a menagerie. Those who resort to the "springs" appear to make the most of their time; the early hours at Cheltenham are remarkable, but here they "out-Herod Herod." From three o'clock in the morning, pad, pad, pad, go the heels of the water-drinkers, along the gallery, much to the annoyance of more quietly-disposed patients; the water is drunk in larger quantities than at any of our Spas. I heard of one bulky old gentleman who was recommended to "drink plentifully;" accordingly, on the morning of his arrival, he was up with the earliest and drank with the thirstiest; but in the evening, finding himself "much out of sorts," he went to a physician, the "smart" man of the place to whom he complained of "being heavy." "Perhaps," said the medical gentleman, "you have not taken sufficiently of the Congress?" "Oh, yes, pretty considerable," was the reply. "How many glasses?"---" I kept no particular account; but about 35 I guess."-" No wonder then, my good sir, that you feel a little heavy," said the physician.'

* See note F. Appendix.

river w or rath 1400 ii of Tro notice c catarac falls of fourth c in a dec from 50 the bre a round hence, t in an aq As A and tou: Upper c Colonies both of travellers Province the rema is reache includes 1 Follow Albany] a small t ward, and

MOHAWK FALLS.

river with the Hudson, there is also a pretty village, or rather town, called Waterford, containing about 1400 inhabitants. Near this place, besides the town of Troy on the Hudson, is a sight well worthy the notice of the tourist, particularly if he be an amateur in cataracts and cascades; namely, the cahoes, or great falls of the Mohawk. At these falls the river is about a fourth of a mile wide, and runs like an immense canal in a deep channel, with perpendicular sides of rock from 50 to 120 feet high. The fall is entirely across the breadth of this channel, and in one leap over a rounded declivity of 60 feet or more. Not far from hence, the great Erie canal is carried over this river in an aqueduct of 748 feet in length^{*}.

As Albany is the head-quarters for all travellers and tourists proceeding from the States, either to Upper or Lower Canada, or to the Eastern British Colonies, we shall add a few particulars regarding both of the principal routes to these provinces. To travellers from Britain, proceeding only to the Lower Province, this route has several recommendations, and the remainder of the journey, until the St. Lawrence is reached, comprehends many points of interest, and includes much agreeable scenery.

Following the traveller by the latter route, at Albany he will proceed in a stage to Sandy-hill, a small town where the Hudson takes a turn westward, and where it is joined by a canal which unites

* See note G. Appendix.

so a than s the ady, n on ition than awk This 500 arge town hese that it as o the arly outpad, uch ater eard ink he t in t to omens ?" iny 5 I ttle

that river with the southern end of Lake Champlain, at another town called White-hall. From hence, that is from Sandy-hill, he may proceed by one of two routes, either by White-hall to Ticonderogo, farther on; or, taking the stage to the left, to the town of Caldwell, situated at the extremity of Lake George, he may there take a steam-boat, which will carry him straight on to Ticonderogo, before mentioned, and thence down the whole length of Lake Champlain. This route is recommended to those who have a taste for natural beauty, as the scenery on the small lake George is described as exceedingly interesting.

The historical interest connected with Ticonderogo, Crown Point, and other spots on the borders of Lake Champlain, is well known, and the English traveller will have little chance of remaining ignorant of the particulars of it, if there be any Americans in his company on the route. At Burlington Bay, where he will stop, on the right side of this delightful lake, stages are to be found, which will convey travellers across the country to the southern borders of the British provinces, or to Boston on the American Proceeding on down the lake, the traveller coast. enters Lower Canada, at the Isle-au-Noix, at the head of the Richlieu, or Sorell river; from thence he is conveyed to St. John's, down the river, and now crosses by the stage to the St. Lawrence, which he meets at the Canadian town of La Prairie, opposite to the island of Montreal.

Returning to Albany, the conveyance from it to

Upper it to Bu at grea daysmore to ance, a poorer some lu extras. may be is the n be had different are ena traveller meet the is to tak Shenecta saved, an mon rou To the pense it the canal and if he of progre of upstar common of at Utic dago, Au

populous

DIFFERENT ROUTES.

Upper Canada, is either by coaches which run from it to Buffalo, at the head of the Niagara river-which, at greater expense, make the distance in about three days-or by the great Erie Canal, which is much more tedious, but a much cheaper mode of conveyance, and better suited for emigrant families of the poorer class, particularly if they have families and some luggage. Besides this, there are coaches called extras, exceedingly convenient for tourists, which may be had for any distance; and travelling by which is the nearest to posting in England, of any mode to be had in America. The comparative cost of these different modes of conveyance, we shall give as we are enabled, further on. The tow-boats, for poorer travellers, go up to Troy, above Albany, where they meet the Erie Canal, but the usual mode for travellers is to take at Albany one of the stages to the town of Shenectady, on the canal, by which some distance is saved, and they can then proceed by any of the common routes.

To the traveller who can afford the difference of expense it is recommended to proceed no farther on the canal than to Utica, eighty miles from Albany; and if he wishes to see a new country in every stage of progress from wild forest to those staring examples of upstart and rude improvement, which make so common a feature of American scenery, he will strike of at Utica by coach, and proceeding through Anandago, Auburn, and Geneva, return to the canal at the populous town of Rochester. Thence leaving the

241

to

in,

nat

NO

er

of

ge,

ry

ed,

in.

ste

ke

y0,

ke

ler

the

his

ere

ke,

ers

the

an

ler

the

ice

ind

ich

)0-

canal again, he will pass through Batavia, another rising town, and reach Buffalo, in a comparatively short time, and by a route of some interest.

To return to the bustling town of Shenectady, containing Union College, and constantly busy with boats and coaches, the traveller is towed along the canal at the rate of about three miles and a half an hour, on the average. 'The canal for the distance of twenty-six miles,' says Captain Basil Hall, 'winds along the base of a low and prettily-wooded bank on the south side of the Mohawk river. Our perpendicular height above the stream may have been thirty to forty feet, by which elevation we commanded a range of prospect both up and down, of great extent and variety. The Mohawk is studded with many islands, and long projecting, flat, wooded points, lying in the tortuous reaches or bendings of the stream. The vigour of the spring tints had not yet vielded to the withering effects of the fierce summer. Be the case as it may, I cannot conceive a more beautiful combination of verdure; and as the windings of the canal brought us in sight of fresh vistas, new cultivation, new villages, new bridges, new aqueducts, rose at every moment, mingled up with scattered dwellings, mills, churches, all span new. The scene looked really one of enchantment*.'

The cabins in the canal barges are described as comfortable; but the low bridges under which they have constantly to pass incommode the passengers

* Hall's North America, vol. i. p. 119.

on deck. ing an I the little Utica, w a word o ' Utica been fur is now a siderable above 6.(all spry, position, they are. speak of inhabitant shrewd, g -is likely t as the spe ple that c western c of location the fever a and indeed does not a seen the T tion of tou a Bar. or d situations (Captain H: As the r

UTIQA.

٢

r

1

9

ı f

s

y

a

ıt

y

3,

e

t

r.

e

1-

3, w

h

٧.

IS

:y

rs

on deck, by obliging them frequently to move. Passing an Indian village, called Coughnawaga, and also the little Falls of the Mohawk, the traveller comes to Utica, which, for the sake of the tourist, may require a word of description.

' Utica,' further says the Notes with which we have been furnished, 'not very long since a wilderness, is now a "smart," bustling, large town, with a "considerable" of business and population, the latter being above 6,000. It is a genuine Yankee town, the lads all spry, with a bit of the steam-engine in their composition, and an eeliness of look in their exterior; they are, in fact, the very people that travellers speak of, and very different from the steady ininhabitants of the German Flats: they are an active, shrewd, guessing people, calculating how far a thing -is likely to pay quickly, and then increasing outlay as the speculation succeeds. This is the sort of people that continue spreading themselves over the new western countries; nowise nice about a particularity of location, if there is a prospect of getting on; even the fever and ague, a sore drawback in this district. and indeed in nearly all the new settled countries, does not deter them.' Near this place is also to be seen the Trenton Falls, which are worthy the attention of tourists, furnished, as usual in America, with a Bar, or drinking-place, in one of the most romantic situations on the cataract, ' to the utter ruin,' says Captain Hall, ' of the unhappy sublime and beautiful.'

As the route along the canal from this place to the

R 2

next town on it, named Syracuse, is described as 'flat and unprofitable,' we follow the tourist, who diverges through Anandago and Brutus to Auburn, remarkable as containing the famous state prison for solitary confinement, in which our last informant found about 600 prisoners. Travellers will visit this prison, if possible. It is an imposing building, standing on five acres of ground. The punishment, as is generally known, is a kind of solitary, dumb working employment,-for although the prisoners work within sight, not a word is allowed to be spoken; and after their labours they are led back to their separate cells of seven feet long by seven feet high, and only three feet and a half wide, and a space of ten feet to the air. To this horrid place none are sent for a shorter period than three years and a day, while some are doomed to its cells for life. The village is described as pretty, and the road near it is Macadamised, -a very unusual gratification to a traveller in America.

This interesting route leads, afterwards, over the end of a beautiful sheet of water, forty miles long, named the Cayugua lake, by a wooden bridge of a mile and a quarter in length; after which the traveller reaches the Seneca Falls, or, more properly, Rapids, on another lake named after the sage; and thence, passing through the newly set-up town of Waterloo, makes a halt at the beautiful town of Geneva. Not less delightfully situated, than pretty in itself, this town seems to differ from most American villages by the neat cottage-style of its houses, and the numerous

gardens which th the evid to be vie This. Genesse says Mr for sale, Genessee be paid mainder, balance in Large tra speculato Canan from Roc at the foo ference, a forests. one broad poplars or at one end tion of thi ance Dr. 1 to do justi elegance.'

Passing mains of which are t

cleared.

gardens, and the profusion of flowers and shrubs with which they are ornamented. Here broad streets, and the evidences of wealth, cause this place and its vicinity to be viewed with pleasure by the passing traveller.

GENEVA.

18

10

n,

or

nd

m,

on

lly

)y-

ht,

eir

of

ree

ir.

iod

ned

tty,

sual

the

ng,

nile

eller

bids,

nce,

·loo,

Not

this

s by

rous

This, for many miles, the reader will observe, is the Genessee country; and in all the inns along the road, says Mr. Gould's Notes, are advertisements of lands for sale, many stated as being good, to the west of Genessee river, at three dollars per acre; one-third to be paid for in grain, stock, horses, &c.; of the remainder, five per cent. to be paid in advance, and the balance in ten years, three years of it without interest. Large tracts of land are purchased by companies of speculators, and thus sold out.

Canandaguia, a little beyond Geneva, and 29 miles from Rochester, is situated upon a cultivated slope, at the foot of which is a lake, several miles in circumference, and encircled with pretty cottages and rich forests. This town is about a mile long, consisting of one broad and picturesque street, with two rows of poplars on each side; and having a beautiful church at one end, with other public buildings. The population of this place is 2,000, and of its general appearance Dr. Howison says, 'It is difficult for description to do justice to its surpassing beauty and fascinating elegance.' The country here is very fertile, and well cleared.

Passing Fort Hill, on the crown of which is the remains of one of those ancient circular fortifications, which are to be found both in Upper Canada, near the

TRAVELLING.

Rice Lake, and various other parts of Northern America, and the origin of which is still a subject of much controversy, the traveller arrives at Pittsford, and next gets back to the Erie canal, at the remarkable town of Rochester.

Rochester, which has recently risen out of the wilderness, is 85 miles from Lewistown, on the Niagara; and, from various causes, is the theme of most tourists travelling this way. 'As this place,' says our Notes formerly quoted, 'in its rise, progress, and present extent, is one of the wonders of the world, it will require a more minute description than I have thought necessary in my notice of most other places I have visited. Although now called the fifth town in the state of New York, containing above 11,000 inhabitants, not one adult, is a native of the place the first child born in it was in the year 1810; of its present population, about 5,000 are under fourteen years of age.

'This town owes its greatness and its celebrity to superb waterfalls on the Genessee river, to the grand Erie canal passing through it, and its proximity to lake Ontario, to which sloops can approach within two miles and a half; by these water-conveyances it has cheap transport to the great western lakes, to Canada, and to Albany, and New York. The Erie canal crosses the river on a well-built aqueduct of stone, 800 feet long on ten arches. It is 218 miles from Albany and 8 from lake Ontario. The canal, which is fed from the river, is 501 feet above the

level c reache feet be river, o before most m wide, a level. 2 38,400 two and across t about 4 about 4 to cross guage, 1 privilege one of 1 river pay which a granted possible The admire 1 hood, wl way, and says, 'I I might a for half c before I built of

ROCHESTER.

3-

sh

xt

n

1-

a;

ost

ur

'e-

ill

rht

ve

he

12-

rst

ent

ars

to

ind

to

hin

s it

to

Irie

t of iles

nal, the

level of the Hudson near Albany, where the tide reaches; it is 270 feet above lake Ontario and 64 feet below lake Erie. There are two falls of the river, one of 12 feet, the other of 97 feet, which must, before they were obscured by building, have been a most magnificent sight. The river is about 400 feet wide, and now supplies, through canals from the high level, 20,000 cubic feet of water per minute, equal to 38,400 horses' power. The fall on the river, within two and a half, is 226 feet. There are three bridges across the river, the longest of which I found to be about 480 feet; it is carried on a level over the river about 480 feet, and then rises at a considerable angle to cross a canal and towing-path. In American language, this is called "water privilege," and a noble privilege it is to the proprietors. I was informed at one of the factories that a fifty feet frontage of the river pays 3000 dollars, or 675*l*. for the location, for which a supply of water from the canal or race is granted; and, from the nature of the situation, it is possible to use the same three times over.'

The principal object, however, that travellers admire here is Clyde bridge in the neighbourhood, which, Dr. Howison visited when passing this way, and speaks of with his usual enthusiasm. He says, 'I next strolled about two miles out of town, that I might survey Clyde bridge, or rather the ruins of it; for half of this magnificent structure fell several weeks before I arrived at Rochester. The bridge which was built of wood, and consisted of a single arch, was

TRAVELLING.

thrown across the Genessee river, for the purpose of opening a nearer route between Canandaguia and Lewiston.

^cClyde bridge, when entire, formed a piece of architecture which was altogether unrivalled by any thing of a similar kind in Europe or America. The span of the arch was 352 feet, and the height of its summit above the surface of the river 196 feet. The bridge itself was 718 long, and 30 wide; and though the whole structure contained more than 130,000 feet of timber, it was completed by twenty workmen in the space of nine months.

'The road I took led me to the edge of the cliffs that confine the Genessee river. This stream roared ninety feet beneath me; and a half arch stretched far above my head, as it were "suspended in mid air;" while on the opposite cliffs, heaps of planks, shattered beams, and massy supporters, lay in horrible confusion, being the remains of that part of the structure which had fallen. Nothing can exceed the exquisite, the elegant, proportions, and the aërial magnificence, of that half of the bridge which is still entire. Its complicated architecture, the colossal span of its arch. its appalling height above the surface of the water, and the noble scenery around, fill the mind with astonishment. A little way up the river, the lesser Genessee falls rush over broken rocks; while the woods which bound the prospect on all sides, and darkly overshadow the hoary cliffs, communicate a wildness to the scene, that makes the imaginative

spectal has be than b Dur same and se portion patche staring their 1 trade a ful peel and eff idea of rican fi Niagara up for e contem them ac new syr

GENESSEE COUNTRY.

249

spectator almost believe that the bridge above him has been raised by the spells of a magician, rather than by the hands of man *.'

f

ł

g

n

it

e

10

of

10

fs

b^e

ar

,,,

ed

1-

re

te,

ith ser, ith ser he nd ive

During all this long route, the scenery presents the same characteristics as that of the partly cleared and settled tracts of Upper Canada, namely, long portions of monotonous, if not gloomy forest, partial patches of cleared land, and lonesome log-houses; staring newly-raised villages and towns, with all their half completed improvements, lively bustle, trade and warehouses; magnificent lakes and beautiful peeps of wild scenery; and more variety of aspect and effect, than any description could convey an dea of. From Rochester to Lewiston on the American frontier, the road is dull, but on crossing the Niagara, the view of the stupendous falls makes up for everything, and, to some minds, the leisurely contemplation of this awful scene seems to make them acquainted with new secrets in, and to give them new sympathies with, nature.

• Upper Canada, p. 286.

TRAVELLING.

PART III.-EXPENSES, DISTANCES, &c.

As the cost of travelling and of living, at the several ports of the Canadas, or the route towards them, is a matter of importance, particularly to emigrants of the poorer class, as well as, perhaps, to tourists and travellers for pleasure, we have collected together, and put in a tabular form, as much information upon this subject, as well as that of the relative distances of places, as seems necessary to satisfy inquirers.

In the first place, though the passage from England is, to poor persons, generally stated now at 3*l*., or under, that of a better class of persons, who take the cabin of ships, is by no means so liable to a general rule; but is in every case determined entirely by the nature of the accommodation that the ship-master can offer, and other circumstances. Passages, therefore, including the general run of the cabin provisions, are, excepting as relates to the regular packet-ships, obtained at all prices, from 10*l*. to 20*l*. a head; and the terms and accommodations for individuals and families are entirely regulated by the pains-taking inquiries and good sense of the several parties. In all cases, however, where provisions are stipulated for by pas-

senge truster be na the ca men a what is Wh he will or boa a week at low classes cannot themse with w time in

* Tho have alre the most M Grego valuable labourers them, if and liner leather, o or shovel of a ploug the cast hinges, a other kin may be n America.'

PASSAGE OUT.

sengers, the run of the ship should by no means be trusted to, particularly when sea-sickness, &c. may be naturally expected; for however well-intending the captain may be, the habits and wants of sea-faring men are not of a nature to qualify them to judge of what is necessary or proper for land-reared people*.

When the emigrant arrives at Quebec or Montreal, he will be enabled to board and lodge in the best hotels or boarding houses for a dollar a day, or about 30s. a week. All shades of prices under this will be taken at lower houses, as persons can afford it; but all classes of intended colonists, who require to economise, cannot be too frequently warned against suffering themselves to be persuaded by the cupidity of those with whom they lodge, as is often done, to linger any time in the frontier towns; and thus waste their time

al

P

2.

n

is of

nd

ď

he

nl

the

an

re,

tre,

ob-

the

lies

ries

ses,

pas-

* Though, upon the subject of preparation for emigration, we have already, in the Appendix, given, from several authorities, the most ample directions, the following suggestions of Mr. M'Gregor, the latest writer on this point, seem so rational and valuable, that we still add them in this place. 'Farmers or labourers going to America,' he says, ' should carry out with them, if their means will admit, as much clothing, bedding, and linen as may be necessary for four or five years; some leather, one or two sets of light cart harness, two or three spades or shovels, scythes, sickles, hoes, ploughs, traces, the iron-work of a plough and harrow, of the common kind used in Scotland; the cast machinery for a corn fan, cooking utensils, a few door hinges, and a small assortment of nails. Furniture, or any other kind of wooden work, will only incommode them, as what may be necessary can easily be procured, at moderate rates, in America.'-British America, vol i. p. 456.

TRAVELLING.

and spend their money to no purpose. Here it is certain they will obtain no information of any value about land, &c., compared to what they will meet with up the country, or back into the interior, or what they may previously know themselves, by studying the topographical reports in this book.

With respect to emigrants in general, they will be surrounded on the wharfs, &c. by land agents and other scheming persons, who, by false representations, will endeavour to persuade the stranger from his intended route, into the United States behind. Such persons should, on no account, be listened to; and indeed all representations made by native Americans should be received by British emigrants with great suspicion; for it is the trade, as it is the boast, of those who are prowling about, under various characters, to cheat, for their own profit, a British subject. As for the advantages held out by the United States, not at present to go into the particulars of the subject, to the ordinary emigrant they bear no proportion, in real value, to those before him in either of the Canadas. This point, however, and all other matters of inquiry, will be settled at once, by reference to Mr. Buchanan, the Government agent, at Quebec; Mr. Davidson, the Canada Company's agent, at the same place; Messrs. Hart, Logan and Co., Montreal; or any other intelligent gentleman connected with the colonial interests, who will always be willing to give advice and information to the wellmeaning emigrant.

With to those Canada the only care to situatio unneces save lar Pickerin to go to who ins that lak gage w their de phical k suffered ton, at have to across t Upon ceeding Province lished b to the c who will selves u and the pany, a dustriou • Fron

GENERAL CAUTIONS.

With respect to travelling to the Upper Province, to those persons who are not under the care of the Canada Company, and may wish to join their friends, the only general direction necessary is, that they take care to make themselves well acquainted with the situation of the spot they mean to go to, to avoid unnecessary trouble and expense, and particularly to save land-carriage, where water-carriage can be had. Pickering relates that he met poor emigrants meaning to go to Talbot Street, on the borders of Lake Erie, who instead of going by Queenston, Chippawa, and that lake, by water, where themselves and their luggage would have been set down within eight miles of their destination, they had, for want of that geographical knowledge which we have so much insisted on, suffered themselves to be persuaded to go to Burlington, at the head of the Ontario, where they would have to drag their luggage a good hundred miles across the ill-made roads of a new country.

3

e

'S

0

;;

at

1. .

be

1-

Upon the general subject of the expense of proceeding to the more western districts of the Upper Province, we have the following information, published by authority of the Canada Company, as suited to the circumstances of emigrants with small means, who will, in general, find it their interest to put themselves under the protection of a public association; and the judicious arrangements of the Canada Company, and the inducements they hold out to industrious colonists are well known.

• From Quebec to Montreal, steam-boats ply daily,

TRAVELLING.

during the summer; and the pasasge on deck is one to one dollar and a half, or 4s. 6d. to 6s. 9d. sterling. From Montreal to York, in Upper Canada, or to any place on the shore of lake Ontario, through means of the arrangements already mentioned to have been made by the company, emigrants recommended to the agent in Montreal will be conveyed for five dollars, or 22s. 6d. sterling each, exclusive of provisions, which may cost from two to three dollars more; so that from the port of embarkation in the United Kingdom, to the seat of government in Upper Canada, the whole expense may be estimated at about ten pounds each for adults, and six for children.

'No heavy or cumbrous baggage ought to be taken, —household furniture, iron utensils, implements of husbandry, —in short, all articles of considerable bulk or weight will cost, in freight and carriage, more than the expense of replacing them in Upper Canada; besides the trouble of their conveyance, the risk of damage, and the danger of articles carried from England or Ireland being found unsuited for use in America. The baggage of emigrants should consist only of their wearing apparel, with such bedding and utensils for cooking as may be required on the voyage; and any articles of clothing not intended to be used at sea, ought to be packed in water-tight cases or trunks, not exceeding eighty or ninety pounds in weight.

'The journey or inland voyage from New York to lake Ontario, and especially to lake Erie, is performed in less time than from Montreal; and emi-

grants r New Yo rate as f the passa is more passenge until secu shall not that the circuitous eligible f and who expense.' But to Company penses is ment, whi grants, as 'The (grants at 1832, con head of la choicest la stalment shillings a acres; and Upper Pro formation emigrants,

CANADA COMPANY.

grants recommended to the Company's agent at New York, will obtain passage-tickets at the same rate as from Montreal, being five dollars each; but the passage from the United Kingdom to New York, is more costly than that to Quebec, besides that passengers are not permitted to land at New York, until security be given that, for a specific time, they shall not become burdensome on public charity; so that the route by the St. Lawrence, although more circuitous, and perhaps tedious, is certainly the most eligible for those emigrants who have large families, and who wish to proceed at the smallest possible expense.'

But to those who mean to purchase lands from the Company, all care upon the subject of travelling expenses is obviated by a liberal and proper arrangement, which is published for the information of emigrants, as follows :---

f

n

of

n

st

d

;

ıt

s,

·k

i-

'The Company's agents, on the arrival of emigrants at Quebec or Montreal, will, for the season of 1832, convey them, *free of expense*, to York, or the head of lake Ontario, which is in the vicinity of their choicest lands, *provided the emigrants pay a first instalment in London*, *Quebec*, or *Montreal*, of two shillings an acre, upon not less than one hundred acres; and the Company's agents, in all parts of the Upper Province, will give such emigrants every information and assistance in their power. Should emigrants, on arrival at York, not settle on the Com-

TRAVELLING.

pany's lands, the money paid by them will be returned, deducting the actual expense of conveyance.'

To emigrants, however, with other views, either with reference to the Lower or Upper Province; to proposed travellers, tourists, or others; as the question of expense in general, and of, in particular, the comparative expense of proceeding to either province by the way of St. Lawrence, or New York, the Erie canal, &c., may be of importance, we subjoin as general a view of the subject as we have been enabled to condense into the annexed form.

TRAVELLING FARES.

IN THE CANADAS, ABOVE QUEBEC.	By Steam-boats.				8.
From Quebec to Montreal, Cabin Board			Deck o teerag	-	
time 30 hours, average $\pounds 1$ 10	0 0	0	10	0	180
From Montreal to Quebec, 24 hours, average 1	50	0	7	6	
Freight* of goods per ton upwards, to Montreal, 10s.					
Freight of goods per ton downwards to Quebec,					
7s. 6d.					
* Between Montreal and Quebec, the	e are	two	Cor	npa	nies in

* Between Montreal and Quebec, there are two Companies in the carrying trade, who oppose each other so strongly, that they have been known to carry passengers in the cabin, and board them elegantly for 7s. 6d., while deck passengers were conveyed the whole 180 miles, for 6d.—Vide *Pickering*, p. 117.

These ra occasic states 1 from N the in steame o'clock three th and bo Also hig Montre throug St. L Lac, L Cornw stages, withou From Pr treal, d From and if the t risk hi brated or Can shoots the St. an int whose the pa for a d By the] batteau grants * From c

TRAVELLING FARES.

Cabin.

Deck or Number Steerage, of Miles.

257

These rates, however, vary occasionally*. Pickering states that he came down from Montreal to Quebec, in the John Molson steamer, leaving at eight o'clock, and arriving at three the second morning, and boarded for . £0 18 0	0 0 0180
Also higher up, viz., from Montreal to Prescott, through La Chine, Lake St. Louis, Coteau du Lac, Lake St. Francis, and Cornwall, by steam and stages, in nearly two days, without board 1 16 0 From Prescott to Mon-	0 0 0 127
treal, downwards, by do. 1 11 6. From and to the above places, if the traveller chooses to risk himself on the cele- brated rapids, in a batteau, or Canadian boat, which shoots at great speed down the St. Lawrence, and is an interesting sail to all whose nerves are good, the passage may be had for a dollar 0 0 0.	0 0 0
By the Durham boats, or batteaux, common emi-	
grants may get from Mon-	
* From competition, and therefore no fixed r	ates can be given.
	S

ed,

hér to ion omby 'rie nel to

imber Miles.

es in they ward eyed

TRAVELLING FARES.

Cabin with Board.

D S

Deck or	Number
teerage.	of Miles.

	treal to Prescott, for one dollar a head, without board, (time four to five days,) or one and a half
	dollars, say . . £0 0 00 6 9127 Between Prescott and King- ston . . 0 15 00 0 062
	Between Kingston and York, (or Niagara) 2 0 00 13 6166
	Between Prescott and Nia- gara
	Between York and Niagara, across the lake in four hours 0 10 00 4 636
7	But by Durham boats, which is the cheapest mode of making the journey, the total expense for an emi- grant family, from Mon- treal to York, including provisions, Mr. Buchanan states at about 3 <i>l</i> . 15 <i>s</i> . 0 0 00 0 0355
	By New York and Albany, to Upper or Lower Canada*.
	From New York to Albany, in the large steam-boats— the whole passage often made in 11 or 12 hours— the board only costing a
	dollar additional 0 9 00 0 0150 * See paper H, Appendix.
	was have we whitemay

From * 1 in tow From A ditto, From † A throug hours, From Re town, Children age, gratis. modera per cw From All in Low and sto the bes cluding stated at 41. From Alb

* In this provisions, a + 'At Al by horses, th line, the ch boarded; tl and charge to travel nea near two to: This was from have cost the the children,

		in without Board.	Deck or Steerage.	Number of Miles.
From * New York to Albany in towed boats	,		5	
From Albany to Utica, in ditto, ditto		9 0	0 0 0	108
From † Albany to Rochester, through Utica, in fifty-three hours, is	2	13 6	0 0 0.	269
From Rochester to Youngs- town, on the Niagara .		4 6	0 0 0.	. 80
Children under 12 years of age, half-price, infants gratis. Baggage, above a moderate quantity, 4s. 6d. per cwt.			ŗ	
From Albany to Montreal, in Lower Canada, by stage and steam, travelling in				ζų
the best manner, and in- cluding living, may be stated in round numbers,	0	0.0.0		¥ 900
at 4 <i>l</i>	0	0 0() 00.	. 200

* In this species of conveyance, the passenger carries his own provisions, and it may be calculated as taking 24 hours.

 \ddagger 'At Albany, you take the canal boats, which are drawn by horses, those who wish for comfort, will go by the packetline, the charge is very reasonable, $2\frac{1}{2}$ cents per mile, and boarded; the merchant-line does it at 1 cent per mile, and charge for meals, or you may take your own. It cost me, to travel near 300 miles, with five adults, three children, and near two tons of luggage, 9l. 15s. 7d. — Cattermole, p. 72. This was from Albany to Rochester, 269 miles, and seems to have cost thus, about 30s. a head, for the men, 15s. a head for the children, and 20s. for the baggage.

25**9**

mber Miles.

27

62

66

30

55. T

TRAVELLING FARES.

Cabin with

Board.

Deck or Number Steerage. of Miles.

Niagara, through Utica, or Syracuse, and thence by coach, round by Auburn, Geneva, &c., to Rochester; and thence by Batavia to Lewistown, or Buffalo, on the Niagara, by boat and stages, with living, in the best man-

ner, about 4*l*. 10s. . . 0 0 0..0 0 0..365 But for emigrants proceeding to the Upper

Province, as the *comparative* cost by the routes of New York, and the St. Lawrence, is a matter of importance to the poorer class of emigrants *, we add what Pickering, who travelled both ways, states it to have cost him; viz.:

Passage by New York, to Upper Canada.

From Liverpool in steerage		•	£	4	0	0
Provisions for nine weeks				3	0	9
To Albany in steam-boat, tw	o trui	nks, ar	nd			
provisions	•			0	6	9
From Albany in canal-boat,	to]	Buffalo	e,			
provisions, &c			•	2	0	6
By schooner to any part of the	Canad	l <mark>a</mark> shor	e,			
or Lake Erie, or Ontario,	three	dollar	s,			
provisions one dollar .	•	•	•	0	18	0
Waiting for conveyances, and	incide	ental e	X-			
penses, four dollars .	•	•	•	0	18	0
						_
			£I	1	4	0

* See also p. 34, Introduction.

From H Eight w From (two d four week

From 1*l.*, as not be a some ca As th by either nist in a sive to lected, particul lakes, d ments o

ON a r the upp the rid followin --- ' The

TRAVELLING FARES.

Passage by Quebec to Upper Canada.

From Hull to Quebec, in the steerage . £4 0 0
Eight weeks' provisions (only six in coming) 3 4 0
From Quebec to Montreal, in steam-boat, two dollars; to Prescott, in Durham boats, two dollars; to Queenston, in steam-boat, four dollars; and provision for three weeks, while coming up, four dollars . 2 14 0

£9 18 0

261

From each of these amounts, may be deducted about 1l, as the passage-money out, by either route, need not be calculated at this time at more than 3l, and in some cases less.

As the objects of curiosity to tourists and travellers, by either of these routes, and of interest to the colonist in either province, are too numerous and extensive to be particularly noticed here, we have collected, from various original sources, the following particulars of the great public works of Canada; the lakes, distances, &c., beginning with certain measurements of the Erie Canal, the Falls of Niagara, &c.

THE ERIE CANAL.

ON a marble tablet, which is placed on the front of the upper lock of the Erie Canal, where it crosses the ridge between Rochester and Lockport, is the following inscription, which may be deemed authentic. — 'The Erie Canal, 363 miles in length, was com-

mber Liles.

365 oper s of imadd it to

0 0

0 9

69

0 6

.8 0

THE ERIE CANAL.

menced 4th July, 1817, and completed in the year 1825, at at expense of about 7,000,000 dollars, which was contributed exclusively by the state of New York.'

Transcribing this for the sake of clearness, viz.,

Length of the Erie Canal, from Albany	
to Buffaloe	363 miles
Number of locks, each 90 feet long, by	
lo wide	8 3
Rise and fall of the canal, by means of	
these locks	688 feet.
Real fall from Lake Erie, to the tide of	
the Hudson River	504 ,,
Width of the canal at the surface .	40 ,,
Width of the canal at the bottom .	28 "
Number of aqueducts	18
The longest at Rochester, across the	
Genessee River, is	804 feet.
The next across the Mohawk River, is .	748 "
And the third longest, at the Little Falls	
on ditto, is	170 "

FALLS OF NIAGARA.

Extent of the Horse	-shoe H	Fall, o	n the l	Bri-	Feet.
tish side .		•			2,100
Breadth of Goat Isla	nd, bet	ween	it and	the	
American Fall					980
American Falls in br	eadth				1140
em 1 1 1				-	
The whole extent		•	•	•	4,220
or full three-qua	arters o	fam	ile.	-	

Height o Height o Extent o Fall, fr Rock Height o tain H. The estim over th cubic minute Depth of as they Breadth o

VIZ. THE

Ontario . Erie . Huron . Superior Of thes been calcuthe high t ditto. La and 566 f Ontario is Rivers.

Lake Supe river, th

FALLS OF NIAGARA.

263

. 1170

	reet.
Height of the Horse-shoe Fall	150
Height of the American Falls	168
Extent of the cave beneath the Horse-shoe	
Fall, from the outside, to the Termination	
Rock	153
Height of the cave is estimated by Cap-	
tain Hall at	100
The estimated quantity of water discharged	
over the falls, is calculated at 18,524,000	
cubic feet, or 113,510,000 gallons per	
minute.	
Depth of the river above the Falls, as near	
as they can be approached, about	200

THE GREAT LAKES.

Breadth of the river at the ferry

VIZ. THE			Great	Miles.	th.	Great	est Bread Miles.	t h .	Av	erage	Depth Feet
Ontario	•			180			40				500
Erie		•		270			80				200
Huron	•			250			100				900
Superior	r			36 0			140				900

Of these, the surface of the Lake Superior has been calculated to be 1048 feet above the level of the high tide of the sea, Lake Huron 570 feet above ditto. Lake Erie is 330 feet above Lake Ontario, and 566 feet above the Hudson at Albany. The Ontario is 218 feet above the St. Lawrence, at Three Rivers.

THE ST. LAWRENCE.

Lake Superior, being the real head of this great river, the distance from Cape Chat-which

ear ew

es .

t.

Ł.

THE CANALS.

is 100 miles above Cape Rosier, where its mouth may, in reality, be deemed to commence—to the head of that lake, is calculated to be not less than		Miles.
mence—to the head of that lake, is calculated to be not less than	is 100 miles above Cape Rosier, where its	
mence—to the head of that lake, is calculated to be not less than	mouth may, in reality, be deemed to com-	
to be not less than		
Breadth of the mouth of the river at Cape Rosier		2120
Rosier . . . 80 Breadth at Cape Chat . . 40 Breadth at Kamarouska, where its waters are perfectly fresh, and its average depth twelve fathoms . . 40 Breadth at Kamarouska, where its waters are perfectly fresh, and its average depth twelve fathoms . . 20 THE WELLAND CANAL, Miles. Feet. Uniting Lakes Erie and Ontario to avoid the falls of the Niagara, in Upper Canada, is in length, about . </td <td></td> <td>2120</td>		2120
Breadth at Cape Chat	Breadth of the mouth of the river at Cape	
Breadth at Kamarouska, where its waters are perfectly fresh, and its average depth twelve fathoms	Rosier	80
perfectly fresh, and its average depth twelve fathoms	Breadth at Cape Chat	40
perfectly fresh, and its average depth twelve fathoms	Breadth at Kamarouska, where its waters are	
fathoms		
THE WELLAND CANAL, Uniting Lakes Erie and Ontario to avoid the falls of the Niagara, in Upper Ca- nada, is in length, about		90
Uniting Lakes Erie and Ontario to avoid the falls of the Niagara, in Upper Ca- nada, is in length, about	lathoms	20
Uniting Lakes Erie and Ontario to avoid the falls of the Niagara, in Upper Ca- nada, is in length, about		
Uniting Lakes Erie and Ontario to avoid the falls of the Niagara, in Upper Ca- nada, is in length, about	THE WELLAND CANAL,	
Uniting Lakes Erie and Ontario to avoid the falls of the Niagara, in Upper Ca- nada, is in length, about	Milez	Feet
the falls of the Niagara, in Upper Ca- nada, is in length, about		reet.
nada, is in length, about		
Level of Lake Erie above Lake Ontario, which is descended here by 37 locks. — 330 Length of the locks, their breadth being 22 feet		0
which is descended here by 37 locks. — 330 Length of the locks, their breadth being 22 feet	nada, is in length, about 42	0
which is descended here by 37 locks. — 330 Length of the locks, their breadth being 22 feet	Level of Lake Erie above Lake Ontario,	
Length of the locks, their breadth being 22 feet		330
22 feet	-	
Width of the canal at the surface of the		100
		100
	Width of the canal at the surface of the	
water	water	56
Width at the bottom	Width at the bottom	26
Depth of water $-8\frac{1}{2}$	Depth of water	81
Anticipated cost of the whole when	•	~

finished, 270,000l. sterling.

THE RIDEAU CANAL,

Between Kingston on the St. Lawrence, and By-Town on the Ottawa, is in length, inclusive of the numerous lakes and dams of which a great part of it is made up, Rideau Lake, about its centre, being 24 miles in length, and at a summ water feet, other Numbe , wide, Depth Numbe Calcula work *venue*

Runnin the rapid name pids, Carr not g of th Depth Width

From I Uppo the i pictu called Width Depth i Width Cost

THE CANALS.

265

0

5

48

5

28

Feet. Miles. summit level above the surface of the waters of the Ottawa on one side 283 feet, and those of Lake Ontario on the other side 154 feet . 135 Number of locks, 142 feet long by 33 wide, 47. Depth of water . Number of dams, 20. Calculated expense of this enormous work, payable out of the British revenue, above 500,000l. THE GRENVILLE CANAL, Running along the southern border of the Ottawa, for the avoiding of its rapids, and carried on in three sections, namely, opposite the Long Sault Rapids, the Chûte à Blondeau, and the

Carrillon Rapids; particulars of length not given, but the width at the surface of the water . Depth of water Width at bottom

LA CHINE CANAL,

From Montreal City to the village of		
Upper La Chine, along the side of		
the St. Lawrence, to avoid a most		
picturesque rapid, or rather cascade,		
called the Sault St. Louis : length about	8	0
Width at the surface of the water .		48
Depth of water	_	5
Width at bottom	_	28
Cost nearly amounting to 120,000/		

Cost nearly amounting to 130,000*l*.

2	1	20	

Miles.

80 40

Feet.

20

0

DISTANCES.

The following is a table, giving a comprehensive view of the distances of the different principal towns, from Quebec upwards through the lakes, and from each other, namely,—

*0							Miles.
* QU	EBE	c to th	e Town of Th	ree	Rivers direct.	, .	9 0
• •	and	from	Three Rivers	to	MONTREAL	9 0	180
• •		• • •	Montreal		CORNWALL	78	258
• •			Cornwall		Prescott	49	307
• •	• •	••	Prescott		BROCKVILLE	12	319
• •			Brockville		KINGSTON	50	369
•••		•••	Kingston		Bellville	56	425
• •			Bellville		Port Hope	50	475
•••			Port Hope		YORK .	60	535
••		••	York		DUNDAS	45	580
• •			Dundas		NIAGARA	54	. 634
• •		••	Niagara	(Fort Erie	33	. 667

Thus, from Quebec to York, with these stoppages, is 535 miles, and going round by these towns at the head of Burlington Bay, would make the distance sailed 634 miles, before the vessel reached Niagara; whereas, to proceed direct from Quebec to Niagara, the distance would be no more than 565 miles; and even to cross the Lake, a distance of 36 miles, after reaching York, this number being added to the 535 miles, would only make this distance, taking this round about 571 miles.

* These distances are taken part from the Canada Company's tables, on their Map, as considered the most authentic. Again, road calle banks of it is the n province,

York to

... and fi Conside we shall a Montreal and By-To Montreal

. .

Thus Hu 304 miles f With re

. . and fro

travelling, ticularly w much of it bad; and ti

UPPER CANADA.

Again, taking the land route from York, along the road called Dundas Street, to Amherstburg, on the banks of the Detroit River, the most considerable, as it is the most westerly town in the upper part of the province, the intermediate distances will stand thus :---

YORK to		Miles.	Miles.
Dundas	and through Mill Creek dis	rect	42
and from	n Dundas . to GRAND RI	VER 21	63
	Grand River Oxford	. 40	103
	Oxford Chatham	. 69	172
	Chatham SANDWICH	60	232
•• •• ••	Sandwich AMHERSTE	urg18	250

Considering these statements of distances as useful, we shall add another on the Ottawa, begining at Montreal where it joins the St. Lawrence, up to Hull and By-Town.

MONTREAL TO	Miles.	Miles.
		21
and from St. Eustache to CHATHAM	27	48
Chatham PETITE NATION	N 42	90
Petite Nation . HULL .	34	124
Thus Hull, by adding 180 miles to 124	, is dis	stant
304 miles from Quebec.		

With respect to the quality of the roads for land travelling, considering the way they are made, particularly when the ground is soft and swampy, as much of it is, they must be, to an Englishman, very bad; and thus are universally described as exceedingly

sive vns, rom

Miles.

90 180 258 307 319 369 425 475 535 580 534 567 res. the nce ra; ıra, ind fter 35 his om-

ic.

TRAVELLING.

uneven, disagreeable, and shaking to the bones of those who proceed over them in the ordinary vehicles that are used in the inner parts of the country : though some say they can find them tolerable by use, and get accustomed to be occasionally capsized into a slough. Mactaggart describes them as 'infernal;' and Captain Hall, who travelled in summer along the side of the Ontario, in the interior, is scarcely less severe upon these 'horrible corduroy roads,' though the gratification he felt at the occasional sight of new and comfortable settlements in the forests, where he even met with houses surrounded by verandahs and flower-shrubs, and furnished inside with comfortable furniture, carpets, and piano-fortes*; together with occasional peeps of nature's beauty, which relieved the gloomy monotony of the woods, compensated, in some degree, for the tedious trouble and dislocating jolting of the journey †.

* North America, vol. i. p. 274, &c.

+ As the clearing and forming of roads makes no small part of the labour of the poorer colonist, we add, from Pickering, a practical man, the plan he took for this kind of work, in the neighbourhood of Port Talbot, where he was settled :---

'On first making roads through flat swampy places, logs are cut about ten or twelve feet long, laying them crosswise, side by side, through the above places, which as they are left round, and little or no dirt upon them, are abominably rough; but along the "street" they are getting them up, and ploughing the sides, and with a kind of large shovel, having a handle, (called a scraper,) and a yoke of oxen, the dirt is drawn into the centre and rounded, which is called "turnpiking." Four men and two yoke of oxen—one yoke and two men to plough, and the other to scrape, will do as much work in this way, where there are

It is fo to his set! importance weather c poses of t of the roa the spring cupation. is the gre sleighs, t modificat the cattle well inves joices in h defiance of in summ transacts when the

no obstruct the ordinar often done in that cas ever dug.'-

es of v ventry : v use, dinto rnal ;' g the y less lough fnew re he 3 and rtable with lieved ed, in ating

ll part ring, a in the

bgs are side by d, and along sides, illed a centre nd two e other ere are ROADS.

It is for this reason that water-carriage, convenient to his settlement, is in all cases an advantage of such importance to the colonist, as well as that the hard weather of winter is universally chosen for the purposes of travelling. Besides the softness and badness of the roads, through great part of the warm season, the spring and summer being the seasons of busy occupation. Winter, when the snow is on the ground, is the great period for Canadian locomotion; then the sleighs, the traineaux, or the carioles,-all different modifications of the simple sledge,-are 'rigged,' the cattle are put to them, and the Canadian colonist, well invested with furs, buffalo robes, or bear-skins, rejoices in his snows like a Laplander, and setting forth in defiance of the frost, glides pleasantly over roads that in summer are impassable, visits all his friends, and transacts all his exterior business, and duly laments when the ice breaks up, and his beloved snow is gone.

no obstructions, as fifteen or twenty men in the same time, by the ordinary way of digging. The bottoms of the canals are often done the same way, and always ploughed, I believe; and in that case shovelled into carts, or wheelbarrows, seldom or ever dug.'--Pickering, p. 68.

OF.

CLIMATE OF BOTH PROVINCES.

In all the inquiries that have been made regarding North America, and particularly the Canadas, in the view of Colonization, few points have been esteemed of more importance than the one of climate. This was naturally to be expected, as well from the observed peculiarities presented by the climate of the transatlantic countries, as from the known influence of the atmosphere, not only in favouring or retarding the productiveness of any soil, but in materially affecting the disposition to industry and enterprise in individuals, and in general the happiness as well as the duration of human life.

The general salubrity of the climate of Upper and Lower Canada is already sufficiently well known in this country, as well as the ordinary qualities that distinguish these regions, in respect of heat and cold, from England and other European countries at the same distance north of the equator. A clear and light atmosphere, which has an exhilarating effect upon the spirits,—cloudless skies and a dry air, fogs being in Canada almost entirely unknown,—hard and steady frosts in winter, strong heat in summer, and a delicious mildness in the pleasing period of autumnall make who have

What air, and and by n the clima vast a sur not at all other dist mums of greater h in the sar justly, per to health influence verted to, have not t same effec have in co of the Eu

Though course, or which circ remarkabl mate, or a of the Ca general en season of same degr tural labo

CLIMATE OF BOTH FROVINCES.

all make up a climate universally praised by those who have had long experience of it.

What the cause is of that vivid lightness of the air, and that beautiful clearness of sky both by day and by night, which is so agreeable a peculiarity in the climate of this country which vet presents so vast a surface of inland water, swamp, and forest, is not at all well known, no more than is the cause of its other distinguishing feature, namely, that the maximums of heat and of cold respectively are much greater here than in any of the European countries in the same latitude. Extremes of temperature are justly, perhaps, considered as in general unfavourable to health and the feeling of enjoyment, yet from the influence probably of the other peculiarity just adverted to, these extremes experienced in the Canadas, have not there, as appears from general testimony, the same effects upon the mind and body, as they would have in countries possessing a climate or atmosphere of the European character.

Though the inhabitants of this country are all, of course, originally from the old continents, the habits which circumstances have caused them to form, are remarkably well adapted to the differences of the climate, or at least to make them feel less the severity of the Canadian winter, which indeed, as they in general employ themselves, is hailed rather as the season of increased enjoyment, than dreaded as the same degree of cold would be in Europe. Agricultural labours being at this season suspended, the

ding 1 the med This rved isatthe the ting lals, tion and ı in that old. the and ffect logs and id a n---

CLIMATE

roads being hardened by the frost, and the rivers and lakes in general covered with ice, the *sleigh* or the cariole is got ready all over the country, and now riding abroad upon business or pleasure commences; visits are paid by friends or neighbours, opening both provinces to each other by a simultaneous movement; so that the season is, by this agreeable custom, often made to resemble rather a sort of busy jubilee than the period of dreary seclusion that we should otherwise suppose it. Wrapped in furs and warm clothing, and seated in their sleighs drawn by a single pair of horses, the farmer and his wife will travel over the snow sixty or seventy miles a day with but little fatigue; and what with the bracing clearness of the winter air, the cloudlessness of the skies, the picturesque appearance often exhibited by the ice-crystallized forests, the rapidity of the movement, and the great numbers of equipages and vehicles of all sorts to be met with on the ordinary roads, conveying persons similarly employed at this time of the year, this kind of pastime is universally represented as most agreeable. Thus in estimating the quality of a winter season, or the comparative merits presented by the Upper and Lower Provinces, the hardness of the winter weather and its duration, for the convenience of travelling, are, by many, esteemed rather as advantages to be desired, than evils to be dreaded.

'It is generally conceived in England,' says Mr. Mactaggart, 'that the long spowy winter acts

against than this lover th sleighin mistress in anoth months use to tl and a roa that has consider which ha has less metal st used in centre of and for inexhaus ordinary season, a the habit The w

the warm and givin time bef electric : winds in at times,

OF BOTH PROVINCES.

against Canada: nothing can be farther wrong than this idea. The farmer requires it all; and the lover thinks it much too short, for it is only in the sleighing season that he has a chance of seeing his mistress.' 'Along the margin of the lakes,' he adds, in another place, ' the snow does not lie above three months in the year. The snow is of considerable use to the farmer; it forms a covering for his crops, and a road to market. A farm in a tract of country that has five months, sleighing snow in the year, is considered to be in a more favourable climate than that which has but three: it is generally more healthy, and has less mud and rain*.' Within doors, also, the metal stoves of Canadian manufacture, universally used in both provinces, which are placed in the centre of each apartment, and even in the passages; and for the feeding of which, the woods contain an inexhaustible supply of fuel, keep the houses at an ordinary temperature of 80° throughout the cold season, and by custom are found to answer well with the habits of the people.

The weather is very changeable, particularly in the warm season, the changes coming on suddenly, and giving no indication of the alteration a short time before they take place. Considering the electric activity of the atmosphere, however, the winds in either province are seldom severe, 'though at times,' they are said, by Mactaggart, to 'lay

* Three Years in Canada, vol. ii. p. 5.

T

ers and or the d now ences; g both ment; , often e than ierwise 1g, and pair of ver the t little of the pictue-crysand the ll sorts iveying e year, nted as quality its prees, the ion, for steemed ls to be

ays Mr. er acts

waste extensive belts of forest, perhaps twenty to thirty miles at a stretch, and from one-fourth to a whole mile in breadth.' Such an occurrence as this, if fairly represented, must have a remarkable effect in the woods: to see the lofty timber of the forest laid down in a stripe, like corn in harvest. But though

down in a stripe, like corn in harvest. But though blown down trees are often met with by travellers, we have not found the above statement confirmed by any other authority.

The periodical winds both in Upper and Lower Canada, we are informed, are the north-east, northwest, and south-west, which all have a considerable influence on the temperature of the atmosphere and the state of the weather. The south-west wind is the most prevalent, but it is generally moderate, and accompanied by clear skies; and the north-east and easterly winds usually bring with them continued rain in summer and snow in winter. The north-west is remarkable for its dryness and elasticity; and, by gathering an intense degree of frigor as it sweeps across the frozen plains and ice-bound hills in that quarter of the continent, invariably brings with it a perceptible degree of cold*. The meteoric and electric phenomena, frequently witnessed in both provinces, but particularly in Upper Canada, are often so remarkable, as to afford much room for scientific observation on the atmosphere of these countries. The admiration of the new settlers is at times greatly

* Bouchette, vol. i. p. 343.

excited by yet, in the companie over the appalling, consequer great lake with most we are fur much inte and more

* Not to vellers, we kindly furni he observed quoted, are himself with ' During o

much thund the chimney covered with never before a ball of elec the vessel; t would have *Potlux*. For to look at the The Captain standing the were never k be a repelling my return, 1 certain, as or

 $\mathbf{274}$

CLIMATE

OF BOTH PROVINCES.

275

nty to 1 to a s this, fect in st laid hough ellers, ed by

> Lower northlerable re and ind is te, and ist and ntinued th-west ; and, sweeps in that with it ic and th proften so ientific untries. greatly

excited by the grandeur of these electric appearances; yet, in the shape of vivid and continuous lightnings accompanied by loud bursts of thunder, rolling sublimely over the forests, they are not unfrequently terrific appalling, and are occasionally followed by serious consequences. It is on the open expanse of the great lakes, however, that such phenomena are seen with most effect; and, were this a proper place for it, we are furnished with materials upon this subject for much interesting narrative of what has been witnessed, and more of curious scientific speculation^{*}.

* Not to advert to the observations of the well-known travellers, we cannot resist adding a few facts, from documents kindly furnished us by Mr. Gould, whose own notes upon what he observed in the United States and the Canadas, formerly quoted, are full of pertinent and valuable remark. What he himself witnessed, on lake Ontario, he thus describes :--

'During one of my trips the weather was very stormy, with much thunder and rain. After an almost deluge of the latter, the chimney of the steam-vessel to windward was thickly covered with a white substance, which the Captain said he had never before observed. The storm continued, and towards night a ball of electric light appeared at each mast head, rocking with the vessel; they remained for many hours. In times of old it would have been considered a friendly visit from Castor and Pollux. For my own part, though frequently going on deck to look at the phenomenon, I did not think so well of the augury. The Captain, however, quieted us by declaring that, notwithstanding the large quantity of iron on board steam-vessels, they were never known to be struck by lightning; there seemed to be a repelling cause in the rarification of the air about it. Since my return, I find that the security of the Captain is not so certain, as one of the Rainsgate boats has been struck during

т 2

CLIMATE

Of late years, a comparison has popularly been made between the climate of the Upper and Lower Provinces, generally considerably to the disadvantage

the summer. The night being very dark and 'ugly, 'we came to anchor in a sheltered bay, and in about an hour afterwards, our friends disappeared from the mast heads. In the morning we sailed into Kingston harbour. We had been thirty-one hours on the passage, 180 miles, which I had previously done in less than twenty.'

The phenomena here described, however, is nothing compared to what was observed, in 1827, by Captain Bonnycastle, R. E., an account of which was given to the Literary and Historical Society of Quebec, and recorded in the first volume of the printed Transactions of the Society, with which we have been also favoured from the same quarter. The Captain states, that, at Kingston in Upper Canada, in the August of that year, after an unusually brilliant exhibition of the Aurora Borealis, one night about eight o'clock, an arch of increasing brightness began to form, under Arcturus, extending to the Pleiades,---its altitude rising to the highest part of the body of Ursa Major,-until nearly by nine it had ' formed a broad and highly magnificent arch of pale white light, which spanned a third part of the horizon. It was now like a heavenly bow of luminous white vapour, through which the larger stars of the constellations were very visible; nor did its grandeur or its light diminish when the moon, slowly emerging from the extremity of its south-eastern limb, showed a deep yellow disk through its splendid veil. At half-past eight, the true Aurora became suddenly apparent-then, on the south-east, arose, from the lower boundary of the sky, a rod of the same white light which, enlarging its dimensions very slowly, pointed to, and at length reached, the Milky Way at the northern cross, and after shooting through the galaxy with a stately and somewhat stealing pace slowly vanished.' At this time the vast expanse of the tranquil waters of lake Ontario, with the distant dock-yards of the town

of the latt of emigr advantag claim a

of Kingste deep gloor presented a On anot Lawrence, alarmed m surface of Suddenly, two shores tranquillity became int sea of fire, land abrea but the m watch, cou were seen | about in 1 tion and ; very boom: reflection, on the Car light adhe phenomena returned m tain tries to any referei phosphoric fish, or oth over the su A strang regions, we

OF BOTH PROVINCES.

y been Lower vantage

e came to ards, our rning we ne hours e in less

ng cominycastle, and Hist volume which we e Captain August of ne Aurora ncreasing ng to the ne body of broad and spanned a ly bow of tars of the or its light extremity k through ra became , from the ght which, l at length er shooting aling pace he tranquil of the town of the latter, which has served greatly to affect the tide of emigration, by neutralising the temptation of the advantages, which might otherwise have served to claim a preference for the more frontier part of the

of Kingston, were seen like day, which, contrasting with the deep gloom of the forest and the brilliancy of the heavens, presented a scene the most awfully striking.

On another occasion, when sailing up from the Gulf of St. Lawrence, the Captain was called up in the night by the alarmed men, upon their witnessing a brilliant light on the surface of the sea, which hovered on the lee-bow of the ship. Suddenly, the stream of light spread over the sea, between the two shores, and the waves, which before had rolled in tardy tranquillity, now became much agitated. While the sky above became intensely obscure, the waters around appeared one blazing sea of fire, by the light of which the dark frowping brows of the land abreast could not only be clearly seen beyond the flame, but the minutest object on deck, or figure on the Captain's watch, could be seen by it, and even the large fish in the sea, were seen by the tortuous lines of darting light, to swim rapidly about in large numbers, as if in the most dreadful consternation and alarm. The sailors stood aghast with terror; the very booms and yards of the ship, seemed lighted up with the reflection, as if gas-lights burned immediately under them, and on the Captain drawing up a bucket of the sea water, the same light adhered to it even when stirred by the hand. These phenomena gradually disappeared with the break of day, but returned more or less for several succeeding nights. The Captain tries to account for these remarkable appearances, not by any reference to the atmosphere, but, by attributing them to a phosphoric origin, formed from some concentrated exuvize of fish, or other secretion of the finny tribes, suddenly spreading over the surface of the sea.

A strange and alarming phenomenon has been seen in these regions, well known to many by the name of the dark days of

colony. As this comparison has in general been made with a very imperfect knowledge of the real state of the case, no further summary of the latest statements and opinions upon this subject seems here to be required.

In the Lower Province, or rather in the countries in the vicinity of Quebec, the actual winter usually commences about the 25th of November, and the land continues under the dominion of ice and snow

Canada, which occurred in October of 1785, and in July of 1814. On these strange appearances, there are several interesting notes communicated to the aforesaid Society, by the Honourable Chief Justice Sewell, the president, and printed also in its Transactions, vol. ii. p. 230. These appearances consisted chiefly of a dismal darkness at noon-day, so that as an eye-witness expressed himself, Jamais nuit ne fut plus obscur. These periods of total darkness, occurring in the middle of the day, continued about ten minutes each time, and were frequently repeated, at twelve, two, three, four, and five o'clock; the intervals being partially relieved by vast masses of clouds, streaked with yellow, driving athwart the darkened sky, accompanied by sudden gusts of winds, with much lightning, thunder, and rain. Meantime, the water that fell from the clouds was extremely black, and in the case of the one in 1814, ashes and black powder fell from the atmosphere, in partial showers, on the shores of Kamouraska. In this latter case, though the time of the year was July, when the sun could be seen, it appeared of a bright blood colour. These appearances, have also been supposed not to be chargeable upon the atmosphere, but to arise either from the conflagration of a forest, or the eruption of some unknown volcano. The latter of these suppositions seems the most tenable, it being the report of the wandering Indians, that a volcano exists somewhere in the unexplored wilds of the Labrador territory.

for five followin the sno tions be higher 1 this peri a fortnig duration liable to less sho south. seems t sleighin criterion is nearl scarcely which t and that Upper surprisii to the gives t length (cutting for redomesti To tl servatio these p

278

CLIMATE

OF BOTH PROVINCES.

l been ie real latest seems

untries usually nd the d snow

July of eral in-, by the printed earances o that as s obscur. le of the equently the instreaked anied by and rain. xtremely id black , on the e time of beared of lso been , but to eruption positions andering red wilds

for five months, that is, till about the 25th of the following April. Now the ice begins to break up, the snows are dissipated, and agricultural operations begin to be resumed. At Montreal, 180 miles higher up, nearly a month may be substracted from this period, that is, a fortnight at the beginning, and a fortnight or more, at the end of the season. The duration of winter in the Upper Province is not so liable to a general rule, and the season is more or less shortened as the traveller proceeds west and south. Upon the whole, however, the best opinion seems to conclude*, that if the duration of the sleighing season, or of the hard frost, be taken as a criterion, its average time, in the Lower Province, is nearly five months, while in Upper Canada it scarcely lasts two. Considering the pleasure with which the Canadians look forward to this season, and that the extremes of it are frequently, in the Upper Province, wet and stormy, it will not appear surprising, that many should prefer the long winter to the shorter, both for the greater opportunities it gives the farmer for pleasant travelling, but for the length of time afforded him for threshing his corn, cutting and drawing his fuel, gathering his materials for repairing his fences, and manufacturing his domestic woollens and linens.

To the subjects of climate, and meteorological observation, for which the phenomena occurring in these provinces, afford most interesting matter, the

* Bouchette, vol. i. p. 343, &c.

CLIMATE

Scientific Societies established in Quebec and Montreal have lately given considerable attention, and various tables have been made out, besides a particular one which will be found copied into Mr. Talbot's book. The one most to our purpose, however, as giving comprehensive view of the comparative temperature of the two provinces, we give from Bouchette, although taken as far back as 1820.

Table showing the Highest, Lowest, and Mean Temperature of each Month, in Upper and Lower Canada, during the Year 1820. Latitude about 42° North, in Upper Canada, and Latitude 45° North, or thereabouts, in Lower Canada.

				E.	
	Thern	nometer	-Fahre	enheit.	
Upper Canada.			Lower Canada.		
Maxi- n.um.	Mini- mum.	Mean.	Maxi- mum.	Mini- mum.	Mean.
48	_20	18.17	33	_23	11.14
50	8 -	23.87	40	-29	10.69
52	0	26.94	47	_26	12.13
83	40	59.70	81	9	48.91
92	40	67.32	92	30	67.84
97	57	77.51	95	55	76.34
103	60	81.37	103	62	82.23
99	55	73.24	100	58	74.7
92	33	64.45	90	30	59.16
74	28	48.	55	9	32.24
54	10	34.53	40	_13	17.44
41	2	25.43	43	_21	11.94
73.8	25.72	48.37	68.25	11.75	42.1
	-011				
99.66	57.33	77.37	99.33	58.33	77.54
46.33	-4.67	22.49	38.66	-24.33	11.25
	Maxi- n.um. 48 50 52 83 92 97 103 99 92 74 54 41 73. 8 99.66	UPPER CAN Maxi- n.um. Mini- mum. 48 -20 50 8 52 0 83 40 92 40 97 57 103 60 99 55 92 33 74 28 54 10 41 2 73. 8 25.72 99.66 57.33	UPPER CANADA. Maxi- num. Mini- mum. Mean. 48 -20 18.17 50 8 23.87 52 0 26.94 83 40 59.70 92 40 67.32 97 57 77.51 103 60 81.37 99 55 73.24 92 33 64.45 74 28 48. 54 10 34.53 41 2 25.43 73. 8 25.72 48.37	$\begin{array}{c c c c c c c c c c c c c c c c c c c $	$\begin{array}{c c c c c c c c c c c c c c c c c c c $

3

The ch and climate of the co an epide frequently debilitatin consists o order, ar air, perha country, the seclu ing the g certain s lake feve of media shade of : ing indiv returning panied w coming f appearan effect, ho diseases seem to prudent e * Upon

fore quote Autumn c western pa country, su

OF BOTH PROVINCES.

3

ontreal various ar one book. giving erature te, al-

n Tem-Lower about ntitude a.

Mean.			
1 1 4 6 7 8 7 5 3	$ \begin{array}{c} 1 \\ 0 \\ 2 \\ 8 \\ 7 \\ 6 \\ 2 \\ 4 \\ 9 \\ 2 \end{array} $.6 .1 .9 .8 .3 .2 .7 .1	9 3 1 4 4 3 6 4
1	7	.4	4
4	2	•	1
7	7	. 5	4
1	1	. 2	5

The chief fact, however, upon the subject of health and climate, that will commend itself to the interest of the colonizer, in either province, is, that there is an epidemic disease known in these countries, which frequently alarms the emigrant from Europe by its debilitating or fatal effects. This disease, in general, consists of those various modifications of bilious disorder, and aguish intermittant, which, carried by the air, perhaps, from the extensive swamps of the Genessee country, and other parts of the states, and fixing upon the secluded inhabitants of the low grounds, bordering the great lakes, commits considerable ravages, at certain seasons, under the common name of the lake fever. By no means well known to professors of medicine, this disorder seems to assume every shade of mildness or malignity; in some cases attacking individuals in a form little to be dreaded, and returning several times upon the same person, accompanied with no great suffering; in other cases becoming fatal in a few hours, and assuming the worst appearances of the tropical epidemics. This last effect, however, but seldom takes place; and of the diseases considered peculiar to this region, which seem to be caused much by the marshy effluvia, imprudent exposure, and the drinking of bad water *, the

* Upon this subject, we are favoured by Mr. Gould, before quoted, with the following original notice: 'In the Autumn of this year (1828),' says he, 'the whole of the western parts of the State of New York, and the Genessee country, suffered dreadfully from fever, as well as many parts

CLIMATE

accounts are so various, that some go so far as to say, in reference particularly to the various modifications of ague and dysentery, which occasionally are to be seen on the borders of the lakes, that Canada is hardly

of Upper Canada; it was called variously—intermittent fever, bilious fever, lake fever &c., &c. For my own part, from what I have heard of it (for, as to what I have seen, my ignorance of medicine would not assist me) I should really imagine it to be the same as the yellow fever, but less malignant, being modified by climate. In subsiding, it left the patients suffering grievously under fever and ague; in many instances it was necessary to bury those who died instantly, the bodies becoming putrid. Sulphate of quinine, in doses of one grain, has supplanted every other remedy, and as a preventive, Cayenne pepper, taken in-large quantities as a condiment, is used.

"This fever does not appear to be so common to the forest, in newly-cleared lands, the first season, as for several years afterwards; during which, the exhalations from a rich soil, composed of vegetable matter, in various states of decomposition, to a considerable depth, drawn up by the hot sun of this climate, and prevented by the flatness of the country, and the surrounding high forest, from being dissipated by strong currents of air, aggravate the evil; till at length, it would seem that nearly the whole of this offending matter is exhaled, during which time, the forest, from being more opened, admits air, and the progress of civilization, has drained much of the surface waters. In Lower Canada, where the country is denuded of wood, and the richness of the surface soil, almost worn out, these fevers are unknown. In some parts of the country, which were affected in August last, it continued till the beginning of December, when the season, being unusually open, an opportunity was offered for getting on with ploughing, which the sickness had prevented at the usual period. I was in the neighbourhood of the Rideau Lake, in Upper Canada, when the lake fever was breaking out, and observed so health seems how the whole tion at le England partially fitfully retion towa eases of

a close, fis upon the lu rapidity wi generally co and its gre unusual he northern co surface of a the sun.] Some of t upon the passage do was said th and when a soon have channels. in the Tha water suffe muddy bott that fevers engineers s to be prove the keepin London B and other fever and a

OF BOTH PROVINCES.

a to say, ications re to be s hardly ent fever, from what ignorance gine it to nt, being suffering it was nebecoming has sup-, Cayenne a used.

the forest, eral years rich soil, decompoot sun of untry, and by strong ould seem exhaled, ed, admits ich of the ntry is deoil, almost irts of the tinued till unusually h ploughal period. in Upper d observed so healthy a country as England. The difference seems however to be, that while the climate is, upon the whole, fully more favourable, if not to the duration at least to the enjoyment, of life, than that of England; the few diseases that are incident to a partially cleared country, all excepting the mild and fitfully returning ague, are more rapid, in their operation towards fatality or cure, than the ordinary diseases of European countries. In respect of compa-

a close, fishy smell arising from the water, having an effect upon the lungs;—I have been told this is usually the case. The rapidity with which a district is affected is astonishing; it generally comes on at the period when the waters are lowest; and its greater prevalence this summer, was attributable to the unusual height of all the lakes and rivers throughout this northern continent, thereby on its retiring, leaving an immense surface of decayed vegetable matter exposed to the influence of the sun. There is no recollection of the waters being so high. Some of the American wise men of the west, calculated upon the waters of the great lakes forcing to themselves a passage down the Mississippi, instead of the St. Lawrence; it was said that a farther rise of nine feet would have effected it, and when once commenced, the soft soil of that district would soon have worked low enough to have perpetuated the new channels. It has often struck me, that when the obstructions in the Thames at London Bridge shall be removed, and the water suffered to flow down with the tide, so much of the muddy bottom of the river will be exposed to the summer sun, that fevers may be engendered in London: I am aware that engineers say that the river will then scour itself; this remains to be proved. We do know, that since the fire of London, and the keeping back the water by sluices, and waterworks at London Bridge, that London has been free from the plague and other epidemics, and is perhaps at this time, as free from fever and ague, as any town in Great Britain.'

2,83

CLIMATE

rison of climate between the two provinces, however, whatever may be the malignancy or amount of the lake fever, it is agreed, on all hands, that it is entirely confined to Upper Canada; and if the winter is longer and fully more rigorous in the Lower Province, the latter is entirely exempted from this scourging epidemic.

There is another fact deserving of attention, in reference to the climate of the Upper Province, which seems remarkably to illustrate the usual compensations of nature;---to wit, that on the borders of the great lakes, where the inhabitants are liable to the visitations of the ague, the weather is, in general, mild, and the snow lies but short on the ground in winter; while, inland, where the people are more exempt from any epidemic, it is nearly as cold in winter as in Lower Canada. It is a common opinion, arguing à priori, that the gradual clearing of the land and opening of the forests, will, in the same proportion, tend to the amelioration of the climate of both provinces, in the cold season of the year. This opinion is confirmed, as we are told by Bouchette, by the reports of the oldest inhabitants of the Lower Province, of what they themselves have observed. From observations, however, made by the thermometer for a series of years, which may be seen at large in that author's work, this opinion does not seem to be sanctioned by the test of science; and engineer Mactaggart, who has written very fully on the subject, asserts that the extremes of heat and cold are felt to be more severe in the cleared than in the uncleared districts; and that,

at Quebe freezes in some day to live.' tunities o nadas, is hypotheti rays, not the marsh earth, wh months, winter, to adducing of land up settlemen vince*. be found change, make the often asse dency of of the ma vantage We ha by a wisł field of 1 merits of upon th That in perhaps,

 $\mathbf{284}$

OF BOTH PROVINCES.

owever, the lake ely coniger and ne latter emic.

1, in ree, which npensa-'s of the to the general, round in re more cold in opinion, the land proporof both opinion the rerovince. n obserr a series author's ioned by art, who that the re severe and that,

at Quebec and Montreal the mercury frequently freezes in winter, ' while the summers are so hot, for some days, that it is a wonder how animals contrive to live.' Mr. Talbot, however, who had great opportunities of observing, and travelled much in the Canadas, is of quite a different opinion, arguing first hypothetically from the known influence of the sun's rays, not only in heating the atmosphere and drying the marshes, as the lands get cleared, but enabling the earth, which imbibes caloric through the summer months, and, of course, gives it out gradually in winter, to aid in equalizing the temperature; and then adducing many instances of the effects of the clearing of land upon temperature and health in his father's settlement, and many other parts of the Upper Province*. Whether, from all the facts adduced, it may be found that the human system itself undergoes a change, when transplanted to these regions, so as to make the extremes of climate less felt or regarded, as is often asserted, it seems to us quite likely that the tendency of the removal of the forests, and the draining of the marshes is, in every point of view, to the advantage of future settlers.

We have been led into these extended statements, by a wish to enable the emigrant to decide, as to the field of his proposed future exertions, between the merits of the Upper and Lower Provinces of Canada, upon the important point of comparative climate. That in respect of climate, the Upper Province is, perhaps, the more agreeable to Europeans in general,

* Vol. i. p. 341.

CLIMATE OF BOTH PROVINCES.

may fairly be concluded ; but that the Lower Province is the more healthful of the two, seems without a question*. It now only remains to inform the emigrant what parts of the Upper Province are allowed to be most liable to aguish disorders. These are said chiefly to prevail in the low-lying lands about the Bay of Quinté, as also in and near that 'infernal place,' as Mactaggart calls it, known by the name of the Cranberry Marshes, which lies between the Rideau Lake and Lake Ontario, through which the southern end of the Rideau Canal now directly passes. The fronter townships between the Bay of Quinté and the great inland sea, are said to be particularly unwholesome, as also the swampy lands to the east of Kingston, bordering the St. Lawrence. The neighbourhood of York, higher up the province, is said also to be by no means exempt from these complaints; but for more particular information upon local healthiness, the emigrant must obtain it, to use the American phrase, as he 'gets along.'

* 'Fully aware of the superior healthiness of the Lower Province over the generality of the cultivable land in Upper Canada, the legislature determined upon ascertaining whether a sufficient quantity of land, fit for forming settlements, and of a quality equal to that in the Upper Province, did not exist in the rear of the old French seignioral grants, extending from their line to the foot of the mountains, &c., and several sums of money were placed at the disposal of his Excellency the Governor-in-chief, who nominated commissioners, fitted out exploring expeditions,' &c. &c. Vide Lieutenant Ingall's report of the Country between the rivers St. Maurice and Sauguenay: published in the Transactions of the Literary and Historical Society of Quebec, vol. ii. p. 217.

GENE

THE pursuit and that of tially differe requires to the first inst by any pret instead of p the Upper] emigrant ha tant, for his topographic that he ma tages held o this extensiv some previou which he sh the judicious tageous field

From the arrives in $C \epsilon$ in summer his commence

GENERAL CONSIDERATIONS FOR PROPOSED COLONISTS.

THE pursuits of the proposed colonizer in the Canadas, and that of the mere traveller or tourist, being essentially different, there is nothing in which the former requires to be more specially cautioned against, in the first instance, than suffering himself to be seduced. by any pretence, into lingering on the frontier cities, instead of proceeding at once into the interior, or to the Upper Province. It is for this reason, that the emigrant having some capital, will find it so important, for his main pursuit, to study previously the topographical sketches in the earlier part of this book; that he may have a clear idea of the specific advantages held out for settlers in the different districts of this extensive colony; and thus be enabled to form some previous judgment of the part of the country to which he should first betake himself, with a view to the judicious outlay of his money, and an advantageous field for his future exertions.

From the time of the year, at which the emigrant arrives in Canada,—namely, if he is fortunate, early in summer—every hour is precious, in the view of his commencing operations on his own account the

ovince a quesnigrant d to be e said ne Bay place, of the Rideau uthern The und the wholengston, 100d of be by out for hiness. perican

> ver Prooper Cahether a ind of a it in the om their sums of ney the out exeport of guenay: istorical

288

same year; for, he has his land to choose, a part of it to clear, his house to build, and his family to get settled in it, with various other preparatory business to transact, all before the winter commences. If his first object be merely employment, the sooner he gets up into the interior country, the better.

The sources from which lands are to be had or purchased, in either of the Canadas, may be in general comprehended under three heads, which, though simple in themselves, are each worthy of the attention of the enterprizing colonist. The first mode of purchase is direct from the Government; the second is from public land companies; and the third is from private individuals.

As to the first mode, Government, after first taking possession of these colonies, gradually gave away large 'grants' of the land to individuals, either as rewards for public services, or upon no other condition but their personal settlement or the clearing of a small portion of them, and the making of defined portions of roads, for the progressive improvement of the colony. As the lands, however, began to rise in value, they were next given away in lots of various sizes, upon the payment only of certain fees to the officers of Government. These fees becoming, by the progress of colonization, an object of importance to the local government, were, in the year 1819, for various assigned reasons, nearly doubled; but this becoming ultimately a subject of great complaint, the Government has since abandoned the system of fees,

and no same m The is from which he and the be estab the fron selves pu wholesal business. by openi improver convenie dealers in tion and these ci From the of individ limited, t public bc with their of time o can give, ciation, b advantage portant ur The Ca tion, sell 1 separate f:

art of it get setness to If his he gets

or purgeneral h simple ntion of burchase is from n private

st taking ve away either as er condiearing of ' defined ement of to rise in f various es to the ig, by the ortance to 9, for vat this belaint, the n of fees, and now dispose of the remaining lands in much the same manner as is done by companies or individuals.

The second mode of purchasing lands in Canada is from public bodies, such as the Canada Company. which holds large tracts of it in the Upper Province. and the British American Land Association, about to be established, which means to confine itself more to the frontier territory. These bodies having themselves purchased lands from Government, as it were by wholesale, and in the raw state, and making it their business, if we may so say, to manufacture the article. by opening up roads through it, and making general improvements, for the enhancing of its value and the convenience of colonization, afterwards act as retail dealers in it, and afford to emigrants all the information and encouragement which their own interests, in these circumstances, may be supposed to dictate. From these facts it would appear to be the interest of individuals, whose means and knowledge are both limited, to put themselves under the protection of public bodies, whose prosperity is clearly identified with their own; as, besides the indulgences, in respect of time of payment, which large retail dealers alone can give, emigrants, especially if they go out in association, by this mode of settling, purchase all the advantages of co-operation, so valuable in any important undertaking.

The Canada Company, now some years in operation, sell their lands to colonists, in detached lots or separate farms, of all sizes from 50 acres upwards,

U

and take the payment in the course of five years, by annual instalments of one-fifth part of the purchase money each year, with the colonial interest of six per cent. the first fifth being payable down, on getting what is called a location ticket for taking immediate possession. If this first instalment upon 100 acres or upwards is paid to the Company in Bishopsgate Street, London, or in Quebec or Montreal upon arrival there, the Company engage, for the present season, to convey the emigrant from either of those places, to York in the upper province, *free of expense*, as already stated.

The British American Land Company, now in process of formation, is to be conducted in the same manner as the existing Canada Company. Lower Canada, and particularly that part of it which lies on the south side of the St. Lawrence, is intended to be the scene of its earliest operations. But the views and principles upon which it has been formed are on a more extensive scale, inasmuch as the Company intends, according to the direction which the stream of emigration may take, to carry its operations into all the British American provinces and colonies.

As soon as it shall have been formed, and legalized by Act of Parliament and Charter, the Company intend to publish an account of their arrangements for persons intending to emigrate; both as to the remittance of their funds, and the public works which they intend to undertake. By the agreement of the Company with government, the one half of the pur-

chase 1 to be 1 provinc situated as it is ment (works] the sett in the r both a agents t As to from p most a capital. more or portions every st bargain tions ca the title well into This situated registry the title culty an Here much in that the

291

s, by chase ix per etting ediate acres osgate n arrint seathose of ex-

low in e same Lower lies on d to be e views are on mpany stream ons into es. galized ompany gements to the is which

it of the

the pur-

chase money which they are to pay for the lands is to be laid out on public works, in those parts of the provinces where the lands so purchased may be situated. It is important to notice this particularly, as it is among the earliest applications by government of a wise principle in colonization; public works being, in fact, the only true mode of promoting the settlement and prosperity of colonies. Of course in the prosecution of their objects the Company will, both at home and abroad, appoint the necessary agents to whom emigrants can applies for information.

As to the third mode of purchasing land, namely, from private individuals, this may perhaps be the most advisable for persons with some amount of capital, who may wish to buy it in quantity, and in more or less of a cleared state; as there are always portions for sale in all sorts of situations and in every stage of improvement. As this is a matter of bargain between individuals, no other general directions can be given than as applies to the validity of the title to be given—which the purchaser should look well into.

This will be a simple matter if the lands are situated in the Upper Province, as there a public registry is kept; but if in Lower Canada, where the title cannot be so easily ascertained, some difficulty and risk may in this case be incurred.

Here a matter requires to be stated, which is of much importance to all classes of emigrants, namely, that the office of the surveyor of the Upper Pro-

U 2

vince being situated in York, 540 miles from Quebec, the emigrant, on landing at the latter place, has no opportunity of making a choice between the lands of the two provinces without travelling all that distance into the interior, nor can he, unless an alteration has very lately taken place, obtain his title in ordinary cases even to lands in the near districts of Johnston or Bathurst, without undertaking this tedious and expensive journey.

In seeking to purchase land from individuals, the qualities, prices, and other advantages of particular portions of it, are continually made public by advertisement. But all proposed purchasers ought particularly to observe the notices of lands for sale, which he will find posted up in every inn and tavern as he travels along the roads in the interior; as there are few better modes of meeting with advantageous lots, and purchasing under satisfactory circumstances, than by due attention to the offers thus made to the passing traveller.

As to these three modes of purchasing, it is to be observed generally, that those applying for lands at public offices must expect to be subjected to those delays in completing their purchases, which, without any blame to those concerned, are inseparable perhaps from the management of extensive details and the necessary routine of office. There is this difference, however, in dealing direct with government, and with other public bodies, that, from the nature of the case, the atter can and do grant indulgences in regard to

time a from t necess adherii Emi intendi are in cleared for the unprac terms advant: authent with e Those market to pay the bus hood at around value o As to when p manage can onl never b any of written capabili general

293

time and mode of payment, which cannot be expected from the former; thus yielding occasionally to the necessities or circumstances of the colonist, though adhering also to a general principle.

Emigrants, having a capital of a few hundred pounds, intending to become colonists in any of the Canadas,* are in general advised rather to purchase lands partly cleared, and having upon them a house ready built for their families, than to go at once uninitiated and unpractised into the wilderness forest. As to the terms upon which lands are to be had with such advantages, these can only be learned with any authenticity on the spot, as prices of course vary with every enhancing or depreciating circumstance. Those who want good land, society, and a convenient market, must pay for them. Those who cannot afford to pay for these advantages, must, of course, go into the bush,-perhaps into a rather remote neighbourhood at first,—until the progress of settlement gather around him neighbours, and gradually enhance the value of his own property.

As to the mode of judging of land, of clearing it when purchased, and the numerous details of farming management, as these and all other practical matters can only be properly learned on the spot, and can never be taught by books, we abstain from offering any of the matter before us which individuals have written upon such subjects. With regard also to the capabilities of the soil of both Canadas, to state generally that it will, by cultivation, produce all the

* See paper, I, Appendix.

ebec, is no ds of tance ation inary nston d ex-

s, the icular y adought r sale, tavern there igeous ances, to the

to be nds at those vithout erhaps nd the erence, nd with e case, ard to

profitable vegetables known in England, and that in abundance, by proper management, will perhaps be sufficient for practical men. The settler knows that after he has cleared his land of the mere 'bush,' that had hitherto kept from it the rays of the sun, the first effect of the upper richness of the soil, is diminished in surface produce by the stumps of the trees remaining in the ground; and that afterwards, by the time these stumps have rotted out, what is gained by this extension of surface, is in general lost by a proportionate exhaustion of that vegetable richness. He also knows that horned cattle are easily fed in the woods, and that hogs, in particular, are a most profitable stock for the poor man; but that, in a forest, country sheep, or even horses, cannot be introduced with advantage but by slow degrees, as the land is cleared. The English farmer also, when he goes to Canada, at once observes, that agriculture there is as yet practised in the rudest manner; while, on the other hand, experienced colonists universally say, that it would be better for the emigrant to go out totally ignorant of farming, than to bring with him English ideas upon the subject, and attempt to apply them to the soil and circumstances of this new country.

Before however entirely dismissing this branch of the emigrant's enquiries, there are two vegetable productions partly cultivated in the Canadas, which have been much spoken of in England, as hereafter to become important as export commodities, namely hemp and tobacco, and regarding which it may be therefore necessary to say a few words. Of the

former lation ; has ne the so ascerta of this mills b by the be ove parts (to sucl in the should capabi ascerta of, it such c mercha

Upc and ca from v deeme were g ing dc being 1830 l Georg state having

nat in

ps be

that

' that

, the

dimi-

trees

by the

ed by

pro-

hness.

in the

profit-

forest,

oduced

and is

oes to

e is as on the

y say,

go out

h him

apply

ountry.

nch of

le pro-

h have

fter to

namely

nay be Of the

former there is certainly a wide field open for speculation; yet as an article for general commerce, hemp has never yet been raised, though the capability of the soil to produce it, of the best quality, has been ascertained. The chief impediment to the production of this article is the price of labour, or the want of mills by which it may be prepared for market. But, by the introduction of capital, these obstacles may be overcome. Of the latter article, in the western parts of Upper Canada, it has already been cultivated to such an extent, as to be now of some importance in the exports of the province. Still, however, it should be always borne in mind, that the agricultural capabilities of the province have only yet been ascertained, and when hemp and tobacco are spoken of, it must not be supposed that they are raised in such quantities as to be an important object with merchants.

Upon various other points relating to the state and capabilities of the Canadas, we had collected from various sources such further information as we deemed interesting to the intending colonist. As we were going to press with them, however, the following document was issued from the Colonial Office, being the Report of Mr. Richards, who had in April 1830 been appointed, under the secretaryship of Sir George Murray, a Commissioner of Inquiry into the state of the North American Provinces; and who, having, in consequence, visited these provinces in the

course of that year, presented his Report addressed to Lord Goderich, which the House of Commons ordered to be printed on the 30th of March last. As this valuable document contains the latest information regarding the colonies, and gives all that we would have offered in a form of official authenticity, we print it entire, only omitting some preliminary matter, and the notice of those provinces which do not come within the scope of our subject.

Copy of the Report of Mr. Richards to the Colonial Secretary, respecting the waste lands in Canada, and Emigration.

Howick.

Colonial Department, Downing Street, 12th March, 1832.

UPPER CANADA.

(Signed,)

My first journey was from York to Newmarket, and the landing upon the Holland River, which we descended to Lake Simcoe, and went about six miles upon the lake, or 50 miles north of York. The road along which we passed, called Young Street, is one of the parallel roads originally laid out in the township, and it has the appearance of a street, as the houses generally face each other upon a straight road, of even width, and are mostly a quarter of a mile apart. The cross-roads are inferior, and all at right angles; so that there are no small groups of houses formed by the concurrence of roads, which are the natural seeds of villages and towns.

The v found al in good wheat ge by the lo wheat ar There from sor old: a about 30 street. average Lake Si bushels 1 the resid flour to n favourabl looked w inferior q where the the same without in that the f: plateau: 1 feet above road prese mile to a crossing i passable (waggon-le

UPPER CANADA.

essed mons last. inforat we ticity, inary lo not

Colols in

CK.

arket, h we miles road one of nship, iouses ad, of apart. igles; ormed atural The whole province is laid out in this way. We found about three-fourths of these lots occupied, and in good order, for their sort of agriculture; fields of wheat generally from 15 to 30 acres. Sometimes, by the lots adjoining each other, 50 or 60 acres of wheat are seen together.

There was a settlement of a species of Quakers, from some part of Pennsylvania, of about 30 years old; a very flourishing village, in the centre of about 300 acres cleared; but this was on a parallel street. We were told that 25 or 30 bushels was the average produce of wheat per acre. A man upon Lake Simcoe assured me that he once had 371 bushels from seven acres; and I was pointed out the residence of a farmer who sent 135 barrels of flour to market last year. The soil seemed peculiarly favourable to wheat, and the peas, flax, and barley all looked well. About one-fourth of the land was of inferior quality and unoccupied. Near Newmarket, where the land was best, grain had been sown upon the same ground for 15 or 16 years successively, without injury to it. Our ascent was so moderate, that the face of the country looked like an immense plateau; but the land's height must be some hundred feet above the lake. The strip of settlement on this road presented an interminable vista of from half a mile to a mile and a half wide; and the streams crossing it had formed such deep gullies as to be passable only at great expense. We met several waggon-loads of flour on their way to York.

The lots of 200 acres, partly improved and with buildings, sell from 500*l*. to 1,000*l*. currency. We saw one, with inferior buildings, which sold under the hammer last year for 675*l*. cash.

My next journey was to the western part of the province, by Burlington Bay and Hamilton; thence through Ancaster, Brantford, Simcoe, and the Long-Point country to Colonel Talbot's; thence to London upon the Thames, and back by a northern road to Brandtford; thence by Hamilton and the Dundas Street Road to York; making a distance, in the whole, of above 300 miles.

The canal at Burlington Bay was open, and we passed through it. At Hamilton, the county town of Gore district, is a handsome stone court-house. The town is well laid out and flourishing. After ascending the mountain (a continuation of the Queen's Town or Niagara ridge) about 250 feet high, the view to the north and north-west presents an uninterrupted level, like a sea horizon, and suggests the idea of the formation of this country as from the gradual subsiding of water from the bottom of some The soil is chiefly of alluvial deposit, with vast lake. less stone than I have ever seen elsewhere. Such is the general character of the country between the Lakes Huron, Erie, and Ontario; and only of inferior quality where swamps or the sandy principle predominates; in all other respects of as fine a quality of soil as any in America, or in the world.

On our road to Ancaster we passed the residence

of a farm acres eacl duce. and wheat an this distric that when 10,000 bi lington I shipped in crease $h\epsilon$ wheat inte the West vinces. dollar per or more, a to the farm wheat car bushel. At Bra young Mo credit to that they ; where abc Sundays. and Bible A large re dians upor

acres. So

their own

of Brandtf

UPPER CANADA.

d with We ler the

of the thence Longn Lonn road Dundas in the

and we town of :. The ascend-Queen's gh, the in uninrests the rom the of some sit, with Such is veen the finferior e predojuality of

esidence

of a farmer who had purchased 11 farms, of 200 acres each, with the proceeds of his agricultural produce, and had sold from 2,000 to 3,000 bushels of wheat annually. A gentleman who owns a mill in this district gave me the information, and assured me that when he came to it in 1824 there was not above 10,000 bushels of wheat shipped annually from Burlington Bay, and now they expect 150,000 to be shipped in the present year. This astonishing increase he attributes to the admission of colonial wheat into England at a low duty, and the confining the West India trade to the North American provinces. Before these changes, wheat sold at half a dollar per bushel, and since it has generally at a dollar or more, and he considers it a safe and good business to the farmer to pay 12 dollars per month wages, if wheat can be sold at three-quarters of a dollar per bushel.

At Brandtford we attended an examination of young Mohawk Indian scholars, who performed with credit to themselves and their clergyman, who says that they are regular in their attendance at church, where about 300 of the tribe usually assemble on Sundays. They showed me the communion plate and Bible presented by order of Queen Anne, 1710. A large reservation is made for them and other Indians upon the Grand River, of perhaps 50 or 60,000 acres. Some farms are under good cultivation in their own hands; others are let on leases. The site of Brandtford was just laid out in town lots, from

which they hoped to realize above 100,000 dollars. In fact their concerns are well managed, and the Lieutenant-Governor seems particularly careful of them.

From Simcoe to Otter Creek, and generally through the Long-Point country, the land appeared poor and sandy; but it is said to yield from 16 to 20 bushels of wheat on an average per acre; and that after two or three crops it was necessary to lay it down in grass.

From Otter Creek to Colonel Talbot's the land and crops were as fine as possible; the growth of the woods of the very first quality; black walnut abundant; new houses and barns either building or finished; good roads, in straight lines, the openings about a mile wide, &c. This is said to be the case all along the South Talbot Road to Sandwich, for about 150 miles, and that the North Talbot Road is nearly as long, so that Colonel Talbot must have made from 250 to 300 miles of road in all. He is rigid in the exaction of settling duties, and exhibits the best if not the only good roads in the province.

We found Colonel Talbot's house upon a beautiful commanding eminence of about 120 feet high, overlooking Lake Erie. Although his settlement was begun before the late war with America, it was then so much broken in upon that he did not restore it till 1817. He has located in the whole about 30,000 souls, or 6,000 families; he makes no reservations, but allows the settler to choose his lot where he pleases, k a dense p are laid o We sa cleared, s of the set 12 dollar dollars.

One ge of shelled grown wh land; tha acre; tha great crop one perso 100 sheav ably good from 100 threshed c is an Ag among otl before any A good western pa 1,000 to 1 per 100 lb At Port with whea From t good and

UPPER CANADA.

dollars. and the reful of

through oor and bushels fter two down in

the land th of the ut abunlding or openings e case all for about is nearly ve made s rigid in s the best

beautiful gh, overnent was was then tore it till t 30,000 ervations, where he pleases, by which he will secure all the advantages of a dense population. His crown and clergy reserves are laid out in large blocks.

We saw few settlers with less than 30 or 40 acres cleared, some with 100; this, however, is an old part of the settlement. The cost of clearing land is about 12 dollars per acre, and monthly wages about 12 dollars.

One gentleman assured me that he had 80 bushels of shelled corn to the average acre; that he had grown wheat 12 years in succession upon the same land; that his last crop averaged 30 bushels to the acre; that he considers 25 an average, and 40 a great crop: some reckon the yield by the sheaf, an d one person said he generally expects six bushels from 100 sheaves. That last year, which was a remarkably good yielding one, they got nine and a hal f from 100 sheaves; and that one of his neighbours threshed out $71\frac{1}{2}$ bushels from 650 sheaves. There is an Agricultural Society established here, which, among other premiums, offers one for the best road before any man's lot.

A good deal of tobacco is now grown in the western part of the province; the acre will give from 1,000 to 1,200 lbs., and it sold last year at six dollars per 100 lbs.

At Port Talbot they were loading a small vessel with wheat, to go through the Welland Canal.

From thence to London the country is equally good and well settled. The Thames is a quick, clear.

river, of about 25 or 30 yards wide, with a good bridge over it. The town is quite new, not containing above 40 or 50 houses, all of bright boards and shingles. The streets and gardens full of black stumps, &c. They were building a church, and had finished a handsome Gothic court-house, which must have been a costly work. The site of the town is fine and commanding.

Returning to Brandtford by the northern route, the country averaged rather better, as it was more springy, and better suited to grass, and the grain crops equally good; on this route we passed, in several places, through more than 20 miles of unsettled land, held by absentees, and never were worse roads anywhere. This shuts up the settled country completely, and the settlers must wait for sleighing to get their produce to market, and of course bear the loss of any intermediate fall of prices.

Above 700,000 acres were advertised for sale this year by the sheriff of the London district, and 100,000 actually sold; this was in consequence of a late law of the provincial Parliament to collect arrearages upon their tax on wild lands.

From Hamilton we returned to York, by the Dundas-street Road; here we found a different soil, more clayey and tenacious; the grain not so fine, but the grass excellent. This sort of soil in the spring of the year, when the frost is going out, is almost mellowed to decomposition, and the water wears it away most powerfully. We saw gullies from 50 to

100 feet long-con to go dov My ne borough, From (country, as usual, waggon : cost abo recently : was point in March small im of Indian wheat ; so to yield s of felled lishman v of two fu tact and Lake, an 20 miles hereafter of water : for settler market. dence is a upon it. relics of t

UPPER CANADA.

a good ontainds and f black nd had h must town is

ute, the pringy, equally places, nd, held nywhere. and the oduce to y inter-

sale this ict, and nce of a t arrear-

by the rent soil, fine, but he spring is almost wears it om 50 to 100 feet deep, which seem to have been worn by the long-continued action of the streams, and are unsafe to go down in carriages.

My next journey was to the Rice Lake, Peterborough, &c.

From Cobourg to the lake, through a well-watered country, undulating with pleasant swells, the wheat, as usual, particularly fine. We travelled in a light waggon at about six miles an hour, on a road which cost about one dollar per rod. Saw some farms recently sold, with improvements, to emigrants; one was pointed out, the possessor of which left England in March 1827, and he took his present farm with small improvements. He had growing about 15 acres of Indian corn, as fine as possible; about 15 acres of wheat; some in oats; three or four in grass; potatoes to yield some hundred bushels; and a fair proportion of felled land for his next crop. This was an Englishman with very slender means, except the labour of two full-grown sons; but his whole farm evinced tact and good management. We crossed the Rice Lake, and ascended the Otonabee River, for above 20 miles, to Peterborough; a fine river, which will hereafter be used by steam-boats, with a light draft of water : the land is generally good, and favourable for settlement, but may be considered as out of the market, by the ownership of absentees, whose residence is either unknown, or who set forbidding prices upon it. We saw a great many small openings, the relics of former sham settlements.

Peterborough is the settlement begun in 1825 by Mr. Robinson, who then superintended the emigration of some of the poorest classes from Cork, whom he located here, and lived with them above 12 months. The place is well selected at the head of navigation, and with mill-power to any extent; the soil is dry and gravelly, upon a terrace of about 20 feet above the river. The townships of Ops, Emily, Smith, Otonabee, &c. corner here; and nothing impedes its complete and brilliant success but the pressure of absentee ownership, as the number of vacant lots do not exceed 300. They have already a saw, flour and carding mills, distillery and tannery, in regular work; about 60 houses: 22 framed buildings of sundry kinds were erected within the last 11 months. They have a plan for a steam-boat on the lake, to cost about 2,000l., of which three-fourths is already subscribed.

The agent here thinks nearly 1,000 labourers (preferring young men) might find employment in this and the eastern part of the province.

He visited a gentleman near Cobourg, who attends particularly to the cultivation of hemp; he had sowed about 35 acres in different soils, sowing from 80 or 90 lbs. or about two bushels per acre; some, in a rich part of his garden, we saw eight and ten feet high; one field of about one and a half acres, about seven feet high, and in other places, generally from four and a half to seven feet. He was building a mill for bruising it.

From were go but the 1 out. TI all taken properly pass fror distance The B per Cana lutionary River Tro said can at much of recent lumberin 75 miles the shore fields of v orchards in long to from one I was i faithfulne involved i lature, in the origin tuate erro Next d at Ganan

UPPER CANADA.

305

825 by migrawhom nonths. gation, is dry t above Smith. edes its sure of lots do our and r work; sundry They to cost ady sub-

ers (pre-; in this

) attends id sowed im 80 or ime, in a ten feet es, about ally from ng a mill From Cobourg to the Bay of Quintè, the roads were good, the crops fair, the country well watered, but the land evidently weaker and apparently giving out. The last ten miles was through a wilderness, all taken up by military grants; but a reservation is properly made for the Crown, where the canal must pass from the Bay of Quintè to Presq' Isle. The distance is triffing and the land low.

The Bay of Quintè settlement is the oldest in Upper Canada, and was begun at the close of the revolutionary war. We crossed over to the mouth of the River Trent, which flows from the Rice Lake, and it is said can be made practicable for steam-boats, though at much expense; thence to Belleville, a neat village of recent date, but evidently addicted too much to lumbering. The whole distance to Kingston is about 75 miles and three-fourths along this beautiful bay, the shores of which are all settled, and exhibit large fields of wheat: the farm-houses frequently with good orchards; and the points of land on either side run in long tongues into the bay, so as to vary its width from one to ten miles.

I was informed that owing to the ignorance or unfaithfulness of the first surveyors, the inhabitants were involved in continual law-suits, and that the Legislature, in despair, had passed an Act to confirm all the original surveys; or, in other words, to perpetuate errors.

Next day we descended the St. Lawrence, stopped at Gananocqui, where are the best flour-mills in the

province; then at Brockville, a neat, thriving, new town, with several handsome stone houses, churches, court-house, &c., and about 1,500 souls. It is supported by a rich back country, of the Perth and other settlements. Thence to Prescott, &c.

While on the lakes, I understood there were, upon Lake Erie, about 100 sail of American small vessels, seven steam-boats, and eight sail of English small vessels; and upon Lake Ontario about 100 sail of English small vessels, seven steam-boats, 30 or 40 American small vessels, and two American steamboats.

The Welland Canal is now open, and in operation for vessels drawing seven and a half feet water, with its minimum width of 56 feet. It is 27 miles from lake to lake, but advantage being taken of the Rivers Chippewa and Niagara, the canal is only cut for sixteen miles and a half. There are 36 locks, which are 22 feet wide and 100 feet long. The deepest cutting is 56 feet, and the average of the deep cut for two miles is 40 feet. The difference of level between the two lakes is 330 feet.

In conjunction with the Welland, some observations on the Rideau Canal appear necessary; its primary object was as a war communication, but in a secondary point of view, as a peace one, its advantage will be found not only in floating produce and merchandize between the two provinces, free of connection or interruption on the American boundary, but as it opens a line of settlement to the north of it, by

which filled u of the 1 up the shoot Huron At E rapidly goes ti are in Town. and m from it. and 30(Detroit Very traordir one ind Mr. chusetts tawa ; him; s four far and assi he has pastura 18,2271 ings, & Commi 1824.)

UPPER CANADA.

y, new irches, is supl other

e, upon vessels, small sail of) or 40 steam-

eration er, with es from ? Rivers for six-;, which deepest ? cut for between

bbservaury; its but in a lvantage nd merconneclary, but of it, by which a number of townships, lately opened, may be filled up, and the population pushed along the centre of the province; and from its mouth another branch up the Ottawa, in a north-westerly direction, will shoot out, and ultimately extend itself to Lake Huron.

At By-Town, upon the Ottawa, the settlement is rapidly increasing. The steam-boat from Montreal goes twice a week. Townships north of this river are in request. Lumberers go 150 miles above By-Town. It has fewer rapids than the St. Lawrence, and might be made navigable some hundred miles from it. This will be the shortest route to the Huron, and 300 or 400 miles less to Penetanguishene than by Detroit, and all through our own territory.

Very near to By-Town there have been such extraordinary exertions in settling a new country by one individual, that I cannot pass them by unnoticed.

Mr. P. Wright came from Wooburn, in Massachusetts, in 1800, and took up lands upon the Ottawa; he brought capital, and 25 labourers with him; since which he has cleared 3,000 acres, owns four farms, employs 63 labourers and 33 mechanics and assistants, and makes 1,100 tons of hay annually; he has 756 acres in grain and roots, with stock and pasturage in proportion; his buildings are valued at 18,227*l*., and the sum total of his farms, stock, buildings, &c., at 57,068*l*. 15*s*. (See a Report of the Committee to the Legislature of Lower Canada, 1824.) And such has been the result of a conver-

x 2

sion from the wilderness in 24 years, when the land might be considered as without value; but this situation has possessed advantages of a very peculiar kind.

On examining the sales of the clergy reserves, I found that 13,000*l*. was the gross amount of one year's sales, averaging about 15*s*. the acre; and the reflection which naturally arises is, to what value this beautiful province might have been raised, under a more economical management of its land resources; and it would be unjust, both to the late and present governors, not to mention this in its proper light, and attribute the errors to the old administrations.

In all recent military grants, conditions of actual settlement are exacted, or lands proposed in rear of the surveyed townships; but I do not see how justice can be done to the province, without the establishment of a court of escheat, to recover lands where conditions of settlement have not been fulfilled; or by some legislative enactment to draw from the landowner such a proportion of local improvements in roads, &c., as the public good requires. I found at the Surveyorgeneral's Office, that 81,200 acres were assigned in lovalist and military grants, in 1828 and 1829, while at the same time only 17,650 acres were taken up by settlers; and if we suppose the settlement of a new country to proceed in this proportion, and reflect that two-sevenths are reserved for the Crown and clergy, and besides a certain portion that is always unimprovable, the burden of labour for unavoidable objects

such as r sidents, v pulation. At Pro upon the 4,000 ba power ea The w taken at formation nually.

In des Lower C and agric province compensa enjoy and to be rem in the Ger fresh wate and, in ur so frequer The ag most part the same f exhausted had not be been long

LOWER CANADA.

such as roads, bridges, &c., which is borne by the residents, will fall too heavily upon such a scanty population.

At Prescott we saw an uncommon large steam-boat upon the stocks, for Lake Ontario; she was to carry 4,000 barrels of flour, with two engines of 140 horse power each, and she was to be launched soon.

The whole population of Upper Canada may be taken at above 200,000; but I could not obtain information of the number of emigrants arriving annually.

LOWER CANADA.

In descending the St. Lawrence and entering Lower Canada, the difference in the crops, climate, and agriculture is striking, and all against the lower province; but the inhabitants consider themselves as compensated for their longer winter, in the health they enjoy and the purity of their atmosphere. It ought to be remarked, therefore, that in Upper Canada as in the Genessee country, and especially near bodies of fresh water, the fever and the ague is complained of; and, in unhealthy seasons, the autumnal bilious fever, so frequent in the middle parts of the United States.

The agriculture upon the St. Lawrence is for the most part upon the old French system, repeated upon the same fields without intermission, until they are quite exhausted; and if the valley through which it flows had not been very fertile, the inhabitants would have been long since driven back to the cultivation of new

land situculiar res, I

one d the e this der a rces: esent light, 18. ictual ar of istice ment ondisome owner , &c., evored in while up by new t that lergy, prov-)jects

lands. The mode of settlement upon seigneuries, the desire to be near their church, the plain, sociable, kind-hearted character of the Canadians, all conspire to make them cling together, as long as subsistence can be got: not only the external customs, but the politeness of old France, is distinguishable at once among these simple peasants.

Upon the island of Montreal a superior degree of agriculture is evident, and I was informed it arose from some English and Scotch farmers having bought out the leases of the Canadians, and determined to live upon the seigneuries.

The seigneurs to whom lands were originally allotted by the Crown, were regarded, under the old French régime, more as agents for the settlement of the province, than barons for its defence or warservice; and the Canadian seigneur re-granted his leases, in perpetuity, at a rent certain, not to be raised; and whenever the lessee sold his lease to another, the seigneur was entitled to one-twelfth of the sale price, as an alienation fine, but to no fine by inheritance; so that the present holders pay nomore as rent, than the sums originally agreed for, which are mostly light, from 10s. to 11. for the lot.

On the other hand, the seigneur has his duties to perform for the benefit of the settlement. He must build a grist-mill, and have it going, or able to grind every week-day in the year, and he must make the roads required by law. His tenant is also obliged to grind his corn at the seigneur's mill. These are the principal the farm by 30 de these far their sett It is c should h out road When fine of o thus the quints, a ventes. I arriv

sented n ately ser several abated st his pract assistanc The (Canada. 1st. I private i its quint 2d. L has cede one-twe 3d. T cage.

LOWER CANADA.

311

principal obligations between them; and the size of the farm granted is usually of three arpents in front, by 30 deep, or rather under 70 acres. The shape of these farms explains the street-like appearance of all their settlements.

It is curious that in Upper Canada the English should have adopted the term concession, and laid out roads by the diagram, from the French practice.

Whenever a seigneury is disposed of, an alienation fine of one-fifth sale's price is paid to the Crown; thus the one-fifth to the Crown is called the King's quints, and the one-twelfth to the seigneur his *lods et ventes*.

I arrived at Quebec on the 6th of August, and presented my letter to Sir James Kempt, who immediately sent circulars of introduction to the heads of the several Crown-land departments; and with an unabated strain of kindness and attention, in addition to his practical experience, contributed his utmost to my assistance while in Lower Canada.

The Crown's rights and interests in lands in Lower Canada, are,—

1st. Paramount rights over seigneuries granted to private individuals, upon which the Crown receives its quints on sales.

2d. Lands en roture, which the Crown as seigneur has ceded to occupying individuals, and retains its one-twelfths or lods et ventes.

3d. Townships granted in free and common soccage.

s, the iable, ispire tence it the once

arose ought ed to

ly alie old ent of : wared his to be ase to lfth of o fine ay no ed for, lot. ties to ; must) grind ke the iged to ire the

312

4th. Ungranted lands, grantable in any manner it may please the Crown.

By the Inspector of the King's revenue and estates, who had only been in office about two years, I was informed that a large amount might be considered due to the Crown, for unclaimed mutation fines for the last 29 years; that in 1801 an Act of the Provincial Legislature was passed, annulling all fines then due to the Crown upon former alienations, but confirming those unpaid upon the last sale, and that the sum then accumulated upon many years of negligence, must have been large. That of the other sum above stated as having accrued since 1801, about half may be considered recoverable, &c. But having received a particular statement from him of the concerns under his care, I have presented a copy of it, lest I should have done him an injustice by using explanations of my own./

From the Commissioner of the Jesuits' estates, I learned that they are seven in number, containing originally 793,342 arpents, from which deducting the amount conceded of 221,984 arpents, leaves 571,408, equal to 485,700 acres, remaining grantable. These estates were in the hands of the Jesuits before the conquest, when they devolved to the Crown; but were permitted to remain in the order till the death of the last of the brethren in 1800. They were mostly bequeathed by several testators, in consideration of services performed by the Jesuits, by converting Indians to Christianity, and in compensation for their losses, e further of correspo The of being bo confusion It is equ upon the the seign From

the number whole or that the to the C quarters, Remainin townsh Crown re

In the pr

But as nature to more tha lower promap, one projected an unexpl

LOWER CANADA.

313

losses, expenses, &c. But it is needless to dwell further upon what has already been the subject of correspondence.

The circumstance of the English and French laws being both in force in the same province, must create confusion, and impede its advancement in prosperity. It is equally unpleasant for the Canadian to settle upon the townships, as for the English to go upon the seigneuries.

From the Surveyor-general's Office I learned that the number of townships organized and surveyed, in whole or in part, in all Lower Canada, was 134; and that the whole disposable amount of acres belonging to the Crown will be about five millions and threequarters, viz. :

Remaining ungranted in th	e survey	ed	
townships	•		1,450,000
Crown reserves, when appropr	riated	•	1,040,000
Acres			2,490,000
In the projected townships	•	•	3,233,000
Acres	•	•	5,723,000

But as projected townships are of too vague a nature to form a reliance upon, it would not leave more than two millions and a half available in the lower province, which, from an inspection of the map, one would suppose must be erroneous, and projected townships mean no more than ideal lines in an unexplored country.

iner it

and years, consii fines of the l fines s, but d that neglier sum about naving e conof it, ng ex-

ates, I aining ng the 1,408, These re the ; but death nostly ion of ng Intheir

The number of acres in the townships laid down on a map annexed to a Report of the House of Assembly, 1829, and south of the St. Lawrence, are stated by estimate at 5,500,000. The number in the seigneuries, including Anticosti, is 11,000,000 arpents, or 8,400,000 acres, to which may be added the lands north of the St. Lawrence, on the Saguenay, and in the Gaspè district, the whole of which may be 18 or 20 millions, and it would seem almost impossible but that there must be more land available for settlement. The Sixth Report of a Committee on Lands, made to the House of Assembly in 1821, returns 150 townships granted in free and common soccage, which have been surveyed since 1795, containing acres 'accordes' 2,203,709, and the reserves for the Crown and clergy, 885,365, which is equal to one-fifth of the 'accordes,' or 40 per cent. upon the whole.

Take the whole number on the map	•	5,500,000				
Deduct two-sevenths of 5,500,000, th number which is to be reserved for th						
		1,571,430				
Would leave grantable		3,928,570				
There have been 'accordes'	•	2,203,709				
Remain	•	1,724,861				
Add thereto, the amount of Crown re- serves which may be considered avail-						
able, say one-seventh of 5,500,000	•	785,715				
Total available		2,510,576				

Which giveyor-Gentownships take it. The S Committee mates the superficia have been would be The size acres groups leaves 61 Again,

order of to prove in early ti and in th tempts at been disc tion of ar vestigatic this a law and the s in every a With t vevor-Ge When th phical kr was expe

LOWER CANADA.

l down of Asnce, are r in the 000 'arded the guenay, ch may ost imvailable mmittee n 1821, ommon)5, conreserves equal to pon the

500,000

571,430 928,570 203,709 724,861

785,715 510,576 Which gives an amount nearly the same as the Surveyor-General's Statement, exclusive of the projected townships, at which, therefore, it may be safe to take it.

The Surveyor-General also, in evidence before a Committee of the House of Assembly, 1823, estimates the whole extent of Lower Canada at 150,000 superficial miles, of which not more than 30,000 have been explored, and are tolerably known, which would be equal to about 19 millions of acres.

The size of a township in Lower Canada is 64,000 acres gross, deducting 5 per cent. for highways, leaves 61,000 net.

Again, the early surveys were frequently made by order of the grantees, without an after-examination to prove their correctness; and it is notorious that, in early times, so little attention was paid to exactness, and in the few instances where I could learn that attempts at verification had been made, such errors had been discovered, I could not recommend the adoption of any system of settlement without previous investigation to ascertain their authenticity. Without this a lawsuit would be the consequence of every grant, and the seeds of endless litigation and hostility planted in every settlement.

With the progress of things the duties of the Surveyor-General's department have varied exceedingly. When the province was new and unexplored, topographical knowledge was of the first importance, and it was expected from this department only. But when

the province has advanced, the principal duties of the Surveyor-general consist in performing practical admeasurements, in having faithful and correct plans and maps preserved for inspection, with the means of illustration by the surveyor's field notes; but the duty of an office of record, as it appears to me, ought to be kept separate, not to be mixed up with the surveyor's plans, nor the settlers' names inscribed upon them.

All records of landed transactions, I should think, are more attached to the office of Commissioner of Crown lands, which has sprung up of late years.

With the Commissioner of Crown lands I had the pleasure of frequent intercourse, and found his books and accounts clear and regular. A statement of his sales and receipts of land, which I believe are of Crown reserves, from the 1st January 1828 to the 1st June 1830, have been presented; by which it will appear that in that time he had sold 58,798 acres.

In the last six months he had not sold above 5,000 acres, but in the six months preceding 10,000, because his public sales by auction take place in October; and it will be found that his sales run from 2s. 6d. to 10s. the acre. By orders from home he advertises land for sale at public auction, and at an upset price, and as it rarely happens that two people are competitors for the same lot in a wild state, they combine against him, and the result operates against an advance in price.

He is also instructed to offer more favourable conditions to the purchaser of a 50-acre lot than to one of a com labourer poor set 5,000*l*. F Crown r tenanted me a me of which leased, a wilderne the Mor ditto at \pounds tish emig He sh originally

134 held maining in posses had been the annu these leas In son properly but allow interest a paying uj a promise fact, more neury. T ment to b

LOWER CANADA.

es of the ical adct plans leans of the duty ht to be rveyor's them. d think. ioner of rs. had the is books nt of his are of) the 1st will apes. re 5,000 because)ctober : s. 6d. to lvertises et price, compecombine t an ad-

ble con-

of a common size; the result of which is to take the labourer out of the labour-market, and to make him a poor settler. He thinks that sales to the extent of 5,000l per annum may be effected from the leased Crown reserves, and a further amount from those untenanted, which will go on increasing. He showed me a memorandum of sale of 20,350 acres, reserves, of which say one-fourth were leased, one-third partly leased, and the remainder, or nearly one-half, in a wilderness state; the leased sold at 7s. 6d., some in the Montreal district at 6s. 3d., and in the Quebec ditto at 3s. 6d. the acre. The purchasers were British emigrants, some Canadians, but no Americans.

He showed me another memorandum of 276 lots originally leased in the province, 30 had been granted, 134 held by persons who could show titles, the remaining 112 had either been abandoned or were in possession of squatters; and of these 134, 31 had been sold to tenants, and upon the remaining 103 the annual rent is 386*l*. 5*s*. and there was due upon these leases 2,231*l*. Ss. 10*d*.

In some of his statements the term quit-rent is improperly used, for he does not grant upon quit-rent, but allows poor settlers to take up small lots, and pay interest at 5 $^{\circ}$, upon the purchase, with the right of paying up the principal when convenient to them, and a promise on his part to give them deeds, which is, in fact, more advantageous than settling upon a seigneury. This is perfectly right, and the only improvement to be hinted should be for a time to be fixed for

payment of the principal, to prevent an unnecessary accumulation of small debtors.

So many sales have been made of lands heretofore under lease, that those in future may, for a time, not average so high.

He has also the sale of the clergy reserves, and had received offers for parcels in different parts, in the whole to the amount of 12,000*l*. The average value per acre I did not understand, but I thought it as high as his other sales. The clergy, however, did not think the offers sufficient, and they consider that only one-fourth their interest in each township ought to be brought to market, and the other three-fourths reserved for future disposal. The words of the Act of Parliament, 7 & 8 Geo. 4, c. 62, are to authorize 'a sale of said clergy reserves, &c., not exceeding in either province one-fourth of the reserves within such province, &c.'

About 500,000 acres are appropriated as clergy reserves, and perhaps 100,000 disposed of by lease, the net proceeds of which do not exceed 250*l*. per annum, and four years ago did not pay the charge of collection. The township of Shefford being on a road which ought to be kept open, was lately offered for settlement. The Crown and clergy reserves in it amount to 17,838 acres, in distinct lots of 200 acres each; but upon verification of the survey, they were found to run from 105 to 296 acres, a sad proof of the inaccuracy of old surveys.

This discovery has obliged him to advertise in his

auction acres m guarante no other The 1 vince ar owing to streams from the is suppor natural a will com mind th of prope fire in a New Bri ample. well to h to the b giving ei vessels t Above upon the men, we His N the pract the sett] 1821, a priated, governo

LOWER CANADA.

ecessary

eretofore

, and had , in the ige value t as high did not that only ght to be reserved of Parlia-' a sale of ither prosuch pro-

as clergy by lease, 250*l*. per charge of ing on a ly offered erves in it 200 acres they were d proof of

tise in his

auction sales ' that lots are sold by the contents in acres marked in the public documents, without guarantee of the actual quantity.' He has, in fact, no other course.

The rents or dues for timber cut in the lower province are at present less than those in the upper, owing to the greater accessibility, by means of small streams flowing into the Ottawa, from the upper than from the lower province; but the quantity of timber is supposed as great in one as in the other. By the natural course of things, that which is most accessible will come first to market. It ought to be borne in mind that there is a peculiar danger in this species of property, to which it must be ever liable, that of fire in a dry season, and of which the sufferings of New Brunswick afford a memorable and terrible example. On every account, therefore, it would be well to have it realized, while it contributes so much to the benefit of the province as it now does, by giving employment to the lumber man, and to British vessels trading to Quebec.

Above 2,000 lumbermen and rafters were employed upon the Ottawa alone, and 600 vessels, with 7,743 men, were reported at Quebec in 1829.

His Majesty's government had formerly been in the practice of giving lands gratuitously to encourage the settlement of the province. By the Report of 1821, already quoted, 2,203,709 acres were appropriated, of which 1,472,394 were conceded by one governor between 1799 and 1805; and failing in this

320

object, the new system of sale has been resorted to, and as far as it has been tried it answers well. The public sales have been already noticed; but it may be well to add, that from the application of some Canadian youths, a tract was laid out near the Chaudière and River Famine, which was sold last October, and went off well. Under a prudent management this mode will insure the accumulation of a fund sufficient to meet all charges incidental to the settlement of the Crown lands, and might leave a surplus.

It appears by one of the Reports of the Legislature that about 250,000 acres had been appropriated to the militia, for services in the late war, and that 64,000 were held under certificates of location; but it was generally said that many small grants had been bought up, and that some individuals held large quantities. The new system was begun in 1826, and had just begun to take root, when, in 1828, new orders came out, interfering with its operation, but not entirely superseding it; by these gratuitous grants were restored in favour of half-pay officers, and (for a limited period) officers and soldiers of the late militia. The effect of these orders was certainly to check the disposition to purchase lands, and to depreciate their value.

The soil of the townships south of the St. Lawrence is different from that of the valley through which it runs, and more adapted to grazing farms and pasturage. The country is irregular, of frequent rolling swells, as in Vermont, to which state it joins,

and is s stood th partially them th the imp pointed and prop stage ro pass from States : the settle would r emigran This met by two year upon the the man Lands ar residing an emig arrival, t

lot upon

and a po

five per (

same rat

for the w

deration

settlemer

and pract

LOWER CANADA.

321

rted to, l. The may be cananaudière per, and ent this ufficient nt of the

gislature iated to and that on; but nts had eld large n 1826, 2S, new sion, but and (for the late tainly to to depre-

st. Lawthrough arms and frequent it joins, and is said to be of the same sort of land. I understood that the Vermonters had crossed the line, and partially occupied several townships, bringing with them their own municipal customs; and that when the impropriety of electing their own officers was pointed out to them, they had quietly given them up, and promised to conform to those of Canada. Good stage roads are open, and in daily use, and travellers pass from the Canada line to any part of the United States; this fact, however, seems to call attention to the settlement of the townships, and the Americans would readily sell their Betterments to European emigrants, and move back, or take up new lands.

This state of things has been well observed and met by the vigilance of Sir James Kempt, who for two years past has directed the location of emigrants upon the townships of Leeds and Inverness, under the management of the Commissioner of Crown Lands and the Government agent for emigrants, now residing at Quebec; by whose permission to occupy, an emigrant may now go on, immediately after his arrival, to either of these townships, and take up his lot upon paying one-fourth of his purchase-money; and a poor man may take up half a lot, upon paying five per cent. upon the valuation in advance, and the same rate of interest upon it until he is able to pay for the whole : and as soon as he has paid his consideration money he is entitled to his deed. These settlements are conducted with much skill, economy, and practical knowledge, and will be frequently re-

ferred to in case of the adoption of any system of emigration: first, the idea of continuing them along the road called Craig's Road to Vermont, through townships run out and partially settled, is a happy one, as, instead of settling the wilderness without an object in view, it is the mean of filling up an intermediate blank, and of connecting separate districts already in high improvement.

In 1829, upon the reserves in Inverness, 39 families were placed, to whom 3,890 acres were sold, at 4s. the acre, from whom 57l. 18s. as first payments, and some quit-rents, were received, and 98l. 15s. 9d. was expended upon their roads. In 1830, on the same township, to the 1st August, 35 families were placed, to whom 3,700 acres were sold; 61l. was received from them, and 50l. expended on roads. The reserves remaining disposable are, in the Crown $81\frac{1}{2}$ lots, and in the clergy 31; total $112\frac{1}{2}$ lots, containing 22,500 acres.

Gratuitous grants were made in 1829 to 21 persons, containing 2,300 acres; and in 1830 to three persons, containing 600 acres; and, in addition to the open Crown lands, there is a quantity, supposed liable to escheat, of perhaps 10,000 acres.

The above return of 31 open clergy reserves, with 6,200 acres, would leave only one lot of 200 acres for a resident clergyman; but the clergy claim three-fourths, as before mentioned, in which case their disposable lots would be only eight, or 1,600 acres, instead of 6,200 acres.

In Jur was 86. 1830, A had 1.03 in the p the 1st J expected makes ar two year A Cou and a jud tried; m operation nor's pro James K and com lands as s The m much gro whole nu at the end and the A be over this year Governme the emigr imposition for him, c up, his bu 19 general

k

LOWER CANADA.

323

tem of along hrough happy out an interlistricts

39 fae sold, yments, 15s. 9d. on the es were ill. was roads. Crown ots, con-

21 perto three dition to supposed

ves, with 00 acres im threease their 00 acres, In June 1829 the number of emigrants in Inverness was 86, and they had 220 acres under crop. In 1830, August 26, there were 750 inhabitants, who had 1,035 acres under crop; and 79 families were in the progress of settlement in that town, between the 1st June and that day; and 25 or 30 more were expected, who had mostly engaged their lots, which makes an addition of nearly 500 souls within the last two years.

A Court of Escheat is instituted in Lower Canada, and a judge appointed; but no causes have yet been tried; much benefit would no doubt accrue from its operations, especially if commenced after a Governor's proclamation (according to the idea of Sir James Kempt), declaring the object of Government, and commencing with an attempt to liberate such lands as stand in the way of settlement.

The number of emigrants arrived this year was much greater than in any previous. In 1829 the whole number was 15,945, and when I left Quebec, at the end of August 1830, the number was 25,000, and the Autumn fleet not having arrived, it may not be over sanguine to expect a probable number for this year of 28,000 or more. The duties of the Government agent are, to give every assistance to the emigrant upon his arrival, to protect him from imposition, to place him upon a lot, or find labour for him, of which hand-bills or notices being posted up, his business is universally known, and his office is generally thronged. His advertisements in the

¥ 2

newspapers invite those in want of labourers to apply to him; and his object is to distribute those who have families in Quebec or near it, and the single men at greater distance. Many labour on board of vessels, on rafts, wharfs, or in the timber yards, or are engaged as servants; the Government works take off many: and they are encouraged to deposit their earnings in the savings-bank. Lists of townships open for settlement are in his office, to the location agent in either of which, whether in Upper or Lower Canada, he gives the emigrant a ticket of recommendation.

By the Governor's orders public notices are printed, not only explaining the roads to be travelled, but the charges also to which the poor person is liable. In fact, the object is to shield the emigrant from imposition, and put him in profitable employment as soon as possible, with the utmost saving of his slender means. To the success attending these plans already detailed it may be added, that it was a current remark at Quebec, that however large the arrival of emigrants, the town had never been so clear of beggars. It is the agent's duty also to visit the settlements occasionally, the nearest of which is 36 miles from Quebec. The plans are now generally understood, and show the good feelings and good sense with which they have been got up.

To the eye of a rapid traveller no people can appear more contented and comfortable, or more abundant in kind feelings than the Canadians; and I can-

not but their Pa the feel in all n among is comp from tl labourer the seig trolling object t their ow Perha vincial r that all 1 have gro lation of their pro these, the that a sta reduce th nected wi they migl desired (happiness mand. It is t

financial (

Parliamen

satisfactio

re pr

LOWER CANADA.

325

o apply ^{*} ho have men at vessels, or are take off it their wnships ocation Lower recom-

> 'e printled, but 3 liable. com imas soon slender already remark igrants, It is \$. s occaes from erstood, se with can ap-·e abund I can

not but believe that however certain proceedings in their Parliament may show dissatisfaction, it is not the feeling of the province generally. It is notorious in all new countries, that the bulk of information is among professional men, and that the agriculturist is comparatively unenlightened, for he lives secluded from the world, and performs the work of a day labourer upon his own farm. In Canada, however, the seigneurs, as a landed interest, must have a controlling influence, and I confess that I should not object to it, as an open aristocratical balance, in their own right.

Perhaps I ought to be altogether silent upon provincial politics; but the fact is so apparent to me, that all the wealth and importance of the Canadas have grown out of British protection, and the circulation of British capital, and that a continuation of their prosperity is so inseparably connected with these, that I cannot refrain from explaining myself, that a state of independence would, as I apprehend, reduce them to perfect want, if not to misery. Connected with the mother country, I see no reason why they might not go on prosperously for ages. The desired object should be to give to both as much happiness and prosperity as the connexion can command.

It is therefore devoutly to be wished that the financial question, which has so long agitated their Parliament, may be settled upon a basis of mutual satisfaction.

It is necessary to refer to the question of fees in the land-granting departments; for the settlers press for their deeds, which are not yet given, because the fees are not determined upon, and are regarded as vested rights by those to whom they are due. Α tariff was established in 1797, when large grants were made, and it apportioned them by the 1,000 acres, but took no notice of smaller grants; and when they are reduced in that ratio to the 100-acre lot, they will not pay the clerk hire of the officers, one of whom assured me that he only wished them to be placed upon the fair principle of 'quantum meruit.' The Council did indeed recommend another tariff of fees in 1828, which amounts to 2l. 15s. per deed; and this is again objected to by the settler, who is usually six or or eight years in collecting his 201. to pay for his land; and payment for the purchase being itself a novelty, he considers all other charges as grievances.

It is the usual practice of proprietors in the United States, to authorise agents to convey lots by power of attorney, and I would take leave to suggest something of this nature as the most simple, and, under all circumstances of the case, the most equitable mode of proceeding.

It is to be remarked also, that by Act of Parliament, 31 Geo. 3, c. 36, one-seventh of all lands granted in the province, is reserved for the clergy, and one-seventh for the Crown, and the expression is positive, to reserve one-seventh of every grant for

the ber a seven directed of reser seventh intentio remedie Act exa The 1 been 6: Surveyo January $3\frac{1}{2}$ per an aggr Havir bec, I Brunswi Beaumo raska is ϵ the nobl narrow s ral, is we rently vie On the n are most where th wards the climate f At St. A it (Sept. ments, a

LOWER CANADA.

327

ees in press se the led as A e. s were acres, n they , they one of to be neruit.' ariff of deed; who is is 20l. irchase charges

> United ower of nething ider all e mode

Parlial lands clergy, ession is *ant* for the benefit and use of the clergy; so that although a seventh part of a township be originally reserved as directed, it becomes necessary, in making out deeds of reserves, to reserve again another seventh of the seventh part. This surely could never have been the intention of Government; and if the evil cannot be remedied by instructions, it may be well to have the Act examined, and if thought proper, corrected.

The population of Lower Canada is stated to have been 65,338 in 1784, and 428,000 in 1823, by the Surveyor-general's evidence before a Committee, in January 1824; and taking their ratio of increase at $3\frac{1}{2}$ per cent. compound interest, it would now give an aggregate of 544,000 souls.

Having accomplished most of my duties at Quebec, I proceeded, on the 30th August, for New Brunswick by the Grand Portage. The road through Beaumont, St. Valieres, L'Islette, &c., to Kamouraska is excellent; much upon a natural terrace above the noble St. Lawrence, and through a dense but narrow settlement, is beautiful. The land, in general, is worked to exhaustion, crops poor, and apparently yielding a scanty subsistence for the population. On the north side of the river, the hills or mountains are mostly cultivated; not so on the south side, where the country is mostly low, and the hills towards the end of our journey, sterile. A change of climate for the worse is evident in this short distance. At St. André the river is 17 miles across. We left it (Sept. 1) and passed through some new settlements, all from reclaimed swamps, for five or six

328

miles, to the river de Loup: this was a frosty morning, the potatoe fields were all black, and their tops killed; much of the wheat was green. The River de Loup, when its waters are swollen by the melting of the snows, may be considerable, but when we passed over the bridge, it appeared reduced to 40 yards wide, and not knee-deep. The nextfuiver was a much smaller one, the Green River, about eight or ten miles from the St. Lawrence, into which both these streams run; and the next we arrived at was a triffing stream also, the St. Francis, about 15 miles from the St. Lawrence, running towards the south.

I have been particular in these remarks, because we were then upon the disputed territory.

The portage is about 36 miles across; we passed it easily before sunset; the roads, though bad, better than I expected. There were two or three high mountains; much swamp; a great part of it a complete bed of rocks; and on the whole way through the woods it offers very little encouragement for settlement.

The Temiscouata Lake is about 30 miles long, but we only passed along about half of it. The land was generally inferior, but on the western side were several swells of good land. There are not above three or four settlements visible. The Madawaska River is the outlet of the lake, and we descended the whole of it, about 30 miles. It is of a quick current, about 30 or 40 yards wide, and its banks are in general capable of cultivation. There were six or eight settlers upon them; some were doing well; one showed me a body of above in fear o The a and they in the sp fallow, v rowed in wheat rip

GE

THE first inconven upon the capable c But as th to subdu prefer a r British pr dition to does not be misled tage. Th at all ever to conden same time by any an and intern Their ir nues to h

ON BOTH PROVINCES.

of above 30 acres under cultivation; but they were in fear of frost, as their wheat was in the milk.

The autumn-sowed wheat is always winter-killed, and they therefore sow their grain as early as possible in the spring; which is frequently done upon a winter fallow, without a second ploughing, and only harrowed in, while a thin surface is thawed; thus their wheat ripens earlier.

GENERAL REMARKS ON THE PROVINCES.

THE first remark which presents itself is upon their inconvenient shape; a long narrow belt of settlement, upon the northern boundary of a powerful neighbour, capable of being pierced through or overrun at will. But as that neighbour has immense forests of his own to subdue and settle; as his migrating population prefer a milder climate, and the annexation of the British provinces to him would make but a small addition to his exports, and produce nothing which he does not produce ; it is fair to presume he would not be misled by ambitious feeelings of doubtful advantage. The first and leading object to us should be, at all events, to give them compactness and solidity; to condense the population and give it breadth, at the same time to connect the different provinces together, by any and every means of commercial intercourse and internal communication.

Their increase of population has been, and continues to be, so astonishingly rapid, that it is well

nornr tops River elting n we to 40 er was ght or both it was miles ith. ecause

passed better be

g, but nd was several iree or iver is hole of out 30 capable s upon a body

The present population may be taken at

1 1 1		9		
For Upper Canada			. 2	00,000
For Lower Canada	•		• 5	44,000
For New Brunswick			•	80,000
For Nova Scotia			. 1	30,000
For Cape Breton, Ne	wfoundlar	nd and	Prince	
For Cape Breton, Ne Edward's Island, sa		nd and		00,000
*		nd and •		00,000
*		•	. 1	00,000

Here then is almost a tenfold increase in 46 years, which shows a duplicating ratio every 14, and is rather better than an increase at 5 per cent. compound interest. This however is, in a great degree, an emigrating increase, and not a natural one. The United States are found to double every 24 years, which is equal to 3 per cent. at compound interest; and if a partial view of one of their new western

states of a result amining But t sumption venues. vestigat have bee Abour Canada three shi fined to of New but a ve as scarce But in Quebec. were cle tons, and house R the other posing th exhibit a out inclu foundland There 5,465 tor vessels, c wick a la this state

GENERAL REMARKS.

states only were to be taken, it would probably give a result equally extraordinary as that we are now examining.

But the increase of their commerce, navigation, consumption of British manufactures and provincial revenues, are all equally striking, and worthy of close investigation, as it only is of late years that their powers have been developed in so extraordinary a degree.

About thirty years ago the whole export of Lower Canada consisted in peltry, and was taken off in three ships annually; that of Nova Scotia was confined to vessels carrying fish and grindstones; and of New Brunswick, to gypsum and lumber. In fact, but a very few years ago, they were so insignificant as scarcely to attract attention.

But in the last year, 1829, at the four ports of Quebec, St. John's, St. Andrew's, and Halifax, there were cleared outwards 5,140 vessels, with 644,959 tons, and 31,048 seamen. This is by the Customhouse Returns, and if we add the actual clearances of the other Nova Scotia ports, for the year 1828, (supposing that those of 1829 might be as much,) it will exhibit an aggregate of 797,502 tons, and that without including Miramichi, Liverpool, Bathurst, Newfoundland, &c.

There were built in Lower Canada, in 1829, 5,465 tons of vessels; in Nova Scotia, in 1828, 99 vessels, containing 7,138 tons; and in New Brunswick a larger amount than either of the two; and as this statement does not comprise the ports of New-

idence embly, ulation 55,338 32,000 12,000

09,338

10,000

00,000

44,000 80,000 30,000 .00,000 .54,000

6/years, and is t. comdegree, e. The 4 years, nterest; western

foundland, it may not be too much to suppose that an entire aggregate of 850,000 tons, with 44,000 seamen, were cleared from all the ports of the British North American provinces in the year 1829.

I am aware that most of these vessels must have performed two voyages, and therefore that it may not be safe to estimate above half to the tonnage and seamen cleared, which would give a total employed by the colonial trade of 425,000 tons, and 22,000 seamen, and about *nine-tenths in British vessels*.

Compare this to the American tonnage, by Waterston's Tables, and it will be seen that the whole amount of tonnage belonging to the state of Massachusetts, (their greatest shipowner,) for foreign trade, coasting and fisheries, in 1826, was only 385,785 tons; and that of the State of New York, for the same year, 330,709; and that I have not taken into view the fishing business and boats of Newfoundland and Cape Breton, where every male between 18 and 50 is a fisherman.

The cause of this rapid expansion is to be attributed entirely to the *Canada timber trade*, and the monopoly of the West India trade.

To those who measure the first by the quality of timber compared with the Baltic, or the policy of the second by the pressure of an extra price upon the planter's supplies, it is fair to explain the astonishing progress of British navigation which has sprung into existence under the late protecting policy: this invaluable and indispensable nursery for seamen, which is the ba of the er the prov power, a sessions. Nor a

to be un all labou will be fe proportic Their con cularly de so that i and the i British in accruing. perity of petition (with ours Many than else a protecti tion of or India sug pensatior India pla The pe with mar be dwelt stances o

GENERAL REMARKS.

333

at an) seabritish : have ay not ge and

oloyed 2,000 s. Vaterwhole Iassatrade, 35,785 or the n into ndland 18 and

e attriind the

ality of of the on the nishing ng into this in-, which is the basis of all our naval power, the very life-blood of the empire, and the more important character of the provinces themselves, in conjunction with that power, as a bulwark to our other transatlantic possessions.

Nor as consumers of British manufactures are they to be unnoticed, for lumberers and fishermen are of all labourers the most extravagant; and I believe it will be found that they import manufactures in full proportion to the augmentation of their commerce. Their consumption of West India produce is particularly deserving notice, as being *exclusively British*; so that in their intercourse with the mother-country and the island, all exchange of production is that of British industry; all employment created, all profits accruing, are national, and contributing to the prosperity of the empire. They have no feelings of competition or exclusiveness; their interests are identified with ours.

Many products can be supplied by them cheaper than elsewhere, but the length of the voyage requires a protecting duty; and it is presumed that a reduction of one farthing duty per pound upon the West India sugar consumed in England would be a compensation for all extra charge borne by the West India planter.

The peculiar advantages in supplying new countries with manufactures is too sensibly felt at present to be dwelt upon; but it is presumed that the circumstances of the late war developed it completely, and

334

that the commerce of Great Britain was never more flourishing than while she had that monopoly trade with her colonies and the new countries. If her other colonies could increase in the same ratio as those of North America, and the establishment of more could give like results, the beneficial consequences are too apparent to be pointed out.

But to return to the subject of my remarks, it appears to me no more than a self-evident truism, that in the progress of advancement the late impetus may be long continued before they reach their zenith; and that the trade itself is of the safest possible nature, not interfering with any other British trade, but opening many new avenues to it.

Their present condition on a small scale exhibits a miniature picture of the advantages of the colonial system, for which we have been so long in contention with our rival neighbour; and in my humble opinion nothing is now wanting to add full effect and vigour to their internal prosperity also but a judicious and well-matured system for settling the country and arranging the land-granting departments. Many of their defects have been adverted to in travelling through each of the provinces, and remedies suggested, to which others may perhaps be added.

If the colonies have been a charge to the mothercountry, it has not been on account of the promotion of settlements.

I have stated the probable quantity of open land available for settlement in all the provinces at about

twenty-t five and half mill Nova Sc the uner Such whether millions respecta upon thi opinion above si noble riv for abov it flows passed fi along a to the n more se is open Quebec. canoes. which fl This cou and the settleme not exp spoken (been der should h

GENERAL CONSIDERATIONS.

335

r more r trade If her atio as nent of conse-

it apm, that us may zenith; nature, le, but

hibits a colonial itention opinion l vigour ous and try and try and Many of avelling ies sugd. mothercomotion

pen land at about twenty-three millions of acres. Say in Upper Canada, five and a half millions; Lower Canada, five and a half millions; New Brunswick, eleven millions; and Nova Scotia, one million; and this without estimating the unexplored districts.

Such various opinions exist upon this head, that whether it can be approached within ten or twelve millions is still a doubt. A gentleman of the first respectability, who has for many years been zealous upon this subject, and given close attention to it, is of opinion that in the Saguenay country alone there are above six millions of acres of cultivable land. That noble river, with depth of water for the largest ship, for above 80 miles from the St. Lawrence, into which it flows from the northern side at Tadousac, having passed from Lake St. John in an easterly course, and along a valley well protected by a range of mountains to the north, is supposed to possess a climate not more severe than Quebec; for the port of Tadousac is open two or three weeks earlier and later than Quebec. The communication is now practicable by canoes, from the Lake St. John to the St. Maurice, which flows into the St. Lawrence at Trois Rivières. This country has been explored, though not surveyed, and the opinion formed of it is very favourable for settlement; but at present it is under lease, which will not expire for several years. Other districts are spoken of with equal confidence, but my returns have been derived from Government officers. If anything should be done in the way of colonization, I am con-

336

fident that much information upon large tracts now unknown would gather upon us in every direction. The Saguenay country is particularly to be noticed, as it is approachable by steam-boats, and at present untouched and unfettered by grants and other claimants. It might also be a question whether a modification of the Canadian practice of settling by seigneuries might not be used there to advantage, as the inhabitants now crowd round the place of their birth in preference to settling upon the townships.

Similar remarks apply to that part of Upper Canada which borders upon Lake Huron, upon which I have procured valuable information, and deposited it in the office; and it may be worthy of remark that the course of the rivers indicates a natural communication from the Saguenay to the Huron by the Gatineau and Ottawa, which at some future day will doubtless be availed of.

If a project of colonization could be formed to carry along with it the approbation of the colonists, and the support of the provincial legislatures, a result more satisfactory than has yet been known, would undoubtedly be produced. Small expenditures from Government would give great practical aid to new settlers. The name of a Government operation is in itself a host; and all the provincial parliaments are liberally disposed upon subjects of general interest, and their taxes and imposts are really so light, that they can afford powerful aid. From the several statements of sums collected at different times, from sales

of land, a lands hav much of t ward.

In this to be app provemen tlements. be made. a residen duties are compensa more mor increasing pends to t The late is called i by retail, ficient dis state and for in Upr than in t brought in lands, are natura?

The cor are to give tion to th counter, a the advance

GENERAL REMARKS.

of land, and rents from timber, it will be seen that the lands have within themselves the means of defraying much of the necessary expenses of bringing them forward.

In this case, I should recommend all their proceeds to be appropriated to such purposes and internal improvements; and above all things, that in the first settlements, appointments of elementary schools should be made, and as soon as possible afterwards that of a resident clergyman. As religious and parochial duties are performed by curates in England for small compensations, I would respectfully suggest, whether more moral benefit would not acrue to the colony by increasing the number of the clergy, at smaller stipends to those who join new settlements.

The late orders from home, or New System, as it is called in the colonies, contemplates a sale of land by retail, for the collection of a revenue, without sufficient discrimination (as it appears to me) of the state and situation of the lots offered for sale, &c.; for in Upper Canada the lands will be more valuable than in the lower province; and Crown reserves, brought into notice by the settlement of adjoining lands, are everywhere much more so than lands ' *in natura*.'

The correct principles to act upon in colonization, are to give encouragement to the settler in proportion to the difficulties and privations he must encounter, and to relax gradually from it according to the advance of population, and the improvement of

s now ection. oticed, present claimnodifi-7 seigas the r birth

Canada I have t in the course on from au and .less be

med to olonists, a result , would es from to new on is in ents are interest, ght, that al stateom sales

 \mathbf{Z}

338

the colony-to induce people of capital to unite in works of general utility*, and to avoid a recurrence of absentee proprietorships; and for the Crown to have reserves, or the practice of raising prices, or in some way or other to be remunerated for the expenses unavoidably incurred : but in the first stage of settlement, to take no more pay from the settler than the cost of survey; and in the newest districts to receive payments by labour upon roads (on the principle of settling duties), or in kind, by supplies of grain and provisions advanced to succeeding settlers; thus may the amount of one instalment, or its value in kind, be transferred from settler to settler, without any original advance; and as far as this goes, the lands will pay their own expense of settlement. But the principle should always be applied to the gradual and ultimate appreciation of the value of land, as a part of the natural growth of a colony, by which the soil is cleared of its trees, converted into a farm, produces and re-produces capital; from whence the wheel of human intercourse turns naturally round, and the colony takes leave of its parent, to send off new swarms in new directions.

On Emigration.

In taking up the subject of emigration, I am aware of entering upon difficult ground, as it has been already investigated with so much more talent than I can pretend to.

Much was said to me in the colonies upon the two

* See note, K, Appendix.

...

questions and the s entire abs fore, full mately ad go on, the will be fo the poor 1 establishm manner in or his me questions deration a Many r dundant p national re while I w 'Two Bro the magist collected

had been of the cit prising (a authority) (created; a passing of indiscrimin It is wel

ledged in

Emigrant-

EMIGRATION.

339

nite in ence of o have 1 some ies unsettlenan the receive ciple of in and us may n kind, out any ie lands But the lual and 1 part of soil is roduces vheel of the coswarms

> aware of already in I can

the two

questions of spontaneous and regulated emigration; and the great evil of which they complain was the entire absence of wholesome regulation. I feel, therefore, fully convinced, whatever course may be ultimately adopted, even if the present loose mode is to go on, that the necessity of reducing it to a system will be forced upon us; that is, whether we consider the poor man's comfort on leaving his native soil, his establishment in the wilderness of a new country, the manner in which he is to be received by the province, or his means of adding to its prosperity, they are all questions of high import, and have a claim to consideration and provisional arrangement.

Many regard the transmission of a part of our redundant population in the exclusive light of parish or national relief; of which, indeed, there was an example while I was in Quebec, in the arrival of the ship 'Two Brothers' with 153 emigrants dispatched by the magistrates, after their passage-money had been collected by public subscription, and so acknowledged in their letter to the superintendant of the Emigrant-office. So much liberality and kindness had been uniformly manifested by the inhabitants of the city to desultory arrivals, that it is not surprising (as these came under the appearance of authority) that a great dissatisfaction should have been created; and it is to be feared that it may end in the passing of some provincial law to check the future indiscriminate shipment of paupers.

It is well to state here, that they have an emigrant

hospital at Quebec, supported by provincial grants, into which 91 patients were received during the month when I was there. But some charity for the widows and orphans of emigrants ought to be extended from hence.

In case any regulated plan should be seriously got up, that part of it relating to embarkation and passage will be easily arranged: some person should be appointed at every port of embarkation, to give the necessary facilities to their departure, and guard as much as possible against their suffering, for these poor people now undergo much misery unknown to others, and which might be prevented.

The cost of passage is pretty well regulated by the force of competition; adults are taken from Liverpool at 3l. per head, from Dublin and Cork at 2l. 10s., and from a western port in Ireland at 2l.; their provisions will cost about 35s. or 40s. from Liverpool, and 25s. or 30s. from Ireland and Scotland; so that the total of passage and provisions for an adult, may range from 4l. 15s. to 3l. 5s.; children under 14 years at half, and under seven years at one-third, price.

These prices may not be precisely exact, but they are very nearly so; they are however regulated upon the idea of a full complement of passengers, who are always to be ready at the ship's time; and the ship finds berthing, water, fuel, and cooking utensils.

There is so much spare tonnage outwards to the provinces, by the manner in which the timber trade

is carried be overle cleared fi Great Br tons; an tons, and the mutu: and timb accruing Thus f whole cas But wl wildernes under sor reflection. giving h present m of their whether t instances tion to G It may incurred i mental se deducting That of 1 experimer gave 3l. either of in the two

EMIGRATION.

grants, ng the for the be ex-

riously on and should to give l guard or these iown to

by the Liver-2l. 10s., leir proverpool, so that a dult, n under ne-third,

but they ted upon who are the ship ils. Is to the per trade is carried on, that its *peculiar facilitics* ought/not to be overlooked. During the year 1829, the ships cleared from the ports of Quebec and St. John's, to Great Britain and Ireland, consisted of above 340,000 tons; and as three passengers are allowed to five tons, and in some roomy vessels three to four tons, the mutual and reciprocal advantages of the passenger and timber trades are plainly seen, and the benefit accruing is altogether *national*.

Thus far we have advanced without difficulty, the whole case being one of simple calculation.

But when we come to place the emigrant in the wilderness of a new country, unless he is to move under some regulated system, got up under foresight, reflection, and previous arrangement, it will be like giving him a stone when he asks for bread. At present many go on without knowing the boundaries of their lots, or whether they have any, or indeed whether they will ever obtain a title. In all such instances are sown the seeds of disorder and disaffection to Government.

It may be well first to consider the expense actually incurred in locating individuals upon the late experimental settlements. The emigration of 1823, after deducting cost of passage, gave 15*l*. 8*s*. 9*d*. per head. That of 1825 gave 13*l*. 11*s*. 8*d*.; and a more recent experiment in the town of Ops, in Upper Canada, gave 3*l*. 2*s*. 6*d*.; but it would be unsafe to assume either of these as data for further proceedings; for in the two first cases many abandoned their lots and

342

increased the average cost, although their places have been supplied since; and the situation of Ops was too near to other settlements to call it a beginning in the wilderness; on this account the sum of 400*l*. was limited to it; but I understood from a gentleman who had access to the disbursement accounts, that 1000*l*. would probably be sufficient to set a new settlement fairly off with, but without the expense of mills.

I, believe the township of Cavan, in Upper Canada, was settled also without advance.

In Lower Canada the unoccupied Crown reserves in the townships of Inverness and Leeds, have been sold to settlers who are doing very well, and free of cost to Government; so much so, that the county in which they are, contained, the 1st of May 1829, only 523 souls, and in September 1830, it exceeded 2000, which was almost entirely owing to the increase of those townships. More settlers might also have been added last autumn, but they were deterred by an insufficiency of provisions on the spot, and the expense of drawing them from a distance. But again, this settlement of reserves, as the name implies, was a secondary one.

Among the Reports of Committees of the House of Assembly in Lower Canada, 1829, I find an interesting communication upon the settlement of new lands, with an estimate of the cost of locating 150 poor families, stated at 900*l*., or 6*l*, each, with the idea not only that it is to be repaid in six years, but

of the p the adv: settled : supplyin shape of payment be effect Many safety of profitable experien and with remarked to a very of emigr gradually dissatisfa the whol But if bring the

the whol weight. But if settler in bring the advice we tion, whe survey th acres each arrangem Afterw

prefer gi to earn i

EMIGRATION.

places of Ops it a bene sum from a rsement cient to out the

Canada,

reserves ve been free of county y 1829, xceeded the inght also deterred and the it again, lies, was

e House d an int of new ting 150 with the ears, but of the probability of as much more being gained by the advance, exclusive of the value of the lands settled; and this effect is proposed to be produced by supplying the settler with labour upon the spot, in the shape of a public farm, from which he is to receive payments in provisions, and no other public work to be effected.

Many respectable people are of opinion of the safety of advances to settlers, and even regard it as a profitable operation. But I can only say that my *experience* obliges me to take *the other side* decidedly; and without even considering the *risk*, it is to be remarked that the advances alone would gather rapidly to a very heavy amount, in case an extensive system of emigration should be acted upon, which might gradually and insensibly swell so much as to create dissatisfaction and disgust, and finally either break up the whole system, or cause its falling by its own weight.

But if it be ultimately determined upon aiding the settler in the first occupancy of the wilderness or to bring the waste lands of the Crown into action, my advice would be, first, to determine, with consideration, where the settlements are to be, and then to survey the lands into townships and lots of 100 acres each, and this will take up six months previous arrangement at least.

Afterwards I should be decidedly of opinion to prefer giving assistance by finding labour for him to earn the supplies he wants, to any advance of

money or funds to be used at his own discretion. Emigrants arriving with a few pounds in their pockets, are said to hang about the town and spend all before they move, and especially such as have been assisted by the parish; and the change of circumstances, from parochial relief to competent rations, regularly distributed, and the independent feelings attached to the ownership of lands, all conspire to work a change in the moral feelings of the man, and the provincial rate of daily wages lifts him above absolute dependence. Upon his gratitude I should place no reliance, nor much security upon the increased value of his lot, which, if unoccupied for a few years, returns to its former valueless condition. The fact is, he requires to be kept in a constant state of excitement and exertion against his first difficulties; some stimulant is necessary, and money is a sedative.

If labour is found for him to resort to, whenever his own farm does not require it, during his first year's occupation, it would remain for us to discover some profitable investment for it. I should therefore adopt the public farm, as recommended in the Report, which would soon produce a proportion of all the provisions required for the young settlers, and thus far have in itself the means of paying them for their labour: but I would also find labour upon the public roads, leading to the settlement, and through it to others.

The greatest desiderata in new settlements are

mills an enterpris the law. accompl conseque The F voted 58 **16,000***l*. which is tions. an would th a perma In sug as much of all the upon th grant, ac labour of Report, I would that the settleme the land. advance. This a of proce than see is absolu forward him upo

EMIGRATION.

345

retion. their spend e been rcumations, elings pire to in, and above should the inl for a ndition. nt state lifficulney is a

henever his first liscover herefore Report, all the nd thus or their e public ch it to

ents are

mills and roads; mills should be supplied by private enterprise, but roads come under the regulation of the law, hence the inability of young settlements to accomplish them till they rise into opulence, and the consequent retardation of their advance.

The House of Assembly, in Lower Canada, has voted 58,000*l*. for internal communications, and about 16,000*l*. for roads, in 1829, a great proportion of which is for the new settlements with scanty populations, and lying at distances; the opening of roads would therefore be a work of public utility, and stamp a permanent value upon every lot in the settlement.

In suggesting the above ideas, I have endeavoured, as much as possible, to incorporate the leading objects of all the different parties who have thought seriously upon the subject, advancing assistance to the emigrant, according to the Emigration Report, offering labour on a public farm, according to the Canadian Report, with my own addition of the labour on roads. I would beg, however, to be particularly understood that the public farm is only recommended where settlements are in a manner to be *forced*, and that the land, so improved, might afterwards be resold at advance.

This also appears to me the most economical mode of procedure; it would not require more expenses than seem now almost indispensable; the surveying is absolutely so; that of agents is equally wanted to forward the emigrant to his destination, and place him upon his lot; the extra charge would be only

that of finding provisions, which, if supplied in payment of labour, can be more easily regulated, modified, or dispensed with, than a cash advance, which always carries with it something in the way of bounty. This mode would enable the agent to proportion his assistance to the meritorious settler, and the indolent would not resort to the settlement; the price of land would rise with the success of the operation. Moral discipline and order would grow out of it spontaneously, the best foundation of all institutions; and it might not be too much to ascribe all future success to this original preparation of the soil.

In all systems of settling new lands the strictest economy is to be observed, and the rule to be applied is for the lands to supply their own means of improvement as far as they possibly can. This may be accomplished in the fertile lands and moderate climate of the upper province; but in Lower Canada, and also in New Brunswick, some assistance is absolutely requisite, and it is only the poorest classes who will lead the way into the woods. It does not appear necessary at present to go further into details, which, if wanted, may afterwards be explained. It would, however, be well to appoint different agents to reside in the country, either from provincial-born subjects or those who have been some years in the colony. If people of some capital or better education could be induced to embark in the undertakings, it would be very desirable; nor would it be of trifling import if some encouragement could be extended to the

Canadia French with our by their denser 1 soil, mo those ha system; North A social ir be redee ture by original or in fa direct, 1 feared th hostility But w the wild harmoni -First. the distr interests of the pi up; and take roo life. An in

Province

come fro

EMIGRATION.

347

n paydified, always This on his dolent of land Moral ntaneand it uccess

rictest pplied of imnay be limate a, and olutely ho will appear which, would, reside ibjects colony. could would import to the

Canadian seigneur, or some modification of the old French mode of settlement be adopted, not at variance with our laws and customs; for it is to be observed by their mode of settlement that they establish a denser population, a people more attached to their soil, more exclusively so to their own habits, and those habits the natural supporters of the monarchical system; and that it is the only part of the continent of North America where this is the natural tendency of social institutions. But when we view a country to be redeemed from the wilderness to a state of agriculture by the gradual advance of lot by lot, without an original investment of capital or improved education, or in fact controlling minds or superior classes to direct, lead, or concentrate public feeling, it is to be feared that such a mode of procedure would be in hostility to the best interests of our institutions.

But with the Americans such a retail occupation of the wilderness is by no means objectionable, as it harmonizes with their habits of progressive advance; --First, settlement of any kind attracts attention to the district, then speculation creeps in, and various interests get engaged in it; enterprising young men of the professional classes soon follow; villages grow up; and if anything like commercial enterprise can take root, the bank completes the machinery of social life.

An impulse so sudden is not to be expected in the Provinces: the better classes who go on, mostly come from different parts of the mother-country, and

require some time to understand themselves. They take up lots for individual occupation, have no idea of speculating beyond their own farms, so that there are no means of concentrating energy for public purposes; and the district, however numerous its inhabitants, seems to be without any common principle of In the absence of such exciting causes, Goaction. vernment seems more called upon to set the machine in motion : but the call is still louder, from the number of emigrants now annually going to North America. In the year 1830 there can scarcely be less than 50,000 gone to the Provinces and the United States; and from appearances at home and the general satisfaction of those who have departed, it is morally certain to be capable of great increase. In the two years of 1827 and 1828 about 29,000 emigrants arrived in Canada, and scarcely any settled there. In 1830 about 25,000 arrived, and nearly 10,000 are supposed to have settled. The course now found to be in progress is, that those who settle write to encourage others to come out, and frequently remit funds to aid them. Such has doubtless for many years been the practice of those settling in the United States; and if the current could be turned into the Provinces, it would be attended with results of great national advantage.

I hope to be excused for the length of this Report, and especially for dwelling upon subjects apparently of small importance, or upon such as Government may already be possessed of. The i mission were in a to commo of the them, an could, fo the agribilities their me of locati And i should n Viscoum fortunat

EMIGRATION.

349

The instructions upon which I embarked upon my mission from the late Right Honourable Secretary were in a great measure verbal, who enjoined upon me to communicate freely and fully with the Governors of the different provinces, and to obtain from them, and all other sources, whatever information I could, for the use of His Majesty's Ministers, as to the agriculture, soil, commerce, resources and capabilities of the Provinces, especially with a view to their means of receiving emigrants, and the best mode of locating them.


And if my attempts at the performance of this duty should meet the approbation of the Right Honourable Viscount Goderich, I shall esteem myself particularly fortunate, and subscribe myself with great respect,

> His Lordship's very obedient and very humble servant, JOHN RICHARDS, Commissioner.


> > 6

They) idea there c purs inhaiple of s, Goachine m the North ely be nd the ne and parted, crease. 29,000 settled nearly se now e write quently ess for in the turned results

Report, arently rnment



APPENDIX.



APRENDIX.

PAPER A, PAGE 5, INTRODUCTION.

P

THE subject of the rendering English or Irish ablebodied paupers, who are useless and burdensome at home, useful members of the British community by colonization, has, of late years, appeared of such importance on all hands, that many plans have been formed for its promotion, and many calculations made of the probable expense. We give a series of these calculations, and the results of some experiments already made, beginning with the calculation of Mr. Talbot, made as far back as 1823, adding his sentiments thereon, by which will be seen the improvements which have progressively been made even in the saving of expense, both in favour of the individual emigrant, and of local authorities, who may wish in this manner to dispose of their industrious unemployed poor, as an act both of philanthropy to the individuals, and a future benefit to the mother country. When the subject of colonizing families in the Canadas was first mooted, it was supposed full of difficulty, and connected with a heavy expense; and no other plan appearing at first feasible, but the plan of farming location, and preliminary support, two hundred pounds was talked of as the minimum at which such an object could be accomplished.

"I am decidedly of opinion,' says Mr. Talbot, ' that

Ь

much less than two hundred pounds, given to each family consisting of five members, without requiring it to be repaid, would be fully adequate to their removal and settlement, and to place them in circumstances out of which, with frugality and industry, a decent competency for themselves and their posterity would in due time If government would employ some of those arise. ships which are now laid up and rotting in various parts of the world, or other more convenient vessels, in the transportation of emigrants' to Upper Canada, a family of five persons, three of whom are supposed to be children, might be conveyed to the seat of government of Upper Canada for less than twenty pounds, including provisions of every description. It is equally clear that forty pounds would support them for one year after their arrival, besides procuring them the necessary implements of husbandry, and such stock as would enable them to dispense with any further assistance during the rest of their lives.

Admitting that Government would send such a family out in their own vessels, the wages of seamen, the wear and tear of the ship, and suitable provisions for five persons, might be paid for from any part of Great Britain or Ireland to Montreal, for . .£12 0 Passage from Montreal to York, if in Government boats, allowing the Government the hire of the hands, and the price which the provisions might cost 8 From York to land set apart for their admission, the distance not exceeding 100 miles, conveyed by the oxen which should be purchased for them

£21 O

Brou A yoke be pu Two co Two a: nine Some in nitur Buildin tlers Provisi barre per b dolla

"This that is class; hundred give the for, if instead less tha amount would t those of haunted would *Years*".

> * On of this did befor

ìi

iii

	£60	1	0
dollars per barrel	8	11	0
per barrel, and one barrel of pork, at eight			
barrels of flour, at two dollars and a half			
Provisions * for twelve months,—say twelve			
tlers of the lower class generally build .		10	0
Building a common log-house, such as set-	•		
niture, such as pots, kettle, &c.	2	0	0
Some indispensable articles of household fur-			
nine harrow teeth	2	0	0
Two axes, two hoes, irons for plough, and			
Two cows	6	0	0
be purchased in England	. 13	0	0
A yoke of oxen, sled and chain, if the latter	•		
Brought forward	£21	0	0
-			

"This sum appears to me to be fully sufficient to do all that is really necessary to be done for settlers of this class; and if it be possible to lend such persons two hundred pounds for ten years, it is certainly possible to give them sixty pounds without requiring it to be repaid; for, if two hundred pounds were put out to interest, instead of being lent to the settlers, that sum would, in less than ten years, produce considerably more than the amount proposed to be gratuitously given. How different would the feelings of persons in this situation be, from those of persons subject to have their minds continually haunted with the dread of an enormous debt, which they would be utterly unable to discharge! *—Talbot's Five Years' Residence*, vol. ii. p. 203.

With a view, however, to the providing for poor emi-

* On these provisions, and the milk of their cows, settlers of this class will subsist much more comfortably than they did before they came to the country.

b 2

ach fag it to val and out of etency ie time those s parts , in the family)e chilient of cluding ar that er their impleenable ing the

grants, by sending them to the Canadas, there are two modes of their settlement there. The first is, by merely assisting them to cross the ocean, and perhaps to get to the upper province, and then leaving them to seek for employment as servants, and to work their own way as labourers for others, at least in the first instance. By this mode their passage money to the field of employment is all that is required, and is easily calculated. Mr. A. C. Buchanan, in the sketch of a plan laid before the Committee of the House of Commons, when sitting on the subject of Emigration (vide Third Report, Minutes of Evidence, p. 437), calculates that, conducting emigration upon an extensive scale, families, after a pound has been advanced by their friends to carry them to their interior settlement, may be sent to Canada by a scale of cost such as the following:-Adults, for 41.; persons under fourteen years of age, 31. 10s.; children under ten years, 2l. 10s.; under six, 1l. 10s.

By a second calculation (vide Minutes of Evidence. p. 455) for the freight of a family, consisting of a man, wife, and three children, requiring five tons register of ship's burden, including expense of water, fuel, &c. 61. 10s. Provisions for fifty days for such a family, if Irish or Scotch, he calculates at the rate of 13₄d. per day, is only 21. 16s. 3d.; but, if English, he allows 161d. per day, or 3d. per day more-namely, £3 8 9 0

Add passage money as above 6 10

Will estimate the family to be carried out for $\pounds 9$ 18 or averaging 1l. 18s. 6d. a head, young and old.

When sixty-five able-bodied labouring men emigrated from Corsley, in Wiltshire, in 1830 (see Paper D in this Appendix), their expenses of voyage and outfit, including 20s. or 30s. given them upon landing, to find their way farther up into the country, where work is

plentifu average tracts. The is the attentic grant to of a re have cl to the was th ments (conduc and sur an avei appears mittee. the esti a marr 1001., to support session **But** had con fully co justly for of the able ul moving him a o sidering approve useful from th

iv

plentiful, amounted, says Mr. Poulett]Scrope, 'on an average, to about 6*l*. a head.'—*Vide Mr. P. Scrope's Extracts, Introd.*, p. 10.

The next mode is that spoken of by Mr. Talbot, and is the one on which Government bestowed so much attention in 1827—namely, not only carrying the emigrant to Canada, but supporting him there in the shape of a regular farming colonist, until the land he may have cleared makes a return for his labour, with a view to the ultimate repayment of the sum advanced. This was the mode upon which the great colonizing experiments of 1823 and 1825, under Mr. Peter Robinson, were conducted, in which families were transported, located, and supported for fifteen months on their settlement, at an average expense of about 22l. 1s. 6d. per head. It appears, by the Third Report of the Emigration Committee, that for the emigrants sent out at these periods the estimated expense applying to a family, consisting of a married couple and three children, was calculated at 100*l*., to cover their location, and enable the family to support itself, and at the end of seven years to be in possession of a surplus income of 15*l*. per annum.

But it was given in evidence by Mr. Robinson, who had conducted these early experiments, that 60*l*. would fully cover this expense; and thence the Committee justly founded an argument, \dot{a} fortiori, for the success of the emigrant, and for its own confidence in his being able ultimately to repay the sum advanced for so removing him from pauperism and misery, and making him a comfortable proprietor in a British colony. Considering the particulars of this last estimate, received and approved of by the Committee, as furnishing information useful to the colonizer at his own expense, we give it from the *Third Report*, p. 23.

re two merely get to eek for way as e. By mployulated. before sitting •t, Milucting after a y them ada by or 41.; hildren

idence, a man, ister of el, &cc. mily, if <u>4</u>d. per s 16<u>1</u>d. 8 9 10 0

igrated r D in tfit, into find work is ¥

Average Estimate of the Expense of settling a Family, consisting of one Man, one Woman, and three Children, in the British North American Provinces, distinguishing the various items of Expenditure.

Expenses of conveyance from the port of disembarkation to place of location . £10 0 0 Provisions, viz.—rations for fifteen months for one man, one woman, and three children, at one pound of flour, and one pound of pork for each adult, and half that quantity for each child, making three and a half rations per diem ; pork being at 4l. per barrel, and flour at 11.5s. per barrel . 40 6 10 Freight of provisions to place of settlement 1 10 10 House for each family.

IMPLEMENTS, ETC.

IMPLEM	EN	rs,	R.I	C	•			
Four blankets .			•		£0	14	0	
One kettle		•		•	0	5	10	
One frying-pan			•		0	1	3	
Three hoes				•	0	4	6	
One spade .			•		0	2	9	
One wedge .					0	1	4	
One auger .					0	2	2	
One pick-axe .					0	2	0	
Two axes .					1	0	0	
Proportion of gri	nds	tor	ies	,				
whip-saw and	cro	ss-	cu	t				
saw					0	14	0	
Freight and charge	es or	n di	tto	,				
15 per cent.			•		0	10	2	
	S	ter	lin	5	3	18	0 6	equal

8 0 equal to currency 4 6

£56 4 4

8

Brou Cow . Medici Seed co Potatoo

Propor depô Ditto f show

But 61. wow the emi its loca instanc articles cessive 481. 100 and by 401. V batim. • A thin of lan

> Four p pota One-eig one p

Two he

foi

vi

Brought forward . . .

£56

.

Cow Medicines and medical attendance . . 1 Potatoes, five bushels at 2s. 6d. 12s. 6d. 0 14 0 **Proportion** of the expense of building for the depôt 1 0 Ditto for clerks, issuers, and surveyors, to show the lots 1 5 0 £60 sterling is equal to currency £66 13 - 4 But Mr. A. C. Buchanan, calculating afterwards that 61. would be sufficient for transporting each family, when the emigration was on an extended scale, to the place of its location; and seeing that a cow could, in the first instance, be dispensed with, as well as that some of the articles of diet could be economised, gave in two successive estimates, the first of which amounted only to 481. 10s. (see Appendix to the Third Report, p. 553), and by the latter he undertook to settle the family for 401. We give the last laid before the Committee, verbatim. • A third Estimate for Locating a Family in the Colonies of North America-a Pauper Emigrant from Ireland; each family to consist of man, wife, and three children—say three and a half full rations per day, for 450 days. Four pounds of flour, India meal, and oatmeal, with d. potatoes in lieu occasionally 6ł One-eighth pound of molasses or maple sugar, 1d. one pound of pork, 4d. 5 Two herrings or other fish 2 is 134

^ramily, e Chiles, dis-

0 0

6 10 10 10

6 8

4 4

Say $13\frac{1}{2}d$. per day for 450 days, is . £25 6	3						
One pair of blankets 0 6	0						
Two hoes, 2s. 10d.; two axes, 16s. 0 18	10						
One auger and one iron wedge 0 3	0						
Proportion of grindstone 0 5	0						
Medical attendance 0 10	0						
Seed grain and potatoes 1 0	0						
Log-house	0						
Transport to location 6 0	0						
A young pig 0 6	6						
Proportion expense of building store-							
house, clerks, &c. &c	0						
Incidents 0 14	5						
£40 0	0						

^c In the foregoing estimate I presume that the emigrant provides himself with a spade, a kettle, and at least one pair of blankets—in fact, he will have to provide himself with necessaries of this sort for the voyage out.

⁶ I maintain, taking in the average of New Brunswick, Lower Canada, &c., that 6*l*. is fully adequate to cover any expense of transport to location, unless you select situations of the most difficult access and distance; and with previous arrangements, and ample time given for contracts, I have not the shadow of doubt but provisions may be furnished at prices stated, taking present price as a data; and I presume the emigrant will feel himself more at home with his herring and potatoe, oatmeal, &c. and a little bit of pork, than if altogether fed on salt pork and flour, the latter of which the Irish peasantry are totally ignorant of using with management.

'No cow is introduced, as I have before stated, as it is considered, for the first twelve months, the emigrant will not possess means of feeding one; and if he is industriou young obtain f

Minute

We ant, as: as appl nexed to educate the poc of the rations. support peasant fact on classes. tioned 1 regimer rations the hills broke o ness of

• IF the country warm-l

> • whose whose mote th

Viii

dustrious, he will easily earn by his labour the price of a young two year old heifer in calf, as soon as he can obtain fodder for her keeping.

(Signed) A. C. BUCHANAN.' Minutes of Evidence, Third Report, p. 463.

We cannot but think the above estimate very important, as affording valuable information to local authorities, as applying to poor Irish families; and the remarks annexed to it, as tending to correct a material error usual to educated men, in their arrangements for the support of the poor, as well as affording a stimulus to the industry of the emigrant himself by the mode proposed. These rations, as allowed by Mr. Buchanan, are a most liberal support compared with the starvation to which the Irish peasant is frequently subject; and there is an illustrative fact on record, as applying to modes of feeding certain classes, which is both curious and applicable. It is mentioned by Col. Stewart, in his sketches of the Highland regiments, that when first put under the usual English rations of beef and bread, after being brought fresh from the hills, many of the men took sick, and the skin of most broke out into boils and blotches from the unusual richness of their food.

PAPER B, PAGE 6, INTRODUCTION.

[•] IF thousands and tens of thousands of our unfortunate [•] countrymen,' says Mr. Talbot, speaking, with much warm-hearted feeling, on this subject,—

> "Whom fortune dooms to scythes and spades, And all such hard, laborious trades,"

"whose seemingly-inalienable inheritance is poverty, and whose every nerve is continually on the stretch to promote the comfort and independence of others, could only

and at to provoyage

nswick, o cover u select e; and ven for visions nt price himself eal, &c. alt pork try are

d, as it nigrant ie is inix

find their way to this inviting province, how differently would they feel themselves circumstanced, in the course of a few years! In their native country, they are compelled to labour almost unceasingly for masters, whose principal source of wealth is in the toil of the poor and degraded peasant; and, no matter how frugal and industrious he may be, he can never indulge the solitary hope of essentially improving his condition. A scanty subsistence, perpetual toil, and never-ceasing care, are the rewards, and the only rewards, of their most indefatigable exertions. No cheering idea of one day surmounting their difficulties ever darts a transient ray of pleasure into their care-worn hearts. No exhilarating presentiment of future independence ever visits them, to dispel the gloom of despair from their benighted minds, or to lighten the burden of sorrow from their unaspiring souls. Born without a worldly inheritance, they live without a worldly hope, and die without a worldly consolation. How different would be their lot, if once safely landed on the western shores of the Atlantic! Here after labouring a short time for others, they would be enabled to labour for themselves; by which they might not only procure a comfortable livelihood, but also an absolute and permanent independency for themselves and their families, however numerous. The question is, -" How are such persons to find their way across the ocean?" For my part, I am not able to say. It is well known that men of this description seldom realize a sum of money sufficient to equip them for a voyage across the channel; and yet we find many persons of this class in Canada, and in almost every part of America.'-Five Years' Residence in the Canadas, by E. A. **TALBOT**, Esq., vol. ii. p. 191.

' It is not, however, my intention,' he adds, in another place, ' to encourage any man to emigrate, whose circumstan Nor is it undertak great bei to state f I a poor without endeavo object co if I could my expe common contente necessar situation " middle sessor of from the ashamed for my o by indus which th -Ibid.

P

An Acc ship of by P. the H derati Chief to the My pare were bro

x

ferently : course re comwhose oor and and insolitary scanty are, are st indelay surit ray of larating them, to l minds, aspiring ney live v consoce safely Here ould be y might also an emselves estion is. eross the r. It is realize a voyage rsons of of Ameby E. A.

another

cumstances allow him to continue in his native country. Nor is it my object to dissuade the unfortunate from an undertaking, which must eventually be attended with great benefits both to him and to his posterity. I wish to state facts, and allow others to reason on them. Were I a poor Irish peasant, compelled to toil year after year, without a hope of bettering my circumstances, I would endeavour to find my way to this country, if such an object could be achieved by any human exertions. Nay, if I could not otherwise obtain money sufficient to defray my expenses, I would attire myself in the habit of a common beggar, and for seven years, if necessary, would contentedly solicit alms, in order thereby to amass the necessary sum to effect my object. Were I even in a situation similar to that of many of your depressed " middle-men," the parent of a large family, and the possessor of but a small pittance for their support; unable, from the remembrance of better days, "to dig," to "beg ashamed," I would, for the sake of my family, but not for my own, remove at once to the western world, where, by industry, my children might attain that independence which they could never attain in their native country." -Ibid. p. 221.

PAPER C, PAGE 17, INTRODUCTION.

AN ACCOUNT of the FIRST SETTLEMENT of the Township of Hull, on the Ottawa River, Lower Canada, by P. WRIGHT, Esq. Delivered to the Committee of the House of Assembly, appointed to take into consideration that part of his Excellency the Governor-in-Chief's Speech, of the 16th December, 1820, relative to the Settlement of Crown Lands in Lower Canada.

My parents were of the county of Kent, England, and were brought up to the farming and grazing business.

xi

They emigrated to the province of Massachusetts, in New England, where I was born, in the year 1760; and there I lived until I was thirty-six years of age, in the occupation of farming and grazing.

In 1796, I came to Montreal, in Canada, to explore the country, being determined to change my residence into Canada, having a large family to provide for. After spending some time in exploring the country, I returned to Woburn, the place of my birth, and in 1797 I came again to Canada, and visited Quebec; I then viewed the country on both sides of the St. Lawrence, the whole of the distance from Quebec, until I arrived at the Ottawa, or Grand River, in the township of Hull, taking some time to explore and examine the country, but more particularly the parts bordering on both sides of the Ottawa. **I** also particularly examined the said river, as respects navigating it, with the advantages and disadvantages attending a new settlement in that country. After spending some time in the above pursuit, I returned home to Woburn.

In the year 1798, I came again to obtain further information, as regards the local situation of the lands on the Ottawa, or Grand River; which having done, I returned to Massachusetts, with a determination to commence a settlement on its fertile banks. I endeavoured to hire some axemen, but could not succeed, in consequence of the great distance, having to go eighty miles beyond any settlements, as was the situation of the country bordering on the Ottawa at that time.

This part of the country has immense resources in fine timber, not only merchantable, but for making ashes, sufficient to furnish great supplies for any foreign market, even to load a thousand vessels. This part of the country was unknown or unthought of to the inhabitants of Montreal, except the North-West Company, whose interest the then a desire Canada. of establ in Massa the Otta returned nearly as That t

one-hund forty-five rather i little dor wards n however miles far our cou the hea is remar ciently c tioned pl of the 1 from the think th more tre we acco trees in in the b until we enabled the timt soil, whi after ha townshi

xii

setts, in 60; and e, in the

) explore
:esidence
ir. After
returned
7 I came
ewed the
whole of
Ottawa,
ng some
ore parOttawa.
respects
vantages
er spendhome to

ner inforlands on ne, I reto comeavoured n consenty miles n of the

ng ashes, ign marrt of the nabitants 7, whose interest it appeared to be to keep the said country in the then uninhabited state, and consequently not feeling a desire to recommend a settlement in this part of Canada. However, not wishing to give up my intentions of establishing a settlement, I hired two respectable men in Massachusetts, for the purpose of going with me to the Ottawa, and after having viewed the country we returned home, and they made a report to the public nearly as follows :—

That they had ascended the Ottawa, or Grand River, one-hundred and twenty miles from Montreal ; the first forty-five miles they found some settlers, who appeared rather inactive, as far as related to their farms, but little done, to what, apparently, might be done, towards making themselves independent farmers. We. however, ascended the Ottawa, up the rapids, sixteen miles farther, to the head of the Long Sault, continuing our course sixty-four miles farther up the river, from the head of the Long Sault, to Hull; the river is remarkably smooth, and the water still, and sufficiently deep to float a sloop-of-war; at the last mentioned place we proposed to explore the township back of the river; accordingly we spent twenty days, say from the 1st to the 20th October, 1799. I should think that we climbed to the top of one hundred or more trees to view the situation of the country, which we accomplished in the following manner; we cut smaller trees in such a manner as to fall slanting, and to lodge in the branches of those large ones, which we ascended, until we arrived at the top. By this means we were enabled to view the country, and also the timber, and by the timber we were enabled to judge of the nature of the soil, which we found to answer our expectations; and after having examined well the local situation of the township of Hull, we descended the river, and arrived,

xiiı

after much fatigue, at Montreal, where we gave a general description of our discoveries, and returned home to Massachusetts, where, after a report was made public about the situation of this part of the country, I was enabled to obtain and hire as many men as I wanted to commence a new settlement.

I immediately hired about twenty-five men, and brought them, with my mill irons, axes, scythes, hoes, and all other kinds of tools I thought most useful and necessary, including fourteen horses and eight oxen, seven sleighs and five families, together with a number of barrels of clear pork, destitute of bone, of my own raising, all of which left Woburn on the 2nd of February, 1800, and arrived in Montreal on the 10th. After a short stay in Montreal, we proceeded on our route for the township of Hull, making generally amongst the old settlements about fifteen miles per day, for the first three days, owing to our horses and oxen travelling abreast, and our sleighs being wider than what is usual in this country; under these difficulties we travelled the three first days, stopping with the habitants those three nights, until we got to the foot of the Long Sault, which was is the end of any travelled road in that direction in Lower Canada. Being eighty miles from our destination, and no road, we found that it was impossible to proceed, in consequence of the depth of snow, and were therefore obliged to make a stand, and set one part of our men to alter our teams so as to go singly, and the other part of the men to proceed forward to cut the road. After making the necessary preparations, we proceeded on to the head of the Long Sault, observing, before night came on, to fix upon some spot near water to encamp for the night, particularly observing that there were no dry trees to fall upon us or our cattle, and if there was, to cut them down. Then we cleared away the snow, and cut

down trees children sle blankets ro standing tre the night : cheerful and having no la to complain sleep upon, ancient Soy and prepare our journey to keep our foraging tea rear, and in days, obser camp, until **From** that p upon the ice about sixty-: with me the ice. and like had ever tra journies had very slow, as losing any o trying every about one fo whether the axe. I cannot

particulars o

the greatest

journey up

and his wife

xiv

home to ade public try, I was wanted to

id brought s, and all necessary, en sleighs barrels of ng, all of 1800, and rt stay in wnship of ettlements ree days. reast, and his counhree first e nights, hich was in Lower ation, and roceed, in therefore ir men to er part of fter makon to the came on, ip for the dry trees as, to cut , and cut

APPENDIX.

down trees for fire for the whole night, the women and children sleeping in covered sleighs, and the men with blankets round the fire, and the cattle made fast to the standing trees. In this situation about thirty of us spent the night; and I must say that I never saw men more cheerful and happy in my life than they seemed to be.having no landlord to call upon us for our expenses, nor to complain of our extravagance, nor no dirty floors to sleep upon, but the sweet ground which belonged to our ancient Sovereign,-observing to take our refreshment and prepare sufficient for the day, so as to lose no time on our journey when daylight appeared, always observing to keep our axemen forward cutting the road, and our foraging team next the axemen, and the families in the rear, and in this way we proceeded on for three or four days, observing to look out for a good place for our camp, until we arrived at the head of the Long Sault. From that place we travelled the whole of the distance upon the ice until we came to the intended spot, which is about sixty-five miles. My guide that I had taken up with me the fall before, was quite unacquainted with the ice, and likewise the whole of our party, as not one of us had ever travelled up this ice before,-our three former journies had been by water. We travelled up the ice very slow, as we were very much intimidated for fear of losing any of our cattle, keeping our axemen forward trying every rod of ice, the ice being covered with snow about one foot thick, so that it was impossible to know whether the ice was good without sounding it with the axe.

I cannot pass over this account without giving the particulars of a savage, so called, from whom I received the greatest humanity it is possible to express. On our journey up the river on the first day, we met a savage and his wife drawing a child upon a little bark sleigh:

1

they looked at us in astonishment, at seeing our habit. they viewed us as if we had come from some distant part. or from the clouds,—they were so astonished walking round our teams, as we were then halted, and trying to make discourse with us concerning the ice, but not a word could we understand from him. We observed him point to the wood as if giving directions to his squaw to go into the woods and make herself comfortable; she immediately left him and went off into the woods, and he immediately went to the head of our company without the promise of fee or reward, with his small axe, trying the ice at every step he went, as if he had been the proper guide or owner of the property. We passed on until we found night coming on, and the banks of the river being so high, say about twenty feet, and that it was impossible to ascend them with our sleighs, we then left our sleighs upon the ice, and ascended the banks of the river, cleared away the snow, cut down large trees as usual to make a fire, carefully observing that no stooping or dead trees could fall upon us. After cooking our supper and getting our regular refreshments, we then brought up our bedding and spread round the fire, and made ourselves as comfortable as possible, having nothing over us but large trees and the canopy of the heavens. Before daylight in the morning, we cooked our breakfast and provisions for the day, and, as soon as daylight appeared, we were ready to proceed on our march. I must observe that our Indian behaved with uncommon civility during the night, taking his regular refreshments with us, and proceeded to the head of the company, as he had done the preceding day, with uncommon agility.

All being under way as soon as daylight appeared, we proceeded on this day as usual, without meeting with any accident. When night was approaching, we did the

same as th early in th taking the snow, it to about sixt ship of H brush and twenty feet seen us sa gave us to squaw and his great s having to g men thank him under he left us arrived at diately, wit first tree, f endeavoure done, we co for the erec clearing, ar dation of th cutting and that live at and viewed ment, and quite unacq They also which we have harnessed in cattle, &c., their childr never seen a

xvi

our habit. cattle,-. tant part. l walking trying to out not a erved him squaw to able; she ls, and he v without xe, trying the pro-1 on until the river t was imthen left ks of the trees as stooping king our we then fire, and r nothing heavens. breakfast light ap-I must n civility ents with s he had

ared, we with any did the

same as the night before, and likewise began our march early in the morning in much the same way, our Indian taking the lead as before. Owing to the deepness of the snow, it took us about six days in passing up this river, about sixty-four miles, and we arrived safe at the township of Hull. After some little trouble in cutting the brush and banks, we ascended the height, which is about twenty feet from the water. Our savage, after he had seen us safe up the bank, and spent the night with us. gave us to understand that he must return back to his squaw and child, and after receiving some presents for his great services, he took his departure for his squaw, having to go at least sixty miles when he left us. Our men thanked him in the best manner they could make him understand, and three times huzzaed him, and he left us in great spirits, being well pleased. We arrived at this place on the 7th of March, and immediately, with the assistance of all hands, we felled the first tree, for every person that was able to use the axe endeavoured and assisted in cutting: after having so done, we commenced cutting down and clearing a spot for the erection of a house, and we continued cutting, and clearing, and erecting other buildings for the accommodation of the families and men. And as we commenced cutting and clearing, the chiefs of two tribes of Indians that live at the Lake of the Two Mountains, came to us, and viewed all our tools and materials with astonishment, and would often whoop and laugh, as they were quite unacquainted with tools, or things of that nature. They also viewed with astonishment the manner in which we harnessed our horses, and oxen, &c., all being harnessed in pairs. They seemed to view all our things, cattle, &c., with great pleasure : some of them fetched their children to see the oxen and horses, they having never seen a tame animal before, being brought up near

xvii

the great lakes upon the westward; they would also ask the liberty of using one or two of our axes, to see how they could cut down a tree with them, as their axes are very small, weighing only half a pound, our axes weighing from four to five pounds. When they had cut down a tree, they would jump, whoop, and huzza, being quite pleased with having cut down a tree so quick. They received a glass of rum each, and returned to their sugarmaking in the greatest harmony. They continued very friendly to pass backward and forward for about ten days, often receiving small presents, for which they made me returns in sugar, venison, &c. Their chiefs assembled together, and procured an English interpreter of the name of George Brown, formerly a clerk in the Indian trade, who also had an Indian wife and family, and spoke both languages. They requested him to demand of me by what authority I was cutting down their wood, and taking possession of their land. To which I answered + by virtue of authority received at Quebec from their Great Father who lived on the other side of the water. and Sir John Johnson, who I knew was agent in the Indian department, for through him they received their yearly dues from Government.

They could hardly suppose their Great Father, or other persons at Quebec, would allow me to cut down their timber, and clear their land, and destroy their sugaries and hunting ground without consulting them, as they had been in the peaceable and quiet possession of these lands for generations past. I must consider that these falls and rivers were convenient for them to carry on their business, and that their families wanted support as well as mine.

I told them that I had got regular documents from their Great Father, which I had received at Quebec, and also orders from Sir John Johnson so to do; and I had been to my and brough business int produce wh state to the that if they make comp tion out of

They beli have been t upon that s sugaries, an of their fam ties that wo beaver, dest and causing clearing off which would pectations.

I told the and materia or fishing, endeavour t but as to th land was all them, that ence to then to have a s with all the which they

They answ and are sur all these me always tell u that you con

C

xviii

also ask see how axes are s weighut down ing quite They ir sugarued very bout ten iey made s assemter of the e Indian nd spoke d of me ood, and inswered om their ie water. it in the ved their

, or other wn their sugaries as they of these hat these carry on upport as

nts from ebec, and ind I had C

been to my country, being five hundred miles distant and brought all these men and materials to carry the business into effect, and the documents I was ready to produce when regularly called for; and I had further to state to them, from the mouth of Sir John Johnson, that if they injured me, or any of my property, to go and make complaint to him, and I should have remuneration out of their yearly dues.

They believed that if I had stayed at home it would have been to their interest, as they had great dependence upon that situation, it being the chief hunting-ground, sugaries, and fisheries, &c., which was the chief support of their families, and they were afraid of further difficulties that would arise between us, such as taking their beaver, destroying their deer, breaking up their sugaries, and causing a deal of trouble; that I must know that clearing off the forest was driving back their game, which would totally dislodge them of their former expectations.

I told them that they must be sensible that the tools and materials which I had brought were not for hunting or fishing, but for the clearing of land, and I should endeavour to protect their beavers and fishing-ground, but as to the sugaries, them I must make use of, as the land was already given me. I would observe further to them, that this establishment would be a great convenience to them, and was intended so by their Great Father, to have a settlement and mills in order to supply them with all their provisions instead of going to Montreal, which they knew was a dangerous and difficult passage.

They answered, we know the passage is very difficult, and are surprised how you found the way here with all these men, baggage, and cattle. The white people always tell us fair stories to drive us back; you tell us that you come here for farming, and that you will protect

c 2

our beaver hunts, fisheries, &c.; but we know that you have got guns, powder, and shot—what are you going to do with them? We observed that all our farmers where we come from keep guns, powder, and shot to protect our farms, such as killing hawks when they come upon our poultry, the squirrels that eat our grain in the fields, bears when they kill our hogs and calves, and wolves when they kill our sheep.

They then said, that is all very good, if used for that purpose; but if you do as other white people have done. you will make use of the guns for killing our beaver. deer, otter, musk-rats, and bears; we are afraid you will not be contented upon your own lands, but will go out at a distance to our ponds and take our beaver, and then, for retaliation, if we should come and take your sheep and cattle, that will bring on difficulties and disputes, and that will not answer. You say that our Great Father is making this settlement for our good, but we are afraid it will be to our disadvantage, instead of doing us good. I told them I had received strict directions to use them well, and I intended so to do; and if they would go to their sugaries, and collect all their materials that they wished to part with, as they had finished making sugar, that I would pay cash for them at a fair price.

They agreed that this was very fair, and accordingly it was done, and the amount was paid, which was under five pounds; and they assured me, that as I appeared to be very honest and fair with them, they would always be so with me, and that they had one more offer to make me,—that if I would give them thirty dollars they would give up their claim to the lands. I told them that I had offered to show them all my titles from their Great Father, and would wish to have them produce their titles, as that was the way we white people made our arrangements respec money on a produced m They observ rangement was made b ness, and th but that the doubted right told them, t they had in islands befor an island cal Long Sault, a willing that v the same. I had collected positive right in their own (they had dor annual prese account of th They observe them, as their they would a should go to the Commissa Lukin; I agi was to be dec and Sir John to the lands, f and that they session of it; the same. I he had ever m

XX

that you u going to ers where o protect ome upon the fields, id wolves

d for that ave done. r beaver. fraid you ut will go aver, and ake your and disour Great l. but we of doing ections to d if they materials finished it a fair

rdingly it as under peared to llways be to make ey would at I had ir Great eir titles, arrange-

ments respecting lands, and I could not give them any money on account of the land business until they produced me papers that they had a right to them. They observed to me that they did not make the arrangement themselves with the Great Father, but it was made by their ancestors prior to their doing business, and they had no papers to show at this time, but that they always supposed that they had an undoubted right to the lands from what their fathers had told them, together with the islands in the river; as they had in Montreal given leases of some of those islands before Peter Lukin, notary public, particularly an island called Studdier's Island, in the rapids of the Long Sault, about seventy miles below, and that they were willing that we should make further inquiry respecting the same. I said that, according to the information I had collected from their Father at Quebec, they had no positive right to any lands, nor could they hold any title in their own capacity, and if they had leased any lands, they had done wrong, for they knew that they received annual presents from the Government, which were on account of their relinquishing all claims to the lands. They observed, that if that was the case it was hard on them, as their annual presents were but trifling, and that they would revert to their superiors, to decide that I should go to Montreal to Sir John Johnson, Mr. Lee. the Commissary of the Indian department, and to Mr. Lukin; I agreed to go the next moon, and their answer was to be decisive. I accordingly went the next moon, and Sir John Johnson told me, the Indians had no right to the lands, for they had their presents in lieu of land, and that they could not hinder me from the lawful possession of it; I also went to Mr. Lee, and he told me the same. I then went to Mr. Lukin, and asked him if he had ever made out the said lease to Mr. Studders, and

xxi

he told me he had done so. I asked him if he supposed he had any right or authority so to do; he observed. that that was more than he could answer,-he made it his rule, as a notary public, when two persons came to him, and asked him to do a piece of writing between them, that he did it according to their directions, and it was their business to understand the propriety or impropriety of the same. I then returned home to Hull, and made my report, in the following manner, to the Indians: -That Sir John Johnson, Mr. Lee, and Mr. Lukin, had observed to me, that they had no right to the lands, as they received presents as a compensation; and requested me to observe to them, that their Great Father expected them to treat me as the owner of the soil, and not injure any of my property in any way or manner, and to treat me as their brother, and for me to use them in as friendly a manner as circumstances would allow, and to tell them that they must not lease any lands or islands; if they did, it would have a tendency to destroy their yearly presents. They answered, that they had never understood it in that nature, but they did not know that they had any reason to dispute the report made by me, although it appeared hard to them, and they found that they had not the advantages they thought they had before, and, for the future, I should always find them friendly. They then agreed that I should be a brother chief, and if any difficulties occurred, it should be settled by mutual agreement amongst the chiefs. Then they proceeded to crown me in their usual manner, as a brother chief; then we dined together, and kissed each other's cheeks, and a number of other ceremonies passed, too numerous to mention,—such as burying the hatchet, and a number of other usual Indian formalities. Since which, we have often assembled together in the greatest harmony in both villages, upon various occasions, all of which has understandi for the law 1 was acquair garded just these twent After ha tinued cutti of a house, erecting oth families and As I had I gave freel they took to buds of fa through the In this way and I neve the month good spirit making to I was als ing so very nation, I1 reverse of four feet fr vegetation otherwise. knew it in ragement, country in easier that life to the We . co1 March, A

xxii

which has been with the greatest friendship and good understanding, without having to revert to one question for the law to decide. I must acknowledge, that I never was acquainted with any people that more strictly regarded justice and equity, than those people have for these twenty years past.

After having arranged with the Indians, we continued cutting down and clearing a spot for the erection of a house, and we continued cutting and clearing, and erecting other buildings, for the accommodation of the families and men.

As I had laid in a good stock of hay and grain, which I gave freely unto my cattle, I was surprised to find that they took to the woods, living upon browse, such as the buds of fallen timber, and the joint rush that stood through the snow, which was about seven inches deep. In this way, the horses and oxen finished out the spring, and I never saw working cattle in so good condition in the month of June as they were, being in full flesh and good spirits. Our grain was used by the men, thereby making to me an additional saving in provisions.

I was also much surprised to find the snow disappearing so very soon by thawing underneath, and, on examination, I found no frost in the ground; being quite the reverse of Massachusetts, where there is from three to four feet frost in the ground in the spring, which prevents vegetation from coming forward so soon as if it were otherwise. The spring opened much earlier than I ever knew it in Massachusetts, which gave us all great encouragement, all the men being much pleased with the country in finding vegetation come forward so much easier than they were accustomed to see it: which gives life to the farmer, and is the support of agriculture.

We continued cutting down during the whole of March, April, and May, building, and putting in our

upposed bserved. : made it came to between is, and it r impro-Iull, and Indians: ikin, had lands, as 'equested expected ot injure 1 to treat m in as v, and to ' islands; roy their ad never now that le by me, ound that / had bend them ı brother be settled 'hen they ier, as a ssed each es passed, e hatchet. s. Since e greatest ns, all of

xxiii

xxiv

APPENDIX.

vegetables and garden-stuffs, &c., and continued to do so, until we began to burn our fallows (which is the timber felled in rows) for winter wheat, which ought to be put into the ground in the month of August, to expect a good crop. Our provisions now began to run short, and we were obliged to go to Montreal, a distance of 120 miles, to obtain means of subsistence until our crops could be harvested. This circumstance retarded, in some measure, the advancement of the settlement. Our only communication was by water, and the navigation of the river, particularly the Long Sault, was entirely unknown to our men, and those who understood the manner of going up and down the river, could not be hired short of three dollars per day. The swiftness of the water, and crooked channel, being interrupted with large rocks and reefs of stone projecting into the river and the waters, rising and falling about fourteen feet on those rapids, owing to the north waters or spring freshets, being compelled to pass as near the shore as possible, to have the benefit of tow ropes, renders the navigation very difficult.

The year 1800 was spent in clearing land, building, and raising vegetables and roots. Among the latter was about 1000 bushels of potatoes, which I put into the ground (to keep them through the winter) so deep that I lost the whole of them by the rot, occasioned by the heat of the ground. We prepared some land for the fall wheat, and sowed about seventy bushels upon seventy statute acres, and prepared about thirty acres for spring wheat and peas: also a great deal of time spent in going to Montreal for provisions. Seeing my people were going on well, and comfortable as to provisions, houses, &c., I gave directions how to proceed until my return.

1801.-I returned back to Woburn in Massachusetts and at the same time carried my men home, according to our agreement, and paid them off; but the greater part of then an agreemen better in the sachusetts. sowing in th the second wheat I eve thirty-six by this barn wa wheat by se 3000 bushel threshed it c upon that ac this year, co ten men, ar and placed 3 acres; it bei Gatineau riv the whole to we knew of I should sup In the aut ceeded every anything tha of 42 degree which was th accustomed

three dollars then issued stood farmin plied on app terms; and wheat, and c guantity upo

settlement co

ed to do the timht to be expect a ort, and of 120 r crops in some ur only n of the nknown inner of short of ter, and cks and waters. rapids. ig comave the lifficult. uilding. : latter ut into o deep ned by for the seventy spring 1 going e were houses. turn. iusetts ording greater

part of them came back again the same winter, and by an agreement took lands,—they finding the lands much better in the township of Hull, than in the state of Massachusetts. . This spring finished our spring wheat: sowing in the month of March about thirty acres, I had. the second year of my clearing, 100 acres of the best wheat I ever saw. I immediately built a large barn, thirty-six by seventy-five, and eighteen feet posts, and this barn was not large enough to hold the whole of my wheat by seven stacks: I should suppose there were 3000 bushels at least. I measured one acre, and then threshed it out upon the spot ; there were forty bushels upon that acre. I also surveyed the township of Hull this year, commencing upon the 2nd day of July, with ten men, and continued until the 9th day of October. and placed 377 square posts, being a township of 82,429 acres; it being a bad township to survey, owing to the Gatineau river running at an angular direction through the whole township, and not fordable at any place that we knew of for the space of fifty miles up. This survey. I should suppose, cost me about 900l.

In the autumn I secured all my crops. The crops exceeded every person's expectations that was with me, or anything that we had ever seen or known in the latitude of 42 degrees, and all without the help of manure; which was the more surprising to those who had been accustomed to go to Boston and obtain it at the price of three dollars per load. After closing our fall work, I then issued a notification, that any person who understood farming, and wished to obtain lands, might be supplied on application to me, on the most advantageous terms; and I would lend them a certain quantity of wheat, and other seed, until they could raise a sufficient guantity upon their own farms to repay me. Then the settlement commenced by several persons in that part of

the township which I was entitled to: and I commenced building mills, there being no mills nearer than eighty miles of the township. Before I built my mills, it cost me twice as much to get my grain ground as it did to raise it. I then built a saw-mill, which cost me 800%. and about 5001. in other buildings. I also cleared about 100 acres of land this year, and laid down in grass about the same quantity. I also received a quantity of hempseed from Commissary J. W. Clarke: I sowed it, and it did exceedingly well. I then sent a bundle and gave it to the Hemp Committee, and it was deposited in the Committee Room; it measured fourteen feet long, and very fine. I raised that year eleven parts out of thirteen that was raised in the whole province of Lower Canada; and according to a certificate that I received from the Hemp Committee of Montreal, and another from the Commander-in-Chief, I sent two samples of seed with two bundles of the hemp, and the certificate, to the Society of Arts, and received in return a silver medal. This is a fine country for the growth of hemp; but the reason I did not continue to grow it upon a large scale, was the expense of preparing it for market. My hemp-peelers charged me one dollar per day, or one bushel of wheat, labourers being very scarce in the township of Hull. I sowed nearly 100 bushels of hemp-seed, which I sold in Montreal, at a fair price. I was obliged to send the hemp to Halifax, to find a sale for it. I still continue to grow small quantities for my own use. I also built a hemp-mill, which cost me 300*l*., which mill was by accident burnt, with two other mills. I lost by this accident about 1000*l*.

1803.—I extended my improvements in clearing of lands to about 380 acres, generally sowing down grass on the land that had borne two crops of corn, in order to obtain a quantity of good timothy and clover hay, for wintering a grazing far not sow m tage to the clear some with grasswould go i the quantit mode they

1804.-shop, which in (it conta water, also **an**d **a** tailo establishm workmen. I was oblig iron work Until I co ship of Hu about sev mechanica also comn large scale for grindir tity of land bridges.

1805. course, to making p employed before, an &c. I als some valu of debts d

xxvi

mmenced an eighty lls, it cost it did to me 800%. red about ass about of hempit, and it nd gave it ed in the long, and f thirteen Canada: from the from the with two e Society This is reason I , was the p-peelers of wheat, Hull. I I sold in send the continue so built a s by acciaccident

earing of wn grass , in order : hay, for wintering my cattle: this is one of the first points in grazing farms. I am much surprised the inhabitants do not sow more grass seed; it must be a great disadvantage to them in summering their cattle. If they were to clear some new lands,—high swells of land,—and sow it with grass-seed, there the grass is sweet, and the cattle would go into their barns fat, and would not take half the quantity of fodder to winter them, as they do by the mode they now follow.

1804.—This year I commenced building a blacksmith's shop, which is large enough for four workmen to work in (it contains four pairs of bellows, which are worked by water, also four forges); likewise a shoemaker's shop, and a tailor's shop; with a large bakehouse: all those establishments give employment to a great number of workmen. Before I established these different branches, I was obliged to go to Montreal for every little article in iron work, or other things which I stood in need of. Until I commenced these different branches in the township of Hull, the number of men under my employ was about seventy-five : those were employed in different mechanical businesses, trades, and agriculture. And I also commenced a tannery for tanning of leather upon a large scale; and I obtained from New York a cylinder for grinding of bark, also by water: also cleared a quantity of land, commenced making roads, and built several bridges.

1805.—This year we continued also, much in the same course, to clear off lands, and arranging the new roads, making provisions for new settlers, sowing wheat: I employed about the same number of men as the year before, and laid down more land for grazing, pastures, &c. I also made a trip to Massachusetts, and procured some valuable stock and grass-seed, and collected arrears of debts due to me. xxviii

APPENDIX.

1806.—I now thought proper to post and make up my accounts, and see what I had expended, how much the inhabitants owed me, as I had then expended 20,000 dollars. I had just returned from Montreal, having been down with flour: the expenses of this journey had consumed the whole value of it, as it was conveyed upon sleighs drawn by oxen, and the roads bad. As I had now been six years in the township of Hull, and expended my capital, it was time for me to look out for an export market to cover my imports; no export market had been found, as not a stick of timber had been sent from that place down those dangerous Rapids. I then agreed to try to get some timber ready and try it, and accordingly I then set out to examine the Rapids guite down to the Isle of Montreal. The inhabitants who had been settled there nearly two hundred years, told me it was not possible for me to get timber to Quebec by the route on the north side of the Isle of Montreal, as such a thing never had been done, and never could be done. I said I would not believe it until I had tried it. I prepared my rafts for the spring, and came from Hull down my new-discovered channel for the Quebec market. From Hull we came down all the Rapids of the Long Sault, to the island of Montreal and the river Saint Lawrence: it was a new thing, but a costly one to me. Being a total stranger to navigating the Rapids, we were thirty-five days getting down, as our rafts would oftentimes run aground, and cause us a deal of labour to get them off again, and I had no person that was acquainted with the channel; but having, from experience, learnt the manner of coming down, we can now oftentimes come down them in twenty-four hours: however, after much fatigue, and expense, we arrived at Quebec with the first timber from that township that ever came to Quebec, it can be brought a halfpenny cheaper to Quebec than it can to

Montreal. 1823, upwa brought to same chan of timber c to see seve see four t potashes, a too numera to Quebec. 1808. T ment for obliged to

one-quarte business of for those a lumber bus mills, and had not giv it would h men in the tance from nately for 1 burnt, and boards, pla market; I out either distance of ings. This near destro effected up spair of ev settlement. me not to (

ment, as th

e up my uch the d 20,000 ing been had coned upon s I had xpended n export had been om that reed to rdingly 1 to the 1 settled not pose on the g never I would ny rafts ew-dis-Hull we to the it was a total rty-five les run iem off ith the nanner n them ie, and r from an be can to Montreal. This was in the year 1807. Now, in the year 1823, upwards of three hundred common cargoes were brought to Quebec, and not one to Montreal through the same channel; only seventeen years back not one cargo of timber came from the Grand River, and whoever lives to see seventeen or eighteen years hence, will no doubt see four times that quantity, not only of timber, but potashes, and flour, beef, pork, and many other articles too numerous to mention, brought from the same quarter to Quebec.

1808. This winter I endeavoured to obtain employment for my surplus men. In the summer we are obliged to employ a number of men, and in the winter one-quarter of that number is sufficient to carry on the business of the farm; and, in order to find employment for those additional or surplus men, I commenced the lumber business, drawing, and procuring timber for my mills, and sawing them into planks, boards, &c. If I had not given these men employment during the winter, it would have been impossible for me to have obtained men in the spring, when I most wanted them, as the distance from any settlement was so great; but, unfortunately for me, on the 8th of May, 1808, my mills were burnt, and not my mills only, but a large quantity of boards, planks, &c. which were preparing for the Quebec market; I had not a piece of board left for my use, without either chopping it with an axe or obtaining if from a distance of eighty miles, except what was on my buildings. This loss was most severely felt, as it was very near destroying the settlement: there was no insurance effected upon my mills. This loss made me almost despair of ever recovering it, or doing any good upon the settlement, and I was about to quit it, but my sons wished me not to despair. It was also a great loss to the settlement, as the greater part of our corn was in the mill and

8

burnt, with the exception of seven bushels of flour, which was taken from the mill the night before; and to see the distress that was occasioned by this accident was most affecting. The square timber lying afloat was saved, and with it I came to Quebec, and returned as soon as possible, and commenced a new saw-mill; I set all hands to work I could obtain, and finished the mill in sixty days. After so doing, I commenced a grist-mill, which I also finished in the fall of the year: during this period I was obliged to obtain provisions from Montreal.

1809. This year was spent in much the same routine as the preceding year, except clearing about fifty acres of land, and also having in my employ about eighty men, some in different mechanical branches, and others upon the farm, and in preparing timber for the Quebec market: I likewise built a number of buildings, such as barns, stables, &c.

1812. This year I let one hundred acres of wood land to be cleared, branded, &cc., and made fit for the harrow, for the price or sum of 4*l*. per acre; I also built a house in the centre for workmen. I paid 25*l*. for ashes and 50*l*. to have it well harrowed and cross-harrowed, the whole amounting to 500*l*., which was finished and sown that September with wheat, and fenced round; I also employed a number of men in exporting timber to Quebec, and also upon the different farms, amounting to about ninety men.

1813. This year I made a road from the saw-mill to the last-mentioned house I built, distant about one-anda-half mile, and built a large barn (say forty by seventy) eighteen feet posts, covered in, and complete for receiving my wheat. At the time of harvest, I employed about twenty additional men to assist in getting in the harvest, reaping, carting, &c., which wheat I got in well, and in good order. I also made an addition to this farm, by clearing ab wheat, with winter we th 6s. for every and brough ing this wh bushels cos 9000 dollars the common was the mo in since I c profit of 70 farm. I th same barn. south, 208 f the whole 80 on the west, and east th side in fron and mange with iron; kinds of ca the outside, kind a fair distillery (4 establishme receive the 1814. In

adjoining t and, in the farm, I bo person had put some t I cleared, i down about

XXX

Ir, which 0 see the vas most s saved, soon as set all mill in rist-mill. ring this Iontreal. : routine fty acres hty men, ers upon pec marsuch as

of wood fit for ; I also l 25*l*. for oss-harfinished l round; imber to iounting

7-mill to one-andseventy) ecceiving d about harvest, , and in arm, by

clearing about ninety acres for the next year's crop of wheat, with my own men labourers; and during the winter we threshed out our wheat, and paid the labourers 6s. for every ten bushels for threshing, which they cleaned and brought to the grist-mill. At the finishing of threshing this wheat, we measured 3000 bushels; these 3000 bushels cost me 2000 dollars, for which I was offered 9000 dollars, three dollars per bushel being at that time the common price, on account of the war. I must say it was the most advantageous undertaking I ever engaged in since I commenced the settlement. Having a clear profit of 7000 dollars, I continued to expend upon the farm. I then commenced building sheds adjoining the same barn, upon the same farm, 100 feet west, 200 feet south. 208 feet east, and 100 feet to the barn, making in the whole 800 feet of shed. The sheds are 18 feet in width on the west, and on the south 36 feet, and upon the north and east they are 18 feet wide, 18 feet high on the east side in front of the square by 12 in the rear, with racks and mangers, the whole of the distance round bound with iron; the yard also is fenced across for different kinds of cattle, well clap-boarded, painted, &c. Upon the outside, in this way, I keep my cattle, giving every kind a fair chance to the air. I likewise built a large distillery (40 by 80), with every article necessary for the establishment, with a shed of 500 feet, and troughs to receive the wash, for the benefit of the cattle, hogs, &c.

1814. In the year 1804 I sold 100 acres of wood land, adjoining this said farm, at the price of 10s. per acre; and, in the year 1814, having occasion to enlarge my farm, I bought this same land of 100 acres, after the person had held it ten years, and cleared sixty acres and put some buildings thereon, and paid him 5l. per acre. I cleared, in addition to this purchase, 120 acres, seeded down about the same quantity with red clover, white

xxxi

xxxii

APPENDIX.

clover, and timothy; and to sow this land with the above kinds of grass seeds, I take about a quart of each kind per acre: this is my general rule. I this year employed about twenty men upon this farm; they were employed mostly in clearing of land, and building of fences, &c., and also sowing the fallows with fall wheat. I also made a new road through the centre of this farm, and we arranged the farm into different sections, or pastures, for the accommodation of mowing, tillage, and pasturage, and also put upon this farm an additional number of cows, so as to make the number up to forty; besides thirty yoke of oxen, old and young, twenty working horses, besides breeding mares, sheep, goats, swine, &c. This farm, up to the present day, contains about 800 acres of cleared land, divided into different divisions, for the accommodation of the different kinds of cattle. I also built, in addition to the former buildings, six barns upon this farm, to stow the hay and corn, besides having a number of large hay ricks. For some years past I had made it a rule to raise from thirty to forty calves upon this farm, besides colts, lambs, pigs, &c. I have in general about thirty old pigs, and double that number of young ones, besides fifty breeding sheep.

1815. During the year 1815 we continued to clear and improve this farm, and employed about twenty men during the summer, and about seven during the winter; the others, which were not wanted, were employed in preparing timber for the Quebec market; some employed in taking out the small stumps and roots, and levelling the roughest of the places, as the roots began to decay, according to the size of the stumps. Beech and rock maple stumps are with much more ease taken out after the seventh year; pine, elm, basswood, and hemlock, are less liable to rot, and therefore require about fifteen years before they can be taken out, especially those of the largest size. E days, and take with strong ch and drawn up upon the grou are drawn. I and tillage gi omit until a fu spend some t land, and also of snow, to s for mowing or wood land un the better acc to have easy happen to be and sown wit. great saving t

> 1816 to 182 the same rout the Columbia of land clear 1811, into till: acres in tillag raised 143 her

PAPE

In the beginr tress in sever tion to Canac labouring po

xxxiii

largest size. Every season I set apart a certain number of days, and take from two to six pair of oxen, harnessed with strong chains, which are fastened round the stumps and drawn up, collected together into piles, and burnt upon the ground, and level the places from which they are drawn. This work is done mostly in our mowing and tillage ground; but those of the largest kind we omit until a future time, as every year we are obliged to spend some time opening of ditches for draining the land, and also being very particular, upon the first fall of snow, to sow my grass seed upon the lands intended for mowing or pasturage, and also to have a quantity of wood land under-brushed, and the under-brush piled for the better accommodation of cutting our fire-wood, so as to have easy access for the wood, if the snow should happen to be deep. This land in the spring is then burnt, and sown with spring wheat or other seeds, which is a great saving to the farmer.

1816 to 1823.—These years were managed in much the same routine as the former years. This farm, called the Columbia farm, has, in the whole, about 800 acres of land cleared off from its natural forest since the year 1811, into tillage, mowing, and pasturage, &c.—say 300 acres in tillage. And I have within these five years past raised 143 head of cattle upon this same farm.

PAPER D, PAGE 28, INTRODUCTION.

In the beginning of 1830, it being a time of much distress in several parts of England, a voluntary emigration to Canada was resolved upon by a number of the labouring population of the parish of Corsley, near

d

1 kind ployed ployed , &c., made Ne ars, for irage, per of esides orking e, &c. it 800 is, for le. I barns aving ast I alves have mber r and dur-; the preloyed elling ecay, rock r the , are /ears the

above

xxxiv

APPENDIX.

Warminster, in Wilts. For the accomplishment of their purpose, some sold what little property they had, others. after much importuning, got the parish officers to raise them some assistance, and they finally, to the number of sixty-five persons, embarked for Quebec, in a vessel which sailed from Newport, in Glamorganshire, on the 7th of April, 1830. In the course of the end of the same year, and the beginning of the last, (1831,) most of them had written home to their friends; and the following extracts from the communications of these unlettered individuals give an account of the country, and of their own success, extremely interesting to the poor man, as well as to every philanthropic mind. They were originally collected and published by G. POULETT SCROPE, Esq.; and we give them here verbatim, (the spelling only having been corrected), and without note or comment :---

From W. CLEMENTS, (day-labourer, of Corsley, Wilts,) dated Port Talbot, Upper Canada, October 10, 1830.

'My dear Father,—I thank God I am got to the land of liberty and plenty. I arrived here on the 9th July. I had not a single shilling left when I got here. But I met with good friends that took me in; and I went to work at 6s. per day and my board, on to this day. And now I am going to work on my own Farm of 50 acres, which I bought at 55*l*., and I have 5 years to pay it in. I have bought me a Cow and 5 pigs. And I have sowed $4\frac{1}{2}$ acres of wheat, and I have 2 more to sow. I am going to build me a house this fall, if I live. And if I had staid at Corsley, I never should have had nothing. I like the country very much. I am at liberty to shoot turkeys, quail, pigeon, and all kinds of game which I have in my back wood. I have also a sugar bush, that will timber is very to an acre, an grain will brin ral is black p sons are all we arrived over sa the family we labouring men they would ne Cows are wort fat, are worth rate, no taxes, is left in the fi of them that c within 2 miles.

From JAMES .

' I see plain or three hand: do now, and harvest; but have 13s. 6d. leather being 1 in provisions men and wom and 3s. 6d. fo I can now sav to buy my ov The neighbou them. We have French beans any of the neighbou

XXXV

bush, that will make me a ton of sugar yearly. The timber is very fine. We sow but one bushel of wheat to an acre, and the increase is about 50. One single grain will bring from 30 to 60 ears. The land in general is black peat and sandy loam. My wife and two sons are all well and happy, and thankful that they have arrived over safe; and wish father and mother and all the family were as well provided for as we be. If the labouring men did but know the value of their strength, they would never abide contented in the old country. Cows are worth from 50s. to 3l. 10s. Sheep, flarge and fat, are worth 10s. 6d. Oxen from 5l. to 6l. No poorrate, no taxes, no overseer, no beggars. The wheat that is left in the fields would keep a whole parish. Several of them that came out with us are near, Joseph Silcox within 2 miles,' &c.

From JAMES TREASURE, (shoemaker,) Yarmouth, U.C. August 9, 1830.

'I see plainly there will be work enough if I had two or three hands. I have a great deal more than I can do now, and they tell me it will come in faster after harvest; but there is no possibility of getting hands. I have 13s. 6d. for making a pair of Wellington boots, the leather being found me. This will go nearly as far again in provisions here as at home. The price for making men and women's shoes is both alike, 4s. 6d. for light and 3s. 6d. for strong. They find their own thread too. I can now save money very fast, and shall soon be able to buy my own leather, which will be more profitable. The neighbours are very kind. They all want us to visit them. We have as much as we like fetching of potatos, French beans, green peas, onions, cucumbers, &c. from any of the neighbours with a hearty welcome. The best

d 2

f their thers. raise Imber vessel in the of the most ? fol-3 un-, and poor were LETT (the note

ilts,) 10,

the 9th ere. 7ent day. 50 pay d I to ive. nad rty me gar xxxvi

APPENDIX.

mutton is $2\frac{1}{2}d$, per pound. Veal 2d. Butter 6d. We have all, through mercy, enjoyed excellent health. The Climate is perhaps a little warmer here than at home. but I don't find any great difference. Flour, I should have said, is three farthings per pound. Land is from 9s. to 18s. per acre. All who came over with us like the country very well. There is not a doubt but all who are willing to work would get a plenty, and good pay. Mechanics, they say, are wanted very bad. I have no doubt, after we are a little more settled, we shall be able to save 30s. a week. The people here wonder that more do not come. We were told at New York that 7,000 had landed there in about four or five weeks, and 200 families were landed at this creek this summer; but they are all lost like a drop in a bucket. We are a great deal better and comfortabler than we expected to be in so short a time. I want to advise you all to come, for here we are all free from anxiety as to getting on. I should be happy to hear that two or three thousand was coming from Frome. It would be the best thing in the world for them. Here would be plenty for them to do and plenty to eat and drink. In this there is no mistake. I seem now to want to tell this, that, and the other story, about men who came here without a single shilling, but have now good farms of their own, but they would be too numerous. I can only say that all the good accounts I have heard of America, I now believe to be correct,' &c.

From PHILIP ANNETT, (day-labourer, of Corsley,) Port Talbot, U.C. May 24, 1830.

'I think you had better sell your house and get a little off the parish, and come to Canada whilst you have a chance. If you don't come soon it is likely you will starve, and was to con be glad to own childr acres of lar surprised v it was. It and other (Here you scarcely at you. Her pheasants, catch plen you can ra make use soap, cand ing any di Wages is 1 for a day fruit here, Cyder is s plenty. come as s they have, land with a good far making. ing himse me concei labour. all the we Louisa, fc neighboui

6*d*. We lth. The at home. I should 1 is from s like the it all who ood pay. have no ll be able hat more nat 7,000 and 200 but they a great to be in ome, for g on. I and was g in the m to do no mishe other gle shilout they all the believe

',) Port

d get a ou have ou will

starve, and if you don't your children will; whilst if you was to come hither with your family, any one would be glad to take 1 or 2 of them and keep them as their own children, until of age, and then give them 100 acres of land and some stock besides. I was agreeably surprised when I came here to see what a fine country it was. It being excellent land, bearing crops of wheat and other corn for 20 or 30 years without any dung. Here you have no rent to pay, no poor-rates, and scarcely any taxes. No game-keepers, or Lords over you. Here you can go and shoot wild deer, turkeys, pheasants, quails, pigeons, and other sort of game, and catch plenty of fish without molestation whatever; here you can raise every thing of your own that you want to make use of in your family. You can make your own soap, candles, sugar, treacle, and vinegar, without paying any duty. Clothing is as cheap as in England.-Wages is high. A man can get two bushels of wheat for a day's work in harvest time. We have plenty of fruit here, such as plums and grapes, and peaches. Cyder is sold at 5s. per barrel; it is a land of liberty and plenty.⁴ I think no Englishman can do better than come as soon as possible, if it costs them every farthing they have, for I would be rather so here than in England with 100l. in my pocket. Robert can come and get a good farm here in the course of 3 or 4 years at shoemaking. I think he could earn and save besides keeping himself 50l. a year. I am sure he could. It grieves me concerning you in England and poverty and hard labour. A man can earn enough in 3 days to last him all the week. I am satisfied with the country, and so is Louisa, for we are as much respected here as any of our neighbours, and so would you if you come,' &c.

хххvй

XXXViii

APPENDIX

From JOSEPH SILCOX, (glazier, of Corsley, and dissenting preacher,—paid his own passage,) Southwold, near Port Talbot, Upper Canada, May 26, 1831.

"We are enjoying a very good state of health and spirits, and are doing extremely well. We have planted and sowed to oats, potatoes, and corn, about 18 acres. I have eight acres of Indian corn and three of wheat, which looks well. My prospect is very good. The boys chopped off 9 acres last winter, which we are now just going to clear off. We shall sow this fall as much as 19 acres of wheat, if we have our health during the summer to clear off the land and get our fallow in order. I have purchased 50 acres of land for the sum of 43l. 15s. with 14 acres of improvement on it, where I have sowed my peas and oats, and where I shall mow hay enough to winter my cattle. My stock consists at present of one yoke of oxen, two cows, one yearling heifer, one mare and colt, four spring calves, two breeding sows, 11 pigs, 32 geese, and a few sheep, &c. The boys are all extremely well satisfied with the country, do get on well with their work (with looking after). They say, if Lord Bath was to give us Corsley farm rent free, they would rather stay here on our own land than live in England. John he says he would not regard the journey back, provided his father and mother would return with him. My wife desires me to persuade any or all of her friends to come, being confident in her own mind they would be satisfied here, as she likes the country better than she does England, provided her friends were here. For my part I am of the same opinion, altho' I do not persuade any one to leave England because I have left it. But a well-stocked farm of 200 acres rent free in England would be no temptation to me to leave America. If any

of my relat make them out next sp increase, h is to ship passage in cross the l we live in.

JAMES W.

• We ha bec the 6t nada to th working a of your m Singer ar William 4 to his wife know, bu than I ca have seen coming to he will g course o living.

N.B. ter, retu overseers had in c goods, a mily cha on the 6

xxxix

and dis-,) South-May 26,

ealth and e planted 18 acres. of wheat. The boys now just uch as 19 esummer . I have 15s. with owed my lough to t of one ne mare 11 pigs, e all exon well if Lord ey would England. ey back. ith him. r friends vould be han she For my ersuade But a England If any

of my relations or friends think proper to come, I will make them as comfortable as possible, and if they come out next spring, I shall, if Providence bless me with an increase, have plenty for 5 or 6 families. The best way is to ship at Bristol for New York, and there take a passage in the Channel boats for Buffalow, and then cross the lake to Kettle Creek, which is in the Township we live in.'

JAMES WATTS, (day-labourer, of Corsley,) Lancaster, U. C. Oct. 28, 1830.

•We had a middling good passage, and got to Quebec the 6th day of June, then I set out for Upper Canada to the above place, where I have been ever since, working at making roads at 8 dollars a month, or 1*l*. 16s. of your money (besides board.) Will Singer and Thomas Singer are along with me upon the same wages, but William Aylsbury left this place on purpose to go home to his wife and family. Whether he will get home I don't know, but if he should, you will get all the news better than I can write. As far as I can learn and as far as I have seen, it is a good country for any industrious man coming to this country; and if he can bring some money he will get land upon very reasonable terms, and in the course of a few years may make a very comfortable living.'

N.B. The William Aylsbury mentioned in this letter, returned to his parish, Corsley, last winter. The overseers had refused to assist him to emigrate, and he had in consequence raised some money by sale of a few goods, and started by himself, leaving his wife and family chargeable to the parish. He arrived at Quebec on the 6th of June, he had then twenty shillings in his

pocket; he took the steamer to Montreal, and proceeded thence on foot to Cornwall, in Upper Canada, where he arrived with only a shilling. He found immediate employment, together with the writer of the last letter and others whom he had accompanied from England. on the Government Roads. His wages were nine dollars per month besides his bed and board. He lived on pork, beef, mutton, potatoes, green peas, bread, cheese, and butter. Hands were in great request, winter as well as summer; the winter wages being 5 dollars with bed and board. Wheat was 4s. 6d. a bushel. Tea 3s. 6d. per pound. A church in the town where service was performed regularly. He came away on the 1st of November with nearly 7*l*. in his pocket, with which he paid his passage home, where he arrived without having entirely emptied his purse. This account is taken from Aylsbury's own lips, and is worthy of attention, as shewing that the savings that can be made from a labourer's wages for about four months' work in Canada, will amply pay the expenses of his passage out from his parish from England. Aylsbury is anxious to take his family back with him, having returned only to fetch them, but cannot persuade his wife to overcome her fears of the voyage.

FIOM THOMAS HUNT, (day-labourer of Chapmanslade, in the parish of Corsley,) dated Nelson, U. C. Nov. 14, 1830.

We are in a good country for poor folks; we have plenty of good fire and grog. Wheat 4s. per bushel, good boiling peas 3s. 6d. Rye 3s. Buck wheat 2s. 6d. Indian Corn 2s. 6d. Oats 2s., Potatoes 1s. 3d. Rum 10d. per quart. Good Whiskey $7\frac{1}{2}d$. Brandy 9d. per quart. Port W make our own good light brea Fat geese 1s. 6 3l. per month, Women 2s. 6d per bushel, &c near the roads, rates. nor taxe great lamentat lade. More n bought 200 aci paid 251. and h a year, betwee Nelson, distric a pretty good i Ontario, a gou saw-mill withi A good river r springs rise or timber. We lish people. while at little timber, and § healthiest pla ness since we in England. We expect to

the trees about and burn it refrom Quebect and her five contributer St. Law and all is ver but rather all

xl

eeded where ediate letter zland. : doled on leese. er as with Tea rvice st of :h he lving from hewrer's will 1 his e his etch her

lade, Jov.

hel, 6d. per quart. Port Wine 1s. 3d. Tea 3s. 6d. per pound. We make our own sugar, our own soap, candles, and bake good light bread. Beef and mutton 2d. per pound, &c. Fat geese 18. 6d. Best fowls 18. 3d. percouple. Wages 31. per month, and our keep. We dine with our masters. Women 2s. 6d. a day, and good keep. Good apples 1s. per bushel, &c. The price of land is about 1*l*. per acre near the roads, some way back it is cheaper. No poorrates, nor taxes of any consequence. I see in the paper great lamentations for our departure from Chapmanslade. More need to rejoice. We three brothers have bought 200 acres of land at 12s. 6d. per acre. We have paid 251. and have 1001. to pay in five years, that is 201. a year, between three, that is 6l. 13s. 4d. each. It is in Nelson, district of Gore, about 5 miles from Street, with a pretty good road to our lot. Only nine miles to Lake Ontario, a good sale for all grain. A grist-mill and a saw-mill within 25 chains, which is a great advantage. A good river runs right through our lot of land, and good springs rise on it. We shall never want for water, nor timber. We have several adjoining houses, chiefly English people. We can raise up a good house in a little while at little expense. We have thousands of tons of timber, and good stone for building. It is called the healthiest place in Upper Canada. We have no sickness since we have been here. Stouter than we was in in England. Sarah wishes to see all herefriends here. We expect to clear 20 acres by next harvest. We cut the trees about 3 feet above ground, and put fire to it, and burn it root and branch. We are about 700 miles from Quebec. That is but little here. Sarah Hunt and her five children is all well; she was confined on the river St. Lawrence. She had a very good time. She and all is very stout, never wishing to return to England, but rather all friends was here, for here is plenty of work,

xli

and plenty to eat and drink. Thank God we are here. We all wish that our Fathers, and mothers, and brothers, and sisters, was here, for here is plenty of room for all there is in England. They that think to work may do well. But if our fathers and mothers was here, they should never be obliged to do a hard day's work, for we would keep them without work if they were not able. But if any of you should come, they must make up their minds not to be faint-hearted. You may expect rocking, but I don't fear the raging seas. For more may come as safe as we, for the God that rules the land rules the sea. There is some come this year turned back before they knew whether 'tis good or bad. But I thank my God that we are here. Thomas Hunt, James Hunt, Jeremiah Hunt.'

ESAU PRANGLEY, (butcher, of Corsley,) Port Talbot, U. C. Oct. 10th, 1830.

'We arrived last July, and like the country well. Clements and I have bought 100 acres of land between us. I have about 25 acres cleared on my 50, for 70?. I have paid down 12?. 10s., and have five years to pay the remainder in. I have a house and barn on the place ready to go into. I have sowed $4\frac{1}{2}$ acres of wheat, &c.' 'Charles is doing well, he is hired by the year for 12?. 10s., with board and lodging. Men's wages is from 3s. to 5s. per day, take the year round, with board. Clements and I cut and thrashed and winnowed in 4 days, 84 bushels of Peas, and for our wages got 21 bushels, being one quarter, and boarded into it. Wheat here sells for 3s. the bushel. We have a very healthy country,' &c.

From GEORGE

• We are ver tion. We have and George ha keep; which is found in Engla very good mast faction, and I a vided me so w sire to come troublesome j now situated. go to bed a-c us warm, for w rum at 5d. per

From WILLIA

[•] Dear frien hoping it will present. The ful thing; and Was it in the many other th tualling, whice as plentiful w have plenty flour, fish, for by one day's cient of all t good many co things is gre.

xlii

xliii

From GEORGE LEWIS, (day-labourer, of Corsley,) Dundas, U. C. July 11, 1830.

'We are very well provided for, with regard to a situation. We have a very good house and our fire found us, and George has wages 100 dollars a-year, and all his keep; which is much better than ever I should have found in England. My master is an Englishman, and a very good master, for he makes everything to my satisfaction, and I am very happy to think the Lord has provided me so well, and I have to inform you I never desire to come to England any more, for we found it a troublesome journey to that happy spot where we are now situated. I have to inform you that we need not go to bed a-cold nights for want of something to keep us warm, for we can get good liquors very cheap, good rum at 5d. per pint, whiskey $7\frac{1}{2}d$. per quart,' &c.

From WILLIAM SNELGROVE, (day-labourer, of Corsley,) Dundas, U. C. Sept. 3, 1830.

• Dear friends,—This comes with my kind love to you, hoping it will find you in good health, as it leaves us at present. Thanks be to God for it. Health is a beautiful thing; and it depends upon God alone to give it. Was it in the hands of man, health would decline, as many other things have in England, as labour and victualling, which, if the good God give us our health, is as plentiful with us as the scarcity is with you. We have plenty of good beef, and mutton, and pork, and flour, fish, fowl, and butter; and I'm happy to state that by one day's work a man can supply himself with sufficient of all these necessaries for 3 days. You have a good many cold bellies to go to bed with, I know, or things is greatly altered from the state that it was when

re here. rothers, for all may do re, they for we of able. p their ocking, y come iles the before nk my Hunt.

Talbot.

well. etween 70% I ay the place t, &c.' or 12% or 12% Om 3s. Cledays, ishels, chere coun-

I was with you. But if you were with us, if you liked, for three half-pence your belly would be so warm that you would not know the way to bed. With regard to work, harvest-work is one dollar a day and board, other work is three-fourths of a dollar and a pint of whiskey. Wheat is from 3s. 9d. to 5s. per bushel. Butcher's meat 2d. to 3d. per lb. Cousin Henry, you may depend that all here said is true, so that you see here is all the chance in the world for the poor man to live, &c.

From WILLIAM SINGER, (bricklayer, of Corsley,) Bark Street, Southwold, U. C. 15th March, 1831.

'I have worked some at my trade. A person that can work well can get a dollar and a half a day, and in the harvest-fields a dollar. I like this part of the country very well, and intend staying here this summer. I have been working on a farm chopping, and other work, but have been very unfortunate, I have cut myself four or five times. You must not think that I dislike the country on account of my misfortunes, for if I was to cut my leg right off, I should never think of returning to Corsley again, for I could do much better here with one leg than in Corsley with two. We can always have plenty of work here. We board and lodge with the person we work for. If any of my old acquaintance is got tired of being slaves and drudges, tell them to come to Upper Canada to Wm. Singer, and he will take them by the hand and lead them to hard work and good wages, and the best of living. Any of them could do well here. Old George Silcox likes the country well; but if any of you was coming out, he wishes you to bring him a quart of James Knight's strong beer, as we cannot get any so good here. We can get whiskey at half a dollar per gallon, as strong as the Gin you get in England. We

have eight En from Westbury well, busy mak the country is than commonly than in Englar

From THOMAS rish of Col

Have built
a good growing of oxen this su
our wheat sow acres of wheat
be able to wor
buying our see
times. We have wood
cold, but not
England. Th
their bread; I
give the count
to England an
off. A plenty

From JAMES

• As for the any one that get land in di time to pay for money, and t cent. interest,

xlıv

xlv

ou liked, urm that gard to d, other whiskey. utcher's depend s all the .

',) Bark 31. on that and in e counner. I r work. elf four ike the was to urning re with s have th the ance is) come e them wages. l here. any of quart et any ar per We

have eight English families within about 2 miles, all from Westbury or Corsley. They are all well, and doing well, busy making sugar this last week. This part of the country is very fine. The winter has been more than commonly severe, but I have not found it colder than in England,' &c.

From THOMAS HUNT, (labourer, of Chapmanslade, parish of Corsley,) Nelson, U. C. May 18, 1831.

'Have built us a House on our land, and are all in a good growing state. We do think to get us a plough of oxen this summer, and a cow or two. We have got our wheat sowed. We do think to sow about 12 or 14 acres of wheat next fall. In about two years we shall be able to work all of our time on our farm, but now buying our seed and stock, we have to work out sometimes. We have neither wanted for food nor fire, for we have wood a plenty, and to spare. We have had cold, but not suffered with it so much as we should in England. This is a country for labouring men to get their bread; but some as will not work is poor here, and give the country a bad name. But I never wish to come to England any more. We have meeting-houses not far off. A plenty of neighbours round,' &c.

From JAMES WATTS, (day-labourer,) Lancaster, U. C.

'As for the country, I think it a very good place for any one that wishes to have land of his own, for you can get land in different places from 5s. to 20s. per acre, and time to pay for it by paying one-fifth of the purchasemoney, and the remainder in five years, by paying 6 per cent. interest,' &c.

PAPER E, PAGE 38, INTRODUCTION.

The following further Directions will be found useful and important, which we give from several respectable authorities, including the statements and suggestions of two intelligent emigrants.

'The passage is usually from three to six or eight weeks. It is best for emigrants to take but little baggage with them beyond their wearing apparel, bedding, and utensils for cooking on the passage. They should also lay in their own provisions. If they contract for their food with the captain of the vessel they embark in, it is not likely to be of so good a quality. The kind of stock recommended by those who have made the passage, is flour, potatoes, bacon, and, perhaps, a little saltbeef, rice or oatmeal, tea, sugar, coffee, apples, or other fruit; some or all of these things, according to the taste of the parties. The flour can be baked into fresh cakes when wanted, which are much more agreeable and wholesome than sea biscuits.'—G. P. Scrope's Extracts of Letters, Preface, p. 10.

Mr. PICKERING, the farmer, took out for himself for an eight weeks' passage, viz.—[a little modified by his advice]—

25 lbs. biscuit-bread, the best, packed close in a barrel.
10 lbs. flour,—6 lbs. rice.

2 bushels potatoes.

10 lbs. beef, 10 lbs. pork—(if no fowls are taken).
1 lb. tea, 1 lb. coffee.

7 lbs. sugar,—5 lbs. butter.

3 lbs. cheese, -2 gallons bottled porter, --with onions, apples, oranges, mustard, &c.

Value of the whole, 3l. 0s. 9d.

This cost included a few pounds of portable soup, half

a bushel of app diments, such little vinegar, s useful and neco a stimulant for red herrings a poor passenger if possible, and pounds of loaf When emigran a pig or two wi on board ship; per intervals, also do well at also an agreea

The followin from a little l intelligent emi

' Parties goi would do rigi commodations sets; if they a what time the tions may prev passengers, pa the same, aso allowed, to pr vessels offereo find them wi single person themselves, v having the tro provisions.'

Further or Quebec or N

xlvi

xlvii

eful and pectable gestions

r eight le bagedding, should act for park in, kind of le pasle saltr other le taste le and *vtracts*

for an by his

barrel.

en). 💣 nions,

, half

a bushel of apples, a bottle of port wine, stimulating condiments, such as mustard, pepper, ginger, nutmegs, a little vinegar, some peppermint drops, &c., all most useful and necessary for the expected sea-sickness. As a stimulant for the stomach, when recovering, a few good red herrings are exceedingly agreeable provisions to poor passengers. Cream or milk ought also to be taken if possible, and may be preserved by boiling, adding two pounds of loaf sugar to a quart, and then bottled close. When emigrants go in parties, they may arrange to take a pig or two with them, which stock are easily supported on board ship; and, when killed on the passage, at proper intervals, form most agreeable fresh food. Ducks also do well at sea, and a little salt fish, with eggs, &c. is also an agreeable variety.

The following excellent further suggestions we extract from a little book written by William Cattermole, an intelligent emigrant and land agent, dated May, 1831.

'Parties going together in the steerage, or half deck, would do right in closely examining into the exact accommodations they are to receive—such as water-closets; if they are allowed the use of the quarter-deck; at what time the lights are expected to be put out: these cautions may prevent bad feelings on the passage; and cabin passengers, particularly those with families, should do the same, ascertaining what wine, spirits, and porter is allowed, to prevent misunderstanding when out. Many vessels offered to take steerage passengers at 7*l*. 10*s*., and find them with respectable accommodations—this, for single persons, with a few extras they might provide themselves, would answer their purpose better [than having the trouble of laying in and cooking their own provisions.'

Further on, he adds, parties going by way either of Quebec or New York, frequently arrange with the cap-

tain to have a portion of their steerage partitioned off, eight or ten feet square, which is both economical and pleasant, particularly with families, as they are independent of the many. Three or four going thus, will possess all the comforts of the cabin, and at one-fourth the expense. When you get to sea, much of the distinction of cabin and steerage, if respectable, ceases; and once landed, no inquiries are made in what part of the ship you came in. The cabin is all very well for single ladies and gentlemen, but with families, it is an expensive place, and the money so spent would be useful on getting into a new country. In the steerage, the lights are put out at nine o'clock, and no smoking is allowed between decks in any part of the vessel.

'Those who have more cash than they have occasion for, and wish to pay brokers and all the tribe that will beset them, will have plenty of opportunity to keep their hands going; but if industrious, and choose to go to the Searcher's-office, they may save 1s., 1s. 6d., and 2s. on all their packages. Ask for a printed form, which they must sign, and deliver to the custom-house officer, with a tender to allow him to examine the packets, luggage, or baggage, if he wishes it. He signs it, and this is all that is required from emigrants, who may then ship it without any expense, except wharfage charges.'—Pages 85, 87, &c.

The following general directions to emigrants are given by Mr. J. C. Buchanan, whose experience in this department is well known.

' I would particularly recommend,' he says, ' the months of April and May for going out, as you may then expect a favourable passage: on no account go in July or August, as, from the prevalence of south-west winds, you will have a tedious passage. Make your bargain for your passage with the owner of the ship, or some wellknown, respeall means, the the docks an passengers. you contract in this respeccaptain and a

"When yo immediately in not loiter abore signing people licited. If yperson presen respectable pehis advice.

'Let your as possible; let it be the than top, so good strong useful. Pack or flax-seed c spring of the usual wood-k strong lid ar sacks are bet

• The follow five persons stone of pota June); 2½ cw 20 lbs. of but of bacon; 5 gallon of spi tract with the

xlviii

ical and 'e indeus, will e-fourth the disceases : part of well for it is an e useful e lights allowed casion nat will p their to the 2s. on ch they r, with ggage, s is all ship it -Pages

ned off.

ts are n this

' the y then n July winds, ain for wellknown, respectable broker, or shipmaster. Avoid, by all means, those crimps that are generally found about the docks and quays near where ships are taking in passengers. Be sure that the ship is going to the port you contract for, as much deception has been practised in this respect. It is important to select a well-known captain and a fast-sailing ship, even at a higher rate.

'When you arrive at the port you sail for, proceed immediately in the prosecution of your objects, and do not loiter about, or suffer yourself to be advised by designing people, who too often give their opinion unsolicited. If you want advice, and there is no official person present at the port you may land at, go to some respectable person or chief magistrate, and be guided by his advice.

'Let your baggage be put up in as small a compass as possible; get a strong deal chest, of convenient size; let it be the shape of a sailor's box, broader at bottom than top, so that it will be more steady on board ship: good strong linen or sacking bags will be found very useful. Pack your gatmeal or flour in a strong barrel, or flax-seed cask (which you can purchase cheap in the spring of the year). I would advise, in addition to the usual wood-hoops, two iron ones in each cask, with strong lid and good hinge, a padlock, &c. Baskets or sacks are better adapted for potatoes than casks.

• The following supply will be sufficient for a family of five persons for a voyage to North America, viz.—48 stone of potatoes (if in season, say not after the 1st of June); $2\frac{1}{2}$ cwt. of oatmeal or flour; $\frac{1}{2}$ cwt. of biscuits; 20 lbs. of butter in a keg; 1 gallon of molasses; 20 lbs. of bacon; 50 lbs. of fish (herrings) in a small keg; 1 gallon of spirits, and a little vinegar. When you contract with the captain for your passage, do not forget to

e

insure a sufficient supply of good water. An adult will require five pints per day, children in proportion.

'The foregoing will be found a sufficient supply for an emigrant's family of five persons for sixty or seventy days, and will cost about 5*l*. in Ireland or Scotland; in England, 6*l*. or 7*l*. If the emigrant has the means, let him purchase besides, 1 lb. of tea and 14 lbs. of sugar for his wife.

'The preceding statement contains the principal articles of food required, which may be varied as the taste and circumstances of the emigrant may best suit. In parting with your household furniture, &c. reserve a pot, a tea-kettle, frying-pan, feather-bed (the Irish peasantry generally possess a feather-bed), as much coarse linen as you can, and strong woollen stockings; all these will be found very useful on board ship, and at your settlement, and are not very difficult to carry. Take your spade and reaping-hook with you, and as many mechanical tools as you can—such as augers, planes, hammers, chisels, &c.; thread, pins, needles, and a strong pair of shoes for winter. In summer, in Canada, very little clothing is required for six months—only a coarse shirt and linen trowsers, and you will get cheap mocassins (Indian shoes); you will also get cheap straw hats in the Canadas, which are better for summer than wool hats, and in winter you will require a fur or Scotch woollen cap.'

Further on this zealous promoter of colonization adds, 'The risk of a bad harvest or hay-time is rarely felt in Canada, and consequently, farming is not attended with so much anxiety or labour as in the United Kingdom. The winters are cold, but dry and bracing. I have seen men in the woods in winter felling trees with their coats off, and otherwise lightly clothed. The summers are August.

The new signature
undertakings,
another day.
of remark in t
In conclus
feeling at hom
perity, and th
of it ere you
upon with sus
possibly take
Buchanan's E

Among oth this neighbou Saratoga, nea battle-ground General Burg troops, having to lay down 1 an encampm on the spot, is 'In the ski

ment of India shaped fellow over their sh the mouth. groes; the ol few long stray stouter, their women, or ' race; a short

1

lult will

oply for seventy and; in ans, let [sugar

ipal arhe taste ut. In serve a sh peacoarse ll these ur sete your hanical nmers, pair of y little se shirt cassins hats in n wool Scotch

ization rarely tended Kingng. I s with The summers are extremely hot, particularly in July and August.

'The new settler must consult the seasons in all his undertakings, and leave nothing to chance or to be done another day. The farmers of Lower Canada are worthy of remark in those respects.

'In conclusion, I beseech you, if you have any party feeling at home if you wish to promote your own prosperity, and that of your family—wash your hands clean of it ere you embark. Such characters are looked upon with suspicion in the colonies, and you could not possibly take with you a worse recommendation.'— Buchanan's Emigration practically Considered.

PAPER F, PAGE 238.

Among other sights that interest travellers when in this neighbourhood, is Balston, or the battle-ground of Saratoga, near a pretty lake, eight miles in length. This battle-ground is the scene of the famous surrender of General Burgoyne in 1777; when about 6000 British troops, having been shut up in a corner, were compelled to lay down their arms to the Americans. Near this, an encampment of Indians which happened to be on the spot, is thus described in Mr. Gould's notes:—

'In the skirts of the town, or village, was an encampment of Indians, a set of dirty, large-headed, Calmuckshaped fellows, with their lank, black, horse hair hanging over their shoulders, and an excessive coarseness about the mouth. They are not many shades lighter than negroes; the old men remarkably stupid-looking, with a few long straggling hairs on their faces; the young men stouter, their faces, being plucked, quite smooth; the women, or 'squaws,' a broad-built, pigeon-toed, dirty race; a short petticoat, woollen leggings without feet, and

a blanket tied round their loins, made up their wardrobe: The blanket is held over the shoulders, and in general a child's head is seen peeping out behind; their strong, black hair is neatly parted along their head; the ment were dressed in slouching hats and smock-frocks. They were the dirtiest, ugliest Indians I had yet seen ; indeed it was only an occasional straggler that had passed me. These people were shooting with a bow and arrow at a cent, or half-penny, on a stick, at about twenty yards distance. They are expert enough at hitting it. It appears to be their common employment in the towns in the neighbourhood of their settlements. These are the remains of the Oneidas. Can this be so? Alas! so it is. These are the descendants of those same Oneidas whom Campbell, in his Gertrude of Wyoming, has endowed with the greatest and sternest virtues of humanity :---

The Stoics of the woods, the men without a tear.

I am sorry to confess, that the little I have hitherto seen of these children of the forest has caused me to write off a heavy discount from my anticipations, and, I may say. my hopes. This nation, like most others, living within what the United States call their territory, is in their pay. I think they are allowed six dollars, or twenty-six shillings each per annum, and are 'located' near Utica. Of the Aborigines of North America, or the 'Indians,' as they have been called since the time of Columbus; who so called the first inhabitants of the 'New World' which he saw, thinking that he had reached the 'East Indies,' I shall have much more to say, should I continue my notes into Canada, and I trust much more to their advantage. Their connexion with the lowest orders in the United States has induced a shocking demoralization; the greater number of them in the United States are now entirely dependent on them; they are rapidly decreasing, or The manner i without actual vote, no privil wards them i sidered as, and should, howev of the lands a that they wou Except in one vet shewed th exception is at in navigating seamen. The the habits of irregularities a few who remain whites or of ne

> Near the to the celebrated to give, from spot, the follo 'Fine name indeed, being (ground, and a of Rome stare we determined lage, the follo Springs. We the roads were

10

ardrobe: eneral a strong, the men They indeed sed me. w at a rds disappears in the the reso it is. whom ndowed •____

to seen rite off ly say, within ir pay. x shil-Utica. dians,' imbus: World' ' East I conore to orders raliza-States apidly

decreasing, or in some instances retiring farther west. The manner in which they live among the Americans, without actually amalgamating, is curious; they have no vote, no privilege as citizens; but this indifference towards them is got over by saying, ' that they are considered as, and treated with as independent nations.' I should, however, suppose, if they became farmers, out of the lands appropriated to them, and gained property, that they would be entitled to the rights of citizens. Except in one part of this Continent, they have never yet shewed themselves patient of regular labour; "this exception is at Nantucket, where they have long assisted in navigating the whale-ships, and prove active, good seamen. They are now becoming extinct most rapidly; the habits of a seaman in such long voyages, and the irregularities attached to it, are sufficient causes. The few who remain at home marry into the lowest orders of whites or of negroes: the latter is the most common."

PAPER G, PAGE 239.

Near the town of Troy, in this neighbourhood, is also the celebrated Shakers' Village, of which we are enabled to give, from the same original Notes, taken on the spot, the following lively description :—

'Fine names are "the go" here; our landlord is Titus; indeed, being on the "Troad," we are of course on classic ground, and almost every celebrated name in the history of Rome stares you in the face. Being here on Saturday, we determined to visit Niskuyana, or the Shakers' Village, the following morning, on our road to Saratoga Springs. We crossed the Hudson in a horse-ferry boat; the roads were sandy but not bad, and we reached Nis-

liii

kuyana in time for service: we were surprised at the number of carriages, gigs, carts, and horses, which were waiting under the trees. The village is a picture of pasteboard neatness; every description of work is done by the members, who are also great gardeners, and their seeds are reckoned the best in the United States; it is usual everywhere to see in shop-windows, 'Shakers' seeds sold here;' every article of dress worn by them, as well as the houses and furniture, is of their own manufacture. Their rules are severe; they work exceedingly hard, and are said to be very wealthy. There are several establishments; the largest is at Lebanon, and is said to be very rich. This society is one of the smallest, and may consist of from 400 to 500 members; it has been in existence about forty years : they hold their goods in common; any one on joining them gives up all his property to the common stock, and if he leave them he takes nothing away. I was informed that not long since the Treasurer walked off with 25,000 dollars; but that, as he originally took to them 20,000, he only abstracted his own with usury.

'There are some curious anomalies among these singular people; whilst they prohibit matrimony and sexual acquaintance, they will take charge of and educate children. However, to their service: on entering the Chapel we found the brothers and sisters in silent meeting, which is usually the commencement of their devotions; there were about seventy of each sitting on stools facing each other, as still and motionless as statues. The men had no coats, but were dressed in old-fashioned jackets without collars, having flap pockets and three plaits behind; trowsers, worsted stockings, and good shoes. Their linen was beautifully white, and their faces a wholesome healthy brown. The women wore very fine, plain-bordered caps, and long white dresses from the throat to the wrists and an their minds w and good-loc their faces a: and their eye The men had worn as mar number of vi sitting in this God for all th manner for h ledge of the thereof, leadi they had no they all rose, of the room now commen joined, mark -the men w resembled th tunes were was " Toora 'When th able-looking visitors. H worship, and to see somet carry away them good. under a bus hoped none selves imp and another ference was dancing.

liv

d at the ich were of pasteie by the eir seeds al everyeds sold well as ifacture. ard, and stablishbe very nay conn existin comproperty le takes ince the at, as he eted his lese sin-1 sexual

ate chil-Chapel 5, which 5, there ng each 1en had ts with-Dehind ; Their Desome in-bort to the

wrists and ankles, as white and as pure as we were told their minds were within. The old women were plump and good-looking—the young ones almost as white in their faces as their garments; their eyes were all soul, and their eyebrows and lashes seemed as if pencilled. The men had many of them ribbons round their arms, worn as marks of office. There were nearly double the number of visitors on benches along the walls. After sitting in this manner for some time, a leader thanked God for all the blessings they enjoyed, but in an especial manner for having had their souls opened to the knowledge of the *last* revelation, and to an understanding thereof, leading them to salvation, into which happy state they had now entered, having a fulness of joy. Then they all rose, removed their seats, piling them at the end of the room, and stood like ballet-dancers. A person now commenced a psalm or spiritual song, in which all joined, marking time with their bodies in a short shake -the men with their feet also. Their style of singing resembled that of a London street-singing sailor; their tunes were of the same kind—one of their chorusses was " Toora loora loo."

'When the psalm was ended, a sober, serious, respectable-looking old man came forward and addressed the visitors. He welcomed us to see the simplicity of their worship, and requested those who came from curiosity to see something new, to look and observe, as they might carry away something to think upon which might do them good. He observed, they did not set their light under a bushel, but they let all the world see it; and hoped none came to interrupt them or to amuse themselves improperly. Another psalm was now sung, and another short address to God followed, in which reference was made to the old custom of praising God by dancing. After a pause the dance began, the whole

lv

number singing at the same time as loudly as possible. In dancing they held up their hands, as dancing dogs hold up their paws, waving them up and down to the tune. The dance required but little space. It cannot be so easily described as imitated. "We hear also," said the leader, "of clapping of hands;" after which they occasionally clapped their hands violently whilst dancing. This was repeated several times with considerable exertion, so that the perspiration flowed over their faces, and the room began to smell unpleasantly.

'Another preacher now came forward, and preached to the visitors. He gave us his reasons for the hope that is in them, by giving a short, and in general a clever and fair history of revelation, divided into three heads. His text was, "Old things have passed away, behold all things have become new." This exposition, in all save their peculiar tenets, was very sensible, and was given much after the manner of our Wesleyan Methodists. However, of Wesley he said, that he "had not knowledge without measure," as he had missed the knowledge of the last revelation. He gave a singular turn to the temptation of Eve, and made a curious allusion to circumcision; he gave also a strange exposition of being "neither married, nor given in marriage," which, he maintained, had reference to this life. He asserted that they ought to abstain from it, and that it was priestcraft of the most abominable kind to pretend, for a dollar, to give people the right to live in ungodly and destructive lusts. He said that, in them, the "New Jerusalem" was present upon earth, and that it was necessary to live here now as we would live in Heaven hereafter, seeing how we prayed for that Heaven. He exhorted us to observe how happy they were—that they were all, as angels, purified from sin, &c. "Have you," said he, "any cheaper way of salvation than ours? Have you any other way? No!"

said he, " holiness, and More singing they all fell (the utmost. leader said, ' throughout argued. Fro fools, and er bers; they s of the most (and in fact t the exhibiti pers, our C Arminian E thinking" U (allowed) b Carlile, it i " casting th couple who brother and Society, and · I have g at Niskuya of the " Sh they are A no, account resurrection last or pres Lee, who w as in her t that they c Moses, Da preacher w in an orth

lvi

possible. ng dogs 1 to the t cannot 10," said they ocdancing. le exerces, and

reached le hope a clever : heads. hold all Il save s given hodists. wledge edge of to the to ciri being mainat they raft of to give ! lusts. resent e now ow we e how irified r way No!"

said he, "without bodily purity there is no mental holiness, and without holiness no one shall see God !" More singing and dancing followed, and in the last psalm they all fell down on their knees, exerting their voices to the utmost. After another short exhortation to us, the leader said, "The meeting is finished." Original sin was, throughout the discourse, strongly and convincingly argued. From what has been said it is clear that knaves, fools, and enthusiasts make up the majority of the members; they seem to have embodied all the extravagancies of the most extravagant sects that have preceded them, and in fact to be made up of caricature. However, after the exhibitions of our Johanna Southcoteans, our Jumpers, our Camp Methodists, our Swedenborgians, our Arminian Bible Christians, and the self-styled "Freethinking" Unitarians, as well as the extravaganzas, and (allowed) blasphemies of the Rev. Robert Taylor and Carlile, it is difficult to take to ourselves the right of " casting the first stone." It is said that sometimes a couple who are anxious to change the spiritual titles of brother and sister into more worldly ones, will leave the Society, and pay the dollar alluded to by the preacher.

"I have given as nearly as I can what I saw and heard at Niskuyana; but I have been told very different things of the "Shaking Quakers" and their doctrines, viz., that they are Atheists—that they disavow, or at least make no account of the Mosaic Revelation—that they deny the resurrection of the body, claiming a preference for the last or present revelation, as given by their founder, *Ann Lee*, who with them is said to be superior to Jesus Christ, as in her the last revelation is fulfilled. I had been told that they claim a degree of perfection superior to that of Moses, David, or Christ. In respect of these things, the preacher whom I heard, spoke in general, as I conceive, in an orthodox way of God the Father, the Son, and the

lvii

Holy Ghost; he spoke of the resurrection and the final judgment, claiming however to themselves perfectibility; and in reference to their own tenets, seemed to have a " by play" to the general Bible History. Of Owen and his religious establishment at Harmony I heard but little. Of Miss Wright's strange conceit of " raising" a population in her newly-organized society, uniting the intelligence of the white with the capabilities of tropical labour of the black, I heard nothing but disgust expressed; she * boldly renounces all marriage rites for her converts.

PAPER H, PAGE 258.

CHARGES of removing Emigrants from New York to Upper Canada, and as far up the River Saint Clair or Detroit. Being the basis of a contract afterwards completed with Mr. Galt for the Canada Company; showing the expense of travelling from New York to Upper Canada by the Erie Canal.

Mr. Charles Smith of New York states, that he would undertake to transport emigrants from that city on the terms subsequently stated. He remarks, however, that in addition to these prices the contractor would be entitled to some compensation by way of commission, unless it were agreed to accept the overhead offer which is also subjoined, of a specific sum per individual, including all expenses.

In the following estimates no allowance is made for compensation to the receiving agents at Albany, or at the Lake Ports. In some cases the employment of their own vessels would be deemed sufficient, but in others, especially for the sake of expedition, when the first vessel at hand is required to be chartered, they would naturally ex cents per i of the effect So far as of the settl early opini because the contracts w and to sec transfer. T upon their degree the 1 from their Upper Can The follo that emigra at each tin American I for the Can for several increase th in consider: engage ves stated peric departure Ontario sh passage sc arrangeme steam-boat means of c be provide navigate li that, as the about thir into the he

lviii

APPENDIX,

lix

the final stibility; have a wen and out little. populaintellil labour ed; she * rts.'

fork to t Clair rwards ipany; fork to

would on the r, that be enission, which nclud-

de for or at their thers, first vould naturally expect some reward for their services. $-12\frac{1}{2}$ cents per individual, and 4 cents per cwt. for storage of the effects, would be satisfactory.

So far as respects the arrangements of the conveyance of the settlers and their baggage upon this route, an early opinion of the coast would be very desirable, because the winter is the best season in which to make contracts with the carriers, who are then disengaged, and to secure efficient agents at the several places of transfer. This last is a matter of the first importance, for upon their fidelity and activity will depend in a great degree the prompt and safe removal of the emigrants, from their landing at New York till their arrival in Upper Canada.

The following prices are given, under the impression that emigrants in considerable numbers will be forwarded at each time, otherwise they will be detained at the American port on lake Ontario, till an opportunity offers for the Canadian coast, which sometimes does not occur for several days. Such detention would very seriously increase the expense, but if the emigrants be forwarded in considerable numbers, the contractor or agent would engage vessels for crossing lake Ontario, to sail at stated periods from the Genessee river, and so arrange the departure from New York, that the arrival on lake Ontario should correspond with the sailing days of the passage schooners. On lake Erie the same precision of arrangement is not so indispensable, for on that lake steam-boats, which during the season afford abundant means of conveyance as far as Detroit, can at all times be provided. In the ensuing summer, it is intended to navigate lake Huron by a steam-boat from Detroit, so that, as the river Sable, which is navigable by boats for about thirty miles, will probably be found to penetrate into the heart of the Company's territory, there will be

a connected line of water conveyance to it from New York.

Families with common prudence could easily support themselves on the voyage from New York to Upper Canada for one-fourth of the sum set down in Mr. Charles Smith's estimate, though no carrier on the river or the canal would undertake to provision them at less than the sum mentioned : the cost of transportation, therefore, distinct from board, will stand thus—

From New	York	to	Ca	ina	dia	in j	or	ts (on	lak	e	dols.
Ontario		•	•	•	•			•				4.69
From New	York	to	Bu	ffal	0							4.62
From New	York	to	De	tro	it		•	•				6.62

It ought to be mentioned, for information, that it is proposed in the ensuing spring, to tow canal boats to and from New York, by which arrangements, the transfer and consequent delay and confusion at Albany will be avoided, a circumstance which will still further recommend the route by New York, to the better class of emigrants, in preference to that by Montreal, the portages on the communication by the St. Lawrence being numerous and embarrassing.

Prices of Passage and of Freight from New York to Upper Canada.

From New York to Albany per tow-boats, time twenty-

four hours, passage for an adult 1 dol., half-price for children under twelve years of age.

Transfer at Albany, one day.

From Albany to Rochester, by canal, six days' passage, for an adult 2 dols. 69 cents—half for children.

Rochester to embarkation at Hanford's Landing, or at Charlotte, on the Genessee river, one day; from Genessee river to King days; passa in all twelve total cost of Genessee riv in twenty-fo upon : takin weather of a the average N.B.—Th for the whol To Alban To Roche To Upper

Estimat

From N twenty-four transfer at . by canal, eig half-price; per steam-l half-price;diem-mak dollars 87 (for the who Mr. Smi from Buffa rate; but among the the Michig Mr. Sm their effect

Jx

river to Kingston, York, or Niagara, in schooners, three days; passage of adult 1 dollar—half-price for children: in all twelve days' board at 25 cents per diem, makes the total cost of removal 7dls. 69 cents. The passage from the Genessee river, with a fair wind, is frequently performed in twenty-four hours, but such despatch cannot be relied upon: taking the calms of summer with the tempestuous weather of autumn, three days would probably be found the average passage.

N.B.—The freight of luggage will be 1 dollar per cwt. for the whole distance, thus—

То	Albany										•		0	$12\frac{1}{2}$	
	Roches														
To	Upper	Can	ada	e.	•	•	•	•	•	2	•	•	0	25	
													-		
													1	00	

Estimate of Expense from New York to Detroit.

From New York to Albany, per tow-boats, time, twenty-four hours' passage, 1 dollar, children half-price; transfer at Albany, one day. From Albany to Buffalo, by canal, eight days' passage, 3 dollars 62 cents—children half-price; transfer there one day. Buffalo to Detroit, per steam-boat, two days' passage, 2 dollars—children half-price;—in all thirteen days, for board, at 25 cents per diem—making the total expense of transportation 9 dollars 87 cents per individual adult: freight of luggage for the whole distance, 1 dollar 25 cents per cwt.

Mr. Smith says that the charge stated for passage from Buffalo to Detroit is much below the customary rate; but he trusts to the competition which will arise among the steam-boats, the current of emigration for the Michigan territory having been regularly increasing.

Mr. Smith offers to take charge of emigrants and their effects on their arrival in New York, and to deliver

comss of ages

n New

upport

Upper

in Mr.

le river

at less

tation.

dols.

1.69

4.62 5.62

it it is to and ansfer ill be

rk to

1me-

entye for

age,

or at ssee lxi

them as above, at 5 per cent. commission on all the disbursements, or at the following prices, including all expenses :—To ports on the Canada side on lake Ontario, 8 dollars per adult, and 5 dollars 75 cents per child. To Detroit, 10 dollars 25 cents per adult, and 7 dollars per child : the baggage at the rate heretofore mentioned.

I have ascertained from many quarters that Mr. Smith's estimate and offer are very reasonable, and must be formed indeed from a very sanguine expectation that the number of emigrants will be very great, owing to the state of the labouring and manufacturing classes in the United Kingdom; but still it affords the directors the means of supplying persons intending to emigrate with a correct notion of the expense to be incurred till they reach Upper Canada. The expense of crossing the Atlantic can be ascertained at home.

I am not yet in a condition to furnish any degree of satisfactory information regarding the expense which must be incurred between the landing in Upper Canada, and arriving in the different ranges of townships, but I shall procure estimates thereof as early as possible.

PAPER I, PAGE 293.

As calculations of the expenditure of capital, and the expected results of farming in the Canadas, if not very satisfactory to any one but the man who makes them, are yet looked for by the English inquirer, we present two of the best we can find, chiefly on account of the observations that accompany them. The one is by Mr. Talbot, made out in 1823, when the government lands were granted *upon payment of fees*, and referring to the case of a gentleman who commences with a capital of 15001. But as many expenses have cheapened since that period, a have greatly Pickering, a ring to the c To commend

· I will su desirous of obtaining la quently of We will tak he must not shall hereaft 'The tota Europe to U For a cabin Provisions f dicine, & Passage from on board children a Necessary (to Presco Passage fr miles, pe than 5 cv ewt. 78.6 Provisions expenses Delay at P say two From Pres hours Delay at K which an say five

lxii

he dising all intario, d. To ars per ed. at Mr. I must n that to the in the in the in the with a ll they ig the

gree of which unada, but I

id the t very them, resent of the y Mr. lands o the al of since that period, and the facilities of communication and trade have greatly increased, we add another calculation by Pickering, a practical farmer, made in 1830, and referring to the case of a person with a much smaller capital. To commence with Mr. Talbot's, he says,—

'I will suppose an Englishman, possessed of 1500*l*., desirous of emigrating to Canada, for the purpose of obtaining land for himself and his family, and consequently of bettering his circumstances by the exchange. We will take his family to consist of eight persons; for he must not think of servants, for some reasons which I shall hereafter explain.

'The total expense of transporting such a family from Europe to Upper Canada will be nearly as follows :---For a cabin passage across the Atlantic $. \pounds 50 \quad 0 \quad 0$ Provisions for 70 days, including liquor, medicine, &c. about 50 0 0 Passage from Quebec to Montreal, 180 miles, on board a steam-boat, estimating the 6 0 0 children as 3 adults . . . 15 . Necessary delay in Montreal for a conveyance to Prescott, 2 days' expenses if at a hotel 3 0 0 Passage from Montreal to Prescott, 130 miles, performed in 8 days, if not more than 5 cwt. of luggage (for every additional cwt. 7s. 6d.) 0 0 Provisions for 8 days going to Prescott, and expenses of sleeping at taverns 8 0 0 Delay at Prescott, waiting for the steam-boat, say two days 0 0 . . . From Prescott to Kingston, 60 miles, twelve hours 5 0 0 .

Delay at Kingston, waiting for steam-boats, which are there only three times a month, say five days 8 0

£146 0 0

0

Brought forward $\ .$ $\ .$ $\ \pounds$	146	0	0
Expenses from Kingston to York	15	0	0
Delay at York, petitioning for land and ob-			
taining location-tickets, at least ten days	15	0	0
Expense of carriage from York to the nearest			
Government land , .	10	0	2
Total expense from any part in the United			
Kingdom, to the nearest Government land,			
	186	0	0
One year's provision	100	0	0
One horse	15	0	0
Two yoke of oxen	20	0	0
Four cows	10	0	0
Farming utensils, all of which must be bought			
in Canada	15	0	0
(Sheep cannot be kept for a year or tw	0.)		
Indispensable articles of household furniture,			
admitting that beds are brought from			
Europe	20	0	0
Fees on 500 acres of land, the complement			
which a person possessing 1500l. will be			
entitled to obtain	125	0	0
The performance of settlement duties on the			
land, which must be done to entitle the			
proprietor to a deed, 25 acres cleared and			
fenced, at 41. per acre 1	00	0	0
A log house, 30 feet by 20, with four apart-			
ments, and two brick chimnies	40	0	0
A framed barn	50	0	0
Total expense of emigrating from any part of		-	-
Great Britain or Ireland, with a family of			
eight persons, and of procuring a deed of			
500 acres of Government land, with the ne- cessary stock and farming utensils £6	81	0	0
costary stock and tarming atensits i . 20	01	v	0

' For this su expenses from obtain 500 acr erect a house n' essary farn more, he 30 dition to the of cient for any ('I shall the be settled on which he may ing utensils, expense of 610 prospects may · But if he sometimes pi

have more la afford to pay. will require th expense of wh for the supr oxen, his cov cient, if judifore, the prod labourers, an mily, supposi manufacture of land, forty in a fertile pa five bushels I present price amount to 1 pay for hired ever for the

lxiv

1

à.

lxv

'For this sum the emigrant will be able to defray his expenses from his native country to Upper Canada, to obtain 500 acres of land, to clear and fence 25 acres, to erect a house and barn, and to provide himself with the n' essary farming utensils, stock, and furniture. For 30 more, he may have 75 acres cleared, which, in addition to the other 25, will make 100; a quantity sufficient for any Canadian farmer.

'I shall therefore consider the emigrant of 1500*l*. to be settled on 500 acres, in any part of the province which he may select, with the quantity of stock, farming utensils, and furniture already mentioned, at the expense of 616*l*. As 884*l*. of the 1500*l*. yet remain, his prospects may be supposed to be decidedly favourable.

'But if he will not attend to his own business, and sometimes put his own hand to the plough, he must have more labourers and other servants than he can afford to pay. Properly to cultivate 100 acres of land will require the constant labour of three men, the annual expense of whom, exclusive of their board, will be 90*l*.; for the support of his own family, his labourers, his oxen, his cows, and his sheep, forty acres will be sufficient, if judiciously cultivated. There remains, therefore, the produce of sixty acres for the payment of his labourers, and for the procuring of clothing for his family, supposing that his wife is unwilling or unable to manufacture any. In the due cultivation of sixty acres of land, forty acres may produce a yearly crop, which, if in a fertile part of the country, will amount to twentyfive bushels per acre. This quantity, according to the present price of grain, which is 2s. 6d. per bushel, will amount to 1251.; and out of which 901. must go to pay for hired labour; so that making no deduction whatever for the failure of crops, the wasting of grain, or

0 0

other contingencies, only 35*l*. are left for clothing a wife and six children.

'If a person of this description therefore were, in addition to his labourers, to keep only one inside servant, whose wages would amount to 15l., his whole farm would be found little more than sufficient for the support of his household establishment. The interest of his 884*l*., and the increase of his stock, would, however, be fully equal to meet all his necessary demands. So that it may be said, that with economy, frugality, and good success, he may live comfortably, without drawing on his banker for any thing beside the interest of his money. * * * * *

'It may, perhaps, be considered that forty acres of land will produce more than would suffice for the support of a family, consisting of eleven persons. Forty acres would certainly produce more grain than could be consumed by eleven persons ; but how are horses, cows, and oxen to be fed through a tedious winter, of nearly six months' continuance? And how is pork to be fattened in sufficient quantities for the consumption of so large a family? Ten acres of meadow land will be scarcely sufficient to yield hay enough for a pair of horses, two yokes of oxen, half a dozen cows, and fifty sheep. Fifteen acres of pasturage will be no more than adequate to the sustenance of fifty sheep throughout the summer, admitting that the cows and oxen find a subsistence in the forests; and five acres will scarcely yield oats enough to feed the horses. There remain therefore only ten acres for the maintenance of the family. If you will take the trouble of estimating the quantity of grain, hay, and pasturage, necessary for the support of such a stock, and the flour which a large family will annually consume, and compare the result of these calculations with will find my The conc able emigra settle himsel port a large of 8001. in s unfortunate. vol. ii. p. 240 • I have s says Pickeri profit in An be hired, wh are not, in t but that, un my little ex] make it inte and the valu and if it can be made of cleared land evident tha doing all, o his circums naged to a can be pui anywhere i back settler (11s. 3d.) 1 moderate a situation, & culated the 'A farm small fran 200 acres,

lxvi

ing a wife

re, in addie servant. hole farm the supnterest of however. ands. So ality, and t drawing est of his * acres of the sups. Forty could be es, cows. of nearly be faton of so will be pair of and fifty ore than hout the d a subely yield herefore hily. If intity of pport of will ane calculations with the average produce of land in Canada, you will find my statement to be perfectly correct.

* The conclusion of the whole matter is, that a respectable emigrant, on leaving England with 1500*l*. may settle himself in Canada, on an estate of 500 acres, support a large family comfortably, and die worth upwards of 800*l*. in specie, if he is not imprudent or exceedingly unfortunate.—*Talbot's Five Years Residence in Canada*, vol. ii. p. 246.

"I have sometimes heard it asserted in this country." says Pickering, ' that a farm cannot be cultivated to a profit in America, if the whole of the labour done on it be hired, which I am confident is erroneous. That some are not, in the way they are managed, I readily admit; but that, under judicious management, they cannot be, my little experience convinces me of the contrary. To make it intelligible, I will state the whole hired expenses, and the value of the produce of a small farm for a year; and if it can be proved that a profit, however small, may be made on the cultivation of seventy acres only of cleared land, when the labour is all hired, it will appear evident that a worthy farmer and two or three sons doing all, or only part of this work, must be improving his circumstances, and that a larger farm may be managed to a proportionate profit. A farm of good land can be purchased on or about Talbot Street, or almost anywhere in the western part of the province, and the back settlements of the middle parts, at from 2¹/₂ dollars (11s. 3d.) to 5 dollars (22s. 6d.) per acre, and at but a moderate advance, exclusive of buildings, according to situation, &c., in any part of the province. I have calculated the statement in dollars at 4s. 6d. sterling.

'A farm of 200 acres; 70 cleared, with a good log, or small frame house, or barn, and a young orchard, &c. 200 acres, say at 4 dollars, or 18s. per acre, 800 dollars, or

180*l*.;—100 dollars, or 22*l*. 10*s*. paid down as part of the purchase, and 22*l*. 10*s*. yearly, and interest until paid, of the remainder. A person with 200*l*. may settle very comfortably on such a farm, and cover all necessary outgoings; and the following items would be required.

	Dollars.
As stock, &c., two yoke of oxen, one well broken	
yoke, 45 dollars, one yoke steers, unbroken, 45	
dollars	80
Three ox-chains, 12 dollars; two yokes, 3 dol-	
lars; sled, 5 dollars	20
A horse (or brood mare) to ride, go to mill, &c.,	
plough between potatoes, corn, &c.	50
Light Jersey waggon, second hand (a new one	
would be 65 dollars), with spring seat, both	
for pleasure and profit, 50 dollars; harness, 10	
dollars; and saddle, 15 dollars	75
Two ploughs, 18 dollars; harrows, 6 dollars;	10
two axes, 5 dollars; hoes, &c., 3 dollars	32
Six cows at 15 dollars each, six calves and hei-	04
fers at 5 dollars	120
Two sows, 6 dollars; thirty store-pigs at 1 dol-	120
lar each	0.0
	36
Twenty sheep at $1\frac{1}{4}$ dollar each	25
Geese, fowls, &c., 5 dollars	5
Household furniture-three beds and bedding,	
50 dollars; tables, 10 dollars; crockery, 10	
dollars; pots and kettles, 10 dollars; clock,	
15 dollars; common chairs, ‡ dollar each;	
painted Windsor ones, 1 to 2 dollars each,	
say 10 dollars	117
The first deposit towards payment of farm .	100
1481. 108.,	or 660

On

Girdling ten underbrusł Seed wheat at 3 dollar Sowing and Ten acres w dollars per Seed as abov 5 dollars Cradling and per acre Carting and Threshing 30 Suppose ten with oats, or four lbs Mowing firs per acre; no making Mowing the Threshing t acre, at o Ten acres F (often dor bushels (bushel . Sowing and bushels, 3 The remain unthresh and cattl would rea

lxviii

One year's outgoings and expenses.

Girdling ten actes of woods, clearing out the underbrush and fern, 5 dollars per acre 50 Seed wheat for the same (11 bushel per acre), at ³ dollar per bushel 9 Sowing and harrowing of ditto. 5 Ten acres wheat sown after peas, ploughing 2 dollars per acre 20 . Seed as above, 9 dollars ; sowing and harrowing, 5 dollars 14 Cradling and binding the 20 acres, at 11 dollar per acre 30 . . . Carting and stacking, 23 dollars 23 Threshing 360 bushels, at one-tenth of a dollar . - 27 Suppose ten acres of clover, sown the year before with oats, at 7 lbs. per acre, (often only three or four lbs. sown) . 8 . . . Mowing first crop early clover for hay, 3 dollar per acre; getting together, 1 dollar (it wanting no making), and hauling together, 13 dollar 35 Mowing the second crop for seed, &c. 35 . Threshing the seed, two bushels produce per acre, at one dollar per bushel . . . 20 Ten acres ploughed for peas, 2 dollars per acre (often done for 11 dollar); seed for ditto, three bushels (generally only two), at $\frac{1}{2}$ dollar per bushel . 35 Sowing and harrowing, 5 dollars; thrsehing 50 bushels, 3 dollars . 8 . . . [The remainder, 150, give to hogs in the straw unthreshed, if the straw be not good for sheep and cattle (i. e. not got well); but if good, I would recommend it being given to the sheep, 319

nay settle necessary quired. Dollars. 80 2050 75 32

1

s part of

rest until

36 25 5

120

117 100

660

lxix

Г

	Dollars.
Brought forward	319
lightly threshed, as the very best food to be	
had here for them, and which they are very	
fond of].	
Four acres of oats for calves, sheep, milch cows,	1
and horse, the seed three bushels per acre, at	1
1 dollar per bushel, 3 dollars ; ploughing, &c.	(
10 dollars	10
	13
Six acres corn, ploughing twice, 18 dollars;	
planting and harrowing, 4 dollars; two hoeings,	
9 dollars; ploughing between the rows, 2 fol-	
lars; husking, &c. 12 dollars; hauling, and	(
threshing, and seed, 10 dollars \int_{\cdot}^{t} .	65
Eight acres in timothy, or other grass, for hay,	
mowing, and stacking, as for clover	24
Twelve acres in sheep pasture, two acres for po-	
tatoes, cabbages, turnips, and other vegetables	rt,
for house (chiefly), sheep, calves, &cc. hiring	
a stout boy at 5 dollars per month, and board	
	100
for a year, to attend cattle, milk, &c.	100
To the above expenses may be added one year's	
interest of the purchase money, yet unpaid;	
being 6 per cent. on 700 dollars	42
Tota	563
10ta	1 903

Produce of the 70 acres.

Twenty acres of wheat, at eighteen bushels per	
acre (sometimes thirty), at ³ / ₄ dollar per bushel	270
Ten acres of clover seed, at two bushels per acre,	
and seven dollars per bushel	140
Six acres of Indian corn, at 25 bushels per acre,	
150 bushels, at $\frac{1}{2}$ dollar	75

485

Bro Thirty store j Thirty fat hog (or one ba: per barrel Six cows, bu A yoke of fa two killed Twenty laml wool, 20 d Geese, feather

ø

· With the lars will kee the year, lea sides the ir tobacco wer probably, v quainted wi a partial sta number of f high, as the many. Ia some that (the purpos that objecti be to the those in ba they now d There is t want of a

lxx

0

C

	Dollars.
Brought forward	485
Thirty store pigs (for fattening next season) .	30
Thirty fat hogs, weighing, at least, 200 lbs. each	
(or one barrel), thirty barrels, at twelve dollars	
per barrel	360
Six cows, butter and cheese for summer	60
A yoke of fat oxen, 60 dollars (besides a cow or	
two killed for the house)	. 60
Twenty lambs, 20 dollars; and twenty fleeces of	
wool, 20 dollars	40
Geese, feathers, eggs, fowls, &c	10
One year's farm produce	1045
Ditto expenses	563
Surplus	482

' With the beef and vegetables allowed above, 282 dollars will keep a family of four or five persons well during the year, leaving a clear profit of 200 dollars, or 451., besides the improvement of the farm; and if hemp or tobacco were made part of the productions, the profits, probably, would be larger. No one that is well acquainted with Canada will, I think, say that I have made a partial statement. Some may think I have stated the number of fat hogs on so small a farm in one season, too high, as there are but a very few farmers that fatten so many. I allow there are not many; yet, as there are some that do and as I have allowed sufficient grain for the purpose, if there be any nuts at all in the woods, that objection, of course, falls to the ground. It would be to the interest of the Canadian farmers, particularly those in back settlements, to pay more attention than they now do, both to the breeding and feeding of hogs. There is too little spirit and taste for improvements, for want of a proper stimulus. As there is comparatively

Lou

Dollars. 319)e ry s, it 3. 13 ł 65 24 A 100 42 al 563

> 270 140 75

485

but little capital vested in farming pursuits, there are no leading characters to introduce, or excite, a spirit of improvement.'—*Pickering*, p. 112.

PAPER K, PAGE 338.

SUMMARY relative to the Land Speculations by which the Genessee country and the western territory of New York were settled.—An original paper, communicated by Mr. Galt.

THE contrast between the prosperity with which the western territory of the State of New York is animated, and the lethargy that retards the progress of Upper Canada, is very great. But this very contrast, when contemplated with reference to the causes that have produced it, affords the strongest assurances of success to the Canada Company. Never yet has one single capitalist entered Upper Canada, or prepared, as the Americans say, any part of the country for settlement. Whatever wealth is in the province has been derived from the ground by the efforts of individual toil; whereas, in the State of New York, the case has been altogether different. Capitalists of the greatest means and resources, aided by a boldness unexampled in the history of colonization, have, with unparalleled rapidity, there given life and energy to the whole country, opened roads, excavated canals, and planted towns. By them alone the true character and value of wild land have been correctly understood. There only has it been considered properly, as it truly is, a mere raw material; and by them only has capital been employed on it as such, so as to render it fit for the immediate wants of man. In all respects, the fate of Upper Canada has been the reverse, from the poverty of ruined refugees first settled on it;

and, in late for pauper (treatment, hitherto be a memorat manual inc therefore Canada C required f their measure omission o them the r power to] if they do stances, e rest assure nagement. The tim was forme its kind, a so, for the precedent sociations commerci speculatio and histor referring account foundatio Early i tion by p In the tov took its c brated Si To this a

lxxii

a spirit of

by which ry of New municated

which the animated, of Upper ast, when that have of success single cathe Ameettlement. 1 derived l; wheren altogeeans and e history ity, there ed roads. m alone been cornsidered by them so as to n all rereverse. d on it:

and, in later times, it has been converted into an asylum for pauper emigrants. In consequence of this injudicious treatment, its advantages of equal soil and climate have hitherto been thrown away; and its present state affords a memorable and instructive lesson, how little unassisted manual industry can effect in a new country. There is therefore room, and opportunity, and motive, for the Canada Company to accomplish much, and much is required from them; for they may be sure that all their measures and doings will be carefully watched. No omission or fault will be overlooked; they have before them the result of good management and bad, and the power to profit by the one and to avoid the other; and if they do not accomplish what, under these circumstances, even their sanguine friends expect, they may rest assured the entire blame will be fixed on the management.

The time and circumstances in which the Company was formed, have led many to regard it as the first of its kind, and consequently experimental; but it is not so, for the record of royal charters affords numerous precedents of similar undertakings; none of the old associations, indeed, proposed so strict an adherence to commercial principles, but they gave rise to the latter speculations to which I particularly allude. Their origin and history I shall now proceed to state somewhat fully, referring the Court to the appendix for a chronological account of those chartered associations by which the foundations of the United States were originally laid.

Early in the seventeenth century, the spirit of colonization by public companies was in considerable activity. In the town of Plymouth, an association was formed, which took its origin from some suggestion I believe of the celebrated Sir Francis Drake, called the Plymouth Company. To this association King James I., by letters-patent under

lxxiii

the great seal, on the 3d of November, 1620, granted a tract of country in North America, on the shore of the Atlantic ocean, from the 40th to the 48th degree of northerly latitude, and extending of that breadth through the continent to the Pacific ocean. This tract of country was called New England. That company, by deed of indenture under their common seal, on the 19th of March, 1628, conveyed to a company formed by Sir Henry Boswell and his associates, a part of the country which they had so received, consisting of more than two degrees of latitude, extending through the whole continent from the bottom of Massachusets Bay. This new company was called the Massachusets Bay Company; and under this grant the colony, now the State of Massachusetts, was established.

I find also that King Charles II., on the 30th of October, 1659, by letters patent similar to those above-mentioned, granted to his brother, James, Duke of York and Albany, all the country in North America from Nova Scotia on the north-east, the rivers of Canada on the north-west, to the east side of Delaware Bay on the south west, and the Atlantic ocean on the south-east, with the exception of the tract which had been granted by his grandfather to the Plymouth Company. Out of this grant the Duke of York and Albany assigned to Lord Berkeley and Sir George Carteret that tract of land which is now the flourishing state of New Jersey. The remainder of the lands granted to the Duke constitutes the State of New York.

Thus while those countries remained attached to the British crown, the jurisdiction of New York extended over them all, with the exception of that part which constituted the province of Massachusets. After the independence of the United States was acknowledged, however, some differences arose between the states of New York and This led to : of Massach of the Unit monwealth, sissippi; ar in pursuan executed a governmen of the territ westward c deed of ces emption to tive Indian over all th tained, boi prehending the Genes The Sta pose of th purchased emption 1 Gorham : in three Gorham a fect title 1 actual sui by purch: were to p then tota nearly eq fifteen ye has all be opened, various r

lxxiv

ranted a re of the egree of through of coun-, by deed : 19th of 1 by Sir : country than two le conti-This new)mpany: of Mas-1 of Ocve-menlork and m Nova on the he south with the 1 by his ; of this to Lord id which The reutes the

d to the extended ich conhe indeed, howof New

York and Massachusets respecting their boundaries. This led to a relinquishment on the part of the legislature of Massachusets, in favour of the general government of the United States, of lands belonging to their commonwealth, which lay between the Hudson and the Mississippi; and Mr. Samuel Holton, and Mr. Rufus King. in pursuance of an arrangement formed, accordingly executed a deed of cession, which gave to the general government of the United States the soil and jurisdiction of the territory within the Massachusets charter, lying westward of certain points and places described in the deed of cession. By this arrangement the right of preemption to the fee-simple and inheritance from the native Indians was vested in the State of Massachusets over all the tract of country which the States still retained, bounded on the north by lake Ontario, and comprehending that tract to which I have so often referred, the Genessee country.

The State of Massachusets, being thus entitled to dispose of that country, sold certain lands which had been purchased from the Indians, and also the right of preemption to purchase other Indian lands, to Messrs. Gorham and Phelps, for the price of 300,000l., payable in three yearly portions of 100,000l. each. Messrs. Gorham and Phelps having thus obtained a full and perfect title to that tract of country, proceeded to make an actual survey thereof, and found that they had acquired by purchase about two millions of acres, for which they were to pay in three years 300,000*l*. This price for lands then totally uninhabited by a Christian population, very nearly equals that which the Canada Company has in fifteen years to pay for a greater quantity of land, which has all been surveyed, through which highways have been opened, a rapidly increasing population planted, and the various ramifications of law and magistrates established.

lxxv

The plan which Messrs. Gorham and Phelps adopted in the location of their gigantic speculation,-for such. under the circumstances of its formation, it must be de-" scribed,—was exactly similar to that by which the lands of Canada have since been surveyed and located. They caused the whole to be intersected by a number of marked lines and trees, at right angles, in such a manner as to divide the whole country into 102 townships, whereof 79 are of squares of six miles on each side, and 23 are irregular figures, owing to the obliquity of the boundaries. The tract being thus divided, Gorham and Phelps proceeded to sell by townships, and actually did sell, or covenanted to convey, 52 townships to different persons in less than two years; and on the 18th of November, 1790, they formed a contract with Mr. Robert Morris for all the remainder of their purchase.

But it would appear by the manner in which they thus, in the course of two years from the date of their contract with the State of Massachusets, so hastily disposed of their lands, that they were not sufficiently prepared to sustain the burden of their great undertaking, nor were possessed of the means of waiting to see the result of the general progress of the country; for it is on record, that owing, as they themselves stated, to the heavy expenses of making their survey, expenses to which the Canada Company is not subjected, and to the credit they had given, they were unable to meet their first instalment of 100,000*l*., and an action was accordingly commenced against them for the amount of their first bond. Out of that proceeding a new an ingement took place. by which ultimately, it would seem ".at, instead of taking the remainder of Gorham and Phelps' purchase, as Mr. Morris had consented to do, he engaged, by his agents, to take a tract of the same country from the government. of Massachusets, containing about 500,000 acres; for

this he paid obtained a r ties of 800,0 alone, as th Indians is c Mr. Mori acres, and that purcha as soon as under his nearly 3,00 culation th Holland Co quired thos have been 1 With re the result hands, that manageme pany, prof the earlies lonel Boor of coloniz: could be i large estal maple tre other unde the hands care the] what bett of expend a question ther the Subseque Mr. Willi

lxxvi

lxxvii

s adopted -for such, ist be dethe lands d. They of marked ner as to hereof 79 are irreundaries. elps prosell, or persons ovember, Morris

ney thus, contract posed of)ared to or were result of record. avy exich the dit they instally comit bond. : place. taking as Mr. agents. rnment es; for

this he paid 50,000*l*., and by four other deeds, he also obtained a right of pre-emption to four several quantities of 800,000 acres each; for the right of pre-emption alone, as the privilege to purchase lands from the Indians is called, he paid 55,000*l*.

Mr. Morris thus by his proprietorial right to 500,000 acres, and by the right of pre-emption, in addition to that purchase, acquired over 2,400,000 acres, became, as soon as he obtained the concession of the Indians under his grant of pre-emption, territorial possessor of nearly 3,000,000 of acres; and it is from that vast/speculation that subsequently Sir William Pulteney, the Holland Company, Mr. Parish, and many others, acquired those lands under which the Genessee settlements have been made.

With respect to the fate of those inferior purchases, the result has been various. It is admitted on all hands, that in the commencement great errors in the management were committed. This, the Canada Company, profiting by their experience, may avoid. One of the earliest agents of the Holland Company was a Colonel Boone, who was so ignorant of the true principles of colonization, by which alone the value of his trust could be improved, that he began, it is said, by erecting large establishments for manufacturing sugar from the maple tree all the year round, and by embarking in other undertakings which are far more profitably left in the hands of private persons. Mr. Williamson, to whose care the Pulteney purchase was consigned, acted somewhat better, but still with such an injudicious prodigality of expenditure, that, I have been told, it was at one time a question with the heirs of Sir William Pulteney whether the whole speculation should not be abandoned. Subsequently, however, on examining further into what Mr. Williamson had done, and what was then the state lxxviii

APPENDIX.

of the country, they changed their minds, and even made a provision of 20,000*l*. for his family, in consideration of the services he had rendered to the estate; and the Pulteney purchase now remits about 100,000 dollars per annum to this country. The Holland Company having mixed itself with loans and other financial undertakings, it is now difficult to say what are its profits; but in so far as the lands are concerned, they have of late years become greatly productive.

The success of the land speculation of Mr. Parish, by being mixed up, like that of the Holland Company, with other undertakings, is liable to question. The fact, however, is, that the greater part of the capital invested by him at Ogdenburgh has been expended in manufacturing establishments which have not succeeded; and such has been the general management of his lands, that I was informed, from various authentic sources, that the people were retiring from them, and settling themselves in the better-administered country to thewestward. But whatever may have been the consequences of the speculation to Messrs. Gorham and Phelps, to Mr. Morris, and to their immediate successors, the entire attainment of the object which they had in view cannot be questioned. In a period not much exceeding thirty years, a wilderness has been cleared and settled, with an increase of population of more than 500,000 persons; many large and flourishing towns have arisen-no less, it has been computed, including the villages, than 212. Manufactures, on an extensive scale, have been established; a canal has been excavated, intersecting the country for 385 miles, and opening the navigation from New York to the Lakes of Canada. In a word, these lands, which were purchased little more than thirty years ago for less than 2s. an acre, are now daily selling for four, five, and seven dollars an acre, and in many places for more than double that price.

Chronologic

1606. In thi lette and 1607. The I and tow I out the the 1620. A col und 1622. The und the 1628. Mas 1633. Mar un 1635. Rho un 1682. Peni Pe 1732. Geo pa 1820. Up ar al tł n a 0 p

ven made ration of the Pulllars per y having rtakings, in so far 'ears be-

arish, by ny, with ct, howested by acturing nd such s, that I that the emselves rd. But e specu-Morris. ainment e quesyears, a increase ny large as been anufacshed; a intry for w York s, which for less ive. and ore than

Chronological View of the Settlements made by Associations under Royal Charter.

- 1606. In this year the London Company, by virtue of letters patent from James I., sent out a colony, and began a settlement at James's River.
- 1607. The London Company sent out a second colony, and founded James's Town. This was the first town planted on colonial principles in America.

In the same year the Plymouth Company sent out and settled a small colony at the mouth of the Sargadoc River, under Captain Popham, their president.

- 1620. A colony of Puritans settled at New Plymouth, under the Plymouth Company.
- 1622. The Scots began a settlement in Nova Scotia under the auspices of Sir William Alexander, the poet, afterwards the Earl of Stirling,
- 1628. Massachusets colonized.
- 1633. Maryland colonized by an association formed under a patent granted by Lord Baltimore.
- 1635. Rhode Island settled by an association or company under Roger Williams.
- 1682. Pennsylvania, settled under Charles, by William Penn.
- 1732. Georgia, by the English, under a patent for a company formed under General Oglethorpe.
- 1820. Up to this period the United States had purchased and acquired from the Indians 191,778,536 acres, and paid, or rather appropriated in payment for the same, 2,542,916 dollars; these lands are now in the practice of being sold at a dollar and a half per acre, and the proceeds applied in aid of the public revenue, and in the construction of public works. Of these lands, 18,601,930 acres

have been sold, and the sum of 22,229,180 dollars have already been paid into the treasury of the United States, leaving still due, upon which the title-deeds are withheld as security, 22,000,657 dollars. The purchase of land from the Indians by the British Government, is estimated at 10,000,000 of acres, for 7,491,190 dollars, for which the Indians receive goods annually, amounting in value to 16,620 dollars.

Before the institution of the Canada Company, the British Government had scarcely ever really sold any of its lands, but made gratuitous grants of them upon payment of office fees.

Act of Parlia grants Agents, Gove Agents, for the Albany Town Amherstburg Atmospheric Auburn Town

Balston Town Brockville To Buchanan, M removing a Ditto, instru B y-Town, no

Canadians,

lxxx

180 dolasury of n which 000,657 Indians ated at ars, for nnually,

mpany, er really s grants

INDEX.

Page
Acr of Parliament for regulating conveyance of emi-
grants
Agents, Government, for Emigration
Agents, for the Canada Company, for ditto 26
Albany Town, notice of
Amherstburgh Town, notice of 197
Atmospheric Phenomena observed in Upper Canada . 275
Auburn Town, notice of
Balston Town, notice of 238 & AP. lvi
Brockville Town, notice of 306
Buchanan, Mr. A. C., his calculation of the expense of removing and colonization of poor emigrants AP. vii
Ditto, instructions for emigrants, &c
B y-Town, notice of
Calculations, various, of the expense of transporting and
colonizing poor emigrants . AP. ii. to ix
Canadas, geographical and topographical sketch of . 39
Canada, Lower, ditto, ditto 42
, Upper, ditto, ditto 109
Company, advantages of purchasing from . 289
Canadians, disposition and situation of 324
9

lxxxii	NDEX.				
]	Page
Canals, dimensions of sever	al in Cana	da, &c.			264
Canandaguaia Town, notic	e of	•			245
Capital, investment of, in C	anada				36
Central Section of Upper C	anada				150
Chatham Village, notice of					197
Clergy Reserves .		308,	318,	323,	326
Climate of the Canadas					270
Clyde Bridge, notice of	•	•			247
Coal Mines indicated in Ga	spé district	•			47
Cold, different effects of					284
Colonists, general considera	tions for p	roposed		•	287
Colonization, true principle	s of .				337
Commissioner Richards's R	eport on th	he Canad	as		296
Crops, remarkable, in Hull	township			A _P .	XXV
in Upper Canada, &c			297,	301,	303
Crown lands .	•	•			321
Detroit River .				196.	Scc.
Distances of places, tables o	f				266
Eastern Section of Upper C	anada				116
District of ditto, sk	etch of	•			117
, Inspectors'	Report of ?	Fowns hip	s in	۰.	118
, Duncan M'	Dowell's Re	eport con	cernii	ng	112
Electrical Phenomena obser	ved in Car	iada .			275
Emigrants, general caution	to				252
Pauper, various	calculation	s regardi	ng I	Ap. ii	i. ix 🦯
with capital		. 21)3, &	Ap.	lxii
number of, of lat	e years	•			323
Emigration, preparation for	7.				251
, Commissioner'	s Report of	n			338
Employment, great, for lab	ourers				304
Erie Canal, dimensions of	•				261
, scenery on	•			•	242

Expense of p

. (

various cal Feeding of pa First proceed Fort Willian Frauds on en

Galt Town, 1 , Mr. hi Gaspé, Distr Gatineau Riv Genessee Co , M Geneva Tow General Ren Geographica Goderich To Gore Distric Gould, Nath

Hamilton T Hemp, culti ——, Mr Home Distr

Hudson Riv

Indians, an —, Mo Indian, serv —, Chie Inverness, 1 Jesuits' esta

INDEX.	
Page	
-	
	0
Tours of Leafer and States and St	
Flauds on emigrants of a day of the atom and	þ.,
Galt Town, notice of	
Gould, Nathaniel, Esq. his notes and communications 275, 281	
,	
,	
Hudson River, scenery on	
Indians, an encampment of	/
indial, services of to him with the	
Inverness, township reserves in	
y 2	
	Page Expense of passage out to Canada 31, 253, 260, & Ar. iv conveyance to Upper Province, &c. 34, 254 location and support of emigrants, &c., various calculations of AP. iv. to viii. &c. 342 Feeding of pauper emigrants, &c. AP. ix. First proceedings of settlers, &c. AP. xi. &c. Fort William Henry, town of

					×	
	xx xiv INDEX.			(
			P	Page		
	Johnstown District, Report on the Township of	f		144		
5				0.01		
4	Katskill Mountains	•	•	231		
	Kingston Town, notice of	(an	•	113		
	Lake Fever, note on			281		ł
	Lakes, Great, measurements of .			263		
	Land Company, British American, account of			290		
	Land, mode of choosing			45	45	
	Lands in Canada, various modes of purchasing			288		
	Lands in the Canadas, disposable .		313,	334		
	Letters of poor emigrants from Wiltshire .		AP. XX	xxiii		
	London District, sketch of			187		
	Reports on the townships of			192		
	Town, notice of			301		
ŝ	Lower Canada, geographical and topographical s	ket	ches of	39		
	, first settlement of, by French, &			49		
	, Mr. Richards's Report on			309		
	Lumbermen			319		
	Markets, proximity to, &c			43		
	Midland District, Report on the Townships of			146		
	Mohawk River, falls on .			239		
	Montreal District, description of			81		
	City, description of .			211		
	, environs of			222		
	Mountain House, on the Katskill Mountains			232		
	Now York, would to the Consider by			005		
	New York, route to the Canadas by .		•	225		
	Newcastle District, Reports on the Townships	or	•	150		
	, Mr. Smith's Minutes on	•	•	153		
	Niagara District, Report of the Townships of		•	182		
	Town, notice of	•	•	183		
	Falls, measurements of .		•	262		
	Ottawa District, Report on townships of			262		
	, Mr. D. M'Dowell's Report or	ı		130		

Passage to the (____, provisio Pauper Emigra Perth Town, no Peterborough S Phenomena, rer Politics of the (Population of t Quebec District _____ City, d Queenstown V Report by Mr. Richards, Mr., Rideau Canal, Route to the C ------ to Lowe ------, Expense Roads, Canadia Robinson, Pet him . pers, &c. . Rochester Tow Sandwich Tow Saratoga Seigniorial ter Scrope, G. Po Shakers' Villa Shenectady To St. Lawrence

Steam-boats o

	INDEX.	lxxxv
Page	<i>v</i> ′	Page
. 144	Passage to the Canadas, expense of . 31	250, 340
	, provision and comforts for 37, & Ap	. xlvi. &c.
. 231	Pauper Emigrants, support of, &c	Ap. ix
. 113	Perth Town, notice of .	. 114
281	Peterborough Settlement, notice of .	. 304
263	Phenomena, remarkable, seen in Canada .	. 276
290	Politics of the Canadas .	. 325
45	Population of the Canadas	327, 330
288	Quebec District, Townships of, &c.	. 48
3, 334	City, description of	. 204
xxxiii 187	Queenstown Village, notice of	. 183
192	Report by Mr. Richards on the Canadas .	. 296
301	Richards, Mr., Commissioner, his Report	. 295
of 39	Rideau Canal, measurements of, &c	264, 306
49	Route to the Canadas by the St. Lawrence, &c.	. 203
309		. 225
319		. 239
43		. 250
146	Roads, Canadian	. 267
239	Robinson, Peter, Esq., emigration experiments u	nder
81	him	Ap. v
211	, calculations of transporting	pau-
222	pers, &c	Ap. vi
232	Rochester Town, description of	. 246
225	Sandwich Town, notice of	. 197
150	Saratoga	. 236
153	Seigniorial tenure of Lands in Lower Canada, &c.	50, 310
182	Scrope, G. Poulett, Esq., his pamphlet	AP. V
183	Shakers' Village, description of .	Ap. lviii
262	Shenectady Town, notice of	. 238
	St. Lawrence River, scenery on	. 203
262	, measurements of .	. 263
130	Steam-boats on the Hudson	. 229

IXXXV1	INDEX.				
A					Page
Strange, Mr. P., remain	rks on Land	s West of	York		169
Systems of settling Ne					346
				•	010
Table of comparative t	emp erature (of th e two	Cana	das .	260
Tables of travelling far	-				256
Talbot, Col. his settlem				188,	
, A. A. Esq., his					
transport, &c.				Ap.	i. iii
, regar	ding emigra	nts with c	apital		lxii
	ons regarding				
Thames River .	•				301
Three Rivers, District	of, Counties	and Town	ships		63
, Town of			1		210
Timber, description and		s of			45
Tobacco, cultivation of,			198	, 295,	301
Township, what it cons					305
Travelling, Part 1st, by		vrence, &c		•	203
2nd, b					225
					250
Fares, &c. 7	-		<i>P</i> 2	34 &	256
,			<i>.</i>		
Upper Canada, Geograp	ohical Sketch	ı of			109
, Eastern					116
, Central		. •		der .	150
, Westerr		· .		•	176
, Commis		ards's Rep	ort on	ι.	296
Utica Town, notice of .			5		243
			(
Waterford Town, notice	e of				239
Weather in the Canada					273
Welland Canal, measure				264,	
Western Section of the			-	•	176
District				196,	
West Point Town, noti	ce of	16			226
······································					. 0

.

Winds, periodic Winter, the Ca Women wanted Wright, Mr. P settlement of

York Town, no

N.	Dist and
6	INDEX. IXXXVII
Page	Page
. 169	Winds, periodical in Canada 274
. 346	Winter, the Canadian
	Women wanted in Canada
. 260	Wright, Mr. Philemon, particular account of his first
. 256	settlement of the Township of Hull, &c. 307, & AP. xi
38, 300	York Town, notice of 167
£	York Town, notice of 167
. ii. iii	
lxii	
Ap. ix	
6, 301	
. 63	
210	
45	

...

THE END.

B. 1 3 A . D 1 295, 301 51, 305 203 . 225 ٠ 250 • 14 & 256 109 . 116 150 176 296 ٠ 243 • 239 ٠ 273 • 264, 306 176 • 196, 198 . 226

8

LONDON Printed by WILLIAM CLOWES, Stamford Street.

a