

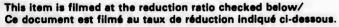


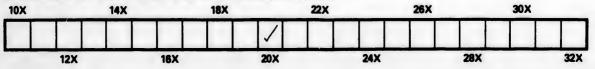
Technical and Bibliographic Notes/Notes techniques et bibliographiques

The institute has attempted to obtain the best original copy available for filming. Features of this copy which may be bibliographically unique, which may alter any of the images in the reproduction, or which may significantly change the usual method of filming, are checked below.

L'Institut a microfilmé le meilleur exemplaire qu'il lui a été possible de se procurer. Les détails de cet exemplaire qui sont peut-être uniques du point de vue bibliographique, qui peuvent modifier une image reproduite, ou qui peuvent exiger une modification dans la méthode normale de filmage sont indiqués ci-dessous.

Covers damaged/ Pages damaged/ Do Covers damaged/ Pages damaged/ th Covers restored and/or laminated/ Pages restored and/or laminated/ fill Cover title missing/ Pages discoloured, stained or foxed/ fill Cover title missing/ Pages discoloured, stained or foxed/ fill Cover title missing/ Pages discoloured, stained or foxed/ fill Coloured maps/ Pages detached/ fill Coloured ink (i.e. other than blue or black// Showthrough/ Th Encre de couleur (i.e. autre que bleue ou noire) Transperence M Coloured plates and/or illustrations/ Quality of print varies/ di Planches et/ou illustrations en couleur Includes supplementary material/ fill Bound with other material/ Includes supplementary material/ fill Relié avec d'autres documents Includes supplementary material/ fill	\square	Coloured covers/ Couverture de couleur		Coloured pages/ Pages de couleur	
Covers damaged/ Pages damaged/ th Couverture endommagée Pages endommagées ation Covers restored and/or laminated/ Pages restored and/or laminated/ file Couverture restourée et/ou pelliculée Pages restourées et/ou pelliculées ation Cover title missing/ Pages damaged/ file Cover title missing/ Pages datachées file Coloured rnaps/ Coloured ink (i.e. other than blue or black)/ Showthrough/ file Coloured plates and/or illustrations/ Showthrough/ Guality of print varies/ Mages datachées Bound with other material/ Includes supplementary material/ file Relié avec d'autres documents Includes supplementary material/ file		Couverture de couleur		rayes de couleur	0
□ Couverture endommagée □ Pages endommagées attained □ Covers restored and/or laminated/ □ Pages restored and/or laminated/ fill □ Coverture restaurée et/ou pelliculée □ Pages restored and/or laminated/ fill □ Coverture restaurée et/ou pelliculée □ Pages restaurées et/ou pelliculées or □ Cover title missing/ □ Pages discoloured, stained or foxed/ pages deteched/ □ Coloured maps/ □ Pages deteched/ Pages deteched/ fill □ Coloured interior manue □ Pages deteched/ fill □ Coloured interior manue □ Showthrough/ fill □ Coloured plates and/or illustrations / □ Quality of print varies/ Mill □ Coloured plates and/or illustrations en couleur □ Quality of print varies/ Mill □ Bound with other material/ □ Quality of print varies/ Mill □ Tight binding may cause shadows or distortion along interior margin/ □ Only edition available/ Seule édition disponible □		Covers damaged/		Pages damaged/	
Covers restored and/or laminated/ Peges restored and/or laminated/ Or Cover title missing/ Peges restored and/or laminated/ Secondary (Secondary (Seconda					
Couverture restaurée et/ou pelliculée Pages restaurées st/ou pelliculées si Couverture restaurée et/ou pelliculée Pages restaurées st/ou pelliculées si Couverture manque Pages discoloured, stained or foxed/ pages décolorées, tachetècs ou piquéer Coloured rnaps/ Pages décolorées, tachetècs ou piquéer The secondation of the secondatio the secondation of the secondation of the secondatio					ot
Cover title missing/ Le titre de couverture manque Pages discoloured, stained or foxed/ Pages décolorées, tachetics ou piquéer Or Coloured rnaps/ Cartes géographiques en couleur Pages détachées The Pages détachées The Pages détachées Coloured ink (i.e. other than blue or black)/ Encre de couleur (i.e. autre que bleue ou noire) Showthrough/ Transperace Ww Coloured plates and/or illustrations/ Planches et/ou illustrations en couleur Qualité inégale de l'impression Md Bound with other material/ Relié avec d'autres documents Includes supplementary material/ Comprend du matériel supplémentaire Md Tight binding may cause shadows or distortion along interior margin/ La reliure serrée peut causer de l'ombre ou de la distortion le long de la marge intérieure Only edition available/ Seule édition disponible Seule édition disponible Blank leaves added during restorstion may appear wichin the text. Whenever possible, these have been omitted from filming/ Il as peut que certaines pages blanches ejoutées lora d'une restauration apparaissent dans le texte, mais, lorsque cele était possible, ces pages n'ont pas été filmées. Pages volueure image possible. Pages otalement ou partialleure image possible. Additionel comments:/ Additionel comments:/ Additionel comments:/ Image possible.		Covers restored and/or laminated/		Pages restored and/or laminated/	fir
□ Cover title missing/ Le titre de couverture manque □ Peges discoloured, stained or foxed/ Peges décolorées, tachetès ou piquéer □ Coloured maps/ Cartes géographiques en couleur □ Peges détachées The Peges détachées □ Coloured ink (i.e. other than blue or black)/ Encre de couleur (i.e. autre que bleue ou noire) □ Showthrough/ Transperence ™ □ Coloured plates and/or illustrations/ Planches et/ou illustrations en couleur □ Qualité inégale de l'impression M □ Coloured plates and/or illustrations en couleur □ Qualité inégale de l'impression M □ Coloured plates and/or illustrations en couleur □ Qualité inégale de l'impression M □ Coloured plates and/or illustrations en couleur □ Qualité inégale de l'impression M □ Bound with other material/ Relié avec d'autres documents □ Only edition aveilable/ Seule édition disponible M □ Tight binding may cause shedows or distortion along interior margin/ La reliver servichin the text. Whenever possible, these have been omitted from filming/ I are peut que certaines pages blanches ajoutést, mais, lorsque cels était possible, ces pages n'ont pas été filmées. Pages wholly or partially obscured by errara silps, tissues à nouveau de feçon à obtenir la meilleure image possible. <tr< td=""><td></td><td>Couverture restaurée et/ou pelliculée</td><td>$\overline{}$</td><td>Pages restaurées et/ou pelliculées</td><td>si</td></tr<>		Couverture restaurée et/ou pelliculée	$\overline{}$	Pages restaurées et/ou pelliculées	si
Le titre de couverture manque ✓ Pages décolorées, tachetics ou piquéer Coloured maps/ Pages décolorées, tachetics ou piquéer Coloured maps/ Pages décolorées, tachetics ou piquéer Coloured int (i.e. other then blue or black)/ Pages détachées The secondary se					or
Coloured maps/ Pages detached/ The detaches Coloured ink (i.e. other than blue or black)/ Pages detaches ####################################		Cover title missing/		Pages discoloured, stained or foxed/	
Cartes géographiques en couleur Pages détachées at Coloured ink (i.e. other than blue or black)/ Showthrough/ Transparence Coloured plates and/or illustrations/ Planches et/ou illustrations en couleur Quality of print varies/ M Bound with other material/ Qualité inégale de l'impression M Bound with other material/ Includes supplementary material/ rig Tight binding may cause shadows or distortion along interior margin/ Includes supplementary material/ rig Blank leaves added during restoration may appear wichin the text. Whenever possible, these have been omitted from filming/ Pages wholly or partially obscured by errate silps, tissues, etc., have been refilmed to ensure the best possible image/ Seges totalement ou partially obscured by errate silps, tissues, etc., have been refilmed to ensure the best possible image/ Seges totalement ou partially obscured by errate silps, tissues, etc., have been refilmed to ensure the best possible image/ Blank leaves added during restoration may appear wichin the text. Whenever possible, these have been omitted from filming/ Shoutées in tertie image possible. Additionel comments:/ Additionel comments:/ Additionel comments:/		Le titre de couverture manque	$\mathbf{\nabla}$	Pages décolorées, tachetées ou piquéer	
Cartes géographiques en couleur Pages détachées at Coloured ink (i.e. other than blue or black)/ Showthrough/ Transparence Coloured plates and/or illustrations/ Planches et/ou illustrations en couleur Quality of print varies/ M Bound with other material/ Qualité inégale de l'impression M Bound with other material/ Includes supplementary material/ rig Tight binding may cause shadows or distortion along interior margin/ Includes supplementary material/ rig Blank leaves added during restoration may appear wichin the text. Whenever possible, these have been omitted from filming/ Pages wholly or partially obscured by errate silps, tissues, etc., have been refilmed to ensure the best possible image/ Seges totalement ou partially obscured by errate silps, tissues, etc., have been refilmed to ensure the best possible image/ Seges totalement ou partially obscured by errate silps, tissues, etc., have been refilmed to ensure the best possible image/ Blank leaves added during restoration may appear wichin the text. Whenever possible, these have been omitted from filming/ Shoutées in tertie image possible. Additionel comments:/ Additionel comments:/ Additionel comments:/		O to set manual	_	Dense detected/	
Coloured ink (i.e. other than blue or black)/ Showthrough/ Transparence Coloured plates and/or illustrations/ Quality of print varies/ M Coloured plates and/or illustrations/ Quality of print varies/ M Planches et/ou illustrations en couleur Quality of print varies/ M Bound with other material/ Includes supplementary material/ M Relié avec d'autres documents Includes supplementary material/ M Tight binding may cause shadows or distortion along interior margin/ Comprend du matériel supplémentaire M Blank leaves added during restoration may appear within the text. Whenever possible, these have been omitted from filming/ Pages wholly or partially obscured by errate silps, tissues, etc., have been refilmed to ensure the best possible image/ Les pages totalement ou partiellement obscurcles par un feuillet d'errate, une pelure, etc., ont été filmées à nouveau de façon à obtenir la meilleure image possible. Additional comments:/					Tł
Coloured ink (i.e. other than blue or black)/ Showthrough/ w Encre de couleur (i.e. autre que bleue ou noire) Showthrough/ m Coloured plates and/or illustrations/ Qualitý of print varies/ M Planches et/ou illustrations en couleur Qualitý of print varies/ M Bound with other material/ Qualitý of print varies/ M Rellé avec d'autres documents Includes supplementary material/ fri Tight binding may cause shadows or distortion along interior margin/ Comprend du matériel supplémentaire m Daing interior margin/ Conly edition available/ Seule édition disponible m Blank leaves added during restoration may appear within the text. Whenever possible, these have been omitted from filming/ Pages wholly or partially obscured by errata silps, tissues, etc., have been refilmed to ensure the best possible image/ Les pages totalement ou partiallement obscurcies par un feuillet d'errata, une pelure, etc., ont été filmées à nouveau de façon à obtenir la meilleure image possible. obtenir la meilleure image possible. Additional comments:/ Additional comments:/ M		Cartes geographiques en couleur		rages utachees	sh
 Encre de couleur (i.e. autre que bleue ou noire) Encre de couleur (i.e. autre que bleue ou noire) Transparence Coloured plates and/or illustrations/ Planches et/ou illustrations en couleur Bound with other material/ Rellé avec d'autres documents Tight binding may cause shadows or distortion along interior margin/ La reliure serrée peut causer de l'ombre ou de la distortion le long de la marge intérieure Blank lesves added during restoration may appear within the text. Whenever possible, these have been omitted from filming/ Il se peut que certaines pages blanches ajoutées lors d'une restauration apparaissent dans le texte, mais, lorsque cels était possible, ces pages n'ont pas été filmées. Additional comments:/ 	_	Coloured ink (i.e. other then blue or block)/	_	Chevethrough /	
 Coloured plates and/or illustrations/ Planches et/ou illustrations en couleur Bound with other material/ Relié avec d'autres documents Tight binding may cause shadows or distortion along interior margin/ La reliure serrée peut causer de l'ombre ou de la distortion le long de la marge intérieure Blank leeves added during restoration may appear within the text. Whenever possible, these have been omitted from filming/ Il se peut que certaines pages blanches ajoutées fors d'une restauration apparaissent dans le texte, mais, lorsque cela était possible, ces pages n'ont pas été filmées. Additional comments:/ 					w
 Coloured plates and/or illustrations/ Planches et/ou illustrations en couleur Bound with other material/ Relié avec d'autres documents Tight binding may cause shadows or distortion along interior margin/ La reliure serrée peut causer de l'ombre ou de la distortion le long de la marge intérieure Blank leaves added during restoration may appear within the text. Whenever possible, these have been omitted from filming/ Il se peut que certaines pages blanches ajoutées lors d'une restauration apparaissent dans le texte, mais, lorsque cela était possible, ces pages n'ont pas été filmées. Additional comments:/ Quality of print varies/ Quality of print varies/ Subjection available/ Seule édition available/ Seule édition disponible Pages wholly or partially obscured by errata silps, tissues, etc., have been refilmed to ensure the best possible image/ Les pages totalement ou partiellement obscurcies par un feuillet d'errata, une pelure, etc., ont été filmées à nouveau de façon à obtenir la meilleure image possible. 			_		
 Planches et/ou illustrations en couleur Planches et/ou illustrations en couleur Qualité inégale de l'impression Qualité inégale de l'impression Qualité inégale de l'impression Qualité inégale de l'impression Includes supplementary material/ Comprend du matériel supplémentaire Includes supplementary material/ Comprend du matériel supplémentaire Only edition available/ Seule édition disponible Pages wholly or partially obscured by errata slips, tissues, etc., have been refilmed to ensure the best possible image/ Blank leaves added during restoration may appear within the text. Whenever possible, these have been omitted from filming/ Il se peut que certaines pages blanches ajoutées lors d'une restauration apparaissent dans le texte, mais, lorsque cela était possible, ces pages n'ont pas été filmées. Additional comments:/ 		Coloured plates and/or illustrations/		Quality of print varies/	
 Bound with other material/ Relié avec d'autres documents Tight binding may cause shadows or distortion along interior margin/ La reliure serrée peut causer de l'ombre ou de la distortion le long de la marge intérieure Blank leeves added during restoration may appear velichin the text. Whenever possible, these have been omitted from filming/ Il se peut que certaines pages blanches ajoutées lors d'une restauration apparaissent dans le texte, mais, lorsque cela était possible, ces pages n'ont pas été filmées. Additional comments:/ 					
 Bound with other material/ Relié avec d'autres documents Tight binding may cause shadows or distortion along interior margin/ La reliure serrée peut causer de l'ombre ou de la distortion le long de la marge intérieure Blank leaves added during restoration may appear within the text. Whenever possible, these have been omitted from filming/ Il se peut que certaines pages blanches ajoutées lors d'une restauration apparaissent dans le texte, mais, lorsque cela était possible, ces pages n'ont pas été filmées. Additional comments:/ 					
 Relié avec d'autres documents Tight binding may cause shadows or distortion along interior margin/ La reliure serrée peut causer de l'ombre ou de la distortion le long de la marge intérieure Blank leeves added during restoration may appear volthin the text. Whenever possible, these have been omitted from filming/ Il se peut que certaines pages blanches ajoutées lors d'une restauration apparaissent dans le texte, mais, lorsque cela était possible, ces pages n'ont pas été filmées. Additional comments:/ 		Bound with other material/		Includes supplementary material/	
 Tight binding may cause shadows or distortion along interior margin/ La reliure serrée peut causer de l'ombre ou de la distortion le long de la marge intérieure Blank leaves added during restoration may appear v:/thin the text. Whenever possible, these have been omitted from filming/ Il se peut que certaines pages blanches ajoutées lors d'une restauration apparaissent dans le texte, mais, lorsque cela était possible, ces pages n'ont pas été filmées. Additional comments:/ 		Relié avec d'autres documents		Comprend du matériel supplémentaire	re
 along interior margin/ La reliure serrée peut causer de l'ombre ou de la distortion le long de la marge intérieure Blank leaves added during restoration may appear v:/chin the text. Whenever possible, these have been omitted from filming/ Il se peut que certaines pages blanches ajoutées lors d'une restauration apparaissent dans le texte, mais, lorsque cela était possible, ces pages n'ont pas été filmées. Seule édition disponible Pages wholly or partially obscured by errata silps, tissues, etc., have been refilmed to ensure t'he best possible image/ Les pages totalement ou partiellement obscurcles par un feuillet d'errata, une pelure, etc., ont été filmées à nouveau de façon à obtenir la meilleure image possible. Additional comments:/ 					m
La reliure serrée peut causer de l'ombre ou de la distortion le long de la marge intérieure Blank leeves added during restoration may appear v://thin the text. Whenever possible, these have been omitted from filming/ Pages wholly or partially obscured by errata slips, tissues, etc., have been refilmed to ensure the best possible image/ Les pages totalement ou partiellement obscurcles par un feuillet d'errate, une pelure, etc., ont été filmées à nouveau de façon à obtenir la meilleure image possible. Additional comments:/		Tight binding may cause shadows or distortion		Only edition available/	
 distortion le long de la marge intérieure Blank leaves added during restoration may appear v:/thin the text. Whenever possible, these have been omitted from filming/ Il se peut que certaines pages blanches ajoutées lors d'une restauration apparaissent dans le texte, mais, lorsque cela était possible, ces pages n'ont pas été filmées. Additional comments:/ 				Seule édition disponible	
 Blank leaves added during restoration may appear within the text. Whenever possible, these have been omitted from filming/ Il se peut que certaines pages blanches ajoutées lors d'une restauration apparaissent dans le texte, mais, lorsque cela était possible, ces pages n'ont pas été filmées. Additional comments:/ 					
 Blank leaves added during restoration may appear within the text. Whenever possible, these have been omitted from filming/ Il se peut que certaines pages blanches ajoutées lors d'une restauration apparaissent dans le texte, mais, lorsque cela était possible, ces pages n'ont pas été filmées. Additional comments:/ 		distortion le long de la marge intérieure		Pages wholly or partially obscured by errata	
 appear v:/thin the text. Whenever possible, these have been omitted from filming/ Il se peut que certaines pages blanches ajoutées lors d'une restauration apparaissent dans le texte, mais, lorsque cela était possible, ces pages n'ont pas été filmées. Additional comments:/ 					
have been omitted from filming/ Il se peut que certaines pages blanches ajoutées lors d'une restauration apparaissent dans le texte, mais, lorsque cela était possible, ces pages n'ont pas été filmées. Additional comments:/	$\overline{\Lambda}$				1
Il se peut que certaines pages blanches ajoutées lors d'une restauration apparaissent dans le texte, mais, lorsque cela était possible, ces pages n'ont pas été filmées. Additional comments:/					
lors d'une restauration apparaissent dans le texte, mais, lorsque cela était possible, ces pages n'ont pas été filmées. Additional comments:/					
mais, lorsque cela était possible, ces pages n'ont pas été filmées. Additional comments:/					
Additional comments:/		mais, lorsque cela était possible, ces pages n'ont			
		pas été filmées.			
					:
					ł





Th to

> **Th** po of fili

Or be th sic ot fir

Th sh TI w

M dif en be rig re The copy filmed here has been reproduced thanks to the generosity of:


Library of the Public Archives of Canada

The images appearing here are the best quality possible considering the condition and legibility of the original copy and in keeping with the filming contract specifications.

Original copies in printed paper covers are filmed beginning with the front cover and ending on the last page with a printed or illustrated impression, or the back cover when appropriate. All other original copies are filmed beginning on the first page with a printed or illustrated impression, and ending on the last page with a printed or illustrated impression.

The last recorded frame on each microfiche shall contain the symbol \longrightarrow (meaning "CON-TINUED"), or the symbol ∇ (meaning "END"), whichever applies.

Maps, plates, charts, etc., may be filmed at different reduction ratios. Those too large to be entirely included in one exposure are filmed beginning in the upper left hand corner, left to right and top to bottom, as many frames as required. The following diagrams illustrate the method:



L'exemplaire filmé fut reproduit grâce à la générosité de:


La bibliothèque des Archives publiques du Canada

Les images suivantes ont été reproduites avec le plus grand soin, compte tenu de la condition et de la netteté de l'exemplaire filmé, et en conformité avec les conditions du contrat de filmage.

Les exemplaires originaux dont la couverture en papier est imprimée sont filmés en commençant par le premier plat et en terminant soit par la dernière page qui comporte une empreinte d'impression ou d'illustration, soit par le second plat, seion le cas. Tous les autres exemplaires originaux sont filmés en commençant par la première page qui comporte une empreinte d'impression ou d'illustration et en terminant par la dernière page qui comporte une telle empreinte.

Un des symboles suivants apparaîtra sur la dernière image de chaque microfiche, selon le cas: le symbole \longrightarrow signifie "A SUIVRE", le symbole ∇ signifie "FIN".

Les cartes, planches, tableaux, etc., peuvent être filmés à des taux de réduction différents. Lorsque le document est trop grand pour être reproduit en un seul cliché, il est filmé à partir de l'angle supérieur gauche, de gauche à droite, et de haut en bas, on prenant le nombre d'imeges nécessaire. Les diagrammes suivants illustrent la méthode.



1	2	.3
4	5	6

tails du cdifier une mage

rrata to

pelure, n à

32X



BRITISH COLUMBIA,

Its Agricultural & Commercial Capabilities

THE ADVANTAGES IT OFFERS

EMIGRATION PURPOSES

PROF. HENRY TANNER, M.R.A.C., F.C.S.,

NION STANISTER OF TER FRINCIPLES OF AGRICULTURE UNDER THE GOVERNMENT DEPARTMENT OF SCIENCE;

DIRECTOR OF REDUCATION UNDER THE INSTITUTE OF AGRICULTURE SOUTH REALINGTON, LONDON.

> GEORGE KENNING, MATINO WORKS, 16 GREAT QUEEN STREET, LONDON, W.C.

> > 1887.



A Sequel to "THE CANADIAN NORTH-WEST."

BRITISH COLUMBIA,

Its Agricultural & Commercial Capabilities

AND

THE ADVANTAGES IT OFFERS

FOR

EMIGRATION PURPOSES,

BY

PROF. HENRY TANNER, M.R.A.C., F.C.S.,

SENIOR EXAMINER OF THE PRINCIPLES OF AGBIOULTURE UNDER THE GOVERNMENT DEPARTMENT OF SCIENCE;

DIRECTOR OF EDUCATION UNDER THE INSTITUTE OF AGRICULTURE, SOUTH KENSINGTON, LONDON.

GEORGE KENNING,

FREEMASON PRINTING WORKS, 16 GREAT QUEEN STREET LONDON, W.O.

1887.

1887 (10)

CONTENTS.

						PAGE.
CANADIAN PACIFIC RAILWAY		•••				3
THE NATIONAL PARK	•••					7
THE ROCKIES AND SELKIRKS						8
GOLD MOUNTAIN DISTRICT						11
VANCOUVER CITY AND HARBOUT	RS					14
VICTORIA CITY					•••	15
VANCOUVER ISLAND	•••	•••				17
QUEEN CHARLOTTE ISLANDS						20
GEORGIAN STRAITS AND MAINL	AND					22
THE FRASER RIVER					•••	23
NEW WESTMINSTER						26
LILLOOET AND CHILCOTIN DIS	TRICT		•••	•••		28
CARIBOO AND KAMLOOPS DIST	RICT					- 29
KOOTENAY DISTRICT						30
AGRICULTURAL CAPABILITIES						30
LAND GRANTS					•••	31
FISHERIES						32
MINERAL RESOURCES						32
WORKING MEN-SUPPLY AND	Dem	AND				34
LAND REGULATIONS						41

[Entered at Stationers' Hall.]

771560

BRITISH COLUMBIA,

ITS AGRICULTURAL & COMMERCIAL CAPABILITIES,

AND

THE ADVANTAGES IT OFFERS

FOR

EMIGRATION PURPOSES.

By an Act of Confederation which was entered into on the 20th of July, 1871, British Columbia ceased to be a Crown Colony of Great Britain, and became a portion of the Dominion of Canada. It has until very recently been exceedingly difficult to enter British Columbia from Canada, and consequently very little intercourse has taken place between the Pacific Province and the more eastern portions of the Dominion. The general line of approach has been by railway through the United States to San Francisco, and thence by steamer. One of the conditions under which British Columbia consented to give up her position as a Crown Colony, and become part and parcel of the Dominion of Canada, was an undertaking entered into for the construction of a line of railway which should pass through the mountain barriers which separated her from Canada That pledge has now been faithfully redeemed, and this noble province of British Columbia is now in immediate contact with the Canadian North-West, and in direct communication with other parts of the Dominion. On the 7th of November, 1885, Sir DONALD A. SHITH, at Craigellachie, drove the last spike in the Canadian Pacific Railway, and thereby completed the connection between the Atlantic and the Pacific Oceans on British Territory. That day marks an era in the history of British Columbia.

Some few months necessarily elapsed in opening this line of railway for through traffic to British Columbia, but it was available for passenger traffic on the 28th of July, 1886, and thus the entire length of the main line was constructed in 41 years, at an average rate of a little over 21 miles daily. In response to an official request that I would visit British Columbia and report upon its varied capabilities. I sailed from Liverpool for my sixth Canadian tour on the 29th of July, 1886. Again it was my privilege to face the Atlantic waters under conditions of enjoyment and much comfort. The improvements which are from time to time introduced in ocean steamers go very far to deprive our voyages of the disagreeable associations of a by-gone period, and as we were favoured with bright and fair weather during our voyage over the ocean, it contributed greatly to the enjoyment of the passengers. Within six days after leaving Moville and losing sight of Ireland, we had entered Canada and were steaming along in the St. Lawrence waters, proceeding rapidly towards Quebec. The journey to the North-West of Canada is greatly favoured by convenient arrangements at Quebec, and the traveller, having had his baggage duly checked to the destination determined upon, is quite prepared to enjoy the luxurious railway cars provided by the Canadian Pacific Railway Company. Their carriages combine all the most modern improvements and are extremely comfortable. I have travelled in them for one or two thousand miles at a rnn, during the extremes of summer heat and winter cold, and they are really luxurious. The freedom given for exercise, their drawing room arrangements, their smoking rooms, their hot and cold baths, their excellent sleeping herths, and the ontside platforms for viewing the scenery, contrast very favourably with the best English railway cars. In winter, with the thermometer lower than is ever known in England, the clothing usual in a drawing room is all that is required within the best cars. These good arrangements are not limited to such carriages, for the: are extended to second class cars, but in a modified style. These second class sleepers can be used throughout the day just as an ordinary railway carriage, but when night comes on, convenient berths can be fitted up. Each pair of seats open out so that the two seats make a bedstead about 6 feet long and 4 feet in width. Above these seats there is an arrangement for forming another sleeping berth about 3 or 4 feet higher up in the car, the supporting frame being turned down from the side of the car. For a railway journey extending over 2, 3 or 4 days, it is a matter of the greatest importance that there should be good and sufficient opportunities for taking proper rest and sleep at night. The railway company supply new mattresses for these berths at a very small charge, and the expenditure is extremely desirable even for the

poorest travellers. At any rate, it should be distinctly understood that both rich and poor can travel with comfort, even for the long distances covored by the railway system, although it is the longest through connection in the world. The arrangements for meals are also good, whether we regard the cheaper supplies at the railroad stations, or those served by the stewards in the second class cars. In the dining cars, which are from time to time attached to the trains, excellent breakfasts, dinners, and supports are served up in very superior hotel style. These creature comforts exercise a very practical influence upon the enjoyment of a journey, especially when it extends over 2, 3, or more days. In travelling towards British Columbia we have great distances to deal with, for it is about 3080 miles from Quebeo to Vancouver, and about 3600 miles from Halifax to Vancouver. These details may appear, to those who have only travelled for short journeys, to be matters of trifling moment, but experience soon shows that they are absolute essentials when great distances have to be covered, and travellers by the Canadian Pacific Eailway have been extremely well cared for in these most important details of management.

It is unnecessary here, to give any particulars of the district through which the railway passes, until we reach the confines of British Columbia. It may, however, be desirable to notice the rapid progress which was evident as we travelled through Manitoba and the North-West Territories. Three years have elapsed since I paid my first visit to this district in the summer of 1883. How short a period in the history of any country! and yet how vast is the progress which human labour and natural agencies have effected !! Travellers were not unnaturally impressed at that time with the vast open plains of prairie through which the train wended its way. Already the horizon is being very generally broken by woody growth, which decreases the monotony of the most open parts of the district, whilst thriving towns and good farms frequently enliven the scene. But settlement is doing much more than this, for as township roads are marked out, so these do much to check the prairie fires about which such indifference has been shown. As more care is shown in preventing these fires so will much of the prairie become prettily wooded, the rainfall will be increased, and the lands will become more sheltered for stock. The importance of stock raising is steadily becoming more generally recognised, and it is worthy of note that live stock always yield large profits when properly managed. Another truth which the farmers of the North-West have had forced upon them is, that a good tillage of the soil is as necessary here as in other countries, and that careless

and negligent farming brings its own penalties. On the other hand, a rich soil and a glorious climate lead on to profit when the management is good. Hence the rule that "what is worth doing at all, is worth doing well," finds corroboration day by day. Our journey along the Canadian Pacific Railway had been full of interest and satisfaction at the steady progress of the youthful giant Provinces of the Canadian North-West through which we had travelled, but we must leave them with only a passing notice, for we are now about to enter British Columbia.

> VIEW AT CANMORE, BY H.R.H. PRINCESS LOUISE.

After passing Canmore station we soon begin to realize something of the majestic mountain ranges, into which we are about to enter, and to observe the contrast thus offered to the fertile lands through which we have journeyed so long and so pleasantly. It is a happy circumstance that close upon its frontier, and about 15 or 20 miles beyond Canmore, the Dominion Government has set aside 100 square miles for

THE NATIONAL PARE.

It is as if Canada desired thus courteously to herald the approach to her newly-attached sister province. The railway station at Banff is somewhere about the centre of this grand National Park, which, under the skilful direction of Mr. G. A. Stewert, is being developed into a form worthy of the objects aimed at. Mountain ranges, which often run up to considerable heights, enclose this vast tract of land, and from their sides streams fall in picturesque variety. The river Spree runs through the park, forming a series of grand cataracts, pretty lakes, and islands, whilst at the Bow there is a lovely stretch of water charmingly suited for cances, or even for steam launches. Away towards the northern boundary of the park we have a lovely lake at present known as the Devil's Head Lake, which is about 12 miles long and about 3 miles in width. Walks, rides, and carriage drives are now being laid ont with great taste and skill, so as to give easy approach to these various points of interest, and thereby provide facilities for their inspection by lovers of grand scenery. Within the park there is good fishing, and excellent shooting may also by had, but the latter sport will be prudently controlled within the park; still, the sportsman will find in the district immediately surrounding the park very excellent mountain sport.


The district is not only exceedingly lovely, but it has exceptional advantages as a health resort, and the hot springs will be permanently attractive. For the last 25 or 30 years these springs have been used under conditions of great difficulty, even when hunters and traders alone traversed these mountains; for these brought many a disabled relative within the curative influence of these waters, and in this way a long standing reputation has become attached to these waters, dating long before the railway gave the present ready access. The highest hot water spring I visited is about 800 feet above the level of the valley. Its temperature at the point where it issues from the mountain is 120° Fah., and the yield of water is about half-a-million gallons daily. Immediately around it, a great variety of baths had been constructed, more or less luxurious in their arrangements, according as the invalids can afford to pay for additional comforts. It is easy to understand that those who have plenty of funds at their disposal may be tempted to try the curative properties of these waters, but fully two-thirds I saw there were persons of very limited means, who could only have used these waters at considerable sacrifice. Happily the Dominion Government, as guardian of the public interests, has

appointed public officers to protect the entire series of these valuable springs, thereby securing to each and every comer a free, independent, and well-regulated supply. There are at present seven of these springs known, all varying slightly in temperature and reputed to possess somewhat different properties. Without expressing any opinion upon the modical properties of these waters. I may say that it was a source of great pleasure to me to see amidst the large group of young men and maidens, old men and children, the progressive advances which they had made towards health and activity, ranging from one man who having beenbrought there on a stretcher was walking quietly with the aid of a stick, to others who were climbing the mountain tops like wild goats. Already excellent accommodation has been provided for visitors, and in Dr. Brett's Hotel I found very enjoyable accommodation. A further point of interest connected with this neighbourhood is the discovery of valuable beds of anthracite coal within easy reach of the railway. I left the National Park with an carnest desire to see it again, and with a confident assurance on my mind that the location for such a park had been well selected, and that it would become a very favourite place of resort. From this point we continue our course westward through

THE ROCKIES.

The Canadian Pacific Railway Company are now establishing at Field an excellent Hotel, which will be most welcome to travellers, as giving an additional opportunity for quietly inspecting some of the glorious scenery through which we travel, much of which is lost on the continuous journey by passing it during the hours of quiet sleep. With relentless perseverance the train rushed onward through an ever varying panorama of beauteous scenery. How glorious the scene as we approach Golden City ! Mountain after mountain helps to surround a lovely valley through which the Kicking Horse River flows. Its pretty woods-which run far up, and sometimes crest, the lower mountain rangescarry very brilliant Autumn tints far up the mountain sides towards some of the snow-capped summits. It is a fitting spot at which to make acquaintance with the Columbia River. On the southern side of the Valley we also get the first sight of the Selkirk mountains, with the Rockies on the North and East, between which and the Columbia River we take a North-Westerly course in the direction of Donald. Rich as was this feast of glorious scenery, it was rendered the more enjoyable because we saw ite beauties whilst sitting in the Breakfast Car, which for a time





accompanied us on the railway, and in which we enjoyed as nice and substantial a breakfast as a traveller need desire. As we progressed the valley widened, and many merry haymaking parties added a new feature to the landscape on the sides of the Columbia River. Donald (so called after Sir Donald A. Smith) has all the appearance of a rising town, and one likely to attain considerable importance in the future, by reason of its connection with the Cariboo country. It occupies a lovely spot embosomed amongst the mountains, and yet near upon the Columbia River. In leaving Donald we make our first crossing of the Columbia and, now we have to take farewell of the Rockies, but these, as if jealous of the Selkirks we are about to visit, appear to look brighter, bolder, and more rugged than ever, as if they were determined that the Western traveller in seeing their rival beauties, should carry with him the brightest memories of their own exalted grandeur.

THE SELKIRK MOUNTAINS.

Having crossed the Columbia River, the scenery becomes more varied in its character as we skirt the mountains and look down upon the Beaver River, by the side of which we travel for many miles. The country through which we are now travelling steadily increases in fertility. The noble growth of various timber trees gives evidence of its great productive power. The mountain and valley scenery becomes more perfect than ever. Here then we enter upon true Columbian scenery, and it is a grand and gorgeous welcome she provides for her visitors from the federated provinces. She silently tells them as they enter-that however great may have been the labour by which their union has been completedshe has natural beauties which will make her very precious even to Canada, and undeveloped wealth sufficient to make the cost of the iron band of railway unworthy of anxious consideration. And now that we are passing from the one crossing of the Columbia at Donald, to another crossing of that river at Revelstoke-because of mountainons country making the river take the well-known Big Bend-it may be well to remember that from this district alone British Columbia has yielded 10 millions sterling in gold, and it is quite ready to continue the supply. From the very threshold of British Columbia she offers wealth and beauty; and her fertile soil, unplanted by man, is yielding some of the finest timber the world produces, whilst her rivers are simply crowded with fish. She is the twin-sister of the Canadian North-West, each is the complement of the other, each possesses her own special attributes of character and

sources of wealth, and jointly they constitute a priceless addition to Canadian power. But whilst our thoughts are rivetted on the lovely scenery through which we are travelling it is desirable to take notice of the fact that we are passing over a portion of the railroad which has caused much anxiety and trouble in its construction. Although the Columbia River had been compelled to take a bend of over 200 miles, it was thought that the railway communication should be made in a much more direct route, and ultimately-after long and persevering efforts-a pass was discovered by Major Rogers through the intervening mountain range. From between the Beaver River and Bear Creek we gradually rise to the crest of Rogers' Pass, and from this point there is a magnificent view, for whilst we look down upon the river, probably 1000 feet below us, yet still the Selkirk Mountains rise many thousand feet above us. These mountain ranges are here very beautifully clothed with pine forests up to their highest points, consequent upon the Chinook winds which pass between these mountain gorges from the Pacific. Close to the line of railway the timber is remarkably well grown, for many of the trees we passed were of great height, and as straight as arrows. Proceeding onwards we attain still greater elevations until the river in the valley boneath looks like a sea-green silvery thread. At length we reach the magnificent bridge over the Stony Creek. which is 296 feet high from its basement. Our train stopped on the middle of the bridge, but it was as steady as an earth embankment. The commanding view obtained from this bridge was very magnificent, and the effect was rendered the more striking from our having lost sight of the line of railway by which we approached this point. Here we get the first view of the Glacier Mountain to which we have now to proceed, and as the sun was shining brightly upon it the effect was graud and beautiful. We are now near to the Loop of this railway, which has already gained a worldwide reputation for the engineering skill shown in its construction. At the first bend of the Loop the Glacier Hotel has been built by the railway company. It is within an easy reach of the Glacier, and the Hotel is sure to become a favourite spot for breaking the journey, whenever time permits. After luncheon we proceeded down the Loop, by means of which the train makes an easy descent of 600 feet within a distance of two miles. Taking advantage of there being two valleys below at right angles to each other, the train descends for a certain distance skirting the mountain side, and then crosses the valley by a bridge, and after descending for a further distance on the other side of the valley, it returns to the original side at a much lower level than it started from. The line is then ex-

tended towards the second valley, and here it makes another ourve. returning at a still lower level beneath the starting point, and thus by a series of loops it reaches the lower level after a run of about six miles, but in reality only two miles of direct progress has been accomplished. It is not only a piece of splendid engineering, but very delightful railway travelling-a grand finish to a very charming journey through the passes of the Selkirk Mountains. Shortly before we leave the Selkirks we see one of the highest mountain peaks in the entire range rising in all its beauty and grandeur, and holding a very commanding position in relation to the line of railway along which we travel-this is Mount Donald. It is very appropriately so named, for whilst Mount Stephen holds an equally grand and distinguished position as we enter into the Rockies, so also does Mount Donald watch over us as we leave the Selkirks-two noble sentinels guarding the loveliest mountain scenery on the American continent.

Having thus reached the level of the valley, we thread our way for many miles amidst mountains of gigantic size, until at length we reach Revelstoke, on the Columbia River. This is already a large and prosperous town, and it is one which is likely to increase rapidly by reason of its being an important centre for the supplies required for the gold miners in the surrounding district, who are steadily increasing in number and wealth. We have now to bid farewell to the Selkirk Mountains, and, passing over the Columbia a second time, we enter the region of

THE GOLD MOUNTAIN DISTRICT.

In carrying out this great enterprise of constructing the Canadian Pacific Railway, no sooner was one difficulty successfully solved than others had to be overcome. In proceeding westward from this point the pioneers were severely puzzled. Numerous attempts had been made to find a pass through the Gold Mountains, but whilst the last survey part; was endeavouring to penetrate the mountains, — eagle was seen to follow a stream, and as they followed the lead thus given, it ultimately proved to be practicable for the railroad, and was consequently named "The Eagle Pass." As soon as we have passed the second crossing of the Columbia we get evidence of the Chinese taking part in various works and industries. The Columbia is the boundary beyond which Chinese labour must not penetrate—and although it be an unwritten law, and one which is not officially recognised, still it is none the less binding upon the Chinese. We passed several Chinese settlements in which men

engaged on the railway were located, and as the day's work had now ended we found them clustering around their tents. Having taken on the dining car at Revelstoke, we were soon summoned to a very agreeable repast, and this was followed by a variety of amusements in the drawing room car, until the time arrived for seeking complete repose. During the evening we came alongside the Thompson River, which after some miles widens gradually into the Shuswap Lakes. We were much interested as we travelled during the night, in watching persons spearing salmon, which they attracted to their boats by torchlights burning at the bows. At breakfast on the following morning we had some splendid salmon steaks-from fish caught in the night in the Thompson River. These were exceedingly delicions, and we also soon discovered that we had entered the region in which the Bartlett pears grow to perfection. We had passed Kamloops in the night and had for some hours run along-side the Thompson River, and with early morning we had passed Lytton, where the Thompson River runs into the Fraser. On approaching Spuzzum there is a very grand mountain gorge through which the Fraser passes. The town of Yale has bitherto been the head of navigation for steamers on the Fraser River, and it has consequently been an important point for disoharging freight and other traffic to and from the Cariboo country. Here also is the well known suspension bridge whereby the Cariboo road passes over the Fraser. The construction of the Canadian Pacific Railway will materially alter the inland traffic, and give a series of shorter distances for the delivery of freight. Hitherto the line of settlement has been materially influenced by the water communications, but the railway has now become a still more powerful agency. For the same reason most of the land which has been brought under cultivation is at present found within easy reach of the water. The railway ceases to follow the Fraser after leaving Hope, and as the mountains through which we pass to the coast became more distant, the railway ranges with greater freedom, opening up new tracts of land for reclamation. As we again touched the older settled neighbourhoods it was delightfully reireshing to see the number of genuine English homes which we passed .- very pretty cottage residences, with trellised verandahs covered with honey suckle, roses, clematis, hops, jessamine, and other familiar plants of a similar character. These cottages had gardens around them with many old-fashioned English flowers, and surrounding all, pretty orchards in which very delicious fruit was hanging from the trees. Many of these pretty cottage residences are seen as we pass along the banks of the Fraser River, and charmingly beautiful they are. In fact, in such a rural dwelling, with plenty of salmon and salmon-trout in the river beneath, and abundance of game in the country around, the difficulties of life appear to me to be reduced to a minimum, and a man ought to be able to enjoy himself amidst a happy family circle, without very much trouble. Before entering Port Moody we pass through some very extensive plains of rich grazing land, which will soon be profitably utilised. Punctual as the clock the train ran into Port Moody, finishing a journey of over 3000 miles "on time," and the moment had come when we had to change into the steamer which awaited our arrival.

But before we leave the well-equipped train which had conveyed us thus far, we may well give some consideration to the great undertaking whereby we have been able to pass from the waters of the Atlantic to the noble harbours, now lying before us, and which give us a clear passage to the Pacific. Brave hearts, great courage, and brilliant powers of mind were needed for the work, and the Board of Directors brought these to bear successfully upon the never ceasing difficulties with which they had to contend. The names of Sir George Stephen, Bart., Sir Donald A. Smith, K.C.M.G., Mr. W. C. Van Horne, Mr. R. B. Angus, and the Hon. J. C. Abbott merit the gratitude of the Dominion of Canada, and the noble manner in which Sir John A. Macdonald's government rallied to their side, and bravely aided them at critical periods, redounds greatly to their political credit. If we consider for a moment what has been accomplished, we shall be greatly impressed by its magnitude. They have bound the federated provinces into a compact and complete Dominion, as by a ring of iron-they have given to it a well-blended unity and secured facilities for the development of an unlimited commerce and boundless wealth-they have made the Canadian North-West one of the centres of our Imperial Power, by reason of its importance for the future defence of the Colonies of Great Britain-they have materially reduced the importance of the Suez Canal as a means for protecting our interests in India-they have short-ned the distance between Liverpool and China or Japan by more than one thousand miles, and they have done so by means of a railway having summits which are 3,000 feet lower than its great competitor, the Central Pacific Railway. It would be useless to attempt to estimate the advantages which Canada must derive from the Canadian Pacific Railway, for, apart from its wealthproducing agency, this noble work was the only means for binding Canadians together by one common bond of union. Thanks to the indomitable courage and the true commercial policy shown by the

Directors of this railway, they will hand down to posterity an iron bond more precious than gold. Her Majesty's personal recognition of these services to the Empire significantly testifies to their Imperial importance.


Coal Harbour, in which Port Moody is located, is a harbour of charming beauty and vast extent, opening out into the still larger harbour of Burrard Inlet, in which the fleets of the world might float in safety and without crowding each other in the least degree. At Port Moody we passed on board the steamer which awaited our arrival-the Princess Louise-and were soon called from our reflections by being summoned to luncheon just as the vessel commenced her westerly run under full steam. A very agreeable repast awaited our attention in the saloon, which was prettily decorated with Columbian flowers of great beauty and brilliancy. Skirting the south side of Barrard Inlet we saw the railway which is being extended to Vancouver. On the northern shore there are extensive lumber mills at Moodyville which are backed up by an immense forest of timber, whilst still further in the rear, four mountain ranges may be seen clothed with forests to their crests. Alongside of the wharfs, ships were loading sawn timber for Australia, China, and Japan, and as we watched their progress a fine tea ship from China passed us for Port Moody. We soon reached Vancouver, the voungest of the young Canadian cities, for it had been swept with fires twice within the current year, yet it stood before us phœnix-like and brighter than ever, for already over 500 good houses had been built. As a trading port Vancouver City has a great future, and a rapid extension is a moral certainty. This town is the terminal point of the Canadian Pacific Railway, but branch lines radiate from Port Moody to New Westminster and from Vancouver City to English Bay. The town site for Vancouver City has been cleared from forest land carrying Douglas Pines of gigantic growth, amidst cedar and other large timber. One magnificent Douglas Pine stands alone in the fore front of the city towards the water, a tree which was spared by the intervention of H. R. Highness the Princess Louise. It is now called after her name, and at her request it will be hereafter protected.

On the western side of the City of Vancouver, a tongue of land strikes boldly from the shore, and running in a northerly direction gives a very sheltered harbour around that city. On the other side of this land we have the more open sea known as English Bay, and the lands on the shore have—with commendable prudence been reserved for some years past for Imperial purposes. The utilisation of this portion of the shore is not likely to be delayed, and English Bay will soon be better known than it is at present. As we steam onwards into the more open waters of the Straits of Georgia, a scene of great beauty surrounds us. The weather being gloriously fine, we took a southerly course, and entering Plumper's Pass we steamed along the inland waters leading to Victoria. Our course lay through a group of small islands possessing great beauty and feathered to the water's edge by a rich and varied foliage. The water was as still and as brilliant as a mirror, and the whole scene reminded me excessively of the waters of the Bosphorus in all their varied glory. In one respect the scenery here has an important advantage over the beauties even of the Bosphorus, for the Olympian range of mountains, with Mount Baker standing out in full majesty, forms a glorious background to a scene which scarcely admits of a successful rival. Lord Dufferin speaking of these lovely island channels says :--- "They are not to be paralleled by any country in the world," and he adds, "Day after day for a whole week, in a vessel of nearly 2000 tons, we threaded an interminable labyrinth of watery lanes and reaches that wound endlessly in and out of a net work of island promontories and peninsulas for thousands of miles, unruffled by the slightest swell from the adjoining ocean, and presenting at every turn an ever shifting combination of rocks, verdure, forest, glacier, and snow-capped mountains of unrivalled grandeur and beauty."

Bright and glorious as was the scene through which we passed, it was rendered even more perfectly beautiful by a brilliant sunset such as the far west so richly enjoys. This lovely display of colour was in due course followed by a beautifully clear moonlight and a phosphorescent sea, amidst which we steamed tranquilly into the very brilliantly lighted harbour of Victoria-The Queen-City of the West-a title which my subsequent observations enable me to say she most thoroughly deserves. The Marquis of Lorne speaking of this city says: "There is no fairer land in the world than the country around Victoria, the capital of Vanconver." Another eminent writer (Mr. Macfie) says: "In March the trees were Then covered with tinted buds and the fields with verdure. become visible the star-eyed and delicately blue collinsia, the scarlet-blossomed lilies and the graceful trillium, the spring grass and young fern show promise of returning life, the unfolding oakleaf and the budding wild fruits proclaim the winter is gone. The sensations produced by the aspect of nature in May are indescribably delightful. The freshness of the air, the warble of birds, the clearness of the sky, the profusion and fragrance of wild roses, the wide-spread variegated hues of buttercups and daisies,

the islets and inlets, together with distant snow peaks bursting upon the view as one ascends some continuous eminence, combine to fill the mind with enchantment unequalled out of Paradise." It is also worthy of note that those who have been residents in Victoria and its neighbourhood-it may be in by-gone years-always refer to its charming surroundings in terms which strangers may consider florid-if not even exaggerated. Certain it is, that the City of Victoria has surroundings worthy of its name, and an accurate description compels the use of the perfectly exceptional terms I have quoted. Another charming speciality is the intensely English type and character of the people. This is the more remarkable considering how thoroughly detached they have been from England, and that their commercial intercourse has unavoidably thrown them largely in contact with the States vid San Francisco. In no part of Canada is the English language equally pure, the rural homes of the West of England so strikingly reproduced, or the rule of the road in driving so correctly observed. There is one very striking variation observable, and that is the employment of Chinese servants and workmen, but it will be more convenient to refer to this very important subject subsequently. As a prosperous people the Victorians have got into the habit of taking life at an easy pace, and at this time when business is so generally done at a greased lightning speed, it is positively delightful to meet persons who are not in a desperate hurry. The City of Victoria has made considerable progress during the past four years, and is likely to stretch out her boundaries for many a year to come, for she possesses all the elements for becoming a great residential centre. The beautiful and very important harbour of Esquimalt, with its naval station, may be said to be a part of Victoria, at any rate, it is quite a suburb of the city. Now that the Canadian Pacific Railway is completed from ocean to ocean, one of the earliest results will probably be the establishment of a strong naval and military depot in the Pacific. On this point it will be well for our highest authority to be heard, and upon this subject I cannot do better than quote the words of His Excellency the Marquis of Lansdowne-" You have here a naval station likely, I think, in time to become one of the greatest and most important strongholds of the Empire. You have a coal supply sufficient for all the navies of the world. You have a line of railway, which is ready to bring that coal up to the harbour of Esquimalt. You will shortly have a graving dock capable of accommodating all but one or two of the largest of Her Majesty's ships. You have, in short, all the conditions requisite for the creation of what I believe is spoken of as a place d'armes. But it is unneces-





sary for me to point out to you that if a place d'armes should remain inaccessible except by sea, and cut off from the rest of the Empire, its usefulness as an addition to the Imperial defences might, under conceivable circumstances, be very much restricted and diminished. It is therefore with no little satisfaction that I reflect that we shall beneeforth be able to bring supplies, stores, and material of war to this coast by an alternative route—direct, expeditions, and lying for more than half its way over British territory. I think, thorefore, that we need be under no doubt as to the interests touched by the establishment of this line, and that we may be assured that if this Province has a special interest in the matter, the whole Dominion, and not only the whole Dominion, but the Empire at large, is likely to gain in strength and solidity by the change which is about to take place."

VANCOUVER ISLAND.

This island was so named after Sir George Vancouver, who, in 1792, when in command of H.M. Ship "Discovery," planted the British flag upon it. The inland sea he named the Straits of Georgia, after his Sovereign, George III., and the inlet known as Burrard Inlet he so-called after Sir H. Burrard, who was in command of the armed tender, "Chatham," which accompanied him. In his report upon the character of the locality, he says :---" The serenity of the climate, the innumerable pleasing landscapes, and the abundant fertility that unassisted nature puts forth, require only to be enriched by the industry of man, with villages, mansions, cottages, and other buildings, to render it the most lovely country that can be imagined, whilst the labour of the inhabitants would be amply rewarded in the bounties which nature seemed ready to bestow on cultivation." Nature, it must be acknowledged, has done very much, but the hand of the cultivator has done little. It is probable that on this island alone over two or three million acres of good land admit of profitable farm use. A railway has just been completed from Victoria to Nanaimo, a distance of 73 miles, which opens up hundreds of locations, some of which are of extreme beauty. having lakes with hilly surroundings, which embrace moderate-sized tracts of good land. These offer residential facilities of a very desirable character where farms of from 100 to 250 acres are required. In the Cowichan district, extending from the railway up to and beyond Cowichan Lake, there is much good land awaiting settlement; here we find some good lime stone soils, and rich loams. It is true that much of this land has been taken up during the construction of the Nanaimo railway, but there is still a very considerable quantity of Government land available, and even some of the lands which have been secured are open to purchasers at a small advance. The Cowichan Valley which is nearly 20 miles wide at its eastern end narrows down to about 5 miles. It is shut in between two ranges of mountains which run about S.E. and N.W., and thus gives excellent shelter from the North. Sir James Douglas, the late Governor, encouraged immigration to this part. The settlers in the district have secured a very considerable measure of success, and are well known through the good work done by their local Agricultural Society. In fact the Cowichan district is large, and is partially occupied by a successful body of farmers.

The very valuable coal mines which have been so successfully developed at Nanaimo, and are now equal to an output of 1000 tons of first-class coal daily, necessarily tend to the distribution of much money and create a large local demand for all kinds of agricultural produce. Settlement and cultivation have extended freely in the district around Nanaimo, and as there is a considerable extent of good prairie land at command, the results have been very satisfactory and largely profitable. The opening of the Nanaimo railway will certainly give an increased stimulus to the present prosperity of the district. It is more than probable that the railway will be extended further north, possibly to Comox, which is 60 miles distant. Even at the present time Comox is quite a prosperous settlement, and the cultivation of the land is well carried out. In the Comox district there is probably a quartermillion acres of land absolutely untouched, and very much of it is of good quality. From Comox northward the country is very rarely taken up, but much of it is well adapted for settlement, large quantities being of good quality, and much of it well watered. It is calculated that there must be fully a million acres of available land in this neighbourhood.

Speaking generally of Vancouver Island, it may be described as having a very large proportion of its surface occupied by mountains and rock, and these are very generally distributed throughout the island. Some of these mountains rise to a considerable height, Mount Victoria, which is about 7500 feet, being the highest. Between these mountains and hill ranges there are numberless plains and valleys, generally possessing great fertility, but rarely of very great area. Much of the land is occupied by timber, often very valuable in its character. There is, however, abundance of land under good natural grass ready for being either used for grazing stock, or for breaking up by the plough. There lerable lands lvance. castern on two s gives ne late in the ss, and griculand is

ssfully f 1000 tion of of agrifreely derable e been of the to the le that Comox, mox is land is uarterof it is rarely e quan-It is

3

scribed ied by ributed a con-; being ere are ortility, ied by owever, ; either There

vailable

were some excellent specimens of agricultural produce sent from Vancouver Island to the Colonial and Indian Exhibition in London The district in and around North and South Saanish, in 1886. Victoria, and Cowichan, contributed a great variety of well-developed grain, fruit, and Indian corn. The magnificent display of applesmany of which came from Vancouver Island-constituted quite a distinctive feature in that Great Exhibition, and if the Bartlett pears would have borne carriage, these would have caused still greater astonishment. The natural products of Vancouver specially demand attention. Hor fisheries are abundantly supplied with salmon, salmon-trout, smelts, and many other varieties of fish. The timber growth is of great value, and notably the Douglas Pine, which grows here to an enormous size, and is one of the best woods known for large masts. It is also very abundant, and is largely used as lumber and exported to various parts of the Pacific. The cedar and maple also flourish well and in great variety.

The climate of Vancouver Island varies considerably in different parts, a necessary result of its very unequal surface and its mountain ranges. It is said that very generally throughout the island the climate compares favourably with that of the British islands ander corresponding conditions of mountain, hill, and dale, so much so indeed that it is often called "The Britain of the Northern Pacific." In the southern portions of Vancouver Island the climate is extremely agreeable. The Olympian range of mountains in Washington territory on the south-with its snow-capped northern face as seen from Victoria-moderates the warmth of the southerly winds, and the summer temperature is consequently exceptionably brilliant and invigorating. The general testimony of residents justifies the statement that the climate of the south of Vancouver may be said to correspond, both in summer and winter, with that of the south of Devenshire, without its enervating influences. The range of temperature is even more limited, the summers are drier, and it is exempt from extreme cold in the winter. His Excellency the Marquis of Lanedowne very fairly said in an address recently delivered by him in Victoria-" You have here a climate resembling that of the Old Country rather than Eastern Canada. I do not wish to exaggerate the terrors of the Canadian winter. Its severity is not inconsistent with the growth of an active and vigorous race, and for myself I may say that I have suffered more from the damp winter climate of the Old World than from the brighter and drier climate of the New. It is, however, undoubtedly the case that many settlers are deterred from coming to Canada by a knowledge of the rigour of its winter climate, and when

once it becomes known that an emigrant can arrive here in less than three weeks from the date of his departure from Liverpool, and find on his arrival such a climate as yours, you will, I think, have plenty of occupants for your vacant lands." The Marquis of Lorne also gives an admirable description of the climate of Vanconver Island. He says-" It is fitting that we should keep to the last a notice of Vancouver's Island, if it be fitting to reserve for the last what is most delicious, for much of that beautiful country possesses attractions which will make it the favourite residence of Canadians. With about half the area of Ireland, it has a climate far more favourable, and resembling that of the south coast of England. It is very mountainous, the chief districts where there is much agricultural land lying along the railway route from Nanaimo to Victoria. The vegetation is very luxuriant, owing to the large amount of moisture during the winter months, and the pleasant sunshine of the summer. The thermometer seldom shows more than a few degrees of frost, and the heat is so tempered by the sea that the mercury does not rise above 80° Fahrenheit in the Thick woods cover the hills and lower hottest summer day. ground, the Douglas fir being the commonest. Towards the south fine oaks, and a singularly graceful arbutus, known by the Spanish name of Madrona, fringe the shore line. . . . Nothing can be more beautiful than the effect of the evergreen Madronas mixed with the firs, and overhanging the calm waters of the gulfs lying between the great island and the main shore-a sea full of lovely islands of all shapes and sizes. Imagine several of the Outer Hebrides linked together, and covered with fine wood-the inner isles similarly adorned-and the Scots mainland magnified into a Switzerland, and you have the British Columbia coast."

QUEEN CHARLOTTE ISLANDS.

These comprise over 150 islands and constitute the extreme North-West lands of British Columbia. Graham, Moresby, and Prevost islands are the largest members of the group. They are separated from the mainland by Hecate Strait, which varies from 35 to 80 miles in width. These islands possess such limited agricultural capabilities, that for the present their attractions will be eclipsed by the abundance of valuable land which is within more easy reach. Potatoes and vegetables of all kinds thrive well, but the climate is too humid for cereals to ripen well. At present, however, no systematic course of agriculture has been adopted, and consequently any limitations must be expressed with some reserve. 1 less pool, hink, is of Vane last r the intry ce of mate st of there from ng to d the hows d by 1 the ower outh nish n be ixed ying vely uter nner to a

eme and are irom gril be nore but ent, and rve.



View from Vaucouver Island, with Mount Baker in the distance. By H.R.H. PRINCESS LOUISE.

The great drawback to the growth of these islands in commerce and agricultural importance is the difficult means for communicating with the mainland. When better transportation for passengers and mails is provided, there is no reason to doubt but that these islands will be visited by persons who will make permanent settlement here, and develop the fisheries, the lumbering and the agricultural interests, with material advantage to themselves and others.

ISLANDS IN THE GEORGIAN STRAITS.

These islands may safely claim a leading position amongst the several remarkable groups of islands of which Canada is justly proud. Great as is the beauty of the thousand islands in Lake Ontario, and much as we may admire the ten thousand islands in the Georgian Bay, Lake Huron, and Lake Superior, those which exist in the Straits of Georgia still remain unequalled for beauty and utility. Lord Dufferin's description already quoted describes this unparalleled scene with striking accuracy. Many of these islands are carrying good flocks of sheep and other kinds of live stock, and on other islands agricultural operations are carried out successfully, but on a small scale. In some cases the land is entirely taken up by forest growth, but amongst the group there are many opportunities for new settlers finding homes and locations which may be rendered charmingly beautiful and largely profitable.

WESTERN PORTION OF THE MAINLAND.

That portion of the mainland of British Columbia which faces the Pacific Ocean and the Straits of Georgia may be fairly described as possessing a mountainous character. For a depth of from 60 to 100 miles from the seaboard the Cascade range and other mountains occupy the greater portion of the country, but between them we tind considerable quantities of valuable land available for raising all kinds of food necessary for local supplies. The coast-line is remarkably indented by a series of water-ways, which are capable of being utilised as a cheap means for transport, not only for the lands near the coast, but also into and from the country eastward of the mountain ranges existing there. The graphic description which Lord Dufferin gives of these vast water-ways will never lose its force and accuracy. He says : "When it is remembered that this wonderful system of navigation, equally well adapted to the largest line-of-battle ship and the frailest canoe, fringes the entire scaboard of your province, and communicates at points sometimes

more than a hundred miles from the coast, with a number of valleys stretching eastward into the interior, while at the same time it is furnished with innumerable harbours on either hand, one is lost in admiration at the facilities for inter-communication which are thus provided for the future inhabitants of this wonderful region." For a time this district will be valuable for those who are engaged in the development of the mineral wealth of the country, and for the utilisation of the important fisheries of this part; at the same time supplies of food of all kinds will be raised on the rich alluvial soils existing there. As a means for giving lines of approach and cheap water-carriage to the vast plains which lie to the east of the Cascade range of mountains, this country will be excessively valuable. 'It will command success for many engaged along the seaboard and for some short distance inland, and it will also exercise a powerful influence upon the millions of acres to which it will give cheap water-carriage. We shall subsequently refer to these vast tracts of country more in detail, but the enormous advantages resulting from these outlets will greatly facilitate their utilisation. We may now return to Victoria, and proceed thence to

THE FRASER RIVER.

Taking passage on board the Yosemite steamer, a rnn across the Straits of Georgia brought ns opposite Lu lu Island, a large delta, on the North side of the Fraser River. This valuable tract of land awaits improvement and cultivation. As we pass up this fine river the steamer makes occasional calls to take on board packages of canned Salmon, which are being consigned from the Canneries on the bank of the stream. Many Chinese have settled upon the la. ds through which the Fraser passes, and there is a considerable trade setting in between them and Victoria. The Fraser is certainly a very fine stream, extending to between 2 and 3 miles in width. It is also the principal river in the Province, and the broad expanse of land on its sides promises to create additions to the important The Chinese are very industrious traffic already existing upon it. and successful in the cultivation of their small farms. They send a considerable quantity of market garden produce and fruit to Victoria for sale, and taking them as a class they are making money in a contented manner, by an occupation for which they are well adapted. The scenery as we steamed up the Fraser River was exceedingly fine and really charming in its character. The river sides were prettily indented by bays and creeks, surrounded by lovely woodland scenery. Here and there broad tracts of unculti-

CE

a-

rs

68

e-

he

ıd

10

ly

ce

in

:h

ty

85

16

re it

ly y

h

8

d

0

8

e

on m

e

e

þ

e

vated land were seen, which in a few years will be converted into prosperous homesteads, and especially on the southern side of the river. I was advised not to go up the Fraser as it was not worth visiting, and scenery was very feeble in its character, but in neither respect do I agree with the opinions so expressed. As we steamed up the river we met many Indian canoes, paddled by groups of women, evidently prepared for lengthened runs. The salmon fishing adds much animation to the scene, and at the time of the strong rushes of the fish in the spring of the year, it involves much active work. The system pursued for taking the fish differs in the several rivers and with the advance of the season. At the time of my visit large nets suspended from floats and stretched downwards by weights were dropped into the river and extended across a considerable portion of the stream. These are occasionally examined, and the fish carefully removed. I saw a salmon-trout which had been thus caught weighing 32 pounds, and salmon run to very much . heavier weights, 70 pounds being sometimes reached in the Fraser, although the river is not noted for the largest elass of salmon. I visited the Canneries of Messrs. Ewen and Co. on the Fraser, and inspected their system of preserving the fish for export. The head and fins of the fish are first cut off and the fish carefully cleaned, it is then thoroughly washed in fresh and pure water, and subsequently it is dipped into brine for a short time. The appearance of the fish at this period is most pleasing, for every portion of the work is carried out with scrupulous regard for cleanliness and proper care. The fish are then sliced transversely by a machine and subsequently cut into smaller pieces suitable for the tins, and after the fish has been again placed in brine, the cans are filled and the covers are soldered down. A small hole is left in the cover whilst the tins are being exposed to steam for the purpose of thoroughly cooking the fish, which being accomplished the hole is closed by a solderingiron, whilst some steam remains within the tin. The cans are then repacked in another steam closet, and here they are exposed to superheated steam, whereby the bones of the fish become perfectly softened. On the cans being removed and becoming cold a depression is observable in the cover arising from the fact of the steam having been condensed and thereby causing a partial vacuum. It then only remained for the cans to be properly labelled and packed in small cases for export. It was on the 20th September, 1886 that we visited this Cannery, and we were much surprised to see the seep colour of the salmon of this river in the autumn, for they had the appearance in the cans of having been artificially coloured, but the colour of the fish was just the same as when caught. In some

1 into of the worth either eamed ups of almon strong active several of my rds by nsiderd, and d been much . Fraser, on. I er, and e head ned, it subseearance of the ss and ine and ter the covers he tins ooking leringe then baed to rfectly old a of the cuum. ed and ember, to see r they oured, some




BY H.R.H. PRINCESS LOUISE.

of the rivers—the Skeena, for instance—when large runs of salmon take place from the sea, it is not uncommon as the fish rush up the rivers, for a complete blockade to take place at those portions of the streams where they become exceptionally narrow. So remarkable is the pressure of the mass, that the fish crowd each other up to the surface, and photographs have been taken showing the surface of the water actually covered with salmon. At these times it is not uncommon for scoop nets to be used, whereby the salmon are literally scooped out of the water as fast as they can be removed and prepared for canning. Having completed the inspection, Messrs. EWEN and Co. very courteously placed a steam launch at our disposal, and we proceeded on our voyage. The brilliancy of the scenery on the Fraser became even more striking than before, for in running between the rich foliage on the banks of this noble stream the Selkirk mountains came within sight on the east, and offered a grand contrast to the brilliantly clear blue sky under which we steamed so merrily away. As we approached

NEW WESTMINSTER,

a very fine view of the city was obtained, for it occupies a bold promontory projecting into the river, and the pretty houses and brilliant flower gardens surrounding the more business-like portions of the city added fresh beauty to the river scene. On closer inspection of the gardens, there proved to be vory generally a thoroughly gay and brilliant display of flowers; and the berries on the Holly and Mountain Ash, which are very frequently grown here. were exceedingly bright and effective. The fruit trees also seemed determined not to be surpassed in their production of fruit, and many apples and pear trees we saw, were literally crowded. There is a very good description of yellow cedar grown around New Westminster, and in the Royal City Lumber Mills these were being worked up into doors and window frames, which are sure to become favourites by reason of the wood being so light in weight, not easily warped, and exceedingly pretty. Here also an active trade is carried on with Australia, China, and Japan. New Westminster is the largest city on the mainland of British Columbia. It was at one time the capital of that colony; but when the Crown colonies of Vancouver Island and British Columbia were united in 1868. Victoria was selected as the capital of the united colony, and it has since continued to hold that position. The extension of the Canadian Pacific Railway to New Westminster will have a very important influence upon the future increase of this city, for she possesses great capabilities and she occupies a very commanding position on the Fraser River.

The railway connection not being completed, we drove from New Westminster through to Port Moody. Much of our road ran through old forest lands carrying majestic Douglas Pines and Cedars, which imparted an impressive feeling of silent solitude as we penetrated the less frequented portions of the forest. Rapid changes are taking place here, and the penetrating forces of advan-



Road near New Westminster. From a Sketch by the Manquis or Lozne, K.T.

l r o n a

.0

12 ses ke On lly on ore. ned and ere lew ing ome not ade ster s at s of 868, has the ery she osi-

rom ran and e as pid rancing civilisation are making themselves manifest. On our arrival in Port Moody we found the Canadian Pacific train ready for starting eastward as soon as the passengers from Victoria had arrived by steamer, and we entered the carriages for our homeward journey. It may be convenient to mention at this point that, although it has been necessary for engineering purposes for the railway to wind its course as much as possible between the several mountain ranges, it is often quite practicable to secure roadways from the railway to the open plains which lie beyond these mountains. Hence it is that railway stations which appear to the traveller as simply useful for local traffic, really have lines of approach to and from very much larger districts than are at first apparent.

THE LILLOOET DISTRICT

is that through which the railway passes, and bounds upon the south and east for 180 miles between Hammond and Asheroft. It represents about two million acres of land, a large proportion of which is a well-watered district possessing much land of a fertile character. Lillooet is quite an important town and an agreeable place of residence. Much of the traffic for the gold mines passes through this town, and this circumstance has contributed to the prosperity of the town. The fine samples of wheat, oats, and barley contributed to the Colonial and Indian Exhibition testify to the capabilities of the district. There are many successful farmers and stock-keepers within this district, but much land remains open for new comers.

THE CHILCOTIN DISTRICT,

which lies to the north of Lillooet River and Anderson Lake, may be taken as bounded on the east by the Fraser River, and on the west by the Cascade Mountains, and includes an area of fully 25 million acres of land. There is much valuable grazing land here, which is at present carrying large herds of cattle and flocks of sheep. It is a great country for the bunch grass, which is such strong feed for cattle. It is an invariable rule here to keep the grazing lands for sheep and for cattle perfectly restricted to one class of stock only, it being considered that each damages the feed for the other. Sheep have to be carefully guarded in this district from the cayotes, wild dogs (cowardly ours) which will worry a flock of sheep, but do not interfere with cattle. It is scarcely necessary to say that not a thousandth part of this land is made any use of, and yet it is well adapted for raising vast numbers of cattle, horses, and sheep. To the north of this district we have a vast unexplored district with great stock raising-capabilities, and this connects with the well-known Peace River grazing district in the North-West Territories.

n

g

y

y.

id 16,

il-

CO

ly

ry

the

It

of

tile

ble

ses

the

rley

the

and for

may

the

25

ere,

s of

nch

the

one

feed

rict

y a

cely

ade

bers

THE CARIBOO DISTRICT

occupies a triangular area of country also, on the northern side of the Canadian Pacific Railway. It may be said to occupy the district east of the Fraser, where that river takes a southern course of nearly 300 miles from Fort George to Lytton. Its area is 221 million acres, and although it does not possess as large a proportion of open grazing land as the Chilcotin district on the west, yet it is equally well adapted for ranching purposes, and is even more abundantly watered. The cultivation of corn is less successfully carried out here than in drier climates to the west; but there need Le no difficulty in producing all the grain and vegetables that are or will be needed for local consumption. This district includes gold regions which-as we shall subsequently see-have yielded vast stores of wealth in the past, and are ready to render up still larger supplies in the future. There are consequently many and great advantages which may arise from this ability of the district to yield an abundant supply of food for any inflow of gold miners which may hereafter arise. In any case, however, the food supplies will be within easy command in the future.

THE KAMLOOPS DISTRICT

lies to the east of Yale and south of Kamloops station, and extends over about fourteen or fifteen million acres. It represents some of the best grazing lands in British Columbia, and many large herds of cattle are being kept here with very profitable results. The Donglas Lake Cattle Company are large breeders of stock, and at the present time have about 25,000 head of cattle. During the summer and autumn these cattle range about in perfect freedom, but in winter and spring they are kept within 50,000 acres of land which the Company has enclosed for the purpose. The enterprise is exceedingly profitable, and the Manager, Mr. Hayes, is reputed to be very competent for holding such a position. At any rate, the success they have secured may be taken as typical of what other breeders are doing, and what many new comers may attain to. The climate here is much more favourable than it is in some of the northern and more exposed districts, and the quality of the natural herbage is excellent.

THE KOOTENAY DISTRICT.

This district is bounded on the west by the Arrow Lakes and the Columbia River, so far as the latter extends to the north. At the Big Bend of the Columbia the district becomes narrow, and the eastern boundary of the Rockies forms it into a triangular area which extends southward to the International Boundary. Within this district there is some very excellent pasturage, often in the midst of exceedingly beautiful scenery. Here and there we have evidences of good cultivation by a rich and fertile soil producing most satisfactory results. We need no better illustration of this fact than near the Spellamcheen River, to which we gain access from Sicamous, on the Canadian Pacific Railway. Here we have about ten townships of the best wheat-growing land in the country, some of which is already under good care and management. This district is, however, naturally a first class grazing country, and although we shall doubtless find, as settlement advances, that grain, fruit, and root crops will be grown successfully wherever they are wanted as food supplies, this class of work is likely to continue to be supplemental to stock raising, for which it is so admirably adapted. Sir George Simpson, in his "Narrative of a Journey round the World," calls the Lower Kootenay Valley "a little Paradise." "Looking down from a promontory overlooking a part of the valley;" he says: "at our feet lay a valley . . . bounded on the western side by lofty mountains, and on the eastern by a lower range of the same kind; while the verdant bottom, unbroken by a single mound or hillock, was threaded by a meandering stream, and studded on either side with lakes, diminishing in the distance to mere specks or stars . . . An amphitheatre of mountains, with a small lake in the centre, was skirted by a rich sward, of about half-a-mile in depth, on which were clumps of as noble elms as any part of the world could produce. Beneath the shade of these magnificent trees the white tents were pitched, while large bands of horses were quietly grazing on the open glade. The spot was so soft and lovely that a traveller, fresh from the rugged sublimities of the mountains, might almost be tempted here to spend the remainder of his days amid the surrounding beauties of Nature."

AGRICULTURAL CAPABILITIES.

Having stated somewhat in detail the general character of 'Vancouver Island, and the mainland of British Columbia, little need be added to describe in general terms the agricultural capabilities of the Province. The great variations in the climate and the soil give a range of agricultural capabilities which cannot be surpassed in any country. The mild and equable climate of some portions enables rich and luscious fruits, the best quality of cereals, and every variety of dairy produce to be grown in perfection, and from this we advance step by step to the highest excellences of meat production. As a district for raising horses, cattle, and sheep, opportunities are abundantly offered for carrying out this department of work to an almost unlimited extent, and under conditions. which enable highly profitable results to be easily secured. The Province rarely offers opportunities for large tillage farms being established, but there are an infinite number of localities on which persons with moderate capital may establish themselves upon farms of medium size, and fertile in character, and thereon combine the rich comforts of charming residences with the profits of highly productive farms. But here, as elsewhere, whilst Nature has done much-yes, very much-Man must exercise good common sense in utilising the boundless opportunities which are placed within his reach. Rarely has any country been surrounded by such favourable conditions of life, or with equal facilities for securing the additional advantages of lovely scenery and an endless supply of field and river sports.

> "To the West! To the West! There is wealth to be won, The prairie to plough is the work to be done; We'll try it, we'll do it, and never despair, While there's light in the sunshine, or breath in the air. The bold independence that labour shall buy, Shall strengthen our hands, and forbid us to sigh; Away! far away! let us hope for the best, And build up a home in The Land of the West."

LAND GRANTS.

The Lieutenant-Governor in Council may make special free orpartially free grants of unoccupied lands for the encouragement of immigration or other purposes of public advantage. Military and Naval officers in Her Majesty's service may acquire free grants. of land under the Act of 1863 as follows :---

					Acres.
Subalterns of 7	years' ser	vice and upwa	ards	 	200
" 20	**	•,		 •••	300
Captains of 15	,,	,,		 	300
,, . 20	,,	"		 	400
Field Officers of	15 years	service or le	58	 	400
"	20 years'	service and u	pwards	 	500
11	25	,, ,,		 	600.

of ttle

nd

At

nd

rea

hin

the

ave

ing

this

rom

out

ome

Chis

and

ain,

are

o be

sted.

the

ook-

" he

side

ame

d or

ther

a or

lake mile

the

rees

vere

vely

hnt-

his

Free grants of land are not made to the general public, but Crown lands may be pre-empted by any person being the head of a family, a widow, or a single man over 18 years of age, being a British subject, or making a declaration of intention to become a British subject. The price of Crown lands pre-empted is one dollar per acre, which must be paid in four equal instalments as follows—First instalment, two years from date of record, and each other instalment yearly thereafter, until the full amount is paid. This abbreviated statement must not be considered as complete, fuller particulars being appended to this report.


THE FISHERIES.


No coasts or rivers are better supplied with fish than those of British Columbia. Of these the salmon, trout, smelts, sturgeon, oulachans, and herrings take a prominent position. The supply is excessively large and the quality unsurpassed. Apart, however, from the enormons quantities of fresh, smoked, and dried fish used for local purposes, there is a very large export trade in fish carried on. The vessels, nets, &c., employed in this trade represent an investment of about £50,000, and the canneries and fishing stations represent a further expenditure of capital of fully £80,000, in connection with which, employment is given to between 5000 and 6000 persons. There are about twenty canneries now at work, and of these thirteen are situated on the Fraser River, and seven are along the northern coast as far north as the boundary of Alaska. The annual export of salmon in cans ranges from 7000 to 8000 tons, and is worth over £300,000, indicating not only a trade which is largely profitable to those engaged in it, but an important means for distributing, far and wide, a most desirable description of food. This becomes the more evident when it is remembered that the markets for this food supply are England, Canada, Sydney, Adelaide, and other parts of Australia, South America, Sandwich Islands, &c., &c.

3.4 H.

MINERAL RESOURCES.

British Columbia has already gained a world-wide fame by reason of her gold workings, and that reputation is likely to be materially advanced. The wild gold rush of the past no longer exists, but quiet and very satisfactory work is being done. Indications of gold have been observed in all her rivers. Of these river, the Fraser has probably been the most distinguished, and along much of her course gold has been found, and especially between Hope





and Alexandria, where there are certain well-known gold-bearing benches. These terraces or benches run along the river-sides often for miles in length. As we advance up the Fraser the gold becomes coarser and more valuable. In fact, the gold becomes more and more broken up into minute portions by reason of its travelling down the river from stage to stage. The search gradually advanced up the Fraser to the mountain ranges from which its waters originally drew their supplies. The same course of proceduro has marked the work in other rivers also, for we have just the same conditions existing on the Stickeen and Peace Rivers in the north. Hitherto the greatest source of gold has been the alluvium of the Fraser and the Columbia Rivers, but the search is being carried forward to the gold-bearing quartz rocks, and in point of value the Cariboo district stands pre-eminent, and from these rocks the great developments of the future will in all probability arise. The machinery required for working the gold-bearing quartz a heavy and carriage expensive, and hence the difficulties which have hitherto attended the working of these gold beds have been exceedingly great. Here, then, the Canadian Pacific Railway will effect a complete revolution in the gold workings of British Columbia. It may be fairly estimated that the alluvial deposits of the rivers have already yielded ten million pounds sterling in gold, and an eminent authority has expressed his conviction that the gold workings of British Columbia, opened up and rendered practicable by the Canadian Pacific Railroad, will soon yield more than the cost of the construction of the entire railway. We shall probably be reminded by new workings, of the success which a few years sinco was gained on the Antler Creek, when £2000 worth of gold was for some considerable time the daily inthe This was, however, surpassed on Williams' Creek, for he reason Steele's claim, the yield reached as high as 409 ounces, and the total obtained from an area of 80 feet by 25 feet was the sum of £21,000. One of the largest yields in any one day was obtained from Cunningham's claim, and amounted to £1310, and the average yield from this claim for one entire season was £5.00 daily. The Bishop of Columbia witnessed 600 ounces taked out in one claim. Adams' claim yielded to each of its three partners £8000 clear of all expenses. In Barker's claim eight partners realised £1400 There is every reason to believe that on this creek the entire each. yield on one year's working was fully £144,000. Subsequently a lower partion of this creek, which had been previously unsuspected of containing gold, yielded £60,000 on three claims, between October and January. Later on Dillon's claim gave the extraordinary

yield of 102 pounds in one day, equal in value to £4000 sterling. Everything indicates that Cariboo is one of the richest gold fields in the world. It would be vain to attempt any estimate as to the extent and duration of the Cariboo mines. Its mountains belong to a gold range, and extend both north and south of Cariboo. That the latter forms part of a great gold region is clear from the fact that several gold-bearing rivers take their rise in that portion of the country, the gold field is not even confined to the eastern section of the country; from Peace River to the Border, and even to the west of the Fraser, gold has been found. British Columbia appears to be on the eve of a great gold development, one probably unequalled in the past; and the facilities which now enable food supplies and other comforts of life being provided and supplied, will rob any "gold fever" of many of its most painful associations.

WORKING MEN-SUPR AND DEMAND.

This is a most important consideration for any capitalist or employer who contemplates becoming a resident in British Columbia. An excessive rate of wages might render an occupation enprofitable, which under fairly remnnerative wages would permit of a safe and thoroughly advantageous investment of capital. The capitalist will naturally take his money to districts in which the usual wages are consistent with its safety and successful use... On the other hand, emigrant workmen seeking employment equally desire to be satisfied that the wages are remunerative, and that employment is to be obtained. This question of labour supply and demand has recently attracted much attention in British Columbia, by reason of the Chinese who are engaged in the various industries of the Province. A Royal Commission has recently enquired into the facts of the case, and has presented a most important and exceedingly valuable report, from which the following quotations are made :-

The Hon. Mr. Justice GRAY, one of the Royal Commissioners, says:—"In British Columbia we have a Province where there is an enormous capacity for production, coupled with an utter inadequacy of means. It covers a habitable space . . . larger than Great Britain and Ireland, larger than France, and equal in extent to the German Empire. It has an assumed population of 60,000 inhabitants, located in a few towns, and scattered along the margins of the rivers and the forests. It contains in round numbers 219 million acres, which would give a pre-emption lot of 160 acres to 1,368,759 people, or 3650 acres for every man, woman, and child in British Columbia, in town and country, including Indians, Chinese, and all other nationalities. Its great internal area, capable of unlimited development, is almost unutilised, save for the roaming of cattle, or the natural growth of timber. What is wanted is population tillers of the soil, manufacturers, settlers, traders, laborers—mental and manual—merchants, capitalists, who will make its rich resources conducive to the comforts of life.

"From the evidence adduced before the Commissioners, the competition of the Chinese with white labor in British Columbia has only been with labor of the lowest kind. It has not interfered with the mechanic, or skilled labor. The carpenter, the foundryman, the gasfitter, the mason, the cabinetmaker, the wharfinger, the glazier, the painter and all industries requiring skill, intelligence, and steady industry, pursue their different vocations, and are carried on without competition from the Chinese. All those pursuits which pertain to the higher order of intellectual and physical labor, which raise the white man in the scale of life, and enable him to bring up his family to take the highest position in the land, are untouched by the Chinese; but to dig a ditch, shovel earth, cut wood, and wash clothes, which white men, who can get anything else to do, will not do-this labour is left to Chinamen, and for such purposes affords to the industrious mechanic an opportunity for getting it done at a price within his command, work on which his own time is too valuable to be employed. It is fortunate that in a young and sparsely-settled Province this cheap labor can be obtained, for it enables those whose minds are capable of higher development, and whose ambition looks to more ennobling industry, to follow pursuits in which they will rise, rather than toil and slave in grovelling work which wears out the body without elevating the mind. But it does more. It enables the capitalist to bring money into the country, with the prospect of benefiting himself by its investment, while the expenditure benefits the country by the development of its resources. This is not a question between labor and capital. In British Columbia there is neither the one nor the other at all proportionate to its extent of territory. It is a question of bringing in both. It may be safely affirmed, such are the resources and varied opportunities for industry in British Columbia, that no instance can be named where a laboring man, with health, steady industry, and sobriety, has ever failed to make a comfortable living, unless disabled by some unforeseen misfortune. Some think they ought to be special favourites of Providence, and wait until something turns up; but, Chinese or no Chinese, in the country or out of it, an instance cannot be named where a sober, industrious, frugal, and ordinarily sensible laboring man has ever failed to make a comfortable living in British Columbia. The question has

ζ. Ιs

10

g

at ct

of

m

10

rs d

ıd

LY

or

sh

8-

lđ

ıl.

he

)n

ly

at

ıd

a,

88

to

d

18

8,

n

y

n

n

в,

e

n

9

h

11

now been brought to a point where it is necessary to lay before the Parliament and country the facts, without reference to persons or It is something strange to hear the strong, broadparties. shouldered, superior race-superior physically and mentallysprung from the highest types of the Old and the New World, expressing a fear of competition with a small, inferior, and, comparatively speaking, feminine race. The argument that their presence cheapens labour, to the detriment of the white man, is simply the argument that has been used against every laborsaving machine, and every improvement that science has ever made tending to the advancement of the human race. . . . The fallacy which has pervaded the whole discussion in British Columbia is the assumption that manual and bodily labor, digging and delving, is the only labor in the world, and that no persons were to be considered in this matter, save the diggers and the delvers. The man who toils with his brain to unfold the mysteries of nature, to add to the humanities of life, and ennoble the daily discharge of duty, is as great a benefactor of his race, and as much deserving of consideration, as the man who works with his hands or in the ordinary paths of labor. . . . Service, servitude, or help-by which ever name it may be called-is absolutely necessary for the comfort of domestic life. Can that be obtained in British Columbia without the Chinese in the present state of this Province? It may be safely affirmed it cannot be, nor for very many years to come. . . . The whole feeling of the people is against it, the silent protest of facts is against it, the unspoken language of every father and mother in the country is against it; their children are not meant to be servants. . . . From the hour that a boy or a girl enters the public school they are taught that the education, so freely given at the public expense, is to raise them to the level of the highest, and that there is no position in the Province to which, under the Constitution, they may not aspire. . . . As, however, domestic service is a necessity, if the people of the country are of too high a grade for it, a substitute must be found where best it can be. Incoming immigration will not supply the want. If an immigrant is a desirable one, the first thing he does is to assimilate himself to the feelings of the country. After living in the province two or three years, he will not admit his children to be inferior to those of other residents. . . . It cannot, therefore, be regarded as injurious to British Columbia that, without violating the feelings and principles of a self-educating people, she has hitherto been able to obtain for this purpose a class peculiarly adapted to this end, and to leave her own rising generation the pursuits of a higher and nobler character.

"If personal prejudice and feeling be eliminated from the evidence taken, it is impossible not to admit that, as a laboring class, the preponderance is not against the Chinese. They are stated to be honest in their dealings, industrious, sober, peaceable, and law-abiding, frugal and cleanly, and when doing well to live well, consuming the same articles and goods as do the white laborers, thereby equally contributing with them to the revenue; that as domestic servants they are quite as good, if not preferable; that they do not compete or interfere with lumbering, farming, or any skilled industry, and that even in market gardening they could be beaten by the whites, if the latter were willing to work as hard.

. . . That the white laboring classes themselves, the moment they become contractors, are the first to employ the Chinese as laborers, and that the manufacturers prefer them, because they have no 'Blue Mondays;' that in mining countries and great public undertakings they are more to be depended on, as the white labourers rush off to the mining grounds, when they hear of a successful strike, whereas the Chinese do not; and that up to this time their presence in the Province has been most useful, if not indispensable.

"The habits and modes of life of the Chinese are in many respects objectionable, their religious practices are idolatrous, their sordid desire for the accumulation of money and hoarding up injurious; but these same faults are to be found among other people, and if all were excluded against whom such charges could be brought, the population of British Columbia would be extremely limited. The soundest legislation in a free country is that which is based on the highest moral principles, at the same time recognises the existence of the frailties and errors of mankind, and so frames its enactments that it will accomplish the greatest good attainable for the greatest. number, though it may not be all the good that might be desired. There can be no difficulty in enacting laws based on sound . . . economical and commercial principles, regulating the immigration of Chinese, and, indeed, all other labor coming into the country, without interfering with that inducement to healthy immigration which Canada so essentially wants; but this Commission has to deal with the Chinese only, and even though the danger arising from their coming be imaginary (if not questionable), it would be satisfactory that there should be a limited restraint; for their still exists, and will always exist, the objection that there is no homogeneity of race between them and ourselves, nor can they comprehend or assimilate themselves to our institutions. . . . The policy of restriction and regulation which the Commissioners report is a policy of judicious selection. Take what is good, reject what is

A

r

1-

d,

a-

ir

is

r-

łø

aè

ia

ıd

rø

8.

Θ.

of

of

li-

by

he

ia

It

rs

st

ze

;

he

hi

se

10

e.

e

e

y

e

r

s

bad, study the interests of the country, consider its circumstances. There is not in the Province of British Columbia the white labor to do the required work. Yet the work must be done, cr the country must stand still. When the white labor is so abundant that there is reasonable fear that the country may be injured by competition, Parliament can legislate, by exclusion or otherwise, to meet the occasion. There is no such fear at present, and the evidence shows that the occasion has not arisen."

From the evidence given before the Royal Commission some interesting facts may also be quoted :---

Sir MATTHEW BEGBIE, Chief Justice of British Columbia, states: "I have never heard of any person, white, black, or yellow, who had labour to sell that was worth buying, who could not in this Province find a ready employer. But in order to get remunerative employment here, or anywhere else in the world, a man must be able to do remunerative work. And the misery is that many men who profess to be willing to turn their hands to anything know nothing to which they can usefully turn their hands. Handicrafts require teaching and practice, but they have never learned. The normal rates of wages are five shillings a day for Chinamen, and in Victoria eight shillings a day for white men. Below that rate no white man, if penniless and hungry, is willing to engage upon any service or work whatever. Skilled artizans, carpenters, masons, blacksmiths, ask from twelve to twenty shillings a day. Board is advertised at sixteen shillings a week, so I suppose eight shillings a day is remunerative. I append a published list of labor, railway rates for whites, issued in the summer of 1884 :---

			Nanaimo Railway.		Canadian Pacifio Railway.		
			Dollars.	Shillings.	Dollars.	Shillings.	
Rock Foreme	n	 	3 to 4	12 to 16	3 to 4	12 to 16	
Earth Forem	en	 	21 to 3	10 to 12	21 to 3	10 to 12	
Bridge Foren	nen	 	31 to 4	14 to 16	31 to 4	14 to 16	
Bridge Carpe	enters	 	3	12	3 to 31	12 to 14	
Blacksmiths		 	31	14	3 to 31	12 to 14	
Masons		 			21 to 31	' 10 to 14	
Stonecutters		 			3 to 31	12 to 14	
Drillers		 	2 to 2	8 to 10	2 to 21	8 to 9	
Laborers		 	14 to 2	7 to 8	11 to 2	7 to 8	
Hewers	•••	 	3	12	31	14	
Choppers		 	11 to 2	7 to 8	2 to 21	8 to 10	

(Signed) GRAHAM and LUSK. (Signed) A. ONDERDONK.

It will be well to see what was the result arising from such liberal wages being offered. The fact is that on the 31st December, 1884, the following official notice was given in Victoria City :—" Messre. GRAMAM and BUSE, finding it impossible to secure sufficient white labour to complete their contracts in time, have been reluctantly compelled to arrange with Tai Chong Company for a supply of Chinese labour." Mr. ANDREW ONDERDONE equally failed to obtain the required supply of white labour, and consequently he took 6000 Chinese into his employ.

The Hon. Mr. Justice CREASE, of the Supreme Court of British Columbia, also contributed a very valuable mass of evidence to the Royal Commission, from which a few quotations will throw 'additional light upon the labor question in British Columbia. He says : "The white settlers who first came to this country were very few in number, and had their own work to attend to. Those who followed in the search after gold all wanted to be 'bosses,' and either to be their own masters, or surprintendents of other men's work. When the railway office was first opened for white labourers in British Columbia, out of every hundred about eighty wanted to be 'bosses.' . . . The English settlers had all the household occupations to discharge themselves; chop and cut wood, get water, wash, bake, sew, and rear families, and to discharge all the other onerous and multifarious duties of the household. . . . It is not too much to say that without Chinese servants the privations in family life, extreme and of wearying monotony, would have become intolerable, and a general exodus of families would have been the The relief given by Chinese to overworked households, result. when sorely needed, created a good feeling towards them. . . . The real fact is, and the more completely it is recognized the better, that we cannot do without a certain number of Chinese for manual labour, and for domestic servants, and that throughout all British Columbia. For any great works too, which have to be carried outsuch, for instance, as railways-Chinese labour cannot at present be dispensed with. Good white labour is so far superior to Chinese, that it will of itself, when it can be contented with reasonable prices, as in the East, infallibly work Chinese manual labour No reasonable man will employ the labour of a out of the field. person whose language he can never understand, if he can get even as good service from one who cannot mistake his orders, and can enter into his wishes for the work in hand. But what is as necessary for the white man as for the Chinaman is, that he should be sober, honest, and steady at his work, and exhibit a fair share of all those qualities which go to constitute good labour. . . . The

8.

or

10

 \mathbf{nt}

y

e,

10

10

8:

10

is

70

be

m

W

ts

10

in

10

y

s,

i8

18

1.

moment an immigrant labourer now touches British Columbia, he becomes, in his own mind, 'a boss,' and will do as little manual labour as he can help. He can get rich land, and a homestead for a mere nothing, and become a farmer, and in a short time an employer of labour himself, looking out very likely for the first Chinaman that comes along whom he may 'boss.' To the question, can white people find in British Columbia remunerative employment and steady work, and a provision for old age, I answer, yes, most certainly, if they do not want it all at once. That is the trouble. The world, the Columbian world, is for him that can work and wait; and I may add that success requires from him the same kind of qualities as ensure it anywhere else-sobriety, industry, and honesty. Here there are no poor. To men with such qualities success is a mere question of time, especially here. British Columbia, with its opportunities, unrivalled climate, regular succession of seasons, and unlimited resources, is a Paradise for the poor man."


It is impossible to produce higher authorities respecting the opportunities which skilled working men have at their command than those from whom I have quoted. Their judicial rank and their lengthened experience entitle their opinions to the deepest respect; and I feel that any original statements of my own are advantageously displaced by the quotations which have been made. These facts are abundantly sufficient to show the varied opportunities which British Columbia offers to good, steady, and competent workmen. The demand for such men is great, and, in the face of the offer of such splendid wages as have been quoted, employers are still reluctantly compelled to employ the Chinese, and they have to give to the Chinese the gold they would far rather hand over to good British workmen. It will be well for the over-crowded working classes in Great Britain to bear these facts in mind, for-


> "In this fair region far away, Will labour find employment ; A fair day's work, a fair day's pay, What need then of this daily strife, Each warring with his brother ; Why need we in the crowd of life Keep trampling down each other ? Oh ! fellow-men, remember then, en 1 D Whatever chance befall, The world is wide ; where those abide,

.

1 18 1 11 T

There's room enough for all."





LAND REGULATIONS IN BRITISH COLUMBIA.

For the information of intending settlers, a few words concerning the acquirement of lands in the Provinces of British Columbia may be useful.

DOMINION GOVERNMENT REGULATIONS.

Along the Canadian Pacific Railway and within twenty miles on each side of the line is a tract of land known as the Railway Belt, the regulations concerning which differ slightly from those governing other portions of the country. This belt is vested in the Government of the Dominion, as distinguished from the Government of the Province of British Columbia, whose regulations are in force for all other parts. The country is laid out in townships of six miles square, and each of the thirty-six enclosed square miles (called sections, and numbered 1 to 36) is divided into four quarter-sections, containing 160 acres each. These quarter-sections may be purchased at a price now fixed at \$2.50 (10s.) per acre. subject to change by order-in-council. They may be "homesteaded" by settlers who intend to reside on them. A registration fee of \$10 (£2) is charged at the time of application. Six months is allowed in which to take possession, and at the end of three years if the settler can show to the local agent that he has resided on and cultivated the land during that period, he acquires a patent on payment of \$1 per acre for the land, and becomes owner of the homestead in fee simple. In case of illness, or of necessary absence from the homestead during the three years, additional time will by granted to the settler to conform to the Government regulations. These conditions apply to agricultural lands.

TIMBER LANDS.

The timber lands within the Railway Belt may be acquired from the Dominion Government on payment of an annual fee of \$50 (£10), and thirty cents (1s. 3d.) for each tree felled. This refers to the large timber-making trees cut for sale, and not to the smaller deciduous trees that may be required for use. These terms apply to licenses granted for "timber limits" east of the 120° parallel of longitude, all timber west of that to the sea being governed by the regulations of the Provincial Government. Mining and mineral lands within the Railway Belt are disposed of by the Dominion Government on special terms governed by the circumstances of the case.

PROVINCIAL GOVERNMENT REGULATIONS.

Crown lands in British Columbia are classified as either surveyed or unsurveyed lands, and may be acquired either by record and pre-emption, or purchase.

PRE-EMPTIONS.

The following persons may record or pre-empt Crown lands, viz:—Any person being the head of a family, a widow, or a single man over 18 years of age, being a British subject, may record surveyed or unsurveyed Crown lands which are unoccupied, or unreserved, and unrecorded.

Aliens may also record such surveyed or unsurveyed lands, on making a declaration of intention to become a British subject.

The quantity of land which may be recorded or pre-empted is not to exceed 320 acres northward and eastward of the Cascade or Coast Mountains, or 160 acres in the rest of the Province.

No person can hold more than one pre-emption claim at a time. Prior record or pre-emption of one claim, and all rights under it, are forfeited by subsequent record or pre-emption of another claim.

Land recorded or pre-empted cannot be transferred or conveyed till after a Crown grant has been issued.

Such land, until the Crown grant is issued, is held by occupation. Such occupation must be a bona fide personal residence of thesettler or homestead settler, or his family or agent. Indians or Chinese cannot be agents.

The settler mus. enter into occupation of the land within thirty days after recording, and must continue to occupy it.

Continuous absence for a longer period than two months consecutively, of the settler or homestead settler, and his agent or family, is deemed cessation of occupation; but leave of absence may be granted not exceeding four months in any one year, inclusive of the two months' absence.

Land is considered abandoned if unoccupied for more than four months in the aggregate in one year, or for more than two months consecutively.

If so abandoned, the land becomes waste lands of the Crown, without any cancellation of the record.

The fee on recording is two dollars, (8s.)

The settler may either have the land surveyed at his own instance (subject to rectification of boundaries) or wait till the Chief Commissioner causes it to be surveyed. yed. nd

ds, gle uror

on

is or

ne. it,

im. red

on. he-

or ly

a. br

y of r

3

43

After survey has been made, upon proof, by declaration in writing, of himself and two other persons, of occupation from date of pre-emption, and of having made permanent improvements on the land to the value of two dollars and fifty cents per acre, the settler, on producing the pre-emption certificate, obtains a certificate of improvement.

After obtaining the certificate of improvement and paying for the land, the settler is entitled to a Crown grant in fee simple. He pays five dollars therefor.

PAYMENT FOR LAND AND CROWN GRANT.

The price of Crown lands, pre-empted, is one dollar per acre, which must be paid in *four equal instalments*, as follows—First instalment, two years from date of record or pre-emption, and each other instalment yearly until the full amount is paid, but the last instalment is not payable till after the survey.

The Crown grant excludes gold and silver ore, and reserves to the Crown a royalty of five cents per ton on every ton of merchantable coal raised or gotten from the land, not including dross or fineslack.

No Crown grant can be issued to an alien who may have recorded or pre-empted by virtue of his doclaring his intention tobecome a British subject, unless he has become naturalized.

The heirs or devisees of the homestead settler are, if resident in the Province, entitled to the Crown grant on his decease.

PRE-EMPTIONS FOR PARTNERSHIP PURPOSES.

Partners, not exceeding four, may pre-empt, as a firm, 160 acres, rest of the Cascades, to each partner, and 320 acres east of the Cascades, to each partner.

Each partner must represent his interest in the firm by actual residence on the land, of himself or agent. But each partner, or his agent, need not reside on his particular pre-emption.

The partners, or their agents, may reside together on one homestead, if the homestead be situated on any part of the partnership pre-emption.

For obtaining a certificate of improvement, it is sufficient to show that improvements have been made on some portion of the claim, amounting, in the aggregate, to two dollars and fifty cents per acre on the whole land.

MILITARY AND NAVAL SETTLERS.

Military and Naval officers, of 7 years' service and upwards, may ac juice free grants of land, of from 200 to 600 acres, according to rank, under the "Military and Naval Settlers' Act, 1863." Such grants are confined to the mainland of the Province, east of the Cascade or Coast Range.

The regulations governing this concession are briefly as under. The production to the Chief Commissioner of Lands and Works of British Columbia, of a certificate from the General Commander in Chief, in England, or the Lords Commissioners of the Admiralty sanctioning the settlement of the applicant, who must be either on full or staff pay at the time of settling, or have retired from the service for the purpose of settling in a British Colony. In the case of the latter an official statement of the date of retirement must be obtained and presented to the Lieut. Governor of the province within one year from such date.

Title to grant is issued after 2 years actual residence upon the same.

FREE GRANTS FOR IMMIGRATION.

The Lieutenant-Governor in Council may, subject to such provisions and restrictions as he may deem advisable, [make special free, or partially free, grants of unoccupied or unappropriated lands, for the encouragement of immigration, or other purposes of public advantage.

SALE OF SURVEYED LANDS.

Vacant surveyed lands, which are not the sites of towns or the suburbs thereof, and not Indian settlements, may be purchased at the rate of two dollars and fifty cents per acrs. Surveyed lands purchased under the provisions of this section must be paid for in full at the time of the purchase thereof.

SALE OF UNSURVEYED LANDS.

The applicant to purchase unsurveyed Crown lands, after staking, posting, &c., must give two months' notice of his intended application in the "Government Gazette," and in any newspaper circulating in the district where the land is situated.

He must also have the land surveyed at his own expense, by a surveyor approved of and acting under the instructions of the Chief Commissioner.

The price is two dollars and fifty cents per acre, to be paid as

may ding Such the

der. orks der alty on the ase be nce

he

al s,

e t s

follows :-- 10 per cent. at the time of application, and 90 per cent. on completion and acceptance of survey.

45

The quantity of land must be not less than 160 acres, nor more than 640 acres. The purchase must be completed within six months from date of application.

WATER RIGHTS.

Landholders may divert, for agricultural or other purposes, the required quantity of unrecorded and unappropriated water from the natural channel of any stream, lake, &c., adjacent to or passing through their land, upon obtaining the written authority of the Commissioner.

HOMESTEAD ACT.

The farm and buildings, when registered, cannot be taken for debt incurred after the registration; it is free from seizure up to a value not greater than \$2,500 (£500 English); goods and chattels are also free up to \$500 (£100 English); cattle "farmed on shares" are also protected by an Exemption Act.

CANADIAN GOVERNMENT AGENCIES.

ALL PERSONS desirous of obtaining information relating to Canada, can make application to the following Agents:

IN THE UNITED KINGDOM.

LONDON THE HIGH COMMISSIONEE FOR CANADA, 9 Victoria "hambers, London, S.W.

Mr. J. COLMER, Secretary, High Commissioner's Office (address as above).

Mr. C. CAMPBELL CHIPMAN, Assistant Secretary and Accountant (address as above).

LIVERPOOL ... Mr JOHN DYKE, 15 Water Street.

GLASGOW Mr. THOMAS GRAHAME, 40 St. Enoch Square.

BELFAST Mr. CHARLES FOY, 29 Victoria Place.

DUBLIN Mr. THOMAS CONNOLLY, Northumberland House.

BRISTOL Mr. J. W. Down, Bath Bridge.

CANADA.

IN THE OLD PROVINCES.

QUEBEC	Mr. L. L. STAFFORD, Point Levis, Quebec.
	Mr. J. A. DONALDSON, Strachan Avenue, Toronto, Ontario,
OTTAWA	Mr. W. J. WILLS, Wellington Street, Ottawa, Ontario.
MONTREAL	Mr. J. J. DALEY, Bonaventure Street, Montreal, Quebec.
KINGSTON	Mr. R. MACPHERSON, William Street, Kingston, Ontario.
HAMILTON	Mr. JOHN SMITH, Great Western Railway Station, Hamilton, Cutario.
LONDON	Mr. A. G. SMYTH, London, Ontario.
HALIFAX	Mr. E. CLAY, Halifan, Nova Scotia.

ST. JOHN Mr. S. GARDNER, St. John, New Brunswick.

IN MANITOBA AND THE NORTH-WEST.

WINNIPEG	Mr. W. C. B. GRAHAME, Winnipeg, Manitoba.
EMERSON	Mr. J. E. TETU, Railway Station, Emerson, Manitoba.
BRANDON	Mr. THOMAS BENNETT, Office at the Railway Station.
PORT ARTHUR	Mr. J. M. McGovern.
MEDICINE HAT	Mr. MORRISON SUTHERLAND.
CALGARY	Mr. MIQUELON.
QU'APPELLE	Mr. A. J. BAKER.

IN BRITISH COLUMBIA.

VICTORIA......Mr. JOHN JESSOP. NEW WESTMINSTER...Mr. H. B. W. AIKMAN. owing

mbers,

untant

10

ec. o. ilton,

ba. n.

Provincial Government of British Columbia.

AGENCIES IN EUROPE.

LONDON.......Mr. H. C. BEETON, Agent-General for the Province, 33 Finsbury Circus.

EDINBURGH....Mr. C. S. JONES, 34 Mayfield Road, Newington. PARISMr. J. S. K. DE KNEVETT, 17 Boulevard de la Madeleine.

IN CANADA.

TORONTOMr. GEORGE FAULKNER. WINNIPEG......Mr. S. G. ROWBOTHOM. NEW WESTMINSTER...Mr. John Sprott.

BY THE SAME AUTHOR.

For very Elementary Learners.

Reading Book for First Stage. The Alphabet of the Principles of Agriculture. Svo. 6d.

Reading Book for Second Stage. Further Steps in the Principles of Agriculturo. 8vo. 1s.

Reading Book for Third Stage. Elementary Readings on the Principles of Agriculture. 8vo. 1s.

For use in Science Classes.

First Principles of Agriculture. Fourth Edition. 18mo. 1s.

Elementary Lessons on the Science of Agricultural Practice. Third Edition. Fcap. 8vo. 3s. 6d.

For Prizes and General Readizgs.

The Abbott's Farm ; or, Practice with Science. Crown 8vo. 3s. 6d.

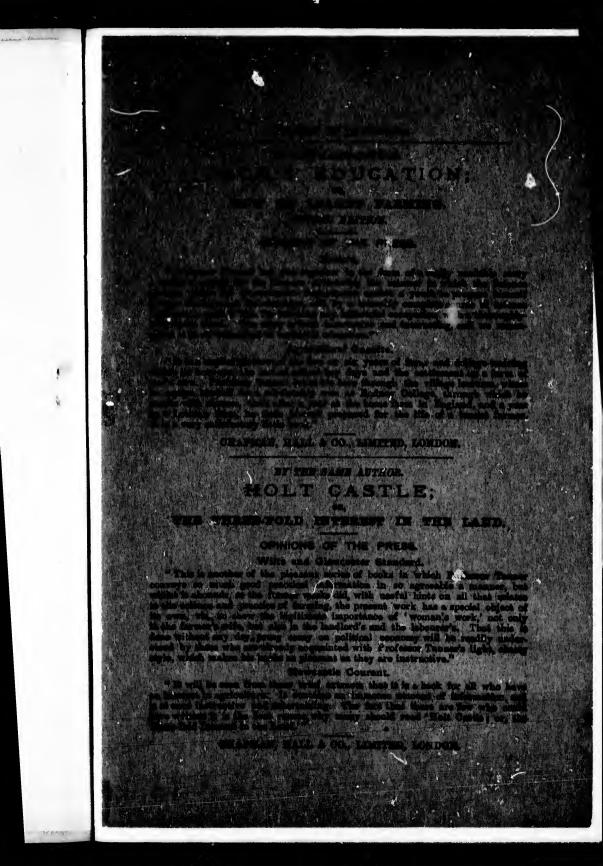
MACMILLAN AND CO., LONDON.

BY THE SAME AUTHOR.

For Prizes and General Readings. Jack's Education; or, How he learnt Farming. Second Edition. Crown 8vo. 3s. 6d.

Holt Castle; or, The Threefold Interest in the Land. Crown 8vo. 3s. 6d.

CHAPMAN AND HALL, LONDON.



PRACINO UNATE NOTES CE.

A BUB OTHERS RATEN

OFINUNE OF THE FREES -onlines. BY THE BARN LUTHOR.

OPINIONS OF THE PRESS.

The Liverpool Daily Post. Simms completed har take (Disservive of the inc have size term any or good complification

The year in will read a tale The year in will read a tale The work and that state a series, at the little back by Professive H. Tanner now before us for review, includes in a livity and most spacetaining manner the agreet of a young in the tale to the back a stock of agricolitarial knowledge . and of personal is tale to the back a stock of agricolitarial knowledge . and of personal is tale to the back a stock of agricolitarial knowledge . and of personal is tale to the back to be the wives of the farmers of the fatters of farm be referred to be the wives of the farmers of the fatters of farm is sold in Join Holmes and (equally necessary) a few handweet of Anter and to Sagin to England, the value of which common the mekones when

reston Guardian.

"Faw weiters combine as Professor Tambr does a lively imagination changes and the solid to the s

MACHILLAN AND CO., LONDON.

BT THE SAME AUTHOR. ELEMENTARY LESSONS

IN THE SCIENCE OF

AGRICULTURAL PRACTICE THIRD EDITION.

OPINIONS OF THE PRESS.

OPINIONS OF THE PRESS. Dumfries Courier, "While is a admirably systematized, it deals with mach simplicity and a with the different parts of the subject that "as who runs may read, they are withat trated in agriculture who read it, common we way, that per all ages interested in agriculture who read it, common but do no with to main arout and profit. We would condially recommend all who with to main interest and profit. We would condially recommend all who with the advance for advice before acquainted with the principles and not only to read it, in product sever it as to make it a matter of systematic stardy. There is mable issues about all Professor Tamer's adsoctional works which will a mathematic to produce of farming being modified and gradelle to be invited ages of a matter of any containing and spain agriatic and provide invited ages of the subsection of these principles. We condially who find any invited ages and a provide of farming being modified and gradelle to the invited ages and the matter of the sector and explored and provide invited ages and the matter of the sector and systematic and provide invited ages and a provide of farming being modified and gradelle to farming invited ages and a provide which it is invited by condially who find and the tampy of the sector of the sector is and sector as before the sec-ment of the sector of

MACHILLAN AND CO., LONDON.

